

Government Gazette Staatskoerant REPUBLIC OF SOUTH AFRICA REPUBLIEK VAN SUID AFRIKA

		Vol. 649	19 July Julie	2019	No. 4258	0
			Part 1 of	7		
					10001 4000 5040	
0		N.B. The Government not be held responsib "Hard Copies" or " submitted for publi	le for the quality of Electronic Files"]	ISSN 1682-5843	42580
1	AID	S HELPLINE: ()800-0123-2	9 2 Prev	ention is the cu	₩₩₩₩₩₩₩₩ Ire

IMPORTANT NOTICE OF OFFICE RELOCATION

GOVERNMENT PRINTING WORKS PUBLICATIONS SECTION

Dear valued customer,

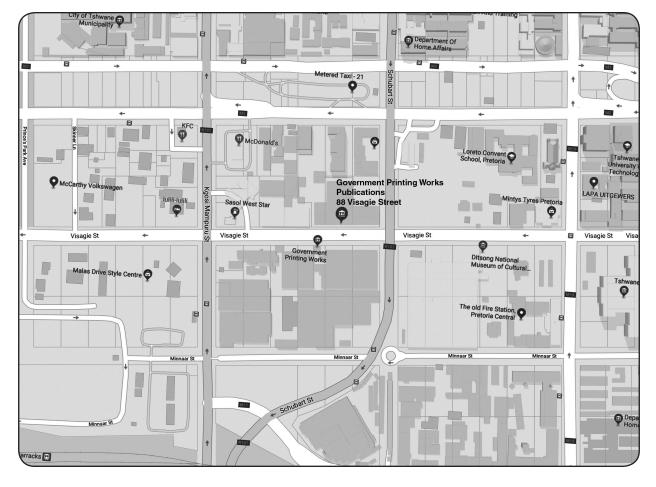
We would like to inform you that with effect from the 1st of August 2019, the Publications Section will be relocating to a new facility at the corner of **Sophie de Bruyn** and **Visagie Street**, **Pretoria**. The main telephone and facsimile numbers as well as the e-mail address for the Publications Section will remain unchanged.

Our New Address: 88 Visagie Street Pretoria 0001

Should you encounter any difficulties in contacting us via our landlines during the relocation period, please contact:

Ms Maureen Toka Assistant Director: Publications Cell: 082 859 4910 Tel: 012 748-6066

We look forward to continue serving you at our new address, see map below for our new location.



This gazette is also available free online at www.gpwonline.co.za

IMPORTANT NOTICE:

THE GOVERNMENT PRINTING WORKS WILL NOT BE HELD RESPONSIBLE FOR ANY ERRORS THAT MIGHT OCCUR DUE TO THE SUBMISSION OF INCOMPLETE / INCORRECT / ILLEGIBLE COPY.

NO FUTURE QUERIES WILL BE HANDLED IN CONNECTION WITH THE ABOVE.

Contents

	Page
	No.
Transport, Department of	
Cross-Border Road Transport Agency: Applications for Permits	
Menlyn	4
Applications concerning Operating Licences	
Goodwood	23
Johannesburg – GPGTSHW912	
Johannesburg – GPGTSHW913	
Johannesburg – GPGTSHW914	
Johannesburg – NMBTSHW112	
Johannesburg – NMBTSHW113	784

CROSS-BORDER ROAD TRANSPORT AGENCY

APPLICATIONS FOR PERMITS

Particulars in respect of applications for permits as submitted to the Cross-Border Road Transport Agency, indicating, firstly, the reference number, and then-

- (i) the name of the applicant and the name of the applicant's representative, if applicable;
- (ii) the country of departure, destination and, where applicable, transit;
- (iii) the applicant's postal address or, in the case of a representative applying on behalf of the applicant, the representative's postal address;
- (iv) the number and type of vehicles, including the carrying capacity of each vehicle; and
- (v) a full route description

Particulars concerning any existing authorization of the applicant must be available for scrutiny at the offices of the Agency.

In terms of the regulation 3 of the Cross-Border Road Transport Regulations, 1998, if any interested party wants to object to an application being granted, he or she has to do so by putting the reasons therefor in writing and handing over five copies thereof personally, or by posting them by registered post, to the Regulatory Committee, and so handing over or posting one copy thereof to the applicant or his or her representative, within 21 days of the publication in the Gazette.

MENLYN

Address to which representations must be submitted:

The Chief Executive Officer, PO Box 560, Menlyn, 0063 and the respective applicant.

Full particulars in respect of each applicant are open to inspection at the Regulatory Committee, Glen Manor Office Block, Building No 3, Frikkie de Beer Street, Menlyn, Pretoria, 0063.

O.P. 1032278 (2) MANYAKO TS I.N. 7403085721081 (3) Regions: Republic of South Africa/Botswana (4) C/O LENGANENG TAXI ASSOCIATION 526 CONSTANTIA BUILDING CNR ANDRIES AND SCHOEMAN STREET PRETORIA 0002 (5) **New Permit** (6) 1 x 16 passenger Micro bus (7) Taxi Passengers and their personal effects from Belle Ombre Taxi Rank in Pretoria, into Boom Street, into Soutpansbergweg, into CR Swart Street, into Stormvoëlweg, onto the N1 North to the Kransfontein Toll Gate, onto the R33 pass Modimolle, Vaalwater and Ellisras to the RSA/Botswana Border at Martin's Drift/Stockpoort Border Post pass Selebi Phikwe to Francistown Taxi Rank in Botswana Return via the same route in reverse. Subject to the condition that on the forward journey passengers may only be picked up from Belle Ombre Taxi Rank and set down at Francistown Taxi Rank in Botswana and that on the return journey passengers may be picked up from Francistown Taxi Ranks in Botswana and that on the return journey passengers may be picked up from Francistown Taxi Ranks in Botswana and that on the return journey passengers may be picked up from Francistown Taxi Ranks in Botswana and that on the return journey passengers may be picked up from Francistown Taxi Ranks in Botswana and set down at Belle Ombre Taxi Rank in Pretoria. No intermediate passengers may be conveyed on the route.

O.P. 1034864 (2) DUBE ZN I.N. 7801220836088 (3) Regions: Republic of South Africa/Zimbabwe (4) C/O BOKSBURG CROSS BORDER TAXI ASSOCIATION KIMAX BUILDING 69 MARKET STREET 1ST FLOOR 2 BOKSBURG 1460 (5) **New Permit** (6) 1 x 15 passenger Micro bus (7) Taxi passengers and their personal effects from East Rand Mall Taxi Rank in Boksburg, onto the R21, onto the N1 pass Pretoria, Hammanskraal Modimolle, Mookgophong and Polokwane to the RSA/Zimbabwe Border at Beit Bridge Border Post, onto the A6, pass West Nicholson, Gwanda, and Esigodini to Bulawayo Taxi Rank. Return via the same route. Subject to the condition that on the forward journey passengers will only be picked up from East Rand Mall Taxi Rank in Boksburg and set down at Bulawayo Taxi Rank and that on the return journey passengers will only be picked up from Bulawayo Taxi Rank and set down at East Rand Mall Taxi Rank in Boksburg. No intermediate passengers may be conveyed on route.

O.P. 1035125 (2) NTULI EN I.N. 9402086351086 (3) Regions: Republic of South Africa/Mozambique (4) C/O NORTHAM TAXI ASSOCIATION P O BOX 187 NORTHAM 0360 (5) **New Permit** (6) 1 x 16 passenger Micro bus (7) Taxi Passengers and their personal effects from Northam Taxi Rank in Botha Street, onto the R511 pass Atlanta and Brits, onto the Bakwena Platinum Highway, onto the N1, onto the N4 pass Bronkhorstspruit, Witbank, Wonderfontein, Waterval-Boven, Nelspruit, Malelane and Komatipoort to the RSA/Mozambique Border at Lebombo/ Ressano Garcia Border Post, onto the EN4 pass Moamba Tollgate, Matola Tollgate and Maputo, onto EN1 pass Macia, Xai-Xai, Inharrime, and Maxixe to Massinga Taxi Rank. Return via the same route in reverse. Subject to the condition that on the forward journey passengers may be picked up from Northam Taxi Rank in Botha Street and set down at Massinga Taxi Rank in Mozambique and that on the return journey passengers may be picked up from Massinga Taxi Rank in Mozambique and set down at Northam Taxi Rank in Botha Street. No intermediate passengers may be conveyed on the route.

O.P. 1035153 (2) AFRICA INDIGOUS TRAVEL I.N. 201414714407 T/A AFRICA INDIGOUS TRAVEL (3) Regions: Republic of South Africa - Tourism (4) PLOT 85 BURGER STREET WHITE RIVER MPUMALANGA 1240 (5) New Permit (6) 1 x 18 passenger Midi-Bus (7) Tourists and their personal effects from: SOUTH AFRICA-SWAZILAND Tourists and their personal effects from points within South Africa to points within Swaziland through the RSA/Swaziland border at (see list below); and/or tourists from points within Swaziland to points within South Africa through the Swaziland/RSA border at (see border post list below): South Africa/Swaziland: Mananga Border Gate Jeppe's Reef/Matsamo Josefsdal/Bulembu Oshoek/Ngwenya Waverley/Lunatsi Nerston/Sandlane Houtkop Bothashoop/Gege Onverwacht/Salitje Mahamba Emahlathini/Sicunusa Golela/Lavumisa SWAZILAND MOZAMBIQUE Tourists and their personal effects from points within Swaziland to points within Mozambique through the Swaziland/Mozambique border at border post (see list below); and/or tourists and their personal effects from points within Mozambique to points within Swaziland through the Mozambique/Swaziland border at (see border post list below): Swaziland/Mozambique: Lomahasha/Namaacha Mhlumeni/Goba Fronteira MOZAMBIQUE-MALAWI Tourists and their personal effects from points within Mozambique to points within Malawi through the Mozambique/Malawi border at (see border post list below); and/or tourists and their personal effects from points within Malawi to points within Mozambique through the Malawi/Mozambique border at (see border post list below); Mozambique/Malawi: Ulongwe/Dedza Zobue/Mwanza Milange/Mulanje Mandimba/Chiponde MOZAMBIQUE-ZIMBABWE Tourists and their personal effects from points within Mozambique to points within Zimbabwe through the Mozambique/Zimbabwe border at (see border post list below); and/or tourists and their personal effects from points within Zimbabwe to points within Mozambique through the Mozambique/Zimbabwe border at: (see border post list below): Mozambique/Zimbabwe: Chicualacuala/Sango Espungabera/Mount Selinda Machipanda/ForbesMutare Rotanda/Cashel Cochemane/Nyamapanda Mukumbura/Mukumbura Zomba/Kanyemba SOUTH AFRICA-MOZAMBIQUE Tourists and their personal effects from points within South Africa to points within Mozambique through the RSA/Mozambique border at (see border post list below); and/or tourists and their personal effects from points within Mozambique to points within South Africa through the Mozambique/RSA border at (see border post list below): South Africa/Mozambique: Lebombo/Ressano Garcia Kosi Bay (Tourist use only) Giriyondo (Tourist use only) Pafuri (Tourist use only) SOUTH AFRICA-ZIMBABWE Tourists and their personal effects from points within South Africa to points within Zimbabwe through the RSA/Zimbabwe border at (see border post list below); and/or tourists and their personal effects from points within Zimbabwe to points within South Africa through the Zimbabwe/RSA border at (see border post list below): South Africa/Zimbabwe Beit Bridge/Beit Bridge ZIMBABWE-ZAMBIA Tourists and their personal effects from points within Zimbabwe to points within Zambia through the Zimbabwe/Zambia border at (see border post list below); and/or tourists and their personal effects from points within Zambia to points within Zimbabwe through the Zambia/Zimbabwe border at (see border post list below): Zimbabwe/Zambia Victoria Falls/Livingstone Kariba Chirundu ZAMBIA-MALAWI Tourists and their personal effects from points within Zambia to points within Malawi through the Zambia/Malawi border at (see border post list below); and/or tourists and their personal effects from points within Malawi to points within Zambia through the Malawi/Zambia border at (see border post list below): Zambia/Malawi Chipata/Mchinji Chitipa/Nyika Plateau ZIMBABWE-BOTSWANA Tourists and their personal effects from points within Zimbabwe to points within Botswana through the Zimbabwe/Botswana border at (see border post list below); and/or tourists and their personal effects from points within Botswana to points within Zimbabwe through the Botswana/Zimbabwe border at (see border post list below): Zimbabwe/Botswana: Kazungula/Kazungula Road Pandamatenga Plumtree/Ramokawebana SOUTH AFRICA-BOTSWANA Tourists and their personal effects from points within South Africa to points within Botswana through the RSA/Botswana border at (see border post list below); and/or tourists and their personal effects from points within Botswana to points within South Africa through the Botswana/RSA border at (see border post list below): South Africa/Botswana: Boshoek Bray Derdepoort/Sikwane Gemsbok Groblersbrug/Martin's Drift Kopfontein/Tlokweng Makgobistad McCarthysrust Middelputs Makopong Platjan/Baine's Drift Pontdrift/Mashatu Ramatlabama Skilpadshek/Pioneer Gate Stockpoort/Parr's Halt Swartkoppiesfontein/Ramotswa Zanzibar BOTSWANA-ZAMBIA Tourists and their personal effects from points within Botswana to points within Zambia through the Botswana/Zambia border at (see border post list below); and/or tourists and their personal effects from points within Zambia to points within Botswana through the Zambia/Botswana border at (see border post list below): Botswana/ Zambia: Kazungula Ferry/Kazungula Ferry BOTSWANA-NAMIBIA Tourists and their personal effects from points within Botswana to points within Namibia through the Botswana/Namibia border at (see border post list below); and/or tourists and their personal effects from points within Namibia to points within Botswana through the Namibia/Botswana border at (see border post list below): Botswana/Namibia: Ngoma Bridge/Ngoma Shakawe/Muhembo Buitepos/Mamuno NAMIBIA-ZAMBIA Tourists and their personal effects from points within Namibia to points within Zambia through the Namibia/Zambia border at (see border post list below); and/or tourists and their personal effects from points within Zambia to points within Namibia through the Zambia/Namibia border at (see border post list below): Namibia/Zambia: Katima Mulilo/Sesheke SOUTH AFRICA-NAMIBIA Tourists and their personal effects from points within South Africa to points within Namibia through the RSA/Namibia border at: (see border post list below); and/or tourists and their personal effects from points within Namibia to points within South Africa through the Namibia/RSA border at (see border post list below): South Africa/Namibia: Klein Menasse/Rietfontein Nakop/Ariamsvlei Noenieput Onseepkans/Velloorsdrift Vioolsdrift/Noordoewer Mata-Mata (Tourist use only) Welverdiend Sendelingsdrif (Tourist use only SOUTH AFRICA-LESOTHO Tourists and their personal effects from points within South Africa to points within Lesotho through the RSA/Lesotho border at: (see border post list below); and/or tourists and their personal effects from points within Lesotho to points within South Africa through the Lesotho/RSA border at (see border post list below): South Africa/Lesotho: Caledonspoort Ficksburg Bridge/Maputsoe Makhaleen Bridge Maseru Bridge Monantsa's Pass Ongeluksnek Peka Bridge Qacha's Nek Ramatseliso's Gate Sani Pass Sepapu's Gate Bushman's Nek/Nkonkoana Tele Bridge Van Rooyen's Gate/Mafeteng General Conditions: Any tour conducted in terms of this permit and route description must start and/or end within the Republic of South Africa.

O.P. 1035208 (2) TLC MABIDI TRADING 85 (PTY) LTD I.N. 201538791507 T/A FANCY TOURS (3) Regions: Republic of South Africa - Tourism (4) 38 MASOPHA STREET SAULSVILLE PRETORIA 0125 (5) **New Permit** (6) 1 x 14 passenger Micro bus 1 x 18 passenger Bus (Single Deck) (7) Tourists and their personal effects from: SOUTH AFRICA-SWAZILAND Tourists and their personal effects from points within South Africa to points within Swaziland through the RSA/Swaziland border at (see list below); and/or tourists from points within Swaziland to points within South Africa through the Swaziland/RSA border at (see border post list below): South Africa/Swaziland: Mananga Border Gate/Mananga Border Gate Jeppe's Reef/Matsamo Josefsdal/Bulembu Oshoek/Ngwenya Waverley/Lunatsi Nerston/Sandlane Houtkop Bothashoop/Gege Onverwacht/Salitje Mahamba/Mahamba Emahlathini/Sicunusa Golela/Lavumisa SWAZILAND - MOZAMBIQUE Tourists and their personal effects from points within Swaziland to points within Mozambique through the Swaziland/Mozambique border at border post (see list below); and/or tourists and their personal effects from points within Mozambique to points within Swaziland through the Mozambique/Swaziland border at (see border post list below): Swaziland/Mozambique: Lomahasha/Namaacha Mhlumeni/Goba Fronteira MOZAMBIQUE-MALAWI Tourists and their personal effects from points within Mozambique to points within Malawi through the Mozambique/Malawi border at (see border post list below); and/or tourists and their personal effects from points within Malawi to points within Mozambique through the Malawi/Mozambique border at (see border post list below); Mozambique/Malawi: Ulongwe/Dedza Zobue/Mwanza Milange/Mulanje Mandimba/Chiponde MOZAMBIQUE-ZIMBABWE Tourists and their personal effects from points within Mozambigue to points within Zimbabwe through the Mozambigue/Zimbabwe border at (see border post list below); and/or tourists and their personal effects from points within Zimbabwe to points within Mozambigue through the Mozambique/Zimbabwe border at (see border post list below): Mozambique/Zimbabwe Chicualacuala/Sango Machipanda/Forbes-Mutare Rotanda/Cashel Espungabera/Mount Selinda Cochemane/Nyamapanda Mukumbura/Mukumbura Zomba/Kanyemba SOUTH AFRICA-MOZAMBIQUE Tourists and their personal effects from points within South Africa to points within Mozambique through the RSA/Mozambique border at (see border post list below); and/or tourists and their personal effects from points within Mozambique to points within South Africa through the Mozambigue/RSA border at (see border post list below): South Africa/Mozambigue Lebombo/Ressano Garcia Kosi Bay (Tourist use only) Giriyondo (Tourist use only) Pafuri (Tourist use only) SOUTH AFRICA-ZIMBABWE Tourists and their personal effects from points within South Africa to points within Zimbabwe through the RSA/Zimbabwe border at (see border post list below); and/or tourists and their personal effects from points within Zimbabwe to points within South Africa through the Zimbabwe/RSA border at (see border post list below): South Africa/Zimbabwe Beit Bridge/Beit Bridge ZIMBABWE-ZAMBIA Tourists and their personal effects from points within Zimbabwe to points within Zambia through the Zimbabwe/Zambia border at (see border post list below); and/or tourists and their personal effects from points within Zambia to points within Zimbabwe through the Zambia/Zimbabwe border at (see border post list below): Zimbabwe/Zambia Victoria Falls/Livingstone Kariba/Kariba Chirundu/Chirundu ZAMBIA-MALAWI Tourists and their personal effects from points within Zambia to points within Malawi through the Zambia/Malawi border at (see border post list below); and/or tourists and their personal effects from points within Malawi to points within Zambia through the Malawi/Zambia border at (see border post list below): Zambia/Malawi Chipata/Mchinji Chitipa;/Nyika Plateau ZIMBABWE-BOTSWANA Tourists and their personal effects from points within Zimbabwe to points within Botswana through the Zimbabwe/Botswana border at (see border post list below); and/or tourists and their personal effects from points within Botswana to points within Zimbabwe through the Botswana/ Zimbabwe border at (see border post list below): Zimbabwe/Botswana: Kazungula/Kazungula Road Pandamatenga/Pandamatenga Plumtree/Ramokawebana SOUTH AFRICA-BOTSWANA Tourists and their personal effects from points within South Africa to points within Botswana through the RSA/Botswana border at (see border post list below); and/or tourists and their personal effects from points within Botswana to points within South Africa through the Botswana/RSA border at (see border post list below): South Africa/Botswana: Boshoek Bray Derdepoort/Sikwane Gemsbok Groblersbrug/Martin's Drift Kopfontein/Tlokweng Makgobistad McCarthysrust Middelputs Makopong Platjan/Baine's Drift Pontdrift/Mashatu Ramatlabama/Ramatlabama Skilpadshek/Pioneer Gate Stockpoort/Parr's Halt Swartkoppiesfontein/Ramotswa Zanzibar BOTSWANA-ZAMBIA Tourists and their personal effects from points within Botswana to points within Zambia through the Botswana/Zambia border at (see border post list below); and/or tourists and their personal effects from points within Zambia to points within Botswana through the Botswana/Zambia border at (see border post list below): Botswana/Zambia: Kazungula Ferry/Kazungula Ferry BOTSWANA-NAMIBIA Tourists and their personal effects from points within Botswana to points within Namibia through the Botswana/Namibia border at (see border post list below); and/or tourists and their personal effects from points within Namibia to points within Botswana through the Namibia/Botswana border at (see border post list below): Botswana/Namibia: Ngoma Bridge/Ngoma Shakawe/Muhembo Buitepos/Mamuno NAMIBIA-ZAMBIA Tourists and their personal effects from points within Namibia to points within Zambia through the Namibia/Zambia border at (see border post list below);

and/or tourists and their personal effects from points within Zambia to points within Namibia through the Zambia/Namibia border at (see border post list below): Namibia/Zambia: Katima Mulilo/Sesheke SOUTH AFRICA-NAMIBIA Tourists and their personal effects from points within South Africa to points within Namibia through the RSA/Namibia border at (see border post list below); and/or tourists and their personal effects from points within Namibia to points within South Africa through the Namibia/RSA border at (see border post list below): South Africa/Namibia Klein Menasse/Rietfontein Nakop/Ariamsvlei Noenieput Onseepkans/Velloorsdrift Vioolsdrift/Noordoewer Mata-Mata (Tourist use only)/Welverdiend Sendelingsdrif (Tourist use only)/Sendelingsdrif SOUTH AFRICA-LESOTHO Tourists and their personal effects from points within South Africa to points within Lesotho through the RSA/Lesotho border at (see border post list below); and/or Tourists and their personal effects from points within Lesotho to points within South Africa through the Lesotho/RSA border at (see border post list below): South Africa/Lesotho: Caledonspoort/Caledonspoort Ficksburg Bridge/Maputsoe Makhaleen Bridge/Makhaleen Bridae Maseru Bridge/Maseru Bridae Monantsa's Pass/Monantsa's Pass Ongeluksnek/Ongeluksnek Peka Bridge/Peka Bridge Qacha's Nek/Qacha's Nek Ramatseliso's Gate/Ramatseliso's Gate Sani Pass Sepapu's Gate/Sepapu's Gate Bushman's Nek/Nkonkoana Tele Bridge/Tele Bridge Van Rooven's Gate/Mafeteng General Conditions: Any tour conducted in terms of this permit and route description must start and/or end within the Republic of South Africa.

O.P. 1035315 (2) MADIDA LC I.N. 9212170904082 (3) Regions: Republic of South Africa/Mozambique (4) C/O SOUTH AFRICAN MOZAMBIQUE TRANSPORT ASSOCIATION P O BOX 387 WINTERVELDT 0198 (5) **New Permit** (6) 1 x 16 passenger Micro bus (7) Taxi Passengers and their personal effects from Kopanong Taxi Rank, Rosslyn, into Kopanong Street, onto the M38, into Hebron Road, onto Mabopane High way, pass Pretoria, onto the N4 pass Witbank, Nelspruit, Malelane and Komatipoort to the RSA/Mozambique Border at Lebombo/Ressano Garcia Border Post pass Maputo, Manhica, Xai-Xai, Maxixe, Massinga, Mapinhane, Pambara, Mambone, pass Save River Bridge to Muxungue Taxi Rank and return via the same route in reverse. Subject to the condition that on the forward journey passengers will be picked up from Kopanong Taxi Rank, Rosslyn and set down at Muxungue Taxi Rank in Mozambique and that on the return journey passengers will be picked up from Muxungue Taxi Rank in Mozambique and set down at Kopanong Taxi Rank, Rosslyn. No intermediate passengers may be conveyed on the route.

O.P. 1035320 (2) SHABALALA P T I.N. 7602075909081 (3) Regions: Republic of South Africa/Mozambique (4) C/O SOUTH AFRICAN MOZAMBIQUE TRANSPORT ASSOCIATIO P O BOX 387 WINTERVELDT 0198 (5) **New Permit** (6) 1 x 23 passenger Midi-Bus (7) Taxi Passengers and their personal effects from Kopanong Taxi Rank, Rosslyn, into Kopanong Street, onto the M38, into Hebron Road, onto Mabopane High way, pass Pretoria, onto the N4 pass Witbank, Nelspruit, Malelane and Komatipoort to the RSA/Mozambique Border at Lebombo/Ressano Garcia Border Post pass Maputo, Manhica, Xai-Xai, Maxixe, Massinga, Mapinhane, Pambara, Mambone, pass Save River Bridge to Muxungue Taxi Rank and return via the same route in reverse. Subject to the condition that on the forward journey passengers will be picked up from Kopanong Taxi Rank, Rosslyn and set down at Muxungue Taxi Rank in Mozambique and that on the return journey passengers will be picked up from Muxungue Taxi Rank in Mozambique and set down at Kopanong Taxi Rank, Rosslyn. No intermediate passengers may be conveyed on the route.

O.P. 1035360 (2) SWART HJ I.N. 4912105066080 (3) Regions: Republic of South Africa - Tourism (4) PO BOX 131 WHITE RIVER 1240 (5) **New Permit** (6) 1 x 7 passenger Panel wagon (7) Tourists and their personal effects from: SOUTH AFRICA-SWAZILAND Tourists and their personal effects from points within South Africa to points within Swaziland through the RSA/Swaziland border at (see list below); and/or tourists from points within Swaziland to points within South Africa through the Swaziland/RSA border at (see border post list below): South Africa/Swaziland: Mananga Border Gate/Mananga Border Gate Jeppe's Reef/Matsamo Josefsdal/Bulembu Oshoek/Ngwenya Waverley/Lunatsi Nerston/Sandlane Houtkop Bothashoop/Gege Onverwacht/Salitje Mahamba/Mahamba Emahlathini/Sicunusa Golela/Lavumisa SWAZILAND - MOZAMBIQUE Tourists and their personal effects from points within Swaziland to points within Mozambique through the Swaziland/Mozambique border at border post (see list below); and/or tourists and their personal effects from points within Mozambique to points within Swaziland through the Mozambique/Swaziland border at (see border post list below); Swaziland/Mozambique: Lomahasha/Namaacha Mhlumeni/Goba Fronteira SOUTH AFRICA-MOZAMBIQUE

Tourists and their personal effects from points within South Africa to points within Mozambique through the RSA/Mozambique border at (see border post list below); and/or tourists and their personal effects from points within Mozambique to points within South Africa through the Mozambique/RSA border at (see border post list below): South Africa/Mozambique Lebombo/Ressano Garcia Kosi Bay (Tourist use only) Giriyondo (Tourist use only) Pafuri (Tourist use only) General Conditions: Any tour conducted in terms of this permit and route description must start and/or end within the Republic of South Africa.

O.P. 1035395 (2) ANAVISTA TRAVEL PTY LTD I.N. 201706858507 T/A ANAVISTA TRAVEL (3) Regions: Republic of South Africa - Tourism (4) 10 SHELDON RD MILNERTON CAPE TOWN 7441 (5) New Permit (6) 1 x 11 passenger Micro bus (7) Tourists and their personal effects from: SOUTH AFRICA-SWAZILAND Tourists and their personal effects from points within South Africa to points within Swaziland through the RSA/Swaziland border at (see list below); and/or tourists from points within Swaziland to points within South Africa through the Swaziland/RSA border at (see border post list below): South Africa/Swaziland: Mananga Border Gate/Mananga Border Gate Jeppe's Reef/Matsamo Josefsdal/Bulembu Oshoek/Ngwenya Waverley/Lunatsi Nerston/Sandlane Houtkop Bothashoop/Gege Onverwacht/Salitje Mahamba/Mahamba Emahlathini/Sicunusa Golela/Lavumisa SWAZILAND - MOZAMBIQUE Tourists and their personal effects from points within Swaziland to points within Mozambigue through the Swaziland/Mozambigue border at border post (see list below); and/or tourists and their personal effects from points within Mozambique to points within Swaziland through the Mozambique/Swaziland border at (see border post list below): Swaziland/Mozambique: Lomahasha/Namaacha Mhlumeni/Goba Fronteira MOZAMBIQUE-MALAWI Tourists and their personal effects from points within Mozambique to points within Malawi through the Mozambique/Malawi border at (see border post list below); and/or tourists and their personal effects from points within Malawi to points within Mozambique through the Malawi/Mozambique border at (see border post list below); Mozambique/Malawi: Ulongwe/Dedza Zobue/Mwanza Milange/Mulanje Mandimba/Chiponde MOZAMBIQUE-ZIMBABWE Tourists and their personal effects from points within Mozambique to points within Zimbabwe through the Mozambique/Zimbabwe border at (see border post list below); and/or tourists and their personal effects from points within Zimbabwe to points within Mozambique through the Mozambique/Zimbabwe border at (see border post list below): Mozambique/Zimbabwe Chicualacuala/Sango Espungabera/Mount Selinda Rotanda/Cashel Cochemane/Nyamapanda Machipanda/Forbes-Mutare Mukumbura/Mukumbura Zomba/Kanyemba SOUTH AFRICA-MOZAMBIQUE Tourists and their personal effects from points within South Africa to points within Mozambigue through the RSA/Mozambigue border at (see border post list below); and/or tourists and their personal effects from points within Mozambique to points within South Africa through the Mozambigue/RSA border at (see border post list below): South Africa/Mozambigue Lebombo/Ressano Garcia Kosi Bay (Tourist use only) Giriyondo (Tourist use only) Pafuri (Tourist use only) SOUTH AFRICA-ZIMBABWE Tourists and their personal effects from points within South Africa to points within Zimbabwe through the RSA/Zimbabwe border at (see border post list below); and/or tourists and their personal effects from points within Zimbabwe to points within South Africa through the Zimbabwe/RSA border at (see border post list below): South Africa/Zimbabwe Beit Bridge/Beit Bridge ZIMBABWE-ZAMBIA Tourists and their personal effects from points within Zimbabwe to points within Zambia through the Zimbabwe/Zambia border at (see border post list below); and/or tourists and their personal effects from points within Zambia to points within Zimbabwe through the Zambia/Zimbabwe border at (see border post list below): Zimbabwe/Zambia Victoria Falls/Livingstone Kariba/Kariba Chirundu/Chirundu ZAMBIA-MALAWI Tourists and their personal effects from points within Zambia to points within Malawi through the Zambia/Malawi border at (see border post list below); and/or tourists and their personal effects from points within Malawi to points within Zambia through the Malawi/Zambia border at (see border post list below): Zambia/Malawi Chipata/Mchinji Chitipa;/Nyika Plateau ZIMBABWE-BOTSWANA Tourists and their personal effects from points within Zimbabwe to points within Botswana through the Zimbabwe/Botswana border at (see border post list below); and/or tourists and their personal effects from points within Botswana to points within Zimbabwe through the Botswana/ Zimbabwe border at (see border post list below): Zimbabwe/Botswana: Kazungula/Kazungula Road Pandamatenga/Pandamatenga Plumtree/Ramokawebana SOUTH AFRICA-BOTSWANA Tourists and their personal effects from points within South Africa to points within Botswana through the RSA/Botswana border at (see border post list below); and/or tourists and their personal effects from points within Botswana to points within South Africa through the Botswana/RSA border at (see border post list below): South Africa/Botswana: Boshoek Bray Derdepoort/Sikwane Gemsbok Groblersbrug/Martin's Drift Kopfontein/Tlokweng Makgobistad McCarthysrust Middelputs Makopong Platjan/Baine's Drift Pontdrift/Mashatu Ramatlabama/Ramatlabama Skilpadshek/Pioneer

Gate Stockpoort/Parr's Halt Swartkoppiesfontein/Ramotswa Zanzibar BOTSWANA-ZAMBIA Tourists and their personal effects from points within Botswana to points within Zambia through the Botswana/Zambia border at (see border post list below); and/or tourists and their personal effects from points within Zambia to points within Botswana through the Botswana/Zambia border at (see border post list below): Botswana/Zambia: Kazungula Ferry/Kazungula Ferry BOTSWANA-NAMIBIA Tourists and their personal effects from points within Botswana to points within Namibia through the Botswana/Namibia border at (see border post list below); and/or tourists and their personal effects from points within Namibia to points within Botswana through the Namibia/Botswana border at (see border post list below): Botswana/Namibia: Ngoma Bridge/Ngoma Shakawe/Muhembo Buitepos/Mamuno NAMIBIA-ZAMBIA Tourists and their personal effects from points within Namibia to points within Zambia through the Namibia/Zambia border at (see border post list below); and/or tourists and their personal effects from points within Zambia to points within Namibia through the Zambia/Namibia border at (see border post list below): Namibia/Zambia: Katima Mulilo/Sesheke SOUTH AFRICA-NAMIBIA Tourists and their personal effects from points within South Africa to points within Namibia through the RSA/Namibia border at (see border post list below); and/or tourists and their personal effects from points within Namibia to points within South Africa through the Namibia/RSA border at (see border post list below): South Africa/Namibia Klein Menasse/Rietfontein Nakop/Ariamsvlei Noenieput Onseepkans/Velloorsdrift Vioolsdrift/Noordoewer Mata-Mata (Tourist use only)/Welverdiend Sendelingsdrif (Tourist use only)/Sendelingsdrif SOUTH AFRICA-LESOTHO Tourists and their personal effects from points within South Africa to points within Lesotho through the RSA/Lesotho border at (see border post list below); and/or Tourists and their personal effects from points within Lesotho to points within South Africa through the Lesotho/RSA border at (see border post list below): South Africa/Lesotho: Caledonspoort/Caledonspoort Ficksburg Bridge/Maputsoe Makhaleen Bridge/Makhaleen Bridge Maseru Bridge/Maseru Bridge Monantsa's Pass/Monantsa's Pass Ongeluksnek/Ongeluksnek Peka Bridge/Peka Bridge Qacha's Nek/Qacha's Nek Ramatseliso's Gate/Ramatseliso's Gate Sani Pass Sepapu's Gate/Sepapu's Gate Bushman's Nek/Nkonkoana Tele Bridge/Tele Bridge Van Rooyen's Gate/Mafeteng General Conditions: Any tour conducted in terms of this permit and route description must start and/or end within the Republic of South Africa.

O.P. 1035434 (2) BUSH WHISPER EXPEDITIONS CC I.N. 200614391523 T/A BUSH WHISPER EXPEDITIONS (3) Regions: Republic of South Africa - Tourism (4) 10 HILLEY RD BEDFORDVIEW JHB 1401 (5) New Permit (6) 1 x 18 passenger Midi-Bus (7) Tourists and their personal effects from: SOUTH AFRICA-SWAZILAND Tourists and their personal effects from points within South Africa to points within Swaziland through the RSA/Swaziland border at (see list below); and/or tourists from points within Swaziland to points within South Africa through the Swaziland/RSA border at (see border post list below): South Africa/Swaziland: Mananga Border Gate Jeppe's Reef/Matsamo Josefsdal/Bulembu Oshoek/Ngwenya Waverley/Lunatsi Nerston/Sandlane Houtkop Bothashoop/Gege Onverwacht/Salitje Mahamba Emahlathini/Sicunusa Golela/Lavumisa SWAZILAND MOZAMBIQUE Tourists and their personal effects from points within Swaziland to points within Mozambigue through the Swaziland/Mozambigue border at border post (see list below); and/or tourists and their personal effects from points within Mozambique to points within Swaziland through the Mozambique/Swaziland border at (see border post list below): Swaziland/Mozambique: Lomahasha/Namaacha Mhlumeni/Goba Fronteira MOZAMBIQUE-MALAWI Tourists and their personal effects from points within Mozambique to points within Malawi through the Mozambique/Malawi border at (see border post list below); and/or tourists and their personal effects from points within Malawi to points within Mozambique through the Malawi/Mozambique border at (see border post list below); Mozambique/Malawi: Ulongwe/Dedza Zobue/Mwanza Milange/Mulanje Mandimba/Chiponde MOZAMBIQUE-ZIMBABWE Tourists and their personal effects from points within Mozambique to points within Zimbabwe through the Mozambique/Zimbabwe border at (see border post list below); and/or tourists and their personal effects from points within Zimbabwe to points within Mozambique through the Mozambique/Zimbabwe border at: (see border post list below): Mozambique/Zimbabwe: Chicualacuala/Sango Espungabera/Mount Selinda Machipanda/Forbes-Mutare Rotanda/Cashel Cochemane/Nyamapanda Mukumbura/Mukumbura Zomba/Kanyemba SOUTH AFRICA-MOZAMBIQUE Tourists and their personal effects from points within South Africa to points within Mozambique through the RSA/Mozambique border at (see border post list below); and/or tourists and their personal effects from points within Mozambique to points within South Africa through the Mozambique/RSA border at (see border post list below): South Africa/Mozambique: Lebombo/Ressano Garcia Kosi Bay (Tourist use only) Giriyondo (Tourist use only) Pafuri (Tourist use only) SOUTH AFRICA-ZIMBABWE Tourists and their personal effects from points within South Africa to points within Zimbabwe through the RSA/Zimbabwe border at (see border post list below); and/or

tourists and their personal effects from points within Zimbabwe to points within South Africa through the Zimbabwe/RSA border at (see border post list below): South Africa/Zimbabwe Beit Bridge/Beit Bridge ZIMBABWE-ZAMBIA Tourists and their personal effects from points within Zimbabwe to points within Zambia through the Zimbabwe/Zambia border at (see border post list below); and/or tourists and their personal effects from points within Zambia to points within Zimbabwe through the Zambia/Zimbabwe border at (see border post list below): Zimbabwe/Zambia Victoria Falls/Livingstone Kariba Chirundu ZAMBIA-MALAWI Tourists and their personal effects from points within Zambia to points within Malawi through the Zambia/Malawi border at (see border post list below); and/or tourists and their personal effects from points within Malawi to points within Zambia through the Malawi/Zambia border at (see border post list below): Zambia/Malawi Chipata/Mchinji Chitipa/Nyika Plateau ZIMBABWE-BOTSWANA Tourists and their personal effects from points within Zimbabwe to points within Botswana through the Zimbabwe/Botswana border at (see border post list below); and/or tourists and their personal effects from points within Botswana to points within Zimbabwe through the Botswana/Zimbabwe border at (see border post list below): Zimbabwe/Botswana: Kazungula/Kazungula Road Pandamatenga Plumtree/Ramokawebana SOUTH AFRICA-BOTSWANA Tourists and their personal effects from points within South Africa to points within Botswana through the RSA/Botswana border at (see border post list below); and/or tourists and their personal effects from points within Botswana to points within South Africa through the Botswana/RSA border at (see border post list below): South Africa/Botswana: Boshoek Bray Derdepoort/Sikwane Gemsbok Groblersbrug/Martin's Drift Kopfontein/Tlokweng Makgobistad McCarthysrust Middelputs Makopong Platjan/Baine's Drift Pontdrift/Mashatu Ramatlabama Skilpadshek/Pioneer Gate Stockpoort/Parr's Halt Swartkoppiesfontein/Ramotswa Zanzibar BOTSWANA-ZAMBIA Tourists and their personal effects from points within Botswana to points within Zambia through the Botswana/Zambia border at (see border post list below); and/or tourists and their personal effects from points within Zambia to points within Botswana through the Zambia/Botswana border at (see border post list below): Botswana/ Zambia: Kazungula Ferry/Kazungula Ferry BOTSWANA-NAMIBIA Tourists and their personal effects from points within Botswana to points within Namibia through the Botswana/Namibia border at (see border post list below); and/or tourists and their personal effects from points within Namibia to points within Botswana through the Namibia/Botswana border at (see border post list below): Botswana/Namibia: Ngoma Bridge/Ngoma Shakawe/Muhembo Buitepos/Mamuno NAMIBIA-ZAMBIA Tourists and their personal effects from points within Namibia to points within Zambia through the Namibia/Zambia border at (see border post list below); and/or tourists and their personal effects from points within Zambia to points within Namibia through the Zambia/Namibia border at (see border post list below): Namibia/Zambia: Katima Mulilo/Sesheke SOUTH AFRICA-NAMIBIA Tourists and their personal effects from points within South Africa to points within Namibia through the RSA/Namibia border at: (see border post list below); and/or tourists and their personal effects from points within Namibia to points within South Africa through the Namibia/RSA border at (see border post list below): South Africa/Namibia: Klein Menasse/Rietfontein Nakop/Ariamsvlei Noenieput Onseepkans/Velloorsdrift Vioolsdrift/Noordoewer Mata-Mata (Tourist use only) Welverdiend Sendelingsdrif (Tourist use only SOUTH AFRICA-LESOTHO Tourists and their personal effects from points within South Africa to points within Lesotho through the RSA/Lesotho border at: (see border post list below); and/or tourists and their personal effects from points within Lesotho to points within South Africa through the Lesotho/RSA border at (see border post list below): South Africa/Lesotho: Caledonspoort Ficksburg Bridge/Maputsoe Makhaleen Bridge Maseru Bridge Monantsa's Pass Ongeluksnek Peka Bridge Qacha's Nek Ramatseliso's Gate Sani Pass Sepapu's Gate Bushman's Nek/Nkonkoana Tele Bridge Van Rooven's Gate/Mafeteng General Conditions: Any tour conducted in terms of this permit and route description must start and/or end within the Republic of South Africa.

O.P. 1035782 (2) MUDAU L I.N. 8806295982088 (3) Regions: Republic of South Africa/Zimbabwe (4) C/O NANCEFIELD TAXI ASSOCIATION BOX 499 MUSINA 0900 (5) **New Permit** (6) 1 x 16 passenger Micro bus (7) Taxi passengers and their personal effects from Musina Taxi Rank, onto the N1, onto the R10, into Ralph Small Street, into Elias Ramuthivheli Street, into Pontdrift Road, onto the R572 to the RSA/Zimbabwe Border at Beit Bridge Border Post, onto the A6, pass West Nicholson, Gwanda and Esigodini to Entumbane District Commercial Centre Bus Terminus in Bulawayo, Zimbabwe. Return via the same route in reverse. Subject to the condition that on the forward journey passengers may only be picked up from Musina Taxi Rank and set down at Entumbane District Commercial Centre Bus Terminus in Bulawayo, Zimbabwe and that on the return journey passengers may only be picked up from Entumbane District Commercial Centre Bus Terminus in Bulawayo, Zimbabwe and that on the return journey passengers may only be picked up from Entumbane District Commercial Centre Bus Terminus in Bulawayo, Zimbabwe and that on the return journey passengers may only be picked up from Entumbane District Commercial Centre Bus Terminus in Bulawayo, Zimbabwe and set down at the Musina Taxi Rank. No intermediate passengers may be conveyed on the route.

O.P. 1035863 (2) MTHETHO AD I.N. 6103285486086 (3) Regions: Republic of South Africa/Mozambique (4) C/O LEBOMBO TAXI ASSOCIATION PO BOX 165 KOMATIPOORT 1340 (5) **New Permit** (6) 1 x 16 passenger Micro bus (7) Taxi passengers and their personal effects from Lourens Street Taxi Rank in Komatipoort, turn into Rissik Street, onto the N4 through the RSA/Mozambique Border at Lebombo/Ressano Garcia Border Post onto EN4 pass Ressano Garcia, Moamba Tollgate, Morzal Industrial Area, Matola Town, Matola Tollgate, into Massinga Taxi Rank, Mozambique Return via the same route in reverse. Subject to the condition that on the forward journey passengers will be picked up from Lourens Street Taxi Rank in Komatipoort and set down at Massinga Taxi Rank, Maputo and that on the return journey passengers will be picked up from Massinga Taxi Rank, Maputo and set down at Lourens Street Taxi Rank in Komatipoort. No intermediate passengers may be conveyed on the route.

O.P. 1035871 (2) ILIOS TRAVEL I.N. 200502665707 T/A ILIOS TRAVEL (3) Regions: Republic of South Africa -Tourism (4) 55 LOPER STREET SPARTAN KEMPTON PARK 1619 (5) New Permit (6) 1 x 55 passenger Bus (Single Deck) (7) Tourists and their personal effects from: SOUTH AFRICA-SWAZILAND Tourists and their personal effects from points within South Africa to points within Swaziland through the RSA/Swaziland border at (see list below); and/or tourists from points within Swaziland to points within South Africa through the Swaziland/RSA border at (see border post list below): South Africa/Swaziland: Mananga Border Gate Jeppe's Reef/Matsamo Josefsdal/Bulembu Oshoek/Ngwenya Waverley/Lunatsi Nerston/Sandlane Houtkop Bothashoop/Gege Onverwacht/Salitie Mahamba Emahlathini/Sicunusa Golela/Lavumisa SWAZILAND - MOZAMBIQUE Tourists and their personal effects from points within Swaziland to points within Mozambigue through the Swaziland/Mozambigue border at border post (see list below); and/or tourists and their personal effects from points within Mozambique to points within Swaziland through the Mozambique/Swaziland border at (see border post list below): Swaziland/Mozambique: Lomahasha/Namaacha Mhlumeni/Goba Fronteira MOZAMBIQUE-MALAWI Tourists and their personal effects from points within Mozambique to points within Malawi through the Mozambique/Malawi border at (see border post list below); and/or tourists and their personal effects from points within Malawi to points within Mozambique through the Malawi/Mozambique border at (see border post list below); Mozambique/Malawi: Ulongwe/Dedza Zobue/Mwanza Milange/Mulanje Mandimba/Chiponde MOZAMBIQUE-ZIMBABWE Tourists and their personal effects from points within Mozambique to points within Zimbabwe through the Mozambique/Zimbabwe border at (see border post list below); and/or tourists and their personal effects from points within Zimbabwe to points within Mozambique through the Mozambique/Zimbabwe border at: (see border post list below): Mozambique/Zimbabwe: Chicualacuala/Sango Espungabera/Mount Selinda Machipanda/Forbes-Mutare Rotanda/Cashel Cochemane/Nyamapanda Mukumbura/Mukumbura Zomba/Kanyemba SOUTH AFRICA-MOZAMBIQUE Tourists and their personal effects from points within South Africa to points within Mozambique through the RSA/Mozambigue border at (see border post list below); and/or tourists and their personal effects from points within Mozambique to points within South Africa through the Mozambique/RSA border at (see border post list below): South Africa/Mozambique: Lebombo/Ressano Garcia Kosi Bay (Tourist use only) Giriyondo (Tourist use only) Pafuri (Tourist use only) SOUTH AFRICA-ZIMBABWE Tourists and their personal effects from points within South Africa to points within Zimbabwe through the RSA/Zimbabwe border at (see border post list below); and/or tourists and their personal effects from points within Zimbabwe to points within South Africa through the Zimbabwe/RSA border at (see border post list below): South Africa/Zimbabwe Beit Bridge/Beit Bridge ZIMBABWE-ZAMBIA Tourists and their personal effects from points within Zimbabwe to points within Zambia through the Zimbabwe/Zambia border at (see border post list below); and/or tourists and their personal effects from points within Zambia to points within Zimbabwe through the Zambia/Zimbabwe border at (see border post list below): Zimbabwe/Zambia Victoria Falls/Livingstone Kariba Chirundu ZAMBIA-MALAWI Tourists and their personal effects from points within Zambia to points within Malawi through the Zambia/Malawi border at (see border post list below); and/or tourists and their personal effects from points within Malawi to points within Zambia through the Malawi/Zambia border at (see border post list below): Zambia/Malawi Chipata/Mchinji Chitipa/Nyika Plateau ZIMBABWE-BOTSWANA Tourists and their personal effects from points within Zimbabwe to points within Botswana through the Zimbabwe/Botswana border at (see border post list below); and/or tourists and their personal effects from points within Botswana to points within Zimbabwe through the Botswana/Zimbabwe border at (see border post list below): Zimbabwe/Botswana: Kazungula/Kazungula Road Pandamatenga Plumtree/Ramokawebana SOUTH AFRICA-BOTSWANA Tourists and their personal effects from points within South Africa to points within Botswana through the RSA/Botswana border at (see border post list below); and/or tourists and their personal effects from points within Botswana to points within South Africa through the Botswana/RSA border at (see border post list below): South Africa/Botswana: Boshoek Bray Derdepoort/Sikwane Gemsbok Groblersbrug/Martin's Drift Kopfontein/Tlokweng Makgobistad McCarthysrust Middelputs Makopong Platjan/Baine's Drift Pontdrift/Mashatu Ramatlabama Skilpadshek/Pioneer Gate Stockpoort/Parr's Halt Swartkoppiesfontein/Ramotswa Zanzibar BOTSWANA-ZAMBIA Tourists and their personal effects from points within Botswana to points within Zambia through the Botswana/Zambia border at (see border post list below); and/or tourists and their personal effects from points within Zambia to points within Botswana through the Zambia/Botswana border at (see border post list below): Botswana/ Zambia: Kazungula Ferry/Kazungula Ferry BOTSWANA-NAMIBIA Tourists and their personal effects from points within Botswana to points within Namibia through the Botswana/Namibia border at (see border post list below); and/or tourists and their personal effects from points within Namibia to points within Botswana through the Namibia/Botswana border at (see border post list below): Botswana/Namibia: Ngoma Bridge/Ngoma Shakawe/Muhembo Buitepos/Mamuno NAMIBIA-ZAMBIA Tourists and their personal effects from points within Namibia to points within Zambia through the Namibia/Zambia border at (see border post list below); and/or tourists and their personal effects from points within Zambia to points within Namibia through the Zambia/Namibia border at (see border post list below): Namibia/Zambia: Katima Mulilo/Sesheke SOUTH AFRICA-NAMIBIA Tourists and their personal effects from points within South Africa to points within Namibia through the RSA/Namibia border at: (see border post list below); and/or tourists and their personal effects from points within Namibia to points within South Africa through the Namibia/RSA border at (see border post list below): South Africa/Namibia: Klein Menasse/Rietfontein Nakop/Ariamsvlei Noenieput Onseepkans/Velloorsdrift Vioolsdrift/Noordoewer Mata-Mata (Tourist use only) Welverdiend Sendelingsdrif (Tourist use only SOUTH AFRICA-LESOTHO Tourists and their personal effects from points within South Africa to points within Lesotho through the RSA/Lesotho border at: (see border post list below); and/or tourists and their personal effects from points within Lesotho to points within South Africa through the Lesotho/RSA border at (see border post list below): South Africa/Lesotho: Caledonspoort Ficksburg Bridge/Maputsoe Makhaleen Bridge Maseru Bridge Monantsa's Pass Ongeluksnek Peka Bridge Qacha's Nek Ramatseliso's Gate Sani Pass Sepapu's Gate Bushman's Nek/Nkonkoana Tele Bridge Van Rooyen's Gate/Mafeteng General Conditions: Any tour conducted in terms of this permit and route description must start and/or end within the Republic of South Africa.

O.P. 1035890 (2) ILIOS TRAVEL I.N. 200502665707 T/A ILIOS TRAVEL (3) Regions: Republic of South Africa -Tourism (4) 55 LOPER STREET SPARTAN KEMPTON PARK 1619 (5) New Permit (6) 1 x 10 passenger Micro bus (7) Tourists and their personal effects from: SOUTH AFRICA-SWAZILAND Tourists and their personal effects from points within South Africa to points within Swaziland through the RSA/Swaziland border at (see list below); and/or tourists from points within Swaziland to points within South Africa through the Swaziland/RSA border at (see border post list below): South Africa/Swaziland: Mananga Border Gate Jeppe's Reef/Matsamo Josefsdal/Bulembu Oshoek/Ngwenya Waverley/Lunatsi Nerston/Sandlane Houtkop Bothashoop/Gege Onverwacht/Salitje Mahamba Emahlathini/Sicunusa Golela/Lavumisa SWAZILAND - MOZAMBIQUE Tourists and their personal effects from points within Swaziland to points within Mozambique through the Swaziland/Mozambique border at border post (see list below); and/or tourists and their personal effects from points within Mozambigue to points within Swaziland through the Mozambique/Swaziland border at (see border post list below): Swaziland/Mozambique: Lomahasha/Namaacha Mhlumeni/Goba Fronteira MOZAMBIQUE-MALAWI Tourists and their personal effects from points within Mozambigue to points within Malawi through the Mozambigue/Malawi border at (see border post list below); and/or tourists and their personal effects from points within Malawi to points within Mozambique through the Malawi/Mozambique border at (see border post list below); Mozambique/Malawi: Ulongwe/Dedza Zobue/Mwanza Milange/Mulanje Mandimba/Chiponde MOZAMBIQUE-ZIMBABWE Tourists and their personal effects from points within Mozambigue to points within Zimbabwe through the Mozambigue/Zimbabwe border at (see border post list below); and/or tourists and their personal effects from points within Zimbabwe to points within Mozambigue through the Mozambique/Zimbabwe border at: (see border post list below): Mozambique/Zimbabwe: Chicualacuala/Sango Espungabera/Mount Selinda Machipanda/Forbes-Mutare Rotanda/Cashel Cochemane/Nyamapanda Mukumbura/Mukumbura Zomba/Kanyemba SOUTH AFRICA-MOZAMBIQUE Tourists and their personal effects from points within South Africa to points within Mozambique through the RSA/Mozambique border at (see border post list below); and/or tourists and their personal effects from points within Mozambique to points within South Africa through the Mozambique/RSA border at (see border post list below): South Africa/Mozambique: Lebombo/Ressano Garcia Kosi Bay (Tourist use only) Giriyondo (Tourist use only) Pafuri (Tourist use only) SOUTH AFRICA-ZIMBABWE Tourists and their personal effects from points within South Africa to points within Zimbabwe

through the RSA/Zimbabwe border at (see border post list below); and/or tourists and their personal effects from points within Zimbabwe to points within South Africa through the Zimbabwe/RSA border at (see border post list below): South Africa/Zimbabwe Beit Bridge/Beit Bridge ZIMBABWE-ZAMBIA Tourists and their personal effects from points within Zimbabwe to points within Zambia through the Zimbabwe/Zambia border at (see border post list below); and/or tourists and their personal effects from points within Zambia to points within Zimbabwe through the Zambia/Zimbabwe border at (see border post list below): Zimbabwe/Zambia Victoria Falls/Livingstone Kariba Chirundu ZAMBIA-MALAWI Tourists and their personal effects from points within Zambia to points within Malawi through the Zambia/Malawi border at (see border post list below); and/or tourists and their personal effects from points within Malawi to points within Zambia through the Malawi/Zambia border at (see border post list below): Zambia/Malawi Chipata/Mchinji Chitipa/Nyika Plateau ZIMBABWE-BOTSWANA Tourists and their personal effects from points within Zimbabwe to points within Botswana through the Zimbabwe/Botswana border at (see border post list below); and/or tourists and their personal effects from points within Botswana to points within Zimbabwe through the Botswana/Zimbabwe border at (see border post list below): Zimbabwe/Botswana: Kazungula/Kazungula Road Pandamatenga Plumtree/Ramokawebana SOUTH AFRICA-BOTSWANA Tourists and their personal effects from points within South Africa to points within Botswana through the RSA/Botswana border at (see border post list below); and/or tourists and their personal effects from points within Botswana to points within South Africa through the Botswana/RSA border at (see border post list below): South Africa/Botswana: Boshoek Bray Derdepoort/Sikwane Gemsbok Groblersbrug/Martin's Drift Kopfontein/Tlokweng Makgobistad McCarthysrust Middelputs Makopong Platjan/Baine's Drift Pontdrift/Mashatu Ramatlabama Skilpadshek/Pioneer Gate Stockpoort/Parr's Halt Swartkoppiesfontein/Ramotswa Zanzibar BOTSWANA-ZAMBIA Tourists and their personal effects from points within Botswana to points within Zambia through the Botswana/Zambia border at (see border post list below); and/or tourists and their personal effects from points within Zambia to points within Botswana through the Zambia/Botswana border at (see border post list below): Botswana/ Zambia: Kazungula Ferry/Kazungula Ferry BOTSWANA-NAMIBIA Tourists and their personal effects from points within Botswana to points within Namibia through the Botswana/Namibia border at (see border post list below); and/or tourists and their personal effects from points within Namibia to points within Botswana through the Namibia/Botswana border at (see border post list below): Botswana/Namibia: Ngoma Bridge/Ngoma Shakawe/Muhembo Buitepos/Mamuno NAMIBIA-ZAMBIA Tourists and their personal effects from points within Namibia to points within Zambia through the Namibia/Zambia border at (see border post list below); and/or tourists and their personal effects from points within Zambia to points within Namibia through the Zambia/Namibia border at (see border post list below): Namibia/Zambia: Katima Mulilo/Sesheke SOUTH AFRICA-NAMIBIA Tourists and their personal effects from points within South Africa to points within Namibia through the RSA/Namibia border at: (see border post list below); and/or tourists and their personal effects from points within Namibia to points within South Africa through the Namibia/RSA border at (see border post list below): South Africa/Namibia: Klein Menasse/Rietfontein Nakop/Ariamsvlei Noenieput Onseepkans/Velloorsdrift Vioolsdrift/Noordoewer Mata-Mata (Tourist use only) Welverdiend Sendelingsdrif (Tourist use only SOUTH AFRICA-LESOTHO Tourists and their personal effects from points within South Africa to points within Lesotho through the RSA/Lesotho border at: (see border post list below); and/or tourists and their personal effects from points within Lesotho to points within South Africa through the Lesotho/RSA border at (see border post list below): South Africa/Lesotho: Caledonspoort Ficksburg Bridge/Maputsoe Makhaleen Bridge Maseru Bridge Monantsa's Pass Ongeluksnek Peka Bridge Qacha's Nek Ramatseliso's Gate Sani Pass Sepapu's Gate Bushman's Nek/Nkonkoana Tele Bridge Van Rooyen's Gate/Mafeteng General Conditions: Any tour conducted in terms of this permit and route description must start and/or end within the Republic of South Africa.

O.P. 1035891 (2) ILIOS TRAVEL I.N. 200502665707 T/A ILIOS TRAVEL (3) Regions: Republic of South Africa -Tourism (4) 55 LOPER STREET SPARTAN KEMPTON PARK 1619 (5) **New Permit** (6) 1 x 55 passenger Bus (Single Deck) (7) Tourists and their personal effects from: SOUTH AFRICA-SWAZILAND Tourists and their personal effects from points within South Africa to points within Swaziland through the RSA/Swaziland border at (see list below); and/or tourists from points within Swaziland to points within South Africa through the Swaziland/RSA border at (see border post list below): South Africa/Swaziland: Mananga Border Gate Jeppe's Reef/Matsamo Josefsdal/Bulembu Oshoek/Ngwenya Waverley/Lunatsi Nerston/Sandlane Houtkop Bothashoop/Gege Onverwacht/Salitje Mahamba Emahlathini/Sicunusa Golela/Lavumisa SWAZILAND - MOZAMBIQUE Tourists and their personal effects from points within Swaziland to points within Mozambique through the Swaziland/Mozambique border at border post (see list below); and/or tourists and their personal effects from points within Swaziland to points within Mozambique through the Swaziland/Mozambique points within Swaziland through the Mozambique/Swaziland border at (see border post list below): Swaziland/Mozambique: Lomahasha/Namaacha Mhlumeni/Goba Fronteira MOZAMBIQUE-MALAWI Tourists and their personal effects from points within Mozambique to points within Malawi through the Mozambique/Malawi border at (see border post list below); and/or tourists and their personal effects from points within Malawi to points within Mozambique through the Malawi/Mozambique border at (see border post list below); Mozambique/Malawi: Ulongwe/Dedza Zobue/Mwanza Milange/Mulanje Mandimba/Chiponde MOZAMBIQUE-ZIMBABWE Tourists and their personal effects from points within Mozambique to points within Zimbabwe through the Mozambique/Zimbabwe border at (see border post list below); and/or tourists and their personal effects from points within Zimbabwe to points within Mozambique through the Mozambique/Zimbabwe border at: (see border post list below): Mozambigue/Zimbabwe: Chicualacuala/Sango Espungabera/Mount Selinda Machipanda/Forbes-Mutare Rotanda/Cashel Cochemane/Nyamapanda Mukumbura/Mukumbura Zomba/Kanyemba SOUTH AFRICA-MOZAMBIQUE Tourists and their personal effects from points within South Africa to points within Mozambigue through the RSA/Mozambigue border at (see border post list below); and/or tourists and their personal effects from points within Mozambigue to points within South Africa through the Mozambigue/RSA border at (see border post list below): South Africa/Mozambique: Lebombo/Ressano Garcia Kosi Bay (Tourist use only) Giriyondo (Tourist use only) Pafuri (Tourist use only) SOUTH AFRICA-ZIMBABWE Tourists and their personal effects from points within South Africa to points within Zimbabwe through the RSA/Zimbabwe border at (see border post list below); and/or tourists and their personal effects from points within Zimbabwe to points within South Africa through the Zimbabwe/RSA border at (see border post list below): South Africa/Zimbabwe Beit Bridge/Beit Bridge ZIMBABWE-ZAMBIA Tourists and their personal effects from points within Zimbabwe to points within Zambia through the Zimbabwe/Zambia border at (see border post list below); and/or tourists and their personal effects from points within Zambia to points within Zimbabwe through the Zambia/Zimbabwe border at (see border post list below): Zimbabwe/Zambia Victoria Falls/Livingstone Kariba Chirundu ZAMBIA-MALAWI Tourists and their personal effects from points within Zambia to points within Malawi through the Zambia/Malawi border at (see border post list below); and/or tourists and their personal effects from points within Malawi to points within Zambia through the Malawi/Zambia border at (see border post list below): Zambia/Malawi Chipata/Mchinji Chitipa/Nyika Plateau ZIMBABWE-BOTSWANA Tourists and their personal effects from points within Zimbabwe to points within Botswana through the Zimbabwe/Botswana border at (see border post list below); and/or tourists and their personal effects from points within Botswana to points within Zimbabwe through the Botswana/Zimbabwe border at (see border post list below): Zimbabwe/Botswana: Kazungula/Kazungula Road Pandamatenga Plumtree/Ramokawebana SOUTH AFRICA-BOTSWANA Tourists and their personal effects from points within South Africa to points within Botswana through the RSA/Botswana border at (see border post list below); and/or tourists and their personal effects from points within Botswana to points within South Africa through the Botswana/RSA border at (see border post list below): South Africa/Botswana: Boshoek Bray Derdepoort/Sikwane Gemsbok Groblersbrug/Martin's Drift Kopfontein/Tlokweng Makgobistad McCarthysrust Middelputs Makopong Platjan/Baine's Drift Pontdrift/Mashatu Ramatlabama Skilpadshek/Pioneer Gate Stockpoort/Parr's Halt Swartkoppiesfontein/Ramotswa Zanzibar BOTSWANA-ZAMBIA Tourists and their personal effects from points within Botswana to points within Zambia through the Botswana/Zambia border at (see border post list below); and/or tourists and their personal effects from points within Zambia to points within Botswana through the Zambia/Botswana border at (see border post list below): Botswana/ Zambia: Kazungula Ferry/Kazungula Ferry BOTSWANA-NAMIBIA Tourists and their personal effects from points within Botswana to points within Namibia through the Botswana/Namibia border at (see border post list below); and/or tourists and their personal effects from points within Namibia to points within Botswana through the Namibia/Botswana border at (see border post list below): Botswana/Namibia: Ngoma Bridge/Ngoma Shakawe/Muhembo Buitepos/Mamuno NAMIBIA-ZAMBIA Tourists and their personal effects from points within Namibia to points within Zambia through the Namibia/Zambia border at (see border post list below); and/or tourists and their personal effects from points within Zambia to points within Namibia through the Zambia/Namibia border at (see border post list below): Namibia/Zambia: Katima Mulilo/Sesheke SOUTH AFRICA-NAMIBIA Tourists and their personal effects from points within South Africa to points within Namibia through the RSA/Namibia border at: (see border post list below); and/or tourists and their personal effects from points within Namibia to points within South Africa through the Namibia/RSA border at (see border post list below): South Africa/Namibia: Klein Menasse/Rietfontein Nakop/Ariamsvlei Noenieput Onseepkans/Velloorsdrift Vioolsdrift/Noordoewer Mata-Mata (Tourist use only) Welverdiend Sendelingsdrif (Tourist use only SOUTH AFRICA-LESOTHO Tourists and their personal effects from points within South Africa to points within Lesotho through the RSA/Lesotho border at: (see

border post list below); and/or tourists and their personal effects from points within Lesotho to points within South Africa through the Lesotho/RSA border at (see border post list below): South Africa/Lesotho: Caledonspoort Ficksburg Bridge/Maputsoe Makhaleen Bridge Maseru Bridge Monantsa's Pass Ongeluksnek Peka Bridge Qacha's Nek Ramatseliso's Gate Sani Pass Sepapu's Gate Bushman's Nek/Nkonkoana Tele Bridge Van Rooyen's Gate/Mafeteng General Conditions: Any tour conducted in terms of this permit and route description must start and/or end within the Republic of South Africa.

O.P. 1036015 (2) SHUMBA LE I.N. 6806096092089 (3) Regions: Republic of South Africa/Zimbabwe (4) P O BIOX 1785 KAOBOKWENI WHITE RIVER 1245 (5) **New Permit** (6) 1 x 17 passenger Midi-Bus (7) Organised group of Zion Apostolic Church and their personal effects to attend conferences from 1091 Kaboweni in Nelspruit through the RSA/Zimbabwe border at Beit Bridge border post to various points within Zimbabwe. Return via the same route in reverse.

O.P. 1036287 (2) ACTION GALORE SERVICES TRADING CC I.N. 201411347607 (3) Regions: Republic of South Africa/Mozambique (4) PO BOX 164 KLIPTOWN 1812 (5) **New Permit** (6) 1 x 70 passenger Bus (Double Deck) (7) Passengers on a particular bus route and their personal effects from Fleet Africa Cross Border Bus Rank in Johannesburg, turn left into Main Road, right into West Street, left into Village Road, right onto M2, M2 onto N12, N12 onto N4, pass Middleburg, Belfast, Mpumalanga, Nelspruit, Malelane and Komatipoort to the RSA/Mozambique border at Lebombo/Ressano Garcia border post pass Matola onto EN4 to Baisha, 25 De Septembro Avenue in Maputo, Mozambique. Return via the same route in reverse. Subject to the condition that on the forward journey passengers may be picked up from Fleet Africa Cross Border Bus Rank in Johannesburg and set down at Baisha 25 De Septembro Avenue in Maputo, Mozambique and that on the return journey passengers may be picked up from Baisha 25 De Septembro Avenue in Maputo, Mozambique and that on the return journey passengers may be picked up from Baisha 25 De Septembro Avenue in Maputo, Mozambique and set down at Fleet Africa Cross Border Bus Rank in Johannesburg. No intermediate passengers may be conveyed on the route. Time table : 303/Action Galore Mozambique (8) Time Table Details: Forward Time Table Details

1.				
С	ategory Time Dist(km) Place	Description	
C	15:00 0	Johannesburg	Fleet Africa (Cross Border Bus Rank)	
A	16:00 0	Middleburg	Shell Utra (Refueling)	
C	16:30 0	Middleburg	Shell Utra	
A	19:00 0	Komatipoort	Lebombo Border Post	
C	19:30 0	Komatipoort	Border post	
A	20:30 0	Lebombo	Ressano Garcia Border post	
C	21:00 0	Lebombo	Border post	
A	22:00 0	Maputo	25 De Septembro Bus Rank	
Return Time Table Details				
Category Time Dist(km) Place) Place	Description	
C	13:00 0	Maputo	25 De Setembro Bus Rank	
A	14:00 0	Lebombo	Ressano Garcia Border Post	
C	14:30 0	Lebombo	Border post	
A	15:00 0	Komatipoort	Lembombo Border post	
C	15:30 0	Komatipoort	Border post	
A	17:30 0	Middleburg	Ultra Shell (Refueling)	
C	18:30 0	Middleburg	Ultra Shell	
A	20:30 0	Johannesburg	Fleet Africa Cross Border Bus Rank	

O.P. 1036418 (2) ZAF TRAVEL AND TOURISM CC I.N. 200920745823 (3) Regions: Republic of South Africa -Tourism (4) 14 ANGLEWOOD CLOSE WOODVIEW PHOENIX 4092 (5) **New Permit** (6) 1 x 19 passenger Bus (Double Deck) (7) Tourists and their personal effects from: SOUTH AFRICA-SWAZILAND Tourists and their personal effects from points within South Africa to points within Swaziland through the RSA/Swaziland border at (see list below); and/or tourists from points within Swaziland to points within South Africa through the Swaziland/RSA border at (see border post list below): South Africa/Swaziland: Mananga Border Gate/Mananga Border Gate Jeppe's Reef/Matsamo Josefsdal/Bulembu Oshoek/Ngwenya Waverley/Lunatsi Nerston/Sandlane Houtkop Bothashoop/Gege Onverwacht/Salitje Mahamba/Mahamba Emahlathini/Sicunusa Golela/Lavumisa SWAZILAND - MOZAMBIQUE Tourists and their personal effects from points within Swaziland to points within Mozambigue through the Swaziland/Mozambigue border at border post (see list below); and/or tourists and their personal effects from points within Mozambique to points within Swaziland through the Mozambique/Swaziland border at (see border post list below): Swaziland/Mozambigue: Lomahasha/Namaacha Mhlumeni/Goba Fronteira MOZAMBIQUE-MALAWI Tourists and their personal effects from points within Mozambique to points within Malawi through the Mozambique/Malawi border at (see border post list below); and/or tourists and their personal effects from points within Malawi to points within Mozambique through the Malawi/Mozambique border at (see border post list below); Mozambique/Malawi: Ulongwe/Dedza Zobue/Mwanza Milange/Mulanje Mandimba/Chiponde MOZAMBIQUE-ZIMBABWE Tourists and their personal effects from points within Mozambigue to points within Zimbabwe through the Mozambique/Zimbabwe border at (see border post list below); and/or tourists and their personal effects from points within Zimbabwe to points within Mozambique through the Mozambique/Zimbabwe border at (see border post list below): Mozambigue/Zimbabwe Chicualacuala/Sango Espungabera/Mount Selinda Machipanda/Forbes-Mutare Rotanda/Cashel Cochemane/Nvamapanda Mukumbura/Mukumbura Zomba/Kanyemba SOUTH AFRICA-MOZAMBIQUE Tourists and their personal effects from points within South Africa to points within Mozambique through the RSA/Mozambique border at (see border post list below); and/or tourists and their personal effects from points within Mozambique to points within South Africa through the Mozambique/RSA border at (see border post list below): South Africa/Mozambique Lebombo/Ressano Garcia Kosi Bay (Tourist use only) Giriyondo (Tourist use only) Pafuri (Tourist use only) SOUTH AFRICA-ZIMBABWE Tourists and their personal effects from points within South Africa to points within Zimbabwe through the RSA/Zimbabwe border at (see border post list below); and/or tourists and their personal effects from points within Zimbabwe to points within South Africa through the Zimbabwe/RSA border at (see border post list below): South Africa/Zimbabwe Beit Bridge/Beit Bridge ZIMBABWE-ZAMBIA Tourists and their personal effects from points within Zimbabwe to points within Zambia through the Zimbabwe/Zambia border at (see border post list below); and/or tourists and their personal effects from points within Zambia to points within Zimbabwe through the Zambia/Zimbabwe border at (see border post list below): Zimbabwe/Zambia Victoria Falls/Livingstone Kariba/Kariba Chirundu/Chirundu ZAMBIA-MALAWI Tourists and their personal effects from points within Zambia to points within Malawi through the Zambia/Malawi border at (see border post list below); and/or tourists and their personal effects from points within Malawi to points within Zambia through the Malawi/Zambia border at (see border post list below): Zambia/Malawi Chipata/Mchinji Chitipa;/Nyika Plateau ZIMBABWE-BOTSWANA Tourists and their personal effects from points within Zimbabwe to points within Botswana through the Zimbabwe/Botswana border at (see border post list below); and/or tourists and their personal effects from points within Botswana to points within Zimbabwe through the Botswana/ Zimbabwe border at (see border post list below): Zimbabwe/Botswana: Kazungula/Kazungula Road Pandamatenga/Pandamatenga Plumtree/Ramokawebana SOUTH AFRICA-BOTSWANA Tourists and their personal effects from points within South Africa to points within Botswana through the RSA/Botswana border at (see border post list below); and/or tourists and their personal effects from points within Botswana to points within South Africa through the Botswana/RSA border at (see border post list below): South Africa/Botswana: Boshoek Bray Derdepoort/Sikwane Gemsbok Groblersbrug/Martin's Drift Kopfontein/Tlokweng Makgobistad McCarthysrust Middelputs Makopong Platjan/Baine's Drift Pontdrift/Mashatu Ramatlabama/Ramatlabama Skilpadshek/Pioneer Gate Stockpoort/Parr's Halt Swartkoppiesfontein/Ramotswa Zanzibar BOTSWANA-ZAMBIA Tourists and their personal effects from points within Botswana to points within Zambia through the Botswana/Zambia border at (see border post list below); and/or tourists and their personal effects from points within Zambia to points within Botswana through the Botswana/Zambia border at (see border post list below): Botswana/Zambia: Kazungula Ferry/Kazungula Ferry BOTSWANA-NAMIBIA Tourists and their personal effects from points within Botswana to points within Namibia through the Botswana/Namibia border at (see border post list below); and/or tourists and their personal effects from points within Namibia to points within Botswana through the Namibia/Botswana border at (see border post list below): Botswana/Namibia: Ngoma Bridge/Ngoma Shakawe/Muhembo Buitepos/Mamuno NAMIBIA-ZAMBIA Tourists and their personal effects from points within Namibia to points within Zambia through the Namibia/Zambia border at (see border post list below); and/or tourists and their personal effects from points within Zambia to points within Namibia through the Zambia/Namibia border at (see border post list below): Namibia/Zambia: Katima Mulilo/Sesheke SOUTH AFRICA-NAMIBIA Tourists and their personal effects from points

within South Africa to points within Namibia through the RSA/Namibia border at (see border post list below); and/or tourists and their personal effects from points within Namibia to points within South Africa through the Namibia/RSA border at (see border post list below): South Africa/Namibia Klein Menasse/Rietfontein Nakop/Ariamsvlei Noenieput Onseepkans/Velloorsdrift Vioolsdrift/Noordoewer Mata-Mata (Tourist use only)/Welverdiend Sendelingsdrif (Tourist use only)/Sendelingsdrif SOUTH AFRICA-LESOTHO Tourists and their personal effects from points within South Africa to points within Lesotho through the RSA/Lesotho border at (see border post list below); and/or Tourists and their personal effects from points within Lesotho to points within South Africa through the Lesotho/RSA border at (see border post list below): South Africa/Lesotho: Caledonspoort/Caledonspoort Ficksburg Bridge/Maputsoe Makhaleen Bridge/Makhaleen Bridge Maseru Bridge/Maseru Bridge Monantsa's Pass/Monantsa's Pass Ongeluksnek/Ongeluksnek Peka Bridge/Peka Bridge Qacha's Nek/Qacha's Nek Ramatseliso's Gate/Ramatseliso's Gate Sani Pass Sepapu's Gate/Sepapu's Gate Bushman's Nek/Nkonkoana Tele Bridge/Tele Bridge Van Rooyen's Gate/Mafeteng General Conditions: Any tour conducted in terms of this permit and route description must start and/or end within the Republic of South Africa.

O.P. 1036431 (2) NGOMANE S M I.N. 7302125772080 (3) Regions: Republic of South Africa - Tourism (4) OPDRAEND ROAD SIYTHUTHUKA FARM MALELANE 1320 (5) New Permit (6) 1 x 9 passenger Panel wagon (7) Tourists and their personal effects from: SOUTH AFRICA-SWAZILAND Tourists and their personal effects from points within South Africa to points within Swaziland through the RSA/Swaziland border at (see list below); and/or tourists from points within Swaziland to points within South Africa through the Swaziland/RSA border at (see border post list below): South Africa/Swaziland: Mananga Border Gate/Mananga Border Gate Jeppe's Reef/Matsamo Josefsdal/Bulembu Oshoek/Ngwenya Waverley/Lunatsi Nerston/Sandlane Houtkop Bothashoop/Gege Onverwacht/Salitje Mahamba /Mahamba Emahlathini/Sicunusa Golela/Lavumisa SWAZILAND - MOZAMBIQUE Tourists and their personal effects from points within Swaziland to points within Mozambique through the Swaziland/Mozambique border at border post (see list below); and/or tourists and their personal effects from points within Mozambique to points within Swaziland through the Mozambique/Swaziland border at (see border post list below): Swaziland/Mozambique: Lomahasha/Namaacha Mhlumeni/Goba Fronteira MOZAMBIQUE-MALAWI Tourists and their personal effects from points within Mozambique to points within Malawi through the Mozambique/Malawi border at (see border post list below); and/or tourists and their personal effects from points within Malawi to points within Mozambique through the Malawi/Mozambique border at (see border post list below); Mozambique/Malawi: Ulongwe/Dedza Zobue/Mwanza Milange/Mulanje Mandimba/Chiponde MOZAMBIQUE-ZIMBABWE Tourists and their personal effects from points within Mozambique to points within Zimbabwe through the Mozambigue/Zimbabwe border at (see border post list below); and/or tourists and their personal effects from points within Zimbabwe to points within Mozambique through the Mozambique/Zimbabwe border at (see border post list below): Mozambique/Zimbabwe Chicualacuala/Sango Espungabera/Mount Selinda Machipanda/Forbes-Mutare Rotanda/Cashel Cochemane/Nyamapanda Mukumbura/Mukumbura Zomba/Kanyemba SOUTH AFRICA-MOZAMBIQUE Tourists and their personal effects from points within South Africa to points within Mozambigue through the RSA/Mozambique border at (see border post list below); and/or tourists and their personal effects from points within Mozambique to points within South Africa through the Mozambique/RSA border at (see border post list below): South Africa/Mozambique Lebombo /Ressano Garcia Kosi Bay (Tourist use only) Giriyondo (Tourist use only) Pafuri (Tourist use only) SOUTH AFRICA-ZIMBABWE Tourists and their personal effects from points within South Africa to points within Zimbabwe through the RSA/Zimbabwe border at (see border post list below); and/or tourists and their personal effects from points within Zimbabwe to points within South Africa through the Zimbabwe/RSA border at (see border post list below): South Africa/Zimbabwe Beit Bridge/Beit Bridge ZIMBABWE-ZAMBIA Tourists and their personal effects from points within Zimbabwe to points within Zambia through the Zimbabwe/Zambia border at (see border post list below); and/or tourists and their personal effects from points within Zambia to points within Zimbabwe through the Zambia/Zimbabwe border at (see border post list below): Zimbabwe/Zambia Victoria Falls/Livingstone Kariba/Kariba Chirundu/Chirundu ZAMBIA-MALAWI Tourists and their personal effects from points within Zambia to points within Malawi through the Zambia/Malawi border at (see border post list below); and/or tourists and their personal effects from points within Malawi to points within Zambia through the Malawi/Zambia border at (see border post list below): Zambia/Malawi Chipata/Mchinji Chitipa;/Nyika Plateau ZIMBABWE-BOTSWANA Tourists and their personal effects from points within Zimbabwe to points within Botswana through the Zimbabwe/Botswana border at (see border post list below); and/or tourists and their personal effects from points within Botswana to points within Zimbabwe through the Botswana/ Zimbabwe border at (see border

below): Zimbabwe/Botswana: Kazungula/Kazungula Road Pandamatenga/Pandamatenga post list Plumtree/Ramokawebana SOUTH AFRICA-BOTSWANA Tourists and their personal effects from points within South Africa to points within Botswana through the RSA/Botswana border at (see border post list below); and/or tourists and their personal effects from points within Botswana to points within South Africa through the Botswana/RSA border at (see border post list below): South Africa/Botswana: Boshoek Bray Derdepoort/Sikwane Gemsbok Groblersbrug/Martin's Drift Kopfontein/Tlokweng Makgobistad McCarthysrust Middelputs Makopong Platjan/Baine's Drift Pontdrift/Mashatu Ramatlabama/Ramatlabama Skilpadshek/Pioneer Gate Stockpoort/Parr's Halt Swartkoppiesfontein/Ramotswa Zanzibar BOTSWANA-ZAMBIA Tourists and their personal effects from points within Botswana to points within Zambia through the Botswana/Zambia border at (see border post list below); and/or tourists and their personal effects from points within Zambia to points within Botswana through the Botswana/Zambia border at (see border post list below): Botswana/Zambia: Kazungula Ferry/Kazungula Ferry BOTSWANA-NAMIBIA Tourists and their personal effects from points within Botswana to points within Namibia through the Botswana/Namibia border at (see border post list below); and/or tourists and their personal effects from points within Namibia to points within Botswana through the Namibia/Botswana border at (see border post list below): Botswana/Namibia: Ngoma Bridge/Ngoma Shakawe/Muhembo Buitepos/Mamuno NAMIBIA-ZAMBIA Tourists and their personal effects from points within Namibia to points within Zambia through the Namibia/Zambia border at (see border post list below); and/or tourists and their personal effects from points within Zambia to points within Namibia through the Zambia/Namibia border at (see border post list below): Namibia/Zambia: Katima Mulilo/Sesheke SOUTH AFRICA-NAMIBIA Tourists and their personal effects from points within South Africa to points within Namibia through the RSA/Namibia border at (see border post list below); and/or tourists and their personal effects from points within Namibia to points within South Africa through the Namibia/RSA border at (see border post list below): South Africa/Namibia Klein Menasse/Rietfontein Nakop/Ariamsvlei Noenieput Onseepkans/Velloorsdrift Vioolsdrift/Noordoewer Mata-Mata (Tourist use only)/Welverdiend Sendelingsdrif (Tourist use only)/Sendelingsdrif SOUTH AFRICA-LESOTHO Tourists and their personal effects from points within South Africa to points within Lesotho through the RSA/Lesotho border at (see border post list below); and/or Tourists and their personal effects from points within Lesotho to points within South Africa through the Lesotho/RSA border at (see border post list below): South Africa/Lesotho: Caledonspoort/Caledonspoort Ficksburg Bridge/Maputsoe Makhaleen Bridge/Makhaleen Bridge Maseru Bridge/Maseru Bridge Monantsa's Pass/Monantsa's Pass Ongeluksnek/Ongeluksnek Peka Bridge/Peka Bridge Qacha's Nek/Qacha's Nek Ramatseliso's Gate/Ramatseliso's Gate Sani Pass Sepapu's Gate/Sepapu's Gate Bushman's Nek/Nkonkoana Tele Bridge/Tele Bridge Van Rooyen's Gate/Mafeteng General Conditions: Any tour conducted in terms of this permit and route description must start and/or end within the Republic of South Africa.

O.P. 1036495 (2) UQUEIO CT I.N. 8201017833084 (3) Regions: Republic of South Africa/Mozambique (4) C/O SOUTH AFRICAN MOZAMBIQUE TRANSPORT ASSOCIATIO P O BOX 387 WINTERVELDT 0198 (5) **New Permit** (6) 2 x 23 passenger Midi-Bus (7) Taxi Passengers and their personal effects from Kopanong Taxi Rank, Rosslyn, into Kopanong Street, onto the M38, into Hebron Road, onto Mabopane High way, pass Pretoria, onto the N4 pass Witbank, Nelspruit, Malelane and Komatipoort to the RSA/Mozambique Border at Lebombo/Ressano Garcia Border Post pass Maputo, Manhica, Xai-Xai, Maxixe, Massinga, Mapinhane, Pambara, Mambone, pass Save River Bridge to Muxungue Taxi Rank and return via the same route in reverse. Subject to the condition that on the forward journey passengers will be picked up from Kopanong Taxi Rank, Rosslyn and set down at Muxungue Taxi Rank in Mozambique and that on the return journey passengers will be picked up from Muxungue Taxi Rank in Mozambique and set down at Kopanong Taxi Rank, Rosslyn. No intermediate passengers may be conveyed on the route.

O.P. 1036640 (2) DUBE T I.N. 6910285942185 (3) Regions: Republic of South Africa/Zimbabwe (4) C/O BOKSBURG CROSS BORDER TAXI ASSOCIATION KIMAX BUILDING 69 MARKET STREET 1ST FLOOR 2 BOKSBURG 1460 (5) **New Permit** (6) 2 x 16 passenger Micro bus (7) Taxi passengers and their personal effects from East Rand Mall Taxi Rank in Boksburg Into R21, onto N1 pass Pretoria, Hammanskraal Modimolle, Mookgophong and Polokwane to the RSA/Zimbabwe Border at Beit Bridge Border Post, onto the A6, pass West Nicholson, Gwanda, and Esigodini to Bulawayo Taxi Rank. Return via the same route. Subject to the condition that on the forward journey passengers will only be picked up from East Rand Mall Taxi Rank in Boksburg and set down

at Bulawayo Taxi Rank and that on the return journey passengers will only be picked up from Bulawayo Taxi Rank and set down at East Rand Mall Taxi Rank in Boksburg. No intermediate passengers may be conveyed on route.

O.P. 1036845 (2) MAKAMU JN I.N. 6410240923081 (3) Regions: Republic of South Africa/Zimbabwe (4) C/O EMALAHLENI CROSS BORDER TRANSPORT ORGANISATION P O BOX 5131 EMALAHLENI 1039 (5) **New Permit** (6) 1 x 16 passenger Micro bus (7) Taxi passengers and their personal effects from Emalahleni Taxi Rank into N4 pass Middelburg, off ramp onto N11 Groblersdal, pass Roedtan, Mokopane, Polokwane, Louis Trichardt and Musina to the RSA/Zimbabwe Border at Beit Bridge Border Post onto A4 pass Masvingo, Chivhu, Beatrice to Harare Taxi Rank and return via the same route in reverse. Subject to the condition that on the forward journey passengers will be picked up only from Emalahleni Taxi Rank and set down only at Harare Taxi Rank and that on the return journey passengers will be picked up only from Harare Taxi Rank and set down only at Emalahleni Taxi Rank. No intermediate passengers may be conveyed on the route.

APPLICATIONS CONCERNING OPERATING LICENCES

Particulars in respect of applications concerning operating licences and permits (as submitted to the respective Provincial Regulatory Entities/Operating Licensing Boards or the National Public Transport Regulator) indicating, firstly, the reference number, and then—

- (a) the name of the applicant;
- (b) the place where the applicant conducts his/her/its business or wishes to conduct such business, as well as his/her/its postal address;
- (c) the nature of the application, that is whether it is an application for-
 - (i) the granting of an operating licence;
 - (ii) the granting of additional authority;
 - (iii) the amendment of a route;
 - (iv) the amendment of a time-table;
 - (v) the amendment of tariffs;
 - (vi) the transfer of an operating licence or permit;
 - (vii) the change of the name of the undertaking concerned;
 - (viii) an additional vehicle with existing authorisation; or,
 - (ix) the conversion of a permit to an operating licence (conversion from radius/area based permit to route specific operating licence in case of a minibus taxi-type or scheduled service);

as well as, in the case of an application contemplated in (ii) to (ix)-

- (x) the number of the operating licence or permit concerned.
- (d) the number and type of the vehicle or vehicles, including the passenger carrying capacity of the vehicle or vehicles involved in the application;
- (e) the nature of the public transport or proposed public transport; and
- (f) the points between or the route or routes along or the area or areas within which the public transport is conducted or the proposed public transport is to be conducted,

where any of (a) to (f) above are applicable, are published below in terms of section 59 of the National Land Transport Act, 2009 (Act No. 5 of 2009).

In terms of regulation 17 (4) of the National Land Transport Regulations, 2009, written representations supporting or opposing these applications must be lodged by hand with, or sent by registered post, electronic mail (e-mail) or fax to, the Provincial Regulatory Entity/Operating Licensing Board concerned/Public Transport Regulatory Entity, in quadruplicate and lodged by hand with, or sent by registered post, e-mail or fax to, the applicant at his/her/its advertised address [see (b) above], in single copy, within 21 (twenty-one) days from the date of this publication.

AANSOEKE AANGAANDE BEDRYFSLISENSIES

Besonderhede ten opsigte van aansoeke om bedryfslisensies en permitte (soos by die onderskeie Provinsiale Reguleringsentiteite/Bedryfslisensierade of die Nasionale Openbare Vervoerreguleerder), met aanduiding van, eerstens die verwysingsnommer, en dan-

- (a) die naam van die aansoeker;
- (b) die plek waar die aansoeker sy/haar besigheid dryf of wil dryf, asook sy/haar posadres;
- (c) die aard van die aansoek, dit wil sê of dit 'n aansoek is om-
 - (i) die toestaan van 'n bedryfslisensie;
 - (ii) die toestaan van bykomende magtiging;
 - (iii) die wysiging van 'n roete;
 - (iv) die wysiging van 'n tydtafel;
 - (v) die wysiging van tariewe;
 - (vi) die oordrag van 'n bedryfslisensie of permit;
 - (vii) die verandering van die naam van die betrokke onderneming;
 - (viii) 'n bykomende voertuig met bestaande magtiging; of
 - (ix) die omskakeling van 'n permit in 'n bedryfslisensie (omskakeling van radius/gebiedgebaseerde permit na roetespesifieke bedryfslisensie in die geval van 'n minibus taxitipe of geskeduleerde diens);

asook in die geval van 'n aansoek in (ii) tot (ix) bedoel-

- (x) die nommer van die betrokke bedryfslisensie of permit;
- (d) die getal en tipe voertuig of voertuie, met inbegrip van die passasierdravermoë van die voertuig of voertuie wat by die aansoek betrokke is;
- (e) die aard van die openbare vervoer of voorgenome openbare vervoer; en,
- (f) die punte waartussen, die roete of roetes waaroor, of die gebied of geiede waarbinne die openbare vervoer of voorgestelde openbare vervoer onderneem word of staan te word,

waar enige van (a) tot (f) hierbo van toepassing is, word ingevolge artikel 59 van die Wet op Nasionale Landvervoer, 2009 (Wet No. 5 van 2009), hieronder gepubliseer.

Ingevolge regulasie 17 (4) van die Nasionale Landvervoerregulasies, 2009, moet skriftelike vertoë ter ondersteuning of bestryding van hierdie aansoeke, binne 21 (een-en-twintig) dae vanaf die datum van hierdie publikasie, in viervoud, óf per hand ingedien word by, óf per geregistreerde pos gestuur word aan, die betrokke Provinsiale Reguleringsentiteit/Bedryfslisensieraad of die Nasionale Openbare Vervoerreguleerder en in enkelvoud óf per hand ingedien word óf per geregistreerde pos gestuur word aan die aansoeker by sy gepubliseerde adres [kyk (b) hierbo].

GOODWOOD

Address to which representations must be submitted: The Secretary, Local Road Transportation Board, Private Bag X8, Goodwood, 7460, and the respective applicant.

Adres waarheen vertoë gerig moet word: Die Sekretaris, Plaaslike Padvervoerraad, Privaat Sak X8, Goodwood, 7460, en die betrokke applikant.

Full particulars in respect of each application are open to inspection at the Local Road Transportation Board's Office, 5 Magnolia, Valencia Park, 1201.

Volle besonderhede ten opsigte van elke aansoek lê ter insae by die Plaaslike Padvervoerraad se Kantoor, Magnolia 5, Valencia Park, 1201.

OP.8421743. (2) MAGOBOLO SABELO S ID NO 7609265396086. (3) DISTRICT: PAARL. POSTAL ADDRESS: 33875 SIYAHLALA 1, FAIRYLAND, PAARL, 7646. (4) CHANGE OF PARTICULARS, PERMIT NO. 1876877/1 FROM MAGOBOLO SABELO S (15 X PASSENGERS, DISTRICT: PAARL). (5) 1 X 15 PASSENGERS. (6) THE CONVEYANCE OF OTHER. (7) AUTHORITY: Permit No. 1876877/1 CHARTER SERVICE FROM HOLDER'S PLACE OF BUSINESS SITUATED AT 33875 SIYAHLALA FAIRYLAND, PAARL TO POINTS WITHIN THE REPUBLIC OF SOUTH AFRICA AND RETURN. SCHOLAR SERVICE THE CONVEYANCE OF LEARNERS FROM THEIR PLACE OF RESIDENCE SITUATED IN PAARL TO THEIR RESPECTIVE SCHOOLS NAMELY IHLUMELO SENIOR SECONDARY SCHOOL, MARY HELP OF CHRISTIANS PRIMARY, CHARLESTON HILL, NOORDER-PAARL HIGH SCHOOL, WELTEVREDE SECONDARY SCHOOL SCHOOL AND RETURN. TIME TABLE MORNINGS - 06H00-08H00 AFTERNOONS - 12H00-16H00 SCHOLAR SERVICE THE CONVEYANCE OF LEARNERS FROM THEIR PLACE OF RESIDENCES SITUATED IN PAARL AND MBEKWENI TO THEIR RESPECTIVE SCHOOLS NAMELY KLEIN NEDERBURG SECONDARY SCHOOL AND RETURN. TIME TABLE MORNING 06H00 - 08H00 AFTERNOON 12H00 - 16H00 STAFF SERVICE THE CONVEYANCE OF EMPLOYEES FROM THEIR RESIDENCES SITUATED IN FAIRYLAND, MOUNTVIEW, RIVERSIDE, MAGNOLIA FLATS, WEST COAST, CHICAGO, GROENHEUWEL, SMARTIE TOWN, LANGABUYA, MBEKWENI, NEWTON, WELLINGTON INDUSTRIAL, DROMMEDARIS, MILKY TOWN, PAARL TO THEIR PLACE OF EMPLOYMENT CA MUTLER FABRICATION, MASS DISCOUNTERS AND RETURN. TIME TABLE AFTERNOONS - 17H00-21H00 STAFF SERVICE THE CONVEYANCE OF EMPLOYEES/STAFF FROM THEIR PLACES OF RESIDENCE SITUATED IN PAARL AND WELLINGTON TO THEIR PLACES OF EMPLOYMENT AT VAL DE VIE, PACK N STACK IN WELLINGTON AND JDK PTY (LTD) AND RETURN. TIME TABLE MORNING 06H00 - 08H00 AFTERNOON 18H00 - 20H00 OP.8427017. (2) WES-KAAP BUSDIENS ID NO 200918223023. (3) DISTRICT: CAPE TOWN. POSTAL ADDRESS: 8 UITSPAN STREET, VREDENBURG, VREDENBURG, 7380. (4) CHANGE OF PARTICULARS, PERMIT NO. 1880671/0 FROM WES-KAAP BUSDIENS (65 X PASSENGERS, DISTRICT: CAPE TOWN). (5) 1 X 65 PASSENGERS. (6) THE CONVEYANCE OF OTHER. (7) AUTHORITY: Permit No. 1880671/0 SCHOLAR SERVICE LEARNERS TRANSPORT SCHEME - ROUTE NO WCE 183: TRANSPORTATION OF 505 LEARNERS OVER A RETURN DISTANCE OF 67 KM FROM STOMPNRUSBAAI, MIDWEST, SANDY POINT/SENTRUM TO STEENSBERG'S COVE PRIMARY SCHOOL FROM STEENSBERG'S COVE, COLUMBINE TO ST HELENABAAI PRIMARY SCHOOL FROM THERE AND NOOITGEDACHT TO VREDENBURG, WESTON, LOUWVILLE HIGH SCHOOLS AND EDEN PRIMARY SCHOOL AND RETURN. CONTRACT IS VALID FROM THE 18TH APRIL UNTIL THE END OF 4TH SCHOOL QUARTER OF 2020.

SCHOLAR SERVICE

SCHULAR SERVICE

THE CONVEYANCE OF LEARNERS FROM THEIR PLACE OF RESIDENCES SITUATED IN LOUWVILLE, LAINGVILLE, SALDANHA, VREDENBURG, ST HELENA BAY AND LANGEBAAN TO THEIR RESPECTIVE SCHOOLS NAMELY: EJ MALGARTE PRIMARY SCHOOL, HP WILLIAMS PRIMARY SCHOOL, JURIE HAYES PRIMARY SCHOOL, LANGEBAANWEG PRIMARY SCHOOL, ST. HELENABAAI PRIMARY SCHOOL, STEENBERG'S COVE PRIMARY SCHOOL, HOPEFIELD HIGH SCHOOL, LOUWVILLE HIGH SCHOOL, WESTON HIGH SCHOOL, CURRO LANGEBAAN PRIVATE SCHOOL, TOPOLINO PRIVATE SCHOOL, WESKUS SCHOOL AND VREDENBURG HIGH SCHOOL AND RETURN ALONG THE SAME ROUTE. TIME TABLE MORNING: 06H00 - 07H45 AFTERNOON: 12H30 - 16H00 CHARTER SERVICE FROM HOLDER'S PLACE OF BUSINESS SITUATED AT 8 UITSPAN STREET, VREDENBURG TO POINTS WITHIN THE REPUBLIC OF SOUTH AFRICA AND RETURN. VDM-STAFF SERVICE THE CONVEYANCE OF EMPLOYEES/STAFF FROM THEIR PLACES OF RESIDENCE SITUATED IN SALDANHA, VREDENBURG TO THEIR PLACES OF EMPLOYMENT AT PINDULO VDM, AND RETURN ALONG THE SAME ROUTE. TIME TABLE MONDAY TO SUNDAY 05H00 VREDENBURG/SULDANHA TO VDM VREDENBURG/SULDANHA TO VDM 06H00 07H00 VDM TO SALDANHA/VREDENBURG 09H00 VREDENBURG TO SALDANHA 10H00 VDM TO SALDANHA/VREDENBURG 17H00 VDM TO SALDANHA/VREDENBURG 18H00 VREDENBURG/SULDANHA TO VDM VDM TO SALDANHA/VREDENBURG 19H00 VDM TO SALDANHA/VREDENBURG 21H00 **ORANJE FISH-STAFF SERVICE** THE CONVEYANCE OF EMPLOYEES/STAFF FROM THEIR PLACES OF RESIDENCE SITUATED IN STOMPNEUSBAAI, LAINGVILLE, TO THEIR PLACES OF EMPLOYMENT AT ORANJEVIS JOINT VENTURE AT ST. HELENA BAY, AND RETURN ALONG THE SAME ROUTE. TIME TABLE MONDAY TO SUNDAY _____

05H00	FACTORY(SANDY POINT) TO LAINGVILLE/VREDENBURG		
06H00	FACTORY(SANDY POINT) TO LAINGVILLE/VREDENBURG		
06H00	LAINGVILLE/VREDNEBURG TO FACTORY (SANDY POINT)		
06H30	LAINGVILLE/VREDNEBURG TO FACTORY (SANDY POINT)		
07H10	FACTORY(SANDY POINT) TO LAINGVILLE/VREDENBURG		
14H30	LAINGVILLE/VREDNEBURG TO FACTORY (SANDY POINT)		
15H10	FACTORY (SANDY POINT) TO LAINGVILLE/VREDENBURG		
17H10	FACTORY (SANDY POINT) TO LAINGVILLE/VREDENBURG		
18H00	FACTORY (SANDY POINT) TO LAINGVILLE/VREDENBURG		
18H30	LAINGVILLE/VREDENBURG TO FACTORY (SANDY POINT)		
19H10	FACTORY (SANDY POINT) TO LAINGVILLE/VREDENBURG		
22H30	LAINGVILLE/VREDENBURG TO FACTORY (SANDY POINT)		
23H10	FACTORY (SANDY POINT) TO LAINGVILLE/VREDENBURG		
OP.8427020. (2) WES-KAAP BUSDIENS ID NO 200918223023. (3) DISTRICT: CAPE TOWN. POSTAL			
ADDR	ESS: 8 UITSPAN STREET, VREDENBURG, VREDENBURG, 7380. (4) CHANGE OF PARTICULARS,		

PERMIT NO. 1879028/0 FROM WES-KAAP BUSDIENS (66 X PASSENGERS, DISTRICT: CAPE TOWN). (5) 1 X 66 PASSENGERS. (6) THE CONVEYANCE OF OTHER. (7) AUTHORITY:

Permit No. 1879028/0 SCHOLAR SERVICE

LEARNERS TRANSPORT SCHEME - ROUTE NO WCE 183: TRANSPORTATION OF 505 LEARNERS OVER A RETURN DISTANCE OF 67 KM FROM STOMPNRUSBAAI, MIDWEST, SANDY POINT/SENTRUM TO STEENSBERG'S COVE PRIMARY SCHOOL FROM STEENSBERG'S COVE, COLUMBINE TO ST HELENABAAI PRIMARY SCHOOL FROM THERE AND NOOITGEDACHT TO VREDENBURG, WESTON, LOUWVILLE HIGH SCHOOLS AND EDEN PRIMARY SCHOOL AND RETURN.

CONTRACT IS VALID FROM THE 18TH APRIL UNTIL THE END OF 4TH SCHOOL QUARTER OF 2020.

SCHOLAR SERVICE

THE CONVEYANCE OF LEARNERS FROM THEIR PLACE OF RESIDENCES SITUATED IN LOUWVILLE, LAINGVILLE, SALDANHA, VREDENBURG, ST HELENA BAY AND LANGEBAAN TO THEIR RESPECTIVE SCHOOLS NAMELY: EJ MALGARTE PRIMARY SCHOOL, HP WILLIAMS PRIMARY SCHOOL, JURIE HAYES PRIMARY SCHOOL, LANGEBAANWEG PRIMARY SCHOOL, ST. HELENABAAI PRIMARY SCHOOL, STEENBERG'S COVE PRIMARY SCHOOL, HOPEFIELD HIGH SCHOOL, LOUWVILLE HIGH SCHOOL, WESTON HIGH SCHOOL, CURRO LANGEBAAN PRIVATE SCHOOL, TOPOLINO PRIVATE SCHOOL, WESKUS SCHOOL AND VREDENBURG HIGH SCHOOL AND RETURN ALONG THE SAME ROUTE. TIME TABLE

MORNING: 06H00 - 07H45 AFTERNOON: 12H30 - 16H00 CHARTER SERVICE

FROM HOLDER'S PLACE OF BUSINESS SITUATED AT 8 UITSPAN STREET, VREDENBURG TO POINTS WITHIN THE REPUBLIC OF SOUTH AFRICA AND RETURN. VDM-STAFF SERVICE

THE CONVEYANCE OF EMPLOYEES/STAFF FROM THEIR PLACES OF RESIDENCE SITUATED IN SALDANHA, VREDENBURG TO THEIR PLACES OF EMPLOYMENT AT PINDULO VDM, AND RETURN ALONG THE SAME ROUTE. TIME TABLE

MONDAY TO SUNDAY

05H00 VREDENBURG/SULDANHA TO VDM VREDENBURG/SULDANHA TO VDM 06H00 VDM TO SALDANHA/VREDENBURG 07H00 09H00 VREDENBURG TO SALDANHA 10H00 VDM TO SALDANHA/VREDENBURG 17H00 VDM TO SALDANHA/VREDENBURG 18H00 VREDENBURG/SULDANHA TO VDM VDM TO SALDANHA/VREDENBURG 19H00 21H00 VDM TO SALDANHA/VREDENBURG **ORANJE FISH-STAFF SERVICE**

THE CONVEYANCE OF EMPLOYEES/STAFF FROM THEIR PLACES OF RESIDENCE SITUATED IN STOMPNEUSBAAI, LAINGVILLE, TO THEIR PLACES OF EMPLOYMENT AT ORANJEVIS JOINT VENTURE AT ST. HELENA BAY, AND RETURN ALONG THE SAME ROUTE. TIME TABLE

MONDAY TO SUNDAY

05H00FACTORY(SANDY POINT) TO LAINGVILLE/VREDENBURG06H00FACTORY(SANDY POINT) TO LAINGVILLE/VREDENBURG06H00LAINGVILLE/VREDNEBURG TO FACTORY (SANDY POINT)

- 06H30 LAINGVILLE/VREDNEBURG TO FACTORY (SANDY POINT)
 07H10 FACTORY(SANDY POINT) TO LAINGVILLE/VREDENBURG
 14H30 LAINGVILLE/VREDNEBURG TO FACTORY (SANDY POINT)
 15H10 FACTORY (SANDY POINT) TO LAINGVILLE/VREDENBURG
- 17H10 FACTORY (SANDY POINT) TO LAINGVILLE/VREDENBURG
- 18H00 FACTORY (SANDY POINT) TO LAINGVILLE/VREDENBURG
- 18H30 LAINGVILLE/VREDENBURG TO FACTORY (SANDY POINT)
- 19H10 FACTORY (SANDY POINT) TO LAINGVILLE/VREDENBURG
- 22H30 LAINGVILLE/VREDENBURG TO FACTORY (SANDY POINT)

23H10 FACTORY (SANDY POINT) TO LAINGVILLE/VREDENBURG OP.8431047. (2) RUTIKANGA RHASHID R ID NO CTRRWA2540408. (3) DISTRICT: CAPE TOWN. POSTAL ADDRESS: 40 GARLAND STREET, KRAAIFONTEIN, 7570. (4) NEW APPLICATION. (5) 1 X 4 PASSENGERS. (6) THE CONVEYANCE OF OTHER. (7) AUTHORITY: METERED TAXI SERVICE

FROM THE HOLDER'S PLACE OF BUSINESS SITUATED AT 52 STRAND STREET, CAPE TOWN TO PLACES WITHIN A RADIUS OF 35 KILOMETRES AND RETURN ALONG THE SAME ROUTE. TARIFFS

START (FLAG FALL): R15.00 RATE - PER KILOMETRE: R13.00 WAITING RATE - PER HOUR: R60.00 OP.8431135. (2) MADZIKANE ANDILE FREDDIE AF ID NO 9407295181083. (3) DISTRICT: WORCESTER. POSTAL ADDRESS: 60 KATLAGARTER STREET, AVIAN PARK, WORCESTER, 6849. (4) NEW APPLICATION. (5) 1 X 15 PASSENGERS. (6) THE CONVEYANCE OF OTHER. (7) AUTHORITY: MINIBUS TAXI-TYPE SERVICE

972 WORCESTER - WORCESTER

FROM TAXI RANK AT MUNNIKENJIN CENTRE WORCESTER TO BLOCHS INTO DURBAN STREET TO OK BAZAARS INTO MAIN STREET INTO GREY STREET LEFT INTO ALLISTER ROAD STRAIGHT INTO WEST MINISTER STREET LEFT INTO EXCELSIOR ROAD RIGHT INTO FISCHER STREET RIGHT INTO MARK STREET RIGHT INTO DANIEL STREET LEFT INTO SPRINGVELD STREET LEFT NEETLING STREET LEFT INTO HUYSTEEN STREET RIGHT INTO VILJOEN STREET LEFT INTO HOOG STREET AND RETURN TO MUNNIKSENJIN CENTRE RETURN INTO DURBAN STREET DOWN INTO LE SEUER STREET RIGHT INTO SAMPSON STREET INTO VILLIERSDORP ROAD

RIGHT INTO ALBATROS STREET LEFT INTO FISANT STREET RIGHT INTO ALBATROS STREET LEFT INTO VILLIERSDORP ROAD RIGHT INTO DURBAN STREET AND RETURN TO MUNNIKSENJIN CENTRE.

992 ZWELENTEMBA - WORCESTER

FROM TAXI RANK AT ZWELENTEMBA, INTO POLLET DRIVE, LEFT INTO HIGH STREET, LEFT INTO GREY STREET, RIGHT INTO RUSSELL STREET, LEFT INTO PORTER STREET, LEFT INTO DURBAN STREET, RIGHT INTO GREY STREET TO TAXI RANK AT MUNNIKS ENGINE CENTRE WORCESTER AND RETURN VIA DURBAN STREET, LEFT INTO VAN RIEBEECK STREET, RIGHT INTO HIGH STREET, RIGHT INTO POLLET DRIVE, LEFT INTO MAYINJANA AVENUE, RIGHT INTO NDZITSHE ROAD, RIGHT INTO FULANG STREET, RIGHT INTO MAKOALA ROAD, RIGHT INTO THEOHA AVENUE TO RANK AT ZWELENTEMBA. C39 WORCESTER - QUEENSTOWN

FROM TAXI RANK IN TULBAGH STREET WORCESTER, RIGHT INTO TULBAGH STREET, LEFT INTO BARING STREET, LEFT INTO KERK STREET, LEFT INTO RIEBEECK STREET, RIGHT ONTO N1, ALONG N1 TO BEAUFORT WEST, IN DONKIN STREET, RIGHT INTO VOORTEKKER STREET, INTO R61, ALONG R61 TO ABERDEEN, LEFT ONTO R57 TO GRAAFF REINET, INTO KOLLEGE STREET TO CHURCH STREET GRAAFF REINET, RIGHT TO CALEDON STREET, ALONG R57, THEN ALONG THE R61 TO CRADOCK, INTO MORTIMER STREET CRADOCK, ALONG R32 TO COOKHOUSE, BACK ALONG R32 TO CRADOCK, THEN ALONG R61 TO QUEENSTOWN, RIGHT INTO ROBERTSON ROAD, RIGHT INTO CALDERWOOD STREET TO TAXI RANK IN CALDERWOOD STREET QUEENSTOWN AND RETURN ALONG THE SAME ROUTE. C40 WORCESTER - COFFEE BAY

FROM TAXI RANK IN TULBAGH STREET WORCESTER, RIGHT INTO TULBAGH STREET, LEFT INTO BARING STREET, LEFT INTO KERK STREET, LEFT INTO RIEBEECK STREET, RIGHT ONTO N1, ALONG N1 TO BEAUFORT WEST, IN DONKIN STREET, RIGHT INTO VOORTEKKER STREET, INTO R61, ALONG R61 TO ABERDEEN, LEFT ONTO R57 TO GRAAFF REINET, INTO KOLLEGE STREET TO CHURCH STREET GRAAFF REINET, RIGHT TO CALEDON STREET, ALONG R57, THEN ALONG THE R61 TO CRADOCK, INTO MORTIMER STREET CRADOCK, ALONG R32 TO COOKHOUSE, BACK ALONG R32 TO CRADOCK, THEN ALONG R61 TO QUEENSTOWN, RIGHT INTO ROBERTSON ROAD, RIGHT INTO CALDERWOOD STREET TO TAXI RANK IN CALDERWOOD STREET QUEENSTOWN, RIGHT INTO CATHCART ROAD, ALONG R61 THROUGH COFIMVABA, ENCOBO, UMTATA TO COFFEE BAY AND RETURN ALONG THE SAME ROUTE.

C41 WORCESTER - CALA

FROM TAXI RANK IN TULBAGH STREET WORCESTER, RIGHT INTO TULBAGH STREET, LEFT INTO BARING STREET, LEFT INTO KERK STREET, LEFT INTO RIEBEECK STREET, RIGHT ONTO N1, ALONG N1 TO BEAUFORT WEST, IN DONKIN STREET, RIGHT INTO VOORTEKKER STREET, INTO R61, ALONG R61 TO GRAAFF REINETT, ALONG R63 TO DIMBAZA, ONTO N2 TO KING WILLIAM'S TOWN, ALONG R30 TO QUEENSTOWN, ALONG R393 TO CALA AND RETURN ALONG THE SAME ROUTE.

C42 WORCESTER - MOUNT FLETCHER

FROM TAXI RANK IN TULBAGH STREET WORCESTER, RIGHT INTO TULBAGH STREET, LEFT INTO BARING STREET, LEFT INTO KERK STREET, LEFT INTO RIEBEECK STREET, RIGHT ONTO N1, ALONG N1 TO HANOVER, RIGHT INTO R32 TO MIDDLEBURG, ALONG THE R56 TO MACLEAR, RIGHT ON R396 TO TSOLO, LEFT ONTO N2 TO HARDING, RETURN ONTO N2 TO KOKSTAD, ONTO R56 TO MOUNT FLETCHER AND RETURN ALONG THE SAME ROUTE. C43 WORCESTER - IDUTYWA

FROM TAXI RANK IN TULBAGH STREET WORCESTER, RIGHT INTO TULBAGH STREET, LEFT INTO BARING STREET, OVER KERK STREET, LEFT INTO HIGH STREET, RIGHT ONTO R60 THROUGH ROBERTSON AND ASHTON, RIGHT TO SWELLENDAM, LEFT ONTO N2, ALONG N2 TO COLCHESTER, RIGHT INTO R72 TO EAST LONDON, LEFT ONTO N2 TO IDUTYWA AND RETURN ALONG THE SAME ROUTE. C44 WORCESTER - DORDRECHT

FROM TAXI RANK IN TULBAGH STREET WORCESTER, RIGHT INTO TULBAGH STREET, LEFT INTO BARING STREET, LEFT INTO KERK STREET, LEFT INTO RIEBEECK STREET, RIGHT ONTO N1, ALONG N1 TO BEAUFORT WEST, IN DONKIN STREET, RIGHT INTO VOORTEKKER STREET, INTO R61, ALONG R61 TO ABERDEEN, LEFT ONTO R57 TO GRAAFF REINET, INTO KOLLEGE STREET TO CHURCH STREET GRAAFF REINET, RIGHT TO CALEDON STREET, ALONG R57, THEN ALONG THE R61 TO CRADOCK, INTO MORTIMER STREET CRADOCK, ALONG R32 TO COOKHOUSE, LEFT ONTO R61 THROUGH TARKASTAD, LEFT INTO CATHCART ROAD, LEFT TO DORDRECHT TO TAXI RANK AT DORDRECHT AND RETURN ALONG THE SAME ROUTE.

C45 WORCESTER - INDWE

FROM TAXI RANK IN TULBAGH STREET WORCESTER, RIGHT INTO TULBAGH STREET, LEFT INTO BARING STREET, LEFT INTO KERK STREET, LEFT INTO RIEBEECK STREET, RIGHT ONTO N1, ALONG N1 TO HANOVER, RIGHT INTO R32 TO MIDDELBURG, INTO R56 TO LADY FRERE, INTO R396 TO TAXI RANK IN INDWE AND RETURN ALONG THE SAME ROUTE.

C46 WORCESTER - KING WILLIAMSTOWN

FROM TAXI RANK IN TULBAGH STREET WORCESTER, RIGHT INTO TULBAGH STREET, LEFT INTO BARING STREET, OVER KERK STREET, LEFT INTO HIGH STREET, RIGHT ONTO R60 THROUGH ROBERTSON AND ASHTON, RIGHT TO SWELLENDAM, LEFT ONTO N2, ALONG N2 TO TAXI RANK IN KING WILLIAMSTOWN AND RETURN ALONG THE SAME ROUTE. C47 WORCESTER - BUTTERWORTH

FROM TAXI RANK IN TULBAGH STREET WORCESTER, RIGHT INTO TULBAGH STREET, LEFT INTO BARING STREET, LEFT INTO KERK STREET, LEFT INTO RIEBEECK STREET, RIGHT

ONTO N1, ALONG N1 TO BEAUFORT WEST, IN DONKIN STREET, RIGHT INTO VOORTEKKER STREET, INTO R61, ALONG R61 TO ABERDEEN, LEFT ONTO R57 TO GRAAFF-REINET, ALONG R57 TO TAXI RANK IN WELLOW VALLEY STREET BUTTERWORTH AND RETURN ALONG THE SAME ROUTE.

C48 WORCESTER - STERKSPRUIT

FROM TAXI RANK IN TULBAGH STREET WORCESTER, RIGHT INTO TULBAGH STREET, LEFT INTO BARING STREET, LEFT INTO KERK STREET, LEFT INTO RIEBEECK STREET, RIGHT ONTO N1, ALONG N1 TO COLESBERG, RIGHT ONTO R58, ALONG R58 TO LADY GREY, INTO R605 TO TAXI RANK IN STERKSPRUIT AND RETURN ALONG THE SAME ROUTE. H65 RAWSONVILLE - SLANGHOEK

FROM RAWSONVILLE POST OFFICE INTO RIEBEECK STREET LEFT ONTO THE DR1398 ROUTE CROSS THE OLD N1 TO SLANGHOEK AND RETURN. H66 RAWSONVILLE - VOORSORG - LOUWSHOEK

FROM RAWSONVILLE POST OFFICE CROSS INTO RIEBEECK STREET ONTO THE R43 WORCESTER ROAD, RIGHT WITH DR1389 TO VOORSORG AND LOUWSHOEK AND RETURN. H67 RAWSONVILLE - GOUDINI

FROM RAWSONVILLE POST OFFICE CROSS INTO RIEBEECK STREET CROSS INTO OLD N1 TILL MAIN ROAD 298 GOUDINI AND RETURN. H68 RAWSONVILLE - WORCESTER

FROM RAWSONVILLE POST OFFICE INTO RIEBEECK STREET TO WORCESTER WITH R43 WHICH BECOMES DURBAN STREET RIGHT INTO GREY STREET TO TAXI RANK AT MUNNIKS ENGIN CENTRE, WORCESTER AND RETURN. R87 WORCESTER - BREERIVIER

FROM TAXI RANK AT MUNNIK ENGIN CENTRE AT GREY STREET LEFT INTO RUSSEL STREET RIGHT INTO NAPIER STREET LEFT INTO HOOG STREET RIGHT INTO TRAPPER STREET TILL N1 INTERSECTION LEFT ONTO N1 RIGHT ONTO R43 TO OLIFANTSBERG GOUDINI BOTHASHAL BREERIVER AND RETURN. R86 WORCESTER - BRANDWACHT

ROO WORGESTER - BRANDY

FROM TAXI RANK AT MUNNIK ENGIN CENTRE AT GREY STREET LEFT INTO HOOG STREET RIGHT INTO TRAPPER STREET TILL N1 INTERSECTION CROSS N1 TO BRANDWACHT TILL BRANDWACHT AND RETURN. R88 WORCESTER - DE WET

FROM TAXI RANK AT MUNNIK ENGIN CENTRE AT GREY STREET WORCESTER INTO ADDERLEY STREET RIGHT INTO HOOG STREET LEFT INTO N1 TILL DE WET AND RETURN LEFT CROSS N1 TURN LEFT CROSS THE BRIDGE AND SERVICE THE SURROUNDED FARMS OVERHEK FARMS AND RETURN ALONG THE SAME ROUTE TO MUNNIK ENGIN CENTRE AT GREY STREET WORCESTER. R89 WORCESTER - NUY

FROM TAXI RANK AT MUNNIK ENGIN CENTRE AT GREY STREET WORCESTER, RIGHT INTO DURBAN STREET, RIGHT ONTO R60 TO NUY, LEFT TO NUY FARMS AND RETURN TO OVERHEK, LEFT TO AANDEDOORNS FARMS, RIGHT ONTO R43, RIGHT INTO AANDEDOORNS ROAD, GREY STREET, LEFT INTO DURBAN STREET TO BLOCK IN DURBAN STREET AND RETURN.

R90 WORCESTER - BOSSIESVELD

FROM TAXI RANK AT MUNNIK ENGIN CENTRE AT GREY STREET WORCESTER LEFT INTO DURBAN STREET LEFT ONTO R43 VILLIERSDORP PAN AANDEDOONS, KWAGGASKLOOF, MODDERGATE STETEIN TILL BOSSIESVELD FARMS AND RETURN WITH SAME ROUTE. R91 WORCESTER - HAMANSHOF SHOP

FROM TAXI RANK AT MUNNIK ENGIN CENTRE AT GREY STREET WORCESTER LEFT INTO GREY STREET INTO AANDEDOORNS ROAD LEFT ONTO R43 TO VILLIERSDORP LEFT ONTO THE P1349 ROAD TILL HAMANSHOF SHOP AND RETURN ALONG THE SAME ROUTE RIGHT ONTO THE 01357 ROAD TO ALFALFA FARMS, HOUMOET FARMS AND RETURN ALONG THE SAME ROUTE. S10 WORCESTER - RAWSONVILLE

FROM WORCESTER MUNNIKS ENGIN CENTRE TAXI RANK RIGHT INTO GREY STREET RIGHT INTO DURBAN STREET ONTO R43 TO TAXI RANK IN RIEBEECK STREET, RAWSONVILLE POST OFFICE AND RETURN ALONG THE SAME ROUTE. X32 WORCESTER - VILLIERSDORP

FROM BACK OF KC FRUITS IN DURBAN STREET, LEFT INTO DURBAN STREET, LEFT INTO R43 TO VILLIERSDORP TAXI RANK AND RETURN ON THE SAME ROUTE. OP.8431256. (2) JEASH TOURS AND TRANSFERS (PTY)LTD ID NO 201205155507. (3) DISTRICT: CAPE TOWN. POSTAL ADDRESS: 11 BLAAUWBERG YERSTERPLAAT, BROUKLYN, BROUKLYN, 7504. (4) NEW APPLICATION. (5) 1 X 32 PASSENGERS. (6) THE CONVEYANCE OF OTHER. (7) AUTHORITY: CHARTER SERVICE

FROM HOLDER'S PLACE OF BUSINESS SITUATED AT 11 BLAAUBERG STREET, YSTERPLAAT TO POINTS WITHIN THE REPUBLIC OF SOUTH AFRICA AND RETURN ALONG THE SAME ROUTE.

OP.8431362. (2) ZENZILE BONGANI B ID NO 7406125716086. (3) DISTRICT: MOSSELBAAI. POSTAL ADDRESS: 20T NDANDA STREET, JOE SLOVO, MOSSEL BAY, 6501. (4) NEW APPLICATION. (5) 1 X 15 PASSENGERS. (6) THE CONVEYANCE OF TAXI PASSENGERS. (7) AUTHORITY: MINIBUS SERVICES

U7 MOSSEL BAY - KING WILLIAMS TOWN

FROM MOSSEL BAY LONG DISTANCE TAXI RANK VIA N2 VIA GEORGE VIA KNYSNA VIA PLETTENBERG VIA HUMANSDORP VIA PORT ELIZABETH, GRAHAMSTOWN TO KING WILLIAMSTOWN TAXI RANK AND RETURN ALONG THE SAME ROUTE. W84 MOSSEL BAY - PORT ELIZABETH (NORWICH RANK)

FROM MOSSEL BAY TAXI RANK JOIN N2 VIA GEORGE SMALL TOWNS AND VILLAGE / FARMS VIA WILDERNESS VIA SEDGEFIELD VIA KNYSNA VIA PLETTENBERG BAY VIA TSITSIKAMA VIA HUMANSDORP TO PORT ELIZABETH (NORWICH RANK) AND RETURN. X43 MOSSEL BAY TO THEMBALETHU

FROM MOSSEL BAY LONG DISTANCE TAXI RANK, RIGHT IN POWRIE STREET, RIGHT IN MONTAQUE STREET, RIGHT IN CHURCH STREET, LEFT IN GEORGE ROAD, RIGHT IN LOUIS FOURIE ROAD, LEFT IN LINK ROAD, RIGHT ONTO THE N2 TO THEMBALETHU TAXI RANK AND RETURN ON THE SAME ROUTE. 075 MOSSEL BAY - LUSIKISIKI

FROM MOSSEL BAY TAXI RANK VIA N2 VIA GEORGE VIA KNYSNA VIA PLETTENBERG BAY VIA HUMANSDORP VIA PORT ELIZABETH VIA KING WILLIAMS TOWN VIA UMTATA TO LUSIKISIKI LONG DISTANCE RANK AND RETURN ALONG THE SAME ROUTE. U52 MOSSEL BAY - LUSIKISIKI

FROM MOSSEL BAY LONG DISTANCE TAXI RANK VIA BLANCO, VIA UNIONDALE VIA ABERDEEN VIA GRAAF-REINET VIA CRADOCK VIA QUEENSTOWN VIA COMFIMVABA VIA ENGCOBO VIA UMTATA TO LUSIKISIKI TAXI RANK AND RETURN ALONG THE SAME ROUTE. J9 MOSSEL BAY - OUDTSHOORN

FROM MOSSEL BAY TAXI RANK TURN RIGHT INTO MARSH STREET TURN RIGHT LOUIS FOURIE ROAD CROSS ROBINSEN PASS TURN RIGHT INTO VOORTREKKER STREET LEFT INTO ADDERLEY STREET LEFT INTO BOND STREET PROCEED UNTIL UNIE PLEIN TAXI RANK OUDTSHOORN AND RETURN ALONG THE SAME ROUTE. U10 MOSSEL BAY - UMTATA

FROM MOSSEL BAY LONG DISTANCE TAXI RANK VIA GEORGE VIA KNYSNA VIA PLETTENBERG BAY VIA HUMANSDORP VIA JEFFREY'S BAY VIA PORT ELIZABETH VIA GRAHAMSTOWN VIA PEDDIE VIA KING WILLIAMS TOWN VIA KOMGA VIA BUTTERWORTH TO UMTATA TAXI RANK AND RETURN ALONG THE SAME ROUTE.

N2 MOSSEL BAY - UMTATA

FROM MOSSEL BAY TAXI RANK MAYIXHALE STREET, KWANONQABA RANK, LEFT IN LOUIS FOURIE ROAD, LEFT INTO LINK ROAD ONTO N2 OFF-RAMP, VIA GEORGE AIRPORT (MR347), JOIN TR101 TO BLANCO AND PROCEED WITH N9, UNIONDALE, WILLOWMORE, ABERDEEN, GRAAFF-REINETTE, TURN RIGHT TO CRADOCK, TARKASTAD, QUEENSTOWN, COFIMVABA, ENGCOBO, UMTATA (MADEIRA TAXI RANK)AND RETURN SUBJECT TO THE CONDITION THAT NO PASSENGERS ARE TO BE PICKED UP AFTER LEAVING MOSSEL BAY AND ON THE RETURN JOURNEY THAT NO PASSENGERS TO BE SET DOWN BEFORE REACHING MOSSEL BAY. OP.8431395. (2) YANELA NOGCINISA YN ID NO 8304270537085. (3) DISTRICT: WYNBERG. POSTAL ADDRESS: 123 MTHAWELANGA STREET, ILITHA PARK, KHAYELITSHA, 7784. (4) NEW APPLICATION. (5) 1 X 15 PASSENGERS. (6) THE CONVEYANCE OF ORGANISED PARTIES. (7) AUTHORITY: CHARTER SERVICE FROM THEIR PLACE OF BUSINESS SITUATED AT NUMBER 123 NTHAWELANGA STREET, KHAYELITSHA TO POINTS WITHIN THE REPUBLIC OF SOUTH AFRICA AND RETURN. OP.8431400. (2) UWIMANA AIMABLE A ID NO 8005275975267. (3) DISTRICT: CAPE TOWN. POSTAL ADDRESS: 52 STRAND STREET, CAPE TOWN, CAPE TOWN, 8001. (4) NEW APPLICATION. (5) 1 X 5 PASSENGERS. (6) THE CONVEYANCE OF OTHER. (7) AUTHORITY: METERED TAXI SERVICES FROM THE HOLDER'S PLACE OF BUSINESS SITUATED AT 52 STRAND STREET, CAPE TOWN, 8001 TO PLACES WITHIN ARADIUS OF 35 KILOMETRES AND RETURN ALONG THE SAME ROUTE. TARIFFS START (FLAG FALL): R15.00 RATE - PER KILOMETRE: R13.00 WAITING RATE - PER HOUR: R60.00 OP.8431401. (2) UWIMANA AIMABLE A ID NO 8005275975267. (3) DISTRICT: CAPE TOWN. POSTAL ADDRESS: 52 STRAND STREET, CAPE TOWN, CAPE TOWN, 8001. (4) NEW APPLICATION. (5) 1 X 5 PASSENGERS. (6) THE CONVEYANCE OF OTHER. (7) AUTHORITY: METERED TAXI SERVICE FROM THE HOLDER'S PLACE OF BUSINESS SITUATED AT 52 STRAND STREET, CAPE TOWN 8001 TO PLACES WITHIN A RADIUS OF 35 KILOMETRES AND RETURN. TARIFFS START (FLAG FALL).....R15.00 RATE PER KILOMETRE.....R13.00 WAITING RATE PER HOUR......R60.00 OP.8431402. (2) UWIMANA AIMABLE A ID NO 8005275975267. (3) DISTRICT: CAPE TOWN. POSTAL ADDRESS: 52 STRAND STREET, CAPE TOWN, CAPE TOWN, 8001. (4) NEW APPLICATION. (5) 1 X 5 PASSENGERS. (6) THE CONVEYANCE OF OTHER. (7) AUTHORITY: METERED TAXI SERVICES FROM THE HOLDER'S PLACE OF BUSINESS SITUATED AT 52 STRAND STREET, CAPE TOWN, 8001 TO PLACES WITHIN ARADIUS OF 35 KILOMETRES AND RETURN ALONG THE SAME ROUTE. TARIFFS START (FLAG FALL): R15.00 R13.00 RATE - PER KILOMETRE: WAITING RATE - PER HOUR: R60.00 OP.8431413. (2) WESSELS ELFRED LESTER DE KOCK ELD ID NO 6709295440085. (3) DISTRICT: SWELLENDAM. POSTAL ADDRESS: POSBUS 58, SUURBRAAK, SUURBRAAK, 6743. (4) NEW APPLICATION. (5) 1 X 60 PASSENGERS. (6) THE CONVEYANCE OF OTHER. (7) AUTHORITY: CHARTER SERVICE FROM HOLDER'S PLACE OF BUSINESS SITUATED AT 22 GAFFLEY STREET, SUURBRAK TO

POINTS WITHIN THE REPUBLIC OF SOUTH AFRICA AND RETURN ALONG THE SAME ROUTE.

SCHOLAR SERVICE

THE CONVEYANCE OF LEARNERS FROM THEIR PLACE OF RESIDENCES SITUATED IN SUURBRAK AND SWELLENDAM TO THEIR RESPECTIVE SCHOOLS NAMELY SWELLENDAM SECONDARY SCHOOL, BONTEBOK PRIMARY SCHOOL, AND SUURBRAK PRIMARY SCHOOL AND RETURN ALONG THE SAME ROUTE. TIME TABLE MORNINGS: 06:00 - 07:50 AFTERNOONS: 14:00 - 17:00 OP.8431429. (2) BHETANA SIMPHIWE S ID NO 8604115989080. (3) DISTRICT: TULBAGH. POSTAL ADDRESS: 16 TIER STREET, TULBAGH, 6820 C/O MR P MLOTYWA P O BOX 12, MAIN ROAD, MFULENI, 7100. (4) NEW APPLICATION. (5) 1 X 22 PASSENGERS. (6) THE CONVEYANCE OF OTHER. (7) AUTHORITY: CHARTER SERVICE FROM THEIR PLACE OF BUSINESS SITUATED AT NUMBER 16 TIER STREET, TULBAGH TO POINTS WITHIN THE REPUBLIC OF SOUTH AFRICA AND RETURN. SCHOLAR SERVICE THE CONVEYANCE OF LEARNERS FROM THEIR PLACES OF RESIDENCE IN TULBAGH TO THEIR SCHOOL NAMELY MONTROUGE (VGK) PRIMARY AND RETURN ALONG THE SAME ROUTE. TIME TABLE MORNING: 06H00 - 08H00 AFTERNOON: 12H00 - 16H00 OP.8431430. (2) CHULAYO BEQUIET ZOLILE BZ ID NO 6305025651081. (3) DISTRICT: TULBAGH. POSTAL ADDRESS: 33 OLIFANTS STREET, TULBAGH, 6820 C/O MR P MLOTYWA P O BOX 12, MAIN ROAD, MFULENI, 7100. (4) NEW APPLICATION. (5) 1 X 15 PASSENGERS. (6) THE CONVEYANCE OF OTHER. (7) AUTHORITY: SCHOLAR SERVICES THE CONVEYANCE OF LEARNERS FROM THEIR PLACE OF RESIDENCES SITUATED IN TULBAGH TO THEIR RESPECTIVE SCHOOLS NAMELY SOMERSET HIGH SCHOOL AND RETURN ALONG THE SAME ROUTE. TIME TABLE MORNING: 06H00 - 08H00 AFTERNOON: 12H00 - 15H30 CHARTER SERVICES FROM HOLDER'S PLACE OF BUSINESS SITUATED AT CHRIS HANI, 23 DUIF STREET, TULBAGH TO POINTS WITHIN THE REPUBLIC OF SOUTH AFRICA AND RETURN ALONG THE SAME ROUTE. OP.8431439. (2) BAPHI NOKWEZI CAROLINE NC ID NO 6511210719084. (3) DISTRICT: WYNBERG. POSTAL ADDRESS: NY 3 A NO 15, GUGULETHU, 7750. (4) NEW APPLICATION. (5) 1 X 16 PASSENGERS. (6) THE CONVEYANCE OF TAXI PASSENGERS. (7) AUTHORITY: MINIBUS TAXI SERVICES 131 KHAYELITSHA - CLAREMONT FROM TAXI RANK AT KHAYELITSHA, LEFT INTO LANSDOWNE ROAD, ALONG LANSDOWNE ROAD, RIGHT INTO JAN SMUTS DRIVE, LEFT INTO TURFHALL ROAD, RIGHT INTO PRINCE ARTHUR ROAD, LEFT INTO LANSDOWNE ROAD WHICH BECOMES STANHOPE ROAD, RIGHT INTO STATION ROAD TO TAXI RANK AT CLAREMONT RAILWAY STATION AND RETURN ALONG THE SAME ROUTE. 7 KHAYELITSHA - WYNBERG

FROM SITE C KHAYELITSHA VIA LANSDOWNE ROAD, INTO WETTON ROAD, LEFT INTO MORON ROAD TO TAXI RANK AT WYNBERG RAILWAY STATION AND RETURN AS FOLLOWS: INTO CHURCH STREET, RIGHT INTO EGHAM ROAD, RIGHT INTO WETTON ROAD, INTO LANSDOWNE ROAD TO SITE C KHAYELITSHA.

J6 KHAYELITSHA - FISH HOEK

FROM SITE C TAXI RANK, TURN LEFT INTO LANSDOWNE ROAD, RIGHT INTO STEVE BIKO ROAD, LEFT TO SWARTKLIP ROAD, RIGHT TO BADEN POWELL DRIVE AROUND TRAFFIC CIRCLE AT PRINCE GEORGE DRIVE, INTO ROYAL ROAD, INTO BEACH ROAD INTO ATLANTIC ROAD MUIZENBERG, LEFT INTO MAIN ROAD TO FISH HOEK MAIN ROAD, LEFT INTO SURRAY, INTO BEACH ROAD, LEFT INTO TAXI RANK AT FISH HOEK STATION AND RETURN FROM TAXI RANK FISH HOEK STATION, RIGHT INTO STATION ROAD AND RIGHT INTO MAIN ROAD TO KHAYELITSHA TRANS VERSING THE SAME ROUTE ON THE RETURN JOURNEY SUBJECT TO THE FOLLOWING CONDITION: NO PICKING UP OF PASSENGERS AFTER LEAVING THE TAXI RANK ON THE FORWARD AND RETURN JOURNEY AND NO RANKING.

X56 KHAYELITSHA - FISH HOEK VIA BLUEROUTE MALL

FROM SITE C TRANSPORT INTERCHANGE SITUATED IN KHAYELITSHA, TURN LEFT INTO GOVAN MBEKI ROAD, RIGHT INTO STEVE BIKO ROAD, LEFT TO SWARTKLIP ROAD, RIGHT TO BADEN POWELL DRIVE AROUND TRAFFIC CIRCLE AT PRINCE GEORGE DRIVE, INTO ROYAL ROAD, INTO BEACH ROAD, INTO ATLANTIC ROAD MUIZENBERG, RIGHT INTO MAIN ROAD, LEFT INTO STEENBERG ROAD, LEFT ONTO SIMON VAN DER STEL (M3), LEFT INTO TOKAI OFF-RAMP, RIGHT INTO TOKAI ROAD TO EMBAYMENT IN TOKAI ROAD, RIGHT INTO MAIN ROAD TO FISH HOEK MAIN ROAD, LEFT INTO BEACH ROAD, LEFT INTO TAXI RANK AT FISH HOEK STATION AND RETURN FROM TAXI RANK FISH HOEK STATION, RIGHT INTO STATION ROAD AND RIGHT INTO MAIN ROAD. Y85 KHAYELITSHA SITE C - WYNBERG VIA PLANTATION ROAD

FROM TAXI RANK IN KHAYELITSHA SITE C OFF SOLOMON TSHUKU AVENUE, LEFT INTO JEFF MASEMOLE ROAD, LEFT INTO MEW WAY, LEFT ONTO N2 FREEWAY, LEFT ONTO R300 FREEWAY, RIGHT ONTO JAKES GERWEL DRIVE, LEFT INTO GOVAN MBEKI ROAD, INTO WETTON ROAD, LEFT INTO PLANTATION ROAD, LEFT INTO FERNESS ROAD, LEFT INTO OTTERY ROAD, RIGHT INTO ROSMEAD AVENUE, LEFT INTO WETTON ROAD, LEFT INTO MOROM RAOD TO TAXI RANK AT WYNBERG STATION AND RETURN ALONG WETTON ROAD TO GOVAN MBEKI ROAD, RIGHT INTO DUINEFONTEIN ROAD, LEFT ONTO JAKES GERWEL DRIVE, LEFT INTO R300 CAPE FLATS FREEWAY, RIGHT ONTO N2 FREEWAY, LEFT ONTO MEW WAY OFF-RAMP, RIGHT ONTO MEW WAY, RIGHT INTO JEFF MASEMOLA ROAD, RIGHT INTO SOLOMON TSHUKU AVENUE TO TAXI RANK IN SITE C KHAYELITSHA. Y86 KHAYELITSHA SITE C - CLAREMONT VIA JAN SMUTS DRIVE

FROM TAXI RANK IN KHAYELITSHA SITE C OFF SOLOMON TSHUKU AVENUE, LEFT INTO JEFF MASEMOLE ROAD, LEFT INTO MEW WAY, LEFT ONTO N2 FREEWAY, LEFT ONTO R300 FREEWAY, RIGHT INTO JAKES GERWEL DRIVE, LEFT INTO GOVAN MBEKI ROAD, RIGHT INTO JAN SMUTS STREET, LEFT INTO TURFHALL ROAD, RIGHT INTO PRINCE ARTHUR ROAD, LEFT INTO IMAM HARON ROAD, LEFT INTO STANHOPE, RIGHT INTO STATION ROAD TO TAXI RANK IN CLAREMONT AND RETURN ALONG THE SAME ROUTE. E9 KHAYELITSHA - EAST LONDON

FROM TAXI RANK AT THE TREK GARAGE IN KHAYELITSHA, INTO LANSDOWNE ROAD, LEFT INTO MEW WAY, RIGHT ONTO N2, ALONG N2 TO KING WILLIAMS TOWN, ALONG N2 TO THE AMALINDA OFF-RAMP IN EAST LONDON, PROCEED ALONG THE OFF-RAMP TO THE STOP STREET, TURN RIGHT INTO VOORTREKKER ROAD AND PROCEED ALONG VOORTREKKER ROAD WHICH BECOMES AMALINDA MAIN ROAD TO THE FRERE HOSPITAL, TURN RIGHT INTO LENNOX ROAD AND PROCEED TO THE 4 WAY STOP AT THE ORIENTAL PLAZA, PROCEED ALONG MILNER ROAD TO THE STOP STREET, TURN RIGHT INTO ST. JOHN'S ROAD TO THE ROBOT, THEN TURN LEFT INTO NORTH WEST EXPRESS WAY, PROCEED ALONG NORTH WEST EXPRESS WAY WHICH BECOMES BUFFALO STREET, TURN INTO EAST LONDON TAXI CITY RANK AND RETURN. E8 KHAYELITSHA - EAST LONDON

E8 KHAYELIISHA - EAST LONDON

FROM TAXI RANK AT THE TREK GARAGE IN KHAYELITSHA, INTO LANSDOWNE ROAD, LEFT INTO MEW WAY, RIGHT ONTO N2, ALONG N2 TO PORT ELIZABETH, INTO R72, ALONG R72 TO TAXI RANK IN EAST LONDON AND RETURN ALONG THE SAME ROUTE. M39 KHAYELITSHA - EAST LONDON

FROM KHAYELITSHA VIA SOMERSET WEST, SWELLENDAM, RIVERSDALE, GEORGE, KNYSNA, HUMANSDORP, PORT ELIZABETH, GRAHAMSTOWN, PEDDIE, KING WILLIAM'S TOWN TO EAST LONDON AND RETURN SUBJECT TO THE CONDITION THAT NO PERSONS MAY BE PICKED UP ON THE FORWARD JOURNEY AFTER LEAVING KHAYELITSHA AND ON THE RETURN JOURNEY NO PERSONS TO BE PICKED UP AFTER LEAVING EAST LONDON AND NOT SET DOWN BEFORE REACHING KHAYELITSHA.

O64 KHAYELITSHA - EAST LONDON

FROM KHAYELITSHA, LEFT INTO MEW WAY, RIGHT ONTO N2, PAST SOMERSET WEST, GRABOUW, CALEDON, SWELLENDAM, RIVERSDALE, GEORGE, KNYSNA, HUMANSDORP, PORT ELIZABETH, GRAHAMSTOWN, FORT BEAUFORT, ALICE, KING WILLIAMS TOWN, MDANTSANE TO EAST LONDON AND RETURN THE SAME ROUTE. M41 KHAYELITSHA - EAST LONDON

FROM KHAYELITSHA VIA PAARL, WORCESTER, TOUWSRIVER, LAINGSBURG, LEEU GAMKA. BEAUFORT WEST, ABERDEEN, PEARSTON, SOMERSET EAST, COOKHOUSE, ADELAIDE, FORT BEAUFORT TO MDALA AND FROM TANDALA TO EAST LONDON VIA KING WILLIAM'S TOWN AND RETURN SUBJECT TO THE CONDITION THAT NO PERSONS MAY BE PICKED UP ON THE FORWARD JOURNEY AFTER LEAVING KHAYELITSHA AND ON THE RETURN JOURNEY NO PERSONS MAY BE SET DOWN BEFORE REACHING KHAYELITSHA. 536 KHAYELITSHA - UMTATA

FROM THE TREK GARAGE IN LANSDOWNE ROAD KHAYELITSHA, LEFT INTO MEW WAY, LEFT ONTO N2, LEFT ONTO R300, ONTO N1, ALONG N1 UNTIL BEAUFORT WEST, RIGHT INTO R61, ALONG R61 UNTIL UMTATA, R61 BECOMES MAIN ROAD UMTATA TO TAXI RANK IN MAIN ROAD UMTATA AND RETURN ALONG THE SAME ROUTE. 537 KHAYELITSHA - EAST LONDON

FROM THE TREK GARAGE IN LANSDOWNE ROAD KHAYELITSHA, LEFT INTO MEW WAY, LEFT ONTO N2, LEFT ONTO R300, ONTO N1, ALONG N1 UNTIL BEAUFORT WEST, RIGHT INTO R61, ALONG R61 TOWARDS GRAAFF REINETTE, TURN RIGHT TO PORT ELIZABETH, THROUGH JANSENVILLE, SOMERSET EAST, ADELAIDE, FORT BEAUFORT, MADALA, ALICE, KING WILLIAMS TOWN TO EAST LONDON AND RETURN ALONG THE SAME ROUTE. F55 KHAYELITSHA - KING WILLIAMS TOWN

FROM TAXI RANK AT THE TREK GARAGE IN KHAYELITSHA, INTO LANSDOWNE ROAD, LEFT INTO MEW WAY, RIGHT ONTO N2, ALONG N2 TO KING WILLIAMSTOWN AND RETURN ALONG THE SAME ROUTE.

L79 KHAYELITSHA - LADY FRERE

FROM TAXI RANK AT THE TREK GARAGE IN LANSDOWNE ROAD KHAYELITSHA, LEFT INTO MEW WAY, LEFT ONTO R300, ONTO N1 ALONG N1 TO BEAUFORT WEST INTO DONKIN STREET, RIGHT INTO VOORTREKKER STREET, INTO R61, ALONG R61 TO ABERDEEN, LEFT ONTO R57 TO GRAAF REINET, THEN ALONG THE R61 TO QUEENSTOWN, STRAIGHT TO LADY FRERE AND RETURN THE SAME ROUTE. L80 KHAYELITSHA - WILLOWVALE

FROM TAXI RANK AT THE TREK GARAGE IN LANSDOWNE ROAD KHAYELITSHA, LEFT INTO MEW WAY, LEFT ONTO R300, ONTO N1 ALONG N1 TO BEAUFORT WEST, INTO DONKIN STREET, RIGHT INTO VOORTREKKER STREET, INTO R61, ALONG R61 TO ABERDEEN, LEFT ONTO R57 TO GRAAFF REINET, THEN ALONG THE R61 TO QUEENSTOWN, COFIMVABA, TSOMO, NGQAMAKHWE, BUTTERWORTH, IDUTYWA STRAIGHT TO WILLOWVALE AND RETURN.

M51 KHAYELITSHA - MATATIELE

FROM TAXI RANK AT THE TREK GARAGE IN LANSDOWNE ROAD KHAYELITSHA. LEFT INTO MEW-WAY, LEFT ONTO R300, ONTO N1 ALONG N1 TO BEAUFORT WEST, INTO DONKIN STREET, RIGHT INTO VOORTREKKER STREET, INTO R61 TO ABERDEEN, LEFT ONTO R57 TO GRAAFF REINET, LEFT ONTO N10 TO MIDDELBURG, LEFT ONTO R58 TO STEYNSBURG, MOLTENO, DORDRECHT, ELLIOT, INDWE, MACLAER, MOUNT FLETCHER STRAIGHT TO MATATIELE AND RETURN THE SAME ROUTE. M44 KHAYELITSHA - MATATIELE

FROM THE TAXI RANK AT THE TREK GARAGE IN LANSDOWNE ROAD KHAYELITSHA, LEFT INTO MEW WAY, LEFT ONTO R300, ONTO N1 ALONG N1 TO BEAUFORT WEST, INTO DONKIN STREET, RIGHT INTO VOORTREKKER STREET, ONTO R61 TO ABERDEEN, LEFT ONTO R57 TO GRAAF REINETT, LEFT ONTO N10 TO MIDDELBURG, LEFT ONTO R58 TO STEYNSBURG, MOLTENO, DORDRECHT, ELLIOT, INDWE, MACLEAR, MOUNT FLETCHER STRAIGHT TO MATATIELE AND RETURN THE SAME ROUTE. E98 KHAYELITSHA - UMTATA

FROM THE TAXI RANK AT THE TREK GARAGE IN LANSDOWNE ROAD KHAYELITSHA, LEFT INTO MEW WAY, LEFT ONTO R300, ONTO N1, ALONG N1 TO BEAUFORT WEST, INTO DONKIN STREET, RIGHT INTO VOORTREKKER STREET, INTO R61, ALONG R61 TO ABERDEEN, LEFT ONTO R57 TO GRAAFF REINET, THEN ALONG THE R61 TO QUEENSTOWN, RIGHT INTO ROBERTSON ROAD, RIGHT INTO CALDERWOOD STREET TO TAXI RANK IN CALDERWOOD STREET QUEENSTOWN, INTO R61 TO TAXI RANK IN UMTATA AND RETURN ALONG THE SAME ROUTE.

E99 KHAYELITSHA - MDANTSANE

FROM THE TREK GARAGE IN LANSDOWNE ROAD KHAYELITSHA, LEFT INTO MEW WAY, LEFT ONTO N2, LEFT ONTO R300, ONTO N1, ALONG N1 TO BEAUFORT WEST, RIGHT INTO R61, ALONG R61 TOWARDS GRAAFF REINETTE, TURN RIGHT TO PORT ELIZABETH, THROUGH JANSENVILLE, SOMERSET EAST, ADELAIDE, FORT BEAUFORT, MADALA, ALICE, KING WILLIAMS TOWN TO MDANTSANE AND RETURN ALONG THE SAME ROUTE SUBJECT TO THE CONDITION THAT ON THE FORWARD JOURNEY NO PASSENGERS ARE PICKED -UP AFTER LEAVING KHAYELITSHA AND ON THE RETURN JOURNEY NO PASSENGERS ARE DROPPED-OFF BEFORE REACHING KHAYELITSHA. O60 KHAYELITSHA - MDANTSANE

FROM KHAYELITSHA LEFT INTO MEW WAY, LEFT ONTO R300, RIGHT ONTO N1 ALONG N1 TO BEAUFORT WEST RIGHT ONTO R61 TO ABERDEEN, RIGHT ONTO R63 TO KEISKAMMAHOEK, PROCEED ALONG R352 TO TANDALA, LEFT ONTO N2 TO KING WILLIAMS TOWN, RIGHT INTO WELLINGTON STREET TO TAXI RANK IN KING WILLIAMS TOWN, MDANTSANE AND RETURN THE SAME ROUTE. O61 KHAYELITSHA - MDANTSANE

FROM KHAYELITSHA LEFT INTO MEW WAY, RIGHT ONTO N2, PAST SOMERSET WEST, GRABOUW, CALEDON, SWELLENDAM, RIVERSDALE, GEORGE, KNYSNA, HUMANSDORP, PORT ELIZABETH, GRAHAMSTOWN TO FISH RIVER NEAR PEDDIE AND RAY TO KING WILLIAMS TOWN MDANTSANE AND RETURN THE SAME ROUTE. 062 KHAYELITSHA - UMTATA

FROM KHAYELITSHA, LEFT ONTO R300, ONTO N1 ALONG N1 TO BEAUFORT WEST, RIGHT ONTO R61 TOWARDS GRAAF REINET, PEARSTON, THROUGH JANSENVILLE, SOMERSET EAST, ADELAIDE, FORT BEAUFORT, MADALA, ALICE, KING WILLIAMS TOWN, BISHO, KOMGA, BUTTERWORTH, IDUTYWA, UMTATA AND RETURN THE SAME ROUTE. O63 KHAYELITSHA - QUEENSTOWN

FROM KHAYELITSHA, LEFT ONTO R300 ONTO N1, ALONG N1 TO BEAUFORT WEST, RIGHT INTO R61 TOWARDS GRAAF REINET, PEARSTON THROUGH JANSENVILLE, SOMERSET EAST, ADELAIDE, FORT BEAUFORT, TURN LEFT SEYMOUR, SADA, WHITTLESEA, CATHCART, QUEENSTOWN AND RETURN THE SAME ROUTE. C38 KHAYELITSHA - QUEENSTOWN

FROM THE TAXI RANK AT THE TREK GARAGE IN LANSDOWNE ROAD KHAYELITSHA, LEFT INTO MEW WAY, LEFT ONTO R300, ONTO N1, ALONG N1 TO BEAUFORT WEST, INTO DONKIN STREET, RIGHT INTO VOORTREKKER STREET, INTO R61, ALONG R61 TO ABERDEEN, LEFT ONTO R57 TO GRAAFF REINET, THEN ALONG THE R61 TO QUEENSTOWN, RIGHT INTO ROBERTSON ROAD, RIGHT INTO CALDERWOOD STREET TO TAXI RANK IN CALDERWOOD STREET QUEENSTOWN AND RETURN ALONG THE SAME ROUTE. F44 KHAYELITSHA - IDUTYWA

FROM TAXI RANK AT TREK GARAGE IN LANSDOWNE ROAD KHAYELITSHA, LEFT INTO MEW

WAY, LEFT ONTO N2, ALONG N2 TO R300, ONTO R300 TO N1, ONTO N1 TO WORCESTER, RIGHT ONTO R60 THROUGH ROBERTSON AND ASHTON, RIGHT TO SWELLENDAM, LEFT ONTO N2, ALONG N2 TO COLCHESTER, RIGHT INTO R72 TO EAST LONDON, LEFT ONTO N2 TO IDUTYWA AND RETURN ALONG THE SAME ROUTE. L80 KHAYELITSHA - WILLOWVALE

FROM TAXI RANK AT THE TREK GARAGE IN LANSDOWNE ROAD KHAYELITSHA, LEFT INTO MEW WAY, LEFT ONTO R300, ONTO N1 ALONG N1 TO BEAUFORT WEST, INTO DONKIN STREET, RIGHT INTO VOORTREKKER STREET, INTO R61, ALONG R61 TO ABERDEEN, LEFT ONTO R57 TO GRAAFF REINET, THEN ALONG THE R61 TO QUEENSTOWN, COFIMVABA, TSOMO, NGQAMAKHWE, BUTTERWORTH, IDUTYWA STRAIGHT TO WILLOWVALE AND RETURN.

E97 KHAYELITSHA - MDANTSANE

FROM TAXI RANK AT THE TREK GARAGE IN KHAYELITSHA, INTO LANSDOWNE ROAD, LEFT INTO MEW WAY, RIGHT ONTO N2, ALONG N2 TO PORT ELIZABETH, INTO R72, ALONG R72 TO TAXI RANK IN MDANTSANE AND RETURN ALONG THE SAME ROUTE SUBJECT TO THE CONDITION THAT ON THE FORWARD JOURNEY NO PASSENGERS ARE PICKED -UP AFTER LEAVING KHAYELITSHA AND ON THE RETURN JOURNEY NO PASSENGERS ARE DROPPED-OFF BEFORE REACHING KHAYELITSHA. F61 KHAYELITSHA - TELLE BRIDGE

FROM TAXI RANK AT TREK GARAGE IN LANSDOWNE ROAD KHAYELITSHA, LEFT INTO MEW WAY, LEFT ONTO N2, ALONG N2 TO R300, ONTO R300 TO N1, ONTO N1 TO COLESBERG, RIGHT ONTO R58 TO LADY GREY, RIGHT ONTO R393 TO STERKSPRUIT ONTO PALMIET AT TELLE BRIDGE AND RETURN ALONG THE SAME ROUTE. E20 KHAYELITSHA - TSOLO

FROM TAXI RANK AT THE TREK GARAGE KHAYELITSHA, INTO LANSDOWNE ROAD, LEFT INTO MEW WAY, LEFT ONTO N2, ALONG N2, LEFT ONTO R300 TOWARDS N1, ONTO N1, ALONG N1 TO RICHMOND, RIGHT ONTO R398, ALONG R398 TO MIDDELBURG, ONTO R56, ALONG R56 TO INDWE, RIGHT ONTO R396, ALONG R396 TO TAXI RANK AT TSOLO AND RETURN ALONG THE SAME ROUTE.

S52 KHAYELITSHA - EAST LONDON

FROM KHAYELITSHA , LEFT INTO LANSDOWNE ROAD, LEFT INTO MEW WAY, LEFT ONTO N2 OFF-RAMP TO THE R300, ONTO THE N1 PROCERED ALONG THE N1 TO BEAYFORT WEST, RIGHT INTO R61 TOWARDS GRAAF REINET, PEARSTON THROUGH JANSENVILLE, SOMERSET EAST, ADELAIDE, ALICE, FORT BEAUFORT, MADALA, KING WILLIAMS TOWN, BISHO, MDANTSANE, EAST LONDON AND RETURN ALONG THE SAME ROUTE. S37 KHAYELITSHA - EAST LONDON

FROM KHAYELITSHA, LEFT INTO LANSDOWNE ROAD, LEFT INTO MEW WAY, LEFT ONTO N2 OFF-RAMP TO THE R300, ONTO THE N1 PROCEED ALONG THE N1 TO BEAUFORT WEST, RIGHT INTO R61 TOWARDS GRAAF REINET, PEARSON THROUGH JANSENVILLE, SOMERSET EAST, ADELAIDE, ALICE, FORT BEAUFORT, MADALA, KING WILLIAMS TOWN, BISHO, MDANTSANE, EAST LONDON AND RETURN ALONG THE SAME ROUTE. S74 KHAYELITSHA - TELLE BRIDGE

FROM KHAYELITSHA, LEFT INTO LANSDOWNE ROAD, LEFT INTO MEW WAY, LEFT ONTO N2 OFF-RAMP TO THE R300, ONTO THE N1 PROCEED ALONG THE N1 TO BEAUFORT WEST, THREE SISTERS, RICHMOND, HANOVER, COLESBURG, VENTERSTAD, BURGERSDORP, ALIWAL NORTH, LADY GREY, RIGHT ONTO R393 TO STERKSPRUIT, PALMIET AT TELLE BRIDGE AND RETURN. W25 KHAYELITSHA - UMTATA

FROM KHAYELITSHA SITE C LONG DISTANCE MINIBUS TAXI RANK, SITUATED OFF SOLOMON TSHUKU AVENUE, LEFT INTO SOLOMON TSHUKU, LEFT INTO JEPHTA K MASEMOLA ROAD, LEFT ONTO MEW WAY, LEFT ONTO N2 OFF-RAMP ONTO THE N2, PROCEED STRAIGHT ALONG THE N2, RIGHT ONTO R300 OFF-RAMP STRAIGHT ONTO THE R300, RIGHT ONTO N1 OFFRAMP, PROCEED STRAIGHT ONTO THE N1 TOWARDS BEAUFORT WEST, ABERDEEN, GRAAFF-REINET, CRADOCK, SADA, QUEENSTOWN, COFIMVABA, TSOMO, BUTTERWORTH, IDUTYWA, CENTANE, WILLOWVALE TO UMTATA AND RETURN ALONG THE SAME ROUTE. W24 KHAYELITSHA - UMTATA

FROM KHAYELITSHA SITE C LONG DISTANCE MINIBUS TAXI RANK, SITUATED OFF SOLOMON TSHUKU AVENUE, LEFT INTO SOLOMON TSHUKU, LEFT INTO JEPHTA K MOSEMELA ROAD, LEFT ONTO MEW WAY, LEFT ONTO N2 OFF-RAMP ONTO THE N2, PROCEED STRAIGHT ALONG THE N2, RIGHT ONTO R300 OFF-RAMP STRAIGHT ONTO THE R300, RIGHT ONTO N1 OFFRAMP, PROCEED STRAIGHT ONTO THE N1 0FF-RAMP, PROCEED STRAIGHT ONTO THE N1 TOWARDS BEAUFORT WEST, ABERDEEN, GRAAFF-REINET, CRADOCK, SADA, QUEENSTOWN, COFIMVABA, ENGCOBO TO UMTATA AND RETURN ALONG THE SAME ROUTE.

R30 KHAYELITSHA - UMTATA

FROM KHAYELITHSA LEFT INTO LANSDOWNE ROAD LEFT INTO MEW WAY LEFT ONTO N2 OFF RAMP TO THE R300 ONTO N1 TO BEAUFORT WEST RIGHT ONTO R61 TOWARDS GRAAF REINET, PEARSTON THROUGH JANSENVILLE, SOMERSET EAST, ADELAIDE, ALICE, FORT BEAUFORT, MADALA, KING WILLIAMS TOWN, BISHO, MDANTSANE, EAST LONDON AND RETURN ALONG THE SAME ROUTE. R28 KHAYELITSHA - TSOLO

FROM KHAYELITSHA LEFT INTO LANSDOWNE ROAD LEFT INTO MEW WAY LEFT ONTO N2 OFF RAMP TO THE R300 ONTO N1 TO BEAUFORT WEST INTO DONKIN STREET RIGHT INTO VOORTREKKER ROAD INTO R61 TO ABERDEEN LEFT ONTO R57 TO GRAAF REINET LEFT ONTO N10 TO MIDDELBURG LEFT ONTO R58 TO STEYNBURG, MOLTENO, DORDRECHT, ELLIOT, MACLEAR, TSOLO AND RETURN ALONG THE SAME ROUTE. S75 KHAYELITSHA - UMTATA

FROM KHAYELITSHA, LEFT INTO LANSDOWNE ROAD, LEFT INTO MEW WAY, LEFT ONTO N2 OFF-RAMP TO THE R300, ONTO N1 TO BEAUFORT WEST INTO DONKIN STREET, RIGHT INTO VOORTREKKER ROAD INTO R61 ALONG R61 TO ABERDEEN, LEFT ONTO R57 TO GRAAFF REINET THEN ALONG THE R61 TO QUEENSTOWN, COFIMVABA, ENGCOBO STRAIGHT TO UMTATA AND RETURN. S39 KHAYELITSHA - UMTATA

FROM KHAYELITSHA, LEFT INTO LANSDOWNE ROAD, LEFT INTO MEW WAY, LEFT ONTO N2 OFFRAMP TO THE R300, ONTO N1 TO BEAUFORT WEST INTO DONKIN STREET, RIGHT INTO VOORTREKKER ROAD INTO R61 ALONG R61 TO ABERDEEN, LEFT ONTO R57 TO GRAAF REINET THEN ALONG THE R61 TO QUEENSTOWN, COFIMVABA, ENGCOBO STRAIGHT TO UMTATA AND RETURN. E79 KUWAIT - HARARE

FROM TAXI RANK IN SITE C KUWAIT, LEFT INTO SOLOMON TSHUKU STREET, LEFT INTO MAPHONGWANA AVENUE, RIGHT INTO LANSDOWNE ROAD, INTO LUZUKO AND DRIFTSAND, INTO OLD FAURE ROAD, BACK INTO LANSDOWNE ROAD, RIGHT INTO MEW WAY, LEFT INTO PAMA ROAD, RIGHT INTO KUSANA ROAD, RIGHT INTO MAKABENI ROAD, LEFT INTO SPINE ROAD, LEFT INTO NTLAZANE ROAD, RIGHT INTO STEVE BIKO ROAD, LEFT INTO BUKWAYO ROAD, RIGHT INTO NCUMO ROAD, RIGHT INTO FUNZA STREET, INTO KUYASA, INTO WALTER SISULU ROAD, INTO MAKAYA OSCAR MPETHA, INTO TAMBO ROAD, INTO BATANDWA NDONDO ROAD TO HARARE AND RETURN ALONG THE SAME ROUTE. E80 KUWAIT - MAKAZA

FROM TAXI RANK IN SITE C KUWAIT, LEFT INTO SOLOMON TSHUKU STREET, LEFT INTO MAPHONGWANA AVENUE, RIGHT INTO LANSDOWNE ROAD, INTO LUZUKO AND DRIFTSAND, INTO OLD FAURE ROAD, BACK INTO LANSDOWNE ROAD, RIGHT INTO MEW WAY, LEFT INTO PAMA ROAD, RIGHT INTO KUSANA ROAD, RIGHT INTO MAKABENI ROAD, LEFT INTO SPINE ROAD, INTO LWANDLE DRIVE, INTO ALBERTINA SISULU, INTO MONGEZI ROAD, INTO LAWULO, RIGHT INTO LANSDOWNE ROAD, INTO TUTU AVENUE, RIGHT INTO LINDELA ROAD TO MAKAZA AND RETURN ALONG THE SAME ROUTE. E81 KUWAIT - MACASSAR

FROM TAXI RANK IN SITE C KUWAIT, RIGHT INTO SOLOMON TSHUKU STREET, LEFT

INTO LANSDOWNE ROAD, RIGHT INTO MEW WAY, LEFT INTO PAMA ROAD, LEFT INTO BONGA DRIVE (M45), INTO SULANI DRIVE, INTO NYATHI AVENUE, INTO LANSDOWNE ROAD, RIGHT INTO FUKUTHA ROAD, INTO CEKECHA ROAD TO MACASSAR AND RETURN ALONG THE SAME ROUTE. OP.8431442. (2) RAJAP NAZIEROEDIEN N N ID NO 8201175101084. (3) DISTRICT: GANYESA. POSTAL ADDRESS: 54 WALLACE STREET, GOODWOOD, 7460. (4) NEW APPLICATION. (5) 1 X 5 PASSENGERS. (6) THE CONVEYANCE OF OTHER. (7) AUTHORITY: METERED TAXI SERVICE FROM THE HOLDER'S PLACE OF BUSINESS SITUATED AT NUMBER 54 WALLACE STREET, GOODWOOD TO PLACES WITHIN A RADIUS OF 35 KILOMETRES AND RETURN TARIFFS START(FLAG FALL): R15 00 RATE-PER KILOMETRE: R13.00 WAITING RATE-PER HOUR: R60.00 OP.8431446. (2) LEGGITT JULIAN MARTIN JM ID NO 6208035210080. (3) DISTRICT: PAARL. POSTAL ADDRESS: 1 CONSERTO STREET, GROENHEUWEL, PAARL, 7646. (4) NEW APPLICATION. (5) 1 X 13 PASSENGERS. (6) THE CONVEYANCE OF OTHER. (7) AUTHORITY: SCHOLAR SERVICE THE CONVEYANCE OF LEARNERS FROM THEIR PLACES OF RESIDENCE IN GREENHILLS, PAARL TO THEIR SCHOOLS NAMELY KLEIN NEDERBURG SECONDARY AND MARY HELP OF CHRISTIANS PRIMARY SCHOOL AND RETURN ALONG THE SAME ROUTE. TIME TABLE _____ MORNING: 07H00 - 08H00 13H00 - 14H30 AFTERNOON: CHARTER SERVICE FROM THEIR PLACE OF BUSINESS SITUATED AT NUMBER 3 INTERLUDE STREET, GREENHILLS, PAARL TO POINTS WITHIN THE REPUBLIC OF SOUTH AFRICA AND RETURN. STAFF SERVICE THE CONVEYANCE OF STAFF FROM THEIR PLACE OF RESIDENCE SITUATED IN GREENHILLS AND NEW ORLEANS TO THEIR PLACE OF EMPLOYMENT NAMELY SUPERSPAR ON CORNER OF BROADWAY AND VAN STEL, PAARL EAST AND RETURN ALONG THE SAME ROUTE. TIME TABLE MORNING: 08H00 - 09H00 AFTERNOON: 18H00 - 19H00 OP.8431447. (2) DYALVANE BONIWE B ID NO 6303210856086. (3) DISTRICT: BELLVILLE. POSTAL ADDRESS: 13 YANTOLO STREET, PHASE 3 LUSAKA, NYANGA, 7755. (4) NEW APPLICATION. (5) 1 X 14 PASSENGERS. (6) THE CONVEYANCE OF TAXI PASSENGERS. (7) AUTHORITY: 1 BELLVILLE - DURBANVILLE FROM TAXI RANK AT BELLVILLE, LEFT INTO STATION ROAD, RIGHT INTO DURBAN ROAD WHICH BECOMES WILLIE VAN SCHOOR ROAD, LEFT INTO BILL BEZUIDENHOUT ROAD, RIGHT INTO TYGER VALLEY CENTRE, RIGHT INTO OLD OAK ROAD, LEFT INTO DURBANVILLE ROAD, RIGHT INTO WELLINGTON ROAD, LEFT INTO NEW STREET, RIGHT INTO DURBANVILLE TAXI RANK AND RETURN ALONG THE SAME ROUTE. OP.8431453. (2) MATHOMANE MAYEKI M ID NO 7201019189080. (3) DISTRICT: WYNBERG. POSTAL ADDRESS: F3135 HLATHI STREET, NYANGA EAST, 7755. (4) NEW APPLICATION. (5) 1 X 16 PASSENGERS. (6) THE CONVEYANCE OF OTHER. (7) AUTHORITY: CHARTER SERVICE FROM A PLACE OF BUSINESS SITUATED AT BLOCK N220, UNIT 5 HLATHI STREET, NYANGA TO POINTS WITHIN THE REPUBLIC OF SOUTH AFRICA AND RETURN. OP.8431456. (2) MFENGU ASITANDILE A ID NO 9403125314085. (3) DISTRICT: WELLINGTON. POSTAL ADDRESS: 6 ELUXOLWENI STREET, NEW REST, WELLINGTON, 7655. (4) NEW APPLICATION. (5) 1 X 15

STAFF SERVICES

THE CONVEYANCE OF EMPLOYEES/STAFF FROM THEIR PLACES OF RESIDENCE SITUATED IN MBEKWENI IN PAARL TO THEIR PLACES OF EMPLOYMENT AT DE VILLIERS CHOCOLATE FACTORY IN SIMONDIUM AND RETURN ALONG THE SAME ROUTE. TIME TABLE MORNING: 05H00 - 07H30 AFTERNOON: 17H00 - 19H00 SCHOLAR SERVICES THE CONVEYANCE OF LEARNERS FROM THEIR PLACE OF RESIDENCES SITUATED IN WELLINGTON / NEW REST TO THEIR RESPECTIVE SCHOOLS NAMELY LANGABUYA PRIMARY SCHOOL, NOORDEN PAARL HIGH SCHOOL, BERGRIVIER HIGH SCHOOL AND MBEKWENI PRIMARY SCHOOL AND RETURN ALONG THE SAME ROUTE. TIME TABLE MORNING: 06H00 - 08H15 AFTERNOON: 12H00 - 16H00 CHARTER SERVICES FROM HOLDER'S PLACE OF BUSINESS SITUATED AT 6 NEW REST, ELUXOLWENI STREET, WELLINGTON TO POINTS WITHIN THE REPUBLIC OF SOUTH AFRICA AND RETURN ALONG THE SAME ROUTE. OP.8431464. (2) KRAQA LUVUYO L ID NO 6501135629088. (3) DISTRICT: CALEDON. POSTAL ADDRESS: P.O. BOX 424, GONIWE PARK, VILLIERSDORP, 6848. (4) ADDITIONAL AUTHORITY, PERMIT NO. 521047/12 FROM KRAQA LUVUYO L (15 X PASSENGERS, DISTRICT: CALEDON). (5) 1 X 15 PASSENGERS. (6) THE CONVEYANCE OF TAXI PASSENGERS. (7) AUTHORITY: Permit No. 521047/12 ADDITIONAL AUTHORITY MINIBUS TAXI SERVICES J47 VILLIERSDORP - GRABOUW FROM TAXI RANK IN MAIN STREET, VILLIERSDORP ONTO R43 PROCEED TO TAXI RANK AT GRABOUW AND RETURN EMPTY. OP.8431465. (2) KRAQA LUVUYO L ID NO 6501135629088. (3) DISTRICT: CALEDON. POSTAL ADDRESS: P.O. BOX 424, GONIWE PARK, VILLIERSDORP, 6848. (4) ADDITIONAL AUTHORITY, PERMIT NO. 1872409/2 FROM KRAQA LUVUYO L (15 X PASSENGERS, DISTRICT: CALEDON). (5) 1 X 15 PASSENGERS. (6) THE CONVEYANCE OF TAXI PASSENGERS. (7) AUTHORITY: Permit No. 1872409/2 ADDITIONAL AUTHORITY MINI BUS TAXI SERVICE _____ AA9 VIILIERSDORP - VYEBOOM

FROM VILLIERSDORP TAXI RANK, LEFT TO PICK UP AND DROP OFF AT OK FOOD, VYEBOOM RUSTFONTEIN FARM, IDEA FRUIT FARM, CHILTREN FARM, VYEBOOM SHOP, GRAYMEAD FARM, DIE ERF, EERSTE HOOP, TWAALFONTEIN, OUTOL, QUEEN ANN, MORESON TRUST, PIERRE FARM AND DROSTERSNES ALONG NUWEBERG ROAD AND RETURN TO VILLIERSDORP ALONG THE SAME ROUTE TO VILLIERSDORP TAXI RANK. OP.8431466. (2) GRIFFITHS ADAM A ID NO 7409065276087. (3) DISTRICT: PAARL. POSTAL ADDRESS: 6 STEIN STREET, PAARL, PAARL, 7646. (4) NEW APPLICATION. (5) 1 X 15 PASSENGERS. (6) THE CONVEYANCE OF OTHER. (7) AUTHORITY: SCHOLAR SERVICE

THE CONVEYANCE OF LEARNERS FROM THEIR PLACES OF RESIDENCE IN PAARL TO THEIR SCHOOL NAMELY PAARLZICHT PRIMARY, NEDERBURG PRIMARY, PAULUS JOUBERT HIGH AND MAGNOLIA PRIMARY SCHOOL AND RETURN ALONG THE SAME ROUTE. TIME TABLE MORNING: 06H30 - 08H30 AFTERNOON: 12H30 - 16H30 OP.8431467. (2) MINNAAR CHERYLDINE SPECIALINE CS ID NO 7201060024087. (3) DISTRICT: PAARL. POSTAL ADDRESS: 10 SOLOMONS STREET, LANTANA, PAARL EAST, 7646. (4) NEW APPLICATION. (5) 1 X 9 PASSENGERS. (6) THE CONVEYANCE OF OTHER. (7) AUTHORITY: SCHOLAR SERVICE THE CONVEYANCE OF LEARNERS FROM THEIR PLACES OF RESIDENCE IN PAARL TO THEIR SCHOOL NAMELY NEW ORLEANS PRIMARY, DALWEIDE PRIMARY, GROENHEUWEL PRIMARY, LA ROCHELLE GIRLS PRIMARY, PAARLZICHT PRIMARY AND KLEIN NEDERBURG SECONDARY SCHOOL. TIME TABLE MORNING: 06H00 - 08H00 AFTERNOON: 12H00 - 16H00 OP.8431468. (2) VAN HEERDEN DANIEL D ID NO 6908265028082. (3) DISTRICT: ROBERTSON. POSTAL ADDRESS: 13 EERSTE LAAN, SONSKYN, ROBERTSON, 6705. (4) NEW APPLICATION. (5) 1 X 6 PASSENGERS. (6) THE CONVEYANCE OF OTHER. (7) AUTHORITY: SCHOLAR SERVIĆES THE CONVEYANCE OF LEARNERS FROM THEIR PLACE OF RESIDENCES SITUATED IN ROBERTSON TO THEIR RESPECTIVE SCHOOLS NAMELY LANGEREBERG SECONDARY SCHOOL, DAGBREEK LAERSKOOL AND ANN FREDERICKS PRE PRIMARY SCHOOL AND RETURN ALONG THE SAME ROUTE. TIME TABLE -----MORNING: 06H00 - 08H00 AFTERNOON: 12H00 - 16H00 CHARTER SERVICES FROM HOLDER'S PLACE OF BUSINESS SITUATED AT 13 EERSTE LAAN, SONSKYN, ROBERTSON TO POINTS WITHIN THE REPUBLIC OF SOUTH AFRICA AND RETURN ALONG THE SAME ROUTE. OP.8431481. (2) DUBE SIKHANGELE KELEBONE SK SK ID NO 8112090728085. (3) DISTRICT: KUILSRIVIER. POSTAL ADDRESS: 94 FOREST DALE, OLD PAARL ROAD, BRACKENFELL, 7570. (4) NEW APPLICATION. (5) 1 X 16 PASSENGERS. (6) THE CONVEYANCE OF OTHER. (7) AUTHORITY: CHARTER SERVICE FROM A PLACE OF BUSINESS SITUATED AT 94 FOREST DALE VILLA, OLD PAARL ROAD. BRACKENFELL TO POINTS WITHIN THE REPUBLIC OF SOUTH AFRICA AND RETURN. SCHOLAR SERVICE THE CONVEYANCE OF LEARNERS FROM THEIR PLACE OF RESIDENCES IN BRACKENFELL TO THEIR SCHOOL NAMELY CLAREMONT HIGH SCHOOL AND RETURN. TIME TABLE MORNINGS - 06H00-08H00 AFTERNOONS - 12H00-16H00 OP.8431497. (2) LITHOLI ZWELETHU Z Z ID NO 7003066430080. (3) DISTRICT: WYNBERG. POSTAL ADDRESS: 41268 THETHA STREET, MAKHAZA, KHAYELITSHA, 7784. (4) NEW APPLICATION. (5) 1 X 16 PASSENGERS. (6) THE CONVEYANCE OF OTHER. (7) AUTHORITY: SCHOLAR SERVICE THE CONVEYANCE OF LEARNERS FROM THEIR PLACES OF RESIDENCE IN MAKHAZA, KHAYELITSHA TO THEIR SCHOOL NAMELY INTSHAYELELO PUBLIC PRIMARY SCHOOL AND RETURN ALONG THE SAME ROUTE. TIME TABLE MORNING: 06H00 - 08H00 AFTERNOON: 12H00 - 16H00 CHARTER SERVICE

FROM THEIR PLACE OF BUSINESS SITUATED AT NUMBER 41268 THETHA STREET. MAKHAZA, KHAYELITSHA TO POINTS WITHIN THE REPUBLIC OF SOUTH AFRICA AND RETURN. OP.8431501. (2) MKHULU1 AND SIYA TRANSPORT SERVICES ID NO 201654504707. (3) DISTRICT: WYNBERG. POSTAL ADDRESS: 3 VOKWANA STREET, SETTLERS, LANGA, 7455. (4) NEW APPLICATION. (5) 1 X 16 PASSENGERS. (6) THE CONVEYANCE OF ORGANISED PARTIES. (7) AUTHORITY: CHARTER SERVICES FROM HOLDER'S PLACE OF BUSINESS SITUATED AT 3 VOKWANA STREET, SETTLER'S PLACE, LANGA TO POINTS WITHIN THE REPUBLIC OF SOUTH AFRICA AND RETURN ALONG THE SAME ROUTE. OP.8431515. (2) ALLIE WAHIEB W W ID NO 7806075146087. (3) DISTRICT: CAPE TOWN. POSTAL ADDRESS: 27 VALK ROAD, BRIDGETOWN, ATHLONE, 7764. (4) NEW APPLICATION. (5) 1 X 5 PASSENGERS. (6) THE CONVEYANCE OF OTHER. (7) AUTHORITY: METERED TAXI SERVICE FROM THE HOLDER'S PLACE OF BUSINESS SITUATED AT 27 VALK ROAD, BRIDGETOWN, ATHLONE TO PLACES WITHIN A RADIUS OF 35 KILOMETRES AND RETURN. TARIFFS START (FLAG FALL).....R15.00 RATE PER KILOMETRE......R13.00 WAITING RATE PER HOUR......R60.00 OP.8431520. (2) NKURUNZIZA GENERAL TRADING AND PROJECTS ID NO 201113160107. (3) DISTRICT: GOODWOOD. POSTAL ADDRESS: 38 AVENUE, MAITLAND, CAPE TOWN, 7405. (4) NEW APPLICATION. (5) 1 X 4 PASSENGERS. (6) THE CONVEYANCE OF OTHER. (7) AUTHORITY: METERED TAXI SERVICE FROM THE HOLDER'S PLACE OF BUSINESS SITUATED AT 38TH AVENUE, MAITLAND, CAPE TOWN 8001 TO PLACES WITHIN A RADIUS OF 35 KILOMETRES AND RETURN. TARIFFS START (FLAG FALL).....R15.00 RATE PER KILOMETRE.....R13.00 WAITING RATE PER HOUR......R60.00 OP.8431521. (2) NKURUNZIZA GENERAL TRADING AND PROJECTS ID NO 201113160107. (3) DISTRICT: GOODWOOD. POSTAL ADDRESS: 38 AVENUE, MAITLAND, CAPE TOWN, 7405. (4) NEW APPLICATION. (5) 1 X 4 PASSENGERS. (6) THE CONVEYANCE OF OTHER. (7) AUTHORITY: METERED TAXI SERVICE FROM THE HOLDER'S PLACE OF BUSINESS SITUATED AT 38TH AVENUE, MAITLAND, CAPE TOWN 8001 TO PLACES WITHIN A RADIUS OF 35 KILOMETRES AND RETURN. TARIFFS START (FLAG FALL).....R15.00 RATE PER KILOMETRE......R13.00 WAITING RATE PER HOUR......R60.00 OP.8431526. (2) NTAMBO VUYO DERRICK VD ID NO 7407185522083. (3) DISTRICT: KUILSRIVIER. POSTAL ADDRESS: 6098 NOMHWABAYI STREET, LOWER CROSS ROAD, LOWER CROSS ROAD, 7750. (4) ADDITIONAL AUTHORITY, PERMIT NO. 1879965/1 FROM NTAMBO VUYO DERRICK VD (15 X PASSENGERS, DISTRICT: KUILSRIVIER). (5) 1 X 15 PASSENGERS. (6) THE CONVEYANCE OF TAXI PASSENGERS. (7) AUTHORITY: Permit No. 1879965/1 ADDITIONAL AUTHORITY M18 MFULENI - SOMERSET WEST FROM TAXI RANK MAIN ROAD, MFULENI, TURN RIGHT INTO EERSTE RIVER WAY, TURN LEFT INTO OLD FAURE ROAD, TURN RIGHT ALONG BADEN POWELL DRIVE, TURN LEFT

INTO N2, TURN LEFT INTO VICTORIA ROAD, TURN RIGHT ALONG BADEN POWELL DRIVE, TURN LEFT STREET, TURN LEFT INTO VICTORIA ROAD, TURN RIGHT INTO ANDRIES PRETORIUS WEST AND RETURN VIA THE SAME ROUTE. U99 MFULENI - STELLENBOSCH

FROM MFULENI TRANSPORT INTERCHANGE SITUATED OFF O.NGUBELANI STREET, LEFT INTO MTAMVUNA STREET, RIGHT O. NGUBELANI STREET, PROCEED STRAIGHT ALONG O. NGUBELANI STREET LEFT INTO MFULENI MAIN ROAD RIGHT INTO EERSTE RIVER WAY LEFT INTO OLD FAURE ROAD, LEFT INTO BADEN POWELL DRIVE (R310) PROCEED STRAIGHT ALONG BADEN POWELL DRIVE (R310) RIGHT INTO POLKADRAAI WHICH BECOMES ADAM TAS DRIVE RIGHT INTO DORP STREET LEFT INTO R44 LEFT INTO ADAM TAS ROAD, LEFT INTO PARKING AREA (EAST) AT STELLENBOSCH RAILWAY STATION AND RETURN ALONG THE SAME ROUTE. Q78 MFULENI - IDUTYWA

FROM MFULENI TAXI RANK IN MAIN ROAD LEFT INTO EERSTERIVER WAY LEFT INTO ROTTERDAM ROAD LEFT INTO MIDDLE ROAD RIGHT ONTO R300 ONTO N1 ALONG INTO BEAUFORT WEST RIGHT ONTO R61, COFIMVABA TURN RIGHT TO TSOMO, MGQAMAKWE, BUTTERWORTH, IDUTYWA AND RETURN ALONG THE SAME ROUTE. P95 MFULENI - GATYANA

FROM MFULENI TAXI RANK IN EERSTE RIVER THEN LEFT INTO HINDLE ROAD RIGHT ONTO R300 ONTO N1 ALONG GRAAFF REINET, CRADOCK, TARKASTAD, QUEENSTOWN PASS THROUGH TURN LEFT OVER THE BRIDGE INTO COFIMVABA RIGHT INTO TSOMO ALONG NGQAMAKHWE, NDABKAZI, GCUMA, IDUTYWA UNTIL GATYANA AND RETURN TO THE SAME PLACE.

D89 MFULENI - EAST LONDON

FROM TAXI RANK IN MAIN ROAD MFULENI, INTO MAIN ROAD, LEFT INTO EERSTE RIVER WAY, LEFT INTO ROTTERDAM ROAD, LEFT INTO HINDLE ROAD, RIGHT ONTO R300, ONTO N1, ALONG N1 TO BEAUFORT WEST, RIGHT INTO R61, ALONG R61 TO EAST LONDON AND RETURN ALONG THE SAME ROUTE.

E57 MFULENI - PORT ELIZABETH

FROM TAXI RANK IN MFULENI, INTO MAIN ROAD, RIGHT INTO EERSTE RIVER WAY, LEFT ONTO N2, ALONG N2 TO PORT ELIZABETH, LEFT INTO IBHAYI, OVER UITENHAGE ROAD, INTO NTSHEKISA ROAD, LEFT INTO NORBONGO ROAD TO TAXI RANK AT NJOLI SQUARE PORT ELIZABETH AND RETURN ALONG THE SAME ROUTE. T83 MFULENI - EAST LONDON

FROM MFULENI PUBLIC TRANSPORT INTERCHANGE, SITUATED C/O MFULENI MAIN ROAD AND NQUBELANI ROAD, RIGHT INTO MFULENI MAIN ROAD, LEFT INTO EERSTE RIVER WAY, LEFT INTO FAURE - KLIPFONTEIN ROAD, LEFT INTO HINDLE ROAD, RIGHT ONTO THE R300, ONTO THE N1 PROCEED ALONG THE N1 TO BEAUFORT WEST, RIGHT INTO R61 TOWARDS GRAAFF - REINET, TURN RIGHT INTO PORT ELIZABETH, THROUGH JANSENVILLE, SOMERSET EAST, ADELAIDE, ALICE, FORT BEAUFORT, MADALA, KING WILLIAMS TOWN, BISHO, MDANTSHANE, EAST LONDON AND RETURN ALONG THE SAME ROUTE.

T84 MFULENI - WILLOWVALE

FROM MFULENI PUBLIC TRANSPORT INTERCHANGE, SITUATED C/O MFULENI MAIN ROAD AND NQUBELANI ROAD, RIGHT INTO MFULENI MAIN ROAD, LEFT INTO EERSTE RIVER WAY, LEFT INTO FAURE - KLIPFONTEIN ROAD,LEFT INTO HINDLE ROAD, RIGHT ONTO THE R300, ONTO THE N1 PROCEED ALONG THE N1 TO BEAUFORT WEST, RIGHT INTO R61 COFIMVABA, TURN RIGHT INTO TSOMO, NGQAMAKWE, BUTTERWORTH, IDUTYWA, TURN RIGHT R410 GATYANE, SHUNSHINE RAND WILLOWVALE AND RETURN. M56 MFULENI - TSOLO

FROM MFULENI VIA PAARL, WORCESTER, TOUWSRIVER, LAINGSBURG, LEEU-GAMKA, BEAUFORT-WEST, THREE SISTERS, RICHMOND, MIDDLEBURG, STEYNSBURG, MOLTENO, DORDRECHT, INDWE, ELLIOT, MACLEAR TO REPUBLIC OF SOUTH AFRICAS/TRANSKEI BORDER AT TSOLO AND RETURN: SUBJECT TO THE CONDITION THAT NO PERSONS MAY BE PICKED UP ON THE FORWARD JOURNEY AFTER LEAVING MFULENI AND ON THE RETURN JOURNEY NO PERSONS MAY BE SET DOWN BEFORE REACHING MFULENI. M54 MFULENI - EAST LONDON VIA KING WILLIAM'S TOWN

FROM MFULENI VIA SOMERSET WEST, SWELLENDAM, RIVERSDALE, GEORGE, KNYSNA, HUMANSDORP, PORT ELIZABETH, GRAHAMSTOWN TO RSA/CISKEI BORDER AT FISH RIVER NEAR PEDDIE AND FROM RSA/CISKEI BORDER AT RAYI TO EAST LONDON VIA KING WILLIAM'S TOWN AND RETURN SUBJECT TO THE CONDITION THAT NO PERSONS MAY BE PICKED UP ON THE FORWARD JOURNEY AFTER LEAVING MFULENI AND ON THE RETURN JOURNEY NO PERSONS MAY BE SET DOWN BEFORE REACHING MFULENI.

OP.8431527. (2) NTAMBO VUYO DERRICK VD ID NO 7407185522083. (3) DISTRICT: KUILSRIVIER. POSTAL ADDRESS: 6098 NOMHWABAYI STREET, LOWER CROSS ROAD, LOWER CROSS ROAD, 7750. (4) ADDITIONAL AUTHORITY, PERMIT NO. 1854713/5 FROM NTAMBO VUYO DERRICK VD (15 X PASSENGERS, DISTRICT: KUILSRIVIER). (5) 1 X 15 PASSENGERS. (6) THE CONVEYANCE OF TAXI PASSENGERS. (7) AUTHORITY:

Permit No. 1854713/5 ADDITIONAL AUTHORITY

U99 MFULENI - STELLENBOSCH

FROM MFULENI TRANSPORT INTERCHANGE SITUATED OFF O.NGUBELANI STREET, LEFT INTO MTAMVUNA STREET, RIGHT O. NGUBELANI STREET, PROCEED STRAIGHT ALONG O. NGUBELANI STREET LEFT INTO MFULENI MAIN ROAD RIGHT INTO EERSTE RIVER WAY LEFT INTO OLD FAURE ROAD, LEFT INTO BADEN POWELL DRIVE (R310) PROCEED STRAIGHT ALONG BADEN POWELL DRIVE (R310) RIGHT INTO POLKADRAAI WHICH BECOMES ADAM TAS DRIVE RIGHT INTO DORP STREET LEFT INTO R44 LEFT INTO ADAM TAS ROAD, LEFT INTO PARKING AREA (EAST) AT STELLENBOSCH RAILWAY STATION AND RETURN ALONG THE SAME ROUTE.

PASSENGERS CAN ONLY DISEMBARK WITH THE FORWARD JOURNEY UNTIL STELLENBOSCH RAILWAY STATION. NO PASSENGERS TO EMBARK OR DISEMBARK WITH THE RETURN JOURNEY UNTIL MFULENI TRANSPORT INTERCHANGE, IS. M56 MFULENI - TSOLO

FROM MFULENI VIA PAARL, WORCESTER, TOUWSRIVER, LAINGSBURG, LEEU-GAMKA, BEAUFORT-WEST, THREE SISTERS, RICHMOND, MIDDLEBURG, STEYNSBURG, MOLTENO, DORDRECHT, INDWE, ELLIOT, MACLEAR TO REPUBLIC OF SOUTH AFRICAS/TRANSKEI BORDER AT TSOLO AND RETURN: SUBJECT TO THE CONDITION THAT NO PERSONS MAY BE PICKED UP ON THE FORWARD JOURNEY AFTER LEAVING MFULENI AND ON THE RETURN JOURNEY NO PERSONS MAY BE SET DOWN BEFORE REACHING MFULENI. M54 MFULENI - EAST LONDON VIA KING WILLIAM'S TOWN

FROM MFULENI VIA SOMERSET WEST, SWELLENDAM, RIVERSDALE, GEORGE, KNYSNA, HUMANSDORP, PORT ELIZABETH, GRAHAMSTOWN TO RSA/CISKEI BORDER AT FISH RIVER NEAR PEDDIE AND FROM RSA/CISKEI BORDER AT RAYI TO EAST LONDON VIA KING WILLIAM'S TOWN AND RETURN SUBJECT TO THE CONDITION THAT NO PERSONS MAY BE PICKED UP ON THE FORWARD JOURNEY AFTER LEAVING MFULENI AND ON THE RETURN JOURNEY NO

PERSONS MAY BE SET DOWN BEFORE REACHING MFULENI. OP.8431528. (2) SOMDAKA NOBALA N ID NO 7001017731085. (3) DISTRICT: KUILSRIVIER. POSTAL ADDRESS: 77 BABA STREET, EXT.4, MFULENI, 7100. (4) NEW APPLICATION. (5) 1 X 15 PASSENGERS. (6) THE CONVEYANCE OF TAXI PASSENGERS. (7) AUTHORITY: 408 MFULENI - BELLVILLE

FROM TAXI RANK IN MAIN ROAD MFULENI, LEFT INTO EERSTE RIVER WAY, LEFT INTO ROTTERDAM ROAD, LEFT INTO HINDLE ROAD, RIGHT INTO SILVERSAND, LEFT INTO NELSON MANDELA DRIVE, RIGHT ONTO OFF-RAMP R300, ONTO R300, LEFT INTO STRAND ROAD WHICH BECOMES VOORTREKKER ROAD, LEFT INTO BELLRAIL ROAD AT STIKLAND, ALONG BELLRAIL ROAD OVER MODDERDAM ROAD INTO BELLVILLE TAXI RANK BELLVILLE AND RETURN ALONG THE SAME ROUTE. M18 MFULENI - SOMERSET WEST

FROM TAXI RANK MAIN ROAD, MFULENI, TURN RIGHT INTO EERSTE RIVER WAY, TURN LEFT INTO OLD FAURE ROAD, TURN RIGHT ALONG BADEN POWELL DRIVE, TURN LEFT INTO N2, TURN LEFT INTO VICTORIA ROAD, TURN RIGHT INTO ANDRIES PRETORIUS STREET, TURN LEFT INTO CHURCH STREET INTO OK BAZAAR TAXI RANK, SOMERSET WEST AND RETURN VIA THE SAME ROUTE. U99 MFULENI - STELLENBOSCH

FROM MFULENI TRANSPORT INTERCHANGE SITUATED OFF O.NGUBELANI STREET, LEFT INTO MTAMVUNA STREET, RIGHT O. NGUBELANI STREET, PROCEED STRAIGHT ALONG O. NGUBELANI STREET LEFT INTO MFULENI MAIN ROAD RIGHT INTO EERSTE RIVER WAY LEFT INTO OLD FAURE ROAD, LEFT INTO BADEN POWELL DRIVE (R310) PROCEED STRAIGHT ALONG BADEN POWELL DRIVE (R310) RIGHT INTO POLKADRAAI WHICH BECOMES ADAM TAS DRIVE RIGHT INTO DORP STREET LEFT INTO R44 LEFT INTO ADAM TAS ROAD, LEFT INTO PARKING AREA (EAST) AT STELLENBOSCH RAILWAY STATION AND RETURN ALONG THE SAME ROUTE.

PASSENGERS CAN ONLY DISEMBARK WITH THE FORWARD JOURNEY UNTIL STELLENBOSCH RAILWAY STATION. NO PASSENGERS TO EMBARK OR DISEMBARK WITH THE RETURN JOURNEY UNTIL MFULENI TRANSPORT INTERCHANGE, IS. Q78 MFULENI - IDUTYWA

FROM MFULENI TAXI RANK IN MAIN ROAD LEFT INTO EERSTERIVER WAY LEFT INTO ROTTERDAM ROAD LEFT INTO MIDDLE ROAD RIGHT ONTO R300 ONTO N1 ALONG INTO BEAUFORT WEST RIGHT ONTO R61, COFIMVABA TURN RIGHT TO TSOMO, MGQAMAKWE, BUTTERWORTH, IDUTYWA AND RETURN ALONG THE SAME ROUTE. P95 MFULENI - GATYANA

FROM MFULENI TAXI RANK IN EERSTE RIVER THEN LEFT INTO HINDLE ROAD RIGHT ONTO R300 ONTO N1 ALONG GRAAFF REINET, CRADOCK, TARKASTAD, QUEENSTOWN PASS THROUGH TURN LEFT OVER THE BRIDGE INTO COFIMVABA RIGHT INTO TSOMO ALONG NGQAMAKHWE, NDABKAZI, GCUMA, IDUTYWA UNTIL GATYANA AND RETURN TO THE SAME PLACE.

D89 MFULENI - EAST LONDON

FROM TAXI RANK IN MAIN ROAD MFULENI, INTO MAIN ROAD, LEFT INTO EERSTE RIVER WAY, LEFT INTO ROTTERDAM ROAD, LEFT INTO HINDLE ROAD, RIGHT ONTO R300, ONTO N1, ALONG N1 TO BEAUFORT WEST, RIGHT INTO R61, ALONG R61 TO EAST LONDON AND RETURN ALONG THE SAME ROUTE. E57 MFULENI - PORT ELIZABETH

E37 MFULENI - PORT ELIZABETE

FROM TAXI RANK IN MFULENI, INTO MAIN ROAD, RIGHT INTO EERSTE RIVER WAY, LEFT ONTO N2, ALONG N2 TO PORT ELIZABETH, LEFT INTO IBHAYI, OVER UITENHAGE ROAD, INTO NTSHEKISA ROAD, LEFT INTO NORBONGO ROAD TO TAXI RANK AT NJOLI SQUARE PORT ELIZABETH AND RETURN ALONG THE SAME ROUTE. E56 MFULENI - MACLEAR

FROM TAXI RANK IN MFULENI, INTO MAIN ROAD, LEFT INTO EERSTE RIVER WAY, LEFT INTO ROTTERDAM ROAD, LEFT INTO HINDLE ROAD, RIGHT ONTO R300, ONTO N1, ALONG N1 TO HANOVER, RIGHT INTO R56, ALONG R56 TO TAXI RANK IN MACLEAR AND RETURN ALONG THE SAME ROUTE.

E55 MFULENI - UMTATA

FROM TAXI RANK IN MFULENI, INTO MAIN ROAD, LEFT INTO EERSTE RIVER WAY, LEFT INTO ROTTERDAM ROAD, LEFT INTO HINDLE ROAD, RIGHT ONTO R300, ONTO N1, ALONG N1 TO BEAUFORT WEST, RIGHT INTO R61, ALONG R61 TO UMTATA WHICH BECOMES MAIN ROAD UMTATA, TO TAXI RANK IN MAIN ROAD UMTATA AND RETURN ALONG THE SAME ROUTE.

T83 MFULENI - EAST LONDON

FROM MFULENI PUBLIC TRANSPORT INTERCHANGE, SITUATED C/O MFULENI MAIN ROAD AND NQUBELANI ROAD, RIGHT INTO MFULENI MAIN ROAD, LEFT INTO EERSTE RIVER WAY, LEFT INTO FAURE - KLIPFONTEIN ROAD, LEFT INTO HINDLE ROAD, RIGHT ONTO THE R300, ONTO THE N1 PROCEED ALONG THE N1 TO BEAUFORT WEST, RIGHT INTO R61 TOWARDS GRAAFF - REINET, TURN RIGHT INTO PORT ELIZABETH, THROUGH JANSENVILLE, SOMERSET EAST, ADELAIDE, ALICE, FORT BEAUFORT, MADALA, KING AND NQUBELANI ROAD, RIGHT INTO MFULENI MAIN ROAD, LEFT INTO EERSTE RIVER WAY, LEFT INTO FAURE - KLIPFONTEIN ROAD,LEFT INTO HINDLE ROAD, RIGHT ONTO THE R300, ONTO THE N1 PROCEED ALONG THE N1 TO BEAUFORT WEST, RIGHT INTO R61 COFIMVABA, TURN RIGHT INTO TSOMO, NGQAMAKWE, BUTTERWORTH, IDUTYWA, TURN RIGHT R410 GATYANE, SHUNSHINE RAND WILLOWVALE AND RETURN. M56 MFULENI - TSOLO

FROM MFULENI VIA PAARL, WORCESTER, TOUWSRIVER, LAINGSBURG, LEEU-GAMKA, BEAUFORT-WEST, THREE SISTERS, RICHMOND, MIDDLEBURG, STEYNSBURG, MOLTENO, DORDRECHT, INDWE, ELLIOT, MACLEAR TO REPUBLIC OF SOUTH AFRICAS/TRANSKEI BORDER AT TSOLO AND RETURN: SUBJECT TO THE CONDITION THAT NO PERSONS MAY BE PICKED UP ON THE FORWARD JOURNEY AFTER LEAVING MFULENI AND ON THE RETURN JOURNEY NO PERSONS MAY BE SET DOWN BEFORE REACHING MFULENI. M54 MFULENI - EAST LONDON VIA KING WILLIAM'S TOWN

FROM MFULENI VIA SOMERSET WEST, SWELLENDAM, RIVERSDALE, GEORGE, KNYSNA, HUMANSDORP, PORT ELIZABETH, GRAHAMSTOWN TO RSA/CISKEI BORDER AT FISH RIVER NEAR PEDDIE AND FROM RSA/CISKEI BORDER AT RAYI TO EAST LONDON VIA KING WILLIAM'S TOWN AND RETURN SUBJECT TO THE CONDITION THAT NO PERSONS MAY BE PICKED UP ON THE FORWARD JOURNEY AFTER LEAVING MFULENI AND ON THE RETURN JOURNEY NO PERSONS MAY BE SET DOWN BEFORE REACHING MFULENI. OP.8431536. (2) ANDREWS DESMOND PETER DP ID NO 5407115103089. (3) DISTRICT: PAARL. POSTAL ADDRESS: 29 CURLEWIS STREET, PAARL, PAARL, 7646 C/O MR B I MISKEY 6 TIERHOUT STREET, BLOMMENDAL, BELLVILLE, 7530. (4) NEW APPLICATION. (5) 1 X 25 PASSENGERS. (6) THE CONVEYANCE OF OTHER. (7) AUTHORITY: CHARTER SERVICE

FROM HOLDER'S PLACE OF BUSINESS SITUATED AT 29 CUR LEWIS STREET, PAARL OOS, PAARL TO POINTS WITHIN THE REPUBLIC OF SOUTH AFRICA AND RETURN ALONG THE SAME ROUTE. SCHOLAR SERVICE

THE CONVEYANCE OF LEARNERS FROM THEIR PLACE OF RESIDENCES SITUATED IN PAARL TO THEIR RESPECTIVE SCHOOL NAMELY EBENEZER PRIMARY SCHOOL SITUATED AT KLEIN DRAKENSTEIN ROAD, HUGENOT PAAL AND RETURN ALONG THE SAME ROUTE. TIME TABLE

MORNINGS: 06H30-07H40 AFTERNOONS: 13H00-14H45 OP.8431539. (2) RAJAP MOEGAMAT SAADIQ MS ID NO 7007225260080. (3) DISTRICT: WYNBERG. POSTAL ADDRESS: 39 URAL STREET, TAFELSIG, MITCHELS PLAIN, 7785. (4) ADDITIONAL AUTHORITY, PERMIT NO. 1894613/1 FROM RAJAP MOEGAMAT SAADIQ MS (15 X PASSENGERS, DISTRICT: WYNBERG). (5) 1 X 15 PASSENGERS. (6) THE CONVEYANCE OF OTHER. (7) AUTHORITY: Permit No. 1894613/1

ADDITIONAL AUTHORITY

SCHOLAR SERVICE

THE CONVEYANCE OF LEARNERS FROM THEIR PLACE OF RESIDENCES SITUATED IN TAFELSIG, LOST CITY AND BEACON VALLEY TO THEIR RESPECTIVE SCHOOLS NAMELY PORTLAND SECONDARY SCHOOL, WESTRIDGE HIGH SCHOOL AND CEDAR HIGH SCHOOL AND RETURN ALONG THE SAME ROUTE. TIME TABLE

MORNINGS: 06H45-08H00 AFTERNOONS: 14H55-15H30 STAFF SERVICE THE CONVEYANCE OF EMPLOYEES/STAFF FROM THEIR PLACES OF RESIDENCE SITUATED IN MITCHEL'S PLAIN TO THEIR PLACES OF EMPLOYMENT AT SCENTPAC PAARDEN EILAND AND RETURN ALONG THE SAME ROUTE. TIME TABLE MORNINGS: 04H30-07H00 AFTERNOONS: 14H45-18H30 OP.8431541. (2) KARENGERA INNOCENT I ID NO 6912246413181. (3) DISTRICT: CAPE TOWN. POSTAL ADDRESS: 7 ANNADALE ROAD, DIEP RIVER, 7800. (4) NEW APPLICATION. (5) 1 X 7 PASSENGERS. (6) THE CONVEYANCE OF OTHER. (7) AUTHORITY: METERED TAXI SERVICE FROM THE HOLDER'S PLACE OF BUSINESS SITUATED AT 52 STRAND STREET, CAPE TOWN 8001 TO PLACES WITHIN A RADIUS OF 35 KILOMETRES AND RETURN. TARIFFS START (FLAG FALL).....R15.00 RATE PER KILOMETRE......R13.00 WAITING RATE PER HOUR......R60.00 OP.8431542. (2) KARENGERA INNOCENT I ID NO 6912246413181. (3) DISTRICT: CAPE TOWN. POSTAL ADDRESS: 7 ANNADALE ROAD, DIEP RIVER, 7800. (4) NEW APPLICATION. (5) 1 X 7 PASSENGERS. (6) THE CONVEYANCE OF OTHER. (7) AUTHORITY: METERED TAXI SERVICE FROM THE HOLDER'S PLACE OF BUSINESS SITUATED AT 52 STRAND STREET, CAPE TOWN 8001 TO PLACES WITHIN A RADIUS OF 35 KILOMETRES AND RETURN. TARIFFS START (FLAG FALL).....R15.00 RATE PER KILOMETRE.....R13.00 WAITING RATE PER HOUR......R60.00 OP.8431543. (2) KARENGERA INNOCENT I ID NO 6912246413181. (3) DISTRICT: CAPE TOWN. POSTAL ADDRESS: 7 ANNADALE ROAD, DIEP RIVER, 7800. (4) NEW APPLICATION. (5) 1 X 5 PASSENGERS. (6) THE CONVEYANCE OF OTHER. (7) AUTHORITY: METERED TAXI SERVICE FROM THE HOLDER'S PLACE OF BUSINESS SITUATED AT 52 STRAND STREET, CAPE TOWN 8001 TO PLACES WITHIN A RADIUS OF 35 KILOMETRES AND RETURN. TARIFFS START (FLAG FALL).....R15.00 RATE PER KILOMETRE......R13.00 WAITING RATE PER HOUR......R60.00 OP.8431544. (2) SUNWEST INTERNATIONAL (PTY) LTD SI ID NO 199400386907. (3) DISTRICT: GANYESA. POSTAL ADDRESS: CASINO HOTEL ENTERTAINMENT, PRIVATE BAG X777, EPPINDUST, 7475. (4) NEW APPLICATION. (5) 1 X 4 PASSENGERS. (6) THE CONVEYANCE OF ORGANISED PARTIES. (7) AUTHORITY: CHARTER SERVICES FROM HOLDER'S PLACE OF BUSINESS SITUATED AT 1 JAKES GERWEL DRIVE, GOODWOOD 7460 TO POINTS WITHIN THE REPUBLIC OF SOUTH AFRICA AND RETURN ALONG THE SAME ROUTE. OP.8431545. (2) DE LILY BRIAN COLIN BC ID NO 6905265225080. POSTAL ADDRESS: 21 CAMBRIDGE WAY, PORTLANDS, MITCHELLS PLAIN, 7784 (4) INCREASE OF PASSENGERS 7-16, PERMIT NO. 1895989/0 FROM DE LILY BRIAN COLIN BC (16 X PASSENGERS, DISTRICT: WYNBERG). Permit No. 1895989/0 SCHOLAR SERVICE THE CONVEYANCE OF LEARNERS FROM THEIR RESIDENCES SITUATED IN MITCHELLS'S PLAIN TO THEIR RESPECTIVE SCHOOLS NAMELY LIESBEECK PRIMARY SCHOOL, JIREH EDUCARE AND PRINCETON HIGH SCHOOL AND RETURN. TIMETABLE

MORNING : 06H00 - 08H00 AFTERNOON : 12H30 - 13H30 : 14H30 - 16H00 CHARTER SERVICE FROM PLACE OF BUSINESS SITUATED AT 21 CAMBRIDGE WAY, PORTLANDS MITCHELL'S PLAIN TO POINTS WITHIN THE WESTERN CAPE AND RETURN. OP.8431547. (2) MOMBILO-NGAMA JOEL J ID NO 8004016262184. (3) DISTRICT: CAPE TOWN. POSTAL ADDRESS: 408 HARDBOUR VIEW, BRONHELL STREET, WOODSTOCK, 7925 C/O MR G J SPEELMAN P O BOX 328, ELSIES RIVER, 7490. (4) NEW APPLICATION. (5) 1 X 4 PASSENGERS. (6) THE CONVEYANCE OF OTHER. (7) AUTHORITY: CHARTER SERVICE FROM HOLDER'S PLACE OF BUSINESS SITUATED AT 408 HARBOUR VIEW, BROMWELL STREET, WOODSTOCK TO POINTS WITHIN THE REPUBLIC OF SOUTH AFRICA AND RETURN ALONG THE SAME ROUTE. OP.8431549. (2) PRESENT CEDRIC ALEXANDER CA ID NO 7505225656082. (3) DISTRICT: SIMONSTAD. POSTAL ADDRESS: 19 STORK STREET, OCEAN VIEW, OCEAN VIEW, 7975. (4) NEW (LATE RENEWAL). (5) 1 X 13 PASSENGERS. (6) THE CONVEYANCE OF OTHER. (7) AUTHORITY: CHARTER SERVICE FROM HOLDER'S PLACE OF BUSINESS SITUATED AT 19 STORK STREET, OCEAN VIEW TO POINTS WITHIN THE REPUBLIC OF SOUTH AFRICA AND RETURN ALONG THE SAME ROUTE. SCHOLAR SERVICE THE CONVEYANCE OF LEARNERS FROM THEIR PLACE OF RESIDENCES SITUATED IN OCEAN VIEW AND SURROUNDINGS TO THEIR RESPECTIVE SCHOOLS NAMELY MARINE PRIMARY SCHOOL AND KOMMETJIE PRIMARY SCHOOL AND RETURN ALONG THE SAME ROUTE. TIME TABLE MORNINGS: 06:00 - 08:00 AFTERNOONS: 12:00 - 16:00 OP.8431550. (2) JANTJIES DAVID D ID NO 5210275167088. (3) DISTRICT: KUILSRIVIER. POSTAL ADDRESS: 17 BOTWAY, LEIDEN, DELFT, 7100. (4) NEW APPLICATION. (5) 1 X 14 PASSENGERS. (6) THE CONVEYANCE OF OTHER. (7) AUTHORITY: CHARTER SERVICE FROM HOLDER'S PLACE OF BUSINESS SITUATED AT 17 BOTWAY LEIDEN, DELFT TO POINTS WITHIN THE REPUBLIC OF SOUTH AFRICA AND RETURN ALONG THE SAME ROUTE OP.8431551. (2) METABO EDWIN GODFREY EG ID NO 7804175138088. (3) DISTRICT: WORCESTER. POSTAL ADDRESS: SELOSIASTRAAT 27, DE DOORNS, 6875. (4) ADDITIONAL AUTHORITY, PERMIT NO. 1873709/0 FROM METABO EDWIN GODFREY EG (14 X PASSENGERS, DISTRICT: WORCESTER). (5) 1 X 14 PASSENGERS. (6) THE CONVEYANCE OF TAXI PASSENGERS. (7) AUTHORITY: Permit No. 1873709/0 ADDITIONAL AUTHORITY STAFF SERVICES THE CONVEYANCE OF EMPLOYEES/STAFF FROM THEIR PLACES OF RESIDENCE SITUATED IN DE DOORNS AND WORCESTER TO THEIR PLACES OF EMPLOYMENT AT ENGEN GRAPE VALLEY CONVENIENCE CENTRE, DE DOORNS AND RETURN ALONG THE SAME ROUTE. SUMMER TIME TABLE MORNING: 05H00 - 06H30 AFTERNOON: 13H00 - 14H30 22H00 - 23H30 NIGHT: WINTER TIME TABLE 05H00 - 06H30 MORNING: 13H00 - 14H30 AFTERNOON: 22H00 - 23H30 NIGHT:

SCHOLAR SERVICES

THE CONVEYANCE OF LEARNERS FROM THEIR PLACE OF RESIDENCES SITUATED IN DE DOORNS EAST, SOMERSLUS ORCHARD, MODDERDRIFT, LENTELUS, SANDHOEK, NON PAREIL, VOORTREKKERWEG, RUBEN SE BULT AND THE GRANGE TO THEIR RESPECTIVE SCHOOLS NAMELY BOONE ESPERANCE PRIMARY SCHOOL AND RETURN ALONG THE SAME ROUTE. SUMMER TIME TABLE 06H30 - 07H30 MORNING: AFTERNOON: 12H45 - 15H00 WINTER TIME TABLE 07H00 - 08H00 MORNING: AFTERNOON: 13H00 - 15H30 OP.8431552. (2) METABO EDWIN GODFREY EG ID NO 7804175138088. (3) DISTRICT: WORCESTER. POSTAL ADDRESS: SELOSIASTRAAT 27, DE DOORNS, 6875. (4) ADDITIONAL AUTHORITY, PERMIT NO. 1794870/4 FROM METABO EDWIN GODFREY EG (15 X PASSENGERS, DISTRICT: WORCESTER). (5) 1 X 15 PASSENGERS. (6) THE CONVEYANCE OF OTHER. (7) AUTHORITY: Permit No. 1794870/4 ADDITIONAL AUTHORITY CHARTER SERVICE FROM HOLDER'S PLACE OF BUSINESS SITUATED AT 27 SELOSIA STREET, DE DOORNS TO POINTS WITHIN THE REPUBLIC OF SOUTH AFRICA AND RETURN ALONG THE SAME ROUTE. STAFF SERVICE THE CONVEYANCE OF EMPLOYEES/STAFF FROM THEIR PLACES OF RESIDENCE SITUATED IN DE DOORNS AND WORCESTER TO THEIR PLACE OF EMPLOYMENT AT ENGEN GRAPE VALLEY CONVENIENCE CENTRE DE DOORNS AND RETURN ALONG THE SAME ROUTE. TIME TABLE MORNINGS: 05H00-06H30 AFTERNOONS: 13H00-14H30 22H00-23H30 NIGHT: SCHOLAR SERVICE THE CONVEYANCE OF LEARNERS FROM THEIR PLACE OF RESIDENCES SITUATED IN DE DOORNS EAST, SOMERSLUS ORCHARD, MODDERDRIFT, LENTELUS, SANDHOEK, NON PAREIL, VOORTREKKERWEG, RUBEN SE BULT AND THE GRANGE TO THEIR RESPECTIVE SCHOOL NAMELY BONNE ESPERANCE PRIMARY SCHOOL AND RETURN ALONG THE SAME ROUTE. TIME TABLE MORNINGS: 07H00-08H00 AFTERNOONS: 13H15-15H30 OP.8431555. (2) VAN DER MERWE M ID NO 7104100177081. (3) DISTRICT: KUILSRIVIER. POSTAL ADDRESS: 3 MELKHOUT STRAAT, ST DUMAS, KUILSRIVIER, 7580. (4) NEW APPLICATION. (5) 1 X 7 PASSENGERS. (6) THE CONVEYANCE OF OTHER. (7) AUTHORITY: SCHOLAR SERVICE THE CONVEYANCE OF LEARNERS FROM THEIR PLACE OF RESIDENCES SITUATED IN KUILSRIVER, BELLVILLE AND BRACKENFELL TO THEIR RESPECTIVE SCHOOLS NAMELY LAERSKOOL DE KUILEN PRIMARY SCHOOL, LAERSKOOL DE KUILEN PRE PRIMARY SCHOOL, HIGHBURY PRIMARY SCHOOL, SAREPTA PRIMARY SCHOOL, ROUXVILLE PRIMARY SCHOOL AND LABIANCE PRIMARY SCHOOL AND RETURN ALONG THE SAME ROUTE. TIME TABLE

MORNINGS: 06H00-08H00 AFTERNOONS: 12H00-16H00 OP.8431563. (2) JOKA THEMBALETHU ERIC TE ID NO 7308085748085. (3) DISTRICT: PAARL. POSTAL ADDRESS: 4767 PILANI STREET, WHITE CITY, PAARL, 7626 C/O DENVER/LUCY APOLLIS BLUEGUM STREET 10, KUILSRIVIER, 7580. (4) NEW APPLICATION. (5) 1 X 15 PASSENGERS. (6) THE CONVEYANCE OF OTHER. (7) AUTHORITY: SCHOLAR SERVICES THE CONVEYANCE OF LEARNERS FROM THEIR PLACE OF RESIDENCES SITUATED IN GROENHEUWEL, DROMMEDARIS, MBEKWENI, NEWTOWN AND VAN WYKSVLEI TO THEIR RESPECTIVE SCHOOLS NAMELY NEW ORLEANS SECONDARY SCHOOL SCHOOL AND RETURN ALONG THE SAME ROUTE. TIME TABLE 06H00 - 07H40 MORNING: 14H00 - 16H00 AFTERNOON: CHARTER SERVICES FROM HOLDER'S PLACE OF BUSINESS SITUATED AT 4767 PHILANI STREET, MBEKWENI TO POINTS WITHIN THE REPUBLIC OF SOUTH AFRICA AND RETURN ALONG THE SAME ROUTE. OP.8431564. (2) MOHAMED OSMAN ABDI MO ID NO 7007076853181. (3) DISTRICT: GANYESA. POSTAL ADDRESS: FLAT 405, 13 HOPE STREET, GARDENS, CAPE TOWN, 8001. (4) NEW APPLICATION. (5) 1 X 4 PASSENGERS. (6) THE CONVEYANCE OF OTHER. (7) AUTHORITY: METERED TAXI SERVICE FROM THE HOLDER'S PLACE OF BUSINESS SITUATED AT THORNTON STATION MAIN BUILDING, THORNTON RAILWAY, THORNTON TO PLACES WITHIN A RADIUS OF 35 KILOMETRES AND RETURN ALONG THE SAME ROUTE. TARIFFS START (FLAG FALL): R15.00 RATE - PER KILOMETRE: R13.00 WAITING RATE - PER HOUR: R60.00 OP.8431565. (2) MOHAMED OSMAN ABDI MO ID NO 7007076853181. (3) DISTRICT: GANYESA. POSTAL ADDRESS: FLAT 405, 13 HOPE STREET, GARDENS, CAPE TOWN, 8001. (4) NEW APPLICATION. (5) 1 X 4 PASSENGERS. (6) THE CONVEYANCE OF OTHER. (7) AUTHORITY: METERED TAXI SERVICE FROM THE HOLDER'S PLACE OF BUSINESS SITUATED AT THORNTON STATION MAIN BUILDING, THORNTON RAILWAY, THORNTON TO PLACES WITHIN A RADIUS OF 35 KILOMETRES AND RETURN ALONG THE SAME ROUTE. TARIFFS START (FLAG FALL): R15.00 RATE - PER KILOMETRE: R13.00 WAITING RATE - PER HOUR: R60.00 OP.8431566. (2) MOHAMED OSMAN ABDI MO ID NO 7007076853181. (3) DISTRICT: GANYESA. POSTAL ADDRESS: FLAT 405, 13 HOPE STREET, GARDENS, CAPE TOWN, 8001. (4) NEW APPLICATION. (5) 1 X 4 PASSENGERS. (6) THE CONVEYANCE OF OTHER. (7) AUTHORITY: METERED TAXI SERVICE FROM THE HOLDER'S PLACE OF BUSINESS SITUATED AT THORNTON STATION MAIN BUILDING, THORNTON RAILWAY, THORNTON TO PLACES WITHIN A RADIUS OF 35 KILOMETRES AND RETURN ALONG THE SAME ROUTE. TARIFFS START (FLAG FALL): R15.00 RATE - PER KILOMETRE: R13.00 WAITING RATE - PER HOUR: R60.00 OP.8431568. (2) MOHAMED OSMAN ABDI MO ID NO 7007076853181. (3) DISTRICT: GANYESA. POSTAL ADDRESS: FLAT 405, 13 HOPE STREET, GARDENS, CAPE TOWN, 8001. (4) NEW APPLICATION. (5) 1 X 4 PASSENGERS. (6) THE CONVEYANCE OF OTHER. (7) AUTHORITY: METERED TAXI SERVICE

FROM THE HOLDER'S PLACE OF BUSINESS SITUATED AT THORNTON STATION MAIN BUILDING, THORNTON RAILWAY, THORNTON TO PLACES WITHIN A RADIUS OF 35 KILOMETRES AND RETURN ALONG THE SAME ROUTE. TARIFFS START (FLAG FALL): R15.00 RATE - PER KILOMETRE: R13.00 WAITING RATE - PER HOUR: R60.00 OP.8431569. (2) MOHAMED OSMAN ABDI MO ID NO 7007076853181. (3) DISTRICT: GANYESA. POSTAL ADDRESS: FLAT 405, 13 HOPE STREET, GARDENS, CAPE TOWN, 8001. (4) NEW APPLICATION. (5) 1 X 4 PASSENGERS. (6) THE CONVEYANCE OF OTHER. (7) AUTHORITY: METERED TAXI SERVICE FROM THE HOLDER'S PLACE OF BUSINESS SITUATED AT THORNTON STATION MAIN BUILDING, THORNTON RAILWAY, THORNTON TO PLACES WITHIN A RADIUS OF 35 KILOMETRES AND RETURN ALONG THE SAME ROUTE. TARIFFS START (FLAG FALL): R15.00 RATE - PER KILOMETRE: R13.00 WAITING RATE - PER HOUR: R60.00 OP.8431571. (2) AFRICAN COMPASS TRANSPORT(PTY)LTD ID NO 201611117207. (3) DISTRICT: WYNBERG. POSTAL ADDRESS: 3 AVERY CLOSE, HEATHFIELD, HEATHFIELD, 7945. (4) NEW APPLICATION. (5) 1 X 12 PASSENGERS. (6) THE CONVEYANCE OF OTHER. (7) AUTHORITY: SCHOLAR SERVICE _____ THE CONVEYANCE OF LEARNERS FROM THEIR PLACE OF RESIDENCES SITUATED IN STEENBERG, HEATHFILED, GRASSY PARK AND CAFDA TO THEIR RESPECTIVE SCHOOLS NAMELY HYDE PARK PRIMARY AND GROENVLEI HIGH SCHOOL AND RETURN ALONG THE SAME ROUTE. TIME TABLE MORNINGS: 06:00 - 08:00 AFTERNOONS: 12:30 - 17:30 CHARTER SERVICE FROM HOLDER'S PLACE OF BUSINESS SITUATED AT 3 AVERY CLOSE, HEATHFIELD TO POINTS WITHIN THE REPUBLIC OF SOUTH AFRICA AND RETURN ALONG THE SAME ROUTE. STAFF SERVICE THE CONVEYANCE OF EMPLOYEES/STAFF FROM THEIR PLACES OF RESIDENCE SITUATED IN TO THEIR PLACES OF EMPLOYMENT AT RADISSON AND RETURN ALONG THE SAME ROUTE. TIME TABLE MORNINGS: 06:00 AFTERNOONS: 18:00 OP.8431577. (2) LEEUW HERSCHEL JOEY HJ ID NO 6412045121085. (3) DISTRICT: BELLVILLE. POSTAL ADDRESS: 11 BORDEAUX CRESCENT, WELGELEGEN, PAROW, 7500 C/O DENVER/LUCY APOLLIS BLUEGUM STREET 10, KUILSRIVIER, 7580. (4) NEW APPLICATION. (5) 1 X 21 PASSENGERS. (6) THE CONVEYANCE OF OTHER. (7) AUTHORITY: CHARTER SERVICE FROM HOLDER'S PLACE OF BUSINESS SITUATED AT 11 BORDEAUX CRESCENT, WELGELEGEN. PAROW TO POINTS WITHIN THE REPUBLIC OF SOUTH AFRICA AND RETURN ALONG THE SAME ROUTE. OP.8431578. (2) ELIZABETH CHRISTINA BOSHOFF-JACOBS EC ID NO 8203040093082. (3) DISTRICT: BELLVILLE. POSTAL ADDRESS: D24 BRANDVLEI STREET, GROENVLEI, BELVILLE, 7530. (4) NEW APPLICATION. (5) 1 X 7 PASSENGERS. (6) THE CONVEYANCE OF OTHER. (7) AUTHORITY: CHARTER SERVICE _____

FROM HOLDER'S PLACE OF BUSINESS SITUATED AT D24 BRANDVLEI STREET, GROENALLEI BELLVILLE TO POINTS WITHIN THE REPUBLIC OF SOUTH AFRICA AND RETURN ALONG THE SAME ROUTE. OP.8431583. (2) KRAQA LUVUYO L ID NO 6501135629088. (3) DISTRICT: CALEDON. POSTAL ADDRESS: P.O. BOX 424, GONIWE PARK, VILLIERSDORP, 6848. (4) ADDITIONAL AUTHORITY, PERMIT NO. 514900/16 FROM KRAQA LUVUYO L (15 X PASSENGERS, DISTRICT: CALEDON). (5) 1 X 15 PASSENGERS. (6) THE CONVEYANCE OF TAXI PASSENGERS. (7) AUTHORITY:

Permit No. 514900/16

ADDITIONAL AUTHORITY

MINIBUS TAXI SERVICES

Y32 VILLIERSDORP - CLANWILLIAM

FROM TAXI RANK IN VILLIERSDORP TO GRABOUW STREET, INTO MAIN ROAD, ONTO THE N2, PROCEED TO SOMERSET WEST, LEFT ONTO THE R44 TO STELLENBOSCH, ALONG THE R44 TO WELLINGTON, MALAN STOENDAL, HERMON, HALE, MANSHOF AND RETURN ALONG THE R44 TO THE N7 TO CITRUSDAL, TO CLANWILLIAM. Y33 VILLIERSDORP - VYEBOOM

FROM TAXI RANK IN VILLIERSDORP, LEFT INTO MAIN ROAD ,INTO NUWEBERG ROAD TO THE R321, ALONG TO DROSTERNES, OUFOLL FARM, CIRAYMEAD FARMAND VYEBOOM CO-OPERATION, RIGHT ONTO THE R321 TO RUSTFONTEIN FARM, HOUTVELD FARM, STILLEHOOP FARM, TWAALFONTEIN FARM AND ROOIDAKKE FARM, TURN RIGHT TO QUEEN-ANNE FARM, LEFT TO VYEBOOM WINKEL ONTO THE R321 AND RETURN ALONG THE SAME ROUTE.

OP.8431584. (2) KRAQA LUVUYO L ID NO 6501135629088. (3) DISTRICT: CALEDON. POSTAL ADDRESS: P.O. BOX 424, GONIWE PARK, VILLIERSDORP, 6848. (4) ADDITIONAL AUTHORITY, PERMIT NO. 1529249/14 FROM KRAQA LUVUYO L (13 X PASSENGERS, DISTRICT: CALEDON). (5) 1 X 13 PASSENGERS. (6) THE CONVEYANCE OF TAXI PASSENGERS. (7) AUTHORITY:

Permit No. 1529249/14 ADDITIONAL AUTHORITY

MINIBUS TAXI SERVICE

Y33 VILLIESDORP - VYEBOOM

FROM TAXI RANK IN VILLIERSDORP, LEFT INTO MAIN ROAD, INTO NUWEBERG ROAD TO THE R321, ALONG TO DROSTERNES, OUFOLL FARM, CIRAYMEAD FARMAND VYEBOOM CO-OPERATION, RIGHT ONTO THE R321 TO RUSTFONTEIN FARM, HOUTVELD FARM, STILLEHOOP FARM, TWAALFONTEIN FARM AND ROOIDAKKE FARM, TURN RIGHT TO QUEEN-ANNE FARM, LEFT TO VYEBOOM WINKEL ONTO THE R321 AND RETURN ALONG THE SAME ROUTE.

Y32 VILLIERSDORP - CLANWILLIAM

FROM TAXI RANK IN VILLIERSDORP TO GRABOUW STREET, INTO MAIN ROAD, ONTO THE N2, PROCEED TO SOMERSET WEST, LEFT ONTO THE R44 TO STELLENBOSCH, ALONG THE R44 TO WELLINGTON, MALAN STOENDAL, HERMON, HALE, MANSHOF AND RETURN ALONG THE R44 TO THE N7 TO CITRUSDAL, TO CLANWILLIAM. OP.8431585. (2) MBEBE ANDILE CONDRY AC ID NO 8102105720086. (3) DISTRICT: WYNBERG. POSTAL ADDRESS: NO.29, ZONE 20, LANGA, 7455. (4) NEW APPLICATION. (5) 1 X 7 PASSENGERS. (6) THE

CONVEYANCE OF ORGANISED PARTIES. (7) AUTHORITY: CHARTER SERVICES

FROM HOLDER'S PLACE OF BUSINESS SITUATED AT ZONE 20, NO 29, LANGA 7455 TO POINTS WITHIN THE REPUBLIC OF SOUTH AFRICA AND RETURN ALONG THE SAME ROUTE. OP.8431586. (2) BARNARD JAQUES J ID NO 8406035236083. (3) DISTRICT: KIMBERLEY. POSTAL ADDRESS: 90 STOCKLEY ROAD, KENWYN, 7780. (4) NEW APPLICATION. (5) 1 X 5 PASSENGERS. (6) THE CONVEYANCE OF OTHER. (7) AUTHORITY: CHARTER SERVICE

FROM HOLDER'S PLACE OF BUSINESS SITUATED AT 90 STOCKLEY ROAD, KENWYN,

CAPE TOWN TO POINTS WITHIN THE REPUBLIC OF SOUTH AFRICA AND RETURN ALONG THE SAME ROUTE. OP.8431587. (2) MCEBISI ARCHIETON MJULUKI ID NO 7808315556083. (3) DISTRICT: MOSSELBAAI. POSTAL ADDRESS: 5449 LIBERTY STREET, ASLA PARK, MOSSEL BAY, 6506. (4) NEW APPLICATION. (5) 1 X 15 PASSENGERS. (6) THE CONVEYANCE OF TAXI PASSENGERS. (7) AUTHORITY: MINIBUS SERVICES **075 MOSSEL BAY - LUSIKISIKI** FROM MOSSEL BAY TAXI RANK VIA N2 VIA GEORGE VIA KNYSNA VIA PLETTENBERG BAY VIA HUMANSDORP VIA PORT ELIZABETH VIA KING WILLIAMS TOWN VIA UMTATA TO LUSIKISIKI LONG DISTANCE RANK AND RETURN ALONG THE SAME ROUTE. U52 MOSSEL BAY - LUSIKISIKI FROM MOSSEL BAY LONG DISTANCE TAXI RANK VIA BLANCO, VIA UNIONDALE VIA ABERDEEN VIA GRAAF-REINET VIA CRADOCK VIA QUEENSTOWN VIA COMFIMVABA VIA ENGCOBO VIA UMTATA TO LUSIKISIKI TAXI RANK AND RETURN ALONG THE SAME ROUTE. **J9 MOSSEL BAY - OUDTSHOORN** FROM MOSSEL BAY TAXI RANK TURN RIGHT INTO MARSH STREET TURN RIGHT LOUIS FOURIE ROAD CROSS ROBINSEN PASS TURN RIGHT INTO VOORTREKKER STREET LEFT INTO ADDERLEY STREET LEFT INTO BOND STREET PROCEED UNTIL UNIE PLEIN TAXI RANK OUDTSHOORN AND RETURN ALONG THE SAME ROUTE. OP.8431588. (2) MILLARD SHUMANI ID NO 7203015865085. (3) DISTRICT: KNYSNA. POSTAL ADDRESS: 150 THEMBENI LOCATION, KNYSNA, KNYSNA, 6570. (4) NEW APPLICATION. (5) 1 X 6 PASSENGERS. (6) THE CONVEYANCE OF OTHER. (7) AUTHORITY: SCHOLAR SERVICE FROM THEIR PLACE OF RESIDENCE IN CONCORDIA TO THEIR SCHOOLS NAMELY CHRIS NISSEN PRIMARY SCHOOL, CONCORDIA PRESCHOOL AND RETURN THE SAME ROUTE TIME TABLE : MORNING : 07H30 - 08H00 AFTERNOON: 13H00 - 14H30 CHARTER SERVICES FROM PICK UP POINTS FROM PLACE OF BUSINESS SITUATED AT 150 THEMBENI, KNYSNA TO POINTS WITHIN THE RSA AND RETURN. OP.8431592. (2) MULLER TERBLANCHE ID NO 8512015191089. (3) DISTRICT: KNYSNA. POSTAL ADDRESS: 27 THESEN STREET, HUNTERS HOME, KNYSNA, 6571. (4) NEW APPLICATION. (5) 1 X 8 PASSENGERS. (6) THE CONVEYANCE OF OTHER. (7) AUTHORITY: SCHOLAR SERVICES FROM PLACE OF RESIDENCE IN HUNTOS HOME, LEISURE ISLE, REXFORD, HORNLEE, UPPER OLD PLACE, KNYSNA CENTRAL, THESEN ISLE, KNYSNA HEIGHTS, WELBEDUCHT, BELVIDERE, BRENTON ON SEA, PARADISE TP THEIR SCHOOLS NAMELY KNYSNA PRIMARY, OAKHILL AND KNYSNA MONTESORRI AND RETURN ALONG THE SAME ROUTE. TIME TABLE : MORNING : 06H00 - 08H00 AFTERNOON: 12H00 - 16H00 CHARTER SERVICES FROM PICK UP POINTS FROM PLACE OF BUSINESS SITUATED AT 27 THESEN STREET, KNYSNA TO POINTS WITHIN THE RSA AND RETURN. OP.8431593. (2) NGQAQHU ZIFUYELE Z ID NO 6605105802086. (3) DISTRICT: WYNBERG. POSTAL ADDRESS: C125A SITE C, KHAYELITSHA, 7784 C/O JOE GQABI LONG DISTANCE BUS ASS TERMINUS ROAD, PHILLIPI, 7785. (4) NEW APPLICATION. (5) 1 X 22 PASSENGERS. (6) THE CONVEYANCE OF PERSONS ON A PARTICULAR BUS ROUTE. (7) AUTHORITY: **BUS PASSENGERS** ROUTE 1 **CISKEI ROUTE** FROM JOE GQABI LONG DISTANCE FACILITY, RIGHT INTO TERMINUS ROAD, AT

INTERSECTION TURN RIGHT INTO MARKET ROAD, AT INTERSECTION TURN RIGHT INTO STOCK ROAD (M36), TURN LEFT ONTO R300 ONRAMP AT STOCK ROAD / AZ BERMAN INTERSECTION, CARRY ON ALONG R300, TAKE N1 (PAARL) OFF RAMP TO THE RIGHT R300 / N1 INTERCHANGE AND CONTINUE ALONG N1, PAARL, WORCESTER, LAINGSBURG, LEEU GAMKA, BEAUFORT WEST, ABERDEEN, GRAAFF REINET, PEARSTON, COOKHOUSE, SOMERSET EAST, BEDFORD, ADELAIDE, FORT BEAUFORT, ALICE, KING WILLIAMS TOWN, MARKET SQUARE, TO EAST LONDON AND RETURN SAME ROUTE. ROUTE 2

SOUTH ROUTE

FROM JOE GQABI LONG DISTANCE FACILITY, RIGHT INTO TERMINUS ROAD, AT INTERSECTION TURN RIGHT INTO MARKET ROAD, AT INTERSECTION TURN RIGHT INTO STOCK ROAD (M36), TURN LEFT ONTO R300 ONRAMP AT STOCK ROAD / AZ BERMAN INTERSECTION, CARRY ON ALONG R300, TAKE N1 (PAARL) OFF RAMP TO THE RIGHT AT R300 / N1 INTERCHANGE AND CONTINUE ALONG N1, PAARL, WORCESTER, LAINGSBURG, BEAUFORT WEST, ABERDEEN, GRAAFF REINET, CRADOCK ,TARKASTAD, QUEENSTOWN, COFIMVABA, TSOMO, NGQAMAKHWE, IDUTYWA TO WILLOWVALE AND RETURN SAME ROUTE. ROUTE 3

1.001

MAIN ROUTE

FROM JOE GQABI LONG DISTANCE FACILITY, RIGHT INTO TERMINUS ROAD, AT INTERSECTION TURN RIGHT INTO MARKET ROAD, AT INTERSECTION TURN RIGHT INTO STOCK ROAD (M36), TURN LEFT ONTO R300 ONRAMP AT STOCK ROAD / AZ BERMAN INTERSECTION, CARRY ON ALONG R300, TAKE N1 (PAARL) OFF RAMP TO THE RIGHT AT R300 / N1 INTERCHANGE AND CONTINUE ALONG N1, PAARL, WORCESTER, LAINGSBURG, LEEU GAMKA, BEAUFORT WEST, ABERDEEN, GRAAFF REINET, CRADOCK, TARKASTAD, QUEENSTOWN, COFIMVABA, ENGCOBO, UMTATA, TSOLO, QUMBU, MOUNT FRERE AND RETURN.

ROUTE 4

TOP ROUTE 1

FROM JOE GQABI LONG DISTANCE FACILITY, RIGHT INTO TERMINUS ROAD, AT INTERSECTION TURN RIGHT INTO MARKET ROAD, AT INTERSECTION TURN RIGHT INTO STOCK ROAD (M36), TURN LEFT ONTO R300 ONRAMP AT STOCK ROAD / AZ BERMAN INTERSECTION, CARRY ON ALONG R300, TAKE N1 (PAARL) OFF RAMP TO THE RIGHT AT R300 / N1 INTERCHANGE AND CONTINUE ALONG N1, PAARL, WORCESTER, LAINGSBURG, LEEU GAMKA, BEAUFORT WEST, ABERDEEN, GRAAFF REINET, MIDDELBURG, STEYNSBURG, MOLTENO, DORDRECHT, INDWE, ELLIOT, UGIE, MACLEAR, MOUNT FLETCHER TO MATATIELE AND RETURN. ROUTE 5

TOP ROUTE 2

FROM JOE GQABI LONG DISTANCE FACILITY, RIGHT INTO TERMINUS ROAD, AT INTERSECTION TURN RIGHT INTO MARKET ROAD, AT INTERSECTION TURN RIGHT INTO STOCK ROAD (M36), TURN LEFT ONTO R300 ONRAMP AT STOCK ROAD / AZ BERMAN INTERSECTION, CARRY ON ALONG R300, TAKE N1 (PAARL) OFF RAMP TO THE RIGHT AT R300 / N1 INTERCHANGE AND CONTINUE ALONG N1, PAARL, WORCESTER, LAINGSBURG, LEEU GAMKA, BEAUFORT WEST, ABERDEEN, GRAAFF REINET, MIDDELBURG, STEYNSBURG, MOLTENO, DORDRECHT, INDWE, ELLIOT, UGIE, MACLEAR, TSOLO, QUMBU, MOUNT FRERE, LIBODE, LUSIKISIKI AND RETURN. ROUTE 6

NORTH ROUTE

FROM JOE GQABI LONG DISTANCE FACILITY, RIGHT INTO TERMINUS ROAD, AT INTERSECTION TURN RIGHT INTO MARKET ROAD, AT INTERSECTION TURN RIGHT INTO STOCK ROAD (M36), TURN LEFT ONTO R300 ONRAMP AT STOCK ROAD / AZ BERMAN INTERSECTION, CARRY ON ALONG R300, TAKE N1 (PAARL) OFF RAMP TO THE RIGHT AT R300 / N1 INTERCHANGE AND CONTINUE ALONG N1, PAARL, WORCESTER, LAINGSBURG, LEEU GAMKA, BEAUFORT WEST, THREE SISTERS, RICHMOND, HANOVER, VENTERSTAD, BURGERSDORP, ALIWAL NORTH, HERSCHEL TO STERKSPRUIT AND RETURN. ROUTE 7

CALA ROUTE

FROM JOE GQABI LONG DISTANCE FACILITY, RIGHT INTO TERMINUS ROAD, AT INTERSECTION TURN RIGHT INTO MARKET ROAD, AT INTERSECTION TURN RIGHT INTO STOCK ROAD (M36), TURN LEFT ONTO R300 ONRAMP AT STOCK ROAD / AZ BERMAN INTERSECTION, CARRY ON ALONG R300, TAKE N1 (PAARL) OFF RAMP TO THE RIGHT AT R300 / N1 INTERCHANGE AND CONTINUE ALONG N1, PAARL, WORCESTER, LAINGSBURG, LEEU GAMKA, BEAUFORT WEST, ABERDEEN, GRAAFF REINET, CRADOCK, TARKASTAD, QUEENSTOWN, LADY FRERE TO CALA AND RETURN. TIMETABLE

FORWARD JOURNEY

JOE GQABI

SUNDAY DEPART 11H00 MONDAY DEPART 19H00 TUESDAY DEPART 19H00 WEDNESDAY DEPART 19H00 THURSDAY DEPART 19H00 FRIDAY DEPART 19H00 SATURDAY DEPART 19H00 EASTERN CAPE

SUNDAY ARRIVAL 06H00 MONDAY ARRIVAL 10H00 TUESDAY ARRIVAL 10H00 WEDNESDAY ARRIVAL 10H00 THURSDAY ARRIVAL 10H00 FRIDAY ARRIVAL 10H00 SATURDAY ARRIVAL 10H00 RETURN JOURNEY

EASTERN CAPE

SUNDAY DEPART 14H00 MONDAY DEPART 14H00 TUESDAY DEPART 14H00 WEDNESDAY DEPART 14H00 THURSDAY DEPART 14H00 FRIDAY DEPART 14H00 SATURDAY DEPART 14H00 JOE GQABI

SUNDAY ARRIVAL 06H00 MONDAY ARRIVAL 06H00 TUESDAY ARRIVAL 06H00 WEDNESDAY ARRIVAL 06H00 THURSDAY ARRIVAL 06H00 FRIDAY ARRIVAL 06H00 OP.8431595. (2) ALIVA BULELANI CHRISTOPHER BC ID NO 8104255352082. (3) DISTRICT: WYNBERG. POSTAL ADDRESS: 21737 NGOYE STREET, MANDELA PARK, KHAYELITSHA, 7784 C/O JOE GQABI LONG DISTANCE BUS ASS TERMINUS ROAD, PHILLIPI, 7785. (4) NEW APPLICATION. (5) 1 X 22 PASSENGERS. (6) THE CONVEYANCE OF PERSONS ON A PARTICULAR BUS ROUTE. (7) AUTHORITY: SCHEDULED BUS SERVICES

STOCK ROAD / JOE GQABI ROUTES

FROM STOCK ROAD BUS RANK PHILLIPI EAST VIA STOCK ROAD AND TURN LEFT INTO R300, TURN RIGHT INTO N1, PAARL, WORCESTER, LAINGSBURG, LEEU KAMGA, BEAUFORT EAST, ABERDEEN, GRAAF REINET, PEARSTON, COOK HOUSE, SOMERSET WEST, BEDFORD, ADEELAIDE, FORT BEAUFORT, ALICE, KING WILLIAMS TOWN, MARKET SQUARE, EAST LONDON AND RETURN. SOUTH ROUTE FROM STOCK ROAD BUS RANK PHILLIPI EAST, VIA STOCK ROAD AND TURN LEFT INTO R300, TURN RIGHT INTO N1, PAARL, WORCESTER, LAINGSBURG, BEAUFORT WEST, ABEDERDEEN, GRAAF REINET, CRADOCK, TARKASTAD, QUUENSTOWN, COFIMVABA, TSOMO, NGQAMAKHWE, IDUTYWA, WILLOWVALE AND RETURN. MAIN ROUTE FROM STOCK ROAD BUS RANK PHILLIPI EAST VIA STOCK ROAD AND TURN LEFT INTO R300, TURN RIGHT INTO N1, PAARL, WORCESTER, LAINGSBURG, LEEU GAMGA BEAUFORT WEST, ABERDEEN, GRAAF REINET, CRADOCK, TARKASTAD, QUEENSTOWN, COFIMVABA, ENGCOBO, UMTATA, TSOLO, QUMBU, MOUNT FRERE AND RETURN. TOP ROUTE = 1 FROM STOCK ROAD BUS RANK PHILLIPI EAST VIA STOCK ROAD AND TURN LEFT INTO R300, TURN RIGHT INTO N1, PAARL, WORCESTER, LAINGSBURG, LEEU GAMGA, BEAUFORT WEST, ABERDEEN, GRAAF REINET, MIDDLEBURG, STEYNSBURG, MOLTENO, DORDRECHT, INDWE, ELLIOT, UGGIE, MACLEAR, MOUNT FLETCHER, MATATIELE AND RETURN ALONG THE SAME ROUTE TOP ROUTE = 2 FROM STOCK ROAD BUS RANK PHILLIPI EAST VIA STOCK ROAD AND TURN LEFT INTO R300, TURN RIGHT INTO N1, PAARL, WORCESTER, LAINGSBURG, LEEU GAMGA BEAUFORT WEST, ABERDEEN, GRAAF REINET, MIDDLEBURG, STEYNSBURG, MOLTENO, DORDRECHT, INDWE, ELLIOT, UGGIE, MACLEAR, TSOLO, QUMBU, MOUNT FRERE, LIBODE, LUSIKISIKI AND RETURN. NORTH ROUTE FROM STOCK ROAD BUS RANK PHILLIPI EAST VIA STOCK ROAD AND TURN LEFT INTO R300, TURN RIGHT INTO N1, PAARL, WORCESTER, LAINGSBURG, LEEU GAMGA, BEAUFORT WEST, THREE SISTERS, RICHMOND, HANVER, VENTERSTAD, BURGERSDORP, ALIWAL NORTH, HERSCHELL, STERKSPRUIT, AND RETURN. CALA ROUTE FROM STOCK ROAD BUS RANK PHILLIPI EAST VIA STOCK ROAD AND TURN LEFT INTO R300, TURN RIGHT INTO N1, PAARL, WORCESTER, LAINGSBURG, LEEU GAMGA, BEAUFORT WEST, ABERDEEN, GRAAF REINET, CRADOCK, TARKASTAD, QUEENSTOWN, LADY FRERE, CALA AND RETURN. OP.8431596. (2) DAMOYI NONTOZANA N ID NO 6603120898080. (3) DISTRICT: WYNBERG. POSTAL ADDRESS: NO 23546 CAKALATHI STREET, MAKHAYA, KHAYELITSHA, 7784 C/O JOE GQABI LONG DISTANCE BUS ASS TERMINUS ROAD, PHILLIPI, 7785. (4) NEW APPLICATION. (5) 1 X 22 PASSENGERS. (6) THE CONVEYANCE OF PERSONS ON A PARTICULAR BUS ROUTE. (7) AUTHORITY: SCHEDULED BUS SERVICES STOCK ROAD / JOE GQABI ROUTES

FROM STOCK ROAD BUS RANK PHILLIPI EAST VIA STOCK ROAD AND TURN LEFT INTO R300, TURN RIGHT INTO N1, PAARL, WORCESTER, LAINGSBURG, LEEU KAMGA, BEAUFORT WEST, ABERDEEN, GRAAF REINET, PEARSTON, COOK HOUSE, SOMERSET WEST, BEDFORD, ADEELAIDE, FORT BEAUFORT, ALICE, KING WILLIAMS TOWN, MARKET SQUARE, EAST LONDON AND RETURN. SOUTH ROUTE

FROM STOCK ROAD BUS RANK PHILLIPI EAST, VIA STOCK ROAD AND TURN LEFT INTO R300, TURN RIGHT INTO N1, PAARL, WORCESTER, LAINGSBURG, BEAUFORT WEST,

ABEDERDEEN, GRAAF REINET, CRADOCK, TARKASTAD, QUUENSTOWN, COFIMVABA, TSOMO, NGQAMAKHWE, IDUTYWA, WILLOWVALE AND RETURN. MAIN ROUTE

FROM STOCK ROAD BUS RANK PHILLIPI EAST VIA STOCK ROAD AND TURN LEFT INTO R300, TURN RIGHT INTO N1, PAARL, WORCESTER, LAINGSBURG, LEEU GAMGA, BEAUFORT WEST, ABERDEEN, GRAAF REINET, CRADOCK, TARKASTAD, QUEENSTOWN, COFIMVABA, ENGCOBO, UMTATA, TSOLO QUMBU, MOUNT FRERE AND RETURN. TOP ROUTE = 1

FROM STOCK ROAD BUS RANK PHILLIPI EAST VIA STOCK ROAD AND TURN LEFT INTO R300, TURN RIGHT INTO N1, PAARL, WORCESTER, LAINGSBURG, LEEU GAMGA, BEAUFORT WEST, ABERDEEN, GRAAF REINET, MIDDLEBURG, STEYNSBURG, MOLTENO, DORDRECHT, INDWE, ELLIOT, UGGIE, MACLEAR, TSOLO, QUMBU, MOUNT FRERE AND RETURN.

TOP ROUTE = 2

FROM PHLIPPI, R300, N1, PAARL, WORCESTER, LAINGSBURG, BEAUFORT WEST, THREE SISTERS, RICHMOND, HANOVER, COLESBURG, BLOEMFONTEIN, WINBURG, SENEKAL, BETHLEHEM, WARDEN, VREDE, STANDERTON, ERMELO, EMANZANA, TO MALELANA AND RETURN

CALA ROUTE

FROM STOCK ROAD BUS RANK PHILLIPI EAST VIA STOCK ROAD AND TURN LEFT INTO R300, TURN RIGHT INTO N1, PAARL, WORCESTER, LAINGSBURG, LEEU GAMGA, BEAUFORT WEST, ABERDEEN, GRAAF REINET, CRADOCK, TARKASTAD, QUEENSTOWN, LADY FRERE, CALA AND RETURN. EAST LONDON ROUTE

FROM STOCK ROAD BUS RANK PHILLIPI EAST VIA STOCK ROAD AND TURN LEFT INTO R300, TURN RIGHT INTO N1, PAARL, WORCESTER, LAINGSBURG, LEEU KAMGA, BEAUFORT WEST, ABERDEEN, GRAAF REINET, PEARSTON, COOK HOUSE, SOMERSET WEST, BEDFORD, ADEELAIDE, FORT BEAUFORT, ALICE, KING WILLIAMS TOWN, MARKET SQUARE, EAST LONDON AND RETURN. OP.8431597. (2) DAMOYI NONTOZANA N ID NO 6603120898080. (3) DISTRICT: WYNBERG. POSTAL ADDRESS: NO 23546 CAKALATHI STREET, MAKHAYA, KHAYELITSHA, 7784 C/O JOE GQABI LONG DISTANCE RUS ASS TERMINUS ROAD, RUULURIN 2785. (4) NEW ADDI ICATION. (5) 1 X 23 DASSENCE RES

DISTANCE BUS ASS TERMINUS ROAD, PHILLIPI, 7785. (4) NEW APPLICATION. (5) 1 X 22 PASSENGERS. (6) THE CONVEYANCE OF PERSONS ON A PARTICULAR BUS ROUTE. (7) AUTHORITY: SCHEDULED BUS SERVICES

STOCK ROAD / JOE GQABI ROUTES

FROM STOCK ROAD BUS RANK PHILLIPI EAST VIA STOCK ROAD AND TURN LEFT INTO R300, TURN RIGHT INTO N1, PAARL, WORCESTER, LAINGSBURG, LEEU KAMGA, BEAUFORT EAST, ABERDEEN, GRAAF REINET, PEARSTON, COOK HOUSE, SOMERSET WEST, BEDFORD, ADEELAIDE, FORT BEAUFORT, ALICE, KING WILLIAMS TOWN, MARKET SQUARE, EAST LONDON AND RETURN. SOUTH ROUTE

FROM STOCK ROAD BUS RANK PHILLIPI EAST, VIA STOCK ROAD AND TURN LEFT INTO R300, TURN RIGHT INTO N1, PAARL, WORCESTER, LAINGSBURG, BEAUFORT WEST, ABEDERDEEN, GRAAF REINET, CRADOCK, TARKASTAD, QUUENSTOWN, COFIMVABA, TSOMO, NGQAMAKHWE, IDUTYWA, WILLOWVALE AND RETURN. MAIN ROUTE

FROM STOCK ROAD BUS RANK PHILLIPI EAST VIA STOCK ROAD AND TURN LEFT INTO R300, TURN RIGHT INTO N1, PAARL, WORCESTER, LAINGSBURG, LEEU GAMGA, BEAUFORT WEST, ABERDEEN, GRAAF REINET, CRADOCK, TARKASTAD, QUEENSTOWN, COFIMVABA, ENGCOBO, UMTATA, TSOLO, QUMBU, MOUNT FRERE AND RETURN. TOP ROUTE = 1

FROM STOCK ROAD BUS RANK PHILLIPI EAST VIA STOCK ROAD AND TURN LEFT INTO

R300, TURN RIGHT INTO N1, PAARL, WORCESTER, LAINGSBURG, LEEU GAMGA, BEAUFORT WEST, ABERDEEN, GRAAF REINET, MIDDLEBURG, STEYNSBURG, MOLTENO, DORDRECHT, INDWE, ELLIOT, UGGIE, MACLEAR, MOUNT FLETCHER, MATATIELE AND RETURN ALONG THE SAME ROUTE TOP ROUTE = 2

FROM STOCK ROAD BUS RANK PHILLIPI EAST VIA STOCK ROAD AND TURN LEFT INTO R300, TURN RIGHT INTO N1, PAARL, WORCESTER, LAINGSBURG, LEEU GAMGA, BEAUFORT WEST, ABERDEEN, GRAAF REINET, MIDDLEBURG, STEYNSBURG, MOLTENO, DORDRECHT, INDWE, ELLIOT, UGGIE, MACLEAR, TSOLO, QUMBU, MOUNT FRERE, LIBODE, LUSIKISIKI AND RETURN. NORTH ROUTE

FROM STOCK ROAD BUS RANK PHILLIPI EAST VIA STOCK ROAD AND TURN LEFT INTO R300, TURN RIGHT INTO N1, PAARL, WORCESTER, LAINGSBURG, LEEU GAMGA, BEAUFORT WEST, THREE SISTERS, RICHMOND, HANVER, VENTERSTAD, BURGERSDORP, ALIWAL NORTH, HERSCHELL, STERKSPRUIT, AND RETURN. CALA ROUTE

FROM STOCK ROAD BUS RANK PHILLIPI EAST VIA STOCK ROAD AND TURN LEFT INTO R300, TURN RIGHT INTO N1, PAARL, WORCESTER, LAINGSBURG, LEEU GAMGA, BEAUFORT WEST, ABERDEEN, GRAAF REINET, CRADOCK, TARKASTAD, QUEENSTOWN, LADY FRERE, CALA AND RETURN. OP.8431598. (2) DAMOYI NONTOZANA N ID NO 6603120898080. (3) DISTRICT: WYNBERG. POSTAL

ADDRESS: NO 23546 CAKALATHI STREET, MAKHAYA, KHAYELITSHA, 7784 C/O JOE GQABI LONG DISTANCE BUS ASS TERMINUS ROAD, PHILLIPI, 7785. (4) NEW APPLICATION. (5) 1 X 22 PASSENGERS. (6) THE CONVEYANCE OF PERSONS ON A PARTICULAR BUS ROUTE. (7) AUTHORITY: SCHEDULED BUS SERVICES

STOCK ROAD / JOE GQABI ROUTES

FROM STOCK ROAD BUS RANK PHILLIPI EAST VIA STOCK ROAD AND TURN LEFT INTO R300, TURN RIGHT INTO N1, PAARL, WORCESTER, LAINGSBURG, LEEU KAMGA, BEAUFORT EAST, ABERDEEN, GRAAF REINET, PEARSTON, COOK HOUSE, SOMERSET WEST, BEDFORD, ADEELAIDE, FORT BEAUFORT, ALICE, KING WILLIAMS TOWN, MARKET SQUARE, EAST LONDON AND RETURN. SOUTH ROUTE

FROM STOCK ROAD BUS RANK PHILLIPI EAST, VIA STOCK ROAD AND TURN LEFT INTO R300, TURN RIGHT INTO N1, PAARL, WORCESTER, LAINGSBURG, BEAUFORT WEST, ABEDERDEEN, GRAAF REINET, CRADOCK, TARKASTAD, QUUENSTOWN, COFIMVABA, TSOMO, NGQAMAKHWE, IDUTYWA, WILLOWVALE AND RETURN. MAIN ROUTE

FROM STOCK ROAD BUS RANK PHILLIPI EAST VIA STOCK ROAD AND TURN LEFT INTO R300, TURN RIGHT INTO N1, PAARL, WORCESTER, LAINGSBURG, LEEU GAMGA, BEAUFORT WEST, ABERDEEN, GRAAF REINET, CRADOCK, TARKASTAD, QUEENSTOWN, COFIMVABA, ENGCOBO, UMTATA, TSOLO, QUMBU, MOUNT FRERE AND RETURN. TOP ROUTE = 1

FROM STOCK ROAD BUS RANK PHILLIPI EAST VIA STOCK ROAD AND TURN LEFT INTO R300, TURN RIGHT INTO N1, PAARL, WORCESTER, LAINGSBURG, LEEU GAMGA, BEAUFORT WEST, ABERDEEN, GRAAF REINET, MIDDLEBURG, STEYNSBURG, MOLTENO, DORDRECHT, INDWE, ELLIOT, UGGIE, MACLEAR, MOUNT FLETCHER, MATATIELE AND RETURN ALONG THE SAME ROUTE TOP ROUTE = 2

FROM STOCK ROAD BUS RANK PHILLIPI EAST VIA STOCK ROAD AND TURN LEFT INTO R300, TURN RIGHT INTO N1, PAARL, WORCESTER, LAINGSBURG, LEEU GAMGA, BEAUFORT WEST, ABERDEEN, GRAAF REINET, MIDDLEBURG, STEYNSBURG, MOLTENO, DORDRECHT, INDWE, ELLIOT, UGGIE, MACLEAR, TSOLO, QUMBU, MOUNT FRERE, LIBODE, LUSIKISIKI AND RETURN.

NORTH ROUTE

FROM STOCK ROAD BUS RANK PHILLIPI EAST VIA STOCK ROAD AND TURN LEFT INTO R300, TURN RIGHT INTO N1, PAARL, WORCESTER, LAINGSBURG, LEEU GAMGA, BEAUFORT WEST, THREE SISTERS, RICHMOND, HANVER, VENTERSTAD, BURGERSDORP, ALIWAL NORTH, HERSCHELL, STERKSPRUIT, AND RETURN. CALA ROUTE FROM STOCK ROAD BUS RANK PHILLIPI EAST VIA STOCK ROAD AND TURN LEFT INTO R300, TURN RIGHT INTO N1, PAARL, WORCESTER, LAINGSBURG, LEEU GAMGA, BEAUFORT WEST, ABERDEEN, GRAAF REINET, CRADOCK, TARKASTAD, QUEENSTOWN, LADY FRERE, CALA AND RETURN. OP.8431600. (2) LINDZAY CARESS MALEDU LC ID NO 9003270179083. (3) DISTRICT: WYNBERG. POSTAL ADDRESS: 50 KAVALLIER STREET, JAGTERHOF, KUILSRIVIER, 7580 C/O JOE GQABI LONG DISTANCE BUS ASS TERMINUS ROAD, PHILLIPI, 7785. (4) NEW APPLICATION. (5) 1 X 22 PASSENGERS. (6) THE CONVEYANCE OF PERSONS ON A PARTICULAR BUS ROUTE. (7) AUTHORITY: SCHEDULED BUS SERVICES STOCK ROAD / JOE GQABI ROUTES FROM STOCK ROAD BUS RANK PHILLIPI EAST VIA STOCK ROAD AND TURN LEFT INTO R300, TURN RIGHT INTO N1, PAARL, WORCESTER, LAINGSBURG, LEEU KAMGA, BEAUFORT EAST, ABERDEEN, GRAAF REINET, PEARSTON, COOK HOUSE, SOMERSET EAST, BEDFORD, ADEELAIDE, FORT BEAUFORT, ALICE, KING WILLIAMS TOWN, MARKET SQUARE, EAST LONDON AND RETURN. SOUTH ROUTE FROM STOCK ROAD BUS RANK PHILLIPI EAST, VIA STOCK ROAD AND TURN LEFT INTO R300, TURN RIGHT INTO N1, PAARL, WORCESTER, LAINGSBURG, BEAUFORT WEST, ABEDERDEEN, GRAAF REINET, CRADOCK, TARKASTAD, QUUENSTOWN, COFIMVABA, TSOMO, NGQAMAKHWE, IDUTYWA, WILLOWVALE AND RETURN. MAIN ROUTE FROM STOCK ROAD BUS RANK PHILLIPI EAST VIA STOCK ROAD AND TURN LEFT INTO R300, TURN RIGHT INTO N1, PAARL, WORCESTER, LAINGSBURG, LEEU GAMGA, BEAUFORT WEST, ABERDEEN, GRAAF REINET, CRADOCK, TARKASTAD, QUEENSTOWN, COFIMVABA, ENGCOBO, UMTATA, TSOLO, QUMBU, MOUNT FRERE AND RETURN. TOP ROUTE = 1 FROM STOCK ROAD BUS RANK PHILLIPI EAST VIA STOCK ROAD AND TURN LEFT INTO R300, TURN RIGHT INTO N1, PAARL, WORCESTER, LAINGSBURG, LEEU GAMGA, BEAUFORT WEST, ABERDEEN, GRAAF REINET, MIDDLEBURG, STEYNSBURG, MOLTENO, DORDRECHT, INDWE, ELLIOT, UGGIE, MACLEAR, MOUNT FLETCHER, MATATIELE AND RETURN ALONG THE SAME ROUTE TOP ROUTE = 2 FROM STOCK ROAD BUS RANK PHILLIPI EAST VIA STOCK ROAD AND TURN LEFT INTO R300, TURN RIGHT INTO N1, PAARL, WORCESTER, LAINGSBURG, LEEU GAMGA, BEAUFORT WEST, ABERDEEN, GRAAF REINET, MIDDLEBURG, STEYNSBURG, MOLTENO, DORDRECHT, INDWE, ELLIOT, UGGIE, MACLEAR, TSOLO, QUMBU, MOUNT FRERE, LIBODE, LUSIKISIKI AND RETURN. NORTH ROUTE FROM STOCK ROAD BUS RANK PHILLIPI EAST VIA STOCK ROAD AND TURN LEFT INTO R300, TURN RIGHT INTO N1, PAARL, WORCESTER, LAINGSBURG, LEEU GAMGA BEAUFORT WEST, THREE SISTERS, RICHMOND, HANVER, VENTERSTAD, BURGERSDORP, ALIWAL NORTH, HERSCHELL, STERKSPRUIT, AND RETURN. CALA ROUTE FROM STOCK ROAD BUS RANK PHILLIPI EAST VIA STOCK ROAD AND TURN LEFT INTO R300, TURN RIGHT INTO N1, PAARL, WORCESTER, LAINGSBURG, LEEU GAMGA, BEAUFORT WEST, ABERDEEN, GRAAF REINET, CRADOCK, TARKASTAD, QUEENSTOWN, LADY

FRERE, CALA AND RETURN. OP.8431601. (2) LINDZAY CARESS MALEDU LC ID NO 9003270179083. (3) DISTRICT: WYNBERG. POSTAL ADDRESS: 50 KAVALLIER STREET, JAGTERHOF, KUILSRIVIER, 7580 C/O JOE GQABI LONG DISTANCE BUS ASS TERMINUS ROAD, PHILLIPI, 7785. (4) NEW APPLICATION. (5) 1 X 22 PASSENGERS. (6) THE CONVEYANCE OF PERSONS ON A PARTICULAR BUS ROUTE. (7) AUTHORITY: SCHEDULED BUS SERVICES STOCK ROAD / JOE GQABI ROUTES FROM STOCK ROAD BUS RANK PHILLIPI EAST VIA STOCK ROAD AND TURN LEFT INTO R300, TURN RIGHT INTO N1, PAARL, WORCESTER, LAINGSBURG, LEEU KAMGA, BEAUFORT WEST, ABERDEEN, GRAAF REINET, PEARSTON, COOK HOUSE, SOMERSET EAST, BEDFORD, ADEELAIDE, FORT BEAUFORT, ALICE, KING WILLIAMS TOWN, MARKET SQUARE, EAST LONDON AND RETURN. SOUTH ROUTE FROM STOCK ROAD BUS RANK PHILLIPI EAST, VIA STOCK ROAD AND TURN LEFT INTO R300, TURN RIGHT INTO N1, PAARL, WORCESTER, LAINGSBURG, BEAUFORT WEST, ABEDERDEEN, GRAAF REINET, CRADOCK, TARKASTAD, QUUENSTOWN, COFIMVABA, TSOMO, NGQAMAKHWE, IDUTYWA, WILLOWVALE AND RETURN. MAIN ROUTE FROM STOCK ROAD BUS RANK PHILLIPI EAST VIA STOCK ROAD AND TURN LEFT INTO R300, TURN RIGHT INTO N1, PAARL, WORCESTER, LAINGSBURG, LEEU GAMGA, BEAUFORT WEST, ABERDEEN, GRAAF REINET, CRADOCK, TARKASTAD, QUEENSTOWN, COFIMVABA, ENGCOBO, UMTATA, TSOLO, QUMBU, MOUNT FRERE AND RETURN. TOP ROUTE = 1 FROM STOCK ROAD BUS RANK PHILLIPI EAST VIA STOCK ROAD AND TURN LEFT INTO R300, TURN RIGHT INTO N1, PAARL, WORCESTER, LAINGSBURG, LEEU GAMGA, BEAUFORT WEST, ABERDEEN, GRAAF REINET, MIDDLEBURG, STEYNSBURG, MOLTENO, DORDRECHT, INDWE, ELLIOT, UGGIE, MACLEAR, MOUNT FLETCHER, MATATIELE AND RETURN ALONG THE SAME ROUTE TOP ROUTE = 2 FROM STOCK ROAD BUS RANK PHILLIPI EAST VIA STOCK ROAD AND TURN LEFT INTO R300, TURN RIGHT INTO N1, PAARL, WORCESTER, LAINGSBURG, LEEU GAMGA, BEAUFORT WEST, ABERDEEN, GRAAF REINET, MIDDLEBURG, STEYNSBURG, MOLTENO, DORDRECHT, INDWE, ELLIOT, UGGIE, MACLEAR, TSOLO, QUMBU, MOUNT FRERE, LIBODE, LUSIKISIKI AND RETURN. NORTH ROUTE FROM STOCK ROAD BUS RANK PHILLIPI EAST VIA STOCK ROAD AND TURN LEFT INTO R300, TURN RIGHT INTO N1, PAARL, WORCESTER, LAINGSBURG, LEEU GAMGA, BEAUFORT WEST, THREE SISTERS, RICHMOND, HANVER, VENTERSTAD, BURGERSDORP, ALIWAL NORTH, HERSCHELL, STERKSPRUIT, AND RETURN. CALA ROUTE FROM STOCK ROAD BUS RANK PHILLIPI EAST VIA STOCK ROAD AND TURN LEFT INTO R300, TURN RIGHT INTO N1, PAARL, WORCESTER, LAINGSBURG, LEEU GAMGA, BEAUFORT WEST, ABERDEEN, GRAAF REINET, CRADOCK, TARKASTAD, QUEENSTOWN, LADY FRERE, CALA AND RETURN. OP.8431604. (2) BONGANI JOHAN KLAAS BJ ID NO 8508135584088. (3) DISTRICT: ROBERTSON. POSTAL ADDRESS: 131 MATROOS STREET, ZOLANI, ASHTON, 6715. (4) NEW APPLICATION. (5) 1 X 7 PASSENGERS. (6) THE CONVEYANCE OF OTHER. (7) AUTHORITY: STAFF SERVICES THE CONVEYANCE OF EMPLOYEES/STAFF FROM THEIR PLACES OF RESIDENCE SITUATED IN ZOLANI TO THEIR PLACES OF EMPLOYMENT AT THANDANANI SERVICE CLUB AND

RETURN ALONG THE SAME ROUTE.

TIME TABLE

09H00 - 11H00 MORNING AFTERNOON: 15H30 - 16H30 STAFF SERVICES THE CONVEYANCE OF EMPLOYEES/STAFF FROM THEIR PLACES OF RESIDENCE SITUATED IN ZOLANI TO THEIR PLACES OF EMPLOYMENT AT ZOLANI HOPE CENTRE, MATLANA ROAD AND RETURN ALONG THE SAME ROUTE. TIME TABLE MORNING: 06H00 - 08H00 AFTERNOON: 10H00 - 16H30 14H00 - 22H00 EVENING: STAFF SERVICES THE CONVEYANCE OF EMPLOYEES/STAFF FROM THEIR PLACES OF RESIDENCE SITUATED IN ZOLANI TO THEIR PLACES OF EMPLOYMENT AT ZOLANI CENTRE PRE SCHOOL AND RETURN ALONG THE SAME ROUTE. TIME TABLE 06H00 - 08H00 MORNING AFTERNOON: 14H00 - 15H30 CHARTER SERVICES FROM HOLDER'S PLACE OF BUSINESS SITUATED AT 488 NDINISA STREET, ZOLANI, ASHTON TO POINTS WITHIN THE REPUBLIC OF SOUTH AFRICA AND RETURN ALONG THE SAME ROUTE. OP.8431608. (2) ABRAHAMS ELROY DOUGLAS ED ID NO 7504105238087. (3) DISTRICT: WYNBERG. POSTAL ADDRESS: 397 4TH AVENUE, LOTUS RIVER, GRASSY PARK, 7941. (4) NEW APPLICATION. (5) 1 X 15 PASSENGERS. (6) THE CONVEYANCE OF OTHER. (7) AUTHORITY: SCHOLAR SERVICES THE CONVEYANCE OF LEARNERS FROM THEIR PLACE OF RESIDENCES SITUATED IN LOTUS RIVER, OTTERY, PELLICAN PARK TO THEIR RESPECTIVE SCHOOLS NAMELY BUCK ROAD PRIMARY SCHOOL, FAIRVIEW PRIMARY SCHOOL AND DIE DUINE PRIMARY SCHOOL AND RETURN ALONG THE SAME ROUTE. TIME TABLE MORNING: 06H00 - 08H00 AFTERNOON: 12H00 - 16H00 OP.8431612. (2) ABRAHAMS ELROY DOUGLAS ED ID NO 7504105238087. (3) DISTRICT: WYNBERG. POSTAL ADDRESS: 397 4TH AVENUE, LOTUS RIVER, GRASSY PARK, 7941. (4) NEW APPLICATION. (5) 1 X 15 PASSENGERS. (6) THE CONVEYANCE OF OTHER. (7) AUTHORITY: CHARTER SERVICE FROM HOLDER'S PLACE OF BUSINESS SITUATED AT 397 4TH AVENUE, LOTUS RIVER TO POINTS WITHIN THE REPUBLIC OF SOUTH AFRICA AND RETURN ALONG THE SAME ROUTE. SCHOLAR SERVICE THE CONVEYANCE OF LEARNERS FROM THEIR PLACE OF RESIDENCES SITUATED IN LOTUS RIVER, RETREAT, DEEP RIVER, OTTERY, PELICAN PARK TO THEIR RESPECTIVE SCHOOLS NAMELY BUCK ROAD PRIMARY SCHOOL, DIE DUINE PRIMARY SCHOOL AND FAIRVIEW PRIMARY SCHOOL AND RETURN ALONG THE SAME ROUTE. TIME TABLE MORNINGS: 06H00-08H00 AFTERNOONS: 12H00-16H00 OP.8431613. (2) KAMIES MOGAMAT GANIEF MG ID NO 3604115081081. (3) DISTRICT: CAPE TOWN. POSTAL ADDRESS: 237 YUSUF DRIVE, BO-KAAP, CAPE TOWN, 8000. (4) NEW APPLICATION. (5) 1 X 4 PASSENGERS. (6) THE CONVEYANCE OF OTHER. (7) AUTHORITY: SCHOLAR SERVICES THE CONVEYANCE OF LEARNERS FROM THEIR PLACE OF RESIDENCES SITUATED IN

BO-KAAP TO THEIR RESPECTIVE SCHOOLS NAMELY RAHMANIYEH PRIMARY SCHOOL AND RETURN ALONG THE SAME ROUTE. TIME TABLE MORNING: 07H00 - 08H00 AFTERNOON: 14H00 - 16H00 OP.8431615. (2) GANIE MOEGAMAT ARMIEN MA ID NO 6612085176085. (3) DISTRICT: WYNBERG. POSTAL ADDRESS: 82 SIRUIS ROAD, SURREY ESTATE, ATHLONE, 7764. (4) ADDITIONAL AUTHORITY, PERMIT NO. 1813084/2 FROM GANIE MOEGAMAT ARMIEN MA (13 X PASSENGERS, DISTRICT: WYNBERG). (5) 1 X 13 PASSENGERS. (6) THE CONVEYANCE OF OTHER. (7) AUTHORITY: Permit No. 1813084/2 ADDITIONAL AUTHORITY STAFF SERVICE THE CONVEYANCE OF EMPLOYEES/STAFF FROM THEIR PLACES OF RESIDENCE SITUATED IN NEWFIELDS, HANOVER PARK AND LANDSDOWN TO THEIR PLACES OF EMPLOYMENT AT CHECKERS/ CANAL WALK AND RETURN ALONG THE SAME ROUTE. TIME TABLE MORNINGS: 03:00 - 08:00 AFTERNOONS: 20:00 - 00:00 OP.8431616. (2) GANIE MOEGAMAT ARMIEN MA ID NO 6612085176085. (3) DISTRICT: WYNBERG. POSTAL ADDRESS: 82 SIRUIS ROAD, SURREY ESTATE, ATHLONE, 7764. (4) CHANGE OF PARTICULARS, PERMIT NO. 1886155/0 FROM GANIE MOEGAMAT ARMIEN MA (15 X PASSENGERS, DISTRICT: WYNBERG). (5) 1 X 15 PASSENGERS. (6) THE CONVEYANCE OF OTHER. (7) AUTHORITY: Permit No. 1886155/0 SCHOLAR SERVICE THE CONVEYANCE OF LEARNERS FROM THEIR PLACE OF RESIDENCES IN RYLANDS, BELGRAVIA, HANOVER PARK TO THEIR RESPECTIVE SCHOOLS NAMELY DURAL ISLAM ISLAMIC SCHOOL AND EDUWORLD PRE- SCHOOL AND RETURN. TIME TABLE MORNINGS 06H00 - 08H00 AFTERNOONS 12H00 - 17H00 OP.8431617. (2) NAGU YAKUBU IDISIRE YI ID NO A08102268. (3) DISTRICT: CAPE TOWN. POSTAL ADDRESS: 30 MILTON ROAD, CAPE TOWN, 8001. (4) NEW APPLICATION. (5) 1 X 5 PASSENGERS. (6) THE CONVEYANCE OF ORGANISED PARTIES. (7) AUTHORITY: CHARTER SERVICES FROM HOLDER'S PLACE OF BUSINESS SITUATED AT 30 MILTON ROAD, CAPE TOWN TO POINTS WITHIN THE WESTERN CAPE AND RETURN ALONG THE SAME ROUTE. OP.8431624. (2) HAMBA NAM SHUTTLES HNS ID NO 201621051207. (3) DISTRICT: CAPE TOWN. POSTAL ADDRESS: 44 ALMAR ROAD, LANSDOWNE, CAPE TOWN, 7780. (4) NEW APPLICATION. (5) 1 X 5 PASSENGERS. (6) THE CONVEYANCE OF ORGANISED PARTIES. (7) AUTHORITY: CHARTER SERVICES FROM HOLDER'S PLACE OF BUSINESS SITUATED AT 30 MILTON ROAD, CAPE TOWN TO POINTS WITHIN THE WESTERN CAPE AND RETURN ALONG THE SAME ROUTE. OP.8431625. (2) ANDREA INES BOUBA AI ID NO CTR00778707. (3) DISTRICT: KUILSRIVIER. POSTAL ADDRESS: 3 PLOVER STREET, SUNBIRD PARK, KUILSRIVIER, 0000. (4) NEW APPLICATION. (5) 1 X 17 PASSENGERS. (6) THE CONVEYANCE OF OTHER. (7) AUTHORITY: SCHOLAR SERVICE THE CONVEYANCE OF LEARNERS FROM THEIR PLACE OF RESIDENCES SITUATED IN KUILS RIVER, SAREPTA, HAPPY VALLEY, BLACKHEAT, SUNBIRD PARK AND KALKFONTEIN TO THEIR RESPECTIVE SCHOOLS NAMELY SAREPTA PRIMARY SCHOOL AND KUILS RIVER PRIMARY SCHOOL AND RETURN ALONG THE SAME ROUTE. TIME TABLE

06H00-08H00 MORNINGS: AFTERNOONS: 12H00-16H00 OP.8431627. (2) OYEDOTUN IBUKUN KOLAWOLE IK ID NO A07073550. (3) DISTRICT: CAPE TOWN. POSTAL ADDRESS: 30 MILTON ROAD, CAPE TOWN, 8001. (4) NEW APPLICATION. (5) 1 X 5 PASSENGERS. (6) THE CONVEYANCE OF ORGANISED PARTIES. (7) AUTHORITY: CHARTER SERVICES FROM HOLDER'S PLACE OF BUSINESS SITUATED AT 30 MILTON ROAD, CAPE TOWN TO POINTS WITHIN THE WESTERN CAPE AND RETURN ALONG THE SAME ROUTE. OP.8431629. (2) SANJIT SURESH S ID NO 6012315113083. (3) DISTRICT: CAPE TOWN. POSTAL ADDRESS: 11 BLAAUWBERG STREET, YSTERPLAAT, BROOKLYN, 7405. (4) NEW APPLICATION. (5) 1 X 50 PASSENGERS. (6) THE CONVEYANCE OF OTHER. (7) AUTHORITY: CHARTER SERVICE FROM HOLDER'S PLACE OF BUSINESS SITUATED AT 11 BAAUWUBERG STREET, BROOKLYN TO POINTS WITHIN THE REPUBLIC OF SOUTH AFRICA AND RETURN ALONG THE SAME ROUTE OP.8431632. (2) SITHOLE IYENI SHIKITA IS ID NO CN620244. (3) DISTRICT: CAPE TOWN. POSTAL ADDRESS: 3 EMERALD WAY, SUMMER GREENS, MILNERTON, 7441. (4) NEW APPLICATION. (5) 1 X 4 PASSENGERS. (6) THE CONVEYANCE OF OTHER. (7) AUTHORITY: CHARTER SERVICE FROM A PLACE OF BUSINESS SITUATED AT 3 EMERALD WAY, SUMMER GREENS, MILNERTON TO POINTS WITHIN THE REPUBLIC OF SOUTH AFRICA AND RETURN. OP.8431636. (2) DAVID NOAH N ID NO CN149352. (3) DISTRICT: CAPE TOWN. POSTAL ADDRESS: 6 FORTUNA ROAD, MILNERTON, WESTERN CAPE, 7441. (4) NEW APPLICATION. (5) 1 X 5 PASSENGERS. (6) THE CONVEYANCE OF OTHER. (7) AUTHORITY: METERED TAXI SERVICE FROM THE HOLDER'S PLACE OF BUSINESS SITUATED AT 6 FORTUNA ROAD, SANDDRIFT, MILNERTON TO PLACES WITHIN A RADIUS OF 35 KILOMETRES AND RETURN. TARIFFS START (FLAG FALL).....R15.00 RATE PER KILOMETRE......R13.00 WAITING RATE PER HOUR.....R60.00 OP.8431637. (2) DWENGA ZUKILE LUCAS ZL ID NO 8210025726081. (3) DISTRICT: BELLVILLE. POSTAL ADDRESS: 58 EAGLE ROCK CRESCENT, PROTEA PINES, SCOTTSDENE, 7560. (4) NEW APPLICATION. (5) 1 X 13 PASSENGERS. (6) THE CONVEYANCE OF OTHER. (7) AUTHORITY: CHARTER SERVICE FROM A PLACE OF BUSINESS SITUATED AT 58 EAGLE ROCK, SCOTTSDENE, KRAAIFONTEIN TO POINTS WITHIN THE REPUBLIC OF SOUTH AFRICA AND RETURN. SCHOLAR SERVICE THE CONVEYANCE OF LEARNERS FROM THEIR PLACE OF RESIDENCES IN BRACKENFELL. KRAAIFONTEIN AND KUILSRIVER TO THEIR SCHOOL NAMELY MERIDIAN PINE HURST SCHOOL AND RETURN. TIME TABLE MORNINGS - 06H00-08H00 AFTERNOONS - 12H00-18H00 OP.8431639. (2) BEUKES BASIL B ID NO 6105145145083. (3) DISTRICT: CAPE TOWN. POSTAL ADDRESS: 21 SUNFLOWER STREET, LENTEGEUR, MITCHELLS PLAIN, 7785. (4) NEW APPLICATION. (5) 1 X 4 PASSENGERS. (6) THE CONVEYANCE OF OTHER. (7) AUTHORITY: METERED TAXI SERVICE FROM THE HOLDER'S PLACE OF BUSINESS SITUATED AT 42 STRAND STREET, CAPE TOWN TO PLACES WITHIN A RADIUS OF 35 KILOMETRES AND RETURN ALONG THE SAME ROUTE. TARIFFS _____

START (FLAG FALL): R15.00 RATE - PER KILOMETRE: R13.00 WAITING RATE - PER HOUR: R60.00 OP.8431642. (2) MBUTYU BONGANI B ID NO 8903026119088. (3) DISTRICT: MOSSELBAAI. POSTAL ADDRESS: 75 DYWILI STREET, CIVIC PARK, MOSSEL BAY, 6506. (4) NEW APPLICATION. (5) 1 X 15 PASSENGERS. (6) THE CONVEYANCE OF TAXI PASSENGERS. (7) AUTHORITY: MINIBUS SERVICES **075 MOSSEL BAY - LUSIKISIKI** FROM MOSSEL BAY TAXI RANK VIA N2 VIA GEORGE VIA KNYSNA VIA PLETTENBERG BAY VIA HUMANSDORP VIA PORT ELIZABETH VIA KING WILLIAMS TOWN VIA UMTATA TO LUSIKISIKI LONG DISTANCE RANK AND RETURN ALONG THE SAME ROUTE. **U52 MOSSEL BAY - LUSIKISIKI** FROM MOSSEL BAY LONG DISTANCE TAXI RANK VIA BLANCO, VIA UNIONDALE VIA ABERDEEN VIA GRAAF-REINET VIA CRADOCK VIA QUEENSTOWN VIA COMFIMVABA VIA ENGCOBO VIA UMTATA TO LUSIKISIKI TAXI RANK AND RETURN ALONG THE SAME ROUTE. **J9 MOSSEL BAY - OUDTSHOORN** FROM MOSSEL BAY TAXI RANK TURN RIGHT INTO MARSH STREET TURN RIGHT LOUIS FOURIE ROAD CROSS ROBINSEN PASS TURN RIGHT INTO VOORTREKKER STREET LEFT INTO ADDERLEY STREET LEFT INTO BOND STREET PROCEED UNTIL UNIE PLEIN TAXI RANK OUDTSHOORN AND RETURN ALONG THE SAME ROUTE. OP.8431645. (2) GAJI NCITHAKALO N ID NO 5909185660088. (3) DISTRICT: KUILSRIVIER. POSTAL ADDRESS: 53 LOVEMORE STREET, WESBANK, DELFT, 7580. (4) NEW APPLICATION. (5) 1 X 14 PASSENGERS. (6) THE CONVEYANCE OF OTHER. (7) AUTHORITY: SCHOLAR SERVICES THE CONVEYANCE OF LEARNERS FROM THEIR PLACE OF RESIDENCES SITUATED IN WESBANK TO THEIR RESPECTIVE SCHOOLS NAMELY DENNEMERE PRIMARY SCHOOL AND RETURN ALONG THE SAME ROUTE. TIME TABLE MORNING: 06H30 - 08H30 AFTERNOON: 13H00 - 15H30 CHARTER SERVICES FROM HOLDER'S PLACE OF BUSINESS SITUATED AT 53 LOVEMORE STREET, WESBANK TO POINTS WITHIN THE REPUBLIC OF SOUTH AFRICA AND RETURN ALONG THE SAME ROUTE. OP.8431646. (2) STEPHANUS DEIDRE VERONICA DV ID NO 7601160139083. (3) DISTRICT: KUILSRIVIER. POSTAL ADDRESS: 39 KENSINGTON CRESCENT, HIGHBURY PARK, KUILSRIVER, 7580. (4) NEW APPLICATION. (5) 1 X 7 PASSENGERS. (6) THE CONVEYANCE OF OTHER. (7) AUTHORITY: CHARTER SERVICE FROM HOLDER'S PLACE OF BUSINESS SITUATED AT 39 KINSINGTON CRESCENT, HIGHBURY PARK, KUILS RIVER TO POINTS WITHIN THE REPUBLIC OF SOUTH AFRICA AND RETURN ALONG THE SAME ROUTE. SCHOLAR SERVICE THE CONVEYANCE OF LEARNERS FROM THEIR PLACE OF RESIDENCES SITUATED IN KUILS RIVER HIGHBURY PARK AND FREDELIST TO THEIR RESPECTIVE SCHOOLS NAMELY KUILS RIVER PRIMARY AND LAERSKOOL DE KUILEN PRIMARY SCHOOL AND RETURN ALONG THE SAME ROUTE. TIME TABLE MORNINGS: 06H00-08H00 AFTERNOONS: 12H30-16H00 OP.8431653. (2) VANGELI FUMANEKILE F ID NO 7012205798083. (3) DISTRICT: CAPE TOWN. POSTAL ADDRESS: 37 INGWE STREET, DU NOON, MILNERTON, 7441. (4) NEW APPLICATION. (5) 1 X 7 PASSENGERS. (6) THE CONVEYANCE OF OTHER. (7) AUTHORITY: SCHOLAR SERVICE

THE CONVEYANCE OF LEARNERS FROM THEIR PLACE OF RESIDENCES IN DU NOON TO THEIR SCHOOL NAMELY TYGERHOF PRIMARY SCHOOL AND RETURN. TIME TABLE

MORNINGS - 06H00-08H00 AFTERNOONS - 12H00-16H00 OP.8431655. (2) WILLIAMS GLEN ALLEN GA ID NO 6608175104086. (3) DISTRICT: WYNBERG. POSTAL ADDRESS: 42 MILATARY ROAD, SEAWINDS, RETREAT, 7945. (4) NEW APPLICATION. (5) 1 X 9 PASSENGERS. (6) THE CONVEYANCE OF OTHER. (7) AUTHORITY: CHARTER SERVICE

FROM A PLACE OF BUSINESS SITUATED AT 42 MILITARY ROAD, SEAWINDS, RETREAT TO POINTS WITHIN THE REPUBLIC OF SOUTH AFRICA AND RETURN. OP.8431662. (2) DOM SINDILE EDWARD SE ID NO 5503015814088. (3) DISTRICT: KNYSNA. POSTAL ADDRESS: 8957 SISHUBA STREET, KWANOKUTHULA, PLETTENBERG BAY, 6600. (4) NEW APPLICATION. (5) 1 X 15 PASSENGERS. (6) THE CONVEYANCE OF TAXI PASSENGERS. (7) AUTHORITY: 777 KWANONKUTHULA - PLETTENBERG BAY

FROM TAXI RANK AT CORNER OF SKOSANA AND SISHUBU STREETS KWANONKUTHULA, INTO SISHUBA STREET, RIGHT ONTO THE N2, ALONG N2, RIGHT INTO MARINE DRIVE, LEFT INTO SEAWITCH AVENUE TO THE TAXI RANK IN PLETTENBERG BAY AND RETURN ALONG THE SAME ROUTE.

826 PLETTENBERG BAY - KNYSNA

FROM TAXI RANK AT PLETTENBERG BAY INTO HOOG STREET RIGHT INTO MARINE ROAD LEFT INTO N2 LINK TO MAIN STREET KNYSNA LEFT INTO GREY STREET LEFT INTO NELSON STREET TO TAXI RANK AT KNYSNA AND RETURN ALONG THE SAME ROUTE. O88 KWANOKUTHULA - KHAYELITSHA

FROM KWANOKUTHULA TAXI RANK TURN LEFT INTO SKOSANA STREET THEN RIGHT INTO SISHUBA STREET, PROCEED TO THE N2 AND TURN LEFT AT THE N2, PROCEED ON THE N2 VIA KNYSNA, VIA THEMBALETHU, VIA MOSSEL BAY, PASS RIVERSDALE, PASS SWELLENDAM, PASS RIVIERSONDEREND, PASS GRABOUW VIA SOMERSET WEST, PROCEED TO KHAYELITSHA RANK, DROP OFF AND PICK UP AND RETURN VIA SAME ROUTE. 095 PLETTENBERG BAY - OUDTSHOORN

FROM PLETTENBERG BAY TAXI RANK VIA KNYSNA VIA MOSSELBAY PROCEED TO OUDTSHOORN TAXI RANK AND RETURN VIA THE SAME ROUTE. X31 KWANOKUTHULA - KEURBOOMS

FROM KWANOKUTHULA TAXI RANK INTO SISHUBA STREET, RIGHT ONTO N2 RIGHT TO KEURBOOMS STAND AND RETURN ALONG THE SAME ROUTE X39 PLETTENBERG BAY - GEORGE

FROM PLETTENBERG BAY TAXI RANK INTO MARINE DRIVE, LEFT ONTO N2 VIA KNYSNA, VIA SEDGEFIELD, VIA WILDERNESS, PROCEED TO GEORGE AND RETURN ALONG THE SAME ROUTE.

X40 PLETTENBERG BAY - MOSSEL BAY

FROM PLETTENBERG BAY TAXI RANK, TURN RIGHT INTO MARINE DRIVE, LEFT ONTO N2, PROCEED VIA KNYSNA, VIA SEDGEFIELD, VIA WILDERNESS, VIA GEORGE, LEFT OFF N2 TO LANGEBERG MALL, TURN RIGHT AND PROCEED TO MOSSEL BAY TAXI RANK AND RETURN ALONG THE SAME ROUTE. X41 KWANOKUTHULA - MARKETSQUARE

AT INVALIDING ITTOLA - MARKETO

FROM THE TAXI RANK AT THE CORNER OF SKOSANA AND SISHUBA STREET, KWANOKUTHULA, INTO SISHUBA STREET, RIGHT ONTO N2, ALONG N2, RIGHT INTO MARINE DRIVE, LEFT INTO SEAWITCH AVENUE, TO TAXI RANK IN PLETTENBERG BAY, FROM PLETTENBERG BAY TAXI RANK, LEFT INTO HIGH STREET, LEFT TO BEACON WAY, THROUGH INTO MARKET SQUARE AND RETURN ALONG THE SAME ROUTE. LONG DISTANCE SERVICES

O89 KWANOKUTHULA - EAST LONDON

FROM KWANOKUTHULA TAXI RANK TURN LEFT INTO SKOSANA STREET THEN RIGHT INTO SISHUBA STREET PROCEED TOWARDS N2 AND TURN RIGHT AT THE N2, PROCEED ON N2 VIA HUMANSDORP VIA NJOLI SQUARE, THROUGH GRAHAMSTOWN, VIA PEDDIE THROUGH KING WILLIAM'S TOWN, PROCEED PAST BERLIN AND PROCEED TO EMTHINI TAXI RANK IN EAST LONDON AND RETURN VIA SAME ROUTE. 090 KWANOKUTHULA - UMTHATHA

FROM KWANOKUTHULA TAXI RANK, LEFT INTO SKOSANA STREET, RIGHT INTO SISHUBA STREET, RIGHT AT N2, PROCEED VIA HUMANSDORP VIA NJOLI SQUARE, VIA GRAHAMSTOWN, VIA PEDDIE, THROUGH KING WILLIAM'S TOWN, THROUGH KOMGA, VIA BUTTERWORTH TAXI RANK, VIA IDUTYWA, PROCEED TO UMTHATHA TAXI RANK AND RETURN BY THE SAME ROUTE. 091 KWANOKUTHULA - QUEENSTOWN

FROM KWANOKUTHULA TAXI RANK, LEFT INTO SKOSANA STREET, RIGHT INTO SISHUBA STREET, RIGHT INTO N2, PROCEED VIA HUMANSDORP, VIA NJOLI SQUARE, VIA GRAHAMSTOWN, VIA FORT BEAUFORT, VIA SEYMORE, VIA WHITTLESEA AND PROCEED TO QUEENSTOWN TAXI RANK, DROP OFF AND PICK UP AND RETURN VIA SAME ROUTE. 092 KWANOKUTHULA - MIDDLEBURG CAPE

FROM KWANOKUTHULA TAXI RANK, LEFT INTO SKOSANA STREET, RIGHT INTO SKOSANA STREET LEFT AT N2, PASS KNYSNA VIA GEORGE, PASS WILLOWMORE, PASS ABERDEEN, PASS GRAAFF REINET AND PROCEED TO MIDDELBURG CAPE TAXI RANK AND RETURN BY THE SAME ROUTE. 093 KWANOKUTHULA - LADY FRERE

FROM KWANOKUTHULA TAXI RANK, LEFT INTO SKOSANA STREET, RIGHT INTO SISHUBA STREET, RIGHT AT N2, PASS HUMANSDORP VIA NJOLI SQUARE, VIA GRAHAMSTOWN, VIA FORT BEAUFORT, VIA SADA / WHITTLESEA VIA QUEENSTOWN PROCEED TO LADY FRERE AND RETURN VIA SAME ROUTE.

O94 KWANOKUTHULA - LUSIKISIKI

FROM KWANOKUTHULA TAXI RANK, LEFT INTO SKOSANA STREET, RIGHT INTO SISHUBA STREET, RIGHT ON THE N2, PROCEED PAST HUMANSDORP, VIA NJOLI SQUARE, VIA GRAHAMSTOWN, VIA PEDDIE, THROUGH KING WILLIAM'S TOWN, PASS KOMGA, THROUGH BUTTERWORTH, VIA IDUTYWA, THROUGH PASS THROUGH UMTATA, LIBODE AND PORT ST JOHNS, PROCEED TO LUSIKISIKI TAXI RANK AND RETURN VIA SAME ROUTE. 096 KWANOKUTHULA - EAST LONDON

FROM KWANOKUTHULA TAXI RANK, LEFT INTO SKOSANA STREET, RIGHT INTO SISHUBA STREET, RIGHT ON N2, PROCEED VIA HUMANSDORP, VIA NJOLI SQUARE, PROCEED TO ALEXANDRIA PASS THROUGH ALEXANDRIA PROCEED TOWARDS PORT ALFRED, PROCEED TO EAST LONDON, TURN LEFT AT BUFFOLO STREET AND AGAIN LEFT TO EMTHINI TAXI RANK IN EAST LONDON AND RETURN ALONG THE SAME ROUTE. 097 KWANOKUTHULA - MDANTSANE

FROM KWANOKUTHULA TAXI RANK, LEFT INTO SKOSANA STREET, RIGHT INTO SKOSANA RIGHT ON N2, PROCEED VIA HUMANSDORP, VIA NJOLI SQUARE, VIA GRAHAMSTOWN, VIA PEDDIE, THROUGH KING WILLIAM'S TOWN, PASS BERLIN PROCEED TO MDANTSANE TAXI RANK AND RETURN ALONG THE SAME ROUTE. SCHOLAR SERVICES

THE CONVEYANCE OF SCHOLARS FROM THEIR RESIDENCES IN KWANOKUTHULA, WELKOM, PINE TREES AND BOSSIESGIF TO MURRAY HIGH SCHOOL AND RETURN. TIMETABLE

MORNING: 07H00 - 08H00 AFTERNOON: 12H30 - 16H00 OP.8431664. (2) DOM SINDILE EDWARD SE ID NO 5503015814088. (3) DISTRICT: KNYSNA. POSTAL ADDRESS: 8957 SISHUBA STREET, KWANOKUTHULA, PLETTENBERG BAY, 6600. (4) NEW APPLICATION. (5) 1 X 15 PASSENGERS. (6) THE CONVEYANCE OF TAXI PASSENGERS. (7) AUTHORITY: 777 KWANONKUTHULA - PLETTENBERG BAY

FROM TAXI RANK AT CORNER OF SKOSANA AND SISHUBU STREETS KWANONKUTHULA, INTO SISHUBA STREET, RIGHT ONTO THE N2, ALONG N2, RIGHT INTO MARINE DRIVE, LEFT INTO SEAWITCH AVENUE TO THE TAXI RANK IN PLETTENBERG BAY AND RETURN ALONG THE SAME ROUTE.

826 PLETTENBERG BAY - KNYSNA

FROM TAXI RANK AT PLETTENBERG BAY INTO HOOG STREET RIGHT INTO MARINE ROAD LEFT INTO N2 LINK TO MAIN STREET KNYSNA LEFT INTO GREY STREET LEFT INTO NELSON STREET TO TAXI RANK AT KNYSNA AND RETURN ALONG THE SAME ROUTE. **O88 KWANOKUTHULA - KHAYELITSHA**

FROM KWANOKUTHULA TAXI RANK TURN LEFT INTO SKOSANA STREET THEN RIGHT INTO SISHUBA STREET, PROCEED TO THE N2 AND TURN LEFT AT THE N2, PROCEED ON THE N2 VIA KNYSNA, VIA THEMBALETHU, VIA MOSSEL BAY, PASS RIVERSDALE, PASS SWELLENDAM, PASS RIVIERSONDEREND, PASS GRABOUW VIA SOMERSET WEST, PROCEED TO KHAYELITSHA RANK, DROP OFF AND PICK UP AND RETURN VIA SAME ROUTE. **095 PLETTENBERG BAY - OUDTSHOORN**

FROM PLETTENBERG BAY TAXI RANK VIA KNYSNA VIA MOSSELBAY PROCEED TO OUDTSHOORN TAXI RANK AND RETURN VIA THE SAME ROUTE. X39 PLETTENBERG BAY - GEORGE

FROM PLETTENBERG BAY TAXI RANK INTO MARINE DRIVE, LEFT ONTO N2 VIA KNYSNA, VIA SEDGEFIELD, VIA WILDERNESS, PROCEED TO GEORGE AND RETURN ALONG THE SAME ROUTE

X40 PLETTENBERG BAY - MOSSEL BAY

FROM PLETTENBERG BAY TAXI RANK, TURN RIGHT INTO MARINE DRIVE, LEFT ONTO N2, PROCEED VIA KNYSNA, VIA SEDGEFIELD, VIA WILDERNESS, VIA GEORGE, LEFT OFF N2 TO LANGEBERG MALL, TURN RIGHT AND PROCEED TO MOSSEL BAY TAXI RANK AND RETURN ALONG THE SAME ROUTE. X41 KWANOKUTHULA - MARKETSQUARE

FROM THE TAXI RANK AT THE CORNER OF SKOSANA AND SISHUBA STREET, KWANOKUTHULA, INTO SISHUBA STREET, RIGHT INTO N2, ALONG N2, RIGHT INTO

MARINE DRIVE, LEFT INTO SEAWITCH AVENUE, TO TAXI RANK IN PLETTENBERG BAY, FROM PLETTENBERG BAY TAXI RANK, LEFT INTO HIGH STREET, LEFT TO BEACON WAY, THROUGH INTO MARKET SQUARE AND RETURN ALONG THE SAME ROUTE. LONG DISTANCE SERVICES

O89 KWANOKUTHULA - EAST LONDON

FROM KWANOKUTHULA TAXI RANK TURN LEFT INTO SKOSANA STREET THEN RIGHT INTO SISHUBA STREET PROCEED TOWARDS N2 AND TURN RIGHT AT THE N2, PROCEED ON N2 VIA HUMANSDORP VIA NJOLI SQUARE, THROUGH GRAHAMSTOWN, VIA PEDDIE THROUGH KING WILLIAM'S TOWN, PROCEED PAST BERLIN AND PROCEED TO EMTHINI TAXI RANK IN EAST LONDON AND RETURN VIA SAME ROUTE. **O90 KWANOKUTHULA - UMTHATHA**

FROM KWANOKUTHULA TAXI RANK, LEFT INTO SKOSANA STREET, RIGHT INTO SISHUBA STREET, RIGHT AT N2, PROCEED VIA HUMANSDORP VIA NJOLI SQUARE, VIA GRAHAMSTOWN, VIA PEDDIE, THROUGH KING WILLIAM'S TOWN, THROUGH KOMGA, VIA BUTTERWORTH TAXI RANK, VIA IDUTYWA, PROCEED TO UMTHATHA TAXI RANK AND RETURN BY THE SAME ROUTE. **091 KWANOKUTHULA - QUEENSTOWN**

FROM KWANOKUTHULA TAXI RANK, LEFT INTO SKOSANA STREET, RIGHT INTO SISHUBA

STREET, RIGHT INTO N2, PROCEED VIA HUMANSDORP, VIA NJOLI SQUARE, VIA GRAHAMSTOWN, VIA FORT BEAUFORT, VIA SEYMORE, VIA WHITTLESEA AND PROCEED TO QUEENSTOWN TAXI RANK, DROP OFF AND PICK UP AND RETURN VIA SAME ROUTE. 092 KWANOKUTHULA - MIDDLEBURG CAPE

FROM KWANOKUTHULA TAXI RANK, LEFT INTO SKOSANA STREET, RIGHT INTO SKOSANA STREET LEFT AT N2, PASS KNYSNA VIA GEORGE, PASS WILLOWMORE, PASS ABERDEEN, PASS GRAAFF REINET AND PROCEED TO MIDDELBURG CAPE TAXI RANK AND RETURN BY THE SAME ROUTE.

O93 KWANOKUTHULA - LADY FRERE

FROM KWANOKUTHULA TAXI RANK, LEFT INTO SKOSANA STREET, RIGHT INTO SISHUBA STREET, RIGHT AT N2, PASS HUMANSDORP VIA NJOLI SQUARE, VIA GRAHAMSTOWN, VIA FORT BEAUFORT, VIA SADA / WHITTLESEA VIA QUEENSTOWN PROCEED TO LADY FRERE AND RETURN VIA SAME ROUTE. 094 KWANOKUTHULA - LUSIKISIKI

FROM KWANOKUTHULA TAXI RANK, LEFT INTO SKOSANA STREET, RIGHT INTO SISHUBA STREET, RIGHT ON THE N2, PROCEED PAST HUMANSDORP, VIA NJOLI SQUARE, VIA GRAHAMSTOWN, VIA PEDDIE, THROUGH KING WILLIAM'S TOWN, PASS KOMGA, THROUGH BUTTERWORTH, VIA IDUTYWA, THROUGH PASS THROUGH UMTATA, LIBODE AND PORT ST JOHNS, PROCEED TO LUSIKISIKI TAXI RANK AND RETURN VIA SAME ROUTE. 096 KWANOKUTHULA - EAST LONDON

FROM KWANOKUTHULA TAXI RANK, LEFT INTO SKOSANA STREET, RIGHT INTO SISHUBA STREET, RIGHT ON N2, PROCEED VIA HUMANSDORP, VIA NJOLI SQUARE, PROCEED TO ALEXANDRIA PASS THROUGH ALEXANDRIA PROCEED TOWARDS PORT ALFRED, PROCEED TO EAST LONDON, TURN LEFT AT BUFFOLO STREET AND AGAIN LEFT TO EMTHINI TAXI RANK IN EAST LONDON AND RETURN ALONG THE SAME ROUTE. 097 KWANOKUTHULA - MDANTSANE

FROM KWANOKUTHULA TAXI RANK, LEFT INTO SKOSANA STREET, RIGHT INTO SKOSANA RIGHT ON N2, PROCEED VIA HUMANSDORP, VIA NJOLI SQUARE, VIA GRAHAMSTOWN, VIA PEDDIE, THROUGH KING WILLIAM'S TOWN, PASS BERLIN PROCEED TO MDANTSANE TAXI RANK AND RETURN ALONG THE SAME ROUTE.

OP.8431677. (2) JEZILE WHITE W ID NO 7710085720081. (3) DISTRICT: BELLVILLE. POSTAL ADDRESS: 29654 PANDORA STREET, PHASE 7, WALLACEDENE, 7570. (4) NEW APPLICATION. (5) 1 X 15 PASSENGERS. (6) THE CONVEYANCE OF OTHER. (7) AUTHORITY: CHARTER SERVICE

FROM A PLACE OF BUSINESS SITUATED AT 29654 PANDORA STREET, PHASE 7, WALLACEDENE TO POINTS WITHIN THE REPUBLIC OF SOUTH AFRICA AND RETURN. OP.8431688. (2) SWANEPOEL JUAN RENALDO O'DONOVAN JRO ID NO 6808295131080. (3) DISTRICT: MONTAGU. POSTAL ADDRESS: P O BOX 4223, MONTAGU, 6720. (4) NEW APPLICATION. (5) 1 X 60 PASSENGERS. (6) THE CONVEYANCE OF OTHER. (7) AUTHORITY: CHARTER SERVICE

FROM HOLDER'S PLACE OF BUSINESS SITUATED AT 48 EIKE AVENUE, MONTAGU TO POINTS WITHIN THE REPUBLIC OF SOUTH AFRICA AND RETURN ALONG THE SAME ROUTE. OP.8431689. (2) LAMANI PHUMZILE SOLOMON PS ID NO 6004245346081. (3) DISTRICT: MOSSELBAAI. POSTAL ADDRESS: BOKWESTRAAT 46, KWANONQABA, MOSSELBAAI, 6500. (4) NEW APPLICATION. (5) 1 X 15 PASSENGERS. (6) THE CONVEYANCE OF TAXI PASSENGERS. (7) AUTHORITY: MINIBUS SERVICES

858 MOSSEL BAY - MOSSEL BAY

FROM THE TAXI RANK IN MOSSEL BAY TO POINTS WITHIN THE MUNICIPAL AREA OF MOSSEL BAY AND RETURN. OP.8431693. (2) BOLI MZUVUKILE RAYMOND MR ID NO 6512015823089. (3) DISTRICT: WYNBERG. POSTAL ADDRESS: 38072 NJEZU STREET, HARARE, KHAYELITSHA, 7784. (4) NEW APPLICATION. (5) 1 X 15 PASSENGERS. (6) THE CONVEYANCE OF OTHER. (7) AUTHORITY: CHARTER SERVICE FROM A PLACE OF BUSINESS SITUATED AT 38072 NJEZU STREET, HARARE. KHAYELITSHA TO POINTS WITHIN THE REPUBLIC OF SOUTH AFRICA AND RETURN. SCHOLAR SERVICE THE CONVEYANCE OF LEARNERS FROM THEIR PLACE OF RESIDENCES IN KHAYELITSHA AND MITCHELL'S PLAIN TO THEIR SCHOOL NAMELY MSOBOMVU EDUCARE CENTRE, WOODVILLE PRIMARY SCHOOL AND RETURN. TIME TABLE MORNINGS - 06H00-08H00 AFTERNOONS - 12H00-16H00 STAFF SERVICE THE CONVEYANCE OF EMPLOYEES FROM THEIR RESIDENCES SITUATED AT EPPING TO THEIR PLACE OF EMPLOYMENT NAMELY POST OFFICE IN KHAYELITSHA AND RETURN. TIME TABLE MORNINGS - 08H00 - 14H00 EVENINGS - 22H00 - 11H00 OP.8431697. (2) MORORI PULE ANDRIES PA ID NO 6709105732085. (3) DISTRICT: CAPE TOWN. POSTAL ADDRESS: 11 HLUNGULU STREET, JOE SLOVO, MILNERTON, 7441 C/O YTA CAPE TOWN LOCAL & LONG DISTANCE P.O. BOX 1076, MILNERTON, 7441. (4) NEW APPLICATION. (5) 1 X 16 PASSENGERS. (6) THE CONVEYANCE OF OTHER. (7) AUTHORITY: CHARTER SERVICE FROM A PLACE OF BUSINESS SITUATED AT 11 HLUNGULU STREET, JOE SLOVO, MILNERTON TO POINTS WITHIN THE REPUBLIC OF SOUTH AFRICA AND RETURN. SCHOLAR SERVICE THE CONVEYANCE OF LEARNERS FROM THEIR PLACE OF RESIDENCES IN JOE SLOVO, PHOENIX, SANDDRIFT, SUMMER GREENS AND DU NOON TO THEIR SCHOOL NAMELY WINDERMERE PRIMARY SCHOOL AND RETURN. TIME TABLE MORNINGS - 05H30-08H00 AFTERNOONS - 12H00-16H30 OP.8431698. (2) MORORI PULE ANDRIES PA ID NO 6709105732085. (3) DISTRICT: CAPE TOWN. POSTAL ADDRESS: 11 HLUNGULU STREET, JOE SLOVO, MILNERTON, 7441 C/O YTA CAPE TOWN LOCAL & LONG DISTANCE P.O. BOX 1076, MILNERTON, 7441. (4) NEW APPLICATION. (5) 1 X 16 PASSENGERS. (6) THE CONVEYANCE OF OTHER. (7) AUTHORITY: CHARTER SERVICE FROM A PLACE OF BUSINESS SITUATED AT 11 HLUNGULU STREET, JOE SLOVO, MILNERTON TO POINTS WITHIN THE REPUBLIC OF SOUTH AFRICA AND RETURN. SCHOLAR SERVICE THE CONVEYANCE OF LEARNERS FROM THEIR PLACE OF RESIDENCES IN JOE SLOVO, PHOENIX, SANDDRIFT, SUMMER GREENS AND DU NOON TO THEIR SCHOOL NAMELY WINDERMERE PRIMARY SCHOOL AND RETURN. TIME TABLE MORNINGS - 05H30-08H00 AFTERNOONS - 12H00-16H30 OP.8431703. (2) MTIMKULU NOLUVO N ID NO 7706250708083. (3) DISTRICT: KUILSRIVIER. POSTAL ADDRESS: 22729 N2 GATEWAY, 28 KHWEBE STREET, DELFT, 7100. (4) NEW APPLICATION. (5) 1 X 10 PASSENGERS. (6) THE CONVEYANCE OF OTHER. (7) AUTHORITY: SCHOLAR SERVICE THE CONVEYANCE OF LEARNERS FROM THEIR PLACE OF RESIDENCES SITUATED IN DELFT TO THEIR RESPECTIVE SCHOOLS NAMELY LANGA HIGH SCHOOL AND RETURN ALONG THE SAME ROUTE.

TIME TABLE

MORNINGS: 06:00 - 08:00 AFTERNOONS: 12:00 - 16:00 OP.8431714. (2) AKA ELIAS UDENNAKA EU ID NO 7008086682180. (3) DISTRICT: GOODWOOD. POSTAL ADDRESS: 50 PRUGTE ROAD, TYGERHOF ESTATE, CAPE TOWN, 8001. (4) NEW APPLICATION. (5) 1 X 5 PASSENGERS. (6) THE CONVEYANCE OF OTHER. (7) AUTHORITY: METERED TAXI SERVICES FROM THE HOLDER'S PLACE OF BUSINESS SITUATED AT 50 PRINGLE ROAD, TYGERHOF ESTATE, MAITLAND TO PLACES WITHIN A RADIUS OF 35 KILOMETRES AND RETURN ALONG THE SAME ROUTE. TARIFFS START (FLAG FALL): R15.00 RATE - PER KILOMETRE: R13.00 WAITING RATE - PER HOUR: R60.00 OP.8431717. (2) MLAKALAKA LOYISO VICTOR LV ID NO 7110315556084. (3) DISTRICT: WYNBERG. POSTAL ADDRESS: 4 MHIMINI CLOSE, HEWU STREET, KTC, 7750. (4) ADDITIONAL AUTHORITY, PERMIT NO. 1879678/1 FROM MLAKALAKA LOYISO VICTOR LV (15 X PASSENGERS, DISTRICT: WYNBERG). (5) 1 X 15 PASSENGERS. (6) THE CONVEYANCE OF OTHER. (7) AUTHORITY: Permit No. 1879678/1 ADDITIONAL AUTHORITY STAFF SERVICE THE CONVEYANCE OF EMPLOYEES/STAFF FROM THEIR PLACES OF RESIDENCE SITUATED IN LANGA, BONTEHEUWEL, BELHAR, DELFT, MFULENI, GUGULETHU, MANENBERG, DU NOON, SAMORA MACHEL, NYANGA, PHILLIPI, BANTY BAY, MITCHELLS PLAIN, BELLVILLE, KENSINGTON, RETREAT, STEENBERG, KRAAIFONTEIN, BLACKHEATH, KHAYELITSHA, TOKAI AND MUIZENBURG TO THEIR PLACES OF EMPLOYMENT AT CONOR CONSTRUCTIONS AND RETURN ALONG THE SAME ROUTE. TIME TABLE MONDAY - FRIDAY: 18:30 - TILL LATE SATURDAY - SUNDAY: 13:00 - 20:00 OP.8431718. (2) NDLOVU MITCHELL GUQULUMUZI MG ID NO DN091047. (3) DISTRICT: CAPE TOWN. POSTAL ADDRESS: FLAT 44 TARONGA MANSIONS, 135 MAIN ROAD, GREEN POINT, 8002. (4) NEW APPLICATION. (5) 1 X 4 PASSENGERS. (6) THE CONVEYANCE OF OTHER. (7) AUTHORITY: METERED TAXI SERVICE FROM THE HOLDER'S PLACE OF BUSINESS SITUATED AT 10 GRANULA PLACE, SUNSET BEACH, CAPE TOWN TO PLACES WITHIN ARADIUS OF 35 KILOMETRES AND RETURN ALONG THE SAME ROUTE. TARIFFS START (FLAG FALL): R15.00 RATE - PER KILOMETRE: R13.00 WAITING RATE - PER HOUR: R60.00 OP.8431720. (2) JNJ TRANSPORT (PTY) LTD JNJ ID NO 201903856607. (3) DISTRICT: SWELLENDAM. POSTAL ADDRESS: FRANS LAAN 27, HAPPY VALLEY, BONNIEVALLE, 6730. (4) NEW APPLICATION. (5) 1 X 15 PASSENGERS. (6) THE CONVEYANCE OF OTHER. (7) AUTHORITY: SCHOLAR SERVICES THE CONVEYANCE OF LEARNERS FROM THEIR PLACE OF RESIDENCES SITUATED IN BONNIEVALE TO THEIR RESPECTIVE SCHOOLS NAMELY WAKKERSTROOM - WES PRIMARY SCHOOL AND RETURN ALONG THE SAME ROUTE. TIME TABLE MORNING: 06H20 - 07H45 AFTERNOON: 12H30 - 15H00 CHARTER SERVICES

FROM HOLDER'S PLACE OF BUSINESS SITUATED AT FRANSLAAN 27, HAPPY VALLEY, BONNIVALE TO POINTS WITHIN THE REPUBLIC OF SOUTH AFRICA AND RETURN ALONG THE SAME ROUTE. OP.8431729. (2) SAMPSON MOEGAMAT M ID NO 7710295094087. (3) DISTRICT: WYNBERG. POSTAL ADDRESS: HARRIS DRIVE, OTTERY EAST, CAPE TOWN, 7780. (4) NEW APPLICATION. (5) 1 X 4 PASSENGERS. (6) THE CONVEYANCE OF OTHER. (7) AUTHORITY: METERED TAXI SERVICE FROM THE HOLDER'S PLACE OF BUSINESS SITUATED AT HARRIS DRIVER, OTTERY EAST, CAPE TOWN TO PLACES WITHIN A RADIUS OF 35 KILOMETRES AND RETURN ALONG THE SAME ROUTE. TARIFFS START (FLAG FALL): R15.00 RATE - PER KILOMETRE: R13.00 WAITING RATE - PER HOUR: R60.00 OP.8431731. (2) SAMPSON WARDA W ID NO 8205280167088. (3) DISTRICT: WYNBERG. POSTAL ADDRESS: 11 GAIKA ROAD, BAYVIEW, STRANDFONTEIN, 7795. (4) NEW APPLICATION. (5) 1 X 4 PASSENGERS. (6) THE CONVEYANCE OF OTHER. (7) AUTHORITY: METERED TAXI SERVICE FROM THE HOLDER'S PLACE OF BUSINESS SITUATED AT HARRIS DRIVER, OTTERY EAST, CAPE TOWN TO PLACES WITHIN A RADIUS OF 35 KILOMETRES AND RETURN ALONG THE SAME ROUTE. TARIFFS _____ START (FLAG FALL): R15.00 RATE - PER KILOMETRE: R13.00 WAITING RATE - PER HOUR: R60.00 OP.8431732. (2) SAMPSON WARDA W ID NO 8205280167088. (3) DISTRICT: WYNBERG. POSTAL ADDRESS: 11 GAIKA ROAD, BAYVIEW, STRANDFONTEIN, 7795. (4) NEW APPLICATION. (5) 1 X 4 PASSENGERS. (6) THE CONVEYANCE OF OTHER. (7) AUTHORITY: METERED TAXI SERVICE FROM THE HOLDER'S PLACE OF BUSINESS SITUATED AT HARRIS DRIVER, OTTERY EAST, CAPE TOWN TO PLACES WITHIN A RADIUS OF 35 KILOMETRES AND RETURN ALONG THE SAME ROUTE. TARIFFS START (FLAG FALL): R15.00 RATE - PER KILOMETRE: R13.00 WAITING RATE - PER HOUR: R60.00 OP.8431733. (2) SAMPSON WARDA W ID NO 8205280167088. (3) DISTRICT: WYNBERG. POSTAL ADDRESS: 11 GAIKA ROAD, BAYVIEW, STRANDFONTEIN, 7795. (4) NEW APPLICATION. (5) 1 X 4 PASSENGERS. (6) THE CONVEYANCE OF OTHER. (7) AUTHORITY: METERED TAXI SERVICE FROM THE HOLDER'S PLACE OF BUSINESS SITUATED AT HARRIS DRIVER, OTTERY EAST, CAPE TOWN TO PLACES WITHIN A RADIUS OF 35 KILOMETRES AND RETURN ALONG THE SAME ROUTE. TARIFFS START (FLAG FALL): R15.00 RATE - PER KILOMETRE: R13.00 WAITING RATE - PER HOUR: R60.00 OP.8431734. (2) SAMPSON WARDA W ID NO 8205280167088. (3) DISTRICT: WYNBERG. POSTAL ADDRESS: 11 GAIKA ROAD, BAYVIEW, STRANDFONTEIN, 7795. (4) NEW APPLICATION. (5) 1 X 4 PASSENGERS. (6) THE CONVEYANCE OF OTHER. (7) AUTHORITY: METERED TAXI SERVICE FROM THE HOLDER'S PLACE OF BUSINESS SITUATED AT HARRIS DRIVER, OTTERY

EAST, CAPE TOWN TO PLACES WITHIN A RADIUS OF 35 KILOMETRES AND RETURN ALONG

THE SAME ROUTE. TARIFFS START (FLAG FALL): R15.00 RATE - PER KILOMETRE: R13.00 WAITING RATE - PER HOUR: R60.00 OP.8431737. (2) NAIDOO MAGMOET ACHMAT A ID NO 7404055277088. (3) DISTRICT: HANOVER PARK. POSTAL ADDRESS: 5 ALOE ROADS, NEW FIELDS, ATHLONE, 0000 C/O S AKOOJEE 15 BEVAN ROAD, GREENHAVEN, ATHLONE, 7764. (4) NEW APPLICATION. (5) 1 X 15 PASSENGERS. (6) THE CONVEYANCE OF OTHER. (7) AUTHORITY: CHARTER SERVICE FROM PICK UP POINTS WITHIN THE REPUBLIC OF SOUTH AFRICA TO POINTS WITHIN THE REPUBLIC OF SOUTH AFRICA AND RETURN ALONG THE SAME ROUTE. STAFF SERVICE THE CONVEYANCE OF EMPLOYEES/STAFF FROM THEIR PLACES OF RESIDENCE SITUATED IN MANENBERG, SURREY ESTATE, ATHLONE, GREENHAVEN, BONTEHEWEL, GUGULETHU, FACTRETON, PARROW, BELLVILLE, BELLVILLE SOUTH, GOODWOOD, MONTAVISTA, KENSINGTON, MAITLAND, HANOVER PARK, OTTERY, PHILLIPI, KHAYELITSHA, MITCHEL'S PLAIN, CAPE TOW AND CLAREMONT TO THEIR PLACES OF EMPLOYMENT AT CHECKERS KLOOF STREET AND RETURN ALONG THE SAME ROUTE. TAME TABLE MORNINGS: 00H00-01H30 03HH00-05H00 10H00-12H00 EVENINGS: 20H00-22H00 22H00-00H00 OP.8431739. (2) NAIDOO MAGMOET ACHMAT A ID NO 7404055277088. (3) DISTRICT: HANOVER PARK. POSTAL ADDRESS: 5 ALOE ROADS, NEW FIELDS, ATHLONE, 0000 C/O S AKOOJEE 15 BEVAN ROAD, GREENHAVEN, ATHLONE, 7764. (4) NEW APPLICATION. (5) 1 X 15 PASSENGERS. (6) THE CONVEYANCE OF OTHER. (7) AUTHORITY: CHARTER SERVICE FROM PICK UP POINTS WITHIN THE REPUBLIC OF SOUTH AFRICA TO POINTS WITHIN THE REPUBLIC OF SOUTH AFRICA AND RETURN ALONG THE SAME ROUTE. STAFF SERVICE THE CONVEYANCE OF EMPLOYEES/STAFF FROM THEIR PLACES OF RESIDENCE SITUATED IN MANENBERG, SURREY ESTATE, ATHLONE, GREENHAVEN, BONTEHEWEL, GUGULETHU, FACTRETON, PARROW, BELLVILLE, BELLVILLE SOUTH, GOODWOOD, MONTAVISTA, KENSINGTON, MAITLAND, HANOVER PARK, OTTERY, PHILLIPI, KHAYELITSHA, MITCHEL'S PLAIN, CAPE TOW AND CLAREMONT TO THEIR PLACES OF EMPLOYMENT AT CHECKERS KLOOF STREET AND RETURN ALONG THE SAME ROUTE. TAME TABLE MORNINGS: 00H00-01H30 03HH00-05H00 10H00-12H00 EVENINGS: 20H00-22H00 22H00-00H00 OP.8431751. (2) ZWAKALA MLAMLI M ID NO 5801016500080. (3) DISTRICT: STRAND. POSTAL ADDRESS: P O BOX 1372, LWANDLE, SOMERSET WEST, 7129. (4) ADDITIONAL AUTHORITY, PERMIT NO. 1546550/9 FROM ZWAKALA MLAMLI M (15 X PASSENGERS, DISTRICT: STRAND). (5) 1 X 15 PASSENGERS. (6) THE CONVEYANCE OF TAXI PASSENGERS. (7) AUTHORITY: Permit No. 1546550/9 ADDITIONAL AUTHORITY MINIBUS TAXI SERVICES **U98 LWANDLE - STELLENBOSCH**

FROM LWANDLE MINIBUS TAXI TERMINUS CORNER OF NOXOXLO AND VULINDELA ROAD, RIGHT INTO VULINDELA ROAD RIGHT INTO ONVERWACHT ROAD LEFT INTO THE N2 PROCEED STRAIGHT ALONG THE N2 LEFT ONTO R44 OFF-RAMP RIGHT INTO BROADWAY BOULEVARD (R44) PROCEED STRAIGHT ALONG R44, LEFT INTO ADAM TAS ROAD, RIGHT INTO DORP STREET, LEFT INTO MARK STREET, LEFT INTO BLOM STREET, RIGHT INTO ALEXANDER STREET, LEFT INTO BIRD STREET OVER ADAM TAS ROAD, LEFT INTO DU TOIT STATION AND RETURN ALONG THE SAME ROUTE. CONDITIONS:

PASSENGERS CAN ONLY DISEMBARK WITH THE FORWARD JOURNEY UNTIL DU TOIT RAILWAY STATION. NO PASSENGERS TO EMBARK OR DISEMBARK WITH THE RETURN JOURNEY UNTIL LWANDLE MINIBUS TAXI TERMINUS, IS REACHED. X17 NOMZAMO - BELLVILLE VIA N2 (R102)

FROM NOMZAMO PUBLIC TRANSPORT INTERCHANGE SITUATED C/O MICHAEL AND MAENGELE ROAD, LEFT INTO MICHAEL STREET, PROCEED STRAIGHT ALONG MICHAEL STREET, LEFT INTO HLATHI DRIVE, LEFT ONTO THE N2, PROCEED STRAIGHT ALONG THE N2, TURN RIGHT INTO OLD MAIN ROAD (R102), PROCEED STRAIGHT ALONG OLD MAIN ROAD (R102) WHICH BECOMES VAN RIEBEECK ROAD (R102) WHICH BECOMES STRAND ROAD (R102) WHICH BECOMES VOORTREKKER ROAD (R102), LEFT INTO DE LA HAYE AVENUE, STRAIGHT INTO BELRAIL ROAD, PROCEED STRAIGHT ALONG BELRAIL ROAD, LEFT INTO BELLVILLE STATION TRANSPORT INTERCHANGE AND RETURN ALONG THE SAME ROUTE. X18 NOMZAMO - BELLVILLE VIA N2 (R300)

FROM NOMZAMO PUBLIC TRANSPORT INTERCHANGE SITUATED C/O MICHAEL AND MAENGELE ROAD, LEFT INTO MICHAEL STREET, PROCEED STRAIGHT ALONG MICHAEL STREET, LEFT INTO HLATHI DRIVE, LEFT ONTO THE N2, PROCEED STRAIGHT ALONG THE N2, TURN RIGHT ONTO R300 OFF-RAMP ONTO KUILSRIVER ROAD (R300), PROCEED STRAIGHT ALONG KUILSRIVER ROAD (R300), LEFT ONTO KUILSRIVER ROAD (R300) OFF-RAMP, LEFT INTO STRAND ROAD (R102), PROCEED STRAIGHT ALONG STRAND ROAD (R102) WHICH BECOMES VOORTREKKER ROAD (R102), LEFT INTO CHARL MALAN STREET, LEFT INTO BELRAIL ROAD, RIGHT INTO BELLVILLE STATION TRANSPORT INTERCHANGE AND RETURN ALONG THE SAME ROUTE. X19 NOMZAMO - MFULENI

FROM NOMZAMO PUBLIC TRANSPORT INTERCHANGE SITUATED C/O MICHAEL AND MAENGELE ROAD, LEFT INTO MICHAEL STREET, PROCEED STRAIGHT ALONG MICHAEL STREET, LEFT INTO HLATHI DRIVE, LEFT ONTO THE N2, PROCEED STRAIGHT ALONG THE N2, TURN LEFT ONTO THE N2 OFF-RAMP, RIGHT INTO SPINE ROAD EXTENSION, PROCEED STRAIGHT OVER OLD FAURE ROAD INTO EERSTE RIVER WAY, LEFT INTO MFULENI PUBLIC TRANSPORT INTERCHANGE. DROP OFF ONLY. G31 LWANDLE - UMTATA

FROM TAXI RANK AT LWANDLE LEFT ONTO N2 RIGHT ONTO R44 THROUGH STELLENBOSCH RIGHT ONTO N1 PASS PAARL, WORCESTER, TOUWSRIVER, LAINGSBURG TILL BEAUFORT WEST INTO BEAUFORT WEST RIGHT ONTO R61 ALONG R61 TILL ABERDEEN LEFT ONTO R57 ALONG R57 TILL GRAAF REINET RIGHT ONTO R61 TILL CRADOCK ALONG R61 TILL TARKASTAD, QUEENSTOWN TILL UMTATA INTO MAIN STREET TO TAXI RANK AT UMTATA AND RETURN ALONG THE SAME ROUTE. N38 LWANDLE - EAST LONDON

FROM LWANDLE VIA N1, PASSED WORCESTER, LAINGSBURG, BEAUFORT WEST, GRAAFF REINET, PEARSTON, COOKHOUSE, SOMERSET EAST, ADELAIDE, FORT BEAUFORT, ALICE, KING WILLIAMS TOWN, TO EAST LONDON AND RETURN ALONG THE SAME ROUTE. N25 LWANDLE - MOUNT FLETCHER

FROM LWANDLE TAXI RANK VIA N1 DIRECTION WORCESTER, LAINGSBURG, BEAUFORT WEST TURN RIGHT INTO R61 CARRY ON TO GRAAF REINETT UP TO MIDDELBURG THEN TO STEYNSBURG THROUGH TO MOLTENO TO DORDRECHT CARRY ON TO INDWE THROUGH TO ELLIOTT UP TO MACLAIR AND UP TO MOUNT FLETCHER AND RETURN ALONG THE SAME ROUTE.

V27 LWANDLE - MATATIEL

FROM LWANDLE MINIBUS TAXI TERMINUS RIGHT INTO VULINDLELA ROAD, LEFT ONTO N2 VIA BROADWAY ROAD (R44) STELLENBOSCH, PAARL, N1 PASS WORCESTER, LAINGSBURG, BEAUFORT WEST, R61 ALONG R57 GRAAFF- REINET, CRADOCK, QUEENSTOWN LEFT INTO R56 RIGHT ALONG R410 LADY FRERE, CALA, ELLIOT, UGIE, MACLEAR, MOUNT FLETCHER TO MATATIEL AND RETURN ALONG THE SAME ROUTE. N20 LWANDLE - ALICE FROM LWANDLE VIA R44 TO N1 PASSED WORCESTER, LAINGSBURG, BEAUFORT WEST, GRAAF REINET, PEARSTON, SOMERSET EAST, COOKHOUSE, ADELAIDE, FORT BEAUFORT TO ALICE AND RETURN ALONG THE SAME ROUTE. ROUTE NAME Q10 LWANDLE - ALICE FROM LWANDLE TAXI RANK RIGHT INTO N2 GRABOUW, CALEDON, MOSSEL BAY, SWELLENDAM, TSITSI, KAMA, KNYSNA, PORT ELIZABETH, GRAHAMSTOWN, PEDDIE, BEDFORD, KING WILLIAMS TOWN, STUTTERHEIM, CATOCART TO ALICE AND RETURN VIA THE SAME ROUTE. N39 LWANDLE - COFIMVABA FROM LWANDLE VIA N1 PASS WORCESTER, LAINGSBURG, BEAUFORT WEST, GRAAFF REINET, CRADOCK, QUEENSTOWN TO COFIMVABA AND RETURN ALONG THE SAME ROUTE. OP.8431759. (2) DAVIDS TARQUIN T ID NO 7204245256087. POSTAL ADDRESS: 6 KUNENE WAY, PORTLANDS, MITCHELL'S PLAIN, 7785 (4) REPLACEMENT OF VEHICLE, PERMIT NO. 1897804/1 FROM DAVIDS TARQUIN T (7 X PASSENGERS, DISTRICT: WYNBERG). Permit No. 1897804/1 CHARTER SERVICE FROM PICK UP POINTS WITHIN A RADIUS OF 35 KILOMETRES FROM PLACE OF BUSINESS SITUATED AT 6 KUNENE WAY, PORTLANDS, MITCHELLS PLAIN TO POINTS WITHIN THE WESTERN CAPE AND RETURN. OP.8431762. (2) MAGADLA INATHI I ID NO 8510035541085. (3) DISTRICT: WYNBERG. POSTAL ADDRESS: 49 ROSE PEDEL ROAD, HARMONY VILLAGE, MITCHELLS PLAIN, 7785. (4) NEW APPLICATION. (5) 1 X 8 PASSENGERS. (6) THE CONVEYANCE OF OTHER. (7) AUTHORITY: STAFF SERVICES THE CONVEYANCE OF EMPLOYEES/STAFF FROM THEIR PLACES OF RESIDENCE SITUATED IN DU NOON, KHAYELITSHA, PHILLIPI, MITCHEL'S PLAIN TO THEIR PLACES OF EMPLOYMENT AT MCDONALDS AT TABLE VIEW, SHOPRITE AT DU NOON AND BURGER KING AT TABLE VIEW AND RETURN ALONG THE SAME ROUTE. TIME TABLE MORNING: 07H00 - 08H00 AFTERNOON: 21H00 - 23H00 OP.8431766. (2) SUKWANA MLAMLELI CHARLIE MC ID NO 8312265873084. (3) DISTRICT: WYNBERG. POSTAL ADDRESS: 25 DILIYA CLOSE, HARARE, KHAYELITSHA, 7784 C/O JOE GQABI LONG DISTANCE BUS ASS TERMINUS ROAD, PHILLIPI, 7785. (4) NEW APPLICATION. (5) 1 X 22 PASSENGERS. (6) THE CONVEYANCE OF PERSONS ON A PARTICULAR BUS ROUTE. (7) AUTHORITY: SCHEDULED BUS SERVICES STOCK ROAD/ JOE GQABI ROUTES FROM STOCK ROAD BUS RANK PHILLIPI EAST VIA STOCK ROAD AND TURN LEFT INTO R300, TURN RIGHT INTO N1, PAARL, WORCESTER, LAINGSBURG, LEEU KAMGA, BEAUFORT WEST, ABERDEEN, GRAAF REINET, PEARSTON, COOK HOUSE, SOMERSET EAST, BEDFORD, ADEELAIDE, FORT BEAUFORT, ALICE, KING WILLIAMS TOWN, MARKET SQUARE, EAST LONDON AND RETURN.

SOUTH ROUTE

FROM STOCK ROAD BUS RANK PHILLIPI EAST, VIA STOCK ROAD AND TURN LEFT INTO R300, TURN RIGHT INTO N1, PAARL, WORCESTER, LAINGSBURG, BEAUFORT WEST, ABEDERDEEN, GRAAF REINET, CRADOCK, TARKASTAD, QUUENSTOWN, COFIMVABA, TSOMO, NGQAMAKHWE, IDUTYWA, WILLOWVALE AND RETURN.

MAIN ROUTE

FROM STOCK ROAD BUS RANK PHILLIPI EAST VIA STOCK ROAD AND TURN LEFT INTO R300, TURN RIGHT INTO N1, PAARL, WORCESTER, LAINGSBURG, LEEU GAMGA, BEAUFORT WEST, ABERDEEN, GRAAF REINET, CRADOCK, TARKASTAD, QUEENSTOWN, COFIMVABA, ENGCOBO, UMTATA, TSOLO, QUMBU, MOUNT FRERE AND RETURN. TOP ROUTE = 1

FROM STOCK ROAD BUS RANK PHILLIPI EAST VIA STOCK ROAD AND TURN LEFT INTO R300, TURN RIGHT INTO N1, PAARL, WORCESTER, LAINGSBURG, LEEU GAMGA, BEAUFORT WEST, ABERDEEN, GRAAF REINET, MIDDLEBURG, STEYNSBURG, MOLTENO, DORDRECHT, INDWE, ELLIOT, UGGIE, MACLEAR, MOUNT FLETCHER, MATATIELE AND RETURN ALONG THE SAME ROUTE.

TOP ROUTE = 2

FROM PHLIPPI, R300, N1, PAARL, WORCESTER, LAINGSBURG, BEAUFORT WEST, THREE SISTERS, RICHMOND, HANOVER, COLESBURG, BLOEMFONTEIN, WINBURG, SENEKAL, BETHLEHEM, WARDEN, VRREDE, STANDERTON, ERMELO, EMANZANA, TO MALELANA AND RETURN

CALA ROUTE

FROM STOCK ROAD BUS RANK PHILLIPI EAST VIA STOCK ROAD AND TURN LEFT INTO R300, TURN RIGHT INTO N1, PAARL, WORCESTER, LAINGSBURG, LEEU GAMGA, BEAUFORT WEST, ABERDEEN, GRAAF REINET, CRADOCK, TARKASTAD, QUEENSTOWN, LADY FRERE, CALA AND RETURN. EAST LONDON ROUTE

FROM STOCK ROAD BUS RANK PHILLIPI EAST VIA STOCK ROAD AND TURN LEFT INTO R300, TURN RIGHT INTO N1, PAARL, WORCESTER, LAINGSBURG, LEEU KAMGA, BEAUFORT WEST, ABERDEEN, GRAAF REINET, PEARSTON, COOK HOUSE, SOMERSET WEST, BEDFORD, ADEELAIDE, FORT BEAUFORT, ALICE, KING WILLIAMS TOWN, MARKET SQUARE, EAST LONDON AND RETURN.

OP.8431767. (2) GENUKA THEMBINKOSI TYSON TT ID NO 8102265728085. (3) DISTRICT: WYNBERG. POSTAL ADDRESS: NY 63 NO. 114, GUGULETHU, 7750 C/O JOE GQABI LONG DISTANCE BUS ASS TERMINUS ROAD, PHILLIPI, 7785. (4) NEW APPLICATION. (5) 1 X 22 PASSENGERS. (6) THE CONVEYANCE OF PERSONS ON A PARTICULAR BUS ROUTE. (7) AUTHORITY: SCHEDULED BUS SERVICES

STOCK ROAD/ JOE GQABI ROUTES

FROM STOCK ROAD BUS RANK PHILLIPI EAST VIA STOCK ROAD AND TURN LEFT INTO R300, TURN RIGHT INTO N1, PAARL, WORCESTER, LAINGSBURG, LEEU KAMGA, BEAUFORT WEST, ABERDEEN, GRAAF REINET, PEARSTON, COOK HOUSE, SOMERSET EAST, BEDFORD, ADEELAIDE, FORT BEAUFORT, ALICE, KING WILLIAMS TOWN, MARKET SQUARE, EAST LONDON AND RETURN. SOUTH ROUTE

FROM STOCK ROAD BUS RANK PHILLIPI EAST, VIA STOCK ROAD AND TURN LEFT INTO R300, TURN RIGHT INTO N1, PAARL, WORCESTER, LAINGSBURG, BEAUFORT WEST, ABEDERDEEN, GRAAF REINET, CRADOCK, TARKASTAD, QUUENSTOWN, COFIMVABA, TSOMO, NGQAMAKHWE, IDUTYWA, WILLOWVALE AND RETURN. MAIN ROUTE

FROM STOCK ROAD BUS RANK PHILLIPI EAST VIA STOCK ROAD AND TURN LEFT INTO R300, TURN RIGHT INTO N1, PAARL, WORCESTER, LAINGSBURG, LEEU GAMGA, BEAUFORT WEST, ABERDEEN, GRAAF REINET, CRADOCK, TARKASTAD, QUEENSTOWN, COFIMVABA, ENGCOBO, UMTATA, TSOLO, QUMBU, MOUNT FRERE AND RETURN. TOP ROUTE = 1

FROM STOCK ROAD BUS RANK PHILLIPI EAST VIA STOCK ROAD AND TURN LEFT INTO R300, TURN RIGHT INTO N1, PAARL, WORCESTER, LAINGSBURG, LEEU GAMGA, BEAUFORT WEST, ABERDEEN, GRAAF REINET, MIDDLEBURG, STEYNSBURG, MOLTENO, DORDRECHT, INDWE, ELLIOT, UGGIE, MACLEAR, MOUNT FLETCHER, MATATIELE AND RETURN ALONG THE SAME ROUTE. TOP ROUTE = 2 FROM PHLIPPI, R300, N1, PAARL, WORCESTER, LAINGSBURG, BEAUFORT WEST, THREE SISTERS, RICHMOND, HANOVER, COLESBURG, BLOEMFONTEIN, WINBURG, SENEKAL, BETHLEHEM, WARDEN, VRREDE, STANDERTON, ERMELO, EMANZANA, TO MALELANA AND RETURN CALA ROUTE FROM STOCK ROAD BUS RANK PHILLIPI EAST VIA STOCK ROAD AND TURN LEFT INTO R300, TURN RIGHT INTO N1, PAARL, WORCESTER, LAINGSBURG, LEEU GAMGA, BEAUFORT WEST, ABERDEEN, GRAAF REINET, CRADOCK, TARKASTAD, QUEENSTOWN, LADY FRERE, CALA AND RETURN. EAST LONDON ROUTE FROM STOCK ROAD BUS RANK PHILLIPI EAST VIA STOCK ROAD AND TURN LEFT INTO R300, TURN RIGHT INTO N1, PAARL, WORCESTER, LAINGSBURG, LEEU KAMGA, BEAUFORT WEST, ABERDEEN, GRAAF REINET, PEARSTON, COOK HOUSE, SOMERSET WEST, BEDFORD, ADEELAIDE, FORT BEAUFORT, ALICE, KING WILLIAMS TOWN, MARKET SQUARE, EAST LONDON AND RETURN. OP.8431769. (2) GENUKA THEMBINKOSI TYSON TT ID NO 8102265728085. (3) DISTRICT: WYNBERG. POSTAL ADDRESS: NY 63 NO. 114, GUGULETHU, 7750 C/O JOE GQABI LONG DISTANCE BUS ASS TERMINUS ROAD, PHILLIPI, 7785. (4) NEW APPLICATION. (5) 1 X 22 PASSENGERS. (6) THE CONVEYANCE OF PERSONS ON A PARTICULAR BUS ROUTE. (7) AUTHORITY: SCHEDULED BUS SERVICES STOCK ROAD/ JOE GQABI ROUTES FROM STOCK ROAD BUS RANK PHILLIPI EAST VIA STOCK ROAD AND TURN LEFT INTO R300, TURN RIGHT INTO N1, PAARL, WORCESTER, LAINGSBURG, LEEU KAMGA, BEAUFORT WEST, ABERDEEN, GRAAF REINET, PEARSTON, COOK HOUSE, SOMERSET EAST, BEDFORD, ADEELAIDE, FORT BEAUFORT, ALICE, KING WILLIAMS TOWN, MARKET SQUARE, EAST LONDON AND RETURN. SOUTH ROUTE FROM STOCK ROAD BUS RANK PHILLIPI EAST, VIA STOCK ROAD AND TURN LEFT INTO R300, TURN RIGHT INTO N1, PAARL, WORCESTER, LAINGSBURG, BEAUFORT WEST, ABEDERDEEN, GRAAF REINET, CRADOCK, TARKASTAD, QUUENSTOWN, COFIMVABA, TSOMO, NGQAMAKHWE, IDUTYWA, WILLOWVALE AND RETURN. MAIN ROUTE FROM STOCK ROAD BUS RANK PHILLIPI EAST VIA STOCK ROAD AND TURN LEFT INTO R300, TURN RIGHT INTO N1, PAARL, WORCESTER, LAINGSBURG, LEEU GAMGA, BEAUFORT WEST, ABERDEEN, GRAAF REINET, CRADOCK, TARKASTAD, QUEENSTOWN, COFIMVABA, ENGCOBO, UMTATA, TSOLO, QUMBU, MOUNT FRERE AND RETURN. TOP ROUTE = 1 FROM STOCK ROAD BUS RANK PHILLIPI EAST VIA STOCK ROAD AND TURN LEFT INTO R300, TURN RIGHT INTO N1, PAARL, WORCESTER, LAINGSBURG, LEEU GAMGA, BEAUFORT WEST, ABERDEEN, GRAAF REINET, MIDDLEBURG, STEYNSBURG, MOLTENO, DORDRECHT, INDWE, ELLIOT, UGGIE, MACLEAR, MOUNT FLETCHER, MATATIELE AND RETURN ALONG THE SAME ROUTE. TOP ROUTE = 2 FROM PHLIPPI, R300, N1, PAARL, WORCESTER, LAINGSBURG, BEAUFORT WEST, THREE SISTERS, RICHMOND, HANOVER, COLESBURG, BLOEMFONTEIN, WINBURG, SENEKAL, BETHLEHEM, WARDEN, VRREDE, STANDERTON, ERMELO, EMANZANA, TO MALELANA AND RETURN CALA ROUTE FROM STOCK ROAD BUS RANK PHILLIPI EAST VIA STOCK ROAD AND TURN LEFT INTO

R300, TURN RIGHT INTO N1, PAARL, WORCESTER, LAINGSBURG, LEEU GAMGA. BEAUFORT WEST, ABERDEEN, GRAAF REINET, CRADOCK, TARKASTAD, QUEENSTOWN, LADY FRERE, CALA AND RETURN. EAST LONDON ROUTE FROM STOCK ROAD BUS RANK PHILLIPI EAST VIA STOCK ROAD AND TURN LEFT INTO R300, TURN RIGHT INTO N1, PAARL, WORCESTER, LAINGSBURG, LEEU KAMGA, BEAUFORT WEST, ABERDEEN, GRAAF REINET, PEARSTON, COOK HOUSE, SOMERSET WEST, BEDFORD, ADEELAIDE, FORT BEAUFORT, ALICE, KING WILLIAMS TOWN, MARKET SQUARE, EAST LONDON AND RETURN. OP.8431782. (2) NOBLE JAMES J ID NO 6808225304088. (3) DISTRICT: CAPE TOWN. POSTAL ADDRESS: P O BOX 310, LOUISIANA, BONNIEVALE, 6730. (4) ADDITIONAL AUTHORITY, PERMIT NO. 1904421/0 FROM NOBLE JAMES J (65 X PASSENGERS, DISTRICT: CAPE TOWN). (5) 1 X 65 PASSENGERS. (6) THE CONVEYANCE OF OTHER. (7) AUTHORITY: Permit No. 1904421/0 ADDITIONAL AUTHORITY CHARTER SERVICES FROM HOLDER'S PLACE OF BUSINESS SITUATED AT 12 PANORAMA STREET, LOUISIANA. BONNIEVALE TO POINTS WITHIN THE REPUBLIC OF SOUTH AFRICA AND RETURN ALONG THE SAME ROUTE. OP.8431792. (2) NOBLE JAMES J ID NO 6808225304088. (3) DISTRICT: SWELLENDAM. POSTAL ADDRESS: P O BOX 310, LOUISIANA, BONNIEVALE, 6730. (4) NEW APPLICATION. (5) 1 X 63 PASSENGERS. (6) THE CONVEYANCE OF ORGANISED PARTIES. (7) AUTHORITY: CHARTER SERVICES FROM HOLDER'S PLACE OF BUSINESS SITUATED AT 12 PANORAMA STREET, LOUISIANA, BONNIEVALE TO POINTS WITHIN THE REPUBLIC OF SOUTH AFRICA AND RETURN ALONG THE SAME ROUTE. OP.8431793. (2) NOBLE JAMES J ID NO 6808225304088. (3) DISTRICT: SWELLENDAM. POSTAL ADDRESS: P O BOX 310, LOUISIANA, BONNIEVALE, 6730. (4) NEW APPLICATION. (5) 1 X 37 PASSENGERS. (6) THE CONVEYANCE OF OTHER. (7) AUTHORITY: CHARTER SERVICE FROM HOLDER'S PLACE OF BUSINESS SITUATED AT 12 PANORAMA STREET, LOUISIANA, BONNIEVALE TO POINTS WITHIN THE REPUBLIC OF SOUTH AFRICA AND RETURN ALONG THE SAME ROUTE. OP.8431804. (2) CARELSE PATRICIA JEANETTE PJ ID NO 6103190158085. (3) DISTRICT: GANYESA. POSTAL ADDRESS: 53 WILLIAMASON STREET, BISHOP LAVIS, CAPE TOWN, 7499. (4) ADDITIONAL AUTHORITY, PERMIT NO. 1913555/0 FROM CARELSE PATRICIA JEANETTE PJ (15 X PASSENGERS, DISTRICT: GANYESA). (5) 1 X 15 PASSENGERS. (6) THE CONVEYANCE OF OTHER. (7) AUTHORITY: Permit No. 1913555/0 ADDITIONAL AUTHORITY STAFF SERVICE THE CONVEYANCE OF EMPLOYEES/STAFF FROM THEIR PLACES OF RESIDENCE SITUATED IN BISHOP LAVIS TO THEIR PLACES OF EMPLOYMENT AT ON TJ ME POWER COATINGS AND RETURN ALONG THE SAME ROUTE. TIME TABLE 05:00 - 08:00 MORNINGS: AFTERNOONS: 18:00 - 20:00 OP.8431814. (2) MATHWALENI MXOLISI M ID NO 7506115550088. (3) DISTRICT: STRAND. POSTAL ADDRESS: 191 THUKUMBELA STREET, STRAND, STRAND, 7140. (4) ADDITIONAL AUTHORITY, PERMIT NO. 1912882/0 FROM MATHWALENI MXOLISI M (15 X PASSENGERS, DISTRICT: STRAND). (5) 1 X 15 PASSENGERS. (6) THE CONVEYANCE OF ORGANISED PARTIES. (7) AUTHORITY: Permit No. 1912882/0 ADDITIONAL AUTHORITY CHARTER SERVICE

FROM HOLDER'S PLACE OF BUSINESS SITUATED AT 191 THUKUMBEL STREET, STRAND TO POINTS WITHIN THE REPUBLIC OF SOUTH AFRICA AND RETURN ALONG THE SAME ROUTE. OP.8431815. (2) HABIMANA STEVEN S ID NO RRWA000071109. (3) DISTRICT: CAPE TOWN. POSTAL ADDRESS: 9 ROODEBLOEM ROAD, WOODSTOCK, CAPE TOWN, 7925. (4) NEW APPLICATION. (5) 1 X 4 PASSENGERS. (6) THE CONVEYANCE OF OTHER. (7) AUTHORITY: METERED TAXI SERVICE FROM THE HOLDER'S PLACE OF BUSINESS SITUATED AT 52 STRAND STREET, CAPE TOWN TO PLACES WITHIN ARADIUS OF 35 KILOMETRES AND RETURN ALONG THE SAME ROUTE. TARIFFS START (FLAG FALL): R15.00 RATE - PER KILOMETRE: R13.00 WAITING RATE - PER HOUR: R60.00 OP.8431816. (2) HABIMANA STEVEN S ID NO RRWA000071109. (3) DISTRICT: CAPE TOWN. POSTAL ADDRESS: 9 ROODEBLOEM ROAD, WOODSTOCK, CAPE TOWN, 7925. (4) NEW APPLICATION. (5) 1 X 7 PASSENGERS. (6) THE CONVEYANCE OF OTHER. (7) AUTHORITY: METERED TAXI SERVICE FROM THE HOLDER'S PLACE OF BUSINESS SITUATED AT 52 STRAND STREET, CAPE TOWN TO PLACES WITHIN ARADIUS OF 35 KILOMETRES AND RETURN ALONG THE SAME ROUTE. TARIFFS START (FLAG FALL): R15.00 RATE - PER KILOMETRE: R13.00 WAITING RATE - PER HOUR: R60.00 OP.8431817. (2) HABIMANA STEVEN S ID NO RRWA000071109. (3) DISTRICT: CAPE TOWN. POSTAL ADDRESS: 9 ROODEBLOEM ROAD, WOODSTOCK, CAPE TOWN, 7925. (4) NEW APPLICATION. (5) 1 X 5 PASSENGERS. (6) THE CONVEYANCE OF OTHER. (7) AUTHORITY: METERED TAXI SERVICE FROM THE HOLDER'S PLACE OF BUSINESS SITUATED AT 52 STRAND, CAPE TOWN TO PLACES WITHIN ARADIUS OF 35 KILOMETRES AND RETURN ALONG THE SAME ROUTE TARIFFS START (FLAG FALL): R15.00 RATE - PER KILOMETRE: R13 00 WAITING RATE - PER HOUR: R60.00 OP.8431818. (2) DLAMINI LWAZI L ID NO 8510046157087. (3) DISTRICT: WYNBERG. POSTAL ADDRESS: 7 FREDERICK ROAD, STEENBERG, STEENBERG, 7945 C/O CODETA KUWAIT RANK; SOLOMON, TSHUKU AVE; TRUST FUND OFFICE;, SITE C; KHAYELITSHA, 7784. (4) NEW APPLICATION. (5) 1 X 16 PASSENGERS. (6) THE CONVEYANCE OF OTHER. (7) AUTHORITY: CHARTER SERVICE FROM HOLDER'S PLACE OF BUSINESS SITUATED AT 7 FREDRICK ROAD, CAPRICORN VILLAGE, MUIZENBERG TO POINTS WITHIN THE REPUBLIC OF SOUTH AFRICA AND RETURN ALONG THE SAME ROUTE. OP.8431825. (2) ZWENI ZUKO Z ID NO 8404245640087. (3) DISTRICT: BELLVILLE. POSTAL ADDRESS: 8 JORDAAN STREET, BELLVILLE, 7530. (4) NEW APPLICATION. (5) 1 X 7 PASSENGERS. (6) THE CONVEYANCE OF OTHER. (7) AUTHORITY: METERED TAXI SERVICE FROM THE HOLDER'S PLACE OF BUSINESS SITUATED AT 8 JORDAAN STREET. BELLVILLE TO PLACES WITHIN A RADIUS OF 35 KILOMETRES AND RETURN ALONG THE SAME ROUTE. TARIFFS START (FLAG FALL): R15.00 RATE - PER KILOMETRE: R13.00

WAITING RATE - PER HOUR: R60.00 OP.8431830. (2) LEHOBO TSILISO SIMON TS ID NO 6301055965087. (3) DISTRICT: PAARL. POSTAL ADDRESS: ROOM 2795 MQOMBOTHI, MBEKWENI, PAARL, 7626. (4) NEW APPLICATION. (5) 1 X 14 PASSENGERS. (6) THE CONVEYANCE OF OTHER. (7) AUTHORITY: CHARTER SERVICE FROM HOLDER'S PLACE OF BUSINESS SITUATED AT ROOM 2795 MQOMBOTHI, MBEKENI, PAARL TO POINTS WITHIN THE REPUBLIC OF SOUTH AFRICA AND RETURN ALONG THE SAME ROUTE. SCHOLAR SERVICE THE CONVEYANCE OF LEARNERS FROM THEIR PLACE OF RESIDENCES SITUATED IN MBEKWENI, DAL JOSAPHAT, DROMMEDARES, NEW REST, NEW TWON, HUGONOTE, LANGEBERGE AND SILVERTOWN TO THEIR RESPECTIVE SCHOOLS NAMELY MARY HELP OF CHRISTIANS PRIMARY SCHOOL, CHARLESTON HILL PRIMARY SCHOOL AND RETURN ALONG THE SAME ROUTE. TIME TABLE MORNINGS: 06:00 - 08:00 AFTERNOONS: 12:00 - 16:00 OP.8431835. (2) MALITI ELLIAS FONOSE EF ID NO 7101125625086. (3) DISTRICT: BELLVILLE. POSTAL ADDRESS: 15162 GELEM STREET, BLOEKOMBOS, KRAAIFONTEIN, 7570. (4) NEW APPLICATION. (5) 1 X 15 PASSENGERS. (6) THE CONVEYANCE OF TAXI PASSENGERS. (7) AUTHORITY: 173 WALLACEDENE - BELLVILLE FROM TAXI TRANK IN WALLACEDENE, INTO LABOHEME ROAD, RIGHT WITH BUITE CIRCLE, LEFT INTO JOSEPH AVENUE, LEFT INTO BUITE CIRCLE, RIGHT INTO PARK AVENUE, LEFT INTO DA GAMA STREET, LEFT INTO VOORTREKKER ROAD, INTO OLD PAARL ROAD TILL BELLVILLE, RIGHT INTO VOORTREKKER ROAD, LEFT INTO MODDERDAM ROAD, RIGHT INTO BELRAIL ROAD TILL TAXI RANK IN BELLVILLE RAILWAY STATION AND RETURN AS FOLLOW: INTO CHARL MALAN STREET, RIGHT INTO VOORTREKKER ROAD, LEFT INTO OLD PAARL ROAD, ALONG OLD PAARL ROAD, RIGHT INTO NORTHPINE AVENUE, LEFT INTO EASTWOOD AVENUE, RIGHT INTO HOWARD AVENUE, RIGHT INTO CENTRAL AVENUE, LEFT INTO NORTHPINE AVENUE, INTO BITEN CIRCLE TILL LABOHEME AVENUE, RIGHT INTO LABOHEM AVENUE TILL BHARUS STREET TO TAXI RANK IN WALLACEDENE. **E89 WALLACEDENE - DURBANVILLE** FROM TAXI RANK IN BOESAK STREET WALLACEDENE, RIGHT INTO LA BOHEME STREET, RIGHT INTO BOTFONTEIN ROAD, INTO VAN RIEBEECK ROAD, INTO BRIGHTON ROAD, INTO LANGEBERG ROAD, LEFT INTO WELLINGTON ROAD TO TAXI RANK IN NUWE STREET DURBANVILLE AND RETURN ALONG THE SAME ROUTE. F16 WALLACEDENE - BELLVILLE FROM TAXI RANK AT WALLACEDENE IN LABOHEME ROAD RIGHT INTO BOTFONTEIN ROAD LEFT INTO OU PAARL ROAD PROCEED TO BELLVILLE RIGHT INTO VOORTREKKER ROAD LEFT INTO MODDERDAM ROAD RIGHT INTO BELRAIL ROAD PROCEED TO TAXI RANK AT BELLVILLE RAILWAY STATION AND RETURN ALONG THE SAME ROUTE. OP.8431840. (2) MALITI ELLIAS FONOSE EF ID NO 7101125625086. (3) DISTRICT: SOMERSET WEST. POSTAL ADDRESS: 15162 GELEM STREET, BLOEKOMBOS, KRAAIFONTEIN, 7570. (4) NEW APPLICATION. (5) 1 X 16 PASSENGERS. (6) THE CONVEYANCE OF OTHER. (7) AUTHORITY: MINIBUS TAXI SERVICE

F16 WALLACEDENE - BELLVILLE

FROM TAXI RANK AT WALLACEDENE IN LABOHEME ROAD RIGHT INTO BOTFONTEIN ROAD LEFT INTO OU PAARL ROAD PROCEED TO BELLVILLE RIGHT INTO VOORTREKKER ROAD LEFT INTO MODDERDAM ROAD RIGHT INTO BELRAIL ROAD PROCEED TO TAXI RANK AT BELLVILLE RAILWAY STATION AND RETURN ALONG THE SAME ROUTE. 173 WALLACEDENE - BELLVILLE

FROM TAXI TRANK IN WALLACEDENE, INTO LABOHEME ROAD, RIGHT WITH BUITE

CIRCLE, LEFT INTO JOSEPH AVENUE, LEFT INTO BUITE CIRCLE, RIGHT INTO PARK AVENUE, LEFT INTO DA GAMA STREET, LEFT INTO VOORTREKKER ROAD, INTO OLD PAARL ROAD TILL BELLVILLE, RIGHT INTO VOORTREKKER ROAD, LEFT INTO MODDERDAM ROAD, RIGHT INTO BELRAIL ROAD TILL TAXI RANK IN BELLVILLE RAILWAY STATION AND RETURN AS FOLLOW: INTO CHARL MALAN STREET, RIGHT INTO VOORTREKKER ROAD, LEFT INTO OLD PAARL ROAD, ALONG OLD PAARL ROAD, RIGHT INTO NORTHPINE AVENUE, LEFT INTO EASTWOOD AVENUE, RIGHT INTO HOWARD AVENUE, RIGHT INTO CENTRAL AVENUE, LEFT INTO NORTHPINE AVENUE, INTO BITEN CIRCLE TILL LABOHEME AVENUE, RIGHT INTO LABOHEM AVENUE TILL BHARUS STREET TO TAXI RANK IN WALLACEDENE.

E89 WALLACEDENE - DURBANVILLE

FROM TAXI RANK IN BOESAK STREET WALLACEDENE, RIGHT INTO LA BOHEME STREET, RIGHT INTO BOTFONTEIN ROAD, INTO VAN RIEBEECK ROAD, INTO BRIGHTON ROAD, INTO LANGEBERG ROAD, LEFT INTO WELLINGTON ROAD TO TAXI RANK IN NUWE STREET DURBANVILLE AND RETURN ALONG THE SAME ROUTE. K92 BELLVILLE - STELLENBOSCH

FROM BELLVILLE INTERCHANGE LEFT INTO MODDERDAM ROAD, RIGHT INTO VOORTREKKER ROAD, THAT BECOMES STRAND STREET, LEFT INTO LABELLA ROAD, RIGHT INTO BOTTELARY ROAD, RIGHT ONTO R304, JOINS BIRD ROAD, TO TAXI RANK AND RETURN ALONG THE SAME ROUTE. **U59 BELLVILLE - MOORREESBURG**

FROM BELLVILLE STATION TRANSPORT, LEFT INTO BELLRAIL ROAD, RIGHT CHARL MALAN, LEFT INTO VOORTREKKER ROAD, RIGHT INTO DURBAN ROAD, LEFT ONTO N1 OFF - RAMP ONTO N1 PROCEED STRAIGHT ALONG THE N1, RIGHT ONTO N7 OFF - RAMP ONTO THE N7 PROCEED STRAIGHT ALONG THE N7 TO MALMESBURY TO MOORREESBURG AND RETURN ALONG THE SAME ROUTE. Q74 BELLVILLE - CERES

FROM BELLVILLE TAXI RANK CHARL MALAN ROAD, VOORTREKKER ROAD, R300, N1, KLAPMUTS ROAD TO WELLINGTON ROAD, R303 PAST HERMON, TULBAGH, WOLSELY TO CERES AND RETURN ALONG THE SAME ROUTE. DROP OFF ONLY. P54 BELLVILLE - CAPE GATE MALL

FROM BELLVILLE PUBLIC TRANSPORT INTERCHANGE, RIGHT INTO CHARL MALAN LEFT VOORTREKKER RIGHT INTO DURBAN ROAD, RIGHT INTO N1, LEFT INTO OKAVANGO ROAD, RIGHT INTO CAPE GATE CENTRE AND RETURN ALONG THE SAME ROUTE. **H56 BELLVILLE - HERMANUS**

FROM TAXI RANK AT BELLVILLE CHARL MALAN STREET RIGHT INTO VOORTREKKER STREET RIGHT INTO R300 LEFT INTO N2 ALONG N2 TO SOMERSET WEST, GRABOUW, BOTRIVER LEFT INTO HAWSTON, ZWELIHLENA HERMANUS TAXI RANK AND RETURN ALONG THE SAME ROUTE.

H57 BELLVILLE - WORCESTER

FROM TAXI RANK AT BELLVILLE LEFT INTO CHARL MALAN STREET RIGHT INTO VOORTREKKER STREET LEFT INTO R300 KUILSRIVER NATIONAL ROAD RIGHT N1 PASS PAARL TILL FIRST ROBOT TILL WORCESTER TURN RIGHT INTO BRANDWEG ROAD ALONG RABIE AVENUE LEFT INTO TULBACH STREET TILL TAXI RANK AT THE CORNER OF BARING AND TULBACH STREEET AT WORCESTER AND RETURN ALONG THE SAME ROUTE. **K91 BELLVILLE - GEORGE**

FROM BELLVILLE INTERCHANGE, RIGHT INTO VOORTREKKER ROAD, R300, N2, SOMERSET WEST, GRABOUW, CALEDON, HEIDELBERG, MOSSEL BAY TO GEORGE TAXI RANK AND RETURN ALONG THE SAME ROUTE. J23 BELLVILLE - EAST LONDON

FROM BELLVILLE TAXI RANK INTO CHARL MALAN, RIGHT VOORTREKKER ROAD, RIGHT R300, LEFT N2, PROCEED ON N2 PAST SOMERST WEST, GRABOUW, CALEDON, RIVIERSONDEREND, RIVERSDAL, MOSSEL BAY, GEORGE, KNYSNA, PLETTENBERG BAY, HUMANSDORP, PORT ELIZABETH, GRAHAMSTOWN ONTO R72, ALONG R72 TO TAXI RANK IN EAST LONDON AND RETURN ALONG THE SAME ROUTE. G30 BELLVILLE - UMTATA

FROM TAXI RANK AT BELLVILLE IN CHARL MALAN STREET RIGHT INTO VOORTREKKER STREET LEFT ONTO R300 RIGHT ONTO N1 ALONG N1 PROCEED UNTIL BEAUFORT WEST RIGHT ONTO R61 ALONG R61 AND PROCEED UNTIL ABERDEEN LEFT ONTO R57 AND PROCEED UNTIL GRAAF-REINET RIGHT ONTO R62 ALONG R61 UNTIL TAXI RANK AT UMTATA AND RETURN ALONG THE SAME ROUTE. T7 BELLVILLE - STERKSPRUIT

FROM BELLVILLE STATION TRANSPORT INTERCHANGE OFF BELLRAIL ROAD, LEFT INTO BELLRAIL ROAD, RIGHT INTO CHARL MALAN STREET, LEFT INTO VOORTREKKER ROAD, RIGHT INTO DURBAN ROAD (NO PICK UP AND DROP OFFS) RIGHT ONTO N1 OFF-RAMP ONTO THE N1, VIA PAARL, WORCESTER, LAINGSBURG, BEAUFORT WEST, THREE SISTERS, RICHMOND, HANOVER, VENTERSTAD, BURGERSDORP, ALIWAL NORTH TO STERKSPRUIT AND RETURN ALONG THE SAME ROUTE. T11 BELLVILLE - MATATIELE

FROM BELLVILLE STATION TRANSPORT INTERCHANGE OFF BELLRAIL ROAD, LEFT INTO BELLRAIL ROAD, RIGHT INTO CHARL MALAN STREET, LEFT INTO VOORTREKKER ROAD, RIGHT INTO DURBAN ROAD, (NO PICK UP AND DROP OFFS) RIGHT ONTO N1 OFF-RAMP ONTO N1, VIA PAARL, WORCESTER, LAINGSBURG, BEAUFORT WEST, THREE SISTERS, RICHMOND, HANOVER, MIDDELBURG, STEYNSBURG, MOLTENO, DORDRECHT, ELLIOT, UGIE, MACLEAR, MOUNT FLETCHER TO MATATIELE AND RETURN ALONG THE SAME ROUTE. T12 BELLVILLE - CALA

FROM BELLVILLE STATION TRANSPORT INTERCHANGE OFF BELLRAIL ROAD, LEFT INTO BELLRAIL ROAD, RIGHT INTO CHARL MALAN STREET, LEFT INTO VOORTREKKER ROAD, RIGHT INTO DURBAN ROAD, (NO PICK UP AND DROP OFFS) RIGHT ONTO N1 OFF-RAMP ONTO THE N1, VIA PAARL, WORCESTER, LAINGSBURG, BEAUFORT WEST, ABERDEEN, GRAAFF REINET, CRADOCK, TARKASTAD, QUEENSTOWN, LADY FRERE TO CALA AND RETURN ALONG THE SAME ROUTE. U61 BELLVILLE - BONNIEVALE

OUT DELEVILLE - DOMINE

FROM BELLVILLE STATION TRANSPORT, LEFT INTO BELLRAIL ROAD, RIGHT CHARL MALAN, LEFT INTO VOORTREKKER ROAD, RIGHT INTO DURBAN ROAD, RIGHT ONTO N1 OFF - RAMP ONTO N1 PROCEED STRAIGHT ALONG THE N1 TO PAARL, WORCESTER, ROBERTSON PAST ASHTON TURN RIGHT TO BONNIEVALE AND RETURN ALONG THE SAME ROUTE.

T14 BELLVILLE - UMTATA

FROM BELLVILLE STATION TRANSPORT INTERCHANG OFF BELLRAIL ROAD, LEFT INTO BELLRAIL ROAD, RIGHT INTO CHARL MALAN STREET, LEFT INTO VOORTREKKER ROAD, RIGHT INTO DURBAN ROAD, (NO PICK UP AND DROP OFFS) RIGHT ONTO N1 OFF-RAMP ONTO THE N1, VIA PAARL, WORCESTER, LAINGSBURG, BEAUFORT WEST, ABERDEEN, GRAAFF REINET, CRADOCK, TARKASTAD, QUEENSTOWN, COFIMVABA, TSOMO, NGQAMAKWE, CENTANE, WILLOWVALE, IDUTYWA, ELLIOTDALE, MQANDULI TO UMTATA AND RETURN ALONG THE SAME ROUTE.

OP.8431865. (2) XOLISA CHRISTOPHER NTSHWEZA XC ID NO 9206275815086. (3) DISTRICT: KUILSRIVIER. POSTAL ADDRESS: 55 ANGUS CRESCENT, LONGMEADOW EAST, NYANGA, 7100. (4) NEW APPLICATION. (5) 1 X 15 PASSENGERS. (6) THE CONVEYANCE OF OTHER. (7) AUTHORITY: CHARTER SERVICE

FROM A PLACE OF BUSINESS SITUATED AT 23 LUKWART STREET, DELFT SOUTH TO POINTS WITHIN THE REPUBLIC OF SOUTH AFRICA AND RETURN.

OP.8431886. (2) MGWEBI ZWELEKHAYA Z ID NO 7712205790085. (3) DISTRICT: ROBERTSON. POSTAL ADDRESS: DG 671 NEL STREET, ZOLANI, ASHTON, 6715. (4) ADDITIONAL AUTHORIZATION, PERMIT NO. 1865505/1 FROM MGWEBI ZWELEKHAYA Z (15 X PASSENGERS, DISTRICT: ROBERTSON). (5) 1 X 15 PASSENGERS. (6) THE CONVEYANCE OF OTHER. (7) AUTHORITY:

Permit No. 1865505/1

ADDITIONAL AUTHORITY

MINIBUS TAXI SERVICE

967 ASHTON - MONTAGU

FROM TAXI RANK AT ASHTON POST OFFICE INTO MAIN STREET ASHTON THROUGH KOGMANSKLOOF (R62) TO LANG STREET LEFT INTO LANG STREET INTO DU TOIT STREET TO SHOPRITE MONTAGUE AND RETURN ALONG THE SAME ROUTE. 968 ASHTON - ROBERTSON

FROM TAXI RANK AT ASHTON POST OFFICE INTO MAIN STREET ASHTON ONTO R60 RIGHT INTO JOHAN DE JONG DRIVE LEFT INTO KERK STREET LEFT INTO REITZ STREET RIGHT INTO HOOP STREET TO SPAR ROBERTSON AND RETURN ALONG THE SAME ROUTE. 969 ASHTON - BONNIEVALE

FROM TAXI RANK AT ASHTON POST OFFICE INTO MAIN STREET ASHTON ONTO R60 ALONG R60 AND CROSS HARRY HILL TILL MAIN STREET BONNIEVALE TILL POST OFFICE INTO MAIN STREET BONNIEVALE AND RETURN ALONG THE SAME ROUTE. OP.8431892. (2) OLIVIER GILLROY PATRICK GP ID NO 8501285214085. (3) DISTRICT: STELLENBOSCH. POSTAL ADDRESS: 24 NEWMAN STREET, IDAS VALLEY, STELLENBOSCH, 7600. (4) NEW APPLICATION. (5) 1 X 14 PASSENGERS. (6) THE CONVEYANCE OF OTHER. (7) AUTHORITY: CHARTER SERVICE

FROM HOLDER'S PLACE OF BUSINESS SITUATED AT 24 NEWMAN STREET, IDASVALLEY, STELLENBOSCH TO POINTS WITHIN THE REPUBLIC OF SOUTH AFRICA AND RETURN ALONG THE SAME ROUTE. SCHOLAR SERVICE

THE CONVEYANCE OF LEARNERS FROM THEIR PLACE OF RESIDENCES SITUATED IN IDASVALLEY, CLOETESVILLE AND JAMESTOWN TO THEIR RESPECTIVE SCHOOLS NAMELY IDASVALLEI PRIMARY SCHOOL AND ST. JOSEPHS NURSERY AND RETURN ALONG THE SAME ROUTE. TIME TABLE

MORNINGS: 06H00-07H50 AFTERNOONS: 14H00-17H00 OP.8431900. (2) BRIDGER JILLIAN J ID NO 5712140052080. (3) DISTRICT: SOMERSET WEST. POSTAL ADDRESS: 7 SMUTS AVENUE, BRIZA, SOMERSET WEST, 7130. (4) NEW APPLICATION. (5) 1 X 6 PASSENGERS. (6) THE CONVEYANCE OF OTHER. (7) AUTHORITY: CHARTER SERVICE

FROM A PLACE OF BUSINESS SITUATED AT 7 SMUTS AVENUE, SOMERSET WEST TO POINTS WITHIN THE REPUBLIC OF SOUTH AFRICA AND RETURN.

JOHANNESBURG

Address to which representations must be submitted: The Secretary, Local Road Transportation Board, Private Bag X12, Johannesburg, 2000, and the respective applicant.

Adres waarheen vertoë gerig moet word: Die Sekretaris, Plaaslike Padvervoerraad, Privaat Sak X12, Johannesburg, 2000, en die betrokke applikant.

Full particulars in respect of each application are open to inspection at the Local Road Transportation Board's office.

Volle besonderhede ten opsigte van elke aansoek lê ter insae by die Plaaslike Padvervoerraad se kantoor.

GPGTSHW912

5) 1 x 15 (Seating)

3) 2905 MORERI STREET, NELMAPIUS, TSHWANE,

Gazette Number: GPGTSHW912 (18 Jul 2019)

0122 Pretoria Mabopane Pietersburg Taxi Association

- 1) AOGPGP0127019 2) JK NDABA 5509100704084
- 4) not available New OL
- 6)
- 7.1.) Proposed List of Routes
- 7.1.1.) Minibus taxi-type service
- 7.1.1.1. Dairy Mall (Bosmam Str) (Origin), GERMISTON STATION MAIN TAXI RANK (Destination) -GPTSH(PMPTA)2703(1000L01001N310141980)FROM DAIRY MALL CENTRE INTO BOSMAN ST TURN LEFT INTO JACOB MARE ST LEFT AGAIN INTO SCHUBART (R101). IT WILL AUTOMATICALLY TURN INTO BEN SCHOEMAN HIGHWAY (R28), OFF RAMP INTO N3 & OFFRAMP TO M2. TURN RIGHT INTO REFINERY RD TURN LEFT INTO JACK ST & WILL PROCEED INTO PARK AVE & TURN RIGHT INTO RAILWAY ST & LEFT INTO GERMISTON TAXI RANK. RETURN BACK TO PRETORIA. INTO 1ST AVE TURN RIGHT INTO LELLPOIDT ST TURN LEFT INTO PARK PROCEED INTO JACK ST INTO M2 THEN INTO N3 NORTH. JOIN N1 NORHT INTO R28(BEN SCHOEMAN HIGHWAY) INTO R101 POTGIETER ST,

TURN RIGHT INTO BOOM ST INTO BLOED ST TURN LEFT INTO ANDRIES ST. TURN RIGHT INTO SCHEIDING ST THEN RIGHT INTO BOSMAN ST & LEFT INTO DAIRY MALL TAXI RANK.

7.1.1.2. Dairy Mall (Bosmam Str) (Origin), Fetakgomo Rural (Destination) -

GPTSH(PMPTA)2709(1000L051005L10141971)BOSMAN (DAIRY MALL TAXI RANK) APPEL/GA-NKOANA FROM DAIRY MALL CENTRE INTO BOSMAN ST & RIGHT INTO SCHOEMAN ST, TURN LEFT TO N1 NORTH RIGHT TO ZAMBEZI DR LEFT TO MOLOTO RD (R573) PASS MOLOTO ,KWA-MHLANGA, KWAGGAFONTEIN,SIYABUSWA. PROCEED STRAIGHT THROUGH MARBLE HALL PROCEED INTO 1ST ST TURN RIGHT FICUSS ST PROCEED STRAIGHT ON THE GRAVEL ROAD TO APEL (GA-NKOANA) VILLAGE TAXI RANK. BACK ON THE SAME ROUTE TO PRETORIA & RIGHT INTO STORMVOEL RD (M8). LEFT INTO C.R. SWART HIGHWAY & TURN RIGHT INTO M5 SOUTPANBURG RD, PROCEED STRAIGHT INTO BLOED ST, TURN LEFT INTO ANDRIES ST & RJGHT INTO SCHEIDING ST, TURN RIGHT INTO BOSMAN ST & LEFT INTO THE DAIRY MALL CENTRE TAXI RANK. THE PURPOSE FOR DRIVING THROUGH THE STREETS IS TO OFFLOAD.

7.1.1.3. Dairy Mall (Bosmam Str) (Origin), Vryburg (Vryburg) (Destination) -

GPTSH(PMPTA)2708(1000L062015Y10141969)START AT DAIRY MALL CENTRE SITUATED ON C/O BOSMAN STREET AND JACOB MARE STREET. DRIVE INTO BOSMAN STREET TURN LEFT INTO JACOB MARE STREET THEN TURN LEFT AGAIN INTO R101 SCHUBART STREET. IT WILL AUTOMATICALLY TURN INTO R28 – BEN SCHOEMAN HIGHWAY OFFRAMP TO JOIN N14 TO THE EASTERN DIRECTION TILL YOU TURN RIGHT ON N14 TO VENTERSDORPL PASS THE FOLLOWING TOWNS ON THE SAME ROUTE: COLIGNY, BESIESVLEI, SANNIESHOF, AND DELAREYVILLE. STILL ON THE SAME ROUTE UNTIL YOU REACH A T-JUNCTION TURN RIGHT INTO R34 INTO VRYBURG. TURN LEFT INTO MOLOPE ROAD THEN RIGHT INTO THE TAXI RANK. PASSENGERS MAY BE OFFLOADED ONT ROUTE AND NO PASSENGERS MAY BE LOADED ON THE ROUTE. LOAD AND RETURN ON THE SAME ROUTE BACK TO PRETORIA, ENTER THE TOWN WITH R101- POTGIETER STREET. TURN RIGHT ON BOOM STREET TO THE EAST, TURN RIGHT INTO BLOED STREET. DRIVE INTO THE RANK TO OFF-LOAD AND BACK INTO BLOED STREET TURN LEFT INTO ANDRIES STREET. TURN RIGHT INTO SCHEIDING STREET THEN TURN RIGHT INTO JACOB MARE STREET. BOSMAN STREET AND LEFT INTO THE RANK.

ALTERNATIVE ROUTE TO VRYBURG

START AT DAIRY MALL CENTRE SITUATED ON THE C/O BOSMAN STREET AND JACOB MARE STREET. DRIVE INTO BOSMAN STREET TURN LEFT ON R104-CHURCH STREET TO THE EAST. PROCEED STRAIGHT ON THE SAME ROUTE INTO R27. TURN LEFT INTO R560. TURN LEFT ON R24 INTO MAGALIES TURN RIGHT INTO P47-2 TO DERBY AND PROCEED STRAIGHT THROUGH P47-2 TO KOSTER. TURN LEFT INTO R52 TO LITCHENBURG. TURN LEFT INTO R505 AND RIGHT BACK TO R52 PROCEED TO BESIESVLEI. TURN RIGHT INTO N14 PASSING THE SANNIESHOF & DELAREYVILLE ON THAT ROUTE. STILL ON THE SAME ROUTE UNTIL YOU REACH A T-JUNCTION TURN RIGHT INTO R34 INTO VRYBURG. TURN LEFT INTO MOLOPE ROAD THEN RIGHT INTO THE TAXI RANK. LOAD AND RETURN ON THE SAME ROUTE BACK TO PRETORIA, ENTER THE TOWN WITH R104 – CHURCH STREET TURN LEFT INTO DF MALAN DRIVE. TURN RIGHT INTO BOOM STREET. DRIVE INTO THE EAST, TURN RIGHT INTO BLOED STREET. DRIVE INTO THE RANK TO OFF-LOAD AND BACK INTO BLOED STREET TURN LEFT INTO ANDRIES STREET. TURN RIGHT INTO BLOED STREET. TURN RIGHT INTO SCHEIDING STREET THEN TURN RIGHT BOSMAN STREET AND LEFT INTO THE RANK.

7.1.1.4. Dairy Mall (Bosmam Str) (Origin), Ellisras (Ellisras) (Destination) -

GPTSH(PMPTA)2706(1000L05201KK10141968)FROM DAIRY MALL CENTRE INTO BOSMAN ST & RIGHT INTO SCHOEMAN ST, TURN LEFT TO N1 NORTH TURN LEFT INTO R33 INTO MODIMOLLE ON POTGIETER ST & PROCEED R33 TO VAALWATER PROCEED AGAIN ON R33 TO ELLISRUS TURN RIGHT INTO R517 LEFT INTO ELLISRUS LONG DIST TAXI RANK. BACK ON THE SAME ROUTE TO PRETORIA & RIGHT INTO STORMVOEL RD (M8). LEFT INTO C.R. SWART HIGHWAY & TURN RIGHT INTO M5 SOUTPANBURG RD, PROCEED STRAIGHT INTO BLOED ST, TURN LEFT INTO ANDRIES ST & RJGHT INTO SCHEIDING ST, TURN RIGHT INTO BOSMAN ST & LEFT INTO THE DAIRY MALL CENTRE TAXI RANK. THE PURPOSE FOR DRIVING THROUGH THE STREETS IS TO

OFFLOAD.

- 7.1.1.5. Dairy Mall (Bosmam Str) (Origin), BENONI STATION TAXI RANK (Destination) -GPTSH(PMPTA)2704(1000L01000P110141961)FROM DAIRY MALL CENTRE INTO BOSMAN ST TURN RIGHT INTO JACOB MARE ST RIGHT INTO ANDRIES ST TURN RIGHT INTO VAN BOESHOTENST AVE, PROCEED INTO R21 JAN SMUTS HIGHWAY. OFF RAMP INTO R25 THEN HIGH RD, GREAT NORTH RD BUNYANE ST, ST HARPUR AVE, LIVERPOOL ST LUTTON RD, INTO BENONI TAXI RANK. BACK TO PTA ON THE SAME ROUTE INTO V/D WALT ST INTO BLOED ST TURN LEFT INTO ANDRIES ST. TURN RIGHT INTO SCHEIDING ST THEN RIGHT INTO BOSMAN ST & LEFT INTO DAIRY MALL TAXI RANK.
- 7.1.1.6. Dairy Mall (Bosmam Str) (Origin), RANDFONTEIN MAIN TAXI RANK (Destination) -GPTSH(PMPTA)2702(1000L01001G510141960)FROM DAIRY MALL CENTRE INTO BOSMAN ST TURN LEFT INTO JACOB MARE ST LEFT AGAIN INTO SCHUBART (R101). IT WILL AUTOMATICALLY TURN INTO BEN SCHOEMAN HIGHWAY (R28), OFF RAMP INTO N14 TO THE WEST. INTO R28 PAARDEKRAAL DR. TURN LEFT INTO VOORTREKKER RD THEN RIGHT INTO FREDERICK COOPER DR, PROCEED INTO CHAMDOR RD THEN RIGHT INTO ERASMUS ST & INTO LEOPARDVLEI TAXI RANK TO OFFLOAD. BACK ON THE SAME ROUTE INTO R28 PAARDEKRAAL DR. PROCEED INTO MARKET ST & TURN RIGHT INTO KRUGERSDORP TAXI RANK TO OFFLOAD. BACK ON MARKET ST TURN RIGHT INTOMAIN REEF RD. TURN RIGHT INTO CEMETERY ROAD THEN TURN LEFT INTO RAILWAY ST RIGHT INTO 6TH ST THEN RIGHT INTO STATION ST AND TURN RIGHT INTO SUTHERLAND AVE INTO THE RANDFONTEIN TAXI RANK. RETURN BACK TO PRETORIA ON THE SAME ROUTE, ENTER THE TOWN WITH R101 POTGIETER ST. TURN RIGHT INTO BOSMAN ST & LEFT INTO DAIRY MALL TAXI RANK.
- 7.1.1.7. BOSMAN STATION TAXI RANK (Origin), Makhado (Louis Trichardt Rural) (Destination) -GPTSH(PMPTA)2719(1001PF5209EZ10141813)FROM DAIRYMALL CENTRE TURN LEFT INTO BOSMAN STREETAND RIGHT INTO SCHOEMAN STREET, TURN LEFT INTO N1 NORTH FREE WAY AND PROCEED STRAIGHT, TURN LEFT INTO NABOOMSPRUIT, DRIVE THROUGH N1 TO MOKOPANE PREVIOUSLY CALLED POTGIETERSRUS. PASS MOKOPANE TOWN INTO POLOKWANE THROUGH N1 AND INTO GROBELAAR STREET, TURN LEFT INTO LANDROS MAREE STREET AND REJOINT N1 TO THE NORTH, PASS MATOKS INTO MAKHADO.

TURN RIGHT INTO KINGFISHER STREET ANED LEFT INTO BONGENI TAXI RANK OFFLOADAND LOAD BACK THE SAME ROUTE TO TSHEWANE AND RIGHT INTO M8 STORMVOEL ROAD, LEFT INTO C.R SWART HIGHWAY AND TURN RIGHT INTO M5 SOUTPANSBURG, PROCEED STRAIGHT INTO DR SAVAGE STREET AND RIGHT INTO BLOED STREET, TURN LEFT INTO ANDREIES STREET AND RIGHT INTO SCHEIDING STREET, TURN RIGHT INTO BOSMAN STREET ANS LEFT INTO BOSMAN TAXI RANK.

- 7.1.1.8. MABOPANE STATION MAIN TAXI RANK (Origin), polokwane pick 'n pay taxi rank (Pietersburg) (Destination) -GPTSH(PMPTA)2721(1001T9520AJX10141809)MABOPANE PIETERSBURG FROM MABOPANE TO HAMMANSKRAAL TURN LEFT INTO R101 TO PIENAARSRIVIER TO JOIN N1 TO THE NORTH & PRCEED STRAIGHT, TURN LEFT INTO NABOOMSPRUIT, DRIVE THROUGH N1 TO MOKOPANE (POTGIETERSRUS). PASS MOKOPANE TOWN TO POLOKWANE [VEHICLE MAY USE N1 FREEWAY PENDING ON PASENGERS OFFLOADING] . INTO GROBELAAR STREET, TURN LEFT INTO DAHL ST & RIGHT INTO EXCELSIOR ST, OFFLOAD & PROCEED ON THE SAME STREET, TURN RIGHT INTO PRESIDENT KRUGER ST TO THE RANK TO OFFLOAD. BACK ON THE SAME ROUTE TO MABOPANE STATION .
- 7.1.1.9. Dairy Mall (Bosmam Str) (Origin), Ladybrand (Ladybrand) (Destination) -GPTSH(PMPTA)2716(1000L072012T10141978)BOSMAN (DAIRY MALL TAXI RANK)- FICKSBURG START AT DAIRY MALL CENTRE SITUATED ON C/O BOSMAN STREET AND JACOB MARE STREET. DRIVE INTO BOSMAN STREET TURN LEFT INTO JACOB MARE STREET THEN TURN LEFT AGAIN INTO R101 0 SCHUBART STREET. IT WILL AUTOMATICALLY TURN INTO R28 – BEN SCHOEMAN HIGHWAY TURN LEFT INTO N3 AND TURN RIGHT INTO N12 AND TURN LEFT INTO R59 PROCEED STRAIGHT PASS VEREENIGING AND TURN LEFT INTO R716, TURN RIGHT INTO R82, THEN LEFT INTO R57 PASS HEILBRON TO PIETERSTEIN AND RIGHT INTO R707 PASS LENDLEY AND ARLINGTON INTO N5 AND RIGHT INTO R70 TO ROSENDAAL TAOWN RIGHT INTO R26 AND TURN LEFT INTO EINDE STREET AND LEFT INTO FICKSBURG TAXI RANK. OFFLOAD AND LOADBACK ON THE SAME ROUTE BACK TO PRETORIA, ENTER THE TOWN WITH R101 – POTGIETER STREET. TURN RIGHT INTO BOOM STREET TO THE EAST, TURN RIGHT INTO BLOED STREET. DRIVE INTO THE RANK TO OFFLOAD AND BACK INTO BLOED STREET TURN LEFT INTO ANDRIES STREET. TURN RIGHT INTO SCHEDING STREET THEN TURN RIGHT INTO BOSMAN STREET AND LEFT INTO ANDRIES STREET. TURN RIGHT INTO SCHEDING STREET THEN TURN RIGHT INTO BOSMAN STREET AND LEFT INTO THE TAXI RANK.

ALTERNATIVE ROUTE

FROM PETURS STEYN PROCEED ON R57 REITZ AND TURN RIGHT INTO R26 TO BETHLEHAEM THEN PROCEED THROUGH KLOOF ROAD TO R26 INTO FOURIESBURG. PASS FOURISBURG THROUGH R26 TO FICKSBURG. ALTERNATIVE:

START AT DAIRY MALL CENTER SITUATED ON BOSMAN STREET AND JACOB MARE STREET. DRIVE INTO BOSMAN STREET TURN LEFT INTO JACOB MARE STREET AND TURN LEFT AGAIN INTO R101 SCHUBART STREET.

IT WILL AUTOMATICALLY TURN INTO R28-BEN SCHOEMAN HIGH WAY THEN TURN LEFT INTO N3 AND TURN

RIGHT INTO N12 AND TURN LEFT INTO R59 PROCEED STRAIGHT AND PASS VEREENIGING AND TURN LEFT INTO R716, TURN RIGHT INTO R82, THEN LEFT INTO R57 PASS HEILBRON TO PIETER STEIN AND RIGHT INTO R707 PASS LENDLEY AND ARLINGTON INTO N5 AND RIGHT INTO R70 TO ROSENDAAL TOWN AND TURN RIGHT INTO R26 AND TURN LEFT INTO EINDE STREET AND LEFT INTO FICKSBURG TAXI RANK. OFF LOAD AND LOAD BACK ON THE SAME ROUTE BACK TO PRETORIA, ENTER THE TOWN WITH THE R101 POTGIETER STREET. TURN RIGHT ON BOOM STREET TO THE EAST, TURN RIGHT INTO BLOED STREET. DRIVE INTO HE RANK TO OFF LOAD AND BACK TO BLOED STREET TURN LEFT INTO ANDRIES STREET. TURN RIGHT INTO SCHEINDING STREET THEN TURN RIGHT INTO BOSMAN STREET AND LEFT INTO THE RANK.

ALTERNATIVE:

FROM PETRUS STEYN PROCEED ONR57 REITZ AND TURN RIGHT INTO R26 TO BETHLEHEM THEN PROCEED THROUGH KLOOF ROAD TO R26 INTO FOURIESBURG. PASS FOURIESBURG THROUGH R26 TO FICKSBURG.

- 7.1.1.1 Dairy Mall (Bosmam Str) (Origin), Giyani Taxi Rank (Destination) -GPTSH(PMPTA)2715(1000L05001EP10141977)FROM DAIRY MALL CENTRE TURN INTO BOSMAN STREET & RIGHT INTO SCHOEMAN STREET , TURN LEFT INTO N1 NORTH FREEWAY & PRCEED STRAIGHT, TURN LEFT INTO NABOOMSPRUIT, DRIVE THROUGH N1 TO MOKOPANE (POTGIETERSRUS). PASS MOKOPANE TOWN TO POLOKWANE ON N1 STILL. INTO GROBELAAR STREET, TURN LEFT INTO R81 PROCEED STRAIGHT INTO THABAMOOPO, TURN RIGHT TO R36 & LEFT TO R81. STRAIGHT TO GIYANI TOWN TURN RIGHT INTO MAIN STREET RIGHT INTO THE GIYANI TAXI RANK. BACK ON THE SAME ROUTE TO PRETORIA & RIGHT INTO STORMVOEL RD (M8). LEFT INTO C.R. SWART HIGHWAY & TURN RIGHT INTO M5 SOUTPANBURG RD, PROCEED STRAIGHTINTO BLOED ST, TURN LEFT INTO ANDRIES ST & RJGHT INTO SCHEIDING ST, TURN RIGHT INTO BOSMAN ST & LEFT INTO THE DAIRY MALL CENTRE TAXI RANK. THE PURPOSE FOR DRIVING THROUGH THE STREETS IS TO OFFLOAD.
- 7.1.1.1 Dairy Mall (Bosmam Str) (Origin), Lebowakgomo (Lepelle-Nkumpi Rural) (Destination) -GPTSH(PMPTA)2713(1000L052097V10141976)FROM DAIRY MALL CENTRE INTO BOSMAN ST TURN RIGHT INTO SCHOEMAN ST, TURN LEFT INTO N1 NORTH & PROCEED STRAIGHT TURN RIGHT R55 TO CONDRINGTON PASSING SETTLERS, TUINPLAAS, ROEDTAN, OFFLOAD ZEBIDIELA TAXI RANK. PROCEED TO LEBOWAKGOMO[ZONE F] TAXI RANK OFFLOAD & PROCEED TO[ZONEO A] TAXI RANK. BACK ON THE SAME ROUTE TO PRETORIA & RIGHT INTO STORMVOEL RD (M8). LEFT INTO C.R. SWART HIGHWAY & TURN RIGHT INTO M5 SOUTPANBURG RD, PROCEED STRAIGHTINTO BLOED ST, TURN LEFT INTO ANDRIES ST & RJGHT INTO SCHEIDING ST, TURN RIGHT INTO BOSMAN ST & LEFT INTO THE DAIRY MALL CENTRE TAXI RANK. THE PURPOSE FOR DRIVING THROUGH THE STREETS IS TO OFFLOAD.
- 7.1.1.1 MABOPANE STATION MAIN TAXI RANK (Origin), Rustenburg Taxi Rank(Rustenburg) (Destination) -GPTSH(PMPTA)2722(1001T96000YJ10141490)FROM MABOPANE STATION INTO M17 TURN LEFT INTO HOSPITAL ROAD THEN RIGHT INTO R566. TURN LEFT INTO R512 THEN RIGHT INTO N4 FREEWAY TO THE WEST, OFFRAMP ON R24 TO THE RIGHT THEN TURNS LEFT INTO NELSON MANDELA DRIVE. DRIVE THROUGH THE TOWN ON THAT STREET TURN RIGHT INTO BETHLEHEM DRIVE THEN TURN LEFT INTO THE RANK AND OFFLOAD.

RETURN TO MABOPANE: - TURN LEFT INTO BETHLEHEM DRIVE THEN RIGHT INTO OLIVER TAMBO DRIVE. TURN RIGHT INTO BOSCH STREET, TURN LEFT INTO FATIMA BAYAT DRIVE AND TURN RIGHT INTO R24 TO KRUGERSDORP. TURN LEFT INTO N4 TO THE EASTERN DIRECTION. OFFRAMP TO R512 THEN TURN RIGHT INTO 566. TURN LEFT INTO HOSPITAL ROAD THEN RIGHT INTO M17 TO MABOPANE STATION TAXI RANK.

7.1.1.1 Dairy Mall (Bosmam Str) (Origin), Bushbuckridge (Bushbuckridge Rural) (Destination) -GPTSH(PMPTA)2712(1000L0820AMP10141974)FROM DAIRY MALL CENTRE TURN LEFT INTO BOSMAN STREET AND RIGHT INTO SCHOEMAN STREET, PROCEED STRAIGHT AND PASS THE FOLLOWING TOWNS BROKONSPRUIT, WITBANK, MIDDLEBURG, BELFAST, WATERVAL BOVEN, INTO NELSPRUIT THROUGH N4 AND TURN LEFT INTO GENERAL DAN PIENAAR(R40) AND TURN RIGHT INTO ANDREW STREET AND INTO HERSHAL STREET AND PROCEED INTO ANDREW STREET AND RIGHT INTO GENERAL DAN PIENAAR (R40) INTO WHITE RIVER PROCEED INTO KRUGER PARK STREET AND TURN RIGHT INTO THEO KLEINHANS STREET AND RIGHT INTO THE TAXI RANK. OFFLOAD AND BACK TO THEO KLEINHANS STREET (R538) PROCEED STRAIGHT INTO HAZYVIEW AND THE ROAD TURNS TO R40 AND PROCEED STRAIGHT WITH R40 PASS MARITI ON THE SAME ROUTE INTO BUSHBUCKRIDGE ON THAT ROUTE AND TURN LEFT INTO MAHIA TAXI RANK. PROCEED THROUGH R40 TO ACKON HOEK OFFLOAD AND LOAD BACK.

FROM BUSHBUCKRIDGE

INTO R40 VIA THE SAME ROUTE INTO WHITE RIVER TIL MIDDLEBURG TURN RIGHT TO FONTEIN ROAD. TURN LEFT INTO R555 AND OFFLOAD. TURN LEFT INTO KERK STREET AND PROCEED ON MIDDLEBURG ROAD R555 THEN INTO VOORTREKKER ROAD TURN RIGHT INTO MAIN STREET TURN RIGHT INTO EADIE STREET INTO THE TAXI RANK. BACK ON EADIE STREET AND PROCEED ON R555 INTO N4 TO THE WEST OF PRETORIA. OFFRAM ON R25 TO THE RIGHT. TURN LEFT INTO R104 –CHRUCH STREET AND OFFLOAD INSIDE THE TAXI RANK. PROCEED WITH R104 (CHURCH STREET) THEN TURN LEFT TO N4 INTO PRETORIUS STREET. TURN

RIGHT INTO VAN DER WALT STREET OFFLOAD ON THE CORNER OF BLOED STREET AND TURN LEFT INTO BLOED STREET. TURN LEFT ON COWIE STREET AND THEN TURN RIGHT INTO BOOM STREET RIGHT INTO SCHUBART STREET AND LEFT INTO JACOB MARE, RIGHT INTO DAIRY MALL TAXI RANK.

ALTERNATIVE ROUTE

FROM BUSHBUCKRIDGE ON R533 AND INTO GRASKOP AND ROCKY RAPID STREET OUT ON R533. TURN LEFT INTO R36 LYDENBURG WITH VILJOEN STREET BACK INTO R36 LYDENBURG WITH VILJOEN STREET BACK INTO R36 LYDENBURG WITH VILJOEN STREET BACK INTO R36 TURN RIGHT R540 TO DULLSTROOM AND ON THE SAME ROUTE TO BELFAST IN VOORTREKKER STREET AND TURN LEFT INTO VERMOOTER STREET (R33) AND RIGHT INTO N4.

7.1.1.1 Dairy Mall (Bosmam Str) (Origin), Tzaneen (Tzaneen) (Destination) -

GPTSH(PMPTA)2711(1000L05208Q010141973)FROM DAIRY MALL CENTRE TURN LEFT INTO BOSMAN STREET AND RIGHT INTO SCHOEMAN STREET, TURN LEFT INTO N1 TO MOKOPANE (POTGIETERSRUS), PASS MAKOPANE TOWN INTO POLOKWANE THROUHG N1, PROCEED INTO GROBLER STREET, PROCEED INTO R71, PROCEED INTO BOYNE, OFF LOAD AND PROCEED TO HANNEBURG OFFLOAD AND PROCEED INTO MAKGOBASKLOOF, PROCEEED STRAIGHT THROUGH R71 TO TZANEEN AND TURN LEFT INTO AGATTA STREET, TURN RIHGT INTO CLAUDE WEATLEY STREET, TURN RIHGT INTO PICK N' PAY PUSELA TAXI RANK, OFF LOAD AND RETURN BACK THE SAME UNTIL TURN RIHGT INTO M8 STORMVOEL ROAD PRETORIA, TURN LEFT INTO CR SWART HIGH WAY AND TURN RIHGT INTO M5 SOUTPANSBURG, PROCEED STRAIHGT INTO DR. SAVAGE STREET AND RIGHT INTO BLOED STREET, TURN LEFT INTO ANDRIES STREET AND TURN RIGHT INTO SCHEIDING STREET, TURN RIGHT INTO BOSMAN AND LEFT INTO BOSMAN TAXI RANK

ALTERNATIVE ROUTE

FROM DAIRY MALL CENTER TURN LEFT INTO BOSMAN STREET AND RIGHT INTO SCHOEMAN STREET, TURN LEFT INTO N1 NORTH FREE WAY AND PROCEED STRAIGHT, TURN LEFT INTO NABOOMSPRUIT, DRIVE THROUGH N1 TO MOKOPANE PREVIOUSLY CALLED POTGIETERSRUS. PASS MOKOPANE TOWN INTO POLOKWANE THROUGH N1 AND INTO GLOBERLAAR STREET, PROCEED STRAIGHT INTO R56, PROCEED STRAIGHT AND DROP OFF AT GA-SEKGOPO VILLAGE, PROCEED STRAIGHT INTO MOEKETSI VILLAGE, PROCEED STRAIGHT AND DROP OFF AT GA-SEKGOPO VILLAGE, PROCEED STRAIGHT INTO MOEKETSI VILLAGE, PROCEED STRAIGHT AND DROP OFF, RETURN TO MODJADJI'S KRILL ROUTE, PROCEED AND TURN LEFT INTO GAKGAPANE VILLAGE, DROP OFF, RETURN TO MODJADJI'S KRIAL ROUTE AND PROCEED TO TURN LEFT INTO R526, PROCEED SOUTH WARDS INTO MODJADJI'S KLOOF, PROCEED STRAIGHT AND TURN LEFT INTO DANNIE JOUBERT STREET IN TZANEEN, TURN LEFT INTO AGATHA STREET PROCEED NORTHWARDS, AND TURN RIGHT INTO CLAUDE WHEATLEY STREET, AND TURN INTO PICK N PAY PUSELA TAXI RANK, OFF LOAD AND RETURN BACK THE SAME ROUTE TO PRETORIA AND TURN RIGHT INTO M8 STORMVOEL ROAD, LEFT INTO C.R SWART HIGH WAY AND TURN RIGHT INTO M5 SOUTPANSBURG, PROCEED STRAIGHT INTO DR. SAVAGE STREET AND RIGHT INTO BLOED STREET, TURN LEFT INTO ANDRIES STREET AND RIGHT INTO SCHEIDING STREET, TURN RIGHT INTO BOSMAN STREET AND TURN LEFT INTO BOSMAN TAXI RANK. THE PURPOSE OF DRIVING THROUGH THE ABOVE

7.1.1.1 Dairy Mall (Bosmam Str) (Origin), Kimberley Taxi Rank (Destination) -GPTSH(PMPTA)2710(1000L090011V10141972)FROM DAIRY MALL CENTRE INTO BOSMAN ST TURN LEFT INTO JACOB MARE ST LEFT AGAIN INTO SCHUBART (R101). IT WILL AUTOMATICALLY TURN INTO BEN SCHOEMAN HIGHWAY (R28), OFF RAMP INTO N14 TO THE WEST. INTO R28 PAARDEKRAAL DR. THEN TURN RIGHT INTO MAIN REEF ROAD TTHROUGH RANDFONTEIN TURN RIGHT INTO N12 PASSING THROUGH POTCHESTROOM,KLERKSDORP, WOLMARANSSTAD,BLOEMHOF,CHRISTIANA, WARRENTON INTO KIMBERLY USING THE EASIEST STREETS TO THE LONG DISTANCE TAXI RANK. BACK ON THE SAME ROUTE TO PRETORIA.

- 7.1.1.1 BOSMAN STREET/ DAIRY MALL TAXI RANK (Origin), DAVEYTON MAIN TAXI RANK (Destination) -GPTSH(PMPTA)2909(1001XR1001K010141489)BOSMAN (DAIRY MALL TAXI RANK)DAVEYTON START AT DAIRY MALL CENTRE SITUATED ON C/O BOSMAN STREET AND JACOB MARE STREET. DRIVE INTO BOSMAN STREET TURN RIGHT INTO JACOB MARE STREET THEN TURN RIGHT AGAIN INTO ANDRIES STREET. TURN RIGHT INTO VAN BOESHOTEN AVENUE, PROCEED INTO R21 (JAN SMUTS HIGHWAY). OFF-RAMP INTO R23 (OLIFANTSFORNTEIN ROAD), TURN INTO ELMA STREET, BIRCH ROAD, M32 ZESFONTEIN ROAD, PRETORIA ROAD, GERDENHUIS ROAD, KERK STREET, LURIE ROAD, TUNTON ROAD, EISLEN STREET INTO DAVEYTON TAXI RANK. BACK TO PRETORIA ON THE SAME ROUTE INTO V/D WALT ST INTO BLOED ST TURN LEFT INTO ANDRIES ST. TURN RIGHT INTO SCHEIDING ST THEN RIGHT INTO BOSMAN ST & LEFT INTO DAIRY MALL TAXI RANK.
- 7.1.1.1 BOSMAN STREET/ DAIRY MALL TAXI RANK (Origin), Komatipoort (Komatiepoort) (Destination) -GPTSH(PMPTA)2723(1001XR8201E110141488)BOSMAN (DAIRY MALL TAXI RANK) - KOMATIPOORT KOMATIPOORTFROM DAIRY MALL CENTRE TURN LEFT INTO BOSMAN STREET AND RIGHT INTO SCHOEMAN STREET, PROCEED STRAIGHT INTO N4 PASS THE FOLLOWING TOWNS BROKONSPRUIT, WITBANK, MIDDLEBURG, BELFAST, WATERVAL BOVEN, NELSPRUIT ,KWANYAMAZANE, MATSULU, MALELANE & HECTORSPRUIT INTO KOMATIPOORT TURN LEFT INTO THE TAXI RANK. RETURN TO PRETORIA ON THE SAME

ROUTE.

7.1.1.1 Dairy Mall (Bosmam Str) (Origin), Pietersburg Industrial (Pietersburg) (Destination) -

GPTSH(PMPTA)2701(1000L052083S10138202)FROM DAIRY MALL CENTRE TURN INTO BOSMAN STREET & RIGHT INTO SCHOEMAN STREET, TURN LEFT INTO N1 NORTH FREEWAY & PRCEED STRAIGHT, TURN LEFT INTO NABOOMSPRUIT, DRIVE THROUGH N1 TO MOKOPANE (POTGIETERSRUS). PASS MOKOPANE TOWN TO POLOKWANE ON N1 STILL. INTO GROBELAAR STREET, TURN LEFT INTO DAHL ST & RIGHT INTO EXCELSIOR ST, OFFLOAD & PROCEED ON THE SAME STREET, TURN RIGHT INTO PRESIDENT KRUGER ST TO THE RANK TO OFFLOAD. BACK ON THE SAME ROUTE TO PRETORIA & RIGHT INTO STORMVOEL RD (M8). LEFT INTO C.R. SWART HIGHWAY & TURN RIGHT INTO M5 SOUTPANBURG RD, PROCEED STRAIGHT INTO BLOED ST, TURN LEFT INTO ANDRIES ST & RJGHT INTO SCHEIDING ST, TURN RIGHT INTO BOSMAN ST & LEFT INTO THE DAIRY MALL CENTRE TAXI RANK. THE PURPOSE FOR DRIVING THROUGH THE STREETS IS TO OFFLOAD.

1) AOGPGP0127034 2	2) SINAH BAFEDILE MOKOKA 8102050584081	3) 609 BLOCK MOKONE, STINKWATER, HAMMANSKRAAL, 0400 SOSHANGUVE LOCAL & LONG DISTANCE TAXI ASSOCIATION
 4) not available 6) 	New OL	5) 1 x 15 (Seating) Gazette Number: GPGTSHW912 (18 Jul 2019)

7.1.) Proposed List of Routes

7.1.1.) Minibus taxi-type service

7.1.1.1. RIET-GAT TAXI RANK (MABOPANE) (Origin), GA-RANKUWA MAIN TAXI RANK (Destination) -GPTSH(SOLLDTA)3522(1001KJ10021A00056739)FROM RIETGAT MAIN TAXI RANK, LOAD, TURN RIGHT INTO BUITERKANT STREET, PROCEED AND TURN RIGHT INTO COMMISIONER STREET, PROCEED UNTIL WALTER GARAGE, TURN LEFT BETWEEN BLOCK A AND B, DROP OFF ONLY, PROCEED INTO GARANKUWA ZONE 16, PROCEED TO RAMOGODU SECTION, OFFLOAD, TURN LEFT INTO TAILUS STATION, OFFLOAD, PROCEED AND TURN RIGHT INTO HOSPITAL ROAD, OFFLOAD, PROCEED AND TURN LEFT INTO GEORGE MOKHARI HOSPITAL MAIN TAXI RANK, DROP OFF AND LOAD.

RETURN BACK THE SAME ROUTE.

7.1.1.2. RIET-GAT TAXI RANK (MABOPANE) (Origin), GA-RANKUWA GEORGE MUKHARI HOSPITAL TAXI RANK (Destination) - GPTSH(SOLLDTA)3522.A1(1001KJ1001ON00056740)ALTERNATIVE: FROM RIETGAT MAIN TAXI RANK, LOAD, TURN RIGHT INTO BUITERKANT STREET, PROCEED AND TURN RIGHT INTO COMMISIONER STREET, PROCEED UNTIL WALTER GARAGE, TURN LEFT BETWEEN BLOCK A AND B, PROCEED UNTIL OLD BUS TERMINUS, TURN LEFT AND PROCEED AND PROCEED AND TURN RIGHT INTO LOVEDAY STREET AT TRAFFIC CIRCLE, TURN LEFT INTO MORULA SUN ROAD, PROCEED TO HEBRON ROAD, DROP OFF ONLY, PROCEED AND TURN LEFT INTO OK SHOPPING CENTRE, DROP OFF ONLY, PROCEED STRAIGHT AND JOIN GEORGE MOKHARI ROAD, PROCEED STRAIGHT AND TURN LEFT INTO GEORGE MOKHARI HOSPITAL MAIN TAXI RANK. DROP OFF AND LOAD, RETURN BACK USING SAME ROUTE.

7.1.1.3. RIET-GAT TAXI RANK (MABOPANE) (Origin), Ga-Rankuwa Hospital (Ga-Rankuwa) (Destination) -GPTSH(SOLLDTA)3522.A2(1001KJ1000MP00056741)ALTERNATIVE: FROM REITGAT MAIN TAXI RANK, LOAD, TURN RIGHT INTO BUITERKANT STREET, TURN RIGHT INTO RUTH FIRST ROAD, TURN LEFT INTO M17, PROCEED STRAIGHT AND TURN RIGHT INTO GEORGE MOKHARI ROAD, PROCEED AND TURN RIGHT INTO GEORGE MOKHARI MAIN TAXI RANK ENTER MAIN TAXI RANK, DROP OFF AND LOAD,

RETURN BACK USING THE SAME ROUTE.

7.1.1.4. RIET-GAT TAXI RANK (MABOPANE) (Origin), SOSHANGUVE EXTENSION 10 (Destination) -GPTSH(SOLLDTA)3523(1001KJ10021B00056742)FROM REITGAT MAIN TAXI RANK, LOAD, TURN RIGHT INTO BUITEKANT STREET, TURN RIGHT INTO RUTH FIRST ROAD, TURN LEFT INTO M17, TURN LEFT INTO BLOCK TT SHOPPING COMPLEX, PROCEED TO REFITLHILEPELE PRIMARY SCHOOL, OFFLOAD AND LOAD, TURN RIGHT INTO COLLEN TAVERN, OFFLOAD AND LOAD, TURN LEFT INTO MADIBA PRIMARY SCHOOL, OFFLOAD AND LOAD, PROCEED AND PASS DITAUNG SECTION NEXT TO ZCC CHURCH, TURN RIGHT INTO EXTENTION 3, OFFLOAD AND LOAD, PROCEED STRAIGHT UNTIL M20 CROSS ROAD, TURN RIGHT INTO KOPANONG RAILWAY STATION, DROP OFF AND LOAD, TURN RIGHT INTO SOSHANGUVE EXTENTION 4, DROP OFF AND LOAD, PROCEED TO PHOMOLONG STATION, OFFLOAD AND LOAD, TURN LEFT INTO M20, PROCEED UNTIL SOSHANGUVE EXTENTION 5, DROP OFF AND LOAD, TURN LEFT INTO SOSHANGUVE EXTENTION 9, DROP OFF AND LOAD, TURN RIGHT INTO EXTENTION 10, DROP OFF AND LOAD, PROCEED STRAIGHT AND PASS TUMISANG DAY CARE CENTRE, PROCEED TO BOIPELO DAY CARE CENTRE, DROP OFF AND LOAD, PROCEED TO KGETHEGO DAY CARE CENTRE, DROP OFF AND LOAD, PROCEED TO AYANDA PRIMARY SCHOOL, OFFLOAD AND LOAD, PROCEED TO NEW SOUTH AFRICA HARDWARE, OFFLOAD AND LOAD, TURN LEFT INTO

SOSHANGUVE EXTENTION 2, OFFLOAD AND LOAD, PROCEED AND TURN RIGHT INTO ITUMELENG PRIMARY SCHOOL ROAD, DROP OFF AND LOAD, TURN LEFT INTO SEKHIKHUNI STREET, PROCEED STRAIGHT AND JOIN M17, DROP OFF AND LOAD,

RETURN BACK THE SAME ROUTE

7.1.1.5. RIET-GAT TAXI RANK (MABOPANE) (Origin), SOSHANGUVE EXTENTION 10, 12 AND 13 (Destination) -GPTSH(SOLLDTA)3523.A1(1001KJ10021C00056744)ALTERNATIVE: FROM RIETGAT MAIN TAXI RANK, LOAD, TURN RIGHT INTO BUITERKANT STREET, TURN RIGHT INTO RUTH FIRST STREET, OFFLOAD AND LOAD, TURN LEFT INTO M17, OFFLOAD AND LOAD, PROCEED STRAIGHT BETWEEN BLOCK TT AND EXTENTION 1, OFFLOAD AND LOAD, PROCEED AND TURN LEFT IKNTO HEBRON ROAD, OFFLOAD AND LOAD, TURN LEFT INTO EXTENTION 13 AND 12, DROP OFF AND LOAD, PROCEED AND TURN LEFT INTO EXTENTION 10, DROP OFF AND LOAD, PROCEED AND TURN RIGHT INTO KGETHEGO DAY CARE CENTRE ROAD, OFFLOAD AND LOAD, PROCEED TO AYANDA DAY CARE CENTRE, OFFLOAD AND LOAD, RETURN BACK USING THE SAME ROUTE.

7.1.1.6. RIET-GAT TAXI RANK (MABOPANE) (Origin), SOSHANGUVE EXTENTION 1 (Destination) -GPTSH(SOLLDTA)3523.A2(1001KJ10021D00056745)ALTERNATIVE: FROM RIETGAT MAIN TAXI RANK, LOAD, TURN RIGHT INTO BUITERKANT STREET, TURN RIGHT INTO RUTH FIRST ROAD, TURN LEFT INTO M17, TURN RIGHT AT FOURWAY STOP, PROCEED AND ENTER EXTENTION 1, DROP OFF AND LOAD, RETURN:

FROM SOSHANGUVE EXTENSION 1, LOAD, PROCEED STRAIGHT INTO HEBRON ROAD, OFFLOAD AND LOAD, PROCEED AND TURN LEFT INTO M17, PROCEED AND TURN RIGHT INTO RUTH FIRST ROAD, PROCEED AND TURN LEFT INTO BUITEKANT STREET, PROCEED AND TURN LEFT INTO RIETGAT MAIN TAXI RANK,

7.1.1.7. RIET-GAT TAXI RANK (MABOPANE) (Origin), WONDERBOOM STATION MAIN TAXI RANK (Destination) -GPTSH(SOLLDTA)3524(1001KJ1001U300056747)FROM RIETGAT MAIN TAXI RANK, LOAD, TURN RIGHT INTO BUITERKANT STREET, TURN LEFT INTO COMMISIONER STREET, OFF- RAMP INTO R566 (ROSSLYN ROAD), TURN RIGHT INTO WILLEM KRUYWAGEL ROAD, DROP OFF AND LOAD, PROCEED AND TURN LEFT INTO DAAN DEWAT NEL ROAD, OFFLOAD AND LOAD, PROCEED AND TURN LEFT INTO GERRIET MARITZ STREET, OFFLOAD AND LOAD, PROCEED AND TO OK SHOPPING COMPLEX, OFFLOAD AND LOAD, PROCEED INTO GERITZ MARITZ STREET, OFFLOAD AND LOAD, TURN RIGHT INTO KOOS DELAREY STREET, OFFLAOD AND LOAD, TURN LEFT INTO RACHEL- DE BEER STREET, DROP OFF AND LOAD, PROCEED UNTIL WONDERBOOOM STATION MAIN TAXI RANK, DROP OFF AND LOAD.

RETURN:

FROM WONERBOOM MAIN TAXI RANK, LOAD, TURN RIGHT INTO RACHEL DE-BEER STREET, TURN LEFT INTO KOOS DELAREY ROAD, PROCEED AND TURN RIGHT INTO DAAN DE-WET NEL SREET, TURN LEFT INTO WILLEM KRYWAGEL ROAD, TURN RIGHT AND JOIN R566, PROCEED AND ON RAMP LEFT ONTO R80, PROCED INTO COMMISSIONER STREET, OFFLOAD, TURN RIGHT INTO BUITERKANT STREET, OFFLOAD, PROCEED AND TURN LEFT INTO RIETGAT MAIN TAXI RANK, OFFLOAD AND LAOD,

7.1.1.8. RIET-GAT TAXI RANK (MABOPANE) (Origin), PRETORIA BLOED STREET RETAIL PARK MAIN TAXI RANK (Destination) - GPTSH(SOLLDTA)3505(1001KJ1001MX00056687)FROM RIETGAT MAIN TAXI RANK, LOAD, TURN RIGHT INTO BUITERKANT STREET, PROCEED AND TURN LEFT INTO COMMISIONER STREET, PROCEED STRAIGHT INTO R80, PROCEED STRAIGHT AND TURN RIGHT INTO DF MALAN ROAD, TURN LEFT INTO BOOM STREET, OFFLOAD, TURN RIGH INTO SCHURBAT STREET, DROP OFF ONLY, TURN LEFT INTO VERMEULEN STREET, DROP OFF, TURN LEFT INTO VAN DER- WALT STREET, DROP OFF ONLY, TURN RIGHT INTO BOOM STREET, DROP OFF, TURN RIGHT INTO PRINSLO STREET, TURN RIGHT INTO BLOED STREET, PROCEED AND TURN RIGHT INTO BLOED STREET RETAIL PARK MAIN TAXI RANK. DROP OFF AND LOAD.

RETURN :

FROM BLOED MAIN TAXI RANK, LOAD, TURN RIGHT INTO BLOED STREET, TURN RIGHT INTO DF MALAN ROAD, TURN LEFT INTO R80, PROCEED STRAIGHT INTO COMMISSIONER STREET, PROCEED AND TURN RIGHT INTO BUITERKANT STREET, PROCEED AND TURN LEFT IINTO RIETGAT MAIN TAXI RANK. DROP OFF.

7.1.1.9. RIET-GAT TAXI RANK (MABOPANE) (Origin), AKASIA STATION MAIN TAXI RANK (Destination) -GPTSH(SOLLDTA)3503(1001KJ10020Y00056685)FROM RIETGAT MAIN TAXI RANK, LOAD, TURN RIGHT INTO BUITEKANT STREET, PROCEED AND PASS COMMISIONER STREET, TURN RIGHT INTO RUTH FIRST STREET, TURN LEFT INTO M17, TURN LEFT INTO M20 (HEBRON ROAD), PROCEED AND TURN RIGHT INTO M20 (ROSSLYN ROAD), TURN RIGHT INTO PIET PRETORIUS STREET, PROCEED AND TURN LEFT INTO DE-WAAL STREET, TURN RIGHT INTO DOREEN LAAN STREEET, PROCEED AND TURN LEFT INTO FRED OTTO STREET, PROCEED AND ENTER AKASIA STATION MAIN TAXI RANK, DROP OFF AND LOAD.

RETURN USING SAME ROUTE

- 7.1.1.1 RIET-GAT TAXI RANK (MABOPANE) (Origin), ROSSLYN MAIN TAXI RANK (Destination) -GPTSH(SOLLDTA)3502(1001KJ1001Q600056680)NO INFORMATION ON ARTA FORM FROM REITGAT MAIN TAXI RANK, LOAD, TURN RIGHT INTO BUITERKANT STREET, PROCEED AND PASS COMMISIONER STREET, TURN RIGHT INTO RUTH FIRST STREET, TURN LEFT INTO M17, TURN LEFT INTO M20 (HEBRON ROAD), PROCEED AND TURN RIGHT INTO M20 (ROSSLYN ROAD), TURN RIGHT INTO KITSHOFF STREET, DROP OFF ONLY, TURN LEFT INTO PIET RAUTERNBACH STREET, DROP OFF ONLY, TURN LEFT INTO R566, DROP OFF, TURN RIGHT INTO HARDIE MULLER STREET, DROP OFF, PROCEED AND TURN RIGHT INTO FRANCE DU TOIT STREET, DROP OFF, PROCEED UNTIL BMW FACTORY, DROP OFF, TURN RIGHT INTO COR DELFOS STREET, DROP OFF, TURN RIGHT INTO HENDRIC VAN ECK STREET, DROP OFF, PROCEED AND TURN RIGHT INTO ERNEST OPPENHEIMER STREET, DROP OFF, PROCEED AND TURN LEFT INTO HILIUM STREET, DROP OFF, PROCEED AND TURN RIGHT INTO M20 (ROSSLYN ROAD), PROCEED AND TURN RIGHT INTO PIET PRETORIUS STREET, PROCEED AND TURN RIGHT INTO ROSSLYN MAIN TAXI RANK, DROP OFF AND LOAD. RETURN FROM ROSSLYN MAIN TAXI RANK, TURN LEFT INTO PIET PRETORIUS STREET, TURN LEFT INTO M20 ROSSLYN ROAD, PROCEED AND TURN LEFT M20 (HEBRON ROAD), TURN RIGHT INTO M17, PROCEED AND TURN RIGHT INTO RUTH FIRST ROAD, TURN LEFT INTO BUITEKANT STREET, PROCEED STRAIGHT TO
- 7.1.1.1 RIET-GAT TAXI RANK (MABOPANE) (Origin), SOSHANGUVE BLOCK K, L AND M ENDING AT CIRCUIT OFFICE (Destination) - GPTSH(SOLLDTA)3501.A4(1001KJ10020X00056674)ALTERNATIVE:A4 FROM RIETGAT MAIN TAXI RANK, LOAD, TURN RIGHT INTO BUITERKANT STREET, PROCEED AND TURN RIGHT UNTIL BLOCK K (POWER STATION) PROCEED WITHIN BLOCK K, PROCEED AND PASS MASHIGO FUNERAL UNDERTAKER, PROCEED TURN RIGHT AT KALALA SHOPPING CENTRE (HILTOP), PROCEED STRAIGHT UNTIL T.JUNCTION AND TURN LEFT INTO T.U.T ROAD, TURN RIGHT AND PROCEED TOWARDS T.U.T MAIN GATE, PROCEED AND TURN LEFT INTO PHILLIP ROAD, DROP OFF AND LOAD, TURN RIGHT INTO BLOCK V V, PROCEED WITHIN BLOCK V V, TURN RIGHT INTO PHILLIP ROAD, PROCEED UNTIL TRANSFER ROAD, DROP OFF AND LOAD,

PROCEED STRAIGHT AND RETURN BACK TO RIERGAT MAIN TAXI RANK.

RIETGAT MAIN TAXI RANK DROP OFF AND LOAD.

7.1.1.1 RIET-GAT TAXI RANK (MABOPANE) (Origin), SOSHANGUVE BLOCK K, L AND M ENDING AT CIRCUIT OFFICE (Destination) - GPTSH(SOLLDTA)3501.A3(1001KJ10020X00056672)ALTERNATIVE:3 FROM RIETGAT MAIN TAXI RANK, LOAD, TURN RIGHT INTO BUITERKANT STREET, PROCEED AND TURN RIGHT INTO BLOCK K, DROP OFF AND LOAD, PROCEED STRAIGHT INTO BLOCK M, DROP OFF AND LOAD, PROCEED UNTIL SOSHANGUVE TSHWANE UNIVERSITY OF TECHNOLOGY, DROP OFF AND LOAD, TURN RIGHT INTO T.U.T ROAD, PROCEED UNTIL CIRCUIT OFFICE, DROP OFF AND LOAD.

RETURN:

FROM CIRUIT OFFICE, LOAD, PROCEED STRAIGHT UNTIL T.U.T MAIN GATE, DROP OFF AND LOAD, PROCEED AND TURN RIGHT INTO PHILLIP ROAD, TURN RIGHT INTO BLOCK V V, PROCEED WITHIN BLOCK V V, TURN RIGHT INTO PHILLIP ROAD, PROCEED UNTIL TRANSFER ROAD, DROP OFF AND LOAD, PROCEED STRAIGHT AND RETURN BACK TO RIERGAT MAIN TAXI RANK.

7.1.1.1 SOSHANGUVE RIETGAT MAIN TAXI RANK (Origin), SOSHANGUVE BLOCK F, G AND H. (TRANSFER) (Destination) - GPTSH(SOLLDTA)3501.A1(1001OK10020W00056663)ALTERNATIVE :A1

FROM RIETGAT MAIN TAXI RANK, LOAD, PROCEED STRAIGHT INTO CARAVAN ROAD, TURN RIGHT INTO BLOCK AA, DROP OFF AND LOAD, PROCEED INTO NYATHIKAZI ROAD. DROP OFF AND LOAD, PROCEED AND TURN LEFT INTO BUITEKANT STREET, DROP OFF AND LOAD, TURN LEFT INTO F WEST ROAD, DROP OFF AND LOAD, PROCEED STRAIGHT AND TURN LEFT INTO OLD OFFICE ROAD, AT 3 WAY STOP TURN LEFT INTO TOTAL GARAGE ROAD BLOCK F, PROCEED STRAIGHT BETWEEN BLOCK F AND H, PROCEED STRAIGHT PASS FALALA UNTIL ENGEN GARAGE, BLOCK CC. RETURN BACK LOADING AND OFFLOADING, TURN LEFT INTO VILAKAZI ROAD, PROCEED STRAIGHT AND TURN RIGHT INTO COLLEGE ROAD PROCEED STRAIGHT UNTIL TRANSFER, DROP OFF AND LOAD ALONG THE ROUTE.

7.1.1.1 SOSHANGUVE RIETGAT MAIN TAXI RANK (Origin), SOSHANGUVE BLOCK F, G AND H. (TRANSFER) (Destination) -GPTSH(SOLLDTA)3501(1001OK10020W00056661)FROM RIETGAT MAIN TAXI RANK, LOAD, TURN RIGHT INTO BUITEKANT STREET, TURN LEFT INTO F WEST ROUTE, PROCEED STRAIGHT, TURN LEFT INTO OLD OFFICE ROAD, AT 3 WAY STOP TURN LEFT INTO TOTAL GARAGE ROAD BLOCK F, PROCEED STRAIGHT BETWEEN BLOCK F AND H, PROCEED STRAIGHT PASS FALALA UNTIL ENGEN GARAGE, BLOCK CC. RETURN BACK LOADING AND OFFLOADING, TURN LEFT INTO VILAKAZI ROAD, PROCEED STRAIGHT AND TURN RIGHT INTO COLLEGE ROAD PROCEED STRAIGHT UNTIL TRANSFER, DROP OFF AND LOAD ALONG THE ROUTE.

RETURN BACK THE SAME ROUTE TO RIETGAT MAIN TAXI RANK.

7.1.1.1 RIET-GAT TAXI RANK (MABOPANE) (Origin), PRETORIA BLOED STREET RETAIL PARK MAIN TAXI RANK (Destination) - GPTSH(SOLLDTA)3505.A2(1001KJ1001MX00056712)ALTERNATIVE: FROM RIETGAT MAIN TAXI RANK, LOAD, TURN RIGHT INTO BUITERKANT STREET, PROCEED AND TURN LEFT INTO COMMISIONER STREET, PROCEED STRAIGHT INTO R80, PROCEED STRAIGHT AND TURN RIGHT INTO DF MALAN, TURN LEFT INTO BOOM STREET, DROP OFF, TURN RIGH INTO SCHURBAT STREET, DROP OFF ONLY, TURN LEFT INTO VERMEULEN STREET, DROP OFF, PROCEED STRAIGHT AND TURN LEFT INTO BEATRIX STREET, DROP OFF, TURN RIGHT INTO DR SAVAGE ROAD, DROP OFF, PROCEED AND TURN RIGHT INTO BLOED STREET, DROP OFF, PROCEED AND TURN RIGHT INTO BLOED STREET MAIN TAXI RANK, DROP OFF AND LOAD.

RETURN :

FROM BLOED MAIN TAXI RANK, LOAD, TURN RIGHT INTO BLOED STREET, TURN RIGHT INTO DF MALAN ROAD, TURN LEFT INTO R80, PROCEED STRAIGHT INTO COMMISSIONER STREET, PROCEED AND TURN RIGHT INTO BUITERKANT STREET, PROCEED AND TURN LEFT IINTO RIETGAT MAIN TAXI RANK. DROP OFF.

7.1.1.1 SOSHANGUVE RIETGAT MAIN TAXI RANK (Origin), SOSHANGUVE BLOCK F, G AND H. (TRANSFER) (Destination) -GPTSH(SOLLDTA)3501.A2(10010K10020W00056711)ALTERNATIVE : FROM REITGAT MAIN TAXI RANK, LOAD, TURN RIGHT INTO BUITEKANT STREET, TURN LEFT AT GARDEN CENTRE, PROCEED STRAIGHT AND TURN LEFT INTO TOTAL GARAGE ROAD, PROCEED AND TURN RIGHT INTO HALALA ROAD, TURN RIGHT INTO COLLEGE ROAD. PROCEED STRAIGHT UNTIL TRANSFER, DROP OFF AND LOAD ALONG THE ROUTE.

RETURN BACK THE SAME ROUTE TO RIETGAT MAIN TAXI RANK.

7.1.1.1 RIET-GAT TAXI RANK (MABOPANE) (Origin), SOSHANGUVE BLOCK HH (Destination) -GPTSH(SOLLDTA)3510(1001KJ10021100056710)FROM RIETGAT MAIN TAXI RANK, LOAD, TURN LEFT INTO BUITEKANT STREET, PROCEED TO BLOCK IA TO FF, DROP OFF AND LOAD, PROCEED TO BLOCK LL AND GG, OFFLOAD AND LOAD, PROCEED TO BLOCK JJ AND HH, DROP OFF AND LOAD, TURN RIGHT INTO BLOCK HH, DROP OFF AND LOAD,

RETURN:

FROM SOSHANGUVE BLOCK HH, LOAD, PROCEED AND TURN LEFT INTO LERATO BOTTLE STORE ROAD, OFFLOAD AND LOAD, TURN LEFT INTO BUITEKANT STREET, LOAD AND OFFLOAD, PROCEED AND TURN RIGHT INTO RIETGAT MAIN TAXI RANK.

7.1.1.1 RIET-GAT TAXI RANK (MABOPANE) (Origin), PRETORIA BLOED STREET RETAIL PARK MAIN TAXI RANK (Destination) - GPTSH(SOLLDTA)3505.A5(1001KJ1001MX00056709)ALTERNATIVE :A5 FROM RIETGAT MAIN TAXI RANK, LOAD, TURN RIGHT INTO BUITERKANT STREET, PROCEED AND TURN LEFT INTO COMMISIONER STREET, PROCEED STRAIGHT INTO R80, PROCEED AND OFF-RAMP LEFT INTO BREMMER STREET, OFFLOAD, PROCEED AND TURN LEFT INTO MOOT STREET, OFFLOAD, TURN RIGHT INTO DF MALAN ROAD, OFFLOAD, PROCEED AND TURN LEFT INTO BOOM STREET, OFFLOAD, PROCEED AND TURN RIGHT INTO PRINSLO STREET, OFFLOAD, TURN RIGHT INTO BLOED STREET, PROCEED AND TURN RIGHT INTO BLOED STREET MAIN TAXI RANK.

RETURN :

FROM BLOED MAIN TAXI RANK, LOAD, TURN RIGHT INTO BLOED STREET, TURN RIGHT INTO DF MALAN ROAD, TURN LEFT INTO R80, PROCEED STRAIGHT INTO COMMISSIONER STREET, PROCEED AND TURN RIGHT INTO BUITERKANT STREET, PROCEED AND TURN LEFT IINTO RIETGAT MAIN TAXI RANK. DROP OFF.

7.1.1.1 RIET-GAT TAXI RANK (MABOPANE) (Origin), PRETORIA BLOED STREET RETAIL PARK MAIN TAXI RANK (Destination) - GPTSH(SOLLDTA)3505.A4(1001KJ1001MX00056702)ALTERNATIVE:A4 FROM RIETGAT MAIN TAXI RANK, LOAD, TURN RIGHT INTO BUITERKANT STREET, PROCEED AND TURN LEFT INTO COMMISIONER STREET, PROCEED STRAIGHT INTO R80, PROCEED AND TURN RIGHT INTO DF MALAN ROAD, TURN LEFT INTO BOOM STREET, OFFLOAD, PROCEED AND TURN RIGHT INTO PAUL KRUGER, OFFOAD, TURNLEFT INTO VERMEULIN STREET, OFFLOAD, TURN LEFT INTO VANDER WALT STREET, OFFLOAD, TURN RIGHT INTO BOOM STREET, OFFLOAD, TURN RIGHT INTO PRINSLO STREET, PROCEED AND TURN RIGHT INTO BLOED STREET RATEIL PARK MAIN TAXI RANK.

RETURN :

FROM BLOED MAIN TAXI RANK, LOAD, TURN RIGHT INTO BLOED STREET, TURN RIGHT INTO DF MALAN ROAD, TURN LEFT INTO R80, PROCEED STRAIGHT INTO COMMISSIONER STREET, PROCEED AND TURN RIGHT INTO BUITERKANT STREET, PROCEED AND TURN LEFT IINTO RIETGAT MAIN TAXI RANK. DROP OFF. 7.1.1.2 RIET-GAT TAXI RANK (MABOPANE) (Origin), WONDERPARK SHOPPING COMPLEX TAXI RANK (Destination) -GPTSH(SOLLDTA)3504(1001KJ1001UM00056697)FROM RIETGAT MAIN TAXI RANK, LOAD, TURN RIGHT INTO BUITEKANT STREET, PROCEED AND PASS COMMISIONER STREET, TURN RIGHT INTO RUTH FIRST STREET, TURN LEFT INTO M17, TURN LEFT INTO M20 (HEBRON ROAD), PROCEED AND TURN RIGHT INTO M20 (ROSSLYN ROAD), TURN RIGHT INTO PIET PRETORIUS STREET, PROCEED AND TURN LEFT INTO DE-WAAL STREET, TURN RIGHT INTO DOREEN LAAN STREEET, TURN LEFT INTO FIRST AVENUE, TURN RIGHT INTO REGINALD LAAN STREET, TURN LEFT INTO DALE LAAN, DROP OFF AND LOAD, PROCEED TO AKASIA MUNICIPALITY OFFICES, OFFLOAD AND LOAD, TURN RIGHT INTO HENDRICK STREET, TURN LEFT INTO WONDERPARK SHOPPING COMPLEX, OFFLOAD AND LOAD.

RETURN BACK USING THE SAME ROUTE.

7.1.1.2 RIET-GAT TAXI RANK (MABOPANE) (Origin), PRETORIA BLOED STREET RETAIL PARK MAIN TAXI RANK (Destination) - GPTSH(SOLLDTA)3505.A1(1001KJ1001MX00056690)A1 ALTERNATIVE:A1 FROM RIETGAT MAIN TAXI RANK, LOAD, TURN RIGHT INTO BUITERKANT STREET, PROCEED AND TURN LEFT INTO COMMISIONER STREET, PROCEED STRAIGHT INTO R80, PROCEED STRAIGHT AND TURN RIGHT INTO DF MALAN ROAD, TURN LEFT INTO BOOM STREET, OFFLOAD, TURN RIGHT INTO SCHUBARD STREET, OFFLOAD, TURN LEFT INTO VERMEULEN STREET, OFFLOAD, TURN LEFT INTO DU TOIT STREET, OFFLOAD, PROCEED AND TURN LEFT INTO BLOED STREET, OFFLOAD, PROCEED AND TURN RIGHT INTO BLOED STREET RETAIL PARK MAIN TAXI RANK, DROP OFF AND LOAD.

RETURN :

FROM BLOED MAIN TAXI RANK, LOAD, TURN RIGHT INTO BLOED STREET, TURN RIGHT INTO DF MALAN ROAD, TURN LEFT INTO R80, PROCEED STRAIGHT INTO COMMISSIONER STREET, PROCEED AND TURN RIGHT INTO BUITERKANT STREET, PROCEED AND TURN LEFT IINTO RIETGAT MAIN TAXI RANK. DROP OFF.

7.1.1.2 SOSHANGUVE RIETGAT MAIN TAXI RANK (Origin), SOSHANGUVE BLOCK NN (Destination) -GPTSH(SOLLDTA)3508(1001OK10020Z00056720)FROM SOSHANGUVE RIETGAT MAIN TAXI RANK, LOAD, TURN LEFT INTO BUITEKANT STREET, PROCEED AND TURN LEFT INTO MASHAMAITE ROAD, TURN RIGHT INTO BUS DEPOT ROAD, TURN LEFT INTO BLOCK NN, DROP OFF AND LOAD,

RETURN

FROM SOSHANGUVE BLOCK NN, LOAD, TURN RIGHT INTO LUCAS MANGOPE HIGH-WAY, DROP OFF AND LOAD, TURN RIGHT INTO BUITEKANT STREET, TURN RIGHT INTO SOSHANGUVE RIETGAT MAIN TAXI RANK.

7.1.1.2 SOSHANGUVE RIETGAT MAIN TAXI RANK (Origin), SOSHANGUVE APLA SECTION (Destination) -GPTSH(SOLLDTA)3509(10010K10021000056721)FROM RIETGAT MAIN TAXI RANK, LOAD, TURN LEFT INTO BUITEKANT STREET, PROCEED STRAIGHT TO BLOCK IA AND FF, DROP OFF AND LOAD, PROCEED TO BLOCK LL AND GG, DROP OFF AND LOAD, PROCEED TO BLOCK JJ AND HH, DROP OFF AND LOAD, TURN LEFT INTO BLOCK JJ, PROCEED STRAIGHT UNTIL SOSHANGUVE APLA SECTION, DROP OFF AND LOAD,

RETURN BACK USING THE SAME ROUTE

7.1.1.2 RIET-GAT TAXI RANK (MABOPANE) (Origin), SOSHANGUVE BLOCK F, G AND H. (TRANSFER) (Destination) -GPTSH(SOLLDTA)3511(1001KJ10020W00056722)3511 FROM REITGAT MAIN TAXI RANK, LOAD, TURN RIGHT INTO BUITERKANT STREET, DROP OFF AND LOAD, TURN LEFT INTO GARDEN CENTER ROAD, OFFLOAD AND LOAD, PROCEED BETWEEN BLOCK AA AND F, OFFLOAD AND LOAD, TURN LEFT INTO TOTAL GARAGE ROAD, OFFLOAD AND LOAD, TURN RIGHT INTO HALALA ROAD, DROP OFF AND LOAD, PROCEED AND TURN RIGHT INTO COLLEGE ROAD, PROCEED UNTIL TRANSFER, OFFLOAD AND LOAD.

RETURN BACK THE SAME ROUTE

7.1.1.2 RIET-GAT TAXI RANK (MABOPANE) (Origin), SOSHANGUVE BLOCK F, G AND H. (TRANSFER) (Destination) -GPTSH(SOLLDTA)3512(1001KJ10020W00056726)FROM SOSHANGUVE REITGAT MAIN TAXI RANK, LOAD, PROCEED STRAIGHT INTO CARAVAN ROAD, TURN LEFT INTO SOSHANGUVE BLOCK BB, PROCEED ACROSS FOURWAY STOP, PROCEED INTO BLOCK DD, OFFLOAD AND OFFLOAD, PROCEED AND MAKE A U-TURN AT CIRCLE, OFFLOAD AND LOAD.

RETURN USING SAME ROUTE:

3512.A1 ALTERNATIVE:A1

FROM SOSHANGUVE RIETGAT MAIN TAXI RANK, LOAD, PROCEED STRAIGHT INTO CARAVAN ROAD, OFFLOAD AND LOAD, TURN LEFT BETWEEN BLOCK BB AND DD, OFFLOAD AND LOAD, TURN RIGHT INTO BLOCK DD, OFFLOAD AND LOAD, PROCEED AND MAKE AU-TURN AT END OF ROAD CIRCLE, DROP OFF AND LOAD,

RETURN

FROM BLOCK DD END OF ROAD CIRCLE, PROCEED AND TURN RIGHT BETWEEN BLOCK DD AND BB, OFFLOAD AND LOAD, PROCEED AND TURN LEFT INTO MASHAMAITE GARAGE ROAD, OFFLOAD AND LOAD, PROCEED AND TURN LEFT INTO BUITERKANT STREET, PROCEED AND TURN RIGHT INTO RIETGAT MAIN TAXI RANK, OFFLOAD AND LOAD.

7.1.1.2 RIET-GAT TAXI RANK (MABOPANE) (Origin), SOSHANGUVE BLOCK P AND Y (Destination) -GPTSH(SOLLDTA)3513(1001KJ10021200056728)FROM SOSHANGUVE RETGAT MAIN TAXI RANK, LOAD, TURN LEFT INTO BUITEKANT STREET, PROCEED AND TURN RIGHT IN TO MASHAMAITE GARAGE ROAD, OFFLOAD AND LOAD, PROCEED AND TURN RIGHT INTO BLOCK SS, OFFLOAD AND LOAD, PROCEED STRAIGHT AND TURN LEFT INTO BLOCK P, OFFLOAD AND LOAD, PROCEED STRAIGHT INTO BLOCK Y, DROP OFF AND LOAD, TURN LEFT WITHIN BLOCK Y, OFFLOAD AND LOAD,

RETURN

FROM SOSHANGUVE BLOCK Y, LOAD, PROCEED INTO BLOCK P, TURN LEFT INTO MASHAMAITE ROAD, OFFLOAD AND LOAD, TURN LEFT INTO BUITERKANT STREET, OFFLOAD AND LOAD, PROCEED AND TURN RIGHT INTO RIETGAT MAIN TAXI RANK, DROP OFF AND LOAD.

7.1.1.2 RIET-GAT TAXI RANK (MABOPANE) (Origin), SOSHANGUVE BLOCK MM (Destination) -GPTSH(SOLLDTA)3514(1001KJ10021300056729)FROM SOSHANGUVE RETGAT MAIN TAXI RANK, LOAD, TURN LEFT INTO BUITEKANT STREET, PROCEED AND TURN RIGHT IN TO MASHAMAITE GARAGE ROAD, OFFLOAD AND LOAD, PROCEED AND TURN RIGHT INTO BLOCK SS, OFFLOAD AND LOAD, PROCEED STRAIGHT AND TURN LEFT INTO BLOCK P, OFFLOAD AND LOAD, PROCEED STRAIGHT INTO BLOCK Y, DROP OFF AND LOAD, TURN LEFT WITHIN BLOCK Y, OFFLOAD AND LOAD, PROCEED STRAIGHT AND TURN LEFT AT INTERSECTION, TURN LEFT INTO BLOCK MM, DROP OFF AND LOAD WITHIN BLOCK MM.

RETURN USING SAME ROUTE (OFFLOAD AND LOAD ALL THE WAY)

- 7.1.1.2 RIET-GAT TAXI RANK (MABOPANE) (Origin), SOSHANGUVE BLOCK KK, R, S, X AND P (Destination) -GPTSH(SOLLDTA)3515(1001KJ10021400056731)FROM RIETGAT MAIN TAXI RANK, LOAD, PROCEED AND TURN LEFT INTO BUITEKANT STREET, TURN RIGHT INTO MASHAMAITE ROAD, PROCEED TO BLOCK KK, OFFLOAD AND LOAD, TURN LEFT INTO BLOCK KK, TURN LEFT INTO SOUTPAN ROAD, PROCEED AND TURN RIGHT BETWEEEN BLOCK S AND R, OFFLOAD AND LOAD, PROCEED AND TURN RIGHT BETWEEEN BLOCK R AND X, OFFLOAD AND LOAD, PROCEED AND TURN RIGHT BETWEEEN BLOCK R AND LOAD, PROCEED AND CROSS SOUTPAN ROAD, PROCEED STRAIGHT INTO MASHAMAITE ROAD, TURN LEFT INTO BUITEKANT STREET, OFFLOAD AND LOAD, PROCEED AND TURN RIGHT INTO RIETGAT MAIN TAXI RANK.
- 7.1.1.2 RIET-GAT TAXI RANK (MABOPANE) (Origin), SOSHANGUVE BLOCK X (Destination) -GPTSH(SOLLDTA)3516(1001KJ10021500056733)FROM RIETGAT MAIN TAXI RANK, LOAD, TURN LEFT INTO BUITEKANT STREET, TURN RIGHT INTO MASHAMAITE ROAD, OFFLOAD AND LOAD, PROCEED TO BLOCK KK, OFFLAOD AND LOAD, PROCEED AND TURN LEFT INTO M35, PROCEED AND TURN RIGHT BETWEEN BLOCK S AND R, PROCEED STRAIGHT AND ENTER SOSHANGUVE BLOLCK X, PROCEED AND CIRCULATE WITHIN BLOCK X, OFFLOAD AND LOAD,

RETURN WITH THE SAME ROUTE BACK TO RIETGAT TAXI RANK, OFFLOADING AND LOAD ALL THE WAY.

7.1.1.3 RIET-GAT TAXI RANK (MABOPANE) (Origin), SOSHANGUVE BLOCK FF, GG AND PP (Destination) -GPTSH(SOLLDTA)3518(1001KJ10021700056735)FROM RIETGAT MAIN TAXI RANK, LOAD, PROCEED AND TURN LEFT INTO BUITEKANT STREET, PROCEED AND TURN RIGHT INTO MASHAMAITE STREET, OFFLOAD AND LOAD, TURN LEFT INTO BLOCK FF, OFFLOAD AND LOAD, PROCEED AND TURN LEFT BETWEEN BLOCK FF AND GG, OFFLOAD AND LAOD, TURN RIGHT INTO BLOCK GG, OFFLOAD AND LOAD, PROCEED AND TURN RIGHT MANGOPE HIGHWAY, PROCEED AND TURN LEFT BETWEEN BLOCK HH AND CHRIS- HANI, OFFLOAD AND LOAD, PROCEED AND TURN RIGHT INTO BLOCK PP, OFFLOAD AND LOAD,

RETURN

FROM SOSHANGUVE CHRIS HANI (BLOCK PP), LOAD, PROCEED TO BLOCK HH, OFFLOAD AND LOAD, TURN LEFT BETWEEN BLOCK HH AND JJ, OFFLOAD AND LOAD, PROCEED STRAIGHT INTO BUITEKANT STREET, OFFLOAD AND LOAD, PROCEED AND TURN RIGHT INTO RIETGAT MAIN TAXI RANK, OFFLOAD AND LOAD.

7.1.1.3 RIET-GAT TAXI RANK (MABOPANE) (Origin), SOSHANGUVE BLOCK T AND V (Destination) -GPTSH(SOLLDTA)3519(1001KJ10021800056736)FROM RIETGAT MAIN TAXI RANK, LOAD, PROCEED AND TURN LEFT INTO BUITEKANT STREET, PROCEED AND TURN RIGHT INTO MASHAMAITE STREET, PROCEED AND TURN LEFT INTO SOUTPAN ROAD, PROCEED STRAIGHT UNTIL STOOTSKOOL, OFFLOAD AND LOAD, TURN

RIGHT INTO HAMMANSKRAAL ROAD, TURN LEFT INTO BLOCK T, OFFLOAD AND LOAD, PROCEED AND TURN RIGHT INTO BLOCK V, OFFLOAD AND LOAD,

RETURN

FROM SOSHANGUVE BLOCK V, PROCEED AND TURN RIGHT INTO HAMMANSKRAAL ROAD, PROCEED AND TURN LEFT INTO BLOCKS W, R, X, Y, P, S, MM, OFFLOAD AND LOD, TURN RIGHT INTO SOUTPAN ROAD, TURN LEFT INTO MASHAMAITE ROAD, PROCEED STRAIGHT AND TURN RIGHT INTO RIETGAT MAIN TAXI RANK, OFFLOAD AND LOAD, ALL THE WAY.

7.1.1.3 RIET-GAT TAXI RANK (MABOPANE) (Origin), SOSHANGUVE BLOCK T AND V (Destination) -GPTSH(SOLLDTA)3520(1001KJ10021800056737)FROM RIETGAT MAIN TAXI RANK, LOAD, TURN LEFT INTO BUITEKANT STREET, PROCEED AND TURN RIGHT INTO MASHAMAITE ROAD, PROCEED STRAIGHT UNTIL BLOCK DD CROSSROAD, TURN LEFT INTO BLOCK FF OUTLINE, PROCEED AND TURN RIGHT INTO HAMMANSKRAL ROAD, PROCEED AND TURN LEFT INTO BLOCK T, OFFLOAD AND LOAD, PROCEED AND TURN RIGHT INTO BLOCK V, PROCEED AND TURN RIGHT INTO HAMMANSKRAAL ROAD,

RETURN

ROM SOSHANGUVE BLOCK V, PROCEED AND TURN RIGHT INTO HAMMANSKRAAL ROAD, PROCEED AND TURN LEFT INTO BLOCKS W, R, X, Y, P, S, MM, OFFLOAD AND LOD, TURN RIGHT INTO SOUTPAN ROAD, TURN LEFT INTO MASHAMAITE ROAD, PROCEED STRAIGHT AND TURN RIGHT INTO RIETGAT MAIN TAXI RANK, OFFLOAD AND LOAD, ALL THE WAY.

- 7.1.1.3 RIET-GAT TAXI RANK (MABOPANE) (Origin), SOUTPAN TEMPORARY ALLOCATED TAXI RANK (Destination) -GPTSH(SOLLDTA)3521(1001KJ10021900056738)FROM RIETGAT MAIN TAXI RANK, LOAD, PROCEED AND TURN LEFT INTO BUITEKANT STREET, PROCEED AND TURN RIGHT INTO MASHAMAITE ROAD, PROCEED STRAIGHT UNTIL BLOCK DD CROSSROAD, TURN LEFT INTO BLOCK FF OUTLINE, PROCEED AND TURN RIGHT INTO HAMMANSKRAL ROAD, TURN LEFT INTO M35, PROCEED STRAIGHT UNTIL SOUTPAN TRADING STORE, OFFLOAD AND LOAD, TURN RIGHT INTO SOSHANGUVE SOUTPAN SECTION, PROCEED TO SOUTPAN TEMPORARY ALLOCATED TAXI RANK, DROP OFF AND LOAD. RETURN USING SAME ROUTE:
- 7.1.1.3 RIET-GAT TAXI RANK (MABOPANE) (Origin), PRETORIA BLOED STREET RETAIL PARK MAIN TAXI RANK (Destination) GPTSH(SOLLDTA)3507.A3(1001KJ1001MX00056719)ALTERNATIVE: FROM RIETGAT MAIN TAXI RANK, LOAD, TURN RIGHT INTO BUITEKANT STREET, PROCEED AND TURN LEFT INTO RUTH FIRST ROAD, PROCEED TO BLOCK UU, WW, LKK, LOAD, PROCEED AND TURN LEFT INTO MOL, LOAD, TURN RIGHT INTO BLOCK XX, LOAD, TURN RIGHT INTO THAPELO KHUNGWANA FUNERAL PARLOUR, LOAD, TURN RIGHT WITHIN BLOCK XX, LOAD, TURN RIGHT INTO HAPELO KHUNGWANA FUNERAL PARLOUR, LOAD, TURN RIGHT WITHIN BLOCK XX AND PROCEED TO WHITE HOUSE, LOAD, PROCEED TO BIG TIME CELL C, LOAD, TURN RIGHT INTO LETLAPENG PASSAGE, LOAD, TURN LEFT NEXT TO MASHIPISANE SHOP, LOAD, TURN RIGHT INTO LETLAPENG PASSAGE, LOAD, TURN LEFT NEXT TO MASHIPISANE SHOP, LOAD, TURN RIGHT INTO UMPHOKO STREET, LAOD, TURN RIGHT INTO UMPHAFA STREET, LAOD, TURN LEFT INTO RETHUSASECHABA TUCK SHOP, LOAD, PROCEED TO THANDABANTU TUCK SHOP, LOAD, TURN AT PAULINE TACK SHOP, LOAD, TURN RIGHT INTO M20, TURN LEFT INTO RALAN ROAD, TURN RIGHT INTO BOOM STREET, OFFLOAD, TURN RIGHT INTO PRINSLOO STREET, OFFLOAD, TURN RIGHT INTO BLOED STREET, OFFLOAD, PROCEED AND TURN RIGHT INTO BLOED STREET MAIN TAXI RANK. OFFLOAD AND LOAD.

RETURN:

FROM BLOED STREET MAIN TAXI RANK, LOAD, TURN RIGHT INTO BLOED STREET, TURN RIGHT INTO DF MALAN ROAD, TURN LEFT INTO R80, PROCEED AND TURN LEFT INTO M20 (HEBRON ROAD), TURN LEFT INTO BLOCK XX, OFFLOAD, TURN RIGHT INTO THAPELO KHUNGWANA FUNERAL PARLOUR, OFFLOAD, TURN RIGHT AND PROCEED STRAIGHT TO WHITE HOUSE, OFFLOAD, PROCEED TO BIG TIME CELL C, OFFLOAD, TURN RIGHT AND TURN LEFT INTO LETLAPENG, OFFLOAD, TURN LEFT NEXT TO MASHIPISANE SHOP, OFFLOAD, TURN RIGHT INTO UMPHOKO STREET, OFFLOAD, TURN RIGHT INTO UMPHAFA STREET, OFFLOAD, TURN LEFT AND RIGHT INTO RETHUSASECHABA TUCK SHOP, OFFLOAD, PROCEED TO THANDABANTU TUCK SHOP OFFLOAD, MAKE A U-TURN TURN AT PAULINE TACK SHOP, TURN LEFT INTO M20, PROCEED AND TURN RIGHT INTO BLCKS UU AND WW, PROCEED STRAIGHT INTO BUITEKANT STREET, PROCEED AND CROSS COMMISSIONER STREET, PROCEED AND TURN LEFT INTO RIETGAT MAIN TAXI RANK. OFFLOAD AND LOAD.

7.1.1.3 RIET-GAT TAXI RANK (MABOPANE) (Origin), PRETORIA BLOED STREET RETAIL PARK MAIN TAXI RANK (Destination) - GPTSH(SOLLDTA)3507.A1(1001KJ1001MX00056717)ALTERNATIVE: FROM RIETGAT MAIN TAXI RANK, LOAD, TURN RIGHT INTO BUITERKANT STREET, PROCEEED, TURN LEFT INTO COMMISIONER STREET, PROCEED STRAIGHT INTO R80, TURN LEFT INTO MOPANE ROAD, TURN RIGHT INTO SOUTPAN ROAD (M35), OFFLOAD, PROCEED TO ONDERSTERPOORT HOSPITAL, OFFLOAD, TURN LEFT INTO R556, PROCEED AND TURN RIGHT INTO M1, PROCEED AND PASS PRETORIA ROAD, DROP OFF AND LOAD, PROCEED AND TURN RIGHT INTO PAUL KRUGER STREET, DROP OFF AND LOAD, PROCEED AND TURN LEFT INTO VERMEULIN STREET, OFFLOAD, TURN LEFT INTO VAN DER WALT STREET, OFFLOAD, TURN RIGHT INTO BOOM STREET, OFFLOAD, TURN RIGHT INTO PRINSLOO STREET, OFFLOAD, PROCEED AND TURN RIGHT INTO BLOED STREET RETAIL PARK MAIN TAXI RANK, DROP OFF AND LOAD.

RETURN:

FROM BLOED STREET MAIN TAXI RANK, LOAD, TURN RIGHT INTO BLOED STREET, TURN RIGHT INTO PAUL KRUGER STREET, PROCEED STRAIGHT INTO MANSFIELD ROAD OR PAUL KRUGER STREET, PROCEED STRAIGHT INTO DF MALAN ROAD, TURN LEFT INTO R566, TURN RIGHT INTO M35 SOUTPAN ROAD, OFFLOAD, TURN LEFT INTO MOPANE ROAD, OFFLOAD, TURN RIGHT INTO COMMISIONER STREET, OFFLOAD, PROCEED AND TURN RIGHT INTO BUITERKANT STREET OFFLOAD, PROCEED AND TURN LEFT INTO RIETGAT MAIN TAXI RANK.

ALTERNATIVE RETURN:

FROM BLOED STREET MAIN TAXI RANK, LOAD, TURN RIGHT INTO BLOED STREET, TURN RIGHT INTO PAUL KRUGER STREET, PROCEED STRAIGHT INTO MANSFIELD ROAD OR PAULKRUGER STREET, PROCEED STRAIGHT INTO DF MALAN ROAD, TURN LEFT INTO R566, PROCEED STRAIGHT AND TURN LEFT INTO R80, PROCEED STRAIGHT INTO COMMISINER STREET, OFFLOAD, TURN RIGHT INTO BUITERKANT STREET, OFFLOAD, PROCEED AND TURN LEFT INTO RIETGAT MAIN TAXI RANK.

7.1.1.3 RIET-GAT TAXI RANK (MABOPANE) (Origin), PRETORIA BLOED STREET RETAIL PARK MAIN TAXI RANK (Destination) - GPTSH(SOLLDTA)3507(1001KJ1001MX00056716)FROM RIETGAT MAIN TAXI RANK, LOAD, TURN RIGHT INTO BUITERKANT STREET, PROCEEED AND TURN LEFT INTO COMMISIONER STREET, PROCEED STRAIGHT INTO R80, TURN LEFT INTO MOPANE ROAD, TURN RIGHT INTO SOUTPAN ROAD (M35), OFFLOAD, PROCEEED TO ONDERSTERPOORT HOSPITAL, OFFLOAD, TURN LEFT INTO R566, PROCEED AND TURN RIGHT INTO M1 SOUTH, PROCEED TO PRETORIA ROAD, DROP OFF AND LOAD, PROCEED AND TURN RIGHT INTO PAUL KRUGER STREET, OFFLOAD AND LOAD, TURN LEFT INTO BOOM STREET, OFFLOAD, TURN RIGHT INTO PRINSLOO STREET, OFFLOAD, TURN RIGHT INTO BLOED STREET, PROCEED AND TURN RIGHT INTO BLOED STREET MAIN TAXI RANK, DROP OFF AND LOAD.

RETURN:

FROM BLOED STREET MAIN TAXI RANK, LOAD, TURN RIGHT INTO BLOED STREET, TURN RIGHT INTO PAUL KRUGER STREET, PROCEED STRAIGHT INTO MANSFIELD ROAD OR PAULKRUGER STREET, OFFLOAD, PROCEED AND STRAIGHT INTO DF MALAN ROAD, TURN LEFT INTO R566, TURN RIGHT INTO M35 (SOUTPAN ROAD), OFFLOAD, TURN LEFT INTO MOPANE ROAD, OFFLOAD, TURN RIGHT INTO COMMISIONER STREET, OFFLOAD, PROCEED AND TURN RIGHT INTO BUITERKANT STREET, OFFLOAD, PROCEED AND TURN LEFT INTO RIETGAT MAIN TAXI RANK.

7.1.1.3 RIET-GAT TAXI RANK (MABOPANE) (Origin), BELLE OMBRE STATION MAIN TAXI RANK (Destination) -GPTSH(SOLLDTA)3506.A1(1001KJ1001RA00056715)ALTERNATIVE: FROM RIETGAT MAIN TAXI RANK, LOAD, TURN RIGHT INTO BUITERKANT STREET, PROCEED AND TURN LEFT INTO COMMISIONER STREET, PROCEED STAIGHT INTO R80, OFF RAMP AND TURN LEFT INTO BREMMER STREET, OFFLOAD, PROCEED AND TURN LEFT INTO MOOT STREET, OFFLOAD, TURN RIGHT INTO DF MALAN ROAD, OFFLOAD, PROCEED AND TURN LEFT INTO BOOM STREET, OFFLOAD, PROCEED AND TURN LEFT INTO COWIE STREET, PROCEED AND TURN RIGHT INTO BELLE OMBRE STATION MAIN TAXI RANK, DROP OFF AND LOAD.

RETURN:

FROM BELLE OMBRE MAIN TAXI RANK, LOAD, TURN LEFT INTO COWIE STREET, TURN RIGHT INTO BLOED STREET, PROCEED AND TURN RIGHT INTO DF MALAN ROAD, TURN LEFT INTO MABOPANE HIGH-WAY (R80), PROCEED STAIGHT INTO COMMISIONER STREET, OFFLOAD, PROCEED AND TURN RIGHT INTO BUITERKANT STREET, OFFLOAD, PROCEED AND TURN LEFT INTO RIETGAT MAIN TAXI RANK, DROP OFF AND LOAD.

7.1.1.3 RIET-GAT TAXI RANK (MABOPANE) (Origin), PRETORIA BELLE OMBRE MAIN TAXI RANK (Destination) -GPTSH(SOLLDTA)3506(1001KJ1001R800056714)FROM RIETGAT MAIN TAXI RANK, LOAD, TURN RIGHT INTO BUITERKANT STREET, PROCEED AND TURN LEFT INTO COMMISIONER STREET, PROCEED STRAIGHT INTO R80, OFF RAMP AND TURN LEFT INTO BREMMER STREET, OFFLOAD, PROCEED AND TURN LEFT INTO MOOT STREET, OFFLOAD, TURN RIGHT INTO DF MALAN ROAD, OFFLOAD, PROCEED AND TURN LEFT INTO BOOM STREET, OFFLOAD, PROCEED AND TURN LEFT INTO PORTGITER STREET, OFFLOAD, PROCEED AND TURN RIGHT INTO BELLE OMBRE PLAZA MAIN TAXI RANK, DROP OFF AND LOAD.

RETURN :

FROM BELLE OMBRE PLAZA MAIN TAXI RANK, LOAD, PROCEED STRAIGHT INTO SCHUBARD STREET, TURN RIGHT INTO BLOED STREET, PROCEED AND TURN RIGHT INTO DF MALAN ROAD, PROCEED AND TURN LEFT INTO R80, PROCEED STRAIGHT INTO COMMISSIONER STREET, OFFLOAD, PROCEED AND TURN RIGHT INTO BUITERKANT STREET, OFFLOAD, PROCEED AND TURN LEFT INTO RIETGAT MAIN TAXI RANK.

7.1.1.3 RIET-GAT TAXI RANK (MABOPANE) (Origin), PRETORIA BLOED STREET RETAIL PARK MAIN TAXI RANK (Destination) - GPTSH(SOLLDTA)3505.A3(1001KJ1001MX00056713)ALTERNATIVE :

FROM RIETGAT MAIN TAXI RANK, LOAD, TURN RIGHT INTO BUITERKANT STREET, PROCEED AND TURN LEFT INTO COMMISIONER STREET, PROCEED UNTIL R80, PROCEED STRAIGHT AND TURN RIGHT INTO DF MALAN ROAD, TURN LEFT INTO BOOM STREET, OFFLOAD, TURN RIGHT INTO SCHURBAT STREET, DROP OFF ONLY, TURN LEFT INTO VERMEULEN STREET, OFFLOAD, PROCEED AND TURN LEFT INTO BEATRIX STREET, OFFLOAD, PROCEED AND TURN LEFT INTO PROES STREET, OFFLOAD, TURN RIGHT INTO DU TOIT STREET, OFFLOAD, PROCEED STRAIGHT AND JOIN BLOED STREET, TURN RIGHT INTO BLOED STREET MAIN TAXI RANK. DROP OFF AND LOAD.

RETURN :

FROM BLOED MAIN TAXI RANK, LOAD, TURN RIGHT INTO BLOED STREET, TURN RIGHT INTO DF MALAN ROAD, TURN LEFT INTO R80, PROCEED STRAIGHT INTO COMMISSIONER STREET, PROCEED AND TURN RIGHT INTO BUITERKANT STREET, PROCEED AND TURN LEFT IINTO RIETGAT MAIN TAXI RANK. DROP OFF.

- 7.1.1.4 SOSHANGUVE RIETGAT MAIN TAXI RANK (Origin), Giyani Taxi Rank (Destination) -GPTSH(SOLLDTA)3526.INP(1001OK520AJX10119563)FROM RIETGAT TAXI RANK LOAD, TURN TURN LEFT INTO BUITEKANT STREET, TURN RIGHT INTO MASHMAID STREET, PROCEED STRAIGHT AND TURN LEFT INTO OUTLINE ROAD, PROCEED AND TURN RIGHT INTO LUCAS MANGOPE ROAD, PROCEED STRAIGHT UNTIL HAMMANSKRAAL AND TURN RIGHT INTO SAPS COLLEGE ROAD AND TURN RIGHT INTO R101, TURN LEFT INTO SECOND ROBOTS, PROCEED STRAIGHT AND TURN LEFT INTO N1 NORTH, PROCEED STRAIGHT AND PASS MANZOLE, MANTSOLE, OFF RAMP INTO MOKGOPONG, ON R101, PROCEED STRAIGHT ON MOKOPANE ON THABO MBEKI ROAD,PROCEED STRAIGHT ON R101 UNTIL POLOKWANE, PROCEED STRAIGHT IN GROBLER STREET, TURN LEFT INTO MOEKETSI ROAD, PROCEED STRIGHT INTO MAPALOLE AND PROCEED STRAIGHT INTO MAPAPATI VILLAGE, TURN RIGHT INTO GIYANE TAXI RANK LOFF LOAD AND LOAD AND RETURN BACK SAME ROUTE TO RIETGAT TAXI RANK.
- 7.1.1.4 SOSHANGUVE RIETGAT MAIN TAXI RANK (Origin), Kwamhlanga NU (Kwamahlanga) (Destination) -GPTSH(SOLLDTA)3527(1001OK8201D510119564)3527 FROM RIETGAT TAXI RANK LOAD TURN RIGHT INTO BUITEKANT STREET TURN LEFT INTO COMMISIONER TURNLEFT INTO MOPANE ROAD, TURN RIGHT INTO M35 SOUTPAN ROAD, TRUN LEFT INTO ROOIVAAL ROAD, TURN LEFT INTI WARMBATH ROAD, TURN LEFT INTO VAALMASDAL ROAD AND PASS VAALMANSDAL MILITARY BASE, PROCEED STRAIGHT AND TURN RIGHT INTO 573 ROAD MOLOTO ROAD, PROCEED STRAIGHT AND PASS MOLOTO PROCEED AND TURN INTO KWAMHLANGA TAXI RANK FROP OFF AND LOAD AND RETURN BACK SAME ROUTE TO RIETGAT TAXI RANK.
- 7.1.1.4 RIET-GAT TAXI RANK (MABOPANE) (Origin), SOSHANGUVE BLOCK NN (Destination) -GPTSH(SOLLDTA)3512.A1(1001KJ10020200057152)ALTERNATIVE:A1 FROM SOSHANGUVE RIETGAT MAIN TAXI RANK, LOAD, PROCEED STRAIGHT INTO CARAVAN ROAD, OFFLOAD AND LOAD, TURN LEFT BETWEEN BLOCK BB AND DD, OFFLOAD AND LOAD, TURN RIGHT INTO BLOCK DD, OFFLOAD AND LOAD, PROCEED AND MAKE A U-TURN AT END OF ROAD CIRCLE, DROP OFF AND LOAD,

RETURN

FROM BLOCK DD END OF ROAD CIRCLE, PROCEED AND TURN RIGHT BETWEEN BLOCK DD AND BB, OFFLOAD AND LOAD, PROCEED AND TURN LEFT INTO MASHAMAITE GARAGE ROAD, OFFLOAD AND LOAD, PROCEED AND TURN LEFT INTO BUITERKANT STREET, PROCEED AND TURN RIGHT INTO RIETGAT MAIN TAXI RANK, OFFLOAD AND LOAD.

- 7.1.1.4 SOSHANGUVE RIETGAT MAIN TAXI RANK (Origin), polokwane pick `n pay taxi rank (Pietersburg) (Destination) -GPTSH(SOLLDTA)3525.INP(10010K520AJX10119560)FROM RIETGAT TAXI RANK LOAD, TURN LEFT INTO BUITEKANT STREET, TURN RIGHT INTO MASHMAID STREET, PROCEED STRAIGHT AND TURN LEFT INTO OUTLINE ROAD, PROCEED AND TURN RIGHT INTO LUCAS MANGOPE ROAD, PROCEED STRAIGHT UNTIL HAMMANSKRAAL AND TURN RIGHT INTO SAPS COLLEGE ROAD AND TURN RIGHT INTO R101, TURN LEFT INTO SECOND ROBOTS, PROCEED STRAIGHT AND TURN LEFT INTO N1 NORTH, PROCEED STRAIGHT AND PASS MANZOLE, MANTSOLE, OFF RAMP INTO MOKGOPONG, ON R101, PROCEED STRAIGHT ON MOKOPANE ON THABO MBEKI ROAD, PROCEED STRAIGHT INTO RISSIK STREET,TURN RIGHT INTO PAUL KRUGER STREET UNTIL POLOKWANE PICK'N PAY TAXI RANK DROP OFF AND LOAD AND RETURN BACK SAME ROUTE TO RIETGAT TAXI RANK.
- 7.1.1.4 SOSHANGUVE RIETGAT MAIN TAXI RANK (Origin), polokwane pick 'n pay taxi rank (Pietersburg) (Destination) -GPTSH(SOLLDTA)3525.A1.INP(1001OK520AJX10119561)FROM RIETGAT TAXI RANK LOAD, TURN LEFT INTO BUITEKANT STREET, TURN RIGHT INTO MASHMAID STREET, PROCEED STRAIGHT AND TURN LEFT INTO OUTLINE ROAD, PROCEED AND TURN RIGHT INTO LUCAS MANGOPE ROAD, PROCEED STRAIGHT UNTIL HAMMANSKRAAL, PROCEED STRAIGHT ON LUCAS MANGOPE TURN RIGHT INTO TEMBA SHOPPING COMPLEX AND TURN RIGHT AN DPROCEED STRAIGHT ON LUCAS MANGOPE TURN RIGHT INTO TEMBA SHOPPING COMPLEX AND TURN RIGHT AN DPROCEED STRAIGHT SND TURN LEFT INTO R101, PASS MOKOPONG, PROCEED STRAIGHT ON MOKOPANE ON THABO MBEKI ROAD, PROCEED STRAIGHT ON R101 UNTIL POLOKWANE TURN LEFT INTO BOK STREET PROCEED STRAIGHT AND TURN RIGHT INTO RISSIK STREET, TURN RIGHT INTO PAUL KRUGER STREET UNTIL POLOKWANE PICK'N PAY TAXI RANK DROP OFF AND LOAD AND RETURN BACK SAME ROUTE TO RIETGAT TAXI RANK.

7.1.1.4 SOSHANGUVE RIETGAT MAIN TAXI RANK (Origin), polokwane pick 'n pay taxi rank (Pietersburg) (Destination) -GPTSH(SOLLDTA)3525.A2.INP(1001OK520AJX10119562)FROM RIETGAT TAXI RANK LOAD, TURN LEFT INTO BUITEKANT STREET, TURN LEFT INTO COMMISIONER STREET, TURN LEFT INTI MOPANE STREET TUTN LEFT INTO ROOIVAAL ROAD, TURN LEFT INTO BUILT ROAD, TURN LEFT INTO LESHOF ROAD, TURN LEFT INTO WARMBATH ROAD TURN LEFT INTO MARRY HILL ROAD, TURN LEFT INTO N1 NORTH, PROCEED STRAIGHT INTO POLOKWANE PICK'N PAY TAXI RANK AND RETURN BACK SAME ROUTE TO RIETGAT TAXI RANK.

1) AOGPGP0127034 2) SINAH BAFEDILE N	IOKOKA 3) 609 BLOCK MOKONE, STINKWATER,
5 8102050584081	HAMMANSKRAAL, 0400 SOSHANGUVE LOCAL &
	LONG DISTANCE TAXI ASSOCIATION
4) not available New OL	5) 1 x 15 (Seating)
6)	Gazette Number: GPGTSHW912 (18 Jul 2019)

7.1.) Proposed List of Routes

7.1.1.) Minibus taxi-type service

7.1.1.1. SOSHANGUVE RIETGAT MAIN TAXI RANK (Origin), SOSHANGUVE BLOCK F, G AND H. (TRANSFER) (Destination) -GPTSH(SOLLDTA)3501(1001OK10020W00056661)FROM RIETGAT MAIN TAXI RANK, LOAD, TURN RIGHT INTO BUITEKANT STREET, TURN LEFT INTO F WEST ROUTE, PROCEED STRAIGHT, TURN LEFT INTO OLD OFFICE ROAD, AT 3 WAY STOP TURN LEFT INTO TOTAL GARAGE ROAD BLOCK F, PROCEED STRAIGHT BETWEEN BLOCK F AND H, PROCEED STRAIGHT PASS FALALA UNTIL ENGEN GARAGE, BLOCK CC. RETURN BACK LOADING AND OFFLOADING, TURN LEFT INTO VILAKAZI ROAD, PROCEED STRAIGHT AND TURN RIGHT INTO COLLEGE ROAD PROCEED STRAIGHT UNTIL TRANSFER, DROP OFF AND LOAD ALONG THE ROUTE.

RETURN BACK THE SAME ROUTE TO RIETGAT MAIN TAXI RANK.

7.1.1.2. SOSHANGUVE RIETGAT MAIN TAXI RANK (Origin), SOSHANGUVE BLOCK F, G AND H. (TRANSFER) (Destination) - GPTSH(SOLLDTA)3501.A1(1001OK10020W00056663)ALTERNATIVE :A1

FROM RIETGAT MAIN TAXI RANK, LOAD, PROCEED STRAIGHT INTO CARAVAN ROAD, TURN RIGHT INTO BLOCK AA, DROP OFF AND LOAD, PROCEED INTO NYATHIKAZI ROAD. DROP OFF AND LOAD, PROCEED AND TURN LEFT INTO BUITEKANT STREET, DROP OFF AND LOAD, TURN LEFT INTO F WEST ROAD, DROP OFF AND LOAD, PROCEED STRAIGHT AND TURN LEFT INTO OLD OFFICE ROAD, AT 3 WAY STOP TURN LEFT INTO TOTAL GARAGE ROAD BLOCK F, PROCEED STRAIGHT BETWEEN BLOCK F AND H, PROCEED STRAIGHT PASS FALALA UNTIL ENGEN GARAGE, BLOCK CC. RETURN BACK LOADING AND OFFLOADING, TURN LEFT INTO VILAKAZI ROAD, PROCEED STRAIGHT AND TURN RIGHT INTO COLLEGE ROAD PROCEED STRAIGHT UNTIL TRANSFER, DROP OFF AND LOAD ALONG THE ROUTE.

7.1.1.3. RIET-GAT TAXI RANK (MABOPANE) (Origin), SOSHANGUVE BLOCK K, L AND M ENDING AT CIRCUIT OFFICE (Destination) - GPTSH(SOLLDTA)3501.A3(1001KJ10020X00056672)ALTERNATIVE:3 FROM RIETGAT MAIN TAXI RANK, LOAD, TURN RIGHT INTO BUITERKANT STREET, PROCEED AND TURN RIGHT INTO BLOCK K, DROP OFF AND LOAD, PROCEED STRAIGHT INTO BLOCK M, DROP OFF AND LOAD, PROCEED UNTIL SOSHANGUVE TSHWANE UNIVERSITY OF TECHNOLOGY, DROP OFF AND LOAD, TURN RIGHT INTO T.U.T ROAD, PROCEED UNTIL CIRCUIT OFFICE, DROP OFF AND LOAD.

RETURN:

FROM CIRUIT OFFICE, LOAD, PROCEED STRAIGHT UNTIL T.U.T MAIN GATE, DROP OFF AND LOAD, PROCEED AND TURN RIGHT INTO PHILLIP ROAD, TURN RIGHT INTO BLOCK V V, PROCEED WITHIN BLOCK V V, TURN RIGHT INTO PHILLIP ROAD, PROCEED UNTIL TRANSFER ROAD, DROP OFF AND LOAD, PROCEED STRAIGHT AND RETURN BACK TO RIERGAT MAIN TAXI RANK.

7.1.1.4. RIET-GAT TAXI RANK (MABOPANE) (Origin), SOSHANGUVE BLOCK K, L AND M ENDING AT CIRCUIT OFFICE (Destination) - GPTSH(SOLLDTA)3501.A4(1001KJ10020X00056674)ALTERNATIVE:A4 FROM RIETGAT MAIN TAXI RANK, LOAD, TURN RIGHT INTO BUITERKANT STREET, PROCEED AND TURN RIGHT UNTIL BLOCK K (POWER STATION) PROCEED WITHIN BLOCK K, PROCEED AND PASS MASHIGO FUNERAL UNDERTAKER, PROCEED TURN RIGHT AT KALALA SHOPPING CENTRE (HILTOP), PROCEED STRAIGHT UNTIL T.JUNCTION AND TURN LEFT INTO T.U.T ROAD, TURN RIGHT AND PROCEED TOWARDS T.U.T MAIN GATE, PROCEED AND TURN LEFT INTO PHILLIP ROAD, DROP OFF AND LOAD, TURN RIGHT INTO BLOCK V V, PROCEED WITHIN BLOCK V V, TURN RIGHT INTO PHILLIP ROAD, PROCEED UNTIL TRANSFER ROAD, DROP OFF AND LOAD,

PROCEED STRAIGHT AND RETURN BACK TO RIERGAT MAIN TAXI RANK.

7.1.1.5. RIET-GAT TAXI RANK (MABOPANE) (Origin), ROSSLYN MAIN TAXI RANK (Destination) -

GPTSH(SOLLDTA)3502(1001KJ1001Q600056680)NO INFORMATION ON ARTA FORM FROM REITGAT MAIN TAXI RANK, LOAD, TURN RIGHT INTO BUITERKANT STREET, PROCEED AND PASS COMMISIONER STREET, TURN RIGHT INTO RUTH FIRST STREET, TURN LEFT INTO M17, TURN LEFT INTO M20 (HEBRON ROAD), PROCEED AND TURN RIGHT INTO M20 (ROSSLYN ROAD), TURN RIGHT INTO KITSHOFF STREET, DROP OFF ONLY, TURN LEFT INTO PIET RAUTERNBACH STREET, DROP OFF ONLY, TURN LEFT INTO R566, DROP OFF, TURN RIGHT INTO HARDIE MULLER STREET, DROP OFF, PROCEED AND TURN RIGHT INTO FRANCE DU TOIT STREET, DROP OFF, PROCEED UNTIL BMW FACTORY, DROP OFF, TURN RIGHT INTO COR DELFOS STREET, DROP OFF, TURN RIGHT INTO HENDRIC VAN ECK STREET, DROP OFF, PROCEED AND TURN RIGHT INTO ERNEST OPPENHEIMER STREET, DROP OFF, PROCEED AND TURN RIGHT INTO PRETORIUS STREET, PROCEED AND TURN RIGHT INTO M20 (ROSSLYN ROAD), PROCEED AND TURN RIGHT INTO PIET PRETORIUS STREET, PROCEED AND TURN RIGHT INTO M20 (ROSSLYN MAIN TAXI RANK, DROP OFF AND LOAD. RETURN FROM ROSSLYN MAIN TAXI RANK, TURN LEFT INTO PIET PRETORIUS STREET, TURN LEFT INTO M20

ROSSLYN MAIN TAXI RANK, TURN LEFT INTO PIET PRETORIUS STREET, TURN LEFT INTO M20 ROSSLYN ROAD, PROCEED AND TURN LEFT M20 (HEBRON ROAD), TURN RIGHT INTO M17, PROCEED AND TURN RIGHT INTO RUTH FIRST ROAD, TURN LEFT INTO BUITEKANT STREET, PROCEED STRAIGHT TO RIETGAT MAIN TAXI RANK DROP OFF AND LOAD.

7.1.1.6. RIET-GAT TAXI RANK (MABOPANE) (Origin), AKASIA STATION MAIN TAXI RANK (Destination) -GPTSH(SOLLDTA)3503(1001KJ10020Y00056685)FROM RIETGAT MAIN TAXI RANK, LOAD, TURN RIGHT INTO BUITEKANT STREET, PROCEED AND PASS COMMISIONER STREET, TURN RIGHT INTO RUTH FIRST STREET, TURN LEFT INTO M17, TURN LEFT INTO M20 (HEBRON ROAD), PROCEED AND TURN RIGHT INTO M20 (ROSSLYN ROAD), TURN RIGHT INTO PIET PRETORIUS STREET, PROCEED AND TURN LEFT INTO DE-WAAL STREET, TURN RIGHT INTO DOREEN LAAN STREEET, PROCEED AND TURN LEFT INTO FRED OTTO STREET, PROCEED AND ENTER AKASIA STATION MAIN TAXI RANK, DROP OFF AND LOAD.

RETURN USING SAME ROUTE

7.1.1.7. RIET-GAT TAXI RANK (MABOPANE) (Origin), PRETORIA BLOED STREET RETAIL PARK MAIN TAXI RANK (Destination) - GPTSH(SOLLDTA)3505(1001KJ1001MX00056687)FROM RIETGAT MAIN TAXI RANK, LOAD, TURN RIGHT INTO BUITERKANT STREET, PROCEED AND TURN LEFT INTO COMMISIONER STREET, PROCEED STRAIGHT INTO R80, PROCEED STRAIGHT AND TURN RIGHT INTO DF MALAN ROAD, TURN LEFT INTO BOOM STREET, OFFLOAD, TURN RIGH INTO SCHURBAT STREET, DROP OFF ONLY, TURN LEFT INTO VERMEULEN STREET, DROP OFF, TURN LEFT INTO VAN DER- WALT STREET, DROP OFF ONLY, TURN RIGHT INTO BOOM STREET, DROP OFF, TURN RIGHT INTO PRINSLO STREET, TURN RIGHT INTO BLOED STREET, PROCEED AND TURN RIGHT INTO BLOED STREET RETAIL PARK MAIN TAXI RANK. DROP OFF AND LOAD.

RETURN :

FROM BLOED MAIN TAXI RANK, LOAD, TURN RIGHT INTO BLOED STREET, TURN RIGHT INTO DF MALAN ROAD, TURN LEFT INTO R80, PROCEED STRAIGHT INTO COMMISSIONER STREET, PROCEED AND TURN RIGHT INTO BUITERKANT STREET, PROCEED AND TURN LEFT IINTO RIETGAT MAIN TAXI RANK. DROP OFF.

7.1.1.8. RIET-GAT TAXI RANK (MABOPANE) (Origin), PRETORIA BLOED STREET RETAIL PARK MAIN TAXI RANK (Destination) - GPTSH(SOLLDTA)3505.A1(1001KJ1001MX00056690)A1 ALTERNATIVE:A1 FROM RIETGAT MAIN TAXI RANK, LOAD, TURN RIGHT INTO BUITERKANT STREET, PROCEED AND TURN LEFT INTO COMMISIONER STREET, PROCEED STRAIGHT INTO R80, PROCEED STRAIGHT AND TURN RIGHT INTO DF MALAN ROAD, TURN LEFT INTO BOOM STREET, OFFLOAD, TURN RIGHT INTO SCHUBARD STREET, OFFLOAD, TURN LEFT INTO VERMEULEN STREET, OFFLOAD, TURN LEFT INTO DU TOIT STREET, OFFLOAD, PROCEED AND TURN LEFT INTO BLOED STREET, OFFLOAD, PROCEED AND TURN RIGHT INTO BLOED STREET RETAIL PARK MAIN TAXI RANK, DROP OFF AND LOAD.

RETURN:

FROM BLOED MAIN TAXI RANK, LOAD, TURN RIGHT INTO BLOED STREET, TURN RIGHT INTO DF MALAN ROAD, TURN LEFT INTO R80, PROCEED STRAIGHT INTO COMMISSIONER STREET, PROCEED AND TURN RIGHT INTO BUITERKANT STREET, PROCEED AND TURN LEFT IINTO RIETGAT MAIN TAXI RANK. DROP OFF.

7.1.1.9. RIET-GAT TAXI RANK (MABOPANE) (Origin), WONDERPARK SHOPPING COMPLEX TAXI RANK (Destination) -GPTSH(SOLLDTA)3504(1001KJ1001UM00056697)FROM RIETGAT MAIN TAXI RANK, LOAD, TURN RIGHT INTO BUITEKANT STREET, PROCEED AND PASS COMMISIONER STREET, TURN RIGHT INTO RUTH FIRST STREET, TURN LEFT INTO M17, TURN LEFT INTO M20 (HEBRON ROAD), PROCEED AND TURN RIGHT INTO M20 (ROSSLYN ROAD), TURN RIGHT INTO PIET PRETORIUS STREET, PROCEED AND TURN LEFT INTO DE-WAAL STREET, TURN RIGHT INTO DOREEN LAAN STREEET, TURN LEFT INTO FIRST AVENUE, TURN RIGHT INTO REGINALD LAAN STREET, TURN LEFT INTO DALE LAAN, DROP OFF AND LOAD, PROCEED TO AKASIA MUNICIPALITY OFFICES, OFFLOAD AND LOAD, TURN RIGHT INTO HENDRICK STREET, TURN LEFT INTO

WONDERPARK SHOPPING COMPLEX, OFFLOAD AND LOAD.

RETURN BACK USING THE SAME ROUTE.

7.1.1.1 RIET-GAT TAXI RANK (MABOPANE) (Origin), PRETORIA BLOED STREET RETAIL PARK MAIN TAXI RANK (Destination) - GPTSH(SOLLDTA)3505.A4(1001KJ1001MX00056702)ALTERNATIVE:A4 FROM RIETGAT MAIN TAXI RANK, LOAD, TURN RIGHT INTO BUITERKANT STREET, PROCEED AND TURN LEFT INTO COMMISIONER STREET, PROCEED STRAIGHT INTO R80, PROCEED AND TURN RIGHT INTO DF MALAN ROAD, TURN LEFT INTO BOOM STREET, OFFLOAD, PROCEED AND TURN RIGHT INTO PAUL KRUGER, OFFOAD, TURNLEFT INTO VERMEULIN STREET, OFFLOAD, TURN LEFT INTO VANDER WALT STREET, OFFLOAD, TURN RIGHT INTO BOOM STREET, OFFLOAD, TURN RIGHT INTO PRINSLO STREET, PROCEED AND TURN RIGHT INTO BLOED STREET RATEIL PARK MAIN TAXI RANK.

RETURN :

FROM BLOED MAIN TAXI RANK, LOAD, TURN RIGHT INTO BLOED STREET, TURN RIGHT INTO DF MALAN ROAD, TURN LEFT INTO R80, PROCEED STRAIGHT INTO COMMISSIONER STREET, PROCEED AND TURN RIGHT INTO BUITERKANT STREET, PROCEED AND TURN LEFT IINTO RIETGAT MAIN TAXI RANK. DROP OFF.

7.1.1.1 RIET-GAT TAXI RANK (MABOPANE) (Origin), PRETORIA BLOED STREET RETAIL PARK MAIN TAXI RANK (Destination) - GPTSH(SOLLDTA)3505.A5(1001KJ1001MX00056709)ALTERNATIVE :A5 FROM RIETGAT MAIN TAXI RANK, LOAD, TURN RIGHT INTO BUITERKANT STREET, PROCEED AND TURN LEFT INTO COMMISIONER STREET, PROCEED STRAIGHT INTO R80, PROCEED AND OFF-RAMP LEFT INTO BREMMER STREET, OFFLOAD, PROCEED AND TURN LEFT INTO MOOT STREET, OFFLOAD, TURN RIGHT INTO DF MALAN ROAD, OFFLOAD, PROCEED AND TURN LEFT INTO BOOM STREET, OFFLOAD, PROCEED AND TURN RIGHT INTO PRINSLO STREET, OFFLOAD, TURN RIGHT INTO BLOED STREET, PROCEED AND TURN RIGHT INTO BLOED STREET MAIN TAXI RANK.

RETURN :

FROM BLOED MAIN TAXI RANK, LOAD, TURN RIGHT INTO BLOED STREET, TURN RIGHT INTO DF MALAN ROAD, TURN LEFT INTO R80, PROCEED STRAIGHT INTO COMMISSIONER STREET, PROCEED AND TURN RIGHT INTO BUITERKANT STREET, PROCEED AND TURN LEFT IINTO RIETGAT MAIN TAXI RANK. DROP OFF.

7.1.1.1 RIET-GAT TAXI RANK (MABOPANE) (Origin), SOSHANGUVE BLOCK HH (Destination) -GPTSH(SOLLDTA)3510(1001KJ10021100056710)FROM RIETGAT MAIN TAXI RANK, LOAD, TURN LEFT INTO BUITEKANT STREET, PROCEED TO BLOCK IA TO FF, DROP OFF AND LOAD, PROCEED TO BLOCK LL AND GG, OFFLOAD AND LOAD, PROCEED TO BLOCK JJ AND HH, DROP OFF AND LOAD, TURN RIGHT INTO BLOCK HH, DROP OFF AND LOAD,

RETURN:

FROM SOSHANGUVE BLOCK HH, LOAD, PROCEED AND TURN LEFT INTO LERATO BOTTLE STORE ROAD, OFFLOAD AND LOAD, TURN LEFT INTO BUITEKANT STREET, LOAD AND OFFLOAD, PROCEED AND TURN RIGHT INTO RIETGAT MAIN TAXI RANK.

7.1.1.1 SOSHANGUVE RIETGAT MAIN TAXI RANK (Origin), SOSHANGUVE BLOCK F, G AND H. (TRANSFER) (Destination) -GPTSH(SOLLDTA)3501.A2(10010K10020W00056711)ALTERNATIVE : FROM REITGAT MAIN TAXI RANK, LOAD, TURN RIGHT INTO BUITEKANT STREET, TURN LEFT AT GARDEN CENTRE, PROCEED STRAIGHT AND TURN LEFT INTO TOTAL GARAGE ROAD, PROCEED AND TURN RIGHT INTO HALALA ROAD, TURN RIGHT INTO COLLEGE ROAD. PROCEED STRAIGHT UNTIL TRANSFER, DROP OFF AND LOAD ALONG THE ROUTE.

RETURN BACK THE SAME ROUTE TO RIETGAT MAIN TAXI RANK.

7.1.1.1 RIET-GAT TAXI RANK (MABOPANE) (Origin), PRETORIA BLOED STREET RETAIL PARK MAIN TAXI RANK (Destination) - GPTSH(SOLLDTA)3505.A2(1001KJ1001MX00056712)ALTERNATIVE: FROM RIETGAT MAIN TAXI RANK, LOAD, TURN RIGHT INTO BUITERKANT STREET, PROCEED AND TURN LEFT INTO COMMISIONER STREET, PROCEED STRAIGHT INTO R80, PROCEED STRAIGHT AND TURN RIGHT INTO DF MALAN, TURN LEFT INTO BOOM STREET, DROP OFF, TURN RIGH INTO SCHURBAT STREET, DROP OFF ONLY, TURN LEFT INTO VERMEULEN STREET, DROP OFF, PROCEED STRAIGHT AND TURN LEFT INTO BEATRIX STREET, DROP OFF, TURN RIGHT INTO DR SAVAGE ROAD, DROP OFF, PROCEED AND TURN RIGHT INTO BLOED STREET, DROP OFF, PROCEED AND TURN RIGHT INTO BLOED STREET MAIN TAXI RANK, DROP OFF AND LOAD.

RETURN :

FROM BLOED MAIN TAXI RANK, LOAD, TURN RIGHT INTO BLOED STREET, TURN RIGHT INTO DF MALAN ROAD,

TURN LEFT INTO R80, PROCEED STRAIGHT INTO COMMISSIONER STREET, PROCEED AND TURN RIGHT INTO BUITERKANT STREET, PROCEED AND TURN LEFT IINTO RIETGAT MAIN TAXI RANK. DROP OFF.

7.1.1.1 RIET-GAT TAXI RANK (MABOPANE) (Origin), PRETORIA BLOED STREET RETAIL PARK MAIN TAXI RANK (Destination) - GPTSH(SOLLDTA)3505.A3(1001KJ1001MX00056713)ALTERNATIVE : FROM RIETGAT MAIN TAXI RANK, LOAD, TURN RIGHT INTO BUITERKANT STREET, PROCEED AND TURN LEFT INTO COMMISIONER STREET, PROCEED UNTIL R80, PROCEED STRAIGHT AND TURN RIGHT INTO DF MALAN ROAD, TURN LEFT INTO BOOM STREET, OFFLOAD, TURN RIGHT INTO SCHURBAT STREET, DROP OFF ONLY, TURN LEFT INTO VERMEULEN STREET, OFFLOAD, PROCEED AND TURN LEFT INTO BEATRIX STREET, OFFLOAD, PROCEED AND TURN LEFT INTO PROES STREET, OFFLOAD, TURN RIGHT INTO DU TOIT STREET, OFFLOAD, PROCEED STRAIGHT AND JOIN BLOED STREET, TURN RIGHT INTO BLOED STREET MAIN TAXI RANK. DROP OFF AND LOAD.

RETURN :

FROM BLOED MAIN TAXI RANK, LOAD, TURN RIGHT INTO BLOED STREET, TURN RIGHT INTO DF MALAN ROAD, TURN LEFT INTO R80, PROCEED STRAIGHT INTO COMMISSIONER STREET, PROCEED AND TURN RIGHT INTO BUITERKANT STREET, PROCEED AND TURN LEFT IINTO RIETGAT MAIN TAXI RANK. DROP OFF.

7.1.1.1 RIET-GAT TAXI RANK (MABOPANE) (Origin), PRETORIA BELLE OMBRE MAIN TAXI RANK (Destination) -GPTSH(SOLLDTA)3506(1001KJ1001R800056714)FROM RIETGAT MAIN TAXI RANK, LOAD, TURN RIGHT INTO BUITERKANT STREET, PROCEED AND TURN LEFT INTO COMMISIONER STREET, PROCEED STRAIGHT INTO R80, OFF RAMP AND TURN LEFT INTO BREMMER STREET, OFFLOAD, PROCEED AND TURN LEFT INTO MOOT STREET, OFFLOAD, TURN RIGHT INTO DF MALAN ROAD, OFFLOAD, PROCEED AND TURN LEFT INTO BOOM STREET, OFFLOAD, PROCEED AND TURN LEFT INTO PORTGITER STREET, OFFLOAD, PROCEED AND TURN RIGHT INTO BELLE OMBRE PLAZA MAIN TAXI RANK, DROP OFF AND LOAD.

RETURN :

FROM BELLE OMBRE PLAZA MAIN TAXI RANK, LOAD, PROCEED STRAIGHT INTO SCHUBARD STREET, TURN RIGHT INTO BLOED STREET, PROCEED AND TURN RIGHT INTO DF MALAN ROAD, PROCEED AND TURN LEFT INTO R80, PROCEED STRAIGHT INTO COMMISSIONER STREET, OFFLOAD, PROCEED AND TURN RIGHT INTO BUITERKANT STREET, OFFLOAD, PROCEED AND TURN LEFT INTO RIETGAT MAIN TAXI RANK.

7.1.1.1 RIET-GAT TAXI RANK (MABOPANE) (Origin), BELLE OMBRE STATION MAIN TAXI RANK (Destination) - GPTSH(SOLLDTA)3506.A1(1001KJ1001RA00056715)ALTERNATIVE:

FROM RIETGAT MAIN TAXI RANK, LOAD, TURN RIGHT INTO BUITERKANT STREET, PROCEED AND TURN LEFT INTO COMMISIONER STREET, PROCEED STAIGHT INTO R80, OFF RAMP AND TURN LEFT INTO BREMMER STREET, OFFLOAD, PROCEED AND TURN LEFT INTO MOOT STREET, OFFLOAD, TURN RIGHT INTO DF MALAN ROAD, OFFLOAD, PROCEED AND TURN LEFT INTO BOOM STREET, OFFLOAD, PROCEED AND TURN LEFT INTO COWIE STREET, PROCEED AND TURN RIGHT INTO BELLE OMBRE STATION MAIN TAXI RANK, DROP OFF AND LOAD.

RETURN:

FROM BELLE OMBRE MAIN TAXI RANK, LOAD, TURN LEFT INTO COWIE STREET, TURN RIGHT INTO BLOED STREET, PROCEED AND TURN RIGHT INTO DF MALAN ROAD, TURN LEFT INTO MABOPANE HIGH-WAY (R80), PROCEED STAIGHT INTO COMMISIONER STREET, OFFLOAD, PROCEED AND TURN RIGHT INTO BUITERKANT STREET, OFFLOAD, PROCEED AND TURN LEFT INTO RIETGAT MAIN TAXI RANK, DROP OFF AND LOAD.

7.1.1.1 RIET-GAT TAXI RANK (MABOPANE) (Origin), PRETORIA BLOED STREET RETAIL PARK MAIN TAXI RANK (Destination) - GPTSH(SOLLDTA)3507(1001KJ1001MX00056716)FROM RIETGAT MAIN TAXI RANK, LOAD, TURN RIGHT INTO BUITERKANT STREET, PROCEEED AND TURN LEFT INTO COMMISIONER STREET, PROCEED STRAIGHT INTO R80, TURN LEFT INTO MOPANE ROAD, TURN RIGHT INTO SOUTPAN ROAD (M35), OFFLOAD, PROCEEED TO ONDERSTERPOORT HOSPITAL, OFFLOAD, TURN LEFT INTO R566, PROCEED AND TURN RIGHT INTO M1 SOUTH, PROCEED TO PRETORIA ROAD, DROP OFF AND LOAD, PROCEED AND TURN RIGHT INTO PAUL KRUGER STREET, OFFLOAD AND LOAD, TURN LEFT INTO BOOM STREET, OFFLOAD, TURN RIGHT INTO PRINSLOO STREET, OFFLOAD, TURN RIGHT INTO BLOED STREET, PROCEED AND TURN RIGHT INTO STREET MAIN TAXI RANK, DROP OFF AND LOAD.

RETURN:

FROM BLOED STREET MAIN TAXI RANK, LOAD, TURN RIGHT INTO BLOED STREET, TURN RIGHT INTO PAUL KRUGER STREET, PROCEED STRAIGHT INTO MANSFIELD ROAD OR PAULKRUGER STREET, OFFLOAD, PROCEED AND STRAIGHT INTO DF MALAN ROAD, TURN LEFT INTO R566, TURN RIGHT INTO M35 (SOUTPAN ROAD), OFFLOAD, TURN LEFT INTO MOPANE ROAD, OFFLOAD, TURN RIGHT INTO COMMISIONER STREET, OFFLOAD, PROCEED AND TURN RIGHT INTO BUITERKANT STREET, OFFLOAD, PROCEED AND TURN LEFT INTO RIETGAT MAIN TAXI RANK. 7.1.1.1 RIET-GAT TAXI RANK (MABOPANE) (Origin), PRETORIA BLOED STREET RETAIL PARK MAIN TAXI RANK (Destination) - GPTSH(SOLLDTA)3507.A1(1001KJ1001MX00056717)ALTERNATIVE:

FROM RIETGAT MAIN TAXI RANK, LOAD, TURN RIGHT INTO BUITERKANT STREET, PROCEEED, TURN LEFT INTO COMMISIONER STREET, PROCEED STRAIGHT INTO R80, TURN LEFT INTO MOPANE ROAD, TURN RIGHT INTO SOUTPAN ROAD (M35), OFFLOAD, PROCEEED TO ONDERSTERPOORT HOSPITAL, OFFLOAD, TURN LEFT INTO R556, PROCEED AND TURN RIGHT INTO M1, PROCEED AND PASS PRETORIA ROAD, DROP OFF AND LOAD, PROCEED AND TURN RIGHT INTO PAUL KRUGER STREET, DROP OFF AND LOAD, PROCEED AND TURN LEFT INTO VERMEULIN STREET, OFFLOAD, TURN LEFT INTO VAN DER WALT STREET, OFFLOAD, TURN RIGHT INTO BOOM STREET, OFFLOAD, TURN RIGHT INTO PRINSLOO STREET, OFFLOAD, PROCEED AND TURN RIGHT INTO BLOED STREET RETAIL PARK MAIN TAXI RANK, DROP OFF AND LOAD.

RETURN:

FROM BLOED STREET MAIN TAXI RANK, LOAD, TURN RIGHT INTO BLOED STREET, TURN RIGHT INTO PAUL KRUGER STREET, PROCEED STRAIGHT INTO MANSFIELD ROAD OR PAUL KRUGER STREET, PROCEED STRAIGHT INTO DF MALAN ROAD, TURN LEFT INTO R566, TURN RIGHT INTO M35 SOUTPAN ROAD, OFFLOAD, TURN LEFT INTO MOPANE ROAD, OFFLOAD, TURN RIGHT INTO COMMISIONER STREET, OFFLOAD, PROCEED AND TURN RIGHT INTO BUITERKANT STREET OFFLOAD, PROCEED AND TURN LEFT INTO RIETGAT MAIN TAXI RANK.

ALTERNATIVE RETURN:

FROM BLOED STREET MAIN TAXI RANK, LOAD, TURN RIGHT INTO BLOED STREET, TURN RIGHT INTO PAUL KRUGER STREET, PROCEED STRAIGHT INTO MANSFIELD ROAD OR PAULKRUGER STREET, PROCEED STRAIGHT INTO DF MALAN ROAD, TURN LEFT INTO R566, PROCEED STRAIGHT AND TURN LEFT INTO R80, PROCEED STRAIGHT INTO COMMISINER STREET, OFFLOAD, TURN RIGHT INTO BUITERKANT STREET, OFFLOAD, PROCEED AND TURN LEFT INTO RIETGAT MAIN TAXI RANK.

7.1.1.2 RIET-GAT TAXI RANK (MABOPANE) (Origin), PRETORIA BLOED STREET RETAIL PARK MAIN TAXI RANK (Destination) - GPTSH(SOLLDTA)3507.A3(1001KJ1001MX00056719)ALTERNATIVE: FROM RIETGAT MAIN TAXI RANK, LOAD, TURN RIGHT INTO BUITEKANT STREET, PROCEED AND TURN LEFT INTO RUTH FIRST ROAD, PROCEED TO BLOCK UU, WW, LKK, LOAD, PROCEED AND TURN LEFT INTO M20

INTO RUTH FIRST ROAD, PROCEED TO BLOCK UU, WW, LKK, LOAD, PROCEED AND TURN LEFT INTO M20, LOAD, TURN RIGHT INTO BLOCK XX, LOAD, TURN RIGHT INTO THAPELO KHUNGWANA FUNERAL PARLOUR, LOAD, TURN RIGHT WITHIN BLOCK XX AND PROCEED TO WHITE HOUSE, LOAD, PROCEED TO BIG TIME CELL C, LOAD, TURN RIGHT INTO LETLAPENG PASSAGE, LOAD, TURN LEFT NEXT TO MASHIPISANE SHOP, LOAD, TURN RIGHT INTO UMPHOKO STREET, LAOD, TURN RIGHT INTO UMPHAFA STREET, LAOD, TURN LEFT INTO RETHUSASECHABA TUCK SHOP, LOAD, PROCEED TO THANDABANTU TUCK SHOP, LOAD, TURN AT PAULINE TACK SHOP, LOAD, TURN RIGHT INTO M20, TURN LEFT INTO READ, TURN RIGHT INTO BLOED STREET, OFFLOAD, TURN RIGHT INTO PRINSLOO STREET, OFFLOAD, TURN RIGHT INTO BLOED STREET, OFFLOAD, TURN RIGHT INTO BLOED STREET MAIN TAXI RANK. OFFLOAD AND LOAD.

RETURN:

FROM BLOED STREET MAIN TAXI RANK, LOAD, TURN RIGHT INTO BLOED STREET, TURN RIGHT INTO DF MALAN ROAD, TURN LEFT INTO R80, PROCEED AND TURN LEFT INTO M20 (HEBRON ROAD), TURN LEFT INTO BLOCK XX, OFFLOAD, TURN RIGHT INTO THAPELO KHUNGWANA FUNERAL PARLOUR, OFFLOAD, TURN RIGHT AND PROCEED STRAIGHT TO WHITE HOUSE, OFFLOAD, PROCEED TO BIG TIME CELL C, OFFLOAD, TURN RIGHT AND TURN LEFT INTO LETLAPENG, OFFLOAD, TURN LEFT NEXT TO MASHIPISANE SHOP, OFFLOAD, TURN RIGHT INTO UMPHOKO STREET, OFFLOAD, TURN RIGHT INTO UMPHAFA STREET, OFFLOAD, TURN LEFT AND RIGHT INTO RETHUSASECHABA TUCK SHOP, OFFLOAD, PROCEED TO THANDABANTU TUCK SHOP OFFLOAD, MAKE A U-TURN TURN AT PAULINE TACK SHOP, TURN LEFT INTO M20, PROCEED AND TURN RIGHT INTO BLCKS UU AND WW, PROCEED STRAIGHT INTO BUITEKANT STREET, PROCEED AND CROSS COMMISSIONER STREET, PROCEED AND TURN LEFT INTO RIETGAT MAIN TAXI RANK. OFFLOAD AND LOAD.

7.1.1.2 SOSHANGUVE RIETGAT MAIN TAXI RANK (Origin), SOSHANGUVE BLOCK NN (Destination) -GPTSH(SOLLDTA)3508(1001OK10020200056720)FROM SOSHANGUVE RIETGAT MAIN TAXI RANK, LOAD, TURN LEFT INTO BUITEKANT STREET, PROCEED AND TURN LEFT INTO MASHAMAITE ROAD, TURN RIGHT INTO BUS DEPOT ROAD, TURN LEFT INTO BLOCK NN, DROP OFF AND LOAD,

RETURN

FROM SOSHANGUVE BLOCK NN, LOAD, TURN RIGHT INTO LUCAS MANGOPE HIGH-WAY, DROP OFF AND LOAD, TURN RIGHT INTO BUITEKANT STREET, TURN RIGHT INTO SOSHANGUVE RIETGAT MAIN TAXI RANK.

7.1.1.2 SOSHANGUVE RIETGAT MAIN TAXI RANK (Origin), SOSHANGUVE APLA SECTION (Destination) -GPTSH(SOLLDTA)3509(10010K10021000056721)FROM RIETGAT MAIN TAXI RANK, LOAD, TURN LEFT INTO BUITEKANT STREET, PROCEED STRAIGHT TO BLOCK IA AND FF, DROP OFF AND LOAD, PROCEED TO BLOCK LL AND GG, DROP OFF AND LOAD, PROCEED TO BLOCK JJ AND HH, DROP OFF AND LOAD, TURN LEFT INTO BLOCK JJ, PROCEED STRAIGHT UNTIL SOSHANGUVE APLA SECTION, DROP OFF AND LOAD,

RETURN BACK USING THE SAME ROUTE

7.1.1.2 RIET-GAT TAXI RANK (MABOPANE) (Origin), SOSHANGUVE BLOCK F, G AND H. (TRANSFER) (Destination) -GPTSH(SOLLDTA)3511(1001KJ10020W00056722)3511 FROM REITGAT MAIN TAXI RANK, LOAD, TURN RIGHT INTO BUITERKANT STREET, DROP OFF AND LOAD, TURN LEFT INTO GARDEN CENTER ROAD, OFFLOAD AND LOAD, PROCEED BETWEEN BLOCK AA AND F, OFFLOAD AND LOAD, TURN LEFT INTO TOTAL GARAGE ROAD, OFFLOAD AND LOAD, TURN RIGHT INTO HALALA ROAD, DROP OFF AND LOAD, PROCEED AND TURN RIGHT INTO COLLEGE ROAD, PROCEED UNTIL TRANSFER, OFFLOAD AND LOAD.

RETURN BACK THE SAME ROUTE

7.1.1.2 RIET-GAT TAXI RANK (MABOPANE) (Origin), SOSHANGUVE BLOCK F, G AND H. (TRANSFER) (Destination) -GPTSH(SOLLDTA)3512(1001KJ10020W00056726)FROM SOSHANGUVE REITGAT MAIN TAXI RANK, LOAD, PROCEED STRAIGHT INTO CARAVAN ROAD, TURN LEFT INTO SOSHANGUVE BLOCK BB, PROCEED ACROSS FOURWAY STOP, PROCEED INTO BLOCK DD, OFFLOAD AND OFFLOAD, PROCEED AND MAKE A U-TURN AT CIRCLE, OFFLOAD AND LOAD.

RETURN USING SAME ROUTE:

3512.A1 ALTERNATIVE:A1

FROM SOSHANGUVE RIETGAT MAIN TAXI RANK, LOAD, PROCEED STRAIGHT INTO CARAVAN ROAD, OFFLOAD AND LOAD, TURN LEFT BETWEEN BLOCK BB AND DD, OFFLOAD AND LOAD, TURN RIGHT INTO BLOCK DD, OFFLOAD AND LOAD, PROCEED AND MAKE AU-TURN AT END OF ROAD CIRCLE, DROP OFF AND LOAD,

RETURN

FROM BLOCK DD END OF ROAD CIRCLE, PROCEED AND TURN RIGHT BETWEEN BLOCK DD AND BB, OFFLOAD AND LOAD, PROCEED AND TURN LEFT INTO MASHAMAITE GARAGE ROAD, OFFLOAD AND LOAD, PROCEED AND TURN LEFT INTO BUITERKANT STREET, PROCEED AND TURN RIGHT INTO RIETGAT MAIN TAXI RANK, OFFLOAD AND LOAD.

7.1.1.2 RIET-GAT TAXI RANK (MABOPANE) (Origin), SOSHANGUVE BLOCK P AND Y (Destination) -GPTSH(SOLLDTA)3513(1001KJ10021200056728)FROM SOSHANGUVE RETGAT MAIN TAXI RANK, LOAD, TURN LEFT INTO BUITEKANT STREET, PROCEED AND TURN RIGHT IN TO MASHAMAITE GARAGE ROAD, OFFLOAD AND LOAD, PROCEED AND TURN RIGHT INTO BLOCK SS, OFFLOAD AND LOAD, PROCEED STRAIGHT AND TURN LEFT INTO BLOCK P, OFFLOAD AND LOAD, PROCEED STRAIGHT INTO BLOCK Y, DROP OFF AND LOAD, TURN LEFT WITHIN BLOCK Y, OFFLOAD AND LOAD,

RETURN

FROM SOSHANGUVE BLOCK Y, LOAD, PROCEED INTO BLOCK P, TURN LEFT INTO MASHAMAITE ROAD, OFFLOAD AND LOAD, TURN LEFT INTO BUITERKANT STREET, OFFLOAD AND LOAD, PROCEED AND TURN RIGHT INTO RIETGAT MAIN TAXI RANK, DROP OFF AND LOAD.

7.1.1.2 RIET-GAT TAXI RANK (MABOPANE) (Origin), SOSHANGUVE BLOCK MM (Destination) -GPTSH(SOLLDTA)3514(1001KJ10021300056729)FROM SOSHANGUVE RETGAT MAIN TAXI RANK, LOAD, TURN LEFT INTO BUITEKANT STREET, PROCEED AND TURN RIGHT IN TO MASHAMAITE GARAGE ROAD, OFFLOAD AND LOAD, PROCEED AND TURN RIGHT INTO BLOCK SS, OFFLOAD AND LOAD, PROCEED STRAIGHT AND TURN LEFT INTO BLOCK P, OFFLOAD AND LOAD, PROCEED STRAIGHT INTO BLOCK Y, DROP OFF AND LOAD, TURN LEFT WITHIN BLOCK Y, OFFLOAD AND LOAD, PROCEED STRAIGHT AND TURN LEFT AT INTERSECTION, TURN LEFT INTO BLOCK MM, DROP OFF AND LOAD WITHIN BLOCK MM.

RETURN USING SAME ROUTE (OFFLOAD AND LOAD ALL THE WAY)

- 7.1.1.2 RIET-GAT TAXI RANK (MABOPANE) (Origin), SOSHANGUVE BLOCK KK, R, S, X AND P (Destination) -GPTSH(SOLLDTA)3515(1001KJ10021400056731)FROM RIETGAT MAIN TAXI RANK, LOAD, PROCEED AND TURN LEFT INTO BUITEKANT STREET, TURN RIGHT INTO MASHAMAITE ROAD, PROCEED TO BLOCK KK, OFFLOAD AND LOAD, TURN LEFT INTO BLOCK KK, TURN LEFT INTO SOUTPAN ROAD, PROCEED AND TURN RIGHT BETWEEEN BLOCK S AND R, OFFLOAD AND LOAD, PROCEED AND TURN RIGHT BETWEEEN BLOCK R AND X, OFFLOAD AND LOAD, PROCEED AND TURN RIGHT BETWEEEN BLOCK R AND LOAD, PROCEED AND CROSS SOUTPAN ROAD, PROCEED STRAIGHT INTO MASHAMAITE ROAD, TURN LEFT INTO BUITEKANT STREET, OFFLOAD AND LOAD, PROCEED AND TURN RIGHT INTO MASHAMAITE ROAD, TURN LEFT INTO BUITEKANT STREET, OFFLOAD AND LOAD, PROCEED AND TURN RIGHT INTO RIETGAT MAIN TAXI RANK.
- 7.1.1.2 RIET-GAT TAXI RANK (MABOPANE) (Origin), SOSHANGUVE BLOCK X (Destination) -GPTSH(SOLLDTA)3516(1001KJ10021500056733)FROM RIETGAT MAIN TAXI RANK, LOAD, TURN LEFT INTO BUITEKANT STREET, TURN RIGHT INTO MASHAMAITE ROAD, OFFLOAD AND LOAD, PROCEED TO BLOCK KK,

OFFLAOD AND LOAD, PROCEED AND TURN LEFT INTO M35, PROCEED AND TURN RIGHT BETWEEN BLOCK S AND R, PROCEED STRAIGHT AND ENTER SOSHANGUVE BLOLCK X, PROCEED AND CIRCULATE WITHIN BLOCK X, OFFLOAD AND LOAD,

RETURN WITH THE SAME ROUTE BACK TO RIETGAT TAXI RANK, OFFLOADING AND LOAD ALL THE WAY.

7.1.1.2 RIET-GAT TAXI RANK (MABOPANE) (Origin), SOSHANGUVE BLOCK S AND W (Destination) -GPTSH(SOLLDTA)3517(1001KJ10021600056734)FROM RIETGAT MAIN TAXI RANK, LOAD, PROCEED AND TURN LEFT INTO BUITEKANT STREET, TURN RIGHT INTO MASHAMAITE ROAD, PROCEED TO KK, OFFLOAD AND LOAD, PROCEED AND TURN LEFT INTO SOUTPAN ROAD (M35), OFFLOAD AND LOAD, TURN RIGHT AND PROCEED BETWEEN BLOCK S AND R, OFFLOAD AND LOAD, TURN LEFT BETWEEN BLOCK S AND W, PROCEED AND TURN RIGHT INTO BLOCK W, OFFLOAD AND LOAD,

RETURN

FROM SOSHANGUVE BLOCK S AND W, LOAD, PROCEED AND TURN RIGHT BETWEEN S AND R, OFFLOAD AND LOAD, PROCEED AND TURN LEFT INTO SOUTPAN ROAD, OFFLOAD AND LOAD, TURN RIGHT INTO MASHAMAITE ROAD, OFFLOAD AND LOAD, TURN RIGHT INTO BUITEKANT ROAD, OFFLOAD AND LOAD, PROCEED AND TURN RIGHT INTO RIETGAT MAIN TAXI RANK, OFFLOAD AND LOAD

7.1.1.3 RIET-GAT TAXI RANK (MABOPANE) (Origin), SOSHANGUVE BLOCK FF, GG AND PP (Destination) -GPTSH(SOLLDTA)3518(1001KJ10021700056735)FROM RIETGAT MAIN TAXI RANK, LOAD, PROCEED AND TURN LEFT INTO BUITEKANT STREET, PROCEED AND TURN RIGHT INTO MASHAMAITE STREET, OFFLOAD AND LOAD, TURN LEFT INTO BLOCK FF, OFFLOAD AND LOAD, PROCEED AND TURN LEFT BETWEEN BLOCK FF AND GG, OFFLOAD AND LAOD, TURN RIGHT INTO BLOCK GG, OFFLOAD AND LOAD, PROCEED AND TURN RIGHT MANGOPE HIGHWAY, PROCEED AND TURN LEFT BETWEEN BLOCK HH AND CHRIS- HANI, OFFLOAD AND LOAD, PROCEED AND TURN RIGHT INTO BLOCK PP, OFFLOAD AND LOAD,

RETURN

FROM SOSHANGUVE CHRIS HANI (BLOCK PP), LOAD, PROCEED TO BLOCK HH, OFFLOAD AND LOAD, TURN LEFT BETWEEN BLOCK HH AND JJ, OFFLOAD AND LOAD, PROCEED STRAIGHT INTO BUITEKANT STREET, OFFLOAD AND LOAD, PROCEED AND TURN RIGHT INTO RIETGAT MAIN TAXI RANK, OFFLOAD AND LOAD.

7.1.1.3 RIET-GAT TAXI RANK (MABOPANE) (Origin), SOSHANGUVE BLOCK T AND V (Destination) -GPTSH(SOLLDTA)3519(1001KJ10021800056736)FROM RIETGAT MAIN TAXI RANK, LOAD, PROCEED AND TURN LEFT INTO BUITEKANT STREET, PROCEED AND TURN RIGHT INTO MASHAMAITE STREET, PROCEED AND TURN LEFT INTO SOUTPAN ROAD, PROCEED STRAIGHT UNTIL STOOTSKOOL, OFFLOAD AND LOAD, TURN RIGHT INTO HAMMANSKRAAL ROAD, TURN LEFT INTO BLOCK T, OFFLOAD AND LOAD, PROCEED AND TURN RIGHT INTO BLOCK V, OFFLOAD AND LOAD,

RETURN

FROM SOSHANGUVE BLOCK V, PROCEED AND TURN RIGHT INTO HAMMANSKRAAL ROAD, PROCEED AND TURN LEFT INTO BLOCKS W, R, X, Y, P, S, MM, OFFLOAD AND LOD, TURN RIGHT INTO SOUTPAN ROAD, TURN LEFT INTO MASHAMAITE ROAD, PROCEED STRAIGHT AND TURN RIGHT INTO RIETGAT MAIN TAXI RANK, OFFLOAD AND LOAD, ALL THE WAY.

7.1.1.3 RIET-GAT TAXI RANK (MABOPANE) (Origin), SOSHANGUVE BLOCK T AND V (Destination) -GPTSH(SOLLDTA)3520(1001KJ10021800056737)FROM RIETGAT MAIN TAXI RANK, LOAD, TURN LEFT INTO BUITEKANT STREET, PROCEED AND TURN RIGHT INTO MASHAMAITE ROAD, PROCEED STRAIGHT UNTIL BLOCK DD CROSSROAD, TURN LEFT INTO BLOCK FF OUTLINE, PROCEED AND TURN RIGHT INTO HAMMANSKRAL ROAD, PROCEED AND TURN LEFT INTO BLOCK T, OFFLOAD AND LOAD, PROCEED AND TURN RIGHT INTO BLOCK V, PROCEED AND TURN RIGHT INTO HAMMANSKRAAL ROAD,

RETURN

ROM SOSHANGUVE BLOCK V, PROCEED AND TURN RIGHT INTO HAMMANSKRAAL ROAD, PROCEED AND TURN LEFT INTO BLOCKS W, R, X, Y, P, S, MM, OFFLOAD AND LOD, TURN RIGHT INTO SOUTPAN ROAD, TURN LEFT INTO MASHAMAITE ROAD, PROCEED STRAIGHT AND TURN RIGHT INTO RIETGAT MAIN TAXI RANK, OFFLOAD AND LOAD, ALL THE WAY.

7.1.1.3 SOSHANGUVE RIETGAT MAIN TAXI RANK (Origin), Kwamhlanga NU (Kwamahlanga) (Destination) -GPTSH(SOLLDTA)3527(10010K8201D510119564)3527 FROM RIETGAT TAXI RANK LOAD TURN RIGHT INTO BUITEKANT STREET TURN LEFT INTO COMMISIONER TURNLEFT INTO MOPANE ROAD, TURN RIGHT INTO M35 SOUTPAN ROAD, TRUN LEFT INTO ROOIVAAL ROAD, TURN LEFT INTI WARMBATH ROAD, TURN LEFT INTO VAALMASDAL ROAD AND PASS VAALMANSDAL MILITARY BASE, PROCEED STRAIGHT AND TURN RIGHT INTO 573 ROAD MOLOTO ROAD, PROCEED STRAIGHT AND PASS MOLOTO PROCEED AND TURN INTO KWAMHLANGA TAXI RANK FROP OFF AND LOAD AND RETURN BACK SAME ROUTE TO RIETGAT TAXI RANK.

- 7.1.1.3 RIET-GAT TAXI RANK (MABOPANE) (Origin), SOUTPAN TEMPORARY ALLOCATED TAXI RANK (Destination) -GPTSH(SOLLDTA)3521(1001KJ10021900056738)FROM RIETGAT MAIN TAXI RANK, LOAD, PROCEED AND TURN LEFT INTO BUITEKANT STREET, PROCEED AND TURN RIGHT INTO MASHAMAITE ROAD, PROCEED STRAIGHT UNTIL BLOCK DD CROSSROAD, TURN LEFT INTO BLOCK FF OUTLINE, PROCEED AND TURN RIGHT INTO HAMMANSKRAL ROAD, TURN LEFT INTO M35, PROCEED STRAIGHT UNTIL SOUTPAN TRADING STORE, OFFLOAD AND LOAD, TURN RIGHT INTO SOSHANGUVE SOUTPAN SECTION, PROCEED TO SOUTPAN TEMPORARY ALLOCATED TAXI RANK, DROP OFF AND LOAD. RETURN USING SAME ROUTE:
- 7.1.1.3 RIET-GAT TAXI RANK (MABOPANE) (Origin), GA-RANKUWA MAIN TAXI RANK (Destination) -GPTSH(SOLLDTA)3522(1001KJ10021A00056739)FROM RIETGAT MAIN TAXI RANK, LOAD, TURN RIGHT INTO BUITERKANT STREET, PROCEED AND TURN RIGHT INTO COMMISIONER STREET, PROCEED UNTIL WALTER GARAGE, TURN LEFT BETWEEN BLOCK A AND B, DROP OFF ONLY, PROCEED INTO GARANKUWA ZONE 16, PROCEED TO RAMOGODU SECTION, OFFLOAD, TURN LEFT INTO TAILUS STATION, OFFLOAD, PROCEED AND TURN RIGHT INTO HOSPITAL ROAD, OFFLOAD, PROCEED AND TURN LEFT INTO GEORGE MOKHARI HOSPITAL MAIN TAXI RANK, DROP OFF AND LOAD.

RETURN BACK THE SAME ROUTE.

- 7.1.1.3 RIET-GAT TAXI RANK (MABOPANE) (Origin), GA-RANKUWA GEORGE MUKHARI HOSPITAL TAXI RANK (Destination) - GPTSH(SOLLDTA)3522.A1(1001KJ1001ON00056740)ALTERNATIVE: FROM RIETGAT MAIN TAXI RANK, LOAD, TURN RIGHT INTO BUITERKANT STREET, PROCEED AND TURN RIGHT INTO COMMISIONER STREET, PROCEED UNTIL WALTER GARAGE, TURN LEFT BETWEEN BLOCK A AND B, PROCEED UNTIL OLD BUS TERMINUS, TURN LEFT AND PROCEED AND PROCEED AND TURN RIGHT INTO LOVEDAY STREET AT TRAFFIC CIRCLE, TURN LEFT INTO MORULA SUN ROAD, PROCEED TO HEBRON ROAD, DROP OFF ONLY, PROCEED AND TURN LEFT INTO OK SHOPPING CENTRE, DROP OFF ONLY, PROCEED STRAIGHT AND JOIN GEORGE MOKHARI ROAD, PROCEED STRAIGHT AND TURN LEFT INTO GEORGE MOKHARI HOSPITAL MAIN TAXI RANK. DROP OFF AND LOAD, RETURN BACK USING SAME ROUTE.
- 7.1.1.3 RIET-GAT TAXI RANK (MABOPANE) (Origin), Ga-Rankuwa Hospital (Ga-Rankuwa) (Destination) -GPTSH(SOLLDTA)3522.A2(1001KJ1000MP00056741)ALTERNATIVE: FROM REITGAT MAIN TAXI RANK, LOAD, TURN RIGHT INTO BUITERKANT STREET, TURN RIGHT INTO RUTH FIRST ROAD, TURN LEFT INTO M17, PROCEED STRAIGHT AND TURN RIGHT INTO GEORGE MOKHARI ROAD, PROCEED AND TURN RIGHT INTO GEORGE MOKHARI MAIN TAXI RANK ENTER MAIN TAXI RANK, DROP OFF AND LOAD,

RETURN BACK USING THE SAME ROUTE.

- 7.1.1.3 RIET-GAT TAXI RANK (MABOPANE) (Origin), SOSHANGUVE EXTENTION 10, 12 AND 13 (Destination) -GPTSH(SOLLDTA)3523.A1(1001KJ10021C00056744)ALTERNATIVE: FROM RIETGAT MAIN TAXI RANK, LOAD, TURN RIGHT INTO BUITERKANT STREET, TURN RIGHT INTO RUTH FIRST STREET, OFFLOAD AND LOAD, TURN LEFT INTO M17, OFFLOAD AND LOAD, PROCEED STRAIGHT BETWEEN BLOCK TT AND EXTENTION 1, OFFLOAD AND LOAD, PROCEED AND TURN LEFT IKNTO HEBRON ROAD, OFFLOAD AND LOAD, TURN LEFT INTO EXTENTION 13 AND 12, DROP OFF AND LOAD, PROCEED AND TURN LEFT INTO EXTENTION 10, DROP OFF AND LOAD, PROCEED AND TURN RIGHT INTO KGETHEGO DAY CARE CENTRE ROAD, OFFLOAD AND LOAD, PROCEED TO AYANDA DAY CARE CENTRE, OFFLOAD AND LOAD, RETURN BACK USING THE SAME ROUTE.
- 7.1.1.3 RIET-GAT TAXI RANK (MABOPANE) (Origin), WONDERBOOM STATION MAIN TAXI RANK (Destination) -GPTSH(SOLLDTA)3524(1001KJ1001U300056747)FROM RIETGAT MAIN TAXI RANK, LOAD, TURN RIGHT INTO BUITERKANT STREET, TURN LEFT INTO COMMISIONER STREET, OFF- RAMP INTO R566 (ROSSLYN ROAD), TURN RIGHT INTO WILLEM KRUYWAGEL ROAD, DROP OFF AND LOAD, PROCEED AND TURN LEFT INTO DAAN DEWAT NEL ROAD, OFFLOAD AND LOAD, PROCEED AND TURN LEFT INTO GERRIET MARITZ STREET, OFFLOAD AND LOAD, PROCEED AND TO OK SHOPPING COMPLEX, OFFLOAD AND LOAD, PROCEED INTO GERITZ MARITZ STREET, OFFLOAD AND LOAD, TURN RIGHT INTO KOOS DELAREY STREET, OFFLAOD AND LOAD, TURN LEFT INTO RACHEL- DE BEER STREET, DROP OFF AND LOAD, PROCEED UNTIL WONDERBOOOM STATION MAIN TAXI RANK, DROP OFF AND LOAD.

RETURN:

FROM WONERBOOM MAIN TAXI RANK, LOAD, TURN RIGHT INTO RACHEL DE-BEER STREET, TURN LEFT INTO KOOS DELAREY ROAD, PROCEED AND TURN RIGHT INTO DAAN DE-WET NEL SREET, TURN LEFT INTO WILLEM KRYWAGEL ROAD, TURN RIGHT AND JOIN R566, PROCEED AND ON RAMP LEFT ONTO R80, PROCED INTO COMMISSIONER STREET, OFFLOAD, TURN RIGHT INTO BUITERKANT STREET, OFFLOAD, PROCEED AND TURN LEFT INTO RIETGAT MAIN TAXI RANK, OFFLOAD AND LAOD,

7.1.1.4 RIET-GAT TAXI RANK (MABOPANE) (Origin), SOSHANGUVE BLOCK NN (Destination) -

GPTSH(SOLLDTA)3512.A1(1001KJ10020Z00057152)ALTERNATIVE:A1 FROM SOSHANGUVE RIETGAT MAIN TAXI RANK, LOAD, PROCEED STRAIGHT INTO CARAVAN ROAD, OFFLOAD AND LOAD, TURN LEFT BETWEEN BLOCK BB AND DD, OFFLOAD AND LOAD, TURN RIGHT INTO BLOCK DD, OFFLOAD AND LOAD, PROCEED AND MAKE A U-TURN AT END OF ROAD CIRCLE, DROP OFF AND LOAD,

RETURN

FROM BLOCK DD END OF ROAD CIRCLE, PROCEED AND TURN RIGHT BETWEEN BLOCK DD AND BB, OFFLOAD AND LOAD, PROCEED AND TURN LEFT INTO MASHAMAITE GARAGE ROAD, OFFLOAD AND LOAD, PROCEED AND TURN LEFT INTO BUITERKANT STREET, PROCEED AND TURN RIGHT INTO RIETGAT MAIN TAXI RANK, OFFLOAD AND LOAD.

- 7.1.1.4 SOSHANGUVE RIETGAT MAIN TAXI RANK (Origin), polokwane pick `n pay taxi rank (Pietersburg) (Destination) -GPTSH(SOLLDTA)3525.INP(10010K520AJX10119560)FROM RIETGAT TAXI RANK LOAD, TURN LEFT INTO BUITEKANT STREET, TURN RIGHT INTO MASHMAID STREET, PROCEED STRAIGHT AND TURN LEFT INTO OUTLINE ROAD, PROCEED AND TURN RIGHT INTO LUCAS MANGOPE ROAD, PROCEED STRAIGHT UNTIL HAMMANSKRAAL AND TURN RIGHT INTO SAPS COLLEGE ROAD AND TURN RIGHT INTO R101, TURN LEFT INTO SECOND ROBOTS, PROCEED STRAIGHT AND TURN LEFT INTO N1 NORTH, PROCEED STRAIGHT AND PASS MANZOLE, MANTSOLE, OFF RAMP INTO MOKGOPONG, ON R101, PROCEED STRAIGHT ON MOKOPANE ON THABO MBEKI ROAD, PROCEED STRAIGHT INTO RISSIK STREET,TURN RIGHT INTO PAUL KRUGER STREET UNTIL POLOKWANE PICK'N PAY TAXI RANK DROP OFF AND LOAD AND RETURN BACK SAME ROUTE TO RIETGAT TAXI RANK.
- 7.1.1.4 SOSHANGUVE RIETGAT MAIN TAXI RANK (Origin), polokwane pick 'n pay taxi rank (Pietersburg) (Destination) -GPTSH(SOLLDTA)3525.A1.INP(10010K520AJX10119561)FROM RIETGAT TAXI RANK LOAD, TURN LEFT INTO BUITEKANT STREET, TURN RIGHT INTO MASHMAID STREET, PROCEED STRAIGHT AND TURN LEFT INTO OUTLINE ROAD, PROCEED AND TURN RIGHT INTO LUCAS MANGOPE ROAD, PROCEED STRAIGHT UNTIL HAMMANSKRAAL, PROCEED STRAIGHT ON LUCAS MANGOPE TURN RIGHT INTO TEMBA SHOPPING COMPLEX AND TURN RIGHT AN DPROCEED STRAIGHT SND TURN LEFT INTO R101, PASS MOKOPONG, PROCEED STRAIGHT ON MOKOPANE ON THABO MBEKI ROAD, PROCEED STRAIGHT ON R101 UNTIL POLOKWANE TURN LEFT INTO BOK STREET PROCEED STRAIGHT AND TURN RIGHT INTO R101, PASS KORPONG, PROCEED STRAIGHT ON MOKOPANE ON THABO MBEKI ROAD, PROCEED STRAIGHT ON R101 UNTIL POLOKWANE TURN LEFT INTO BOK STREET PROCEED STRAIGHT AND TURN RIGHT INTO RISSIK STREET, TURN RIGHT INTO PAUL KRUGER STREET UNTIL POLOKWANE PICK'N PAY TAXI RANK DROP OFF AND LOAD AND RETURN BACK SAME ROUTE TO RIETGAT TAXI RANK.
- 7.1.1.4 SOSHANGUVE RIETGAT MAIN TAXI RANK (Origin), polokwane pick 'n pay taxi rank (Pietersburg) (Destination) -GPTSH(SOLLDTA)3525.A2.INP(10010K520AJX10119562)FROM RIETGAT TAXI RANK LOAD, TURN LEFT INTO BUITEKANT STREET, TURN LEFT INTO COMMISIONER STREET, TURN LEFT INTI MOPANE STREET TUTN LEFT INTO ROOIVAAL ROAD, TURN LEFT INTO BUILT ROAD, TURN LEFT INTO LESHOF ROAD, TURN LEFT INTO WARMBATH ROAD TURN LEFT INTO MARRY HILL ROAD, TURN LEFT INTO N1 NORTH, PROCEED STRAIGHT INTO POLOKWANE PICK'N PAY TAXI RANK AND RETURN BACK SAME ROUTE TO RIETGAT TAXI RANK.
- 7.1.1.4 SOSHANGUVE RIETGAT MAIN TAXI RANK (Origin), Giyani Taxi Rank (Destination) -GPTSH(SOLLDTA)3526.INP(10010K520AJX10119563)FROM RIETGAT TAXI RANK LOAD, TURN TURN LEFT INTO BUITEKANT STREET, TURN RIGHT INTO MASHMAID STREET, PROCEED STRAIGHT AND TURN LEFT INTO OUTLINE ROAD, PROCEED AND TURN RIGHT INTO LUCAS MANGOPE ROAD, PROCEED STRAIGHT UNTIL HAMMANSKRAAL AND TURN RIGHT INTO SAPS COLLEGE ROAD AND TURN RIGHT INTO R101, TURN LEFT INTO SECOND ROBOTS, PROCEED STRAIGHT AND TURN LEFT INTO N1 NORTH, PROCEED STRAIGHT AND PASS MANZOLE, MANTSOLE, OFF RAMP INTO MOKGOPONG, ON R101, PROCEED STRAIGHT ON MOKOPANE ON THABO MBEKI ROAD,PROCEED STRAIGHT ON R101 UNTIL POLOKWANE, PROCEED STRAIGHT IN GROBLER STREET, TURN LEFT INTO MOEKETSI ROAD, PROCEED STRIGHT INTO MAPALOLE AND PROCEED STRAIGHT INTO MAPAPATI VILLAGE, TURN RIGHT INTO GIYANE TAXI RANK LOFF LOAD AND LOAD AND RETURN BACK SAME ROUTE TO RIETGAT TAXI RANK.
- 7.1.1.4 RIET-GAT TAXI RANK (MABOPANE) (Origin), SOSHANGUVE EXTENSION 10 (Destination) -GPTSH(SOLLDTA)3523(1001KJ10021B00056742)FROM REITGAT MAIN TAXI RANK, LOAD, TURN RIGHT INTO BUITEKANT STREET, TURN RIGHT INTO RUTH FIRST ROAD, TURN LEFT INTO M17, TURN LEFT INTO BLOCK TT SHOPPING COMPLEX, PROCEED TO REFITLHILEPELE PRIMARY SCHOOL, OFFLOAD AND LOAD, TURN RIGHT INTO COLLEN TAVERN, OFFLOAD AND LOAD, TURN LEFT INTO MADIBA PRIMARY SCHOOL, OFFLOAD AND LOAD, PROCEED AND PASS DITAUNG SECTION NEXT TO ZCC CHURCH, TURN RIGHT INTO EXTENTION 3, OFFLOAD AND LOAD, PROCEED STRAIGHT UNTIL M20 CROSS ROAD, TURN RIGHT INTO KOPANONG RAILWAY STATION, DROP OFF AND LOAD, TURN RIGHT INTO SOSHANGUVE EXTENTION 4, DROP OFF AND LOAD, PROCEED TO PHOMOLONG STATION, OFFLOAD AND LOAD, TURN LEFT INTO M20, PROCEED UNTIL SOSHANGUVE EXTENTION 5, DROP OFF AND LOAD, TURN LEFT INTO SOSHANGUVE EXTENTION 9, DROP OFF AND LOAD, TURN RIGHT INTO EXTENTION 10, DROP OFF AND LOAD, PROCEED STRAIGHT AND PASS

TUMISANG DAY CARE CENTRE. PROCEED TO BOIPELO DAY CARE CENTRE, DROP OFF AND LOAD, PROCEED TO KGETHEGO DAY CARE CENTRE, DROP OFF AND LOAD, PROCEED TO AYANDA PRIMARY SCHOOL, OFFLOAD AND LOAD, PROCEED TO NEW SOUTH AFRICA HARDWARE, OFFLOAD AND LOAD, TURN LEFT INTO SOSHANGUVE EXTENTION 2, OFFLOAD AND LOAD, PROCEED AND TURN RIGHT INTO ITUMELENG PRIMARY SCHOOL ROAD, DROP OFF AND LOAD, TURN LEFT INTO SEKHIKHUNI STREET, PROCEED STRAIGHT AND JOIN M17, DROP OFF AND LOAD,

RETURN BACK THE SAME ROUTE

1) AOGPGP012703	7 2) DANIEL MPATOLELE THABA	3) 6468 KHUMALO STREET, MAMELODI WEST,
4	8711095621086	TSHWANE, 0122 MAMELODI AMALGAMATED TAXI
		ASSOCIATION
not available	New OL	5) 1 x 15 (Seating)
6)		Gazette Number: GPGTSHW912 (18 Jul 2019)

7.1.) Proposed List of Routes

7.1.1.) Minibus taxi-type service

- 7.1.1.1. DENNEBOOM/MAMELODI EAST TAXI RANK (Origin), Cullinan (Oak Ave & R513) (Destination) -GPTSH(MATA)1930(1001QA1000Q210120460)FROM DENNEBOOM/ MAMELODI EAST TAXI RANK LOAD, TURN RIGHT INTO TSAMAYA ROAD, PROCEED AND TURN LEFT INTO BAVIAAN ROAD, PROCEED AND RIGHT INTO CULLINAN ROAD, PROCEED STRAIGHT INTO CULLINAN SHOPPING CENTRE DROP OFF AND LOAD, AND RETURN BACK SAME ROUTE TO DENNEBOOM /MAMELODI EAST TAXI RANK.
- 7.1.1.2. DENNEBOOM STATION MAIN TAXI RANK (Origin), DENNILTON MAIN TAXI RANK* (Destination) -GPSTH(MATA)1933 (1001MY10020G00170533)FROM DENNEBOOM/ MAMELODI EAST TAXI RANK LOAD, TURN RIGHT INTO TSAMAYA ROAD, PROCEED AND TURN LEFT INTO BAVIAAN ROAD, PROCEED STRAIGHT AND JOIN MOLOTO, PROCEED AND PASS MOLOTO VILLAGE, PROCEED AND TURN LEFT INTO KWAMHLANGA TAXI RANK, OFF LOAD AND RETURN BACK TO MOLOTO ROAD, PROCEED AND TURN RIGHT INTO DENNILTON ROAD, PROCEED AND OFFF LOAD AT MOTHETSI SHOPPING CENTER, PHILADELPHIA HOSPITAL, TURN RIGHT INTO VERINA ROAD, TURN LEFT INTO DENNILTON TAXI RANK, OFFLOAD AND LOAD

RETURN BACK SAME ROUTE TO DENNEBOOM /MAMELODI EAST TAXI RANK.

7.1.1.3. DENNEBOOM\MAMELODI MAIN TAXI RANK (Origin), CENTURION TAXI RANK (Destination) -GPTSH(MATA)1935(1001P91001KT00170561)ALTERNATIVE: From N1 turn left into Rigel Avenue, turn right into Rigel Avenue proceed straight and turn left into Nepture street proceed and turn left into Orion street and turn right into Muskejaad street proceed turn right into Cliff street proceed into Skilpal street proceed and turn left into Elephant street proceed and turn left into Cliff street.

Proceed and off rand into Delmas Road turn right into Hans strydom proceed and join M10 Sunderland Ridge turn left into Kruger Avenue turn right into Hofmeyer turn left into Botha Avenue proceed and turn right into M19 Cantonment Road.

Proceed and join Rabie proceed and turn left into Jean Avenue proceed and turn right into Hendrick Verwoed Avenue. Proceed and turn left into Embarkment road proceed and turn right into Gordon Hood and turn left into Heuwel Avenue proceed and turn right into Mike Crawford street proceed into Centurion taxi rank.

RETURN ROUTE FROM CENTURION TO MAMELODI

Nellmapius to John Voster.

From Centurion main taxi rank proceed and turn right into South street proceed and turn right into Heuwel street proceed and turn left into John Voster proceed and turn left into Nellmapius road proceed straight pass R21 proceed and turn left into Delmas Road proceed and turn right into N1 north proceed and join N4 proceed and turn left into Water Meyer proceed and join Watloo Road proceed and turn right into Tsamaya Road, proceed and turn right into Denneboom main taxi rank.

7.1.1.4. Silverton (Old Pretoria Rd) (Origin), EASTLYN PLAZA MAIN TAXI RANK (Destination) -GPTSH(MATA)1936(1000PH1001TZ00170565)From Silverton station on Moreleta street proceed straight towards west turn right into Dykor street proceed straight, turn left into Stormvoel street proceed straight turn right into Malgas road and turn left into East Lynn taxi rank. Drop off and load all the way. B. From Silverton station on Moreleta street towards west proceed straight turn right into Cresswell street proceed turn left into koedoespoort street proceed straight into Baviaanspoort road and turn left into Malgas street and turn left into East Lynn taxi tank. Drop off and load all the way.

7.1.1.5. Silverton (Old Pretoria Rd) (Origin), Silverton (Old Pretoria Rd) (Destination) -

GPTSH(MATA)1937(1000PH1000PH00170570)FROM SILVERTON RAILWAY STATION TO AROUND SILVERTON AREA

From Silverton station on Moreleta street towards west proceed straight turn left into Cresswell street proceed turn right into Pretoria Road proceed straight turn left into Cussonia street proceed straight turn left into Onida street proceed join

Fakkel street proceed straight turn left into Moreleta street to Silverton station load and off load. Drop off and load all the way.

B. From Silverton station on Moreleta street toward west into Dykor street proceed straight turn left into Pretoria street proceed and turn right into Fakkel street proceed and turn left into President street proceed straight turn left into Van wyk street proceed straight turn left into Jansmyn street proceed and turn right into Fountain street proceed turn left into Moreleta street. Proceed up to Silverton station informal taxi rank, drop off and load all the way.

7.1.1.6. DENNEBOOM\MAMELODI MAIN TAXI RANK (Origin), DE LA REY (Lyttleton Manor) (Destination) -

GPTSH(MATA)1938(1001P91372YD00170574)ALTERNATIVE

From Denneboom – Simon Ver Mooten turn left proceed – drop and load on corner Hans Strydom (M10) and R104 (Bronkhorstpruit) proceed straight drop and load into Mooiplaas A.H. proceed into Pienaarspoort A.H. area drop and load proceed and turn right on R515 (R25) Kempton park.

Proceed into Bapsfontein A.H. Road. Proceed drop & load in Donkerhoek A.H. area proceed drop/load in Boschkop A.H. area proceed drop/load in Kanana informal settlement area.

Proceed and turn left into R25 drop/load on Rietfontein A.H. area proceed drop/load in Dorstfontein A.H. area proceed drop/load in Vaalbank A.H. area. Proceed and turn left into Dela Ray street proceed turn right into Lamhan street informal taxi rank.

Return the same route drop off and load all the way.

RETURN ROUTE

From Onbekend informal taxi rank proceed straight on R25 Bronkhorstpruit Road proceed and pass corner M6 and R25 informal taxi rank proceed on R25 north and turn left into R515 (R25) proceed and turn left into R104 proceed and turn right into Hans Strydom proceed into Mamelodi East taxi rank drop off and load all the way.

7.1.1.7. DENNEBOOM/MAMELODI EAST TAXI RANK (Origin), SOSHANGUVE (SOSHANGUVE) (Destination) -GPTSH(MATA)1936A(1001QA1000MW00170899)From Denneboom Taxi Rank in Mamelodi via Stormvoel Road into N1 High way join to Bakwena Platinum Road- join Mabopane High Way (R80) – join Commissioner Street- proceed and turn right into Buitekant Street – proceed and turn left into Rietgat Taxi Rank and back to Mamelodi using the same route off loading only.

From Rietgat Taxi rank in Soshanguve- turn right into Buitekant Street- proceed into Commissioner Street – join Mabopane High Way (R80) join Bakwena Platinum Road join N1 High Way into Stormvoel Road turn right into Denneboom Taxi rank off loading only and return back to Soshanguve using the same route. ALTERNATIVE ROUTE

From Denneboom Taxi Rank in Mamelodi turn left into Stormvoel road, proceed with Stormvoel road, turn right into N1 Pietersburg High Way proceed and turn left into Walmanstal R163 road proceed and turn right into Hammanskraal R101 road, turn right into Rooival R101 road proceed and turn right into Soutpans M35 road, proceed and turn left into Soshanguve road and turn right into Commissioner road proceed and turn right into Buitekant Street proceed and turn left into Rietgat Taxi Rank in Soshanguve and return using the same route(back to denneboom taxi rank) in Mamelodi.

- 7.1.1.8. MAMELODI EAST TEMPORARY ALLOCATED TAXI RANK (Origin), ROSSLYN MAIN TAXI RANK (Destination) -GPTSH(MATA)1931A1(10024D1001Q600170903)From Mamelodi East informal Taxi Rank join Baviaan Road proceed and turn left into Zambezi/ cullinan Road proceed, drop and load at Baviaanspoort, kameeldrift, Zambezi Shopping mall, kolonade, Sinoville proceed and turn right into Lavender road, turn left into Onderstepoort, proceed and pass Akasia proceed and join Brits Road proceed and join Rosslyn road proceed and turn left into Rosslyn Shopping Centre proceed and turn left into Rosslyn Taxi Rank drop and load all the way.
- 7.1.1.9. DENNEBOOM STATION MAIN TAXI RANK (Origin), Ga-Kgapane (Duiwelskloof) (Destination) -GPTSH(MATA)1939(1001MY1208Q810278267)DENNEBOOM /MAMELODI EAST TAXI RANK. GA-KGAPANE MAIN TAXI RANK FROM DENNEBOOM/MAMELODI EAST TAXI RANK, LOAD, TURN LEFT INTO TSAMAYA ROAD, PROCEED STRAIGHT AND JOIN STORMVOEL ROAD, TURN RIGHT INTO N1 NORTH, OFFRAMP INTO TZANEEN ROAD, PROCEED AND PASS PIETERSBURG, TURN RIGHT INTO SOLOMON DALE ROAD, PROCEED AND PASS MOEKETSI RAILWAY STATION, JOIN DUIWELKLOOF ROAD, TURN LEFT INTO MODJADJI DRIVE , TURN LEFT INTO GA-KGAPANE MAIN TAXI RANK. OFF-LOAD AND LOAD. RETURN BACK SAME ROUTE TO DENNEBOOM /MAMELODI EAST TAXI RANK.

7.1.1.1 DENNEBOOM\MAMELODI MAIN TAXI RANK (Origin), PRETORIA CBD (Destination) -GPTSHMATA1901A1(1001MY1001OL00052038)ALTERNATIVE 1. FROM DENNEBOOM STATION MAIN TAXI RANK, PROCEED AND JOIN PRETORIUS STREET, COLBAYN, PROCEED AND TURN LEFT INTO HEMILTON ROAD, TURN RIGHT IN EASLYN STREET, PROCEED TO SUNNYSIDE, JOIN SKINNER STREET, TURN RIGHT VAN DER WALT STRET, PROCEED INTO BLOED STREET, PROCEED TO BLOED STREET MAIN TAXI RANK, OFFLOAD ONLY,

RETURN ROUTE:

FROM BLOED STREET MAIN TAXI RANK, TURN RIGHT INTO BOOM STREET, TURN RIGHT INTO PRINSLOO STREET, LOAD, PROCEED AND TURN LEFT INTO SCHOEMAN STREET, PROCEED STRAIGHT INTO N4 EAST, TURN LEFT INTO WATERMEYER STREET, PROCEED STRAIGHT INTO WATLOO ROAD, PROCEED AND TURN LEFT INTO ZASM STREET, PROCEED AND TURN RIGHT INTO MASAKHANE STREET, PROCEED AND ENTER DENNEBOOM STATION MAIN TAXI RANK. OFFLOAD AND LOAD.

7.1.1.1 DENNEBOOM/MAMELODI EAST TAXI RANK (Origin), MARABASTAD VIA GEZINA/SOUTPAN/CHAMBELIN (Destination) - GPTSHMATA1903A4(1001MY1001IF00052052)FROM MAMELODI EAST TAXI RANK, LOAD, TURN

LEFT INTO TSAMAYA ROAD, TURN RIGHT INTO CROSS ROAD, PROCEED INTO LEDWABA STREET, PROCEED INTO SIBANDA STREET, TURN RIGHT INTO TSAMAYA ROAD, PASS DENNEBOOM TAXI RANK, PROCEED TO STORMVEOL ROAD, TURN LEFT INTO SOUTPAN ROAD, PROCEED TO DR SALVAGE ROAD, PROCEED STRAIGHT INTO BLOED STREET, OFFLOAD AND LOAD, PROCEED AND TURN RIGHT INTO JERUSALEM STREET, PROCEED AND ENTER MARABASTAD MAIN TAXI RANK, OFFLOAD AND LOAD.

RETURN USING SAME ROUTE

7.1.1.1 NELLMAPIUS TAXI RANK (Origin), MARABASTAD\JERUSELEM TAXI RANK (Destination) -GPTSHMATA1904(1000PO1001IF00052069)FROM NELLMAPIUS TOWNSHIP MAIN TAXI RANK, LOAD, PROCEED TO ALWYN STREET, TURN RIGHT INTO OLD PRETORIA STREET,TURN RIGHT INTO HANS STRYDOM, TURN RIGHT INTO N4 WEST,PROCEED TO PRETORIUS STREET, PROCEED AND TURN RIGHT INTO BOSMAN STREET,PROCEED TURN LEFT INTO BLOEDSTREET, PROCEED TURN RIGHT INTO JERUSALEM STREET, PROCEED AND ENTER JERUSALEM TAXI RANK, OFFLOAD AND LOAD.

RETURN ROUTE:

FROM JERUSALEM TAXI RANK, LOAD, PROCEED TO BOOM STREET, PROCEED AND TURN RIGHTY INTO ANDRIES STREET, PROCEED AND TUR NLEFT INTO SCHOEMAN STREET, PROCEED TO N2 EAST, PROCEED, TURN HANS STRYDOM STREET, PROCEED AND TURN LEFT INTO OLD PRETORIA ROAD, PROCEED AND TURN ALWYN STREET, PROCEED AND ENTER NELLMAPIUS TOWN, OFFLAOD AND LOAD ALL THE WAY.

7.1.1.1 NELLMAPIUS MAIN TAXI RANK (Origin), PRINSLOO TEMPORARY ALLOCATED TAXI RANK (Destination) -GPTSHMATA1905(1000PN1000LT00052070)FROM NELLMAPIUS MAIN TAXI RANK, LOAD, PROCEED TO ALWYN STREET, TURN RIGHT INTO OLD PRETORIA ROAD, PROCEED TO CHURCH STREET, PROCEED AND TUR NLEFT IJNTO PRINSLOO STREET, TURN RIGHT INTO PRETORIA STREET, PROCEED AND TURN RIGHT INTO VANDERWALT STREET, PROCEED TO BLOED TAXI RANK, OFFLOAD, PROCEED AND TURN RIGHT INTO BOOM STREET, PROCEED INTO PRINSLOO STREET, AND ENTER PRINSLOO STREET TEMPORARY RANK, OFFLOAD AND LOAD ALL THE WAY.

RETURN ROUTE:

FROM PRINSLOO STREET TEMPORARY TAXI RANK, LOAD, PROCEED AND TURN LEFT INTO CHURCH STREET, PROCEED TO OLD PRETORIA ROAD, PROCEED AND TURN LEFT INTO ALWYN STREET, AND ENTER NELLMAPIUS TAXI RANK, OFFLOAD AND LOAD ALL THE WAY.

7.1.1.1 NELLMAPIUS MAIN TAXI RANK (Origin), BOSMAN STATION TAXI RANK (Destination) -GPTSHMATA1906(1000PN10012J00052071)FROM NELLMAPIUS TAXI RANK, LOAD, PROCEED TO ALWYN STREET, TURN LEFT INTO LESEDI STREET, PROCEED TO OLD PRETORIA ROAD, TURN LEFT INTO SIMON VERMOTEN, PROCEED AND TURN RIGHT INTO N4, PROCEED TO PRETORIUS STREET, TURN LEFT INTO PAUL KRUGER STREET,TURN RIGHT INTO SCHIDING STREET,PROCEED TO BOSMAN STATION, OFFLOAD,

RETURN BY TURNING RIGHT INTO JACOB MAREE STREET, TURN RIGHT INTO SCHOEMAN STREET, BACK INTO N4 EAST, PROCEED TURN LEFT INTO SIMON VERMOTEN, PROCEED AND TURN RIGHT INTO OLD PRETORIA ROAD, PROCEED AND ENTER NELLMAPIUS TAXI RANK, OFFLOAD AND LOAD ALL THE WAY.

7.1.1.1 NELLMAPIUS MAIN TAXI RANK (Origin), PRETORIA BLOED STREET MAIN TAXI RANK (Destination) -GPTSHMATA1907(1000PN1001OL00052072)FROM NELLMIPIUS TAXI RANK, LOAD, PROCEED INTO ALWYN STREET, TURN RIGHT INTO OLD PRETORIA ROAD, PROCEED AND TURN LEFT INTO WATERMEYER ROAD, PROCEED AND TURN RIGHT INTO N4 WEST, PROCEED TO PRETORIA STREET, PROCEED AND TURN RIGHT INTO BEATRICE STREET, PROCEEDAND TURN LEFT INTO DR SALVAGE ROAD, PROCEED TO BLOED STREET, OFFLOAD AND LOAD ALL THE WAY.

RETURN ROUTE:

FROM BLOED STREET, LOAD, TURN RIGHT INTO BOOM STREET, PROCEED AND TURN RIGHT INTO PRINSLOO STREET, PROCEED AND TURN RIGHT INOT PRINSLOO STREET, PROCEED AND TURN LEFT INTO WATERMEYER ROAD, PROCEED AND TURN RIGHT INTO PRETORIA ROAD, PROCEED AND TURN LEFT INTO ALWYN STREET, PROCEED AND ENTER NELLMAPIUS TAXI RANK, OFFLOAD AND LOAD ALL THE WAY.

7.1.1.1 NELLMAPIUS MAIN TAXI RANK (Origin), PRETORIA BLOED STREET MAIN TAXI RANK (Destination) -GPTSHMATA1907A1(1000PN10010L00052073)FROM NELLMIPIUS TAXI RANK, LOAD, PROCEED ALWYN STREET, TURN RIGHT INTO OLD PRETORIA ROAD, PROCEED TRURN RIGHT INTO SILVERTON OAKLAND ROAD, PROCEED TO STORMVOEL ROAD, PROCEED TO MICHAEL BRINK ROAD, PROCEED AND TURN LEFT INTO H.F. VERWOED DRIVE, PROCEED AND TURN RIGHT INTO DOCTOR SAVAGE ROAD, PROCEDD TO BLOED STREET RANK OFFLOAD AND LOAD ALL THE WAY.

RETURN ROUTE:

FROM BLOED STREET TAXI RANK, TURN RIGHT INTO BOOM STREET, PROCEED TO DR SALVAGE ROAD, TURN LEFT INOT VOORTREKKER ROAD, PROCEED TURN RIGHT INTO FREDERIKA STREET, PROCEED AND TURN RIGHT INTO FRATES DRIVE, TURN LEFT INTO MICHAEL BRINK STREET, PROCEED TO STORMVOEL ROAD, PROCEED AND TURN RIGHT INTO SILVERTON AUCKLAND ROAD, PROCEED AND TURN RIGHT INTO PRETORIA ROAD, PROCEED AND TURN LEFT INTO ALWYN ROAD, PROCEED AND ENTER NELLMAPIUS TAXI RANK, OFFLOAD AND LOAD ALL THE WAY.

7.1.1.1 DENNEBOOM STATION MAIN TAXI RANK (Origin), BUFFERZONE/IKAGENG/PHOMOLONG/MAMELODI EXTENSION 6 TEMPORARY ALLOCATED TAXI RANK (Destination) -GPTSHMATA1908(1001MY1000GX00052074)FROM DENNEBOOM STATION MAIN TAXI RANK, LOAD, TURN RIGHT INTO TSAMAYA ROAD PROCEED INTO SERAPENG STREET, PASS MAMELODI DAY HOSPITAL PROCEED ,TURN LEFT INTO MOTIMALENYORA STREET, DROP OFF AND LOAD,PROCEED AND TURN RIGHT INTO POLOMETSI STREET, DROP OFF AND LOAD,TURN RIGHT INTO MOLOKOLOKO STREET DROP OFF AND LOAD ,PROCEED TURN RIGHT INTO HINTER LAND DRIVE,PROCEED AND PASS HANS STRYDOM ROAD, DROP OFF AND LOAD,PROCEED AND CHANGE INTO MOHWELERENG STREET PROCEED UP TO HANS STRYDOM ROAD DROP OFF AND LOAD.

RETURN BACK USING THE SAME ROUTES LOAD.

7.1.1.1 DENNEBOOM STATION MAIN TAXI RANK (Origin), SHELL GARAGE\PHOMOLONG\EXT 6 TEMPORARY ALLOCATED TAXI RANK (Destination) - GPTSHMATA1909(1001MY1000GX00052075)FROM DENNEBOOM STATION MAIN TAXI RANK, LOAD, TURN RIGHT INTO TSAMAYA ROAD PROCEED AND TURN RIGHT INTO HINTER LAND DRIVE PROCEED AND PASS HANS STRYDOM ROAD, DROP OFF AND LOAD,PROCEED AND CHANGE INTO MOHWELERENG STREET PROCEED UP TO HANS STRYDOM ROAD DROP OFF AND LOAD.

RETURN1:

FROM MAHWELERENG TURN LEFT INTO HANS STRYDOM ROAD, PROCEED TURN RIGHT INTO HINTER LAND DRIVE, PROCEED TURN LEFT INTO TSAMAYA ROAD PROCEED TURN LEFT INTO DENNEBOOM MAIN TAXI RANK, DROP OFF AND LOAD.

- 7.1.1.1 DENNEBOOM STATION MAIN TAXI RANK (Origin), LION BRIDGE\MOTIMALENYORA\EXT 4 TEMPORARY ALLOCATED TAXI RANK (Destination) - GPTSHMATA1910(1001MY1001MY00052076)FROM DENNEBOOM STATION MAIN TAXI RANK .TURN RIGHT INTO TSAMAYA ROAD PROCEED AND TURN RIGHT INTO PHIRI STREET PROCEED TURN LEFT INTO HINTER LAND DRIVE PROCEED AND TURN LEFT INTO BROADWAY DRIVE ,PROCEED AND JOIN PHATUDI STREET,PROCEED TURN LEFT INTO TSAMAYA ROAD ,PROCEED NAD TURN LEFT INTO THE DENNEBOOM MAIN TAXI RANK.DROP OFF AND LOAD.
- 7.1.1.2 DENNEBOOM STATION MAIN TAXI RANK (Origin), PHASE 5\RDP\LUSAKA\EXT1\EXT 5 TEMPORARY ALLOACTED TAXI RANK (Destination) - GPTSHMATA1911(1001MY1205RN00052079)FROM DENNEBOOM STATION MAIN TAXI RANK .TURN RIGHT INTO TSAMAYA ROAD PROCEED AND TURN RIGHT INTO SHILOBANE STREET DROP OFF AND LOAD,PROCEED TURN LEFT INTO HANS STRYDOM ROAD,PROCEED AND TURN RIGHT INTO HECTOR PIETERSON DRIVE DROP OFF AND LOAD.

RETURN BACK USING THE SAME ROUTES.

- 7.1.1.2 DENNEBOOM STATION MAIN TAXI RANK (Origin), MAHUBE\EXT10\EXT17 TEMPORARY ALLOCATED TAXI RANK (Destination) - GPTSHMATA1912(1001MY1000NP00052081)FROM DENNEBOOM STATION MAIN TAXI RANK .TURN RIGHT INTO TSAMAYA ROAD PROCEED AND TURN RIGHT INTO MALULEKE STREET, JOIN HANS STRYDOM,TURN LEFT IN TSAMAYA ROAD PROCEED AND TURN LEFT INTO DENNEBOOM STATION MAIN TAXI RANK.
- 7.1.1.2 DENNEBOOM STATION MAIN TAXI RANK (Origin), SANDS\MASEKO TEMPORARY ALLOCATED TAXI RANK (Destination) - GPTSHMATA1913(1001MY138EEQ00052086)FROM DENNEBOOM STATION MAIN TAXI RANK .TURN RIGHT INTO TSAMAYA ROAD PROCEED AND TURN LEFT INTO DR REBEIRO DRIVE, TURN RIGHT INTO SHABANGU STREET, AND PROCEED PASS MASEKO SHOPPING CENTRE, PROCEED AND JOIN TSOMO STREET, TURN LEFT INTO SIBANDA STREET, DROP OFF AND LOAD PROCEED TO WATERKLOOF STREET.THEN JOIN TSAMAYA ROAD, DROP OFF AND LOAD, THE PROCEED TO DENNEBOOM STATION MAIN TAXI RANK,

RETURN BACK USING THE SAME ROUTES.

7.1.1.2 DENNEBOOM STATION MAIN TAXI RANK (Origin), SANDS\KUBONE TEMPORARY ALLOCATED TAXI RANK (Destination) - GPTSHMATA1914(1001MY138AP600052094)FROM DENNEBOOM STATION MAIN TAXI RANK .TURN

LEFT INTO TSAMAYA ROAD ,TURN RIGHT INTO MAKHUBELA STREET,DROP OFF AND LOAD ,JOIN KUBONE STREET,PROCEED INTO H.M PITJE STREET,TURN LEFT INTO TSOMO STREET DROP OFF AND LOAD,PROCEED TO BALEBOGENG CENTRE,DROP OFF AND LOAD.

RETURN BACK USING THE SAME ROUTES.

7.1.1.2 DENNEBOOM STATION MAIN TAXI RANK (Origin), NEW ROAD\B3 TEMPORARY ALLOCATED TAXI RANK (Destination) - GPTSHMATA1915(1001MY13743Y00052095)FROM DENNEBOOM STATION MAIN TAXI RANK LOAD, TURN LEFT INTO TSAMAYA ROAD, TURN RIGHT INTO MAKHUBELA STREET, DROP OFF AND LOAD, TURN LEFT INTO SHABANGU STREET, DROP OFF AND LOAD, TURN RIGHT INTO SIBANDA STREET, DROP OFF AND LOAD, PROCEED AND TURN RIGHT INTO MASEHLE STREET, DROP OFF AND LOAD, TURN RIGHT INTO KUBONE STREET, DROP OFF AND LOAD,

RETURN

FROM KUBONE STREET, PROCEED INTO MAKHUBELA STREET, DROP OFF AND LOAD, PROCEED AND TURN LEFT INTO TSAMAYA ROAD, DROP OFF AND LOAD, TURN RIGHT INTO DENNEBOOM STATION MAIN TAXI RANK.DROP OFF AND LOAD.

7.1.1.2 DENNEBOOM/MAMELODI EAST TAXI RANK (Origin), WATERKLOOF VIA HYPERAMA (INFORMALTAXI RANK) (Destination) - GPTSHMATA1917(1001MY1205O400052097)FROM DENNEBOOM/MAMELODI EAST TAXI RANK LOAD, PROCEED INTO MASAKHANE ROAD, DROP OFF AND LOAD PROCEED AND JOIN WATLOO ROAD, DROP OFF AND LOAD, PROCEED AND JOIN WATER MEYER STREET, DROP OFF AND LOAD, TURN LEFT INTO GLENWOOD ROAD, DROP OFF AND LOAD PROCEED AND TURN RIGHT INTO INGERSOL ROAD DROP OFF AND LOAD, PROCEED AND JOIN LOIS AVENUE DROP OFF AND LOAD, PROCEED STRAIGHT AND TURN RIGHT INTO HYPERAMA SHOPPING CENTRE DROP OFF AND LOAD.

RETURN BACK THE SAME ROUTE TO DENNEBOOM/ MAMELODI EAST TAXI RANK DROP OFF AND LOAD.

7.1.1.2 DENNEBOOM/MAMELODI EAST TAXI RANK (Origin), WATERKLOOF VIA LYNWOOD ROAD (BROOKLYN SHOPPING CENTRE) (Destination) - GPTSHMATA1918(1001MY1205O400052098)FROM DENNEBOOM/MAMELODI EAST TAXI RANK LOAD, PROCEED INTO MASAKHANE ROAD, PROCEED AND JOIN WATLOO ROAD, PROCEED AND JOIN WATER MEYER ROAD DROP OFF AND LOAD, PROCEED AND JOIN LYNBURG STREET DROP OFF AND LOAD, PROCEED AND TURN LEFT INTO GLENWOOD ROAD DROP OFF AND LOAD, TURN RIGHT INTO LYNWOOD ROAD DROP OFF AND LOAD, PROCEED STRAIGHT AND TURN LEFT INTO DUNCAN ROAD DROP OFF AND LOAD, TURN LEFT INTO CROWN STREET DROP OFF AND LOAD, PROCEED AND TURN RIGHT INTO BROOKLYN SHOPPING CENTRE DROP OFF AND LOAD.

RETURN BACK THE SAME ROUTE, DROP OFF AND LOAD.

7.1.1.2 DENNEBOOM/MAMELODI EAST TAXI RANK (Origin), ERASMUS KLOOF TAXI RANK (Destination) -GPTSHMATA1919(1001MY10011Q00052099)FROM DENNEBOOM/MAMELODI EAST TAXI RANK LOAD, PROCEED INTO MASAKHANE ROAD, TURN LEFT INTO SIMON VER MOOTEN ROAD DROP OFF AND LOAD, PROCEED STRAIGHT AND TURN LEFT INTO LYNWOOD ROAD DROP OFF AND LOAD, TURN RIGHT INTO HANS STRYDOM ROAD DROP OFF AND LOAD, PROCEED AND TURN LEFT INTO DELFY STREET DROP OFF AND LOAD, PROCEED AND TURN RIGHT INTO RUBEN STEIN ROAD DROP OFF AND LOAD, PROCEED STRAIGHT INTO ERASMUS KLOOF TAXI RANK DROP OFF AND LOAD.

RETURN BACK THE SAME ROUTE, AND DROPPING OFF AND LOAD.

7.1.1.2 DENNEBOOM/MAMELODI EAST TAXI RANK (Origin), SILVERLAKE TEMORARY ALLOCATED TAXI RANK (Destination) - GPTSHMATA1920(1001MY1000MM00052112)FROM DENNEBOOM/MAMELODI EAST TAXI RANK LOAD, PROCEED AND JOIN MASAKHANE ROAD, PROCEED AND JOIN SIMON VER MOOTEN ROAD DROP OFF AND LOAD, PROCEED AND TURN LEFT INTO LYNWOOD ROAD DROP OFF AND LOAD, PROCEED AND PASS HANSDRIJDOM ROAD, PROCEED STRAIGHT INTO SILVERLAKE TEMPORARY ALLOCATED TAXI RANK DROP OFF AND LOAD.

RETURN

FROM SILVERLAKE TEMPORARY ALLOCATED TAXI RANK LOAD, PROCEED AND JOIN LYNWOOD ROAD, PROCEED STRAIGHT AND TURN RIGHT INTO SIMON VER MOOTEN ROAD DROP OFF AND LOAD, PROCEED AND JOIN ZASAM STREET DROP OFF AND LOAD, PROCEED AND TURN RIGHT INTO MASAKHANE ROAD, PROCEED INTO DENNEBOOM/MAMELODI EAST TAXI RANK.

7.1.1.2 DENNEBOOM/MAMELODI EAST TAXI RANK (Origin), SILVERLAKE TEMORARY ALLOCATED TAXI RANK

(Destination) - GPTSHMATA1920A1(1001MY1000MM00052113)FROM DENNEBOOM/MAMELODI EAST TAXI RANK LOAD, PROCEED INTO MASAKHANE ROAD, PROCEED AND JOIN SIMON VER MOOTEN ROAD DROP OFF AND LOAD, PROCEED AND TURN LEFT INTO OLD PRETORIA ROAD DROP OFF AND LOAD, PROCEED AND TURN RIGHT INTO LIBERTAS ROAD DROP OFF AND LOAD, PROCEED AND PASS HANSDRIJDOM ROAD, PROCEED INTO TRADE CENTRE DROP OFF AND LOAD.

RETURN BACK THE SAME ROUTE, DROP OFF AND LOAD.

7.1.1.3 DENNEBOOM/MAMELODI EAST TAXI RANK (Origin), CONSTANTIA PARK TEMPORARY ALLOCATED TAXI RANK (Destination) - GPTSHMATA1921(1001MY1205OE00052114)FROM DENNEBOOM/MAMELODI EAST TAXI RANK LOAD, PROCEED AND JOIN MASAKHANE ROAD, PROCEED AND JOIN SIMON VER MOOTEN ROAD DROP OFF AND LOAD, PROCEED AND TURN RIGHT INTO LYNWOOD ROAD DROP OFF AND LOAD, PROCEED AND TURN LEFT INTO GENERAL LOUIS BOTHA AVENUE DROP OFF AND LOAD, PROCEED STRAIGHT AND TURN LEFT INTO ATTER BURY ROAD DROP OFF AND LOAD, PROCEED TURN RIGHT INTO WINDSOR DRIVE DROP OFF AND LOAD, PROCEED AND TURN RIGHT INTO JAQUELINE STREET DROP OFF AND LOAD, PROCEED TURN LEFT INTO SERENE STREET DROP OFF AND LOAD, PROCEED AND TURN LEFT INTO SERENE STREET DROP OFF AND LOAD, PROCEED AND TURN LEFT INTO ISIE SMUTS STREET DROP OFF AND LOAD, PROCEED AND TURN LEFT INTO DUVERNOY STREET DROP OFF AND LOAD, PROCEED STRAIGHT INTO CONSTANTIA PARK TEMPORARY ALLOCATED TAXI RANK DROP OFF AND LOAD.

RETURN BACK THE SAME ROUTE, DROP OFF AND LOAD.

7.1.1.3 DENNEBOOM/MAMELODI EAST TAXI RANK (Origin), ELARDUSPARK VIA MORELETA PARK TEMPORARY ALLOCATED TAXI RANK (Destination) - GPTSHMATA1922(1001MY1205MT00052115)FROM DENNEBOOM/MAMELODI EAST TAXI RANK LOAD, PROCEED AND JOIN MASAKHANE ROAD, PROCEED AND JOIN WATLOO ROAD, PROCEED AND JOIN WATER MEYER STREET DROP OFF AND LOAD, PROCEED AND TURN RIGHT INTO CUSSONIA STREET DROP OFF AND LOAD, PROCEED AND TURN LEFT INTO MEIRING NAUDE STREET DROP OFF AND LOAD, PROCEED AND CROSS LYNWOOD ROAD, PROCEED STRAIGHT INTO N1 SOUTH, PROCEED STRIAGHT AND TURN LEFT INTO DELMAS OFF RAMP, TURN RIGHT INTO ELARDUS PARK SHOPPING CENTRE DROP OFF AND LOAD.

RETURN BACK THE SAME ROUTE, DROP OFF AND LOAD.

7.1.1.3 DENNEBOOM/MAMELODI EAST TAXI RANK (Origin), WOODLOANDS/MORELETA EAST TEMPORARY ALLOCATED TAXI RANK (Destination) - GPTSHMATA1923(1001MY1205MW00052116)FROM DENNEBOOM/MAMELODI EAST TAXI RANK LOAD, PROCEED AND JOIN MASAKHANE ROAD, TURN LEFT INTO SIMON VER MOOTEN ROAD DROP OFF AND LOAD, PROCEED AND TURN LEFT INTO OLD PRETORIA ROAD DROP OFF AND LOAD, PROCEED TURN RIGHT INTO LIBERTAS ROAD DROP OFF AND LOAD, PROCEED TURN RIGHT INTO LIBERTAS ROAD DROP OFF AND LOAD, PROCEED TURN RIGHT INTO LIBERTAS ROAD DROP OFF AND LOAD, PROCEED TURN RIGHT INTO LIBERTAS ROAD DROP OFF AND LOAD, PROCEED TURN RIGHT INTO STELLENBERG AVENUE DROP OFF AND LOAD, PROCEED AND TURN RIGHT INTO HANS STRYDOM ROAD DROP OFF AND LOAD, PROCEED AND TURN LEFT INTO OLYMPUS DRIVE DROP OFF AND LOAD, PROCEED AND JOIN DEVILLE BOIS MARVIL DRIVE DROP OFF AND LOAD, PROCEED AND PROCEED AND PASS WOOD LANDS BOULEVARD AND GOLF COURT DROP OFF AND LOAD, PROCEED STRAIGHT UPTO OLIVEWOOD CENTRE DROP OFF AND LOAD, PROCEED STRAIGHT UPTO ELARDUS PARK SHOPPING CENTRE DROP OFF AND LOAD.

RETURN BACK THE SAME ROUTE, DROP OFF AND LOAD.

7.1.1.3 DENNEBOOM/MAMELODI EAST TAXI RANK (Origin), ONBEKEND/WELBEKEND TEMPORARY ALLOCATED TAXI RANK (Destination) - GPTSHMATA1924(1001MY1205UD00052118)FROM DENNEBOOM/MAMELODI EAST TAXI RANK LOAD, PROCEED AND JOIN MASAKHANE ROAD, PROCEED AND JOIN SIMON VER MOOTEN ROAD DROP OFF AND LOAD, PROCEED AND TURN LEFT INTO LYWOOD ROAD DROP OFF AND LOAD, PROCEED AND TURN RIGHT INTO HANS STRYDOM ROAD DROP OFF AND LOAD, PROCEED AND TURN LEFT INTO GARSFONTEIN ROAD DROP OFF AND LOAD, PROCEED AND PASS PRETORIA EAST HOSPITAL DROP OFF AND LOAD, PASS WOODLANDS BOULEVARD, MOOIKLOOF, RIETFONTIEN, GROOTFONTEIN, TIERPOORT, PROCEED AND TURN LEFT INTO R25 TO BRONKHORSPRUIT, PROCEED AND TURN LEFT INTO M6(LYNWOOD ROAD) DROP OFF AND LOAD.

RETURN BACK THE SAME ROUTE, DROP OFF AND LOAD.

7.1.1.3 DENNEBOOM/MAMELODI EAST TAXI RANK (Origin), BROOKLYN TAXI RANK (Destination) -GPTSHMATA1925(1001MY1000L300052119)FROM DENNEBOOM/MAMELODI EAST TAXI RANK LOAD, PROCEED AND JOIN MASAKHANE ROAD, PROCEED AND JOIN SIMON VER MOOTEN ROAD DROP OFF AND LOAD, PROCEED AND TURN RIGHT INTO N4, TO PRETORIA, PROCEED AND TURN LEFT INTO GORDON ROAD DROP OFF AND LOAD, PROCEED AND JOIN DUNCAN ROAD DROP OFF AND LOAD, PROCEED UPTO BROOKLYN SHOPPING CENTRE TAXI RANK DROP OFF AND LOAD.

RETURN ROUTE:

FROM BROOKLYN SHOPPING CENTRE TAXI RANK LOAD, PROCEED INTO DUNCAN STREET, PROCEED AND TURN RIGHT INTO LYNWOOD ROAD DROP OFF AND LOAD, PROCEED AND TURN LEFT INTO LYNBURN ROAD DROP OFF AND LOAD, PROCEED TURN RIGHT INTO WATER MEYER STREET DROP OFF AND LOAD, PROCEED AND JOIN WATLOO ROAD, TURN LEFT INTO ZASM ROAD, PROCEED STRAIGHT INTO DENNEBOOM/MAMELODI EAST TAXI RANK.

7.1.1.3 DENNEBOOM/MAMELODI EAST TAXI RANK (Origin), CENTURION TAXI RANK (Destination) -GPTSHMATA1926(1001MY1001KT00052120)FROM DENNEBOOM/MAMELODI EAST MAIN TAXI RANK, LOAD, PROCEED INTO MASAKHANE ROAD, PROCEED INTO WATLOO ROAD, PROCEED INTO WATERMEYER ROAD, PROCEED AND TURN RIGHT INTO N4 WEST, PROCEED ANDD TURN LEFT INTO N1 SOUTH, PROCEED AND OFFRAMP LEFT INTO JOHN VOSTER DRIVE, PROCEED AND TURN RIGHT INTO LENCHEN AVENUE, TURN LEFT INTO SOUTH STREET, TURN LEFT INTO CENTURION MAIN TAXI RANK, OFFLOAD AND LOAD.

RETURN TRIP.

FROM CENTURION MAIN TAXI RANK, LOAD, TURN RIGHT INTO SOUTH STREET, PROCEED AND TURN RIGHT INTO HEUEEL STREET, PROCEED AND TURN LEFT INTO JOHN VOSTER DRIVE, PROCEED AND TURN LEFT INTO N1 NORTH, PROCEED AND TURN LEFT INTO N4 EAST, PROCEED AND TURN LEFT INTO WATERMEYER ROAD, PROCEED AINTO WATLOO ROAD, TURN LEFT INTO ZASM STREET, PROCEED AND TURN RIGHT INTO MASAKHANE ROAD, PROCEED AND ENTER DENNEBOOM STATION MAIN TAXI RANK, OFFLOAD AND LOAD,

7.1.1.3 DENNEBOOM/MAMELODI EAST TAXI RANK (Origin), MIDRAND/ALEXANDRA/SANDTON CITY (Destination) -GPTSHMATA1927(1001MY1001KO10052121)FROM DENNEBOOM/MAMELODI EAST MAIN TAXI RANK, LOAD, PROCEED INTO MASAKHANE ROAD, PROCEED INTO WATLOO ROAD, PROCEED STRAIGHT INTO WATERMEYER ROAD, PROCEED AND TURN RIGHT INTO N4 WEST, PROCEED AND TURN LEFT N1 SOUTH, PROCEED AND PASS CENTURION, PROCEED TURN LEFT INTO OLD JOHANNESBURG ROAD, PROCEED AND TURN RIGHT INTO BRAKFONTEIN ROAD, PROCEED AND TURN LEFT INTO OLD JOHANNESBURG ROAD, PROCEED AND TURN RIGHT INTO R562 WEST, TURN LEFT INTO NOORDWYK LEYER ROAD, PLROCEED AND TURN LEFT INTO VODACOM BOULEVARD, OFFLOAD ONLY, TURN BACK INTO BOULEVARD ROAD, PROCEED AND TURN LEFT INTO NOORDWYK LEYER ROAD, PROCEED AND TURN LEFT INTO NEW ROAD AVENUE, PROCEED AND TURN RIGHT INTO OLD PRETORIA MAIN ROAD, PROCEED AND TURN LEFT INTO SUID STREET, PROCEED INTO MIDRAND TAXI RANK, OFFLOAD ONLY, TURN RIGHT INTO SUID STREET, TURN LEFT INTO OLD PRETORIA MAIN ROAD, PROCEED AND TURN RIGHT INTO ALLENDALE ROAD, TURN LEFT MI SOUTH. PROCEED AND OFFRAMP LEFT INTO WOODMEAD ROAD, PROCEED AND TURN LEFT INTO WOODMEAD DRIVE, PROCEED AND TURN RIGHT INTO PRETORIA MAIN ROAD, PROCEED AND TURN LEFT INTO WATT AVENUE, PROCEED AND TURN LEFT INTO THIRD AVENUE, PROCEED INTO ALEXANDER MAIN TAXI RANK, OFFLOAD ONLY, PROCEED AND TURN RIGHT INTO THIRD AVENUE, PROCEED AND TURN LEFT INTO OLD PRETORIA MAIN ROAD, PROCEED AND TURN RIGHT INTO M85 (ARTRIGHT DRIVE), PROCEED AND TURN LEFT INTO KATHERINE AVENUE, TURN RIGHT SANDTON CITY MAIN TAXI RANK, OFFLOAD AND LOAD.

RETURN BACK USING SAME ROUTE.

7.1.1.3 DENNEBOOM/MAMELODI EAST TAXI RANK (Origin), HAMMANSKRAAL/KOPANONG MAIN TAXI RANK (Destination) - GPTSHMATA1928(1001MY1001N100052122)FROM DENNEBOOM STATION MAIN TAXI RANK, LOAD, TURN LEFT INTO TSAMAYA ROAD, PROCEED STRAIGHT INTO STORMVOEL STREET, PROCEED AND TURN RIGHT INTO N1 NORTH, PROCEED TURN LEFT AT WALLMANSTHAL OFF RAMP, TURN RIGHT INTO R101 NORTH, PROCEED AND CROSS DOUGLAS ROAD, PROCEED AND TURN LEFT INTO HAMMANSKRAAL/KOPANONG MAIN TAXI RANK.

FROM HAMMANSKRAAL KOPANONG MAIN TAXI RANK, LOAD, TURN RIGHT INTO HERMAN STREET, TURN RIGHT INTO R101, TURN LEFT TOWARDS WALLMANSTHAL ROAD, PROCEED AND TURN RIGHT INTO N1 SOUTH, PROCEED AND TURN LEFT INTO STORMVOEL/MAMELODI OFF RAMP, PROCEED AND TURN LEFT STORMVOEL ROAD, PROCEED AND TURN RIGHT INTO MASAKHANE ROAD, TURN RIGHT INTO ZASM STREET, PROCEE INTO DENNEBOOM MAIN TAXI RANK. OFFLOAD AND LOAD

7.1.1.3 DENNEBOOM STATION MAIN TAXI RANK (Origin), EKANGALA TEMPORARY ALLOCATED TAXI RANK (Destination) - GPTSHMATA1929(1001MY1201D410052123)FROM DENNEBOOM STATION LOAD, TURN RIGHT INTO TSAMAYA ROAD, PROCEED AND TURN LEFT INTO BAVIAAN ROAD,PROCEED AND RIGHT INTO CULLINAN ROAD, PROCEED AND PASS CULLINAN SHOPPING CENTRE, PROCEED AND TURN LEFT INTO BRONKORSPRUIT ROAD, PROCEED AND TURN RIGHT INTO EKANGALA TAXI RANK, OFFLOAD AND LOAD.

RETURN SAME ROUTE

7.1.1.3 DENNEBOOM/MAMELODI EAST TAXI RANK (Origin), WONDERBOOM STATION/WONDERPARK/ROSSLYN

(Destination) - GPTSHMATA1931(1001MY1000N800052124)FROM DENNEBOOM/MAMELODI EAST TAXI RANK LOAD, INTO TSAMAYA ROAD PROCEED AND JOIN STORMVOEL PROCEED TURN RIGHT INTO N1 TO PIETERSBURG PROCEED TURN LEFT INTO ZAMBESI DRIVE PROCEED PASS KOLONADE, SINOVILLE PROCEED AND TURN RIGHT INTO LAVENDER ROAD, TURN LEFT INTO ONDERSTEPOORT ROAD TURN LEFT INTO M1 TO PRETORIA PROCEED UPTO WONDERBOOM STATION DROP OFF AND LOAD, TURN RIGHT INTO RACHEL DE BEER STREET PROCEED PASS THERESA PARK DROP OFF, PROCEED ON RACHEL DE BEER, PROCEED AND JOIN BRITS ROAD, CROSS OVER (R80) MABOPANE HIGHWAY TURN RIGHT INTO HEINRICH AVENUE TURN RIGHT INTO WONDERPARK SHOPPING CENTRE DROP OFF AND LOAD, FROM WONDERPARK SHOPPING CENTRE TURN LEFT INTO HEINRICH AVENUE TURN LEFT INTO BRITS ROAD PROCEED AND TURN LEFT INTO R80 MABOPANE HIGHWAY PROCEED UNTIL AT ROSSLYN OFF RAMP TURN LEFT INTO BRITS ROAD PROCEED AND JOIN ROSSLYN ROAD INTO ROSSLYN SHOPPING CENTRE DROP OFF AND LOAD,

RETURN BACK SAME ROUTE TO WONDERBOOM STATION, TURN RIGHT INTO ONDERSTEPOORT ROAD PROCEED AND TURN RIGHT INTO LAVENDER ROAD PROCEED AND TURN LEFT INTO ZAMBESI ROAD PROCEED, PASS SINOVILLE, PASS KOLONADE PROCEED AND TURN RIGHT INTO N1 SOUTH PROCEED AND TURN LEFT INTO STORNVOEL / MAMELODI OFF RAMP PROCEED AND TURN LEFT STORMVOEL ROAD TURN RIGHT INTO MASAKHANE ROAD TURN RIGHT INTO ZASM STREET, TURN RIGHT INTO DENNEBOOM STATION DROP OFF.

7.1.1.4 DENNEBOOM/MAMELODI EAST TAXI RANK (Origin), WONDERBOOM STATION/WONDERPARK/ROSSLYN (Destination) - GPTSHMATA1931A1(1001MY1000N900052125)FROM DENNEBOOM/MAMELODI EAST TAXI RANK LOAD, INTO TSAMAYA ROAD PROCEED AND JOIN STORMVOEL PROCEED TURN RIGHT INTO N1 TO PIETERSBURG PROCEED TURN LEFT INTO ZAMBESI DRIVE PROCEED PASS KOLONADE, SINOVILLE PROCEED AND TURN RIGHT INTO LAVENDER ROAD, TURN LEFT INTO ONDERSTEPOORT, PROCEED AND PASS AKASIA, PROCEED AND JOIN BRITS ROAD PROCEED AND JOIN ROSSELYN ROAD, PROCEED STRAIGHT INTO ROSSLYN TAXI RANK DROP OFF AND LOAD.

RETURN BACK THE SAME ROUTE. DROP OFF AND LOAD.

7.1.1.4 DENNEBOOM/MAMELODI EAST TAXI RANK (Origin), TEMBISA OAKMOOR TAXI RANK (Destination) -GPTSHMATA1932(1001MY1001MK10052126)FROM DENNEBOOM/MAMELODI EAST TAXI RANK LOAD, PROCEED AND JOIN MASAKHANE ROAD, PROCEED AND JOIN WATLOO ROAD, PROCEED AND JOIN WATER MEYER ROAD, TURN RIGHT INTO N4 WEST, PROCEED AND TURN LEFT INTO N1 SOUTH, PROCEED TURN LEFT INTO JAN SMUTS OFF RAMP (R21) PROCEED AND TURN LEFT INTO OLIFANTSFONTEIN OFF RAMP, TURN RIGHT OLD KEMPTON PARK ROAD DROP OFF, PROCEED STRAIGHT AND TURN LEFT INTO OLD KEMPTON PARK DROP OFF ROAD, TURN RIGHT INTO TEMBISA SOUTH ROAD DROP OFF, PROCEED AND TURN LEFT INTO BRIAN MAZIBUKO STREET DROP OFF, PROCEED STRAIGHT INTO TEMBISA OAKMOOR TAXI RANK DROP OFF AND LOAD.

RETURN BACK THE SAME ROUTE.

7.1.1.4 DENNEBOOM/MAMELODI EAST TAXI RANK (Origin), TEMBISA OAKMOOR TAXI RANK (Destination) -GPTSHMATA1932A1(1001MY1001MK10052127)FROM DENNEBOOM/MAMELODI EAST TAXI RANK LOAD, PROCEED AND JOIN MASAKHANE ROAD, PROCEED AND JOIN WATLOO ROAD, PROCEED AND JOIN WATER MEYER ROAD, TURN RIGHT INTO N4 WEST, PROCEED AND TURN LEFT INTO N1 SOUTH, PROCEED TURN LEFT INTO BOTHA AVENUE, DROP OFF AT IRENE STATION, PROCEED AND JOIN IRENE ROAD, PROCEED STRAIGHT UNTIL AT OLIFANTS FONTEIN ROAD DROP OFF, PROCEED AND PASS TEMBISA HOSPITAL DROP OFF, PROCEED AND JOIN BRIAN MAZIBUKO STREET, PROCEED STRAIGHT INTO TEMBISA OAKMOOR TAXI RANK DROP OFF AND LOAD.

RETURN BACK THE SAME ROUTE.

7.1.1.4 DENNEBOOM STATION MAIN TAXI RANK (Origin), BOSMAN STATION TAXI RANK (Destination) -GPTSHMATA1902(1001MY1001K100052041)FROM DENNEBOOM STATION MAIN TAXI RANK, LOAD, PROCEED STRAIGHT INTO MASAKHANE ROAD, PROCEED STRAIGHT INTO WATLOO ROAD, PROCEED STRAIGHT INTO WATERMEYER ROAD, PROCEED AND TURN RIGHT INTO N4 WEST, PROCEED STRAIGHT INTO PRETORIUS STREET, PROCEED AND TURN LEFT INTO GORDON ROAD, LOAD AND OFFLOAD, PROCEED AND TURN RIGHT INTO DUNCAN STREET, OFFLOAD ONLY, PROCEED AND TURN RIGHT INTO LYNWOOD ROAD, LOAD AND OFFLOAD, PROCEED AND TURN RIGHT INTO PARK STREET, OFFLOAD, PROCEED AND PASS LOFTUS STADIUM, PROCEED AND TURN LEFT INTO ANDRIES STREET OFFLOAD PROCEED AND TURN RIGHT INTO BOSMAN STATION MAIN TAXI RANK, LOAD AND OFFLOAD.

RETURN USING SAME ROUTE:

7.1.1.4 DENNEBOOM STATION MAIN TAXI RANK (Origin), PRETORIA BLOED STREET MAIN TAXI RANK (Destination) -

GPTSHMATA1901(1001MY10010L00052037)FROM DENNEBOOM/MAMELODI EAST TAXI RANK, LOAD, TURN LEFT INTO TSAMAYA ROAD,PROCEED TO WATLOO ROAD, TURN RIGHT INTO OLD PRETORIA ROAD, PROCEED INTO CHURCH STREET, PROCEED AND TURN LEFT INTO PRINSLOO STREET,TURN RIGHT INTO PRETORIUS STREET, TURN RIGHT INTO VANDER WALT STREET, PROCEED AND TURN RIGHT INTO BLOED STREET TAXI RANK, OFFLOAD AND LOAD. OFFLOAD AND LOAD ALL THE WAY.

RETURN ROUTE:

FROM BLOED STREET MAIN TAXI RANK, LOAD, TURN RIGHT INTO PRINSLOO STREET, PROCEED AND TURN LEFT INTO VERMELEUN STREET, PROCEED INTO CHURCH STREET, PROCEED TO OLD PRETORIA ROAD, PROCEED AND TURN LEFT INTO WATLOO ROAD, TURN INTO ZASM STREET, TURN INTO MASAKHANE ROAD, PROCEED AND ENTER DENNEBOOM/ MAMELODI EAST TAXI RANK, OFFLOAD AND LOAD ALL THE WAY.

7.1.1.4 DENNEBOOM/MAMELODI EAST TAXI RANK (Origin), MARABASTAD VIA GEZINA/SOUTPAN/CHAMBELIN (Destination) - GPTSHMATA1903(1001MY1001IF00052042)(A) FROM DENNEBOOM TAXI RANK, LOAD, TURN LEFT INTO TSAMAYA ROAD, PROCEED TO STORMVEOL ROAD, PROCEED TO MICHAEL BRINK STREET, TURN LEFT INTO D.F. MALAN, TURN RIGHT INTO H.F VERWOED DRIVE, PROCEED AND TURN RIGHT INTO DR SALVAGE ROAD, PROCEED TURN LEFT INTO BLOED STREET, PROCEED TURN RIGHT INTO JERUSALEM STREET, PROCEED AND ENTER JERUSALEM TAXI RANK, OFFLOAD AND LOAD ALL THE WAY.

RETURN ROUTE:

FROM JERUSALEM TAXI RANK, LOAD, PROCEED TO BOOM STREET, PROCEED AND TURN LEFT INTO DR SALVAGE STREET, PROCEED AND TURN LEFT INTO VOORTREKKER ROAD, PROCEED TURN RIGHT INTO FREDERIKA STREET, PROCEED AND STURN RIGHT INTO FRATES STREET, PROCED AND TURN LEFT INTO MICHAEL BRIK, PROCEED TO STORMVOEL ROAD, PROCEED AND TURN RIGHT INTO MASAKHANE ROAD, PROCEED AND TURN RIGHT INTO ZASM STREET, TURN RIGHT INTO MASAKHANE STREET, PROCEED AND ENTER DENNEBOOM TAXI RANK, OFFLOAD AND LOAD ALL THE WAY.

7.1.1.4 DENNEBOOM/MAMELODI EAST TAXI RANK (Origin), MARABASTAD VIA GEZINA/SOUTPAN/CHAMBELIN (Destination) - GPTSHMATA1903A1(1001MY1001IF00052044)FROM DENNEBOOM TAXI RANK, LOAD, TURN LEFT INTO TSAMAYA ROAD, PROCEED TO STORMVOEL, PROCEED AND TURN LEFT INTO SOUTPAN ROAD, PROCEED TO BLOED STREET, OFFLOAD ONLY, TURN RIGHT INTO JERUSALEM STREET, PROCEED AND ENTER JERUSALEM TAXI RANK, OFFLOAD AND LOAD ALL THE WAY.

RETURN ROUTE:

FROM JERUSALEM TAXI RANK, LOAD, TURN RIGHT INTO BOOM STREET, PROCEED TO DR SALVAGE, PROCEED TO SOUTPAN ROAD, PROCEED AND TURN LEFT INTO SOUTPAN, PROCEED INTO MICHAEL BRINK, PROCEED TO STORMVOEL, PROCEED TO MASAKHANE ROAD, PROCEED AND TURN RIGHT INTO ZASM STREET, TURN RIGHT INTO MASAKHANE STREET, PROCEED AND ENTER DENNEBOOM TAXI RANK, OFFLOAD AND LOAD ALL THE WAY.

7.1.1.4 DENNEBOOM/MAMELODI EAST TAXI RANK (Origin), MARABASTAD VIA GEZINA/SOUTPAN/CHAMBELIN (Destination) - GPTSHMATA1903A2(1001MY1001IF00052045)FROM DENNEBOOM TAXI RANK, TURN RIGHT INTO TSAMAYA ROAD, PROCEED TO STORMVOEL ROAD,PROCEED TO MICHAEL BRINK, TURN LEFT INTO CHAMBERLIAN ROAD, PROCEED TURN RIGHT INTO SOUTPAN ROAD,PROCEED TO BLOED STREET, OFFLOAD ONLY, TURN RIGHT INTO JERUSALEM STREET, PROCEED AND ENTER JERUSALEM TAXI RANK, OFFLOAD AND LOAD ALL THE WAY.

RETURN ROUTE:

FROM JERUSALEM TAXI RANK, LOAD, TURN RIGHT INTO BOOM STREET, PROCEED TO DR SALVAGE, PROCEED TO SOUTPAN ROAD, PROCEED AND TURN LEFT INTO SOUTPAN, PROCEED TO STORMVOEL, PROCEED TO MASAKHANE ROAD, PROCEED AND TURN RIGHT INTO ZASM STREET, TURN RIGHT INTO MASAKHANE STREET, PROCEED AND ENTER DENNEBOOM TAXI RANK, OFFLOAD AND LOAD ALL THE WAY

7.1.1.4 DENNEBOOM/MAMELODI EAST TAXI RANK (Origin), MARABASTAD VIA GEZINA/SOUTPAN/CHAMBELIN (Destination) - GPTSHMATA1903A3(1001MY1001IF00052051)FROM MAMELODI EAST TAXI RANK, LOAD, TURN LEFT INTO TSAMAYA ROAD, TURN RIGHT INTO CROSS ROAD, PROCEED INTO LEDWABA STREET, PROCEED INTO SIBANDA STREET, TURN RIGHT INTO TSAMAYA ROAD, PASS DENNEBOOM TAXI RANK, PROCEED TO STORMVEOL ROAD, PROCEED TO MICHAEL BRINK STREET, TURN LEFT INTO D.F. MALAN, TURN RIGHT INTO H.F VERWOED DRIVE, PROCEED AND TURN RIGHT INTO DR SALVAGE ROAD, PROCEED TURN LEFT INTO BLOED STREET, PROCEED TURN RIGHT INTO JERUSALEM STREET, PROCEED AND ENTER JERUSALEM TAXI RANK, OFFLOAD AND LOAD ALL THE WAY.

RETURN ROUTE:

FROM JERUSALEM TAXI RANK, LOAD, PROCEED TO BOOM STREET, PROCEED AND TURN LEFT INTO DR

SALVAGE STREET, PROCEED AND TURN LEFT INTO VOORTREKKER ROAD, PROCEED TURN RIGHT INTO FREDERIKA STREET, PROCEED AND TURN RIGHT INTO FRATES STREET, PROCEED AND TURN LEFT INTO MICHAEL BRINK, PROCEED TO STORMVOEL ROAD, PROCEED AND TURN RIGHT INTO MASAKHANE ROAD, PROCEED INTO TSAMAYA ROAD, TURN LEFT INTO SIBANDA STREET, TURN RIGHT INTO LEDWABA STREET, PROCEED INTO CROSS ROAD, PROCEED AND TURN LEFT INTO TSAMAYA ROAD, PROCEED AND ENTER MAMELODI EAST TAXI RANK, OFFLOAD AND ALL THE WAY.

7.1.1.4 DENNEBOOM STATION MAIN TAXI RANK (Origin), NELLMAPIUS\EXT1,2,3,4 (Destination) -GPTSHMATA1916(1001MY1001PO00052312)FROM DENNEBOOM STATION MAIN TAXI RANK .TURN LEFT INTO MASAKHANE ROAD,JOIN SIMON VERMOOTEN ROAD,DROP OFF AND LOAD,TURN LEFT INTO PRETORIA ROAD,TURN LEFT INTO LOV DRIVE AVENUE INTO NELLMAPIUS. DROP OFF AND LOAD.

RETURN BACK THE SAME ROUTES.

1) AOGPGP0127037 2) MJ MABOA 5602275663084 6	 NO 2 JONKERSHOEK ROAD, HILL EXTENSION, JOHANNESBURG, 2197 Mamelodi Local Long Distance Taxi Association
4) not available New OL6)	5) 1 x 15 (Seating) Gazette Number: GPGTSHW912 (18 Jul 2019)

7.1.) Proposed List of Routes

- 7.1.1.) Minibus taxi-type service
- 7.1.1.1 DENNEBOOM STATION MAIN TAXI RANK (Origin), BELLE OMBRE MAIN TAXI RANK (Destination) -GPTSH(MALLDTA)2001(1001MY1001R900056743)FROM DENNEBOOM STATION MAIN TAXI RANK, LOAD, TURN LEFT INTO TSAMAYA ROAD, PROCEED INTO STORMVOEL ROAD, PROCEED TO WATLOO STATION, OFFLOAD AND LOAD, PROCEED TO EERSTERUS STATION, OFFLOAD AND LOAD, PROCEED TO EASTLY SHOPPING CENTER, OFFLOAD AND LOAD, PROCEED AND TURN LEFT INTO C.R SWART AVENUE, PROCEED TO KILNER PARK SHOPPING CENTER, OFFLOAD AND LOAD, PROCEED AND TURN RIGHT INTO SOUTPANSBERG ROAD, OFFLOAD AND LOAD, PROCEED TO QUEENSWOOD SHOPPING CENTER, OFFLOAD AND LOAD, PROCEED TO RIETEN DALE OLD AGE HOSPITAL, OFFLOAD AND LOAD, PROCEED STRAIGHT INTO DOCTOR SAVAGE ROAD, TURN RIGHT INTO BLOED STREET, PROCEED TO BLOED STREET TAXI RANK, OFFLOAD, PROCEED AND TURN RIGHT INTO JERUSALEM STREET, OFFLOAD, TURN RIGHT INTO BOOM STREET, OFFLOAD, PROCEED TO MARABASTAD/BELLE OMBRE MAIN TAXI RANK, OFFLOAD AND LOAD, RETURN BACK USING THE SAME ROUTE.
- 7.1.1.2. DENNEBOOM STATION MAIN TAXI RANK (Origin), BELLE OMBRE MAIN TAXI RANK (Destination) -GPTSH(MALLDTA)2001.A1(1001MY1001R900056746)FROM DENNEBOOM STATION MAIN TAXI RANK, LOAD, TURN LEFT INTO TSAMAYA ROAD, PROCEED INTO STORMVOEL ROAD, PROCEED TO WATLOO STATION, OFFLOAD AND LOAD, PROCEED TO EERSTERUS STATION, OFFLOAD AND LOAD, PROCEED TO EASTLY SHOPPING CENTER, OFFLOAD AND LOAD, PROCEED AND TURN LEFT INTO C.R SWART AVENUE, PROCEED INTO MICHEAL BRINK STREET, PROCEED TO VILLERIA, DROP OFF AN DLOAD, PROCEED TO GEZINA, DROP OFF AND LOAD, PROCEED AND TURN LEFT INTO HVERWOERD 9TH AVENUE, DROP OFF AND LOAD, TURN RIGHT INTO DOCTOR SAVAGE ROAD, PROCEED TO HF VERWOERD HOSPITAL, DROP OFF AND LOAD, PROCEED AND TURN RIGHT INTO BLOED STREET, PROCEED TO PRINSLOO TAXI RANK, OFFLOA, PROCEED AND TURN RIGHT INTO JERUSALEM STREET, PROCEED AND TURN RIGHT INTO BOOM STREET, OFFLOAD, PROCEED TO MARABASTAD/BELLE OMBRE MAIN TAXI RANK, OFFLOAD AND LOAD,

RETURN ROUTE:

FROM MARABASTAD/BELLE OMBRE MAIN TAXI RANK, LOAD, TURN LEFT INTO BOOM STREET, TURN LEFT INTO VOORTEKKER ROAD, PROCEED AND TURN RIGHT INTO FREDERIKA STREET, OFFLOAD AND LOAD, TURN RIGHT INTO FRATES STRET, PROCEED AND TURN LEFT INTO MICHAEL BRINK STREET, OFFLOAD AND LOAD,...CONTINUE USING SAME ROUTE AS TAKEN WHEN COMING TO BELLE OMBRE, ALL THE WAY BACK TO DENNEBOOM STATIO MAIN TAXI RANK.

7.1.1.3. DENNEBOOM STATION MAIN TAXI RANK (Origin), Pretorius & Van Der Waldt (Pretorius & Van Der Waldt) (Destination) - GPTSH(MALLDTA)2002(1001MY1000L800056748)FROM DENNEBOOM STATION MAIN TAXI RANK, LOAD, TURN LEFT INTO MASAKHANE ROAD, PROCEED STRAIGHT INTO WATLOO ROAD, TURN RIGHT INTO PRETORIA STREET, PROCEED TO SILVERTON, OFFLOAD AND LOAD, PROCEED STRAIGHT INTO CHURCH STREET, OFFLOAD AND LOAD, PROCEED AND TURN RIGHT INTO VAN DER WALT STREET, OFFLOAD AND LOAD.

RETURN ROUTE: FROM PRETORIA VAN DER WALT STREET INFORMAL TAXI, LOAD, TURN RIGHT INTO BOOM STREET, TURN

RIGHT INTO PRINSLOO STREET, PROCEED AND TURN LEFT INTO CHURCH STREET,...PROCEED USING THE SAME ROUTE BACK TO DENNEBOOM STATION MAIN TAXI RANK.

7.1.1.4. DENNEBOOM STATION MAIN TAXI RANK (Origin), MAMELODI DENNEBOOM TAXI RANK (Destination) -GPTSH(MALLDTA)2003(1001MY1001KB00056749)FROM DENNEBOOM TAXI RANK LOAD AND PROCEED AND TURN RIGHT INTO TSAMAYA, PROCEED AND TURN RIGHT INTO BUFFERZONE SECTION, OFFLOAD AND LOAD, PROCEED TO IKAGENG SECTION, OFFLOAD AND LOAD, PROCEED TO EXTENTION 6, OFFLOAD AND LOAD ALL THE WAY, PROCEED TO EXTENTION 5, OFFLOAD AND LOAD.

RETURN ROUTE, FROM EXTENTION 5 TO DENNEBOOOM, FROM EXTENTION FIVE LOAD, RETURN USING THE SAME ROUTE, LOADING AND OFFLOADNG ALL THE WAY.

7.1.1.5. DENNEBOOM STATION MAIN TAXI RANK (Origin), MAMELODI DENNEBOOM TAXI RANK (Destination) -GPTSH(MALLDTA)2004(1001MY1001KB00056750)FROM DENNEBOOM TAXI RANK , LOAD AND TURN RIGHT INTO TSAMAYA ROAD , OFFLOAD AND LOAD , PROCEED TO MAHUBE VALLEY , TURN RIGHT INTO BOKAMOSO ROAD , OFFLOAD AND LOAD , PROCEED AND TURN RIGHT INTO HECTOR PETERSON STREET , OFFLOAD AND LOAD , PROCEED AND TURN LEFT INTO TSAMAYA ROAD , OFFLOADN AND LOAD ALONG THE WAY ,AND TURN LEFT INTO DENNEBOOM TAXI RANK , OFFLOAD AND LOAD.

RETURN USING SAME ROUTE

- 7.1.1.6. DENNEBOOM STATION MAIN TAXI RANK (Origin), MAMELODI DENNEBOOM TAXI RANK (Destination) -GPTSH(MALLDTA)2005(1001MY1001KB00056751)FROM DENNEBOOM TAXI RANK TURN RIGHT INTO TSAMAYA ROAD, PROCEED AND TURN RIGHT INTO SHILOVANE STREET, PROCEED AND TURN LEFT INTO HANS STRYDOM STREET, PROCEED AND TURN RIGHT INTO HECTOR PETERSON, PROCEED AND PASS PHASE 5 SECTION, PROCEED TO SECTION 11, OFFLOAD AND LOAD, PROCEED TO SECTION EXTENTION 22, OFFLOAD AND LOAD AFTER TRAFFIC CIRCLE MAKE A U-TURN INTO HECTOR PETERSON AND RETURN USING THE SAME ROUTE.
- 7.1.1.7. DENNEBOOM STATION MAIN TAXI RANK (Origin), MACHIDING MAIN TAXI RANK* (Destination) -GPTSH(MALLDTA)2006.INP(1001MY10021Q00056755)FROM DENNEBOOM STATION MAIN TAXI RANK, LOAD, TURN RIGHT INTO TSAMAYA ROAD, TURN LEFT INTO HANS STRYDOM ROAD, PROCEED STRAIGHT INTO R573, PROCEED AND TURN RIGHT INTO MOLOTO ROAD, PROCEED AND PASS KWA MHLANGA, PROCEED AND TURN RIGHT INTO DENILTON TAXI RANK, OFFLOAD ONLY, PROCEED AND TURN RIGHT INTO MOLOTO ROAD, PROCEED AND TURN LEFT INTO MACHIDING ROAD, PROCEED AND TURN RIGHT INTO MOLOTO ROAD, RIGHT INTO DENILTON TAXI RANK, OFFLOAD ONLY, PROCEED AND TURN RIGHT INTO MACHIDING MAIN TAXI RANK, OFFLOAD AND LOAD.

RETURN BACK USING SAME ROUTE:

7.1.1.8. DENNEBOOM STATION MAIN TAXI RANK (Origin), KWANDEBELE – KWA MHLANGA MAIN TAXI RANK* (Destination) - GPTSH(MALLDTA)2007.INP(1001MY10021R00056758)FROM DENNEBOOM STATION MAIN TAXI RANK, LOAD, TURN RIGHT INTO TSAMAYA ROAD, PROCEED AND TURN LEFT INTO HANS STRYDOM ROAD, PROCEED STRAIGHT R573, PROCEED AND TURN RIGHT INTO MOLOTO ROAD, PROCEED AND TURN LEFT INTO KWA MHLANGA TAXI RANK, OFFLOAD AND LOAD.

RETURN BACK USING SAME ROUTE.

7.1.1.9. DENNEBOOM STATION MAIN TAXI RANK (Origin), FALBANK MAIN TAXI RANK* (Destination) -GPTSH(MALLDTA)2008.INP(1001MY10021S00056759)FROM DENNEBOOM STATION MAIN TAXI RANK, LOAD, TURN RIGHT INTO TSAMAYA ROAD, PROCEED AND TURN LEFT INTO HANS STRYDOM STREET, PROCEED STRAIGHT INTO R573, PROCEED AND TURN RIGHT INTO MOLOTO ROAD, PROCEED TO MOLOTO VILLAGE, OFFLOAD, PROCEED AND TURN INTO R568, PROCEED AND TURN LEFT INTO VALBANK ROAD, PROCEED AND TURN RIGHT INTO VALBANK MAIN TAXI RANK. OFFLOAD AND LOAD.

RETURN BACK USING SAME ROUTE

7.1.1.1 DENNEBOOM STATION MAIN TAXI RANK (Origin), BRONKHORSPRUIT MAIN TAXI RANK (Destination) -GPTSH(MALLDTA)2010.INP(1001MY10020800056761)FROM DENNEBOOM STATION MAIN TAXI RANK, LOAD, TURN LEFT INTO MASAKHANE ROAD, PROCEED STRAIGHT INTO WATLOO ROAD, TURN LEFT INTO CHURCH STREET, PROCEED SILVERTON, PROCEED INTO PRETORIA STREET, LOAD, PROCEED AND TURN LEFT INTO KRUGER STREET, PROCEED AND TURN RIGHT INTO BRONKHOSPRUIT MAIN TAXI RANK, OFFLAOD AND LOAD, RETURN USING THE SAME ROUTE.

- 7.1.1.1 DENNEBOOM STATION MAIN TAXI RANK (Origin), Monsterloos (Greater Groblersdal Rural) (Destination) -GPTSH(MALLDTA)2011(1001MY520B5S10170127)FROM DENNEBOOM TAXI RANK VIA TSAMAYA ROAD, TURN LEFT AT HANS STRYDJOM ROAD, PROCEED AND JOIN R573 ROAD, TURN RIGHT AT MOLOTO ROAD, PROCEED STRAIGHT PAST KWAMHLANGA, TURN RIGHT AT MOTETI ROAD PAST PHILADELPHIA HOSPITAL. TURN LEFT AT R25 ROAD, PROCEED RIGHT AT R33 ROAD AND PROCEED PAST GROBLERSOAL THROUGH JAN VAN RIEBECK STREET, TURN LEFT AT MOTETEMA ROAD, PROCEED PAST MOTETEMA, PROCEED PAST TAFELKOP, TURN RIGHT AT R759 ROAD PROCEED AND GET INTO MONSERLUS TAXI RANK, OFFLOAD AND LOAD RETURN BACK TO DENNEBOOM TAXI RANK USING THE SAME ROUTE.
- 7.1.1.1 MAMELODI DENNEBOOM TAXI RANK (Origin), Akasia (Northern Pretoria) (Destination) -GPTSH(MALLDTA)2012(1001KB1201GG00170129)MAMELODI TO WONDERPARK FROM MAMELODI EAST TAXI RANK(MAHUBE) TURN RIGHT INTO HANS STRYDJOM, TURN LEFT INTO BAVIAANSPOORT WEG, PROCEED INTO ZAMBESI DRIVE, PROCEED PASS KOLONADE SHOPPING COMPLEX OFFLOADING, PROCEED PASS SINOVILLE. OFFLOAD AND PROCEED PASS WONDERBOOM STATION, OFFLOAD AND TURN LEFT INTO GERITZ MARITZ STREET, PROCEED AND TURN LEFT INTO BRITS ROAD, PROCEED AND TURN RIGHT INTO WONDERPARK SHOPPING CENTRE. OFFLOAD AND LOAD, RETURN BACK TO MAMELODI EAST (MAHUBE) TAXI RANK USING THE SAME ROUTE.
- 7.1.1.1 MAHUBE VALLEY (MAMELODI EAST) (Origin), Akasia (Northern Pretoria) (Destination) -GPTSH(MALLDTA)2012A1(1000PR1201GG00195633)From Mamelodi East Taxi Rank (Mahube) turn left into Tsamaya Drive proceed at Balebogeng turn right into Cross Street proceed turn left into Ledwaba street proceed turn left into Sibande street proceed turn left into Tsomo Street proceed at the Traffic Circle turn left into Shabangu Street proceed at Maseko temporary allocated Taxi Rank load and turn right into Pitje Street proceed at Traffic Circle turn left into Sekhukhune Street proceed at Traffic Circle turn right into Kubone Street proceed at Traffic Circle turn left into Maphalla Street proceed at Traffic Circle load and turn left into Denneboom Drive proceed turn right at Stormvoel Road proceed turn right Jan Cotzee Street proceed at Spar Shopping Centre offload proceed at Baviaan Road turn right proceed turn left into Zambezi Drive using our original Road to Akasia and back.

7.1.1.1 MAMELODI DENNEBOOM TAXI RANK (Origin), Daveyton Square (Daveyton Square) (Destination) -GPTSH(MALLDTA) 2113(1001KB1000P610195630)From Mahube Maxcity Taxi Rank turn left into M8 proceed to Hans Strydom (Solomon Mahlangu) M10 road load and offload, pass Vista University load and offload proceed to Nellmaphius load and offload proceed to Trade Centre Six Fountains load and offload , proceed turn left into Graham road M6 (Onbekend), proceed pass Silverlakes offload and turn into R25 load and offload , proceed pass Wellbekend Police Station load and offload, turn left into R50 Delmas road proceed and turn right into Hollfontein road proceed into Ethwathwa proceed into Esselen street load and offload, proceed into the Circle turn left and proceed into SquareTaxi Rank load and offload using the same route back to Mamelodi Maxcity Taxi Rank.

On return: From Square Mail Taxi Rank turn right into Esselen street straight to the Circle Jan Heald street proceed straight to Kingsway road and turn right into Pretoria R51, proceed straight into M44 Bronkhorspruit road and turn left into Pamona M32, proceed straight into R24 and turn right, proceed into R21 to N1 North, proceed into N4 East ramp, proceed into Watermeyer off ramp North, proceed straight into Watloo road over Masakhane Bridge into Tsamaya turn right into Denneboom Taxi Rank load and offload, proceed into Tsamaya turn right and proceed to Mahube Maxcity Taxi Rank, turn back using the same route to Daveyton Square Taxi Rank.

From Square Mall Taxi Rank turn right into Esselen street straight to the Circle Jan Heald street proceed straight to Kingsway road and turn right straight to Springs road R51 turn right into M44 Bronkhorspruit road, turn left into M32 Pamona road, proceed into R23 and proceed into R21 to N1 North, proceed into Stormvoel offramp, proceed and turn right into Stormvoel road, proceed into baviaanspoort and turn left and proceed turn right into Eastlynn Satelite Taxi rank load and offload, proceed into Stormvoel road proceed load and offload pass Eersterust load and offload, proceed into Denlyn Satelite Taxi Rank load and offload, proceed into Tsamaya road turn right into Denneboom Taxi Rank load and offload, proceed to Mahube Maxcity Taxi Rank.

7.1.1.1 MAHUBE VALLEY (MAMELODI EAST) (Origin), CENTURION CBD MAIN TAXI RANK (Destination) -GPTSH(MALLDTA)2114(1000PR1001U900195631)From Mahube Maxcity Taxi Rank turn left to Hans Strydjom Road proceed turn left into Hector Peterson Avenue proceed to Lusaka at Trafic Circle on Konyane Street offload and load and get back to Hector Peterson Road proceed into Hector Peterson Avenue proceed past Kgarara Avenue on the left proceed past Tepanyeko Avenue on the right proceed pick – up at corner at Tshukudu street next to Victory General Dealer proceed past Meetsee – A – Bophelo Primary School on the right proceed past Benjamin Seema street proceed past Maswanganye street proceed past Benjamin Seema street on the right proceed Shubane Street on the left past Napasadi Street on the right proceed past Shilovane Street proceed past Mohwelere street / Hintercand Avenue and Vista University Campus on the right proceed past Hartherland Landfill Road on the left proceed past Nellmapuis on the right proceed past Alwyn street on the right proceed to Simon Vermooten drive off- ramp on the left past Rousseau road off – ramp on the left past Watermeyer street off –ramp on the left proceed past CSIR on the left and turn left into the (N1) Johannesburg proceed past the King highway bridge proceed past Meiring Nause (M6) off – ramp on the laft proceed past Lynnwood road off- ramp on the left past Garsfontein road bridge (M10) proceed past Rigel Avenue off-ramp on the left proceed past OR Tambo International Airport (21) proceed at (M18) Botha Avenue. From (N1) Johannesburg South proceed on (M18) Botha Avenue and turn right into Alexandra roads proceed past Jean Avenue proceed past Agri company offices on the right offload and load proceed and turn left into john Vooster Drive (M17) proceed past the engine garage on the right proceed past the highveld Spar shopping centre on the right offload and load proceed past Golf Estate on the left offload and load proceed past Golf Estate on the left offload and load proceed past Colf Estate on the right on the right and proceed past Nellmapius Raod and turn right into South downs Mall drop off and load proceed and back with John Vooster Drive (M17) to the CBD Taxi Rank, Centurion Drop Off. RETURN JOURNEY

Pick- up from the CBD Taxi Rank in Centurion turn right into Lechen Avenue and turn right into South Street past Continental Tyres and Tiger Wheel and tyre and turn right into Heuwel Street proceed and turn left into John Vooster Drive 0(M17) proceed past the Centurion gate Mall and turn left into (N1) Polokwane Highway and proceed in the same route in reverse and drop – off Lusaka at the Traffic Circle on Kenyana street.

7.1.1.1 DENNEBOOM STATION MAIN TAXI RANK (Origin), CENTURION CBD MAIN TAXI RANK (Destination) -

GPTSH(MALLDTA)2117(1001MY1001U900195637)From DenneboomTaxi rank turn left into Tsamaya Road proceed at Masakhane Bridge ¡V turn left into Watloo road proceed and join Watermeyer road, turn right into N4 highway proceed and turn left into N1 Johannesburg highway ¡V proceed until John Vorster Drive offramp ¡V proceed until Lenchen Avenue North ¡V turn right and turn left into Centurion Taxi Rank and return (Back to Denneboom) turn into South street and turn left into Hendrick Verwoed (R25)street change into John Vorster drive Witbank and proceed / turn left into Watermeyer road ¡V change into Watloo road and turn left into Zasm road into Denneboom Taxi Rank. *fæ* ALTENATIVE ROAD FROM DENNEBOOM TO CENTURION TAXI RANK

From Denneboom Taxi rank turn left to Tsamaya road, proceed straight to Sternvoort Road ¡V turn left into Petrolium road, proceed, turn right to Watloo Road, turn left into Pretoria Road proceed and turn right into Hans Strydjom road ¡V proceed straight and join Delmas road join Littleton road ¡V turn right into Centurion Taxi rank ¡V offload and load turn right into Botha street, again go back to Denneboom Taxi Rank in Mamelodi using the same route.

*f*æ ALTENATIVE ROAD FROM CENTURION TO DENNEBOOM TAXI RANK Turn left into Botha Ave, proceed turn right into M10, left into Sunderland Ridge, proceed to M10 Garsfontein, proceed pass R21, proceed pass M29 proceed pass M57, proceed pass M50 Delmas Road, proceed pass M33 into Lynwood Ridge, proceed pass M30 into Menlyn proceed pass Gildah Street proceed pass S. T. Barnard Road proceed pass M11 Atterbury Road proceed pass M6 Onbekend Road, proceed pass Silverlake, proceed to Circle pass over N4 Witbank Highway turn into Pretoria Road, proceed turn left into Simon Vermoeten Road ¡V proceed into Watlooo Road and turn into right into Tsamaya Road into Denneboom Taxi Rank.

- 7.1.1.1 Eerste Fabrieke (Eerste Fabrieke Station) (Origin), NELLMAPIUS MAIN TAXI RANK (Destination) -GPTSH(MALLDTA)2116(1000PP1001Q900195635)EERSTE FABRIEKE TAXI RANK TO LUSAKA VIA NELLMAPUIS From Eerste Fabrieke Taxi rank proceed turn left into Alwyn Street load and offload proceed into Traffic circle load and offload turn left into Hanstrydom road load and offload proceed turn right into Hatherley road load and offload proceed into Hatherley Cemetry and surrounding sections (Areas) load and offload turn and return back to Hanstrydom turn right proceed load and offload proceed turn right into Mohwelere Street load and offload proceed turn right to Hanstrydom proceed load and offload into Mahube Valley Maxcity proceed to StoffelPark load and offload return using the same route to Eerste Fabrieke Station.
- 7.1.1.1 DENNEBOOM/MAMELODI EAST TAXI RANK (Origin), DENNEBOOM/MAMELODI MAIN TAXI RANK (Destination) -GPTSH(MALLDTA)2115(1001QA1001P900195634)Dennboom into Tsamaya road and turn left and proceed into Stormvoel road proceed and pass Eersterus load and offload and proceed straight to East Lynn load and offload and proceed into Traffic Circle turn right into Fry Street proceed and turn left into Benswart Street proceed into Cordonia street offload and load proceed into Waverley Mall load and offload turn left into Heritzog proceed into Frates road and turn left load and offload proceed into Benswart Street turn right load and offload proceed into D. F. Malan Drive proceed into Mayville mall load and offload using Van Rensberg road turn right Mansfield Ave proceed into Fred Nicholson Street load and offload proceed pass Eugen Marais Hospital load and offload proceed cross Voortrekker road load and offload turn right into Hendrick Verwoed Drive proceed and turn left into Benswart road load and offload proceed and turn left into Stormvoel road load and offload proceed pass EastLynn load and offload pass Eersterus load and offload proceed into Treed into Denneboom.

1) AOGPGP012703	9 2) BALANE JAN BALOYI 591111582208	5 3) 644 BLOXK P, SOSHANGUVE, TSHWANE, 0152
3		SOSHANGUVE LOCAL & LONG DISTANCE TAXI
		ASSOCIATION
not available	New OL	5) 1 x 15 (Seating)
6)		Gazette Number: GPGTSHW912 (18 Jul 2019)

7.1.) Proposed List of Routes

7.1.1.) Minibus taxi-type service

7.1.1.1. SOSHANGUVE RIETGAT MAIN TAXI RANK (Origin), Giyani Taxi Rank (Destination) -GPTSH(SOLLDTA)3526.INP(1001OK520AJX10119563)FROM RIETGAT TAXI RANK LOAD, TURN TURN LEFT INTO

BUITEKANT STREET, TURN RIGHT INTO MASHMAID STREET, PROCEED STRAIGHT AND TURN LEFT INTO OUTLINE ROAD, PROCEED AND TURN RIGHT INTO LUCAS MANGOPE ROAD, PROCEED STRAIGHT UNTIL HAMMANSKRAAL AND TURN RIGHT INTO SAPS COLLEGE ROAD AND TURN RIGHT INTO R101, TURN LEFT INTO SECOND ROBOTS, PROCEED STRAIGHT AND TURN LEFT INTO N1 NORTH, PROCEED STRAIGHT AND PASS MANZOLE, MANTSOLE, OFF RAMP INTO MOKGOPONG, ON R101, PROCEED STRAIGHT ON MOKOPANE ON THABO MBEKI ROAD, PROCEED STRAIGHT ON R101 UNTIL POLOKWANE, PROCEED STRIGHT IN GROBLER STREET, TURN LEFT INTO MOEKETSI ROAD, PROCEED STRIGHT INTO MAPALOLE AND PROCEED STRAIGHT INTO MAPAPATI VILLAGE, TURN RIGHT INTO GIYANE TAXI RANK LOFF LOAD AND LOAD AND RETURN BACK SAME ROUTE TO RIETGAT TAXI RANK.

- 7.1.1.2. SOSHANGUVE RIETGAT MAIN TAXI RANK (Origin), Kwamhlanga NU (Kwamahlanga) (Destination) -GPTSH(SOLLDTA)3527(10010K8201D510119564)3527 FROM RIETGAT TAXI RANK LOAD TURN RIGHT INTO BUITEKANT STREET TURN LEFT INTO COMMISIONER TURNLEFT INTO MOPANE ROAD, TURN RIGHT INTO M35 SOUTPAN ROAD, TRUN LEFT INTO ROOIVAAL ROAD, TURN LEFT INTI WARMBATH ROAD, TURN LEFT INTO VAALMASDAL ROAD AND PASS VAALMANSDAL MILITARY BASE, PROCEED STRAIGHT AND TURN RIGHT INTO 573 ROAD MOLOTO ROAD, PROCEED STRAIGHT AND PASS MOLOTO PROCEED AND TURN INTO KWAMHLANGA TAXI RANK FROP OFF AND LOAD AND RETURN BACK SAME ROUTE TO RIETGAT TAXI RANK.
- 7.1.1.3. SOSHANGUVE RIETGAT MAIN TAXI RANK (Origin), polokwane pick 'n pay taxi rank (Pietersburg) (Destination) -GPTSH(SOLLDTA)3525.A1.INP(10010K520AJX10119561)FROM RIETGAT TAXI RANK LOAD, TURN LEFT INTO BUITEKANT STREET, TURN RIGHT INTO MASHMAID STREET, PROCEED STRAIGHT AND TURN LEFT INTO OUTLINE ROAD, PROCEED AND TURN RIGHT INTO LUCAS MANGOPE ROAD, PROCEED STRAIGHT UNTIL HAMMANSKRAAL, PROCEED STRAIGHT ON LUCAS MANGOPE TURN RIGHT INTO TEMBA SHOPPING COMPLEX AND TURN RIGHT AN DPROCEED STRAIGHT ON LUCAS MANGOPE TURN RIGHT INTO TEMBA SHOPPING COMPLEX AND TURN RIGHT AN DPROCEED STRAIGHT SND TURN LEFT INTO R101, PASS MOKOPONG, PROCEED STRAIGHT ON MOKOPANE ON THABO MBEKI ROAD, PROCEED STRAIGHT ON R101 UNTIL POLOKWANE TURN LEFT INTO BOK STREET PROCEED STRAIGHT AND TURN RIGHT INTO RISSIK STREET, TURN RIGHT INTO PAUL KRUGER STREET UNTIL POLOKWANE PICK'N PAY TAXI RANK DROP OFF AND LOAD AND RETURN BACK SAME ROUTE TO RIETGAT TAXI RANK.
- 7.1.1.4. SOSHANGUVE RIETGAT MAIN TAXI RANK (Origin), polokwane pick `n pay taxi rank (Pietersburg) (Destination) -GPTSH(SOLLDTA)3525.A2.INP(1001OK520AJX10119562)FROM RIETGAT TAXI RANK LOAD, TURN LEFT INTO BUITEKANT STREET, TURN LEFT INTO COMMISIONER STREET, TURN LEFT INTI MOPANE STREET TUTN LEFT INTO ROOIVAAL ROAD, TURN LEFT INTO BUILT ROAD, TURN LEFT INTO LESHOF ROAD, TURN LEFT INTO WARMBATH ROAD TURN LEFT INTO MARRY HILL ROAD, TURN LEFT INTO N1 NORTH, PROCEED STRAIGHT INTO POLOKWANE PICK'N PAY TAXI RANK AND RETURN BACK SAME ROUTE TO RIETGAT TAXI RANK.
- 7.1.1.5. RIET-GAT TAXI RANK (MABOPANE) (Origin), SOSHANGUVE BLOCK NN (Destination) -GPTSH(SOLLDTA)3512.A1(1001KJ10020200057152)ALTERNATIVE:A1 FROM SOSHANGUVE RIETGAT MAIN TAXI RANK, LOAD, PROCEED STRAIGHT INTO CARAVAN ROAD, OFFLOAD AND LOAD, TURN LEFT BETWEEN BLOCK BB AND DD, OFFLOAD AND LOAD, TURN RIGHT INTO BLOCK DD, OFFLOAD AND LOAD, PROCEED AND MAKE A U-TURN AT END OF ROAD CIRCLE, DROP OFF AND LOAD,

RETURN

FROM BLOCK DD END OF ROAD CIRCLE, PROCEED AND TURN RIGHT BETWEEN BLOCK DD AND BB, OFFLOAD AND LOAD, PROCEED AND TURN LEFT INTO MASHAMAITE GARAGE ROAD, OFFLOAD AND LOAD, PROCEED AND TURN LEFT INTO BUITERKANT STREET, PROCEED AND TURN RIGHT INTO RIETGAT MAIN TAXI RANK, OFFLOAD AND LOAD.

- 7.1.1.6. SOSHANGUVE RIETGAT MAIN TAXI RANK (Origin), polokwane pick `n pay taxi rank (Pietersburg) (Destination) -GPTSH(SOLLDTA)3525.INP(1001OK520AJX10119560)FROM RIETGAT TAXI RANK LOAD, TURN LEFT INTO BUITEKANT STREET, TURN RIGHT INTO MASHMAID STREET, PROCEED STRAIGHT AND TURN LEFT INTO OUTLINE ROAD, PROCEED AND TURN RIGHT INTO LUCAS MANGOPE ROAD, PROCEED STRAIGHT UNTIL HAMMANSKRAAL AND TURN RIGHT INTO SAPS COLLEGE ROAD AND TURN RIGHT INTO R101, TURN LEFT INTO SECOND ROBOTS, PROCEED STRAIGHT AND TURN LEFT INTO N1 NORTH, PROCEED STRAIGHT AND PASS MANZOLE, MANTSOLE, OFF RAMP INTO MOKGOPONG, ON R101, PROCEED STRAIGHT ON MOKOPANE ON THABO MBEKI ROAD, PROCEED STRAIGHT ON R101 UNTIL POLOKWANE TURN LEFT INTO BOK STREET PROCEED STRAIGHT AND TURN RIGHT INTO RISSIK STREET,TURN RIGHT INTO PAUL KRUGER STREET UNTIL POLOKWANE PICK'N PAY TAXI RANK DROP OFF AND LOAD AND RETURN BACK SAME ROUTE TO RIETGAT TAXI RANK.
- 7.1.1.7. RIET-GAT TAXI RANK (MABOPANE) (Origin), SOSHANGUVE EXTENTION 10, 12 AND 13 (Destination) -GPTSH(SOLLDTA)3523.A1(1001KJ10021C00056744)ALTERNATIVE: FROM RIETGAT MAIN TAXI RANK, LOAD, TURN RIGHT INTO BUITERKANT STREET, TURN RIGHT INTO RUTH FIRST STREET, OFFLOAD AND LOAD, TURN LEFT INTO M17, OFFLOAD AND LOAD, PROCEED STRAIGHT BETWEEN BLOCK TT AND EXTENTION 1, OFFLOAD AND LOAD, PROCEED AND TURN LEFT IKNTO HEBRON ROAD, OFFLOAD AND LOAD, TURN LEFT INTO EXTENTION 13 AND 12, DROP OFF AND LOAD, PROCEED AND

TURN LEFT INTO EXTENTION 10, DROP OFF AND LOAD, PROCEED AND TURN RIGHT INTO KGETHEGO DAY CARE CENTRE ROAD, OFFLOAD AND LOAD, PROCEED TO AYANDA DAY CARE CENTRE, OFFLOAD AND LOAD, RETURN BACK USING THE SAME ROUTE.

- 7.1.1.8. RIET-GAT TAXI RANK (MABOPANE) (Origin), SOSHANGUVE EXTENTION 1 (Destination) -GPTSH(SOLLDTA)3523.A2(1001KJ10021D00056745)ALTERNATIVE: FROM RIETGAT MAIN TAXI RANK, LOAD, TURN RIGHT INTO BUITERKANT STREET, TURN RIGHT INTO RUTH FIRST ROAD, TURN LEFT INTO M17, TURN RIGHT AT FOURWAY STOP, PROCEED AND ENTER EXTENTION 1, DROP OFF AND LOAD, RETURN: FROM SOSHANGUVE EXTENSION 1, LOAD, PROCEED STRAIGHT INTO HEBRON ROAD, OFFLOAD AND LOAD, PROCEED AND TURN LEFT INTO M17, PROCEED AND TURN RIGHT INTO RUTH FIRST ROAD, PROCEED AND TURN LEFT INTO BUITEKANT STREET, PROCEED AND TURN LEFT INTO RIETGAT MAIN TAXI RANK,
- 7.1.1.9. RIET-GAT TAXI RANK (MABOPANE) (Origin), WONDERBOOM STATION MAIN TAXI RANK (Destination) -GPTSH(SOLLDTA)3524(1001KJ1001U300056747)FROM RIETGAT MAIN TAXI RANK, LOAD, TURN RIGHT INTO BUITERKANT STREET, TURN LEFT INTO COMMISIONER STREET, OFF- RAMP INTO R566 (ROSSLYN ROAD), TURN RIGHT INTO WILLEM KRUYWAGEL ROAD, DROP OFF AND LOAD, PROCEED AND TURN LEFT INTO DAAN DEWAT NEL ROAD, OFFLOAD AND LOAD, PROCEED AND TURN LEFT INTO GERRIET MARITZ STREET, OFFLOAD AND LOAD, PROCEED AND TO OK SHOPPING COMPLEX, OFFLOAD AND LOAD, PROCEED INTO GERITZ MARITZ STREET, OFFLOAD AND LOAD, TURN RIGHT INTO KOOS DELAREY STREET, OFFLAOD AND LOAD, TURN LEFT INTO RACHEL- DE BEER STREET, DROP OFF AND LOAD, PROCEED UNTIL WONDERBOOOM STATION MAIN TAXI RANK, DROP OFF AND LOAD.

RETURN:

FROM WONERBOOM MAIN TAXI RANK, LOAD, TURN RIGHT INTO RACHEL DE-BEER STREET, TURN LEFT INTO KOOS DELAREY ROAD, PROCEED AND TURN RIGHT INTO DAAN DE-WET NEL SREET, TURN LEFT INTO WILLEM KRYWAGEL ROAD, TURN RIGHT AND JOIN R566, PROCEED AND ON RAMP LEFT ONTO R80, PROCED INTO COMMISSIONER STREET, OFFLOAD, TURN RIGHT INTO BUITERKANT STREET, OFFLOAD, PROCEED AND TURN LEFT INTO RIETGAT MAIN TAXI RANK, OFFLOAD AND LAOD,

7.1.1.1 RIET-GAT TAXI RANK (MABOPANE) (Origin), Ga-Rankuwa Hospital (Ga-Rankuwa) (Destination) -GPTSH(SOLLDTA)3522.A2(1001KJ1000MP00056741)ALTERNATIVE: FROM REITGAT MAIN TAXI RANK, LOAD, TURN RIGHT INTO BUITERKANT STREET, TURN RIGHT INTO RUTH FIRST ROAD, TURN LEFT INTO M17, PROCEED STRAIGHT AND TURN RIGHT INTO GEORGE MOKHARI ROAD, PROCEED AND TURN RIGHT INTO GEORGE MOKHARI MAIN TAXI RANK ENTER MAIN TAXI RANK, DROP OFF AND LOAD,

RETURN BACK USING THE SAME ROUTE.

7.1.1.1 RIET-GAT TAXI RANK (MABOPANE) (Origin), SOSHANGUVE EXTENSION 10 (Destination) -GPTSH(SOLLDTA)3523(1001KJ10021B00056742)FROM REITGAT MAIN TAXI RANK, LOAD, TURN RIGHT INTO BUITEKANT STREET, TURN RIGHT INTO RUTH FIRST ROAD, TURN LEFT INTO M17, TURN LEFT INTO BLOCK TT SHOPPING COMPLEX, PROCEED TO REFITLHILEPELE PRIMARY SCHOOL, OFFLOAD AND LOAD, TURN RIGHT INTO COLLEN TAVERN, OFFLOAD AND LOAD, TURN LEFT INTO MADIBA PRIMARY SCHOOL, OFFLOAD AND LOAD, PROCEED AND PASS DITAUNG SECTION NEXT TO ZCC CHURCH, TURN RIGHT INTO EXTENTION 3, OFFLOAD AND LOAD, PROCEED STRAIGHT UNTIL M20 CROSS ROAD, TURN RIGHT INTO KOPANONG RAILWAY STATION, DROP OFF AND LOAD, TURN RIGHT INTO SOSHANGUVE EXTENTION 4, DROP OFF AND LOAD, PROCEED TO PHOMOLONG STATION, OFFLOAD AND LOAD, TURN LEFT INTO M20, PROCEED UNTIL SOSHANGUVE EXTENTION 5, DROP OFF AND LOAD, TURN LEFT INTO SOSHANGUVE EXTENTION 9, DROP OFF AND LOAD, TURN RIGHT INTO EXTENTION 10, DROP OFF AND LOAD, PROCEED STRAIGHT AND PASS TUMISANG DAY CARE CENTRE. PROCEED TO BOIPELO DAY CARE CENTRE. DROP OFF AND LOAD. PROCEED TO KGETHEGO DAY CARE CENTRE, DROP OFF AND LOAD, PROCEED TO AYANDA PRIMARY SCHOOL OFFLOAD AND LOAD, PROCEED TO NEW SOUTH AFRICA HARDWARE, OFFLOAD AND LOAD, TURN LEFT INTO SOSHANGUVE EXTENTION 2, OFFLOAD AND LOAD, PROCEED AND TURN RIGHT INTO ITUMELENG PRIMARY SCHOOL ROAD, DROP OFF AND LOAD, TURN LEFT INTO SEKHIKHUNI STREET, PROCEED STRAIGHT AND JOIN M17, DROP OFF AND LOAD,

RETURN BACK THE SAME ROUTE

7.1.1.1 RIET-GAT TAXI RANK (MABOPANE) (Origin), GA-RANKUWA MAIN TAXI RANK (Destination) -GPTSH(SOLLDTA)3522(1001KJ10021A00056739)FROM RIETGAT MAIN TAXI RANK, LOAD, TURN RIGHT INTO BUITERKANT STREET, PROCEED AND TURN RIGHT INTO COMMISIONER STREET, PROCEED UNTIL WALTER GARAGE, TURN LEFT BETWEEN BLOCK A AND B, DROP OFF ONLY, PROCEED INTO GARANKUWA ZONE 16, PROCEED TO RAMOGODU SECTION, OFFLOAD, TURN LEFT INTO TAILUS STATION, OFFLOAD, PROCEED AND

TURN RIGHT INTO HOSPITAL ROAD, OFFLOAD, PROCEED AND TURN LEFT INTO GEORGE MOKHARI HOSPITAL MAIN TAXI RANK, DROP OFF AND LOAD.

RETURN BACK THE SAME ROUTE.

- 7.1.1.1 RIET-GAT TAXI RANK (MABOPANE) (Origin), GA-RANKUWA GEORGE MUKHARI HOSPITAL TAXI RANK (Destination) - GPTSH(SOLLDTA)3522.A1(1001KJ1001ON00056740)ALTERNATIVE: FROM RIETGAT MAIN TAXI RANK, LOAD, TURN RIGHT INTO BUITERKANT STREET, PROCEED AND TURN RIGHT INTO COMMISIONER STREET, PROCEED UNTIL WALTER GARAGE, TURN LEFT BETWEEN BLOCK A AND B, PROCEED UNTIL OLD BUS TERMINUS, TURN LEFT AND PROCEED AND PROCEED AND TURN RIGHT INTO LOVEDAY STREET AT TRAFFIC CIRCLE, TURN LEFT INTO MORULA SUN ROAD, PROCEED TO HEBRON ROAD, DROP OFF ONLY, PROCEED AND TURN LEFT INTO OK SHOPPING CENTRE, DROP OFF ONLY, PROCEED STRAIGHT AND JOIN GEORGE MOKHARI ROAD, PROCEED STRAIGHT AND TURN LEFT INTO GEORGE MOKHARI HOSPITAL MAIN TAXI RANK. DROP OFF AND LOAD, RETURN BACK USING SAME ROUTE.
- 7.1.1.1 RIET-GAT TAXI RANK (MABOPANE) (Origin), SOSHANGUVE BLOCK T AND V (Destination) -GPTSH(SOLLDTA)3520(1001KJ10021800056737)FROM RIETGAT MAIN TAXI RANK, LOAD, TURN LEFT INTO BUITEKANT STREET, PROCEED AND TURN RIGHT INTO MASHAMAITE ROAD, PROCEED STRAIGHT UNTIL BLOCK DD CROSSROAD, TURN LEFT INTO BLOCK FF OUTLINE, PROCEED AND TURN RIGHT INTO HAMMANSKRAL ROAD, PROCEED AND TURN LEFT INTO BLOCK T, OFFLOAD AND LOAD, PROCEED AND TURN RIGHT INTO BLOCK V, PROCEED AND TURN RIGHT INTO HAMMANSKRAAL ROAD,

RETURN

ROM SOSHANGUVE BLOCK V, PROCEED AND TURN RIGHT INTO HAMMANSKRAAL ROAD, PROCEED AND TURN LEFT INTO BLOCKS W, R, X, Y, P, S, MM, OFFLOAD AND LOD, TURN RIGHT INTO SOUTPAN ROAD, TURN LEFT INTO MASHAMAITE ROAD, PROCEED STRAIGHT AND TURN RIGHT INTO RIETGAT MAIN TAXI RANK, OFFLOAD AND LOAD, ALL THE WAY.

- 7.1.1.1 RIET-GAT TAXI RANK (MABOPANE) (Origin), SOUTPAN TEMPORARY ALLOCATED TAXI RANK (Destination) -GPTSH(SOLLDTA)3521(1001KJ10021900056738)FROM RIETGAT MAIN TAXI RANK, LOAD, PROCEED AND TURN LEFT INTO BUITEKANT STREET, PROCEED AND TURN RIGHT INTO MASHAMAITE ROAD, PROCEED STRAIGHT UNTIL BLOCK DD CROSSROAD, TURN LEFT INTO BLOCK FF OUTLINE, PROCEED AND TURN RIGHT INTO HAMMANSKRAL ROAD, TURN LEFT INTO M35, PROCEED STRAIGHT UNTIL SOUTPAN TRADING STORE, OFFLOAD AND LOAD, TURN RIGHT INTO SOSHANGUVE SOUTPAN SECTION, PROCEED TO SOUTPAN TEMPORARY ALLOCATED TAXI RANK, DROP OFF AND LOAD. RETURN USING SAME ROUTE:
- 7.1.1.1 RIET-GAT TAXI RANK (MABOPANE) (Origin), SOSHANGUVE BLOCK FF, GG AND PP (Destination) -GPTSH(SOLLDTA)3518(1001KJ10021700056735)FROM RIETGAT MAIN TAXI RANK, LOAD, PROCEED AND TURN LEFT INTO BUITEKANT STREET, PROCEED AND TURN RIGHT INTO MASHAMAITE STREET, OFFLOAD AND LOAD, TURN LEFT INTO BLOCK FF, OFFLOAD AND LOAD, PROCEED AND TURN LEFT BETWEEN BLOCK FF AND GG, OFFLOAD AND LAOD, TURN RIGHT INTO BLOCK GG, OFFLOAD AND LOAD, PROCEED AND TURN RIGHT MANGOPE HIGHWAY, PROCEED AND TURN LEFT BETWEEN BLOCK HH AND CHRIS- HANI, OFFLOAD AND LOAD, PROCEED AND TURN RIGHT INTO BLOCK PP, OFFLOAD AND LOAD,

RETURN

FROM SOSHANGUVE CHRIS HANI (BLOCK PP), LOAD, PROCEED TO BLOCK HH, OFFLOAD AND LOAD, TURN LEFT BETWEEN BLOCK HH AND JJ, OFFLOAD AND LOAD, PROCEED STRAIGHT INTO BUITEKANT STREET, OFFLOAD AND LOAD, PROCEED AND TURN RIGHT INTO RIETGAT MAIN TAXI RANK, OFFLOAD AND LOAD.

7.1.1.1 RIET-GAT TAXI RANK (MABOPANE) (Origin), SOSHANGUVE BLOCK T AND V (Destination) -GPTSH(SOLLDTA)3519(1001KJ10021800056736)FROM RIETGAT MAIN TAXI RANK, LOAD, PROCEED AND TURN LEFT INTO BUITEKANT STREET, PROCEED AND TURN RIGHT INTO MASHAMAITE STREET, PROCEED AND TURN LEFT INTO SOUTPAN ROAD, PROCEED STRAIGHT UNTIL STOOTSKOOL, OFFLOAD AND LOAD, TURN RIGHT INTO HAMMANSKRAAL ROAD, TURN LEFT INTO BLOCK T, OFFLOAD AND LOAD, PROCEED AND TURN RIGHT INTO BLOCK V, OFFLOAD AND LOAD,

RETURN

FROM SOSHANGUVE BLOCK V, PROCEED AND TURN RIGHT INTO HAMMANSKRAAL ROAD, PROCEED AND TURN LEFT INTO BLOCKS W, R, X, Y, P, S, MM, OFFLOAD AND LOD, TURN RIGHT INTO SOUTPAN ROAD, TURN LEFT INTO MASHAMAITE ROAD, PROCEED STRAIGHT AND TURN RIGHT INTO RIETGAT MAIN TAXI RANK, OFFLOAD AND LOAD, ALL THE WAY.

7.1.1.1 RIET-GAT TAXI RANK (MABOPANE) (Origin), SOSHANGUVE BLOCK X (Destination) -GPTSH(SOLLDTA)3516(1001KJ10021500056733)FROM RIETGAT MAIN TAXI RANK, LOAD, TURN LEFT INTO

BUITEKANT STREET, TURN RIGHT INTO MASHAMAITE ROAD, OFFLOAD AND LOAD, PROCEED TO BLOCK KK, OFFLAOD AND LOAD, PROCEED AND TURN LEFT INTO M35, PROCEED AND TURN RIGHT BETWEEN BLOCK S AND R, PROCEED STRAIGHT AND ENTER SOSHANGUVE BLOLCK X, PROCEED AND CIRCULATE WITHIN BLOCK X, OFFLOAD AND LOAD,

RETURN WITH THE SAME ROUTE BACK TO RIETGAT TAXI RANK, OFFLOADING AND LOAD ALL THE WAY.

7.1.1.1 RIET-GAT TAXI RANK (MABOPANE) (Origin), SOSHANGUVE BLOCK S AND W (Destination) -GPTSH(SOLLDTA)3517(1001KJ10021600056734)FROM RIETGAT MAIN TAXI RANK, LOAD, PROCEED AND TURN LEFT INTO BUITEKANT STREET, TURN RIGHT INTO MASHAMAITE ROAD, PROCEED TO KK, OFFLOAD AND LOAD, PROCEED AND TURN LEFT INTO SOUTPAN ROAD (M35), OFFLOAD AND LOAD, TURN RIGHT AND PROCEED BETWEEN BLOCK S AND R, OFFLOAD AND LOAD, TURN LEFT BETWEEN BLOCK S AND W, PROCEED AND TURN RIGHT INTO BLOCK W, OFFLOAD AND LOAD,

RETURN

FROM SOSHANGUVE BLOCK S AND W, LOAD, PROCEED AND TURN RIGHT BETWEEN S AND R, OFFLOAD AND LOAD, PROCEED AND TURN LEFT INTO SOUTPAN ROAD, OFFLOAD AND LOAD, TURN RIGHT INTO MASHAMAITE ROAD, OFFLOAD AND LOAD, TURN RIGHT INTO BUITEKANT ROAD, OFFLOAD AND LOAD, PROCEED AND TURN RIGHT INTO RIETGAT MAIN TAXI RANK, OFFLOAD AND LOAD

7.1.1.2 RIET-GAT TAXI RANK (MABOPANE) (Origin), SOSHANGUVE BLOCK MM (Destination) -GPTSH(SOLLDTA)3514(1001KJ10021300056729)FROM SOSHANGUVE RETGAT MAIN TAXI RANK, LOAD, TURN LEFT INTO BUITEKANT STREET, PROCEED AND TURN RIGHT IN TO MASHAMAITE GARAGE ROAD, OFFLOAD AND LOAD, PROCEED AND TURN RIGHT INTO BLOCK SS, OFFLOAD AND LOAD, PROCEED STRAIGHT AND TURN LEFT INTO BLOCK P, OFFLOAD AND LOAD, PROCEED STRAIGHT INTO BLOCK Y, DROP OFF AND LOAD, TURN LEFT WITHIN BLOCK Y, OFFLOAD AND LOAD, PROCEED STRAIGHT AND TURN LEFT AT INTERSECTION, TURN LEFT INTO BLOCK MM, DROP OFF AND LOAD WITHIN BLOCK MM.

RETURN USING SAME ROUTE (OFFLOAD AND LOAD ALL THE WAY)

- 7.1.1.2 RIET-GAT TAXI RANK (MABOPANE) (Origin), SOSHANGUVE BLOCK KK, R, S, X AND P (Destination) -GPTSH(SOLLDTA)3515(1001KJ10021400056731)FROM RIETGAT MAIN TAXI RANK, LOAD, PROCEED AND TURN LEFT INTO BUITEKANT STREET, TURN RIGHT INTO MASHAMAITE ROAD, PROCEED TO BLOCK KK, OFFLOAD AND LOAD, TURN LEFT INTO BLOCK KK, TURN LEFT INTO SOUTPAN ROAD, PROCEED AND TURN RIGHT BETWEEEN BLOCK S AND R, OFFLOAD AND LOAD, PROCEED AND TURN RIGHT BETWEEEN BLOCK R AND X, OFFLOAD AND LOAD, PROCEED AND TURN RIGHT BETWEEEN BLOCK R AND P, OFFLOAD AND LOAD, PROCEED AND CROSS SOUTPAN ROAD, PROCEED STRAIGHT INTO MASHAMAITE ROAD, TURN LEFT INTO BUITEKANT STREET, OFFLOAD AND LOAD, PROCEED AND TURN RIGHT INTO RIETGAT MAIN TAXI RANK.
- 7.1.1.2 RIET-GAT TAXI RANK (MABOPANE) (Origin), SOSHANGUVE BLOCK F, G AND H. (TRANSFER) (Destination) -GPTSH(SOLLDTA)3512(1001KJ10020W00056726)FROM SOSHANGUVE REITGAT MAIN TAXI RANK, LOAD, PROCEED STRAIGHT INTO CARAVAN ROAD, TURN LEFT INTO SOSHANGUVE BLOCK BB, PROCEED ACROSS FOURWAY STOP, PROCEED INTO BLOCK DD, OFFLOAD AND OFFLOAD, PROCEED AND MAKE A U-TURN AT CIRCLE, OFFLOAD AND LOAD.

RETURN USING SAME ROUTE:

3512.A1 ALTERNATIVE:A1

FROM SOSHANGUVE RIETGAT MAIN TAXI RANK, LOAD, PROCEED STRAIGHT INTO CARAVAN ROAD, OFFLOAD AND LOAD, TURN LEFT BETWEEN BLOCK BB AND DD, OFFLOAD AND LOAD, TURN RIGHT INTO BLOCK DD, OFFLOAD AND LOAD, PROCEED AND MAKE AU-TURN AT END OF ROAD CIRCLE, DROP OFF AND LOAD,

RETURN

FROM BLOCK DD END OF ROAD CIRCLE, PROCEED AND TURN RIGHT BETWEEN BLOCK DD AND BB, OFFLOAD AND LOAD, PROCEED AND TURN LEFT INTO MASHAMAITE GARAGE ROAD, OFFLOAD AND LOAD, PROCEED AND TURN LEFT INTO BUITERKANT STREET, PROCEED AND TURN RIGHT INTO RIETGAT MAIN TAXI RANK, OFFLOAD AND LOAD.

7.1.1.2 RIET-GAT TAXI RANK (MABOPANE) (Origin), SOSHANGUVE BLOCK P AND Y (Destination) -GPTSH(SOLLDTA)3513(1001KJ10021200056728)FROM SOSHANGUVE RETGAT MAIN TAXI RANK, LOAD, TURN LEFT INTO BUITEKANT STREET, PROCEED AND TURN RIGHT IN TO MASHAMAITE GARAGE ROAD, OFFLOAD AND LOAD, PROCEED AND TURN RIGHT INTO BLOCK SS, OFFLOAD AND LOAD, PROCEED STRAIGHT AND TURN LEFT INTO BLOCK P, OFFLOAD AND LOAD, PROCEED STRAIGHT INTO BLOCK Y, DROP OFF AND LOAD, TURN LEFT WITHIN BLOCK Y, OFFLOAD AND LOAD,

RETURN

FROM SOSHANGUVE BLOCK Y, LOAD, PROCEED INTO BLOCK P, TURN LEFT INTO MASHAMAITE ROAD, OFFLOAD AND LOAD, TURN LEFT INTO BUITERKANT STREET, OFFLOAD AND LOAD, PROCEED AND TURN RIGHT INTO RIETGAT MAIN TAXI RANK, DROP OFF AND LOAD.

7.1.1.2 SOSHANGUVE RIETGAT MAIN TAXI RANK (Origin), SOSHANGUVE APLA SECTION (Destination) -GPTSH(SOLLDTA)3509(10010K10021000056721)FROM RIETGAT MAIN TAXI RANK, LOAD, TURN LEFT INTO BUITEKANT STREET, PROCEED STRAIGHT TO BLOCK IA AND FF, DROP OFF AND LOAD, PROCEED TO BLOCK LL AND GG, DROP OFF AND LOAD, PROCEED TO BLOCK JJ AND HH, DROP OFF AND LOAD, TURN LEFT INTO BLOCK JJ, PROCEED STRAIGHT UNTIL SOSHANGUVE APLA SECTION, DROP OFF AND LOAD,

RETURN BACK USING THE SAME ROUTE

7.1.1.2 RIET-GAT TAXI RANK (MABOPANE) (Origin), SOSHANGUVE BLOCK F, G AND H. (TRANSFER) (Destination) -GPTSH(SOLLDTA)3511(1001KJ10020W00056722)3511 FROM REITGAT MAIN TAXI RANK, LOAD, TURN RIGHT INTO BUITERKANT STREET, DROP OFF AND LOAD, TURN LEFT INTO GARDEN CENTER ROAD, OFFLOAD AND LOAD, PROCEED BETWEEN BLOCK AA AND F, OFFLOAD AND LOAD, TURN LEFT INTO TOTAL GARAGE ROAD, OFFLOAD AND LOAD, TURN RIGHT INTO HALALA ROAD, DROP OFF AND LOAD, PROCEED AND TURN RIGHT INTO COLLEGE ROAD, PROCEED UNTIL TRANSFER, OFFLOAD AND LOAD.

RETURN BACK THE SAME ROUTE

7.1.1.2 RIET-GAT TAXI RANK (MABOPANE) (Origin), PRETORIA BLOED STREET RETAIL PARK MAIN TAXI RANK (Destination) - GPTSH(SOLLDTA)3507.A3(1001KJ1001MX00056719)ALTERNATIVE: FROM RIETGAT MAIN TAXI RANK, LOAD, TURN RIGHT INTO BUITEKANT STREET, PROCEED AND TURN LEFT INTO RUTH FIRST ROAD, PROCEED TO BLOCK UU, WW, LKK, LOAD, PROCEED AND TURN LEFT INTO M20, LOAD, TURN RIGHT INTO BLOCK XX, LOAD, TURN RIGHT INTO THAPELO KHUNGWANA FUNERAL PARLOUR, LOAD, TURN RIGHT WITHIN BLOCK XX, AND PROCEED TO WHITE HOUSE, LOAD, PROCEED TO BIG TIME CELL C, LOAD, TURN RIGHT INTO LETLAPENG PASSAGE, LOAD, TURN LEFT NEXT TO MASHIPISANE SHOP, LOAD, TURN RIGHT INTO UMPHOKO STREET, LAOD, TURN RIGHT INTO UMPHAFA STREET, LAOD, TURN AT PAULINE TACK SHOP, LOAD, TURN RIGHT INTO M20, TURN LEFT INTO R80, PROCEED AND TURN RIGHT INTO DF MALAN ROAD, TURN RIGHT INTO BOOM STREET, OFFLOAD, TURN RIGHT INTO PRINSLOO STREET, OFFLOAD, PROCEED AND TURN RIGHT INTO BLOED STREET MAIN TAXI RANK. OFFLOAD AND LOAD.

RETURN:

FROM BLOED STREET MAIN TAXI RANK, LOAD, TURN RIGHT INTO BLOED STREET, TURN RIGHT INTO DF MALAN ROAD, TURN LEFT INTO R80, PROCEED AND TURN LEFT INTO M20 (HEBRON ROAD), TURN LEFT INTO BLOCK XX, OFFLOAD, TURN RIGHT INTO THAPELO KHUNGWANA FUNERAL PARLOUR, OFFLOAD, TURN RIGHT AND PROCEED STRAIGHT TO WHITE HOUSE, OFFLOAD, PROCEED TO BIG TIME CELL C, OFFLOAD, TURN RIGHT AND TURN LEFT INTO LETLAPENG, OFFLOAD, TURN LEFT NEXT TO MASHIPISANE SHOP, OFFLOAD, TURN RIGHT INTO UMPHOKO STREET, OFFLOAD, TURN RIGHT INTO UMPHAFA STREET, OFFLOAD, TURN LEFT AND RIGHT INTO RETHUSASECHABA TUCK SHOP, OFFLOAD, PROCEED TO THANDABANTU TUCK SHOP OFFLOAD, MAKE A U-TURN TURN AT PAULINE TACK SHOP, TURN LEFT INTO M20, PROCEED AND TURN RIGHT INTO BLCKS UU AND WW, PROCEED STRAIGHT INTO BUITEKANT STREET, PROCEED AND CROSS COMMISSIONER STREET, PROCEED AND TURN LEFT INTO RIETGAT MAIN TAXI RANK. OFFLOAD AND LOAD.

7.1.1.2 SOSHANGUVE RIETGAT MAIN TAXI RANK (Origin), SOSHANGUVE BLOCK NN (Destination) -GPTSH(SOLLDTA)3508(1001OK10020Z00056720)FROM SOSHANGUVE RIETGAT MAIN TAXI RANK, LOAD, TURN LEFT INTO BUITEKANT STREET, PROCEED AND TURN LEFT INTO MASHAMAITE ROAD, TURN RIGHT INTO BUS DEPOT ROAD, TURN LEFT INTO BLOCK NN, DROP OFF AND LOAD,

RETURN

FROM SOSHANGUVE BLOCK NN, LOAD, TURN RIGHT INTO LUCAS MANGOPE HIGH-WAY, DROP OFF AND LOAD, TURN RIGHT INTO BUITEKANT STREET, TURN RIGHT INTO SOSHANGUVE RIETGAT MAIN TAXI RANK.

7.1.1.2 RIET-GAT TAXI RANK (MABOPANE) (Origin), PRETORIA BLOED STREET RETAIL PARK MAIN TAXI RANK (Destination) - GPTSH(SOLLDTA)3507(1001KJ1001MX00056716)FROM RIETGAT MAIN TAXI RANK, LOAD, TURN RIGHT INTO BUITERKANT STREET, PROCEEED AND TURN LEFT INTO COMMISIONER STREET, PROCEED STRAIGHT INTO R80, TURN LEFT INTO MOPANE ROAD, TURN RIGHT INTO SOUTPAN ROAD (M35), OFFLOAD, PROCEEED TO ONDERSTERPOORT HOSPITAL, OFFLOAD, TURN LEFT INTO R566, PROCEED AND TURN RIGHT INTO M1 SOUTH, PROCEED TO PRETORIA ROAD, DROP OFF AND LOAD, PROCEED AND TURN RIGHT INTO PAUL KRUGER STREET, OFFLOAD AND LOAD, TURN LEFT INTO BOOM STREET, OFFLOAD, TURN RIGHT INTO PRINSLOO STREET, OFFLOAD, TURN RIGHT INTO BLOED STREET, PROCEED AND TURN RIGHT INTO STREET MAIN TAXI RANK, DROP OFF AND LOAD.

RETURN:

FROM BLOED STREET MAIN TAXI RANK, LOAD, TURN RIGHT INTO BLOED STREET, TURN RIGHT INTO PAUL KRUGER STREET, PROCEED STRAIGHT INTO MANSFIELD ROAD OR PAULKRUGER STREET, OFFLOAD, PROCEED AND STRAIGHT INTO DF MALAN ROAD, TURN LEFT INTO R566, TURN RIGHT INTO M35 (SOUTPAN ROAD), OFFLOAD, TURN LEFT INTO MOPANE ROAD, OFFLOAD, TURN RIGHT INTO COMMISIONER STREET, OFFLOAD, PROCEED AND TURN RIGHT INTO BUITERKANT STREET, OFFLOAD, PROCEED AND TURN LEFT INTO RIETGAT MAIN TAXI RANK.

7.1.1.2 RIET-GAT TAXI RANK (MABOPANE) (Origin), PRETORIA BLOED STREET RETAIL PARK MAIN TAXI RANK (Destination) - GPTSH(SOLLDTA)3507.A1(1001KJ1001MX00056717)ALTERNATIVE: FROM RIETGAT MAIN TAXI RANK, LOAD, TURN RIGHT INTO BUITERKANT STREET, PROCEEED, TURN LEFT INTO COMMISIONER STREET, PROCEED STRAIGHT INTO R80, TURN LEFT INTO MOPANE ROAD, TURN RIGHT INTO SOUTPAN ROAD (M35), OFFLOAD, PROCEED TO ONDERSTERPOORT HOSPITAL, OFFLOAD, TURN LEFT INTO R556, PROCEED AND TURN RIGHT INTO M1, PROCEED AND PASS PRETORIA ROAD, DROP OFF AND LOAD, PROCEED AND TURN RIGHT INTO PAUL KRUGER STREET, DROP OFF AND LOAD, PROCEED AND TURN LEFT INTO VERMEULIN STREET, OFFLOAD, TURN LEFT INTO VAN DER WALT STREET, OFFLOAD, TURN RIGHT INTO BOOM STREET, OFFLOAD, TURN RIGHT INTO PRINSLOO STREET, OFFLOAD, PROCEED AND TURN RIGHT INTO BLOED STREET RETAIL PARK MAIN TAXI RANK, DROP OFF AND LOAD.

RETURN:

FROM BLOED STREET MAIN TAXI RANK, LOAD, TURN RIGHT INTO BLOED STREET, TURN RIGHT INTO PAUL KRUGER STREET, PROCEED STRAIGHT INTO MANSFIELD ROAD OR PAUL KRUGER STREET, PROCEED STRAIGHT INTO DF MALAN ROAD, TURN LEFT INTO R566, TURN RIGHT INTO M35 SOUTPAN ROAD, OFFLOAD, TURN LEFT INTO MOPANE ROAD, OFFLOAD, TURN RIGHT INTO COMMISIONER STREET, OFFLOAD, PROCEED AND TURN RIGHT INTO BUITERKANT STREET OFFLOAD, PROCEED AND TURN LEFT INTO RIETGAT MAIN TAXI RANK.

ALTERNATIVE RETURN:

FROM BLOED STREET MAIN TAXI RANK, LOAD, TURN RIGHT INTO BLOED STREET, TURN RIGHT INTO PAUL KRUGER STREET, PROCEED STRAIGHT INTO MANSFIELD ROAD OR PAULKRUGER STREET, PROCEED STRAIGHT INTO DF MALAN ROAD, TURN LEFT INTO R566, PROCEED STRAIGHT AND TURN LEFT INTO R80, PROCEED STRAIGHT INTO COMMISINER STREET, OFFLOAD, TURN RIGHT INTO BUITERKANT STREET, OFFLOAD, PROCEED AND TURN LEFT INTO RIETGAT MAIN TAXI RANK.

7.1.1.3 RIET-GAT TAXI RANK (MABOPANE) (Origin), PRETORIA BELLE OMBRE MAIN TAXI RANK (Destination) -GPTSH(SOLLDTA)3506(1001KJ1001R800056714)FROM RIETGAT MAIN TAXI RANK, LOAD, TURN RIGHT INTO BUITERKANT STREET, PROCEED AND TURN LEFT INTO COMMISIONER STREET, PROCEED STRAIGHT INTO R80, OFF RAMP AND TURN LEFT INTO BREMMER STREET, OFFLOAD, PROCEED AND TURN LEFT INTO MOOT STREET, OFFLOAD, TURN RIGHT INTO DF MALAN ROAD, OFFLOAD, PROCEED AND TURN LEFT INTO BOOM STREET, OFFLOAD, PROCEED AND TURN LEFT INTO PORTGITER STREET, OFFLOAD, PROCEED AND TURN RIGHT INTO BELLE OMBRE PLAZA MAIN TAXI RANK, DROP OFF AND LOAD.

RETURN :

FROM BELLE OMBRE PLAZA MAIN TAXI RANK, LOAD, PROCEED STRAIGHT INTO SCHUBARD STREET, TURN RIGHT INTO BLOED STREET, PROCEED AND TURN RIGHT INTO DF MALAN ROAD, PROCEED AND TURN LEFT INTO R80, PROCEED STRAIGHT INTO COMMISSIONER STREET, OFFLOAD, PROCEED AND TURN RIGHT INTO BUITERKANT STREET, OFFLOAD, PROCEED AND TURN LEFT INTO RIETGAT MAIN TAXI RANK.

7.1.1.3 RIET-GAT TAXI RANK (MABOPANE) (Origin), BELLE OMBRE STATION MAIN TAXI RANK (Destination) - GPTSH(SOLLDTA)3506.A1(1001KJ1001RA00056715)ALTERNATIVE:

FROM RIETGAT MAIN TAXI RANK, LOAD, TURN RIGHT INTO BUITERKANT STREET, PROCEED AND TURN LEFT INTO COMMISIONER STREET, PROCEED STAIGHT INTO R80, OFF RAMP AND TURN LEFT INTO BREMMER STREET, OFFLOAD, PROCEED AND TURN LEFT INTO MOOT STREET, OFFLOAD, TURN RIGHT INTO DF MALAN ROAD, OFFLOAD, PROCEED AND TURN LEFT INTO BOOM STREET, OFFLOAD, PROCEED AND TURN LEFT INTO COWIE STREET, PROCEED AND TURN RIGHT INTO BELLE OMBRE STATION MAIN TAXI RANK, DROP OFF AND LOAD.

RETURN:

FROM BELLE OMBRE MAIN TAXI RANK, LOAD, TURN LEFT INTO COWIE STREET, TURN RIGHT INTO BLOED STREET, PROCEED AND TURN RIGHT INTO DF MALAN ROAD, TURN LEFT INTO MABOPANE HIGH-WAY (R80), PROCEED STAIGHT INTO COMMISIONER STREET, OFFLOAD, PROCEED AND TURN RIGHT INTO BUITERKANT STREET, OFFLOAD, PROCEED AND TURN LEFT INTO RIETGAT MAIN TAXI RANK, DROP OFF AND LOAD.

7.1.1.3 RIET-GAT TAXI RANK (MABOPANE) (Origin), PRETORIA BLOED STREET RETAIL PARK MAIN TAXI RANK

(Destination) - GPTSH(SOLLDTA)3505.A2(1001KJ1001MX00056712)ALTERNATIVE:

FROM RIETGAT MAIN TAXI RANK, LOAD, TURN RIGHT INTO BUITERKANT STREET, PROCEED AND TURN LEFT INTO COMMISIONER STREET, PROCEED STRAIGHT INTO R80, PROCEED STRAIGHT AND TURN RIGHT INTO DF MALAN, TURN LEFT INTO BOOM STREET, DROP OFF, TURN RIGH INTO SCHURBAT STREET, DROP OFF ONLY, TURN LEFT INTO VERMEULEN STREET, DROP OFF, PROCEED STRAIGHT AND TURN LEFT INTO BEATRIX STREET, DROP OFF, TURN RIGHT INTO DR SAVAGE ROAD, DROP OFF, PROCEED AND TURN RIGHT INTO BLOED STREET, DROP OFF, PROCEED AND TURN RIGHT INTO BLOED STREET, DROP OFF, PROCEED AND TURN RIGHT INTO AND LOAD.

RETURN :

FROM BLOED MAIN TAXI RANK, LOAD, TURN RIGHT INTO BLOED STREET, TURN RIGHT INTO DF MALAN ROAD, TURN LEFT INTO R80, PROCEED STRAIGHT INTO COMMISSIONER STREET, PROCEED AND TURN RIGHT INTO BUITERKANT STREET, PROCEED AND TURN LEFT IINTO RIETGAT MAIN TAXI RANK. DROP OFF.

7.1.1.3 RIET-GAT TAXI RANK (MABOPANE) (Origin), PRETORIA BLOED STREET RETAIL PARK MAIN TAXI RANK (Destination) - GPTSH(SOLLDTA)3505.A3(1001KJ1001MX00056713)ALTERNATIVE : FROM RIETGAT MAIN TAXI RANK, LOAD, TURN RIGHT INTO BUITERKANT STREET, PROCEED AND TURN LEFT INTO COMMISIONER STREET, PROCEED UNTIL R80, PROCEED STRAIGHT AND TURN RIGHT INTO DF MALAN ROAD, TURN LEFT INTO BOOM STREET, OFFLOAD, TURN RIGHT INTO SCHURBAT STREET, DROP OFF ONLY, TURN LEFT INTO VERMEULEN STREET, OFFLOAD, PROCEED AND TURN LEFT INTO BEATRIX STREET, OFFLOAD, PROCEED AND TURN LEFT INTO PROES STREET, OFFLOAD, TURN RIGHT INTO DU TOIT STREET, OFFLOAD, PROCEED STRAIGHT AND JOIN BLOED STREET, TURN RIGHT INTO BLOED STREET MAIN TAXI RANK. DROP OFF AND LOAD.

RETURN :

FROM BLOED MAIN TAXI RANK, LOAD, TURN RIGHT INTO BLOED STREET, TURN RIGHT INTO DF MALAN ROAD, TURN LEFT INTO R80, PROCEED STRAIGHT INTO COMMISSIONER STREET, PROCEED AND TURN RIGHT INTO BUITERKANT STREET, PROCEED AND TURN LEFT IINTO RIETGAT MAIN TAXI RANK. DROP OFF.

7.1.1.3 RIET-GAT TAXI RANK (MABOPANE) (Origin), SOSHANGUVE BLOCK HH (Destination) -GPTSH(SOLLDTA)3510(1001KJ10021100056710)FROM RIETGAT MAIN TAXI RANK, LOAD, TURN LEFT INTO BUITEKANT STREET, PROCEED TO BLOCK IA TO FF, DROP OFF AND LOAD, PROCEED TO BLOCK LL AND GG, OFFLOAD AND LOAD, PROCEED TO BLOCK JJ AND HH, DROP OFF AND LOAD, TURN RIGHT INTO BLOCK HH, DROP OFF AND LOAD,

RETURN:

FROM SOSHANGUVE BLOCK HH, LOAD, PROCEED AND TURN LEFT INTO LERATO BOTTLE STORE ROAD, OFFLOAD AND LOAD, TURN LEFT INTO BUITEKANT STREET, LOAD AND OFFLOAD, PROCEED AND TURN RIGHT INTO RIETGAT MAIN TAXI RANK.

7.1.1.3 SOSHANGUVE RIETGAT MAIN TAXI RANK (Origin), SOSHANGUVE BLOCK F, G AND H. (TRANSFER) (Destination) -GPTSH(SOLLDTA)3501.A2(10010K10020W00056711)ALTERNATIVE : FROM REITGAT MAIN TAXI RANK, LOAD, TURN RIGHT INTO BUITEKANT STREET, TURN LEFT AT GARDEN CENTRE, PROCEED STRAIGHT AND TURN LEFT INTO TOTAL GARAGE ROAD, PROCEED AND TURN RIGHT INTO HALALA ROAD, TURN RIGHT INTO COLLEGE ROAD. PROCEED STRAIGHT UNTIL TRANSFER, DROP OFF AND LOAD ALONG THE ROUTE.

RETURN BACK THE SAME ROUTE TO RIETGAT MAIN TAXI RANK.

7.1.1.3 RIET-GAT TAXI RANK (MABOPANE) (Origin), PRETORIA BLOED STREET RETAIL PARK MAIN TAXI RANK (Destination) - GPTSH(SOLLDTA)3505.A4(1001KJ1001MX00056702)ALTERNATIVE:A4 FROM RIETGAT MAIN TAXI RANK, LOAD, TURN RIGHT INTO BUITERKANT STREET, PROCEED AND TURN LEFT INTO COMMISIONER STREET, PROCEED STRAIGHT INTO R80, PROCEED AND TURN RIGHT INTO DF MALAN ROAD, TURN LEFT INTO BOOM STREET, OFFLOAD, PROCEED AND TURN RIGHT INTO PAUL KRUGER, OFFOAD, TURNLEFT INTO VERMEULIN STREET, OFFLOAD, TURN LEFT INTO VANDER WALT STREET, OFFLOAD, TURN RIGHT INTO BOOM STREET, OFFLOAD, TURN RIGHT INTO PRINSLO STREET, PROCEED AND TURN RIGHT INTO BLOED STREET RATEIL PARK MAIN TAXI RANK.

RETURN :

FROM BLOED MAIN TAXI RANK, LOAD, TURN RIGHT INTO BLOED STREET, TURN RIGHT INTO DF MALAN ROAD, TURN LEFT INTO R80, PROCEED STRAIGHT INTO COMMISSIONER STREET, PROCEED AND TURN RIGHT INTO BUITERKANT STREET, PROCEED AND TURN LEFT IINTO RIETGAT MAIN TAXI RANK. DROP OFF.

7.1.1.3 RIET-GAT TAXI RANK (MABOPANE) (Origin), PRETORIA BLOED STREET RETAIL PARK MAIN TAXI RANK

(Destination) - GPTSH(SOLLDTA)3505.A5(1001KJ1001MX00056709)ALTERNATIVE :A5 FROM RIETGAT MAIN TAXI RANK, LOAD, TURN RIGHT INTO BUITERKANT STREET, PROCEED AND TURN LEFT INTO COMMISIONER STREET, PROCEED STRAIGHT INTO R80, PROCEED AND OFF-RAMP LEFT INTO BREMMER STREET, OFFLOAD, PROCEED AND TURN LEFT INTO MOOT STREET, OFFLOAD, TURN RIGHT INTO DF MALAN ROAD, OFFLOAD, PROCEED AND TURN LEFT INTO BOOM STREET, OFFLOAD, PROCEED AND TURN RIGHT INTO PRINSLO STREET, OFFLOAD, TURN RIGHT INTO BLOED STREET, PROCEED AND TURN RIGHT INTO BLOED STREET MAIN TAXI RANK.

RETURN :

FROM BLOED MAIN TAXI RANK, LOAD, TURN RIGHT INTO BLOED STREET, TURN RIGHT INTO DF MALAN ROAD, TURN LEFT INTO R80, PROCEED STRAIGHT INTO COMMISSIONER STREET, PROCEED AND TURN RIGHT INTO BUITERKANT STREET, PROCEED AND TURN LEFT IINTO RIETGAT MAIN TAXI RANK. DROP OFF.

7.1.1.3 RIET-GAT TAXI RANK (MABOPANE) (Origin), PRETORIA BLOED STREET RETAIL PARK MAIN TAXI RANK (Destination) - GPTSH(SOLLDTA)3505.A1(1001KJ1001MX00056690)A1 ALTERNATIVE:A1 FROM RIETGAT MAIN TAXI RANK, LOAD, TURN RIGHT INTO BUITERKANT STREET, PROCEED AND TURN LEFT INTO COMMISIONER STREET, PROCEED STRAIGHT INTO R80, PROCEED STRAIGHT AND TURN RIGHT INTO DF MALAN ROAD, TURN LEFT INTO BOOM STREET, OFFLOAD, TURN RIGHT INTO SCHUBARD STREET, OFFLOAD, TURN LEFT INTO VERMEULEN STREET, OFFLOAD, TURN LEFT INTO DU TOIT STREET, OFFLOAD, PROCEED AND TURN LEFT INTO BLOED STREET, OFFLOAD, PROCEED AND TURN RIGHT INTO BLOED STREET RETAIL PARK MAIN TAXI RANK, DROP OFF AND LOAD.

RETURN :

FROM BLOED MAIN TAXI RANK, LOAD, TURN RIGHT INTO BLOED STREET, TURN RIGHT INTO DF MALAN ROAD, TURN LEFT INTO R80, PROCEED STRAIGHT INTO COMMISSIONER STREET, PROCEED AND TURN RIGHT INTO BUITERKANT STREET, PROCEED AND TURN LEFT IINTO RIETGAT MAIN TAXI RANK. DROP OFF.

7.1.1.3 RIET-GAT TAXI RANK (MABOPANE) (Origin), WONDERPARK SHOPPING COMPLEX TAXI RANK (Destination) -GPTSH(SOLLDTA)3504(1001KJ1001UM00056697)FROM RIETGAT MAIN TAXI RANK, LOAD, TURN RIGHT INTO BUITEKANT STREET, PROCEED AND PASS COMMISIONER STREET, TURN RIGHT INTO RUTH FIRST STREET, TURN LEFT INTO M17, TURN LEFT INTO M20 (HEBRON ROAD), PROCEED AND TURN RIGHT INTO M20 (ROSSLYN ROAD), TURN RIGHT INTO PIET PRETORIUS STREET, PROCEED AND TURN LEFT INTO DE-WAAL STREET, TURN RIGHT INTO DOREEN LAAN STREEET, TURN LEFT INTO FIRST AVENUE, TURN RIGHT INTO REGINALD LAAN STREET, TURN LEFT INTO DALE LAAN, DROP OFF AND LOAD, PROCEED TO AKASIA MUNICIPALITY OFFICES, OFFLOAD AND LOAD, TURN RIGHT INTO HENDRICK STREET, TURN LEFT INTO WONDERPARK SHOPPING COMPLEX, OFFLOAD AND LOAD.

RETURN BACK USING THE SAME ROUTE.

7.1.1.4 RIET-GAT TAXI RANK (MABOPANE) (Origin), AKASIA STATION MAIN TAXI RANK (Destination) -GPTSH(SOLLDTA)3503(1001KJ10020Y00056685)FROM RIETGAT MAIN TAXI RANK, LOAD, TURN RIGHT INTO BUITEKANT STREET, PROCEED AND PASS COMMISIONER STREET, TURN RIGHT INTO RUTH FIRST STREET, TURN LEFT INTO M17, TURN LEFT INTO M20 (HEBRON ROAD), PROCEED AND TURN RIGHT INTO M20 (ROSSLYN ROAD), TURN RIGHT INTO PIET PRETORIUS STREET, PROCEED AND TURN LEFT INTO DE-WAAL STREET, TURN RIGHT INTO DOREEN LAAN STREET, PROCEED AND TURN LEFT INTO FRED OTTO STREET, PROCEED AND ENTER AKASIA STATION MAIN TAXI RANK, DROP OFF AND LOAD.

RETURN USING SAME ROUTE

7.1.1.4 RIET-GAT TAXI RANK (MABOPANE) (Origin), PRETORIA BLOED STREET RETAIL PARK MAIN TAXI RANK (Destination) - GPTSH(SOLLDTA)3505(1001KJ1001MX00056687)FROM RIETGAT MAIN TAXI RANK, LOAD, TURN RIGHT INTO BUITERKANT STREET, PROCEED AND TURN LEFT INTO COMMISIONER STREET, PROCEED STRAIGHT INTO R80, PROCEED STRAIGHT AND TURN RIGHT INTO DF MALAN ROAD, TURN LEFT INTO BOOM STREET, OFFLOAD, TURN RIGH INTO SCHURBAT STREET, DROP OFF ONLY, TURN LEFT INTO VERMEULEN STREET, DROP OFF, TURN LEFT INTO VAN DER- WALT STREET, DROP OFF ONLY, TURN RIGHT INTO BOOM STREET, DROP OFF, TURN RIGHT INTO PRINSLO STREET, TURN RIGHT INTO BLOED STREET, PROCEED AND TURN RIGHT INTO BLOED STREET RETAIL PARK MAIN TAXI RANK. DROP OFF AND LOAD.

RETURN :

FROM BLOED MAIN TAXI RANK, LOAD, TURN RIGHT INTO BLOED STREET, TURN RIGHT INTO DF MALAN ROAD, TURN LEFT INTO R80, PROCEED STRAIGHT INTO COMMISSIONER STREET, PROCEED AND TURN RIGHT INTO BUITERKANT STREET, PROCEED AND TURN LEFT IINTO RIETGAT MAIN TAXI RANK. DROP OFF.

7.1.1.4 SOSHANGUVE RIETGAT MAIN TAXI RANK (Origin), SOSHANGUVE BLOCK F, G AND H. (TRANSFER) (Destination) -

GPTSH(SOLLDTA)3501(10010K10020W00056661)FROM RIETGAT MAIN TAXI RANK, LOAD, TURN RIGHT INTO BUITEKANT STREET, TURN LEFT INTO F WEST ROUTE, PROCEED STRAIGHT, TURN LEFT INTO OLD OFFICE ROAD, AT 3 WAY STOP TURN LEFT INTO TOTAL GARAGE ROAD BLOCK F, PROCEED STRAIGHT BETWEEN BLOCK F AND H, PROCEED STRAIGHT PASS FALALA UNTIL ENGEN GARAGE, BLOCK CC. RETURN BACK LOADING AND OFFLOADING, TURN LEFT INTO VILAKAZI ROAD, PROCEED STRAIGHT AND TURN RIGHT INTO COLLEGE ROAD PROCEED STRAIGHT UNTIL TRANSFER, DROP OFF AND LOAD ALONG THE ROUTE.

RETURN BACK THE SAME ROUTE TO RIETGAT MAIN TAXI RANK

7.1.1.4 SOSHANGUVE RIETGAT MAIN TAXI RANK (Origin), SOSHANGUVE BLOCK F, G AND H. (TRANSFER) (Destination) -GPTSH(SOLLDTA)3501.A1(1001OK10020W00056663)ALTERNATIVE :A1

FROM RIETGAT MAIN TAXI RANK, LOAD, PROCEED STRAIGHT INTO CARAVAN ROAD, TURN RIGHT INTO BLOCK AA, DROP OFF AND LOAD, PROCEED INTO NYATHIKAZI ROAD. DROP OFF AND LOAD, PROCEED AND TURN LEFT INTO BUITEKANT STREET, DROP OFF AND LOAD, TURN LEFT INTO F WEST ROAD, DROP OFF AND LOAD, PROCEED STRAIGHT AND TURN LEFT INTO OLD OFFICE ROAD, AT 3 WAY STOP TURN LEFT INTO TOTAL GARAGE ROAD BLOCK F, PROCEED STRAIGHT BETWEEN BLOCK F AND H, PROCEED STRAIGHT PASS FALALA UNTIL ENGEN GARAGE, BLOCK CC. RETURN BACK LOADING AND OFFLOADING, TURN LEFT INTO VILAKAZI ROAD, PROCEED STRAIGHT AND TURN RIGHT INTO COLLEGE ROAD PROCEED STRAIGHT UNTIL TRANSFER, DROP OFF AND LOAD ALONG THE ROUTE.

7.1.1.4 RIET-GAT TAXI RANK (MABOPANE) (Origin), SOSHANGUVE BLOCK K, L AND M ENDING AT CIRCUIT OFFICE (Destination) - GPTSH(SOLLDTA)3501.A3(1001KJ10020X00056672)ALTERNATIVE:3 FROM RIETGAT MAIN TAXI RANK, LOAD, TURN RIGHT INTO BUITERKANT STREET, PROCEED AND TURN RIGHT INTO BLOCK K, DROP OFF AND LOAD, PROCEED STRAIGHT INTO BLOCK M, DROP OFF AND LOAD, PROCEED UNTIL SOSHANGUVE TSHWANE UNIVERSITY OF TECHNOLOGY, DROP OFF AND LOAD, TURN RIGHT INTO T.U.T ROAD, PROCEED UNTIL CIRCUIT OFFICE, DROP OFF AND LOAD.

RETURN:

FROM CIRUIT OFFICE, LOAD, PROCEED STRAIGHT UNTIL T.U.T MAIN GATE, DROP OFF AND LOAD, PROCEED AND TURN RIGHT INTO PHILLIP ROAD, TURN RIGHT INTO BLOCK V V, PROCEED WITHIN BLOCK V V, TURN RIGHT INTO PHILLIP ROAD, PROCEED UNTIL TRANSFER ROAD, DROP OFF AND LOAD, PROCEED STRAIGHT AND RETURN BACK TO RIERGAT MAIN TAXI RANK.

- 7.1.1.4 RIET-GAT TAXI RANK (MABOPANE) (Origin), SOSHANGUVE BLOCK K, L AND M ENDING AT CIRCUIT OFFICE (Destination) - GPTSH(SOLLDTA)3501.A4(1001KJ10020X00056674)ALTERNATIVE:A4 FROM RIETGAT MAIN TAXI RANK, LOAD, TURN RIGHT INTO BUITERKANT STREET, PROCEED AND TURN RIGHT UNTIL BLOCK K (POWER STATION) PROCEED WITHIN BLOCK K, PROCEED AND PASS MASHIGO FUNERAL UNDERTAKER, PROCEED TURN RIGHT AT KALALA SHOPPING CENTRE (HILTOP), PROCEED STRAIGHT UNTIL T.JUNCTION AND TURN LEFT INTO T.U.T ROAD, TURN RIGHT AND PROCEED TOWARDS T.U.T MAIN GATE, PROCEED AND TURN LEFT INTO PHILLIP ROAD, DROP OFF AND LOAD, TURN RIGHT INTO BLOCK V V, PROCEED WITHIN BLOCK V V, TURN RIGHT INTO PHILLIP ROAD, PROCEED UNTIL TRANSFER ROAD, DROP OFF AND LOAD.
 - PROCEED STRAIGHT AND RETURN BACK TO RIERGAT MAIN TAXI RANK.
- 7.1.1.4 RIET-GAT TAXI RANK (MABOPANE) (Origin), ROSSLYN MAIN TAXI RANK (Destination) -GPTSH(SOLLDTA)3502(1001KJ1001Q600056680)NO INFORMATION ON ARTA FORM FROM REITGAT MAIN TAXI RANK, LOAD, TURN RIGHT INTO BUITERKANT STREET, PROCEED AND PASS COMMISIONER STREET, TURN RIGHT INTO RUTH FIRST STREET, TURN LEFT INTO M17, TURN LEFT INTO M20 (HEBRON ROAD), PROCEED AND TURN RIGHT INTO M20 (ROSSLYN ROAD), TURN RIGHT INTO KITSHOFF STREET, DROP OFF ONLY, TURN LEFT INTO PIET RAUTERNBACH STREET, DROP OFF ONLY, TURN LEFT INTO R566, DROP OFF, TURN RIGHT INTO HARDIE MULLER STREET, DROP OFF, PROCEED AND TURN RIGHT INTO FRANCE DU TOIT STREET, DROP OFF, PROCEED UNTIL BMW FACTORY, DROP OFF, TURN RIGHT INTO COR DELFOS STREET, DROP OFF, TURN RIGHT INTO HENDRIC VAN ECK STREET, DROP OFF, PROCEED AND TURN RIGHT INTO ERNEST OPPENHEIMER STREET, DROP OFF, PROCEED AND TURN LEFT INTO HILIUM STREET, DROP OFF, PROCEED AND TURN RIGHT INTO M20 (ROSSLYN ROAD), PROCEED AND TURN RIGHT INTO PIET PRETORIUS STREET, PROCEED AND TURN RIGHT INTO ROSSLYN MAIN TAXI RANK, DROP OFF AND LOAD. RETURN

FROM ROSSLYN MAIN TAXI RANK, TURN LEFT INTO PIET PRETORIUS STREET, TURN LEFT INTO M20 ROSSLYN ROAD, PROCEED AND TURN LEFT M20 (HEBRON ROAD), TURN RIGHT INTO M17, PROCEED AND TURN RIGHT INTO RUTH FIRST ROAD, TURN LEFT INTO BUITEKANT STREET, PROCEED STRAIGHT TO RIETGAT MAIN TAXI RANK DROP OFF AND LOAD.

5) 1 x 21 (Seating)

- 1) AOGPGP0127039 2) S G MACWELE 7211225351085 6
- 3) 32665 MOTODI STREET, EXTENSION 12 MAMELODI EAST, PRETORIA, 0122 Mamelodi Local Long Distance Taxi Association

Gazette Number: GPGTSHW912 (18 Jul 2019)

- 4) not available New OL
- 6)
- 7.1.) Proposed List of Routes
- 7.1.1.) Minibus taxi-type service
- 7.1.1.1. DENNEBOOM STATION MAIN TAXI RANK (Origin), CENTURION CBD MAIN TAXI RANK (Destination) -GPTSH(MALLDTA)2117(1001MY1001U900195637)From DenneboomTaxi rank turn left into Tsamaya Road proceed at Masakhane Bridge ¡V turn left into Watloo road proceed and join Watermeyer road, turn right into N4 highway proceed and turn left into N1 Johannesburg highway ¡V proceed until John Vorster Drive offramp ¡V proceed until Lenchen Avenue North ¡V turn right and turn left into Centurion Taxi Rank and return (Back to Denneboom) turn into South street and turn left into Hendrick Verwoed (R25)street change into John Vorster drive Witbank and proceed / turn left into Watermeyer road ¡V change into Watloo road and turn left into Zasm road into Denneboom Taxi Rank. fæ ALTENATIVE ROAD FROM DENNEBOOM TO CENTURION TAXI RANK

From Denneboom Taxi rank turn left to Tsamaya road, proceed straight to Sternvoort Road ¡V turn left into Petrolium road, proceed, turn right to Watloo Road, turn left into Pretoria Road proceed and turn right into Hans Strydjom road ¡V proceed straight and join Delmas road join Littleton road ¡V turn right into Centurion Taxi rank ¡V offload and load turn right into Botha street, again go back to Denneboom Taxi Rank in Mamelodi using the same route. fæ ALTENATIVE ROAD FROM CENTURION TO DENNEBOOM TAXI RANK

Turn left into Botha Ave, proceed turn right into M10, left into Sunderland Ridge, proceed to M10 Garsfontein, proceed pass R21, proceed pass M29 proceed pass M57, proceed pass M50 Delmas Road, proceed pass M33 into Lynwood Ridge, proceed pass M30 into Menlyn proceed pass Gildah Street proceed pass S. T. Barnard Road proceed pass M11 Atterbury Road proceed pass M6 Onbekend Road, proceed pass Silverlake, proceed to Circle pass over N4 Witbank Highway turn into Pretoria Road, proceed turn left into Simon Vermoeten Road ¡V proceed into Watlooo Road and turn into right into Tsamaya Road into Denneboom Taxi Rank.

- 7.1.1.2. Eerste Fabrieke (Eerste Fabrieke Station) (Origin), NELLMAPIUS MAIN TAXI RANK (Destination) -GPTSH(MALLDTA)2116(1000PP1001Q900195635)EERSTE FABRIEKE TAXI RANK TO LUSAKA VIA NELLMAPUIS From Eerste Fabrieke Taxi rank proceed turn left into Alwyn Street load and offload proceed into Traffic circle load and offload turn left into Hanstrydom road load and offload proceed turn right into Hatherley road load and offload proceed into Hatherley Cemetry and surrounding sections (Areas) load and offload turn and return back to Hanstrydom turn right proceed load and offload proceed turn right into Mohwelere Street load and offload proceed turn right to Hanstrydom proceed load and offload into Mahube Valley Maxcity proceed to StoffelPark load and offload return using the same route to Eerste Fabrieke Station.
- 7.1.1.3. DENNEBOOM/MAMELODI EAST TAXI RANK (Origin), DENNEBOOM/MAMELODI MAIN TAXI RANK (Destination) -GPTSH(MALLDTA)2115(1001QA1001P900195634)Dennboom into Tsamaya road and turn left and proceed into Stormvoel road proceed and pass Eersterus load and offload and proceed straight to East Lynn load and offload and proceed into Traffic Circle turn right into Fry Street proceed and turn left into Benswart Street proceed into Cordonia street offload and load proceed into Waverley Mall load and offload turn left into Heritzog proceed into Frates road and turn left load and offload proceed into Benswart Street turn right load and offload proceed into Voortrekker road load and offload proceed into Lavender road pass Wonderboom Junction load and offload proceed into Fred Nicholson Street load and offload proceed pass Eugen Marais Hospital load and offload proceed cross Voortrekker road load and offload turn right into Hendrick Verwoed Drive proceed and turn left into Benswart road load and offload proceed into Ired Nicholson Street storm right into Hendrick Verwoed Drive proceed and turn left into Benswart road load and offload proceed into Ired Nicholson Street boad and offload and offload proceed pass Eugen Marais Hospital load and offload proceed cross Voortrekker road load and turn left into Stormvoel road load and offload proceed pass EastLynn load and offload pass Eersterus load and offload proceed into Denneboom.


7.1.1.4. MAMELODI DENNEBOOM TAXI RANK (Origin), Daveyton Square (Daveyton Square) (Destination) -GPTSH(MALLDTA) 2113(1001KB1000P610195630)From Mahube Maxcity Taxi Rank turn left into M8 proceed to Hans Strydom (Solomon Mahlangu) M10 road load and offload, pass Vista University load and offload proceed to Nellmaphius load and offload proceed to Trade Centre Six Fountains load and offload , proceed turn left into Graham road M6 (Onbekend), proceed pass Silverlakes offload and turn into R25 load and offload , proceed pass Wellbekend Police Station load and offload, turn left into R50 Delmas road proceed and turn right into Hollfontein road proceed into Ethwathwa proceed into Esselen street load and offload, proceed into the Circle turn left and proceed into SquareTaxi Rank load and offload using the same route back to Mamelodi Maxcity Taxi Rank. On return:From Square Mall Taxi Rank turn right into Esselen street straight to the Circle Jan Heald street proceed straight to Kingsway road and turn right into Pretoria R51, proceed straight into M44 Bronkhorspruit road and turn left into

Pamona M32, proceed straight into R24 and turn right, proceed into R21 to N1 North, proceed into N4 East ramp, proceed into Watermeyer off ramp North, proceed straight into Watloo road over Masakhane Bridge into Tsamaya turn right into Denneboom Taxi Rank load and offload, proceed into Tsamaya turn right and proceed to Mahube Maxcity Taxi Rank, turn back using the same route to Daveyton Square Taxi Rank.

From Square Mall Taxi Rank turn right into Esselen street straight to the Circle Jan Heald street proceed straight to Kingsway road and turn right straight to Springs road R51 turn right into M44 Bronkhorspruit road, turn left into M32 Pamona road, proceed into R23 and proceed into R21 to N1 North, proceed into Stormvoel offramp, proceed and turn

CONTINUES ON PAGE 130 - PART 2

This gazette is also available free online at www.gpwonline.co.za



130 No. 42580

right into Stormvoel road, proceed into baviaanspoort and turn left and proceed turn right into Eastlynn Satelite Taxi rank load and offload, proceed into Stormvoel road proceed load and offload pass Eersterust load and offload, proceed into Denlyn Satelite Taxi Rank load and offload, proceed into Tsamaya road turn right into Denneboom Taxi Rank load and offload, proceed to Mahube Maxcity Taxi Rank.

7.1.1.5. MAHUBE VALLEY (MAMELODI EAST) (Origin), Akasia (Northern Pretoria) (Destination) -

GPTSH(MALLDTA)2012A1(1000PR1201GG00195633)From Mamelodi East Taxi Rank (Mahube) turn left into Tsamaya Drive proceed at Balebogeng turn right into Cross Street proceed turn left into Ledwaba street proceed turn left into Sibande street proceed turn left into Tsomo Street proceed at the Traffic Circle turn left into Shabangu Street proceed at Maseko temporary allocated Taxi Rank load and turn right into Pitje Street proceed at Traffic Circle turn left into Sekhukhune Street proceed at Traffic Circle turn right into Kubone Street proceed at Traffic Circle turn left into Mapping and turn right into Denneboom Drive proceed turn right at Stormvoel Road proceed turn right Jan Cotzee Street proceed at Spar Shopping Centre offload proceed at Baviaan Road turn right proceed turn left into Zambezi Drive using our original Road to Akasia and back.

7.1.1.6. MAHUBE VALLEY (MAMELODI EAST) (Origin), CENTURION CBD MAIN TAXI RANK (Destination) -

GPTSH(MALLDTA)2114(1000PR1001U900195631)From Mahube Maxcity Taxi Rank turn left to Hans Strydjom Road proceed turn left into Hector Peterson Avenue proceed to Lusaka at Trafic Circle on Konyane Street offload and load and get back to Hector Peterson Road proceed into Hector Peterson Avenue proceed past Kgarara Avenue on the left proceed past Tepanyeko Avenue on the right proceed pick - up at corner at Tshukudu street next to Victory General Dealer proceed past Meetsee - A - Bophelo Primary School on the right proceed past Benjamin Seema street proceed past Maswanganye street proceed past Benjamin Seema street on the right proceed Shubane Street on the left past Napasadi Street on the right proceed past the clinic on the left past Ndwandwa Street on the right past Rev. Smith Street on the right turn left into Hans Strydjom proceed past Shilovane Street proceed past Mohwelere street / Hintercand Avenue and Vista University Campus on the right proceed past Hartherland Landfill Road on the left proceed past Nellmapuis on the right proceed past Alwyn street on the right proceed past Pretoria road (104) proceed and turn right into the N4 Pretoria highway past Gateway industrial park on the right proceed to Simon Vermooten drive off- ramp on the left past Rousseau road off - ramp on the left past Watermever street off -ramp on the left proceed past CSIR on the left and turn left into the (N1) Johannesburg proceed past the King highway bridge proceed past Meiring Nause (M6) off - ramp on the laft proceed past Lynnwood road off- ramp on the left past Garsfontein road bridge (M10) proceed past Rigel Avenue off-ramp on the left proceed past OR Tambo International Airport (21) proceed at (M18) Botha Avenue. From (N1) Johannesburg South proceed on (M18) Botha Avenue and turn right into Alexandra roads proceed past Jean Avenue proceed past Agri company offices on the right offload and load proceed and turn left into john Vooster Drive (M17) proceed past the engine garage on the right proceed past the highveld Spar shopping centre on the right offload and load proceed past Golf Estate on the left offload and load proceed past Golf Estate on the left offload and load past Damelin College on the right on the right and proceed past Nellmapius Raod and turn right into South downs Mall drop off and load proceed and back with John Vooster Drive (M17) to the CBD Taxi Rank, Centurion Drop Off. RETURN JOURNEY

Pick- up from the CBD Taxi Rank in Centurion turn right into Lechen Avenue and turn right into South Street past Continental Tyres and Tiger Wheel and tyre and turn right into Heuwel Street proceed and turn left into John Vooster Drive 0(M17) proceed past the Centurion gate Mall and turn left into (N1) Polokwane Highway and proceed in the same route in reverse and drop – off Lusaka at the Traffic Circle on Kenyana street.

7.1.1.7. DENNEBOOM STATION MAIN TAXI RANK (Origin), Monsterloos (Greater Groblersdal Rural) (Destination) -GPTSH(MALLDTA)2011(1001MY520B5S10170127)FROM DENNEBOOM TAXI RANK VIA TSAMAYA ROAD, TURN LEFT AT HANS STRYDJOM ROAD, PROCEED AND JOIN R573 ROAD, TURN RIGHT AT MOLOTO ROAD, PROCEED STRAIGHT PAST KWAMHLANGA, TURN RIGHT AT MOTETI ROAD PAST PHILADELPHIA HOSPITAL. TURN LEFT AT R25 ROAD, PROCEED RIGHT AT R33 ROAD AND PROCEED PAST GROBLERSOAL THROUGH JAN VAN RIEBECK STREET, TURN LEFT AT MOTETEMA ROAD, PROCEED PAST MOTETEMA, PROCEED PAST TAFELKOP, TURN RIGHT AT R759 ROAD PROCEED AND GET INTO MONSERLUS TAXI RANK, OFFLOAD AND LOAD RETURN BACK TO DENNEBOOM TAXI RANK USING THE SAME ROUTE.

- 7.1.1.8. MAMELODI DENNEBOOM TAXI RANK (Origin), Akasia (Northern Pretoria) (Destination) -GPTSH(MALLDTA)2012(1001KB1201GG00170129)MAMELODI TO WONDERPARK FROM MAMELODI EAST TAXI RANK(MAHUBE) TURN RIGHT INTO HANS STRYDJOM, TURN LEFT INTO BAVIAANSPOORT WEG, PROCEED INTO ZAMBESI DRIVE, PROCEED PASS KOLONADE SHOPPING COMPLEX OFFLOADING, PROCEED PASS SINOVILLE. OFFLOAD AND PROCEED PASS WONDERBOOM STATION, OFFLOAD AND TURN LEFT INTO GERITZ MARITZ STREET, PROCEED AND TURN LEFT INTO BRITS ROAD, PROCEED AND TURN RIGHT INTO WONDERPARK SHOPPING CENTRE. OFFLOAD AND LOAD, RETURN BACK TO MAMELODI EAST (MAHUBE) TAXI RANK USING THE SAME ROUTE.
- 7.1.1.9. DENNEBOOM STATION MAIN TAXI RANK (Origin), KWANDEBELE KWA MHLANGA MAIN TAXI RANK* (Destination) - GPTSH(MALLDTA)2007.INP(1001MY10021R00056758)FROM DENNEBOOM STATION MAIN TAXI RANK, LOAD, TURN RIGHT INTO TSAMAYA ROAD, PROCEED AND TURN LEFT INTO HANS STRYDOM ROAD, PROCEED STRAIGHT R573, PROCEED AND TURN RIGHT INTO MOLOTO ROAD, PROCEED AND TURN LEFT INTO KWA MHLANGA TAXI RANK, OFFLOAD AND LOAD.

RETURN BACK USING SAME ROUTE.

7.1.1.1 DENNEBOOM STATION MAIN TAXI RANK (Origin), BRONKHORSPRUIT MAIN TAXI RANK (Destination) -GPTSH(MALLDTA)2010.INP(1001MY10020800056761)FROM DENNEBOOM STATION MAIN TAXI RANK, LOAD, TURN LEFT INTO MASAKHANE ROAD, PROCEED STRAIGHT INTO WATLOO ROAD, TURN LEFT INTO CHURCH STREET, PROCEED SILVERTON, PROCEED INTO PRETORIA STREET, LOAD, PROCEED AND TURN LEFT INTO KRUGER STREET, PROCEED AND TURN RIGHT INTO BRONKHOSPRUIT MAIN TAXI RANK, OFFLAOD AND LOAD,

RETURN USING THE SAME ROUTE.

7.1.1.1 DENNEBOOM STATION MAIN TAXI RANK (Origin), FALBANK MAIN TAXI RANK* (Destination) -GPTSH(MALLDTA)2008.INP(1001MY10021S00056759)FROM DENNEBOOM STATION MAIN TAXI RANK, LOAD, TURN RIGHT INTO TSAMAYA ROAD, PROCEED AND TURN LEFT INTO HANS STRYDOM STREET, PROCEED STRAIGHT INTO R573, PROCEED AND TURN RIGHT INTO MOLOTO ROAD, PROCEED TO MOLOTO VILLAGE, OFFLOAD, PROCEED AND TURN INTO R568, PROCEED AND TURN LEFT INTO VALBANK ROAD, PROCEED AND TURN RIGHT INTO VALBANK MAIN TAXI RANK. OFFLOAD AND LOAD.

RETURN BACK USING SAME ROUTE

7.1.1.1 DENNEBOOM STATION MAIN TAXI RANK (Origin), MACHIDING MAIN TAXI RANK* (Destination) -GPTSH(MALLDTA)2006.INP(1001MY10021Q00056755)FROM DENNEBOOM STATION MAIN TAXI RANK, LOAD, TURN RIGHT INTO TSAMAYA ROAD, TURN LEFT INTO HANS STRYDOM ROAD, PROCEED STRAIGHT INTO R573, PROCEED AND TURN RIGHT INTO MOLOTO ROAD, PROCEED AND PASS KWA MHLANGA, PROCEED AND TURN RIGHT INTO DENILTON TAXI RANK, OFFLOAD ONLY, PROCEED AND TURN RIGHT INTO MOLOTO ROAD, PROCEED AND TURN LEFT INTO MACHIDING ROAD, PROCEED AND TURN RIGHT INTO MOLOTO ROAD, RIGHT INTO DENILTON TAXI RANK, OFFLOAD ONLY, PROCEED AND TURN RIGHT INTO MACHIDING MAIN TAXI RANK, OFFLOAD AND LOAD.

RETURN BACK USING SAME ROUTE:

7.1.1.1 DENNEBOOM STATION MAIN TAXI RANK (Origin), MAMELODI DENNEBOOM TAXI RANK (Destination) -GPTSH(MALLDTA)2003(1001MY1001KB00056749)FROM DENNEBOOM TAXI RANK LOAD AND PROCEED AND TURN RIGHT INTO TSAMAYA, PROCEED AND TURN RIGHT INTO BUFFERZONE SECTION, OFFLOAD AND LOAD, PROCEED TO IKAGENG SECTION, OFFLOAD AND LOAD, PROCEED TO EXTENTION 6, OFFLOAD AND LOAD ALL THE WAY, PROCEED TO EXTENTION 5, OFFLOAD AND LOAD.

RETURN ROUTE, FROM EXTENTION 5 TO DENNEBOOOM, FROM EXTENTION FIVE LOAD, RETURN USING THE SAME ROUTE, LOADING AND OFFLOADNG ALL THE WAY.

7.1.1.1 DENNEBOOM STATION MAIN TAXI RANK (Origin), MAMELODI DENNEBOOM TAXI RANK (Destination) -GPTSH(MALLDTA)2005(1001MY1001KB00056751)FROM DENNEBOOM TAXI RANK TURN RIGHT INTO TSAMAYA ROAD, PROCEED AND TURN RIGHT INTO SHILOVANE STREET, PROCEED AND TURN LEFT INTO HANS STRYDOM STREET, PROCEED AND TURN RIGHT INTO HECTOR PETERSON, PROCEED AND PASS PHASE 5 SECTION, PROCEED TO SECTION 11, OFFLOAD AND LOAD, PROCEED TO SECTION EXTENTION 22, OFFLOAD AND LOAD AFTER TRAFFIC CIRCLE MAKE A U-TURN INTO HECTOR PETERSON AND RETURN USING THE SAME ROUTE.

7.1.1.1 DENNEBOOM STATION MAIN TAXI RANK (Origin), MAMELODI DENNEBOOM TAXI RANK (Destination) -GPTSH(MALLDTA)2004(1001MY1001KB00056750)FROM DENNEBOOM TAXI RANK , LOAD AND TURN RIGHT INTO TSAMAYA ROAD , OFFLOAD AND LOAD , PROCEED TO MAHUBE VALLEY , TURN RIGHT INTO BOKAMOSO ROAD , OFFLOAD AND LOAD , PROCEED AND TURN RIGHT INTO HECTOR PETERSON STREET , OFFLOAD AND LOAD , PROCEED AND TURN LEFT INTO TSAMAYA ROAD , OFFLOADN AND LOAD ALONG THE WAY ,AND TURN LEFT INTO DENNEBOOM TAXI RANK , OFFLOAD AND LOAD.

RETURN USING SAME ROUTE

7.1.1.1 DENNEBOOM STATION MAIN TAXI RANK (Origin), Pretorius & Van Der Waldt (Pretorius & Van Der Waldt) (Destination) - GPTSH(MALLDTA)2002(1001MY1000L800056748)FROM DENNEBOOM STATION MAIN TAXI RANK, LOAD, TURN LEFT INTO MASAKHANE ROAD, PROCEED STRAIGHT INTO WATLOO ROAD, TURN RIGHT INTO PRETORIA STREET, PROCEED TO SILVERTON, OFFLOAD AND LOAD, PROCEED STRAIGHT INTO CHURCH STREET, OFFLOAD AND LOAD, PROCEED AND TURN RIGHT INTO VAN DER WALT STREET, OFFLOAD AND LOAD.

RETURN ROUTE:

FROM PRETORIA VAN DER WALT STREET INFORMAL TAXI, LOAD, TURN RIGHT INTO BOOM STREET, TURN RIGHT INTO PRINSLOO STREET, PROCEED AND TURN LEFT INTO CHURCH STREET,...PROCEED USING THE SAME ROUTE BACK TO DENNEBOOM STATION MAIN TAXI RANK.

7.1.1.1 DENNEBOOM STATION MAIN TAXI RANK (Origin), BELLE OMBRE MAIN TAXI RANK (Destination) -GPTSH(MALLDTA)2001.A1(1001MY1001R900056746)FROM DENNEBOOM STATION MAIN TAXI RANK, LOAD, TURN LEFT INTO TSAMAYA ROAD, PROCEED INTO STORMVOEL ROAD, PROCEED TO WATLOO STATION, OFFLOAD AND LOAD, PROCEED TO EERSTERUS STATION, OFFLOAD AND LOAD, PROCEED TO EASTLY SHOPPING CENTER, OFFLOAD AND LOAD, PROCEED AND TURN LEFT INTO C.R SWART AVENUE, PROCEED INTO MICHEAL BRINK STREET, PROCEED TO VILLERIA, DROP OFF AN DLOAD, PROCEED TO GEZINA, DROP OFF AND LOAD, PROCEED AND TURN LEFT INTO HF VERWOERD 9TH AVENUE, DROP OFF AND LOAD, TURN RIGHT INTO DOCTOR SAVAGE ROAD, PROCEED TO HF VERWOERD HOSPITAL, DROP OFF AND LOAD, PROCEED AND TURN RIGHT INTO BLOED STREET, PROCEED TO PRINSLOO TAXI RANK, OFFLOA, PROCEED AND TURN RIGHT INTO JERUSALEM STREET, PROCEED AND TURN RIGHT INTO BOOM STREET, OFFLOAD, PROCEED TO MARABASTAD/BELLE OMBRE MAIN TAXI RANK, OFFLOAD AND LOAD,

RETURN ROUTE:

FROM MARABASTAD/BELLE OMBRE MAIN TAXI RANK, LOAD, TURN LEFT INTO BOOM STREET, TURN LEFT INTO VOORTEKKER ROAD, PROCEED AND TURN RIGHT INTO FREDERIKA STREET, OFFLOAD AND LOAD, TURN RIGHT INTO FRATES STRET, PROCEED AND TURN LEFT INTO MICHAEL BRINK STREET, OFFLOAD AND LOAD,...CONTINUE USING SAME ROUTE AS TAKEN WHEN COMING TO BELLE OMBRE, ALL THE WAY BACK TO DENNEBOOM STATIO MAIN TAXI RANK.

7.1.1.1 DENNEBOOM STATION MAIN TAXI RANK (Origin), BELLE OMBRE MAIN TAXI RANK (Destination) -GPTSH(MALLDTA)2001(1001MY1001R900056743)FROM DENNEBOOM STATION MAIN TAXI RANK, LOAD, TURN LEFT INTO TSAMAYA ROAD, PROCEED INTO STORMVOEL ROAD, PROCEED TO WATLOO STATION, OFFLOAD AND LOAD, PROCEED TO EERSTERUS STATION, OFFLOAD AND LOAD, PROCEED TO EASTLY SHOPPING CENTER, OFFLOAD AND LOAD, PROCEED AND TURN LEFT INTO C.R SWART AVENUE, PROCEED TO KILNER PARK SHOPPING CENTER, OFFLOAD AND LOAD, PROCEED AND TURN RIGHT INTO SOUTPANSBERG ROAD, OFFLOAD AND LOAD, PROCEED TO QUEENSWOOD SHOPPING CENTER, OFFLOAD AND LOAD, PROCEED TO RIETEN DALE OLD AGE HOSPITAL, OFFLOAD AND LOAD, PROCEED STRAIGHT INTO DOCTOR SAVAGE ROAD, TURN RIGHT INTO BLOED STREET, PROCEED TO BLOED STREET TAXI RANK, OFFLOAD, PROCEED AND TURN RIGHT INTO JERUSALEM STREET, OFFLOAD, TURN RIGHT INTO BOOM STREET, OFFLOAD, PROCEED TO MARABASTAD/BELLE OMBRE MAIN TAXI RANK, OFFLOAD AND LOAD, RETURN BACK USING THE SAME ROUTE.

1) AOGPGP01270	39 2) MASHABELE LEATILE LETSWALO	3) 12 KAMELIA STREET, KARENPARK, TSHWANE,
9	7802210266088	0182 SIMUNYE TAXI ASSOCIATION
not available	New OL	5) 1 x 15 (Seating)
6)		Gazette Number: GPGTSHW912 (18 Jul 2019)

7.1.) Proposed List of Routes

7.1.1.) Minibus taxi-type service

7.1.1.1. BELLE OMBRE MAIN TAXI RANK (Origin), Burgersfort Taxi Rank (Destination) -GPTSH(SITA)3401(1001R95000ZA10120851)FROM BELLE OMBRE RANK LOAD, TURN RIGHT INTO SHUBART STREET, TURN LEFT INTO SCHOEMAN STREET AND JOIN N4, PROCEED STRAIGHTAND OFF RAMP IN MIDDLEBURG R35, TURN RIGHT INTO ROSENEKAL OFF LOAD, PROCEED STRAIGHT ON R555, TO STEEL POORT OFF LOAD, TURN RIGHT INTO R37, PROCEED STRAIGHT AND TURN LEFT INTO BURGERSFORT TAXI RANK DROP OFF AND LOAD AND RETURN BACK SAME ROUTE STRAIGHT INTO PRETORUIS STREET TURN LEFT INTO MANDELA STREET AND TURN RIGHT INTO SKINNER STREET, AND TURN RIGHT INTO ANDRIES STREET, TURN RIGHT INTO SCHEIDING STREET,AND TURN RIGHT INTO BOSMAN STREET, OFF LOAD AND TURN LEFT INTO PRETORIUS STREET, TURN RIGHT INTO POTGIETER STREET AND PROCEED STRAIGHT INTO POTGIETER STREET AND PROCEED STRAIGHT INTO BELLE OMBRE TAXI RANK

7.1.1.2. BELLE OMBRE MAIN TAXI RANK (Origin), Giyani Taxi Rank (Destination) -

GPTSH(SITA)3402(1001R95001EP10120852)FROM GIYANE TAXI RANK LOAD, TURN RIGHT INTO SHIRBART STREET, TURN LEFT INTO SCHOEMAN STREET, JOIN N1 NORTH, PROCEED STRAIGHT INTO BAKWENA PLAZA TOLL GATE, PROCEED STRAIGHT INTO CAROUSEL PLAZA, TURN LEFT INTO R101 IN VAN RENSBURG, PROCEED STRAIGHT INTO PHIPHIRUST, PROCEED ON N1 THROUGH PIETERSBURG, OFF RAMP INTO GROBLERS STREET TURN LEFT INTO MARKET STEET, JOIN N1 STREET TO MATOKS, OFF LOAD AT MASUBELELE TAXI RANK PROCEED STRAIGHT INTO RAMOKGOPA ROAD, OFF RAMP INTO MOEKETSI ROAD, JOIN R81, PROCEED STRAIGHT INTO GIYANE SHELL GARAGE AND PROCEED STRAIGHT INTO GIYANE TAXI RANK OFF LOAD AND LOAD AND RETURN BACK SAME ROUTE UNTIL N1, JOIN N2 NORTH PRETORIA STREET

AND TURN LEFT INTO NELSON MANDELA DRIVE, TURN RIGHT INTO SKINNER STREET, TURN LEFT INTO ANDRIES STREET, TURN RIGHT INTO SCHEIDING STREET, TURN RIGH INTO BOSMAN STREET OFF LOAD, TURN LEFT INTO PRETIORIUS STREET, TURN RIGHT INTO POTGIETER STREET, OFF LOAD AT BELLE OMBRE TAXI RANK.

- 7.1.1.3. PRETORIA BLOED STREET MAIN TAXI RANK (Origin), Marapyane (Dr J S Moroka Rural) (Destination) -GPTSH(SITA)3403(10010L8201M610120853)FROM PRETORIA BLOED WEST TAXI RANK LOAD, TURN LEFT INTO VAN DER WALT AND TURN RIGHT INTO BOOM STREET, TURN LEFT INTO DR SALVAGE, PROCEED STRAIGHT INTO SOUTPAN ROAD, TURN LEFT INTO C.R. SWART AVENUE, TURN RIGHT INTO STORMVOEL, TURN LEFT INTO N1 NORTH, OFF RAMP INTO PIENAARS RIVER TURN RIGHT INTO RUST DER VENTER, TURN LEFT INTO N1 NORTH, OFF LOAD, PROCEED STRAIGHT UNTIL PHAKE VILLAGE, OFF LOAD PROCEED STRAIGHT UNTIL MAMEHLAKE VILLAGE, OFF LOAD PROCEED STRAIGHT UNTIL NOKANENG VILLAGE OFF LOAD, PROCEED UNTIL SIABE VILLAGE OFF LOAD PROCEED STRAIGHT AND TURN RIGHT INTO MARAPIYANE TAXI RANK, OFF LOAD AND LAOD AND RETURN BACK THE SAME ROUT UNTIL PRINSLOO STREET. TURN RIGHT INTO BLOED STREET TURN RIGHT INTO RIET STREET, TURN RIGHTI INTO WALKER STREET TURN INTO SCHEIDING STREET AND PROCEED STRAIGHT INTO BOSMAN STREET OFF LOAD AND TURN LEFT INTO BLOED STREET PROCEED STRAIGHT AND TURN RIGHT INTO JERUSALEM STREET OFF LOAD AND TURN RIGHT INTO BOOM STRRET TURN LEFT INTO POTGIETER STREET, PROCEED INTO BELL OMBRE STREET OFF LOAD AND RETURN TO BOOM STREET TURN RIGHT INTO BLOEDWEST TAXI RANK.
- 7.1.1.4. HAMMANSKRAAL/KOPANONG MAIN TAXI RANK (Origin), Marapyane (Dr J S Moroka Rural) (Destination) -GPTSH(SITA)3304(1001Q08201M610195969)FROM HAMMANSKRAAL TAXI RANK TURN LEFT INTO MAMAKARA ROAD. TURN LEFT INTO RUSTE IWTER ROAD, TURN RIGHT INTO PANKOP ROAD, OFFLOAD AND PROCEED AND OFFLOAD IN PHAKE, PROCEED TO MAMETHLAKE AND OFFLOAD, PROCEED TO NOKENG AND OFFLOAD, TURN LEFT TOWARDS GA-SEABE AND OFFLOAD, TURN RIGHT TOWARDS GREENSIDE OFFLOAD AND PROCEED TO MARAPYANE, TURN RIGHT INTO MARAPYANE TAXI RANK OOFLOAD AND LOAD. RETURN THE SAME WAY BACK TO HAMMANSKRAAL TAXI RANK.
- 7.1.1.5. BELLE OMBRE MAIN TAXI RANK (Origin), Hoedspruit (Drakensberg Rural) (Destination) -GPTSH(SITA)3302(1001R95209C510195973)FROM BELLE OMBRE TAXI RANK LOAD,TURN LEFT INTO BOOM STREET, PROCEED AND JOIN EDMOND STREET, TURN RIGHT INTO MANDELA DRIVE, TURN LEFT INTO SCHOEMAN STREET AD JOIN N14 HIGH WAY TOWARDS WITBANK AND TURN LEFT INTO BELLFAST AND RIHGT INTO DULLSTROOM ROAD AND PROCEED LYDENBURG, PROCEED TO OHRIGSTAD, PROCEED AND PASS THROUGH JG STRYDOM TUNNEL AND LEFT INTO TZANEEN ROAD, TURN LEFT INTO THE OAKS TAXI RANK FOOLOAD AND LOAD, RETURN THE SAME ROUTE UNTIL N4 AND JOIN PRETORIA STREET, TURN LEFT INTO PRISLOO STREET, TURN RIHGT NITO READ STREET, TURN RIGHT INTO WALKER STREET STREET THEN PROCEED INTO AND RIGHT INTO SCHEDING STREET, PROCEED INTO BOSMAN STREET, OFFLOAD AND TURN LEFT INTOBLOED STREET AND RIGHT INTO JERUSALEM STREET, OFFLOAD AND TURN RIGHT INTO BOOM STREET, TURN LEFT INTO POTGIETER STREET AND STRAIGHT INTO BELLE OMBRE TAXI RANK OFFLOAD AND LOAD.
- 7.1.1.6. BELLE OMBRE MAIN TAXI RANK (Origin), Giyani Taxi Rank (Destination) -GPTSH(SITA)3305(1001R95001EP10195971)FROM BELLE OMBRE TAXI RANK LOAD, TURN RIGHT INTO SCHUBART STREET, TURN LEFT INTO SCHOEMAN STREET, PROCEED STRAIGHT AND JOIN N1 NORTH, PROCEED STRAIGHT INTO BAKWENA PLAZA TOLL GATE, PROCEED STAIGHT INTO CAROUSEL PLAZA, TURNLEFT INMTO R101, IN VAN RENSBURG, PROCEED STRAIGHT INTO PHIPHIRUST, PROCEED STRAIGHT ON N1 THROUGH PIETERSBURG, OFF RAMP INTO GROBLERS STREET, TURTNNLEFT INTO MARKET STREET, PROCEED STAIGHT AND JOIN N1, TO MATOKS DROP OFF, AT MASUBELELE TAXI RANK, PROCEED STRAIGHT WITH RAMPOKGOPA ROAD.OFF RAMP INTO MOEKETSI ROAD PROCEED STRAIGHT AND JOIN R81, PROCEED STRAIGHT INTO GIYANE SHELL GARAGE DROP OFF, PROCEED STRAIGHT INTO GIYANE TAXI RANK DROP OFF AND LOAD. RETURN ROUTE: RETURN BACK SAME ROUTE UNTIL N1, PROCEED STRAIGHT AND JOIN N1, PROCEED STRAIGHT AND JOIN TO BELLE NM2 NORTH, NORTH PRETORIA STREET, TURN LEFT INTYO NELSON MANDELA DRIVE, TURN RIGHT INTO SKINNERT STREET, TURN LEFT INTO ANDRIES STREET, TURN RIGHT INTO SCHEIDING STREET, TURN RIGHT INTO BOSMAN STREET, DROP OFF, AT BELLE OMBRE TAXI RANK.
- 7.1.1.7. BLOED STREET TAXI RANK (Origin), Esangweni (Esangweni) (Destination) -GTSH(SITA)3307(1001051000JB10197755)FROM BLOED MALL TAXI RANK TURN RIGHT INTO BLOED STR, AND TURN LEFT INTO SCHUBART STR. PROCEED TO CORRECTIONAL SERVICES. PROCEED WITH BEN SCHOEMAN HIGHWAY. JOIN N14, PROCEED INTO N1(JHB) OFF –RAMP INTO ALLAN ROAD. PROCEED INTO MODDERFONTEIN RD. PROCEED AND TURN LEFT INTO E.T MDAKA AVENUE, TURN LEFT INTO MADUNA DRIVE. TURN LEFT INTO NYATHI STR. TURN LEFT INTO ANDREW MAPHETO DRIVE. TURN RIGHT INTO BENDI STR. TURN LEFT INTO THITENG / ESANGWENI TAXI RANK. DROP-OFF AND LOAD.RETURN THE SAME ROUTE.

FROM BLOED TAXI RANK TURN RIGHT INTO BLOED STR, TURN LEFT INTO ANDRIES STR. PROCEED AND 49

TURN RIGHT INTO NELSON MANDELA DRIVE. PROCEED INTO M18 (CENTURION). TURN RIGHT INTO EUFEES RD (M7) IMMEDIATELY TURN LEFT INTO M14. PROCEED INTO N1 (JHB) OFF-RAMP INTO ERASMUS (OLD JHB RD). PROCEED AND TURN RIGHT INTO BRAKFONTEIN RD. (R562). PROCEED AND TURN RIGHT INTO MODDERFONTEIN RD. PROCEED AND TURN LEFT INTO E.T MDAKA AVENUE. TURN LEFT INTO MADUNA DRIVE . TURN LEFT INTO NYATHI STR. TURN LEFT INTO ANDREW MAPHETO DRIVE . TURN RIGHT INTO BENDI STR. TURN LEFT INTO THITENG / ESANGWENI TAXI RANK DROP –OFF AND LOAD.

ALTERNATIVE ROUTE: FROM BLOED MALL TAXI RANK TURN RIGHT INTO BLOED STR, TURN LEFT INTO THABO SEHUME (ANDRIES) STR. PROCEED TO M18 (OLIFANTSFONTEIN RD) TURN RIGHT INTO R562 (MIDRAND). PROCEED AND TURN LEFT INTO INDUSTRIAL RD. PROCEED INTO RTJ NAMANE DR. PROCEED AND RIGHT INTO ANDREW MAPHETO DR. PROCEED AND TURN LEFT INTO BENJAMIN STR. PROCEED AND TURN LEFT INTO THITENG TAXI RANK DROP-OFF AND LOAD.

7.1.1.8. BLOED STREET TAXI RANK (Origin), NATALSPRUIT HOSPITAL TAXI RANK (Destination) -GTSH(SITA)3306(10010510024510197754)FROM BLOED MALL TAXI RANK TURN RIGHT INTO BLOED STR, AND TURN LEFT INTO THABO SEHUME (ANDRIES) STR. PROCEED INTO NELSON MANDELA DRIVE, JOIN M3, JOIN N14 AT THE TRAFFIC LIGHTS TURN RIGHT, IMMEDIATELY TURN LEFT INTO N14. PROCEED INTO N1(JHB) PROCEED ALONG N1 (JHB) INTO N3, TURN LEFT INTO OLD HEIDELBURG RD, AND TURN RIGHT INTO BLACK REEF RD. TURN RIGHT, PROCEED WITH BLACK REEF RD. JOIN KGOTSO STR, PROCEED INTO NATALSPRUIT TAXI RANK DROP –OFF AND LOAD. RETURN THE SAME ROUTE.

ALTERNATIVE ROUTE: FROM BLOED MALL TAXI RANK TURN RIGHT INTO BLOED STR, AND LEFT INTO THABO SEHUME (ANDRIES) STR. PROCEED INTO NELSON MANDELA DRIVE, JOIN R21. PROCEED AND JOIN R24 (JHB) JOIN N3. TURN LEFT INTO OLD HEIDELBURG RD, AND TURN RIGHT INTO BLACK REEF RD, TURN RIGHT . PROCEED WITH BLACK REEF RD. JOIN KGOTSO STR, PROCEED INTO NATALSPRUIT TAXI RANK DROP-OFF AND LOAD.

7.1.1.9. HAMMANSKRAAL/KOPANONG MAIN TAXI RANK (Origin), Marapyane (Dr J S Moroka Rural) (Destination) -GPTSH(SITA)3304A(1001Q08201M610196053)FROM HAMMANSKRAAL TAXI RANK TURN LEFT INTO MAMAKARA ROAD. TURN RIGHT INTO R101, PROCEED STRAIGHT AND JOIN PIENAARS, TURN RIGHT INTO RUST DE WINTER ROAD, TURN LEFT INTO PANKOP ROAD, PROCEED STRAIGHT OFF LOADING AND LOAD ALL THE WAY UNTIL MARAPYANE TAXI RANK OFF-LOAD AND LOAD AND BACK THE SAME ROUTE.

1) AOGPGP0127041 2) AM NYAKALO 7604255474084 3	3) 808 MANDELA VILLAGE, HAMMANSKRAAL, PRETORIA, 0400 GAMOKONE STINKWATER HAMMANSKRAAL TAXI ASSOCIATION.
4) not available New OL6)	5) 1 x 15 (Seating) Gazette Number: GPGTSHW912 (18 Jul 2019)

7.1.) Proposed List of Routes

7.1.1.) Minibus taxi-type service

7.1.1.1. MARABASTAD MAIN TAXI RANK (Origin), Postmasburg Taxi Rank (Destination) -GPTSH(GSHTA)1289INP(1001IF9001DM10181013)FROM MARABASTAD TAXI RANK, LOAD, PROCEED TO SEVENTH STREET, TURN RIGHT INTO BLOED
STREET, TURN RIGHTI INTO N1, TURN LEFT INTO N14 PROCEED STRAIGHT AND TURN RIGHT INTO KRUGERSDORP TO VENTERSDORP (N.WEST)PROCEED WITH N14 TO OLIFANTSHOEK, PROCEED STRAGHT TO POSTMASBURG TAXI RANK.
ALTINATIVE ROUTE: FROM N1 TURN LEFT INTO N12, PROCEED AND OFFRAMP INTO R54, PROCEED TO BLOEMHOFF, PROCEED STRAIGHT TO WARRENTON, PROCEED AND TURN RIGHT INTO R374 TO BAKLY WEST, TURN RIGHT INTO R31 TO KURUMAN, PROCEED TO POSTMASBURG TAXI RANK OFF-LOAD AND LOAD, RETURN BACK THE SAME ROUTE.
No. Route Description Route Name National Route Code Board Route Code Route Nodes Printed

- 7.1.1.2. MARABASTAD MAIN TAXI RANK (Origin), Moria City (Polokwane Rural) (Destination) -GPTSH(GSHTA)1208A(1001IF520Al810178617)FROM MARABASTAD TAXI RANK LOAD, PROCEED AND TURN LEFT INTO SENTH STREET, TURN LEFT TO BOOM STREET, PROCEED AND TURN LEFT INTO PAUL KRUGER STREET, TURN RIGHT INTO ROSSLYN ROAD, TURN LEFT INTO R101, PROCEED AND TURN LEFT INTO HAMMANSKRAAL TAXI RANK, LOAD AND OFFLOAD, PROCEED TO JOIN N1 NORTH, PROCEED TO MOKOPANE TAXI RANK OFFLOAD, PROCEED AND JOIN N1 AGAIN TO POLOKWANE, OFFRAMP INTO GROBLER STREET, PROCEED STRAIGHT TO MORIA CITY AND RETURN BACK THE SAME ROUTE
- 7.1.1.3. MARABASTAD MAIN TAXI RANK (Origin), Umtata Main Rank (Destination) -GPTSH(GSHTA)1207A(1001IF30014B10178613)FROM MARABASTAD BAZAAR TAXI RANK LOAD, TURN LEFT TO SEVENTH STREET, TURN LEFT INTO BOOM STREET, TURN RIGHT TO SCHUBART STREET, TURN LEFT TO

SKINNER STREET, TURN RIGHT TO PAUL KRUGER STREET, TURN RIGHT TO SCHEIDING STREET, PROCEED TO BOSMAN STREET, TURN LEFT TO JACOB MARIE LOAD AT BOSMAN STATION TAXI RANK, PROCEED ON JACOB MARIE AND TURN LEFT TO N1, PROCEED TO M1 SOUTH AND PROCEED TO JOIN N1. PROCEED AND PASS KROONSTAD, VENTERSBURG, WELKOM, PROCCED TO WYNBURG, PROCEED TO BLOEMFONTEIN, OFFRAMP AND JOIN N6, PROCEED TO RIEDERSBURG DROP OFF, PROCEED AND PASS SMITHFIELD, ROUXVILLE, ALIWAL NORTH DROP OFF ALL THE WAY, PROCEED AND TURN LEFT INTO R56, PROCEED TO LADYGREY, BARKLEY EAST PROCEED TO ELLIOT OFF RAMP ALL THE WAY, PROCEED TO ENGCOBO, TURN LEFT INTO R61, TURN RIGHT INTO MADEIRA STREET, TURN LEFT INTO EAGLE STREET TEMPORARY ALLOCATED TAXI RANK, OFFLOAD AND LOAD. RETURN BACK THE SAME ROUTE.

- 7.1.1.4. HAMMANSKRAAL MAIN TAXI RANK (Origin), Thabazimbi (Thabazimbi) (Destination) -GPTSH(GSHTA)1208-INP(1001N15201JO10175864)FROM HAMMANSKRAAL TAXI RANK TO R101, PROCEED TURN LEFT AT BONACORD, PROCEED TURN RIGHT TO N4 ROAD PROCEED, TURN LEFT TO ROSLYN R566, TURN LEFT AGAIN, PROCEED ROSLYN, PROCEED STRAIGHT TO DE WILDT SETTLEMENT LOAD AND OFF LOAD, PROCEED TO BRITS AND TURN RIGHT AT R512, HENDRICVERVOED AVENUE, TURN RIGHT AT CROCODILE STREET TO BRITS TAXI RANK, LOAD AND OFF LOAD, RETURN SAME ROAD TO R566 PROCEED, TURN LEFT TO N4 ROAD PROCEED ,OFF RAMP AT SUN CITY ROAD, PROCEED, TURN RIGHT TO MAJAKANENG ROAD, PROCEED AND TURN RIGHT AT FOUR WAY STOP, JOIN NORTHEM ROAD, PROCEED TILL NORTHEM TAXI RANK, LOAD AND OFF LOAD, PROCEED TO THOMELA TAXI RANK, LOAD AND OFF LOAD, PROCEED TO THABAZIMBI TAXI RANK, LOAD AND OFF LOAD. RETURN SAME ROADS LOAD AND OFF LOAD.
- 7.1.1.5. MARABASTAD MAIN TAXI RANK (Origin), Umtata Main Rank (Destination) -GPTSH(GSHTA)1207-INP(1001IF30014B10175863)FROM MARABASTAD BAZAAR TAXI RANK LOAD, TURN LEFT TO SEVENTH STREET, TURN LEFT INTO BOOM STREET, TURN RIGHT TO SCHUBART STREET, TURN LEFT TO SKINNER STREET, TURN RIGHT TO PAUL KRUGER STREET, TURN RIGHT TO SCHUBART STREET, PROCEED TO BOSMAN STREET, TURN LEFT TO JACOB MARIE LOAD AT BOSMAN STATION TAXI RANK, PROCEED ON JACOB MARIE AND TURN LEFT TO N1, PROCEED TO M1 SOUTH AND PROCEED TO JOIN N1. TOWARDS JOHANNESBURG, TAKE THE EXIT TOWARDS EASTERN BYPASS/N3, KEEP LEFT TOWARDS N3 EAST AND JOIN N3 EAST TOWARDS HEIDELBURG/DURBAN/ N17 SPRINGS, PROCEED STRAIGHT AND PASS HEIDELBERG, VILLIERS, WARDEN, HARRISMITH, ESCOURT, MOOI RIVER, HOWICK, PROCEED STRAIGHT AND TURN RIGHT INTO CITY STREET AT PETERMARITZBURG, PROCEED AND TURN LEFT INTO CHURCH STREET, PROCEED AND TURN RIGHT INTO R56, PROCEED STRAIGHT PASS RICHMOND, IXOPO,UMZIMKHULU DROP OFF AND PROCEED STRAIGHT TO KOKSATAD DROP OFF, PROCEED TO MATATIELE DROP OFF, AND RETURN TO KOKSTAD PROCEED AND JOIN N2 TOWARDS MT AYLIFF DROP OFF, MT FRERE DROP OFF, QUMBU DROP OFF, TSOLO DROP OFF PROCEED STRAIGHT INTO MADEIRA STREET, TURN LEFT INTO EAGLE STREET TEMPORALY ALLOCATED TAXI RANK, LOAD AND RETURN THE SAME ROUTE.
- 7.1.1.6. MARABASTAD MAIN TAXI RANK (Origin), Newcastle Taxi Rank (Destination) -GPTSH(GSHTA)1206-INP(1001IF20018Z10175862)FROM MARABASTAD BAZAAR TAXI RANK LOAD, TURN LEFT TO SEVENTH STREET, TURN LEFT INTO BOOM STREET, TURN RIGHT TO SCHUBART STREET, TURN LEFT TO SKINNER STREET, TURN RIGHT TO PAUL KRUGER STREET, TURN RIGHT TO SCHEIDING STREET, PROCEED TO BOSMAN STREET, TURN LEFT TO JACOB MARIE LOAD AT BOSMAN STATION TAXI RANK, PROCEED ON JACOB MARIE AND TURN LEFT TO N1, PROCEED TO M1 SOUTH AND PROCEED TO N1, ,TURN LEFT INTO M2 EAST,TURN LEFT INTO N3, PROCEED AND TURN LEFT INTO R26 IN VILLIERS,TURN RIGHT INTO R103,PROCEED AND TURN LEFT INTO R543,TURN RIGHT INTO NEWCASTLE ROAD,PROCEED AND TURN RIGHT INTO VOLKRUST ROAD,TURN RIGHT INTO MURCHISON STREET,TURN RIGHT INTO VOORTREKKER ROAD, PROCEED AND ENTER NEWCASTLE MAIN TAXI RANK,DROP OFF AND LOAD, RETURN BACK USING THE SAME ROUTE
- 7.1.1.7. MARABASTAD MAIN TAXI RANK (Origin), HAMMANSKRAAL/(TEMBA CITY) MAIN TAXI RANK (Destination) -GPTSHGSHTA1201(1001IF1001MW00052375)FROM MARABASTAD TAXI RANK, LOAD, PROCEED TO SEVENTH STREET, TURN RIGHT INTO BLOED STREET, TURN RIGHTI INTO D.F. MALAN STREET, PROCEED AND TURN LEFT INTO PAULKRUGER STREET TURN RIGHT INTO (ROSSLYN ROAD) R101, PROCEED AND TURN LEFT TO HAMMANSKRAAL ROAD, OFFLOAD, , , PROCEED AND TURN LEFT INTO KUDUBE ROAD, PROCEED AND TURN RIGHT INTO JUBILEE ROAD, OFFLOAD, PROCEED TO TEMBA CITY SHOPPING CENTRE TEMPORARY ALLOCATED RANK, OFFLOAD, RETURN BACK TO JUBILEE ROAD AND TURN LEFT INTO KUDUBE ROAD PROCEED AND TURN RIGHT INTO R101, PASS HAMMANSKRAAL TAXI RANK, PROCEED WITH R101 UNTIL ROSSLYN ROAD, OFFLOAD AND LOAD, PROCEED AND TURN LEFT INTO PAUL KRUGER STREET, OFFLOAD AND LOAD, PROCEED TO WONDERBOOM OFFLOAD AND LOAD, PROCEED AND TURN RIGHT INTO D.F MALAN STREET, OFFLOAD AND LAOD, TURN LEFT INTO BOOM STREET, OFFLOAD, PROCEED AND TURN RIGHT INTO SCHURBART STREET, OFFLAOD, PROCEED AND TURN LEFT INTO VERMULEN STREET, OFFLOAD, PROCEED AND TURN LEFT INTO BEATRIX STREET. OFFLOAD, TURN LEFT INTO PROES STREET. PROCEED AND TURN RIGHT INTO DU TOIT STREET, PROCEED AND TURN LEFT INTO BLOED STREET, PROCEED AND TURN RIGHT INTO VADERWALDT STREET, PROCEED AND ENTER BLOED STREET TAXI RANK, OFFLOAD AND LOAD NO LOADING OF PASSENGERS ON RETURN TRIP AT HAMMANSKRAAL TAXI RANK AND ON THE ROUTE IN HAMMANSKRAAL.
- 7.1.1.8. BAZAAR MAIN TAXI RANK (Origin), MAKAPANSTAD MAIN TAXI RANK (Destination) -GPTSH(GSHTA)1202(1001TA1001T400054323)FROM BAZAAR TAXI RANK,LOAD, PROCEED TO SEVENTH

STREET, PROCEED AND TURN LEFT INTO BOOM STREET, PROCEED AND TURN LEFT INTO PAUL KRUGER STREET, PROCEED TO WONDERBOOM, OFFLOAD

AND LOAD, PROCEED AND TURN LEFT INTO ROSSLYN ROAD, TURN RIGHT INTO SOUTPAN ROAD,OFFLOAD AND LOAD, PROCEED TO BLOCK R,OFFLOAD AND LOAD,PROCEED TO BLOCK V,OFFLOAD AND LOAD, PROCEED TO MOTLE, OFFLOAD AND LOAD, PROCEED TO SWARTDAM, OFFLOAD AND LOAD, PROCEED TO MAKAPANSTAD TAXI RANK, OFFLOAD AND LOAD.

RETURN BACK THE SAME ROUTE TO BAZAAR.

- 7.1.1.9. KOPANONG TAXI RANK (Origin), MABOPANE STATION MAIN TAXI RANK (Destination) -GPTSH(GSHTA)1205(1001T81001T900054324)FROM KOPANONG TAXI RANK, LOAD, PROCEED AND TURN LEFT INTO R101, TURN LEFT INTO KUDUBE ROAD, PROCEED TO KANAKA, OFFLOAD AND LOAD, PROCEED TO SEKAMPANENG, DROP OFF AND LOAD, PROCEED TO SUURMAN, DROP OFF AND LOAD, PROCEED TO DILOPYE DROP OFF AND LOAD, PROCEED TO STINKWATER ,DROP OFF AND LOAD, PROCEED TO EESTERUS DROP OFF AND LOAD, PROCEED TO F4 DROP OFF AND LOAD PROCEED TO MABOPANE TAXI RANK DROP OFF AND LOAD RETURN BACK THE SAME ROUTE
- 7.1.1.1 SOUTPAN MAIN TAXI RANK (Origin), TEMBA MAGISTRATE COURT TAXI RANK (Destination) -GPTSH(GSHTA)1204(1001T71001T600054325)FROM SOUTPAN TAXI RANK,LOAD, PROCEED TO SOUTPAN ROAD, PROCEED STRAIGHT TO MOTLE,OFFLOAD AND LOAD, PROCEED TO MOGOGELE,OFFLOAD AND LOAD, PROCEEDAND TURN LEFT INTO STINKWATER,OFFLOAD AND LAOD, PROCEED TO DILOPYE,OFFLOAD AND LAOD, PROCEED TO SUURMAN,OFFLOAD AND LOAD, PROCEED TO SEKAMPANENG,OFFLOAD AND LOAD, PROCEED TO TEMBA MAGISTRATE COURT, OFFLOAD AND LOAD.

RETURN THE SAME ROUTE.

7.1.1.1 BLOED STREET TAXI RANK (Origin), STINKWATER (Destination) -

GPTSHGSHTA1203(1001051001T500054683)FROM BLOED STREET MAIN TAXI RANK,LOAD, PROCEED AND TURN RIGHT INTO PAUL KRUGER STREET, OFFLOAD AND LOAD, PROCEED TO WONDERBOOM, OFFLOAD AND LOAD, PROCEED INTO ONDERSTEPOORT, INTO LEFT INTO ROSSLYN ROAD, TURN RIGHT INTO ROSSLYN ROAD, OFFLOAD AND LOAD, TURN RIGHT INTO SOUTPAN ROAD,PROCEED TO BLOCK R, OFFLOAD AND LOAD, TURN RIGHT INTO KUDUBE ROAD, OFFLOAD AND LOAD, PROCEED TO BLOCK T, OFFLOAD AND LOAD, PROCEED TO F4, PROCEED TO EERSTERUS, OFFLOAD AND LOAD, PROCEED TO MOGOGELO, OFFLOAD AND LOAD, PROCEED TO STINKWATER, OFFLOAD AND LOAD, PROCEED TO REFENTSE RDP SETLEMENT, OFFLOAD AND LOAD, PROCEED TO BLOCK, OFFLOAD AND LOAD, PROCEED TO REFENTSE RDP SCELEMENT, OFFLOAD AND LOAD, PROCEED TO BLOAD, AND LOAD, PROCEED TO MANA OFFLAOD AND LOAD, PROCEED TO MANA SKAMPANENG, OFF LOAD AND LOAD, PROCEED TO KANANA OFFLAOD AND LAOD.

RETURN BACK THE SAME WAY TO BLOED STREET MAIN TAXI I RANK.

1) AOGPGP0127041 2) AM NYAKALO 7604255474084 5	3) 808 MANDELA VILLAGE, HAMMANSKRAAL, PRETORIA, 0400 GAMOKONE STINKWATER HAMMANSKRAAL TAXI ASSOCIATION.
4) not available New OL6)	5) 1 x 15 (Seating) Gazette Number: GPGTSHW912 (18 Jul 2019)

7.1.) Proposed List of Routes

7.1.1.) Minibus taxi-type service

7.1.1.1. SOUTPAN MAIN TAXI RANK (Origin), TEMBA MAGISTRATE COURT TAXI RANK (Destination) -GPTSH(GSHTA)1204(1001T71001T600054325)FROM SOUTPAN TAXI RANK,LOAD, PROCEED TO SOUTPAN ROAD, PROCEED STRAIGHT TO MOTLE,OFFLOAD AND LOAD, PROCEED TO MOGOGELE,OFFLOAD AND LOAD, PROCEEDAND TURN LEFT INTO STINKWATER,OFFLOAD AND LAOD, PROCEED TO DILOPYE,OFFLOAD AND LAOD, PROCEED TO SUURMAN,OFFLOAD AND LOAD, PROCEED TO SEKAMPANENG,OFFLOAD AND LOAD, PROCEED TO TEMBA MAGISTRATE COURT, OFFLOAD AND LOAD.

RETURN THE SAME ROUTE.

7.1.1.2. BLOED STREET TAXI RANK (Origin), STINKWATER (Destination) -

GPTSHGSHTA1203(1001051001T500054683)FROM BLOED STREET MAIN TAXI RANK,LOAD, PROCEED AND TURN RIGHT INTO PAUL KRUGER STREET, OFFLOAD AND LOAD, PROCEED TO WONDERBOOM, OFFLOAD AND LOAD, PROCEED INTO ONDERSTEPOORT, INTO LEFT INTO ROSSLYN ROAD, TURN RIGHT INTO ROSSLYN ROAD ,OFFLOAD AND LOAD, TURN RIGHT INTO SOUTPAN ROAD,PROCEED TO BLOCK R, OFFLOAD AND LOAD, TURN RIGHT INTO KUDUBE ROAD, OFFLOAD AND LOAD, PROCEED TO BLOCK T, OFFLOAD AND

LOAD, PROCEED TO F4, PROCEED TO EERSTERUS, OFFLOAD AND LOAD, PROCEED TO MOGOGELO, OFFLOAD AND LOAD, PROCEED TO STINKWATER, OFFLOAD AND LOAD, PROCEED TO REFENTSE RDP SETLEMENT, OFFLOAD AND LOAD, PROCEED TO DILOPYE SUURMAN SKAMPANENG, OFF LOAD AND LOAD, PROCEED TO KANANA OFFLAOD AND LAOD.

RETURN BACK THE SAME WAY TO BLOED STREET MAIN TAXI I RANK.

7.1.1.3. BAZAAR MAIN TAXI RANK (Origin), MAKAPANSTAD MAIN TAXI RANK (Destination) -GPTSH(GSHTA)1202(1001TA1001T400054323)FROM BAZAAR TAXI RANK,LOAD, PROCEED TO SEVENTH STREET,PROCEED AND TURN LEFT INTO BOOM STREET,PROCEED AND TURN LEFT INTO PAUL KRUGER STREET, PROCEED TO WONDERBOOM, OFFLOAD AND LOAD, PROCEED AND TURN LEFT INTO ROSSLYN ROAD, TURN RIGHT INTO SOUTPAN ROAD,OFFLOAD AND LOAD, PROCEED TO BLOCK R,OFFLOAD AND LOAD,PROCEED TO BLOCK V,OFFLOAD AND LOAD, PROCEED TO MOTLE, OFFLOAD AND LOAD, PROCEED TO SWARTDAM, OFFLOAD AND LOAD, PROCEED TO MAKAPANSTAD TAXI RANK, OFFLOAD AND LOAD.

RETURN BACK THE SAME ROUTE TO BAZAAR.

- 7.1.1.4. KOPANONG TAXI RANK (Origin), MABOPANE STATION MAIN TAXI RANK (Destination) -GPTSH(GSHTA)1205(1001T81001T900054324)FROM KOPANONG TAXI RANK, LOAD, PROCEED AND TURN LEFT INTO R101, TURN LEFT INTO KUDUBE ROAD, PROCEED TO KANAKA, OFFLOAD AND LOAD, PROCEED TO SEKAMPANENG, DROP OFF AND LOAD, PROCEED TO SUURMAN, DROP OFF AND LOAD, PROCEED TO DILOPYE DROP OFF AND LOAD , PROCEED TO STINKWATER ,DROP OFF AND LOAD, PROCEED TO EESTERUS DROP OFF AND LOAD, PROCEED TO F4 DROP OFF AND LOAD PROCEED TO MABOPANE TAXI RANK DROP OFF AND LOAD RETURN BACK THE SAME ROUTE
- 7.1.1.5. MARABASTAD MAIN TAXI RANK (Origin), HAMMANSKRAAL/(TEMBA CITY) MAIN TAXI RANK (Destination) -GPTSHGSHTA1201(1001IF1001MW00052375)FROM MARABASTAD TAXI RANK, LOAD, PROCEED TO SEVENTH STREET, TURN RIGHT INTO BLOED STREET, TURN RIGHTI INTO D.F. MALAN STREET, PROCEED AND TURN LEFT INTO PAULKRUGER STREET TURN RIGHT INTO (ROSSLYN ROAD) R101, PROCEED AND TURN LEFT TO HAMMANSKRAAL ROAD, OFFLOAD, , , PROCEED AND TURN LEFT INTO KUDUBE ROAD, PROCEED AND TURN RIGHT INTO JUBILEE ROAD, OFFLOAD, PROCEED TO TEMBA CITY SHOPPING CENTRE TEMPORARY ALLOCATED RANK, OFFLOAD, RETURN BACK TO JUBILEE ROAD AND TURN LEFT INTO KUDUBE ROAD PROCEED AND TURN RIGHT INTO R101, PASS HAMMANSKRAAL TAXI RANK, PROCEED WITH R101 UNTIL ROSSLYN ROAD, OFFLOAD AND LOAD, PROCEED AND TURN LEFT INTO PAUL KRUGER STREET, OFFLOAD AND LOAD, PROCEED TO WONDERBOOM OFFLOAD AND LOAD, PROCEED AND TURN RIGHT INTO D.F MALAN STREET, OFFLOAD AND LAOD, TURN LEFT INTO BOOM STREET, OFFLOAD, PROCEED AND TURN RIGHT INTO SCHURBART STREET, OFFLAOD, PROCEED AND TURN LEFT INTO VERMULEN STREET, OFFLOAD, PROCEED AND TURN LEFT INTO BEATRIX STREET, OFFLOAD, TURN LEFT INTO PROES STREET, PROCEED AND TURN RIGHT INTO DU TOIT STREET, PROCEED AND TURN LEFT INTO BLOED STREET, PROCEED AND TURN RIGHT INTO VADERWALDT STREET, PROCEED AND ENTER BLOED STREET TAXI RANK, OFFLOAD AND LOAD. NO LOADING OF PASSENGERS ON RETURN TRIP AT HAMMANSKRAAL TAXI RANK AND ON THE ROUTE IN HAMMANSKRAAL.
- 7.1.1.6. MARABASTAD MAIN TAXI RANK (Origin), Umtata Main Rank (Destination) -GPTSH(GSHTA)1207-INP(1001IF30014B10175863)FROM MARABASTAD BAZAAR TAXI RANK LOAD, TURN LEFT TO SEVENTH STREET, TURN LEFT INTO BOOM STREET, TURN RIGHT TO SCHUBART STREET, TURN LEFT TO SKINNER STREET, TURN RIGHT TO PAUL KRUGER STREET, TURN RIGHT TO SCHUBART STREET, PROCEED TO BOSMAN STREET, TURN LEFT TO JACOB MARIE LOAD AT BOSMAN STATION TAXI RANK, PROCEED ON JACOB MARIE AND TURN LEFT TO N1, PROCEED TO M1 SOUTH AND PROCEED TO JOIN N1. TOWARDS JOHANNESBURG, TAKE THE EXIT TOWARDS EASTERN BYPASS/N3, KEEP LEFT TOWARDS N3 EAST AND JOIN N3 EAST TOWARDS HEIDELBURG/DURBAN/ N17 SPRINGS, PROCEED STRAIGHT AND PASS HEIDELBERG, VILLIERS, WARDEN, HARRISMITH, ESCOURT, MOOI RIVER, HOWICK, PROCEED STRAIGHT AND TURN RIGHT INTO CITY STREET AT PETERMARITZBURG, PROCEED AND TURN LEFT INTO CHURCH STREET, PROCEED AND TURN RIGHT INTO R56, PROCEED STRAIGHT PASS RICHMOND, IXOPO,UMZIMKHULU DROP OFF AND PROCEED STRAIGHT TO KOKSATAD DROP OFF, PROCEED TO MATATIELE DROP OFF, AND RETURN TO KOKSTAD PROCEED AND JOIN N2 TOWARDS MT AYLIFF DROP OFF, MT FRERE DROP OFF, QUMBU DROP OFF, TSOLO DROP OFF PROCEED STRAIGHT INTO MADEIRA STREET, TURN LEFT INTO EAGLE STREET TEMPORALY ALLOCATED TAXI RANK, LOAD AND RETURN THE SAME ROUTE.
- 7.1.1.7. MARABASTAD MAIN TAXI RANK (Origin), Newcastle Taxi Rank (Destination) -

GPTSH(GSHTA)1206-INP(1001IF20018Z10175862)FROM MARABASTAD BAZAAR TAXI RANK LOAD, TURN LEFT TO SEVENTH STREET, TURN LEFT INTO BOOM STREET, TURN RIGHT TO SCHUBART STREET, TURN LEFT TO SKINNER STREET, TURN RIGHT TO PAUL KRUGER STREET, TURN RIGHT TO SCHEIDING STREET, PROCEED TO BOSMAN STREET, TURN LEFT TO JACOB MARIE LOAD AT BOSMAN STATION TAXI RANK, PROCEED ON JACOB MARIE AND TURN LEFT TO N1, PROCEED TO M1 SOUTH AND PROCEED TO N1, ,TURN LEFT INTO M2

EAST, TURN LEFT INTO N3 , PROCEED AND TURN LEFT INTO R26 IN VILLIERS, TURN RIGHT INTO R103, PROCEED AND TURN LEFT INTO R543, TURN RIGHT INTO NEWCASTLE ROAD, PROCEED AND TURN RIGHT INTO VOLKRUST ROAD, TURN RIGHT INTO MURCHISON STREET, TURN RIGHT INTO VOORTREKKER ROAD, PROCEED AND ENTER NEWCASTLE MAIN TAXI RANK, DROP OFF AND LOAD, RETURN BACK USING THE SAME ROUTE

7.1.1.8. MARABASTAD MAIN TAXI RANK (Origin), Umtata Main Rank (Destination) -

GPTSH(GSHTA)1207A(1001IF30014B10178613)FROM MARABASTAD BÁZAAR TAXI RANK LOAD, TURN LEFT TO SEVENTH STREET, TURN LEFT INTO BOOM STREET, TURN RIGHT TO SCHUBART STREET, TURN LEFT TO SKINNER STREET, TURN RIGHT TO PAUL KRUGER STREET, TURN RIGHT TO SCHEIDING STREET, PROCEED TO BOSMAN STREET, TURN LEFT TO JACOB MARIE LOAD AT BOSMAN STATION TAXI RANK, PROCEED ON JACOB MARIE AND TURN LEFT TO N1, PROCEED TO M1 SOUTH AND PROCEED TO JOIN N1. PROCEED AND PASS KROONSTAD, VENTERSBURG, WELKOM, PROCCED TO WYNBURG, PROCEED TO BLOEMFONTEIN, OFFRAMP AND JOIN N6, PROCEED TO RIEDERSBURG DROP OFF, PROCEED AND PASS SMITHFIELD, ROUXVILLE, ALIWAL NORTH DROP OFF ALL THE WAY, PROCEED AND TURN LEFT INTO R56, PROCEED TO LADYGREY, BARKLEY EAST PROCEED TO ELLIOT OFF RAMP ALL THE WAY, PROCEED TO ENGCOBO, TURN LEFT INTO R61, TURN RIGHT INTO MADEIRA STREET, TURN LEFT INTO EAGLE STREET TEMPORARY ALLOCATED TAXI RANK, OFFLOAD AND LOAD. RETURN BACK THE SAME ROUTE.

- 7.1.1.9. HAMMANSKRAAL MAIN TAXI RANK (Origin), Thabazimbi (Thabazimbi) (Destination) -GPTSH(GSHTA)1208-INP(1001N15201JO10175864)FROM HAMMANSKRAAL TAXI RANK TO R101, PROCEED TURN LEFT AT BONACORD, PROCEED TURN RIGHT TO N4 ROAD PROCEED, TURN LEFT TO ROSLYN R566, TURN LEFT AGAIN, PROCEED ROSLYN, PROCEED STRAIGHT TO DE WILDT SETTLEMENT LOAD AND OFF LOAD, PROCEED TO BRITS AND TURN RIGHT AT R512, HENDRICVERVOED AVENUE, TURN RIGHT AT CROCODILE STREET TO BRITS TAXI RANK, LOAD AND OFF LOAD, RETURN SAME ROAD TO R566 PROCEED, TURN LEFT TO N4 ROAD PROCEED, OFF RAMP AT SUN CITY ROAD, PROCEED, TURN RIGHT TO MAJAKANENG ROAD, PROCEED AND TURN RIGHT AT FOUR WAY STOP, JOIN NORTHEM ROAD, PROCEED TILL NORTHEM TAXI RANK, LOAD AND OFF LOAD, RETURN SAME ROADS LOAD AND OFF LOAD, PROCEED TO THABAZIMBI TAXI RANK, LOAD AND OFF LOAD. RETURN SAME ROADS LOAD AND OFF LOAD.
- 7.1.1.1 MARABASTAD MAIN TAXI RANK (Origin), Postmasburg Taxi Rank (Destination) -GPTSH(GSHTA)1289INP(1001IF9001DM10181013)FROM MARABASTAD TAXI RANK, LOAD, PROCEED TO SEVENTH STREET, TURN RIGHT INTO BLOED
 STREET, TURN RIGHTI INTO N1, TURN LEFT INTO N14 PROCEED STRAIGHT AND TURN RIGHT INTO KRUGERSDORP TO VENTERSDORP (N.WEST)PROCEED WITH N14 TO OLIFANTSHOEK, PROCEED STRAGHT TO POSTMASBURG TAXI RANK.
 ALTINATIVE ROUTE: FROM N1 TURN LEFT INTO N12, PROCEED AND OFFRAMP INTO R54, PROCEED TO BLOEMHOFF, PROCEED STRAIGHT TO WARRENTON, PROCEED AND TURN RIGHT INTO R374 TO BAKLY WEST, TURN RIGHT INTO R31 TO KURUMAN, PROCEED TO POSTMASBURG TAXI RANK OFF-LOAD AND LOAD, RETURN BACK THE SAME ROUTE.
 No. Route Description Route Name National Route Code Board Route Code Route Nodes Printed
- 7.1.1.1 MARABASTAD MAIN TAXI RANK (Origin), Moria City (Polokwane Rural) (Destination) -GPTSH(GSHTA)1208A(1001IF520AI810178617)FROM MARABASTAD TAXI RANK LOAD, PROCEED AND TURN LEFT INTO SENTH STREET, TURN LEFT TO BOOM STREET, PROCEED AND TURN LEFT INTO PAUL KRUGER STREET, TURN RIGHT INTO ROSSLYN ROAD, TURN LEFT INTO R101, PROCEED AND TURN LEFT INTO HAMMANSKRAAL TAXI RANK, LOAD AND OFFLOAD, PROCEED TO JOIN N1 NORTH, PROCEED TO MOKOPANE TAXI RANK OFFLOAD, PROCEED AND JOIN N1 AGAIN TO POLOKWANE, OFFRAMP INTO GROBLER STREET, PROCEED STRAIGHT TO MORIA CITY AND RETURN BACK THE SAME ROUTE

1) AOGPGP01270 9	45 2) VICTOR EMMANUEL MKHWANAZI 6407075478082	3) 968 BLOCK H, SOSHANGUVE, 0152, 0152 SOSHANGUVE LOCAL & LONG DISTANCE TAXI ASSOCIATION
 4) not available 6) 	New OL	5) 1 x 15 (Seating) Gazette Number: GPGTSHW912 (18 Jul 2019)

7.1.) Proposed List of Routes

7.1.1.) Minibus taxi-type service

7.1.1.1. SOSHANGUVE RIETGAT MAIN TAXI RANK (Origin), Kwamhlanga NU (Kwamahlanga) (Destination) -GPTSH(SOLLDTA)3527(10010K8201D510119564)3527 FROM RIETGAT TAXI RANK LOAD TURN RIGHT INTO BUITEKANT STREET TURN LEFT INTO COMMISIONER TURNLEFT INTO MOPANE ROAD, TURN RIGHT INTO M35 SOUTPAN ROAD, TRUN LEFT INTO ROOIVAAL ROAD, TURN LEFT INTI WARMBATH ROAD, TURN LEFT INTO VAALMASDAL ROAD AND PASS VAALMANSDAL MILITARY BASE, PROCEED STRAIGHT AND TURN RIGHT INTO 573 ROAD MOLOTO ROAD, PROCEED STRAIGHT AND PASS MOLOTO PROCEED AND TURN INTO KWAMHLANGA TAXI RANK FROP OFF AND LOAD AND RETURN BACK SAME ROUTE TO RIETGAT TAXI RANK.

- 7.1.1.2. SOSHANGUVE RIETGAT MAIN TAXI RANK (Origin), polokwane pick 'n pay taxi rank (Pietersburg) (Destination) -GPTSH(SOLLDTA)3525.A2.INP(1001OK520AJX10119562)FROM RIETGAT TAXI RANK LOAD, TURN LEFT INTO BUITEKANT STREET, TURN LEFT INTO COMMISIONER STREET, TURN LEFT INTI MOPANE STREET TUTN LEFT INTO ROOIVAAL ROAD, TURN LEFT INTO BUILT ROAD, TURN LEFT INTO LESHOF ROAD, TURN LEFT INTO WARMBATH ROAD TURN LEFT INTO MARRY HILL ROAD, TURN LEFT INTO N1 NORTH, PROCEED STRAIGHT INTO POLOKWANE PICK'N PAY TAXI RANK AND RETURN BACK SAME ROUTE TO RIETGAT TAXI RANK.
- 7.1.1.3. SOSHANGUVE RIETGAT MAIN TAXI RANK (Origin), Giyani Taxi Rank (Destination) -GPTSH(SOLLDTA)3526.INP(10010K520AJX10119563)FROM RIETGAT TAXI RANK LOAD, TURN TURN LEFT INTO BUITEKANT STREET, TURN RIGHT INTO MASHMAID STREET, PROCEED STRAIGHT AND TURN LEFT INTO OUTLINE ROAD, PROCEED AND TURN RIGHT INTO LUCAS MANGOPE ROAD, PROCEED STRAIGHT UNTIL HAMMANSKRAAL AND TURN RIGHT INTO SAPS COLLEGE ROAD AND TURN RIGHT INTO R101, TURN LEFT INTO SECOND ROBOTS, PROCEED STRAIGHT AND TURN LEFT INTO N1 NORTH, PROCEED STRAIGHT AND PASS MANZOLE, MANTSOLE, OFF RAMP INTO MOKGOPONG, ON R101, PROCEED STRAIGHT ON MOKOPANE ON THABO MBEKI ROAD,PROCEED STRAIGHT ON R101 UNTIL POLOKWANE, PROCEED STRAIGHT IN GROBLER STREET, TURN LEFT INTO MOEKETSI ROAD, PROCEED STRIGHT INTO MAPALOLE AND PROCEED STRAIGHT INTO MAPAPATI VILLAGE, TURN RIGHT INTO GIYANE TAXI RANK LOFF LOAD AND LOAD AND RETURN BACK SAME ROUTE TO RIETGAT TAXI RANK.
- 7.1.1.4. SOSHANGUVE RIETGAT MAIN TAXI RANK (Origin), polokwane pick `n pay taxi rank (Pietersburg) (Destination) -GPTSH(SOLLDTA)3525.INP(10010K520AJX10119560)FROM RIETGAT TAXI RANK LOAD, TURN LEFT INTO BUITEKANT STREET, TURN RIGHT INTO MASHMAID STREET, PROCEED STRAIGHT AND TURN LEFT INTO OUTLINE ROAD, PROCEED AND TURN RIGHT INTO LUCAS MANGOPE ROAD, PROCEED STRAIGHT UNTIL HAMMANSKRAAL AND TURN RIGHT INTO SAPS COLLEGE ROAD AND TURN RIGHT INTO R101, TURN LEFT INTO SECOND ROBOTS, PROCEED STRAIGHT AND TURN LEFT INTO N1 NORTH, PROCEED STRAIGHT AND PASS MANZOLE, MANTSOLE, OFF RAMP INTO MOKGOPONG, ON R101, PROCEED STRAIGHT ON MOKOPANE ON THABO MBEKI ROAD, PROCEED STRAIGHT INTO RISSIK STREET,TURN RIGHT INTO PAUL KRUGER STREET UNTIL POLOKWANE PICK'N PAY TAXI RANK DROP OFF AND LOAD AND RETURN BACK SAME ROUTE TO RIETGAT TAXI RANK.
- 7.1.1.5. SOSHANGUVE RIETGAT MAIN TAXI RANK (Origin), polokwane pick `n pay taxi rank (Pietersburg) (Destination) -GPTSH(SOLLDTA)3525.A1.INP(1001OK520AJX10119561)FROM RIETGAT TAXI RANK LOAD, TURN LEFT INTO BUITEKANT STREET, TURN RIGHT INTO MASHMAID STREET, PROCEED STRAIGHT AND TURN LEFT INTO OUTLINE ROAD, PROCEED AND TURN RIGHT INTO LUCAS MANGOPE ROAD, PROCEED STRAIGHT UNTIL HAMMANSKRAAL, PROCEED STRAIGHT ON LUCAS MANGOPE TURN RIGHT INTO TEMBA SHOPPING COMPLEX AND TURN RIGHT AN DPROCEED STRAIGHT SND TURN LEFT INTO R101, PASS MOKOPONG, PROCEED STRAIGHT ON MOKOPANE ON THABO MBEKI ROAD, PROCEED STRAIGHT ON R101 UNTIL POLOKWANE TURN LEFT INTO BOK STREET PROCEED STRAIGHT AND TURN RIGHT INTO RISSIK STREET, TURN RIGHT INTO PAUL KRUGER STREET UNTIL POLOKWANE PICK'N PAY TAXI RANK DROP OFF AND LOAD AND RETURN BACK SAME ROUTE TO RIETGAT TAXI RANK.
- 7.1.1.6. RIET-GAT TAXI RANK (MABOPANE) (Origin), SOSHANGUVE EXTENTION 1 (Destination) -GPTSH(SOLLDTA)3523.A2(1001KJ10021D00056745)ALTERNATIVE: FROM RIETGAT MAIN TAXI RANK, LOAD, TURN RIGHT INTO BUITERKANT STREET, TURN RIGHT INTO RUTH FIRST ROAD, TURN LEFT INTO M17, TURN RIGHT AT FOURWAY STOP, PROCEED AND ENTER EXTENTION 1, DROP OFF AND LOAD, RETURN:

FROM SOSHANGUVE EXTENSION 1, LOAD, PROCEED STRAIGHT INTO HEBRON ROAD, OFFLOAD AND LOAD, PROCEED AND TURN LEFT INTO M17, PROCEED AND TURN RIGHT INTO RUTH FIRST ROAD, PROCEED AND TURN LEFT INTO BUITEKANT STREET, PROCEED AND TURN LEFT INTO RIETGAT MAIN TAXI RANK,

7.1.1.7. RIET-GAT TAXI RANK (MABOPANE) (Origin), WONDERBOOM STATION MAIN TAXI RANK (Destination) -GPTSH(SOLLDTA)3524(1001KJ1001U300056747)FROM RIETGAT MAIN TAXI RANK, LOAD, TURN RIGHT INTO BUITERKANT STREET, TURN LEFT INTO COMMISIONER STREET, OFF- RAMP INTO R566 (ROSSLYN ROAD), TURN RIGHT INTO WILLEM KRUYWAGEL ROAD, DROP OFF AND LOAD, PROCEED AND TURN LEFT INTO DAAN DEWAT NEL ROAD, OFFLOAD AND LOAD, PROCEED AND TURN LEFT INTO GERRIET MARITZ STREET, OFFLOAD AND LOAD, PROCEED AND TO OK SHOPPING COMPLEX, OFFLOAD AND LOAD, PROCEED INTO GERITZ MARITZ STREET, OFFLOAD AND LOAD, TURN RIGHT INTO KOOS DELAREY STREET, OFFLAOD AND LOAD, TURN LEFT INTO RACHEL- DE BEER STREET, DROP OFF AND LOAD, PROCEED UNTIL WONDERBOOOM STATION MAIN TAXI RANK, DROP OFF AND LOAD.

RETURN:

FROM WONERBOOM MAIN TAXI RANK, LOAD, TURN RIGHT INTO RACHEL DE-BEER STREET, TURN LEFT INTO KOOS DELAREY ROAD, PROCEED AND TURN RIGHT INTO DAAN DE-WET NEL SREET, TURN LEFT INTO WILLEM KRYWAGEL ROAD, TURN RIGHT AND JOIN R566, PROCEED AND ON RAMP LEFT ONTO R80, PROCED

INTO COMMISSIONER STREET, OFFLOAD, TURN RIGHT INTO BUITERKANT STREET, OFFLOAD, PROCEED AND TURN LEFT INTO RIETGAT MAIN TAXI RANK, OFFLOAD AND LAOD,

7.1.1.8. RIET-GAT TAXI RANK (MABOPANE) (Origin), SOSHANGUVE BLOCK NN (Destination) -GPTSH(SOLLDTA)3512.A1(1001KJ10020200057152)ALTERNATIVE:A1 FROM SOSHANGUVE RIETGAT MAIN TAXI RANK, LOAD, PROCEED STRAIGHT INTO CARAVAN ROAD, OFFLOAD AND LOAD, TURN LEFT BETWEEN BLOCK BB AND DD, OFFLOAD AND LOAD, TURN RIGHT INTO BLOCK DD, OFFLOAD AND LOAD, PROCEED AND MAKE A U-TURN AT END OF ROAD CIRCLE, DROP OFF AND LOAD,

RETURN

FROM BLOCK DD END OF ROAD CIRCLE, PROCEED AND TURN RIGHT BETWEEN BLOCK DD AND BB, OFFLOAD AND LOAD, PROCEED AND TURN LEFT INTO MASHAMAITE GARAGE ROAD, OFFLOAD AND LOAD, PROCEED AND TURN LEFT INTO BUITERKANT STREET, PROCEED AND TURN RIGHT INTO RIETGAT MAIN TAXI RANK, OFFLOAD AND LOAD.

- 7.1.1.9. RIET-GAT TAXI RANK (MABOPANE) (Origin), SOSHANGUVE EXTENTION 10, 12 AND 13 (Destination) -GPTSH(SOLLDTA)3523.A1(1001KJ10021C00056744)ALTERNATIVE: FROM RIETGAT MAIN TAXI RANK, LOAD, TURN RIGHT INTO BUITERKANT STREET, TURN RIGHT INTO RUTH FIRST STREET, OFFLOAD AND LOAD, TURN LEFT INTO M17, OFFLOAD AND LOAD, PROCEED STRAIGHT BETWEEN BLOCK TT AND EXTENTION 1, OFFLOAD AND LOAD, PROCEED AND TURN LEFT IKNTO HEBRON ROAD, OFFLOAD AND LOAD, TURN LEFT INTO EXTENTION 13 AND 12, DROP OFF AND LOAD, PROCEED AND TURN LEFT INTO EXTENTION 10, DROP OFF AND LOAD, PROCEED AND TURN RIGHT INTO KGETHEGO DAY CARE CENTRE ROAD, OFFLOAD AND LOAD, PROCEED TO AYANDA DAY CARE CENTRE, OFFLOAD AND LOAD, RETURN BACK USING THE SAME ROUTE.
- 7.1.1.1 RIET-GAT TAXI RANK (MABOPANE) (Origin), SOSHANGUVE BLOCK FF, GG AND PP (Destination) -GPTSH(SOLLDTA)3518(1001KJ10021700056735)FROM RIETGAT MAIN TAXI RANK, LOAD, PROCEED AND TURN LEFT INTO BUITEKANT STREET, PROCEED AND TURN RIGHT INTO MASHAMAITE STREET, OFFLOAD AND LOAD, TURN LEFT INTO BLOCK FF, OFFLOAD AND LOAD, PROCEED AND TURN LEFT BETWEEN BLOCK FF AND GG, OFFLOAD AND LAOD, TURN RIGHT INTO BLOCK GG, OFFLOAD AND LOAD, PROCEED AND TURN RIGHT MANGOPE HIGHWAY, PROCEED AND TURN LEFT BETWEEN BLOCK HH AND CHRIS- HANI, OFFLOAD AND LOAD, PROCEED AND TURN RIGHT INTO BLOCK PP, OFFLOAD AND LOAD,

RETURN

FROM SOSHANGUVE CHRIS HANI (BLOCK PP), LOAD, PROCEED TO BLOCK HH, OFFLOAD AND LOAD, TURN LEFT BETWEEN BLOCK HH AND JJ, OFFLOAD AND LOAD, PROCEED STRAIGHT INTO BUITEKANT STREET, OFFLOAD AND LOAD, PROCEED AND TURN RIGHT INTO RIETGAT MAIN TAXI RANK, OFFLOAD AND LOAD.

7.1.1.1 RIET-GAT TAXI RANK (MABOPANE) (Origin), SOSHANGUVE BLOCK T AND V (Destination) -GPTSH(SOLLDTA)3519(1001KJ10021800056736)FROM RIETGAT MAIN TAXI RANK, LOAD, PROCEED AND TURN LEFT INTO BUITEKANT STREET, PROCEED AND TURN RIGHT INTO MASHAMAITE STREET, PROCEED AND TURN LEFT INTO SOUTPAN ROAD, PROCEED STRAIGHT UNTIL STOOTSKOOL, OFFLOAD AND LOAD, TURN RIGHT INTO HAMMANSKRAAL ROAD, TURN LEFT INTO BLOCK T, OFFLOAD AND LOAD, PROCEED AND TURN RIGHT INTO BLOCK V, OFFLOAD AND LOAD,

RETURN

FROM SOSHANGUVE BLOCK V, PROCEED AND TURN RIGHT INTO HAMMANSKRAAL ROAD, PROCEED AND TURN LEFT INTO BLOCKS W, R, X, Y, P, S, MM, OFFLOAD AND LOD, TURN RIGHT INTO SOUTPAN ROAD, TURN LEFT INTO MASHAMAITE ROAD, PROCEED STRAIGHT AND TURN RIGHT INTO RIETGAT MAIN TAXI RANK, OFFLOAD AND LOAD, ALL THE WAY.

7.1.1.1 RIET-GAT TAXI RANK (MABOPANE) (Origin), SOSHANGUVE BLOCK T AND V (Destination) -GPTSH(SOLLDTA)3520(1001KJ10021800056737)FROM RIETGAT MAIN TAXI RANK, LOAD, TURN LEFT INTO BUITEKANT STREET, PROCEED AND TURN RIGHT INTO MASHAMAITE ROAD, PROCEED STRAIGHT UNTIL BLOCK DD CROSSROAD, TURN LEFT INTO BLOCK FF OUTLINE, PROCEED AND TURN RIGHT INTO HAMMANSKRAL ROAD, PROCEED AND TURN LEFT INTO BLOCK T, OFFLOAD AND LOAD, PROCEED AND TURN RIGHT INTO BLOCK V, PROCEED AND TURN RIGHT INTO HAMMANSKRAAL ROAD,

RETURN

ROM SOSHANGUVE BLOCK V, PROCEED AND TURN RIGHT INTO HAMMANSKRAAL ROAD, PROCEED AND TURN LEFT INTO BLOCKS W, R, X, Y, P, S, MM, OFFLOAD AND LOD, TURN RIGHT INTO SOUTPAN ROAD, TURN LEFT INTO MASHAMAITE ROAD, PROCEED STRAIGHT AND TURN RIGHT INTO RIETGAT MAIN TAXI RANK, OFFLOAD AND LOAD, ALL THE WAY.

- 7.1.1.1 RIET-GAT TAXI RANK (MABOPANE) (Origin), SOUTPAN TEMPORARY ALLOCATED TAXI RANK (Destination) -GPTSH(SOLLDTA)3521(1001KJ10021900056738)FROM RIETGAT MAIN TAXI RANK, LOAD, PROCEED AND TURN LEFT INTO BUITEKANT STREET, PROCEED AND TURN RIGHT INTO MASHAMAITE ROAD, PROCEED STRAIGHT UNTIL BLOCK DD CROSSROAD, TURN LEFT INTO BLOCK FF OUTLINE, PROCEED AND TURN RIGHT INTO HAMMANSKRAL ROAD, TURN LEFT INTO M35, PROCEED STRAIGHT UNTIL SOUTPAN TRADING STORE, OFFLOAD AND LOAD, TURN RIGHT INTO SOSHANGUVE SOUTPAN SECTION, PROCEED TO SOUTPAN TEMPORARY ALLOCATED TAXI RANK, DROP OFF AND LOAD. RETURN USING SAME ROUTE:
- 7.1.1.1 RIET-GAT TAXI RANK (MABOPANE) (Origin), GA-RANKUWA MAIN TAXI RANK (Destination) -GPTSH(SOLLDTA)3522(1001KJ10021A00056739)FROM RIETGAT MAIN TAXI RANK, LOAD, TURN RIGHT INTO BUITERKANT STREET, PROCEED AND TURN RIGHT INTO COMMISIONER STREET, PROCEED UNTIL WALTER GARAGE, TURN LEFT BETWEEN BLOCK A AND B, DROP OFF ONLY, PROCEED INTO GARANKUWA ZONE 16, PROCEED TO RAMOGODU SECTION, OFFLOAD, TURN LEFT INTO TAILUS STATION, OFFLOAD, PROCEED AND TURN RIGHT INTO HOSPITAL ROAD, OFFLOAD, PROCEED AND TURN LEFT INTO GEORGE MOKHARI HOSPITAL MAIN TAXI RANK, DROP OFF AND LOAD.

RETURN BACK THE SAME ROUTE.

- 7.1.1.1 RIET-GAT TAXI RANK (MABOPANE) (Origin), GA-RANKUWA GEORGE MUKHARI HOSPITAL TAXI RANK (Destination) - GPTSH(SOLLDTA)3522.A1(1001KJ1001ON00056740)ALTERNATIVE: FROM RIETGAT MAIN TAXI RANK, LOAD, TURN RIGHT INTO BUITERKANT STREET, PROCEED AND TURN RIGHT INTO COMMISIONER STREET, PROCEED UNTIL WALTER GARAGE, TURN LEFT BETWEEN BLOCK A AND B, PROCEED UNTIL OLD BUS TERMINUS, TURN LEFT AND PROCEED AND PROCEED AND TURN RIGHT INTO LOVEDAY STREET AT TRAFFIC CIRCLE, TURN LEFT INTO MORULA SUN ROAD, PROCEED TO HEBRON ROAD, DROP OFF ONLY, PROCEED AND TURN LEFT INTO OK SHOPPING CENTRE, DROP OFF ONLY, PROCEED STRAIGHT AND JOIN GEORGE MOKHARI ROAD, PROCEED STRAIGHT AND TURN LEFT INTO GEORGE MOKHARI HOSPITAL MAIN TAXI RANK. DROP OFF AND LOAD, RETURN BACK USING SAME ROUTE.
- 7.1.1.1 RIET-GAT TAXI RANK (MABOPANE) (Origin), Ga-Rankuwa Hospital (Ga-Rankuwa) (Destination) -GPTSH(SOLLDTA)3522.A2(1001KJ1000MP00056741)ALTERNATIVE: FROM REITGAT MAIN TAXI RANK, LOAD, TURN RIGHT INTO BUITERKANT STREET, TURN RIGHT INTO RUTH FIRST ROAD, TURN LEFT INTO M17, PROCEED STRAIGHT AND TURN RIGHT INTO GEORGE MOKHARI ROAD, PROCEED AND TURN RIGHT INTO GEORGE MOKHARI MAIN TAXI RANK ENTER MAIN TAXI RANK, DROP OFF AND LOAD,

RETURN BACK USING THE SAME ROUTE.

7.1.1.1 RIET-GAT TAXI RANK (MABOPANE) (Origin), SOSHANGUVE EXTENSION 10 (Destination) -GPTSH(SOLLDTA)3523(1001KJ10021B00056742)FROM REITGAT MAIN TAXI RANK, LOAD, TURN RIGHT INTO BUITEKANT STREET, TURN RIGHT INTO RUTH FIRST ROAD, TURN LEFT INTO M17, TURN LEFT INTO BLOCK TT SHOPPING COMPLEX, PROCEED TO REFITLHILEPELE PRIMARY SCHOOL, OFFLOAD AND LOAD, TURN RIGHT INTO COLLEN TAVERN, OFFLOAD AND LOAD, TURN LEFT INTO MADIBA PRIMARY SCHOOL, OFFLOAD AND LOAD, PROCEED AND PASS DITAUNG SECTION NEXT TO ZCC CHURCH, TURN RIGHT INTO EXTENTION 3, OFFLOAD AND LOAD, PROCEED STRAIGHT UNTIL M20 CROSS ROAD, TURN RIGHT INTO KOPANONG RAILWAY STATION, DROP OFF AND LOAD, TURN RIGHT INTO SOSHANGUVE EXTENTION 4, DROP OFF AND LOAD, PROCEED TO PHOMOLONG STATION, OFFLOAD AND LOAD, TURN LEFT INTO M20, PROCEED UNTIL SOSHANGUVE EXTENTION 5, DROP OFF AND LOAD, TURN LEFT INTO SOSHANGUVE EXTENTION 9, DROP OFF AND LOAD, TURN RIGHT INTO EXTENTION 10, DROP OFF AND LOAD, PROCEED STRAIGHT AND PASS TUMISANG DAY CARE CENTRE, PROCEED TO BOIPELO DAY CARE CENTRE, DROP OFF AND LOAD, PROCEED TO KGETHEGO DAY CARE CENTRE, DROP OFF AND LOAD, PROCEED TO AYANDA PRIMARY SCHOOL OFFLOAD AND LOAD, PROCEED TO NEW SOUTH AFRICA HARDWARE, OFFLOAD AND LOAD, TURN LEFT INTO SOSHANGUVE EXTENTION 2. OFFLOAD AND LOAD. PROCEED AND TURN RIGHT INTO ITUMELENG PRIMARY SCHOOL ROAD, DROP OFF AND LOAD, TURN LEFT INTO SEKHIKHUNI STREET, PROCEED STRAIGHT AND JOIN M17, DROP OFF AND LOAD,

RETURN BACK THE SAME ROUTE

7.1.1.1 RIET-GAT TAXI RANK (MABOPANE) (Origin), PRETORIA BLOED STREET RETAIL PARK MAIN TAXI RANK (Destination) - GPTSH(SOLLDTA)3505.A2(1001KJ1001MX00056712)ALTERNATIVE: FROM RIETGAT MAIN TAXI RANK, LOAD, TURN RIGHT INTO BUITERKANT STREET, PROCEED AND TURN LEFT INTO COMMISIONER STREET, PROCEED STRAIGHT INTO R80, PROCEED STRAIGHT AND TURN RIGHT INTO DF MALAN, TURN LEFT INTO BOOM STREET, DROP OFF, TURN RIGH INTO SCHURBAT STREET, DROP OFF ONLY, TURN LEFT INTO VERMEULEN STREET, DROP OFF, PROCEED STRAIGHT AND TURN LEFT INTO BEATRIX STREET, DROP OFF, TURN RIGHT INTO DR SAVAGE ROAD, DROP OFF, PROCEED AND TURN RIGHT INTO BLOED STREET, DROP OFF, PROCEED AND TURN RIGHT INTO BLOED STREET MAIN TAXI RANK, DROP OFF

AND LOAD.

RETURN :

FROM BLOED MAIN TAXI RANK, LOAD, TURN RIGHT INTO BLOED STREET, TURN RIGHT INTO DF MALAN ROAD, TURN LEFT INTO R80, PROCEED STRAIGHT INTO COMMISSIONER STREET, PROCEED AND TURN RIGHT INTO BUITERKANT STREET, PROCEED AND TURN LEFT IINTO RIETGAT MAIN TAXI RANK. DROP OFF.

7.1.1.1 RIET-GAT TAXI RANK (MABOPANE) (Origin), PRETORIA BLOED STREET RETAIL PARK MAIN TAXI RANK (Destination) - GPTSH(SOLLDTA)3505.A3(1001KJ1001MX00056713)ALTERNATIVE : FROM RIETGAT MAIN TAXI RANK, LOAD, TURN RIGHT INTO BUITERKANT STREET, PROCEED AND TURN LEFT INTO COMMISIONER STREET, PROCEED UNTIL R80, PROCEED STRAIGHT AND TURN RIGHT INTO DF MALAN ROAD, TURN LEFT INTO BOOM STREET, OFFLOAD, TURN RIGHT INTO SCHURBAT STREET, DROP OFF ONLY, TURN LEFT INTO VERMEULEN STREET, OFFLOAD, PROCEED AND TURN LEFT INTO BEATRIX STREET, OFFLOAD, PROCEED AND TURN LEFT INTO PROES STREET, OFFLOAD, TURN RIGHT INTO DU TOIT STREET, OFFLOAD, PROCEED STRAIGHT AND JOIN BLOED STREET, TURN RIGHT INTO BLOED STREET MAIN TAXI RANK. DROP OFF AND LOAD.

RETURN :

FROM BLOED MAIN TAXI RANK, LOAD, TURN RIGHT INTO BLOED STREET, TURN RIGHT INTO DF MALAN ROAD, TURN LEFT INTO R80, PROCEED STRAIGHT INTO COMMISSIONER STREET, PROCEED AND TURN RIGHT INTO BUITERKANT STREET, PROCEED AND TURN LEFT IINTO RIETGAT MAIN TAXI RANK. DROP OFF.

7.1.1.2 RIET-GAT TAXI RANK (MABOPANE) (Origin), PRETORIA BELLE OMBRE MAIN TAXI RANK (Destination) -GPTSH(SOLLDTA)3506(1001KJ1001R800056714)FROM RIETGAT MAIN TAXI RANK, LOAD, TURN RIGHT INTO BUITERKANT STREET, PROCEED AND TURN LEFT INTO COMMISIONER STREET, PROCEED STRAIGHT INTO R80, OFF RAMP AND TURN LEFT INTO BREMMER STREET, OFFLOAD, PROCEED AND TURN LEFT INTO MOOT STREET, OFFLOAD, TURN RIGHT INTO DF MALAN ROAD, OFFLOAD, PROCEED AND TURN LEFT INTO BOOM STREET, OFFLOAD, PROCEED AND TURN LEFT INTO PORTGITER STREET, OFFLOAD, PROCEED AND TURN RIGHT INTO BELLE OMBRE PLAZA MAIN TAXI RANK, DROP OFF AND LOAD.

RETURN :

FROM BELLE OMBRE PLAZA MAIN TAXI RANK, LOAD, PROCEED STRAIGHT INTO SCHUBARD STREET, TURN RIGHT INTO BLOED STREET, PROCEED AND TURN RIGHT INTO DF MALAN ROAD, PROCEED AND TURN LEFT INTO R80, PROCEED STRAIGHT INTO COMMISSIONER STREET, OFFLOAD, PROCEED AND TURN RIGHT INTO BUITERKANT STREET, OFFLOAD, PROCEED AND TURN LEFT INTO RIETGAT MAIN TAXI RANK.

7.1.1.2 RIET-GAT TAXI RANK (MABOPANE) (Origin), BELLE OMBRE STATION MAIN TAXI RANK (Destination) -GPTSH(SOLLDTA)3506.A1(1001KJ1001RA00056715)ALTERNATIVE: FROM RIETGAT MAIN TAXI RANK, LOAD, TURN RIGHT INTO BUITERKANT STREET, PROCEED AND TURN LEFT INTO COMMISIONER STREET, PROCEED STAIGHT INTO R80, OFF RAMP AND TURN LEFT INTO BREMMER STREET, OFFLOAD, PROCEED AND TURN LEFT INTO MOOT STREET, OFFLOAD, TURN RIGHT INTO DF MALAN ROAD, OFFLOAD, PROCEED AND TURN LEFT INTO BOOM STREET, OFFLOAD, PROCEED AND TURN LEFT INTO COWIE STREET, PROCEED AND TURN RIGHT INTO BELLE OMBRE STATION MAIN TAXI RANK, DROP OFF AND LOAD.

RETURN:

FROM BELLE OMBRE MAIN TAXI RANK, LOAD, TURN LEFT INTO COWIE STREET, TURN RIGHT INTO BLOED STREET, PROCEED AND TURN RIGHT INTO DF MALAN ROAD, TURN LEFT INTO MABOPANE HIGH-WAY (R80), PROCEED STAIGHT INTO COMMISIONER STREET, OFFLOAD, PROCEED AND TURN RIGHT INTO BUITERKANT STREET, OFFLOAD, PROCEED AND TURN LEFT INTO RIETGAT MAIN TAXI RANK, DROP OFF AND LOAD.

7.1.1.2 RIET-GAT TAXI RANK (MABOPANE) (Origin), PRETORIA BLOED STREET RETAIL PARK MAIN TAXI RANK (Destination) - GPTSH(SOLLDTA)3507(1001KJ1001MX00056716)FROM RIETGAT MAIN TAXI RANK, LOAD, TURN RIGHT INTO BUITERKANT STREET, PROCEEED AND TURN LEFT INTO COMMISIONER STREET, PROCEED STRAIGHT INTO R80, TURN LEFT INTO MOPANE ROAD, TURN RIGHT INTO SOUTPAN ROAD (M35), OFFLOAD, PROCEEED TO ONDERSTERPOORT HOSPITAL, OFFLOAD, TURN LEFT INTO R566, PROCEED AND TURN RIGHT INTO M1 SOUTH, PROCEED TO PRETORIA ROAD, DROP OFF AND LOAD, PROCEED AND TURN RIGHT INTO PAUL KRUGER STREET, OFFLOAD AND LOAD, TURN LEFT INTO BOOM STREET, OFFLOAD, TURN RIGHT INTO PRINSLOO STREET, OFFLOAD, TURN RIGHT INTO BLOED STREET, PROCEED AND TURN RIGHT INTO BLOED STREET MAIN TAXI RANK, DROP OFF AND LOAD.

RETURN:

FROM BLOED STREET MAIN TAXI RANK, LOAD, TURN RIGHT INTO BLOED STREET, TURN RIGHT INTO PAUL KRUGER STREET, PROCEED STRAIGHT INTO MANSFIELD ROAD OR PAULKRUGER STREET, OFFLOAD, PROCEED AND STRAIGHT INTO DF MALAN ROAD, TURN LEFT INTO R566, TURN RIGHT INTO M35 (SOUTPAN ROAD), OFFLOAD, TURN LEFT INTO MOPANE ROAD, OFFLOAD, TURN RIGHT INTO COMMISIONER STREET,

OFFLOAD, PROCEED AND TURN RIGHT INTO BUITERKANT STREET, OFFLOAD, PROCEED AND TURN LEFT INTO RIETGAT MAIN TAXI RANK.

7.1.1.2 RIET-GAT TAXI RANK (MABOPANE) (Origin), PRETORIA BLOED STREET RETAIL PARK MAIN TAXI RANK (Destination) - GPTSH(SOLLDTA)3507.A1(1001KJ1001KJ00056717)ALTERNATIVE: FROM RIETGAT MAIN TAXI RANK, LOAD, TURN RIGHT INTO BUITERKANT STREET, PROCEEED, TURN LEFT INTO COMMISIONER STREET, PROCEED STRAIGHT INTO R80, TURN LEFT INTO MOPANE ROAD, TURN RIGHT INTO SOUTPAN ROAD (M35), OFFLOAD, PROCEEED TO ONDERSTERPOORT HOSPITAL, OFFLOAD, TURN LEFT INTO R556, PROCEED AND TURN RIGHT INTO M1, PROCEED AND PASS PRETORIA ROAD, DROP OFF AND LOAD, PROCEED AND TURN RIGHT INTO PAUL KRUGER STREET, DROP OFF AND LOAD, PROCEED AND TURN LEFT INTO VERMEULIN STREET, OFFLOAD, TURN LEFT INTO VAN DER WALT STREET, OFFLOAD, TURN RIGHT INTO BOOM STREET, OFFLOAD, TURN RIGHT INTO PRINSLOO STREET, OFFLOAD, PROCEED AND TURN RIGHT INTO BLOED STREET RETAIL PARK MAIN TAXI RANK, DROP OFF AND LOAD.

RETURN:

FROM BLOED STREET MAIN TAXI RANK, LOAD, TURN RIGHT INTO BLOED STREET, TURN RIGHT INTO PAUL KRUGER STREET, PROCEED STRAIGHT INTO MANSFIELD ROAD OR PAUL KRUGER STREET, PROCEED STRAIGHT INTO DF MALAN ROAD, TURN LEFT INTO R566, TURN RIGHT INTO M35 SOUTPAN ROAD, OFFLOAD, TURN LEFT INTO MOPANE ROAD, OFFLOAD, TURN RIGHT INTO COMMISIONER STREET, OFFLOAD, PROCEED AND TURN RIGHT INTO BUITERKANT STREET OFFLOAD, PROCEED AND TURN LEFT INTO RIETGAT MAIN TAXI RANK.

ALTERNATIVE RETURN:

FROM BLOED STREET MAIN TAXI RANK, LOAD, TURN RIGHT INTO BLOED STREET, TURN RIGHT INTO PAUL KRUGER STREET, PROCEED STRAIGHT INTO MANSFIELD ROAD OR PAULKRUGER STREET, PROCEED STRAIGHT INTO DF MALAN ROAD, TURN LEFT INTO R566, PROCEED STRAIGHT AND TURN LEFT INTO R80, PROCEED STRAIGHT INTO COMMISINER STREET, OFFLOAD, TURN RIGHT INTO BUITERKANT STREET, OFFLOAD, PROCEED AND TURN LEFT INTO RIETGAT MAIN TAXI RANK.

7.1.1.2 RIET-GAT TAXI RANK (MABOPANE) (Origin), PRETORIA BLOED STREET RETAIL PARK MAIN TAXI RANK (Destination) - GPTSH(SOLLDTA)3507.A3(1001KJ1001MX00056719)ALTERNATIVE:

FROM RIETGAT MAIN TAXI RANK, LOAD, TURN RIGHT INTO BUITEKANT STREET, PROCEED AND TURN LEFT INTO RUTH FIRST ROAD, PROCEED TO BLOCK UU, WW, LKK, LOAD, PROCEED AND TURN LEFT INTO M20, LOAD, TURN RIGHT INTO BLOCK XX, LOAD, TURN RIGHT INTO THAPELO KHUNGWANA FUNERAL PARLOUR, LOAD, TURN RIGHT WITHIN BLOCK XX AND PROCEED TO WHITE HOUSE, LOAD, PROCEED TO BIG TIME CELL C, LOAD, TURN RIGHT INTO LETLAPENG PASSAGE, LOAD, TURN LEFT NEXT TO MASHIPISANE SHOP, LOAD, TURN RIGHT INTO UMPHOKO STREET, LAOD, TURN RIGHT INTO UMPHAFA STREET, LAOD, TURN LEFT INTO RETHUSASECHABA TUCK SHOP, LOAD, PROCEED TO THANDABANTU TUCK SHOP, LOAD, TURN AT PAULINE TACK SHOP, LOAD, TURN RIGHT INTO M20, TURN LEFT INTO R80, PROCEED AND TURN RIGHT INTO DF MALAN ROAD, TURN LEFT INTO BOOM STREET, OFFLOAD, TURN RIGHT INTO PRINSLOO STREET, OFFLOAD, TURN RIGHT INTO BLOED STREET, OFFLOAD, PROCEED AND TURN RIGHT INTO BLOED STREET MAIN TAXI RANK. OFFLOAD AND LOAD.

RETURN:

FROM BLOED STREET MAIN TAXI RANK, LOAD, TURN RIGHT INTO BLOED STREET, TURN RIGHT INTO DF MALAN ROAD, TURN LEFT INTO R80, PROCEED AND TURN LEFT INTO M20 (HEBRON ROAD), TURN LEFT INTO BLOCK XX, OFFLOAD, TURN RIGHT INTO THAPELO KHUNGWANA FUNERAL PARLOUR, OFFLOAD, TURN RIGHT AND PROCEED STRAIGHT TO WHITE HOUSE, OFFLOAD, PROCEED TO BIG TIME CELL C, OFFLOAD, TURN RIGHT AND TURN LEFT INTO LETLAPENG, OFFLOAD, TURN LEFT NEXT TO MASHIPISANE SHOP, OFFLOAD, TURN RIGHT INTO UMPHOKO STREET, OFFLOAD, TURN RIGHT INTO UMPHAFA STREET, OFFLOAD, TURN LEFT AND RIGHT INTO RETHUSASECHABA TUCK SHOP, OFFLOAD, PROCEED TO THANDABANTU TUCK SHOP OFFLOAD, MAKE A U-TURN TURN AT PAULINE TACK SHOP, TURN LEFT INTO M20, PROCEED AND TURN RIGHT INTO BLCKS UU AND WW, PROCEED STRAIGHT INTO BUITEKANT STREET, PROCEED AND CROSS COMMISSIONER STREET, PROCEED AND TURN LEFT INTO RETGAT MAIN TAXI RANK. OFFLOAD AND LOAD.

7.1.1.2 SOSHANGUVE RIETGAT MAIN TAXI RANK (Origin), SOSHANGUVE BLOCK NN (Destination) -GPTSH(SOLLDTA)3508(1001OK10020200056720)FROM SOSHANGUVE RIETGAT MAIN TAXI RANK, LOAD, TURN LEFT INTO BUITEKANT STREET, PROCEED AND TURN LEFT INTO MASHAMAITE ROAD, TURN RIGHT INTO BUS DEPOT ROAD, TURN LEFT INTO BLOCK NN, DROP OFF AND LOAD,

RETURN

FROM SOSHANGUVE BLOCK NN, LOAD, TURN RIGHT INTO LUCAS MANGOPE HIGH-WAY, DROP OFF AND LOAD, TURN RIGHT INTO BUITEKANT STREET, TURN RIGHT INTO SOSHANGUVE RIETGAT MAIN TAXI RANK.

7.1.1.2 SOSHANGUVE RIETGAT MAIN TAXI RANK (Origin), SOSHANGUVE APLA SECTION (Destination) -

GPTSH(SOLLDTA)3509(1001OK10021000056721)FROM RIETGAT MAIN TAXI RANK, LOAD, TURN LEFT INTO BUITEKANT STREET, PROCEED STRAIGHT TO BLOCK IA AND FF, DROP OFF AND LOAD, PROCEED TO BLOCK LL AND GG, DROP OFF AND LOAD, PROCEED TO BLOCK JJ AND HH, DROP OFF AND LOAD, TURN LEFT INTO BLOCK JJ, PROCEED STRAIGHT UNTIL SOSHANGUVE APLA SECTION, DROP OFF AND LOAD,

RETURN BACK USING THE SAME ROUTE

7.1.1.2 RIET-GAT TAXI RANK (MABOPANE) (Origin), SOSHANGUVE BLOCK F, G AND H. (TRANSFER) (Destination) -GPTSH(SOLLDTA)3511(1001KJ10020W00056722)3511 FROM REITGAT MAIN TAXI RANK, LOAD, TURN RIGHT INTO BUITERKANT STREET, DROP OFF AND LOAD, TURN LEFT INTO GARDEN CENTER ROAD, OFFLOAD AND LOAD, PROCEED BETWEEN BLOCK AA AND F, OFFLOAD AND LOAD, TURN LEFT INTO TOTAL GARAGE ROAD, OFFLOAD AND LOAD, TURN RIGHT INTO HALALA ROAD, DROP OFF AND LOAD, PROCEED AND TURN RIGHT INTO COLLEGE ROAD, PROCEED UNTIL TRANSFER, OFFLOAD AND LOAD.

RETURN BACK THE SAME ROUTE

7.1.1.2 RIET-GAT TAXI RANK (MABOPANE) (Origin), SOSHANGUVE BLOCK F, G AND H. (TRANSFER) (Destination) -GPTSH(SOLLDTA)3512(1001KJ10020W00056726)FROM SOSHANGUVE REITGAT MAIN TAXI RANK, LOAD, PROCEED STRAIGHT INTO CARAVAN ROAD, TURN LEFT INTO SOSHANGUVE BLOCK BB, PROCEED ACROSS FOURWAY STOP, PROCEED INTO BLOCK DD, OFFLOAD AND OFFLOAD, PROCEED AND MAKE A U-TURN AT CIRCLE, OFFLOAD AND LOAD.

RETURN USING SAME ROUTE:

3512.A1 ALTERNATIVE:A1

FROM SOSHANGUVE RIETGAT MAIN TAXI RANK, LOAD, PROCEED STRAIGHT INTO CARAVAN ROAD, OFFLOAD AND LOAD, TURN LEFT BETWEEN BLOCK BB AND DD, OFFLOAD AND LOAD, TURN RIGHT INTO BLOCK DD, OFFLOAD AND LOAD, PROCEED AND MAKE AU-TURN AT END OF ROAD CIRCLE, DROP OFF AND LOAD,

RETURN

FROM BLOCK DD END OF ROAD CIRCLE, PROCEED AND TURN RIGHT BETWEEN BLOCK DD AND BB, OFFLOAD AND LOAD, PROCEED AND TURN LEFT INTO MASHAMAITE GARAGE ROAD, OFFLOAD AND LOAD, PROCEED AND TURN LEFT INTO BUITERKANT STREET, PROCEED AND TURN RIGHT INTO RIETGAT MAIN TAXI RANK, OFFLOAD AND LOAD.

7.1.1.2 RIET-GAT TAXI RANK (MABOPANE) (Origin), SOSHANGUVE BLOCK P AND Y (Destination) -GPTSH(SOLLDTA)3513(1001KJ10021200056728)FROM SOSHANGUVE RETGAT MAIN TAXI RANK, LOAD, TURN LEFT INTO BUITEKANT STREET, PROCEED AND TURN RIGHT IN TO MASHAMAITE GARAGE ROAD, OFFLOAD AND LOAD, PROCEED AND TURN RIGHT INTO BLOCK SS, OFFLOAD AND LOAD, PROCEED STRAIGHT AND TURN LEFT INTO BLOCK P, OFFLOAD AND LOAD, PROCEED STRAIGHT INTO BLOCK Y, DROP OFF AND LOAD, TURN LEFT WITHIN BLOCK Y, OFFLOAD AND LOAD,

RETURN

FROM SOSHANGUVE BLOCK Y, LOAD, PROCEED INTO BLOCK P, TURN LEFT INTO MASHAMAITE ROAD, OFFLOAD AND LOAD, TURN LEFT INTO BUITERKANT STREET, OFFLOAD AND LOAD, PROCEED AND TURN RIGHT INTO RIETGAT MAIN TAXI RANK, DROP OFF AND LOAD.

7.1.1.3 RIET-GAT TAXI RANK (MABOPANE) (Origin), SOSHANGUVE BLOCK MM (Destination) -GPTSH(SOLLDTA)3514(1001KJ10021300056729)FROM SOSHANGUVE RETGAT MAIN TAXI RANK, LOAD, TURN LEFT INTO BUITEKANT STREET, PROCEED AND TURN RIGHT IN TO MASHAMAITE GARAGE ROAD, OFFLOAD AND LOAD, PROCEED AND TURN RIGHT INTO BLOCK SS, OFFLOAD AND LOAD, PROCEED STRAIGHT AND TURN LEFT INTO BLOCK P, OFFLOAD AND LOAD, PROCEED STRAIGHT INTO BLOCK Y, DROP OFF AND LOAD, TURN LEFT WITHIN BLOCK Y, OFFLOAD AND LOAD, PROCEED STRAIGHT AND TURN LEFT AT INTERSECTION, TURN LEFT INTO BLOCK MM, DROP OFF AND LOAD WITHIN BLOCK MM.

RETURN USING SAME ROUTE (OFFLOAD AND LOAD ALL THE WAY)

7.1.1.3 RIET-GAT TAXI RANK (MABOPANE) (Origin), SOSHANGUVE BLOCK KK, R, S, X AND P (Destination) -GPTSH(SOLLDTA)3515(1001KJ10021400056731)FROM RIETGAT MAIN TAXI RANK, LOAD, PROCEED AND TURN LEFT INTO BUITEKANT STREET, TURN RIGHT INTO MASHAMAITE ROAD, PROCEED TO BLOCK KK, OFFLOAD AND LOAD, TURN LEFT INTO BLOCK KK, TURN LEFT INTO SOUTPAN ROAD, PROCEED AND TURN RIGHT BETWEEEN BLOCK S AND R, OFFLOAD AND LOAD, PROCEED AND TURN RIGHT BETWEEEN BLOCK R AND X, OFFLOAD AND LOAD, PROCEED AND TURN RIGHT BETWEEEN BLOCK R AND LOAD, PROCEED AND CROSS SOUTPAN ROAD, PROCEED STRAIGHT INTO MASHAMAITE ROAD, TURN LEFT INTO BUITEKANT STREET, OFFLOAD AND LOAD, PROCEED AND TURN RIGHT INTO RIETGAT MAIN TAXI RANK. 7.1.1.3 RIET-GAT TAXI RANK (MABOPANE) (Origin), SOSHANGUVE BLOCK X (Destination) -GPTSH(SOLLDTA)3516(1001KJ10021500056733)FROM RIETGAT MAIN TAXI RANK, LOAD, TURN LEFT INTO BUITEKANT STREET, TURN RIGHT INTO MASHAMAITE ROAD, OFFLOAD AND LOAD, PROCEED TO BLOCK KK, OFFLAOD AND LOAD, PROCEED AND TURN LEFT INTO M35, PROCEED AND TURN RIGHT BETWEEN BLOCK S AND R, PROCEED STRAIGHT AND ENTER SOSHANGUVE BLOLCK X, PROCEED AND CIRCULATE WITHIN BLOCK X, OFFLOAD AND LOAD,

RETURN WITH THE SAME ROUTE BACK TO RIETGAT TAXI RANK, OFFLOADING AND LOAD ALL THE WAY.

7.1.1.3 RIET-GAT TAXI RANK (MABOPANE) (Origin), SOSHANGUVE BLOCK S AND W (Destination) -GPTSH(SOLLDTA)3517(1001KJ10021600056734)FROM RIETGAT MAIN TAXI RANK, LOAD, PROCEED AND TURN LEFT INTO BUITEKANT STREET, TURN RIGHT INTO MASHAMAITE ROAD, PROCEED TO KK, OFFLOAD AND LOAD, PROCEED AND TURN LEFT INTO SOUTPAN ROAD (M35), OFFLOAD AND LOAD, TURN RIGHT AND PROCEED BETWEEN BLOCK S AND R, OFFLOAD AND LOAD, TURN LEFT BETWEEN BLOCK S AND W, PROCEED AND TURN RIGHT INTO BLOCK W, OFFLOAD AND LOAD,

RETURN

FROM SOSHANGUVE BLOCK S AND W, LOAD, PROCEED AND TURN RIGHT BETWEEN S AND R, OFFLOAD AND LOAD, PROCEED AND TURN LEFT INTO SOUTPAN ROAD, OFFLOAD AND LOAD, TURN RIGHT INTO MASHAMAITE ROAD, OFFLOAD AND LOAD, TURN RIGHT INTO BUITEKANT ROAD, OFFLOAD AND LOAD, PROCEED AND TURN RIGHT INTO RIETGAT MAIN TAXI RANK, OFFLOAD AND LOAD

7.1.1.3 SOSHANGUVE RIETGAT MAIN TAXI RANK (Origin), SOSHANGUVE BLOCK F, G AND H. (TRANSFER) (Destination) -GPTSH(SOLLDTA)3501(1001OK10020W00056661)FROM RIETGAT MAIN TAXI RANK, LOAD, TURN RIGHT INTO BUITEKANT STREET, TURN LEFT INTO F WEST ROUTE, PROCEED STRAIGHT, TURN LEFT INTO OLD OFFICE ROAD, AT 3 WAY STOP TURN LEFT INTO TOTAL GARAGE ROAD BLOCK F, PROCEED STRAIGHT BETWEEN BLOCK F AND H, PROCEED STRAIGHT PASS FALALA UNTIL ENGEN GARAGE, BLOCK CC. RETURN BACK LOADING AND OFFLOADING, TURN LEFT INTO VILAKAZI ROAD, PROCEED STRAIGHT AND TURN RIGHT INTO COLLEGE ROAD PROCEED STRAIGHT UNTIL TRANSFER, DROP OFF AND LOAD ALONG THE ROUTE.

RETURN BACK THE SAME ROUTE TO RIETGAT MAIN TAXI RANK.

7.1.1.3 SOSHANGUVE RIETGAT MAIN TAXI RANK (Origin), SOSHANGUVE BLOCK F, G AND H. (TRANSFER) (Destination) - GPTSH(SOLLDTA)3501.A1(1001OK10020W00056663)ALTERNATIVE :A1

FROM RIETGAT MAIN TAXI RANK, LOAD, PROCEED STRAIGHT INTO CARAVAN ROAD, TURN RIGHT INTO BLOCK AA, DROP OFF AND LOAD, PROCEED INTO NYATHIKAZI ROAD. DROP OFF AND LOAD, PROCEED AND TURN LEFT INTO BUITEKANT STREET, DROP OFF AND LOAD, TURN LEFT INTO F WEST ROAD, DROP OFF AND LOAD, PROCEED STRAIGHT AND TURN LEFT INTO OLD OFFICE ROAD, AT 3 WAY STOP TURN LEFT INTO TOTAL GARAGE ROAD BLOCK F, PROCEED STRAIGHT BETWEEN BLOCK F AND H, PROCEED STRAIGHT PASS FALALA UNTIL ENGEN GARAGE, BLOCK CC. RETURN BACK LOADING AND OFFLOADING, TURN LEFT INTO VILAKAZI ROAD, PROCEED STRAIGHT AND TURN RIGHT INTO COLLEGE ROAD PROCEED STRAIGHT UNTIL TRANSFER, DROP OFF AND LOAD ALONG THE ROUTE.

7.1.1.3 RIET-GAT TAXI RANK (MABOPANE) (Origin), SOSHANGUVE BLOCK K, L AND M ENDING AT CIRCUIT OFFICE (Destination) - GPTSH(SOLLDTA)3501.A3(1001KJ10020X00056672)ALTERNATIVE:3 FROM RIETGAT MAIN TAXI RANK, LOAD, TURN RIGHT INTO BUITERKANT STREET, PROCEED AND TURN RIGHT INTO BLOCK K, DROP OFF AND LOAD, PROCEED STRAIGHT INTO BLOCK M, DROP OFF AND LOAD, PROCEED UNTIL SOSHANGUVE TSHWANE UNIVERSITY OF TECHNOLOGY, DROP OFF AND LOAD, TURN RIGHT INTO T.U.T ROAD, PROCEED UNTIL CIRCUIT OFFICE, DROP OFF AND LOAD.

RETURN:

FROM CIRUIT OFFICE, LOAD, PROCEED STRAIGHT UNTIL T.U.T MAIN GATE, DROP OFF AND LOAD, PROCEED AND TURN RIGHT INTO PHILLIP ROAD, TURN RIGHT INTO BLOCK V V, PROCEED WITHIN BLOCK V V, TURN RIGHT INTO PHILLIP ROAD, PROCEED UNTIL TRANSFER ROAD, DROP OFF AND LOAD, PROCEED STRAIGHT AND RETURN BACK TO RIERGAT MAIN TAXI RANK.

7.1.1.3 RIET-GAT TAXI RANK (MABOPANE) (Origin), SOSHANGUVE BLOCK K, L AND M ENDING AT CIRCUIT OFFICE (Destination) - GPTSH(SOLLDTA)3501.A4(1001KJ10020X00056674)ALTERNATIVE:A4 FROM RIETGAT MAIN TAXI RANK, LOAD, TURN RIGHT INTO BUITERKANT STREET, PROCEED AND TURN RIGHT UNTIL BLOCK K (POWER STATION) PROCEED WITHIN BLOCK K, PROCEED AND PASS MASHIGO FUNERAL UNDERTAKER, PROCEED TURN RIGHT AT KALALA SHOPPING CENTRE (HILTOP), PROCEED STRAIGHT UNTIL T.JUNCTION AND TURN LEFT INTO T.U.T ROAD, TURN RIGHT AND PROCEED TOWARDS T.U.T MAIN GATE, PROCEED AND TURN LEFT INTO PHILLIP ROAD, DROP OFF AND LOAD, TURN RIGHT INTO BLOCK V V,

PROCEED WITHIN BLOCK V V, TURN RIGHT INTO PHILLIP ROAD, PROCEED UNTIL TRANSFER ROAD, DROP OFF AND LOAD,

PROCEED STRAIGHT AND RETURN BACK TO RIERGAT MAIN TAXI RANK.

7.1.1.3 RIET-GAT TAXI RANK (MABOPANE) (Origin), ROSSLYN MAIN TAXI RANK (Destination) -GPTSH(SOLLDTA)3502(1001KJ1001Q600056680)NO INFORMATION ON ARTA FORM FROM REITGAT MAIN TAXI RANK, LOAD, TURN RIGHT INTO BUITERKANT STREET, PROCEED AND PASS COMMISIONER STREET, TURN RIGHT INTO RUTH FIRST STREET, TURN LEFT INTO M17, TURN LEFT INTO M20 (HEBRON ROAD), PROCEED AND TURN RIGHT INTO M20 (ROSSLYN ROAD), TURN RIGHT INTO KITSHOFF STREET, DROP OFF ONLY, TURN LEFT INTO PIET RAUTERNBACH STREET, DROP OFF ONLY, TURN LEFT INTO R566, DROP OFF, TURN RIGHT INTO HARDIE MULLER STREET, DROP OFF, PROCEED AND TURN RIGHT INTO FRANCE DU TOIT STREET, DROP OFF, PROCEED UNTIL BMW FACTORY, DROP OFF, TURN RIGHT INTO COR DELFOS STREET, DROP OFF, TURN RIGHT INTO HENDRIC VAN ECK STREET, DROP OFF, PROCEED AND TURN RIGHT INTO ERNEST OPPENHEIMER STREET, DROP OFF, PROCEED AND TURN RIGHT INTO PIET PRETORIUS STREET, PROCEED AND TURN RIGHT INTO M20 (ROSSLYN ROAD), PROCEED AND TURN RIGHT INTO PIET PRETORIUS STREET, PROCEED AND TURN RIGHT INTO M20 (ROSSLYN ROAD), PROCEED AND TURN RIGHT INTO PIET PRETORIUS STREET, PROCEED AND TURN RIGHT INTO ROSSLYN MAIN TAXI RANK, DROP OFF AND LOAD. RETURN FROM ROSSLYN MAIN TAXI RANK, TURN LEFT INTO PIET PRETORIUS STREET, TURN LEFT INTO M20

ROSSLYN MAIN TAXI RANK, TURN LEFT INTO PIET PRETORIUS STREET, TURN LEFT INTO M20 ROSSLYN ROAD, PROCEED AND TURN LEFT M20 (HEBRON ROAD), TURN RIGHT INTO M17, PROCEED AND TURN RIGHT INTO RUTH FIRST ROAD, TURN LEFT INTO BUITEKANT STREET, PROCEED STRAIGHT TO RIETGAT MAIN TAXI RANK DROP OFF AND LOAD.

7.1.1.3 RIET-GAT TAXI RANK (MABOPANE) (Origin), AKASIA STATION MAIN TAXI RANK (Destination) -GPTSH(SOLLDTA)3503(1001KJ10020Y00056685)FROM RIETGAT MAIN TAXI RANK, LOAD, TURN RIGHT INTO BUITEKANT STREET, PROCEED AND PASS COMMISIONER STREET, TURN RIGHT INTO RUTH FIRST STREET, TURN LEFT INTO M17, TURN LEFT INTO M20 (HEBRON ROAD), PROCEED AND TURN RIGHT INTO M20 (ROSSLYN ROAD), TURN RIGHT INTO PIET PRETORIUS STREET, PROCEED AND TURN LEFT INTO DE-WAAL STREET, TURN RIGHT INTO DOREEN LAAN STREEET, PROCEED AND TURN LEFT INTO FRED OTTO STREET, PROCEED AND ENTER AKASIA STATION MAIN TAXI RANK, DROP OFF AND LOAD.

RETURN USING SAME ROUTE

7.1.1.4 RIET-GAT TAXI RANK (MABOPANE) (Origin), PRETORIA BLOED STREET RETAIL PARK MAIN TAXI RANK (Destination) - GPTSH(SOLLDTA)3505(1001KJ1001MX00056687)FROM RIETGAT MAIN TAXI RANK, LOAD, TURN RIGHT INTO BUITERKANT STREET, PROCEED AND TURN LEFT INTO COMMISIONER STREET, PROCEED STRAIGHT INTO R80, PROCEED STRAIGHT AND TURN RIGHT INTO DF MALAN ROAD, TURN LEFT INTO BOOM STREET, OFFLOAD, TURN RIGH INTO SCHURBAT STREET, DROP OFF ONLY, TURN LEFT INTO VERMEULEN STREET, DROP OFF, TURN LEFT INTO VAN DER- WALT STREET, DROP OFF ONLY, TURN RIGHT INTO BOOM STREET, DROP OFF, TURN RIGHT INTO PRINSLO STREET, TURN RIGHT INTO BLOED STREET, PROCEED AND TURN RIGHT INTO BLOED STREET RETAIL PARK MAIN TAXI RANK. DROP OFF AND LOAD.

RETURN :

FROM BLOED MAIN TAXI RANK, LOAD, TURN RIGHT INTO BLOED STREET, TURN RIGHT INTO DF MALAN ROAD, TURN LEFT INTO R80, PROCEED STRAIGHT INTO COMMISSIONER STREET, PROCEED AND TURN RIGHT INTO BUITERKANT STREET, PROCEED AND TURN LEFT IINTO RIETGAT MAIN TAXI RANK. DROP OFF.

7.1.1.4 RIET-GAT TAXI RANK (MABOPANE) (Origin), PRETORIA BLOED STREET RETAIL PARK MAIN TAXI RANK (Destination) - GPTSH(SOLLDTA)3505.A1(1001KJ1001MX00056690)A1 ALTERNATIVE:A1 FROM RIETGAT MAIN TAXI RANK, LOAD, TURN RIGHT INTO BUITERKANT STREET, PROCEED AND TURN LEFT INTO COMMISIONER STREET, PROCEED STRAIGHT INTO R80, PROCEED STRAIGHT AND TURN RIGHT INTO DF MALAN ROAD, TURN LEFT INTO BOOM STREET, OFFLOAD, TURN RIGHT INTO SCHUBARD STREET, OFFLOAD, TURN LEFT INTO VERMEULEN STREET, OFFLOAD, TURN LEFT INTO DU TOIT STREET, OFFLOAD, PROCEED AND TURN LEFT INTO BLOED STREET, OFFLOAD, PROCEED AND TURN RIGHT INTO BLOED STREET RETAIL PARK MAIN TAXI RANK, DROP OFF AND LOAD.

RETURN :

FROM BLOED MAIN TAXI RANK, LOAD, TURN RIGHT INTO BLOED STREET, TURN RIGHT INTO DF MALAN ROAD, TURN LEFT INTO R80, PROCEED STRAIGHT INTO COMMISSIONER STREET, PROCEED AND TURN RIGHT INTO BUITERKANT STREET, PROCEED AND TURN LEFT IINTO RIETGAT MAIN TAXI RANK. DROP OFF.

7.1.1.4 RIET-GAT TAXI RANK (MABOPANE) (Origin), WONDERPARK SHOPPING COMPLEX TAXI RANK (Destination) -GPTSH(SOLLDTA)3504(1001KJ1001UM00056697)FROM RIETGAT MAIN TAXI RANK, LOAD, TURN RIGHT INTO BUITEKANT STREET, PROCEED AND PASS COMMISIONER STREET, TURN RIGHT INTO RUTH FIRST STREET, TURN LEFT INTO M17, TURN LEFT INTO M20 (HEBRON ROAD), PROCEED AND TURN RIGHT INTO M20

(ROSSLYN ROAD), TURN RIGHT INTO PIET PRETORIUS STREET, PROCEED AND TURN LEFT INTO DE-WAAL STREET, TURN RIGHT INTO DOREEN LAAN STREEET, TURN LEFT INTO FIRST AVENUE, TURN RIGHT INTO REGINALD LAAN STREET, TURN LEFT INTO DALE LAAN, DROP OFF AND LOAD, PROCEED TO AKASIA MUNICIPALITY OFFICES, OFFLOAD AND LOAD, TURN RIGHT INTO HENDRICK STREET, TURN LEFT INTO WONDERPARK SHOPPING COMPLEX, OFFLOAD AND LOAD.

RETURN BACK USING THE SAME ROUTE.

7.1.1.4 RIET-GAT TAXI RANK (MABOPANE) (Origin), PRETORIA BLOED STREET RETAIL PARK MAIN TAXI RANK (Destination) - GPTSH(SOLLDTA)3505.A4(1001KJ1001MX00056702)ALTERNATIVE:A4 FROM RIETGAT MAIN TAXI RANK, LOAD, TURN RIGHT INTO BUITERKANT STREET, PROCEED AND TURN LEFT INTO COMMISIONER STREET, PROCEED STRAIGHT INTO R80, PROCEED AND TURN RIGHT INTO DF MALAN ROAD, TURN LEFT INTO BOOM STREET, OFFLOAD, PROCEED AND TURN RIGHT INTO PAUL KRUGER, OFFOAD, TURNLEFT INTO VERMEULIN STREET, OFFLOAD, TURN LEFT INTO VANDER WALT STREET, OFFLOAD, TURN RIGHT INTO BOOM STREET, OFFLOAD, TURN RIGHT INTO PRINSLO STREET, PROCEED AND TURN RIGHT INTO BLOED STREET RATEIL PARK MAIN TAXI RANK.

RETURN:

FROM BLOED MAIN TAXI RANK, LOAD, TURN RIGHT INTO BLOED STREET, TURN RIGHT INTO DF MALAN ROAD, TURN LEFT INTO R80, PROCEED STRAIGHT INTO COMMISSIONER STREET, PROCEED AND TURN RIGHT INTO BUITERKANT STREET, PROCEED AND TURN LEFT IINTO RIETGAT MAIN TAXI RANK. DROP OFF.

7.1.1.4 RIET-GAT TAXI RANK (MABOPANE) (Origin), PRETORIA BLOED STREET RETAIL PARK MAIN TAXI RANK (Destination) - GPTSH(SOLLDTA)3505.A5(1001KJ1001MX00056709)ALTERNATIVE :A5 FROM RIETGAT MAIN TAXI RANK, LOAD, TURN RIGHT INTO BUITERKANT STREET, PROCEED AND TURN LEFT INTO COMMISIONER STREET, PROCEED STRAIGHT INTO R80, PROCEED AND OFF-RAMP LEFT INTO BREMMER STREET, OFFLOAD, PROCEED AND TURN LEFT INTO MOOT STREET, OFFLOAD, TURN RIGHT INTO DF MALAN ROAD, OFFLOAD, PROCEED AND TURN LEFT INTO BOOM STREET, OFFLOAD, PROCEED AND TURN RIGHT INTO PRINSLO STREET, OFFLOAD, TURN RIGHT INTO BLOED STREET, PROCEED AND TURN RIGHT INTO BLOED STREET MAIN TAXI RANK.

RETURN:

FROM BLOED MAIN TAXI RANK, LOAD, TURN RIGHT INTO BLOED STREET, TURN RIGHT INTO DF MALAN ROAD, TURN LEFT INTO R80, PROCEED STRAIGHT INTO COMMISSIONER STREET, PROCEED AND TURN RIGHT INTO BUITERKANT STREET, PROCEED AND TURN LEFT IINTO RIETGAT MAIN TAXI RANK. DROP OFF.

7.1.1.4 RIET-GAT TAXI RANK (MABOPANE) (Origin), SOSHANGUVE BLOCK HH (Destination) -GPTSH(SOLLDTA)3510(1001KJ10021100056710)FROM RIETGAT MAIN TAXI RANK, LOAD, TURN LEFT INTO BUITEKANT STREET, PROCEED TO BLOCK IA TO FF, DROP OFF AND LOAD, PROCEED TO BLOCK LL AND GG, OFFLOAD AND LOAD, PROCEED TO BLOCK JJ AND HH, DROP OFF AND LOAD, TURN RIGHT INTO BLOCK HH, DROP OFF AND LOAD,

RETURN:

FROM SOSHANGUVE BLOCK HH, LOAD, PROCEED AND TURN LEFT INTO LERATO BOTTLE STORE ROAD, OFFLOAD AND LOAD, TURN LEFT INTO BUITEKANT STREET, LOAD AND OFFLOAD, PROCEED AND TURN RIGHT INTO RIETGAT MAIN TAXI RANK.

7.1.1.4 SOSHANGUVE RIETGAT MAIN TAXI RANK (Origin), SOSHANGUVE BLOCK F, G AND H. (TRANSFER) (Destination) -GPTSH(SOLLDTA)3501.A2(1001OK10020W00056711)ALTERNATIVE : FROM REITGAT MAIN TAXI RANK, LOAD, TURN RIGHT INTO BUITEKANT STREET, TURN LEFT AT GARDEN CENTRE, PROCEED STRAIGHT AND TURN LEFT INTO TOTAL GARAGE ROAD, PROCEED AND TURN RIGHT INTO HALALA ROAD, TURN RIGHT INTO COLLEGE ROAD. PROCEED STRAIGHT UNTIL TRANSFER, DROP OFF AND LOAD ALONG THE ROUTE.

RETURN BACK THE SAME ROUTE TO RIETGAT MAIN TAXI RANK.

1) AOGPGP0127047 2) KAGISO JACOB MOHALE	
F	0004045070007	

8004245979087 New OL

4) not available

7.1.) Proposed List of Routes

3) 938 PIANE STREET, NELLMAPIUS, TSHWANE, 0122 MAMELODI AMALGAMATED TAXI ASSOCIATION 5) 1 x 15 (Seating) Gazette Number: GPGTSHW912 (18 Jul 2019)

⁶⁾

7.1.1.) Minibus taxi-type service

7.1.1.1. DENNEBOOM STATION MAIN TAXI RANK (Origin), PRETORIA BLOED STREET MAIN TAXI RANK (Destination) -GPTSHMATA1901(1001MY1001OL00052037)FROM DENNEBOOM/MAMELODI EAST TAXI RANK, LOAD, TURN LEFT INTO TSAMAYA ROAD,PROCEED TO WATLOO ROAD, TURN RIGHT INTO OLD PRETORIA ROAD, PROCEED INTO CHURCH STREET, PROCEED AND TURN LEFT INTO PRINSLOO STREET,TURN RIGHT INTO PRETORIUS STREET, TURN RIGHT INTO VANDER WALT STREET, PROCEED AND TURN RIGHT INTO BLOED STREET TAXI RANK, OFFLOAD AND LOAD. OFFLOAD AND LOAD ALL THE WAY.

RETURN ROUTE:

FROM BLOED STREET MAIN TAXI RANK, LOAD, TURN RIGHT INTO PRINSLOO STREET, PROCEED AND TURN LEFT INTO VERMELEUN STREET, PROCEED INTO CHURCH STREET, PROCEED TO OLD PRETORIA ROAD, PROCEED AND TURN LEFT INTO WATLOO ROAD, TURN INTO ZASM STREET, TURN INTO MASAKHANE ROAD, PROCEED AND ENTER DENNEBOOM/ MAMELODI EAST TAXI RANK, OFFLOAD AND LOAD ALL THE WAY.

7.1.1.2. DENNEBOOM\MAMELODI MAIN TAXI RANK (Origin), PRETORIA CBD (Destination) -

GPTSHMATA1901A1(1001MY1001OL00052038)ALTERNATIVE 1. FROM DENNEBOOM STATION MAIN TAXI RANK, PROCEED AND JOIN PRETORIUS STREET, COLBAYN, PROCEED AND TURN LEFT INTO HEMILTON ROAD, TURN RIGHT IN EASLYN STREET, PROCEED TO SUNNYSIDE, JOIN SKINNER STREET, TURN RIGHT VAN DER WALT STRET, PROCEED INTO BLOED STREET, PROCEED TO BLOED STREET MAIN TAXI RANK, OFFLOAD ONLY,

RETURN ROUTE:

FROM BLOED STREET MAIN TAXI RANK, TURN RIGHT INTO BOOM STREET, TURN RIGHT INTO PRINSLOO STREET, LOAD, PROCEED AND TURN LEFT INTO SCHOEMAN STREET, PROCEED STRAIGHT INTO N4 EAST, TURN LEFT INTO WATERMEYER STREET, PROCEED STRAIGHT INTO WATLOO ROAD, PROCEED AND TURN LEFT INTO ZASM STREET, PROCEED AND TURN RIGHT INTO MASAKHANE STREET, PROCEED AND ENTER DENNEBOOM STATION MAIN TAXI RANK. OFFLOAD AND LOAD.

7.1.1.3. DENNEBOOM STATION MAIN TAXI RANK (Origin), BOSMAN STATION TAXI RANK (Destination) -GPTSHMATA1902(1001MY1001K100052041)FROM DENNEBOOM STATION MAIN TAXI RANK, LOAD, PROCEED STRAIGHT INTO MASAKHANE ROAD, PROCEED STRAIGHT INTO WATLOO ROAD, PROCEED STRAIGHT INTO WATERMEYER ROAD, PROCEED AND TURN RIGHT INTO N4 WEST, PROCEED STRAIGHT INTO PRETORIUS STREET, PROCEED AND TURN LEFT INTO GORDON ROAD, LOAD AND OFFLOAD, PROCEED AND TURN RIGHT INTO DUNCAN STREET, OFFLOAD ONLY, PROCEED AND TURN RIGHT INTO LYNWOOD ROAD, LOAD AND OFFLOAD, PROCEED AND TURN RIGHT INTO PARK STREET, OFFLOAD, PROCEED AND PASS LOFTUS STADIUM, PROCEED AND TURN LEFT INTO ANDRIES STREET OFFLOAD PROCEED AND TURN RIGHT INTO BOSMAN STATION MAIN TAXI RANK, LOAD AND OFFLOAD.

RETURN USING SAME ROUTE:

7.1.1.4. DENNEBOOM/MAMELODI EAST TAXI RANK (Origin), MARABASTAD VIA GEZINA/SOUTPAN/CHAMBELIN (Destination) - GPTSHMATA1903(1001MY1001IF00052042)(A) FROM DENNEBOOM TAXI RANK, LOAD, TURN LEFT INTO TSAMAYA ROAD, PROCEED TO STORMVEOL ROAD, PROCEED TO MICHAEL BRINK STREET, TURN LEFT INTO D.F. MALAN, TURN RIGHT INTO H.F VERWOED DRIVE, PROCEED AND TURN RIGHT INTO DR SALVAGE ROAD, PROCEED TURN LEFT INTO BLOED STREET, PROCEED TURN RIGHT INTO JERUSALEM STREET, PROCEED AND ENTER JERUSALEM TAXI RANK, OFFLOAD AND LOAD ALL THE WAY.

RETURN ROUTE:

FROM JERUSALEM TAXI RANK, LOAD, PROCEED TO BOOM STREET, PROCEED AND TURN LEFT INTO DR SALVAGE STREET, PROCEED AND TURN LEFT INTO VOORTREKKER ROAD, PROCEED TURN RIGHT INTO FREDERIKA STREET, PROCEED AND STURN RIGHT INTO FRATES STREET, PROCED AND TURN LEFT INTO MICHAEL BRIK, PROCEED TO STORMVOEL ROAD, PROCEED AND TURN RIGHT INTO MASAKHANE ROAD, PROCEED AND TURN RIGHT INTO ZASM STREET, TURN RIGHT INTO MASAKHANE STREET, PROCEED AND ENTER DENNEBOOM TAXI RANK, OFFLOAD AND LOAD ALL THE WAY.

7.1.1.5. DENNEBOOM/MAMELODI EAST TAXI RANK (Origin), MARABASTAD VIA GEZINA/SOUTPAN/CHAMBELIN (Destination) - GPTSHMATA1903A1(1001MY1001IF00052044)FROM DENNEBOOM TAXI RANK, LOAD, TURN LEFT INTO TSAMAYA ROAD, PROCEED TO STORMVOEL, PROCEED AND TURN LEFT INTO SOUTPAN ROAD, PROCEED TO BLOED STREET, OFFLOAD ONLY, TURN RIGHT INTO JERUSALEM STREET, PROCEED AND ENTER JERUSALEM TAXI RANK, OFFLOAD AND LOAD ALL THE WAY.

RETURN ROUTE:

FROM JERUSALEM TAXI RANK, LOAD, TURN RIGHT INTO BOOM STREET, PROCEED TO DR SALVAGE, PROCEED TO SOUTPAN ROAD, PROCEED AND TURN LEFT INTO SOUTPAN, PROCEED INTO MICHAEL BRINK, PROCEED TO STORMVOEL, PROCEED TO MASAKHANE ROAD, PROCEED AND TURN RIGHT INTO ZASM STREET, TURN RIGHT INTO MASAKHANE STREET, PROCEED AND ENTER DENNEBOOM TAXI RANK, OFFLOAD

AND LOAD ALL THE WAY.

7.1.1.6. DENNEBOOM/MAMELODI EAST TAXI RANK (Origin), MARABASTAD VIA GEZINA/SOUTPAN/CHAMBELIN (Destination) - GPTSHMATA1903A2(1001MY1001IF00052045)FROM DENNEBOOM TAXI RANK, TURN RIGHT INTO TSAMAYA ROAD, PROCEED TO STORMVOEL ROAD,PROCEED TO MICHAEL BRINK, TURN LEFT INTO CHAMBERLIAN ROAD, PROCEED TURN RIGHT INTO SOUTPAN ROAD,PROCEED TO BLOED STREET, OFFLOAD ONLY, TURN RIGHT INTO JERUSALEM STREET, PROCEED AND ENTER JERUSALEM TAXI RANK, OFFLOAD AND LOAD ALL THE WAY.

RETURN ROUTE:

FROM JERUSALEM TAXI RANK, LOAD, TURN RIGHT INTO BOOM STREET, PROCEED TO DR SALVAGE, PROCEED TO SOUTPAN ROAD, PROCEED AND TURN LEFT INTO SOUTPAN, PROCEED TO STORMVOEL, PROCEED TO MASAKHANE ROAD, PROCEED AND TURN RIGHT INTO ZASM STREET, TURN RIGHT INTO MASAKHANE STREET, PROCEED AND ENTER DENNEBOOM TAXI RANK, OFFLOAD AND LOAD ALL THE WAY

7.1.1.7. DENNEBOOM/MAMELODI EAST TAXI RANK (Origin), MARABASTAD VIA GEZINA/SOUTPAN/CHAMBELIN (Destination) - GPTSHMATA1903A3(1001MY1001IF00052051)FROM MAMELODI EAST TAXI RANK, LOAD, TURN LEFT INTO TSAMAYA ROAD, TURN RIGHT INTO CROSS ROAD, PROCEED INTO LEDWABA STREET, PROCEED INTO SIBANDA STREET, TURN RIGHT INTO TSAMAYA ROAD, PASS DENNEBOOM TAXI RANK, PROCEED TO STORMVEOL ROAD, PROCEED TO MICHAEL BRINK STREET, TURN LEFT INTO D.F. MALAN, TURN RIGHT INTO H.F VERWOED DRIVE, PROCEED AND TURN RIGHT INTO DR SALVAGE ROAD, PROCEED TURN LEFT INTO BLOED STREET, PROCEED TURN RIGHT INTO JERUSALEM STREET, PROCEED AND ENTER JERUSALEM TAXI RANK, OFFLOAD AND LOAD ALL THE WAY.

RETURN ROUTE:

FROM JERUSALEM TAXI RANK, LOAD, PROCEED TO BOOM STREET, PROCEED AND TURN LEFT INTO DR SALVAGE STREET, PROCEED AND TURN LEFT INTO VOORTREKKER ROAD, PROCEED TURN RIGHT INTO FREDERIKA STREET, PROCEED AND TURN RIGHT INTO FRATES STREET, PROCEED AND TURN LEFT INTO MICHAEL BRINK, PROCEED TO STORMVOEL ROAD, PROCEED AND TURN RIGHT INTO MASAKHANE ROAD, PROCEED INTO TSAMAYA ROAD, TURN LEFT INTO SIBANDA STREET, TURN RIGHT INTO LEDWABA STREET, PROCEED INTO CROSS ROAD, PROCEED AND TURN LEFT INTO TSAMAYA ROAD, PROCEED AND ENTER MAMELODI EAST TAXI RANK, OFFLOAD AND ALL THE WAY.

7.1.1.8. DENNEBOOM/MAMELODI EAST TAXI RANK (Origin), MARABASTAD VIA GEZINA/SOUTPAN/CHAMBELIN (Destination) - GPTSHMATA1903A4(1001MY1001IF00052052)FROM MAMELODI EAST TAXI RANK, LOAD, TURN LEFT INTO TSAMAYA ROAD, TURN RIGHT INTO CROSS ROAD, PROCEED INTO LEDWABA STREET, PROCEED INTO SIBANDA STREET, TURN RIGHT INTO TSAMAYA ROAD, PASS DENNEBOOM TAXI RANK, PROCEED TO STORMVEOL ROAD, TURN LEFT INTO SOUTPAN ROAD, PROCEED TO DR SALVAGE ROAD, PROCEED STRAIGHT INTO BLOED STREET, OFFLOAD AND LOAD, PROCEED AND TURN RIGHT INTO JERUSALEM STREET, PROCEED AND ENTER MARABASTAD MAIN TAXI RANK, OFFLOAD AND LOAD.

RETURN USING SAME ROUTE

7.1.1.9. NELLMAPIUS TAXI RANK (Origin), MARABASTAD\JERUSELEM TAXI RANK (Destination) -GPTSHMATA1904(1000PO1001IF00052069)FROM NELLMAPIUS TOWNSHIP MAIN TAXI RANK, LOAD, PROCEED TO ALWYN STREET, TURN RIGHT INTO OLD PRETORIA STREET,TURN RIGHT INTO HANS STRYDOM, TURN RIGHT INTO N4 WEST, PROCEED TO PRETORIUS STREET, PROCEED AND TURN RIGHT INTO BOSMAN STREET,PROCEED TURN LEFT INTO BLOEDSTREET, PROCEED TURN RIGHT INTO JERUSALEM STREET, PROCEED AND ENTER JERUSALEM TAXI RANK, OFFLOAD AND LOAD.

RETURN ROUTE: FROM JERUSALEM TAXI RANK, LOAD, PROCEED TO BOOM STREET, PROCEED AND TURN RIGHTY INTO ANDRIES STREET, PROCEED AND TUR NLEFT INTO SCHOEMAN STREET, PROCEED TO N2 EAST, PROCEED, TURN HANS STRYDOM STREET, PROCEED AN D TURN LEFT INTO OLD PRETORIA ROAD, PROCEED AND TURN ALWYN STREET, PROCEED AND ENTER NELLMAPIUS TOWN, OFFLAOD AND LOAD ALL THE WAY.

7.1.1.1 NELLMAPIUS MAIN TAXI RANK (Origin), PRINSLOO TEMPORARY ALLOCATED TAXI RANK (Destination) -GPTSHMATA1905(1000PN1000LT00052070)FROM NELLMAPIUS MAIN TAXI RANK, LOAD, PROCEED TO ALWYN STREET, TURN RIGHT INTO OLD PRETORIA ROAD, PROCEED TO CHURCH STREET, PROCEED AND TUR NLEFT IJNTO PRINSLOO STREET, TURN RIGHT INTO PRETORIA STREET, PROCEED AND TURN RIGHT INTO VANDERWALT STREET, PROCEED TO BLOED TAXI RANK, OFFLOAD, PROCEED AND TURN RIGHT INTO BOOM STREET, PROCEED INTO PRINSLOO STREET, AND ENTER PRINSLOO STREET TEMPORARY RANK, OFFLOAD AND LOAD ALL THE WAY.

RETURN ROUTE:

FROM PRINSLOO STREET TEMPORARY TAXI RANK, LOAD, PROCEED AND TURN LEFT INTO CHURCH STREET, PROCEED TO OLD PRETORIA ROAD, PROCEED AND TURN LEFT INTO ALWYN STREET, AND ENTER NELLMAPIUS TAXI RANK, OFFLOAD AND LOAD ALL THE WAY.

7.1.1.1 NELLMAPIUS MAIN TAXI RANK (Origin), BOSMAN STATION TAXI RANK (Destination) -

GPTSHMATA1906(1000PN10012)00052071)FROM NELLMAPIUS TAXI RANK, LOAD, PROCEED TO ALWYN STREET, TURN LEFT INTO LESEDI STREET, PROCEED TO OLD PRETORIA ROAD, TURN LEFT INTO SIMON VERMOTEN, PROCEED AND TURN RIGHT INTO N4, PROCEED TO PRETORIUS STREET, TURN LEFT INTO PAUL KRUGER STREET,TURN RIGHT INTO SCHIDING STREET,PROCEED TO BOSMAN STATION, OFFLOAD,

RETURN BY TURNING RIGHT INTO JACOB MAREE STREET, TURN RIGHT INTO SCHOEMAN STREET, BACK INTO N4 EAST, PROCEED TURN LEFT INTO SIMON VERMOTEN, PROCEED AND TURN RIGHT INTO OLD PRETORIA ROAD, PROCEED AND ENTER NELLMAPIUS TAXI RANK, OFFLOAD AND LOAD ALL THE WAY.

7.1.1.1 NELLMAPIUS MAIN TAXI RANK (Origin), PRETORIA BLOED STREET MAIN TAXI RANK (Destination) -GPTSHMATA1907(1000PN10010L00052072)FROM NELLMIPIUS TAXI RANK, LOAD, PROCEED INTO ALWYN STREET, TURN RIGHT INTO OLD PRETORIA ROAD, PROCEED AND TURN LEFT INTO WATERMEYER ROAD, PROCEED AND TURN RIGHT INTO N4 WEST, PROCEED TO PRETORIA STREET, PROCEED AND TURN RIGHT INTO BEATRICE STREET, PROCEEDAND TURN LEFT INTO DR SALVAGE ROAD, PROCEED TO BLOED STREET, OFFLOAD AND LOAD ALL THE WAY.

RETURN ROUTE:

FROM BLOED STREET, LOAD, TURN RIGHT INTO BOOM STREET, PROCEED AND TURN RIGHT INTO PRINSLOO STREET, PROCEED AND TURN RIGHT INOT PRINSLOO STREET, PROCEED AND TURN LEFT INTO WATERMEYER ROAD, PROCEED AND TURN RIGHT INTO PRETORIA ROAD, PROCEED AND TURN LEFT INTO ALWYN STREET, PROCEED AND ENTER NELLMAPIUS TAXI RANK, OFFLOAD AND LOAD ALL THE WAY.

7.1.1.1 NELLMAPIUS MAIN TAXI RANK (Origin), PRETORIA BLOED STREET MAIN TAXI RANK (Destination) -GPTSHMATA1907A1(1000PN10010L00052073)FROM NELLMIPIUS TAXI RANK, LOAD, PROCEED ALWYN STREET, TURN RIGHT INTO OLD PRETORIA ROAD, PROCEED TRURN RIGHT INTO SILVERTON OAKLAND ROAD, PROCEED TO STORMVOEL ROAD, PROCEED TO MICHAEL BRINK ROAD, PROCEED AND TURN LEFT INTO H.F. VERWOED DRIVE, PROCEED AND TURN RIGHT INTO DOCTOR SAVAGE ROAD, PROCEDD TO BLOED STREET RANK OFFLOAD AND LOAD ALL THE WAY.

RETURN ROUTE:

FROM BLOED STREET TAXI RANK, TURN RIGHT INTO BOOM STREET, PROCEED TO DR SALVAGE ROAD, TURN LEFT INOT VOORTREKKER ROAD, PROCEED TURN RIGHT INTO FREDERIKA STREET, PROCEED AND TURN RIGHT INTO FRATES DRIVE, TURN LEFT INTO MICHAEL BRINK STREET, PROCEED TO STORMVOEL ROAD, PROCEED AND TURN RIGHT INTO SILVERTON AUCKLAND ROAD, PROCEED AND TURN RIGHT INTO PRETORIA ROAD, PROCEED AND TURN LEFT INTO ALWYN ROAD, PROCEED AND ENTER NELLMAPIUS TAXI RANK, OFFLOAD AND LOAD ALL THE WAY.

7.1.1.1 DENNEBOOM STATION MAIN TAXI RANK (Origin), BUFFERZONE/IKAGENG/PHOMOLONG/MAMELODI EXTENSION 6 TEMPORARY ALLOCATED TAXI RANK (Destination) -GPTSHMATA1908(1001MY1000GX00052074)FROM DENNEBOOM STATION MAIN TAXI RANK, LOAD, TURN RIGHT INTO TSAMAYA ROAD PROCEED INTO SERAPENG STREET, PASS MAMELODI DAY HOSPITAL PROCEED ,TURN LEFT INTO MOTIMALENYORA STREET, DROP OFF AND LOAD,PROCEED AND TURN RIGHT INTO POLOMETSI STREET, DROP OFF AND LOAD,TURN RIGHT INTO MOLOKOLOKO STREET DROP OFF AND LOAD ,PROCEED TURN RIGHT INTO HINTER LAND DRIVE,PROCEED AND PASS HANS STRYDOM ROAD, DROP OFF AND LOAD,PROCEED AND CHANGE INTO MOHWELERENG STREET PROCEED UP TO HANS STRYDOM ROAD DROP OFF AND LOAD.

RETURN BACK USING THE SAME ROUTES LOAD.

7.1.1.1 DENNEBOOM STATION MAIN TAXI RANK (Origin), SHELL GARAGE\PHOMOLONG\EXT 6 TEMPORARY ALLOCATED TAXI RANK (Destination) - GPTSHMATA1909(1001MY1000GX00052075)FROM DENNEBOOM STATION MAIN TAXI RANK, LOAD, TURN RIGHT INTO TSAMAYA ROAD PROCEED AND TURN RIGHT INTO HINTER LAND DRIVE PROCEED AND PASS HANS STRYDOM ROAD, DROP OFF AND LOAD,PROCEED AND CHANGE INTO MOHWELERENG STREET PROCEED UP TO HANS STRYDOM ROAD DROP OFF AND LOAD.

RETURN1:

FROM MAHWELERENG TURN LEFT INTO HANS STRYDOM ROAD, PROCEED TURN RIGHT INTO HINTER LAND DRIVE, PROCEED TURN LEFT INTO TSAMAYA ROAD PROCEED TURN LEFT INTO DENNEBOOM MAIN TAXI RANK, DROP OFF AND LOAD.

- 7.1.1.1 DENNEBOOM STATION MAIN TAXI RANK (Origin), LION BRIDGE\MOTIMALENYORA\EXT 4 TEMPORARY ALLOCATED TAXI RANK (Destination) - GPTSHMATA1910(1001MY1001MY00052076)FROM DENNEBOOM STATION MAIN TAXI RANK .TURN RIGHT INTO TSAMAYA ROAD PROCEED AND TURN RIGHT INTO PHIRI STREET PROCEED TURN LEFT INTO HINTER LAND DRIVE PROCEED AND TURN LEFT INTO BROADWAY DRIVE ,PROCEED AND JOIN PHATUDI STREET,PROCEED TURN LEFT INTO TSAMAYA ROAD ,PROCEED NAD TURN LEFT INTO THE DENNEBOOM MAIN TAXI RANK.DROP OFF AND LOAD.
- 7.1.1.1 DENNEBOOM STATION MAIN TAXI RANK (Origin), PHASE 5\RDP\LUSAKA\EXT1\EXT 5 TEMPORARY ALLOACTED TAXI RANK (Destination) - GPTSHMATA1911(1001MY1205RN00052079)FROM DENNEBOOM STATION MAIN TAXI RANK .TURN RIGHT INTO TSAMAYA ROAD PROCEED AND TURN RIGHT INTO SHILOBANE STREET DROP OFF AND LOAD,PROCEED TURN LEFT INTO HANS STRYDOM ROAD,PROCEED AND TURN RIGHT INTO HECTOR PIETERSON DRIVE DROP OFF AND LOAD.

RETURN BACK USING THE SAME ROUTES.

- 7.1.1.1 DENNEBOOM STATION MAIN TAXI RANK (Origin), MAHUBE\EXT10\EXT17 TEMPORARY ALLOCATED TAXI RANK (Destination) - GPTSHMATA1912(1001MY1000NP00052081)FROM DENNEBOOM STATION MAIN TAXI RANK .TURN RIGHT INTO TSAMAYA ROAD PROCEED AND TURN RIGHT INTO MALULEKE STREET, JOIN HANS STRYDOM,TURN LEFT IN TSAMAYA ROAD PROCEED AND TURN LEFT INTO DENNEBOOM STATION MAIN TAXI RANK.
- 7.1.1.1 DENNEBOOM STATION MAIN TAXI RANK (Origin), SANDS\MASEKO TEMPORARY ALLOCATED TAXI RANK (Destination) - GPTSHMATA1913(1001MY138EEQ00052086)FROM DENNEBOOM STATION MAIN TAXI RANK .TURN RIGHT INTO TSAMAYA ROAD PROCEED AND TURN LEFT INTO DR REBEIRO DRIVE, TURN RIGHT INTO SHABANGU STREET, AND PROCEED PASS MASEKO SHOPPING CENTRE, PROCEED AND JOIN TSOMO STREET, TURN LEFT INTO SIBANDA STREET, DROP OFF AND LOAD PROCEED TO WATERKLOOF STREET.THEN JOIN TSAMAYA ROAD, DROP OFF AND LOAD, THE PROCEED TO DENNEBOOM STATION MAIN TAXI RANK,

RETURN BACK USING THE SAME ROUTES.

7.1.1.2 DENNEBOOM STATION MAIN TAXI RANK (Origin), SANDS\KUBONE TEMPORARY ALLOCATED TAXI RANK (Destination) - GPTSHMATA1914(1001MY138AP600052094)FROM DENNEBOOM STATION MAIN TAXI RANK .TURN LEFT INTO TSAMAYA ROAD ,TURN RIGHT INTO MAKHUBELA STREET,DROP OFF AND LOAD ,JOIN KUBONE STREET,PROCEED INTO H.M PITJE STREET,TURN LEFT INTO TSOMO STREET DROP OFF AND LOAD,PROCEED TO BALEBOGENG CENTRE,DROP OFF AND LOAD.

RETURN BACK USING THE SAME ROUTES.

7.1.1.2 DENNEBOOM STATION MAIN TAXI RANK (Origin), NEW ROAD\B3 TEMPORARY ALLOCATED TAXI RANK (Destination) - GPTSHMATA1915(1001MY13743Y00052095)FROM DENNEBOOM STATION MAIN TAXI RANK LOAD, TURN LEFT INTO TSAMAYA ROAD ,TURN RIGHT INTO MAKHUBELA STREET, DROP OFF AND LOAD,TURN LEFT INTO SHABANGU STREET, DROP OFF AND LOAD, TURN RIGHT INTO SIBANDA STREET, DROP OFF AND LOAD, PROCEED AND TURN RIGHT INTO MASEHLE STREET, DROP OFF AND LOAD, TURN RIGHT INTO KUBONE STREET, DROP OFF AND LOAD,

RETURN

FROM KUBONE STREET, PROCEED INTO MAKHUBELA STREET, DROP OFF AND LOAD, PROCEED AND TURN LEFT INTO TSAMAYA ROAD, DROP OFF AND LOAD, TURN RIGHT INTO DENNEBOOM STATION MAIN TAXI RANK.DROP OFF AND LOAD.

7.1.1.2 DENNEBOOM/MAMELODI EAST TAXI RANK (Origin), WATERKLOOF VIA HYPERAMA (INFORMALTAXI RANK) (Destination) - GPTSHMATA1917(1001MY1205O400052097)FROM DENNEBOOM/MAMELODI EAST TAXI RANK LOAD, PROCEED INTO MASAKHANE ROAD, DROP OFF AND LOAD PROCEED AND JOIN WATLOO ROAD, DROP OFF AND LOAD, PROCEED AND JOIN WATER MEYER STREET, DROP OFF AND LOAD, TURN LEFT INTO GLENWOOD ROAD, DROP OFF AND LOAD PROCEED AND TURN RIGHT INTO INGERSOL ROAD DROP OFF AND LOAD, PROCEED AND JOIN LOIS AVENUE DROP OFF AND LOAD, PROCEED STRAIGHT AND TURN RIGHT INTO HYPERAMA SHOPPING CENTRE DROP OFF AND LOAD.

RETURN BACK THE SAME ROUTE TO DENNEBOOM/ MAMELODI EAST TAXI RANK DROP OFF AND LOAD.

7.1.1.2 DENNEBOOM/MAMELODI EAST TAXI RANK (Origin), WATERKLOOF VIA LYNWOOD ROAD (BROOKLYN SHOPPING CENTRE) (Destination) - GPTSHMATA1918(1001MY1205O400052098)FROM DENNEBOOM/MAMELODI EAST TAXI RANK LOAD, PROCEED INTO MASAKHANE ROAD, PROCEED AND JOIN WATLOO ROAD, PROCEED AND JOIN WATER MEYER ROAD DROP OFF AND LOAD, PROCEED AND JOIN LYNBURG STREET DROP OFF AND LOAD, PROCEED AND TURN LEFT INTO GLENWOOD ROAD DROP OFF AND LOAD, TURN RIGHT INTO LYNWOOD ROAD DROP OFF AND LOAD, PROCEED STRAIGHT AND TURN LEFT INTO DUNCAN ROAD DROP OFF AND LOAD, TURN LEFT INTO CROWN STREET DROP OFF AND LOAD, PROCEED AND TURN RIGHT INTO BROOKLYN SHOPPING CENTRE DROP OFF AND LOAD.

RETURN BACK THE SAME ROUTE, DROP OFF AND LOAD.

7.1.1.2 DENNEBOOM/MAMELODI EAST TAXI RANK (Origin), ERASMUS KLOOF TAXI RANK (Destination) -GPTSHMATA1919(1001MY10011Q00052099)FROM DENNEBOOM/MAMELODI EAST TAXI RANK LOAD, PROCEED INTO MASAKHANE ROAD, TURN LEFT INTO SIMON VER MOOTEN ROAD DROP OFF AND LOAD, PROCEED STRAIGHT AND TURN LEFT INTO LYNWOOD ROAD DROP OFF AND LOAD, TURN RIGHT INTO HANS STRYDOM ROAD DROP OFF AND LOAD, PROCEED AND TURN LEFT INTO DELFY STREET DROP OFF AND LOAD, PROCEED AND TURN RIGHT INTO RUBEN STEIN ROAD DROP OFF AND LOAD, PROCEED STRAIGHT INTO ERASMUS KLOOF TAXI RANK DROP OFF AND LOAD.

RETURN BACK THE SAME ROUTE, AND DROPPING OFF AND LOAD.

7.1.1.2 DENNEBOOM/MAMELODI EAST TAXI RANK (Origin), SILVERLAKE TEMORARY ALLOCATED TAXI RANK (Destination) - GPTSHMATA1920(1001MY1000MM00052112)FROM DENNEBOOM/MAMELODI EAST TAXI RANK LOAD, PROCEED AND JOIN MASAKHANE ROAD, PROCEED AND JOIN SIMON VER MOOTEN ROAD DROP OFF AND LOAD, PROCEED AND TURN LEFT INTO LYNWOOD ROAD DROP OFF AND LOAD, PROCEED AND PASS HANSDRIJDOM ROAD, PROCEED STRAIGHT INTO SILVERLAKE TEMPORARY ALLOCATED TAXI RANK DROP OFF AND LOAD.

RETURN

FROM SILVERLAKE TEMPORARY ALLOCATED TAXI RANK LOAD, PROCEED AND JOIN LYNWOOD ROAD, PROCEED STRAIGHT AND TURN RIGHT INTO SIMON VER MOOTEN ROAD DROP OFF AND LOAD, PROCEED AND JOIN ZASAM STREET DROP OFF AND LOAD, PROCEED AND TURN RIGHT INTO MASAKHANE ROAD, PROCEED INTO DENNEBOOM/MAMELODI EAST TAXI RANK.

7.1.1.2 DENNEBOOM/MAMELODI EAST TAXI RANK (Origin), SILVERLAKE TEMORARY ALLOCATED TAXI RANK (Destination) - GPTSHMATA1920A1(1001MY1000MM00052113)FROM DENNEBOOM/MAMELODI EAST TAXI RANK LOAD, PROCEED INTO MASAKHANE ROAD, PROCEED AND JOIN SIMON VER MOOTEN ROAD DROP OFF AND LOAD, PROCEED AND TURN LEFT INTO OLD PRETORIA ROAD DROP OFF AND LOAD, PROCEED AND TURN RIGHT INTO LIBERTAS ROAD DROP OFF AND LOAD, PROCEED AND TURN LEFT INTO STELLENBERG ROAD DROP OFF AND LOAD, PROCEED AND PASS HANSDRIJDOM ROAD, PROCEED INTO TRADE CENTRE DROP OFF AND LOAD.

RETURN BACK THE SAME ROUTE, DROP OFF AND LOAD.

7.1.1.2 DENNEBOOM/MAMELODI EAST TAXI RANK (Origin), CONSTANTIA PARK TEMPORARY ALLOCATED TAXI RANK (Destination) - GPTSHMATA1921(1001MY1205OE00052114)FROM DENNEBOOM/MAMELODI EAST TAXI RANK LOAD, PROCEED AND JOIN MASAKHANE ROAD, PROCEED AND JOIN SIMON VER MOOTEN ROAD DROP OFF AND LOAD, PROCEED AND TURN RIGHT INTO LYNWOOD ROAD DROP OFF AND LOAD, PROCEED AND TURN LEFT INTO GENERAL LOUIS BOTHA AVENUE DROP OFF AND LOAD, PROCEED STRAIGHT AND TURN LEFT INTO ATTER BURY ROAD DROP OFF AND LOAD, PROCEED TURN RIGHT INTO WINDSOR DRIVE DROP OFF AND LOAD, PROCEED AND TURN RIGHT INTO JAQUELINE STREET DROP OFF AND LOAD, PROCEED TURN LEFT INTO SERENE STREET DROP OFF AND LOAD, PROCEED AND TURN LEFT INTO SERENE STREET DROP OFF AND LOAD, PROCEED AND TURN LEFT INTO ISIE SMUTS STREET DROP OFF AND LOAD, PROCEED AND TURN LEFT INTO DUVERNOY STREET DROP OFF AND LOAD, PROCEED STRAIGHT INTO CONSTANTIA PARK TEMPORARY ALLOCATED TAXI RANK DROP OFF AND LOAD.

RETURN BACK THE SAME ROUTE, DROP OFF AND LOAD.

7.1.1.2 DENNEBOOM/MAMELODI EAST TAXI RANK (Origin), ELARDUSPARK VIA MORELETA PARK TEMPORARY ALLOCATED TAXI RANK (Destination) - GPTSHMATA1922(1001MY1205MT00052115)FROM DENNEBOOM/MAMELODI EAST TAXI RANK LOAD, PROCEED AND JOIN MASAKHANE ROAD, PROCEED AND JOIN WATLOO ROAD, PROCEED AND JOIN WATER MEYER STREET DROP OFF AND LOAD, PROCEED AND TURN RIGHT INTO CUSSONIA STREET DROP OFF AND LOAD, PROCEED AND TURN LEFT INTO MEIRING NAUDE STREET DROP OFF AND LOAD, PROCEED AND CROSS LYNWOOD ROAD, PROCEED STRAIGHT INTO N1 SOUTH, PROCEED STRIAGHT AND TURN LEFT INTO DELMAS OFF RAMP, TURN RIGHT INTO ELARDUS 68 PARK SHOPPING CENTRE DROP OFF AND LOAD.

RETURN BACK THE SAME ROUTE, DROP OFF AND LOAD.

7.1.1.2 DENNEBOOM/MAMELODI EAST TAXI RANK (Origin), WOODLOANDS/MORELETA EAST TEMPORARY ALLOCATED TAXI RANK (Destination) - GPTSHMATA1923(1001MY1205MW00052116)FROM DENNEBOOM/MAMELODI EAST TAXI RANK LOAD, PROCEED AND JOIN MASAKHANE ROAD, TURN LEFT INTO SIMON VER MOOTEN ROAD DROP OFF AND LOAD, PROCEED AND TURN LEFT INTO OLD PRETORIA ROAD DROP OFF AND LOAD, PROCEED AND TURN LEFT INTO OLD PRETORIA ROAD DROP OFF AND LOAD, PROCEED AND TURN LEFT INTO OLD PRETORIA ROAD DROP OFF AND LOAD, PROCEED TURN RIGHT INTO LIBERTAS ROAD DROP OFF AND LOAD, PROCEED TURN LEFT INTO STELLENBERG AVENUE DROP OFF AND LOAD, PROCEED AND TURN RIGHT INTO HANS STRYDOM ROAD DROP OFF AND LOAD, PROCEED AND TURN LEFT INTO OLYMPUS DRIVE DROP OFF AND LOAD, PROCEED AND JOIN DEVILLE BOIS MARVIL DRIVE DROP OFF AND LOAD, PROCEED AND PROCEED AND PROCEED AND SOULEVARD AND GOLF COURT DROP OFF AND LOAD, PROCEED STRAIGHT UPTO OLIVEWOOD CENTRE DROP OFF AND LOAD, PROCEED STRAIGHT UPTO ELARDUS PARK SHOPPING CENTRE DROP OFF AND LOAD.

RETURN BACK THE SAME ROUTE, DROP OFF AND LOAD.

7.1.1.3 DENNEBOOM/MAMELODI EAST TAXI RANK (Origin), ONBEKEND/WELBEKEND TEMPORARY ALLOCATED TAXI RANK (Destination) - GPTSHMATA1924(1001MY1205UD00052118)FROM DENNEBOOM/MAMELODI EAST TAXI RANK LOAD, PROCEED AND JOIN MASAKHANE ROAD, PROCEED AND JOIN SIMON VER MOOTEN ROAD DROP OFF AND LOAD, PROCEED AND TURN LEFT INTO LYWOOD ROAD DROP OFF AND LOAD, PROCEED AND TURN RIGHT INTO HANS STRYDOM ROAD DROP OFF AND LOAD, PROCEED AND TURN LEFT INTO GARSFONTEIN ROAD DROP OFF AND LOAD, PROCEED AND PASS PRETORIA EAST HOSPITAL DROP OFF AND LOAD, PASS WOODLANDS BOULEVARD, MOOIKLOOF, RIETFONTIEN, GROOTFONTEIN, TIERPOORT, PROCEED AND TURN LEFT INTO R25 TO BRONKHORSPRUIT, PROCEED AND TURN LEFT INTO M6(LYNWOOD ROAD) DROP OFF AND LOAD.

RETURN BACK THE SAME ROUTE, DROP OFF AND LOAD.

7.1.1.3 DENNEBOOM/MAMELODI EAST TAXI RANK (Origin), BROOKLYN TAXI RANK (Destination) -

GPTSHMATA1925(1001MY1000L300052119)FROM DENNEBOOM/MAMELODI EAST TAXI RANK LOAD, PROCEED AND JOIN MASAKHANE ROAD, PROCEED AND JOIN SIMON VER MOOTEN ROAD DROP OFF AND LOAD, PROCEED AND TURN RIGHT INTO N4, TO PRETORIA, PROCEED AND TURN LEFT INTO GORDON ROAD DROP OFF AND LOAD, PROCEED AND JOIN DUNCAN ROAD DROP OFF AND LOAD, PROCEED UPTO BROOKLYN SHOPPING CENTRE TAXI RANK DROP OFF AND LOAD.

RETURN ROUTE:

FROM BROOKLYN SHOPPING CENTRE TAXI RANK LOAD, PROCEED INTO DUNCAN STREET, PROCEED AND TURN RIGHT INTO LYNWOOD ROAD DROP OFF AND LOAD, PROCEED AND TURN LEFT INTO LYNBURN ROAD DROP OFF AND LOAD, PROCEED TURN RIGHT INTO WATER MEYER STREET DROP OFF AND LOAD, PROCEED AND JOIN WATLOO ROAD, TURN LEFT INTO ZASM ROAD, PROCEED STRAIGHT INTO DENNEBOOM/MAMELODI EAST TAXI RANK.

7.1.1.3 DENNEBOOM/MAMELODI EAST TAXI RANK (Origin), CENTURION TAXI RANK (Destination) -GPTSHMATA1926(1001MY1001KT00052120)FROM DENNEBOOM/MAMELODI EAST MAIN TAXI RANK, LOAD, PROCEED INTO MASAKHANE ROAD, PROCEED INTO WATLOO ROAD, PROCEED INTO WATERMEYER ROAD, PROCEED AND TURN RIGHT INTO N4 WEST, PROCEED ANDD TURN LEFT INTO N1 SOUTH, PROCEED AND OFFRAMP LEFT INTO JOHN VOSTER DRIVE, PROCEED AND TURN RIGHT INTO LENCHEN AVENUE, TURN LEFT INTO SOUTH STREET, TURN LEFT INTO CENTURION MAIN TAXI RANK, OFFLOAD AND LOAD.

RETURN TRIP.

FROM CENTURION MAIN TAXI RANK, LOAD, TURN RIGHT INTO SOUTH STREET, PROCEED AND TURN RIGHT INTO HEUEEL STREET, PROCEED AND TURN LEFT INTO JOHN VOSTER DRIVE, PROCEED AND TURN LEFT INTO N1 NORTH, PROCEED AND TURN LEFT INTO N4 EAST, PROCEED AND TURN LEFT INTO WATERMEYER ROAD, PROCEED AINTO WATLOO ROAD, TURN LEFT INTO ZASM STREET, PROCEED AND TURN RIGHT INTO MASAKHANE ROAD, PROCEED AND ENTER DENNEBOOM STATION MAIN TAXI RANK, OFFLOAD AND LOAD,

7.1.1.3 DENNEBOOM/MAMELODI EAST TAXI RANK (Origin), MIDRAND/ALEXANDRA/SANDTON CITY (Destination) -GPTSHMATA1927(1001MY1001KO10052121)FROM DENNEBOOM/MAMELODI EAST MAIN TAXI RANK, LOAD, PROCEED INTO MASAKHANE ROAD, PROCEED INTO WATLOO ROAD, PROCEED STRAIGHT INTO WATERMEYER ROAD, PROCEED AND TURN RIGHT INTO N4 WEST, PROCEED AND TURN LEFT N1 SOUTH, PROCEED AND PASS CENTURION, PROCEED TURN LEFT INTO OLD JOHANNESBURG ROAD, PROCEED AND TURN RIGHT INTO BRAKFONTEIN ROAD, PROCEED AND TURN LEFT INTO OLD JOHANNESBURG ROAD, PROCEED AND TURN RIGHT INTO R562 WEST, TURN LEFT INTO NOORDWYK LEYER ROAD, PLROCEED AND TURN LEFT INTO VODACOM BOULEVARD, OFFLOAD ONLY, TURN BACK INTO BOULEVARD ROAD, PROCEED AND TURN LEFT INTO NOORDWYK LEYER ROAD, PROCEED AND TURN LEFT INTO NEW ROAD AVENUE, PROCEED AND TURN RIGHT INTO OLD PRETORIA MAIN ROAD, PROCEED AND TURN LEFT INTO SUID STREET, PROCEED INTO MIDRAND TAXI RANK, OFFLOAD ONLY, TURN RIGHT INTO SUID STREET, TURN LEFT INTO OLD PRETORIA MAIN ROAD, PROCEED AND TURN RIGHT INTO ALLENDALE ROAD, TURN LEFT MI SOUTH, PROCEED AND OFFRAMP LEFT INTO WOODMEAD ROAD, PROCEED AND TURN LEFT INTO WOODMEAD DRIVE, PROCEED AND OFFRAMP LEFT INTO PRETORIA MAIN ROAD, PROCEED AND TURN LEFT INTO WOODMEAD DRIVE, PROCEED AND TURN RIGHT INTO PRETORIA MAIN ROAD, PROCEED AND TURN LEFT INTO WATT AVENUE, PROCEED AND TURN LEFT INTO THIRD AVENUE, PROCEED INTO ALEXANDER MAIN TAXI RANK, OFFLOAD ONLY, PROCEED AND TURN RIGHT INTO THIRD AVENUE, PROCEED AND TURN LEFT INTO OLD PRETORIA MAIN ROAD, PROCEED AND TURN RIGHT INTO M85 (ARTRIGHT DRIVE), PROCEED AND TURN LEFT INTO KATHERINE AVENUE, TURN RIGHT SANDTON CITY MAIN TAXI RANK, OFFLOAD AND LOAD.

RETURN BACK USING SAME ROUTE.

7.1.1.3 DENNEBOOM/MAMELODI EAST TAXI RANK (Origin), HAMMANSKRAAL/KOPANONG MAIN TAXI RANK (Destination) - GPTSHMATA1928(1001MY1001N100052122)FROM DENNEBOOM STATION MAIN TAXI RANK, LOAD, TURN LEFT INTO TSAMAYA ROAD, PROCEED STRAIGHT INTO STORMVOEL STREET, PROCEED AND TURN RIGHT INTO N1 NORTH, PROCEED TURN LEFT AT WALLMANSTHAL OFF RAMP, TURN RIGHT INTO R101 NORTH, PROCEED AND CROSS DOUGLAS ROAD, PROCEED AND TURN LEFT INTO HAMMANSKRAAL/KOPANONG MAIN TAXI RANK.

FROM HAMMANSKRAAL KOPANONG MAIN TAXI RANK, LOAD, TURN RIGHT INTO HERMAN STREET, TURN RIGHT INTO R101, TURN LEFT TOWARDS WALLMANSTHAL ROAD, PROCEED AND TURN RIGHT INTO N1 SOUTH, PROCEED AND TURN LEFT INTO STORMVOEL/MAMELODI OFF RAMP, PROCEED AND TURN LEFT STORMVOEL ROAD, PROCEED AND TURN RIGHT INTO MASAKHANE ROAD, TURN RIGHT INTO ZASM STREET, PROCEE INTO DENNEBOOM MAIN TAXI RANK. OFFLOAD AND LOAD

7.1.1.3 DENNEBOOM STATION MAIN TAXI RANK (Origin), EKANGALA TEMPORARY ALLOCATED TAXI RANK (Destination) - GPTSHMATA1929(1001MY1201D410052123)FROM DENNEBOOM STATION LOAD, TURN RIGHT INTO TSAMAYA ROAD, PROCEED AND TURN LEFT INTO BAVIAAN ROAD,PROCEED AND RIGHT INTO CULLINAN ROAD, PROCEED AND PASS CULLINAN SHOPPING CENTRE, PROCEED AND TURN LEFT INTO BRONKORSPRUIT ROAD, PROCEED AND TURN RIGHT INTO EKANGALA TAXI RANK, OFFLOAD AND LOAD.

RETURN SAME ROUTE

7.1.1.3 DENNEBOOM/MAMELODI EAST TAXI RANK (Origin), WONDERBOOM STATION/WONDERPARK/ROSSLYN (Destination) - GPTSHMATA1931(1001MY1000N800052124)FROM DENNEBOOM/MAMELODI EAST TAXI RANK LOAD, INTO TSAMAYA ROAD PROCEED AND JOIN STORMVOEL PROCEED TURN RIGHT INTO N1 TO PIETERSBURG PROCEED TURN LEFT INTO ZAMBESI DRIVE PROCEED PASS KOLONADE, SINOVILLE PROCEED AND TURN RIGHT INTO LAVENDER ROAD, TURN LEFT INTO ONDERSTEPOORT ROAD TURN LEFT INTO M1 TO PRETORIA PROCEED UPTO WONDERBOOM STATION DROP OFF AND LOAD, TURN RIGHT INTO RACHEL DE BEER STREET PROCEED PASS THERESA PARK DROP OFF, PROCEED ON RACHEL DE BEER, PROCEED AND JOIN BRITS ROAD, CROSS OVER (R80) MABOPANE HIGHWAY TURN RIGHT INTO HEINRICH AVENUE TURN RIGHT INTO WONDERPARK SHOPPING CENTRE DROP OFF AND LOAD, FROM WONDERPARK SHOPPING CENTRE TURN LEFT INTO HEINRICH AVENUE TURN LEFT INTO BRITS ROAD PROCEED AND TURN LEFT INTO R80 MABOPANE HIGHWAY PROCEED UNTIL AT ROSSLYN OFF RAMP TURN LEFT INTO BRITS ROAD PROCEED AND JOIN ROSSLYN ROAD INTO ROSSLYN SHOPPING CENTRE DROP OFF AND LOAD,

RETURN BACK SAME ROUTE TO WONDERBOOM STATION, TURN RIGHT INTO ONDERSTEPOORT ROAD PROCEED AND TURN RIGHT INTO LAVENDER ROAD PROCEED AND TURN LEFT INTO ZAMBESI ROAD PROCEED, PASS SINOVILLE, PASS KOLONADE PROCEED AND TURN RIGHT INTO N1 SOUTH PROCEED AND TURN LEFT INTO STORNVOEL / MAMELODI OFF RAMP PROCEED AND TURN LEFT STORMVOEL ROAD TURN RIGHT INTO MASAKHANE ROAD TURN RIGHT INTO ZASM STREET, TURN RIGHT INTO DENNEBOOM STATION DROP OFF.

7.1.1.3 DENNEBOOM/MAMELODI EAST TAXI RANK (Origin), WONDERBOOM STATION/WONDERPARK/ROSSLYN (Destination) - GPTSHMATA1931A1(1001MY1000N900052125)FROM DENNEBOOM/MAMELODI EAST TAXI RANK LOAD, INTO TSAMAYA ROAD PROCEED AND JOIN STORMVOEL PROCEED TURN RIGHT INTO N1 TO PIETERSBURG PROCEED TURN LEFT INTO ZAMBESI DRIVE PROCEED PASS KOLONADE, SINOVILLE PROCEED AND TURN RIGHT INTO LAVENDER ROAD, TURN LEFT INTO ONDERSTEPOORT, PROCEED AND PASS AKASIA, PROCEED AND JOIN BRITS ROAD PROCEED AND JOIN ROSSELYN ROAD, PROCEED STRAIGHT INTO ROSSLYN TAXI RANK DROP OFF AND LOAD.

RETURN BACK THE SAME ROUTE. DROP OFF AND LOAD.

7.1.1.3 DENNEBOOM/MAMELODI EAST TAXI RANK (Origin), TEMBISA OAKMOOR TAXI RANK (Destination) -GPTSHMATA1932(1001MY1001MK10052126)FROM DENNEBOOM/MAMELODI EAST TAXI RANK LOAD, PROCEED AND JOIN MASAKHANE ROAD, PROCEED AND JOIN WATLOO ROAD, PROCEED AND JOIN WATER MEYER ROAD, TURN RIGHT INTO N4 WEST, PROCEED AND TURN LEFT INTO N1 SOUTH, PROCEED TURN LEFT INTO JAN SMUTS OFF RAMP (R21) PROCEED AND TURN LEFT INTO OLIFANTSFONTEIN OFF RAMP, TURN RIGHT OLD KEMPTON PARK ROAD DROP OFF, PROCEED STRAIGHT AND TURN LEFT INTO OLD KEMPTON PARK DROP OFF ROAD, TURN RIGHT INTO TEMBISA SOUTH ROAD DROP OFF, PROCEED AND TURN LEFT INTO BRIAN MAZIBUKO STREET DROP OFF, PROCEED STRAIGHT INTO TEMBISA OAKMOOR TAXI RANK DROP OFF AND LOAD.

RETURN BACK THE SAME ROUTE.

7.1.1.3 DENNEBOOM/MAMELODI EAST TAXI RANK (Origin), TEMBISA OAKMOOR TAXI RANK (Destination) -GPTSHMATA1932A1(1001MY1001MK10052127)FROM DENNEBOOM/MAMELODI EAST TAXI RANK LOAD, PROCEED AND JOIN MASAKHANE ROAD, PROCEED AND JOIN WATLOO ROAD, PROCEED AND JOIN WATER MEYER ROAD, TURN RIGHT INTO N4 WEST, PROCEED AND TURN LEFT INTO N1 SOUTH, PROCEED TURN LEFT INTO BOTHA AVENUE, DROP OFF AT IRENE STATION, PROCEED AND JOIN IRENE ROAD, PROCEED STRAIGHT UNTIL AT OLIFANTS FONTEIN ROAD DROP OFF, PROCEED AND PASS TEMBISA HOSPITAL DROP OFF, PROCEED AND JOIN BRIAN MAZIBUKO STREET, PROCEED STRAIGHT INTO TEMBISA OAKMOOR TAXI RANK DROP OFF AND LOAD.

RETURN BACK THE SAME ROUTE.

7.1.1.4 DENNEBOOM STATION MAIN TAXI RANK (Origin), NELLMAPIUS\EXT1,2,3,4 (Destination) -GPTSHMATA1916(1001MY1001PO00052312)FROM DENNEBOOM STATION MAIN TAXI RANK .TURN LEFT INTO MASAKHANE ROAD,JOIN SIMON VERMOOTEN ROAD,DROP OFF AND LOAD,TURN LEFT INTO PRETORIA ROAD,TURN LEFT INTO LOV DRIVE AVENUE INTO NELLMAPIUS. DROP OFF AND LOAD.

RETURN BACK THE SAME ROUTES.

- 7.1.1.4 DENNEBOOM/MAMELODI EAST TAXI RANK (Origin), Cullinan (Oak Ave & R513) (Destination) -GPTSH(MATA)1930(1001QA1000Q210120460)FROM DENNEBOOM/ MAMELODI EAST TAXI RANK LOAD, TURN RIGHT INTO TSAMAYA ROAD, PROCEED AND TURN LEFT INTO BAVIAAN ROAD, PROCEED AND RIGHT INTO CULLINAN ROAD, PROCEED STRAIGHT INTO CULLINAN SHOPPING CENTRE DROP OFF AND LOAD,AND RETURN BACK SAME ROUTE TO DENNEBOOM /MAMELODI EAST TAXI RANK.
- 7.1.1.4 DENNEBOOM STATION MAIN TAXI RANK (Origin), DENNILTON MAIN TAXI RANK* (Destination) -GPSTH(MATA)1933 (1001MY10020G00170533)FROM DENNEBOOM/ MAMELODI EAST TAXI RANK LOAD, TURN RIGHT INTO TSAMAYA ROAD, PROCEED AND TURN LEFT INTO BAVIAAN ROAD, PROCEED STRAIGHT AND JOIN MOLOTO, PROCEED AND PASS MOLOTO VILLAGE, PROCEED AND TURN LEFT INTO KWAMHLANGA TAXI RANK, OFF LOAD AND RETURN BACK TO MOLOTO ROAD, PROCEED AND TURN RIGHT INTO DENNILTON ROAD, PROCEED AND OFFF LOAD AT MOTHETSI SHOPPING CENTER, PHILADELPHIA HOSPITAL, TURN RIGHT INTO VERINA ROAD, TURN LEFT INTO DENNILTON TAXI RANK, OFFLOAD AND LOAD.

RETURN BACK SAME ROUTE TO DENNEBOOM /MAMELODI EAST TAXI RANK.

7.1.1.4 DENNEBOOM\MAMELODI MAIN TAXI RANK (Origin), CENTURION TAXI RANK (Destination) -

GPTSH(MATA)1935(1001P91001KT00170561)ALTERNATIVE: From N1 turn left into Rigel Avenue, turn right into Rigel Avenue proceed straight and turn left into Nepture street proceed and turn left into Orion street and turn right into Muskejaad street proceed turn right into Cliff street proceed into Skilpal street proceed and turn left into Elephant street proceed and turn left into Cliff street.

Proceed and off rand into Delmas Road turn right into Hans strydom proceed and join M10 Sunderland Ridge turn left into Kruger Avenue turn right into Hofmeyer turn left into Botha Avenue proceed and turn right into M19 Cantonment Road.

Proceed and join Rabie proceed and turn left into Jean Avenue proceed and turn right into Hendrick Verwoed Avenue. Proceed and turn left into Embarkment road proceed and turn right into Gordon Hood and turn left into Heuwel Avenue proceed and turn right into Mike Crawford street proceed into Centurion taxi rank. RETURN ROUTE FROM CENTURION TO MAMELODI

Nellmapius to John Voster.

From Centurion main taxi rank proceed and turn right into South street proceed and turn right into Heuwel street proceed and turn left into John Voster proceed and turn left into Nellmapius road proceed straight pass R21 proceed and turn left into Delmas Road proceed and turn right into N1 north proceed and join N4 proceed and turn left into Water Meyer proceed and join Watloo Road proceed and turn right into Tsamaya Road, proceed and turn right into Denneboom main taxi rank.

7.1.1.4 Silverton (Old Pretoria Rd) (Origin), EASTLYN PLAZA MAIN TAXI RANK (Destination) -

GPTSH(MATA)1936(1000PH1001TZ00170565)From Silverton station on Moreleta street proceed straight towards west turn right into Dykor street proceed straight, turn left into Stormvoel street proceed straight turn right into Malgas road and turn left into East Lynn taxi rank. Drop off and load all the way.

B. From Silverton station on Moreleta street towards west proceed straight turn right into Cresswell street proceed turn left into koedoespoort street proceed straight into Baviaanspoort road and turn left into Malgas street and turn left into East Lynn taxi tank. Drop off and load all the way.

7.1.1.4 Silverton (Old Pretoria Rd) (Origin), Silverton (Old Pretoria Rd) (Destination) -

GPTSH(MATA)1937(1000PH1000PH00170570)FROM SILVERTON RAILWAY STATION TO AROUND SILVERTON AREA

From Silverton station on Moreleta street towards west proceed straight turn left into Cresswell street proceed turn right into Pretoria Road proceed straight turn left into Cussonia street proceed straight turn left into Onida street proceed join Fakkel street proceed straight turn left into Moreleta street to Silverton station load and off load. Drop off and load all the way.

B. From Silverton station on Moreleta street toward west into Dykor street proceed straight turn left into Pretoria street proceed and turn right into Fakkel street proceed and turn left into President street proceed straight turn left into Van wyk street proceed straight turn left into Jansmyn street proceed and turn right into Fountain street proceed turn left into Moreleta street. Proceed up to Silverton station informal taxi rank, drop off and load all the way.

7.1.1.4 DENNEBOOM\MAMELODI MAIN TAXI RANK (Origin), DE LA REY (Lyttleton Manor) (Destination) -

GPTSH(MATA)1938(1001P91372YD00170574)ALTERNATIVE

From Denneboom – Simon Ver Mooten turn left proceed – drop and load on corner Hans Strydom (M10) and R104 (Bronkhorstpruit) proceed straight drop and load into Mooiplaas A.H. proceed into Pienaarspoort A.H. area drop and load proceed and turn right on R515 (R25) Kempton park.

Proceed into Bapsfontein A.H. Road. Proceed drop & load in Donkerhoek A.H. area proceed drop/load in Boschkop A.H. area proceed drop/load in Kanana informal settlement area.

Proceed and turn left into R25 drop/load on Rietfontein A.H. area proceed drop/load in Dorstfontein A.H. area proceed drop/load in Vaalbank A.H. area. Proceed and turn left into Dela Ray street proceed turn right into Lamhan street informal taxi rank.

Return the same route drop off and load all the way.

RETURN ROUTE

From Onbekend informal taxi rank proceed straight on R25 Bronkhorstpruit Road proceed and pass corner M6 and R25 informal taxi rank proceed on R25 north and turn left into R515 (R25) proceed and turn left into R104 proceed and turn right into Hans Strydom proceed into Mamelodi East taxi rank drop off and load all the way.

7.1.1.4 DENNEBOOM/MAMELODI EAST TAXI RANK (Origin), SOSHANGUVE (SOSHANGUVE) (Destination) -

GPTSH(MATA)1936A(1001QA1000MW00170899)From Denneboom Taxi Rank in Mamelodi via Stormvoel Road into N1 High way join to Bakwena Platinum Road- join Mabopane High Way (R80) – join Commissioner Street- proceed and turn right into Buitekant Street – proceed and turn left into Rietgat Taxi Rank and back to Mamelodi using the same route off loading only.

From Rietgat Taxi rank in Soshanguve- turn right into Buitekant Street- proceed into Commissioner Street – join Mabopane High Way (R80) join Bakwena Platinum Road join N1 High Way into Stormvoel Road turn right into Denneboom Taxi rank off loading only and return back to Soshanguve using the same route. ALTERNATIVE ROUTE

From Denneboom Taxi Rank in Mamelodi turn left into Stormvoel road, proceed with Stormvoel road, turn right into N1 Pietersburg High Way proceed and turn left into Walmanstal R163 road proceed and turn right into Hammanskraal R101 road, turn right into Rooival R101 road proceed and turn right into Soutpans M35 road, proceed and turn left into Soshanguve road and turn right into Commissioner road proceed and turn right into Buitekant Street proceed and turn left into Rietgat Taxi Rank in Soshanguve and return using the same route(back to denneboom taxi rank) in Mamelodi.

- 7.1.1.4 MAMELODI EAST TEMPORARY ALLOCATED TAXI RANK (Origin), ROSSLYN MAIN TAXI RANK (Destination) -GPTSH(MATA)1931A1(10024D1001Q600170903)From Mamelodi East informal Taxi Rank join Baviaan Road proceed and turn left into Zambezi/ cullinan Road proceed, drop and load at Baviaanspoort, kameeldrift, Zambezi Shopping mall, kolonade, Sinoville proceed and turn right into Lavender road, turn left into Onderstepoort, proceed and pass Akasia proceed and join Brits Road proceed and join Rosslyn road proceed and turn left into Rosslyn Shopping Centre proceed and turn left into Rosslyn Taxi Rank drop and load all the way.
- 7.1.1.4 DENNEBOOM STATION MAIN TAXI RANK (Origin), Ga-Kgapane (Duiwelskloof) (Destination) -GPTSH(MATA)1939(1001MY1208Q810278267)DENNEBOOM /MAMELODI EAST TAXI RANK. GA-KGAPANE MAIN TAXI RANK FROM DENNEBOOM/MAMELODI EAST TAXI RANK, LOAD, TURN LEFT INTO TSAMAYA ROAD, PROCEED STRAIGHT AND JOIN STORMVOEL ROAD, TURN RIGHT INTO N1 NORTH, OFFRAMP INTO TZANEEN ROAD, PROCEED AND PASS PIETERSBURG, TURN RIGHT INTO SOLOMON DALE ROAD, PROCEED AND PASS MOEKETSI RAILWAY STATION, JOIN DUIWELKLOOF ROAD, TURN LEFT INTO MODJADJI DRIVE , TURN LEFT INTO GA-KGAPANE MAIN TAXI RANK. OFF-LOAD AND LOAD. RETURN BACK SAME ROUTE TO DENNEBOOM /MAMELODI EAST TAXI RANK.

1) AOGPGP0127052 2) DS MAKAMA 6911095664084 3) 796 WEST P

3) 796 WEST PROPER, KANANA STINK WATER,

7		HAMMANSKRAAL, 0407 Stinkwater Eersterus Taxi Association
4) not available	New OL	5) 1 x 15 (Seating)
6)		Gazette Number: GPGTSHW912 (18 Jul 2019)

7.1.) Proposed List of Routes

7.1.1.) Minibus taxi-type service

7.1.1.1. Kopanong (Kopanong Center(Ruth First Rd)) (Origin), MABOPANE STATION MAIN TAXI RANK (Destination) -GPTSH(SETA)3901(1000NT1001T900151749)FROM KOPANONG SHOPPING COMPLEX TURN LEFT INTO R101, TURN LEFT INTO KUDUBE ROAD, PROCEED AND PASS KANANA OFFLOAD & LOAD, PROCEED AND JOIN DURABUILD ROAD AND PROCEED TO TEMBA MAGISTRATE COURT OFFLOAD AND LOAD, PROCEED TO TEMBA VILLAGE, OFFLOAD AND LOAD, PROCEED TO SEKAMPANENG OFFLODING AND LOAD, PROCEED PASS UNIT 7 DROP OFF AND LOAD,PROCEED TO UNIT D OUTLINE DROP OFF AND LOAD PROCEED STRAIGHT TO UNIT 5,SURUMANE PASS DILOPYE,STINKWATER ,REFENTSE RDP HOUSES, DROP OFF AND LOAD, PROCEED TO MOGOGELO VILLAGE DROP OFF AND LOAD, PROCEED TO EERSTIRUS VILLAGE DROP OFF AND LOAD, PROCEED TO EERSTIRUS VILLAGE DROP OFF AND LOAD, PROCEED DOP OFF @ BLOCK V, BLOCK R DROP OFF ONLY, PROCEED INTO BLOCK FF OUTLINE TURN LEFT INTO SHELL GARAGE DROP OFF, PASS BLOCK FF DROP OFF PASS BLOCK GG DROP OFF, TURN RIGHT INTO BLOCK DD DROP OFF, PROCEED TO MASHAMAITE, LEFT TO MANGOPE HIGHWAY TO MABOPANE

- 7.1.1.2. Kopanong (Kopanong Center(Ruth First Rd)) (Origin), MABOPANE STATION MAIN TAXI RANK (Destination) -GPTSH(SETA)3901A1(1000NT1001T900151750)MAIN TAXI RANK FROM KOPANONG SHOPPING COMPLEX TURN LEFT INTO R101,TURN LEFT INTO KUDUBE ROAD PROCEED TO KANANA VILLAGE DROP OF AND LOAD , PROCEED STRAIGHT TO SURUMANE VILLAGE PASS DILOPYE ,STINKWATER VILLAGE ,REFENTSE RDP HOUSES, DROP OFF AND LOAD PROCEED TO MOGOGELO VILLAGE DROP OFF AND LOAD, PROCEED TO EERSTERUST VILLAGE DROP OFF AND LOAD ,PROCEED STRAIGHT TO F4 VILLAGE DROP OF AND LOAD, PASS SOUTPAN VILLAGE DROP OFF AND LOAD ,TURN LEFT INTO SOUTPAN ROAD PROCEED STRAIGHT DROP OFF BLOCK V, BLOCK R DROP OFF, TURN RIGHT INTO BLOCK KK DROP OFF PROCEED STRAIGHT TO BLOCK DD DROP OFF BLOCK BB DROP OFF AND TURN LEFT INTO MANGOPE HIGHWAY DROP OFF PROCEED TO MABOPANE RAILWAY MAIN TAXI RANK. RETURN BACK SAME WAY TO KOPANONG SHOPPING COMPLEX
- 7.1.1.3. Kopanong (Kopanong Center(Ruth First Rd)) (Origin), Rosslyn(Main Rank) (Piet Pretorius) (Destination) -GPTSH(SETA)3902(1000NT1000MV00151751)FROM KOPANONG SHOPPING COMPLEX TURN LEFT INTO R101,TURN LEFT INTO KUDUBE ROAD PROCEED TO KANANA VILLAGE DROP OF AND LOAD , PROCEED STRAIGHT TO SUURMAN VILLAGE PASS DILOPYE ,STINKWATER VILLAGE ,REFENTSE RDP HOUSES, DROP OFF AND LOAD PROCEED TO MOGOGELO VILLAGE DROP OFF AND LOAD, PROCEED TO EERSTERUST VILLAGE DROP OFF AND LOAD ,PROCEED STRAIGHT TO F4 VILLAGE DROP OF AND LOAD, PASS SOUTPAN VILLAGE DROP OFF AND LOAD ,TURN LEFT INTO SOUTPAN ROAD PROCEED STRAIGHT DROP OFF BLOCK V, BLOCK R DROP OFF, TURN LEFT INTO SOUTPAN ROAD PROCEED STRAIGHT INTO SOSHANGUVE HIGHWAYDROP OFF TURN RIGHT INTO ROSSLYN PIET PRETORIUS MAIN TAXI RANK RETURN BACK SAME WAY TO KOPANONG SHOPPING COMPLEX HAMANKRAAL
- 7.1.1.4. Kopanong (Kopanong Center(Ruth First Rd)) (Origin), Mahikeng Taxi Rank (Destination) -GPTSH(SETA)3903A1(1000NT6000YX10151752)FROM KOPANONG SHOPPING COMPLEX TURN LEFT INTO R101,TURN LEFT INTO KUDUBE ROAD PROCEED TO KANANA VILLAGE DROP OF AND LOAD , PROCEED STRAIGHT TO SUURMAN VILLAGE PASS DILOPYE, STINKWATER VILLAGE , REFENTSE RDP HOUSES, DROP OFF AND LOAD PROCEED TO MOGOGELO VILLAGE DROP OFF AND LOAD, PROCEED TO EERSTERUS VILLAGE DROP OFF AND LOAD ,PROCEED STRAIGHT TO F4 VILLAGE DROP OF AND LOAD, PASS SOUTPAN VILLAGE DROP OFF AND LOAD ,TURN LEFT INTO SOUTPAN ROAD PROCEED STRAIGHT DROP OFF BLOCK V, BLOCK R DROP OFF, TURN LEFT INTO SOUTPAN ROAD PROCEED STRAIGHT INTO SOSHANGUVE HIGHWAY TURN RIGHT INTO ROSSLYN PROCEED STRAIGHT TO BRITS (R526) DROP OFF, PROCEED STRAIGHT TO N4 IN RUSTENBURG DROP OFF,PROCEED AND TURN LEFT INTO KOSTER ROAD DROP OFF ONLY PROCEED TO LUCHTENBURG DROP OFF PROCEED STRAIGHT INTO MANDELA DRIVE IN MAFIKENG TURN LEFT INTO HATCHARD STREET PROCEED INTO MAFIKENG MAIN TAXI RANK RETURN BACK SAME ROUTE
- 7.1.1.5. Kopanong (Kopanong Center(Ruth First Rd)) (Origin), Mahikeng Taxi Rank (Destination) -GPTSH(SETA)3903(1000NT6000YX10151753)KOPANONG SHOPPING COMPLEX TURN LEFT INTO R101,TURN LEFT INTO KUDUBE ROAD PROCEED TO KANANA VILLAGE DROP OF AND LOAD, PROCEED STRAIGHT TO SUURMAN VILLAGE PASS DILOPYE ,STINKWATER VILLAGE ,REFENTSE RDP HOUSES, DROP OFF AND LOAD PROCEED TO MOGOGELO VILLAGE DROP OFF AND LOAD, PROCEED TO EERSTERUST VILLAGE DROP OFF AND LOAD ,PROCEED STRAIGHT TO F4 VILLAGE DROP OF AND LOAD, PASS SOUTPAN VILLAGE DROP OFF AND LOAD ,TURN LEFT INTO SOUTPAN ROAD PROCEED STRAIGHT DROP OFF BLOCK V, BLOCK R DROP OFF, TURN LEFT INTO SOUTPAN ROAD PROCEED STRAIGHT INTO SOSHANGUVE HIGHWAY TURN RIGHT INTO ROSSLYN PROCEED STRAIGHT TO BRITS (R526) DROP OFF, PROCEED STRAIGHT TO N4 IN RUSTENBURG DROP OFF PASS SWARTREGENS DROP OFF,PASS ZEERUST DROP OFF, TURN LEFT INTO HATCHARD STREET

PROCEED INTO MAFIKENG MAIN TAXI RANK RETURN BACK SAME WAY TO KOPANONG SHOPPING COMPLEX (HAMMANSKRAAL)

- 7.1.1.6. STINKWATER (Origin), BLOED STREET TAXI RANK (Destination) -GPTSH(SETA)3904(1001T510010500151754)FROM STINKWATER TEMPORARY ALLOCATION TURN RIGHT INTO MASHIGO GARAGE PROCEED STRAIGHT TO RDP REFENTSE DROP OFF AND LOAD,PASS MOGOGELO DROP OFF AND LOAD, PASS EERSTERUST DROP OFF AND LOAD,F4 DROP OFF AND LOAD,PASS SOUTPAN VILLAGE DROP OFF AND LOAD, PASS SOUTPAN ROAD, PROCEED STRAIGHT INTO PAUL KRUGER STREET DROP OFF, TURN LEFT INTO ANDRIES STREET DROP OFF TURN LEFT INTO VERMUELEN STREET TURN LEFT INTO BEATRIX STREET, TURN LEFT INTO SOUTPANSBERG- WEG ROAD PROCEED STRAIGHT INTO BLOED MAIN TAXI RANK, RETURN BACK SAME ROUTE TO STINKWATER TEMPORARY ALLOCATION
- 7.1.1.7. STINKWATER (Origin), BLOED STREET TAXI RANK (Destination) GPTSH(SETA)3904 A1(1001T510010500151755)FROM STINKWATER TEMPORARY ALLOCATION TURN RIGHT INTO MASHIGO GARAGE PROCEED STRAIGHT TO RDP REFENTSE DROP OFF AND LOAD PROCEED STRAIGHT TO DILOPYE VILLAGE LOAD PASS SUURMAN VILLAGE LOAD,SEKAMPANENG VILLAGE LOAD,THAMBO VILLE LOAD ,TURN RIGHT INTO DURABUILD ROAD LOAD,PROCEED AND TURN RIGHT INTO KANANA VILLAGE LOAD, PROCEED TO R101 ROAD DROP OFF ONLY, TURN RIGHT INTO PAUL KRUGER DROP OFF TURN LEFT INTO BOOM STREET DROP OFF, TURN RIGHT INTO SURBTH STREET, TURN LEFT INTO VERMUELEN DROP OFF ONLY,TURN LEFT INTO DU-TOIT STREET TURN LEFT INTO BLOED STREET TURN RIGHT INTO POTGIETER STREET, PROCEED STRAIGHT INTO
- 7.1.1.8. STINKWATER (Origin), BELLE OMBRE MAIN TAXI RANK (Destination) -GPTSH(SETA)3905(1001T51001R900151757)FROM STINKWATER TEMPORARY ALLOCATION TURN RIGHT INTO MASHIGO GARAGE PROCEED STRAIGHT TO RDP REFENTSE DROP OFF AND LOAD PROCEED STRAIGHT TO DILOPYE VILLAGE LOAD PASS SUURMAN VILLAGE LOAD,SEKAMPANENG VILLAGE LOAD,THAMBO VILLE LOAD ,TURN RIGHT INTO DURABUILD ROAD LOAD,PROCEED AND TURN RIGHT INTO KANANA VILLAGE LOAD, PROCEED TO R101 ROAD DROP OFF ONLY, TURN RIGHT INTO PAUL KRUGER DROP OFF TURN LEFT INTO BOOM STREET DROP OFF, TURN RIGHT INTO SURBTH STREET, TURN LEFT INTO VERMUELEN DROP OFF ONLY,TURN LEFT DU-TOIT STREET TURN LEFT INTO BLOED STREET AND BLOED STREET TAXI RANK TURN RIGHT INTO POTGIETER STREET,INTO BELLE OMBRE TAXI RANK AND RETURN THE SAME ROUTE TO STINKWATER.

1) AOGPGP0127052 2) DS MAKAMA 6911095664084 8	 796 WEST PROPER, KANANA STINK WATER, HAMMANSKRAAL, 0407 Stinkwater Eersterus Taxi Association
4) not available New OL6)	5) 1 x 15 (Seating) Gazette Number: GPGTSHW912 (18 Jul 2019)

7.1.) Proposed List of Routes

7.1.1.) Minibus taxi-type service

- 7.1.1.1 STINKWATER (Origin), BELLE OMBRE MAIN TAXI RANK (Destination) -GPTSH(SETA)3905(1001T51001R900151757)FROM STINKWATER TEMPORARY ALLOCATION TURN RIGHT INTO MASHIGO GARAGE PROCEED STRAIGHT TO RDP REFENTSE DROP OFF AND LOAD PROCEED STRAIGHT TO DILOPYE VILLAGE LOAD PASS SUURMAN VILLAGE LOAD,SEKAMPANENG VILLAGE LOAD,THAMBO VILLE LOAD ,TURN RIGHT INTO DURABUILD ROAD LOAD,PROCEED AND TURN RIGHT INTO KANANA VILLAGE LOAD, PROCEED TO R101 ROAD DROP OFF ONLY, TURN RIGHT INTO PAUL KRUGER DROP OFF TURN LEFT INTO BOOM STREET DROP OFF, TURN RIGHT INTO SURBTH STREET, TURN LEFT INTO VERMUELEN DROP OFF ONLY,TURN LEFT DU-TOIT STREET TURN LEFT INTO BLOED STREET AND BLOED STREET TAXI RANK TURN RIGHT INTO POTGIETER STREET,INTO BELLE OMBRE TAXI RANK AND RETURN THE SAME ROUTE TO STINKWATER.
- 7.1.1.2. Kopanong (Kopanong Center(Ruth First Rd)) (Origin), Mahikeng Taxi Rank (Destination) -GPTSH(SETA)3903(1000NT6000YX10151753)KOPANONG SHOPPING COMPLEX TURN LEFT INTO R101,TURN LEFT INTO KUDUBE ROAD PROCEED TO KANANA VILLAGE DROP OF AND LOAD, PROCEED STRAIGHT TO SUURMAN VILLAGE PASS DILOPYE ,STINKWATER VILLAGE ,REFENTSE RDP HOUSES, DROP OFF AND LOAD PROCEED TO MOGOGELO VILLAGE DROP OFF AND LOAD, PROCEED TO EERSTERUST VILLAGE DROP OFF AND LOAD ,PROCEED STRAIGHT TO F4 VILLAGE DROP OF AND LOAD, PASS SOUTPAN VILLAGE DROP OFF AND LOAD ,TURN LEFT INTO SOUTPAN ROAD PROCEED STRAIGHT DROP OFF BLOCK V, BLOCK R DROP OFF, TURN LEFT INTO SOUTPAN ROAD PROCEED STRAIGHT INTO SOSHANGUVE HIGHWAY TURN RIGHT INTO ROSSLYN PROCEED STRAIGHT TO BRITS (R526) DROP OFF, PROCEED STRAIGHT TO N4 IN RUSTENBURG DROP OFF PASS SWARTREGENS DROP OFF,PASS ZEERUST DROP OFF, TURN LEFT INTO HATCHARD STREET

PROCEED INTO MAFIKENG MAIN TAXI RANK RETURN BACK SAME WAY TO KOPANONG SHOPPING COMPLEX (HAMMANSKRAAL)

- 7.1.1.3. STINKWATER (Origin), BLOED STREET TAXI RANK (Destination) GPTSH(SETA)3904 A1(1001T51001O500151755)FROM STINKWATER TEMPORARY ALLOCATION TURN RIGHT INTO MASHIGO GARAGE PROCEED STRAIGHT TO RDP REFENTSE DROP OFF AND LOAD PROCEED STRAIGHT TO DILOPYE VILLAGE LOAD PASS SUURMAN VILLAGE LOAD,SEKAMPANENG VILLAGE LOAD,THAMBO VILLE LOAD, TURN RIGHT INTO DURABUILD ROAD LOAD,PROCEED AND TURN RIGHT INTO KANANA VILLAGE LOAD, PROCEED TO R101 ROAD DROP OFF ONLY, TURN RIGHT INTO PAUL KRUGER DROP OFF TURN LEFT INTO BOOM STREET DROP OFF, TURN RIGHT INTO SURBTH STREET, TURN LEFT INTO VERMUELEN DROP OFF ONLY,TURN LEFT INTO DU-TOIT STREET TURN LEFT INTO BLOED STREET TURN RIGHT INTO POTGIETER STREET, PROCEED STRAIGHT INTO
- 7.1.1.4. STINKWATER (Origin), BLOED STREET TAXI RANK (Destination) -GPTSH(SETA)3904(1001T510010500151754)FROM STINKWATER TEMPORARY ALLOCATION TURN RIGHT INTO MASHIGO GARAGE PROCEED STRAIGHT TO RDP REFENTSE DROP OFF AND LOAD,PASS MOGOGELO DROP OFF AND LOAD, PASS EERSTERUST DROP OFF AND LOAD,F4 DROP OFF AND LOAD,PASS SOUTPAN VILLAGE DROP OFF AND LOAD, PASS SOUTPAN ROAD, PROCEED STRAIGHT INTO PAUL KRUGER STREET DROP OFF, TURN LEFT INTO ANDRIES STREET DROP OFF TURN LEFT INTO VERMUELEN STREET TURN LEFT INTO BEATRIX STREET, TURN LEFT INTO SOUTPANSBERG- WEG ROAD PROCEED STRAIGHT INTO BLOED MAIN TAXI RANK, RETURN BACK SAME ROUTE TO STINKWATER TEMPORARY ALLOCATION
- 7.1.1.5. Kopanong (Kopanong Center(Ruth First Rd)) (Origin), Mahikeng Taxi Rank (Destination) -GPTSH(SETA)3903A1(1000NT6000YX10151752)FROM KOPANONG SHOPPING COMPLEX TURN LEFT INTO R101,TURN LEFT INTO KUDUBE ROAD PROCEED TO KANANA VILLAGE DROP OF AND LOAD , PROCEED STRAIGHT TO SUURMAN VILLAGE PASS DILOPYE, STINKWATER VILLAGE , REFENTSE RDP HOUSES, DROP OFF AND LOAD PROCEED TO MOGOGELO VILLAGE DROP OFF AND LOAD, PROCEED TO EERSTERUS VILLAGE DROP OFF AND LOAD ,PROCEED STRAIGHT TO F4 VILLAGE DROP OF AND LOAD, PASS SOUTPAN VILLAGE DROP OFF AND LOAD ,TURN LEFT INTO SOUTPAN ROAD PROCEED STRAIGHT DROP OFF BLOCK V, BLOCK R DROP OFF, TURN LEFT INTO SOUTPAN ROAD PROCEED STRAIGHT INTO SOSHANGUVE HIGHWAY TURN RIGHT INTO ROSSLYN PROCEED STRAIGHT TO BRITS (R526) DROP OFF, PROCEED STRAIGHT TO N4 IN RUSTENBURG DROP OFF PROCEED AND TURN LEFT INTO MANDELA DRIVE IN MAFIKENG TURN LEFT INTO HATCHARD STREET PROCEED INTO MAFIKENG MAIN TAXI RANK RETURN BACK SAME ROUTE
- 7.1.1.6. Kopanong (Kopanong Center(Ruth First Rd)) (Origin), MABOPANE STATION MAIN TAXI RANK (Destination) -GPTSH(SETA)3901(1000NT1001T900151749)FROM KOPANONG SHOPPING COMPLEX TURN LEFT INTO R101, TURN LEFT INTO KUDUBE ROAD, PROCEED AND PASS KANANA OFFLOAD & LOAD, PROCEED AND JOIN DURABUILD ROAD AND PROCEED TO TEMBA MAGISTRATE COURT OFFLOAD AND LOAD, PROCEED TO TEMBA VILLAGE, OFFLOAD AND LOAD, PROCEED TO SEKAMPANENG OFFLODING AND LOAD, PROCEED PASS UNIT 7 DROP OFF AND LOAD,PROCEED TO UNIT D OUTLINE DROP OFF AND LOAD PROCEED STRAIGHT TO UNIT 5,SURUMANE PASS DILOPYE,STINKWATER ,REFENTSE RDP HOUSES, DROP OFF AND LOAD, PROCEED TO MOGOGELO VILLAGE DROP OFF AND LOAD, PROCEED TO EERSTIRUS VILLAGE DROP OFF AND LOAD, PROCEED TO EERSTIRUS VILLAGE DROP OFF AND LOAD, PROCEED DROP OFF @ BLOCK V, BLOCK R DROP OFF ONLY, PROCEED INTO BLOCK FF OUTLINE TURN LEFT INTO SHELL GARAGE DROP OFF PASS BLOCK GG DROP OFF, TURN RIGHT INTO BLOCK DD DROP OFF, PROCEED TO MASHAMAITE, LEFT TO MANGOPE HIGHWAY TO MABOPANE
- 7.1.1.7. Kopanong (Kopanong Center(Ruth First Rd)) (Origin), Rosslyn(Main Rank) (Piet Pretorius) (Destination) -GPTSH(SETA)3902(1000NT1000MV00151751)FROM KOPANONG SHOPPING COMPLEX TURN LEFT INTO R101,TURN LEFT INTO KUDUBE ROAD PROCEED TO KANANA VILLAGE DROP OF AND LOAD, PROCEED STRAIGHT TO SUURMAN VILLAGE PASS DILOPYE, STINKWATER VILLAGE, REFENTSE RDP HOUSES, DROP OFF AND LOAD PROCEED TO MOGOGELO VILLAGE DROP OFF AND LOAD, PROCEED TO EERSTERUST VILLAGE DROP OFF AND LOAD, PROCEED STRAIGHT TO F4 VILLAGE DROP OF AND LOAD, PASS SOUTPAN VILLAGE DROP OFF AND LOAD, TURN LEFT INTO SOUTPAN ROAD PROCEED STRAIGHT DROP OFF BLOCK V, BLOCK R DROP OFF, TURN LEFT INTO SOUTPAN ROAD PROCEED STRAIGHT INTO SOSHANGUVE HIGHWAYDROP OFF TURN RIGHT INTO ROSSLYN PIET PRETORIUS MAIN TAXI RANK RETURN BACK SAME WAY TO KOPANONG SHOPPING COMPLEX HAMANKRAAL
- 7.1.1.8. Kopanong (Kopanong Center(Ruth First Rd)) (Origin), MABOPANE STATION MAIN TAXI RANK (Destination) -GPTSH(SETA)3901A1(1000NT1001T900151750)MAIN TAXI RANK FROM KOPANONG SHOPPING COMPLEX TURN LEFT INTO R101,TURN LEFT INTO KUDUBE ROAD PROCEED TO KANANA VILLAGE DROP OF AND LOAD , PROCEED STRAIGHT TO SURUMANE VILLAGE PASS DILOPYE ,STINKWATER VILLAGE ,REFENTSE RDP

HOUSES, DROP OFF AND LOAD PROCEED TO MOGOGELO VILLAGE DROP OFF AND LOAD, PROCEED TO EERSTERUST VILLAGE DROP OFF AND LOAD, PROCEED STRAIGHT TO F4 VILLAGE DROP OF AND LOAD, PASS SOUTPAN VILLAGE DROP OFF AND LOAD, TURN LEFT INTO SOUTPAN ROAD PROCEED STRAIGHT DROP OFF BLOCK V, BLOCK R DROP OFF, TURN RIGHT INTO BLOCK KK DROP OFF PROCEED STRAIGHT TO BLOCK DD DROP OFF BLOCK BB DROP OFF AND TURN LEFT INTO MANGOPE HIGHWAY DROP OFF PROCEED TO MABOPANE RAILWAY MAIN TAXI RANK. RETURN BACK SAME WAY TO KOPANONG SHOPPING COMPLEX

1) AOGPGP0127053 2) DS MAKAMA 6911095664084 0	 796 WEST PROPER, KANANA STINK WATER, HAMMANSKRAAL, 0407 Stinkwater Eersterus Taxi Association
 4) not available New OL 6) 	5) 1 x 15 (Seating) Gazette Number: GPGTSHW912 (18 Jul 2019)

7.1.) Proposed List of Routes

7.1.1.) Minibus taxi-type service

7.1.1.1. Kopanong (Kopanong Center(Ruth First Rd)) (Origin), MABOPANE STATION MAIN TAXI RANK (Destination) -GPTSH(SETA)3901(1000NT1001T900151749)FROM KOPANONG SHOPPING COMPLEX TURN LEFT INTO R101, TURN LEFT INTO KUDUBE ROAD, PROCEED AND PASS KANANA OFFLOAD & LOAD, PROCEED AND JOIN DURABUILD ROAD AND PROCEED TO TEMBA MAGISTRATE COURT OFFLOAD AND LOAD, PROCEED TO TEMBA VILLAGE, OFFLOAD AND LOAD, PROCEED TO SEKAMPANENG OFFLODING AND LOAD, PROCEED PASS UNIT 7 DROP OFF AND LOAD,PROCEED TO UNIT D OUTLINE DROP OFF AND LOAD PROCEED STRAIGHT TO UNIT 5,SURUMANE PASS DILOPYE,STINKWATER ,REFENTSE RDP HOUSES, DROP OFF AND LOAD, PROCEED TO MOGOGELO VILLAGE DROP OFF AND LOAD, PROCEED STRAIGHT TO F4 VILLAGE DROP OFF AND LOAD, PASS SOUTPAN ROAD, PROCEED TO EERSTIRUS VILLAGE DROP OFF AND LOAD, PROCEED INTO BLOCK FF OUTLINE TURN LEFT INTO SHELL GARAGE DROP OFF , PASS BLOCK FF DROP OFF PASS BLOCK GG DROP OFF, TURN RIGHT INTO BLOCK DD DROP OFF, PROCEED TO MASHAMAITE, LEFT TO MANGOPE HIGHWAY TO MABOPANE

- 7.1.1.2. Kopanong (Kopanong Center(Ruth First Rd)) (Origin), MABOPANE STATION MAIN TAXI RANK (Destination) -GPTSH(SETA)3901A1(1000NT1001T900151750)MAIN TAXI RANK FROM KOPANONG SHOPPING COMPLEX TURN LEFT INTO R101,TURN LEFT INTO KUDUBE ROAD PROCEED TO KANANA VILLAGE DROP OF AND LOAD , PROCEED STRAIGHT TO SURUMANE VILLAGE PASS DILOPYE ,STINKWATER VILLAGE ,REFENTSE RDP HOUSES, DROP OFF AND LOAD PROCEED TO MOGOGELO VILLAGE DROP OFF AND LOAD, PROCEED TO EERSTERUST VILLAGE DROP OFF AND LOAD ,PROCEED STRAIGHT TO F4 VILLAGE DROP OF AND LOAD, PASS SOUTPAN VILLAGE DROP OFF AND LOAD ,TURN LEFT INTO SOUTPAN ROAD PROCEED STRAIGHT DROP OFF BLOCK V, BLOCK R DROP OFF, TURN RIGHT INTO BLOCK KK DROP OFF PROCEED STRAIGHT TO BLOCK DD DROP OFF BLOCK BB DROP OFF AND TURN LEFT INTO MANGOPE HIGHWAY DROP OFF PROCEED TO MABOPANE RAILWAY MAIN TAXI RANK. RETURN BACK SAME WAY TO KOPANONG SHOPPING COMPLEX
- 7.1.1.3. Kopanong (Kopanong Center(Ruth First Rd)) (Origin), Rosslyn(Main Rank) (Piet Pretorius) (Destination) -GPTSH(SETA)3902(1000NT1000MV00151751)FROM KOPANONG SHOPPING COMPLEX TURN LEFT INTO R101,TURN LEFT INTO KUDUBE ROAD PROCEED TO KANANA VILLAGE DROP OF AND LOAD , PROCEED STRAIGHT TO SUURMAN VILLAGE PASS DILOPYE ,STINKWATER VILLAGE ,REFENTSE RDP HOUSES, DROP OFF AND LOAD PROCEED TO MOGOGELO VILLAGE DROP OFF AND LOAD, PROCEED TO EERSTERUST VILLAGE DROP OFF AND LOAD ,PROCEED STRAIGHT TO F4 VILLAGE DROP OF AND LOAD, PASS SOUTPAN VILLAGE DROP OFF AND LOAD ,TURN LEFT INTO SOUTPAN ROAD PROCEED STRAIGHT DROP OFF BLOCK V, BLOCK R DROP OFF, TURN LEFT INTO SOUTPAN ROAD PROCEED STRAIGHT INTO SOSHANGUVE HIGHWAYDROP OFF TURN RIGHT INTO ROSSLYN PIET PRETORIUS MAIN TAXI RANK RETURN BACK SAME WAY TO KOPANONG SHOPPING COMPLEX HAMANKRAAL
- 7.1.1.4. Kopanong (Kopanong Center(Ruth First Rd)) (Origin), Mahikeng Taxi Rank (Destination) -GPTSH(SETA)3903A1(1000NT6000YX10151752)FROM KOPANONG SHOPPING COMPLEX TURN LEFT INTO R101,TURN LEFT INTO KUDUBE ROAD PROCEED TO KANANA VILLAGE DROP OF AND LOAD , PROCEED STRAIGHT TO SUURMAN VILLAGE PASS DILOPYE, STINKWATER VILLAGE , REFENTSE RDP HOUSES, DROP OFF AND LOAD PROCEED TO MOGOGELO VILLAGE DROP OFF AND LOAD, PROCEED TO EERSTERUS VILLAGE DROP OFF AND LOAD ,PROCEED STRAIGHT TO F4 VILLAGE DROP OF AND LOAD, PASS SOUTPAN VILLAGE DROP OFF AND LOAD ,TURN LEFT INTO SOUTPAN ROAD PROCEED STRAIGHT DROP OFF BLOCK V, BLOCK R DROP OFF, TURN LEFT INTO SOUTPAN ROAD PROCEED STRAIGHT INTO SOSHANGUVE HIGHWAY TURN RIGHT INTO ROSSLYN PROCEED STRAIGHT TO BRITS (R526) DROP OFF, PROCEED STRAIGHT TO N4 IN RUSTENBURG DROP OFF PROCEED AND TURN LEFT INTO MANDELA DRIVE IN MAFIKENG TURN LEFT INTO HATCHARD STREET PROCEED INTO MAFIKENG MAIN TAXI RANK RETURN BACK SAME ROUTE
- 7.1.1.5. Kopanong (Kopanong Center(Ruth First Rd)) (Origin), Mahikeng Taxi Rank (Destination) -

GPTSH(SETA)3903(1000NT6000YX10151753)KOPANONG SHOPPING COMPLEX TURN LEFT INTO R101,TURN LEFT INTO KUDUBE ROAD PROCEED TO KANANA VILLAGE DROP OF AND LOAD, PROCEED STRAIGHT TO SUURMAN VILLAGE PASS DILOPYE, STINKWATER VILLAGE, REFENTSE RDP HOUSES, DROP OFF AND LOAD PROCEED TO MOGOGELO VILLAGE DROP OFF AND LOAD, PROCEED TO EERSTERUST VILLAGE DROP OFF AND LOAD, PROCEED STRAIGHT TO F4 VILLAGE DROP OF AND LOAD, PASS SOUTPAN VILLAGE DROP OFF AND LOAD, TURN LEFT INTO SOUTPAN ROAD PROCEED STRAIGHT TO SOSHANGUVE HIGHWAY TURN RIGHT INTO ROSSLYN PROCEED STRAIGHT TO BRITS (R526) DROP OFF, PROCEED STRAIGHT TO N4 IN RUSTENBURG DROP OFF PASS SWARTREGENS DROP OFF, PASS ZEERUST DROP OFF, PROCEED STRAIGHT TO N4 MAFIKENG DROP OFF TURN RIGHT INTO MANDELA DRIVEDROP OFF TURN LEFT INTO HATCHARD STREET PROCEED INTO MAFIKENG MAIN TAXI RANK RETURN BACK SAME WAY TO KOPANONG SHOPPING COMPLEX (HAMMANSKRAAL)

- 7.1.1.6. STINKWATER (Origin), BLOED STREET TAXI RANK (Destination) -GPTSH(SETA)3904(1001T510010500151754)FROM STINKWATER TEMPORARY ALLOCATION TURN RIGHT INTO MASHIGO GARAGE PROCEED STRAIGHT TO RDP REFENTSE DROP OFF AND LOAD,PASS MOGOGELO DROP OFF AND LOAD, PASS EERSTERUST DROP OFF AND LOAD,F4 DROP OFF AND LOAD,PASS SOUTPAN VILLAGE DROP OFF AND LOAD, PASS SOUTPAN ROAD, PROCEED STRAIGHT INTO PAUL KRUGER STREET DROP OFF, TURN LEFT INTO ANDRIES STREET DROP OFF TURN LEFT INTO VERMUELEN STREET TURN LEFT INTO BEATRIX STREET, TURN LEFT INTO SOUTPANSBERG- WEG ROAD PROCEED STRAIGHT INTO BLOED MAIN TAXI RANK, RETURN BACK SAME ROUTE TO STINKWATER TEMPORARY ALLOCATION
- 7.1.1.7. STINKWATER (Origin), BLOED STREET TAXI RANK (Destination) GPTSH(SETA)3904 A1(1001T510010500151755)FROM STINKWATER TEMPORARY ALLOCATION TURN RIGHT INTO MASHIGO GARAGE PROCEED STRAIGHT TO RDP REFENTSE DROP OFF AND LOAD PROCEED STRAIGHT TO DILOPYE VILLAGE LOAD PASS SUURMAN VILLAGE LOAD,SEKAMPANENG VILLAGE LOAD,THAMBO VILLE LOAD ,TURN RIGHT INTO DURABUILD ROAD LOAD,PROCEED AND TURN RIGHT INTO KANANA VILLAGE LOAD, PROCEED TO R101 ROAD DROP OFF ONLY, TURN RIGHT INTO PAUL KRUGER DROP OFF TURN LEFT INTO BOOM STREET DROP OFF, TURN RIGHT INTO SURBTH STREET, TURN LEFT INTO VERMUELEN DROP OFF ONLY,TURN LEFT INTO DU-TOIT STREET TURN LEFT INTO BLOED STREET TURN RIGHT INTO POTGIETER STREET, PROCEED STRAIGHT INTO
- 7.1.1.8. STINKWATER (Origin), BELLE OMBRE MAIN TAXI RANK (Destination) -GPTSH(SETA)3905(1001T51001R900151757)FROM STINKWATER TEMPORARY ALLOCATION TURN RIGHT INTO MASHIGO GARAGE PROCEED STRAIGHT TO RDP REFENTSE DROP OFF AND LOAD PROCEED STRAIGHT TO DILOPYE VILLAGE LOAD PASS SUURMAN VILLAGE LOAD,SEKAMPANENG VILLAGE LOAD,THAMBO VILLE LOAD ,TURN RIGHT INTO DURABUILD ROAD LOAD,PROCEED AND TURN RIGHT INTO KANANA VILLAGE LOAD, PROCEED TO R101 ROAD DROP OFF ONLY, TURN RIGHT INTO PAUL KRUGER DROP OFF TURN LEFT INTO BOOM STREET DROP OFF, TURN RIGHT INTO SURBTH STREET, TURN LEFT INTO VERMUELEN DROP OFF ONLY,TURN LEFT DU-TOIT STREET TURN LEFT INTO BLOED STREET AND BLOED STREET TAXI RANK TURN RIGHT INTO POTGIETER STREET,INTO BELLE OMBRE TAXI RANK AND RETURN THE SAME ROUTE TO STINKWATER.
- AOGPGP0127053 2) DS MAKAMA 6911095664084
 a 2
 b New OL
 b New OL
 c 2
 c 3) 796 WEST PROPER, KANANA STINK WATER, HAMMANSKRAAL, 0407 Stinkwater Eersterus Taxi Association
 c 5) 1 x 15 (Seating)
 c 6)
 c 6PGTSHW912 (18 Jul 2019)
- 7.1.) Proposed List of Routes
- 7.1.1.) Minibus taxi-type service
- 7.1.1.1. STINKWATER (Origin), BELLE OMBRE MAIN TAXI RANK (Destination) -GPTSH(SETA)3905(1001T51001R900151757)FROM STINKWATER TEMPORARY ALLOCATION TURN RIGHT INTO MASHIGO GARAGE PROCEED STRAIGHT TO RDP REFENTSE DROP OFF AND LOAD PROCEED STRAIGHT TO DILOPYE VILLAGE LOAD PASS SUURMAN VILLAGE LOAD,SEKAMPANENG VILLAGE LOAD,THAMBO VILLE LOAD ,TURN RIGHT INTO DURABUILD ROAD LOAD,PROCEED AND TURN RIGHT INTO KANANA VILLAGE LOAD, PROCEED TO R101 ROAD DROP OFF ONLY, TURN RIGHT INTO PAUL KRUGER DROP OFF TURN LEFT INTO BOOM STREET DROP OFF, TURN RIGHT INTO SURBTH STREET, TURN LEFT INTO VERMUELEN DROP OFF ONLY,TURN LEFT DU-TOIT STREET TURN LEFT INTO BLOED STREET AND BLOED STREET TAXI RANK TURN RIGHT INTO POTGIETER STREET,INTO BELLE OMBRE TAXI RANK AND RETURN THE SAME ROUTE TO STINKWATER.
- 7.1.1.2. STINKWATER (Origin), BLOED STREET TAXI RANK (Destination) GPTSH(SETA)3904

A1(1001T510010500151755)FROM STINKWATER TEMPORARY ALLOCATION TURN RIGHT INTO MASHIGO GARAGE PROCEED STRAIGHT TO RDP REFENTSE DROP OFF AND LOAD PROCEED STRAIGHT TO DILOPYE VILLAGE LOAD PASS SUURMAN VILLAGE LOAD,SEKAMPANENG VILLAGE LOAD,THAMBO VILLE LOAD ,TURN RIGHT INTO DURABUILD ROAD LOAD,PROCEED AND TURN RIGHT INTO KANANA VILLAGE LOAD, PROCEED TO R101 ROAD DROP OFF ONLY, TURN RIGHT INTO PAUL KRUGER DROP OFF TURN LEFT INTO BOOM STREET DROP OFF, TURN RIGHT INTO SURBTH STREET, TURN LEFT INTO VERMUELEN DROP OFF ONLY,TURN LEFT INTO DU-TOIT STREET TURN LEFT INTO BLOED STREET TURN RIGHT INTO POTGIETER STREET, PROCEED STRAIGHT INTO

- 7.1.1.3. Kopanong (Kopanong Center(Ruth First Rd)) (Origin), Mahikeng Taxi Rank (Destination) -GPTSH(SETA)3903(1000NT6000YX10151753)KOPANONG SHOPPING COMPLEX TURN LEFT INTO R101,TURN LEFT INTO KUDUBE ROAD PROCEED TO KANANA VILLAGE DROP OF AND LOAD, PROCEED STRAIGHT TO SUURMAN VILLAGE PASS DILOPYE ,STINKWATER VILLAGE ,REFENTSE RDP HOUSES, DROP OFF AND LOAD PROCEED TO MOGOGELO VILLAGE DROP OFF AND LOAD, PROCEED TO EERSTERUST VILLAGE DROP OFF AND LOAD ,PROCEED STRAIGHT TO F4 VILLAGE DROP OF AND LOAD, PASS SOUTPAN VILLAGE DROP OFF AND LOAD ,TURN LEFT INTO SOUTPAN ROAD PROCEED STRAIGHT DROP OFF BLOCK V, BLOCK R DROP OFF, TURN LEFT INTO SOUTPAN ROAD PROCEED STRAIGHT INTO SOSHANGUVE HIGHWAY TURN RIGHT INTO ROSSLYN PROCEED STRAIGHT TO BRITS (R526) DROP OFF, PROCEED STRAIGHT TO N4 IN RUSTENBURG DROP OFF PASS SWARTREGENS DROP OFF,PASS ZEERUST DROP OFF, PROCCED STRAIGHT TO N4 MAFIKENG DROP OFF TURN RIGHT INTO MANDELA DRIVEDROP OFF TURN LEFT INTO HATCHARD STREET PROCEED INTO MAFIKENG MAIN TAXI RANK RETURN BACK SAME WAY TO KOPANONG SHOPPING COMPLEX (HAMMANSKRAAL)
- 7.1.1.4. STINKWATER (Origin), BLOED STREET TAXI RANK (Destination) -GPTSH(SETA)3904(1001T510010500151754)FROM STINKWATER TEMPORARY ALLOCATION TURN RIGHT INTO MASHIGO GARAGE PROCEED STRAIGHT TO RDP REFENTSE DROP OFF AND LOAD,PASS MOGOGELO DROP OFF AND LOAD, PASS EERSTERUST DROP OFF AND LOAD,F4 DROP OFF AND LOAD,PASS SOUTPAN VILLAGE DROP OFF AND LOAD, PASS SOUTPAN ROAD, PROCEED STRAIGHT INTO PAUL KRUGER STREET DROP OFF, TURN LEFT INTO ANDRIES STREET DROP OFF TURN LEFT INTO VERMUELEN STREET TURN LEFT INTO BEATRIX STREET, TURN LEFT INTO SOUTPANSBERG- WEG ROAD PROCEED STRAIGHT INTO BLOED MAIN TAXI RANK, RETURN BACK SAME ROUTE TO STINKWATER TEMPORARY ALLOCATION
- 7.1.1.5. Kopanong (Kopanong Center(Ruth First Rd)) (Origin), Rosslyn(Main Rank) (Piet Pretorius) (Destination) -GPTSH(SETA)3902(1000NT1000MV00151751)FROM KOPANONG SHOPPING COMPLEX TURN LEFT INTO R101,TURN LEFT INTO KUDUBE ROAD PROCEED TO KANANA VILLAGE DROP OF AND LOAD , PROCEED STRAIGHT TO SUURMAN VILLAGE PASS DILOPYE ,STINKWATER VILLAGE ,REFENTSE RDP HOUSES, DROP OFF AND LOAD PROCEED TO MOGOGELO VILLAGE DROP OFF AND LOAD, PROCEED TO EERSTERUST VILLAGE DROP OFF AND LOAD ,PROCEED STRAIGHT TO F4 VILLAGE DROP OF AND LOAD, PASS SOUTPAN VILLAGE DROP OFF AND LOAD ,TURN LEFT INTO SOUTPAN ROAD PROCEED STRAIGHT DROP OFF BLOCK V, BLOCK R DROP OFF, TURN LEFT INTO SOUTPAN ROAD PROCEED STRAIGHT INTO SOSHANGUVE HIGHWAYDROP OFF TURN RIGHT INTO ROSSLYN PIET PRETORIUS MAIN TAXI RANK RETURN BACK SAME WAY TO KOPANONG SHOPPING COMPLEX HAMANKRAAL
- 7.1.1.6. Kopanong (Kopanong Center(Ruth First Rd)) (Origin), Mahikeng Taxi Rank (Destination) -GPTSH(SETA)3903A1(1000NT6000YX10151752)FROM KOPANONG SHOPPING COMPLEX TURN LEFT INTO R101,TURN LEFT INTO KUDUBE ROAD PROCEED TO KANANA VILLAGE DROP OF AND LOAD , PROCEED STRAIGHT TO SUURMAN VILLAGE PASS DILOPYE, STINKWATER VILLAGE , REFENTSE RDP HOUSES, DROP OFF AND LOAD PROCEED TO MOGOGELO VILLAGE DROP OFF AND LOAD, PROCEED TO EERSTERUS VILLAGE DROP OFF AND LOAD ,PROCEED STRAIGHT TO F4 VILLAGE DROP OF AND LOAD, PASS SOUTPAN VILLAGE DROP OFF AND LOAD ,TURN LEFT INTO SOUTPAN ROAD PROCEED STRAIGHT DROP OFF BLOCK V, BLOCK R DROP OFF, TURN LEFT INTO SOUTPAN ROAD PROCEED STRAIGHT INTO SOSHANGUVE HIGHWAY TURN RIGHT INTO ROSSLYN PROCEED STRAIGHT TO BRITS (R526) DROP OFF, PROCEED STRAIGHT TO N4 IN RUSTENBURG DROP OFF,PROCEED AND TURN LEFT INTO MANDELA DRIVE IN MAFIKENG TURN LEFT INTO HATCHARD STREET PROCEED INTO MAFIKENG MAIN TAXI RANK RETURN BACK SAME ROUTE

7.1.1.7. Kopanong (Kopanong Center(Ruth First Rd)) (Origin), MABOPANE STATION MAIN TAXI RANK (Destination) -GPTSH(SETA)3901(1000NT1001T900151749)FROM KOPANONG SHOPPING COMPLEX TURN LEFT INTO R101, TURN LEFT INTO KUDUBE ROAD, PROCEED AND PASS KANANA OFFLOAD & LOAD, PROCEED AND JOIN DURABUILD ROAD AND PROCEED TO TEMBA MAGISTRATE COURT OFFLOAD AND LOAD, PROCEED TO TEMBA VILLAGE, OFFLOAD AND LOAD, PROCEED TO SEKAMPANENG OFFLODING AND LOAD, PROCEED PASS UNIT 7 DROP OFF AND LOAD,PROCEED TO UNIT D OUTLINE DROP OFF AND LOAD PROCEED STRAIGHT TO UNIT 5,SURUMANE PASS DILOPYE,STINKWATER ,REFENTSE RDP HOUSES, DROP OFF AND LOAD, PROCEED TO MOGOGELO VILLAGE DROP OFF AND LOAD, PROCEED TO EERSTIRUS VILLAGE DROP OFF AND LOAD, PROCEED STRAIGHT TO F4 VILLAGE DROP OFF AND LOAD, PASS SOUTPAN ROAD,

PROCEED DROP OFF @ BLOCK V, BLOCK R DROP OFF ONLY, PROCEED INTO BLOCK FF OUTLINE TURN LEFT INTO SHELL GARAGE DROP OFF ,

PASS BLOCK FF DROP OFF PASS BLOCK GG DROP OFF, TURN RIGHT INTO BLOCK DD DROP OFF, PROCEED TO MASHAMAITE, LEFT TO MANGOPE HIGHWAY TO MABOPANE

- 7.1.1.8. Kopanong (Kopanong Center(Ruth First Rd)) (Origin), MABOPANE STATION MAIN TAXI RANK (Destination) -GPTSH(SETA)3901A1(1000NT1001T900151750)MAIN TAXI RANK FROM KOPANONG SHOPPING COMPLEX TURN LEFT INTO R101,TURN LEFT INTO KUDUBE ROAD PROCEED TO KANANA VILLAGE DROP OF AND LOAD , PROCEED STRAIGHT TO SURUMANE VILLAGE PASS DILOPYE ,STINKWATER VILLAGE ,REFENTSE RDP HOUSES, DROP OFF AND LOAD PROCEED TO MOGOGELO VILLAGE DROP OFF AND LOAD, PROCEED TO EERSTERUST VILLAGE DROP OFF AND LOAD ,PROCEED STRAIGHT TO F4 VILLAGE DROP OF AND LOAD, PASS SOUTPAN VILLAGE DROP OFF AND LOAD ,TURN LEFT INTO SOUTPAN ROAD PROCEED STRAIGHT DROP OFF BLOCK V, BLOCK R DROP OFF, TURN RIGHT INTO BLOCK KK DROP OFF PROCEED STRAIGHT TO BLOCK DD DROP OFF BLOCK BB DROP OFF AND TURN LEFT INTO MANGOPE HIGHWAY DROP OFF PROCEED TO MABOPANE RAILWAY MAIN TAXI RANK. RETURN BACK SAME WAY TO KOPANONG SHOPPING COMPLEX
- 1) AOGPGP0127061 2) GUGU MINAH MOLEKOA
 3) 166 KNIGHT STREET, DANVILLE, PRETORIA, 0183

 9
 6708020685089

 4) not available
 New OL

 6)
 5) 1 x 15 (Seating)

 6)
 GPGTSHW912 (18 Jul 2019)
- 7.1.) Proposed List of Routes
- 7.1.1.) Minibus taxi-type service
- 7.1.1.1. DENNEBOOM STATION MAIN TAXI RANK (Origin), Monsterloos (Greater Groblersdal Rural) (Destination) -GPTSH(MALLDTA)2011(1001MY520B5S10170127)FROM DENNEBOOM TAXI RANK VIA TSAMAYA ROAD, TURN LEFT AT HANS STRYDJOM ROAD, PROCEED AND JOIN R573 ROAD, TURN RIGHT AT MOLOTO ROAD, PROCEED STRAIGHT PAST KWAMHLANGA, TURN RIGHT AT MOTETI ROAD PAST PHILADELPHIA HOSPITAL. TURN LEFT AT R25 ROAD, PROCEED RIGHT AT R33 ROAD AND PROCEED PAST GROBLERSOAL THROUGH JAN VAN RIEBECK STREET, TURN LEFT AT MOTETEMA ROAD, PROCEED PAST MOTETEMA, PROCEED PAST TAFELKOP, TURN RIGHT AT R759 ROAD PROCEED AND GET INTO MONSERLUS TAXI RANK, OFFLOAD AND LOAD RETURN BACK TO DENNEBOOM TAXI RANK USING THE SAME ROUTE.
- 7.1.1.2. DENNEBOOM STATION MAIN TAXI RANK (Origin), FALBANK MAIN TAXI RANK* (Destination) -GPTSH(MALLDTA)2008.INP(1001MY10021S00056759)FROM DENNEBOOM STATION MAIN TAXI RANK, LOAD, TURN RIGHT INTO TSAMAYA ROAD, PROCEED AND TURN LEFT INTO HANS STRYDOM STREET, PROCEED STRAIGHT INTO R573, PROCEED AND TURN RIGHT INTO MOLOTO ROAD, PROCEED TO MOLOTO VILLAGE, OFFLOAD, PROCEED AND TURN INTO R568, PROCEED AND TURN LEFT INTO VALBANK ROAD, PROCEED AND TURN RIGHT INTO VALBANK MAIN TAXI RANK. OFFLOAD AND LOAD.

RETURN BACK USING SAME ROUTE

7.1.1.3. DENNEBOOM STATION MAIN TAXI RANK (Origin), BRONKHORSPRUIT MAIN TAXI RANK (Destination) -GPTSH(MALLDTA)2010.INP(1001MY10020800056761)FROM DENNEBOOM STATION MAIN TAXI RANK, LOAD, TURN LEFT INTO MASAKHANE ROAD, PROCEED STRAIGHT INTO WATLOO ROAD, TURN LEFT INTO CHURCH STREET, PROCEED SILVERTON, PROCEED INTO PRETORIA STREET, LOAD, PROCEED AND TURN LEFT INTO KRUGER STREET, PROCEED AND TURN RIGHT INTO BRONKHOSPRUIT MAIN TAXI RANK, OFFLAOD AND LOAD,

RETURN USING THE SAME ROUTE.

7.1.1.4. DENNEBOOM STATION MAIN TAXI RANK (Origin), MACHIDING MAIN TAXI RANK* (Destination) -GPTSH(MALLDTA)2006.INP(1001MY10021Q00056755)FROM DENNEBOOM STATION MAIN TAXI RANK, LOAD, TURN RIGHT INTO TSAMAYA ROAD, TURN LEFT INTO HANS STRYDOM ROAD, PROCEED STRAIGHT INTO R573, PROCEED AND TURN RIGHT INTO MOLOTO ROAD, PROCEED AND PASS KWA MHLANGA, PROCEED AND TURN RIGHT INTO DENILTON TAXI RANK, OFFLOAD ONLY, PROCEED AND TURN RIGHT INTO MOLOTO ROAD, PROCEED AND TURN LEFT INTO MACHIDING ROAD, PROCEED AND TURN RIGHT INTO MOLOTO ROAD, RIGHT INTO DENILTON TAXI RANK, OFFLOAD ONLY, PROCEED AND TURN RIGHT INTO MACHIDING MAIN TAXI RANK, OFFLOAD AND LOAD.

RETURN BACK USING SAME ROUTE:

7.1.1.5. DENNEBOOM STATION MAIN TAXI RANK (Origin), KWANDEBELE – KWA MHLANGA MAIN TAXI RANK* (Destination) - GPTSH(MALLDTA)2007.INP(1001MY10021R00056758)FROM DENNEBOOM STATION MAIN TAXI RANK, LOAD, TURN RIGHT INTO TSAMAYA ROAD, PROCEED AND TURN LEFT INTO HANS STRYDOM ROAD,

PROCEED STRAIGHT R573, PROCEED AND TURN RIGHT INTO MOLOTO ROAD, PROCEED AND TURN LEFT INTO KWA MHLANGA TAXI RANK, OFFLOAD AND LOAD.

RETURN BACK USING SAME ROUTE.

- 7.1.1.6. DENNEBOOM STATION MAIN TAXI RANK (Origin), BELLE OMBRE MAIN TAXI RANK (Destination) -GPTSH(MALLDTA)2001(1001MY1001R900056743)FROM DENNEBOOM STATION MAIN TAXI RANK, LOAD, TURN LEFT INTO TSAMAYA ROAD, PROCEED INTO STORMVOEL ROAD, PROCEED TO WATLOO STATION, OFFLOAD AND LOAD, PROCEED TO EERSTERUS STATION, OFFLOAD AND LOAD, PROCEED TO EASTLY SHOPPING CENTER, OFFLOAD AND LOAD, PROCEED AND TURN LEFT INTO C.R SWART AVENUE, PROCEED TO KILNER PARK SHOPPING CENTER, OFFLOAD AND LOAD, PROCEED AND TURN RIGHT INTO SOUTPANSBERG ROAD, OFFLOAD AND LOAD, PROCEED TO QUEENSWOOD SHOPPING CENTER, OFFLOAD AND LOAD, PROCEED TO RIETEN DALE OLD AGE HOSPITAL, OFFLOAD AND LOAD, PROCEED STRAIGHT INTO DOCTOR SAVAGE ROAD, TURN RIGHT INTO BLOED STREET, PROCEED TO BLOED STREET TAXI RANK, OFFLOAD, PROCEED AND TURN RIGHT INTO JERUSALEM STREET, OFFLOAD, TURN RIGHT INTO BOOM STREET, OFFLOAD, PROCEED TO MARABASTAD/BELLE OMBRE MAIN TAXI RANK, OFFLOAD AND LOAD, RETURN BACK USING THE SAME ROUTE.
- 7.1.1.7. DENNEBOOM STATION MAIN TAXI RANK (Origin), BELLE OMBRE MAIN TAXI RANK (Destination) -GPTSH(MALLDTA)2001.A1(1001MY1001R900056746)FROM DENNEBOOM STATION MAIN TAXI RANK, LOAD, TURN LEFT INTO TSAMAYA ROAD, PROCEED INTO STORMVOEL ROAD, PROCEED TO WATLOO STATION, OFFLOAD AND LOAD, PROCEED TO EERSTERUS STATION, OFFLOAD AND LOAD, PROCEED TO EASTLY SHOPPING CENTER, OFFLOAD AND LOAD, PROCEED AND TURN LEFT INTO C.R SWART AVENUE, PROCEED INTO MICHEAL BRINK STREET, PROCEED TO VILLERIA, DROP OFF AN DLOAD, PROCEED TO GEZINA, DROP OFF AND LOAD, PROCEED AND TURN LEFT INTO HF VERWOERD 9TH AVENUE, DROP OFF AND LOAD, TURN RIGHT INTO DOCTOR SAVAGE ROAD, PROCEED TO HF VERWOERD HOSPITAL, DROP OFF AND LOAD, PROCEED AND TURN RIGHT INTO BLOED STREET, PROCEED TO PRINSLOO TAXI RANK, OFFLOA, PROCEED AND TURN RIGHT INTO JERUSALEM STREET, PROCEED AND TURN RIGHT INTO BOOM STREET, OFFLOAD, PROCEED TO MARABASTAD/BELLE OMBRE MAIN TAXI RANK, OFFLOAD AND LOAD,

RETURN ROUTE:

FROM MARABASTAD/BELLE OMBRE MAIN TAXI RANK, LOAD, TURN LEFT INTO BOOM STREET, TURN LEFT INTO VOORTEKKER ROAD, PROCEED AND TURN RIGHT INTO FREDERIKA STREET, OFFLOAD AND LOAD, TURN RIGHT INTO FRATES STRET, PROCEED AND TURN LEFT INTO MICHAEL BRINK STREET, OFFLOAD AND LOAD,...CONTINUE USING SAME ROUTE AS TAKEN WHEN COMING TO BELLE OMBRE, ALL THE WAY BACK TO DENNEBOOM STATIO MAIN TAXI RANK.

7.1.1.8. DENNEBOOM STATION MAIN TAXI RANK (Origin), Pretorius & Van Der Waldt (Pretorius & Van Der Waldt) (Destination) - GPTSH(MALLDTA)2002(1001MY1000L800056748)FROM DENNEBOOM STATION MAIN TAXI RANK, LOAD, TURN LEFT INTO MASAKHANE ROAD, PROCEED STRAIGHT INTO WATLOO ROAD, TURN RIGHT INTO PRETORIA STREET, PROCEED TO SILVERTON, OFFLOAD AND LOAD, PROCEED STRAIGHT INTO CHURCH STREET, OFFLOAD AND LOAD, PROCEED AND TURN RIGHT INTO VAN DER WALT STREET, OFFLOAD AND LOAD.

RETURN ROUTE:

FROM PRETORIA VAN DER WALT STREET INFORMAL TAXI, LOAD, TURN RIGHT INTO BOOM STREET, TURN RIGHT INTO PRINSLOO STREET, PROCEED AND TURN LEFT INTO CHURCH STREET,...PROCEED USING THE SAME ROUTE BACK TO DENNEBOOM STATION MAIN TAXI RANK.

7.1.1.9. DENNEBOOM STATION MAIN TAXI RANK (Origin), MAMELODI DENNEBOOM TAXI RANK (Destination) -GPTSH(MALLDTA)2003(1001MY1001KB00056749)FROM DENNEBOOM TAXI RANK LOAD AND PROCEED AND TURN RIGHT INTO TSAMAYA, PROCEED AND TURN RIGHT INTO BUFFERZONE SECTION, OFFLOAD AND LOAD, PROCEED TO IKAGENG SECTION, OFFLOAD AND LOAD, PROCEED TO EXTENTION 6, OFFLOAD AND LOAD ALL THE WAY, PROCEED TO EXTENTION 5, OFFLOAD AND LOAD.

RETURN ROUTE, FROM EXTENTION 5 TO DENNEBOOOM, FROM EXTENTION FIVE LOAD, RETURN USING THE SAME ROUTE, LOADING AND OFFLOADNG ALL THE WAY.

7.1.1.1 DENNEBOOM STATION MAIN TAXI RANK (Origin), MAMELODI DENNEBOOM TAXI RANK (Destination) -GPTSH(MALLDTA)2004(1001MY1001KB00056750)FROM DENNEBOOM TAXI RANK , LOAD AND TURN RIGHT INTO TSAMAYA ROAD , OFFLOAD AND LOAD , PROCEED TO MAHUBE VALLEY , TURN RIGHT INTO BOKAMOSO ROAD , OFFLOAD AND LOAD , PROCEED AND TURN RIGHT INTO HECTOR PETERSON STREET , OFFLOAD AND LOAD , PROCEED AND TURN LEFT INTO TSAMAYA ROAD , OFFLOADN AND LOAD ALONG THE WAY ,AND TURN LEFT INTO DENNEBOOM TAXI RANK , OFFLOAD AND LOAD.

RETURN USING SAME ROUTE

- 7.1.1.1 DENNEBOOM STATION MAIN TAXI RANK (Origin), MAMELODI DENNEBOOM TAXI RANK (Destination) -GPTSH(MALLDTA)2005(1001MY1001KB00056751)FROM DENNEBOOM TAXI RANK TURN RIGHT INTO TSAMAYA ROAD, PROCEED AND TURN RIGHT INTO SHILOVANE STREET, PROCEED AND TURN LEFT INTO HANS STRYDOM STREET, PROCEED AND TURN RIGHT INTO HECTOR PETERSON, PROCEED AND PASS PHASE 5 SECTION, PROCEED TO SECTION 11, OFFLOAD AND LOAD, PROCEED TO SECTION EXTENTION 22, OFFLOAD AND LOAD AFTER TRAFFIC CIRCLE MAKE A U-TURN INTO HECTOR PETERSON AND RETURN USING THE SAME ROUTE.
- 7.1.1.1 MAMELODI DENNEBOOM TAXI RANK (Origin), Akasia (Northern Pretoria) (Destination) -GPTSH(MALLDTA)2012(1001KB1201GG00170129)MAMELODI TO WONDERPARK FROM MAMELODI EAST TAXI RANK(MAHUBE) TURN RIGHT INTO HANS STRYDJOM, TURN LEFT INTO BAVIAANSPOORT WEG, PROCEED INTO ZAMBESI DRIVE, PROCEED PASS KOLONADE SHOPPING COMPLEX OFFLOADING, PROCEED PASS SINOVILLE. OFFLOAD AND PROCEED PASS WONDERBOOM STATION, OFFLOAD AND TURN LEFT INTO GERITZ MARITZ STREET, PROCEED AND TURN LEFT INTO BRITS ROAD, PROCEED AND TURN RIGHT INTO WONDERPARK SHOPPING CENTRE. OFFLOAD AND LOAD, RETURN BACK TO MAMELODI EAST (MAHUBE) TAXI RANK USING THE SAME ROUTE.
- 7.1.1.1 MAHUBE VALLEY (MAMELODI EAST) (Origin), CENTURION CBD MAIN TAXI RANK (Destination) -GPTSH(MALLDTA)2114(1000PR1001U900195631)From Mahube Maxcity Taxi Rank turn left to Hans Strydjom Road proceed turn left into Hector Peterson Avenue proceed to Lusaka at Trafic Circle on Konyane Street offload and load and get back to Hector Peterson Road proceed into Hector Peterson Avenue proceed past Kgarara Avenue on the left proceed past Tepanyeko Avenue on the right proceed pick - up at corner at Tshukudu street next to Victory General Dealer proceed past Meetsee - A - Bophelo Primary School on the right proceed past Benjamin Seema street proceed past Maswanganye street proceed past Benjamin Seema street on the right proceed Shubane Street on the left past Napasadi Street on the right proceed past the clinic on the left past Ndwandwa Street on the right past Rev. Smith Street on the right turn left into Hans Strydjom proceed past Shilovane Street proceed past Mohwelere street / Hintercand Avenue and Vista University Campus on the right proceed past Hartherland Landfill Road on the left proceed past Nellmapuis on the right proceed past Alwyn street on the right proceed past Pretoria road (104) proceed and turn right into the N4 Pretoria highway past Gateway industrial park on the right proceed to Simon Vermooten drive off- ramp on the left past Rousseau road off - ramp on the left past Watermeyer street off -ramp on the left proceed past CSIR on the left and turn left into the (N1) Johannesburg proceed past the King highway bridge proceed past Meiring Nause (M6) off - ramp on the laft proceed past Lynnwood road off- ramp on the left past Garsfontein road bridge (M10) proceed past Rigel Avenue off-ramp on the left proceed past OR Tambo International Airport (21) proceed at (M18) Botha Avenue. From (N1) Johannesburg South proceed on (M18) Botha Avenue and turn right into Alexandra roads proceed past Jean Avenue proceed past Agri company offices on the right offload and load proceed and turn left into john Vooster Drive (M17) proceed past the engine garage on the right proceed past the highveld Spar shopping centre on the right offload and load proceed past Golf Estate on the left offload and load proceed past Golf Estate on the left offload and load past Damelin College on the right on the right and proceed past Nellmapius Raod and turn right into South downs Mall drop off and load proceed and back with John Vooster Drive (M17) to the CBD Taxi Rank, Centurion Drop Off. RETURN JOURNEY

Pick- up from the CBD Taxi Rank in Centurion turn right into Lechen Avenue and turn right into South Street past Continental Tyres and Tiger Wheel and tyre and turn right into Heuwel Street proceed and turn left into John Vooster Drive 0(M17) proceed past the Centurion gate Mall and turn left into (N1) Polokwane Highway and proceed in the same route in reverse and drop – off Lusaka at the Traffic Circle on Kenyana street.

7.1.1.1 MAMELODI DENNEBOOM TAXI RANK (Origin), Daveyton Square (Daveyton Square) (Destination) -GPTSH(MALLDTA) 2113(1001KB1000P610195630)From Mahube Maxcity Taxi Rank turn left into M8 proceed to Hans Strydom (Solomon Mahlangu) M10 road load and offload, pass Vista University load and offload proceed to Nellmaphius load and offload proceed to Trade Centre Six Fountains load and offload , proceed turn left into Graham road M6 (Onbekend), proceed pass Silverlakes offload and turn into R25 load and offload , proceed pass Wellbekend Police Station load and offload, turn left into R50 Delmas road proceed and turn right into Hollfontein road proceed into

Ethwathwa proceed into Esselen street load and offload, proceed into the Circle turn left and proceed into SquareTaxi Rank load and offload using the same route back to Mamelodi Maxcity Taxi Rank. On return:From Square Mall Taxi Rank turn right into Esselen street straight to the Circle Jan Heald street proceed straight to Kingsway road and turn right into Pretoria R51, proceed straight into M44 Bronkhorspruit road and turn left into Pamona M32, proceed straight into R24 and turn right, proceed into R21 to N1 North, proceed into N4 East ramp, proceed into Watermeyer off ramp North, proceed straight into Watloo road over Masakhane Bridge into Tsamaya turn right into Denneboom Taxi Rank load and offload, proceed into Tsamaya turn right and proceed to Mahube Maxcity Taxi Rank, turn back using the same route to Daveyton Square Taxi Rank.

Alternative Route

From Square Mall Taxi Rank turn right into Esselen street straight to the Circle Jan Heald street proceed straight to Kingsway road and turn right straight to Springs road R51 turn right into M44 Bronkhorspruit road, turn left into M32 Pamona road, proceed into R23 and proceed into R21 to N1 North, proceed into Stormvoel offramp, proceed and turn right into Stormvoel road, proceed into baviaanspoort and turn left and proceed turn right into Eastlynn Satelite Taxi rank

load and offload, proceed into Stormvoel road proceed load and offload pass Eersterust load and offload, proceed into Denlyn Satelite Taxi Rank load and offload, proceed into Tsamaya road turn right into Denneboom Taxi Rank load and offload, proceed into Tsamaya and turn right, proceed to Mahube Maxcity Taxi Rank.

7.1.1.1 DENNEBOOM STATION MAIN TAXI RANK (Origin), CENTURION CBD MAIN TAXI RANK (Destination) -GPTSH(MALLDTA)2117(1001MY1001U900195637)From DenneboomTaxi rank turn left into Tsamaya Road proceed at Masakhane Bridge ¡V turn left into Watloo road proceed and join Watermeyer road, turn right into N4 highway proceed and turn left into N1 Johannesburg highway ¡V proceed until John Vorster Drive offramp ¡V proceed until Lenchen Avenue North ¡V turn right and turn left into Centurion Taxi Rank and return (Back to Denneboom) turn into South street and turn left into Hendrick Verwoed (R25)street change into John Vorster drive Witbank and proceed / turn left into Watermeyer road ¡V change into Watloo road and turn left into Zasm road into Denneboom Taxi Rank. fæ ALTENATIVE ROAD FROM DENNEBOOM TO CENTURION TAXI RANK

From Denneboom Taxi rank turn left to Tsamaya road, proceed straight to Sternvoort Road _iV turn left into Petrolium road, proceed, turn right to Watloo Road, turn left into Pretoria Road proceed and turn right into Hans Strydjom road _iV proceed straight and join Delmas road join Littleton road _iV turn right into Centurion Taxi rank _iV offload and load turn right into Botha street, again go back to Denneboom Taxi Rank in Mamelodi using the same route. fæ ALTENATIVE ROAD FROM CENTURION TO DENNEBOOM TAXI RANK

Turn left into Botha Ave, proceed turn right into M10, left into Sunderland Ridge, proceed to M10 Garsfontein, proceed pass R21, proceed pass M29 proceed pass M57, proceed pass M50 Delmas Road, proceed pass M33 into Lynwood Ridge, proceed pass M30 into Menlyn proceed pass Gildah Street proceed pass S. T. Barnard Road proceed pass M11 Atterbury Road proceed pass M6 Onbekend Road, proceed pass Silverlake, proceed to Circle pass over N4 Witbank Highway turn into Pretoria Road, proceed turn left into Simon Vermoeten Road ¡V proceed into Watlooo Road and turn into right into Tsamaya Road into Denneboom Taxi Rank.

- 7.1.1.1 Eerste Fabrieke (Eerste Fabrieke Station) (Origin), NELLMAPIUS MAIN TAXI RANK (Destination) -GPTSH(MALLDTA)2116(1000PP1001Q900195635)EERSTE FABRIEKE TAXI RANK TO LUSAKA VIA NELLMAPUIS From Eerste Fabrieke Taxi rank proceed turn left into Alwyn Street load and offload proceed into Traffic circle load and offload turn left into Hanstrydom road load and offload proceed turn right into Hatherley road load and offload proceed into Hatherley Cemetry and surrounding sections (Areas) load and offload turn and return back to Hanstrydom turn right proceed load and offload proceed turn right into Mohwelere Street load and offload proceed turn right to Hanstrydom proceed load and offload into Mahube Valley Maxcity proceed to StoffelPark load and offload return using the same route to Eerste Fabrieke Station.
- 7.1.1.1 MAHUBE VALLEY (MAMELODI EAST) (Origin), Akasia (Northern Pretoria) (Destination) -GPTSH(MALLDTA)2012A1(1000PR1201GG00195633)From Mamelodi East Taxi Rank (Mahube) turn left into Tsamaya Drive proceed at Balebogeng turn right into Cross Street proceed turn left into Ledwaba street proceed turn left into Sibande street proceed turn left into Tsomo Street proceed at the Traffic Circle turn left into Shabangu Street proceed at Maseko temporary allocated Taxi Rank load and turn right into Pitje Street proceed at Traffic Circle turn left into Sekhukhune Street proceed at Traffic Circle turn right into Kubone Street proceed at Traffic Circle turn left into Maphalla Street proceed at Traffic Circle load and turn left into Denneboom Drive proceed turn right at Stormvoel Road proceed turn right Jan Cotzee Street proceed at Spar Shopping Centre offload proceed at Baviaan Road turn right proceed turn left into Zambezi Drive using our original Road to Akasia and back.
- 7.1.1.1 DENNEBOOM/MAMELODI EAST TAXI RANK (Origin), DENNEBOOM/MAMELODI MAIN TAXI RANK (Destination) -GPTSH(MALLDTA)2115(1001QA1001P900195634)Dennboom into Tsamaya road and turn left and proceed into Stormvoel road proceed and pass Eersterus load and offload and proceed straight to East Lynn load and offload and proceed into Traffic Circle turn right into Fry Street proceed and turn left into Benswart Street proceed into Cordonia street offload and load proceed into Waverley Mall load and offload turn left into Heritzog proceed into Frates road and turn left load and offload proceed into Benswart Street turn right load and offload proceed into Voortrekker road load and offload proceed into Lavender road pass Wonderboom Junction load and offload proceed into Fred Nicholson Street load and offload proceed pass Eugen Marais Hospital load and offload proceed cross Voortrekker road load and offload turn right into Hendrick Verwoed Drive proceed and turn left into Benswart road load and offload proceed into Traffic Area and offload turn right into Hendrick Verwoed Drive proceed and turn left into Benswart road load and offload proceed into Fred Nicholson Street boad and offload proceed pass Eugen Marais Hospital load and offload proceed cross Voortrekker road load and offload turn right into Hendrick Verwoed Drive proceed and turn left into Benswart road load and offload proceed into Stormvoel road load and offload proceed pass EastLynn load and offload pass Eersterus load and offload proceed into Denneboom.

1) AOGPGP0127063 2)	TJALE ALFRED MOKHANDA
9	8207045334086

4) not available New OL

6)

3) UNIT 6842 EXT 3, SOSHANGUVE, TSHWANE, 0152 SIMUNYE TAXI ASSOCIATION
5) 1 x 15 (Seating)
Gazette Number: GPGTSHW912 (18 Jul 2019)

7.1.) Proposed List of Routes

7.1.1.) Minibus taxi-type service

7.1.1.1. BELLE OMBRE MAIN TAXI RANK (Origin), Giyani Taxi Rank (Destination) -GPTSH(SITA)3305(1001R95001EP10195971)FROM BELLE OMBRE TAXI RANK LOAD,TURN RIGHT INTO SCHUBART STREET,TURN LEFT INTO SCHOEMAN STREET,PROCEED STRAIGHT AND JOIN N1

NORTH, PROCEED STRAIGHT INTO BAKWENA PLAZA TOLL GATE, PROCEED STAIGHT INTO CAROUSEL PLAZA, TURNLEFT INMTO R101, IN VAN RENSBURG, PROCEED STRAIGHT INTO PHIPHIRUST, PROCEED STRAIGHT ON N1 THROUGH PIETERSBURG, OFF RAMP INTO GROBLERS STREET, TURTNNLEFT INTO MARKET STREET, PROCEED STAIGHT AND JOIN N1, TO MATOKS DROP OFF, AT MASUBELELE TAXI RANK, PROCEED STRAIGHT WITH RAMPOKGOPA ROAD.OFF RAMP INTO MOEKETSI ROAD PROCEED STRAIGHT AND JOIN R81, PROCEED STRAIGHT INTO GIYANE SHELL GARAGE DROP OFF, PROCEED STRAIGHT INTO GIYANE TAXI RANK DROP OFF AND LOAD.

RETURN ROUTE: RETURN BACK SAME ROUTE UNTIL N1, PROCEED STRAIGHT AND JOIN N1, PROCEED STRAIGHT AND JOIN TO BELLE NM2 NORTH, NORTH PRETORIA STREET, TURN LEFT INTYO NELSON MANDELA DRIVE, TURN RIGHT INTO SKINNERT STREET, TURN LEFT INTO ANDRIES STREET, TURN RIGHT INTO SCHEIDING STREET, TURN RIGHT INTO BOSMAN STREET, DROP OFF, TURN LEFT INTO PRETOIUS STREET, TURN RIGHT INTO POT GIETER STREET, DROP OFF AT BELLE OMBRE TAXI RANK.

- 7.1.1.2. HAMMANSKRAAL/KOPANONG MAIN TAXI RANK (Origin), Marapyane (Dr J S Moroka Rural) (Destination) -GPTSH(SITA)3304(1001Q08201M610195969)FROM HAMMANSKRAAL TAXI RANK TURN LEFT INTO MAMAKARA ROAD. TURN LEFT INTO RUSTE IWTER ROAD, TURN RIGHT INTO PANKOP ROAD, OFFLOAD AND PROCEED AND OFFLOAD IN PHAKE, PROCEED TO MAMETHLAKE AND OFFLOAD, PROCEED TO NOKENG AND OFFLOAD, TURN LEFT TOWARDS GA-SEABE AND OFFLOAD, TURN RIGHT TOWARDS GREENSIDE OFFLOAD AND PROCEED TO MARAPYANE, TURN RIGHT INTO MARAPYANE TAXI RANK OOFLOAD AND LOAD. RETURN THE SAME WAY BACK TO HAMMANSKRAAL TAXI RANK.
- 7.1.1.3. HAMMANSKRAAL/KOPANONG MAIN TAXI RANK (Origin), Marapyane (Dr J S Moroka Rural) (Destination) -GPTSH(SITA)3304A(1001Q08201M610196053)FROM HAMMANSKRAAL TAXI RANK TURN LEFT INTO MAMAKARA ROAD. TURN RIGHT INTO R101, PROCEED STRAIGHT AND JOIN PIENAARS, TURN RIGHT INTO RUST DE WINTER ROAD, TURN LEFT INTO PANKOP ROAD, PROCEED STRAIGHT OFF LOADING AND LOAD ALL THE WAY UNTIL MARAPYANE TAXI RANK OFF-LOAD AND LOAD AND BACK THE SAME ROUTE.
- 7.1.1.4. BLOED STREET TAXI RANK (Origin), Esangweni (Esangweni) (Destination) -GTSH(SITA)3307(1001051000JB10197755)FROM BLOED MALL TAXI RANK TURN RIGHT INTO BLOED STR, AND TURN LEFT INTO SCHUBART STR. PROCEED TO CORRECTIONAL SERVICES. PROCEED WITH BEN SCHOEMAN HIGHWAY. JOIN N14, PROCEED INTO N1(JHB) OFF –RAMP INTO ALLAN ROAD. PROCEED INTO MODDERFONTEIN RD. PROCEED AND TURN LEFT INTO E.T MDAKA AVENUE, TURN LEFT INTO MADUNA DRIVE. TURN LEFT INTO NYATHI STR. TURN LEFT INTO ANDREW MAPHETO DRIVE. TURN RIGHT INTO BENDI STR. TURN LEFT INTO THITENG / ESANGWENI TAXI RANK. DROP-OFF AND LOAD.RETURN THE SAME ROUTE.

FROM BLOED TAXI RANK TURN RIGHT INTO BLOED STR, TURN LEFT INTO ANDRIES STR. PROCEED AND TURN RIGHT INTO NELSON MANDELA DRIVE. PROCEED INTO M18 (CENTURION). TURN RIGHT INTO EUFEES RD (M7) IMMEDIATELY TURN LEFT INTO M14. PROCEED INTO N1 (JHB) OFF-RAMP INTO ERASMUS (OLD JHB RD). PROCEED AND TURN RIGHT INTO BRAKFONTEIN RD. (R562). PROCEED AND TURN RIGHT INTO MODDERFONTEIN RD. PROCEED AND TURN LEFT INTO E.T MDAKA AVENUE. TURN LEFT INTO MADUNA DRIVE . TURN LEFT INTO NYATHI STR. TURN LEFT INTO ANDREW MAPHETO DRIVE . TURN RIGHT INTO BENDI STR. TURN LEFT INTO THITENG / ESANGWENI TAXI RANK DROP –OFF AND LOAD.

ALTERNATIVE ROUTE: FROM BLOED MALL TAXI RANK TURN RIGHT INTO BLOED STR, TURN LEFT INTO THABO SEHUME (ANDRIES) STR. PROCEED TO M18 (OLIFANTSFONTEIN RD) TURN RIGHT INTO R562 (MIDRAND). PROCEED AND TURN LEFT INTO INDUSTRIAL RD. PROCEED INTO RTJ NAMANE DR. PROCEED AND RIGHT INTO ANDREW MAPHETO DR. PROCEED AND TURN LEFT INTO BENJAMIN STR. PROCEED AND TURN LEFT INTO THITENG TAXI RANK DROP-OFF AND LOAD.

7.1.1.5. BLOED STREET TAXI RANK (Origin), NATALSPRUIT HOSPITAL TAXI RANK (Destination) -GTSH(SITA)3306(10010510024510197754)FROM BLOED MALL TAXI RANK TURN RIGHT INTO BLOED STR, AND TURN LEFT INTO THABO SEHUME (ANDRIES) STR. PROCEED INTO NELSON MANDELA DRIVE, JOIN M3, JOIN N14 AT THE TRAFFIC LIGHTS TURN RIGHT, IMMEDIATELY TURN LEFT INTO N14. PROCEED INTO N1(JHB) PROCEED ALONG N1 (JHB) INTO N3, TURN LEFT INTO OLD HEIDELBURG RD, AND TURN RIGHT INTO BLACK REEF RD. TURN RIGHT, PROCEED WITH BLACK REEF RD. JOIN KGOTSO STR, PROCEED INTO NATALSPRUIT TAXI RANK DROP –OFF AND LOAD. RETURN THE SAME ROUTE.

ALTERNATIVE ROUTE: FROM BLOED MALL TAXI RANK TURN RIGHT INTO BLOED STR, AND LEFT INTO THABO SEHUME (ANDRIES) STR. PROCEED INTO NELSON MANDELA DRIVE, JOIN R21. PROCEED AND JOIN R24 (JHB) JOIN N3. TURN LEFT INTO OLD HEIDELBURG RD, AND TURN RIGHT INTO BLACK REEF RD, TURN RIGHT . PROCEED WITH BLACK REEF RD. JOIN KGOTSO STR, PROCEED INTO NATALSPRUIT TAXI RANK DROP-OFF AND LOAD.

7.1.1.6. BELLE OMBRE MAIN TAXI RANK (Origin), Hoedspruit (Drakensberg Rural) (Destination) -GPTSH(SITA)3302(1001R95209C510195973)FROM BELLE OMBRE TAXI RANK LOAD,TURN LEFT INTO BOOM STREET, PROCEED AND JOIN EDMOND STREET, TURN RIGHT INTO MANDELA DRIVE, TURN LEFT INTO

SCHOEMAN STREET AD JOIN N14 HIGH WAY TOWARDS WITBANK AND TURN LEFT INTO BELLFAST AND RIHGT INTO DULLSTROOM ROAD AND PROCEED LYDENBURG, PROCEED TO OHRIGSTAD, PROCEED AND PASS THROUGH JG STRYDOM TUNNEL AND LEFT INTO TZANEEN ROAD, TURN LEFT INTO THE OAKS TAXI RANK FOOLOAD AND LOAD, RETURN THE SAME ROUTE UNTIL N4 AND JOIN PRETORIA STREET, TURN LEFT INTO PRISLOO STREET, TURN RIHGT NITO READ STREET, TURN RIGHT INTO WALKER STREET STREET THEN PROCEED INTO AND RIGHT INTO SCHEDING STREET, PROCEED INTO BOSMAN STREET, OFFLOAD AND TURN LEFT INTO BLOED STREET AND RIGHT INTO JERUSALEM STREET, OFFLOAD AND TURN RIGHT INTO BOOM STREET, TURN LEFT INTO POTGIETER STREET AND STRAIGHT INTO BELLE OMBRE TAXI RANK OFFLOAD AND LOAD.

- 7.1.1.7. BELLE OMBRE MAIN TAXI RANK (Origin), Burgersfort Taxi Rank (Destination) -GPTSH(SITA)3401(1001R95000ZA10120851)FROM BELLE OMBRE RANK LOAD, TURN RIGHT INTO SHUBART STREET, TURN LEFT INTO SCHOEMAN STREET AND JOIN N4, PROCEED STRAIGHTAND OFF RAMP IN MIDDLEBURG R35, TURN RIGHT INTO ROSENEKAL OFF LOAD, PROCEED STRAIGHT ON R555, TO STEEL POORT OFF LOAD, TURN RIGHT INTO R37, PROCEED STRAIGHT AND TURN LEFT INTO BURGERSFORT TAXI RANK DROP OFF AND LOAD AND RETURN BACK SAME ROUTE STRAIGHT INTO PRETORUIS STREET TURN LEFT INTO MANDELA STREET AND TURN RIGHT INTO SKINNER STREET, AND TURN RIGHT INTO ANDRIES STREET, TURN RIGHT INTO SCHEIDING STREET,AND TURN RIGHT INTO BOSMAN STREET, OFF LOAD AND TURN LEFT INTO PRETORIUS STREET, TURN RIGHT INTO POTGIETER STREET AND PROCEED STRAIGHT INTO POTGIETER STREET AND PROCEED STRAIGHT INTO BELLE OMBRE TAXI RANK
- 7.1.1.8. BELLE OMBRE MAIN TAXI RANK (Origin), Giyani Taxi Rank (Destination) -GPTSH(SITA)3402(1001R95001EP10120852)FROM GIYANE TAXI RANK LOAD, TURN RIGHT INTO SHIRBART STREET, TURN LEFT INTO SCHOEMAN STREET, JOIN N1 NORTH, PROCEED STRAIGHT INTO BAKWENA PLAZA TOLL GATE, PROCEED STRAIGHT INTO CAROUSEL PLAZA, TURN LEFT INTO R101 IN VAN RENSBURG, PROCEED STRAIGHT INTO PHIPHIRUST, PROCEED ON N1 THROUGH PIETERSBURG, OFF RAMP INTO GROBLERS STREET TURN LEFT INTO MARKET STEET, JOIN N1 STREET TO MATOKS, OFF LOAD AT MASUBELELE TAXI RANK PROCEED STRAIGHT INTO RAMOKGOPA ROAD, OFF RAMP INTO MOEKETSI ROAD, JOIN R81, PROCEED STRAIGHT INTO GIYANE SHELL GARAGE AND PROCEED STRAIGHT INTO GIYANE TAXI RANK OFF LOAD AND LOAD AND RETURN BACK SAME ROUTE UNTIL N1, JOIN N2 NORTH PRETORIA STREET AND TURN LEFT INTO NELSON MANDELA DRIVE, TURN RIGHT INTO SKINNER STREET, TURN LEFT INTO ANDRIES STREET, TURN RIGHT INTO SCHEIDING STREET, TURN RIGH INTO BOSMAN STREET OFF LOAD, TURN LEFT INTO PRETIORIUS STREET, TURN RIGHT INTO POTGIETER STREET, OFF LOAD AT BELLE OMBRE TAXI RANK.
- 7.1.1.9. PRETORIA BLOED STREET MAIN TAXI RANK (Origin), Marapyane (Dr J S Moroka Rural) (Destination) -GPTSH(SITA)3403(10010L8201M610120853)FROM PRETORIA BLOED WEST TAXI RANK LOAD, TURN LEFT INTO VAN DER WALT AND TURN RIGHT INTO BOOM STREET, TURN LEFT INTO DR SALVAGE, PROCEED STRAIGHT INTO SOUTPAN ROAD, TURN LEFT INTO C.R. SWART AVENUE, TURN RIGHT INTO STORMVOEL, TURN LEFT INTO N1 NORTH, OFF RAMP INTO PIENAARS RIVER TURN RIGHT INTO RUST DER VENTER, TURN LEFT INTO VILLAGE, OFF LOAD, PROCEED STRAIGHT UNTIL PHAKE VILLAGE, OFF LOAD PROCEED STRAIGHT UNTIL MAMEHLAKE VILLAGE, OFF LOAD PROCEED STRAIGHT UNTIL NOKANENG VILLAGE OFF LOAD, PROCEED UNTIL SIABE VILLAGE OFF LOAD PROCEED STRAIGHT UNTL NOKANENG VILLAGE OFF LOAD, PROCEED UNTIL SIABE VILLAGE OFF LOAD PROCEED STRAIGHT UNTL NOKANENG VILLAGE OFF LOAD, PROCEED UNTIL SIABE VILLAGE OFF LOAD PROCEED STRAIGHT UNTL NOKANENG VILLAGE OFF LOAD, PROCEED UNTIL SIABE VILLAGE OFF LOAD PROCEED STRAIGHT UNTL NOKANENG VILLAGE OFF LOAD, PROCEED UNTL SIABE VILLAGE OFF LOAD PROCEED STRAIGHT UNTL NOKANENG VILLAGE OFF LOAD, PROCEED UNTIL SIABE VILLAGE OFF LOAD PROCEED STRAIGHT UNTL NOKANENG VILLAGE OFF LOAD, PROCEED STREET TURN RIGHT INTO RIET STREET, TURN RIGHT INTO MARAPIYANE TAXI RANK, OFF LOAD AND LAOD AND RETURN BACK THE SAME ROUT UNTIL PRINSLOO STREET. TURN RIGHT INTO BLOED STREET TURN RIGHT INTO RIET STREET, TURN RIGHT INTO BLOED STREET TURN NIGHT INTO BOSMAN STREET OFF LOAD AND TURN LEFT INTO SCHEIDING STREET AND PROCEED STRAIGHT AND TURN RIGHT INTO JERUSALEM STREET OFF LOAD AND TURN RIGHT INTO BOOM STRRET TURN LEFT INTO POTGIETER STREET, PROCEED INTO BELL OMBRE STREET OFF LOAD AND RETURN TO BOOM STREET TURN RIGHT INTO BLOEDWEST TAXI RANK.

 AOGP(3 not ava 	GP0127081 2) Khomotso Johannes Hlophane 7612126398085 ailable New OL	 3) Stand No 213 B, Itereleng Sec, Mogogelo, 0400 Stinkwater Eersterus Taxi Association 5) 1 x 15 (Seating) Gazette Number: GPGTSHW912 (18 Jul 2019)
7.1.) Pror	posed List of Routes	
, ,	linibus taxi-type service	

7.1.1.1. Kopanong (Kopanong Center(Ruth First Rd)) (Origin), MABOPANE STATION MAIN TAXI RANK (Destination) -GPTSH(SETA)3901(1000NT1001T900151749)FROM KOPANONG SHOPPING COMPLEX TURN LEFT INTO R101, TURN LEFT INTO KUDUBE ROAD, PROCEED AND PASS KANANA OFFLOAD & LOAD, PROCEED AND JOIN DURABUILD ROAD AND PROCEED TO TEMBA MAGISTRATE COURT OFFLOAD AND LOAD, PROCEED TO TEMBA VILLAGE, OFFLOAD AND LOAD, PROCEED TO SEKAMPANENG OFFLODING AND LOAD, PROCEED PASS UNIT 7 DROP OFF AND LOAD,PROCEED TO UNIT D OUTLINE DROP OFF AND LOAD PROCEED STRAIGHT

TO UNIT 5, SURUMANE PASS DILOPYE, STINKWATER, REFENTSE RDP HOUSES, DROP OFF AND LOAD, PROCEED TO MOGOGELO VILLAGE DROP OFF AND LOAD, PROCEED TO EERSTIRUS VILLAGE DROP OFF AND LOAD, PROCEED STRAIGHT TO F4 VILLAGE DROP OFF AND LOAD, PASS SOUTPAN ROAD.

PROCEED DROP OFF @ BLOCK V, BLOCK R DROP OFF ONLY, PROCEED INTO BLOCK FF OUTLINE TURN LEFT INTO SHELL GARAGE DROP OFF ,

PASS BLOCK FF DROP OFF PASS BLOCK GG DROP OFF, TURN RIGHT INTO BLOCK DD DROP OFF, PROCEED TO MASHAMAITE, LEFT TO MANGOPE HIGHWAY TO MABOPANE

- 7.1.1.2. Kopanong (Kopanong Center(Ruth First Rd)) (Origin), MABOPANE STATION MAIN TAXI RANK (Destination) -GPTSH(SETA)3901A1(1000NT1001T900151750)MAIN TAXI RANK FROM KOPANONG SHOPPING COMPLEX TURN LEFT INTO R101,TURN LEFT INTO KUDUBE ROAD PROCEED TO KANANA VILLAGE DROP OF AND LOAD , PROCEED STRAIGHT TO SURUMANE VILLAGE PASS DILOPYE ,STINKWATER VILLAGE ,REFENTSE RDP HOUSES, DROP OFF AND LOAD PROCEED TO MOGOGELO VILLAGE DROP OFF AND LOAD, PROCEED TO EERSTERUST VILLAGE DROP OFF AND LOAD ,PROCEED STRAIGHT TO F4 VILLAGE DROP OF AND LOAD, PASS SOUTPAN VILLAGE DROP OFF AND LOAD ,TURN LEFT INTO SOUTPAN ROAD PROCEED STRAIGHT TO BLOCK DD DROP OFF BLOCK BB DROP OFF, AND TURN RIGHT INTO BLOCK KK DROP OFF PROCEED STRAIGHT TO BLOCK DD DROP OFF BLOCK BD DROP OFF AND TURN LEFT INTO MANGOPE HIGHWAY DROP OFF PROCEED TO MABOPANE RAILWAY MAIN TAXI RANK. RETURN BACK SAME WAY TO KOPANONG SHOPPING COMPLEX
- 7.1.1.3. Kopanong (Kopanong Center(Ruth First Rd)) (Origin), Rosslyn(Main Rank) (Piet Pretorius) (Destination) -GPTSH(SETA)3902(1000NT1000MV00151751)FROM KOPANONG SHOPPING COMPLEX TURN LEFT INTO R101,TURN LEFT INTO KUDUBE ROAD PROCEED TO KANANA VILLAGE DROP OF AND LOAD, PROCEED STRAIGHT TO SUURMAN VILLAGE PASS DILOPYE, STINKWATER VILLAGE, REFENTSE RDP HOUSES, DROP OFF AND LOAD PROCEED TO MOGOGELO VILLAGE DROP OFF AND LOAD, PROCEED TO EERSTERUST VILLAGE DROP OFF AND LOAD, PROCEED STRAIGHT TO F4 VILLAGE DROP OF AND LOAD, PASS SOUTPAN VILLAGE DROP OFF AND LOAD, JURN LEFT INTO SOUTPAN ROAD PROCEED STRAIGHT DROP OFF BLOCK V, BLOCK R DROP OFF, TURN LEFT INTO SOUTPAN ROAD PROCEED STRAIGHT INTO SOSHANGUVE HIGHWAYDROP OFF TURN RIGHT INTO ROSSLYN PIET PRETORIUS MAIN TAXI RANK RETURN BACK SAME WAY TO KOPANONG SHOPPING COMPLEX HAMANKRAAL
- 7.1.1.4. Kopanong (Kopanong Center(Ruth First Rd)) (Origin), Mahikeng Taxi Rank (Destination) -GPTSH(SETA)3903A1(1000NT6000YX10151752)FROM KOPANONG SHOPPING COMPLEX TURN LEFT INTO R101,TURN LEFT INTO KUDUBE ROAD PROCEED TO KANANA VILLAGE DROP OF AND LOAD , PROCEED STRAIGHT TO SUURMAN VILLAGE PASS DILOPYE, STINKWATER VILLAGE , REFENTSE RDP HOUSES, DROP OFF AND LOAD PROCEED TO MOGOGELO VILLAGE DROP OFF AND LOAD, PROCEED TO EERSTERUS VILLAGE DROP OFF AND LOAD ,PROCEED STRAIGHT TO F4 VILLAGE DROP OF AND LOAD, PASS SOUTPAN VILLAGE DROP OFF AND LOAD ,TURN LEFT INTO SOUTPAN ROAD PROCEED STRAIGHT DROP OFF BLOCK V, BLOCK R DROP OFF, TURN LEFT INTO SOUTPAN ROAD PROCEED STRAIGHT INTO SOSHANGUVE HIGHWAY TURN RIGHT INTO ROSSLYN PROCEED STRAIGHT TO BRITS (R526) DROP OFF, PROCEED STRAIGHT TO N4 IN RUSTENBURG DROP OFF,PROCEED AND TURN LEFT INTO MANDELA DRIVE IN MAFIKENG TURN LEFT INTO HATCHARD STREET PROCEED INTO MAFIKENG MAIN TAXI RANK RETURN BACK SAME ROUTE
- 7.1.1.5. Kopanong (Kopanong Center(Ruth First Rd)) (Origin), Mahikeng Taxi Rank (Destination) -GPTSH(SETA)3903(1000NT6000YX10151753)KOPANONG SHOPPING COMPLEX TURN LEFT INTO R101,TURN LEFT INTO KUDUBE ROAD PROCEED TO KANANA VILLAGE DROP OF AND LOAD, PROCEED STRAIGHT TO SUURMAN VILLAGE PASS DILOPYE ,STINKWATER VILLAGE ,REFENTSE RDP HOUSES, DROP OFF AND LOAD PROCEED TO MOGOGELO VILLAGE DROP OFF AND LOAD, PROCEED TO EERSTERUST VILLAGE DROP OFF AND LOAD ,PROCEED STRAIGHT TO F4 VILLAGE DROP OF AND LOAD, PASS SOUTPAN VILLAGE DROP OFF AND LOAD ,TURN LEFT INTO SOUTPAN ROAD PROCEED STRAIGHT DROP OFF BLOCK V, BLOCK R DROP OFF, TURN LEFT INTO SOUTPAN ROAD PROCEED STRAIGHT INTO SOSHANGUVE HIGHWAY TURN RIGHT INTO ROSSLYN PROCEED STRAIGHT TO BRITS (R526) DROP OFF, PROCEED STRAIGHT TO N4 IN RUSTENBURG DROP OFF PASS SWARTREGENS DROP OFF,PASS ZEERUST DROP OFF, PROCCED STRAIGHT TO N4 MAFIKENG DROP OFF TURN RIGHT INTO MANDELA DRIVEDROP OFF TURN LEFT INTO HATCHARD STREET PROCEED INTO MAFIKENG MAIN TAXI RANK RETURN BACK SAME WAY TO KOPANONG SHOPPING COMPLEX (HAMMANSKRAAL)
- 7.1.1.6. STINKWATER (Origin), BLOED STREET TAXI RANK (Destination) -GPTSH(SETA)3904(1001T510010500151754)FROM STINKWATER TEMPORARY ALLOCATION TURN RIGHT INTO MASHIGO GARAGE PROCEED STRAIGHT TO RDP REFENTSE DROP OFF AND LOAD,PASS MOGOGELO DROP OFF AND LOAD, PASS EERSTERUST DROP OFF AND LOAD,F4 DROP OFF AND LOAD,PASS SOUTPAN VILLAGE DROP OFF AND LOAD, PASS SOUTPAN ROAD, PROCEED STRAIGHT INTO PAUL KRUGER STREET DROP OFF, TURN LEFT INTO ANDRIES STREET DROP OFF TURN LEFT INTO VERMUELEN STREET TURN LEFT INTO BEATRIX STREET, TURN LEFT INTO SOUTPANSBERG- WEG ROAD PROCEED STRAIGHT INTO BLOED MAIN TAXI RANK, RETURN BACK SAME ROUTE TO STINKWATER TEMPORARY ALLOCATION

- 7.1.1.7. STINKWATER (Origin), BLOED STREET TAXI RANK (Destination) GPTSH(SETA)3904 A1(1001T510010500151755)FROM STINKWATER TEMPORARY ALLOCATION TURN RIGHT INTO MASHIGO GARAGE PROCEED STRAIGHT TO RDP REFENTSE DROP OFF AND LOAD PROCEED STRAIGHT TO DILOPYE VILLAGE LOAD PASS SUURMAN VILLAGE LOAD,SEKAMPANENG VILLAGE LOAD,THAMBO VILLE LOAD ,TURN RIGHT INTO DURABUILD ROAD LOAD,PROCEED AND TURN RIGHT INTO KANANA VILLAGE LOAD, PROCEED TO R101 ROAD DROP OFF ONLY, TURN RIGHT INTO PAUL KRUGER DROP OFF TURN LEFT INTO BOOM STREET DROP OFF, TURN RIGHT INTO SURBTH STREET, TURN LEFT INTO VERMUELEN DROP OFF ONLY,TURN LEFT INTO DU-TOIT STREET TURN LEFT INTO BLOED STREET TURN RIGHT INTO POTGIETER STREET, PROCEED STRAIGHT INTO
- 7.1.1.8. STINKWATER (Origin), BELLE OMBRE MAIN TAXI RANK (Destination) -GPTSH(SETA)3905(1001T51001R900151757)FROM STINKWATER TEMPORARY ALLOCATION TURN RIGHT INTO MASHIGO GARAGE PROCEED STRAIGHT TO RDP REFENTSE DROP OFF AND LOAD PROCEED STRAIGHT TO DILOPYE VILLAGE LOAD PASS SUURMAN VILLAGE LOAD,SEKAMPANENG VILLAGE LOAD,THAMBO VILLE LOAD ,TURN RIGHT INTO DURABUILD ROAD LOAD,PROCEED AND TURN RIGHT INTO KANANA VILLAGE LOAD, PROCEED TO R101 ROAD DROP OFF ONLY, TURN RIGHT INTO PAUL KRUGER DROP OFF TURN LEFT INTO BOOM STREET DROP OFF, TURN RIGHT INTO SURBTH STREET, TURN LEFT INTO VERMUELEN DROP OFF ONLY,TURN LEFT DU-TOIT STREET TURN LEFT INTO BLOED STREET AND BLOED STREET TAXI RANK TURN RIGHT INTO POTGIETER STREET,INTO BELLE OMBRE TAXI RANK AND RETURN THE SAME ROUTE TO STINKWATER.

1) AOGPGP012708	1 2) Khomotso Johannes Hlophane	 Stand No 213 B, Itereleng Sec, Mogogelo, 0400
5	7612126398085	Stinkwater Eersterus Taxi Association
 4) not available 6) 	New OL	5) 1 x 15 (Seating) Gazette Number: GPGTSHW912 (18 Jul 2019)

7.1.) Proposed List of Routes

7.1.1.) Minibus taxi-type service

7.1.1.1. STINKWATER (Origin), BLOED STREET TAXI RANK (Destination) - GPTSH(SETA)3904 A1(1001T510010500151755)FROM STINKWATER TEMPORARY ALLOCATION TURN RIGHT INTO MASHIGO GARAGE PROCEED STRAIGHT TO RDP REFENTSE DROP OFF AND LOAD PROCEED STRAIGHT TO DILOPYE VILLAGE LOAD PASS SUURMAN VILLAGE LOAD,SEKAMPANENG VILLAGE LOAD,THAMBO VILLE LOAD ,TURN RIGHT INTO DURABUILD ROAD LOAD,PROCEED AND TURN RIGHT INTO KANANA VILLAGE LOAD, PROCEED TO R101 ROAD DROP OFF ONLY, TURN RIGHT INTO PAUL KRUGER DROP OFF TURN LEFT INTO BOOM STREET DROP OFF, TURN RIGHT INTO SURBTH STREET, TURN LEFT INTO VERMUELEN DROP OFF ONLY,TURN LEFT INTO DU-TOIT STREET TURN LEFT INTO BLOED STREET TURN RIGHT INTO POTGIETER STREET, PROCEED STRAIGHT INTO

- 7.1.1.2. STINKWATER (Origin), BELLE OMBRE MAIN TAXI RANK (Destination) -GPTSH(SETA)3905(1001T51001R900151757)FROM STINKWATER TEMPORARY ALLOCATION TURN RIGHT INTO MASHIGO GARAGE PROCEED STRAIGHT TO RDP REFENTSE DROP OFF AND LOAD PROCEED STRAIGHT TO DILOPYE VILLAGE LOAD PASS SUURMAN VILLAGE LOAD,SEKAMPANENG VILLAGE LOAD,THAMBO VILLE LOAD ,TURN RIGHT INTO DURABUILD ROAD LOAD,PROCEED AND TURN RIGHT INTO KANANA VILLAGE LOAD, PROCEED TO R101 ROAD DROP OFF ONLY, TURN RIGHT INTO PAUL KRUGER DROP OFF TURN LEFT INTO BOOM STREET DROP OFF, TURN RIGHT INTO SURBTH STREET, TURN LEFT INTO VERMUELEN DROP OFF ONLY,TURN LEFT DU-TOIT STREET TURN LEFT INTO RIGHT INTO POTGIETER STREET,INTO BELLE OMBRE TAXI RANK AND RETURN THE SAME ROUTE TO STINKWATER.
- 7.1.1.3. Kopanong (Kopanong Center(Ruth First Rd)) (Origin), Mahikeng Taxi Rank (Destination) -GPTSH(SETA)3903(1000NT6000YX10151753)KOPANONG SHOPPING COMPLEX TURN LEFT INTO R101,TURN LEFT INTO KUDUBE ROAD PROCEED TO KANANA VILLAGE DROP OF AND LOAD, PROCEED STRAIGHT TO SUURMAN VILLAGE PASS DILOPYE ,STINKWATER VILLAGE ,REFENTSE RDP HOUSES, DROP OFF AND LOAD PROCEED TO MOGOGELO VILLAGE DROP OFF AND LOAD, PROCEED TO EERSTERUST VILLAGE DROP OFF AND LOAD ,PROCEED STRAIGHT TO F4 VILLAGE DROP OF AND LOAD, PASS SOUTPAN VILLAGE DROP OFF AND LOAD ,TURN LEFT INTO SOUTPAN ROAD PROCEED STRAIGHT DROP OFF BLOCK V, BLOCK R DROP OFF, TURN LEFT INTO SOUTPAN ROAD PROCEED STRAIGHT INTO SOSHANGUVE HIGHWAY TURN RIGHT INTO ROSSLYN PROCEED STRAIGHT TO BRITS (R526) DROP OFF, PROCEED STRAIGHT TO N4 IN RUSTENBURG DROP OFF PASS SWARTREGENS DROP OFF,PASS ZEERUST DROP OFF, PROCCED STRAIGHT TO N4 MAFIKENG DROP OFF TURN RIGHT INTO MANDELA DRIVEDROP OFF TURN LEFT INTO HATCHARD STREET PROCEED INTO MAFIKENG MAIN TAXI RANK RETURN BACK SAME WAY TO KOPANONG SHOPPING COMPLEX (HAMMANSKRAAL)
- 7.1.1.4. STINKWATER (Origin), BLOED STREET TAXI RANK (Destination) -GPTSH(SETA)3904(1001T51001O500151754)FROM STINKWATER TEMPORARY ALLOCATION TURN RIGHT INTO

MASHIGO GARAGE PROCEED STRAIGHT TO RDP REFENTSE DROP OFF AND LOAD.PASS MOGOGELO DROP OFF AND LOAD, PASS EERSTERUST DROP OFF AND LOAD, F4 DROP OFF AND LOAD, PASS SOUTPAN VILLAGE DROP OFF AND LOAD, PASS SOUTPAN ROAD, PROCEED STRAIGHT INTO PAUL KRUGER STREET DROP OFF, TURN LEFT INTO ANDRIES STREET DROP OFF TURN LEFT INTO VERMUELEN STREET TURN LEFT INTO BEATRIX STREET, TURN LEFT INTO SOUTPANSBERG- WEG ROAD PROCEED STRAIGHT INTO BLOED MAIN TAXI RANK, RETURN BACK SAME ROUTE TO STINKWATER TEMPORARY ALLOCATION

- 7.1.1.5. Kopanong (Kopanong Center(Ruth First Rd)) (Origin), Rosslyn(Main Rank) (Piet Pretorius) (Destination) -GPTSH(SETA)3902(1000NT1000MV00151751)FROM KOPANONG SHOPPING COMPLEX TURN LEFT INTO R101, TURN LEFT INTO KUDUBE ROAD PROCEED TO KANANA VILLAGE DROP OF AND LOAD , PROCEED STRAIGHT TO SUURMAN VILLAGE PASS DILOPYE ,STINKWATER VILLAGE ,REFENTSE RDP HOUSES, DROP OFF AND LOAD PROCEED TO MOGOGELO VILLAGE DROP OFF AND LOAD, PROCEED TO EERSTERUST VILLAGE DROP OFF AND LOAD , PROCEED STRAIGHT TO F4 VILLAGE DROP OF AND LOAD, PASS SOUTPAN VILLAGE DROP OFF AND LOAD , TURN LEFT INTO SOUTPAN ROAD PROCEED STRAIGHT DROP OFF BLOCK V, BLOCK R DROP OFF, TURN LEFT INTO SOUTPAN ROAD PROCEED STRAIGHT INTO SOSHANGUVE HIGHWAYDROP OFF TURN RIGHT INTO ROSSLYN PIET PRETORIUS MAIN TAXI RANK RETURN BACK SAME WAY TO KOPANONG SHOPPING COMPLEX HAMANKRAAL
- 7.1.1.6. Kopanong (Kopanong Center(Ruth First Rd)) (Origin), Mahikeng Taxi Rank (Destination) -GPTSH(SETA)3903A1(1000NT6000YX10151752)FROM KOPANONG SHOPPING COMPLEX TURN LEFT INTO R101, TURN LEFT INTO KUDUBE ROAD PROCEED TO KANANA VILLAGE DROP OF AND LOAD , PROCEED STRAIGHT TO SUURMAN VILLAGE PASS DILOPYE, STINKWATER VILLAGE , REFENTSE RDP HOUSES, DROP OFF AND LOAD PROCEED TO MOGOGELO VILLAGE DROP OFF AND LOAD, PROCEED TO EERSTERUS VILLAGE DROP OFF AND LOAD , PROCEED STRAIGHT TO F4 VILLAGE DROP OF AND LOAD, PASS SOUTPAN VILLAGE DROP OFF AND LOAD , TURN LEFT INTO SOUTPAN ROAD PROCEED STRAIGHT DROP OFF BLOCK V. BLOCK R DROP OFF. TURN LEFT INTO SOUTPAN ROAD PROCEED STRAIGHT INTO SOSHANGUVE HIGHWAY TURN RIGHT INTO ROSSLYN PROCEED STRAIGHT TO BRITS (R526) DROP OFF, PROCEED STRAIGHT TO N4 IN RUSTENBURG DROP OFF, PROCEED AND TURN LEFT INTO KOSTER ROAD DROP OFF ONLY PROCEED TO LUCHTENBURG DROP OFF PROCEED STRAIGHT INTO MANDELA DRIVE IN MAFIKENG TURN LEFT INTO HATCHARD STREET PROCEED INTO MAFIKENG MAIN TAXI RANK RETURN BACK SAME ROUTE

7.1.1.7. Kopanong (Kopanong Center(Ruth First Rd)) (Origin), MABOPANE STATION MAIN TAXI RANK (Destination) -GPTSH(SETA)3901(1000NT1001T900151749)FROM KOPANONG SHOPPING COMPLEX TURN LEFT INTO R101, TURN LEFT INTO KUDUBE ROAD, PROCEED AND PASS KANANA OFFLOAD & LOAD, PROCEED AND JOIN DURABUILD ROAD AND PROCEED TO TEMBA MAGISTRATE COURT OFFLOAD AND LOAD, PROCEED TO TEMBA VILLAGE, OFFLOAD AND LOAD, PROCEED TO SEKAMPANENG OFFLODING AND LOAD, PROCEED PASS UNIT 7 DROP OFF AND LOAD, PROCEED TO UNIT D OUTLINE DROP OFF AND LOAD PROCEED STRAIGHT TO UNIT 5, SURUMANE PASS DILOPYE, STINKWATER, REFENTSE RDP HOUSES, DROP OFF AND LOAD, PROCEED TO MOGOGELO VILLAGE DROP OFF AND LOAD, PROCEED TO EERSTIRUS VILLAGE DROP OFF AND LOAD, PROCEED STRAIGHT TO F4 VILLAGE DROP OFF AND LOAD, PASS SOUTPAN ROAD, PROCEED DROP OFF @ BLOCK V, BLOCK R DROP OFF ONLY, PROCEED INTO BLOCK FF OUTLINE TURN LEFT INTO SHELL GARAGE DROP OFF PASS BLOCK FF DROP OFF PASS BLOCK GG DROP OFF, TURN RIGHT INTO BLOCK DD DROP OFF, PROCEED TO MASHAMAITE, LEFT TO MANGOPE HIGHWAY TO MABOPANE

7.1.1.8. Kopanong (Kopanong Center(Ruth First Rd)) (Origin), MABOPANE STATION MAIN TAXI RANK (Destination) -GPTSH(SETA)3901A1(1000NT1001T900151750)MAIN TAXI RANK FROM KOPANONG SHOPPING COMPLEX TURN LEFT INTO R101, TURN LEFT INTO KUDUBE ROAD PROCEED TO KANANA VILLAGE DROP OF AND LOAD . PROCEED STRAIGHT TO SURUMANE VILLAGE PASS DILOPYE ,STINKWATER VILLAGE ,REFENTSE RDP HOUSES, DROP OFF AND LOAD PROCEED TO MOGOGELO VILLAGE. DROP OFF AND LOAD, PROCEED TO EERSTERUST VILLAGE DROP OFF AND LOAD .PROCEED STRAIGHT TO F4 VILLAGE DROP OF AND LOAD. PASS SOUTPAN VILLAGE DROP OFF AND LOAD , TURN LEFT INTO SOUTPAN ROAD PROCEED STRAIGHT DROP OFF BLOCK V, BLOCK R DROP OFF, TURN RIGHT INTO BLOCK KK DROP OFF PROCEED STRAIGHT TO BLOCK DD DROP OFF BLOCK BB DROP OFF AND TURN LEFT INTO MANGOPE HIGHWAY DROP OFF PROCEED TO MABOPANE RAILWAY MAIN TAXI RANK. RETURN BACK SAME WAY TO KOPANONG SHOPPING COMPLEX

1) AOGPGP0127081 2) Khomotso Johannes Hlophane

7 7612126398085 New OL

4) not available

6)

3) Stand No 213 B, Itereleng Sec, Mogogelo, 0400 Stinkwater Eersterus Taxi Association 5) 1 x 15 (Seating) Gazette Number: GPGTSHW912 (18 Jul 2019)

7.1.) Proposed List of Routes

7.1.1.) Minibus taxi-type service

- 7.1.1.1. Kopanong (Kopanong Center(Ruth First Rd)) (Origin), MABOPANE STATION MAIN TAXI RANK (Destination) -GPTSH(SETA)3901A1(1000NT1001T900151750)MAIN TAXI RANK FROM KOPANONG SHOPPING COMPLEX TURN LEFT INTO R101,TURN LEFT INTO KUDUBE ROAD PROCEED TO KANANA VILLAGE DROP OF AND LOAD , PROCEED STRAIGHT TO SURUMANE VILLAGE PASS DILOPYE ,STINKWATER VILLAGE ,REFENTSE RDP HOUSES, DROP OFF AND LOAD PROCEED TO MOGOGELO VILLAGE DROP OFF AND LOAD, PROCEED TO EERSTERUST VILLAGE DROP OFF AND LOAD ,PROCEED STRAIGHT TO F4 VILLAGE DROP OF AND LOAD, PASS SOUTPAN VILLAGE DROP OFF AND LOAD ,TURN LEFT INTO SOUTPAN ROAD PROCEED STRAIGHT DROP OFF BLOCK V, BLOCK R DROP OFF, TURN RIGHT INTO BLOCK KK DROP OFF PROCEED STRAIGHT TO BLOCK DD DROP OFF BLOCK BB DROP OFF AND TURN LEFT INTO MANGOPE HIGHWAY DROP OFF PROCEED TO MABOPANE RAILWAY MAIN TAXI RANK. RETURN BACK SAME WAY TO KOPANONG SHOPPING COMPLEX
- 7.1.1.2. Kopanong (Kopanong Center(Ruth First Rd)) (Origin), MABOPANE STATION MAIN TAXI RANK (Destination) -GPTSH(SETA)3901(1000NT1001T900151749)FROM KOPANONG SHOPPING COMPLEX TURN LEFT INTO R101, TURN LEFT INTO KUDUBE ROAD, PROCEED AND PASS KANANA OFFLOAD & LOAD, PROCEED AND JOIN DURABUILD ROAD AND PROCEED TO TEMBA MAGISTRATE COURT OFFLOAD AND LOAD, PROCEED TO TEMBA VILLAGE, OFFLOAD AND LOAD, PROCEED TO SEKAMPANENG OFFLODING AND LOAD, PROCEED PASS UNIT 7 DROP OFF AND LOAD,PROCEED TO UNIT D OUTLINE DROP OFF AND LOAD PROCEED STRAIGHT TO UNIT 5,SURUMANE PASS DILOPYE,STINKWATER ,REFENTSE RDP HOUSES, DROP OFF AND LOAD, PROCEED TO EERSTIRUS VILLAGE DROP OFF AND LOAD, PROCEED STRAIGHT TO F4 VILLAGE DROP OFF AND LOAD, PASS SOUTPAN ROAD, PROCEED TO EERSTIRUS VILLAGE DROP OFF AND LOAD, PROCEED INTO BLOCK FF OUTLINE TURN LEFT INTO SHELL GARAGE DROP OFF, PASS BLOCK FF DROP OFF PASS BLOCK GG DROP OFF, TURN RIGHT INTO BLOCK DD DROP OFF, PROCEED TO MASHAMAITE, LEFT TO MANGOPE HIGHWAY TO MABOPANE
- 7.1.1.3. Kopanong (Kopanong Center(Ruth First Rd)) (Origin), Mahikeng Taxi Rank (Destination) -GPTSH(SETA)3903A1(1000NT6000YX10151752)FROM KOPANONG SHOPPING COMPLEX TURN LEFT INTO R101,TURN LEFT INTO KUDUBE ROAD PROCEED TO KANANA VILLAGE DROP OF AND LOAD , PROCEED STRAIGHT TO SUURMAN VILLAGE PASS DILOPYE, STINKWATER VILLAGE , REFENTSE RDP HOUSES, DROP OFF AND LOAD PROCEED TO MOGOGELO VILLAGE DROP OFF AND LOAD, PROCEED TO EERSTERUS VILLAGE DROP OFF AND LOAD ,PROCEED STRAIGHT TO F4 VILLAGE DROP OF AND LOAD, PASS SOUTPAN VILLAGE DROP OFF AND LOAD ,TURN LEFT INTO SOUTPAN ROAD PROCEED STRAIGHT DROP OFF BLOCK V, BLOCK R DROP OFF, TURN LEFT INTO SOUTPAN ROAD PROCEED STRAIGHT INTO SOSHANGUVE HIGHWAY TURN RIGHT INTO ROSSLYN PROCEED STRAIGHT TO BRITS (R526) DROP OFF, PROCEED STRAIGHT TO N4 IN RUSTENBURG DROP OFF,PROCEED AND TURN LEFT INTO KOSTER ROAD DROP OFF ONLY PROCEED TO LUCHTENBURG DROP OFF PROCEED STRAIGHT INTO MANDELA DRIVE IN MAFIKENG TURN LEFT INTO HATCHARD STREET PROCEED INTO MAFIKENG MAIN TAXI RANK RETURN BACK SAME ROUTE
- 7.1.1.4. Kopanong (Kopanong Center(Ruth First Rd)) (Origin), Rosslyn(Main Rank) (Piet Pretorius) (Destination) -GPTSH(SETA)3902(1000NT1000MV00151751)FROM KOPANONG SHOPPING COMPLEX TURN LEFT INTO R101,TURN LEFT INTO KUDUBE ROAD PROCEED TO KANANA VILLAGE DROP OF AND LOAD, PROCEED STRAIGHT TO SUURMAN VILLAGE PASS DILOPYE, STINKWATER VILLAGE, REFENTSE RDP HOUSES, DROP OFF AND LOAD PROCEED TO MOGOGELO VILLAGE DROP OFF AND LOAD, PROCEED TO EERSTERUST VILLAGE DROP OFF AND LOAD, PROCEED STRAIGHT TO F4 VILLAGE DROP OF AND LOAD, PASS SOUTPAN VILLAGE DROP OFF AND LOAD, TURN LEFT INTO SOUTPAN ROAD PROCEED STRAIGHT DROP OFF BLOCK V, BLOCK R DROP OFF, TURN LEFT INTO SOUTPAN ROAD PROCEED STRAIGHT INTO SOSHANGUVE HIGHWAYDROP OFF TURN RIGHT INTO ROSSLYN PIET PRETORIUS MAIN TAXI RANK RETURN BACK SAME WAY TO KOPANONG SHOPPING COMPLEX HAMANKRAAL
- 7.1.1.5. STINKWATER (Origin), BLOED STREET TAXI RANK (Destination) -GPTSH(SETA)3904(1001T510010500151754)FROM STINKWATER TEMPORARY ALLOCATION TURN RIGHT INTO MASHIGO GARAGE PROCEED STRAIGHT TO RDP REFENTSE DROP OFF AND LOAD,PASS MOGOGELO DROP OFF AND LOAD, PASS EERSTERUST DROP OFF AND LOAD,F4 DROP OFF AND LOAD,PASS SOUTPAN VILLAGE DROP OFF AND LOAD, PASS SOUTPAN ROAD, PROCEED STRAIGHT INTO PAUL KRUGER STREET DROP OFF, TURN LEFT INTO ANDRIES STREET DROP OFF TURN LEFT INTO VERMUELEN STREET TURN LEFT INTO BEATRIX STREET, TURN LEFT INTO SOUTPANSBERG- WEG ROAD PROCEED STRAIGHT INTO BLOED MAIN TAXI RANK, RETURN BACK SAME ROUTE TO STINKWATER TEMPORARY ALLOCATION
- 7.1.1.6. Kopanong (Kopanong Center(Ruth First Rd)) (Origin), Mahikeng Taxi Rank (Destination) -GPTSH(SETA)3903(1000NT6000YX10151753)KOPANONG SHOPPING COMPLEX TURN LEFT INTO R101,TURN LEFT INTO KUDUBE ROAD PROCEED TO KANANA VILLAGE DROP OF AND LOAD, PROCEED STRAIGHT TO SUURMAN VILLAGE PASS DILOPYE ,STINKWATER VILLAGE ,REFENTSE RDP HOUSES, DROP OFF AND LOAD PROCEED TO MOGOGELO VILLAGE DROP OFF AND LOAD, PROCEED TO EERSTERUST VILLAGE DROP OFF

AND LOAD ,PROCEED STRAIGHT TO F4 VILLAGE DROP OF AND LOAD, PASS SOUTPAN VILLAGE DROP OFF AND LOAD ,TURN LEFT INTO SOUTPAN ROAD PROCEED STRAIGHT DROP OFF BLOCK V, BLOCK R DROP OFF, TURN LEFT INTO SOUTPAN ROAD PROCEED STRAIGHT INTO SOSHANGUVE HIGHWAY TURN RIGHT INTO ROSSLYN PROCEED STRAIGHT TO BRITS (R526) DROP OFF, PROCEED STRAIGHT TO N4 IN RUSTENBURG DROP OFF PASS SWARTREGENS DROP OFF,PASS ZEERUST DROP OFF, PROCCED STRAIGHT TO N4 MAFIKENG DROP OFF TURN RIGHT INTO MANDELA DRIVEDROP OFF TURN LEFT INTO HATCHARD STREET PROCEED INTO MAFIKENG MAIN TAXI RANK RETURN BACK SAME WAY TO KOPANONG SHOPPING COMPLEX (HAMMANSKRAAL)

- 7.1.1.7. STINKWATER (Origin), BELLE OMBRE MAIN TAXI RANK (Destination) -GPTSH(SETA)3905(1001T51001R900151757)FROM STINKWATER TEMPORARY ALLOCATION TURN RIGHT INTO MASHIGO GARAGE PROCEED STRAIGHT TO RDP REFENTSE DROP OFF AND LOAD PROCEED STRAIGHT TO DILOPYE VILLAGE LOAD PASS SUURMAN VILLAGE LOAD,SEKAMPANENG VILLAGE LOAD,THAMBO VILLE LOAD ,TURN RIGHT INTO DURABUILD ROAD LOAD,PROCEED AND TURN RIGHT INTO KANANA VILLAGE LOAD, PROCEED TO R101 ROAD DROP OFF ONLY, TURN RIGHT INTO PAUL KRUGER DROP OFF TURN LEFT INTO BOOM STREET DROP OFF, TURN RIGHT INTO SURBTH STREET, TURN LEFT INTO VERMUELEN DROP OFF ONLY,TURN LEFT DU-TOIT STREET TURN LEFT INTO BLOED STREET AND BLOED STREET TAXI RANK TURN RIGHT INTO POTGIETER STREET,INTO BELLE OMBRE TAXI RANK AND RETURN THE SAME ROUTE TO STINKWATER.
- 7.1.1.8. STINKWATER (Origin), BLOED STREET TAXI RANK (Destination) GPTSH(SETA)3904 A1(1001T510010500151755)FROM STINKWATER TEMPORARY ALLOCATION TURN RIGHT INTO MASHIGO GARAGE PROCEED STRAIGHT TO RDP REFENTSE DROP OFF AND LOAD PROCEED STRAIGHT TO DILOPYE VILLAGE LOAD PASS SUURMAN VILLAGE LOAD,SEKAMPANENG VILLAGE LOAD,THAMBO VILLE LOAD ,TURN RIGHT INTO DURABUILD ROAD LOAD,PROCEED AND TURN RIGHT INTO KANANA VILLAGE LOAD, PROCEED TO R101 ROAD DROP OFF ONLY, TURN RIGHT INTO PAUL KRUGER DROP OFF TURN LEFT INTO BOOM STREET DROP OFF, TURN RIGHT INTO SURBTH STREET, TURN LEFT INTO VERMUELEN DROP OFF ONLY,TURN LEFT INTO DU-TOIT STREET TURN LEFT INTO BLOED STREET TURN RIGHT INTO POTGIETER STREET, PROCEED STRAIGHT INTO

5) 1 x 21 (Seating)

3) 646 EXT 1, EKANGALA, BRONKHORSPRUIT, 1020 Mamelodi Local Long Distance Taxi Association

Gazette Number: GPGTSHW912 (18 Jul 2019)

1) AOGPGP0127091 2)	E.	MAVUSO 5202015209080
---------------------	----	----------------------

9

4) not available New OL

6)

- 7.1.) Proposed List of Routes
- 7.1.1.) Minibus taxi-type service
- 7.1.1.1. DENNEBOOM STATION MAIN TAXI RANK (Origin), BELLE OMBRE MAIN TAXI RANK (Destination) -GPTSH(MALLDTA)2001(1001MY1001R900056743)FROM DENNEBOOM STATION MAIN TAXI RANK, LOAD, TURN LEFT INTO TSAMAYA ROAD, PROCEED INTO STORMVOEL ROAD, PROCEED TO WATLOO STATION, OFFLOAD AND LOAD, PROCEED TO EERSTERUS STATION, OFFLOAD AND LOAD, PROCEED TO EASTLY SHOPPING CENTER, OFFLOAD AND LOAD, PROCEED AND TURN LEFT INTO C.R SWART AVENUE, PROCEED TO KILNER PARK SHOPPING CENTER, OFFLOAD AND LOAD, PROCEED AND TURN RIGHT INTO SOUTPANSBERG ROAD, OFFLOAD AND LOAD, PROCEED TO QUEENSWOOD SHOPPING CENTER, OFFLOAD AND LOAD, PROCEED TO RIETEN DALE OLD AGE HOSPITAL, OFFLOAD AND LOAD, PROCEED STRAIGHT INTO DOCTOR SAVAGE ROAD, TURN RIGHT INTO BLOED STREET, PROCEED TO BLOED STREET TAXI RANK, OFFLOAD, PROCEED AND TURN RIGHT INTO JERUSALEM STREET, OFFLOAD, TURN RIGHT INTO BOOM STREET, OFFLOAD, PROCEED TO MARABASTAD/BELLE OMBRE MAIN TAXI RANK, OFFLOAD AND LOAD, RETURN BACK USING THE SAME ROUTE.
- 7.1.1.2. DENNEBOOM STATION MAIN TAXI RANK (Origin), MAMELODI DENNEBOOM TAXI RANK (Destination) -GPTSH(MALLDTA)2005(1001MY1001KB00056751)FROM DENNEBOOM TAXI RANK TURN RIGHT INTO TSAMAYA ROAD, PROCEED AND TURN RIGHT INTO SHILOVANE STREET, PROCEED AND TURN LEFT INTO HANS STRYDOM STREET, PROCEED AND TURN RIGHT INTO HECTOR PETERSON, PROCEED AND PASS PHASE 5 SECTION, PROCEED TO SECTION 11, OFFLOAD AND LOAD, PROCEED TO SECTION EXTENTION 22, OFFLOAD AND LOAD AFTER TRAFFIC CIRCLE MAKE A U-TURN INTO HECTOR PETERSON AND RETURN USING THE SAME ROUTE.
- 7.1.1.3. DENNEBOOM STATION MAIN TAXI RANK (Origin), BELLE OMBRE MAIN TAXI RANK (Destination) -GPTSH(MALLDTA)2001.A1(1001MY1001R900056746)FROM DENNEBOOM STATION MAIN TAXI RANK, LOAD, TURN LEFT INTO TSAMAYA ROAD, PROCEED INTO STORMVOEL ROAD, PROCEED TO WATLOO STATION, OFFLOAD AND LOAD, PROCEED TO EERSTERUS STATION, OFFLOAD AND LOAD, PROCEED TO EASTLY

SHOPPING CENTER, OFFLOAD AND LOAD, PROCEED AND TURN LEFT INTO C.R SWART AVENUE, PROCEED INTO MICHEAL BRINK STREET, PROCEED TO VILLERIA, DROP OFF AN DLOAD, PROCEED TO GEZINA, DROP OFF AND LOAD, PROCEED AND TURN LEFT INTO HF VERWOERD 9TH AVENUE, DROP OFF AND LOAD, TURN RIGHT INTO DOCTOR SAVAGE ROAD, PROCEED TO HF VERWOERD HOSPITAL, DROP OFF AND LOAD, PROCEED AND TURN RIGHT INTO BLOED STREET, PROCEED TO PRINSLOO TAXI RANK, OFFLOA, PROCEED AND TURN RIGHT INTO JERUSALEM STREET, PROCEED AND TURN RIGHT INTO BOOM STREET, OFFLOAD, PROCEED TO MARABASTAD/BELLE OMBRE MAIN TAXI RANK, OFFLOAD AND LOAD,

RETURN ROUTE:

FROM MARABASTAD/BELLE OMBRE MAIN TAXI RANK, LOAD, TURN LEFT INTO BOOM STREET, TURN LEFT INTO VOORTEKKER ROAD, PROCEED AND TURN RIGHT INTO FREDERIKA STREET, OFFLOAD AND LOAD, TURN RIGHT INTO FRATES STRET, PROCEED AND TURN LEFT INTO MICHAEL BRINK STREET, OFFLOAD AND LOAD,...CONTINUE USING SAME ROUTE AS TAKEN WHEN COMING TO BELLE OMBRE, ALL THE WAY BACK TO DENNEBOOM STATIO MAIN TAXI RANK.

7.1.1.4. DENNEBOOM STATION MAIN TAXI RANK (Origin), Pretorius & Van Der Waldt (Pretorius & Van Der Waldt) (Destination) - GPTSH(MALLDTA)2002(1001MY1000L800056748)FROM DENNEBOOM STATION MAIN TAXI RANK, LOAD, TURN LEFT INTO MASAKHANE ROAD, PROCEED STRAIGHT INTO WATLOO ROAD, TURN RIGHT INTO PRETORIA STREET, PROCEED TO SILVERTON, OFFLOAD AND LOAD, PROCEED STRAIGHT INTO CHURCH STREET, OFFLOAD AND LOAD, PROCEED AND TURN RIGHT INTO VAN DER WALT STREET, OFFLOAD AND LOAD.

RETURN ROUTE:

FROM PRETORIA VAN DER WALT STREET INFORMAL TAXI, LOAD, TURN RIGHT INTO BOOM STREET, TURN RIGHT INTO PRINSLOO STREET, PROCEED AND TURN LEFT INTO CHURCH STREET,...PROCEED USING THE SAME ROUTE BACK TO DENNEBOOM STATION MAIN TAXI RANK.

7.1.1.5. DENNEBOOM STATION MAIN TAXI RANK (Origin), MAMELODI DENNEBOOM TAXI RANK (Destination) -GPTSH(MALLDTA)2003(1001MY1001KB00056749)FROM DENNEBOOM TAXI RANK LOAD AND PROCEED AND TURN RIGHT INTO TSAMAYA, PROCEED AND TURN RIGHT INTO BUFFERZONE SECTION, OFFLOAD AND LOAD, PROCEED TO IKAGENG SECTION, OFFLOAD AND LOAD, PROCEED TO EXTENTION 6, OFFLOAD AND LOAD ALL THE WAY, PROCEED TO EXTENTION 5, OFFLOAD AND LOAD.

RETURN ROUTE, FROM EXTENTION 5 TO DENNEBOOOM, FROM EXTENTION FIVE LOAD, RETURN USING THE SAME ROUTE, LOADING AND OFFLOADNG ALL THE WAY.

7.1.1.6. DENNEBOOM STATION MAIN TAXI RANK (Origin), MAMELODI DENNEBOOM TAXI RANK (Destination) -GPTSH(MALLDTA)2004(1001MY1001KB00056750)FROM DENNEBOOM TAXI RANK, LOAD AND TURN RIGHT INTO TSAMAYA ROAD, OFFLOAD AND LOAD, PROCEED TO MAHUBE VALLEY, TURN RIGHT INTO BOKAMOSO ROAD, OFFLOAD AND LOAD, PROCEED AND TURN RIGHT INTO HECTOR PETERSON STREET, OFFLOAD AND LOAD, PROCEED AND TURN LEFT INTO TSAMAYA ROAD, OFFLOADN AND LOAD ALONG THE WAY, AND TURN LEFT INTO DENNEBOOM TAXI RANK, OFFLOAD AND LOAD.

RETURN USING SAME ROUTE

7.1.1.7. DENNEBOOM STATION MAIN TAXI RANK (Origin), MACHIDING MAIN TAXI RANK* (Destination) -GPTSH(MALLDTA)2006.INP(1001MY10021Q00056755)FROM DENNEBOOM STATION MAIN TAXI RANK, LOAD, TURN RIGHT INTO TSAMAYA ROAD, TURN LEFT INTO HANS STRYDOM ROAD, PROCEED STRAIGHT INTO R573, PROCEED AND TURN RIGHT INTO MOLOTO ROAD, PROCEED AND PASS KWA MHLANGA, PROCEED AND TURN RIGHT INTO DENILTON TAXI RANK, OFFLOAD ONLY, PROCEED AND TURN RIGHT INTO MOLOTO ROAD, PROCEED AND TURN LEFT INTO MACHIDING ROAD, PROCEED AND TURN RIGHT INTO MOLOTO ROAD, RIGHT INTO DENILTON TAXI RANK, OFFLOAD ONLY, PROCEED AND TURN RIGHT INTO MACHIDING MAIN TAXI RANK, OFFLOAD AND LOAD.

RETURN BACK USING SAME ROUTE:

7.1.1.8. DENNEBOOM STATION MAIN TAXI RANK (Origin), KWANDEBELE – KWA MHLANGA MAIN TAXI RANK* (Destination) - GPTSH(MALLDTA)2007.INP(1001MY10021R00056758)FROM DENNEBOOM STATION MAIN TAXI RANK, LOAD, TURN RIGHT INTO TSAMAYA ROAD, PROCEED AND TURN LEFT INTO HANS STRYDOM ROAD, PROCEED STRAIGHT R573, PROCEED AND TURN RIGHT INTO MOLOTO ROAD, PROCEED AND TURN LEFT INTO KWA MHLANGA TAXI RANK, OFFLOAD AND LOAD.

RETURN BACK USING SAME ROUTE.

7.1.1.9. DENNEBOOM STATION MAIN TAXI RANK (Origin), FALBANK MAIN TAXI RANK* (Destination) -GPTSH(MALLDTA)2008.INP(1001MY10021S00056759)FROM DENNEBOOM STATION MAIN TAXI RANK, LOAD,

TURN RIGHT INTO TSAMAYA ROAD, PROCEED AND TURN LEFT INTO HANS STRYDOM STREET, PROCEED STRAIGHT INTO R573, PROCEED AND TURN RIGHT INTO MOLOTO ROAD, PROCEED TO MOLOTO VILLAGE, OFFLOAD, PROCEED AND TURN INTO R568, PROCEED AND TURN LEFT INTO VALBANK ROAD, PROCEED AND TURN RIGHT INTO VALBANK MAIN TAXI RANK. OFFLOAD AND LOAD.

RETURN BACK USING SAME ROUTE

7.1.1.1 DENNEBOOM STATION MAIN TAXI RANK (Origin), BRONKHORSPRUIT MAIN TAXI RANK (Destination) -GPTSH(MALLDTA)2010.INP(1001MY10020800056761)FROM DENNEBOOM STATION MAIN TAXI RANK, LOAD, TURN LEFT INTO MASAKHANE ROAD, PROCEED STRAIGHT INTO WATLOO ROAD, TURN LEFT INTO CHURCH STREET, PROCEED SILVERTON, PROCEED INTO PRETORIA STREET, LOAD, PROCEED AND TURN LEFT INTO KRUGER STREET, PROCEED AND TURN RIGHT INTO BRONKHOSPRUIT MAIN TAXI RANK, OFFLAOD AND LOAD,

RETURN USING THE SAME ROUTE.

7.1.1.1 MAMELODI DENNEBOOM TAXI RANK (Origin), Akasia (Northern Pretoria) (Destination) -GPTSH(MALLDTA)2012(1001KB1201GG00170129)MAMELODI TO WONDERPARK FROM MAMELODI EAST TAXI RANK(MAHUBE) TURN RIGHT INTO HANS STRYDJOM, TURN LEFT INTO BAVIAANSPOORT WEG, PROCEED INTO ZAMBESI DRIVE, PROCEED PASS KOLONADE SHOPPING COMPLEX OFFLOADING, PROCEED PASS SINOVILLE. OFFLOAD AND PROCEED PASS WONDERBOOM STATION, OFFLOAD AND TURN LEFT INTO GERITZ MARITZ STREET, PROCEED AND TURN LEFT INTO BRITS ROAD, PROCEED AND TURN RIGHT INTO WONDERPARK SHOPPING CENTRE. OFFLOAD AND LOAD, RETURN BACK TO MAMELODI EAST (MAHUBE) TAXI RANK USING THE SAME ROUTE.

7.1.1.1 DENNEBOOM STATION MAIN TAXI RANK (Origin), Monsterloos (Greater Groblersdal Rural) (Destination) -GPTSH(MALLDTA)2011(1001MY520B5S10170127)FROM DENNEBOOM TAXI RANK VIA TSAMAYA ROAD, TURN LEFT AT HANS STRYDJOM ROAD, PROCEED AND JOIN R573 ROAD, TURN RIGHT AT MOLOTO ROAD, PROCEED STRAIGHT PAST KWAMHLANGA, TURN RIGHT AT MOTETI ROAD PAST PHILADELPHIA HOSPITAL. TURN LEFT AT R25 ROAD, PROCEED RIGHT AT R33 ROAD AND PROCEED PAST GROBLERSOAL THROUGH JAN VAN RIEBECK STREET, TURN LEFT AT MOTETEMA ROAD, PROCEED PAST MOTETEMA, PROCEED PAST TAFELKOP, TURN RIGHT AT R759 ROAD PROCEED AND GET INTO MONSERLUS TAXI RANK, OFFLOAD AND LOAD RETURN BACK TO DENNEBOOM TAXI RANK USING THE SAME ROUTE.

7.1.1.1 MAMELODI DENNEBOOM TAXI RANK (Origin), Daveyton Square (Daveyton Square) (Destination) -GPTSH(MALLDTA) 2113(1001KB1000P610195630)From Mahube Maxcity Taxi Rank turn left into M8 proceed to Hans Strydom (Solomon Mahlangu) M10 road load and offload, pass Vista University load and offload proceed to Nellmaphius load and offload proceed to Trade Centre Six Fountains load and offload , proceed turn left into Graham road M6 (Onbekend), proceed pass Silverlakes offload and turn into R25 load and offload , proceed pass Wellbekend Police Station load and offload, turn left into R50 Delmas road proceed and turn right into Hollfontein road proceed into Ethwathwa proceed into Esselen street load and offload, proceed into the Circle turn left and proceed into SquareTaxi Rank load and offload using the same route back to Mamelodi Maxcity Taxi Rank. On return:From Square Mall Taxi Rank turn right into Esselen street straight to the Circle Jan Heald street proceed straight to Kingsway road and turn right into Pretoria R51, proceed straight into M44 Bronkhorspruit road and turn left into Pamona M32, proceed straight into R24 and turn right, proceed into R21 to N1 North, proceed into N4 East ramp,

proceed into Watermeyer off ramp North, proceed straight into Watermeyer off ramp North, proceed into Watermeyer off ramp North, proceed straight into Watermeyer off ramp North, proceed straight into Watermeyer off samaya turn right into Denneboom Taxi Rank load and offload, proceed into Tsamaya turn right and proceed to Mahube Maxcity Taxi Rank, turn back using the same route to Daveyton Square Taxi Rank.

From Square Mall Taxi Rank turn right into Esselen street straight to the Circle Jan Heald street proceed straight to Kingsway road and turn right straight to Springs road R51 turn right into M44 Bronkhorspruit road, turn left into M32 Pamona road, proceed into R23 and proceed into R21 to N1 North, proceed into Stormvoel offramp, proceed and turn right into Stormvoel road, proceed into baviaanspoort and turn left and proceed turn right into Eastlynn Satelite Taxi rank load and offload, proceed into Stormvoel road proceed into Tsamaya road turn right into Denneboom Taxi Rank load and offload, proceed to Mahube Maxcity Taxi Rank.

7.1.1.1 MAHUBE VALLEY (MAMELODI EAST) (Origin), CENTURION CBD MAIN TAXI RANK (Destination) -

GPTSH(MALLDTA)2114(1000PR1001U900195631)From Mahube Maxcity Taxi Rank turn left to Hans Strydjom Road proceed turn left into Hector Peterson Avenue proceed to Lusaka at Trafic Circle on Konyane Street offload and load and get back to Hector Peterson Road proceed into Hector Peterson Avenue proceed past Kgarara Avenue on the left proceed past Tepanyeko Avenue on the right proceed pick – up at corner at Tshukudu street next to Victory General Dealer proceed past Meetsee – A – Bophelo Primary School on the right proceed past Benjamin Seema street proceed past Maswanganye street proceed past Benjamin Seema street on the right proceed past Maswanganye street proceed past the clinic on the left past Ndwandwa Street on the right past Rev. Smith Street on the right turn left into Hans Strydjom proceed past Shilovane Street proceed past Mohwelere street / Hintercand Avenue and Vista University Campus on the right proceed past Hartherland Landfill Road on the left proceed past

Nellmapuis on the right proceed past Alwyn street on the right proceed past Pretoria road (104) proceed and turn right into the N4 Pretoria highway past Gateway industrial park on the right proceed to Simon Vermooten drive off- ramp on the left past Rousseau road off – ramp on the left past Watermeyer street off –ramp on the left proceed past CSIR on the left and turn left into the (N1) Johannesburg proceed past the King highway bridge proceed past Meiring Nause (M6) off – ramp on the laft proceed past Lynnwood road off- ramp on the left past Garsfontein road bridge (M10) proceed past Rigel Avenue off-ramp on the left proceed past OR Tambo International Airport (21) proceed at (M18) Botha Avenue. From (N1) Johannesburg South proceed on (M18) Botha Avenue and turn right into Alexandra roads proceed past Jean Avenue proceed past the engine garage on the right offload and load proceed and turn left into john Vooster Drive (M17) proceed past Golf Estate on the left offload and load proceed past Golf Estate on the right and proceed past Nellmapius Raod and turn right into South downs Mall drop off and load proceed and back with John Vooster Drive (M17) to the CBD Taxi Rank, Centurion Drop Off. RETURN JOURNEY

Pick- up from the CBD Taxi Rank in Centurion turn right into Lechen Avenue and turn right into South Street past Continental Tyres and Tiger Wheel and tyre and turn right into Heuwel Street proceed and turn left into John Vooster Drive 0(M17) proceed past the Centurion gate Mall and turn left into (N1) Polokwane Highway and proceed in the same route in reverse and drop – off Lusaka at the Traffic Circle on Kenyana street.

7.1.1.1 MAHUBE VALLEY (MAMELODI EAST) (Origin), Akasia (Northern Pretoria) (Destination) -

GPTSH(MALLDTA)2012A1(1000PR1201GG00195633)From Mamelodi East Taxi Rank (Mahube) turn left into Tsamaya Drive proceed at Balebogeng turn right into Cross Street proceed turn left into Ledwaba street proceed turn left into Sibande street proceed turn left into Tsomo Street proceed at the Traffic Circle turn left into Shabangu Street proceed at Maseko temporary allocated Taxi Rank load and turn right into Pitje Street proceed at Traffic Circle turn left into Sekhukhune Street proceed at Traffic Circle turn right into Kubone Street proceed at Traffic Circle turn left into Maphalla Street proceed at Traffic Circle load and turn left into Denneboom Drive proceed turn right at Stormvoel Road proceed turn right Jan Cotzee Street proceed at Spar Shopping Centre offload proceed at Baviaan Road turn right proceed turn left into Zambezi Drive using our original Road to Akasia and back.

- 7.1.1.1 Eerste Fabrieke (Eerste Fabrieke Station) (Origin), NELLMAPIUS MAIN TAXI RANK (Destination) -GPTSH(MALLDTA)2116(1000PP1001Q900195635)EERSTE FABRIEKE TAXI RANK TO LUSAKA VIA NELLMAPUIS From Eerste Fabrieke Taxi rank proceed turn left into Alwyn Street load and offload proceed into Traffic circle load and offload turn left into Hanstrydom road load and offload proceed turn right into Hatherley road load and offload proceed into Hatherley Cemetry and surrounding sections (Areas) load and offload turn and return back to Hanstrydom turn right proceed load and offload proceed turn right into Mohwelere Street load and offload proceed turn right to Hanstrydom proceed load and offload into Mahube Valley Maxcity proceed to StoffelPark load and offload return using the same route to Eerste Fabrieke Station.
- 7.1.1.1 DENNEBOOM STATION MAIN TAXI RANK (Origin), CENTURION CBD MAIN TAXI RANK (Destination) -GPTSH(MALLDTA)2117(1001MY1001U900195637)From DenneboomTaxi rank turn left into Tsamaya Road proceed at Masakhane Bridge ¡V turn left into Watloo road proceed and join Watermeyer road, turn right into N4 highway proceed and turn left into N1 Johannesburg highway ¡V proceed until John Vorster Drive offramp ¡V proceed until Lenchen Avenue North ¡V turn right and turn left into Centurion Taxi Rank and return (Back to Denneboom) turn into South street and turn left into Hendrick Verwoed (R25)street change into John Vorster drive Witbank and proceed / turn left into Watermeyer road ¡V change into Watloo road and turn left into Zasm road into Denneboom Taxi Rank. fæ ALTENATIVE ROAD FROM DENNEBOOM TO CENTURION TAXI RANK

From Denneboom Taxi rank turn left to Tsamaya road, proceed straight to Sternvoort Road ¡V turn left into Petrolium road, proceed, turn right to Watloo Road, turn left into Pretoria Road proceed and turn right into Hans Strydjom road ¡V proceed straight and join Delmas road join Littleton road ¡V turn right into Centurion Taxi rank ¡V offload and load turn right into Botha street, again go back to Denneboom Taxi Rank in Mamelodi using the same route. fæ ALTENATIVE ROAD FROM CENTURION TO DENNEBOOM TAXI RANK

Turn left into Botha Ave, proceed turn right into M10, left into Sunderland Ridge, proceed to M10 Garsfontein, proceed pass R21, proceed pass M29 proceed pass M57, proceed pass M50 Delmas Road, proceed pass M33 into Lynwood Ridge, proceed pass M30 into Menlyn proceed pass Gildah Street proceed pass S. T. Barnard Road proceed pass M11 Atterbury Road proceed pass M6 Onbekend Road, proceed pass Silverlake, proceed to Circle pass over N4 Witbank Highway turn into Pretoria Road, proceed turn left into Simon Vermoeten Road ¡V proceed into Watlooo Road and turn into right into Tsamaya Road into Denneboom Taxi Rank.

7.1.1.1 DENNEBOOM/MAMELODI EAST TAXI RANK (Origin), DENNEBOOM/MAMELODI MAIN TAXI RANK (Destination) -GPTSH(MALLDTA)2115(1001QA1001P900195634)Dennboom into Tsamaya road and turn left and proceed into Stormvoel road proceed and pass Eersterus load and offload and proceed straight to East Lynn load and offload and proceed into Traffic Circle turn right into Fry Street proceed and turn left into Benswart Street proceed into Cordonia street offload and load proceed into Waverley Mall load and offload turn left into Heritzog proceed into Frates road and turn left load and offload proceed into Benswart Street turn right load and offload proceed into D. F. Malan Drive proceed into Mayville mall load and offload using Van Rensberg road turn right Mansfield Ave proceed into Fred Nicholson Street load and offload proceed pass Eugen Marais Hospital load and offload proceed cross Voortrekker road load and offload turn right into Hendrick Verwoed Drive proceed and turn left into Benswart road load and offload proceed and turn left into Stormvoel road load and offload proceed pass EastLynn load and offload pass Eersterus load and offload proceed into Droceed into Treed turn right into Hendrick Verwoed Drive proceed and turn left into Benswart road load and offload proceed into Denneboom.

1) AOGPGP0127331 2) DINA KABENZIWA MAHLAN 0 6206140445088	GU 3) 323 VANDERBERG STREET, WEST FORT, TSHWANE, 0008 JERUSALEM UNITED LONG DISTANCE TAXI ASSOCIATION
 4) not available New OL 6) 	5) 1 x 15 (Seating) Gazette Number: GPGTSHW912 (18 Jul 2019)
7.1.) Proposed List of Routes7.1.1.) Minibus taxi-type service	

7.1.1.1. MARABASTAD MAIN TAXI RANK (Origin), Middelburg - MP (Destination) -GPTSH(JULDTA)1501(1001IF8100DN10058414)FROM MARABASTAD TAXI RANK ,LOAD TURN RIGHT INTO JERUSALEM,TURN RIGHT INTO BOOM STREET TURN RIGHT INTO SCHUBART STREET,JOIN N4,TURN LEFT INTO R25 OFF RAMP,TURN LEFT INTO CHURCH STREET,TURN RIGHT INTO BRONKHORSTPRUIT TAXI RANK DROP OFF AND TURN RIGHT AND JOIN R25,PROCEED STRAIGHT INTO WITBANK,TURN LEFT INTO EDDIE STREET,TURN RIGHT INTO LEYLAND STREET,INTO WITBANK TAXI RANK DROP OFF AND RETURN TO N4 AND PROCEED STRAIGHT INTO MIDDLEBURG TAXI RANK DROP OFF AND LOAD.

RETURN BACK SAME ROUTE UNTIL PRETORIUS STREET AND TURN RIGHT INTO PRINCESS PARK STREET,TURN LEFT INTO CHURCH STREET,TURN RIGHT INTO COWIE STREET TURN LEFT INTO BLOED STREET, TURN RIGHT INTO JERUSALEM TAXI RANK TO MARABASTAD TAXI RANK.

7.1.1.2. MARABASTAD MAIN TAXI RANK (Origin), Vaalbank (Dr J S Moroka Rural) (Destination) -GPTSH(JULDTA)1502(1001IF8201D610058415)FROM MARABAASTAD TAXI RANK LOAD, TURN RIGHT INTO GRAND STREET, JOIN STRUBEN STREET, TURN LEFT INTO BEATRIX STREET, TURN RIGHT INTO SOUTPAN ROAD, TURN LFT INTO C.R. SWART STREET, TURN RIGHT INTO STORMVOEL ROAD, TURN LEFT INTO N1, OFF RAMP INTO ZAMBEZI, TURN LEFT INTO R573 MOLOTO ROAD, JOIN R568(R115 BATALLION ROAD)TURN LEFT INTO D2906, TURN RIGHT INTO VAAL BANK TAXI RANK DROP OFF AND LOAD.

RETURN BACK THE SAME ROUTE TO MARABASTAD TAXI RANK.

7.1.1.3. MARABASTAD MAIN TAXI RANK (Origin), Groblersdal (Groblersdal) (Destination) -GPTSH(JULDTA)1503(1001IF8201NM10058416)FROM MARABASTAD TAXI RANK LOAD, TURN LEFT INTO JERUSALEM STREET, TURN RIGHT INTO GRAND STREET, TURN RIGHT INTO COWIE STREET, TURN LEFT INTO STRUEBEN STREET, TURN LEFT INTO BEATRIX STREET, AND TURN RIGHT INTO SOUTPAN ROAD, TURN LEFT INTO C.R. SWART STREET, TURN RIGHT INTO STORMVOEL STREET, TURN LEFT INTO N1, OFF RAMP INTO ZAMBEZI ROAD, TURN RIGHT AND JOIN R573 MOLOTO ROAD, TURN RIGHT INTO D856, TURN LEFT INTO P951(R25 ROAD), TURN RIGHT INTO VAN RIEBEECK STREET, TURN RIGHT INTO VOORTREKKER STREET , TURN LEFT INTO KLIP STREET, TURN LEFT INTO GROBLERSDAL TAXI RANK DROP OFF AND LOAD AND RETURN BACK TO KLIPSTREET AND TURN RIGHT INTO VAN RIEBEECK STREET AND TURN RIGHT INTO MOSTERLOOS TAXI RANK.

RETURN BACK SAME ROUTE TO MARABASTAD TAXI RANK.

7.1.1.4. MARABASTAD MAIN TAXI RANK (Origin), Kwamhlanga (Kwamahlanga) (Destination) -GPTSH(JULDTA)1504(1001IF8201D610058417)FROM MARABASTAD TAXI RANK LOAD, TURN RIGHT INTO BOOM

STREET PROCEED STRAIGHT INTO SOUTPAN STREET, TURN LEFT INTO C. R. SWART STREET, TURN RIGHT INTO BOOM INTO STORMVOEL ROAD, TURN LEFT INTO BAVANSPOORT AND PROCEED STRAIGHT INTO R573 MOLOTO ROAD,TURN LEFT INTO R568 (115 BATALLION ROAD)AND TURN RIGHT INTO KWAMHLANGA TAXI RANK DROP OFF AND LOAD.

RETURN BACK SAME ROUTE TO MARABASTAD TAXI RANK.

7.1.1.5. MARABASTAD MAIN TAXI RANK (Origin), Siyabuswa (Dr J S Moroka Rural) (Destination) -GPTSH(JULDTA)1505(1001IF8201MS10058418)FROM MARASTAD TAXI RANK LOAD, TURN RIGHT INTO BOOM STREET PROCEED STRAIGHT INTO SOUTPAN STREET, TURN LEFT INTO C. R. SWART STREET, TURN RIGHT INTO STORMVOEL ROAD, TURN LEFT INTO BAVANS POORT AND PROCEED STRAIGHT INTO R573 MOLOTO ROAD, TURN RIGHT INTO KWAGGAFONTEIN TAXI RANK DROP OFF, AND BACK TO R573 MOLOTO ROAD AND TURN RIGHT INTO KGOBOKWANE TAXI RANK DROP OFF AND BACK TO R573 MOLOTO ROAD, TURN LEFT INTO SIYABUSWA TAXI RANK DROP OFF AND LOAD AND RETURN BACK SAME ROUTE UNTIL SOUTPAN STREET JOINING DR. SALVAGE STREET, TURN RIGHT INTO BLOED STRET, TURN RIGHT INTO JERUSALEM STREET IN MARABASTED TAXI RANK.

1) AOGPGP0127335 2) HLABANA PHILLIPINE NKUNA

3) 81 BLOCK V, SOSHANGUVE, TSHWANE, 0152

7	6704270221089	SOSHANGUVE LOCAL & LONG DISTANCE TAXI ASSOCIATION
 4) not available 6) 	New OL	5) 1 x 15 (Seating) Gazette Number: GPGTSHW912 (18 Jul 2019)

7.1.) Proposed List of Routes

7.1.1.) Minibus taxi-type service

- 7.1.1.1. SOSHANGUVE RIETGAT MAIN TAXI RANK (Origin), polokwane pick `n pay taxi rank (Pietersburg) (Destination) -GPTSH(SOLLDTA)3525.INP(1001OK520AJX10119560)FROM RIETGAT TAXI RANK LOAD, TURN LEFT INTO BUITEKANT STREET, TURN RIGHT INTO MASHMAID STREET, PROCEED STRAIGHT AND TURN LEFT INTO OUTLINE ROAD, PROCEED AND TURN RIGHT INTO LUCAS MANGOPE ROAD, PROCEED STRAIGHT UNTIL HAMMANSKRAAL AND TURN RIGHT INTO SAPS COLLEGE ROAD AND TURN RIGHT INTO R101, TURN LEFT INTO SECOND ROBOTS, PROCEED STRAIGHT AND TURN LEFT INTO N1 NORTH, PROCEED STRAIGHT AND PASS MANZOLE, MANTSOLE, OFF RAMP INTO MOKGOPONG, ON R101, PROCEED STRAIGHT ON MOKOPANE ON THABO MBEKI ROAD, PROCEED STRAIGHT ON R101 UNTIL POLOKWANE TURN LEFT INTO BOK STREET PROCEED STRAIGHT AND TURN RIGHT INTO RISSIK STREET,TURN RIGHT INTO PAUL KRUGER STREET UNTIL POLOKWANE PICK'N PAY TAXI RANK DROP OFF AND LOAD AND RETURN BACK SAME ROUTE TO RIETGAT TAXI RANK.
- 7.1.1.2. SOSHANGUVE RIETGAT MAIN TAXI RANK (Origin), polokwane pick `n pay taxi rank (Pietersburg) (Destination) -GPTSH(SOLLDTA)3525.A1.INP(1001OK520AJX10119561)FROM RIETGAT TAXI RANK LOAD, TURN LEFT INTO BUITEKANT STREET, TURN RIGHT INTO MASHMAID STREET, PROCEED STRAIGHT AND TURN LEFT INTO OUTLINE ROAD, PROCEED AND TURN RIGHT INTO LUCAS MANGOPE ROAD, PROCEED STRAIGHT UNTIL HAMMANSKRAAL, PROCEED STRAIGHT ON LUCAS MANGOPE TURN RIGHT INTO TEMBA SHOPPING COMPLEX AND TURN RIGHT AN DPROCEED STRAIGHT SND TURN LEFT INTO R101, PASS MOKOPONG, PROCEED STRAIGHT ON MOKOPANE ON THABO MBEKI ROAD, PROCEED STRAIGHT ON R101 UNTIL POLOKWANE TURN LEFT INTO BOK STREET PROCEED STRAIGHT AND TURN RIGHT INTO RISSIK STREET, TURN RIGHT INTO PAUL KRUGER STREET UNTIL POLOKWANE PICK'N PAY TAXI RANK DROP OFF AND LOAD AND RETURN BACK SAME ROUTE TO RIETGAT TAXI RANK.
- 7.1.1.3. SOSHANGUVE RIETGAT MAIN TAXI RANK (Origin), polokwane pick 'n pay taxi rank (Pietersburg) (Destination) -GPTSH(SOLLDTA)3525.A2.INP(1001OK520AJX10119562)FROM RIETGAT TAXI RANK LOAD, TURN LEFT INTO BUITEKANT STREET, TURN LEFT INTO COMMISIONER STREET, TURN LEFT INTI MOPANE STREET TUTN LEFT INTO ROOIVAAL ROAD, TURN LEFT INTO BUILT ROAD, TURN LEFT INTO LESHOF ROAD, TURN LEFT INTO WARMBATH ROAD TURN LEFT INTO MARRY HILL ROAD, TURN LEFT INTO N1 NORTH, PROCEED STRAIGHT INTO POLOKWANE PICK'N PAY TAXI RANK AND RETURN BACK SAME ROUTE TO RIETGAT TAXI RANK.
- 7.1.1.4. SOSHANGUVE RIETGAT MAIN TAXI RANK (Origin), Giyani Taxi Rank (Destination) -GPTSH(SOLLDTA)3526.INP(10010K520AJX10119563)FROM RIETGAT TAXI RANK LOAD, TURN TURN LEFT INTO BUITEKANT STREET, TURN RIGHT INTO MASHMAID STREET, PROCEED STRAIGHT AND TURN LEFT INTO OUTLINE ROAD, PROCEED AND TURN RIGHT INTO LUCAS MANGOPE ROAD, PROCEED STRAIGHT UNTIL HAMMANSKRAAL AND TURN RIGHT INTO SAPS COLLEGE ROAD AND TURN RIGHT INTO R101, TURN LEFT INTO SECOND ROBOTS, PROCEED STRAIGHT AND TURN LEFT INTO N1 NORTH, PROCEED STRAIGHT AND PASS MANZOLE, MANTSOLE, OFF RAMP INTO MOKGOPONG, ON R101, PROCEED STRAIGHT ON MOKOPANE ON THABO MBEKI ROAD,PROCEED STRAIGHT ON R101 UNTIL POLOKWANE, PROCEED STRAIGHT IN GROBLER STREET, TURN LEFT INTO MOEKETSI ROAD, PROCEED STRIGHT INTO MAPALOLE AND PROCEED STRAIGHT INTO MAPAPATI VILLAGE, TURN RIGHT INTO GIYANE TAXI RANK LOFF LOAD AND LOAD AND RETURN BACK SAME ROUTE TO RIETGAT TAXI RANK.
- 7.1.1.5. SOSHANGUVE RIETGAT MAIN TAXI RANK (Origin), Kwamhlanga NU (Kwamahlanga) (Destination) -GPTSH(SOLLDTA)3527(10010K8201D510119564)3527 FROM RIETGAT TAXI RANK LOAD TURN RIGHT INTO BUITEKANT STREET TURN LEFT INTO COMMISIONER TURNLEFT INTO MOPANE ROAD, TURN RIGHT INTO M35 SOUTPAN ROAD, TRUN LEFT INTO ROOIVAAL ROAD, TURN LEFT INTI WARMBATH ROAD, TURN LEFT INTO VAALMASDAL ROAD AND PASS VAALMANSDAL MILITARY BASE, PROCEED STRAIGHT AND TURN RIGHT INTO 573 ROAD MOLOTO ROAD, PROCEED STRAIGHT AND PASS MOLOTO PROCEED AND TURN INTO KWAMHLANGA TAXI RANK FROP OFF AND LOAD AND RETURN BACK SAME ROUTE TO RIETGAT TAXI RANK.
- 7.1.1.6. RIET-GAT TAXI RANK (MABOPANE) (Origin), SOSHANGUVE BLOCK NN (Destination) -GPTSH(SOLLDTA)3512.A1(1001KJ10020200057152)ALTERNATIVE:A1 FROM SOSHANGUVE RIETGAT MAIN TAXI RANK, LOAD, PROCEED STRAIGHT INTO CARAVAN ROAD, OFFLOAD AND LOAD, TURN LEFT BETWEEN BLOCK BB AND DD, OFFLOAD AND LOAD, TURN RIGHT INTO BLOCK DD, OFFLOAD AND LOAD, PROCEED AND MAKE A U-TURN AT END OF ROAD CIRCLE, DROP OFF AND LOAD,

RETURN

FROM BLOCK DD END OF ROAD CIRCLE, PROCEED AND TURN RIGHT BETWEEN BLOCK DD AND BB, OFFLOAD AND LOAD, PROCEED AND TURN LEFT INTO MASHAMAITE GARAGE ROAD, OFFLOAD AND LOAD, PROCEED

AND TURN LEFT INTO BUITERKANT STREET, PROCEED AND TURN RIGHT INTO RIETGAT MAIN TAXI RANK, OFFLOAD AND LOAD.

7.1.1.7. RIET-GAT TAXI RANK (MABOPANE) (Origin), SOSHANGUVE EXTENSION 10 (Destination) -GPTSH(SOLLDTA)3523(1001KJ10021B00056742)FROM REITGAT MAIN TAXI RANK, LOAD, TURN RIGHT INTO BUITEKANT STREET, TURN RIGHT INTO RUTH FIRST ROAD, TURN LEFT INTO M17, TURN LEFT INTO BLOCK TT SHOPPING COMPLEX, PROCEED TO REFITLHILEPELE PRIMARY SCHOOL, OFFLOAD AND LOAD, TURN RIGHT INTO COLLEN TAVERN, OFFLOAD AND LOAD, TURN LEFT INTO MADIBA PRIMARY SCHOOL, OFFLOAD AND LOAD, PROCEED AND PASS DITAUNG SECTION NEXT TO ZCC CHURCH, TURN RIGHT INTO EXTENTION 3, OFFLOAD AND LOAD, PROCEED STRAIGHT UNTIL M20 CROSS ROAD, TURN RIGHT INTO KOPANONG RAILWAY STATION, DROP OFF AND LOAD, TURN RIGHT INTO SOSHANGUVE EXTENTION 4, DROP OFF AND LOAD, PROCEED TO PHOMOLONG STATION. OFFLOAD AND LOAD. TURN LEFT INTO M20. PROCEED UNTIL SOSHANGUVE EXTENTION 5, DROP OFF AND LOAD, TURN LEFT INTO SOSHANGUVE EXTENTION 9, DROP OFF AND LOAD, TURN RIGHT INTO EXTENTION 10, DROP OFF AND LOAD, PROCEED STRAIGHT AND PASS TUMISANG DAY CARE CENTRE, PROCEED TO BOIPELO DAY CARE CENTRE, DROP OFF AND LOAD, PROCEED TO KGETHEGO DAY CARE CENTRE, DROP OFF AND LOAD, PROCEED TO AYANDA PRIMARY SCHOOL OFFLOAD AND LOAD, PROCEED TO NEW SOUTH AFRICA HARDWARE, OFFLOAD AND LOAD, TURN LEFT INTO SOSHANGUVE EXTENTION 2, OFFLOAD AND LOAD, PROCEED AND TURN RIGHT INTO ITUMELENG PRIMARY SCHOOL ROAD, DROP OFF AND LOAD, TURN LEFT INTO SEKHIKHUNI STREET, PROCEED STRAIGHT AND JOIN M17, DROP OFF AND LOAD,

RETURN BACK THE SAME ROUTE

- 7.1.1.8. RIET-GAT TAXI RANK (MABOPANE) (Origin), GA-RANKUWA GEORGE MUKHARI HOSPITAL TAXI RANK (Destination) - GPTSH(SOLLDTA)3522.A1(1001KJ1001ON00056740)ALTERNATIVE: FROM RIETGAT MAIN TAXI RANK, LOAD, TURN RIGHT INTO BUITERKANT STREET, PROCEED AND TURN RIGHT INTO COMMISIONER STREET, PROCEED UNTIL WALTER GARAGE, TURN LEFT BETWEEN BLOCK A AND B, PROCEED UNTIL OLD BUS TERMINUS, TURN LEFT AND PROCEED AND PROCEED AND TURN RIGHT INTO LOVEDAY STREET AT TRAFFIC CIRCLE, TURN LEFT INTO MORULA SUN ROAD, PROCEED TO HEBRON ROAD, DROP OFF ONLY, PROCEED AND TURN LEFT INTO OK SHOPPING CENTRE, DROP OFF ONLY, PROCEED STRAIGHT AND JOIN GEORGE MOKHARI ROAD, PROCEED STRAIGHT AND TURN LEFT INTO GEORGE MOKHARI HOSPITAL MAIN TAXI RANK. DROP OFF AND LOAD, RETURN BACK USING SAME ROUTE.
- 7.1.1.9. RIET-GAT TAXI RANK (MABOPANE) (Origin), Ga-Rankuwa Hospital (Ga-Rankuwa) (Destination) -GPTSH(SOLLDTA)3522.A2(1001KJ1000MP00056741)ALTERNATIVE: FROM REITGAT MAIN TAXI RANK, LOAD, TURN RIGHT INTO BUITERKANT STREET, TURN RIGHT INTO RUTH FIRST ROAD, TURN LEFT INTO M17, PROCEED STRAIGHT AND TURN RIGHT INTO GEORGE MOKHARI ROAD, PROCEED AND TURN RIGHT INTO GEORGE MOKHARI MAIN TAXI RANK ENTER MAIN TAXI RANK, DROP OFF AND LOAD,

RETURN BACK USING THE SAME ROUTE.

- 7.1.1.1 RIET-GAT TAXI RANK (MABOPANE) (Origin), SOUTPAN TEMPORARY ALLOCATED TAXI RANK (Destination) -GPTSH(SOLLDTA)3521(1001KJ10021900056738)FROM RIETGAT MAIN TAXI RANK, LOAD, PROCEED AND TURN LEFT INTO BUITEKANT STREET, PROCEED AND TURN RIGHT INTO MASHAMAITE ROAD, PROCEED STRAIGHT UNTIL BLOCK DD CROSSROAD, TURN LEFT INTO BLOCK FF OUTLINE, PROCEED AND TURN RIGHT INTO HAMMANSKRAL ROAD, TURN LEFT INTO M35, PROCEED STRAIGHT UNTIL SOUTPAN TRADING STORE, OFFLOAD AND LOAD, TURN RIGHT INTO SOSHANGUVE SOUTPAN SECTION, PROCEED TO SOUTPAN TEMPORARY ALLOCATED TAXI RANK, DROP OFF AND LOAD. RETURN USING SAME ROUTE:
- 7.1.1.1 RIET-GAT TAXI RANK (MABOPANE) (Origin), GA-RANKUWA MAIN TAXI RANK (Destination) -GPTSH(SOLLDTA)3522(1001KJ10021A00056739)FROM RIETGAT MAIN TAXI RANK, LOAD, TURN RIGHT INTO BUITERKANT STREET, PROCEED AND TURN RIGHT INTO COMMISIONER STREET, PROCEED UNTIL WALTER GARAGE, TURN LEFT BETWEEN BLOCK A AND B, DROP OFF ONLY, PROCEED INTO GARANKUWA ZONE 16, PROCEED TO RAMOGODU SECTION, OFFLOAD, TURN LEFT INTO TAILUS STATION, OFFLOAD, PROCEED AND TURN RIGHT INTO HOSPITAL ROAD, OFFLOAD, PROCEED AND TURN LEFT INTO GEORGE MOKHARI HOSPITAL MAIN TAXI RANK, DROP OFF AND LOAD.

RETURN BACK THE SAME ROUTE.

7.1.1.1 RIET-GAT TAXI RANK (MABOPANE) (Origin), SOSHANGUVE BLOCK T AND V (Destination) -GPTSH(SOLLDTA)3519(1001KJ10021800056736)FROM RIETGAT MAIN TAXI RANK, LOAD, PROCEED AND TURN LEFT INTO BUITEKANT STREET, PROCEED AND TURN RIGHT INTO MASHAMAITE STREET, PROCEED AND TURN LEFT INTO SOUTPAN ROAD, PROCEED STRAIGHT UNTIL STOOTSKOOL, OFFLOAD AND LOAD, TURN

RIGHT INTO HAMMANSKRAAL ROAD, TURN LEFT INTO BLOCK T, OFFLOAD AND LOAD, PROCEED AND TURN RIGHT INTO BLOCK V, OFFLOAD AND LOAD,

RETURN

FROM SOSHANGUVE BLOCK V, PROCEED AND TURN RIGHT INTO HAMMANSKRAAL ROAD, PROCEED AND TURN LEFT INTO BLOCKS W, R, X, Y, P, S, MM, OFFLOAD AND LOD, TURN RIGHT INTO SOUTPAN ROAD, TURN LEFT INTO MASHAMAITE ROAD, PROCEED STRAIGHT AND TURN RIGHT INTO RIETGAT MAIN TAXI RANK, OFFLOAD AND LOAD, ALL THE WAY.

7.1.1.1 RIET-GAT TAXI RANK (MABOPANE) (Origin), SOSHANGUVE BLOCK T AND V (Destination) -GPTSH(SOLLDTA)3520(1001KJ10021800056737)FROM RIETGAT MAIN TAXI RANK, LOAD, TURN LEFT INTO BUITEKANT STREET, PROCEED AND TURN RIGHT INTO MASHAMAITE ROAD, PROCEED STRAIGHT UNTIL BLOCK DD CROSSROAD, TURN LEFT INTO BLOCK FF OUTLINE, PROCEED AND TURN RIGHT INTO HAMMANSKRAL ROAD, PROCEED AND TURN LEFT INTO BLOCK T, OFFLOAD AND LOAD, PROCEED AND TURN RIGHT INTO BLOCK V, PROCEED AND TURN RIGHT INTO HAMMANSKRAAL ROAD,

RETURN

ROM SOSHANGUVE BLOCK V, PROCEED AND TURN RIGHT INTO HAMMANSKRAAL ROAD, PROCEED AND TURN LEFT INTO BLOCKS W, R, X, Y, P, S, MM, OFFLOAD AND LOD, TURN RIGHT INTO SOUTPAN ROAD, TURN LEFT INTO MASHAMAITE ROAD, PROCEED STRAIGHT AND TURN RIGHT INTO RIETGAT MAIN TAXI RANK, OFFLOAD AND LOAD, ALL THE WAY.

7.1.1.1 RIET-GAT TAXI RANK (MABOPANE) (Origin), WONDERBOOM STATION MAIN TAXI RANK (Destination) -GPTSH(SOLLDTA)3524(1001KJ1001U300056747)FROM RIETGAT MAIN TAXI RANK, LOAD, TURN RIGHT INTO BUITERKANT STREET, TURN LEFT INTO COMMISIONER STREET, OFF- RAMP INTO R566 (ROSSLYN ROAD), TURN RIGHT INTO WILLEM KRUYWAGEL ROAD, DROP OFF AND LOAD, PROCEED AND TURN LEFT INTO DAAN DEWAT NEL ROAD, OFFLOAD AND LOAD, PROCEED AND TURN LEFT INTO GERRIET MARITZ STREET, OFFLOAD AND LOAD, PROCEED AND TO OK SHOPPING COMPLEX, OFFLOAD AND LOAD, PROCEED INTO GERITZ MARITZ STREET, OFFLOAD AND LOAD, TURN RIGHT INTO KOOS DELAREY STREET, OFFLAOD AND LOAD, TURN LEFT INTO RACHEL- DE BEER STREET, DROP OFF AND LOAD, PROCEED UNTIL WONDERBOOOM STATION MAIN TAXI RANK, DROP OFF AND LOAD.

RETURN:

FROM WONERBOOM MAIN TAXI RANK, LOAD, TURN RIGHT INTO RACHEL DE-BEER STREET, TURN LEFT INTO KOOS DELAREY ROAD, PROCEED AND TURN RIGHT INTO DAAN DE-WET NEL SREET, TURN LEFT INTO WILLEM KRYWAGEL ROAD, TURN RIGHT AND JOIN R566, PROCEED AND ON RAMP LEFT ONTO R80, PROCED INTO COMMISSIONER STREET, OFFLOAD, TURN RIGHT INTO BUITERKANT STREET, OFFLOAD, PROCEED AND TURN LEFT INTO RIETGAT MAIN TAXI RANK, OFFLOAD AND LAOD,

7.1.1.1 RIET-GAT TAXI RANK (MABOPANE) (Origin), SOSHANGUVE EXTENTION 10, 12 AND 13 (Destination) -GPTSH(SOLLDTA)3523.A1(1001KJ10021C00056744)ALTERNATIVE: FROM RIETGAT MAIN TAXI RANK, LOAD, TURN RIGHT INTO BUITERKANT STREET, TURN RIGHT INTO RUTH FIRST STREET, OFFLOAD AND LOAD, TURN LEFT INTO M17, OFFLOAD AND LOAD, PROCEED STRAIGHT BETWEEN BLOCK TT AND EXTENTION 1, OFFLOAD AND LOAD, PROCEED AND TURN LEFT IKNTO HEBRON ROAD, OFFLOAD AND LOAD, TURN LEFT INTO EXTENTION 13 AND 12, DROP OFF AND LOAD, PROCEED AND TURN LEFT INTO EXTENTION 10, DROP OFF AND LOAD, PROCEED AND TURN RIGHT INTO KGETHEGO DAY CARE CENTRE ROAD, OFFLOAD AND LOAD, PROCEED TO AYANDA DAY CARE CENTRE, OFFLOAD AND LOAD, RETURN BACK USING THE SAME ROUTE.

7.1.1.1 RIET-GAT TAXI RANK (MABOPANE) (Origin), SOSHANGUVE EXTENTION 1 (Destination) -GPTSH(SOLLDTA)3523.A2(1001KJ10021D00056745)ALTERNATIVE: FROM RIETGAT MAIN TAXI RANK, LOAD, TURN RIGHT INTO BUITERKANT STREET, TURN RIGHT INTO RUTH FIRST ROAD, TURN LEFT INTO M17, TURN RIGHT AT FOURWAY STOP, PROCEED AND ENTER EXTENTION 1, DROP OFF AND LOAD, RETURN: FROM SOSHANGUVE EXTENSION 1, LOAD, PROCEED STRAIGHT INTO HEBRON ROAD, OFFLOAD AND LOAD, PROCEED AND TURN LEFT INTO M17, DROCEED STRAIGHT INTO HEBRON ROAD, OFFLOAD AND LOAD,

PROCEED AND TURN LEFT INTO M17, PROCEED AND TURN RIGHT INTO REBRON ROAD, OFFLOAD AND LOAD, PROCEED AND TURN LEFT INTO RUTH FIRST ROAD, PROCEED AND TURN LEFT INTO BUITEKANT STREET, PROCEED AND TURN LEFT INTO RIETGAT MAIN TAXI RANK,

7.1.1.1 RIET-GAT TAXI RANK (MABOPANE) (Origin), SOSHANGUVE BLOCK S AND W (Destination) -GPTSH(SOLLDTA)3517(1001KJ10021600056734)FROM RIETGAT MAIN TAXI RANK, LOAD, PROCEED AND TURN LEFT INTO BUITEKANT STREET, TURN RIGHT INTO MASHAMAITE ROAD, PROCEED TO KK, OFFLOAD AND LOAD, PROCEED AND TURN LEFT INTO SOUTPAN ROAD (M35), OFFLOAD AND LOAD, TURN RIGHT AND PROCEED BETWEEN BLOCK S AND R, OFFLOAD AND LOAD, TURN LEFT BETWEEN BLOCK S AND W, PROCEED AND TURN RIGHT INTO BLOCK W, OFFLOAD AND LOAD,

RETURN

FROM SOSHANGUVE BLOCK S AND W, LOAD, PROCEED AND TURN RIGHT BETWEEN S AND R, OFFLOAD AND LOAD, PROCEED AND TURN LEFT INTO SOUTPAN ROAD, OFFLOAD AND LOAD, TURN RIGHT INTO MASHAMAITE ROAD, OFFLOAD AND LOAD, TURN RIGHT INTO BUITEKANT ROAD, OFFLOAD AND LOAD, PROCEED AND TURN RIGHT INTO RIETGAT MAIN TAXI RANK, OFFLOAD AND LOAD

7.1.1.1 RIET-GAT TAXI RANK (MABOPANE) (Origin), SOSHANGUVE BLOCK FF, GG AND PP (Destination) -GPTSH(SOLLDTA)3518(1001KJ10021700056735)FROM RIETGAT MAIN TAXI RANK, LOAD, PROCEED AND TURN LEFT INTO BUITEKANT STREET, PROCEED AND TURN RIGHT INTO MASHAMAITE STREET, OFFLOAD AND LOAD, TURN LEFT INTO BLOCK FF, OFFLOAD AND LOAD, PROCEED AND TURN LEFT BETWEEN BLOCK FF AND GG, OFFLOAD AND LAOD, TURN RIGHT INTO BLOCK GG, OFFLOAD AND LOAD, PROCEED AND TURN RIGHT MANGOPE HIGHWAY, PROCEED AND TURN LEFT BETWEEN BLOCK HH AND CHRIS- HANI, OFFLOAD AND LOAD, PROCEED AND TURN RIGHT INTO BLOCK PP, OFFLOAD AND LOAD,

RETURN

FROM SOSHANGUVE CHRIS HANI (BLOCK PP), LOAD, PROCEED TO BLOCK HH, OFFLOAD AND LOAD, TURN LEFT BETWEEN BLOCK HH AND JJ, OFFLOAD AND LOAD, PROCEED STRAIGHT INTO BUITEKANT STREET, OFFLOAD AND LOAD, PROCEED AND TURN RIGHT INTO RIETGAT MAIN TAXI RANK, OFFLOAD AND LOAD.

- 7.1.1.1 RIET-GAT TAXI RANK (MABOPANE) (Origin), SOSHANGUVE BLOCK KK, R, S, X AND P (Destination) -GPTSH(SOLLDTA)3515(1001KJ10021400056731)FROM RIETGAT MAIN TAXI RANK, LOAD, PROCEED AND TURN LEFT INTO BUITEKANT STREET, TURN RIGHT INTO MASHAMAITE ROAD, PROCEED TO BLOCK KK, OFFLOAD AND LOAD, TURN LEFT INTO BLOCK KK, TURN LEFT INTO SOUTPAN ROAD, PROCEED AND TURN RIGHT BETWEEEN BLOCK S AND R, OFFLOAD AND LOAD, PROCEED AND TURN RIGHT BETWEEEN BLOCK R AND X, OFFLOAD AND LOAD, PROCEED AND TURN RIGHT BETWEEEN BLOCK R AND LOAD, PROCEED AND CROSS SOUTPAN ROAD, PROCEED STRAIGHT INTO MASHAMAITE ROAD, TURN LEFT INTO BUITEKANT STREET, OFFLOAD AND LOAD, PROCEED AND TURN RIGHT INTO MASHAMAITE ROAD, TURN LEFT INTO BUITEKANT STREET, OFFLOAD AND LOAD, PROCEED AND TURN RIGHT INTO RIETGAT MAIN TAXI RANK.
- 7.1.1.2 RIET-GAT TAXI RANK (MABOPANE) (Origin), SOSHANGUVE BLOCK X (Destination) -GPTSH(SOLLDTA)3516(1001KJ10021500056733)FROM RIETGAT MAIN TAXI RANK, LOAD, TURN LEFT INTO BUITEKANT STREET, TURN RIGHT INTO MASHAMAITE ROAD, OFFLOAD AND LOAD, PROCEED TO BLOCK KK, OFFLAOD AND LOAD, PROCEED AND TURN LEFT INTO M35, PROCEED AND TURN RIGHT BETWEEN BLOCK S AND R, PROCEED STRAIGHT AND ENTER SOSHANGUVE BLOLCK X, PROCEED AND CIRCULATE WITHIN BLOCK X, OFFLOAD AND LOAD,

RETURN WITH THE SAME ROUTE BACK TO RIETGAT TAXI RANK, OFFLOADING AND LOAD ALL THE WAY.

7.1.1.2 RIET-GAT TAXI RANK (MABOPANE) (Origin), SOSHANGUVE BLOCK P AND Y (Destination) -GPTSH(SOLLDTA)3513(1001KJ10021200056728)FROM SOSHANGUVE RETGAT MAIN TAXI RANK, LOAD, TURN LEFT INTO BUITEKANT STREET, PROCEED AND TURN RIGHT IN TO MASHAMAITE GARAGE ROAD, OFFLOAD AND LOAD, PROCEED AND TURN RIGHT INTO BLOCK SS, OFFLOAD AND LOAD, PROCEED STRAIGHT AND TURN LEFT INTO BLOCK P, OFFLOAD AND LOAD, PROCEED STRAIGHT INTO BLOCK Y, DROP OFF AND LOAD, TURN LEFT WITHIN BLOCK Y, OFFLOAD AND LOAD,

RETURN

FROM SOSHANGUVE BLOCK Y, LOAD, PROCEED INTO BLOCK P, TURN LEFT INTO MASHAMAITE ROAD, OFFLOAD AND LOAD, TURN LEFT INTO BUITERKANT STREET, OFFLOAD AND LOAD, PROCEED AND TURN RIGHT INTO RIETGAT MAIN TAXI RANK, DROP OFF AND LOAD.

7.1.1.2 RIET-GAT TAXI RANK (MABOPANE) (Origin), SOSHANGUVE BLOCK MM (Destination) -GPTSH(SOLLDTA)3514(1001KJ10021300056729)FROM SOSHANGUVE RETGAT MAIN TAXI RANK, LOAD, TURN LEFT INTO BUITEKANT STREET, PROCEED AND TURN RIGHT IN TO MASHAMAITE GARAGE ROAD, OFFLOAD AND LOAD, PROCEED AND TURN RIGHT INTO BLOCK SS, OFFLOAD AND LOAD, PROCEED STRAIGHT AND TURN LEFT INTO BLOCK P, OFFLOAD AND LOAD, PROCEED STRAIGHT INTO BLOCK Y, DROP OFF AND LOAD, TURN LEFT WITHIN BLOCK Y, OFFLOAD AND LOAD, PROCEED STRAIGHT AND TURN LEFT AT INTERSECTION, TURN LEFT INTO BLOCK MM, DROP OFF AND LOAD WITHIN BLOCK MM.

RETURN USING SAME ROUTE (OFFLOAD AND LOAD ALL THE WAY)

7.1.1.2 RIET-GAT TAXI RANK (MABOPANE) (Origin), SOSHANGUVE BLOCK F, G AND H. (TRANSFER) (Destination) -GPTSH(SOLLDTA)3511(1001KJ10020W00056722)3511 FROM REITGAT MAIN TAXI RANK, LOAD, TURN RIGHT INTO BUITERKANT STREET, DROP OFF AND LOAD, TURN LEFT INTO GARDEN CENTER ROAD, OFFLOAD AND LOAD, PROCEED BETWEEN BLOCK AA AND F, OFFLOAD AND LOAD, TURN LEFT INTO TOTAL GARAGE ROAD,

OFFLOAD AND LOAD, TURN RIGHT INTO HALALA ROAD, DROP OFF AND LOAD, PROCEED AND TURN RIGHT INTO COLLEGE ROAD, PROCEED UNTIL TRANSFER, OFFLOAD AND LOAD.

RETURN BACK THE SAME ROUTE

7.1.1.2 RIET-GAT TAXI RANK (MABOPANE) (Origin), SOSHANGUVE BLOCK F, G AND H. (TRANSFER) (Destination) -GPTSH(SOLLDTA)3512(1001KJ10020W00056726)FROM SOSHANGUVE REITGAT MAIN TAXI RANK, LOAD, PROCEED STRAIGHT INTO CARAVAN ROAD, TURN LEFT INTO SOSHANGUVE BLOCK BB, PROCEED ACROSS FOURWAY STOP, PROCEED INTO BLOCK DD, OFFLOAD AND OFFLOAD, PROCEED AND MAKE A U-TURN AT CIRCLE, OFFLOAD AND LOAD.

RETURN USING SAME ROUTE:

3512.A1 ALTERNATIVE:A1

FROM SOSHANGUVE RIETGAT MAIN TAXI RANK, LOAD, PROCEED STRAIGHT INTO CARAVAN ROAD, OFFLOAD AND LOAD, TURN LEFT BETWEEN BLOCK BB AND DD, OFFLOAD AND LOAD, TURN RIGHT INTO BLOCK DD, OFFLOAD AND LOAD, PROCEED AND MAKE AU-TURN AT END OF ROAD CIRCLE, DROP OFF AND LOAD,

RETURN

FROM BLOCK DD END OF ROAD CIRCLE, PROCEED AND TURN RIGHT BETWEEN BLOCK DD AND BB, OFFLOAD AND LOAD, PROCEED AND TURN LEFT INTO MASHAMAITE GARAGE ROAD, OFFLOAD AND LOAD, PROCEED AND TURN LEFT INTO BUITERKANT STREET, PROCEED AND TURN RIGHT INTO RIETGAT MAIN TAXI RANK, OFFLOAD AND LOAD.

7.1.1.2 SOSHANGUVE RIETGAT MAIN TAXI RANK (Origin), SOSHANGUVE BLOCK NN (Destination) -GPTSH(SOLLDTA)3508(1001OK10020Z00056720)FROM SOSHANGUVE RIETGAT MAIN TAXI RANK, LOAD, TURN LEFT INTO BUITEKANT STREET, PROCEED AND TURN LEFT INTO MASHAMAITE ROAD, TURN RIGHT INTO BUS DEPOT ROAD, TURN LEFT INTO BLOCK NN, DROP OFF AND LOAD,

RETURN

FROM SOSHANGUVE BLOCK NN, LOAD, TURN RIGHT INTO LUCAS MANGOPE HIGH-WAY, DROP OFF AND LOAD, TURN RIGHT INTO BUITEKANT STREET, TURN RIGHT INTO SOSHANGUVE RIETGAT MAIN TAXI RANK.

7.1.1.2 SOSHANGUVE RIETGAT MAIN TAXI RANK (Origin), SOSHANGUVE APLA SECTION (Destination) -GPTSH(SOLLDTA)3509(10010K10021000056721)FROM RIETGAT MAIN TAXI RANK, LOAD, TURN LEFT INTO BUITEKANT STREET, PROCEED STRAIGHT TO BLOCK IA AND FF, DROP OFF AND LOAD, PROCEED TO BLOCK LL AND GG, DROP OFF AND LOAD, PROCEED TO BLOCK JJ AND HH, DROP OFF AND LOAD, TURN LEFT INTO BLOCK JJ, PROCEED STRAIGHT UNTIL SOSHANGUVE APLA SECTION, DROP OFF AND LOAD,

RETURN BACK USING THE SAME ROUTE

7.1.1.2 RIET-GAT TAXI RANK (MABOPANE) (Origin), PRETORIA BLOED STREET RETAIL PARK MAIN TAXI RANK (Destination) - GPTSH(SOLLDTA)3507.A1(1001KJ1001MX00056717)ALTERNATIVE: FROM RIETGAT MAIN TAXI RANK, LOAD, TURN RIGHT INTO BUITERKANT STREET, PROCEEED, TURN LEFT INTO COMMISIONER STREET, PROCEED STRAIGHT INTO R80, TURN LEFT INTO MOPANE ROAD, TURN RIGHT INTO SOUTPAN ROAD (M35), OFFLOAD, PROCEED TO ONDERSTERPOORT HOSPITAL, OFFLOAD, TURN LEFT INTO R556, PROCEED AND TURN RIGHT INTO M1, PROCEED AND PASS PRETORIA ROAD, DROP OFF AND LOAD, PROCEED AND TURN RIGHT INTO PAUL KRUGER STREET, DROP OFF AND LOAD, PROCEED AND TURN LEFT INTO VERMEULIN STREET, OFFLOAD, TURN LEFT INTO VAN DER WALT STREET, OFFLOAD, TURN RIGHT INTO BOOM STREET, OFFLOAD, TURN RIGHT INTO PRINSLOO STREET, OFFLOAD, PROCEED AND TURN RIGHT INTO BLOED STREET RETAIL PARK MAIN TAXI RANK, DROP OFF AND LOAD.

RETURN:

FROM BLOED STREET MAIN TAXI RANK, LOAD, TURN RIGHT INTO BLOED STREET, TURN RIGHT INTO PAUL KRUGER STREET, PROCEED STRAIGHT INTO MANSFIELD ROAD OR PAUL KRUGER STREET, PROCEED STRAIGHT INTO DF MALAN ROAD, TURN LEFT INTO R566, TURN RIGHT INTO M35 SOUTPAN ROAD, OFFLOAD, TURN LEFT INTO MOPANE ROAD, OFFLOAD, TURN RIGHT INTO COMMISIONER STREET, OFFLOAD, PROCEED AND TURN RIGHT INTO BUITERKANT STREET OFFLOAD, PROCEED AND TURN LEFT INTO RIETGAT MAIN TAXI RANK.

ALTERNATIVE RETURN:

FROM BLOED STREET MAIN TAXI RANK, LOAD, TURN RIGHT INTO BLOED STREET, TURN RIGHT INTO PAUL KRUGER STREET, PROCEED STRAIGHT INTO MANSFIELD ROAD OR PAULKRUGER STREET, PROCEED STRAIGHT INTO DF MALAN ROAD, TURN LEFT INTO R566, PROCEED STRAIGHT AND TURN LEFT INTO R80, PROCEED STRAIGHT INTO COMMISINER STREET, OFFLOAD, TURN RIGHT INTO BUITERKANT STREET, OFFLOAD, PROCEED AND TURN LEFT INTO RIETGAT MAIN TAXI RANK. 7.1.1.2 RIET-GAT TAXI RANK (MABOPANE) (Origin), PRETORIA BLOED STREET RETAIL PARK MAIN TAXI RANK (Destination) - GPTSH(SOLLDTA)3507.A3(1001KJ1001MX00056719)ALTERNATIVE:

FROM RIETGAT MAIN TAXI RANK, LOAD, TURN RIGHT INTO BUITEKANT STREET, PROCEED AND TURN LEFT INTO RUTH FIRST ROAD, PROCEED TO BLOCK UU, WW, LKK, LOAD, PROCEED AND TURN LEFT INTO M20, LOAD, TURN RIGHT INTO BLOCK XX, LOAD, TURN RIGHT INTO THAPELO KHUNGWANA FUNERAL PARLOUR, LOAD, TURN RIGHT WITHIN BLOCK XX AND PROCEED TO WHITE HOUSE, LOAD, PROCEED TO BIG TIME CELL C, LOAD, TURN RIGHT INTO LETLAPENG PASSAGE, LOAD, TURN LEFT NEXT TO MASHIPISANE SHOP, LOAD, TURN RIGHT INTO UMPHOKO STREET, LAOD, TURN RIGHT INTO UMPHAFA STREET, LAOD, TURN LEFT INTO RETHUSASECHABA TUCK SHOP, LOAD, PROCEED TO THANDABANTU TUCK SHOP, LOAD, TURN AT PAULINE TACK SHOP, LOAD, TURN RIGHT INTO M20, TURN LEFT INTO R80, PROCEED AND TURN RIGHT INTO DF MALAN ROAD, TURN LEFT INTO BOOM STREET, OFFLOAD, TURN RIGHT INTO PRINSLOO STREET, OFFLOAD, TURN RIGHT INTO BLOED STREET, OFFLOAD, PROCEED AND TURN RIGHT INTO BLOED STREET MAIN TAXI RANK. OFFLOAD AND LOAD.

RETURN:

FROM BLOED STREET MAIN TAXI RANK, LOAD, TURN RIGHT INTO BLOED STREET, TURN RIGHT INTO DF MALAN ROAD, TURN LEFT INTO R80, PROCEED AND TURN LEFT INTO M20 (HEBRON ROAD), TURN LEFT INTO BLOCK XX, OFFLOAD, TURN RIGHT INTO THAPELO KHUNGWANA FUNERAL PARLOUR, OFFLOAD, TURN RIGHT AND PROCEED STRAIGHT TO WHITE HOUSE, OFFLOAD, PROCEED TO BIG TIME CELL C, OFFLOAD, TURN RIGHT AND TURN LEFT INTO LETLAPENG, OFFLOAD, TURN LEFT NEXT TO MASHIPISANE SHOP, OFFLOAD, TURN RIGHT INTO UMPHOKO STREET, OFFLOAD, TURN RIGHT INTO UMPHAFA STREET, OFFLOAD, TURN LEFT AND RIGHT INTO RETHUSASECHABA TUCK SHOP, OFFLOAD, PROCEED TO THANDABANTU TUCK SHOP OFFLOAD, MAKE A U-TURN TURN AT PAULINE TACK SHOP, TURN LEFT INTO M20, PROCEED AND TURN RIGHT INTO BLCKS UU AND WW, PROCEED STRAIGHT INTO BUITEKANT STREET, PROCEED AND CROSS COMMISSIONER STREET, PROCEED AND TURN LEFT INTO RIETGAT MAIN TAXI RANK. OFFLOAD AND LOAD.

7.1.1.2 RIET-GAT TAXI RANK (MABOPANE) (Origin), BELLE OMBRE STATION MAIN TAXI RANK (Destination) -GPTSH(SOLLDTA)3506.A1(1001KJ1001RA00056715)ALTERNATIVE: FROM RIETGAT MAIN TAXI RANK, LOAD, TURN RIGHT INTO BUITERKANT STREET, PROCEED AND TURN LEFT INTO COMMISIONER STREET, PROCEED STAIGHT INTO R80, OFF RAMP AND TURN LEFT INTO BREMMER STREET, OFFLOAD, PROCEED AND TURN LEFT INTO MOOT STREET, OFFLOAD, TURN RIGHT INTO DF MALAN ROAD, OFFLOAD, PROCEED AND TURN LEFT INTO BOOM STREET, OFFLOAD, PROCEED AND TURN LEFT INTO COWIE STREET, PROCEED AND TURN RIGHT INTO BELLE OMBRE STATION MAIN TAXI RANK, DROP OFF AND LOAD.

RETURN:

FROM BELLE OMBRE MAIN TAXI RANK, LOAD, TURN LEFT INTO COWIE STREET, TURN RIGHT INTO BLOED STREET, PROCEED AND TURN RIGHT INTO DF MALAN ROAD, TURN LEFT INTO MABOPANE HIGH-WAY (R80), PROCEED STAIGHT INTO COMMISIONER STREET, OFFLOAD, PROCEED AND TURN RIGHT INTO BUITERKANT STREET, OFFLOAD, PROCEED AND TURN LEFT INTO RIETGAT MAIN TAXI RANK, DROP OFF AND LOAD.

7.1.1.3 RIET-GAT TAXI RANK (MABOPANE) (Origin), PRETORIA BLOED STREET RETAIL PARK MAIN TAXI RANK (Destination) - GPTSH(SOLLDTA)3507(1001KJ1001MX00056716)FROM RIETGAT MAIN TAXI RANK, LOAD, TURN RIGHT INTO BUITERKANT STREET, PROCEEED AND TURN LEFT INTO COMMISIONER STREET, PROCEED STRAIGHT INTO R80, TURN LEFT INTO MOPANE ROAD, TURN RIGHT INTO SOUTPAN ROAD (M35), OFFLOAD, PROCEEED TO ONDERSTERPOORT HOSPITAL, OFFLOAD, TURN LEFT INTO R566, PROCEED AND TURN RIGHT INTO M1 SOUTH, PROCEED TO PRETORIA ROAD, DROP OFF AND LOAD, PROCEED AND TURN RIGHT INTO PAUL KRUGER STREET, OFFLOAD AND LOAD, TURN LEFT INTO BOOM STREET, OFFLOAD, TURN RIGHT INTO PRINSLOO STREET, OFFLOAD, TURN RIGHT INTO BLOED STREET, PROCEED AND TURN RIGHT INTO STREET MAIN TAXI RANK, DROP OFF AND LOAD.

RETURN:

FROM BLOED STREET MAIN TAXI RANK, LOAD, TURN RIGHT INTO BLOED STREET, TURN RIGHT INTO PAUL KRUGER STREET, PROCEED STRAIGHT INTO MANSFIELD ROAD OR PAULKRUGER STREET, OFFLOAD, PROCEED AND STRAIGHT INTO DF MALAN ROAD, TURN LEFT INTO R566, TURN RIGHT INTO M35 (SOUTPAN ROAD), OFFLOAD, TURN LEFT INTO MOPANE ROAD, OFFLOAD, TURN RIGHT INTO COMMISIONER STREET, OFFLOAD, PROCEED AND TURN RIGHT INTO BUITERKANT STREET, OFFLOAD, PROCEED AND TURN LEFT INTO RIETGAT MAIN TAXI RANK.

7.1.1.3 RIET-GAT TAXI RANK (MABOPANE) (Origin), PRETORIA BLOED STREET RETAIL PARK MAIN TAXI RANK (Destination) - GPTSH(SOLLDTA)3505.A3(1001KJ1001MX00056713)ALTERNATIVE : FROM RIETGAT MAIN TAXI RANK, LOAD, TURN RIGHT INTO BUITERKANT STREET, PROCEED AND TURN LEFT INTO COMMISIONER STREET, PROCEED UNTIL R80, PROCEED STRAIGHT AND TURN RIGHT INTO DF MALAN ROAD, TURN LEFT INTO BOOM STREET, OFFLOAD, TURN RIGHT INTO SCHURBAT STREET, DROP OFF ONLY, TURN LEFT INTO VERMEULEN STREET, OFFLOAD, PROCEED AND TURN LEFT INTO BEATRIX STREET,

OFFLOAD, PROCEED AND TURN LEFT INTO PROES STREET, OFFLOAD, TURN RIGHT INTO DU TOIT STREET, OFFLOAD, PROCEED STRAIGHT AND JOIN BLOED STREET, TURN RIGHT INTO BLOED STREET MAIN TAXI RANK. DROP OFF AND LOAD.

RETURN :

FROM BLOED MAIN TAXI RANK, LOAD, TURN RIGHT INTO BLOED STREET, TURN RIGHT INTO DF MALAN ROAD, TURN LEFT INTO R80, PROCEED STRAIGHT INTO COMMISSIONER STREET, PROCEED AND TURN RIGHT INTO BUITERKANT STREET, PROCEED AND TURN LEFT IINTO RIETGAT MAIN TAXI RANK. DROP OFF.

7.1.1.3 RIET-GAT TAXI RANK (MABOPANE) (Origin), PRETORIA BELLE OMBRE MAIN TAXI RANK (Destination) -GPTSH(SOLLDTA)3506(1001KJ1001R800056714)FROM RIETGAT MAIN TAXI RANK, LOAD, TURN RIGHT INTO BUITERKANT STREET, PROCEED AND TURN LEFT INTO COMMISIONER STREET, PROCEED STRAIGHT INTO R80, OFF RAMP AND TURN LEFT INTO BREMMER STREET, OFFLOAD, PROCEED AND TURN LEFT INTO MOOT STREET, OFFLOAD, TURN RIGHT INTO DF MALAN ROAD, OFFLOAD, PROCEED AND TURN LEFT INTO BOOM STREET, OFFLOAD, PROCEED AND TURN LEFT INTO PORTGITER STREET, OFFLOAD, PROCEED AND TURN RIGHT INTO BELLE OMBRE PLAZA MAIN TAXI RANK, DROP OFF AND LOAD.

RETURN :

FROM BELLE OMBRE PLAZA MAIN TAXI RANK, LOAD, PROCEED STRAIGHT INTO SCHUBARD STREET, TURN RIGHT INTO BLOED STREET, PROCEED AND TURN RIGHT INTO DF MALAN ROAD, PROCEED AND TURN LEFT INTO R80, PROCEED STRAIGHT INTO COMMISSIONER STREET, OFFLOAD, PROCEED AND TURN RIGHT INTO BUITERKANT STREET, OFFLOAD, PROCEED AND TURN LEFT INTO RIETGAT MAIN TAXI RANK.

7.1.1.3 SOSHANGUVE RIETGAT MAIN TAXI RANK (Origin), SOSHANGUVE BLOCK F, G AND H. (TRANSFER) (Destination) -GPTSH(SOLLDTA)3501.A2(10010K10020W00056711)ALTERNATIVE : FROM REITGAT MAIN TAXI RANK, LOAD, TURN RIGHT INTO BUITEKANT STREET, TURN LEFT AT GARDEN CENTRE, PROCEED STRAIGHT AND TURN LEFT INTO TOTAL GARAGE ROAD, PROCEED AND TURN RIGHT INTO HALALA ROAD, TURN RIGHT INTO COLLEGE ROAD. PROCEED STRAIGHT UNTIL TRANSFER, DROP OFF AND LOAD ALONG THE ROUTE.

RETURN BACK THE SAME ROUTE TO RIETGAT MAIN TAXI RANK.

7.1.1.3 RIET-GAT TAXI RANK (MABOPANE) (Origin), PRETORIA BLOED STREET RETAIL PARK MAIN TAXI RANK (Destination) - GPTSH(SOLLDTA)3505.A2(1001KJ1001MX00056712)ALTERNATIVE: FROM RIETGAT MAIN TAXI RANK, LOAD, TURN RIGHT INTO BUITERKANT STREET, PROCEED AND TURN LEFT INTO COMMISIONER STREET, PROCEED STRAIGHT INTO R80, PROCEED STRAIGHT AND TURN RIGHT INTO DF MALAN, TURN LEFT INTO BOOM STREET, DROP OFF, TURN RIGH INTO SCHURBAT STREET, DROP OFF ONLY, TURN LEFT INTO VERMEULEN STREET, DROP OFF, PROCEED STRAIGHT AND TURN LEFT INTO BEATRIX STREET, DROP OFF, TURN RIGHT INTO DR SAVAGE ROAD, DROP OFF, PROCEED AND TURN RIGHT INTO BLOED STREET, DROP OFF, PROCEED AND TURN RIGHT INTO BLOED STREET MAIN TAXI RANK, DROP OFF AND LOAD.

RETURN :

FROM BLOED MAIN TAXI RANK, LOAD, TURN RIGHT INTO BLOED STREET, TURN RIGHT INTO DF MALAN ROAD, TURN LEFT INTO R80, PROCEED STRAIGHT INTO COMMISSIONER STREET, PROCEED AND TURN RIGHT INTO BUITERKANT STREET, PROCEED AND TURN LEFT IINTO RIETGAT MAIN TAXI RANK. DROP OFF.

7.1.1.3 RIET-GAT TAXI RANK (MABOPANE) (Origin), PRETORIA BLOED STREET RETAIL PARK MAIN TAXI RANK (Destination) - GPTSH(SOLLDTA)3505.A5(1001KJ1001MX00056709)ALTERNATIVE :A5 FROM RIETGAT MAIN TAXI RANK, LOAD, TURN RIGHT INTO BUITERKANT STREET, PROCEED AND TURN LEFT INTO COMMISIONER STREET, PROCEED STRAIGHT INTO R80, PROCEED AND OFF-RAMP LEFT INTO BREMMER STREET, OFFLOAD, PROCEED AND TURN LEFT INTO MOOT STREET, OFFLOAD, TURN RIGHT INTO DF MALAN ROAD, OFFLOAD, PROCEED AND TURN LEFT INTO BOOM STREET, OFFLOAD, PROCEED AND TURN RIGHT INTO PRINSLO STREET, OFFLOAD, TURN RIGHT INTO BLOED STREET, PROCEED AND TURN RIGHT INTO BLOED STREET MAIN TAXI RANK.

RETURN:

FROM BLOED MAIN TAXI RANK, LOAD, TURN RIGHT INTO BLOED STREET, TURN RIGHT INTO DF MALAN ROAD, TURN LEFT INTO R80, PROCEED STRAIGHT INTO COMMISSIONER STREET, PROCEED AND TURN RIGHT INTO BUITERKANT STREET, PROCEED AND TURN LEFT IINTO RIETGAT MAIN TAXI RANK. DROP OFF.

7.1.1.3 RIET-GAT TAXI RANK (MABOPANE) (Origin), SOSHANGUVE BLOCK HH (Destination) -GPTSH(SOLLDTA)3510(1001KJ10021100056710)FROM RIETGAT MAIN TAXI RANK, LOAD, TURN LEFT INTO BUITEKANT STREET, PROCEED TO BLOCK IA TO FF, DROP OFF AND LOAD, PROCEED TO BLOCK LL AND GG, OFFLOAD AND LOAD, PROCEED TO BLOCK JJ AND HH, DROP OFF AND LOAD, TURN RIGHT INTO BLOCK HH, DROP OFF AND LOAD,

RETURN:

FROM SOSHANGUVE BLOCK HH, LOAD, PROCEED AND TURN LEFT INTO LERATO BOTTLE STORE ROAD, OFFLOAD AND LOAD, TURN LEFT INTO BUITEKANT STREET, LOAD AND OFFLOAD, PROCEED AND TURN RIGHT INTO RIETGAT MAIN TAXI RANK.

7.1.1.3 RIET-GAT TAXI RANK (MABOPANE) (Origin), WONDERPARK SHOPPING COMPLEX TAXI RANK (Destination) -GPTSH(SOLLDTA)3504(1001KJ1001UM00056697)FROM RIETGAT MAIN TAXI RANK, LOAD, TURN RIGHT INTO BUITEKANT STREET, PROCEED AND PASS COMMISIONER STREET, TURN RIGHT INTO RUTH FIRST STREET, TURN LEFT INTO M17, TURN LEFT INTO M20 (HEBRON ROAD), PROCEED AND TURN RIGHT INTO M20 (ROSSLYN ROAD), TURN RIGHT INTO PIET PRETORIUS STREET, PROCEED AND TURN LEFT INTO DE-WAAL STREET, TURN RIGHT INTO DOREEN LAAN STREEET, TURN LEFT INTO FIRST AVENUE, TURN RIGHT INTO REGINALD LAAN STREET, TURN LEFT INTO DALE LAAN, DROP OFF AND LOAD, PROCEED TO AKASIA MUNICIPALITY OFFICES, OFFLOAD AND LOAD, TURN RIGHT INTO HENDRICK STREET, TURN LEFT INTO WONDERPARK SHOPPING COMPLEX, OFFLOAD AND LOAD.

RETURN BACK USING THE SAME ROUTE.

7.1.1.3 RIET-GAT TAXI RANK (MABOPANE) (Origin), PRETORIA BLOED STREET RETAIL PARK MAIN TAXI RANK (Destination) - GPTSH(SOLLDTA)3505.A4(1001KJ1001MX00056702)ALTERNATIVE:A4 FROM RIETGAT MAIN TAXI RANK, LOAD, TURN RIGHT INTO BUITERKANT STREET, PROCEED AND TURN LEFT INTO COMMISIONER STREET, PROCEED STRAIGHT INTO R80, PROCEED AND TURN RIGHT INTO DF MALAN ROAD, TURN LEFT INTO BOOM STREET, OFFLOAD, PROCEED AND TURN RIGHT INTO PAUL KRUGER, OFFOAD, TURNLEFT INTO VERMEULIN STREET, OFFLOAD, TURN LEFT INTO VANDER WALT STREET, OFFLOAD, TURN RIGHT INTO BOOM STREET, OFFLOAD, TURN RIGHT INTO PRINSLO STREET, PROCEED AND TURN RIGHT INTO BLOED STREET RATEIL PARK MAIN TAXI RANK.

RETURN :

FROM BLOED MAIN TAXI RANK, LOAD, TURN RIGHT INTO BLOED STREET, TURN RIGHT INTO DF MALAN ROAD, TURN LEFT INTO R80, PROCEED STRAIGHT INTO COMMISSIONER STREET, PROCEED AND TURN RIGHT INTO BUITERKANT STREET, PROCEED AND TURN LEFT IINTO RIETGAT MAIN TAXI RANK. DROP OFF.

7.1.1.3 RIET-GAT TAXI RANK (MABOPANE) (Origin), PRETORIA BLOED STREET RETAIL PARK MAIN TAXI RANK (Destination) - GPTSH(SOLLDTA)3505(1001KJ1001MX00056687)FROM RIETGAT MAIN TAXI RANK, LOAD, TURN RIGHT INTO BUITERKANT STREET, PROCEED AND TURN LEFT INTO COMMISIONER STREET, PROCEED STRAIGHT INTO R80, PROCEED STRAIGHT AND TURN RIGHT INTO DF MALAN ROAD, TURN LEFT INTO BOOM STREET, OFFLOAD, TURN RIGH INTO SCHURBAT STREET, DROP OFF ONLY, TURN LEFT INTO VERMEULEN STREET, DROP OFF, TURN LEFT INTO VAN DER- WALT STREET, DROP OFF ONLY, TURN RIGHT INTO BOOM STREET, DROP OFF, TURN RIGHT INTO PRINSLO STREET, TURN RIGHT INTO BLOED STREET, PROCEED AND TURN RIGHT INTO BLOED STREET RETAIL PARK MAIN TAXI RANK. DROP OFF AND LOAD.

RETURN :

FROM BLOED MAIN TAXI RANK, LOAD, TURN RIGHT INTO BLOED STREET, TURN RIGHT INTO DF MALAN ROAD, TURN LEFT INTO R80, PROCEED STRAIGHT INTO COMMISSIONER STREET, PROCEED AND TURN RIGHT INTO BUITERKANT STREET, PROCEED AND TURN LEFT IINTO RIETGAT MAIN TAXI RANK. DROP OFF.

7.1.1.4 RIET-GAT TAXI RANK (MABOPANE) (Origin), PRETORIA BLOED STREET RETAIL PARK MAIN TAXI RANK (Destination) - GPTSH(SOLLDTA)3505.A1(1001KJ1001MX00056690)A1 ALTERNATIVE:A1 FROM RIETGAT MAIN TAXI RANK, LOAD, TURN RIGHT INTO BUITERKANT STREET, PROCEED AND TURN LEFT INTO COMMISIONER STREET, PROCEED STRAIGHT INTO R80, PROCEED STRAIGHT AND TURN RIGHT INTO DF MALAN ROAD, TURN LEFT INTO BOOM STREET, OFFLOAD, TURN RIGHT INTO SCHUBARD STREET, OFFLOAD, TURN LEFT INTO VERMEULEN STREET, OFFLOAD, TURN LEFT INTO DU TOIT STREET, OFFLOAD, PROCEED AND TURN LEFT INTO BLOED STREET, OFFLOAD, PROCEED AND TURN RIGHT INTO BLOED STREET RETAIL PARK MAIN TAXI RANK, DROP OFF AND LOAD.

RETURN :

FROM BLOED MAIN TAXI RANK, LOAD, TURN RIGHT INTO BLOED STREET, TURN RIGHT INTO DF MALAN ROAD, TURN LEFT INTO R80, PROCEED STRAIGHT INTO COMMISSIONER STREET, PROCEED AND TURN RIGHT INTO BUITERKANT STREET, PROCEED AND TURN LEFT IINTO RIETGAT MAIN TAXI RANK. DROP OFF.

7.1.1.4 RIET-GAT TAXI RANK (MABOPANE) (Origin), ROSSLYN MAIN TAXI RANK (Destination) -GPTSH(SOLLDTA)3502(1001KJ1001Q600056680)NO INFORMATION ON ARTA FORM

FROM REITGAT MAIN TAXI RANK, LOAD, TURN RIGHT INTO BUITERKANT STREET, PROCEED AND PASS COMMISIONER STREET, TURN RIGHT INTO RUTH FIRST STREET, TURN LEFT INTO M17, TURN LEFT INTO M20 (HEBRON ROAD), PROCEED AND TURN RIGHT INTO M20 (ROSSLYN ROAD), TURN RIGHT INTO KITSHOFF STREET, DROP OFF ONLY, TURN LEFT INTO PIET RAUTERNBACH STREET, DROP OFF ONLY, TURN LEFT INTO R566, DROP OFF, TURN RIGHT INTO HARDIE MULLER STREET, DROP OFF, PROCEED AND TURN RIGHT INTO FRANCE DU TOIT STREET, DROP OFF, PROCEED UNTIL BMW FACTORY, DROP OFF, TURN RIGHT INTO COR DELFOS STREET, DROP OFF, TURN RIGHT INTO HENDRIC VAN ECK STREET, DROP OFF, PROCEED AND TURN RIGHT INTO ERNEST OPPENHEIMER STREET, DROP OFF, PROCEED AND TURN RIGHT INTO HENDRIC VAN ECK STREET, DROP OFF, PROCEED AND TURN RIGHT INTO ERNEST OPPENHEIMER STREET, DROP OFF, PROCEED AND TURN RIGHT INTO PIET PRETORIUS STREET, PROCEED AND TURN RIGHT INTO M20 (ROSSLYN ROAD), PROCEED AND TURN RIGHT INTO PIET PRETORIUS STREET, PROCEED AND TURN RIGHT INTO ROSSLYN MAIN TAXI RANK, DROP OFF AND LOAD. RETURN

FROM ROSSLYN MAIN TAXI RANK, TURN LEFT INTO PIET PRETORIUS STREET, TURN LEFT INTO M20 ROSSLYN ROAD, PROCEED AND TURN LEFT M20 (HEBRON ROAD), TURN RIGHT INTO M17, PROCEED AND TURN RIGHT INTO RUTH FIRST ROAD, TURN LEFT INTO BUITEKANT STREET, PROCEED STRAIGHT TO RIETGAT MAIN TAXI RANK DROP OFF AND LOAD.

7.1.1.4 RIET-GAT TAXI RANK (MABOPANE) (Origin), AKASIA STATION MAIN TAXI RANK (Destination) -GPTSH(SOLLDTA)3503(1001KJ10020Y00056685)FROM RIETGAT MAIN TAXI RANK, LOAD, TURN RIGHT INTO BUITEKANT STREET, PROCEED AND PASS COMMISIONER STREET, TURN RIGHT INTO RUTH FIRST STREET, TURN LEFT INTO M17, TURN LEFT INTO M20 (HEBRON ROAD), PROCEED AND TURN RIGHT INTO M20 (ROSSLYN ROAD), TURN RIGHT INTO PIET PRETORIUS STREET, PROCEED AND TURN LEFT INTO DE-WAAL STREET, TURN RIGHT INTO DOREEN LAAN STREEET, PROCEED AND TURN LEFT INTO FRED OTTO STREET, PROCEED AND ENTER AKASIA STATION MAIN TAXI RANK, DROP OFF AND LOAD.

RETURN USING SAME ROUTE

7.1.1.4 RIET-GAT TAXI RANK (MABOPANE) (Origin), SOSHANGUVE BLOCK K, L AND M ENDING AT CIRCUIT OFFICE (Destination) - GPTSH(SOLLDTA)3501.A3(1001KJ10020X00056672)ALTERNATIVE:3 FROM RIETGAT MAIN TAXI RANK, LOAD, TURN RIGHT INTO BUITERKANT STREET, PROCEED AND TURN RIGHT INTO BLOCK K, DROP OFF AND LOAD, PROCEED STRAIGHT INTO BLOCK M, DROP OFF AND LOAD, PROCEED UNTIL SOSHANGUVE TSHWANE UNIVERSITY OF TECHNOLOGY, DROP OFF AND LOAD, TURN RIGHT INTO T.U.T ROAD, PROCEED UNTIL CIRCUIT OFFICE, DROP OFF AND LOAD.

RETURN:

FROM CIRUIT OFFICE, LOAD, PROCEED STRAIGHT UNTIL T.U.T MAIN GATE, DROP OFF AND LOAD, PROCEED AND TURN RIGHT INTO PHILLIP ROAD, TURN RIGHT INTO BLOCK V V, PROCEED WITHIN BLOCK V V, TURN RIGHT INTO PHILLIP ROAD, PROCEED UNTIL TRANSFER ROAD, DROP OFF AND LOAD, PROCEED STRAIGHT AND RETURN BACK TO RIERGAT MAIN TAXI RANK.

7.1.1.4 RIET-GAT TAXI RANK (MABOPANE) (Origin), SOSHANGUVE BLOCK K, L AND M ENDING AT CIRCUIT OFFICE (Destination) - GPTSH(SOLLDTA)3501.A4(1001KJ10020X00056674)ALTERNATIVE:A4 FROM RIETGAT MAIN TAXI RANK, LOAD, TURN RIGHT INTO BUITERKANT STREET, PROCEED AND TURN RIGHT UNTIL BLOCK K (POWER STATION) PROCEED WITHIN BLOCK K, PROCEED AND PASS MASHIGO FUNERAL UNDERTAKER, PROCEED TURN RIGHT AT KALALA SHOPPING CENTRE (HILTOP), PROCEED STRAIGHT UNTIL T.JUNCTION AND TURN LEFT INTO T.U.T ROAD, TURN RIGHT AND PROCEED TOWARDS T.U.T MAIN GATE, PROCEED AND TURN LEFT INTO PHILLIP ROAD, DROP OFF AND LOAD, TURN RIGHT INTO BLOCK V V, PROCEED WITHIN BLOCK V V, TURN RIGHT INTO PHILLIP ROAD, PROCEED UNTIL TRANSFER ROAD, DROP OFF AND LOAD,

PROCEED STRAIGHT AND RETURN BACK TO RIERGAT MAIN TAXI RANK.

7.1.1.4 SOSHANGUVE RIETGAT MAIN TAXI RANK (Origin), SOSHANGUVE BLOCK F, G AND H. (TRANSFER) (Destination) -GPTSH(SOLLDTA)3501(1001OK10020W00056661)FROM RIETGAT MAIN TAXI RANK, LOAD, TURN RIGHT INTO BUITEKANT STREET, TURN LEFT INTO F WEST ROUTE, PROCEED STRAIGHT, TURN LEFT INTO OLD OFFICE ROAD, AT 3 WAY STOP TURN LEFT INTO TOTAL GARAGE ROAD BLOCK F, PROCEED STRAIGHT BETWEEN BLOCK F AND H, PROCEED STRAIGHT PASS FALALA UNTIL ENGEN GARAGE, BLOCK CC. RETURN BACK LOADING AND OFFLOADING, TURN LEFT INTO VILAKAZI ROAD, PROCEED STRAIGHT AND TURN RIGHT INTO COLLEGE ROAD PROCEED STRAIGHT UNTIL TRANSFER, DROP OFF AND LOAD ALONG THE ROUTE.

RETURN BACK THE SAME ROUTE TO RIETGAT MAIN TAXI RANK.

7.1.1.4 SOSHANGUVE RIETGAT MAIN TAXI RANK (Origin), SOSHANGUVE BLOCK F, G AND H. (TRANSFER) (Destination) - GPTSH(SOLLDTA)3501.A1(1001OK10020W00056663)ALTERNATIVE :A1

FROM RIETGAT MAIN TAXI RANK, LOAD, PROCEED STRAIGHT INTO CARAVAN ROAD, TURN RIGHT INTO BLOCK AA, DROP OFF AND LOAD, PROCEED INTO NYATHIKAZI ROAD. DROP OFF AND LOAD, PROCEED AND

TURN LEFT INTO BUITEKANT STREET, DROP OFF AND LOAD, TURN LEFT INTO F WEST ROAD, DROP OFF AND LOAD, PROCEED STRAIGHT AND TURN LEFT INTO OLD OFFICE ROAD, AT 3 WAY STOP TURN LEFT INTO TOTAL GARAGE ROAD BLOCK F, PROCEED STRAIGHT BETWEEN BLOCK F AND H, PROCEED STRAIGHT PASS FALALA UNTIL ENGEN GARAGE, BLOCK CC. RETURN BACK LOADING AND OFFLOADING, TURN LEFT INTO VILAKAZI ROAD, PROCEED STRAIGHT AND TURN RIGHT INTO COLLEGE ROAD PROCEED STRAIGHT UNTIL TRANSFER, DROP OFF AND LOAD ALONG THE ROUTE.

1	AOGPGP0127379	2) KOROPO MICHAEL MOTSHOENENG	3)	STAND 3178 Ne	w Eersterust, HAMMANSKRAAL,
	6	6601095583083		TSHWANE, 042	9 GAMOKONE STINKWATER
				HAMMANSKRA	AL TAXI ASSOCIATION.
4	LGPGP0114010	Transfer of OL	5)	1 x 15 (Seating)	
6)		Ga	azette Number:	GPGTSHW912 (18 Jul 2019)

7.1.) Proposed List of Routes

7.1.1.) Minibus taxi-type service

7.1.1.1. MARABASTAD MAIN TAXI RANK (Origin), HAMMANSKRAAL/(TEMBA CITY) MAIN TAXI RANK (Destination) -GPTSHGSHTA1201(1001IF1001MW00052375)FROM MARABASTAD TAXI RANK, LOAD, PROCEED TO SÉVENTH STREET, TURN RIGHT INTO BLOED STREET, TURN RIGHTI INTO D.F. MALAN STREET, PROCEED AND TURN LEFT INTO PAULKRUGER STREET TURN RIGHT INTO (ROSSLYN ROAD) R101, PROCEED AND TURN LEFT TO HAMMANSKRAAL ROAD, OFFLOAD, , , PROCEED AND TURN LEFT INTO KUDUBE ROAD, PROCEED AND TURN RIGHT INTO JUBILEE ROAD, OFFLOAD, PROCEED TO TEMBA CITY SHOPPING CENTRE TEMPORARY ALLOCATED RANK, OFFLOAD, RETURN BACK TO JUBILEE ROAD AND TURN LEFT INTO KUDUBE ROAD. PROCEED AND TURN RIGHT INTO R101, PASS HAMMANSKRAAL TAXI RANK, PROCEED WITH R101 UNTIL ROSSLYN ROAD, OFFLOAD AND LOAD, PROCEED AND TURN LEFT INTO PAUL KRUGER STREET, OFFLOAD AND LOAD, PROCEED TO WONDERBOOM OFFLOAD AND LOAD, PROCEED AND TURN RIGHT INTO D.F MALAN STREET, OFFLOAD AND LAOD, TURN LEFT INTO BOOM STREET. OFFLOAD, PROCEED AND TURN RIGHT INTO SCHURBART STREET, OFFLAOD, PROCEED AND TURN LEFT INTO VERMULEN STREET, OFFLOAD, PROCEED AND TURN LEFT INTO BEATRIX STREET, OFFLOAD, TURN LEFT INTO PROES STREET, PROCEED AND TURN RIGHT INTO DU TOIT STREET, PROCEED AND TURN LEFT INTO BLOED STREET, PROCEED AND TURN RIGHT INTO VADERWALDT STREET, PROCEED AND ENTER BLOED STREET TAXI RANK, OFFLOAD AND LOAD. NO LOADING OF PASSENGERS ON RETURN TRIP AT HAMMANSKRAAL TAXI RANK AND ON THE ROUTE IN HAMMANSKRAAL.

7.1.1.2. BAZAAR MAIN TAXI RANK (Origin), MAKAPANSTAD MAIN TAXI RANK (Destination) -GPTSHGSHTA1202(1000KN1000K700052377)FROM BAZAAR TAXI RANK,LOAD, PROCEED TO SEVENTH STREET,PROCEED AND TURN LEFT INTO BOOM STREET,PROCEED AND TURN LEFT INTO PAUL KRUGER STREET, PROCEED TO WONDERBOOM, OFFLOAD AND LOAD, PROCEED AND TURN LEFT INTO ROSSLYN ROAD, TURN RIGHT INTO SOUTPAN ROAD,OFFLOAD AND LOAD, PROCEED TO BLOCK R,OFFLOAD AND LOAD,PROCEED TO BLOCK V,OFFLOAD AND LOAD, PROCEED TO MOTLE, OFF LOAD AND LOAD, PROCEED TO SWARTDAM, OFF LOAD AND LOAD, PROCEED TO MAKAPANSTAD TAXI RANK, OFF LOAD AND LOAD.

RETURN BACK THE SAME ROUTE TO BAZAAR.

- 7.1.1.3. MARABASTAD MAIN TAXI RANK (Origin), HAMMANSKRAAL/(TEMBA CITY) MAIN TAXI RANK (Destination) -GPTSH(GSHTA)1201(1001IF1001MW00054321)FROM MARABASTAD TAXI RANK, LOAD, PROCEED TO SEVENTH STREET, TURN RIGHT INTO BLOED STREET, TURN RIGHTI INTO D.F. MALAN STREET, PROCEED AND TURN LEFT INTO PAULKRUGER STREET TURN RIGHT INTO (ROSSLYN ROAD) R101, PROCEED AND TURN LEFT TO HAMMANSKRAAL ROAD, OFFLOAD, , , PROCEED AND TURN LEFT INTO KUDUBE ROAD, PROCEED AND TURN RIGHT INTO JUBILEE ROAD, OFFLOAD, PROCEED TO TEMBA CITY SHOPPING CENTRE TEMPORARY ALLOCATED RANK, OFFLOAD, RETURN BACK TO JUBILEE ROAD AND TURN LEFT INTO KUDUBE ROAD, PROCEED AND TURN RIGHT INTO R101, PASS HAMMANSKRAAL TAXI RANK, PROCEED WITH R101 UNTIL ROSSLYN ROAD, OFFLOAD AND LOAD, PROCEED AND TURN LEFT INTO PAUL KRUGER STREET, OFFLOAD AND LOAD, PROCEED TO WONDERBOOM OFFLOAD AND LOAD, PROCEED AND TURN RIGHT INTO D.F MALAN STREET, OFFLOAD AND LAOD, TURN LEFT INTO BOOM STREET, OFFLOAD, PROCEED AND TURN RIGHT INTO SCHURBART STREET, OFFLAOD, PROCEED AND TURN LEFT INTO VERMULEN STREET, OFFLOAD, PROCEED AND TURN LEFT INTO BEATRIX STREET, OFFLOAD, TURN LEFT INTO PROES STREET, PROCEED AND TURN RIGHT INTO DU TOIT STREET, PROCEED AND TURN LEFT INTO BLOED STREET, PROCEED AND TURN RIGHT INTO VADERWALDT STREET, PROCEED AND ENTER BLOED STREET TAXI RANK, OFFLOAD AND LOAD NO LOADING OF PASSENGERS ON RETURN TRIP AT HAMMANSKRAAL TAXI RANK AND ON THE ROUTE IN HAMMANSKRAAL.
- 7.1.1.4. BAZAAR MAIN TAXI RANK (Origin), MAKAPANSTAD MAIN TAXI RANK (Destination) -

GPTSH(GSHTA)1202(1001TA1001T400054323)FROM BAZAAR TAXI RANK,LOAD, PROCEED TO SEVENTH STREET,PROCEED AND TURN LEFT INTO BOOM STREET,PROCEED AND TURN LEFT INTO PAUL KRUGER STREET, PROCEED TO WONDERBOOM, OFFLOAD

AND LOAD, PROCEED AND TURN LEFT INTO ROSSLYN ROAD, TURN RIGHT INTO SOUTPAN ROAD,OFFLOAD AND LOAD, PROCEED TO BLOCK R,OFFLOAD AND LOAD,PROCEED TO BLOCK V,OFFLOAD AND LOAD, PROCEED TO MOTLE, OFFLOAD AND LOAD, PROCEED TO SWARTDAM, OFFLOAD AND LOAD, PROCEED TO MAKAPANSTAD TAXI RANK, OFFLOAD AND LOAD.

RETURN BACK THE SAME ROUTE TO BAZAAR.

7.1.1.5. BLOED STREET TAXI RANK (Origin), STINKWATER (Destination) -

GPTSHGSHTA1203(1001051001T500054683)FROM BLOED STREET MAIN TAXI RANK,LOAD, PROCEED AND TURN RIGHT INTO PAUL KRUGER STREET, OFFLOAD AND LOAD, PROCEED TO WONDERBOOM, OFFLOAD AND LOAD, PROCEED INTO ONDERSTEPOORT, INTO LEFT INTO ROSSLYN ROAD, TURN RIGHT INTO ROSSLYN ROAD ,OFFLOAD AND LOAD, TURN RIGHT INTO SOUTPAN ROAD,PROCEED TO BLOCK R, OFFLOAD AND LOAD, TURN RIGHT INTO KUDUBE ROAD, OFFLOAD AND LOAD, PROCEED TO BLOCK T, OFFLOAD AND LOAD, PROCEED TO F4, PROCEED TO EERSTERUS, OFFLOAD AND LOAD, PROCEED TO MOGOGELO, OFFLOAD AND LOAD, PROCEED TO STINKWATER, OFFLOAD AND LOAD, PROCEED TO REFENTSE RDP SETLEMENT, OFFLOAD AND LOAD, PROCEED TO DILOPYE SUURMAN SKAMPANENG, OFF LOAD AND LOAD, PROCEED TO KANANA OFFLAOD AND LAOD.

RETURN BACK THE SAME WAY TO BLOED STREET MAIN TAXI I RANK.

1) AOGPGP0127430 2) SILELO SHADRACK NDALA 9 8502095750086	3) 1011 BLOCK K, SOSHANGUVE, TSHWANE, 0152 MABOPANE WINTERVELDT KLIPGAT TAXI ASSOCIATION
4) LGPGP0167559 Transfer of OL6)	5) 1 x 15 (Seating) Gazette Number: GPGTSHW912 (18 Jul 2019)
7.1.) Proposed List of Routes7.1.1.) Minibus taxi-type service	

7.1.1.1. Mabopane railway Station Taxi Rank(Brits) (Origin), Klipgat (Brits Rural) (Destination) -GPTSH(MAWIKTA)4503(1000ZC12062N00152893)Mabopane railway Station taxi rank(Brits) Klipgat(Brits rural) From Mabopane railway station taxi rank through Odi prison to klipgat and back.

ALTERNATIVE From Mabopane railway station taxi rank through Ipeleng Multipurpose centre Morula sun turn right into Odi hospital to klipgat and back

7.1.1.2. Mabopane railway Station Taxi Rank(Brits) (Origin), Winterveldt Ward11 (Winterveld) (Destination) -GPTSH(MAWIKTA)4505(1000ZC12056F10153016)From Mabopane railway taxi rank through Makgatho,Flats,Nkuna, Checkers to Makaunyane and back. ALTERNATIVE 1

From Mabopane railway taxi rank through Manamelong School,Pinkies,Seloane,Mabitsela,Phalane,Slovo and back ALTERNATIVE 2

From Mabopane railway station taxi rank through Jakalas, Maloka, Nonyane and back ALTERNATIVE 3

From Mabopane railway station taxi rank through Cosmos,Boekenhout office,turn right at Anglican church straight to winterveldt,Beirut,Slovo,Lebanon,Block U through malathleng to Terminus and back.

7.1.1.3. MABOPANE STATION MAIN TAXI RANK (Origin), Mahikeng Taxi Rank (Destination) -GPTSH(MAWIKTA)4504(1001T96000YX10152755)From Mabopane railway station through M17,turn left into Rosslyn road at Garankuwa T junction, turn right into brits road, turn left into haartebees road turn right into Bakwena Platinum Mine highway through Rusternburg,Swartruggens,Zeerust to Mafikeng taxi Rank and Back. ALTERNATIVE ROUTE From Mabopane railway station through M17 turn left into rosslyn road at Garankuwa T junction,turn right into Brits

From Mabopane railway station through M17 turn left into rosslyn road at Garankuwa 1 junction, turn right into Brits road, hartebeest road, bakwena Platinum highway, turn left into old rusternburg road, rex road, turn left into derby road, right into koster road through lichternburg, rooigrond to Mafikeng taxi rank and back.

7.1.1.4. MABOPANE STATION MAIN TAXI RANK (Origin), Brits Taxi Rank (Destination) -

GPTSH(PSTA)4502(1001T91000Z810152754) From Mabopane Railway Station taxi rank through M17 Turn left into Rosslyn road turn right into Brits road to Brits taxi rank.

ALTERNATIVE ROUTE

From Mabopane railway station through Morula Sun, Hebron, Garankuwa through zone 16 Ramogodi turn right into Brits road to Brits Taxi rank and back.

7.1.1.5. MABOPANE STATION TAXI RANK (Origin), BLOED STREET TAXI RANK (Destination) -

GPTSH(MAWIKTA)4501(1001QI1001O500152753)Mabopane railway Station Taxi Rank(Brits) Bloed Street Taxi Rank(Pretoria) From various parts of Winterveldt and Mabopane through Sun valley,M17 into Ruth First into R80 Mabopane Highway joinWellen street,Claremont street to Moot street, DF Malan street,Schubart street,Vermuelen street.DU Toit street,Bloed street to Bloed street taxi rank and back. ALTERNATIVE 1

From Mabopane to Pretoria through Sun valley,M17 into Ruth First join Bremmer street into Wellen street connecting Claremont street to Moot street,DF Malan street into Bloed street to Bloed street Taxi Rank and back. ALTERNATIVE 2

From mabopane through onderstepoort Pretoria north into DF Malan, Boom street, and ries street, du toit street into bloed street to bloed street taxi rank.

ALTERNATIVE 3

From Mabopane through onderstepoort into DF Malan,Boom street, paul kruger street,andries street,du doit street into bloed street to bloed street taxi rank and back.

ALTERNATIVE 4

Mabopane railway station taxi rank through M17,Ruth First turn right into mabopane highway,turn left into N4 through N1 turn left into Atterbury turn left Menlyn Shopping Centre.

From Mabopane railway station rank through Sun valley,M17 Ruth first turn right to mabopane highway,turn left into Witbank highway N4,N1 turn into lyn east turn off into Stormvoel street,Denneboom railway station to mamelodi and back.

- 1) AOGPGP0127469 2) SO MNCUBE 4802095606088 5
- 4) LGPGP01165573 Amendment of Route6)
- 3) PO BOX 95106, WATERKLOOF RIDGE, TSHWANE, 0400 Bazaar Pretoria Local and Long Distance Taxi Association
 5) 1 x 15 (Seating)
- Gazette Number: GPGTSHW912 (18 Jul 2019)

7.1.) Proposed List of Routes

7.1.1.) Minibus taxi-type service

7.1.1.1. MARABASTAD MAIN TAXI RANK (Origin), Marblehall (Destination) -GPTSH(BPLALDTA)0303.A(1001IF1100CX10318831)FROM MARABASTAD TAXI RANK, LOAD TURN LEFT INTO BOOM STREET, TURN LEFT INTO SOUTPAN ROAD, PROCEED AND ENTER THE CIRCLE, TURN LEFT INTO BAVIANSPOORT ROAD, PROCEED INTO MOLOTO ROAD, PROCEED INTO R573 IN MHLANGA, TURN LEFT INTO 115 BATALION ROAD, TURN RIGHT INTO R573, PROCEED STRAIGHT AND TURN LEFT INTO MARBLE HALL TAXI RANK. RETURN BACK THE SAME ROUTE. ALTERNATIVE: FROM MARABASTAD TAXI RANK, LOAD TURN LEFT INTO BOOM STREET, TURN LEFT INTO

SOUTPAN ROAD, PROCEED AND ENTER THE CIRCLE, TURN LEFT INTO BAVIANSPOORT ROAD, PROCEED INTO MOLOTO ROAD, PROCEED INTO R573 IN MHLANGA, PROCEED ON R573 TURN LEFT INTO MARBLE HALL TAXI RANK AND BACK THE SAME ROUTE.

- 7.1.1.2. BELLE OMBRE MAIN TAXI RANK (Origin), Northam (Thabazimbi Rural) (Destination) -GPTSH(BPLADTA)0307(1001R91201J810278341)FROM PRETORIA BELLE-OMBRE TAXI RANK, LOAD TURN LEFT INTO COWIE STREET, PROCEED AND PASS BOOM STREET, TURN RIGHT INTO BLOED STREET, TURN RIGHT INTO DF MALAN ROAD, OFF RAMP INTO VAN DER HOF ROAD, PROCEED STRAIGHT PASS SWARTSPRUIT, PROCEED INTO BOKENHOUTKLOOF ROAD DROP OFF AND LOAD, PROCEED AND PASS R55, TURN RIGHT INTO CROCODILE STREET, PROCEED STRAIGHT INTO BRITS TAXI RANK, DROP OFF AND LOAD. RETURN TO R511 PROCEED AND PASS WOLWELKRANS ROAD, PASS BETHABIE ROAD, PROCEED TO KLIPOP OFF LOAD AND LOAD, PROCEED IN R511 TO SANDDRIFT OFF AND LOAD, PROCEED PASS KAMEEL DRIFT ROAD, KLIP PLAAT ROAD, PASS R530, PASS LEEUPORT ROAD, TURN LEFT INTO BOTHA STREET PROCEED AND PASS BESTERKRAAL ROAD, PASS KOEDOESKOPP ROAD TURN LEFT INTO BOTHA STREET PROCEED AND TURN LEFT INTO NORTHAM TAXI RANK, DROP OFF AND LOAD. RETURN THE SAME ROUTE TO BELLE-OMBRE TAXI RANK IN PRETORIA.
- 7.1.1.3. BELLE OMBRE MAIN TAXI RANK (Origin), Northam (Thabazimbi Rural) (Destination) -GPTSH(BPLALDTA)0307A(1001R91201J810278344)FROM BELLE-OMBRE TAXI RANK IN PRETORIA, PROCEED INTO N4, PROCEED TO R511 THROUGH HARTEBEESPOORT TO MAJAKANENG, TURN RIGHT INTO PILANESBERG R566 ROAD THROUGH BAPONG, DROP OFF AND LOAD, PROCEED ON R566 PASS SEGWAILANE PASS WONDERKOP, PASS MOLOKWANE VILLAGE, BARSEBE, RANKELENYANE, MODIKWEW, LESUNG AT TSITSING TURN AT TSITSING TURN RIGHT INTO R510, PROCEED PASSING FONTEIN, MOGWASE, GA-RAMOKOKA, PROCEED AND TURN RIGHT INTO NORTHAM TAXI RANK TO DROP OFF AND LOAD. RETURN THE SAME ROUTE TO BELLE-OMBRE TAXI RANK IN PRETORIA.
- 7.1.1.4. MARABASTAD MAIN TAXI RANK (Origin), JANE FURSE MAIN TAXI RANK* (Destination) -GPTSH(BPLALDTA)0305(1001IF1001ZA10198846)FROM PRETORIA MARABASTAD TAXI RANK LOAD, TURN LEFT INTO BOOM STREET, TURN RIGHT INTO SCHUBERT STREET, PROCEED AND TURN LEFT INTO SCHOEMAN STREET, PROCEED STRAIGHT AND JOIN N4 TO BRONKORSTPRUIT, PROCEED AND JOIN R25 PROCEED STRAIGHT AND TURN RIGHT INTO R25, AT THE FOURWAYS STOP TURN LEFT TO BRONKONSPRUIT, PROCEED

STRAIGHT ON R25, PASS BRONKONSPRUIT, VERENA, DENNILTON UP TO GROBLERSDAL DROP OFF, PROCEED STRAIGHT ON R25, PROCEED AND TURN LEFT AND DROP OFF AT THE FOLLOWING TOWNS: MOTETEMA, TAFELKOP, EENSGEVONDEN, ZUIKERBOSCPLAAS, LUCKAU, VRISCHGEWAAS, GEMSOBOKSPRUIT, KLIPSPRUIT, VIERFONTEIN, VLEESCHBOOM, NEBO, RIETFONTEIN, UITKYK, GLENCOWIE, OUDE STAD, MASELEROEM STAD, VERGELEGEN, PROCEED STRAIGHT AND TURN RIGHT INTO JANE FURSE TAXI RANK DROP OFF AND LOAD, RETURN BACK THE SAME ROUTE TO PRETORIA MARABASTAD TAXI RANK.

7.1.1.5. MARABASTAD MAIN TAXI RANK (Origin), Marble Hall (Marblehall) (Destination) -GPTSH(BPLADTA)0301(1001IF5201N610198847)FROM MARABASTAD TAXI RANK, LOAD TURN LEFT INTO BOOM STREET, TURN LEFT INTO SOUTPAN ROAD, PROCEED AND ENTER THE CIRCLE, TURN LEFT INTO BAVIANSPOORT ROAD, PROCEED INTO MOLOTO ROAD, PROCEED INTO R573 IN MHLANGA,TURN LEFT INTO 115 BATALION ROAD, TURN RIGHT INTO R573, PROCEED STRAIGHT AND TURN LEFT INTO MARBLE HALL TAXI RANK. RETURN BACK THE SAME ROUTE. ALTINATIVE: FROM MARABASTAD TAXI RANK, LOAD TURN LEFT INTO BOOM STREET, TURN LEFT INTO SOUTPAN ROAD, PROCEED AND ENTER THE CIRCLE, TURN LEFT INTO BOOM STREET, TURN LEFT INTO SOUTPAN ROAD, PROCEED AND ENTER THE CIRCLE, TURN LEFT INTO BAVIANSPOORT ROAD,

PROCEED INTO MOLOTO ROAD, PROCEED INTO R573 IN MHLANGA, PROCEED ON R573 TURN LEFT INTO MARBLE HALL TAXI RANK AND BACK THE SAME ROUTE.

7.1.1.6. MARABASTAD MAIN TAXI RANK (Origin), WONDERKOP TAXI RANK (Destination) -GPTSH(BPLALDTA)0306(1001IF10024N00198849)FROM BAZAAR TAXI RANK LOADTURN LEFT INTO COWIE STREET, RIGHT INTO BLOED STREET, PROCEED AND TURN RIGHT INTO DF MALAN, PROCEED AND JOIN R511, PROCEED THROUGH HARTEBEES TO MAJAKANENG, TURN RIGHT NITO PILANES R566 THROUGH TO BAPONG, TURN LEFT INTO SEGWAILANE TO WONDERKOP TAXI RANK OFFLOAD AND LOAD, RETURN BACK THE SAME ROUTE TO BAZAAR TAXI RANK.

ALTINATIVE: FROM BAZAAR TAXI RANK LOADTURN LEFT INTO COWIE STREET, RIGHT INTO BLOED STREET, PROCEED AND TURN RIGHT INTO DF MALAN, PROCEED AND JOIN R511, PROCEED THROUGH HARTEBEES ROAD TURN LEFT INTO R104, PROCEED TO DAMDORAIN OFFLOAD AND PROCEED TO MAJAKANENG, TURN RIGHT INTO PILANES R566 THROUGH TO BAPONG, TURN LEFT INTO BOP MINE OFFLOAD AND RETURN TO WONDERKOP ROAD, PROCEED AND TURN LEFT INTO SEGWAILANE OFFLOAD AND LOAD AND PROCEED TO WONDERKOP TAXI RANK OFFLOAD AND LOAD AND RETURN BACK THE SAME ROUTE.

- 7.1.1.7. MARABASTAD MAIN TAXI RANK (Origin), Brits Taxi Rank (Destination) -GPTSH(BPLALDTA)0303(1001IF6000Z810198844)FROM PRETORIA MARABASTAD TAXI RANK, LOAD, TURN LEFT INTO COWIE STREET, PROCEED AND PASS BOOM STREET, TURN RIGHT INTO DF MALAN, OFFRAMP INTO VAN DER HOF ROAD, PROCEED STRAIGHT PASS SWARTSPRUIT, PROCEED AND PASS BOKENHOUTKLOOF ROAD DROP OFF AND LOAD AND PASS R566, TURN RIGHT INTO CROCODILE STREET, PROCEED STRAIGHT INTO BRITS TAXI RANK DROP OFF AND RETURN INTO, TURN R511, TURN LEFT INTO PIENAAR STREET, PROCEED INTO HYPER TRUNK TAXI RANK DROP OFF AND LOAD. ON RETURN: FROM VAN DER HOF ROAD, TURN LEFT INTO BAZAAR STREET, TURN RIGHT INTO COWIE STREET, PROCEED AND ENTER PRETORIA MARABASTAD TAXI RANK.
- 7.1.1.8. MARABASTAD MAIN TAXI RANK (Origin), modimolle (Nylstroom) (Destination) -GPTSH(BPLALDTA)0301(1001IF520ANG10198845)FROM MARABASTAD TAXI RANK, LOAD TURN LEFT INTO BOOM STREET, TURN LEFT INTO SOUTPAN ROAD, PROCEED AND ENTER THE CIRCLE, TURN RIGHT INTO N1. PROCEED STRAIGHT AND OFF RAMP INTO MARBLE HALL ROAD R33, PROCEED STRAIGHT INTO MODIMOLLE PLAZA TAXI RANK OFFLOAD AND LOAD AND RETURN BACK THE SAME ROUTE.

ALTINATIVE:MODIMOLLE B ROUTE: FROM MARABASTAD TAXI RANK, LOAD AND TURN LEFT INTO COWIE STREET, PROCEED STRAIGHT AND TURN RIHGT INTO BLOED STREET, TURN RIGHT INTO DF MALAN, PROCEED TO WONDERBOOM ROAD AND TURN RIGHT INTO R566, PRCEED AND TURN LEFT INTO R101 AND THEN RIGHT INTO MODIMOLLE TAXI RANK OFFLOAD AND LOAD, RETURN BACK THE SAME ROUTE

7.1.1.9. MARABASTAD MAIN TAXI RANK (Origin), Marble Hall (Marblehall) (Via Point 1), Marble Hall (Marblehall) (Destination) -GPTSH(BPLALDTA)0303.INP(1001IF8201N610058112)0304 FROM MARABASTAD TAXI RANK, LOAD TURN LEFT INTO BOOM STREET, TURN LEFT INTO SOUTPAN ROAD, PROCEED AND ENTER THE CIRCLE, TURN LEFT INTO BAVIANSPOORT ROAD, PROCEED INTO MOLOTO ROAD, PROCEED INTO R573 IN MHLANGA, TURN LEFT INTO 15 BATALION ROAD, TURN RIGHT INTO VALBANK ROAD, PROCEED AND TURN LEFT INTO R573, PROCEED AND TURN LEFT INTO MARBLE HALL TAXI RANK.

RETURN USING SAME ROUTE

7.1.1.1 MARABASTAD MAIN TAXI RANK (Origin), Brits Taxi Rank (Destination) -GPTSH(BPLALDTA)0303a.INP(1001IF6000Z810058114)0303 FROM PRETORIA MARABASTAD TAXI RANK, LOAD, TURN LEFT INTO COWIE STREET, PROCEED AND PASS BOOM STREET, TURN RIGHT INTO DF MALAN, OFFRAMP INTO VAN DER HOF ROAD, PROCEED STRAIGHT PASS SWARTSPRUIT, PROCEED AND PASS

BOKENHOUTKLOOF ROAD, PROCEED AND PASS R511, PROCEED STRAIGHT INTO N4, PROCEED PASS R566, TURN RIGHT INTO CROCODILE STREET, PROCEED STRAIGHT INTO BRITS TAXI RANK. DROP OFF AND LOAD.

RETURN BACK USING THE SAME ROUTE.

ON RETURN: FROM VAN DER HOF ROAD, TURN LEFT INTO BAZAAR STREET, TURN RIGHT INTO COWIE STREET, PROCEED AND ENTER PRETORIA MARABASTAD TAXI RANK.

7.1.1.1 MARABASTAD MAIN TAXI RANK (Origin), SOSHANGUVE BLOCK T AND V (Destination) -

GPTSH(BPLLDTA)0302(1001IF10021800058454)FROM PRETORIA MARABASTAD TAXI RANK, LOAD, TURN LEFT INTO COWIE STREET, PROCEED AND PASS BOOM STREET, TURN RIGHT INTO DF MALAN, PROCEED AND TURN LEFT INTO PAUL KRUGER STREET, PROCEED TO WONDERBOOM ROAD, TURN LEFT INTO R566, AT THE ROBBOT TURN RIGHT INTO ONDERSTEPOORT RD, PROCEED AND ENTER SOSHANGUVE BLOCK MM, ENTER BLOCK P, ENTER BLOCK Y, R, X, W, S, T, V AND BLOCK KK, DROP OFF ONLY, TURN AT BLOCK T, DROP OFF AND LOAD AND RETURN BACK THE SAME ROUTE TO PRETORIA MARABASTAD TAXI RANK. PICK UP ALL THE WAY UP TO PRETORIA MARABASTAD TAXI RANK

ALTERNATIVELY:

FROM DF MALAN TURN LEFT INTO MABOPANE HIGHWAY, PROCEED AND PASS BLOCK XX, PROCEED AND PASS BLOCK L, TURN RIGHT AT TOTAL GARAGE, PROCEED STRAIGHT INTO BLOCK H, G, F, BB, GG. DROP OFF, PROCEED UNTIL BLOCK JJ DROP OFF AND LOAD. RETURN BACK THE SAME ROUTE

7.1.1.1 MARABASTAD MAIN TAXI RANK (Origin), MABOPANE STATION MAIN TAXI RANK (Destination) -GPTSH(BPLLDTA)0304(1001IF1001T900058456)FROM MARABASTAD MAIN TAXI RANK, LOAD, TURN LEFT INTO MABOPANE HIGHWAY,PROCEED STRAIGHT INTO COMMISSIONER STREET, PROCEED AND TURN RIGHT INTO BUITEKANT STREET, PROCEED AND TURN LEFT INTO MABOPANE STATION, OFFLOAD AND LOAD.

RETURN BACK THE SAME ROUTE

- 7.2.) Current List of Routes
- 7.2.1.) Minibus taxi-type service
- 7.2.1.1. MARABASTAD MAIN TAXI RANK (Origin), MABOPANE STATION MAIN TAXI RANK (Destination) -GPTSH(BPLLDTA)0304(1001IF1001T900058456)FROM MARABASTAD MAIN TAXI RANK, LOAD, TURN LEFT INTO MABOPANE HIGHWAY, PROCEED STRAIGHT INTO COMMISSIONER STREET, PROCEED AND TURN RIGHT INTO BUITEKANT STREET, PROCEED AND TURN LEFT INTO MABOPANE STATION, OFFLOAD AND LOAD.

RETURN BACK THE SAME ROUTE

7.2.1.2. MARABASTAD MAIN TAXI RANK (Origin), SOSHANGUVE BLOCK T AND V (Destination) -GPTSH(BPLLDTA)0302(1001IF10021800058454)FROM PRETORIA MARABASTAD TAXI RANK, LOAD, TURN LEFT INTO COWIE STREET, PROCEED AND PASS BOOM STREET, TURN RIGHT INTO DF MALAN, PROCEED AND TURN LEFT INTO PAUL KRUGER STREET, PROCEED TO WONDERBOOM ROAD, TURN LEFT INTO R566, AT THE ROBBOT TURN RIGHT INTO ONDERSTEPOORT RD, PROCEED AND ENTER SOSHANGUVE BLOCK MM, ENTER BLOCK P, ENTER BLOCK Y, R, X, W, S, T, V AND BLOCK KK, DROP OFF ONLY, TURN AT BLOCK T, DROP OFF AND LOAD AND RETURN BACK THE SAME ROUTE TO PRETORIA MARABASTAD TAXI RANK. PICK UP ALL THE WAY UP TO PRETORIA MARABASTAD TAXI RANK

ALTERNATIVELY:

FROM DF MALAN TURN LEFT INTO MABOPANE HIGHWAY, PROCEED AND PASS BLOCK XX, PROCEED AND PASS BLOCK L, TURN RIGHT AT TOTAL GARAGE, PROCEED STRAIGHT INTO BLOCK H, G, F, BB, GG. DROP OFF, PROCEED UNTIL BLOCK JJ DROP OFF AND LOAD. RETURN BACK THE SAME ROUTE

7.2.1.3. MARABASTAD MAIN TAXI RANK (Origin), Brits Taxi Rank (Destination) -

GPTSH(BPLALDTA)0303a.INP(1001IF6000Z810058114)0303 FROM PRETORIA MARABASTAD TAXI RANK, LOAD, TURN LEFT INTO COWIE STREET, PROCEED AND PASS BOOM STREET, TURN RIGHT INTO DF MALAN, OFFRAMP INTO VAN DER HOF ROAD, PROCEED STRAIGHT PASS SWARTSPRUIT, PROCEED AND PASS BOKENHOUTKLOOF ROAD, PROCEED AND PASS R511, PROCEED STRAIGHT INTO N4, PROCEED PASS R566, TURN RIGHT INTO CROCODILE STREET, PROCEED STRAIGHT INTO BRITS TAXI RANK. DROP OFF AND LOAD.

RETURN BACK USING THE SAME ROUTE.

ON RETURN: FROM VAN DER HOF ROAD, TURN LEFT INTO BAZAAR STREET, TURN RIGHT INTO COWIE

STREET, PROCEED AND ENTER PRETORIA MARABASTAD TAXI RANK.

7.2.1.4. MARABASTAD MAIN TAXI RANK (Origin), Brits Taxi Rank (Destination) -

GPTSH(BPLALDTA)0303(1001IF6000Z810198844)FROM PRETORIA MARABASTAD TAXI RANK, LOAD, TURN LEFT INTO COWIE STREET, PROCEED

AND PASS BOOM STREET, TURN RIGHT INTO DF MALAN, OFFRAMP INTO VAN DER HOF ROAD, PROCEED STRAIGHT PASS SWARTSPRUIT, PROCEED AND PASS BOKENHOUTKLOOF ROAD DROP OFF AND LOAD AND PASS R566, TURN RIGHT INTO CROCODILE STREET, PROCEED STRAIGHT INTO BRITS TAXI RANK DROP OFF AND RETURN INTO, TURN R511, TURN LEFT INTO PIENAAR STREET, PROCEED INTO HYPER TRUNK TAXI RANK DROP OFF AND LOAD.

ON RETURN: FROM VAN DER HOF ROAD, TURN LEFT INTO BAZAAR STREET, TURN RIGHT INTO COWIE STREET, PROCEED AND ENTER PRETORIA MARABASTAD TAXI RANK.

7.2.1.5. MARABASTAD MAIN TAXI RANK (Origin), WONDERKOP TAXI RANK (Destination) -

GPTSH(BPLALDTA)0306(1001IF10024N00198849)FROM BAZAAR TAXI RANK LOADTURN LEFT INTO COWIE STREET, RIGHT INTO BLOED STREET, PROCEED AND TURN RIGHT INTO DF MALAN, PROCEED AND JOIN R511, PROCEED THROUGH HARTEBEES TO MAJAKANENG, TURN RIGHT NITO PILANES R566 THROUGH TO BAPONG, TURN LEFT INTO SEGWAILANE TO WONDERKOP TAXI RANK OFFLOAD AND LOAD, RETURN BACK THE SAME ROUTE TO BAZAAR TAXI RANK.

ALTINATIVE: FROM BAZAAR TAXI RANK LOADTURN LEFT INTO COWIE STREET, RIGHT INTO BLOED STREET, PROCEED AND TURN RIGHT INTO DF MALAN, PROCEED AND JOIN R511, PROCEED THROUGH HARTEBEES ROAD TURN LEFT INTO R104, PROCEED TO DAMDORAIN OFFLOAD AND PROCEED TO MAJAKANENG, TURN RIGHT INTO PILANES R566 THROUGH TO BAPONG, TURN LEFT INTO BOP MINE OFFLOAD AND RETURN TO WONDERKOP ROAD, PROCEED AND TURN LEFT INTO SEGWAILANE OFFLOAD AND LOAD AND PROCEED TO WONDERKOP TAXI RANK OFFLOA AND LOAD AND RETURN BACK THE SAME ROUTE.

7.2.1.6. MARABASTAD MAIN TAXI RANK (Origin), JANE FURSE MAIN TAXI RANK* (Destination) -GPTSH(BPLALDTA)0305(1001IF1001ZA10198846)FROM PRETORIA MARABASTAD TAXI RANK LOAD, TURN LEFT INTO BOOM STREET, TURN RIGHT INTO SCHUBERT STREET, PROCEED AND TURN LEFT INTO SCHOEMAN STREET, PROCEED STRAIGHT AND JOIN N4 TO BRONKORSTPRUIT, PROCEED AND JOIN R25 PROCEED STRAIGHT AND TURN RIGHT INTO R25, AT THE FOURWAYS STOP TURN LEFT TO BRONKONSPRUIT, PROCEED STRAIGHT ON R25, PASS BRONKONSPRUIT, VERENA, DENNILTON UP TO GROBLERSDAL DROP OFF, PROCEED STRAIGHT ON R25, PROCEED AND TURN LEFT AND DROP OFF AT THE FOLLOWING TOWNS: MOTETEMA, TAFELKOP, EENSGEVONDEN, ZUIKERBOSCPLAAS, LUCKAU, VRISCHGEWAAS, GEMSOBOKSPRUIT, KLIPSPRUIT, VIERFONTEIN, VLEESCHBOOM, NEBO, RIETFONTEIN, UITKYK, GLENCOWIE, OUDE STAD, MASELEROEM STAD, VERGELEGEN, PROCEED STRAIGHT AND TURN RIGHT INTO JANE FURSE TAXI RANK DROP OFF AND LOAD, RETURN BACK THE SAME ROUTE TO PRETORIA MARABASTAD TAXI RANK.

7.2.1.7. MARABASTAD MAIN TAXI RANK (Origin), Marble Hall (Marblehall) (Destination) -GPTSH(BPLADTA)0301(1001IF5201N610198847)FROM MARABASTAD TAXI RANK, LOAD TURN LEFT INTO BOOM STREET, TURN LEFT INTO SOUTPAN ROAD, PROCEED AND ENTER THE CIRCLE, TURN LEFT INTO BAVIANSPOORT ROAD, PROCEED INTO MOLOTO ROAD, PROCEED INTO R573 IN MHLANGA,TURN LEFT INTO 115 BATALION ROAD, TURN RIGHT INTO R573, PROCEED STRAIGHT AND TURN LEFT INTO MARBLE HALL TAXI RANK. RETURN BACK THE SAME ROUTE. ALTINATIVE: FROM MARABASTAD TAXI RANK, LOAD TURN LEFT INTO BOOM STREET, TURN LEFT INTO

SOUTPAN ROAD, PROCEED AND ENTER THE CIRCLE, TURN LEFT INTO BAVIANSPOORT ROAD, PROCEED INTO MOLOTO ROAD, PROCEED INTO R573 IN MHLANGA, PROCEED ON R573 TURN LEFT INTO MARBLE HALL TAXI RANK AND BACK THE SAME ROUTE.

1) AOGPGP0127493 2) PJ MAHLANGU 6601165276089 0	 83 JAN COETZEE STREET, JAN NIEMAND PARK, PRETORIA, 0186 Mamelodi Local Long Distance Taxi Association
4) LGPGP01100390 Amendment of Route6)	5) 1 x 15 (Seating) Gazette Number: GPGTSHW912 (18 Jul 2019)

7.1.) Proposed List of Routes

7.1.1.) Minibus taxi-type service

7.1.1.1 DENNEBOOM/MAMELODI EAST TAXI RANK (Origin), DENNEBOOM/MAMELODI MAIN TAXI RANK (Destination) -GPTSH(MALLDTA)2115(1001QA1001P900195634)Dennboom into Tsamaya road and turn left and proceed into Stormvoel road proceed and pass Eersterus load and offload and proceed straight to East Lynn load and offload and proceed into Traffic Circle turn right into Fry Street proceed and turn left into Benswart Street proceed into Cordonia street offload and load proceed into Waverley Mall load and offload turn left into Heritzog proceed into Frates road and turn left load and offload proceed into Benswart Street turn right load and offload proceed into Voortrekker road load and

offload proceed into Lavender road pass Wonderboom Junction load and offload proceed into D. F. Malan Drive proceed into Mayville mall load and offload using Van Rensberg road turn right Mansfield Ave proceed into Fred Nicholson Street load and offload proceed pass Eugen Marais Hospital load and offload proceed cross Voortrekker road load and offload turn right into Hendrick Verwoed Drive proceed and turn left into Benswart road load and offload proceed and turn left into Stormvoel road load and offload proceed pass EastLynn load and offload pass Eersterus load and offload proceed into Denneboom.

7.1.1.2. Eerste Fabrieke (Eerste Fabrieke Station) (Origin), NELLMAPIUS MAIN TAXI RANK (Destination) -GPTSH(MALLDTA)2116(1000PP1001Q900195635)EERSTE FABRIEKE TAXI RANK TO LUSAKA VIA NELLMAPUIS From Eerste Fabrieke Taxi rank proceed turn left into Alwyn Street load and offload proceed into Traffic circle load and offload turn left into Hanstrydom road load and offload proceed turn right into Hatherley road load and offload proceed into Hatherley Cemetry and surrounding sections (Areas) load and offload turn and return back to Hanstrydom turn right proceed load and offload proceed turn right into Mohwelere Street load and offload proceed turn right to Hanstrydom proceed load and offload into Mahube Valley Maxcity proceed to StoffelPark load and offload return using the same route to Eerste Fabrieke Station.

7.1.1.3. DENNEBOOM STATION MAIN TAXI RANK (Origin), CENTURION CBD MAIN TAXI RANK (Destination) -GPTSH(MALLDTA)2117(1001MY1001U900195637)From DenneboomTaxi rank turn left into Tsamaya Road proceed at Masakhane Bridge ¡V turn left into Watloo road proceed and join Watermeyer road, turn right into N4 highway proceed and turn left into N1 Johannesburg highway ¡V proceed until John Vorster Drive offramp ¡V proceed until Lenchen Avenue North ¡V turn right and turn left into Centurion Taxi Rank and return (Back to Denneboom) turn into South street and turn left into Hendrick Verwoed (R25)street change into John Vorster drive Witbank and proceed / turn left into Watermeyer road ¡V change into Watloo road and turn left into Zasm road into Denneboom Taxi Rank. fæ ALTENATIVE ROAD FROM DENNEBOOM TO CENTURION TAXI RANK

From Denneboom Taxi rank turn left to Tsamaya road, proceed straight to Sternvoort Road _iV turn left into Petrolium road, proceed, turn right to Watloo Road, turn left into Pretoria Road proceed and turn right into Hans Strydjom road _iV proceed straight and join Delmas road join Littleton road _iV turn right into Centurion Taxi rank _iV offload and load turn right into Botha street, again go back to Denneboom Taxi Rank in Mamelodi using the same route. fæ ALTENATIVE ROAD FROM CENTURION TO DENNEBOOM TAXI RANK

Turn left into Botha Ave, proceed turn right into M10, left into Sunderland Ridge, proceed to M10 Garsfontein, proceed pass R21, proceed pass M29 proceed pass M57, proceed pass M50 Delmas Road, proceed pass M33 into Lynwood Ridge, proceed pass M30 into Menlyn proceed pass Gildah Street proceed pass S. T. Barnard Road proceed pass M11 Atterbury Road proceed pass M6 Onbekend Road, proceed pass Silverlake, proceed to Circle pass over N4 Witbank Highway turn into Pretoria Road, proceed turn left into Simon Vermoeten Road ¡V proceed into Watlooo Road and turn into right into Tsamaya Road into Denneboom Taxi Rank.

7.1.1.4. MAMELODI DENNEBOOM TAXI RANK (Origin), Daveyton Square (Daveyton Square) (Destination) -GPTSH(MALLDTA) 2113(1001KB1000P610195630)From Mahube Maxcity Taxi Rank turn left into M8 proceed to Hans Strydom (Solomon Mahlangu) M10 road load and offload, pass Vista University load and offload proceed to Nellmaphius load and offload proceed to Trade Centre Six Fountains load and offload , proceed turn left into Graham road M6 (Onbekend), proceed pass Silverlakes offload and turn into R25 load and offload , proceed pass Wellbekend Police Station load and offload, turn left into R50 Delmas road proceed and turn right into Hollfontein road proceed into Ethwathwa proceed into Esselen street load and offload, proceed into the Circle turn left and proceed into SquareTaxi Rank load and offload using the same route back to Mamelodi Maxcity Taxi Rank.

On return:From Square Mall Taxi Rank turn right into Esselen street straight to the Circle Jan Heald street proceed straight to Kingsway road and turn right into Pretoria R51, proceed straight into M44 Bronkhorspruit road and turn left into Pamona M32, proceed straight into R24 and turn right, proceed into R21 to N1 North, proceed into N4 East ramp, proceed into Watermeyer off ramp North, proceed straight into Watloo road over Masakhane Bridge into Tsamaya turn right into Denneboom Taxi Rank load and offload, proceed into Tsamaya turn right and proceed to Mahube Maxcity Taxi Rank, turn back using the same route to Daveyton Square Taxi Rank.

From Square Mall Taxi Rank turn right into Esselen street straight to the Circle Jan Heald street proceed straight to Kingsway road and turn right straight to Springs road R51 turn right into M44 Bronkhorspruit road, turn left into M32 Pamona road, proceed into R23 and proceed into R21 to N1 North, proceed into Stormvoel offramp, proceed and turn right into Stormvoel road, proceed into baviaanspoort and turn left and proceed turn right into Eastlynn Satelite Taxi rank load and offload, proceed into Stormvoel road proceed into Tsamaya road turn right into Denneboom Taxi Rank load and offload, proceed into Tsamaya and turn right, proceed to Mahube Maxcity Taxi Rank.

7.1.1.5. MAHUBE VALLEY (MAMELODI EAST) (Origin), CENTURION CBD MAIN TAXI RANK (Destination) -

GPTSH(MALLDTA)2114(1000PR1001U900195631)From Mahube Maxcity Taxi Rank turn left to Hans Strydjom Road proceed turn left into Hector Peterson Avenue proceed to Lusaka at Trafic Circle on Konyane Street offload and load and get back to Hector Peterson Road proceed into Hector Peterson Avenue proceed past Kgarara Avenue on the left proceed past Tepanyeko Avenue on the right proceed pick – up at corner at Tshukudu street next to Victory General Dealer proceed past Meetsee – A – Bophelo Primary School on the right proceed past Benjamin Seema street proceed past Maswanganye street proceed past Benjamin Seema street on the right proceed Shubane Street on the left past Napasadi Street on the right proceed past the clinic on the left past Ndwandwa Street on the right past Rev. Smith Street on the right turn left into Hans Strydjom proceed past Shilovane Street proceed past Mohwelere street / Hintercand Avenue and Vista University Campus on the right proceed past Hartherland Landfill Road on the left proceed past

Nellmapuis on the right proceed past Alwyn street on the right proceed past Pretoria road (104) proceed and turn right into the N4 Pretoria highway past Gateway industrial park on the right proceed to Simon Vermooten drive off- ramp on the left past Rousseau road off – ramp on the left past Watermeyer street off –ramp on the left proceed past CSIR on the left and turn left into the (N1) Johannesburg proceed past the King highway bridge proceed past Meiring Nause (M6) off – ramp on the laft proceed past Lynnwood road off- ramp on the left past Garsfontein road bridge (M10) proceed past Rigel Avenue off-ramp on the left proceed past OR Tambo International Airport (21) proceed at (M18) Botha Avenue. From (N1) Johannesburg South proceed on (M18) Botha Avenue and turn right into Alexandra roads proceed past Jean Avenue proceed past the engine garage on the right offload and load proceed and turn left into john Vooster Drive (M17) proceed past Golf Estate on the left offload and load proceed past Golf Estate on the right and proceed past Nellmapius Raod and turn right into South downs Mall drop off and load proceed and back with John Vooster Drive (M17) to the CBD Taxi Rank, Centurion Drop Off. RETURN JOURNEY

Pick- up from the CBD Taxi Rank in Centurion turn right into Lechen Avenue and turn right into South Street past Continental Tyres and Tiger Wheel and tyre and turn right into Heuwel Street proceed and turn left into John Vooster Drive 0(M17) proceed past the Centurion gate Mall and turn left into (N1) Polokwane Highway and proceed in the same route in reverse and drop – off Lusaka at the Traffic Circle on Kenyana street.

7.1.1.6. MAHUBE VALLEY (MAMELODI EAST) (Origin), Akasia (Northern Pretoria) (Destination) -

GPTSH(MALLDTA)2012A1(1000PR1201GG00195633)From Mamelodi East Taxi Rank (Mahube) turn left into Tsamaya Drive proceed at Balebogeng turn right into Cross Street proceed turn left into Ledwaba street proceed turn left into Sibande street proceed turn left into Tsomo Street proceed at the Traffic Circle turn left into Shabangu Street proceed at Maseko temporary allocated Taxi Rank load and turn right into Pitje Street proceed at Traffic Circle turn left into Sekhukhune Street proceed at Traffic Circle turn left into Maphalla Street proceed at Traffic Circle load and turn left into Denneboom Drive proceed turn right at Stormvoel Road proceed turn right Jan Cotzee Street proceed at Spar Shopping Centre offload proceed at Baviaan Road turn right proceed turn left into Zambezi Drive using our original Road to Akasia and back.

7.1.1.7. DENNEBOOM STATION MAIN TAXI RANK (Origin), Monsterloos (Greater Groblersdal Rural) (Destination) -GPTSH(MALLDTA)2011(1001MY520B5S10170127)FROM DENNEBOOM TAXI RANK VIA TSAMAYA ROAD, TURN LEFT AT HANS STRYDJOM ROAD, PROCEED AND JOIN R573 ROAD, TURN RIGHT AT MOLOTO ROAD, PROCEED STRAIGHT PAST KWAMHLANGA, TURN RIGHT AT MOTETI ROAD PAST PHILADELPHIA HOSPITAL. TURN LEFT AT R25 ROAD, PROCEED RIGHT AT R33 ROAD AND PROCEED PAST GROBLERSOAL THROUGH JAN VAN RIEBECK STREET, TURN LEFT AT MOTETEMA ROAD, PROCEED PAST MOTETEMA, PROCEED PAST TAFELKOP, TURN RIGHT AT R759 ROAD PROCEED AND GET INTO MONSERLUS TAXI RANK, OFFLOAD AND LOAD RETURN BACK TO DENNEBOOM TAXI RANK USING THE SAME ROUTE.

- 7.1.1.8. MAMELODI DENNEBOOM TAXI RANK (Origin), Akasia (Northern Pretoria) (Destination) -GPTSH(MALLDTA)2012(1001KB1201GG00170129)MAMELODI TO WONDERPARK FROM MAMELODI EAST TAXI RANK(MAHUBE) TURN RIGHT INTO HANS STRYDJOM, TURN LEFT INTO BAVIAANSPOORT WEG, PROCEED INTO ZAMBESI DRIVE, PROCEED PASS KOLONADE SHOPPING COMPLEX OFFLOADING, PROCEED PASS SINOVILLE. OFFLOAD AND PROCEED PASS WONDERBOOM STATION, OFFLOAD AND TURN LEFT INTO GERITZ MARITZ STREET, PROCEED AND TURN LEFT INTO BRITS ROAD, PROCEED AND TURN RIGHT INTO WONDERPARK SHOPPING CENTRE. OFFLOAD AND LOAD, RETURN BACK TO MAMELODI EAST (MAHUBE) TAXI RANK USING THE SAME ROUTE.
- 7.1.1.9. DENNEBOOM STATION MAIN TAXI RANK (Origin), MAMELODI DENNEBOOM TAXI RANK (Destination) -GPTSH(MALLDTA)2005(1001MY1001KB00056751)FROM DENNEBOOM TAXI RANK TURN RIGHT INTO TSAMAYA ROAD , PROCEED AND TURN RIGHT INTO SHILOVANE STREET , PROCEED AND TURN LEFT INTO HANS STRYDOM STREET , PROCEED AND TURN RIGHT INTO HECTOR PETERSON , PROCEED AND PASS PHASE 5 SECTION , PROCEED TO SECTION 11 ,OFFLOAD AND LOAD , PROCEED TO SECTION EXTENTION 22 , OFFLOAD AND LOAD AFTER TRAFFIC CIRCLE MAKE A U-TURN INTO HECTOR PETERSON AND RETURN USING THE SAME ROUTE.
- 7.1.1.1 DENNEBOOM STATION MAIN TAXI RANK (Origin), MACHIDING MAIN TAXI RANK* (Destination) -GPTSH(MALLDTA)2006.INP(1001MY10021Q00056755)FROM DENNEBOOM STATION MAIN TAXI RANK, LOAD, TURN RIGHT INTO TSAMAYA ROAD, TURN LEFT INTO HANS STRYDOM ROAD, PROCEED STRAIGHT INTO R573, PROCEED AND TURN RIGHT INTO MOLOTO ROAD, PROCEED AND PASS KWA MHLANGA, PROCEED AND TURN RIGHT INTO DENILTON TAXI RANK, OFFLOAD ONLY, PROCEED AND TURN RIGHT INTO MOLOTO ROAD, PROCEED AND TURN LEFT INTO MACHIDING ROAD, PROCEED AND TURN RIGHT INTO MOLOTO ROAD, RIGHT INTO DENILTON TAXI RANK, OFFLOAD ONLY, PROCEED AND TURN RIGHT INTO MACHIDING MAIN TAXI RANK, OFFLOAD AND LOAD.

RETURN BACK USING SAME ROUTE:

7.1.1.1 DENNEBOOM STATION MAIN TAXI RANK (Origin), BRONKHORSPRUIT MAIN TAXI RANK (Destination) -GPTSH(MALLDTA)2010.INP(1001MY10020800056761)FROM DENNEBOOM STATION MAIN TAXI RANK, LOAD, TURN LEFT INTO MASAKHANE ROAD, PROCEED STRAIGHT INTO WATLOO ROAD, TURN LEFT INTO CHURCH STREET, PROCEED SILVERTON, PROCEED INTO PRETORIA STREET, LOAD, PROCEED AND TURN LEFT INTO KRUGER STREET, PROCEED AND TURN RIGHT INTO BRONKHOSPRUIT MAIN TAXI RANK, OFFLAOD AND LOAD,

RETURN USING THE SAME ROUTE.

7.1.1.1 DENNEBOOM STATION MAIN TAXI RANK (Origin), KWANDEBELE – KWA MHLANGA MAIN TAXI RANK* (Destination) - GPTSH(MALLDTA)2007.INP(1001MY10021R00056758)FROM DENNEBOOM STATION MAIN TAXI RANK, LOAD, TURN RIGHT INTO TSAMAYA ROAD, PROCEED AND TURN LEFT INTO HANS STRYDOM ROAD, PROCEED STRAIGHT R573, PROCEED AND TURN RIGHT INTO MOLOTO ROAD, PROCEED AND TURN LEFT INTO KWA MHLANGA TAXI RANK, OFFLOAD AND LOAD.

RETURN BACK USING SAME ROUTE.

7.1.1.1 DENNEBOOM STATION MAIN TAXI RANK (Origin), FALBANK MAIN TAXI RANK* (Destination) -GPTSH(MALLDTA)2008.INP(1001MY10021S00056759)FROM DENNEBOOM STATION MAIN TAXI RANK, LOAD, TURN RIGHT INTO TSAMAYA ROAD, PROCEED AND TURN LEFT INTO HANS STRYDOM STREET, PROCEED STRAIGHT INTO R573, PROCEED AND TURN RIGHT INTO MOLOTO ROAD, PROCEED TO MOLOTO VILLAGE, OFFLOAD, PROCEED AND TURN INTO R568, PROCEED AND TURN LEFT INTO VALBANK ROAD, PROCEED AND TURN RIGHT INTO VALBANK MAIN TAXI RANK. OFFLOAD AND LOAD.

RETURN BACK USING SAME ROUTE

7.1.1.1 DENNEBOOM STATION MAIN TAXI RANK (Origin), MAMELODI DENNEBOOM TAXI RANK (Destination) -GPTSH(MALLDTA)2003(1001MY1001KB00056749)FROM DENNEBOOM TAXI RANK LOAD AND PROCEED AND TURN RIGHT INTO TSAMAYA, PROCEED AND TURN RIGHT INTO BUFFERZONE SECTION, OFFLOAD AND LOAD, PROCEED TO IKAGENG SECTION, OFFLOAD AND LOAD, PROCEED TO EXTENTION 6, OFFLOAD AND LOAD ALL THE WAY, PROCEED TO EXTENTION 5, OFFLOAD AND LOAD.

RETURN ROUTE, FROM EXTENTION 5 TO DENNEBOOOM, FROM EXTENTION FIVE LOAD, RETURN USING THE SAME ROUTE, LOADING AND OFFLOADNG ALL THE WAY.

7.1.1.1 DENNEBOOM STATION MAIN TAXI RANK (Origin), MAMELODI DENNEBOOM TAXI RANK (Destination) -GPTSH(MALLDTA)2004(1001MY1001KB00056750)FROM DENNEBOOM TAXI RANK , LOAD AND TURN RIGHT INTO TSAMAYA ROAD , OFFLOAD AND LOAD , PROCEED TO MAHUBE VALLEY , TURN RIGHT INTO BOKAMOSO ROAD , OFFLOAD AND LOAD , PROCEED AND TURN RIGHT INTO HECTOR PETERSON STREET , OFFLOAD AND LOAD , PROCEED AND TURN LEFT INTO TSAMAYA ROAD , OFFLOADN AND LOAD ALONG THE WAY ,AND TURN LEFT INTO DENNEBOOM TAXI RANK , OFFLOAD AND LOAD.

RETURN USING SAME ROUTE

7.1.1.1 DENNEBOOM STATION MAIN TAXI RANK (Origin), Pretorius & Van Der Waldt (Pretorius & Van Der Waldt) (Destination) - GPTSH(MALLDTA)2002(1001MY1000L800056748)FROM DENNEBOOM STATION MAIN TAXI RANK, LOAD, TURN LEFT INTO MASAKHANE ROAD, PROCEED STRAIGHT INTO WATLOO ROAD, TURN RIGHT INTO PRETORIA STREET, PROCEED TO SILVERTON, OFFLOAD AND LOAD, PROCEED STRAIGHT INTO CHURCH STREET, OFFLOAD AND LOAD, PROCEED AND TURN RIGHT INTO VAN DER WALT STREET, OFFLOAD AND LOAD.

RETURN ROUTE:

FROM PRETORIA VAN DER WALT STREET INFORMAL TAXI, LOAD, TURN RIGHT INTO BOOM STREET, TURN RIGHT INTO PRINSLOO STREET, PROCEED AND TURN LEFT INTO CHURCH STREET,...PROCEED USING THE SAME ROUTE BACK TO DENNEBOOM STATION MAIN TAXI RANK.

7.1.1.1 DENNEBOOM STATION MAIN TAXI RANK (Origin), BELLE OMBRE MAIN TAXI RANK (Destination) -GPTSH(MALLDTA)2001.A1(1001MY1001R900056746)FROM DENNEBOOM STATION MAIN TAXI RANK, LOAD, TURN LEFT INTO TSAMAYA ROAD, PROCEED INTO STORMVOEL ROAD, PROCEED TO WATLOO STATION, OFFLOAD AND LOAD, PROCEED TO EERSTERUS STATION, OFFLOAD AND LOAD, PROCEED TO EASTLY SHOPPING CENTER, OFFLOAD AND LOAD, PROCEED AND TURN LEFT INTO C.R SWART AVENUE, PROCEED INTO MICHEAL BRINK STREET, PROCEED TO VILLERIA, DROP OFF AN DLOAD, PROCEED TO GEZINA, DROP OFF AND LOAD, PROCEED AND TURN LEFT INTO H VERWOERD 9TH AVENUE, DROP OFF AND LOAD, TURN RIGHT INTO DOCTOR SAVAGE ROAD, PROCEED TO HF VERWOERD HOSPITAL, DROP OFF AND LOAD, PROCEED AND TURN RIGHT INTO BLOED STREET, PROCEED TO PRINSLOO TAXI RANK, OFFLOA, PROCEED AND TURN RIGHT INTO JERUSALEM STREET, PROCEED AND TURN RIGHT INTO BOOM STREET, OFFLOAD,

PROCEED TO MARABASTAD/BELLE OMBRE MAIN TAXI RANK, OFFLOAD AND LOAD,

RETURN ROUTE:

FROM MARABASTAD/BELLE OMBRE MAIN TAXI RANK, LOAD, TURN LEFT INTO BOOM STREET, TURN LEFT INTO VOORTEKKER ROAD, PROCEED AND TURN RIGHT INTO FREDERIKA STREET, OFFLOAD AND LOAD, TURN RIGHT INTO FRATES STRET, PROCEED AND TURN LEFT INTO MICHAEL BRINK STREET, OFFLOAD AND LOAD,...CONTINUE USING SAME ROUTE AS TAKEN WHEN COMING TO BELLE OMBRE, ALL THE WAY BACK TO DENNEBOOM STATIO MAIN TAXI RANK.

- 7.1.1.1 DENNEBOOM STATION MAIN TAXI RANK (Origin), BELLE OMBRE MAIN TAXI RANK (Destination) -GPTSH(MALLDTA)2001(1001MY1001R900056743)FROM DENNEBOOM STATION MAIN TAXI RANK, LOAD, TURN LEFT INTO TSAMAYA ROAD, PROCEED INTO STORMVOEL ROAD, PROCEED TO WATLOO STATION, OFFLOAD AND LOAD, PROCEED TO EERSTERUS STATION, OFFLOAD AND LOAD, PROCEED TO EASTLY SHOPPING CENTER, OFFLOAD AND LOAD, PROCEED AND TURN LEFT INTO C.R SWART AVENUE, PROCEED TO KILNER PARK SHOPPING CENTER, OFFLOAD AND LOAD, PROCEED AND TURN RIGHT INTO SOUTPANSBERG ROAD, OFFLOAD AND LOAD, PROCEED TO QUEENSWOOD SHOPPING CENTER, OFFLOAD AND LOAD, PROCEED TO RIETEN DALE OLD AGE HOSPITAL, OFFLOAD AND LOAD, PROCEED STRAIGHT INTO DOCTOR SAVAGE ROAD, TURN RIGHT INTO BLOED STREET, PROCEED TO BLOED STREET TAXI RANK, OFFLOAD, PROCEED AND TURN RIGHT INTO JERUSALEM STREET, OFFLOAD, TURN RIGHT INTO BOOM STREET, OFFLOAD, PROCEED TO MARABASTAD/BELLE OMBRE MAIN TAXI RANK, OFFLOAD AND LOAD, RETURN BACK USING THE SAME ROUTE.
- 7.2.) Current List of Routes
- 7.2.1.) Minibus taxi-type service
- 7.2.1.1. DENNEBOOM STATION MAIN TAXI RANK (Origin), BELLE OMBRE MAIN TAXI RANK (Destination) -GPTSH(MALLDTA)2001(1001MY1001R900056743)FROM DENNEBOOM STATION MAIN TAXI RANK, LOAD, TURN LEFT INTO TSAMAYA ROAD, PROCEED INTO STORMVOEL ROAD, PROCEED TO WATLOO STATION, OFFLOAD AND LOAD, PROCEED TO EERSTERUS STATION, OFFLOAD AND LOAD, PROCEED TO EASTLY SHOPPING CENTER, OFFLOAD AND LOAD, PROCEED AND TURN LEFT INTO C.R SWART AVENUE, PROCEED TO KILNER PARK SHOPPING CENTER, OFFLOAD AND LOAD, PROCEED AND TURN RIGHT INTO SOUTPANSBERG ROAD, OFFLOAD AND LOAD, PROCEED TO QUEENSWOOD SHOPPING CENTER, OFFLOAD AND LOAD, PROCEED TO RIETEN DALE OLD AGE HOSPITAL, OFFLOAD AND LOAD, PROCEED STRAIGHT INTO DOCTOR SAVAGE ROAD, TURN RIGHT INTO BLOED STREET, PROCEED TO BLOED STREET TAXI RANK, OFFLOAD, PROCEED AND TURN RIGHT INTO JERUSALEM STREET, OFFLOAD, TURN RIGHT INTO BOOM STREET, OFFLOAD, PROCEED TO MARABASTAD/BELLE OMBRE MAIN TAXI RANK, OFFLOAD AND LOAD, RETURN BACK USING THE SAME ROUTE.
- 7.2.1.2. DENNEBOOM STATION MAIN TAXI RANK (Origin), BELLE OMBRE MAIN TAXI RANK (Destination) -GPTSH(MALLDTA)2001.A1(1001MY1001R900056746)FROM DENNEBOOM STATION MAIN TAXI RANK, LOAD, TURN LEFT INTO TSAMAYA ROAD, PROCEED INTO STORMVOEL ROAD, PROCEED TO WATLOO STATION, OFFLOAD AND LOAD, PROCEED TO EERSTERUS STATION, OFFLOAD AND LOAD, PROCEED TO EASTLY SHOPPING CENTER, OFFLOAD AND LOAD, PROCEED AND TURN LEFT INTO C.R SWART AVENUE, PROCEED INTO MICHEAL BRINK STREET, PROCEED TO VILLERIA, DROP OFF AN DLOAD, PROCEED TO GEZINA, DROP OFF AND LOAD, PROCEED AND TURN LEFT INTO HF VERWOERD 9TH AVENUE, DROP OFF AND LOAD, TURN RIGHT INTO DOCTOR SAVAGE ROAD, PROCEED TO HF VERWOERD HOSPITAL, DROP OFF AND LOAD, PROCEED AND TURN RIGHT INTO BLOED STREET, PROCEED TO PRINSLOO TAXI RANK, OFFLOA, PROCEED AND TURN RIGHT INTO JERUSALEM STREET, PROCEED AND TURN RIGHT INTO BOOM STREET, OFFLOAD, PROCEED TO MARABASTAD/BELLE OMBRE MAIN TAXI RANK, OFFLOAD AND LOAD,

RETURN ROUTE:

FROM MARABASTAD/BELLE OMBRE MAIN TAXI RANK, LOAD, TURN LEFT INTO BOOM STREET, TURN LEFT INTO VOORTEKKER ROAD, PROCEED AND TURN RIGHT INTO FREDERIKA STREET, OFFLOAD AND LOAD, TURN RIGHT INTO FRATES STRET, PROCEED AND TURN LEFT INTO MICHAEL BRINK STREET, OFFLOAD AND LOAD,...CONTINUE USING SAME ROUTE AS TAKEN WHEN COMING TO BELLE OMBRE, ALL THE WAY BACK TO DENNEBOOM STATIO MAIN TAXI RANK.

7.2.1.3. DENNEBOOM STATION MAIN TAXI RANK (Origin), Pretorius & Van Der Waldt (Pretorius & Van Der Waldt) (Destination) - GPTSH(MALLDTA)2002(1001MY1000L800056748)FROM DENNEBOOM STATION MAIN TAXI RANK, LOAD, TURN LEFT INTO MASAKHANE ROAD, PROCEED STRAIGHT INTO WATLOO ROAD, TURN RIGHT INTO PRETORIA STREET, PROCEED TO SILVERTON, OFFLOAD AND LOAD, PROCEED STRAIGHT INTO CHURCH STREET, OFFLOAD AND LOAD, PROCEED AND TURN RIGHT INTO VAN DER WALT STREET, OFFLOAD AND LOAD. **RETURN ROUTE:**

FROM PRETORIA VAN DER WALT STREET INFORMAL TAXI, LOAD, TURN RIGHT INTO BOOM STREET, TURN RIGHT INTO PRINSLOO STREET, PROCEED AND TURN LEFT INTO CHURCH STREET,...PROCEED USING THE SAME ROUTE BACK TO DENNEBOOM STATION MAIN TAXI RANK.

7.2.1.4. DENNEBOOM STATION MAIN TAXI RANK (Origin), MAMELODI DENNEBOOM TAXI RANK (Destination) -GPTSH(MALLDTA)2003(1001MY1001KB00056749)FROM DENNEBOOM TAXI RANK LOAD AND PROCEED AND TURN RIGHT INTO TSAMAYA, PROCEED AND TURN RIGHT INTO BUFFERZONE SECTION, OFFLOAD AND LOAD, PROCEED TO IKAGENG SECTION, OFFLOAD AND LOAD, PROCEED TO EXTENTION 6, OFFLOAD AND LOAD ALL THE WAY, PROCEED TO EXTENTION 5, OFFLOAD AND LOAD.

RETURN ROUTE, FROM EXTENTION 5 TO DENNEBOOOM, FROM EXTENTION FIVE LOAD, RETURN USING THE SAME ROUTE, LOADING AND OFFLOADNG ALL THE WAY.

7.2.1.5. DENNEBOOM STATION MAIN TAXI RANK (Origin), MAMELODI DENNEBOOM TAXI RANK (Destination) -GPTSH(MALLDTA)2004(1001MY1001KB00056750)FROM DENNEBOOM TAXI RANK, LOAD AND TURN RIGHT INTO TSAMAYA ROAD, OFFLOAD AND LOAD, PROCEED TO MAHUBE VALLEY, TURN RIGHT INTO BOKAMOSO ROAD, OFFLOAD AND LOAD, PROCEED AND TURN RIGHT INTO HECTOR PETERSON STREET, OFFLOAD AND LOAD, PROCEED AND TURN LEFT INTO TSAMAYA ROAD, OFFLOADN AND LOAD ALONG THE WAY ,AND TURN LEFT INTO DENNEBOOM TAXI RANK, OFFLOAD AND LOAD.

RETURN USING SAME ROUTE

7.2.1.6. DENNEBOOM STATION MAIN TAXI RANK (Origin), MAMELODI DENNEBOOM TAXI RANK (Destination) -GPTSH(MALLDTA)2005(1001MY1001KB00056751)FROM DENNEBOOM TAXI RANK TURN RIGHT INTO TSAMAYA ROAD, PROCEED AND TURN RIGHT INTO SHILOVANE STREET, PROCEED AND TURN LEFT INTO HANS STRYDOM STREET, PROCEED AND TURN RIGHT INTO HECTOR PETERSON, PROCEED AND PASS PHASE 5 SECTION, PROCEED TO SECTION 11, OFFLOAD AND LOAD, PROCEED TO SECTION EXTENTION 22, OFFLOAD AND LOAD AFTER TRAFFIC CIRCLE MAKE A U-TURN INTO HECTOR PETERSON AND RETURN USING THE SAME ROUTE.

1) AOGPGP0127502 2) VUSIMUZI LUCAS SKHOSANA 8 8205056655084	 1742 BLOCK P, SOSHANGUVE, TSHWANE, 0152 Bazaar Pretoria Local and Long Distance Taxi Association 		
4) LGPGP01161115 Amendment of Route6)	5) 1 x 15 (Seating) Gazette Number: GPGTSHW912 (18 Jul 2019)		

7.1.) Proposed List of Routes

7.1.1.) Minibus taxi-type service

7.1.1.1. MARABASTAD MAIN TAXI RANK (Origin), Marble Hall (Marblehall) (Via Point 1), Marble Hall (Marblehall) (Destination) -GPTSH(BPLALDTA)0303.INP(1001IF8201N610058112)0304 FROM MARABASTAD TAXI RANK, LOAD TURN LEFT INTO BOOM STREET, TURN LEFT INTO SOUTPAN ROAD, PROCEED AND ENTER THE CIRCLE, TURN LEFT INTO BAVIANSPOORT ROAD, PROCEED INTO MOLOTO ROAD, PROCEED INTO R573 IN MHLANGA, TURN LEFT INTO 15 BATALION ROAD, TURN RIGHT INTO VALBANK ROAD, PROCEED AND TURN LEFT INTO R573, PROCEED AND TURN LEFT INTO MARBLE HALL TAXI RANK.

RETURN USING SAME ROUTE

7.1.1.2. MARABASTAD MAIN TAXI RANK (Origin), Brits Taxi Rank (Destination) -

GPTSH(BPLALDTA)0303a.INP(1001IF6000Z810058114)0303 FROM PRETORIA MARABASTAD TAXI RANK, LOAD, TURN LEFT INTO COWIE STREET, PROCEED AND PASS BOOM STREET, TURN RIGHT INTO DF MALAN, OFFRAMP INTO VAN DER HOF ROAD, PROCEED STRAIGHT PASS SWARTSPRUIT, PROCEED AND PASS BOKENHOUTKLOOF ROAD, PROCEED AND PASS R511, PROCEED STRAIGHT INTO N4, PROCEED PASS R566, TURN RIGHT INTO CROCODILE STREET, PROCEED STRAIGHT INTO BRITS TAXI RANK. DROP OFF AND LOAD.

RETURN BACK USING THE SAME ROUTE.

ON RETURN: FROM VAN DER HOF ROAD, TURN LEFT INTO BAZAAR STREET, TURN RIGHT INTO COWIE STREET, PROCEED AND ENTER PRETORIA MARABASTAD TAXI RANK.

7.1.1.3. MARABASTAD MAIN TAXI RANK (Origin), SOSHANGUVE BLOCK T AND V (Destination) -

GPTSH(BPLLDTA)0302(1001IF10021800058454)FROM PRETORIA MARABASTAD TAXI RANK, LOAD, TURN LEFT INTO COWIE STREET, PROCEED AND PASS BOOM STREET, TURN RIGHT INTO DF MALAN, PROCEED AND TURN LEFT INTO PAUL KRUGER STREET, PROCEED TO WONDERBOOM ROAD, TURN LEFT INTO R566, AT THE ROBBOT TURN RIGHT INTO ONDERSTEPOORT RD, PROCEED AND ENTER SOSHANGUVE BLOCK MM, ENTER BLOCK P, ENTER BLOCK Y, R, X, W, S, T, V AND BLOCK KK, DROP OFF ONLY, TURN AT BLOCK T, DROP OFF AND LOAD AND RETURN BACK THE SAME ROUTE TO PRETORIA MARABASTAD TAXI RANK. PICK UP ALL THE WAY UP TO PRETORIA MARABASTAD TAXI RANK

ALTERNATIVELY:

FROM DF MALAN TURN LEFT INTO MABOPANE HIGHWAY, PROCEED AND PASS BLOCK XX, PROCEED AND PASS BLOCK L, TURN RIGHT AT TOTAL GARAGE, PROCEED STRAIGHT INTO BLOCK H, G, F, BB, GG. DROP OFF, PROCEED UNTIL BLOCK JJ DROP OFF AND LOAD. RETURN BACK THE SAME ROUTE

7.1.1.4. MARABASTAD MAIN TAXI RANK (Origin), MABOPANE STATION MAIN TAXI RANK (Destination) -GPTSH(BPLLDTA)0304(1001IF1001T900058456)FROM MARABASTAD MAIN TAXI RANK, LOAD, TURN LEFT INTO MABOPANE HIGHWAY, PROCEED STRAIGHT INTO COMMISSIONER STREET, PROCEED AND TURN RIGHT INTO BUITEKANT STREET, PROCEED AND TURN LEFT INTO MABOPANE STATION, OFFLOAD AND LOAD.

RETURN BACK THE SAME ROUTE

- 7.1.1.5. MARABASTAD MAIN TAXI RANK (Origin), Brits Taxi Rank (Destination) -GPTSH(BPLALDTA)0303(1001IF6000Z810198844)FROM PRETORIA MARABASTAD TAXI RANK, LOAD, TURN LEFT INTO COWIE STREET, PROCEED AND PASS BOOM STREET, TURN RIGHT INTO DF MALAN, OFFRAMP INTO VAN DER HOF ROAD, PROCEED STRAIGHT PASS SWARTSPRUIT, PROCEED AND PASS BOKENHOUTKLOOF ROAD DROP OFF AND LOAD AND PASS R566, TURN RIGHT INTO CROCODILE STREET, PROCEED STRAIGHT INTO BRITS TAXI RANK DROP OFF AND RETURN INTO, TURN R511, TURN LEFT INTO PIENAAR STREET, PROCEED INTO HYPER TRUNK TAXI RANK DROP OFF AND LOAD. ON RETURN: FROM VAN DER HOF ROAD, TURN LEFT INTO BAZAAR STREET, TURN RIGHT INTO COWIE STREET, PROCEED AND ENTER PRETORIA MARABASTAD TAXI RANK.
- 7.1.1.6. MARABASTAD MAIN TAXI RANK (Origin), modimolle (Nylstroom) (Destination) -GPTSH(BPLALDTA)0301(1001IF520ANG10198845)FROM MARABASTAD TAXI RANK, LOAD TURN LEFT INTO BOOM STREET, TURN LEFT INTO SOUTPAN ROAD, PROCEED AND ENTER THE CIRCLE, TURN RIGHT INTO N1. PROCEED STRAIGHT AND OFF RAMP INTO MARBLE HALL ROAD R33, PROCEED STRAIGHT INTO MODIMOLLE PLAZA TAXI RANK OFFLOAD AND LOAD AND RETURN BACK THE SAME ROUTE.

ALTINATIVE:MODIMOLLE B ROUTE: FROM MARABASTAD TAXI RANK, LOAD AND TURN LEFT INTO COWIE STREET, PROCEED STRAIGHT AND TURN RIHGT INTO BLOED STREET, TURN RIGHT INTO DF MALAN, PROCEED TO WONDERBOOM ROAD AND TURN RIGHT INTO R566, PRCEED AND TURN LEFT INTO R101 AND THEN RIGHT INTO MODIMOLLE TAXI RANK OFFLOAD AND LOAD, RETURN BACK THE SAME ROUTE

7.1.1.7. MARABASTAD MAIN TAXI RANK (Origin), JANE FURSE MAIN TAXI RANK* (Destination) -

GPTSH(BPLALDTA)0305(1001IF1001ZA10198846)FROM PRETORIA MARABASTAD TÁXI RANK LOAD, TURN LEFT INTO BOOM STREET, TURN RIGHT INTO SCHUBERT STREET, PROCEED AND TURN LEFT INTO SCHOEMAN STREET, PROCEED STRAIGHT AND JOIN N4 TO BRONKORSTPRUIT, PROCEED AND JOIN R25 PROCEED STRAIGHT AND TURN RIGHT INTO R25, AT THE FOURWAYS STOP TURN LEFT TO BRONKONSPRUIT, PROCEED STRAIGHT ON R25, PASS BRONKONSPRUIT, VERENA, DENNILTON UP TO GROBLERSDAL DROP OFF, PROCEED STRAIGHT ON R25, PROCEED AND TURN LEFT AND DROP OFF AT THE FOLLOWING TOWNS: MOTETEMA, TAFELKOP, EENSGEVONDEN, ZUIKERBOSCPLAAS, LUCKAU, VRISCHGEWAAS, GEMSOBOKSPRUIT, KLIPSPRUIT, VIERFONTEIN, VLEESCHBOOM, NEBO, RIETFONTEIN, UITKYK, GLENCOWIE, OUDE STAD, MASELEROEM STAD, VERGELEGEN, PROCEED STRAIGHT AND TURN RIGHT INTO JANE FURSE TAXI RANK DROP OFF AND LOAD, RETURN BACK THE SAME ROUTE TO PRETORIA MARABASTAD TAXI RANK.

7.1.1.8. MARABASTAD MAIN TAXI RANK (Origin), Marble Hall (Marblehall) (Destination) -GPTSH(BPLADTA)0301(1001IF5201N610198847)FROM MARABASTAD TAXI RANK, LOAD TURN LEFT INTO BOOM STREET, TURN LEFT INTO SOUTPAN ROAD, PROCEED AND ENTER THE CIRCLE, TURN LEFT INTO BAVIANSPOORT ROAD, PROCEED INTO MOLOTO ROAD, PROCEED INTO R573 IN MHLANGA,TURN LEFT INTO 115 BATALION ROAD, TURN RIGHT INTO R573, PROCEED STRAIGHT AND TURN LEFT INTO MARBLE HALL TAXI RANK. RETURN BACK THE SAME ROUTE.
ALTINATIVE: FROM MARABASTAD TAXI RANK, LOAD TURN LEFT INTO BOOM STREET, TURN LEFT INTO SOUTPAN ROAD, PROCEED AND ENTER THE CIRCLE, TURN LEFT INTO BAVIANSPOORT ROAD, PROCEED INTO MOLOTO ROAD, PROCEED INTO R573 IN MHLANGA,PROCEED ON R573 TURN LEFT INTO MARBLE HALL TAXI RANK AND BACK THE SAME ROUTE.

7.1.1.9. MARABASTAD MAIN TAXI RANK (Origin), WONDERKOP TAXI RANK (Destination) -

GPTSH(BPLALDTA)0306(1001IF10024N00198849)FROM BAZAAR TAXI RANK LOADTURN LEFT INTO COWIE STREET, RIGHT INTO BLOED STREET, PROCEED AND TURN RIGHT INTO DF MALAN, PROCEED AND JOIN R511, PROCEED THROUGH HARTEBEES TO MAJAKANENG, TURN RIGHT NITO PILANES R566 THROUGH TO BAPONG, TURN LEFT INTO SEGWAILANE TO WONDERKOP TAXI RANK OFFLOAD AND LOAD, RETURN BACK THE SAME ROUTE TO BAZAAR TAXI RANK.

ALTINATIVE: FROM BAZAAR TAXI RANK LOADTURN LEFT INTO COWIE STREET, RIGHT INTO BLOED STREET, PROCEED AND TURN RIGHT INTO DF MALAN, PROCEED AND JOIN R511, PROCEED THROUGH HARTEBEES ROAD TURN LEFT INTO R104, PROCEED TO DAMDORAIN OFFLOAD AND PROCEED TO MAJAKANENG, TURN RIGHT INTO PILANES R566 THROUGH TO BAPONG, TURN LEFT INTO BOP MINE OFFLOAD AND RETURN TO WONDERKOP ROAD, PROCEED AND TURN LEFT INTO SEGWAILANE OFFLOAD AND LOAD AND PROCEED TO WONDERKOP TAXI RANK OFFLOAD AND LOAD AND RETURN BACK THE SAME ROUTE.

7.1.1.1 BELLE OMBRE MAIN TAXI RANK (Origin), Northam (Thabazimbi Rural) (Destination) -GPTSH(BPLALDTA)0307A(1001R91201J810278344)FROM BELLE-OMBRE TAXI RANK IN PRETORIA, PROCEED INTO N4, PROCEED TO R511 THROUGH HARTEBEESPOORT TO MAJAKANENG, TURN RIGHT INTO PILANESBERG R566 ROAD THROUGH BAPONG, DROP OFF AND LOAD, PROCEED ON R566 PASS SEGWAILANE PASS WONDERKOP, PASS MOLOKWANE VILLAGE, BARSEBE, RANKELENYANE, MODIKWEW, LESUNG AT TSITSING TURN AT TSITSING TURN RIGHT INTO R510, PROCEED PASSING FONTEIN, MOGWASE, GA-RAMOKOKA, PROCEED AND TURN RIGHT INTO NORTHAM TAXI RANK TO DROP OFF AND LOAD. RETURN THE SAME ROUTE TO BELLE-OMBRE TAXI RANK IN PRETORIA.

7.1.1.1 MARABASTAD MAIN TAXI RANK (Origin), Marblehall (Destination) -GPTSH(BPLALDTA)0303.A(1001IF1100CX10318831)FROM MARABASTAD TAXI RANK, LOAD TURN LEFT INTO BOOM STREET, TURN LEFT INTO SOUTPAN ROAD, PROCEED AND ENTER THE CIRCLE, TURN LEFT INTO BAVIANSPOORT ROAD, PROCEED INTO MOLOTO ROAD, PROCEED INTO R573 IN MHLANGA, TURN LEFT INTO 115 BATALION ROAD, TURN RIGHT INTO R573, PROCEED STRAIGHT AND TURN LEFT INTO MARBLE HALL TAXI RANK. RETURN BACK THE SAME ROUTE. ALTERNATIVE: FROM MARABASTAD TAXI RANK, LOAD TURN LEFT INTO BOOM STREET, TURN LEFT INTO SOUTPAN ROAD, PROCEED AND ENTER THE CIRCLE, TURN LEFT INTO BAVIANSPOORT ROAD, PROCEED INTO MOLOTO ROAD, PROCEED INTO R573 IN MHLANGA, PROCEED ON R573 TURN LEFT INTO MARBLE HALL TAXI RANK AND BACK THE SAME ROUTE.

7.1.1.1 BELLE OMBRE MAIN TAXI RANK (Origin), Northam (Thabazimbi Rural) (Destination) -GPTSH(BPLADTA)0307(1001R91201J810278341)FROM PRETORIA BELLE-OMBRE TAXI RANK, LOAD TURN LEFT INTO COWIE STREET, PROCEED AND PASS BOOM STREET, TURN RIGHT INTO BLOED STREET, TURN RIGHT INTO DF MALAN ROAD, OFF RAMP INTO VAN DER HOF ROAD, PROCEED STRAIGHT PASS SWARTSPRUIT, PROCEED INTO BOKENHOUTKLOOF ROAD DROP OFF AND LOAD, PROCEED AND PASS R55, TURN RIGHT INTO CROCODILE STREET, PROCEED STRAIGHT INTO BRITS TAXI RANK, DROP OFF AND LOAD. RETURN TO R511 PROCEED AND PASS WOLWELKRANS ROAD, PASS BETHABIE ROAD, PROCEED TO KLIPOP OFF LOAD AND LOAD, PROCEED IN R511 TO SANDDRIFT OFF AND LOAD, PROCEED PASS KAMEEL DRIFT ROAD, KLIP PLAAT ROAD, PASS R530, PASS LEEUPORT ROAD, TURN LEFT INTO R510 PROCEED PASS PYLKOP ROAD PASS BESTERKRAAL ROAD, PASS KOEDOESKOPP ROAD TURN LEFT INTO BOTHA STREET PROCEED AND TURN LEFT INTO NORTHAM TAXI RANK, DROP OFF AND LOAD. RETURN THE SAME ROUTE TO BELLE-OMBRE TAXI RANK IN PRETORIA.

- 7.2.) Current List of Routes
- 7.2.1.) Minibus taxi-type service
- 7.2.1.1. MARABASTAD MAIN TAXI RANK (Origin), WONDERKOP TAXI RANK (Destination) -GPTSH(BPLALDTA)0306(1001IF10024N00198849)FROM BAZAAR TAXI RANK LOADTURN LEFT INTO COWIE STREET, RIGHT INTO BLOED STREET, PROCEED AND TURN RIGHT INTO DF MALAN, PROCEED AND JOIN R511, PROCEED THROUGH HARTEBEES TO MAJAKANENG, TURN RIGHT NITO PILANES R566 THROUGH TO BAPONG, TURN LEFT INTO SEGWAILANE TO WONDERKOP TAXI RANK OFFLOAD AND LOAD, RETURN BACK THE SAME ROUTE TO BAZAAR TAXI RANK. ALTINATIVE: FROM BAZAAR TAXI RANK LOADTURN LEFT INTO COWIE STREET, RIGHT INTO BLOED STREET, PROCEED AND TURN DIGHT INTO DE MAI AN PROCEED AND JOIN P511 PROCEED THROUGH HARTEBEES

PROCEED AND TURN RIGHT INTO DF MALAN, PROCEED AND JOIN R511, PROCEED THROUGH HARTEBEES ROAD TURN LEFT INTO R104, PROCEED TO DAMDORAIN OFFLOAD AND PROCEED TO MAJAKANENG, TURN RIGHT INTO PILANES R566 THROUGH TO BAPONG, TURN LEFT INTO BOP MINE OFFLOAD AND RETURN TO WONDERKOP ROAD, PROCEED AND TURN LEFT INTO SEGWAILANE OFFLOAD AND LOAD AND PROCEED TO WONDERKOP TAXI RANK OFFLOD AND LOAD AND RETURN BACK THE SAME ROUTE.

7.2.1.2. MARABASTAD MAIN TAXI RANK (Origin), Marble Hall (Marblehall) (Destination) -GPTSH(BPLADTA)0301(1001IF5201N610198847)FROM MARABASTAD TAXI RANK, LOAD TURN LEFT INTO BOOM STREET, TURN LEFT INTO SOUTPAN ROAD, PROCEED AND ENTER THE CIRCLE, TURN LEFT INTO BAVIANSPOORT ROAD, PROCEED INTO MOLOTO ROAD, PROCEED INTO R573 IN MHLANGA,TURN LEFT INTO 115 BATALION ROAD, TURN RIGHT INTO R573, PROCEED STRAIGHT AND TURN LEFT INTO MARBLE HALL TAXI RANK. RETURN BACK 115 THE SAME ROUTE.

ALTINATIVE: FROM MARABASTAD TAXI RANK, LOAD TURN LEFT INTO BOOM STREET, TURN LEFT INTO SOUTPAN ROAD, PROCEED AND ENTER THE CIRCLE, TURN LEFT INTO BAVIANSPOORT ROAD, PROCEED INTO MOLOTO ROAD, PROCEED INTO R573 IN MHLANGA, PROCEED ON R573 TURN LEFT INTO MARBLE HALL TAXI RANK AND BACK THE SAME ROUTE.

7.2.1.3. MARABASTAD MAIN TAXI RANK (Origin), JANE FURSE MAIN TAXI RANK* (Destination) -GPTSH(BPLALDTA)0305(1001IF1001ZA10198846)FROM PRETORIA MARABASTAD TAXI RANK LOAD, TURN LEFT INTO BOOM STREET, TURN RIGHT INTO SCHUBERT STREET, PROCEED AND TURN LEFT INTO SCHOEMAN STREET, PROCEED STRAIGHT AND JOIN N4 TO BRONKORSTPRUIT, PROCEED AND JOIN R25 PROCEED STRAIGHT AND TURN RIGHT INTO R25, AT THE FOURWAYS STOP TURN LEFT TO BRONKONSPRUIT, PROCEED STRAIGHT ON R25, PASS BRONKONSPRUIT, VERENA, DENNILTON UP TO GROBLERSDAL DROP OFF, PROCEED STRAIGHT ON R25, PROCEED AND TURN LEFT AND DROP OFF AT THE FOLLOWING TOWNS: MOTETEMA, TAFELKOP, EENSGEVONDEN, ZUIKERBOSCPLAAS, LUCKAU, VRISCHGEWAAS, GEMSOBOKSPRUIT, KLIPSPRUIT, VIERFONTEIN, VLEESCHBOOM, NEBO, RIETFONTEIN, UITKYK, GLENCOWIE, OUDE STAD, MASELEROEM STAD, VERGELEGEN, PROCEED STRAIGHT AND TURN RIGHT INTO JANE FURSE TAXI RANK DROP OFF AND LOAD, RETURN BACK THE SAME ROUTE TO PRETORIA MARABASTAD TAXI RANK.

7.2.1.4. MARABASTAD MAIN TAXI RANK (Origin), Brits Taxi Rank (Destination) -GPTSH(BPLALDTA)0303(1001IF6000Z810198844)FROM PRETORIA MARABASTAD TAXI RANK, LOAD, TURN LEFT INTO COWIE STREET, PROCEED AND PASS BOOM STREET, TURN RIGHT INTO DF MALAN, OFFRAMP INTO VAN DER HOF ROAD, PROCEED STRAIGHT PASS SWARTSPRUIT, PROCEED AND PASS BOKENHOUTKLOOF ROAD DROP OFF AND LOAD AND PASS R566, TURN RIGHT INTO CROCODILE STREET, PROCEED STRAIGHT INTO BRITS TAXI RANK DROP OFF AND RETURN INTO, TURN R511, TURN LEFT INTO PIENAAR STREET, PROCEED INTO HYPER TRUNK TAXI RANK DROP OFF AND LOAD. ON RETURN: FROM VAN DER HOF ROAD, TURN LEFT INTO BAZAAR STREET, TURN RIGHT INTO COWIE STREET, PROCEED AND ENTER PRETORIA MARABASTAD TAXI RANK.

7.2.1.5. MARABASTAD MAIN TAXI RANK (Origin), modimolle (Nylstroom) (Destination) -GPTSH(BPLALDTA)0301(1001IF520ANG10198845)FROM MARABASTAD TAXI RANK, LOAD TURN LEFT INTO BOOM STREET, TURN LEFT INTO SOUTPAN ROAD, PROCEED AND ENTER THE CIRCLE, TURN RIGHT INTO N1. PROCEED STRAIGHT AND OFF RAMP INTO MARBLE HALL ROAD R33, PROCEED STRAIGHT INTO MODIMOLLE PLAZA TAXI RANK OFFLOAD AND LOAD AND RETURN BACK THE SAME ROUTE.

ALTINATIVE:MODIMOLLE B ROUTE: FROM MARABASTAD TAXI RANK, LOAD AND TURN LEFT INTO COWIE STREET, PROCEED STRAIGHT AND TURN RIHGT INTO BLOED STREET, TURN RIGHT INTO DF MALAN, PROCEED TO WONDERBOOM ROAD AND TURN RIGHT INTO R566, PRCEED AND TURN LEFT INTO R101 AND THEN RIGHT INTO MODIMOLLE TAXI RANK OFFLOAD AND LOAD, RETURN BACK THE SAME ROUTE

7.2.1.6. MARABASTAD MAIN TAXI RANK (Origin), MABOPANE STATION MAIN TAXI RANK (Destination) -GPTSH(BPLLDTA)0304(1001IF1001T900058456)FROM MARABASTAD MAIN TAXI RANK, LOAD, TURN LEFT INTO MABOPANE HIGHWAY, PROCEED STRAIGHT INTO COMMISSIONER STREET, PROCEED AND TURN RIGHT INTO BUITEKANT STREET, PROCEED AND TURN LEFT INTO MABOPANE STATION, OFFLOAD AND LOAD.

RETURN BACK THE SAME ROUTE

7.2.1.7. MARABASTAD MAIN TAXI RANK (Origin), SOSHANGUVE BLOCK T AND V (Destination) -GPTSH(BPLLDTA)0302(1001IF10021800058454)FROM PRETORIA MARABASTAD TAXI RANK, LOAD, TURN LEFT INTO COWIE STREET, PROCEED AND PASS BOOM STREET, TURN RIGHT INTO DF MALAN, PROCEED AND TURN LEFT INTO PAUL KRUGER STREET, PROCEED TO WONDERBOOM ROAD, TURN LEFT INTO R566, AT THE ROBBOT TURN RIGHT INTO ONDERSTEPOORT RD, PROCEED AND ENTER SOSHANGUVE BLOCK MM, ENTER BLOCK P, ENTER BLOCK Y, R, X, W, S, T, V AND BLOCK KK, DROP OFF ONLY, TURN AT BLOCK T, DROP OFF AND LOAD AND RETURN BACK THE SAME ROUTE TO PRETORIA MARABASTAD TAXI RANK. PICK UP ALL THE WAY UP TO PRETORIA MARABASTAD TAXI RANK

ALTERNATIVELY:

FROM DF MALAN TURN LEFT INTO MABOPANE HIGHWAY, PROCEED AND PASS BLOCK XX, PROCEED AND PASS BLOCK L, TURN RIGHT AT TOTAL GARAGE, PROCEED STRAIGHT INTO BLOCK H, G, F, BB, GG. DROP OFF, PROCEED UNTIL BLOCK JJ DROP OFF AND LOAD. RETURN BACK THE SAME ROUTE

7.2.1.8. MARABASTAD MAIN TAXI RANK (Origin), Marble Hall (Marblehall) (Via Point 1), Marble Hall (Marblehall) (Destination) -GPTSH(BPLALDTA)0303.INP(1001IF8201N610058112)0304 FROM MARABASTAD TAXI RANK, LOAD TURN LEFT INTO BOOM STREET, TURN LEFT INTO SOUTPAN ROAD, PROCEED AND ENTER THE CIRCLE, TURN LEFT INTO BAVIANSPOORT ROAD, PROCEED INTO MOLOTO ROAD, PROCEED INTO R573 IN MHLANGA, TURN LEFT INTO 15 BATALION ROAD, TURN RIGHT INTO VALBANK ROAD, PROCEED AND TURN LEFT INTO R573, PROCEED

AND TURN LEFT INTO MARBLE HALL TAXI RANK.

RETURN USING SAME ROUTE

7.2.1.9. MARABASTAD MAIN TAXI RANK (Origin), Brits Taxi Rank (Destination) -GPTSH(BPLALDTA)0303a.INP(1001IF6000Z810058114)0303 FROM PRETORIA MARABASTAD TAXI RANK, LOAD, TURN LEFT INTO COWIE STREET, PROCEED AND PASS BOOM STREET, TURN RIGHT INTO DF MALAN, OFFRAMP INTO VAN DER HOF ROAD, PROCEED STRAIGHT PASS SWARTSPRUIT, PROCEED AND PASS BOKENHOUTKLOOF ROAD, PROCEED AND PASS R511, PROCEED STRAIGHT INTO N4, PROCEED PASS R566, TURN RIGHT INTO CROCODILE STREET, PROCEED STRAIGHT INTO BRITS TAXI RANK. DROP OFF AND LOAD.

RETURN BACK USING THE SAME ROUTE.

ON RETURN: FROM VAN DER HOF ROAD, TURN LEFT INTO BAZAAR STREET, TURN RIGHT INTO COWIE STREET, PROCEED AND ENTER PRETORIA MARABASTAD TAXI RANK.

1) AOGPGP0127503 2) VUSIMUZI LUCAS SKHOSANA 1 8205056655084	 1742 BLOCK P, SOSHANGUVE, TSHWANE, 0152 Bazaar Pretoria Local and Long Distance Taxi Association
4) LGPGP01161108 Amendment of Route6)	5) 1 x 15 (Seating) Gazette Number: GPGTSHW912 (18 Jul 2019)

7.1.) Proposed List of Routes

- 7.1.1.) Minibus taxi-type service
- 7.1.1.1. MARABASTAD MAIN TAXI RANK (Origin), Brits Taxi Rank (Destination) -

GPTSH(BPLALDTA)0303a.INP(1001IF6000Z810058114)0303 FROM PRETORIA MARABASTAD TAXI RANK, LOAD, TURN LEFT INTO COWIE STREET, PROCEED AND PASS BOOM STREET, TURN RIGHT INTO DF MALAN, OFFRAMP INTO VAN DER HOF ROAD, PROCEED STRAIGHT PASS SWARTSPRUIT, PROCEED AND PASS BOKENHOUTKLOOF ROAD, PROCEED AND PASS R511, PROCEED STRAIGHT INTO N4, PROCEED PASS R566, TURN RIGHT INTO CROCODILE STREET, PROCEED STRAIGHT INTO BRITS TAXI RANK. DROP OFF AND LOAD.

RETURN BACK USING THE SAME ROUTE.

ON RETURN: FROM VAN DER HOF ROAD, TURN LEFT INTO BAZAAR STREET, TURN RIGHT INTO COWIE STREET, PROCEED AND ENTER PRETORIA MARABASTAD TAXI RANK.

7.1.1.2. MARABASTAD MAIN TAXI RANK (Origin), SOSHANGUVE BLOCK T AND V (Destination) -

GPTSH(BPLLDTA)0302(1001IF10021800058454)FROM PRETORIA MARABÀSTAD TAXÍ RANK, LOAD, TURN LEFT INTO COWIE STREET, PROCEED AND PASS BOOM STREET, TURN RIGHT INTO DF MALAN, PROCEED AND TURN LEFT INTO PAUL KRUGER STREET, PROCEED TO WONDERBOOM ROAD, TURN LEFT INTO R566, AT THE ROBBOT TURN RIGHT INTO ONDERSTEPOORT RD, PROCEED AND ENTER SOSHANGUVE BLOCK MM, ENTER BLOCK P, ENTER BLOCK Y, R, X, W, S, T, V AND BLOCK KK, DROP OFF ONLY, TURN AT BLOCK T, DROP OFF AND LOAD AND RETURN BACK THE SAME ROUTE TO PRETORIA MARABASTAD TAXI RANK. PICK UP ALL THE WAY UP TO PRETORIA MARABASTAD TAXI RANK

ALTERNATIVELY: FROM DF MALAN TURN LEFT INTO MABOPANE HIGHWAY, PROCEED AND PASS BLOCK XX, PROCEED AND PASS BLOCK L, TURN RIGHT AT TOTAL GARAGE, PROCEED STRAIGHT INTO BLOCK H, G, F, BB, GG. DROP OFF, PROCEED UNTIL BLOCK JJ DROP OFF AND LOAD. RETURN BACK THE SAME ROUTE

7.1.1.3. MARABASTAD MAIN TAXI RANK (Origin), Marble Hall (Marblehall) (Via Point 1), Marble Hall (Marblehall) (Destination) -GPTSH(BPLALDTA)0303.INP(1001IF8201N610058112)0304 FROM MARABASTAD TAXI RANK, LOAD TURN LEFT INTO BOOM STREET, TURN LEFT INTO SOUTPAN ROAD, PROCEED AND ENTER THE CIRCLE, TURN LEFT INTO BAVIANSPOORT ROAD, PROCEED INTO MOLOTO ROAD, PROCEED INTO R573 IN MHLANGA, TURN LEFT INTO 15 BATALION ROAD, TURN RIGHT INTO VALBANK ROAD, PROCEED AND TURN LEFT INTO R573, PROCEED AND TURN LEFT INTO MARBLE HALL TAXI RANK.

RETURN USING SAME ROUTE

7.1.1.4. MARABASTAD MAIN TAXI RANK (Origin), MABOPANE STATION MAIN TAXI RANK (Destination) -GPTSH(BPLLDTA)0304(1001IF1001T900058456)FROM MARABASTAD MAIN TAXI RANK, LOAD, TURN LEFT INTO MABOPANE HIGHWAY, PROCEED STRAIGHT INTO COMMISSIONER STREET, PROCEED AND TURN RIGHT INTO

BUITEKANT STREET, PROCEED AND TURN LEFT INTO MABOPANE STATION, OFFLOAD AND LOAD.

RETURN BACK THE SAME ROUTE

- 7.1.1.5. MARABASTAD MAIN TAXI RANK (Origin), Brits Taxi Rank (Destination) -GPTSH(BPLALDTA)0303(1001IF6000Z810198844)FROM PRETORIA MARABASTAD TAXI RANK, LOAD, TURN LEFT INTO COWIE STREET, PROCEED AND PASS BOOM STREET, TURN RIGHT INTO DF MALAN, OFFRAMP INTO VAN DER HOF ROAD, PROCEED STRAIGHT PASS SWARTSPRUIT, PROCEED AND PASS BOKENHOUTKLOOF ROAD DROP OFF AND LOAD AND PASS R566, TURN RIGHT INTO CROCODILE STREET, PROCEED STRAIGHT INTO BRITS TAXI RANK DROP OFF AND RETURN INTO, TURN R511, TURN LEFT INTO PIENAAR STREET, PROCEED INTO HYPER TRUNK TAXI RANK DROP OFF AND LOAD. ON RETURN: FROM VAN DER HOF ROAD, TURN LEFT INTO BAZAAR STREET, TURN RIGHT INTO COWIE STREET, PROCEED AND ENTER PRETORIA MARABASTAD TAXI RANK.
- 7.1.1.6. MARABASTAD MAIN TAXI RANK (Origin), modimolle (Nylstroom) (Destination) -GPTSH(BPLALDTA)0301(1001IF520ANG10198845)FROM MARABASTAD TAXI RANK, LOAD TURN LEFT INTO BOOM STREET, TURN LEFT INTO SOUTPAN ROAD, PROCEED AND ENTER THE CIRCLE, TURN RIGHT INTO N1. PROCEED STRAIGHT AND OFF RAMP INTO MARBLE HALL ROAD R33, PROCEED STRAIGHT INTO MODIMOLLE PLAZA TAXI RANK OFFLOAD AND LOAD AND RETURN BACK THE SAME ROUTE.

ALTINATIVE:MODIMOLLE B ROUTE: FROM MARABASTAD TAXI RANK, LOAD AND TURN LEFT INTO COWIE STREET, PROCEED STRAIGHT AND TURN RIHGT INTO BLOED STREET, TURN RIGHT INTO DF MALAN, PROCEED TO WONDERBOOM ROAD AND TURN RIGHT INTO R566, PRCEED AND TURN LEFT INTO R101 AND THEN RIGHT INTO MODIMOLLE TAXI RANK OFFLOAD AND LOAD, RETURN BACK THE SAME ROUTE

- 7.1.1.7. MARABASTAD MAIN TAXI RANK (Origin), JANE FURSE MAIN TAXI RANK* (Destination) -GPTSH(BPLALDTA)0305(1001IF1001ZA10198846)FROM PRETORIA MARABASTAD TAXI RANK LOAD, TURN LEFT INTO BOOM STREET, TURN RIGHT INTO SCHUBERT STREET, PROCEED AND TURN LEFT INTO SCHOEMAN STREET, PROCEED STRAIGHT AND JOIN N4 TO BRONKORSTPRUIT, PROCEED AND JOIN R25 PROCEED STRAIGHT AND TURN RIGHT INTO R25, AT THE FOURWAYS STOP TURN LEFT TO BRONKONSPRUIT, PROCEED STRAIGHT ON R25, PASS BRONKONSPRUIT, VERENA, DENNILTON UP TO GROBLERSDAL DROP OFF, PROCEED STRAIGHT ON R25, PROCEED AND TURN LEFT AND DROP OFF AT THE FOLLOWING TOWNS: MOTETEMA, TAFELKOP, EENSGEVONDEN, ZUIKERBOSCPLAAS, LUCKAU, VRISCHGEWAAS, GEMSOBOKSPRUIT, KLIPSPRUIT, VIERFONTEIN, VLEESCHBOOM, NEBO, RIETFONTEIN, UITKYK, GLENCOWIE, OUDE STAD, MASELEROEM STAD, VERGELEGEN, PROCEED STRAIGHT AND TURN RIGHT INTO JANE FURSE TAXI RANK DROP OFF AND LOAD, RETURN BACK THE SAME ROUTE TO PRETORIA MARABASTAD TAXI RANK.
- 7.1.1.8. MARABASTAD MAIN TAXI RANK (Origin), Marble Hall (Marblehall) (Destination) -GPTSH(BPLADTA)0301(1001IF5201N610198847)FROM MARABASTAD TAXI RANK, LOAD TURN LEFT INTO BOOM STREET, TURN LEFT INTO SOUTPAN ROAD, PROCEED AND ENTER THE CIRCLE, TURN LEFT INTO BAVIANSPOORT ROAD, PROCEED INTO MOLOTO ROAD, PROCEED INTO R573 IN MHLANGA,TURN LEFT INTO 115 BATALION ROAD, TURN RIGHT INTO R573, PROCEED STRAIGHT AND TURN LEFT INTO MARBLE HALL TAXI RANK. RETURN BACK THE SAME ROUTE. ALTINATIVE: FROM MARABASTAD TAXI RANK, LOAD TURN LEFT INTO BOOM STREET, TURN LEFT INTO

SOUTPAN ROAD, PROCEED AND ENTER THE CIRCLE, TURN LEFT INTO BAVIANSPOORT ROAD, PROCEED INTO MOLOTO ROAD, PROCEED INTO R573 IN MHLANGA, PROCEED ON R573 TURN LEFT INTO MARBLE HALL TAXI RANK AND BACK THE SAME ROUTE.

7.1.1.9. MARABASTAD MAIN TAXI RANK (Origin), WONDERKOP TAXI RANK (Destination) -GPTSH(BPLALDTA)0306(1001IF10024N00198849)FROM BAZAAR TAXI RANK LOADTURN LEFT INTO COWIE STREET, RIGHT INTO BLOED STREET, PROCEED AND TURN RIGHT INTO DF MALAN, PROCEED AND JOIN R511, PROCEED THROUGH HARTEBEES TO MAJAKANENG, TURN RIGHT NITO PILANES R566 THROUGH TO BAPONG, TURN LEFT INTO SEGWAILANE TO WONDERKOP TAXI RANK OFFLOAD AND LOAD, RETURN BACK

THE SAME ROUTE TO BAZAAR TAXI RANK. ALTINATIVE: FROM BAZAAR TAXI RANK LOADTURN LEFT INTO COWIE STREET, RIGHT INTO BLOED STREET, PROCEED AND TURN RIGHT INTO DF MALAN, PROCEED AND JOIN R511, PROCEED THROUGH HARTEBEES ROAD TURN LEFT INTO R104, PROCEED TO DAMDORAIN OFFLOAD AND PROCEED TO MAJAKANENG, TURN RIGHT INTO PILANES R566 THROUGH TO BAPONG, TURN LEFT INTO BOP MINE OFFLOAD AND RETURN TO WONDERKOP ROAD, PROCEED AND TURN LEFT INTO SEGWAILANE OFFLOAD AND LOAD AND PROCEED TO WONDERKOP TAXI RANK OFFLOD AND LOAD AND RETURN BACK THE SAME ROUTE.

7.1.1.1 BELLE OMBRE MAIN TAXI RANK (Origin), Northam (Thabazimbi Rural) (Destination) -GPTSH(BPLADTA)0307(1001R91201J810278341)FROM PRETORIA BELLE-OMBRE TAXI RANK, LOAD TURN LEFT INTO COWIE STREET, PROCEED AND PASS BOOM STREET, TURN RIGHT INTO BLOED STREET, TURN RIGHT INTO DF MALAN ROAD, OFF RAMP INTO VAN DER HOF ROAD, PROCEED STRAIGHT PASS SWARTSPRUIT,

PROCEED INTO BOKENHOUTKLOOF ROAD DROP OFF AND LOAD, PROCEED AND PASS R55, TURN RIGHT INTO CROCODILE STREET, PROCEED STRAIGHT INTO BRITS TAXI RANK, DROP OFF AND LOAD. RETURN TO R511 PROCEED AND PASS WOLWELKRANS ROAD, PASS BETHABIE ROAD, PROCEED TO KLIPOP OFF LOAD AND LOAD, PROCEED IN R511 TO SANDDRIFT OFF AND LOAD, PROCEED PASS KAMEEL DRIFT ROAD, KLIP PLAAT ROAD, PASS R530, PASS LEEUPORT ROAD, TURN LEFT INTO R510 PROCEED PASS PYLKOP ROAD PASS BESTERKRAAL ROAD, PASS KOEDOESKOPP ROAD TURN LEFT INTO BOTHA STREET PROCEED AND TURN LEFT INTO NORTHAM TAXI RANK, DROP OFF AND LOAD. RETURN THE SAME ROUTE TO BELLE-OMBRE TAXI RANK IN PRETORIA.

7.1.1.1 MARABASTAD MAIN TAXI RANK (Origin), Marblehall (Destination) -

GPTSH(BPLALDTA)0303.A(1001IF1100CX10318831)FROM MARABASTAD TAXI RANK, LOAD TURN LEFT INTO BOOM STREET, TURN LEFT INTO SOUTPAN ROAD, PROCEED AND ENTER THE CIRCLE, TURN LEFT INTO BAVIANSPOORT ROAD, PROCEED INTO MOLOTO ROAD, PROCEED INTO R573 IN MHLANGA, TURN LEFT INTO 115 BATALION ROAD, TURN RIGHT INTO R573, PROCEED STRAIGHT AND TURN LEFT INTO MARBLE HALL TAXI RANK. RETURN BACK THE SAME ROUTE.

ALTERNATIVE: FROM MARABASTAD TAXI RANK, LOAD TURN LEFT INTO BOOM STREET, TURN LEFT INTO SOUTPAN ROAD, PROCEED AND ENTER THE CIRCLE, TURN LEFT INTO BAVIANSPOORT ROAD, PROCEED INTO MOLOTO ROAD, PROCEED INTO R573 IN MHLANGA, PROCEED ON R573 TURN LEFT INTO MARBLE HALL TAXI RANK AND BACK THE SAME ROUTE.

- 7.1.1.1 BELLE OMBRE MAIN TAXI RANK (Origin), Northam (Thabazimbi Rural) (Destination) -GPTSH(BPLALDTA)0307A(1001R91201J810278344)FROM BELLE-OMBRE TAXI RANK IN PRETORIA, PROCEED INTO N4, PROCEED TO R511 THROUGH HARTEBEESPOORT TO MAJAKANENG, TURN RIGHT INTO PILANESBERG R566 ROAD THROUGH BAPONG, DROP OFF AND LOAD, PROCEED ON R566 PASS SEGWAILANE PASS WONDERKOP, PASS MOLOKWANE VILLAGE, BARSEBE, RANKELENYANE, MODIKWEW, LESUNG AT TSITSING TURN AT TSITSING TURN RIGHT INTO R510, PROCEED PASSING FONTEIN, MOGWASE, GA-RAMOKOKA, PROCEED AND TURN RIGHT INTO NORTHAM TAXI RANK TO DROP OFF AND LOAD. RETURN THE SAME ROUTE TO BELLE-OMBRE TAXI RANK IN PRETORIA.
- 7.2.) Current List of Routes
- 7.2.1.) Minibus taxi-type service
- 7.2.1.1. MARABASTAD MAIN TAXI RANK (Origin), Marble Hall (Marblehall) (Destination) -GPTSH(BPLADTA)0301(1001IF5201N610198847)FROM MARABASTAD TAXI RANK, LOAD TURN LEFT INTO BOOM STREET, TURN LEFT INTO SOUTPAN ROAD, PROCEED AND ENTER THE CIRCLE, TURN LEFT INTO BAVIANSPOORT ROAD, PROCEED INTO MOLOTO ROAD, PROCEED INTO R573 IN MHLANGA,TURN LEFT INTO 115 BATALION ROAD, TURN RIGHT INTO R573, PROCEED STRAIGHT AND TURN LEFT INTO MARBLE HALL TAXI RANK. RETURN BACK THE SAME ROUTE.

ALTINATIVE: FROM MARABASTAD TAXI RANK, LOAD TURN LEFT INTO BOOM STREET, TURN LEFT INTO SOUTPAN ROAD, PROCEED AND ENTER THE CIRCLE, TURN LEFT INTO BAVIANSPOORT ROAD, PROCEED INTO MOLOTO ROAD, PROCEED INTO R573 IN MHLANGA,PROCEED ON R573 TURN LEFT INTO MARBLE HALL TAXI RANK AND BACK THE SAME ROUTE.

7.2.1.2. MARABASTAD MAIN TAXI RANK (Origin), WONDERKOP TAXI RANK (Destination) -

GPTSH(BPLALDTA)0306(1001IF10024N00198849)FROM BAZAAR TAXI RANK LOADTURN LEFT INTO COWIE STREET, RIGHT INTO BLOED STREET, PROCEED AND TURN RIGHT INTO DF MALAN, PROCEED AND JOIN R511, PROCEED THROUGH HARTEBEES TO MAJAKANENG, TURN RIGHT NITO PILANES R566 THROUGH TO BAPONG, TURN LEFT INTO SEGWAILANE TO WONDERKOP TAXI RANK OFFLOAD AND LOAD, RETURN BACK THE SAME ROUTE TO BAZAAR TAXI RANK.

ALTINATIVE: FROM BAZAAR TAXI RANK LOADTURN LEFT INTO COWIE STREET, RIGHT INTO BLOED STREET, PROCEED AND TURN RIGHT INTO DF MALAN, PROCEED AND JOIN R511, PROCEED THROUGH HARTEBEES ROAD TURN LEFT INTO R104, PROCEED TO DAMDORAIN OFFLOAD AND PROCEED TO MAJAKANENG, TURN RIGHT INTO PILANES R566 THROUGH TO BAPONG, TURN LEFT INTO BOP MINE OFFLOAD AND RETURN TO WONDERKOP ROAD, PROCEED AND TURN LEFT INTO SEGWAILANE OFFLOAD AND LOAD AND PROCEED TO WONDERKOP TAXI RANK OFFLOAD AND LOAD AND RETURN BACK THE SAME ROUTE.

7.2.1.3. MARABASTAD MAIN TAXI RANK (Origin), JANE FURSE MAIN TAXI RANK* (Destination) -

GPTSH(BPLALDTA)0305(1001IF1001ZA10198846)FROM PRETORIA MARABASTAD TAXI RANK LOAD, TURN LEFT INTO BOOM STREET, TURN RIGHT INTO SCHUBERT STREET, PROCEED AND TURN LEFT INTO SCHOEMAN STREET, PROCEED STRAIGHT AND JOIN N4 TO BRONKORSTPRUIT, PROCEED AND JOIN R25 PROCEED STRAIGHT AND TURN RIGHT INTO R25, AT THE FOURWAYS STOP TURN LEFT TO BRONKONSPRUIT, PROCEED STRAIGHT ON R25, PASS BRONKONSPRUIT, VERENA, DENNILTON UP TO GROBLERSDAL DROP OFF, PROCEED STRAIGHT ON R25, PROCEED AND TURN LEFT AND DROP OFF AT THE FOLLOWING TOWNS: MOTETEMA, TAFELKOP, EENSGEVONDEN, ZUIKERBOSCPLAAS, LUCKAU, VRISCHGEWAAS, GEMSOBOKSPRUIT, KLIPSPRUIT, VIERFONTEIN, VLEESCHBOOM, NEBO, RIETFONTEIN, UITKYK, GLENCOWIE, OUDE STAD, MASELEROEM STAD, VERGELEGEN, PROCEED STRAIGHT AND TURN RIGHT INTO JANE FURSE TAXI RANK DROP OFF AND LOAD, RETURN BACK THE SAME ROUTE TO PRETORIA MARABASTAD TAXI RANK. 7.2.1.4. MARABASTAD MAIN TAXI RANK (Origin), modimolle (Nylstroom) (Destination) -

GPTSH(BPLALDTA)0301(1001IF520ANG10198845)FROM MARABASTAD TAXI RANK, LOAD TURN LEFT INTO BOOM STREET, TURN LEFT INTO SOUTPAN ROAD, PROCEED AND ENTER THE CIRCLE, TURN RIGHT INTO N1. PROCEED STRAIGHT AND OFF RAMP INTO MARBLE HALL ROAD R33, PROCEED STRAIGHT INTO MODIMOLLE PLAZA TAXI RANK OFFLOAD AND LOAD AND RETURN BACK THE SAME ROUTE.

ALTINATIVE:MODIMOLLE B ROUTE: FROM MARABASTAD TAXI RANK, LOAD AND TURN LEFT INTO COWIE STREET, PROCEED STRAIGHT AND TURN RIHGT INTO BLOED STREET, TURN RIGHT INTO DF MALAN, PROCEED TO WONDERBOOM ROAD AND TURN RIGHT INTO R566, PRCEED AND TURN LEFT INTO R101 AND THEN RIGHT INTO MODIMOLLE TAXI RANK OFFLOAD AND LOAD, RETURN BACK THE SAME ROUTE

- 7.2.1.5. MARABASTAD MAIN TAXI RANK (Origin), Brits Taxi Rank (Destination) -GPTSH(BPLALDTA)0303(1001IF6000Z810198844)FROM PRETORIA MARABASTAD TAXI RANK, LOAD, TURN LEFT INTO COWIE STREET, PROCEED AND PASS BOOM STREET, TURN RIGHT INTO DF MALAN, OFFRAMP INTO VAN DER HOF ROAD, PROCEED STRAIGHT PASS SWARTSPRUIT, PROCEED AND PASS BOKENHOUTKLOOF ROAD DROP OFF AND LOAD AND PASS R566, TURN RIGHT INTO CROCODILE STREET, PROCEED STRAIGHT INTO BRITS TAXI RANK DROP OFF AND RETURN INTO, TURN R511, TURN LEFT INTO PIENAAR STREET, PROCEED INTO HYPER TRUNK TAXI RANK DROP OFF AND LOAD. ON RETURN: FROM VAN DER HOF ROAD, TURN LEFT INTO BAZAAR STREET, TURN RIGHT INTO COWIE STREET, PROCEED AND ENTER PRETORIA MARABASTAD TAXI RANK.
- 7.2.1.6. MARABASTAD MAIN TAXI RANK (Origin), SOSHANGUVE BLOCK T AND V (Destination) -GPTSH(BPLLDTA)0302(1001IF10021800058454)FROM PRETORIA MARABASTAD TAXI RANK, LOAD, TURN LEFT INTO COWIE STREET, PROCEED AND PASS BOOM STREET, TURN RIGHT INTO DF MALAN, PROCEED AND TURN LEFT INTO PAUL KRUGER STREET, PROCEED TO WONDERBOOM ROAD, TURN LEFT INTO R566, AT THE ROBBOT TURN RIGHT INTO ONDERSTEPOORT RD, PROCEED AND ENTER SOSHANGUVE BLOCK MM, ENTER BLOCK P, ENTER BLOCK Y, R, X, W, S, T, V AND BLOCK KK, DROP OFF ONLY, TURN AT BLOCK T, DROP OFF AND LOAD AND RETURN BACK THE SAME ROUTE TO PRETORIA MARABASTAD TAXI RANK. PICK UP ALL THE WAY UP TO PRETORIA MARABASTAD TAXI RANK

ALTERNATIVELY: FROM DF MALAN TURN LEFT INTO MABOPANE HIGHWAY, PROCEED AND PASS BLOCK XX, PROCEED AND PASS BLOCK L, TURN RIGHT AT TOTAL GARAGE, PROCEED STRAIGHT INTO BLOCK H, G, F, BB, GG. DROP OFF, PROCEED UNTIL BLOCK JJ DROP OFF AND LOAD. RETURN BACK THE SAME ROUTE

7.2.1.7. MARABASTAD MAIN TAXI RANK (Origin), MABOPANE STATION MAIN TAXI RANK (Destination) -GPTSH(BPLLDTA)0304(1001IF1001T900058456)FROM MARABASTAD MAIN TAXI RANK, LOAD, TURN LEFT INTO MABOPANE HIGHWAY, PROCEED STRAIGHT INTO COMMISSIONER STREET, PROCEED AND TURN RIGHT INTO BUITEKANT STREET, PROCEED AND TURN LEFT INTO MABOPANE STATION, OFFLOAD AND LOAD.

RETURN BACK THE SAME ROUTE

7.2.1.8. MARABASTAD MAIN TAXI RANK (Origin), Marble Hall (Marblehall) (Via Point 1), Marble Hall (Marblehall) (Destination) -GPTSH(BPLALDTA)0303.INP(1001IF8201N610058112)0304 FROM MARABASTAD TAXI RANK, LOAD TURN LEFT INTO BOOM STREET, TURN LEFT INTO SOUTPAN ROAD, PROCEED AND ENTER THE CIRCLE, TURN LEFT INTO BAVIANSPOORT ROAD, PROCEED INTO MOLOTO ROAD, PROCEED INTO R573 IN MHLANGA, TURN LEFT INTO 15 BATALION ROAD, TURN RIGHT INTO VALBANK ROAD, PROCEED AND TURN LEFT INTO R573, PROCEED AND TURN LEFT INTO MARBLE HALL TAXI RANK.

RETURN USING SAME ROUTE

7.2.1.9. MARABASTAD MAIN TAXI RANK (Origin), Brits Taxi Rank (Destination) -GPTSH(BPLALDTA)0303a.INP(1001IF6000Z810058114)0303 FROM PRETORIA MARABASTAD TAXI RANK, LOAD, TURN LEFT INTO COWIE STREET, PROCEED AND PASS BOOM STREET, TURN RIGHT INTO DF MALAN, OFFRAMP INTO VAN DER HOF ROAD, PROCEED STRAIGHT PASS SWARTSPRUIT, PROCEED AND PASS BOKENHOUTKLOOF ROAD, PROCEED AND PASS R511, PROCEED STRAIGHT INTO N4, PROCEED PASS R566, TURN RIGHT INTO CROCODILE STREET, PROCEED STRAIGHT INTO BRITS TAXI RANK. DROP OFF AND LOAD.

RETURN BACK USING THE SAME ROUTE.

ON RETURN: FROM VAN DER HOF ROAD, TURN LEFT INTO BAZAAR STREET, TURN RIGHT INTO COWIE STREET, PROCEED AND ENTER PRETORIA MARABASTAD TAXI RANK.

1) AOG 9	PGP012752	4 2) Nomviwo Beauty Lingani 68072505120		16014 STAND, \$ TSHWANE, 015 ASSOCIATION	SOSHANGUVE SOUTH X12, 2 ERASMUS AKASIA TAXI
4) LGP	GP0189708	Transfer of OL		1 x 15 (Seating)	
6)			Ga	zette Number:	GPGTSHW912 (18 Jul 2019)
,	roposed List Minibus taxi				
7.1.1.1.	GPTSHEA PRETORIU LEFT INTO	MAIN TAXI RANK (Origin), ERASMUS MAII TA1101(1001Q610011Q00052225)FROM R IS STREET, PROCEED AND TURN LEFT II ERUSMUS TAXI RANK. DROP OFF AND I ND DROP OFF ALONG THE ROUTE.	ROSS NTO	LYN TAXI [`] RANH M20, PROCEEL	
	RIGHT INT RIGHT INT VAN DER E STREET, M HENDRIEK TURN RIG A U-TURN PROCEED	SMUS TAXI RANK, LOAD, TIRN RIGHT IN O KITSHOF STREET, TURN LEFT INTO PI	IET F HT IN K VA BACH T AN T IN OTT(AUTEMBACH S ITO WILLIAM HO N ECK STREET ONTO HAARD D TURN RIGHT TO M20, TURN O STREET, TUR	STREET, TURN LEFT INTO R566, TURN DY STREET, TURN LEFT INTO HENDRIEK T, TURN RIGHT INTO HAARDE MULLER E MULLER STREET, TURN LEFT INTO INTO ERNEST OPPENHEIMER STREET, RIGHT INTO FRED OTTO STREET, MAKE RN LEFT INTO DEVAAL STREET,
7.1.1.2.	GPTSH(EA TURN RIGI	MAIN TAXI RANK (Origin), Brits Taxi Rank TA)1105(1001QJ6000Z810169663)FROM E HT INTO M17, TURN RIGHT INTO R566, PI STRAIGHT AND TURN LEFT INTO BEHRE	ERAS ROC	SMUS TAXI RAN EED AND TURN	
	FROM ERA KGABALAT ROAD, TUI	TVE RETURN ROUTE:A1 SMUS TAXI RANK TURN LEFT INTO M20, SANE, RABOKALA, OSKRAAL, CENTREV RN RIGHT INTO R566, RIGHT INTO R511 A AVENUE TO BEHRENS TAXI RANK, RETU	/ILLE AND	TO LETLHABIL LEFT INTO PIEI	E, TURN LEFT INTO LETLHABILE NEW NAAR STREET, TURN LEFT INTO
7.1.1.3.	GPTSH(EA JOIN DOR TURN LEF ALTERNAT TURN LEF JUNCTION RETURN F	EEN AVÈNUE IN ROSSLYN AND ŤURN LE T INTO LAVENDER ROAD, PROCEED ANI IVE1: FROM ERASMUS TAXI RANK TURN T INTO R566, TURN LEFT INTO LAVENDE	ERAS EFT I D TUI N LEF ER RO	SMUS TAXI RAN NTO R566, TUR RN LEFT INTO V T INTO M20, PF DAD, PROCEED RN RIGHT INTC	NK TURN LEFT INTO M20, PROCEED AND RN RIGHT INTO PAUL KRUGER STREET, WONDERBOOM JUNCTION MALL. ROCEED AND JOIN DOREEN AVENUE, AND TURN RIGHT INTO WONDERBOOM
	AVENUE, F WONDERE	PROCEED STRAIGHT AND TURN LEFT IN BOOM JUNCTION TURN RIGHT INTO LAV VENUE, PROCEED STRAIGHT AND TURN	TO N END	120 AND LEFT I ER ROAD AND	NTO ERASMUS TAXI RANK / FROM LEFT INTO R566, TURN LEFT INTO
7.1.1.4.	GPTSH(EA INTO DOR STREET, T 21,22,23,42 DOREEN F TO RACHE TURN LEF	ROAD AND RIGHT INTO DOREEN AVENUI	ERAS E WE CEEI EET, IGHT THE EFT	SMUS TAXI RAN ET NEL ROAD, D AND JOIN RA TURN LEFT IN INTO HEINRIC RESA PARK TO NTO GERRIT M	NK TURN LEFT INTO M20, TURN RIGHT PROCEED AND JOIN ORCHARDS ILWAY AVENUE THROUGH EXTENTION TO HULTON STREET, TURN RIGHT INTO SK AVENUE, LEFT INTO R513, PROCEED D FLORAUNA INTO PRETORIA NORTH, MARITZ STREET, PROCEED INTO DAN DE
7.1.1.5.	GPTSH(EA		ERAS	SMUS TAXI RAN	 K (Destination) - IK TURN LEFT INTO M20, PROCEED AND -RANKUWA ROAD, PROCEED STRAIGHT

GPTSH(EATA)1107(1001QJ10024B00168191)FROM ERASMUS TAXI RANK TURN LEFT INTO M20, PROCEED AND TURN LEFT INTO M17, PROCEED STRAIGHT AND TURN LEFT INTO GA-RANKUWA ROAD, PROCEED STRAIGHT AND TURN RIGHT INTO R566, PROCEED AND TURN LEFT INTO M17, TURN LEFT VAN DER HOFF STREET,

TURN RIGHT INTO DF MALAN DRIVE, TURN LEFT INTO BOOM STREET, TURN LEFT INTO DR. SAVAGE DRIVE, TURN LEFT INTO VOORTREKKER ROAD, PROCEED INTO STEVE BIKO ACADEMIC HOSPITAL, RETURN BACK THE SAME ROUTE.

ALTERNATIVE1: FROM ERASMUS TAXI RANK TURN LEFT INTO M20, PROCEED AND TURN LEFT INTO R556, TURN RIGHT INTO PAUL KRUGER STREET, TURN LEFT INTO LOUIS TRICHARDT STREET, TURN RIGHT INTO VOORTREKKER STREET AND PROCEED STRAIGHT AND TURN RIGHT INTO STEVE BIKO ACADEMIC HOSPITAL. RETURN ROUTE: FROM STEVE BIKO LOAD, TURN LEFT INTO VOORTREKKER STREET, TURN LEFT INTO LOUIS TRICHARDT STREET, TURN RIGHT INTO PAUL KRUGER, TURN RIGHT INTO R566, TURN RIGHT INTO DOREEN AVENUE AND LEFT INTO M20, LEFT INTO ERASMUS TAXI RANK

- 7.1.1.6. ERASMUS MAIN TAXI RANK (Origin), Central City(ok) (Central City(ok)) (Destination) -GPTSH(EATA)1106(1001QJ1000N000168192)FROM ERASMUS TAXI RANK TURN LEFT INTO M20, PROCEED AND TURN LEFT INTO M17, PROCEED STRAIGHT AND TURN LEFT INTO CENTRAL CITY TAXI RANK, ALTERNATIVELY PROCEED FROM M20 TO MANGOPE HIGH-WAY, PROCEED STRAIGHT AND TURN RIGHT AT IPELENG TRAFFIC DEPARTMENT, TURN RIGHT INTO M17, TURN RIGHT INTO CENTRAL CITY TAXI RANK, RETURN BACK THE SAME ROUTE.
- 7.1.1.7. ERASMUS MAIN TAXI RANK (Origin), PRETORIA BLOED STREET MAIN TAXI RANK (Destination) -GPTSH(EATA)1104(1001QJ10010L00168185) FROM ERASMUS MAIN TAXI RANK, LOAD, TURN RIGHT INTO M20, PROCEED AND CROSS M17 INTERSECTION, TURN RIGHT INTO AYANDA SCHOOL ROAD, PROCEED INTO EXTENTIONS 8, 9 AND 10, PROCEED AND TURN RIGHT INTO M20, TURN LEFT INTO R566, TURN LEFT INTO R80, PROCEED AND TURN LEFT INTO R55, TURN LEFT INTO M20, TURN LEFT INTO R566, TURN LEFT INTO R80, PROCEED AND TURN LEFT INTO R55, TURN RIGHT INTO DF MALAN ROAD, TURN LEFT INTO CLEREMONT STREET, TURN RIGHT INTO SCHUBBAT STREET, TURN LEFT INTO VERMOELEN STREET, TURN LEFT INTO BOOM STREET, TURN RIGHT INTO SCHUBBAT STREET, TURN LEFT INTO VERMOELEN STREET, TURN LEFT INTO DU TOIT STREET, TURN LEFT INTO BLOED STREET, PROCEED AND TURN RIGHT INTO PRETORIA BLOED STREET MAIN TAXI RANK. DROP OFF AND LOAD

PASSENGERS WILL BE PICKED UP AND DROPPED OFF ALONG THIS ROUTE EXCEPT ON R80 AND R55 ROADS.

RETURN ROUTE:

FROM PRETORIA BLOED STREET MAIN TAXI RANK, LOAD, TURN RIGHT INTO BLOED STREET, TURN RIGHT INTO PAUL KRUGER STREET, TURN LEFT INTO R566, TURN RIGHT INTO M20, TURN LEFT INTO AYANDA SCHOOL ROAD, TURN LEFT INTO M20, PROCEED AND TURN LEFT INTO ERASMUS MAIN TAXI RANK.

PASSENGERS WILL BE PICKED UP AND DROPPED OFF ALONG THIS ROUTE EXCEPT ON R80 AND R55 ROADS.

ALTERNATIVE RETURN ROUTE:A1

FROM PRETORIA BLOED STREET MAIN TAXI RANK, LOAD, TURN RIGHT INTO BLOED STREET, PROCEED AND TURN RIGHT INTO DF MALAN, TURN LEFT INTO R80, TURN LEFT INTO HEBRON ROAD, PROCEED AND TURN LEFT INTO ERASMUS MAIN TAXI RANK. DROP OFF AND LOAD.

PASSENGERS WILL BE PICKED UP AND DROPPED OFF ALONG THIS ROUTE EXCEPT ON R80 AND R55 ROADS.

7.1.1.8. ERASMUS MAIN TAXI RANK (Origin), PRETORIA MARABASTAD STATION MAIN TAXI RANK (Destination) -GPTSH(EATA)1102(1001QJ1001QC00168184)FROM ERASMUS MAIN TAXI RANK, LOAD, TURN RIGHT INTO M20, TURN LEFT INTO SEKOKO ROAD, PROCEED AND TURN LEFT INTO M17, TURN LEFT INTO BLOCK TT, PROCEED THROUGH EXTENTIONS 2,3 & 4, TURN LEFT INTO M20. PROCEED STRAIGHT AND CROSS R566 INTERSECTION, PROCEED AND INTO DOREEN AVENUE, TURN LEFT INTO DAN DE WET NEL ROAD, TURN LEFT INTO GERT MARITZ STREET, PROCEED AND TURN RIGHT KOOS DE LA REY STREET, TURN LEFT INTO RACHEL DE BEER STREET, TURN RIGHT INTO PAUL KRUGER STREET, PROCEED AND TURN RIGHT INTO DF MALAN ROAD, TURN LEFT INOT BOOM STREET, TURN LEFT INTO POTGITER STREET, PROCEED AND ENTER PRETORIA MARABASTAD MAIN TAXI RANK.DROP OFF AND LOAD. PASSENGERS TO BE LOADED AND OFFLOADED ALONG THE ROUTE.

RETURN ROUTE:

FROM PRETORIA MARABASTAD MAIN TAXI RANK, LOAD, TURN LEFT INTO BOOM STREET, TURN LEFT INTO PAUL KRUGER STREET, PROCEED AND TURN LEFT INTO RACHEL DE BEER STREET, TURN LEFT INTO BRITS ROAD, TURN RIGHT INTO DOREEN AVENUE, PROCEED STRAIGHT INTO M20, PROCEED AND CROSS M35, PROCEED INTO EXTENTIONS 2 AND 4, PROCEED INTO BLOCK TT, TURN LEFT INTO M17, TURN RIGHT INTO M20, PROCEED AND TURN LEFT INTO ERASMUS MAIN TAXI RANK. DROP OFF AND LOAD PASSENGERS WILL BE PICKED UP ALONG THE ROUTE:

ALTERNATIVE A1

FROM ERASMUS MAIN TAXI RANK, LOAD, TURN RIGHT INTO M20, PROCEED TO ROSSLYN, TURN LEFT INTO R566, TURN RIGHT INTO PAUL KRUGER STREET, TURN LEFT INTO VERMOELEN STREET, TURN LEFT INTO BETRIX STREET, TURN LEFT INTO SOUTPANSBERG STREET, TURN LEFT INTO DOCTOR SAVAGE STREET,

TURN RIGHT INTO BLOED STREET, PROCEED AND TURN RIGHT INTO POTGITER, PROCEED AND ENTER INTO PRETORIA MARABASTAD MAIN TAXI RANK. DROP OFF AND LOAD PASSENGERS WILL BE PICKED UP AND DROPPED OFF ALONG THE ROUTE.

RETURN ROUTE:

7.1.1.9. ERASMUS MAIN TAXI RANK (Origin), ROSSLYN MAIN TAXI RANK (Destination) -

GPTSHEATA1103(10011Q1001Q600052226)FROM ERASMUS TAXI RANK, LOAD, TURN RIGHT INTO M20, PROCEED AND CROSS M17, PROCEED AND TURN RIGHT INTO KITSHOF STREET, TURN LEFT INTO PIET RAUTEMBACH STREET, TURN LEFT INTO R566, TURN RIGHT INTO HAARDE MULLER STREET, TURN RIGHT INTO WILLIAM HOY STREET, TURN LEFT INTO HENDRIEK VAN DER BIJL STREET, TURN LEFT INTO HENDRIEK VAN ECK STREET, TURN RIGHT INTO HAARDE MULLER STREET, MAKE A U-TURN AT ROSSLYN STATION, BACK ONTO HAARDE MULLER STREET, TURN LEFT INTO HENDRIEK VAN ECK STREET, PROCEED STRAIGHT AND TURN RIGHT INTO ERNEST OPPENHEIMER STREET, TURN RIGHT INTO R566, PROCEED AND TURN LEFT INTO M20, TURN RIGHT INTO FRED OTTO STREET, MAKE A U-TURN AT AKASIA STATION AND REJOIN FRED OTTO STREET, TURN LEFT INTO DEVAAL STREET, PROCEED UNTIL YOU ENTER ROSSLYN TAXI RANK. DROP OFF AND LOAD

PICK UP AND DROP OFF ALONG THE ROUTE

RETURN ROUTE: FROM ROSSLYN TAXI RANK, LOAD, TURN LEFT INTO PIET PRETORIUS STREET, PROCEED AND TURN LEFT INTO M20, PROCEED AND CROSS M17, PROCEED AND TURN LEFT INTO ERUSMUS MAIN TAXI RANK. PICK UP AND DROP OFF PICK UP AND DROP OFF ALONG THE ROUTE

1) AOGPGP0127571 2) LMS SKHOSANA 6010010589086	3) 2256 Unit 8, Garankuwa, GA-RANKUWA, 0208		
4	ERASMUS AKASIA TAXI ASSOCIATION		
 4) not available New OL 6) 	5) 1 x 15 (Seating) Gazette Number: GPGTSHW912 (18 Jul 2019)		

7.1.) Proposed List of Routes

7.1.1.) Minibus taxi-type service

7.1.1.1. ROSSLYN MAIN TAXI RANK (Origin), ERASMUS MAIN TAXI RANK (Destination) -GPTSHEATA1101(1001Q610011Q00052225)FROM ROSSLYN TAXI RANK, LOAD TURN LEFT INTO PIET PRETORIUS STREET, PROCEED AND TURN LEFT INTO M20, PROCEED AND CROSS M17, PROCEED AND TURN LEFT INTO ERUSMUS TAXI RANK. DROP OFF AND LOAD PICK UP AND DROP OFF ALONG THE ROUTE.

RETURN ROUTE:

FROM ERASMUS TAXI RANK, LOAD, TIRN RIGHT INTO M20, PROCEED AND CROSS M17, PROCEED AND TURN RIGHT INTO KITSHOF STREET, TURN LEFT INTO PIET RAUTEMBACH STREET, TURN LEFT INTO R566, TURN RIGHT INTO HAARDE MULLER STREET, TURN RIGHT INTO WILLIAM HOY STREET, TURN LEFT INTO HENDRIEK VAN DER BIJL STREET, TURN LEFT INTO HENDRIEK VAN ECK STREET, TURN RIGHT INTO HAARDE MULLER STREET, MAKE A U-TURN AT ROSSLYN STATION, BACK ONTO HAARDE MULLER STREET, TURN LEFT INTO HENDRIEK VAN ECK STREET, MAKE A U-TURN AT ROSSLYN STATION, BACK ONTO HAARDE MULLER STREET, TURN LEFT INTO HENDRIEK VAN ECK STREET, TURN STREET, TURN LEFT INTO HENDRIEK VAN ECK STREET, TURN STREET, TURN LEFT INTO HAARDE MULLER STREET, TURN STATION, BACK ONTO HAARDE MULLER STREET, TURN LEFT INTO HENDRIEK VAN ECK STREET, TURN LEFT INTO BENDRIEK VAN ECK STREET, TURN LEFT INTO M20, TURN RIGHT INTO FRED OTTO STREET, MAKE A U-TURN AT AKASIA STATION AND REJOIN FRED OTTO STREET, TURN LEFT INTO DEVAAL STREET, PROCEED UNTIL YOU ENTER ROSSLYN TAXI RANK. DROP OFF AND LOAD PICK UP AND DROP OFF ALONG THE ROUTE

7.1.1.2. ERASMUS MAIN TAXI RANK (Origin), PRETORIA BLOED STREET MAIN TAXI RANK (Destination) - GPTSH(EATA)1104(1001QJ10010L00168185)

FROM ERASMUS MAIN TAXI RANK, LOAD, TURN RIGHT INTO M20, PROCEED AND CROSS M17 INTERSECTION, TURN RIGHT INTO AYANDA SCHOOL ROAD, PROCEED INTO EXTENTIONS 8, 9 AND 10, PROCEED AND TURN RIGHT INTO M20, TURN LEFT INTO R566, TURN LEFT INTO R80, PROCEED AND TURN LEFT INTO R55, TURN LEFT INTO WILLEM STREET, TURN LEFT INTO CLEREMONT STREET, TURN LEFT INTO MOOT STREET, TURN RIGHT INTO DF MALAN ROAD, TURN LEFT INTO BOOM STREET, TURN RIGHT INTO SCHUBBAT STREET TURN LEFT INTO VERMOELEN STREET, TURN LEFT INTO DU TOIT STREET, TURN LEFT INTO BLOED STREET, PROCEED AND TURN RIGHT INTO PRETORIA BLOED STREET MAIN TAXI RANK. DROP OFF AND LOAD

PASSENGERS WILL BE PICKED UP AND DROPPED OFF ALONG THIS ROUTE EXCEPT ON R80 AND R55 ROADS.

RETURN ROUTE: FROM PRETORIA BLOED STREET MAIN TAXI RANK, LOAD, TURN RIGHT INTO BLOED STREET, TURN RIGHT

INTO PAUL KRUGER STREET, TURN LEFT INTO R566, TURN RIGHT INTO M20, TURN LEFT INTO AYANDA SCHOOL ROAD, TURN LEFT INTO M20, PROCEED AND TURN LEFT INTO ERASMUS MAIN TAXI RANK.

PASSENGERS WILL BE PICKED UP AND DROPPED OFF ALONG THIS ROUTE EXCEPT ON R80 AND R55 ROADS.

ALTERNATIVE RETURN ROUTE:A1

FROM PRETORIA BLOED STREET MAIN TAXI RANK, LOAD, TURN RIGHT INTO BLOED STREET, PROCEED AND TURN RIGHT INTO DF MALAN, TURN LEFT INTO R80, TURN LEFT INTO HEBRON ROAD, PROCEED AND TURN LEFT INTO ERASMUS MAIN TAXI RANK. DROP OFF AND LOAD.

PASSENGERS WILL BE PICKED UP AND DROPPED OFF ALONG THIS ROUTE EXCEPT ON R80 AND R55 ROADS.

7.1.1.3. ERASMUS MAIN TAXI RANK (Origin), WONDERBOOM STATION MAIN TAXI RANK (Destination) -GPTSH(EATA)1109(1001QJ1001U300168187)FROM ERASMUS TAXI RANK TURN LEFT INTO M20, PROCEED AND JOIN DOREEN AVENUE IN ROSSLYN AND TURN LEFT INTO R566, TURN RIGHT INTO PAUL KRUGER STREET, TURN LEFT INTO LAVENDER ROAD, PROCEED AND TURN LEFT INTO WONDERBOOM JUNCTION MALL. ALTERNATIVE1: FROM ERASMUS TAXI RANK TURN LEFT INTO M20, PROCEED AND JOIN DOREEN AVENUE, TURN LEFT INTO R566, TURN LEFT INTO LAVENDER ROAD, PROCEED AND TURN RIGHT INTO WONDERBOOM JUNCTION MALL.

RETURN ROUTE: FROM WONDERBOOM JUNCTION TURN RIGHT INTO LAVENDER ROAD, TURN RIGHT INTO PAUL KRUGER STREET, PROCEED STRAIGHT AND TURN LEFT INTO R566, TURN RIGHT INTO DOREEN AVENUE, PROCEED STRAIGHT AND TURN LEFT INTO M20 AND LEFT INTO ERASMUS TAXI RANK / FROM WONDERBOOM JUNCTION TURN RIGHT INTO LAVENDER ROAD AND LEFT INTO R566, TURN LEFT INTO DOREEN AVENUE, PROCEED STRAIGHT AND TURN LEFT INTO M20 AND LEFT INTO R566, TURN LEFT INTO DOREEN AVENUE, PROCEED STRAIGHT AND TURN LEFT INTO M20 AND LEFT INTO R566, TURN LEFT INTO DOREEN AVENUE, PROCEED STRAIGHT AND TURN LEFT INTO M20 AND LEFT INTO R566, TURN LEFT INTO DOREEN AVENUE, PROCEED STRAIGHT AND TURN LEFT INTO M20 AND LEFT INTO R566, TURN LEFT INTO DOREEN AVENUE, PROCEED STRAIGHT AND TURN LEFT INTO M20 AND LEFT INTO R566, TURN LEFT INTO DOREEN AVENUE, PROCEED STRAIGHT AND TURN LEFT INTO M20 AND LEFT INTO R566, TURN LEFT INTO DOREEN AVENUE, PROCEED STRAIGHT AND TURN LEFT INTO M20 AND LEFT INTO R566, TURN LEFT INTO DOREEN AVENUE, PROCEED STRAIGHT AND TURN LEFT INTO M20 AND LEFT INTO R566, TURN LEFT INTO DOREEN AVENUE, PROCEED STRAIGHT AND TURN LEFT INTO M20 AND LEFT INTO R566, TURN LEFT INTO DOREEN AVENUE, PROCEED STRAIGHT AND TURN LEFT INTO M20 AND LEFT INTO R566, TURN LEFT INTO DOREEN AVENUE, PROCEED STRAIGHT AND TURN LEFT INTO M20 AND LEFT INTO R566, TURN LEFT INTO M20 AND LEFT INTO R566, TURN R500 TAXI RANK

7.1.1.4. ERASMUS MAIN TAXI RANK (Origin), PRETORIA MARABASTAD STATION MAIN TAXI RANK (Destination) -GPTSH(EATA)1102(1001QJ1001QC00168184)FROM ERASMUS MAIN TAXI RANK, LOAD, TURN RIGHT INTO M20, TURN LEFT INTO SEKOKO ROAD, PROCEED AND TURN LEFT INTO M17, TURN LEFT INTO BLOCK TT, PROCEED THROUGH EXTENTIONS 2,3 & 4, TURN LEFT INTO M20. PROCEED STRAIGHT AND CROSS R566 INTERSECTION, PROCEED AND INTO DOREEN AVENUE, TURN LEFT INTO DAN DE WET NEL ROAD, TURN LEFT INTO GERT MARITZ STREET, PROCEED AND TURN RIGHT KOOS DE LA REY STREET, TURN LEFT INTO RACHEL DE BEER STREET, TURN RIGHT INTO PAUL KRUGER STREET, PROCEED AND TURN RIGHT INTO DF MALAN ROAD, TURN LEFT INOT BOOM STREET, TURN LEFT INTO POTGITER STREET, PROCEED AND ENTER PRETORIA MARABASTAD MAIN TAXI RANK.DROP OFF AND LOAD. PASSENGERS TO BE LOADED AND OFFLOADED ALONG THE ROUTE.

RETURN ROUTE:

FROM PRETORIA MARABASTAD MAIN TAXI RANK, LOAD, TURN LEFT INTO BOOM STREET, TURN LEFT INTO PAUL KRUGER STREET, PROCEED AND TURN LEFT INTO RACHEL DE BEER STREET, TURN LEFT INTO BRITS ROAD, TURN RIGHT INTO DOREEN AVENUE, PROCEED STRAIGHT INTO M20, PROCEED AND CROSS M35, PROCEED INTO EXTENTIONS 2 AND 4, PROCEED INTO BLOCK TT, TURN LEFT INTO M17, TURN RIGHT INTO M20, PROCEED AND TURN LEFT INTO ERASMUS MAIN TAXI RANK. DROP OFF AND LOAD PASSENGERS WILL BE PICKED UP ALONG THE ROUTE:

ALTERNATIVE A1

FROM ERASMUS MAIN TAXI RANK, LOAD, TURN RIGHT INTO M20, PROCEED TO ROSSLYN, TURN LEFT INTO R566, TURN RIGHT INTO PAUL KRUGER STREET, TURN LEFT INTO VERMOELEN STREET, TURN LEFT INTO BETRIX STREET, TURN LEFT INTO SOUTPANSBERG STREET, TURN LEFT INTO DOCTOR SAVAGE STREET, TURN RIGHT INTO BLOED STREET, PROCEED AND TURN RIGHT INTO POTGITER, PROCEED AND ENTER INTO PRETORIA MARABASTAD MAIN TAXI RANK. DROP OFF AND LOAD PASSENGERS WILL BE PICKED UP AND DROPPED OFF ALONG THE ROUTE.

RETURN ROUTE:

- 7.1.1.5. ERASMUS MAIN TAXI RANK (Origin), Central City(ok) (Central City(ok)) (Destination) -GPTSH(EATA)1106(1001QJ1000N000168192)FROM ERASMUS TAXI RANK TURN LEFT INTO M20, PROCEED AND TURN LEFT INTO M17, PROCEED STRAIGHT AND TURN LEFT INTO CENTRAL CITY TAXI RANK, ALTERNATIVELY PROCEED FROM M20 TO MANGOPE HIGH-WAY, PROCEED STRAIGHT AND TURN RIGHT AT IPELENG TRAFFIC DEPARTMENT, TURN RIGHT INTO M17, TURN RIGHT INTO CENTRAL CITY TAXI RANK, RETURN BACK THE SAME ROUTE.
- 7.1.1.6. ERASMUS MAIN TAXI RANK (Origin), PRETORIA NORTH SHOPPING CENTRE MAIN TAXI RANK (Destination) -GPTSH(EATA)1108(1001QJ1001Q700168188)FROM ERASMUS TAXI RANK TURN LEFT INTO M20, TURN RIGHT INTO DOREEN AVENUE, TURN RIGHT INTO DAN DE WET NEL ROAD, PROCEED AND JOIN ORCHARDS STREET, TURN RIGHT INTO MISPEL AVENUE, PROCEED AND JOIN RAILWAY AVENUE THROUGH EXTENTION 21,22,23,42,43,46,47 AND 48 INTO LONGMORE STREET, TURN LEFT INTO HULTON STREET, TURN RIGHT INTO

DOREEN ROAD, TURN LEFT INTO FIRST AVENUERIGHT INTO HEINRICK AVENUE, LEFT INTO R513, PROCEED TO RACHEL DE BEER THROUGH TO KAREN PARK, THERESA PARK TO FLORAUNA INTO PRETORIA NORTH, TURN LEFT INTO KOOS DE LA REY STREET AND LEFT INTO GERRIT MARITZ STREET, PROCEED INTO DAN DE WET NEL ROAD AND RIGHT INTO DOREEN AVENUE, PROCEED INTO M20 AND TURN LEFT INTO ERASMUS TAXI RANK

7.1.1.7. ERASMUS MAIN TAXI RANK (Origin), STEVE BIKO HOSPITAL TAXI RANK (Destination) -

GPTSH(EATA)1107(1001QJ10024B00168191)FROM ERASMUS TAXI RANK TURN LEFT INTO M20, PROCEED AND TURN LEFT INTO M17, PROCEED STRAIGHT AND TURN LEFT INTO GA-RANKUWA ROAD, PROCEED STRAIGHT AND TURN RIGHT INTO R566, PROCEED AND TURN LEFT INTO M17, TURN LEFT VAN DER HOFF STREET, TURN RIGHT INTO DF MALAN DRIVE, TURN LEFT INTO BOOM STREET, TURN LEFT INTO DR. SAVAGE DRIVE, TURN LEFT INTO VOORTREKKER ROAD, PROCEED INTO STEVE BIKO ACADEMIC HOSPITAL, RETURN BACK THE SAME ROUTE.

ALTERNATIVE1: FROM ERASMUS TAXI RANK TURN LEFT INTO M20, PROCEED AND TURN LEFT INTO R556, TURN RIGHT INTO PAUL KRUGER STREET, TURN LEFT INTO LOUIS TRICHARDT STREET, TURN RIGHT INTO VOORTREKKER STREET AND PROCEED STRAIGHT AND TURN RIGHT INTO STEVE BIKO ACADEMIC HOSPITAL. RETURN ROUTE: FROM STEVE BIKO LOAD, TURN LEFT INTO VOORTREKKER STREET, TURN LEFT INTO LOUIS TRICHARDT STREET, TURN RIGHT INTO PAUL KRUGER, TURN RIGHT INTO R566, TURN RIGHT INTO DOREEN AVENUE AND LEFT INTO M20, LEFT INTO ERASMUS TAXI RANK

7.1.1.8. ERASMUS MAIN TAXI RANK (Origin), Brits Taxi Rank (Destination) -

GPTSH(EATA)1105(1001QJ6000Z810169663)FROM ERASMUS TAXI RANK TURN LEFT INTO M20, PROCEED AND TURN RIGHT INTO M17, TURN RIGHT INTO R566, PROCEED AND TURN LEFT INTO BEHRENS AVENUE, PROCEED STRAIGHT AND TURN LEFT INTO BEHRENS TAXI RANK BRITS

ALTERNATIVE RETURN ROUTE:A1

FROM ERASMUS TAXI RANK TURN LEFT INTO M20, PROCEED STRAIGHT TO MANGOPE, HEBRON, KGABALATSANE, RABOKALA, OSKRAAL, CENTREVILLE TO LETLHABILE, TURN LEFT INTO LETLHABILE NEW ROAD, TURN RIGHT INTO R566, RIGHT INTO R511 AND LEFT INTO PIENAAR STREET, TURN LEFT INTO BEHRENS AVENUE TO BEHRENS TAXI RANK, RETURN BACK THE SAME ROUTE.

7.1.1.9. ERASMUS MAIN TAXI RANK (Origin), ROSSLYN MAIN TAXI RANK (Destination) -

GPTSHEATA1103(10011Q1001Q600052226)FROM ERASMUS TAXÌ RANK, LOAD, TURN RIGHT INTO M20, PROCEED AND CROSS M17, PROCEED AND TURN RIGHT INTO KITSHOF STREET, TURN LEFT INTO PIET RAUTEMBACH STREET, TURN LEFT INTO R566, TURN RIGHT INTO HAARDE MULLER STREET, TURN RIGHT INTO WILLIAM HOY STREET, TURN LEFT INTO HENDRIEK VAN DER BIJL STREET, TURN LEFT INTO HENDRIEK VAN ECK STREET, TURN RIGHT INTO HAARDE MULLER STREET, MAKE A U-TURN AT ROSSLYN STATION, BACK ONTO HAARDE MULLER STREET, TURN LEFT INTO HENDRIEK VAN ECK STREET, PROCEED STRAIGHT AND TURN RIGHT INTO ERNEST OPPENHEIMER STREET, TURN RIGHT INTO R566, PROCEED AND TURN LEFT INTO M20, TURN RIGHT INTO FRED OTTO STREET, MAKE A U-TURN AT AKASIA STATION AND REJOIN FRED OTTO STREET, TURN LEFT INTO DEVAAL STREET, PROCEED UNTIL YOU ENTER ROSSLYN TAXI RANK. DROP OFF AND LOAD

PICK UP AND DROP OFF ALONG THE ROUTE

RETURN ROUTE:

FROM ROSSLYN TAXI RANK, LOAD, TURN LEFT INTO PIET PRETORIUS STREET, PROCEED AND TURN LEFT INTO M20, PROCEED AND CROSS M17, PROCEED AND TURN LEFT INTO ERUSMUS MAIN TAXI RANK. PICK UP AND DROP OFF PICK UP AND DROP OFF ALONG THE ROUTE

1) AOGPGP0127583 2) ZT KOTI 6404235649082	 10 VISAGIE COURT, 379 VISAGIE STREET,		
7	TSHWANE, 0002 Menlyn Taxi Association		
4) LGPGP0199220 Transfer of OL6)	5) 1 x 15 (Seating) Gazette Number: GPGTSHW912 (18 Jul 2019)		

7.1.) Proposed List of Routes

7.1.1.) Minibus taxi-type service

7.1.1.1. BELLE OMBRE MAIN TAXI RANK (Origin), WILLOWS SHOPPING COMPLEX INFORMAL TAXI RANK (Destination) -GPTSH(MEPTA)2301(1001R91001R300058565)FROM BELLE OMBRE STATION MAINTAXI RANK, LOAD; PROCEED INTO PRINSLOO STREET SUB-RANK, PROCEED WITH PRINSLOO STREET, TURN LEFT INTO SCHOEMAN STREET, JOIN PARK STREET, LOAD AND OFF-LOAD, PROCEED WITH PARK STREET INTO BURNETT STREET OR TURN RIGHT INTO KIRKNESS STREET, LOAD AND OFF-LOAD, TURN LEFT INTO LYNWOOD STREET, LOAD AND OFF-LOAD, PROCEED WITH LYNWOOD ROAD, TURN RIGHT INTO SIMON VERMOOTEN STREET, TURN RIGHT INTO ROSSOUW STREET OR PROCEED STRAIGHT WITH LYNWOOD ROAD TO WAPADRAND. THE SAME ROUTE BACK TO BELLE-OMBRE. USING SKINNER STREET, TURN RIGHT INTO VAN DER WALT STREET. PROCEED AND TURN LEFT INTO BLOED STREET. PROCEED INTO JERUSALEM STREET. TURN RIGHT INTO BOOM STREET AND TURN LEFT INTO POTGIETER STREET; PROCEED INTO BELLE-OMBRE STATION MAIN TAXI RANK.

7.1.1.2. BELLE OMBRE STATION MAIN TAXI RANK (Origin), GASFONTEIN MAIN TAXI RANK (Destination) -GPTSHMEPTA2302(1001RA1001UI00055451)FROM BELLE-OMBRE STATION MAIN TAXI RANK, LOAD, PROCEED INTO SCHUBART STREET, TURN LEFT INTO STRUBEN STREET, PROCEED AND TURN RIGHT INTO PRINSLOO STREET SUB-RANK, PROCEED WITH PRINSLOO STREET AND TURN LEFT INTO SCHOEMAN STREET, JOIN PARK STREET, LOAD AND OFF-LOAD, TURN RIGHT INTO KIRKNNESS STREET, LOAD AND OFF-LOAD, TURN LEFT INTO LYNWOOD ROAD, LOAD AND OFF-LOAD, PROCEED WITH LYNWOOD ROAD AND TURN RIGHT INTO GLENWOOD, ROAD LOAD AND OFF-LOAD, JOIN JACQUELINE ROAD AND PROCEED TO GARSFONTEIN EXTENSION 10 TAXI RANK, DROP OFF AND LOAD.

RETURN USING SAME ROUTE.

- 7.1.1.3. BELLE OMBRE STATION MAIN TAXI RANK (Origin), FARIE GLEN MAIN TAXI RANK (Destination) -GPTSHMEPTA2303(1001RA1001UJ00055453)FROM BELLE-OMBRE STATION MAIN TAXI RANK, LOAD, PROCEED INTO SCHUBART STREET, TURN LEFT INTO STRUBEN STREET, PROCEED AND TURN RIGHT INTO PRINSLOO STREET SUB-RANK, PROCEED WITH PRINSLOO STREET AND TURN LEFT INTO SCHOEMAN STREET, JOIN PARK STREET, LOAD AND OFF-LOAD, TURN RIGHT INTO KIRKNNESS STREET, LOAD AND OFF-LOAD, TURN LEFT INTO LYNWOOD ROAD, LOAD AND OFF-LOAD, PROCEED WITH LYNWOOD ROAD AND TURN RIGHT INTO ATTERBURY ROAD, OFFLOAD AND LOAD, TURN LEFT INTO CLIFFENDALE ROAD, PROCEED TO OLD FARM ROAD, TURN RIGHT INTO OBERON STREET, LOAD AND OFF-LOAD, TURN LEFT INTO ATTERBURY ROAD, LOAD AND OFF-LOAD, TURN RIGHT INTO HANS STRYDOM DRIVE. PROCEED AND TURN RIGHT INTO ATTEBURY ROAD. SAME ROUTE OPPOSITE TO BELLE-OMBRE USING THE SAME ROUTE UP TO SKINNER STREET. PROCEED WITH SKINNER STREET AND TURN RIGHT INTO VAN DER WALT STREET. PROCEED AND TURN LEFT INTO BLOED STREET. PROCEED AND TURN LEFT INTO JERUSALEM STREET. PROCEED AND TURN RIGHT INTO BELLE-OMBRE STATION MAIN TAXI RANK.
- 7.1.1.4. BELLE OMBRE STATION MAIN TAXI RANK (Origin), CONSTANTIA PARK TAXI RANK (Destination) -GPTSHMEPTA2304(1001RA1001UK00055454)FROM BELLE-OMBRE STATION MAIN TAXI RANK, LOAD, PROCEED INTO SCHUBART STREET, TURN LEFT INTO STRUBEN STREET, PROCEED AND TURN RIGHT INTO TO PRINSLOO STREET SUB-RANK, PROCEED WITH PRINSLOO STREET, TURN LEFT INTO RISSIK STREET, LOAD AND OFF-LOAD, PROCEED WITH RISSIK STREET INTO WALKER STREET, LOAD AND OFF-LOAD, PROCEED TO CHARLES STREET, TURN RIGHT INTO FERHESEN STREET, LOAD AND OFF-LOAD AT BROOKLYN SQUARE, JOIN WATERKLOOF ROAD AND TURN LEFT INTO ALBERT STREET, TURN RIGHT INTO DELY ROAD, LOAD AND OFF-LOAD, PROCEED TO LOIS STREET AND TURN LEFT INTO ROSSLYN STREET, LOAD AND OFF-LOAD, TURN RIGHT AT GEN-LOUIS BOTHA DRIVE, TURN LEFT INTO ISSISMUTS STREET, LOAD AND OFF-LOAD, TURN LEFT INTO GARSFONTEIN ROAD, PROCEED TO DELY ROAD, ENTER CONSTANTIA PARK TAXI RANK, OFFLOAD AND LOAD,

FOLLOW THE SAME ROUTE BACK TO BELLE-OMBRE VIA VAN DER WALT STREET, TURN LEFT INTO BLOED STREET, PROCEED AND JOIN JERUSALEM STREET. PROCEED AND TURN RIGHT INTO BOOM STREET. TURN LEFT INTO POTGIETER STREET, PROCEED INTO BELLE OMBRE STATION MAIN TAXI RANK.

- 7.1.1.5. BELLE OMBRE STATION MAIN TAXI RANK (Origin), MORELETA PARK TAXI RANK (Destination) -GPTSHMEPTA2305(1001RA1001UL00055456)FROM BELLE-OMBRE STATION MAIN TAXI RANK, LOAD, JOIN SCHUBART STREET, TURN LEFT INTO STRUBEN STREET, PROCEED AND TURN RIGHT INTO TO PRINSLOO STREET SUB-RANK, PROCEED AND TURN LEFT INTO RISSIK STREET, LOAD AND OFF-LOAD PROCEED TO WALKER STREET, LOAD AND OFF-LOAD, PROCEED TO CHARLES STREET, LOAD AND OFF-LOAD, TURN RIGHT INTO ATTERBURY ROAD, LOAD AND OFF-LOAD AT MENLYN CENTRE, TURN RIGHT INTO LOIS STREET, TURN LEFT INTO GARSFONTEIN ROAD, LOAD AND OFF-LOAD, TURN RIGHT INTO RUBENSTEIN ROAD, LOAD AND OFF-LOAD, TURN LEFT INTO WEKKER STREET, LOAD AND OFF-LOAD, TURN RIGHT INTO JACQUES STREET, TURN LEFT INTO RUBENSTEIN ROAD, LOAD AND OFF-LOAD, TURN LEFT INTO HANS STRYDOM STREET, TURN LEFT INTO GEN. LOUIS BOTHA AVENUE, LOAD AND OFF-LOAD, TURN LEFT INTO GARSFONTEIN ROAD, TURN RIGHT INTO LOIS STREET, PROCEED INTO GARSFONTEIN ROAD TO MOOIKLOOF RIDGE, LOAD AND OFF-LOAD.
- 7.1.1.6. LYNWOODRIDGE SHOPPING CENTRE TAXI RANK (TEMPORARY ALLOCATED RANK) (Origin), BELLE OMBRE MAIN TAXI RANK (Destination) - GPTSHBOTA0601(1000MH1001KK00052437)FROM LYNWOODRIDGE SHOPPING

CENTRE MAIN TAXI RANK, LOAD, TURN LEFT INTO KERKNESS STREET, PROCEED AND TURN LEFT INTO FRESIA STREET, TURN LEFT INTO JACOSON DRIVE, TURN RIGHT INTO LYNWOOD ROAD, PROCEED STRAIGHT, OFFLOAD AND LOAD UNTIL EASTWOOD STREET, TURN RIGHT AND LEFT INTO PARK STREET, OFFLOAD AND LOAD, PROCEED AND TURN LEFT INTO NELSON MANDELA DRIVE, PROCEED UNTIL WALKER STREET, TURN RIGHT INTO VANDER WALT STREET, (EXCHANGE PASSENGERS), PROCEED STRAIGHT UNTIL BLOED STREET, OFFLOAD AND LOAD, OTHER PROCEED LEFT WITH VISAGIE STREET, AND TURN RIGHT INTO POTGIETER STREET, TURN LEFT INTO BLOED STREET, TUR NRIGHT INTO JERUSALEM STREET, OFFLOAD AND LOAD, TURN RIGHT INTO BOOM STREET, PROCEED STRAIGHT AND TURN LEFT INTO POTGIETER STREET, PROCEED AND ENTER BELLE OMBRE TAXI RANK,OFFLOAD AND LOAD.

RETURN ROUTE:

FROM BELLE OMBRE MAIN TAXI RANK, LOAD, TURN LEFT INTO BOOM STREET, PROCEED INTO SCHUBAART STREET, LEFT INTO STREUBEN STREET, LOAD, TURN RIGHT INTO DU TOIT STREET, TURN RIGHT INTO NELSON MANDELA DRIVE, PROCEED AND TURN LEFT INTO SCHOEMAN STREET, TURN RIGHT INTO PARK STREET, OFFLOAD AND LOAD, TURN RIGHT INTO BONNET STREET, OFFLOAD AND LOAD, PROCEED AND TURN RIGHT INTO DUNKELD STREET, OFFLOAD AND LOAD, TURN RIGHT INTO MAIL, TURN LEFT INTO LYNWOOD ROAD, OFFLOAD AND LOAD, PROCEED AND TURN RIGHT INTO MAIL, TURN LEFT INTO MAIL VINWOOD ROAD, OFFLOAD AND LOAD, TURN RIGHT INTO JACOBSON DRIVE, TURN RIGHT INTO FRESSIA AND ENTER LYNWOOD SHOPPING CENTRE MAIN TAXI RANK. DROP OFF AND LOAD.

7.1.1.7. LYNWOODRIDGE SHOPPING CENTRE TAXI RANK (TEMPORARY ALLOCATED RANK) (Origin), BOSCHKOP TEMPORARY ALLOCATED TAXI RANK (Destination) - GPTSHBOTA0602(1000MH1000MI00052438)FROM LYNWOOD TEMPORARY ALLOCATED TAXI RANK, LOAD, TURN LEFT TO FREESIE STREET, TURN LEFT INTO JACKOBSON DRIVE, TURN LEFT INTO M6 (LYNNWOOD ROAD), PROCEED STRAIGHT TO ZWAVESPORT, OFFLOAD AND LOAD ALONG THE WAY, PROCEED STRAIGHT TO TIEGERPOORT PLOTS, OFFLOAD AND LOAD, PROCEED AND TURN RIGHT INTO R25, TURN LEFT INTO GTA SHOPPING CENTRE, OFFLOAD AND LOAD,

RETURN ROUTE.

FROM BOSCHKOP TEMPORARY ALLOCATED TAXI RANK, LOAD, PROCEED INTO R25, TURN LEFT TO R515, PROCEED AND TURN LEFT INTO R631, OFFLOAD AND LOAD, PROCEED TO TIERGERPOORT PLOTS, OFFLOAD AND LOAD, PROCEED STRAIGHT TO ZWAVESPORT, OFFLOAD AND LOAD, PROCEED STRAIGHT TO BOSCHKOP POLICE STATION, OFFLOAD AND LOAD, PROCEED STRAIGHT TO MOOIPLAAS, OFFLOAD AND LOAD, PROCEED STRAIGHT TO M6 WAPADRAND, OFFLOAD AND LOAD, PROCEED STRAIGHT TO LYNNWOOD SHOPPING CENTRE, OFFLOAD AND LOAD.

7.1.1.8. LYNNWOOD TEMPORARY ALLOCATED RANK (Origin), MOOIKLOOF TEMPORARY ALLOCATED TAXI RANK (Destination) - GPTSHBOTA0603(1000MH1001MC00052439)FROM LYNNWOOD TEMPORARY ALLOCATED TAXI RANK, LOAD, TURN LEFT INTO FRASIEER STREET, TURN LEFT INTO JACKOBSON DRIVE, TURN LEFT INTO M6 LYNNWOOD ROAD, OFFLOAD AND LOAD, TURN RIGHT INTO M10 (HANS STRYDOM ROAD), OFFLOAD AND LOAD, PROCEED AND TURN LEFT INTO M11, OFFLOAD AND LOAD, PROCEED TO MOOIKLOOF, OFFLOAD AND LOAD. RETURN ROUTE

FROM MOOIKLOOF JOIN M11, PRECEDE STRAIGHT INTO M6 (LYNNWOOD ROAD), OFFLOAD AND ROAD, PROCEED AND TURN RIGHT INTO LYNNWOOD SHOPPING CENTRE.

7.1.1.9. LYNWOODRIDGE SHOPPING CENTRE TAXI RANK (TEMPORARY ALLOCATED RANK) (Origin), SILVERLAKE TEMPORARY ALLOCATED TAXI RANK (Destination) - GPTSHBOTA0604(1000MH1001PS00052440)FROM LYNNWOOD SHOPPING CENTER TEMPORARY ALLOCATED TAXI RANK, LOAD, TURN LEFT INTO FRASIEER STREET, TURN LEFT INTO JACOBSON DRIVE, TURN LEFT INTO M6, OFFLOAD ONLY, TURN LEFT INTO SIMON VERMOOTEN, OFFLOAD AND LOAD, PROCEED AND TURN RIGHT INTO FURROW WEG, OFFLOAD AND LOAD, TURN LEFT VERGELEGEN, TURN RIGHT INTO STELLBURG WEG, OFFLOAD AND LAOD, TURN LEFT INTO HANS STRIJDOM, TURN RIGHT INTO VON BACKSTROM PROCEED AND ENTER SILVER LAKES SHOPPING CENTRE, OFFLOAD AND LOAD.

RETURN ROUTE

FROM SILVERLAKES TURN LEFT INTO M10 (HANS STRYDOM), TURN RIGHT INTO STELLEBURG WEG, TURN LEFT INTO VERGELEGEN, TURN RIGHT INTO FURROW WEG, TURN LEFT INTO SIMON VERMOTEN, TURN RIGHT INTO M6 LYNNWOOD ROAD, OFF-LOAD AND LOAD, PROCEED AND TURN RIGHT INTO JACOBSON ROAD, TURN RIGHT INTO FRASIEER STREET, PROCEED INTO LYNNWOOD SHOPPING CENTRE TEMPORARY ALLOCATED TAXI RANK, OFFLOAD AND LOAD.

1) AOGPGP0127595 2) SB THABEDE 6905305413084

6		Bazaar Pretoria Local and Long Distance Taxi Association		
not available	New OL	5) 1 x 15 (Seating)		
6)		Gazette Number: GPGTSHW912 (18 Jul 2019)		

7.1.) Proposed List of Routes

7.1.1.) Minibus taxi-type service

- 7.1.1.1. BELLE OMBRE MAIN TAXI RANK (Origin), Northam (Thabazimbi Rural) (Destination) -GPTSH(BPLALDTA)0307A(1001R91201J810278344)FROM BELLE-OMBRE TAXI RANK IN PRETORIA, PROCEED INTO N4, PROCEED TO R511 THROUGH HARTEBEESPOORT TO MAJAKANENG, TURN RIGHT INTO PILANESBERG R566 ROAD THROUGH BAPONG, DROP OFF AND LOAD, PROCEED ON R566 PASS SEGWAILANE PASS WONDERKOP, PASS MOLOKWANE VILLAGE, BARSEBE, RANKELENYANE, MODIKWEW, LESUNG AT TSITSING TURN AT TSITSING TURN RIGHT INTO R510, PROCEED PASSING FONTEIN, MOGWASE, GA-RAMOKOKA, PROCEED AND TURN RIGHT INTO NORTHAM TAXI RANK TO DROP OFF AND LOAD. RETURN THE SAME ROUTE TO BELLE-OMBRE TAXI RANK IN PRETORIA.
- 7.1.1.2. MARABASTAD MAIN TAXI RANK (Origin), Marblehall (Destination) -GPTSH(BPLALDTA)0303.A(1001IF1100CX10318831)FROM MARABASTAD TAXI RANK, LOAD TURN LEFT INTO BOOM STREET, TURN LEFT INTO SOUTPAN ROAD, PROCEED AND ENTER THE CIRCLE, TURN LEFT INTO BAVIANSPOORT ROAD, PROCEED INTO MOLOTO ROAD, PROCEED INTO R573 IN MHLANGA, TURN LEFT INTO 115 BATALION ROAD, TURN RIGHT INTO R573, PROCEED STRAIGHT AND TURN LEFT INTO MARBLE HALL TAXI RANK. RETURN BACK THE SAME ROUTE. ALTERNATIVE: FROM MARABASTAD TAXI RANK, LOAD TURN LEFT INTO BOOM STREET, TURN LEFT INTO SOUTPAN ROAD, PROCEED AND ENTER THE CIRCLE, TURN LEFT INTO BAVIANSPOORT ROAD, PROCEED INTO MOLOTO ROAD, PROCEED INTO R573 IN MHLANGA, PROCEED ON R573 TURN LEFT INTO MARBLE HALL TAXI RANK AND BACK THE SAME ROUTE.
- 7.1.1.3. BELLE OMBRE MAIN TAXI RANK (Origin), Northam (Thabazimbi Rural) (Destination) -GPTSH(BPLADTA)0307(1001R91201J810278341)FROM PRETORIA BELLE-OMBRE TAXI RANK, LOAD TURN LEFT INTO COWIE STREET, PROCEED AND PASS BOOM STREET, TURN RIGHT INTO BLOED STREET, TURN RIGHT INTO DF MALAN ROAD, OFF RAMP INTO VAN DER HOF ROAD, PROCEED STRAIGHT PASS SWARTSPRUIT, PROCEED INTO BOKENHOUTKLOOF ROAD DROP OFF AND LOAD, PROCEED AND PASS R55, TURN RIGHT INTO CROCODILE STREET, PROCEED STRAIGHT INTO BRITS TAXI RANK, DROP OFF AND LOAD. RETURN TO R511 PROCEED AND PASS WOLWELKRANS ROAD, PASS BETHABIE ROAD, PROCEED TO KLIPOP OFF LOAD AND LOAD, PROCEED IN R511 TO SANDDRIFT OFF AND LOAD, PROCEED PASS KAMEEL DRIFT ROAD, KLIP PLAAT ROAD, PASS R530, PASS LEEUPORT ROAD, TURN LEFT INTO R510 PROCEED PASS PYLKOP ROAD PASS BESTERKRAAL ROAD, PASS KOEDOESKOPP ROAD TURN LEFT INTO BOTHA STREET PROCEED AND TURN LEFT INTO NORTHAM TAXI RANK, DROP OFF AND LOAD. RETURN THE SAME ROUTE TO BELLE-OMBRE TAXI RANK IN PRETORIA.
- 7.1.1.4. MARABASTAD MAIN TAXI RANK (Origin), JANE FURSE MAIN TAXI RANK* (Destination) -GPTSH(BPLALDTA)0305(1001IF1001ZA10198846)FROM PRETORIA MARABASTAD TAXI RANK LOAD, TURN LEFT INTO BOOM STREET, TURN RIGHT INTO SCHUBERT STREET, PROCEED AND TURN LEFT INTO SCHOEMAN STREET, PROCEED STRAIGHT AND JOIN N4 TO BRONKORSTPRUIT, PROCEED AND JOIN R25 PROCEED STRAIGHT AND TURN RIGHT INTO R25, AT THE FOURWAYS STOP TURN LEFT TO BRONKONSPRUIT, PROCEED STRAIGHT ON R25, PASS BRONKONSPRUIT, VERENA, DENNILTON UP TO GROBLERSDAL DROP OFF, PROCEED STRAIGHT ON R25, PROCEED AND TURN LEFT AND DROP OFF AT THE FOLLOWING TOWNS: MOTETEMA, TAFELKOP, EENSGEVONDEN, ZUIKERBOSCPLAAS, LUCKAU, VRISCHGEWAAS, GEMSOBOKSPRUIT, KLIPSPRUIT, VIERFONTEIN, VLEESCHBOOM, NEBO, RIETFONTEIN, UITKYK, GLENCOWIE, OUDE STAD, MASELEROEM STAD, VERGELEGEN, PROCEED STRAIGHT AND TURN RIGHT INTO JANE FURSE TAXI RANK DROP OFF AND LOAD, RETURN BACK THE SAME ROUTE TO PRETORIA MARABASTAD TAXI RANK.
- 7.1.1.5. MARABASTAD MAIN TAXI RANK (Origin), WONDERKOP TAXI RANK (Destination) -GPTSH(BPLALDTA)0306(1001IF10024N00198849)FROM BAZAAR TAXI RANK LOADTURN LEFT INTO COWIE STREET, RIGHT INTO BLOED STREET, PROCEED AND TURN RIGHT INTO DF MALAN, PROCEED AND JOIN R511, PROCEED THROUGH HARTEBEES TO MAJAKANENG, TURN RIGHT NITO PILANES R566 THROUGH TO BAPONG, TURN LEFT INTO SEGWAILANE TO WONDERKOP TAXI RANK OFFLOAD AND LOAD, RETURN BACK THE SAME ROUTE TO BAZAAR TAXI RANK. ALTINATIVE: FROM BAZAAR TAXI RANK LOADTURN LEFT INTO COWIE STREET, RIGHT INTO BLOED STREET,

ALTINATIVE: FROM BAZAAR TAXI RANK LOADTURN LEFT INTO COWIE STREET, RIGHT INTO BLOED STREET, PROCEED AND TURN RIGHT INTO DF MALAN, PROCEED AND JOIN R511, PROCEED THROUGH HARTEBEES ROAD TURN LEFT INTO R104, PROCEED TO DAMDORAIN OFFLOAD AND PROCEED TO MAJAKANENG, TURN RIGHT INTO PILANES R566 THROUGH TO BAPONG, TURN LEFT INTO BOP MINE OFFLOAD AND RETURN TO WONDERKOP ROAD, PROCEED AND TURN LEFT INTO SEGWAILANE OFFLOAD AND LOAD AND PROCEED TO WONDERKOP TAXI RANK OFFLOD AND LOAD AND RETURN BACK THE SAME ROUTE.

7.1.1.6. MARABASTAD MAIN TAXI RANK (Origin), modimolle (Nylstroom) (Destination) -GPTSH(BPLALDTA)0301(1001IF520ANG10198845)FROM MARABASTAD TAXI RANK, LOAD TURN LEFT INTO BOOM STREET, TURN LEFT INTO SOUTPAN ROAD, PROCEED AND ENTER THE CIRCLE, TURN RIGHT INTO N1.

PROCEED STRAIGHT AND OFF RAMP INTO MARBLE HALL ROAD R33. PROCEED STRAIGHT INTO MODIMOLLE PLAZA TAXI RANK OFFLOAD AND LOAD AND RETURN BACK THE SAME ROUTE.

ALTINATIVE:MODIMOLLE B ROUTE: FROM MARABASTAD TAXI RANK, LOAD AND TURN LEFT INTO COWIE STREET, PROCEED STRAIGHT AND TURN RIHGT INTO BLOED STREET, TURN RIGHT INTO DF MALAN, PROCEED TO WONDERBOOM ROAD AND TURN RIGHT INTO R566, PRCEED AND TURN LEFT INTO R101 AND THEN RIGHT INTO MODIMOLLE TAXI RANK OFFLOAD AND LOAD. RETURN BACK THE SAME ROUTE

7.1.1.7. MARABASTAD MAIN TAXI RANK (Origin), Brits Taxi Rank (Destination) -GPTSH(BPLALDTA)0303(1001IF6000Ž810198844)FROM PRETORIA MARABASTAD TAXI RANK, LOAD, TURN LEFT INTO COWIE STREET, PROCEED AND PASS BOOM STREET, TURN RIGHT INTO DF MALAN, OFFRAMP INTO VAN DER HOF ROAD, PROCEED STRAIGHT PASS SWARTSPRUIT, PROCEED AND PASS BOKENHOUTKLOOF ROAD DROP OFF AND LOAD AND PASS R566, TURN RIGHT INTO CROCODILE STREET, PROCEED STRAIGHT INTO BRITS TAXI RANK DROP OFF AND RETURN INTO, TURN R511, TURN LEFT INTO PIENAAR STREET, PROCEED INTO HYPER TRUNK TAXI RANK DROP OFF AND LOAD. ON RETURN: FROM VAN DER HOF ROAD, TURN LEFT INTO BAZAAR STREET, TURN RIGHT INTO COWIE STREET, PROCEED AND ENTER PRETORIA MARABASTAD TAXI RANK.

7.1.1.8. MARABASTAD MAIN TAXI RANK (Origin), Marble Hall (Marblehall) (Via Point 1), Marble Hall (Marblehall) (Destination) -GPTSH(BPLALDTA)0303.INP(1001)F8201N610058112)0304 FROM MARABASTAD TAXI RANK. LOAD TURN LEFT INTO BOOM STREET, TURN LEFT INTO SOUTPAN ROAD, PROCEED AND ENTER THE CIRCLE, TURN LEFT INTO BAVIANSPOORT ROAD, PROCEED INTO MOLOTO ROAD, PROCEED INTO R573 IN MHLANGA, TURN LEFT INTO 15 BATALION ROAD, TURN RIGHT INTO VALBANK ROAD, PROCEED AND TURN LEFT INTO R573, PROCEED AND TURN LEFT INTO MARBLE HALL TAXI RANK.

RETURN USING SAME ROUTE

7.1.1.9. MARABASTAD MAIN TAXI RANK (Origin), Brits Taxi Rank (Destination) -GPTSH(BPLALDTA)0303a.INP(1001IF6000Z810058114)0303 FROM PRETORIA MARABASTAD TAXI RANK, LOAD, TURN LEFT INTO COWIE STREET, PROCEED AND PASS BOOM STREET, TURN RIGHT INTO DF MALAN, OFFRAMP INTO VAN DER HOF ROAD, PROCEED STRAIGHT PASS SWARTSPRUIT, PROCEED AND PASS BOKENHOUTKLOOF ROAD, PROCEED AND PASS R511, PROCEED STRAIGHT INTO N4, PROCEED PASS R566, TURN RIGHT INTO CROCODILE STREET, PROCEED STRAIGHT INTO BRITS TAXI RANK. DROP OFF AND LOAD.

RETURN BACK USING THE SAME ROUTE.

ON RETURN: FROM VAN DER HOF ROAD, TURN LEFT INTO BAZAAR STREET, TURN RIGHT INTO COWIE STREET, PROCEED AND ENTER PRETORIA MARABASTAD TAXI RANK.

7.1.1.1 MARABASTAD MAIN TAXI RANK (Origin), SOSHANGUVE BLOCK T AND V (Destination) -

GPTSH(BPLLDTA)0302(1001IF10021800058454)FROM PRETORIA MARABASTAD TAXI RANK, LOAD, TURN LEFT INTO COWIE STREET, PROCEED AND PASS BOOM STREET, TURN RIGHT INTO DF MALAN, PROCEED AND TURN LEFT INTO PAUL KRUGER STREET, PROCEED TO WONDERBOOM ROAD, TURN LEFT INTO R566, AT THE ROBBOT TURN RIGHT INTO ONDERSTEPOORT RD, PROCEED AND ENTER SOSHANGUVE BLOCK MM, ENTER BLOCK P, ENTER BLOCK Y, R, X, W, S, T, V AND BLOCK KK, DROP OFF ONLY, TURN AT BLOCK T, DROP OFF AND LOAD AND RETURN BACK THE SAME ROUTE TO PRETORIA MARABASTAD TAXI RANK. PICK UP ALL THE WAY UP TO PRETORIA MARABASTAD TAXI RANK

ALTERNATIVELY:

FROM DF MALAN TURN LEFT INTO MABOPANE HIGHWAY, PROCEED AND PASS BLOCK XX, PROCEED AND PASS BLOCK L, TURN RIGHT AT TOTAL GARAGE, PROCEED STRAIGHT INTO BLOCK H, G, F, BB, GG. DROP OFF, PROCEED UNTIL BLOCK JJ DROP OFF AND LOAD. RETURN BACK THE SAME ROUTE

7.1.1.1 MARABASTAD MAIN TAXI RANK (Origin), MABOPANE STATION MAIN TAXI RANK (Destination) -GPTSH(BPLLDTA)0304(1001IF1001T900058456)FROM MARABASTAD MAIN TAXI RANK, LOAD, TURN LEFT INTO MABOPANE HIGHWAY, PROCEED STRAIGHT INTO COMMISSIONER STREET, PROCEED AND TURN RIGHT INTO BUITEKANT STREET, PROCEED AND TURN LEFT INTO MABOPANE STATION, OFFLOAD AND LOAD.

RETURN BACK THE SAME ROUTE

1) AOGPGP0127647 2) DIPHOLO ISHMAEL MOSALA 3) 255 BLOCK K, SOSHANGUVE, TSHWANE, 0152 5806195931089

ERASMUS AKASIA TAXI ASSOCIATION

5) 1 x 15 (Seating)

Gazette Number: GPGTSHW912 (18 Jul 2019)

- 4) not available New OL
- 6)

7.1.) Proposed List of Routes

- 7.1.1.) Minibus taxi-type service
- 7.1.1.1. ROSSLYN MAIN TAXI RANK (Origin), ERASMUS MAIN TAXI RANK (Destination) -
 - GPTSHEATA1101(1001Q610011Q00052225)FROM ROSSLYN TAXI RANK, LOAD TURN LEFT INTO PIET PRETORIUS STREET, PROCEED AND TURN LEFT INTO M20, PROCEED AND CROSS M17, PROCEED AND TURN LEFT INTO ERUSMUS TAXI RANK. DROP OFF AND LOAD PICK UP AND DROP OFF ALONG THE ROUTE.
 - **RETURN ROUTE:**

FROM ERASMUS TAXI RANK, LOAD, TIRN RIGHT INTO M20, PROCEED AND CROSS M17, PROCEED AND TURN RIGHT INTO KITSHOF STREET, TURN LEFT INTO PIET RAUTEMBACH STREET, TURN LEFT INTO R566, TURN RIGHT INTO HAARDE MULLER STREET, TURN RIGHT INTO WILLIAM HOY STREET, TURN LEFT INTO HENDRIEK VAN DER BIJL STREET, TURN LEFT INTO HENDRIEK VAN ECK STREET, TURN RIGHT INTO HAARDE MULLER STREET, MAKE A U-TURN AT ROSSLYN STATION, BACK ONTO HAARDE MULLER STREET, TURN LEFT INTO HENDRIEK VAN ECK STREET, TURN RIGHT INTO ERNEST OPPENHEIMER STREET, TURN RIGHT INTO R566, PROCEED STRAIGHT AND TURN RIGHT INTO ERNEST OPPENHEIMER STREET, TURN RIGHT INTO R566, PROCEED AND TURN LEFT INTO M20, TURN RIGHT INTO FRED OTTO STREET, MAKE A U-TURN AT AKASIA STATION AND REJOIN FRED OTTO STREET, TURN LEFT INTO DEVAAL STREET, MAKE A U-TURN AT AKASIA STATION AND REJOIN FRED OTTO STREET, TURN LEFT INTO DEVAAL STREET, MAKE A U-TURN AT AKASIA STATION AND REJOIN FRAD OFF AND LOAD PICK UP AND DROP OFF ALONG THE ROUTE

7.1.1.2. ERASMUS MAIN TAXI RANK (Origin), Brits Taxi Rank (Destination) -GPTSH(EATA)1105(1001QJ6000Z810169663)FROM ERASMUS TAXI RANK TURN LEFT INTO M20, PROCEED AND TURN RIGHT INTO M17, TURN RIGHT INTO R566, PROCEED AND TURN LEFT INTO BEHRENS AVENUE, PROCEED STRAIGHT AND TURN LEFT INTO BEHRENS TAXI RANK BRITS

ALTERNATIVE RETURN ROUTE:A1

FROM ERASMUS TAXI RANK TURN LEFT INTO M20, PROCEED STRAIGHT TO MANGOPE, HEBRON, KGABALATSANE, RABOKALA, OSKRAAL, CENTREVILLE TO LETLHABILE, TURN LEFT INTO LETLHABILE NEW ROAD, TURN RIGHT INTO R566, RIGHT INTO R511 AND LEFT INTO PIENAAR STREET, TURN LEFT INTO BEHRENS AVENUE TO BEHRENS TAXI RANK, RETURN BACK THE SAME ROUTE.

7.1.1.3. ERASMUS MAIN TAXI RANK (Origin), PRETORIA MARABASTAD STATION MAIN TAXI RANK (Destination) -GPTSH(EATA)1102(1001QJ1001QC00168184)FROM ERASMUS MAIN TAXI RANK, LOAD, TURN RIGHT INTO M20, TURN LEFT INTO SEKOKO ROAD, PROCEED AND TURN LEFT INTO M17, TURN LEFT INTO BLOCK TT, PROCEED THROUGH EXTENTIONS 2,3 & 4, TURN LEFT INTO M20. PROCEED STRAIGHT AND CROSS R566 INTERSECTION, PROCEED AND INTO DOREEN AVENUE, TURN LEFT INTO DAN DE WET NEL ROAD, TURN LEFT INTO GERT MARITZ STREET, PROCEED AND TURN RIGHT KOOS DE LA REY STREET, TURN LEFT INTO RACHEL DE BEER STREET, TURN RIGHT INTO PAUL KRUGER STREET, PROCEED AND TURN RIGHT INTO DF MALAN ROAD, TURN LEFT INOT BOOM STREET, TURN LEFT INTO POTGITER STREET, PROCEED AND ENTER PRETORIA MARABASTAD MAIN TAXI RANK.DROP OFF AND LOAD. PASSENGERS TO BE LOADED AND OFFLOADED ALONG THE ROUTE.

RETURN ROUTE:

FROM PRETORIA MARABASTAD MAIN TAXI RANK, LOAD, TURN LEFT INTO BOOM STREET, TURN LEFT INTO PAUL KRUGER STREET, PROCEED AND TURN LEFT INTO RACHEL DE BEER STREET, TURN LEFT INTO BRITS ROAD, TURN RIGHT INTO DOREEN AVENUE, PROCEED STRAIGHT INTO M20, PROCEED AND CROSS M35, PROCEED INTO EXTENTIONS 2 AND 4, PROCEED INTO BLOCK TT, TURN LEFT INTO M17, TURN RIGHT INTO M20, PROCEED AND TURN LEFT INTO ERASMUS MAIN TAXI RANK. DROP OFF AND LOAD PASSENGERS WILL BE PICKED UP ALONG THE ROUTE:

ALTERNATIVE A1

FROM ERASMUS MAIN TAXI RANK, LOAD, TURN RIGHT INTO M20, PROCEED TO ROSSLYN, TURN LEFT INTO R566, TURN RIGHT INTO PAUL KRUGER STREET, TURN LEFT INTO VERMOELEN STREET, TURN LEFT INTO BETRIX STREET, TURN LEFT INTO SOUTPANSBERG STREET, TURN LEFT INTO DOCTOR SAVAGE STREET, TURN RIGHT INTO BLOED STREET, PROCEED AND TURN RIGHT INTO POTGITER, PROCEED AND ENTER INTO PRETORIA MARABASTAD MAIN TAXI RANK. DROP OFF AND LOAD PASSENGERS WILL BE PICKED UP AND DROPPED OFF ALONG THE ROUTE.

RETURN ROUTE:

7.1.1.4. ERASMUS MAIN TAXI RANK (Origin), PRETORIA BLOED STREET MAIN TAXI RANK (Destination) -GPTSH(EATA)1104(1001QJ10010L00168185) FROM ERASMUS MAIN TAXI RANK, LOAD, TURN RIGHT INTO M20, PROCEED AND CROSS M17 INTERSECTION,

TURN RIGHT INTO AYANDA SCHOOL ROAD, PROCEED INTO EXTENTIONS 8, 9 AND 10, PROCEED AND TURN RIGHT INTO M20, TURN LEFT INTO R566, TURN LEFT INTO R80, PROCEED AND TURN LEFT INTO R55, TURN LEFT INTO WILLEM STREET, TURN LEFT INTO CLEREMONT STREET, TURN LEFT INTO MOOT STREET, TURN RIGHT INTO DF MALAN ROAD, TURN LEFT INTO BOOM STREET, TURN RIGHT INTO SCHUBBAT STREET TURN LEFT INTO VERMOELEN STREET, TURN LEFT INTO DU TOIT STREET, TURN LEFT INTO BLOED STREET, PROCEED AND TURN RIGHT INTO PRETORIA BLOED STREET MAIN TAXI RANK. DROP OFF AND LOAD

PASSENGERS WILL BE PICKED UP AND DROPPED OFF ALONG THIS ROUTE EXCEPT ON R80 AND R55 ROADS.

RETURN ROUTE:

FROM PRETORIA BLOED STREET MAIN TAXI RANK, LOAD, TURN RIGHT INTO BLOED STREET, TURN RIGHT INTO PAUL KRUGER STREET, TURN LEFT INTO R566, TURN RIGHT INTO M20, TURN LEFT INTO AYANDA SCHOOL ROAD, TURN LEFT INTO M20, PROCEED AND TURN LEFT INTO ERASMUS MAIN TAXI RANK.

PASSENGERS WILL BE PICKED UP AND DROPPED OFF ALONG THIS ROUTE EXCEPT ON R80 AND R55 ROADS.

ALTERNATIVE RETURN ROUTE:A1

FROM PRETORIA BLOED STREET MAIN TAXI RANK, LOAD, TURN RIGHT INTO BLOED STREET, PROCEED AND TURN RIGHT INTO DF MALAN, TURN LEFT INTO R80, TURN LEFT INTO HEBRON ROAD, PROCEED AND TURN LEFT INTO ERASMUS MAIN TAXI RANK. DROP OFF AND LOAD.

PASSENGERS WILL BE PICKED UP AND DROPPED OFF ALONG THIS ROUTE EXCEPT ON R80 AND R55 ROADS.

7.1.1.5. ERASMUS MAIN TAXI RANK (Origin), WONDERBOOM STATION MAIN TAXI RANK (Destination) -GPTSH(EATA)1109(1001QJ1001U300168187)FROM ERASMUS TAXI RANK TURN LEFT INTO M20, PROCEED AND JOIN DOREEN AVENUE IN ROSSLYN AND TURN LEFT INTO R566, TURN RIGHT INTO PAUL KRUGER STREET, TURN LEFT INTO LAVENDER ROAD, PROCEED AND TURN LEFT INTO WONDERBOOM JUNCTION MALL. ALTERNATIVE1: FROM ERASMUS TAXI RANK TURN LEFT INTO M20, PROCEED AND JOIN DOREEN AVENUE, TURN LEFT INTO R566, TURN LEFT INTO LAVENDER ROAD, PROCEED AND TURN RIGHT INTO WONDERBOOM JUNCTION MALL. RETURN ROUTE: FROM WONDERBOOM JUNCTION TURN RIGHT INTO LAVENDER ROAD, TURN RIGHT INTO PAUL KRUGER STREET, PROCEED STRAIGHT AND TURN LEFT INTO R566, TURN RIGHT INTO DOREEN AVENUE, PROCEED STRAIGHT AND TURN LEFT INTO R566, TURN RIGHT INTO DOREEN AVENUE, PROCEED STRAIGHT AND TURN LEFT INTO R566, TURN RIGHT INTO DOREEN AVENUE, PROCEED STRAIGHT AND TURN LEFT INTO R566, TURN RIGHT INTO DOREEN

PAUL KRUGER STREET, PROCEED STRAIGHT AND TURN LEFT INTO R566, TURN RIGHT INTO DOREEN AVENUE, PROCEED STRAIGHT AND TURN LEFT INTO M20 AND LEFT INTO ERASMUS TAXI RANK / FROM WONDERBOOM JUNCTION TURN RIGHT INTO LAVENDER ROAD AND LEFT INTO R566, TURN LEFT INTO DOREEN AVENUE, PROCEED STRAIGHT AND TURN LEFT INTO M20 AND LEFT INTO ERASMUS TAXI RANK

- 7.1.1.6. ERASMUS MAIN TAXI RANK (Origin), PRETORIA NORTH SHOPPING CENTRE MAIN TAXI RANK (Destination) -GPTSH(EATA)1108(1001QJ1001Q700168188)FROM ERASMUS TAXI RANK TURN LEFT INTO M20, TURN RIGHT INTO DOREEN AVENUE, TURN RIGHT INTO DAN DE WET NEL ROAD, PROCEED AND JOIN ORCHARDS STREET, TURN RIGHT INTO MISPEL AVENUE, PROCEED AND JOIN RAILWAY AVENUE THROUGH EXTENTION 21,22,23,42,43,46,47 AND 48 INTO LONGMORE STREET, TURN LEFT INTO HULTON STREET, TURN RIGHT INTO DOREEN ROAD, TURN LEFT INTO FIRST AVENUERIGHT INTO HEINRICK AVENUE, LEFT INTO R513, PROCEED TO RACHEL DE BEER THROUGH TO KAREN PARK, THERESA PARK TO FLORAUNA INTO PRETORIA NORTH, TURN LEFT INTO KOOS DE LA REY STREET AND LEFT INTO GERRIT MARITZ STREET, PROCEED INTO DAN DE WET NEL ROAD AND RIGHT INTO DOREEN AVENUE, PROCEED INTO M20 AND TURN LEFT INTO ERASMUS TAXI RANK
- 7.1.1.7. ERASMUS MAIN TAXI RANK (Origin), STEVE BIKO HOSPITAL TAXI RANK (Destination) -GPTSH(EATA)1107(1001QJ10024B00168191)FROM ERASMUS TAXI RANK TURN LEFT INTO M20, PROCEED AND TURN LEFT INTO M17, PROCEED STRAIGHT AND TURN LEFT INTO GA-RANKUWA ROAD, PROCEED STRAIGHT AND TURN RIGHT INTO R566, PROCEED AND TURN LEFT INTO M17, TURN LEFT VAN DER HOFF STREET, TURN RIGHT INTO DF MALAN DRIVE, TURN LEFT INTO BOOM STREET, TURN LEFT INTO DR. SAVAGE DRIVE, TURN LEFT INTO VOORTREKKER ROAD, PROCEED INTO STEVE BIKO ACADEMIC HOSPITAL, RETURN BACK THE SAME ROUTE.

ALTERNATIVE1: FROM ERASMUS TAXI RANK TURN LEFT INTO M20, PROCEED AND TURN LEFT INTO R556, TURN RIGHT INTO PAUL KRUGER STREET, TURN LEFT INTO LOUIS TRICHARDT STREET, TURN RIGHT INTO VOORTREKKER STREET AND PROCEED STRAIGHT AND TURN RIGHT INTO STEVE BIKO ACADEMIC HOSPITAL. RETURN ROUTE: FROM STEVE BIKO LOAD, TURN LEFT INTO VOORTREKKER STREET, TURN LEFT INTO LOUIS TRICHARDT STREET, TURN RIGHT INTO PAUL KRUGER, TURN RIGHT INTO R566, TURN RIGHT INTO DOREEN AVENUE AND LEFT INTO M20, LEFT INTO ERASMUS TAXI RANK

7.1.1.8. ERASMUS MAIN TAXI RANK (Origin), Central City(ok) (Central City(ok)) (Destination) -GPTSH(EATA)1106(1001QJ1000N000168192)FROM ERASMUS TAXI RANK TURN LEFT INTO M20, PROCEED AND TURN LEFT INTO M17, PROCEED STRAIGHT AND TURN LEFT INTO CENTRAL CITY TAXI RANK, ALTERNATIVELY PROCEED FROM M20 TO MANGOPE HIGH-WAY, PROCEED STRAIGHT AND TURN RIGHT AT IPELENG TRAFFIC DEPARTMENT, TURN RIGHT INTO M17, TURN RIGHT INTO CENTRAL CITY TAXI RANK, RETURN BACK THE SAME ROUTE.

7.1.1.9. ERASMUS MAIN TAXI RANK (Origin), ROSSLYN MAIN TAXI RANK (Destination) -

GPTSHEATA1103(10011Q1001Q600052226)FROM ERASMUS TAXI RANK, LOAD, TURN RIGHT INTO M20, PROCEED AND CROSS M17, PROCEED AND TURN RIGHT INTO KITSHOF STREET, TURN LEFT INTO PIET RAUTEMBACH STREET, TURN LEFT INTO R566, TURN RIGHT INTO HAARDE MULLER STREET, TURN RIGHT INTO WILLIAM HOY STREET, TURN LEFT INTO HENDRIEK VAN DER BIJL STREET, TURN LEFT INTO HENDRIEK VAN ECK STREET, TURN RIGHT INTO HAARDE MULLER STREET, MAKE A U-TURN AT ROSSLYN STATION, BACK ONTO HAARDE MULLER STREET, TURN LEFT INTO HENDRIEK VAN ECK STREET, PROCEED STRAIGHT AND TURN RIGHT INTO ERNEST OPPENHEIMER STREET, TURN RIGHT INTO R566, PROCEED AND TURN LEFT INTO M20, TURN RIGHT INTO FRED OTTO STREET, MAKE A U-TURN AT AKASIA STATION AND REJOIN FRED OTTO STREET, TURN LEFT INTO DEVAAL STREET, PROCEED UNTIL YOU ENTER ROSSLYN TAXI RANK. DROP OFF AND LOAD

PICK UP AND DROP OFF ALONG THE ROUTE

RETURN ROUTE:

FROM ROSSLYN TAXI RANK, LOAD, TURN LEFT INTO PIET PRETORIUS STREET, PROCEED AND TURN LEFT INTO M20, PROCEED AND CROSS M17, PROCEED AND TURN LEFT INTO ERUSMUS MAIN TAXI RANK. PICK UP AND DROP OFF PICK UP AND DROP OFF ALONG THE ROUTE

1) AOGPGP0127648 2) DIPHOLO ISHMAEL MOSALA 2 5806195931089

- 6) ERASMUS AKASIA TAXI ASSOCIATION TBC, TBC, TBC, 0000
- 3) 255 BLOCK K, SOSHANGUVE, TSHWANE, 0152 ERASMUS AKASIA TAXI ASSOCIATION
 5) 1 x 15 (Seating)
- BC, Gazette Number: GPGTSHW912 (18 Jul 2019)

- 7.1.) Proposed List of Routes
- 7.1.1.) Minibus taxi-type service
- 7.1.1.1. ERASMUS MAIN TAXI RANK (Origin), PRETORIA BLOED STREET MAIN TAXI RANK (Destination) -GPTSH(EATA)1104(1001QJ10010L00168185)

FROM ERASMUS MAIN TAXI RANK, LOAD, TURN RIGHT INTO M20, PROCEED AND CROSS M17 INTERSECTION, TURN RIGHT INTO AYANDA SCHOOL ROAD, PROCEED INTO EXTENTIONS 8, 9 AND 10, PROCEED AND TURN RIGHT INTO M20, TURN LEFT INTO R566, TURN LEFT INTO R80, PROCEED AND TURN LEFT INTO R55, TURN LEFT INTO WILLEM STREET, TURN LEFT INTO CLEREMONT STREET, TURN LEFT INTO MOOT STREET, TURN RIGHT INTO DF MALAN ROAD, TURN LEFT INTO BOOM STREET, TURN RIGHT INTO SCHUBBAT STREET TURN LEFT INTO VERMOELEN STREET, TURN LEFT INTO DU TOIT STREET, TURN LEFT INTO BLOED STREET, PROCEED AND TURN RIGHT INTO PRETORIA BLOED STREET MAIN TAXI RANK. DROP OFF AND LOAD

PASSENGERS WILL BE PICKED UP AND DROPPED OFF ALONG THIS ROUTE EXCEPT ON R80 AND R55 ROADS.

RETURN ROUTE:

FROM PRETORIA BLOED STREET MAIN TAXI RANK, LOAD, TURN RIGHT INTO BLOED STREET, TURN RIGHT INTO PAUL KRUGER STREET, TURN LEFT INTO R566, TURN RIGHT INTO M20, TURN LEFT INTO AYANDA SCHOOL ROAD, TURN LEFT INTO M20, PROCEED AND TURN LEFT INTO ERASMUS MAIN TAXI RANK.

PASSENGERS WILL BE PICKED UP AND DROPPED OFF ALONG THIS ROUTE EXCEPT ON R80 AND R55 ROADS.

ALTERNATIVE RETURN ROUTE:A1

FROM PRETORIA BLOED STREET MAIN TAXI RANK, LOAD, TURN RIGHT INTO BLOED STREET, PROCEED AND TURN RIGHT INTO DF MALAN, TURN LEFT INTO R80, TURN LEFT INTO HEBRON ROAD, PROCEED AND TURN LEFT INTO ERASMUS MAIN TAXI RANK. DROP OFF AND LOAD.

PASSENGERS WILL BE PICKED UP AND DROPPED OFF ALONG THIS ROUTE EXCEPT ON R80 AND R55 ROADS.

7.1.1.2. ROSSLYN MAIN TAXI RANK (Origin), ERASMUS MAIN TAXI RANK (Destination) -

GPTSHEATA1101(1001Q610011000052225)FROM ROSSLYN TAXI RANK, LOÁD TURN LEFT INTO PIET PRETORIUS STREET, PROCEED AND TURN LEFT INTO M20, PROCEED AND CROSS M17, PROCEED AND TURN LEFT INTO ERUSMUS TAXI RANK. DROP OFF AND LOAD PICK UP AND DROP OFF ALONG THE ROUTE.

RETURN ROUTE:

FROM ERASMUS TAXI RANK, LOAD, TIRN RIGHT INTO M20, PROCEED AND CROSS M17, PROCEED AND TURN RIGHT INTO KITSHOF STREET, TURN LEFT INTO PIET RAUTEMBACH STREET, TURN LEFT INTO R566, TURN RIGHT INTO HAARDE MULLER STREET, TURN RIGHT INTO WILLIAM HOY STREET, TURN LEFT INTO HENDRIEK VAN DER BIJL STREET, TURN LEFT INTO HENDRIEK VAN ECK STREET, TURN RIGHT INTO HAARDE MULLER 132

⁴⁾ not available New OL

STREET, MAKE A U-TURN AT ROSSLYN STATION, BACK ONTO HAARDE MULLER STREET, TURN LEFT INTO HENDRIEK VAN ECK STREET, PROCEED STRAIGHT AND TURN RIGHT INTO ERNEST OPPENHEIMER STREET, TURN RIGHT INTO R566, PROCEED AND TURN LEFT INTO M20, TURN RIGHT INTO FRED OTTO STREET, MAKE A U-TURN AT AKASIA STATION AND REJOIN FRED OTTO STREET, TURN LEFT INTO DEVAAL STREET, PROCEED UNTIL YOU ENTER ROSSLYN TAXI RANK. DROP OFF AND LOAD PICK UP AND DROP OFF ALONG THE ROUTE

7.1.1.3. ERASMUS MAIN TAXI RANK (Origin), ROSSLYN MAIN TAXI RANK (Destination) -

GPTSHEATA1103(10011Q1001Q600052226)FROM ERASMUS TAXÌ RANK, LOAD, TURN RIGHT INTO M20, PROCEED AND CROSS M17, PROCEED AND TURN RIGHT INTO KITSHOF STREET, TURN LEFT INTO PIET RAUTEMBACH STREET, TURN LEFT INTO R566, TURN RIGHT INTO HAARDE MULLER STREET, TURN RIGHT INTO WILLIAM HOY STREET, TURN LEFT INTO HENDRIEK VAN DER BIJL STREET, TURN LEFT INTO HENDRIEK VAN ECK STREET, TURN RIGHT INTO HAARDE MULLER STREET, MAKE A U-TURN AT ROSSLYN STATION, BACK ONTO HAARDE MULLER STREET, TURN LEFT INTO HENDRIEK VAN ECK STREET, PROCEED STRAIGHT AND TURN RIGHT INTO ERNEST OPPENHEIMER STREET, TURN RIGHT INTO R566, PROCEED AND TURN LEFT INTO M20, TURN RIGHT INTO FRED OTTO STREET, MAKE A U-TURN AT AKASIA STATION AND REJOIN FRED OTTO STREET, TURN LEFT INTO DEVAAL STREET, PROCEED UNTIL YOU ENTER ROSSLYN TAXI RANK. DROP OFF AND LOAD

PICK UP AND DROP OFF ALONG THE ROUTE

RETURN ROUTE: FROM ROSSLYN TAXI RANK, LOAD, TURN LEFT INTO PIET PRETORIUS STREET, PROCEED AND TURN LEFT INTO M20, PROCEED AND CROSS M17, PROCEED AND TURN LEFT INTO ERUSMUS MAIN TAXI RANK. PICK UP AND DROP OFF PICK UP AND DROP OFF ALONG THE ROUTE

- 7.1.1.4. ERASMUS MAIN TAXI RANK (Origin), Central City(ok) (Central City(ok)) (Destination) -GPTSH(EATA)1106(1001QJ1000N000168192)FROM ERASMUS TAXI RANK TURN LEFT INTO M20, PROCEED AND TURN LEFT INTO M17, PROCEED STRAIGHT AND TURN LEFT INTO CENTRAL CITY TAXI RANK, ALTERNATIVELY PROCEED FROM M20 TO MANGOPE HIGH-WAY, PROCEED STRAIGHT AND TURN RIGHT AT IPELENG TRAFFIC DEPARTMENT, TURN RIGHT INTO M17, TURN RIGHT INTO CENTRAL CITY TAXI RANK, RETURN BACK THE SAME ROUTE.
- 7.1.1.5. ERASMUS MAIN TAXI RANK (Origin), PRETORIA MARABASTAD STATION MAIN TAXI RANK (Destination) -GPTSH(EATA)1102(1001QJ1001QC00168184)FROM ERASMUS MAIN TAXI RANK, LOAD, TURN RIGHT INTO M20, TURN LEFT INTO SEKOKO ROAD, PROCEED AND TURN LEFT INTO M17, TURN LEFT INTO BLOCK TT, PROCEED THROUGH EXTENTIONS 2,3 & 4, TURN LEFT INTO M20, PROCEED STRAIGHT AND CROSS R566 INTERSECTION, PROCEED AND INTO DOREEN AVENUE, TURN LEFT INTO DAN DE WET NEL ROAD, TURN LEFT INTO GERT MARITZ STREET, PROCEED AND TURN RIGHT KOOS DE LA REY STREET, TURN LEFT INTO RACHEL DE BEER STREET, TURN RIGHT INTO PAUL KRUGER STREET, PROCEED AND TURN RIGHT INTO DF MALAN ROAD, TURN LEFT INOT BOOM STREET, TURN LEFT INTO POTGITER STREET, PROCEED AND ENTER PRETORIA MARABASTAD MAIN TAXI RANK.DROP OFF AND LOAD. PASSENGERS TO BE LOADED AND OFFLOADED ALONG THE ROUTE.

RETURN ROUTE:

FROM PRETORIA MARABASTAD MAIN TAXI RANK, LOAD, TURN LEFT INTO BOOM STREET, TURN LEFT INTO PAUL KRUGER STREET, PROCEED AND TURN LEFT INTO RACHEL DE BEER STREET, TURN LEFT INTO BRITS ROAD, TURN RIGHT INTO DOREEN AVENUE, PROCEED STRAIGHT INTO M20, PROCEED AND CROSS M35, PROCEED INTO EXTENTIONS 2 AND 4, PROCEED INTO BLOCK TT, TURN LEFT INTO M17, TURN RIGHT INTO M20, PROCEED AND TURN LEFT INTO ERASMUS MAIN TAXI RANK. DROP OFF AND LOAD PASSENGERS WILL BE PICKED UP ALONG THE ROUTE:

ALTERNATIVE A1

FROM ERASMUS MAIN TAXI RANK, LOAD, TURN RIGHT INTO M20, PROCEED TO ROSSLYN, TURN LEFT INTO R566, TURN RIGHT INTO PAUL KRUGER STREET, TURN LEFT INTO VERMOELEN STREET, TURN LEFT INTO BETRIX STREET, TURN LEFT INTO SOUTPANSBERG STREET, TURN LEFT INTO DOCTOR SAVAGE STREET, TURN RIGHT INTO BLOED STREET, PROCEED AND TURN RIGHT INTO POTGITER, PROCEED AND ENTER INTO PRETORIA MARABASTAD MAIN TAXI RANK. DROP OFF AND LOAD PASSENGERS WILL BE PICKED UP AND DROPPED OFF ALONG THE ROUTE.

RETURN ROUTE:

7.1.1.6. ERASMUS MAIN TAXI RANK (Origin), PRETORIA NORTH SHOPPING CENTRE MAIN TAXI RANK (Destination) -GPTSH(EATA)1108(1001QJ1001Q700168188)FROM ERASMUS TAXI RANK TURN LEFT INTO M20, TURN RIGHT INTO DOREEN AVENUE, TURN RIGHT INTO DAN DE WET NEL ROAD, PROCEED AND JOIN ORCHARDS STREET, TURN RIGHT INTO MISPEL AVENUE, PROCEED AND JOIN RAILWAY AVENUE THROUGH EXTENTION 123 21,22,23,42,43,46,47 AND 48 INTO LONGMORE STREET, TURN LEFT INTO HULTON STREET, TURN RIGHT INTO DOREEN ROAD, TURN LEFT INTO FIRST AVENUERIGHT INTO HEINRICK AVENUE, LEFT INTO R513, PROCEED TO RACHEL DE BEER THROUGH TO KAREN PARK, THERESA PARK TO FLORAUNA INTO PRETORIA NORTH, TURN LEFT INTO KOOS DE LA REY STREET AND LEFT INTO GERRIT MARITZ STREET, PROCEED INTO DAN DE WET NEL ROAD AND RIGHT INTO DOREEN AVENUE, PROCEED INTO M20 AND TURN LEFT INTO ERASMUS TAXI RANK

7.1.1.7. ERASMUS MAIN TAXI RANK (Origin), WONDERBOOM STATION MAIN TAXI RANK (Destination) -GPTSH(EATA)1109(1001QJ1001U300168187)FROM ERASMUS TAXI RANK TURN LEFT INTO M20, PROCEED AND JOIN DOREEN AVENUE IN ROSSLYN AND TURN LEFT INTO R566, TURN RIGHT INTO PAUL KRUGER STREET, TURN LEFT INTO LAVENDER ROAD, PROCEED AND TURN LEFT INTO WONDERBOOM JUNCTION MALL. ALTERNATIVE1: FROM ERASMUS TAXI RANK TURN LEFT INTO M20, PROCEED AND JOIN DOREEN AVENUE, TURN LEFT INTO R566, TURN LEFT INTO LAVENDER ROAD, PROCEED AND TURN RIGHT INTO WONDERBOOM JUNCTION MALL.

RETURN ROUTE: FROM WONDERBOOM JUNCTION TURN RIGHT INTO LAVENDER ROAD, TURN RIGHT INTO PAUL KRUGER STREET, PROCEED STRAIGHT AND TURN LEFT INTO R566, TURN RIGHT INTO DOREEN AVENUE, PROCEED STRAIGHT AND TURN LEFT INTO M20 AND LEFT INTO ERASMUS TAXI RANK / FROM WONDERBOOM JUNCTION TURN RIGHT INTO LAVENDER ROAD AND LEFT INTO R566, TURN LEFT INTO DOREEN AVENUE, PROCEED STRAIGHT AND TURN LEFT INTO M20 AND LEFT INTO R566, TURN LEFT INTO DOREEN AVENUE, PROCEED STRAIGHT AND TURN LEFT INTO M20 AND LEFT INTO R566, TURN LEFT INTO DOREEN AVENUE, PROCEED STRAIGHT AND TURN LEFT INTO M20 AND LEFT INTO R566, TURN LEFT INTO DOREEN AVENUE, PROCEED STRAIGHT AND TURN LEFT INTO M20 AND LEFT INTO R566, TURN LEFT INTO DOREEN AVENUE, PROCEED STRAIGHT AND TURN LEFT INTO M20 AND LEFT INTO R566, TURN LEFT INTO DOREEN AVENUE, PROCEED STRAIGHT AND TURN LEFT INTO M20 AND LEFT INTO R566, TURN LEFT INTO DOREEN AVENUE, PROCEED STRAIGHT AND TURN LEFT INTO M20 AND LEFT INTO R566, TURN LEFT INTO DOREEN AVENUE, PROCEED STRAIGHT AND TURN LEFT INTO M20 AND LEFT INTO R566, TURN LEFT INTO DOREEN AVENUE, PROCEED STRAIGHT AND TURN LEFT INTO M20 AND LEFT INTO R566, TURN LEFT INTO DOREEN AVENUE, PROCEED STRAIGHT AND TURN LEFT INTO M20 AND LEFT INTO R566, TURN LEFT INTO DOREEN AVENUE, PROCEED STRAIGHT AND TURN LEFT INTO M20 AND LEFT INTO R566, TURN LEFT INTO M20 AND LEFT INTO R566, TURN R500 TAXI R500

7.1.1.8. ERASMUS MAIN TAXI RANK (Origin), STEVE BIKO HOSPITAL TAXI RANK (Destination) -GPTSH(EATA)1107(1001QJ10024B00168191)FROM ERASMUS TAXI RANK TURN LEFT INTO M20, PROCEED AND TURN LEFT INTO M17, PROCEED STRAIGHT AND TURN LEFT INTO GA-RANKUWA ROAD, PROCEED STRAIGHT AND TURN RIGHT INTO R566, PROCEED AND TURN LEFT INTO M17, TURN LEFT VAN DER HOFF STREET, TURN RIGHT INTO DF MALAN DRIVE, TURN LEFT INTO BOOM STREET, TURN LEFT INTO DR. SAVAGE DRIVE, TURN LEFT INTO VOORTREKKER ROAD, PROCEED INTO STEVE BIKO ACADEMIC HOSPITAL, RETURN BACK THE SAME ROUTE.

ALTERNATIVE1: FROM ERASMUS TAXI RANK TURN LEFT INTO M20, PROCEED AND TURN LEFT INTO R556, TURN RIGHT INTO PAUL KRUGER STREET, TURN LEFT INTO LOUIS TRICHARDT STREET, TURN RIGHT INTO VOORTREKKER STREET AND PROCEED STRAIGHT AND TURN RIGHT INTO STEVE BIKO ACADEMIC HOSPITAL. RETURN ROUTE: FROM STEVE BIKO LOAD, TURN LEFT INTO VOORTREKKER STREET, TURN LEFT INTO LOUIS TRICHARDT STREET, TURN RIGHT INTO PAUL KRUGER, TURN RIGHT INTO R566, TURN RIGHT INTO DOREEN AVENUE AND LEFT INTO M20, LEFT INTO ERASMUS TAXI RANK

7.1.1.9. ERASMUS MAIN TAXI RANK (Origin), Brits Taxi Rank (Destination) -GPTSH(EATA)1105(1001QJ6000Z810169663)FROM ERASMUS TAXI RANK TURN LEFT INTO M20, PROCEED AND TURN RIGHT INTO M17, TURN RIGHT INTO R566, PROCEED AND TURN LEFT INTO BEHRENS AVENUE, PROCEED STRAIGHT AND TURN LEFT INTO BEHRENS TAXI RANK BRITS

ALTERNATIVE RETURN ROUTE:A1

FROM ERASMUS TAXI RANK TURN LEFT INTO M20, PROCEED STRAIGHT TO MANGOPE, HEBRON, KGABALATSANE, RABOKALA, OSKRAAL, CENTREVILLE TO LETLHABILE, TURN LEFT INTO LETLHABILE NEW ROAD, TURN RIGHT INTO R566, RIGHT INTO R511 AND LEFT INTO PIENAAR STREET, TURN LEFT INTO BEHRENS AVENUE TO BEHRENS TAXI RANK, RETURN BACK THE SAME ROUTE.

1) AOGPGP0127651 2) SR JIYANE 5806030269083	3) 6199 MONHLA CRESCENT, MAMELODI, TSHWANE,
4	0122 ELARDUS PARK TAXI ASSOCIATION
4) not available New OL6)	5) 1 x 15 (Seating) Gazette Number: GPGTSHW912 (18 Jul 2019)

- 7.1.) Proposed List of Routes
- 7.1.1.) Minibus taxi-type service
- 7.1.1.1. DR SAVAGE MAIN TAXI RANK. (Origin), Delmas NU (Delmas Rural) (Destination) -
- GPTSH(EPTA)1005(1001U48205RV10166817) DR SAVAGE MAIN TAXI RANK to MBALENHLE TAXI RANK (DELMAS) FROM DR. SAVAGE TAXI RANK TO PRINSLOO, STRAIGHT TO OR. TAMBO HIGH WAY, TURN LEFT TO HANSTRYDOM, TURN RIGHT INTO DELMAS ROAD OFFLOAD AND LOAD, PROCEED TO BAPSTONTEIN OFFLOAD AND LOAD, PROCEED STRAIGHT TO DELMAS OFFLOADD AND LOAD, PROCEED TO MBALENHLE AND RETURN BACK THE SAME ROUTE.
- 7.1.1.2. DR SAVAGE MAIN TAXI RANK. (Origin), ELARDUS PARK 7 ELEVEN SHOPPING CENTER INFORMAL TAXI RANK. (Destination) - GPTSH(EPTA)1001(1001U41001U500054799)FROM DOCTOR SAVAGE MAIN TAXI RANK, LOAD, TURN RIGHT INTO PRINSLOO STREET, PROCEED AND TURN LEFT INTO JACOB MAREE STREET, OFFLOAD AND LOAD, PROCEED INTO RISSIK STREET, OFFLOAD AND LOAD , PROCEED TO WALKER STREET, OFFLOAD AND LOAD , TURN RIGHT INTO QUEEN WELLEMINAH STREET, PROCEED STRAGHT AND TURN RIGHT INTO TITUS STREET, OFFLOAD AND LOAD, PROCEED AND TURN LEFT INTO GEORGE STORER STREET , OFFLOAD AND LOAD, PROCEED AND TURN RIGHT INTO QUEEN WILLEMINAH, OFFLOAD AND LOAD , PROCEED AND

TURN LEFT RIGEL AVENUE, OFFLOAD AND LOAD, PROCEED AND TURN RIGHT INTO ERIDANUS STREET, OFFLOAD AND LOAD, PROCEED AND TURN RIGHT INTO SKILPAD STREET, OFFLOAD AND LOAD, PROCEED AND TURN LEFT INTO ELEPHANT STREET, PROCEED AND TURN RIGHT INTO ORION STREET, PROCEED AND TURN RIGHT INTO MUSKETJAAT, OFFLOAD AND LOAD, PROCEED AND TURN RIGHT INTO CLIFF AVENUE, OFFLOAD AND LOAD, PROCEED AND TURN RIGHT INTO MUSKETJAAT, OFFLOAD AND LOAD, PROCEED AND TURN LEFT INTO CLIFF AVENUE, OFFLOAD AND LOAD, PROCEED AND TURN RIGHT INTO HANS STRYDOM DRIVE, OFFLOAD AND LOAD, PROCEED AND TURN RIGHT INTO BOEING STREET, OFFLOAD AND LOAD, PROCEED AND TURN LEFT INTO ALLEFT INTO ALLEND ALE STREET, OFFLOAD AND LOAD, PROCEED AND TURN LEFT INTO ALOAD, PROCEED AND TURN LEFT INTO PIERING STREET, OFFLOAD AND LOAD, PROCEED AND TURN LEFT INTO PIERING STREET, OFFLOAD AND LOAD, PROCEED AND TURN LEFT INTO PIERING STREET, OFFLOAD AND LOAD, PROCEED AND TURN RIGHT INTO 7 ELVEN SHOPPING CENTRE INFORMAL TAXI RANK IN ELARDUS PARK, OFFLOAD AND LOAD.

RETURN TO DR SAVAGE USING THE SAME ROUTE.

7.1.1.3. DR SAVAGE MAIN TAXI RANK. (Origin), ELARDUS PARK 7 ELEVEN SHOPPING CENTER INFORMAL TAXI RANK. (Destination) - GPTSH(EPTA)1001.A1(1001U41001U500054800)FROM DOCTOR SAVAGE MAIN TAXI RANK, LOAD, TURN RIGHT INTO PRINSLOO STREET, TURN LEFT INTO DOCTOR MANDELA DRIVE, TURN LEFT INTO R21, PROCEED AND TURN LEFT INTO HANS STRYDOM DRIVE, OFFLOAD AND LOAD, PROCEED STRAIGHT WITH HANS STRYDOM AND TURN LEFT INTO ELARDUS PARK INFORMAL TAXI RANK, OFFLOAD AND LOAD.

RETURN USING SAME ROUTE

7.1.1.4. DR SAVAGE MAIN TAXI RANK. (Origin), ERUSMASKLOOF BARNARD STREET INFORMAL TAXI RANK. (Destination) - GPTSH(EPTA)1002(1001U41001U600054801)FROM DR SAVAGE TAXI RANK, TURN RIGHT INTO PRINSLOO STREET, TURN LEFT INTO JACOB MARE, OFFLOAD AND LOAD, PROCEED INTO RISSIK STREET,PROCEED INTO WALKER STREET, OFFLOAD AND LOAD,PROCEED AND TURN RIGHT INTO QUEEN WELLEMINA ,PROCEED AND TURN RIGHT INTO TOTIUS STREET, OFFLOAD AND LOAD, PROCEED AND TURN LEFT INTO GEORGE STORRAR, OFFLOAD AND LOAD, PROCEED AND TURN RIGHT INTO QUEEN WILLEMIAH, OFFLOAD AND LOAD, PROCEED AND TURN LEFT INTO TURN RIGHT INTO NOSOB STREET, PROCEED AND TURN RIGHT INTO QUEEN WILLEMIAH, OFFLOAD AND LOAD, PROCEED AND TURN LEFT INTO RIGEL AVENUE NORTH, OFFLOAD AND LOAD PROCEEDE AND TURN RIGHT INTO NOSOB STREET, PROCEED AND TURN RIGHT INTO LOUIS STREET OFF LOAD AND LOAD, PROCEED INTO REUBEN STEYN, PROCEED AND TURN RIGHT INTO PEDI STREET, OFFLOAD AND LOAD, PROCEED AND TURN RIGHT INTO KLIPBANK STREET, OFFLOAD AND LOAD, PROCEED AND TURN LEFT INTO BARNARD STREET, OFFLOAD AND LOAD.

RETURN ROUTE ERUSMASKLOOF TO DR SAVAGE. RETURN USING THE SAME ROUTE

7.1.1.5. DR SAVAGE MAIN TAXI RANK. (Origin), PIERRE VAN REYNEVELD INFORMAL TAXI RANK (Destination) -GPTSH(EPTA)1003(1001U41001U700054802)FROM DR SAVAGE TAXI RANK,LOAD, TURN RIGHT INTO PRINSLOO STREET, PROCEED AND TURN LEFT INTO JACOB MAREE STREET, OFFLOAD AND LOAD, PROCEED AND JOIN RISSIK STREET, OFFLOAD AND LOAD, PROCEED TO WALKER STREET, OFFLOAD AND LOAD, PROCEED AND TURN RIGHT INTO QUEEN WILLEMINAH STREET, OFFLOAD AND LOAD, PROCEED AND TURN RIGHT INTO TITUS STREET, OFFLOAD AND LOAD, PROCEED AND TURN LEFT INTO GEORGE STORER ROAD, OFFLOAD AND LOAD, PROCEED AND TURN RIGHT INTO QUEEN WILLEMINAH, OFFLOAD AND LOAD, PROCEED AND TURN LEFT INTO RIGEL STREET, OFFLOAD AND LOAD AND LOAD, PROCEED AND TURN LEFT INTO RIGEL STREET, OFFLOAD AND LOAD, PROCEED AND TURN RIGHT INTO ERIDANUS, OFFLOAD AND LOAD, PROCEED AND TURN RIGHT INTO SKILPAD STREET, OFFLOAD AND LOAD, PROCEED TO CLIFF STREET, OFFLOAD AND LOAD, PROCEED AND TURN TO THE RIGHT INTO KIERRIE KLAPPER STREET, OFFLOAD AND LOAD, PROCEED INTO PIERIE VAN RYNEVELD ROAD, OFFLOAD AND LOAD, PROCEED TURN RIGHT INTO HERTZOG STREET, OFFLOAD AND LOAD, PROCEED AND TURN LEFT INTO DANIE PIENAAR STREET, OFFLOAD AND LOAD, PROCEED AND TURN LEFT INTO DANIE PIENAAR STREET, OFFLOAD AND LOAD, PROCEED AND TURN LEFT INTO DANIE PIENAAR STREET, OFFLOAD AND LOAD, PROCEED AND TURN LEFT INTO DANIE PIENAAR STREET, OFFLOAD AND LOAD, PROCEED AND TURN LEFT INTO DANIE PIENAAR STREET, OFFLOAD AND LOAD, PROCEED AND TURN LEFT INTO DANIE PIENAAR STREET, OFFLOAD AND LOAD, PROCEED AND TURN LEFT INTO PIERRE VAN RYNEVELD TEMPORARY TAXI RANK, OFFLOAD AND LOAD.

RETURN BACK TO DR SAVAGE TAXI RANK USING THE SAME ROUTE

7.1.1.6. DR SAVAGE MAIN TAXI RANK. (Origin), PIERRE VAN REYNEVELD INFORMAL TAXI RANK (Destination) -GPTSH(EPTA)1003.A1(1001U41001U700054803)ALTERNATIVE ROUTE A1: FROM DR SAVAGE TAXI RANK ,LOAD, TURN RIGHT INTO PRINSLOO, PROCEED AND TURN LEFT INTO JACOB MAREE STREET , OFFLOAD AND LOAD , PROCEED AND JOIN RISSIK STREET , OFFLOAD AND LOAD , PROCEED TO WALKER STREET , OFFLOAD AND LOAD , PROCEED AND TURN RIGHT INTO QUEEN WILLEMINAH STREET, OFFLOAD AND LOAD , PROCEED AND TURN RIGHT INTO TITUS STREET , OFFLOAD AND LOAD , PROCEED AND TURN LEFT INTO GEORGE STORER ROAD , OFFLOAD AND LOAD , PROCEED AND TURN RIGHT INTO QUEEN WILLEMINAH STREET , OFFLOAD AND LOAD , PROCEED AND TURN LEFT INTO RIGEL STREET , OFFLOAD AND LOAD , PROCEEDAND TURN RIGHT INTO ERIDANUS STREET, OFFLOAD AND LOAD , PROCEED AND TURN RIGHT INTO SKILPAD STREET , OFFLOAD AND LOAD , PROCEED AND TURN LEFT INTO RIGHT INTO SKILPAD STREET , OFFLOAD AND LOAD , PROCEED AND TURN LEFT INTO RIGEL

ELEPHANT STREET, OFFLOAD AND LOAD, PROCEED AND TURN RIGHT INTO ORION STREET, OFFLOAD AND LOAD, PROCEED ANDRIGHT INTO MUSKEJAAT STREET, OFFLOAD AND LOAD, PROCEED AND TURN LEFT INTO CLIFF ROAD, OFFLOAD AND LOAD, PROCEED AND TURN RIGHT KIERRIE KLAPPER STREET, OFFLOAD AND LOAD, PROCEED INTO PIERRE VAN RYNEVELD ROAD TEMPORARY TAXI RANK, OFFLOAD AND LOAD.

RETURN BACK TO DR SAVAGE USING THE SAME ROUTE

7.1.1.7. DR SAVAGE MAIN TAXI RANK. (Origin), WATERKLOOF HEIGHTS CLUB STREET INFORMAL TAXI RANK (Destination) - GPTSH(EPTA)1004(1001U41001U800054804)FROM DR SAVAGE TAXI RANK LOAD, TURN RIGHT INTO PRINSLOO STREET, PROCEED TO JACOB MAREE, OFFLOAD AND LOAD, PROCEED AND JOIN RISSIK STREET, OFFLOAD AND LOAD, PROCEED INTO WALKER STREET, OFFLOAD AND LOAD, PROCEED AND TURN RIGHT INTO QUEEN WILLEMINAH STREET, OFFLOAD AND LOAD, PROCEED AND TURN RIGHT INTO TITUS STREET, OFFLOAD AND LOAD, PROCEED AND TURN LEFT INTO GEORGE STORER STREET, OFFLOAD AND LOAD, PROCEED AND TURN RIGHT INTO QUEEN WILLEMINAH STREET, OFFLOAD AND LOAD, PROCEED AND TURN LEFT INTO RIGEL STREET, OFFLOAD AND LOAD, PROCEED AND TURN LEFT INTO RIGHT INTO RIGHT INTO RIGHT INTO TAURUS STREET, OFFLOAD AND LOAD, PROCEED AND TURN RIGHT INTO RIGEL STREET, OFFLOAD AND LOAD, PROCEED AND TURN LEFT INTO REIDINUS STREET, OFFLOAD AND LOAD, PROCEED INTO TAURUS STREET, OFFLOAD AND LOAD, PROCEED AND TURN RIGHT INTO FORBES STREET, OFFLOAD AND LOAD, PROCEED INTO CLUB STREET INFORMAL TAXI RANK, OFFLOAD AND LOAD.

RETURN ROUTE FROM CLUB STREET INFORMAL RANK TO DR SAVAGE TAXI RANK

RETURN USING THE SAME ROUTE

1) AOGPGP0127651 2) SR JIYANE 5806030269083	3) 6199 MONHLA CRESCENT, MAMELODI, TSHWANE,
6	0122 ELARDUS PARK TAXI ASSOCIATION
4) not available New OL6)	5) 1 x 15 (Seating) Gazette Number: GPGTSHW912 (18 Jul 2019)

7.1.) Proposed List of Routes

7.1.1.) Minibus taxi-type service

- 7.1.1.1. DR SAVAGE MAIN TAXI RANK. (Origin), Delmas NU (Delmas Rural) (Destination) -GPTSH(EPTA)1005(1001U48205RV10166817) DR SAVAGE MAIN TAXI RANK to MBALENHLE TAXI RANK (DELMAS) FROM DR. SAVAGE TAXI RANK TO PRINSLOO, STRAIGHT TO OR. TAMBO HIGH WAY, TURN LEFT TO HANSTRYDOM, TURN RIGHT INTO DELMAS ROAD OFFLOAD AND LOAD, PROCEED TO BAPSTONTEIN OFFLOAD AND LOAD, PROCEED STRAIGHT TO DELMAS OFFLOADD AND LOAD, PROCEED TO MBALENHLE AND RETURN BACK THE SAME ROUTE.
- 7.1.1.2. DR SAVAGE MAIN TAXI RANK. (Origin), WATERKLOOF HEIGHTS CLUB STREET INFORMAL TAXI RANK (Destination) GPTSH(EPTA)1004(1001U41001U800054804)FROM DR SAVAGE TAXI RANK LOAD, TURN RIGHT INTO PRINSLOO STREET, PROCEED TO JACOB MAREE, OFFLOAD AND LOAD, PROCEED AND JOIN RISSIK STREET, OFFLOAD AND LOAD, PROCEED INTO WALKER STREET, OFFLOAD AND LOAD, PROCEED AND TURN RIGHT INTO QUEEN WILLEMINAH STREET, OFFLOAD AND LOAD, PROCEED AND TURN RIGHT INTO TITUS STREET, OFFLOAD AND LOAD, PROCEED AND TURN RIGHT INTO AND LOAD, PROCEED AND TURN RIGHT INTO QUEEN WILLEMINAH STREET, OFFLOAD AND LOAD, PROCEED AND TURN RIGHT INTO AND LOAD, PROCEED AND TURN LEFT INTO GEORGE STORER STREET, OFFLOAD AND LOAD, PROCEED AND TURN LEFT INTO RIGEL STREET, OFFLOAD AND LOAD, PROCEED AND TURN LEFT INTO RIGEL STREET, OFFLOAD AND LOAD, PROCEED AND TURN LEFT INTO RIGEL STREET, OFFLOAD AND LOAD, PROCEED AND TURN RIGHT INTO FORBES STREET, OFFLOAD AND LOAD, PROCEED INTO TAURUS STREET, OFFLOAD AND LOAD, PROCEED AND TURN RIGHT INTO FORBES STREET, OFFLOAD AND LOAD, PROCEED INTO TAURUS STREET, OFFLOAD AND LOAD, PROCEED AND TURN RIGHT INTO FORBES STREET, OFFLOAD AND LOAD, PROCEED INTO CLUB STREET INFORMAL TAXI RANK, OFFLOAD AND LOAD.

RETURN ROUTE FROM CLUB STREET INFORMAL RANK TO DR SAVAGE TAXI RANK

RETURN USING THE SAME ROUTE

7.1.1.3. DR SAVAGE MAIN TAXI RANK. (Origin), PIERRE VAN REYNEVELD INFORMAL TAXI RANK (Destination) -GPTSH(EPTA)1003(1001U41001U700054802)FROM DR SAVAGE TAXI RANK,LOAD, TURN RIGHT INTO PRINSLOO STREET, PROCEED AND TURN LEFT INTO JACOB MAREE STREET, OFFLOAD AND LOAD, PROCEED AND JOIN RISSIK STREET, OFFLOAD AND LOAD, PROCEED TO WALKER STREET, OFFLOAD AND LOAD, PROCEED AND TURN RIGHT INTO QUEEN WILLEMINAH STREET, OFFLOAD AND LOAD, PROCEED AND TURN RIGHT INTO TITUS STREET, OFFLOAD AND LOAD, PROCEED AND TURN LEFT INTO GEORGE STORER ROAD, OFFLOAD AND LOAD, PROCEED AND TURN RIGHT INTO QUEEN WILLEMINAH, OFFLOAD AND LOAD, PROCEED AND TURN LEFT INTO RIGEL STREET, OFFLOAD AND LOAD, PROCEED AND TURN RIGHT INTO ERIDANUS, OFFLOAD AND LOAD, PROCEED AND TURN RIGHT INTO SKILPAD STREET, OFFLOAD AND LOAD, PROCEED TO CLIFF STREET, OFFLOAD AND LOAD, PROCEED AND TURN TO THE RIGHT INTO KLAPPER STREET, OFFLOAD AND LOAD, PROCEED INTO PIERIE VAN RYNEVELD ROAD, OFFLOAD AND LOAD, PROCEED TURN RIGHT INTO HERTZOG STREET, OFFLOAD AND LOAD, PROCEED AND TURN LEFT INTO DANIE PIENAAR STREET, OFFLOAD AND LOAD, PROCEED AND TURN LEFT INTO PIERRE VAN

RYNEVELD TEMPORARY TAXI RANK , OFFLOAD AND LOAD .

RETURN BACK TO DR SAVAGE TAXI RANK USING THE SAME ROUTE

7.1.1.4. DR SAVAGE MAIN TAXI RANK. (Origin), PIERRE VAN REYNEVELD INFORMAL TAXI RANK (Destination) -GPTSH(EPTA)1003.A1(1001U41001U700054803)ALTERNATIVE ROUTE A1: FROM DR SAVAGE TAXI RANK ,LOAD, TURN RIGHT INTO PRINSLOO, PROCEED AND TURN LEFT INTO JACOB MAREE STREET , OFFLOAD AND LOAD , PROCEED AND JOIN RISSIK STREET , OFFLOAD AND LOAD , PROCEED TO WALKER STREET , OFFLOAD AND LOAD , PROCEED AND TURN RIGHT INTO QUEEN WILLEMINAH STREET, OFFLOAD AND LOAD , PROCEED AND TURN RIGHT INTO QUEEN WILLEMINAH STREET, OFFLOAD AND LOAD , PROCEED AND TURN RIGHT INTO TITUS STREET , OFFLOAD AND LOAD , PROCEED AND TURN LEFT INTO GEORGE STORER ROAD , OFFLOAD AND LOAD , PROCEED AND TURN RIGHT INTO QUEEN WILLEMINAH STREET , OFFLOAD AND LOAD , PROCEED AND TURN LEFT INTO RIGEL STREET , OFFLOAD AND LOAD , PROCEEDAND TURN RIGHT INTO ERIDANUS STREET, OFFLOAD AND LOAD , PROCEED AND TURN RIGHT INTO SKILPAD STREET , OFFLOAD AND LOAD , PROCEED AND TURN LEFT INTO ELEPHANT STREET , OFFLOAD AND LOAD , PROCEED AND TURN RIGHT INTO ORION STREET , OFFLOAD AND LOAD , PROCEED AND TURN RIGHT INTO MUSKEJAAT STREET , OFFLOAD AND LOAD , PROCEED AND TURN LEFT INTO CLIFF ROAD , OFFLOAD AND LOAD , PROCEED AND TURN RIGHT KIERRIE KLAPPER STREET , OFFLOAD AND LOAD , PROCEED INTO PIERRE VAN RYNEVELD ROAD TEMPORARY TAXI RANK , OFFLOAD AND LOAD .

RETURN BACK TO DR SAVAGE USING THE SAME ROUTE

7.1.1.5. DR SAVAGE MAIN TAXI RANK. (Origin), ELARDUS PARK 7 ELEVEN SHOPPING CENTER INFORMAL TAXI RANK. (Destination) - GPTSH(EPTA)1001.A1(1001U41001U500054800)FROM DOCTOR SAVAGE MAIN TAXI RANK, LOAD, TURN RIGHT INTO PRINSLOO STREET, TURN LEFT INTO DOCTOR MANDELA DRIVE, TURN LEFT INTO R21, PROCEED AND TURN LEFT INTO HANS STRYDOM DRIVE, OFFLOAD AND LOAD, PROCEED STRAIGHT WITH HANS STRYDOM AND TURN LEFT INTO ELARDUS PARK INFORMAL TAXI RANK, OFFLOAD AND LOAD.

RETURN USING SAME ROUTE

7.1.1.6. DR SAVAGE MAIN TAXI RANK. (Origin), ERUSMASKLOOF BARNARD STREET INFORMAL TAXI RANK. (Destination) - GPTSH(EPTA)1002(1001U41001U600054801)FROM DR SAVAGE TAXI RANK, TURN RIGHT INTO PRINSLOO STREET, TURN LEFT INTO JACOB MARE, OFFLOAD AND LOAD, PROCEED INTO RISSIK STREET, PROCEED INTO WALKER STREET, OFFLOAD AND LOAD, PROCEED AND TURN RIGHT INTO QUEEN WELLEMINA ,PROCEED AND TURN RIGHT INTO TOTIUS STREET, OFFLOAD AND LOAD, PROCEED AND TURN LEFT INTO GEORGE STORRAR, OFFLOAD AND LOAD, PROCEED AND TURN RIGHT INTO QUEEN WILLEMIAH, OFFLOAD AND LOAD, PROCEED AND TURN LEFT INTO RIGEL AVENUE NORTH, OFFLOAD AND LOAD PROCEED AND TURN RIGHT INTO NOSOB STREET, PROCEED AND TURN RIGHT INTO LOUIS STREET OFF LOAD AND LOAD, PROCEED INTO REUBEN STEYN, PROCEED AND TURN RIGHT INTO PEDI STREET, OFFLOAD AND LOAD, PROCEED AND TURN RIGHT INTO KLIPBANK STREET, OFFLOAD AND LOAD, PROCEED AND TURN LEFT INTO BARNARD STREET, OFFLOAD AND LOAD.

RETURN ROUTE ERUSMASKLOOF TO DR SAVAGE. RETURN USING THE SAME ROUTE

7.1.1.7. DR SAVAGE MAIN TAXI RANK. (Origin), ELARDUS PARK 7 ELEVEN SHOPPING CENTER INFORMAL TAXI RANK. (Destination) - GPTSH(EPTA)1001(1001U41001U500054799)FROM DOCTOR SAVAGE MAIN TAXI RANK, LOAD, TURN RIGHT INTO PRINSLOO STREET, PROCEED AND TURN LEFT INTO JACOB MAREE STREET, OFFLOAD AND LOAD, PROCEED INTO RISSIK STREET, OFFLOAD AND LOAD , PROCEED TO WALKER STREET, OFFLOAD AND LOAD , TURN RIGHT INTO QUEEN WELLEMINAH STREET, PROCEED STRAGHT AND TURN RIGHT INTO TITUS STREET, OFFLOAD AND LOAD, PROCEED AND TURN LEFT INTO GEORGE STORER STREET, OFFLOAD AND LOAD, PROCEED AND TURN RIGHT INTO QUEEN WILLEMINAH, OFFLOAD AND LOAD , PROCEED AND TURN LEFT RIGEL AVENUE, OFFLOAD AND LOAD , PROCEED AND TURN RIGHT INTO ERIDANUS STREET OFFLOAD AND LOAD , PROCEED AND TURN RIGHT INTO SKILPAD STREET, OFFLOAD AND LOAD , PROCEED AND TURN LEFT INTO ELEPHANT STREET , PROCEED AND TURN RIGHT INTO ORION STREET , PROCEED AND TURN RIGHT INTO MUSKETJAAT, OFFLOAD AND LOAD , PROCEED AND TURN LEFT INTO CLIFF AVENUE OFFLOAD AND LOAD . PROCEED AND TURN RIGHT KOEDOESNEK STREET . OFFLOAD AND LOAD . PROCEED AND TURN LEFT INTO HANS STRYDOM DRIVE , OFFLOAD AND LOAD , PROCEED AND TURN RIGHT INTO BOEING STREET, OFFLOAD AND LOAD, PROCEED AND TURN LEFT INTO ALLEN DALE STREET, OFFLOAD AND LOAD , PROCEED AND TURN LEFT INTO ALOETE STREET, OFFLOAD AND LOAD , PROCEED AND TURN LEFT VISCOT STREET, OFFLOAD AND LOAD, PROCEED AND TURN LEFT INTO PIERING STREET, OFFLOAD AND LOAD , PROCEED INTO DEVILLEBOSMAREE STREET , DROP OFF AND LOAD , PROCEED AND TURN RIGHT INTO 7 ELVEN SHOPPING CENTRE INFORMAL TAXI RANK IN ELARDUS PARK, OFFLOAD AND LOAD

RETURN TO DR SAVAGE USING THE SAME ROUTE.

5) 1 x 21 (Seating)

3) 7345 BLOCK U, MAMELODI WEST, PRETORIA, 0122

BLOEDFONTEIN TAXI ASSOCIATION

Gazette Number: GPGTSHW912 (18 Jul 2019)

1) AOGPGP0127651 2) MS MAHLANGU 5309090784083

1

4) not available New OL

6)

7.1.) Proposed List of Routes

- 7.1.1.) Minibus taxi-type service
- 7.1.1.1. BELLE OMBRE MAIN TAXI RANK (Origin), Makometsane/Rhenosterkop (Dr J S Moroka Rural) (Destination) -GPTSH(BTA)0502(1001R98201MG10128311)FROM BELLE OMBRE MAIN TAXI RANK, LOAD, TURN LEFT INTO SOUTPAN ROAD, PROCEED AND ENTER THE TRAFFIC CIRCLE, TURN LEFT INTO EASTTLANE ROAD, PROCEED AND TURN LEFT INTO BAVIANSPOORT ROAD, PROCEED INTO MOLOTO ROAD, PROCEED TO MHLANGA, TURN LEFT INTO R115 BATALION ROAD, PROCEED AND PASS KLIPFONTEIN, DROP OFF AND LOAD, PROCEED TO KAMERPOORT, OFFLOAD AND LOAD, PROCEED TO DIGWALE PROCEED AND PASS DIBANGENI, PROCEED TO MAKOMETSANE DROP OFF AND LOAD, PROCEED TO BLOEDFONTEIN MAIN TAXI RANK. OFFLOAD AND LOAD.

RETURN ON THE SAME ROUTE.

7.1.1.2. DENNEBOOM STATION MAIN TAXI RANK (Origin), Makometsane/Rhenosterkop (Dr J S Moroka Rural) (Destination) -GPTSH(BTA)0501(1001MY8201MG10128310)FROM DENNEBOOM MAIN TAXI RANK, LOAD, TURN RIGHT INTO TSAMAYA ROAD, PROCEED INTO BABIANSPOORT ROAD, PASS CULLINAN ROAD, PROCEED AND ENTER R573, PROCEED INTO WAGENDRIFT, TURN RIGHT AT THE T-JUNCTIOIN, PROCEED AND TURN RIGHT INTO MOLOTO ROAD, PROCEED TO KWAMHLANGA, TURN LEFT INTO R115 BATALION ROAD, PROCEED AND PASS KLIPFONTEIN, DROP OFF AND LOAD, PROCEED TO KAMERPOORT, OFFLOAD AND LOAD, PROCEED TO DIGWALE PROCEED AND PASS DIBANGENI, PROCEED TO MAKOMETSANE DROP OFF AND LOAD, PROCEED TO BLOEDFONTEIN TAXI RANK, OFFLOAD AND LOAD.

RETURN ON THE SAME ROUTE.

1) AOGPGP0127652 2) MAPULE STEPHINA MALATSI 1 7309060605084	3) PH3-739 BLOCK 6, MAMELODI EAST, TSHWANE, 0122 MAMELODI AMALGAMATED TAXI ASSOCIATION
4) LGPGP01136290 Transfer of OL6)	5) 1 x 15 (Seating) Gazette Number: GPGTSHW912 (18 Jul 2019)

7.1.) Proposed List of Routes

7.1.1.) Minibus taxi-type service

7.1.1.1. DENNEBOOM/MAMELODI EAST TAXI RANK (Origin), TEMBISA OAKMOOR TAXI RANK (Destination) -GPTSHMATA1932(1001MY1001MK10052126)FROM DENNEBOOM/MAMELODI EAST TAXI RANK LOAD, PROCEED AND JOIN MASAKHANE ROAD, PROCEED AND JOIN WATLOO ROAD, PROCEED AND JOIN WATER MEYER ROAD, TURN RIGHT INTO N4 WEST, PROCEED AND TURN LEFT INTO N1 SOUTH, PROCEED TURN LEFT INTO JAN SMUTS OFF RAMP (R21) PROCEED AND TURN LEFT INTO OLIFANTSFONTEIN OFF RAMP, TURN RIGHT OLD KEMPTON PARK ROAD DROP OFF, PROCEED STRAIGHT AND TURN LEFT INTO OLD KEMPTON PARK DROP OFF ROAD, TURN RIGHT INTO TEMBISA SOUTH ROAD DROP OFF, PROCEED AND TURN LEFT INTO BRIAN MAZIBUKO STREET DROP OFF, PROCEED STRAIGHT INTO TEMBISA OAKMOOR TAXI RANK DROP OFF AND LOAD.

RETURN BACK THE SAME ROUTE.

7.1.1.2. DENNEBOOM/MAMELODI EAST TAXI RANK (Origin), TEMBISA OAKMOOR TAXI RANK (Destination) -GPTSHMATA1932A1(1001MY1001MK10052127)FROM DENNEBOOM/MAMELODI EAST TAXI RANK LOAD, PROCEED AND JOIN MASAKHANE ROAD, PROCEED AND JOIN WATLOO ROAD, PROCEED AND JOIN WATER MEYER ROAD, TURN RIGHT INTO N4 WEST, PROCEED AND TURN LEFT INTO N1 SOUTH, PROCEED TURN LEFT INTO BOTHA AVENUE, DROP OFF AT IRENE STATION, PROCEED AND JOIN IRENE ROAD, PROCEED STRAIGHT UNTIL AT OLIFANTS FONTEIN ROAD DROP OFF, PROCEED AND PASS TEMBISA HOSPITAL DROP OFF, PROCEED AND JOIN BRIAN MAZIBUKO STREET, PROCEED STRAIGHT INTO TEMBISA OAKMOOR TAXI RANK DROP OFF AND LOAD.

RETURN BACK THE SAME ROUTE.

7.1.1.3. DENNEBOOM/MAMELODI EAST TAXI RANK (Origin), ONBEKEND/WELBEKEND TEMPORARY ALLOCATED TAXI RANK (Destination) - GPTSHMATA1924(1001MY1205UD00052118)FROM DENNEBOOM/MAMELODI EAST TAXI RANK LOAD, PROCEED AND JOIN MASAKHANE ROAD, PROCEED AND JOIN SIMON VER MOOTEN ROAD DROP OFF AND LOAD, PROCEED AND TURN LEFT INTO LYWOOD ROAD DROP OFF AND LOAD, PROCEED AND TURN RIGHT INTO HANS STRYDOM ROAD DROP OFF AND LOAD, PROCEED AND TURN LEFT INTO GARSFONTEIN ROAD DROP OFF AND LOAD, PROCEED AND PASS PRETORIA EAST HOSPITAL DROP OFF AND LOAD, PASS WOODLANDS BOULEVARD, MOOIKLOOF, RIETFONTIEN, GROOTFONTEIN, TIERPOORT, PROCEED AND TURN LEFT INTO R25 TO BRONKHORSPRUIT, PROCEED AND TURN LEFT INTO M6(LYNWOOD ROAD) DROP OFF AND LOAD.

RETURN BACK THE SAME ROUTE, DROP OFF AND LOAD.

7.1.1.4. DENNEBOOM/MAMELODI EAST TAXI RANK (Origin), BROOKLYN TAXI RANK (Destination) -

GPTSHMATA1925(1001MY1000L300052119)FROM DENNEBOOM/MAMELODI EAST TAXI RANK LOAD, PROCEED AND JOIN MASAKHANE ROAD, PROCEED AND JOIN SIMON VER MOOTEN ROAD DROP OFF AND LOAD, PROCEED AND TURN RIGHT INTO N4, TO PRETORIA, PROCEED AND TURN LEFT INTO GORDON ROAD DROP OFF AND LOAD, PROCEED AND JOIN DUNCAN ROAD DROP OFF AND LOAD, PROCEED UPTO BROOKLYN SHOPPING CENTRE TAXI RANK DROP OFF AND LOAD.

RETURN ROUTE:

FROM BROOKLYN SHOPPING CENTRE TAXI RANK LOAD, PROCEED INTO DUNCAN STREET, PROCEED AND TURN RIGHT INTO LYNWOOD ROAD DROP OFF AND LOAD, PROCEED AND TURN LEFT INTO LYNBURN ROAD DROP OFF AND LOAD, PROCEED TURN RIGHT INTO WATER MEYER STREET DROP OFF AND LOAD, PROCEED AND JOIN WATLOO ROAD, TURN LEFT INTO ZASM ROAD, PROCEED STRAIGHT INTO DENNEBOOM/MAMELODI EAST TAXI RANK.

7.1.1.5. DENNEBOOM/MAMELODI EAST TAXI RANK (Origin), CENTURION TAXI RANK (Destination) -GPTSHMATA1926(1001MY1001KT00052120)FROM DENNEBOOM/MAMELODI EAST MAIN TAXI RANK, LOAD, PROCEED INTO MASAKHANE ROAD, PROCEED INTO WATLOO ROAD, PROCEED INTO WATERMEYER ROAD, PROCEED AND TURN RIGHT INTO N4 WEST, PROCEED ANDD TURN LEFT INTO N1 SOUTH, PROCEED AND OFFRAMP LEFT INTO JOHN VOSTER DRIVE, PROCEED AND TURN RIGHT INTO LENCHEN AVENUE, TURN LEFT INTO SOUTH STREET, TURN LEFT INTO CENTURION MAIN TAXI RANK, OFFLOAD AND LOAD.

RETURN TRIP.

FROM CENTURION MAIN TAXI RANK, LOAD, TURN RIGHT INTO SOUTH STREET, PROCEED AND TURN RIGHT INTO HEUEEL STREET, PROCEED AND TURN LEFT INTO JOHN VOSTER DRIVE, PROCEED AND TURN LEFT INTO N1 NORTH, PROCEED AND TURN LEFT INTO N4 EAST, PROCEED AND TURN LEFT INTO WATERMEYER ROAD, PROCEED AINTO WATLOO ROAD, TURN LEFT INTO ZASM STREET, PROCEED AND TURN RIGHT INTO MASAKHANE ROAD, PROCEED AND ENTER DENNEBOOM STATION MAIN TAXI RANK, OFFLOAD AND LOAD,

7.1.1.6. DENNEBOOM/MAMELODI EAST TAXI RANK (Origin), MIDRAND/ALEXANDRA/SANDTON CITY (Destination) -GPTSHMATA1927(1001MY1001KO10052121)FROM DENNEBOOM/MAMELODI EAST MAIN TAXI RANK, LOAD, PROCEED INTO MASAKHANE ROAD, PROCEED INTO WATLOO ROAD, PROCEED STRAIGHT INTO WATERMEYER ROAD, PROCEED AND TURN RIGHT INTO N4 WEST, PROCEED AND TURN LEFT N1 SOUTH, PROCEED AND PASS CENTURION, PROCEED TURN LEFT INTO OLD JOHANNESBURG ROAD, PROCEED AND TURN RIGHT INTO BRAKFONTEIN ROAD, PROCEED AND TURN LEFT INTO OLD JOHANNESBURG ROAD. PROCEED AND TURN RIGHT INTO R562 WEST, TURN LEFT INTO NOORDWYK LEYER ROAD, PLROCEED AND TURN LEFT INTO VODACOM BOULEVARD, OFFLOAD ONLY, TURN BACK INTO BOULEVARD ROAD, PROCEED AND TURN LEFT INTO NOORDWYK LEYER ROAD, PROCEED AND TURN LEFT INTO NEW ROAD AVENUE PROCEED AND TURN RIGHT INTO OLD PRETORIA MAIN ROAD, PROCEED AND TURN LEFT INTO SUID STREET, PROCEED INTO MIDRAND TAXI RANK, OFFLOAD ONLY, TURN RIGHT INTO SUID STREET, TURN LEFT INTO OLD PRETORIA MAIN ROAD, PROCEED AND TURN RIGHT INTO ALLENDALE ROAD, TURN LEFT MI SOUTH PROCEED AND OFFRAMP LEFT INTO WOODMEAD ROAD, PROCEED AND TURN LEFT INTO WOODMEAD DRIVE, PROCEED AND TURN RIGHT INTO PRETORIA MAIN ROAD, PROCEED AND TURN LEFT INTO WATT AVENUE, PROCEED AND TURN LEFT INTO THIRD AVENUE, PROCEED INTO ALEXANDER MAIN TAXI RANK, OFFLOAD ONLY, PROCEED AND TURN RIGHT INTO THIRD AVENUE, PROCEED AND TURN LEFT INTO OLD PRETORIA MAIN ROAD, PROCEED AND TURN RIGHT INTO M85 (ARTRIGHT DRIVE), PROCEED AND TURN LEFT INTO KATHERINE AVENUE, TURN RIGHT SANDTON CITY MAIN TAXI RANK, OFFLOAD AND LOAD.

RETURN BACK USING SAME ROUTE.

7.1.1.7. DENNEBOOM/MAMELODI EAST TAXI RANK (Origin), HAMMANSKRAAL/KOPANONG MAIN TAXI RANK (Destination) - GPTSHMATA1928(1001MY1001N100052122)FROM DENNEBOOM STATION MAIN TAXI RANK, LOAD, TURN LEFT INTO TSAMAYA ROAD, PROCEED STRAIGHT INTO STORMVOEL STREET, PROCEED AND TURN RIGHT INTO N1 NORTH, PROCEED TURN LEFT AT WALLMANSTHAL OFF RAMP, TURN RIGHT INTO R101 NORTH, PROCEED AND CROSS DOUGLAS ROAD, PROCEED AND TURN LEFT INTO HAMMANSKRAAL/KOPANONG MAIN TAXI RANK.

FROM HAMMANSKRAAL KOPANONG MAIN TAXI RANK, LOAD, TURN RIGHT INTO HERMAN STREET, TURN RIGHT INTO R101, TURN LEFT TOWARDS WALLMANSTHAL ROAD, PROCEED AND TURN RIGHT INTO N1 SOUTH, PROCEED AND TURN LEFT INTO STORMVOEL/MAMELODI OFF RAMP, PROCEED AND TURN LEFT STORMVOEL ROAD, PROCEED AND TURN RIGHT INTO MASAKHANE ROAD, TURN RIGHT INTO ZASM STREET, PROCEE INTO DENNEBOOM MAIN TAXI RANK. OFFLOAD AND LOAD

7.1.1.8. DENNEBOOM STATION MAIN TAXI RANK (Origin), EKANGALA TEMPORARY ALLOCATED TAXI RANK (Destination) - GPTSHMATA1929(1001MY1201D410052123)FROM DENNEBOOM STATION LOAD, TURN RIGHT INTO TSAMAYA ROAD, PROCEED AND TURN LEFT INTO BAVIAAN ROAD,PROCEED AND RIGHT INTO CULLINAN ROAD, PROCEED AND PASS CULLINAN SHOPPING CENTRE, PROCEED AND TURN LEFT INTO BRONKORSPRUIT ROAD, PROCEED AND TURN RIGHT INTO EKANGALA TAXI RANK, OFFLOAD AND LOAD.

RETURN SAME ROUTE

7.1.1.9. DENNEBOOM/MAMELODI EAST TAXI RANK (Origin), WONDERBOOM STATION/WONDERPARK/ROSSLYN (Destination) - GPTSHMATA1931(1001MY1000N800052124)FROM DENNEBOOM/MAMELODI EAST TAXI RANK LOAD, INTO TSAMAYA ROAD PROCEED AND JOIN STORMVOEL PROCEED TURN RIGHT INTO N1 TO PIETERSBURG PROCEED TURN LEFT INTO ZAMBESI DRIVE PROCEED PASS KOLONADE, SINOVILLE PROCEED AND TURN RIGHT INTO LAVENDER ROAD, TURN LEFT INTO ONDERSTEPOORT ROAD TURN LEFT INTO M1 TO PRETORIA PROCEED UPTO WONDERBOOM STATION DROP OFF AND LOAD, TURN RIGHT INTO RACHEL DE BEER STREET PROCEED PASS THERESA PARK DROP OFF, PROCEED ON RACHEL DE BEER, PROCEED AND JOIN BRITS ROAD, CROSS OVER (R80) MABOPANE HIGHWAY TURN RIGHT INTO HEINRICH AVENUE TURN RIGHT INTO WONDERPARK SHOPPING CENTRE DROP OFF AND LOAD, FROM WONDERPARK SHOPPING CENTRE TURN LEFT INTO HEINRICH AVENUE TURN LEFT INTO BRITS ROAD PROCEED AND TURN LEFT INTO R80 MABOPANE HIGHWAY PROCEED UNTIL AT ROSSLYN OFF RAMP TURN LEFT INTO BRITS ROAD PROCEED AND JOIN ROSSLYN ROAD INTO ROSSLYN SHOPPING CENTRE DROP OFF AND LOAD,

RETURN BACK SAME ROUTE TO WONDERBOOM STATION, TURN RIGHT INTO ONDERSTEPOORT ROAD PROCEED AND TURN RIGHT INTO LAVENDER ROAD PROCEED AND TURN LEFT INTO ZAMBESI ROAD PROCEED, PASS SINOVILLE, PASS KOLONADE PROCEED AND TURN RIGHT INTO N1 SOUTH PROCEED AND TURN LEFT INTO STORNVOEL / MAMELODI OFF RAMP PROCEED AND TURN LEFT STORMVOEL ROAD TURN RIGHT INTO MASAKHANE ROAD TURN RIGHT INTO ZASM STREET, TURN RIGHT INTO DENNEBOOM STATION DROP OFF.

7.1.1.1 DENNEBOOM/MAMELODI EAST TAXI RANK (Origin), WONDERBOOM STATION/WONDERPARK/ROSSLYN (Destination) - GPTSHMATA1931A1(1001MY1000N900052125)FROM DENNEBOOM/MAMELODI EAST TAXI RANK LOAD, INTO TSAMAYA ROAD PROCEED AND JOIN STORMVOEL PROCEED TURN RIGHT INTO N1 TO PIETERSBURG PROCEED TURN LEFT INTO ZAMBESI DRIVE PROCEED PASS KOLONADE, SINOVILLE PROCEED AND TURN RIGHT INTO LAVENDER ROAD, TURN LEFT INTO ONDERSTEPOORT, PROCEED AND PASS AKASIA, PROCEED AND JOIN BRITS ROAD PROCEED AND JOIN ROSSELYN ROAD, PROCEED STRAIGHT INTO ROSSLYN TAXI RANK DROP OFF AND LOAD.

RETURN BACK THE SAME ROUTE. DROP OFF AND LOAD.

7.1.1.1 DENNEBOOM/MAMELODI EAST TAXI RANK (Origin), MARABASTAD VIA GEZINA/SOUTPAN/CHAMBELIN (Destination) - GPTSHMATA1903A2(1001MY1001IF00052045)FROM DENNEBOOM TAXI RANK, TURN RIGHT INTO TSAMAYA ROAD, PROCEED TO STORMVOEL ROAD,PROCEED TO MICHAEL BRINK, TURN LEFT INTO CHAMBERLIAN ROAD, PROCEED TURN RIGHT INTO SOUTPAN ROAD,PROCEED TO BLOED STREET, OFFLOAD ONLY, TURN RIGHT INTO JERUSALEM STREET, PROCEED AND ENTER JERUSALEM TAXI RANK, OFFLOAD AND LOAD ALL THE WAY.

RETURN ROUTE:

FROM JERUSALEM TAXI RANK, LOAD, TURN RIGHT INTO BOOM STREET, PROCEED TO DR SALVAGE, PROCEED TO SOUTPAN ROAD, PROCEED AND TURN LEFT INTO SOUTPAN, PROCEED TO STORMVOEL, PROCEED TO MASAKHANE ROAD, PROCEED AND TURN RIGHT INTO ZASM STREET, TURN RIGHT INTO MASAKHANE STREET, PROCEED AND ENTER DENNEBOOM TAXI RANK, OFFLOAD AND LOAD ALL THE WAY

7.1.1.1 DENNEBOOM/MAMELODI EAST TAXI RANK (Origin), MARABASTAD VIA GEZINA/SOUTPAN/CHAMBELIN

(Destination) - GPTSHMATA1903A3(1001MY1001IF00052051)FROM MAMELODI EAST TAXI RANK, LOAD, TURN LEFT INTO TSAMAYA ROAD, TURN RIGHT INTO CROSS ROAD, PROCEED INTO LEDWABA STREET, PROCEED INTO SIBANDA STREET, TURN RIGHT INTO TSAMAYA ROAD, PASS DENNEBOOM TAXI RANK, PROCEED TO STORMVEOL ROAD, PROCEED TO MICHAEL BRINK STREET, TURN LEFT INTO D.F. MALAN, TURN RIGHT INTO H.F VERWOED DRIVE, PROCEED AND TURN RIGHT INTO DR SALVAGE ROAD, PROCEED TURN LEFT INTO BLOED STREET, PROCEED TURN RIGHT INTO JERUSALEM STREET, PROCEED AND ENTER JERUSALEM TAXI RANK, OFFLOAD AND LOAD ALL THE WAY.

RETURN ROUTE:

FROM JERUSALEM TAXI RANK, LOAD, PROCEED TO BOOM STREET, PROCEED AND TURN LEFT INTO DR SALVAGE STREET, PROCEED AND TURN LEFT INTO VOORTREKKER ROAD, PROCEED TURN RIGHT INTO FREDERIKA STREET, PROCEED AND TURN RIGHT INTO FRATES STREET, PROCEED AND TURN LEFT INTO MICHAEL BRINK, PROCEED TO STORMVOEL ROAD, PROCEED AND TURN RIGHT INTO MASAKHANE ROAD, PROCEED INTO TSAMAYA ROAD, TURN LEFT INTO SIBANDA STREET, TURN RIGHT INTO LEDWABA STREET, PROCEED INTO CROSS ROAD, PROCEED AND TURN LEFT INTO TSAMAYA ROAD, PROCEED AND ENTER MAMELODI EAST TAXI RANK, OFFLOAD AND ALL THE WAY.

7.1.1.1 DENNEBOOM STATION MAIN TAXI RANK (Origin), PRETORIA BLOED STREET MAIN TAXI RANK (Destination) -GPTSHMATA1901(1001MY1001OL00052037)FROM DENNEBOOM/MAMELODI EAST TAXI RANK, LOAD, TURN LEFT INTO TSAMAYA ROAD,PROCEED TO WATLOO ROAD, TURN RIGHT INTO OLD PRETORIA ROAD, PROCEED INTO CHURCH STREET, PROCEED AND TURN LEFT INTO PRINSLOO STREET,TURN RIGHT INTO PRETORIUS STREET, TURN RIGHT INTO VANDER WALT STREET, PROCEED AND TURN RIGHT INTO BLOED STREET TAXI RANK, OFFLOAD AND LOAD. OFFLOAD AND LOAD ALL THE WAY.

RETURN ROUTE:

FROM BLOED STREET MAIN TAXI RANK, LOAD, TURN RIGHT INTO PRINSLOO STREET, PROCEED AND TURN LEFT INTO VERMELEUN STREET, PROCEED INTO CHURCH STREET, PROCEED TO OLD PRETORIA ROAD, PROCEED AND TURN LEFT INTO WATLOO ROAD, TURN INTO ZASM STREET, TURN INTO MASAKHANE ROAD, PROCEED AND ENTER DENNEBOOM/ MAMELODI EAST TAXI RANK, OFFLOAD AND LOAD ALL THE WAY.

7.1.1.1 DENNEBOOM\MAMELODI MAIN TAXI RANK (Origin), PRETORIA CBD (Destination) -GPTSHMATA1901A1(1001MY1001OL00052038)ALTERNATIVE 1. FROM DENNEBOOM STATION MAIN TAXI RANK, PROCEED AND JOIN PRETORIUS STREET, COLBAYN, PROCEED AND TURN LEFT INTO HEMILTON ROAD, TURN RIGHT IN EASLYN STREET, PROCEED TO SUNNYSIDE, JOIN SKINNER STREET, TURN RIGHT VAN DER WALT STRET, PROCEED INTO BLOED STREET, PROCEED TO BLOED STREET MAIN TAXI RANK, OFFLOAD ONLY,

RETURN ROUTE:

FROM BLOED STREET MAIN TAXI RANK, TURN RIGHT INTO BOOM STREET, TURN RIGHT INTO PRINSLOO STREET, LOAD, PROCEED AND TURN LEFT INTO SCHOEMAN STREET, PROCEED STRAIGHT INTO N4 EAST, TURN LEFT INTO WATERMEYER STREET, PROCEED STRAIGHT INTO WATLOO ROAD, PROCEED AND TURN LEFT INTO ZASM STREET, PROCEED AND TURN RIGHT INTO MASAKHANE STREET, PROCEED AND ENTER DENNEBOOM STATION MAIN TAXI RANK. OFFLOAD AND LOAD.

7.1.1.1 DENNEBOOM STATION MAIN TAXI RANK (Origin), BOSMAN STATION TAXI RANK (Destination) -GPTSHMATA1902(1001MY1001K100052041)FROM DENNEBOOM STATION MAIN TAXI RANK, LOAD, PROCEED STRAIGHT INTO MASAKHANE ROAD, PROCEED STRAIGHT INTO WATLOO ROAD, PROCEED STRAIGHT INTO WATERMEYER ROAD, PROCEED AND TURN RIGHT INTO N4 WEST, PROCEED STRAIGHT INTO PRETORIUS STREET, PROCEED AND TURN LEFT INTO GORDON ROAD, LOAD AND OFFLOAD, PROCEED AND TURN RIGHT INTO DUNCAN STREET, OFFLOAD ONLY, PROCEED AND TURN RIGHT INTO LYNWOOD ROAD, LOAD AND OFFLOAD, PROCEED AND TURN RIGHT INTO PARK STREET, OFFLOAD, PROCEED AND PASS LOFTUS STADIUM, PROCEED AND TURN LEFT INTO ANDRIES STREET OFFLOAD PROCEED AND TURN RIGHT INTO BOSMAN STATION MAIN TAXI RANK, LOAD AND OFFLOAD.

RETURN USING SAME ROUTE:

7.1.1.1 DENNEBOOM/MAMELODI EAST TAXI RANK (Origin), MARABASTAD VIA GEZINA/SOUTPAN/CHAMBELIN (Destination) - GPTSHMATA1903(1001MY1001IF00052042)(A) FROM DENNEBOOM TAXI RANK, LOAD, TURN LEFT INTO TSAMAYA ROAD, PROCEED TO STORMVEOL ROAD, PROCEED TO MICHAEL BRINK STREET, TURN LEFT INTO D.F. MALAN, TURN RIGHT INTO H.F VERWOED DRIVE, PROCEED AND TURN RIGHT INTO DR SALVAGE ROAD, PROCEED TURN LEFT INTO BLOED STREET, PROCEED TURN RIGHT INTO JERUSALEM STREET, PROCEED AND ENTER JERUSALEM TAXI RANK, OFFLOAD AND LOAD ALL THE WAY.

RETURN ROUTE:

FROM JERUSALEM TAXI RANK, LOAD, PROCEED TO BOOM STREET, PROCEED AND TURN LEFT INTO DR SALVAGE STREET, PROCEED AND TURN LEFT INTO VOORTREKKER ROAD, PROCEED TURN RIGHT INTO

FREDERIKA STREET, PROCEED AND STURN RIGHT INTO FRATES STREET, PROCED AND TURN LEFT INTO MICHAEL BRIK, PROCEED TO STORMVOEL ROAD, PROCEED AND TURN RIGHT INTO MASAKHANE ROAD, PROCEED AND TURN RIGHT INTO ZASM STREET, TURN RIGHT INTO MASAKHANE STREET, PROCEED AND ENTER DENNEBOOM TAXI RANK, OFFLOAD AND LOAD ALL THE WAY.

7.1.1.1 DENNEBOOM/MAMELODI EAST TAXI RANK (Origin), MARABASTAD VIA GEZINA/SOUTPAN/CHAMBELIN (Destination) - GPTSHMATA1903A1(1001MY1001IF00052044)FROM DENNEBOOM TAXI RANK, LOAD, TURN LEFT INTO TSAMAYA ROAD, PROCEED TO STORMVOEL, PROCEED AND TURN LEFT INTO SOUTPAN ROAD, PROCEED TO BLOED STREET, OFFLOAD ONLY, TURN RIGHT INTO JERUSALEM STREET, PROCEED AND ENTER JERUSALEM TAXI RANK, OFFLOAD AND LOAD ALL THE WAY.

RETURN ROUTE:

FROM JERUSALEM TAXI RANK, LOAD, TURN RIGHT INTO BOOM STREET, PROCEED TO DR SALVAGE, PROCEED TO SOUTPAN ROAD, PROCEED AND TURN LEFT INTO SOUTPAN, PROCEED INTO MICHAEL BRINK, PROCEED TO STORMVOEL, PROCEED TO MASAKHANE ROAD, PROCEED AND TURN RIGHT INTO ZASM STREET, TURN RIGHT INTO MASAKHANE STREET, PROCEED AND ENTER DENNEBOOM TAXI RANK, OFFLOAD AND LOAD ALL THE WAY.

7.1.1.1 DENNEBOOM/MAMELODI EAST TAXI RANK (Origin), MARABASTAD VIA GEZINA/SOUTPAN/CHAMBELIN (Destination) - GPTSHMATA1903A4(1001MY1001IF00052052)FROM MAMELODI EAST TAXI RANK, LOAD, TURN LEFT INTO TSAMAYA ROAD, TURN RIGHT INTO CROSS ROAD, PROCEED INTO LEDWABA STREET, PROCEED INTO SIBANDA STREET, TURN RIGHT INTO TSAMAYA ROAD, PASS DENNEBOOM TAXI RANK, PROCEED TO STORMVEOL ROAD, TURN LEFT INTO SOUTPAN ROAD, PROCEED TO DR SALVAGE ROAD, PROCEED STRAIGHT INTO BLOED STREET, OFFLOAD AND LOAD, PROCEED AND TURN RIGHT INTO JERUSALEM STREET, PROCEED AND ENTER MARABASTAD MAIN TAXI RANK, OFFLOAD AND LOAD.

RETURN USING SAME ROUTE

7.1.1.1 NELLMAPIUS TAXI RANK (Origin), MARABASTAD\JERUSELEM TAXI RANK (Destination) -GPTSHMATA1904(1000PO1001IF00052069)FROM NELLMAPIUS TOWNSHIP MAIN TAXI RANK, LOAD, PROCEED TO ALWYN STREET, TURN RIGHT INTO OLD PRETORIA STREET,TURN RIGHT INTO HANS STRYDOM, TURN RIGHT INTO N4 WEST,PROCEED TO PRETORIUS STREET, PROCEED AND TURN RIGHT INTO BOSMAN STREET,PROCEED TURN LEFT INTO BLOEDSTREET, PROCEED TURN RIGHT INTO JERUSALEM STREET, PROCEED AND ENTER JERUSALEM TAXI RANK, OFFLOAD AND LOAD.

RETURN ROUTE:

FROM JERUSALEM TAXI RANK, LOAD, PROCEED TO BOOM STREET, PROCEED AND TURN RIGHTY INTO ANDRIES STREET, PROCEED AND TUR NLEFT INTO SCHOEMAN STREET, PROCEED TO N2 EAST, PROCEED, TURN HANS STRYDOM STREET, PROCEED AN D TURN LEFT INTO OLD PRETORIA ROAD, PROCEED AND TURN ALWYN STREET, PROCEED AND ENTER NELLMAPIUS TOWN, OFFLAOD AND LOAD ALL THE WAY.

7.1.1.2 NELLMAPIUS MAIN TAXI RANK (Origin), PRINSLOO TEMPORARY ALLOCATED TAXI RANK (Destination) -GPTSHMATA1905(1000PN1000LT00052070)FROM NELLMAPIUS MAIN TAXI RANK, LOAD, PROCEED TO ALWYN STREET, TURN RIGHT INTO OLD PRETORIA ROAD, PROCEED TO CHURCH STREET, PROCEED AND TUR NLEFT IJNTO PRINSLOO STREET, TURN RIGHT INTO PRETORIA STREET, PROCEED AND TURN RIGHT INTO VANDERWALT STREET, PROCEED TO BLOED TAXI RANK, OFFLOAD, PROCEED AND TURN RIGHT INTO BOOM STREET, PROCEED INTO PRINSLOO STREET, AND ENTER PRINSLOO STREET TEMPORARY RANK, OFFLOAD AND LOAD ALL THE WAY.

RETURN ROUTE:

FROM PRINSLOO STREET TEMPORARY TAXI RANK, LOAD, PROCEED AND TURN LEFT INTO CHURCH STREET, PROCEED TO OLD PRETORIA ROAD, PROCEED AND TURN LEFT INTO ALWYN STREET, AND ENTER NELLMAPIUS TAXI RANK, OFFLOAD AND LOAD ALL THE WAY.

7.1.1.2 NELLMAPIUS MAIN TAXI RANK (Origin), BOSMAN STATION TAXI RANK (Destination) -

GPTSHMATA1906(1000PN10012J00052071)FROM NELLMAPIUS TAXI RANK, LOAD, PROCEED TO ALWYN STREET, TURN LEFT INTO LESEDI STREET, PROCEED TO OLD PRETORIA ROAD, TURN LEFT INTO SIMON VERMOTEN, PROCEED AND TURN RIGHT INTO N4, PROCEED TO PRETORIUS STREET, TURN LEFT INTO PAUL KRUGER STREET,TURN RIGHT INTO SCHIDING STREET,PROCEED TO BOSMAN STATION, OFFLOAD,

RETURN BY TURNING RIGHT INTO JACOB MAREE STREET, TURN RIGHT INTO SCHOEMAN STREET, BACK INTO N4 EAST, PROCEED TURN LEFT INTO SIMON VERMOTEN, PROCEED AND TURN RIGHT INTO OLD PRETORIA ROAD, PROCEED AND ENTER NELLMAPIUS TAXI RANK, OFFLOAD AND LOAD ALL THE WAY. 7.1.1.2 NELLMAPIUS MAIN TAXI RANK (Origin), PRETORIA BLOED STREET MAIN TAXI RANK (Destination) -GPTSHMATA1907(1000PN1001OL00052072)FROM NELLMIPIUS TAXI RANK, LOAD, PROCEED INTO ALWYN STREET, TURN RIGHT INTO OLD PRETORIA ROAD, PROCEED AND TURN LEFT INTO WATERMEYER ROAD, PROCEED AND TURN RIGHT INTO N4 WEST, PROCEED TO PRETORIA STREET, PROCEED AND TURN RIGHT INTO BEATRICE STREET, PROCEEDAND TURN LEFT INTO DR SALVAGE ROAD, PROCEED TO BLOED STREET, OFFLOAD AND LOAD ALL THE WAY.

RETURN ROUTE:

FROM BLOED STREET, LOAD, TURN RIGHT INTO BOOM STREET, PROCEED AND TURN RIGHT INTO PRINSLOO STREET, PROCEED AND TURN RIGHT INOT PRINSLOO STREET, PROCEED AND TURN LEFT INTO WATERMEYER ROAD, PROCEED AND TURN RIGHT INTO PRETORIA ROAD, PROCEED AND TURN LEFT INTO ALWYN STREET, PROCEED AND ENTER NELLMAPIUS TAXI RANK, OFFLOAD AND LOAD ALL THE WAY.

7.1.1.2 NELLMAPIUS MAIN TAXI RANK (Origin), PRETORIA BLOED STREET MAIN TAXI RANK (Destination) -GPTSHMATA1907A1(1000PN10010L00052073)FROM NELLMIPIUS TAXI RANK, LOAD, PROCEED ALWYN STREET, TURN RIGHT INTO OLD PRETORIA ROAD, PROCEED TRURN RIGHT INTO SILVERTON OAKLAND ROAD, PROCEED TO STORMVOEL ROAD, PROCEED TO MICHAEL BRINK ROAD, PROCEED AND TURN LEFT INTO H.F. VERWOED DRIVE, PROCEED AND TURN RIGHT INTO DOCTOR SAVAGE ROAD, PROCEDD TO BLOED STREET RANK OFFLOAD AND LOAD ALL THE WAY.

RETURN ROUTE:

FROM BLOED STREET TAXI RANK, TURN RIGHT INTO BOOM STREET, PROCEED TO DR SALVAGE ROAD, TURN LEFT INOT VOORTREKKER ROAD, PROCEED TURN RIGHT INTO FREDERIKA STREET, PROCEED AND TURN RIGHT INTO FRATES DRIVE, TURN LEFT INTO MICHAEL BRINK STREET, PROCEED TO STORMVOEL ROAD, PROCEED AND TURN RIGHT INTO SILVERTON AUCKLAND ROAD, PROCEED AND TURN RIGHT INTO PRETORIA ROAD, PROCEED AND TURN LEFT INTO ALWYN ROAD, PROCEED AND ENTER NELLMAPIUS TAXI RANK, OFFLOAD AND LOAD ALL THE WAY.

7.1.1.2 DENNEBOOM STATION MAIN TAXI RANK (Origin), BUFFERZONE/IKAGENG/PHOMOLONG/MAMELODI EXTENSION 6 TEMPORARY ALLOCATED TAXI RANK (Destination) -GPTSHMATA1908(1001MY1000GX00052074)FROM DENNEBOOM STATION MAIN TAXI RANK, LOAD, TURN RIGHT INTO TSAMAYA ROAD PROCEED INTO SERAPENG STREET, PASS MAMELODI DAY HOSPITAL PROCEED ,TURN LEFT INTO MOTIMALENYORA STREET, DROP OFF AND LOAD,PROCEED AND TURN RIGHT INTO POLOMETSI STREET, DROP OFF AND LOAD,TURN RIGHT INTO MOLOKOLOKO STREET DROP OFF AND LOAD ,PROCEED TURN RIGHT INTO HINTER LAND DRIVE,PROCEED AND PASS HANS STRYDOM ROAD, DROP OFF AND LOAD,PROCEED AND CHANGE INTO MOHWELERENG STREET PROCEED UP TO HANS STRYDOM ROAD DROP OFF AND LOAD.

RETURN BACK USING THE SAME ROUTES LOAD.

7.1.1.2 DENNEBOOM STATION MAIN TAXI RANK (Origin), SHELL GARAGE\PHOMOLONG\EXT 6 TEMPORARY ALLOCATED TAXI RANK (Destination) - GPTSHMATA1909(1001MY1000GX00052075)FROM DENNEBOOM STATION MAIN TAXI RANK, LOAD, TURN RIGHT INTO TSAMAYA ROAD PROCEED AND TURN RIGHT INTO HINTER LAND DRIVE PROCEED AND PASS HANS STRYDOM ROAD, DROP OFF AND LOAD,PROCEED AND CHANGE INTO MOHWELERENG STREET PROCEED UP TO HANS STRYDOM ROAD DROP OFF AND LOAD.

RETURN1:

FROM MAHWELERENG TURN LEFT INTO HANS STRYDOM ROAD, PROCEED TURN RIGHT INTO HINTER LAND DRIVE, PROCEED TURN LEFT INTO TSAMAYA ROAD PROCEED TURN LEFT INTO DENNEBOOM MAIN TAXI RANK, DROP OFF AND LOAD.

- 7.1.1.2 DENNEBOOM STATION MAIN TAXI RANK (Origin), LION BRIDGE\MOTIMALENYORA\EXT 4 TEMPORARY ALLOCATED TAXI RANK (Destination) - GPTSHMATA1910(1001MY1001MY00052076)FROM DENNEBOOM STATION MAIN TAXI RANK .TURN RIGHT INTO TSAMAYA ROAD PROCEED AND TURN RIGHT INTO PHIRI STREET PROCEED TURN LEFT INTO HINTER LAND DRIVE PROCEED AND TURN LEFT INTO BROADWAY DRIVE ,PROCEED AND JOIN PHATUDI STREET,PROCEED TURN LEFT INTO TSAMAYA ROAD ,PROCEED NAD TURN LEFT INTO THE DENNEBOOM MAIN TAXI RANK.DROP OFF AND LOAD.
- 7.1.1.2 DENNEBOOM STATION MAIN TAXI RANK (Origin), PHASE 5\RDP\LUSAKA\EXT1\EXT 5 TEMPORARY ALLOACTED TAXI RANK (Destination) - GPTSHMATA1911(1001MY1205RN00052079)FROM DENNEBOOM STATION MAIN TAXI RANK .TURN RIGHT INTO TSAMAYA ROAD PROCEED AND TURN RIGHT INTO SHILOBANE STREET DROP OFF AND LOAD,PROCEED TURN LEFT INTO HANS STRYDOM ROAD,PROCEED AND TURN RIGHT INTO HECTOR PIETERSON DRIVE DROP OFF AND LOAD.

RETURN BACK USING THE SAME ROUTES.

- 7.1.1.2 DENNEBOOM STATION MAIN TAXI RANK (Origin), MAHUBE\EXT10\EXT17 TEMPORARY ALLOCATED TAXI RANK (Destination) - GPTSHMATA1912(1001MY1000NP00052081)FROM DENNEBOOM STATION MAIN TAXI RANK .TURN RIGHT INTO TSAMAYA ROAD PROCEED AND TURN RIGHT INTO MALULEKE STREET, JOIN HANS STRYDOM,TURN LEFT IN TSAMAYA ROAD PROCEED AND TURN LEFT INTO DENNEBOOM STATION MAIN TAXI RANK.
- 7.1.1.2 DENNEBOOM STATION MAIN TAXI RANK (Origin), SANDS\MASEKO TEMPORARY ALLOCATED TAXI RANK (Destination) - GPTSHMATA1913(1001MY138EEQ00052086)FROM DENNEBOOM STATION MAIN TAXI RANK .TURN RIGHT INTO TSAMAYA ROAD PROCEED AND TURN LEFT INTO DR REBEIRO DRIVE, TURN RIGHT INTO SHABANGU STREET, AND PROCEED PASS MASEKO SHOPPING CENTRE, PROCEED AND JOIN TSOMO STREET, TURN LEFT INTO SIBANDA STREET, DROP OFF AND LOAD PROCEED TO WATERKLOOF STREET.THEN JOIN TSAMAYA ROAD, DROP OFF AND LOAD, THE PROCEED TO DENNEBOOM STATION MAIN TAXI RANK,

RETURN BACK USING THE SAME ROUTES.

7.1.1.3 DENNEBOOM STATION MAIN TAXI RANK (Origin), SANDS\KUBONE TEMPORARY ALLOCATED TAXI RANK (Destination) - GPTSHMATA1914(1001MY138AP600052094)FROM DENNEBOOM STATION MAIN TAXI RANK .TURN LEFT INTO TSAMAYA ROAD ,TURN RIGHT INTO MAKHUBELA STREET,DROP OFF AND LOAD ,JOIN KUBONE STREET,PROCEED INTO H.M PITJE STREET,TURN LEFT INTO TSOMO STREET DROP OFF AND LOAD,PROCEED TO BALEBOGENG CENTRE,DROP OFF AND LOAD.

RETURN BACK USING THE SAME ROUTES.

7.1.1.3 DENNEBOOM STATION MAIN TAXI RANK (Origin), NEW ROAD\B3 TEMPORARY ALLOCATED TAXI RANK (Destination) - GPTSHMATA1915(1001MY13743Y00052095)FROM DENNEBOOM STATION MAIN TAXI RANK LOAD, TURN LEFT INTO TSAMAYA ROAD ,TURN RIGHT INTO MAKHUBELA STREET, DROP OFF AND LOAD,TURN LEFT INTO SHABANGU STREET, DROP OFF AND LOAD, TURN RIGHT INTO SIBANDA STREET, DROP OFF AND LOAD, PROCEED AND TURN RIGHT INTO MASEHLE STREET, DROP OFF AND LOAD, TURN RIGHT INTO KUBONE STREET, DROP OFF AND LOAD,

RETURN

FROM KUBONE STREET, PROCEED INTO MAKHUBELA STREET, DROP OFF AND LOAD, PROCEED AND TURN LEFT INTO TSAMAYA ROAD, DROP OFF AND LOAD, TURN RIGHT INTO DENNEBOOM STATION MAIN TAXI RANK.DROP OFF AND LOAD.

7.1.1.3 DENNEBOOM/MAMELODI EAST TAXI RANK (Origin), WATERKLOOF VIA HYPERAMA (INFORMALTAXI RANK) (Destination) - GPTSHMATA1917(1001MY1205O400052097)FROM DENNEBOOM/MAMELODI EAST TAXI RANK LOAD, PROCEED INTO MASAKHANE ROAD, DROP OFF AND LOAD PROCEED AND JOIN WATLOO ROAD, DROP OFF AND LOAD, PROCEED AND JOIN WATER MEYER STREET, DROP OFF AND LOAD, TURN LEFT INTO GLENWOOD ROAD, DROP OFF AND LOAD PROCEED AND TURN RIGHT INTO INGERSOL ROAD DROP OFF AND LOAD, PROCEED AND JOIN LOIS AVENUE DROP OFF AND LOAD, PROCEED STRAIGHT AND TURN RIGHT INTO HYPERAMA SHOPPING CENTRE DROP OFF AND LOAD.

RETURN BACK THE SAME ROUTE TO DENNEBOOM/ MAMELODI EAST TAXI RANK DROP OFF AND LOAD.

7.1.1.3 DENNEBOOM/MAMELODI EAST TAXI RANK (Origin), WATERKLOOF VIA LYNWOOD ROAD (BROOKLYN SHOPPING CENTRE) (Destination) - GPTSHMATA1918(1001MY1205O400052098)FROM DENNEBOOM/MAMELODI EAST TAXI RANK LOAD, PROCEED INTO MASAKHANE ROAD, PROCEED AND JOIN WATLOO ROAD, PROCEED AND JOIN WATER MEYER ROAD DROP OFF AND LOAD, PROCEED AND JOIN LYNBURG STREET DROP OFF AND LOAD, PROCEED AND TURN LEFT INTO GLENWOOD ROAD DROP OFF AND LOAD, TURN RIGHT INTO LYNWOOD ROAD DROP OFF AND LOAD, PROCEED STRAIGHT AND TURN LEFT INTO DUNCAN ROAD DROP OFF AND LOAD, TURN LEFT INTO CROWN STREET DROP OFF AND LOAD, PROCEED AND TURN RIGHT INTO BROOKLYN SHOPPING CENTRE DROP OFF AND LOAD.

RETURN BACK THE SAME ROUTE, DROP OFF AND LOAD.

7.1.1.3 DENNEBOOM/MAMELODI EAST TAXI RANK (Origin), ERASMUS KLOOF TAXI RANK (Destination) -GPTSHMATA1919(1001MY10011Q00052099)FROM DENNEBOOM/MAMELODI EAST TAXI RANK LOAD, PROCEED INTO MASAKHANE ROAD, TURN LEFT INTO SIMON VER MOOTEN ROAD DROP OFF AND LOAD, PROCEED STRAIGHT AND TURN LEFT INTO LYNWOOD ROAD DROP OFF AND LOAD, TURN RIGHT INTO HANS STRYDOM 144

This gazette is also available free online at www.gpwonline.co.za

ROAD DROP OFF AND LOAD, PROCEED AND TURN LEFT INTO DELFY STREET DROP OFF AND LOAD, PROCEED AND TURN RIGHT INTO RUBEN STEIN ROAD DROP OFF AND LOAD, PROCEED STRAIGHT INTO ERASMUS KLOOF TAXI RANK DROP OFF AND LOAD.

RETURN BACK THE SAME ROUTE, AND DROPPING OFF AND LOAD.

7.1.1.3 DENNEBOOM/MAMELODI EAST TAXI RANK (Origin), SILVERLAKE TEMORARY ALLOCATED TAXI RANK (Destination) - GPTSHMATA1920(1001MY1000MM00052112)FROM DENNEBOOM/MAMELODI EAST TAXI RANK LOAD, PROCEED AND JOIN MASAKHANE ROAD, PROCEED AND JOIN SIMON VER MOOTEN ROAD DROP OFF AND LOAD, PROCEED AND TURN LEFT INTO LYNWOOD ROAD DROP OFF AND LOAD, PROCEED AND PASS HANSDRIJDOM ROAD, PROCEED STRAIGHT INTO SILVERLAKE TEMPORARY ALLOCATED TAXI RANK DROP OFF AND LOAD.

RETURN

FROM SILVERLAKE TEMPORARY ALLOCATED TAXI RANK LOAD, PROCEED AND JOIN LYNWOOD ROAD, PROCEED STRAIGHT AND TURN RIGHT INTO SIMON VER MOOTEN ROAD DROP OFF AND LOAD, PROCEED AND JOIN ZASAM STREET DROP OFF AND LOAD, PROCEED AND TURN RIGHT INTO MASAKHANE ROAD, PROCEED INTO DENNEBOOM/MAMELODI EAST TAXI RANK.

7.1.1.3 DENNEBOOM/MAMELODI EAST TAXI RANK (Origin), SILVERLAKE TEMORARY ALLOCATED TAXI RANK (Destination) - GPTSHMATA1920A1(1001MY1000MM00052113)FROM DENNEBOOM/MAMELODI EAST TAXI RANK LOAD, PROCEED INTO MASAKHANE ROAD, PROCEED AND JOIN SIMON VER MOOTEN ROAD DROP OFF AND LOAD, PROCEED AND TURN LEFT INTO OLD PRETORIA ROAD DROP OFF AND LOAD, PROCEED AND TURN RIGHT INTO LIBERTAS ROAD DROP OFF AND LOAD, PROCEED AND TURN LEFT INTO STELLENBERG ROAD DROP OFF AND LOAD, PROCEED AND PASS HANSDRIJDOM ROAD, PROCEED INTO TRADE CENTRE DROP OFF AND LOAD.

RETURN BACK THE SAME ROUTE, DROP OFF AND LOAD.

7.1.1.3 DENNEBOOM/MAMELODI EAST TAXI RANK (Origin), CONSTANTIA PARK TEMPORARY ALLOCATED TAXI RANK (Destination) - GPTSHMATA1921(1001MY1205OE00052114)FROM DENNEBOOM/MAMELODI EAST TAXI RANK LOAD, PROCEED AND JOIN MASAKHANE ROAD, PROCEED AND JOIN SIMON VER MOOTEN ROAD DROP OFF AND LOAD, PROCEED AND TURN RIGHT INTO LYNWOOD ROAD DROP OFF AND LOAD, PROCEED AND TURN LEFT INTO GENERAL LOUIS BOTHA AVENUE DROP OFF AND LOAD, PROCEED STRAIGHT AND TURN LEFT INTO ATTER BURY ROAD DROP OFF AND LOAD, PROCEED TURN RIGHT INTO WINDSOR DRIVE DROP OFF AND LOAD, PROCEED AND TURN RIGHT INTO JAQUELINE STREET DROP OFF AND LOAD, PROCEED TURN LEFT INTO SERENE STREET DROP OFF AND LOAD, PROCEED AND TURN LEFT INTO SERENE STREET DROP OFF AND LOAD, PROCEED AND TURN LEFT INTO SERENE STREET DROP OFF AND LOAD, PROCEED AND TURN LEFT INTO DUVERNOY STREET DROP OFF AND LOAD, PROCEED STRAIGHT INTO CONSTANTIA PARK TEMPORARY ALLOCATED TAXI RANK DROP OFF AND LOAD.

RETURN BACK THE SAME ROUTE, DROP OFF AND LOAD.

7.1.1.3 DENNEBOOM/MAMELODI EAST TAXI RANK (Origin), ELARDUSPARK VIA MORELETA PARK TEMPORARY ALLOCATED TAXI RANK (Destination) - GPTSHMATA1922(1001MY1205MT00052115)FROM DENNEBOOM/MAMELODI EAST TAXI RANK LOAD, PROCEED AND JOIN MASAKHANE ROAD, PROCEED AND JOIN WATLOO ROAD, PROCEED AND JOIN WATER MEYER STREET DROP OFF AND LOAD, PROCEED AND TURN RIGHT INTO CUSSONIA STREET DROP OFF AND LOAD, PROCEED AND TURN LEFT INTO MEIRING NAUDE STREET DROP OFF AND LOAD, PROCEED AND CROSS LYNWOOD ROAD, PROCEED STRAIGHT INTO N1 SOUTH, PROCEED STRIAGHT AND TURN LEFT INTO DELMAS OFF RAMP, TURN RIGHT INTO ELARDUS PARK SHOPPING CENTRE DROP OFF AND LOAD.

RETURN BACK THE SAME ROUTE, DROP OFF AND LOAD.

7.1.1.3 DENNEBOOM/MAMELODI EAST TAXI RANK (Origin), WOODLOANDS/MORELETA EAST TEMPORARY ALLOCATED TAXI RANK (Destination) - GPTSHMATA1923(1001MY1205MW00052116)FROM DENNEBOOM/MAMELODI EAST TAXI RANK LOAD, PROCEED AND JOIN MASAKHANE ROAD, TURN LEFT INTO SIMON VER MOOTEN ROAD DROP OFF AND LOAD, PROCEED AND TURN LEFT INTO OLD PRETORIA ROAD DROP OFF AND LOAD, PROCEED TURN RIGHT INTO LIBERTAS ROAD DROP OFF AND LOAD, PROCEED TURN LEFT INTO STELLENBERG AVENUE DROP OFF AND LOAD, PROCEED AND TURN RIGHT INTO HANS STRYDOM ROAD DROP OFF AND LOAD, PROCEED AND TURN LEFT INTO OLYMPUS DRIVE DROP OFF AND LOAD, PROCEED AND JOIN DEVILLE BOIS MARVIL DRIVE DROP OFF AND LOAD, PROCEED AND PASS WOOD LANDS BOULEVARD AND GOLF COURT DROP OFF AND LOAD, PROCEED STRAIGHT UPTO OLIVEWOOD CENTRE DROP OFF AND LOAD, PROCEED STRAIGHT UPTO ELARDUS PARK SHOPPING CENTRE DROP OFF AND LOAD.

RETURN BACK THE SAME ROUTE, DROP OFF AND LOAD.

- 7.1.1.4 MAMELODI EAST TEMPORARY ALLOCATED TAXI RANK (Origin), ROSSLYN MAIN TAXI RANK (Destination) -GPTSH(MATA)1931A1(10024D1001Q600170903)From Mamelodi East informal Taxi Rank join Baviaan Road proceed and turn left into Zambezi/ cullinan Road proceed, drop and load at Baviaanspoort, kameeldrift, Zambezi Shopping mall, kolonade, Sinoville proceed and turn right into Lavender road, turn left into Onderstepoort, proceed and pass Akasia proceed and join Brits Road proceed and join Rosslyn road proceed and turn left into Rosslyn Shopping Centre proceed and turn left into Rosslyn Taxi Rank drop and load all the way.
- 7.1.1.4 DENNEBOOM MAMELODI MAIN TAXI RANK (Origin), DE LA REY (Lyttleton Manor) (Destination) -

GPTSH(MATA)1938(1001P91372YD00170574)ALTERNATIVE

From Denneboom – Simon Ver Mooten turn left proceed – drop and load on corner Hans Strydom (M10) and R104 (Bronkhorstpruit) proceed straight drop and load into Mooiplaas A.H. proceed into Pienaarspoort A.H. area drop and load proceed and turn right on R515 (R25) Kempton park.

Proceed into Bapsfontein A.H. Road. Proceed drop & load in Donkerhoek A.H. area proceed drop/load in Boschkop A.H. area proceed drop/load in Kanana informal settlement area.

Proceed and turn left into R25 drop/load on Rietfontein A.H. area proceed drop/load in Dorstfontein A.H. area proceed drop/load in Vaalbank A.H. area. Proceed and turn left into Dela Ray street proceed turn right into Lamhan street informal taxi rank.

Return the same route drop off and load all the way.

RETURN ROUTE

From Onbekend informal taxi rank proceed straight on R25 Bronkhorstpruit Road proceed and pass corner M6 and R25 informal taxi rank proceed on R25 north and turn left into R515 (R25) proceed and turn left into R104 proceed and turn right into Hans Strydom proceed into Mamelodi East taxi rank drop off and load all the way.

7.1.1.4 DENNEBOOM/MAMELODI EAST TAXI RANK (Origin), SOSHANGUVE (SOSHANGUVE) (Destination) -

GPTSH(MATA)1936A(1001QA1000MW00170899)From Denneboom Taxi Rank in Mamelodi via Stormvoel Road into N1 High way join to Bakwena Platinum Road- join Mabopane High Way (R80) – join Commissioner Street- proceed and turn right into Buitekant Street – proceed and turn left into Rietgat Taxi Rank and back to Mamelodi using the same route off loading only.

From Rietgat Taxi rank in Soshanguve- turn right into Buitekant Street- proceed into Commissioner Street – join Mabopane High Way (R80) join Bakwena Platinum Road join N1 High Way into Stormvoel Road turn right into Denneboom Taxi rank off loading only and return back to Soshanguve using the same route. ALTERNATIVE ROUTE

From Denneboom Taxi Rank in Mamelodi turn left into Stormvoel road, proceed with Stormvoel road, turn right into N1 Pietersburg High Way proceed and turn left into Walmanstal R163 road proceed and turn right into Hammanskraal R101 road, turn right into Rooival R101 road proceed and turn right into Soutpans M35 road, proceed and turn left into Soshanguve road and turn right into Commissioner road proceed and turn right into Buitekant Street proceed and turn left into Rietgat Taxi Rank in Soshanguve and return using the same route(back to denneboom taxi rank) in Mamelodi.

7.1.1.4 Silverton (Old Pretoria Rd) (Origin), EASTLYN PLAZA MAIN TAXI RANK (Destination) -

GPTSH(MATA)1936(1000PH1001TZ00170565)From Silverton station on Moreleta street proceed straight towards west turn right into Dykor street proceed straight, turn left into Stormvoel street proceed straight turn right into Malgas road and turn left into East Lynn taxi rank. Drop off and load all the way.

B. From Silverton station on Moreleta street towards west proceed straight turn right into Cresswell street proceed turn left into koedoespoort street proceed straight into Baviaanspoort road and turn left into Malgas street and turn left into East Lynn taxi tank. Drop off and load all the way.

7.1.1.4 Silverton (Old Pretoria Rd) (Origin), Silverton (Old Pretoria Rd) (Destination) -

GPTSH(MATA)1937(1000PH1000PH00170570)FROM SILVERTON RAILWAY STATION TO AROUND SILVERTON AREA

From Silverton station on Moreleta street towards west proceed straight turn left into Cresswell street proceed turn right into Pretoria Road proceed straight turn left into Cussonia street proceed straight turn left into Onida street proceed join Fakkel street proceed straight turn left into Moreleta street to Silverton station load and off load. Drop off and load all the way.

B. From Silverton station on Moreleta street toward west into Dykor street proceed straight turn left into Pretoria street proceed and turn right into Fakkel street proceed and turn left into President street proceed straight turn left into Van wyk street proceed straight turn left into Jansmyn street proceed and turn right into Fountain street proceed turn left into Moreleta street. Proceed up to Silverton station informal taxi rank, drop off and load all the way.

7.1.1.4 DENNEBOOM STATION MAIN TAXI RANK (Origin), DENNILTON MAIN TAXI RANK* (Destination) -

GPSTH(MATA)1933 (1001MY10020G00170533)FROM DENNEBOOM/ MAMELODI EAST TAXI RANK LOAD, TURN RIGHT INTO TSAMAYA ROAD, PROCEED AND TURN LEFT INTO BAVIAAN ROAD, PROCEED STRAIGHT AND JOIN MOLOTO, PROCEED AND PASS MOLOTO VILLAGE, PROCEED AND TURN LEFT INTO KWAMHLANGA TAXI RANK, OFF LOAD AND RETURN BACK TO MOLOTO ROAD, PROCEED AND TURN RIGHT INTO DENNILTON ROAD, PROCEED AND OFFF LOAD AT MOTHETSI SHOPPING CENTER, PHILADELPHIA HOSPITAL, TURN RIGHT INTO VERINA ROAD, TURN LEFT INTO DENNILTON TAXI RANK, OFFLOAD AND LOAD.

RETURN BACK SAME ROUTE TO DENNEBOOM /MAMELODI EAST TAXI RANK.

- 7.1.1.4 DENNEBOOM STATION MAIN TAXI RANK (Origin), Gapamadi (Greater Groblersdal Rural) (Destination) -GPSTH(MATA)1934 (1001MY52096L10170534)DENNEBOOM /MAMELODI EAST TAXI RANK. GA-GAPANE MAIN TAXI RANK FROM DENNEBOOM/MAMELODI EAST TAXI RANK, LOAD, TURN LEFT INTO TSAMAYA ROAD, PROCEED STRAIGHT AND JOIN STORMVOEL ROAD, TURN RIGHT INTO N1 NORTH, OFFRAMP INTO TZANEEN ROAD, PROCEED AND PASS PIETERSBURG, TURN RIGHT INTO SOLOMON DALE ROAD, PROCEED AND PASS MOEKETSI RAILWAY STATION, JOIN DUIWELKLOOF ROAD, TURN LEFT INTO MODJADJI DRIVE, TURN LEFT INTO GA-KGAPANE MAIN TAXI RANK. OFF-LOAD AND LOAD. RETURN BACK SAME ROUTE TO DENNEBOOM /MAMELODI EAST TAXI RANK.
- 7.1.1.4 DENNEBOOM\MAMELODI MAIN TAXI RANK (Origin), CENTURION TAXI RANK (Destination) -GPTSH(MATA)1935(1001P91001KT00170561)ALTERNATIVE: From N1 turn left into Rigel Avenue, turn right into Rigel Avenue proceed straight and turn left into Nepture street proceed and turn left into Orion street and turn right into Muskejaad street proceed turn right into Cliff street proceed into Skilpal street proceed and turn left into Elephant street proceed and turn left into Cliff street.

Proceed and off rand into Delmas Road turn right into Hans strydom proceed and join M10 Sunderland Ridge turn left into Kruger Avenue turn right into Hofmeyer turn left into Botha Avenue proceed and turn right into M19 Cantonment Road.

Proceed and join Rabie proceed and turn left into Jean Avenue proceed and turn right into Hendrick Verwoed Avenue. Proceed and turn left into Embarkment road proceed and turn right into Gordon Hood and turn left into Heuwel Avenue proceed and turn right into Mike Crawford street proceed into Centurion taxi rank. RETURN ROUTE FROM CENTURION TO MAMELODI

Nellmapius to John Voster.

From Centurion main taxi rank proceed and turn right into South street proceed and turn right into Heuwel street proceed and turn left into John Voster proceed and turn left into Nellmapius road proceed straight pass R21 proceed and turn left into Delmas Road proceed and turn right into N1 north proceed and join N4 proceed and turn left into Water Meyer proceed and join Watloo Road proceed and turn right into Tsamaya Road, proceed and turn right into Denneboom main taxi rank.

7.1.1.4 DENNEBOOM STATION MAIN TAXI RANK (Origin), NELLMAPIUS\EXT1,2,3,4 (Destination) -GPTSHMATA1916(1001MY1001PO00052312)FROM DENNEBOOM STATION MAIN TAXI RANK .TURN LEFT INTO MASAKHANE ROAD, JOIN SIMON VERMOOTEN ROAD, DROP OFF AND LOAD, TURN LEFT INTO PRETORIA ROAD, TURN LEFT INTO LOV DRIVE AVENUE INTO NELLMAPIUS. DROP OFF AND LOAD.

RETURN BACK THE SAME ROUTES.

7.1.1.4 DENNEBOOM/MAMELODI EAST TAXI RANK (Origin), Cullinan (Oak Ave & R513) (Destination) -GPTSH(MATA)1930(1001QA1000Q210120460)FROM DENNEBOOM/ MAMELODI EAST TAXI RANK LOAD, TURN RIGHT INTO TSAMAYA ROAD, PROCEED AND TURN LEFT INTO BAVIAAN ROAD, PROCEED AND RIGHT INTO CULLINAN ROAD, PROCEED STRAIGHT INTO CULLINAN SHOPPING CENTRE DROP OFF AND LOAD, AND RETURN BACK SAME ROUTE TO DENNEBOOM /MAMELODI EAST TAXI RANK.

1) AOGPGP0127657 2) NYAZIWE AARON MNYAKENI 2 4609285556084	3) 217 MMALETSWAI RAMOTSE, HAMMANSKRAAL, TSHWANE, 0407 HAMMANSKRAAL TAXI ORGANISATION
4) LGPGP0111049 Transfer of OL6)	5) 1 x 15 (Seating) Gazette Number: GPGTSHW912 (18 Jul 2019)

7.1.) Proposed List of Routes

7.1.1.) Minibus taxi-type service

7.1.1.1. HAMMANSKRAAL/(TEMBA CITY) MAIN TAXI RANK (Origin), PRETORIA BLOED STREET RETAIL PARK MAIN TAXI RANK (Destination) - GPTSHHATO1401A2(1000NU1001K100051772)ALTERNATIVE ROUTE: A2 FROM TEMBA CITY/HAMMANSKRAAL MAIN TAXI RANK, LOAD, TURN RIGHT INTO MABOPANE ROAD, PROCEED AND TURN LEFT INTO JUBILEE ROAD, PROCEED INTO KANANA, LOAD ONLY, PROCEED TO MOTSUMI BUSH CAMP, LOAD, TURN RIGHT INTO R101 SOUTH, PROCEED TO PETRONELLA, OFFLOAD AND LOAD, PROCEED TO VASFONTEIN, OFFLOAD AND LOAD, PROCEED TO PYRAMID, OFFLOAD AND LOAD, PROCEED TO BON ACCORD, LOAD AND OFFLOAD, PROCEED INTO LAVENDER ROAD, LOAD AND OFFLOAD, TURN LEFT INTO PAUL KRUGER OR MANSFIELD AVENUE, PROCEED AND TURN LEFT BOOM STREET, TURN RIGHT PRINSLOO STREET, OFFLOAD ONLY, TURN LEFT INTO SCHOEMAN STREET, OFFLOAD ONLY, PROCEED AND TURN LEFT INTO BEATRIX STREET, OFFLOAD ONLY, PROCEED INTO PROES STREET, OFFLOAD, TURN RIGHT DU TOIT STREET, PROCEED INTO BLOED STREET, TURN RIGHT INTO VAN DER WALT STREET, PROCEED AND TURN LEFT INTO BLOED STREET RETAIL PARK MAIN TAXI RANK.OFFLOAD AND LOAD.

RETURN ROUTE:

FROM BLOED STREET RETAI PARK MAIN TAXI RANK, LOAD, TURN RIGHT INTO BLOED STREET, TURN RIGHT INTO PAUL KRUGER STREET/MANSFIELD, PROCEED AND TURN RIGHT INTO ONDERSTEPOORT ROAD,

PROCEED AND TURNLEFT INTO R101, OFFLOADING AND LOADING, PROCEED TO BON ACCORD, OFFLOAD AND LOAD, PROCEED TO PYRAMID, OFFLOAD AND LOAD, PROCEED TO VASFONTEIN, OFFLOAD AND LOAD, PROCEED TO PETRONELLA, OFFLOAD AND LOAD, PROCEED AND TURN LEFT INTO MOTSUMI BUSH CAMP ROAD, PROCEED AND TURN RIGHT INOT KANANA ROAD, OFFLOAD ONLY, PROCEED TO JUBILEE ROAD, OFFLOAD, TURN RIGHT INTO MABOPANE ROAD, PROCEED AND TURN LEFT INTO HAMMANSKRAAL/TEMBA CITY MAIN TAXI RANK. OFFLOAD AND LOAD.

7.1.1.2. HAMMANSKRAAL/(TEMBA CITY) MAIN TAXI RANK (Origin), PRETORIA BLOED STREET RETAIL PARK MAIN TAXI RANK (Destination) - GPTSHHATO1401A1(1000NU1001K100051773)ALTERNATIVE: A1 FROM HAMMANSKRAAL/TEMBA CITY MAIN TAXI RANK, LOAD, TURN RIGHT INTO MABOPANE ROAD, PROCEED AND TURN LEFT INTO JUBILEE ROAD, LOAD ONLY, TURN LEFT INTO KUDUBE ROAD, PROCEED AND PASS HAMMANSKRAAL POLICE STATION, TURN RIGHT INTO R101, DO NOT LOAD UP TO DOUGLAS RENS STREET, PROCEED TO PETRONELLA, OFFLOAD AND LOAD, PROCEED TO VASFONTEIN, OFFLOAD AND LOAD, PROCEED TO PYRAMID, OFFLOAD AND LOAD, PROCEED TO BON ACCORD, OFFLOAD AND LOAD, PROCEED AND TURN LEFT INTO VOORTREKKER ROAD, PROCEED AND INTO HENDRIK VERWOERD ROAD, TURN RIGHT INTO SOUTPAN ROAD, OFFLOAD ONLY, PROCEED INTO BLOED STREET, PROCEED AND TURN RIGHT INTO VAN DER WALT STREET, PROCEED AND TURN LEFT INTO PRETORIA BLOED STREET RETAIL PARK MAIN TAXI RANK, OFFLOAD AND LOAD.

RETURN ROUTE:

FROM PRETORIA BLOED STREET RETAIL PARK MAIN TAXI RANK, LOAD, TURN RIGHT INTO BOOM STREET, PROCEED AND TURN LEFT INTO DOCTOR SAVAGE ROAD, PROCEED INTO SOUTPAN ROAD, TURN LEFT INTO VOORTREKKER ROAD, PROCEED LOADING, PROCEED AND JOIN LAVENDER ROAD, PROCEED INTO R101, OFFLOADING AND LOAD, PROCEED TO BON ACCORD, OFFLOAD AND LOAD, PROCEED TO PYRAMID, OFFLOAD AND LOAD, PROCEED TO VASFONTEIN, OFFLOAD AND LOAD, PROCEED TO PETRONELLA, OFFLOAD AND LOAD, PROCEED AND TURN LEFT INTO DOUGLASRENS ROAD, PROCEED AND TURN LEFT INTO KOPANONG TAXI RANK, OFFLOAD ONLY, PROCEED INTO HERMAN STREET, TURN LEFT INTO R101, PROCEED AND TURN LEFT INTO KUDUBE ROAD, OFFLOAD ONLY, PROCEED AND TURN LEFT INTO JUBILLE ROAD, OFFLOAD ONLY, TURN RIGHT INTO MABOPANE ROAD, PROCEED AND TURN LEFT INTO TEMBA CITY, HAMMANSKRAAL MAIN TAXI RANK. DROP OFF AND LOAD.

7.1.1.3. HAMMANSKRAAL MAIN TAXI RANK (Origin), KEKANA GARDENS TEMPORARY ALLOCATED TAXI RANK (Destination) - GPTSHHATO1405(1000NU1204R300051774)FROM HAMMANSKRAAL MAIN TAXI RANK, LOAD, TURN RIGHT INTO HERMAN STREET, PROCEED AND PASS MANDELA SETTLEMENT, PROCEED AND TURN LEFT INTO RUS DE VENTER ROAD, TURN LEFT INTO KEKANA GARDENS FARM JR90, PORCEED TO DEWITSKRAAL, LOAD AND OFFLOAD.

RETURN USING SAME ROUTE.

7.1.1.4. HAMMANSKRAAL MAIN TAXI RANK (Origin), GERMISTON STATION MAIN TAXI RANK (Destination) -GPTSHHATO1406(1000NU1001MM10051775)FROM HAMMANSKRAAL MAIN TAXI RANK, LOAD, TURN RIGHT INTO HERMAN STREET, PROCEED AND TURN RIGHT INTO N1 SOUTH, PROCEED AND TURN LEFT INTO R21, PROCEED TO KALFONTEIN OLD ROAD, PROCEED TO KAALFONTEIN STATION, OFFLOAD ONLY, PROCEED TO KEMPTON PARK, OFFLOAD ONLY, PROCEED INTO R24, PROCEED TO GERMISTON STATION, DROP OFF AND LOAD.

RETURN USING SAME ROUTE LOAD ON RETURN ON ALL OFFLOADING POINTS ON FORWARD JOURNEY.

7.1.1.5. HAMMANSKRAAL/(TEMBA CITY) MAIN TAXI RANK (Origin), MENLYN SHOPPING CENTRE MAIN TAXI RANK (Destination) - GPTSHHATO1403(1000NU1000M800051776)FROM HAMMANSKRAAL/ TEMBA CITY MAIN TAXI RANK, LOAD, TURN RIGHT INTO MABOPANE ROAD, PROCEED AND TURN LEFT INTO JUBILEE ROAD, LOAD ONLY, TURN LEFT INTO KUDUBE ROAD, PROCEED AND PASS HAMMANSKRAAL POLICE STATION, TURN RIGHT INTO R101, DO NOT LOAD UP TO DOUGLAS STREET, PROCEED TO PETRONELLA, OFFLOAD AND LOAD, PROCEED TO VASFONTEIN, OFFLOAD AND LOAD, TURN LEFT INTO WALLMANSTHALL ROAD, LOAD AND OFFLOAD, TURN RIGHT INTO N1 SOUTH, PROCEED AND OFFRAMP INTO WALLMANSTHALL PETROPORT, OFFLOAD AND LOAD, PROCEED BACK INTO N1 SOUTH, PROCEED AND TURN LEFT INTO ATTURBURY ROAD, PROCEED AND ENTER MENLYN SHOPPING MALL MAIN TAXI RANK, OFFLOAD LOAD.

RETURN ROUTE:

FROM MENLYN SHOPPING CENTER MAIN TAXI RANK, LOAD, TURN LEFT INTO ATTERBURY, TURN LEFT INTO N1 NORTH, PROCEED AND OFFRAMP LEFT INTO ZAMBEZI ROAD, LOAD AND OFFLOAD, TURN RIGHT INTO R101, OFFLOADING AND LOADING, PROCEED TO BON ACCORD, OFFLOAD AND LOAD, PROCEED TO PYRAMID, OFFLOAD AND LOAD, PROCEED TO VASFONTEIN, OFFLOAD AND LOAD, PROCEED TO PERRONELLA, OFFLOAD AND LOAD, PROCEED AND TURN LEFT INTO DOUGLASRENS ROAD, PROCEED AND TURN LEFT

INTO KOPANONG TAXI RANK, OFFLOAD ONLY, PROCEED INTO HERMAN STREET, TURN LEFT INTO R101, PROCEED AND TURN LEFT INTO KUDUBE ROAD, OFFLOAD ONLY, PROCEED AND TURN RIGHT INTO JUBILLE ROAD, OFFLOAD ONLY, TURN RIGHT INTO MABOPANE ROAD, PROCEED AND TURN LEFT INTO HAMMANSKRAAL/TEMBA CITY MAIN TAXI RANK. DROP OFF AND LOAD.

7.1.1.6. HAMMANSKRAAL/(TEMBA CITY) MAIN TAXI RANK (Origin), PRETORIA BLOED STREET RETAIL PARK MAIN TAXI RANK (Destination) - GPTSHHATO1401(1000NU1001K100051777)FROM HAMMANSKRAAL/TEMBA CITY MAIN TAXI RANK, LOAD, TURN LEFT INTO DOUGLASRENS ROAD, PROCEED AND TURN RIGHT INTO R101, PROCEED TO PETRONELLA, OFFLOAD AND LOAD, PROCEED TO VASFONTEIN, OFFLOAD AND LOAD, PROCEED TO PYRAMID, OFFLOAD AND LOAD, PROCEED TO BON ACCORD, LOAD AND OFFLOAD, PROCEED INTO LAVENDER ROAD, LOAD AND OFFLOAD, TURN LEFT INTO PAUL KRUGER OR MANSFIELD AVENUE, PROCEED AND TURN LEFT BOOM STREET, TURN RIGHT ANDRIES STREET, OFFLOAD ONLY, TURN RIGHT SCHEIDING STREET, OFFLOAD ONLY PROCEED TO BOSMAN STATION, OFFLOAD ONLY, PROCEED INTO BOSMAN STREET, TURN RIGHT BOOM STREET, PROCEED AND TURN RIGHT INTO BLOED STREET RETAIL PARK MAIN TAXI RANK.OFFLOAD AND LOAD.

RETURN ROUTE

FROM PRETORIA BLOED STREET RETAIL PARK MAIN TAXI RANK, LOAD, TURN RIGHT INTO BLOED STREET, PROCEED AND TURN RIGHT INTO PAUL KRUGER STREET, PROCEED AND TURN RIGHT INTO ONDERSTEPOORT ROAD (R566), TURN LEFT INTO R101, PROCEED TO BON ACCORD, LOAD AND OFFLOAD, PROCEED TO PYRAMID, OFFLOAD AND LOAD, PROCEED TO PETRONELLA, OFFLOAD AND LOAD, PROCEED AND TURN LEFT INTO DOUGLASRENS ROAD, TURN LEFT INTO KOPANONG TAXI RANK IN HAMMANSKRAAL, OFFLOAD ONLY, PROCEED INTO HERMAN STREET, TURN LEFT INTO R101, PROCEED AND TURN LEFT INTO KUDUBE AVENUE, OFFLOAD ONLY, PROCEED AND TURN RIGHT INTO JUBILEE ROAD, PROCEED AND TURN RIGHT INTO MABOPANE ROAD, PROCEED AND TURN LEFT TO ENTER TEMBA CITY/HAMMANSKRAAL MAIN TAXI RANK, OFFLOAD AND LOAD.

7.1.1.7. HAMMANSKRAAL/(TEMBA CITY) MAIN TAXI RANK (Origin), DENNEBOOM STATION MAIN TAXI RANK (Destination) - GPTSHHATO1402(1000NU1000PM00051778)FROM HAMMANSKRAAL/TEMBA CITY MAIN TAXI RANK, LOAD, TURN RIGHT INTO MABOPANE ROAD, PROCEED AND TURN LEFT INTO JUBILEE ROAD, LOAD ONLY, TURN LEFT INTO KUDUBE ROAD, PROCEED AND PASS HAMMANSKRAAL POLICE STATION, TURN RIGHT INTO R101, DO NOT LOAD UP TO DOUGLAS STREET, PROCEED TO PETRONELLA, OFFLOAD AND LOAD, PROCEED TO VASFONTEIN, OFFLOAD AND LOAD, TURN LEFT INTO WALLMANSTHALL ROAD, LOAD AND OFFLOAD, TURN RIGHT INTO N1 SOUTH, PROCEED AND OFFRAMP INTO WALLMANSTHALL PETROPORT, OFFLOAD AND LOAD, PROCEED BACK INTO N1 SOUTH, PROCEED AND OFFRAMP LEFT INTO ZAMBEZI ROAD, TURN RIGHT INTO KOOS DE LAREY ROAD, TURN RIGHT INTO BAVIANSPOORT ROAD OFFLOAD ONLY, PROCEED TO EASTLYN TAXI RANK, OFFLOAD ONLY, AND TURN LEFT INTO STORMVOEL ROAD, PROCEED INTO TSAMAYA ROAD, TURN RIGHT INTO WATLOO ROAD, PROCEED AND TURN RIGHT INTO ZASM STREET, PROCEED AND ENTER INTO DENNEBOOM TAXI RANK, OFFLOAD AND LOAD.

RETURN ROUTE:

FROM DENNEBOOM STATION MAIN TAXI RANK, LOAD, TURN LEFT INTO ZASM ROAD, TURN LEFT INTO WATLOO ROAD AND TURN LEFT INTO TSAMAYA ROAD, PROCEED INTO STORMVOEL ROAD, TURN RIGHT INTO BAVIANSPOORT ROAD, TURN LEFT INTO EASTLYN TAXI RANK, LOAD ONLY, PROCEED AND TURN RIGHT INTO BAVIANSPOORT ROAD, TURN RIGHT INTO STORMVOEL ROAD, TURN RIGHT TOWARDS NI NORTH AND LOAD, PROCEED INTO N1 NORTH, PROCEED AND OFFRAMP INTO WALLMANSTHALL PETROPORT, OFFLOAD AND LOAD, PROCEED BACK ONTO N1 NORTH, PROCEED AND OFFRAMP LEFT INTO WALLMANSTHALL ROAD, TURN RIGHT INTO R101, PROCEED TO VASFONTEIN, OFFLOAD AND LOAD, PROCEED AND TURN LEFT INTO DOUGLASRENS ROAD, PROCEED AND ENTER KOPANONG TAXI RANK, OFFLOAD ONLY, PROCEED INTO HERMAN STREET, TURN LEFT INTO R101, PROCEED AND OFFLOAD ONLY, TURN RIGHT INTO R101, PROCEED AND TURN LEFT INTO HERMAN STREET, TURN LEFT INTO R101, PROCEED AND TURN LEFT INTO PROCEED AND COMPANIANCE ROAD, OFFLOAD ONLY, PROCEED AND TURN RIGHT INTO R101, PROCEED INTO HERMAN STREET, TURN LEFT INTO R101, PROCEED AND TURN LEFT INTO HERMAN STREET, TURN LEFT INTO R101, PROCEED AND TURN LEFT INTO HERMAN STREET, TURN LEFT INTO R101, PROCEED AND TURN LEFT INTO HERMAN STREET, TURN LEFT INTO R101, PROCEED AND TURN LEFT INTO HERMAN STREET, TURN LEFT INTO R101, PROCEED AND TURN LEFT INTO TURN RIGHT INTO MABOPANE ROAD, OFFLOAD ONLY, AND TURN RIGHT INTO MABOPANE ROAD, OFFLOAD ONLY ALONG THE WAY, PROCEED AND TURN LEFT INTO TEMBA CITY/HAMMANSKRAAL MAIN TAXI RANK.

7.1.1.8. HAMMANSKRAAL(TEMBA CITY/KOPANONG) (Origin), PRETORIA(MARABASTAD/BELLE OMBRE) MAIN TAXI RANK (Destination) - GPTSHHATO1407(1000NU1001K100051779)FROM TEMBA CITY/HAMMANSKRAAL MAIN TAXI RANK, LOAD, TURN LEFT OR RIGHT INTO MABOPANE ROAD, TURN LEFT INTO JUBILEE ROAD, PROCEED OFFLOADING AND LOADING, TURN LEFT KUDUBE ROAD, TURN RIGHT INTO R101, PROCEED TO PETRONELLA, OFFLOAD AND LOAD, PROCEED TO VASFONTEIN, OFFLOAD AND LOAD, PROCEED TO PYRAMID, OFFLOAD AND LOAD, PROCEED TO BON ACCORD, OFFLOAD AND LOAD, PROCEED INTO LAVENDER STREET, TURN RIGHT INTO ONDERSTEPOORT ROAD, TURN LEFT INTO PAUL KRUGER STREET, OFFLOAD ONLY, PROCEED TO WONDERBOOM STATION, OFFLOAD ONLY, PROCEED AND TURN RIGHT INTO DF MALAN DRIVE, OFFLOAD ONLY, PROCEED AND TURN LEFT INTO BOOM STREET, OFFLOAD ONLY, PROCEED AND TURN LEFT INTO POTGITER STREET, PROCEED AND ENTER BELLE OMBRE MAIN TAXI RANK, OFFLOAD AND LOAD.

RETURN ROUTE:

FROM PRETORIA MARABASTAD/BELLE OMBRE MAIN TAXI RANK, LOAD, TURN RIGHT INTO SCHUBART STREET, TURN LEFT INTO BOOM STREET, PROCEED AND TURN LEFT INTO PAUL KRUGER STREET, PROCEED WITH PAUL KRUGER STREET OR MANSFIELD STREET, OFFLOAD AND LOAD, PROCEED AND TURN RIGHT INTO ONDERSTEPOORT ROAD (R566), TURN LEFT INTO R101, LOAD AND OFFLOAD, PROCEED TO BON ACCORD, OFFLOAD AND LOAD, PROCEED TO PYRAMID, OFFLOAD AND LOAD, PROCEED TO VASFONTEIN, OFFLOAD AND LOAD, PROCEED TO PETRONELLA, OFFLOAD AND LOAD, PROCEED AND TURN LEFT INTO DOUGLASRENS STREET, PROCEED AND ENTER KOPANONG TAXI RANK, OFFLOAD ONLY, PROCEED INTO HERMAN STREET, TURN LEFT INTO R101, PROCEED AND TURN LEFT INTO KUDUBE ROAD, OFFLOAD, PROCEED AND TURN RIGHT INTO JUBILLE ROAD, OFFLOAD ONLY, PROCEED OFFLOADING AND TURN RIGHT INTO MABOPANE ROAD, OFFLOAD ONLY, PROCEED AND ENTER HAMMANSKRAAL/TEMBA CITY MAIN TAXI RANK. OFFLOAD AND LOAD.

1) AOGPGP012765 6	7 2) MS MKHWEBANA 5107155415084	3) 20699 BUFFER ZONE, MAMELODI EAST, PTA, 0122 MAMELODI AMALGAMATED TAXI ASSOCIATION
4) not available	New OL	5) 1 x 15 (Seating)
6)		Gazette Number: GPGTSHW912 (18 Jul 2019)

7.1.) Proposed List of Routes

7.1.1.) Minibus taxi-type service

7.1.1.1. DENNEBOOM/MAMELODI EAST TAXI RANK (Origin), MARABASTAD VIA GEZINA/SOUTPAN/CHAMBELIN (Destination) - GPTSHMATA1903A1(1001MY1001IF00052044)FROM DENNEBOOM TAXI RANK, LOAD, TURN LEFT INTO TSAMAYA ROAD, PROCEED TO STORMVOEL, PROCEED AND TURN LEFT INTO SOUTPAN ROAD, PROCEED TO BLOED STREET, OFFLOAD ONLY, TURN RIGHT INTO JERUSALEM STREET, PROCEED AND ENTER JERUSALEM TAXI RANK, OFFLOAD AND LOAD ALL THE WAY.

RETURN ROUTE:

FROM JERUSALEM TAXI RANK, LOAD, TURN RIGHT INTO BOOM STREET, PROCEED TO DR SALVAGE, PROCEED TO SOUTPAN ROAD, PROCEED AND TURN LEFT INTO SOUTPAN, PROCEED INTO MICHAEL BRINK, PROCEED TO STORMVOEL, PROCEED TO MASAKHANE ROAD, PROCEED AND TURN RIGHT INTO ZASM STREET, TURN RIGHT INTO MASAKHANE STREET, PROCEED AND ENTER DENNEBOOM TAXI RANK, OFFLOAD AND LOAD ALL THE WAY.

7.1.1.2. DENNEBOOM STATION MAIN TAXI RANK (Origin), BOSMAN STATION TAXI RANK (Destination) -GPTSHMATA1902(1001MY1001K100052041)FROM DENNEBOOM STATION MAIN TAXI RANK, LOAD, PROCEED STRAIGHT INTO MASAKHANE ROAD, PROCEED STRAIGHT INTO WATLOO ROAD, PROCEED STRAIGHT INTO WATERMEYER ROAD, PROCEED AND TURN RIGHT INTO N4 WEST, PROCEED STRAIGHT INTO PRETORIUS STREET, PROCEED AND TURN LEFT INTO GORDON ROAD, LOAD AND OFFLOAD, PROCEED AND TURN RIGHT INTO DUNCAN STREET, OFFLOAD ONLY, PROCEED AND TURN RIGHT INTO LYNWOOD ROAD, LOAD AND OFFLOAD, PROCEED AND TURN RIGHT INTO PARK STREET, OFFLOAD, PROCEED AND PASS LOFTUS STADIUM, PROCEED AND TURN LEFT INTO ANDRIES STREET OFFLOAD PROCEED AND TURN RIGHT INTO BOSMAN STATION MAIN TAXI RANK, LOAD AND OFFLOAD.

RETURN USING SAME ROUTE:

7.1.1.3. DENNEBOOM STATION MAIN TAXI RANK (Origin), PRETORIA BLOED STREET MAIN TAXI RANK (Destination) -GPTSHMATA1901(1001MY10010L00052037)FROM DENNEBOOM/MAMELODI EAST TAXI RANK, LOAD, TURN LEFT INTO TSAMAYA ROAD,PROCEED TO WATLOO ROAD, TURN RIGHT INTO OLD PRETORIA ROAD, PROCEED INTO CHURCH STREET, PROCEED AND TURN LEFT INTO PRINSLOO STREET,TURN RIGHT INTO PRETORIUS STREET, TURN RIGHT INTO VANDER WALT STREET, PROCEED AND TURN RIGHT INTO BLOED STREET TAXI RANK, OFFLOAD AND LOAD. OFFLOAD AND LOAD ALL THE WAY.

RETURN ROUTE:

FROM BLOED STREET MAIN TAXI RANK, LOAD, TURN RIGHT INTO PRINSLOO STREET, PROCEED AND TURN LEFT INTO VERMELEUN STREET, PROCEED INTO CHURCH STREET, PROCEED TO OLD PRETORIA ROAD, PROCEED AND TURN LEFT INTO WATLOO ROAD, TURN INTO ZASM STREET, TURN INTO MASAKHANE ROAD, PROCEED AND ENTER DENNEBOOM/ MAMELODI EAST TAXI RANK, OFFLOAD AND LOAD ALL THE WAY.

7.1.1.4. DENNEBOOM/MAMELODI EAST TAXI RANK (Origin), MARABASTAD VIA GEZINA/SOUTPAN/CHAMBELIN (Destination) - GPTSHMATA1903A3(1001MY1001IF00052051)FROM MAMELODI EAST TAXI RANK, LOAD, TURN LEFT INTO TSAMAYA ROAD, TURN RIGHT INTO CROSS ROAD, PROCEED INTO LEDWABA STREET, PROCEED INTO SIBANDA STREET, TURN RIGHT INTO TSAMAYA ROAD, PASS DENNEBOOM TAXI RANK, PROCEED TO STORMVEOL ROAD, PROCEED TO MICHAEL BRINK STREET, TURN LEFT INTO D.F. MALAN, TURN RIGHT INTO H.F VERWOED DRIVE, PROCEED AND TURN RIGHT INTO DR SALVAGE ROAD, PROCEED TURN LEFT INTO

BLOED STREET, PROCEED TURN RIGHT INTO JERUSALEM STREET, PROCEED AND ENTER JERUSALEM TAXI RANK, OFFLOAD AND LOAD ALL THE WAY.

RETURN ROUTE:

FROM JERUSALEM TAXI RANK, LOAD, PROCEED TO BOOM STREET, PROCEED AND TURN LEFT INTO DR SALVAGE STREET, PROCEED AND TURN LEFT INTO VOORTREKKER ROAD, PROCEED TURN RIGHT INTO FREDERIKA STREET, PROCEED AND TURN RIGHT INTO FRATES STREET, PROCEED AND TURN LEFT INTO MICHAEL BRINK, PROCEED TO STORMVOEL ROAD, PROCEED AND TURN RIGHT INTO MASAKHANE ROAD, PROCEED INTO TSAMAYA ROAD, TURN LEFT INTO SIBANDA STREET, TURN RIGHT INTO LEDWABA STREET, PROCEED INTO CROSS ROAD, PROCEED AND TURN LEFT INTO TSAMAYA ROAD, PROCEED AND ENTER MAMELODI EAST TAXI RANK, OFFLOAD AND ALL THE WAY.

7.1.1.5. DENNEBOOM\MAMELODI MAIN TAXI RANK (Origin), PRETORIA CBD (Destination) -GPTSHMATA1901A1(1001MY1001OL00052038)ALTERNATIVE 1. FROM DENNEBOOM STATION MAIN TAXI RANK, PROCEED AND JOIN PRETORIUS STREET, COLBAYN, PROCEED AND TURN LEFT INTO HEMILTON ROAD, TURN RIGHT IN EASLYN STREET, PROCEED TO SUNNYSIDE, JOIN SKINNER STREET, TURN RIGHT VAN DER WALT STRET, PROCEED INTO BLOED STREET, PROCEED TO BLOED STREET MAIN TAXI RANK, OFFLOAD ONLY,

RETURN ROUTE:

FROM BLOED STREET MAIN TAXI RANK, TURN RIGHT INTO BOOM STREET, TURN RIGHT INTO PRINSLOO STREET, LOAD, PROCEED AND TURN LEFT INTO SCHOEMAN STREET, PROCEED STRAIGHT INTO N4 EAST, TURN LEFT INTO WATERMEYER STREET, PROCEED STRAIGHT INTO WATLOO ROAD, PROCEED AND TURN LEFT INTO ZASM STREET, PROCEED AND TURN RIGHT INTO MASAKHANE STREET, PROCEED AND ENTER DENNEBOOM STATION MAIN TAXI RANK. OFFLOAD AND LOAD.

7.1.1.6. DENNEBOOM/MAMELODI EAST TAXI RANK (Origin), MARABASTAD VIA GEZINA/SOUTPAN/CHAMBELIN (Destination) - GPTSHMATA1903(1001MY1001IF00052042)(A) FROM DENNEBOOM TAXI RANK, LOAD, TURN LEFT INTO TSAMAYA ROAD, PROCEED TO STORMVEOL ROAD, PROCEED TO MICHAEL BRINK STREET, TURN LEFT INTO D.F. MALAN, TURN RIGHT INTO H.F VERWOED DRIVE, PROCEED AND TURN RIGHT INTO DR SALVAGE ROAD, PROCEED TURN LEFT INTO BLOED STREET, PROCEED TURN RIGHT INTO JERUSALEM STREET, PROCEED AND ENTER JERUSALEM TAXI RANK, OFFLOAD AND LOAD ALL THE WAY.

RETURN ROUTE:

FROM JERUSALEM TAXI RANK, LOAD, PROCEED TO BOOM STREET, PROCEED AND TURN LEFT INTO DR SALVAGE STREET, PROCEED AND TURN LEFT INTO VOORTREKKER ROAD, PROCEED TURN RIGHT INTO FREDERIKA STREET, PROCEED AND STURN RIGHT INTO FRATES STREET, PROCED AND TURN LEFT INTO MICHAEL BRIK, PROCEED TO STORMVOEL ROAD, PROCEED AND TURN RIGHT INTO MASAKHANE ROAD, PROCEED AND TURN RIGHT INTO ZASM STREET, TURN RIGHT INTO MASAKHANE STREET, PROCEED AND ENTER DENNEBOOM TAXI RANK, OFFLOAD AND LOAD ALL THE WAY.

7.1.1.7. DENNEBOOM/MAMELODI EAST TAXI RANK (Origin), MARABASTAD VIA GEZINA/SOUTPAN/CHAMBELIN (Destination) - GPTSHMATA1903A2(1001MY1001IF00052045)FROM DENNEBOOM TAXI RANK, TURN RIGHT INTO TSAMAYA ROAD, PROCEED TO STORMVOEL ROAD,PROCEED TO MICHAEL BRINK, TURN LEFT INTO CHAMBERLIAN ROAD, PROCEED TURN RIGHT INTO SOUTPAN ROAD,PROCEED TO BLOED STREET, OFFLOAD ONLY, TURN RIGHT INTO JERUSALEM STREET, PROCEED AND ENTER JERUSALEM TAXI RANK, OFFLOAD AND LOAD ALL THE WAY.

RETURN ROUTE:

FROM JERUSALEM TAXI RANK, LOAD, TURN RIGHT INTO BOOM STREET, PROCEED TO DR SALVAGE, PROCEED TO SOUTPAN ROAD, PROCEED AND TURN LEFT INTO SOUTPAN, PROCEED TO STORMVOEL, PROCEED TO MASAKHANE ROAD, PROCEED AND TURN RIGHT INTO ZASM STREET, TURN RIGHT INTO MASAKHANE STREET, PROCEED AND ENTER DENNEBOOM TAXI RANK, OFFLOAD AND LOAD ALL THE WAY

7.1.1.8. DENNEBOOM/MAMELODI EAST TAXI RANK (Origin), MARABASTAD VIA GEZINA/SOUTPAN/CHAMBELIN (Destination) - GPTSHMATA1903A4(1001MY1001IF00052052)FROM MAMELODI EAST TAXI RANK, LOAD, TURN LEFT INTO TSAMAYA ROAD, TURN RIGHT INTO CROSS ROAD, PROCEED INTO LEDWABA STREET, PROCEED INTO SIBANDA STREET, TURN RIGHT INTO TSAMAYA ROAD, PASS DENNEBOOM TAXI RANK, PROCEED TO STORMVEOL ROAD, TURN LEFT INTO SOUTPAN ROAD, PROCEED TO DR SALVAGE ROAD, PROCEED STRAIGHT INTO BLOED STREET, OFFLOAD AND LOAD, PROCEED AND TURN RIGHT INTO JERUSALEM STREET, PROCEED AND ENTER MARABASTAD MAIN TAXI RANK, OFFLOAD AND LOAD.

RETURN USING SAME ROUTE

236 No. 42580

7.1.1.9. DENNEBOOM/MAMELODI EAST TAXI RANK (Origin), WOODLOANDS/MORELETA EAST TEMPORARY ALLOCATED TAXI RANK (Destination) - GPTSHMATA1923(1001MY1205MW00052116)FROM DENNEBOOM/MAMELODI EAST TAXI RANK LOAD, PROCEED AND JOIN MASAKHANE ROAD, TURN LEFT INTO SIMON VER MOOTEN ROAD DROP OFF AND LOAD, PROCEED AND TURN LEFT INTO OLD PRETORIA ROAD DROP OFF AND LOAD, PROCEED TURN RIGHT INTO LIBERTAS ROAD DROP OFF AND LOAD, PROCEED TURN LEFT INTO STELLENBERG AVENUE DROP OFF AND LOAD, PROCEED AND TURN RIGHT INTO HANS STRYDOM ROAD DROP OFF AND LOAD, PROCEED AND TURN LEFT INTO OLYMPUS DRIVE DROP OFF AND LOAD, PROCEED AND JOIN DEVILLE BOIS MARVIL DRIVE DROP OFF AND LOAD, PROCEED AND PROCEED AND TURN RIGHT UPTO OLIVEWOOD CENTRE DROP OFF AND LOAD, PROCEED STRAIGHT UPTO ELARDUS PARK SHOPPING CENTRE DROP OFF AND LOAD.

RETURN BACK THE SAME ROUTE, DROP OFF AND LOAD.

7.1.1.1 DENNEBOOM/MAMELODI EAST TAXI RANK (Origin), ERASMUS KLOOF TAXI RANK (Destination) -GPTSHMATA1919(1001MY10011Q00052099)FROM DENNEBOOM/MAMELODI EAST TAXI RANK LOAD, PROCEED INTO MASAKHANE ROAD, TURN LEFT INTO SIMON VER MOOTEN ROAD DROP OFF AND LOAD, PROCEED STRAIGHT AND TURN LEFT INTO LYNWOOD ROAD DROP OFF AND LOAD, TURN RIGHT INTO HANS STRYDOM ROAD DROP OFF AND LOAD, PROCEED AND TURN LEFT INTO DELFY STREET DROP OFF AND LOAD, PROCEED AND TURN RIGHT INTO RUBEN STEIN ROAD DROP OFF AND LOAD, PROCEED STRAIGHT INTO ERASMUS KLOOF TAXI RANK DROP OFF AND LOAD.

RETURN BACK THE SAME ROUTE, AND DROPPING OFF AND LOAD.

7.1.1.1 DENNEBOOM/MAMELODI EAST TAXI RANK (Origin), SILVERLAKE TEMORARY ALLOCATED TAXI RANK (Destination) - GPTSHMATA1920A1(1001MY1000MM00052113)FROM DENNEBOOM/MAMELODI EAST TAXI RANK LOAD, PROCEED INTO MASAKHANE ROAD, PROCEED AND JOIN SIMON VER MOOTEN ROAD DROP OFF AND LOAD, PROCEED AND TURN LEFT INTO OLD PRETORIA ROAD DROP OFF AND LOAD, PROCEED AND TURN RIGHT INTO LIBERTAS ROAD DROP OFF AND LOAD, PROCEED AND TURN LEFT INTO STELLENBERG ROAD DROP OFF AND LOAD, PROCEED AND PASS HANSDRIJDOM ROAD, PROCEED INTO TRADE CENTRE DROP OFF AND LOAD.

RETURN BACK THE SAME ROUTE, DROP OFF AND LOAD.

7.1.1.1 DENNEBOOM/MAMELODI EAST TAXI RANK (Origin), ELARDUSPARK VIA MORELETA PARK TEMPORARY ALLOCATED TAXI RANK (Destination) - GPTSHMATA1922(1001MY1205MT00052115)FROM DENNEBOOM/MAMELODI EAST TAXI RANK LOAD, PROCEED AND JOIN MASAKHANE ROAD, PROCEED AND JOIN WATLOO ROAD, PROCEED AND JOIN WATER MEYER STREET DROP OFF AND LOAD, PROCEED AND TURN RIGHT INTO CUSSONIA STREET DROP OFF AND LOAD, PROCEED AND TURN LEFT INTO MEIRING NAUDE STREET DROP OFF AND LOAD, PROCEED AND CROSS LYNWOOD ROAD, PROCEED STRAIGHT INTO N1 SOUTH, PROCEED STRIAGHT AND TURN LEFT INTO DELMAS OFF RAMP, TURN RIGHT INTO ELARDUS PARK SHOPPING CENTRE DROP OFF AND LOAD.

RETURN BACK THE SAME ROUTE, DROP OFF AND LOAD.

7.1.1.1 DENNEBOOM/MAMELODI EAST TAXI RANK (Origin), ONBEKEND/WELBEKEND TEMPORARY ALLOCATED TAXI RANK (Destination) - GPTSHMATA1924(1001MY1205UD00052118)FROM DENNEBOOM/MAMELODI EAST TAXI RANK LOAD, PROCEED AND JOIN MASAKHANE ROAD, PROCEED AND JOIN SIMON VER MOOTEN ROAD DROP OFF AND LOAD, PROCEED AND TURN LEFT INTO LYWOOD ROAD DROP OFF AND LOAD, PROCEED AND TURN RIGHT INTO HANS STRYDOM ROAD DROP OFF AND LOAD, PROCEED AND TURN LEFT INTO GARSFONTEIN ROAD DROP OFF AND LOAD, PROCEED AND PASS PRETORIA EAST HOSPITAL DROP OFF AND LOAD, PASS WOODLANDS BOULEVARD, MOOIKLOOF, RIETFONTIEN, GROOTFONTEIN, TIERPOORT, PROCEED AND TURN LEFT INTO R25 TO BRONKHORSPRUIT, PROCEED AND TURN LEFT INTO M6(LYNWOOD ROAD) DROP OFF AND LOAD.

RETURN BACK THE SAME ROUTE, DROP OFF AND LOAD.

7.1.1.1 DENNEBOOM/MAMELODI EAST TAXI RANK (Origin), CONSTANTIA PARK TEMPORARY ALLOCATED TAXI RANK (Destination) - GPTSHMATA1921(1001MY1205OE00052114)FROM DENNEBOOM/MAMELODI EAST TAXI RANK LOAD, PROCEED AND JOIN MASAKHANE ROAD, PROCEED AND JOIN SIMON VER MOOTEN ROAD DROP OFF AND LOAD, PROCEED AND TURN RIGHT INTO LYNWOOD ROAD DROP OFF AND LOAD, PROCEED AND TURN LEFT INTO GENERAL LOUIS BOTHA AVENUE DROP OFF AND LOAD, PROCEED STRAIGHT AND TURN LEFT INTO ATTER BURY ROAD DROP OFF AND LOAD, PROCEED TURN RIGHT INTO JAQUELINE STREET DROP OFF AND LOAD, PROCEED TURN LEFT INTO SERENE STREET DROP OFF AND LOAD, PROCEED AND TURN LEFT INTO SERENE STREET DROP OFF AND LOAD, PROCEED AND TURN LEFT INTO SERENE STREET DROP OFF AND LOAD, PROCEED AND TURN LEFT INTO SERENE STREET DROP OFF AND LOAD, PROCEED AND TURN LEFT INTO SERENE STREET DROP OFF AND LOAD, PROCEED AND TURN LEFT INTO DUVERNOY STREET DROP OFF AND LOAD, PROCEED AND TURN LEFT INTO CONSTANTIA PARK TEMPORARY ALLOCATED TAXI RANK DROP OFF AND LOAD.

RETURN BACK THE SAME ROUTE, DROP OFF AND LOAD.

7.1.1.1 DENNEBOOM/MAMELODI EAST TAXI RANK (Origin), SILVERLAKE TEMORARY ALLOCATED TAXI RANK (Destination) - GPTSHMATA1920(1001MY1000MM00052112)FROM DENNEBOOM/MAMELODI EAST TAXI RANK LOAD, PROCEED AND JOIN MASAKHANE ROAD, PROCEED AND JOIN SIMON VER MOOTEN ROAD DROP OFF AND LOAD, PROCEED AND TURN LEFT INTO LYNWOOD ROAD DROP OFF AND LOAD, PROCEED AND PASS HANSDRIJDOM ROAD, PROCEED STRAIGHT INTO SILVERLAKE TEMPORARY ALLOCATED TAXI RANK DROP OFF AND LOAD.

RETURN

FROM SILVERLAKE TEMPORARY ALLOCATED TAXI RANK LOAD, PROCEED AND JOIN LYNWOOD ROAD, PROCEED STRAIGHT AND TURN RIGHT INTO SIMON VER MOOTEN ROAD DROP OFF AND LOAD, PROCEED AND JOIN ZASAM STREET DROP OFF AND LOAD, PROCEED AND TURN RIGHT INTO MASAKHANE ROAD, PROCEED INTO DENNEBOOM/MAMELODI EAST TAXI RANK.

7.1.1.1 DENNEBOOM/MAMELODI EAST TAXI RANK (Origin), WATERKLOOF VIA LYNWOOD ROAD (BROOKLYN SHOPPING CENTRE) (Destination) - GPTSHMATA1918(1001MY1205O400052098)FROM DENNEBOOM/MAMELODI EAST TAXI RANK LOAD, PROCEED INTO MASAKHANE ROAD, PROCEED AND JOIN WATLOO ROAD, PROCEED AND JOIN WATER MEYER ROAD DROP OFF AND LOAD, PROCEED AND JOIN LYNBURG STREET DROP OFF AND LOAD, PROCEED AND TURN LEFT INTO GLENWOOD ROAD DROP OFF AND LOAD, TURN RIGHT INTO LYNWOOD ROAD DROP OFF AND LOAD, PROCEED STRAIGHT AND TURN LEFT INTO DUNCAN ROAD DROP OFF AND LOAD, TURN LEFT INTO CROWN STREET DROP OFF AND LOAD, PROCEED AND TURN RIGHT INTO BROOKLYN SHOPPING CENTRE DROP OFF AND LOAD.

RETURN BACK THE SAME ROUTE, DROP OFF AND LOAD.

- 7.1.1.1 DENNEBOOM STATION MAIN TAXI RANK (Origin), LION BRIDGE\MOTIMALENYORA\EXT 4 TEMPORARY ALLOCATED TAXI RANK (Destination) - GPTSHMATA1910(1001MY1001MY00052076)FROM DENNEBOOM STATION MAIN TAXI RANK .TURN RIGHT INTO TSAMAYA ROAD PROCEED AND TURN RIGHT INTO PHIRI STREET PROCEED TURN LEFT INTO HINTER LAND DRIVE PROCEED AND TURN LEFT INTO BROADWAY DRIVE ,PROCEED AND JOIN PHATUDI STREET,PROCEED TURN LEFT INTO TSAMAYA ROAD ,PROCEED NAD TURN LEFT INTO THE DENNEBOOM MAIN TAXI RANK.DROP OFF AND LOAD.
- 7.1.1.1 DENNEBOOM STATION MAIN TAXI RANK (Origin), MAHUBE\EXT10\EXT17 TEMPORARY ALLOCATED TAXI RANK (Destination) - GPTSHMATA1912(1001MY1000NP00052081)FROM DENNEBOOM STATION MAIN TAXI RANK .TURN RIGHT INTO TSAMAYA ROAD PROCEED AND TURN RIGHT INTO MALULEKE STREET, JOIN HANS STRYDOM,TURN LEFT IN TSAMAYA ROAD PROCEED AND TURN LEFT INTO DENNEBOOM STATION MAIN TAXI RANK.
- 7.1.1.1 DENNEBOOM STATION MAIN TAXI RANK (Origin), SANDS\KUBONE TEMPORARY ALLOCATED TAXI RANK (Destination) - GPTSHMATA1914(1001MY138AP600052094)FROM DENNEBOOM STATION MAIN TAXI RANK .TURN LEFT INTO TSAMAYA ROAD ,TURN RIGHT INTO MAKHUBELA STREET,DROP OFF AND LOAD ,JOIN KUBONE STREET,PROCEED INTO H.M PITJE STREET,TURN LEFT INTO TSOMO STREET DROP OFF AND LOAD,PROCEED TO BALEBOGENG CENTRE,DROP OFF AND LOAD.

RETURN BACK USING THE SAME ROUTES.

7.1.1.2 DENNEBOOM/MAMELODI EAST TAXI RANK (Origin), WATERKLOOF VIA HYPERAMA (INFORMALTAXI RANK) (Destination) - GPTSHMATA1917(1001MY1205O400052097)FROM DENNEBOOM/MAMELODI EAST TAXI RANK LOAD, PROCEED INTO MASAKHANE ROAD, DROP OFF AND LOAD PROCEED AND JOIN WATLOO ROAD, DROP OFF AND LOAD, PROCEED AND JOIN WATER MEYER STREET, DROP OFF AND LOAD, TURN LEFT INTO GLENWOOD ROAD, DROP OFF AND LOAD PROCEED AND TURN RIGHT INTO INGERSOL ROAD DROP OFF AND LOAD, PROCEED AND JOIN LOIS AVENUE DROP OFF AND LOAD, PROCEED STRAIGHT AND TURN RIGHT INTO HYPERAMA SHOPPING CENTRE DROP OFF AND LOAD.

RETURN BACK THE SAME ROUTE TO DENNEBOOM/ MAMELODI EAST TAXI RANK DROP OFF AND LOAD.

7.1.1.2 DENNEBOOM STATION MAIN TAXI RANK (Origin), NEW ROAD\B3 TEMPORARY ALLOCATED TAXI RANK (Destination) - GPTSHMATA1915(1001MY13743Y00052095)FROM DENNEBOOM STATION MAIN TAXI RANK LOAD, TURN LEFT INTO TSAMAYA ROAD ,TURN RIGHT INTO MAKHUBELA STREET, DROP OFF AND LOAD,TURN LEFT INTO SHABANGU STREET, DROP OFF AND LOAD, TURN RIGHT INTO SIBANDA STREET, DROP OFF AND LOAD, PROCEED AND TURN RIGHT INTO MASEHLE STREET, DROP OFF AND LOAD, TURN RIGHT INTO KUBONE

STREET, DROP OFF AND LOAD,

RETURN

FROM KUBONE STREET, PROCEED INTO MAKHUBELA STREET, DROP OFF AND LOAD, PROCEED AND TURN LEFT INTO TSAMAYA ROAD, DROP OFF AND LOAD, TURN RIGHT INTO DENNEBOOM STATION MAIN TAXI RANK.DROP OFF AND LOAD.

7.1.1.2 DENNEBOOM STATION MAIN TAXI RANK (Origin), SANDS\MASEKO TEMPORARY ALLOCATED TAXI RANK (Destination) - GPTSHMATA1913(1001MY138EEQ00052086)FROM DENNEBOOM STATION MAIN TAXI RANK .TURN RIGHT INTO TSAMAYA ROAD PROCEED AND TURN LEFT INTO DR REBEIRO DRIVE, TURN RIGHT INTO SHABANGU STREET, AND PROCEED PASS MASEKO SHOPPING CENTRE, PROCEED AND JOIN TSOMO STREET, TURN LEFT INTO SIBANDA STREET, DROP OFF AND LOAD PROCEED TO WATERKLOOF STREET.THEN JOIN TSAMAYA ROAD, DROP OFF AND LOAD, THE PROCEED TO DENNEBOOM STATION MAIN TAXI RANK,

RETURN BACK USING THE SAME ROUTES.

7.1.1.2 DENNEBOOM STATION MAIN TAXI RANK (Origin), PHASE 5\RDP\LUSAKA\EXT1\EXT 5 TEMPORARY ALLOACTED TAXI RANK (Destination) - GPTSHMATA1911(1001MY1205RN00052079)FROM DENNEBOOM STATION MAIN TAXI RANK .TURN RIGHT INTO TSAMAYA ROAD PROCEED AND TURN RIGHT INTO SHILOBANE STREET DROP OFF AND LOAD,PROCEED TURN LEFT INTO HANS STRYDOM ROAD,PROCEED AND TURN RIGHT INTO HECTOR PIETERSON DRIVE DROP OFF AND LOAD.

RETURN BACK USING THE SAME ROUTES.

7.1.1.2 DENNEBOOM STATION MAIN TAXI RANK (Origin), SHELL GARAGE\PHOMOLONG\EXT 6 TEMPORARY ALLOCATED TAXI RANK (Destination) - GPTSHMATA1909(1001MY1000GX00052075)FROM DENNEBOOM STATION MAIN TAXI RANK, LOAD, TURN RIGHT INTO TSAMAYA ROAD PROCEED AND TURN RIGHT INTO HINTER LAND DRIVE PROCEED AND PASS HANS STRYDOM ROAD, DROP OFF AND LOAD,PROCEED AND CHANGE INTO MOHWELERENG STREET PROCEED UP TO HANS STRYDOM ROAD DROP OFF AND LOAD.

RETURN1:

FROM MAHWELERENG TURN LEFT INTO HANS STRYDOM ROAD, PROCEED TURN RIGHT INTO HINTER LAND DRIVE, PROCEED TURN LEFT INTO TSAMAYA ROAD PROCEED TURN LEFT INTO DENNEBOOM MAIN TAXI RANK, DROP OFF AND LOAD.

7.1.1.2 NELLMAPIUS MAIN TAXI RANK (Origin), PRETORIA BLOED STREET MAIN TAXI RANK (Destination) -GPTSHMATA1907A1(1000PN10010L00052073)FROM NELLMIPIUS TAXI RANK, LOAD, PROCEED ALWYN STREET, TURN RIGHT INTO OLD PRETORIA ROAD, PROCEED TRURN RIGHT INTO SILVERTON OAKLAND ROAD, PROCEED TO STORMVOEL ROAD, PROCEED TO MICHAEL BRINK ROAD, PROCEED AND TURN LEFT INTO H.F. VERWOED DRIVE, PROCEED AND TURN RIGHT INTO DOCTOR SAVAGE ROAD, PROCEDD TO BLOED STREET RANK OFFLOAD AND LOAD ALL THE WAY.

RETURN ROUTE:

FROM BLOED STREET TAXI RANK, TURN RIGHT INTO BOOM STREET, PROCEED TO DR SALVAGE ROAD, TURN LEFT INOT VOORTREKKER ROAD, PROCEED TURN RIGHT INTO FREDERIKA STREET, PROCEED AND TURN RIGHT INTO FRATES DRIVE, TURN LEFT INTO MICHAEL BRINK STREET, PROCEED TO STORMVOEL ROAD, PROCEED AND TURN RIGHT INTO SILVERTON AUCKLAND ROAD, PROCEED AND TURN RIGHT INTO PRETORIA ROAD, PROCEED AND TURN LEFT INTO ALWYN ROAD, PROCEED AND ENTER NELLMAPIUS TAXI RANK, OFFLOAD AND LOAD ALL THE WAY.

7.1.1.2 NELLMAPIUS MAIN TAXI RANK (Origin), PRINSLOO TEMPORARY ALLOCATED TAXI RANK (Destination) -GPTSHMATA1905(1000PN1000LT00052070)FROM NELLMAPIUS MAIN TAXI RANK, LOAD, PROCEED TO ALWYN STREET, TURN RIGHT INTO OLD PRETORIA ROAD, PROCEED TO CHURCH STREET, PROCEED AND TUR NLEFT IJNTO PRINSLOO STREET, TURN RIGHT INTO PRETORIA STREET, PROCEED AND TURN RIGHT INTO VANDERWALT STREET, PROCEED TO BLOED TAXI RANK, OFFLOAD, PROCEED AND TURN RIGHT INTO BOOM STREET, PROCEED INTO PRINSLOO STREET, AND ENTER PRINSLOO STREET TEMPORARY RANK, OFFLOAD AND LOAD ALL THE WAY.

RETURN ROUTE:

FROM PRINSLOO STREET TEMPORARY TAXI RANK, LOAD, PROCEED AND TURN LEFT INTO CHURCH STREET, PROCEED TO OLD PRETORIA ROAD, PROCEED AND TURN LEFT INTO ALWYN STREET, AND ENTER NELLMAPIUS TAXI RANK, OFFLOAD AND LOAD ALL THE WAY.

7.1.1.2 NELLMAPIUS MAIN TAXI RANK (Origin), PRETORIA BLOED STREET MAIN TAXI RANK (Destination) -GPTSHMATA1907(1000PN10010L00052072)FROM NELLMIPIUS TAXI RANK, LOAD, PROCEED INTO ALWYN STREET, TURN RIGHT INTO OLD PRETORIA ROAD, PROCEED AND TURN LEFT INTO WATERMEYER ROAD, PROCEED AND TURN RIGHT INTO N4 WEST, PROCEED TO PRETORIA STREET, PROCEED AND TURN RIGHT INTO BEATRICE STREET, PROCEEDAND TURN LEFT INTO DR SALVAGE ROAD, PROCEED TO BLOED STREET, OFFLOAD AND LOAD ALL THE WAY.

RETURN ROUTE:

FROM BLOED STREET, LOAD, TURN RIGHT INTO BOOM STREET, PROCEED AND TURN RIGHT INTO PRINSLOO STREET, PROCEED AND TURN RIGHT INOT PRINSLOO STREET, PROCEED AND TURN LEFT INTO WATERMEYER ROAD, PROCEED AND TURN RIGHT INTO PRETORIA ROAD, PROCEED AND TURN LEFT INTO ALWYN STREET, PROCEED AND ENTER NELLMAPIUS TAXI RANK, OFFLOAD AND LOAD ALL THE WAY.

7.1.1.2 DENNEBOOM STATION MAIN TAXI RANK (Origin), BUFFERZONE/IKAGENG/PHOMOLONG/MAMELODI EXTENSION 6 TEMPORARY ALLOCATED TAXI RANK (Destination) -GPTSHMATA1908(1001MY1000GX00052074)FROM DENNEBOOM STATION MAIN TAXI RANK, LOAD, TURN RIGHT INTO TSAMAYA ROAD PROCEED INTO SERAPENG STREET, PASS MAMELODI DAY HOSPITAL PROCEED ,TURN LEFT INTO MOTIMALENYORA STREET, DROP OFF AND LOAD,PROCEED AND TURN RIGHT INTO POLOMETSI STREET, DROP OFF AND LOAD,TURN RIGHT INTO MOLOKOLOKO STREET DROP OFF AND LOAD ,PROCEED TURN RIGHT INTO HINTER LAND DRIVE,PROCEED AND PASS HANS STRYDOM ROAD, DROP OFF AND LOAD,PROCEED AND CHANGE INTO MOHWELERENG STREET PROCEED UP TO HANS STRYDOM ROAD DROP OFF AND LOAD.

RETURN BACK USING THE SAME ROUTES LOAD.

7.1.1.2 NELLMAPIUS MAIN TAXI RANK (Origin), BOSMAN STATION TAXI RANK (Destination) -GPTSHMATA1906(1000PN10012J00052071)FROM NELLMAPIUS TAXI RANK, LOAD, PROCEED TO ALWYN STREET, TURN LEFT INTO LESEDI STREET, PROCEED TO OLD PRETORIA ROAD, TURN LEFT INTO SIMON VERMOTEN, PROCEED AND TURN RIGHT INTO N4, PROCEED TO PRETORIUS STREET, TURN LEFT INTO PAUL KRUGER STREET,TURN RIGHT INTO SCHIDING STREET,PROCEED TO BOSMAN STATION, OFFLOAD,

RETURN BY TURNING RIGHT INTO JACOB MAREE STREET, TURN RIGHT INTO SCHOEMAN STREET, BACK INTO N4 EAST, PROCEED TURN LEFT INTO SIMON VERMOTEN, PROCEED AND TURN RIGHT INTO OLD PRETORIA ROAD, PROCEED AND ENTER NELLMAPIUS TAXI RANK, OFFLOAD AND LOAD ALL THE WAY.

7.1.1.3 NELLMAPIUS TAXI RANK (Origin), MARABASTAD\JERUSELEM TAXI RANK (Destination) -GPTSHMATA1904(1000PO1001IF00052069)FROM NELLMAPIUS TOWNSHIP MAIN TAXI RANK, LOAD, PROCEED TO ALWYN STREET, TURN RIGHT INTO OLD PRETORIA STREET,TURN RIGHT INTO HANS STRYDOM, TURN RIGHT INTO N4 WEST,PROCEED TO PRETORIUS STREET, PROCEED AND TURN RIGHT INTO BOSMAN STREET,PROCEED TURN LEFT INTO BLOEDSTREET, PROCEED TURN RIGHT INTO JERUSALEM STREET, PROCEED AND ENTER JERUSALEM TAXI RANK, OFFLOAD AND LOAD.

RETURN ROUTE:

FROM JERUSALEM TAXI RANK, LOAD, PROCEED TO BOOM STREET, PROCEED AND TURN RIGHTY INTO ANDRIES STREET, PROCEED AND TUR NLEFT INTO SCHOEMAN STREET, PROCEED TO N2 EAST, PROCEED, TURN HANS STRYDOM STREET, PROCEED AN D TURN LEFT INTO OLD PRETORIA ROAD, PROCEED AND TURN ALWYN STREET, PROCEED AND ENTER NELLMAPIUS TOWN, OFFLAOD AND LOAD ALL THE WAY.

7.1.1.3 DENNEBOOM/MAMELODI EAST TAXI RANK (Origin), WONDERBOOM STATION/WONDERPARK/ROSSLYN (Destination) - GPTSHMATA1931A1(1001MY1000N900052125)FROM DENNEBOOM/MAMELODI EAST TAXI RANK LOAD, INTO TSAMAYA ROAD PROCEED AND JOIN STORMVOEL PROCEED TURN RIGHT INTO N1 TO PIETERSBURG PROCEED TURN LEFT INTO ZAMBESI DRIVE PROCEED PASS KOLONADE, SINOVILLE PROCEED AND TURN RIGHT INTO LAVENDER ROAD, TURN LEFT INTO ONDERSTEPOORT, PROCEED AND PASS AKASIA, PROCEED AND JOIN BRITS ROAD PROCEED AND JOIN ROSSELYN ROAD, PROCEED STRAIGHT INTO ROSSLYN TAXI RANK DROP OFF AND LOAD.

RETURN BACK THE SAME ROUTE. DROP OFF AND LOAD.

7.1.1.3 DENNEBOOM STATION MAIN TAXI RANK (Origin), EKANGALA TEMPORARY ALLOCATED TAXI RANK (Destination) - GPTSHMATA1929(1001MY1201D410052123)FROM DENNEBOOM STATION LOAD, TURN RIGHT INTO TSAMAYA ROAD, PROCEED AND TURN LEFT INTO BAVIAAN ROAD,PROCEED AND RIGHT INTO CULLINAN ROAD, PROCEED AND PASS CULLINAN SHOPPING CENTRE, PROCEED AND TURN LEFT INTO BRONKORSPRUIT ROAD, PROCEED AND TURN RIGHT INTO EKANGALA TAXI RANK, OFFLOAD AND LOAD.

RETURN SAME ROUTE

7.1.1.3 DENNEBOOM/MAMELODI EAST TAXI RANK (Origin), MIDRAND/ALEXANDRA/SANDTON CITY (Destination) -GPTSHMATA1927(1001MY1001KO10052121)FROM DENNEBOOM/MAMELODI EAST MAIN TAXI RANK, LOAD, PROCEED INTO MASAKHANE ROAD, PROCEED INTO WATLOO ROAD, PROCEED STRAIGHT INTO WATERMEYER ROAD, PROCEED AND TURN RIGHT INTO N4 WEST, PROCEED AND TURN LEFT N1 SOUTH, PROCEED AND PASS CENTURION, PROCEED TURN LEFT INTO OLD JOHANNESBURG ROAD, PROCEED AND TURN RIGHT INTO BRAKFONTEIN ROAD, PROCEED AND TURN LEFT INTO OLD JOHANNESBURG ROAD, PROCEED AND TURN RIGHT INTO R562 WEST, TURN LEFT INTO NOORDWYK LEYER ROAD, PLROCEED AND TURN LEFT INTO VODACOM BOULEVARD, OFFLOAD ONLY, TURN BACK INTO BOULEVARD ROAD, PROCEED AND TURN LEFT INTO NOORDWYK LEYER ROAD, PROCEED AND TURN LEFT INTO NEW ROAD AVENUE PROCEED AND TURN RIGHT INTO OLD PRETORIA MAIN ROAD, PROCEED AND TURN LEFT INTO SUID STREET. PROCEED INTO MIDRAND TAXI RANK, OFFLOAD ONLY, TURN RIGHT INTO SUID STREET, TURN LEFT INTO OLD PRETORIA MAIN ROAD, PROCEED AND TURN RIGHT INTO ALLENDALE ROAD, TURN LEFT MI SOUTH, PROCEED AND OFFRAMP LEFT INTO WOODMEAD ROAD, PROCEED AND TURN LEFT INTO WOODMEAD DRIVE, PROCEED AND TURN RIGHT INTO PRETORIA MAIN ROAD, PROCEED AND TURN LEFT INTO WATT AVENUE, PROCEED AND TURN LEFT INTO THIRD AVENUE, PROCEED INTO ALEXANDER MAIN TAXI RANK, OFFLOAD ONLY, PROCEED AND TURN RIGHT INTO THIRD AVENUE, PROCEED AND TURN LEFT INTO OLD PRETORIA MAIN ROAD, PROCEED AND TURN RIGHT INTO M85 (ARTRIGHT DRIVE), PROCEED AND TURN LEFT INTO KATHERINE AVENUE, TURN RIGHT SANDTON CITY MAIN TAXI RANK, OFFLOAD AND LOAD.

RETURN BACK USING SAME ROUTE.

7.1.1.3 DENNEBOOM/MAMELODI EAST TAXI RANK (Origin), BROOKLYN TAXI RANK (Destination) -GPTSHMATA1925(1001MY1000L300052119)FROM DENNEBOOM/MAMELODI EAST TAXI RANK LOAD, PROCEED AND JOIN MASAKHANE ROAD, PROCEED AND JOIN SIMON VER MOOTEN ROAD DROP OFF AND LOAD, PROCEED AND TURN RIGHT INTO N4, TO PRETORIA, PROCEED AND TURN LEFT INTO GORDON ROAD DROP OFF AND LOAD, PROCEED AND JOIN DUNCAN ROAD DROP OFF AND LOAD, PROCEED UPTO BROOKLYN SHOPPING CENTRE TAXI RANK DROP OFF AND LOAD.

RETURN ROUTE:

FROM BROOKLYN SHOPPING CENTRE TAXI RANK LOAD, PROCEED INTO DUNCAN STREET, PROCEED AND TURN RIGHT INTO LYNWOOD ROAD DROP OFF AND LOAD, PROCEED AND TURN LEFT INTO LYNBURN ROAD DROP OFF AND LOAD, PROCEED TURN RIGHT INTO WATER MEYER STREET DROP OFF AND LOAD, PROCEED AND JOIN WATLOO ROAD, TURN LEFT INTO ZASM ROAD, PROCEED STRAIGHT INTO DENNEBOOM/MAMELODI EAST TAXI RANK.

7.1.1.3 DENNEBOOM/MAMELODI EAST TAXI RANK (Origin), TEMBISA OAKMOOR TAXI RANK (Destination) -GPTSHMATA1932A1(1001MY1001MK10052127)FROM DENNEBOOM/MAMELODI EAST TAXI RANK LOAD, PROCEED AND JOIN MASAKHANE ROAD, PROCEED AND JOIN WATLOO ROAD, PROCEED AND JOIN WATER MEYER ROAD, TURN RIGHT INTO N4 WEST, PROCEED AND TURN LEFT INTO N1 SOUTH, PROCEED TURN LEFT INTO BOTHA AVENUE, DROP OFF AT IRENE STATION, PROCEED AND JOIN IRENE ROAD, PROCEED STRAIGHT UNTIL AT OLIFANTS FONTEIN ROAD DROP OFF, PROCEED AND PASS TEMBISA HOSPITAL DROP OFF, PROCEED AND JOIN BRIAN MAZIBUKO STREET, PROCEED STRAIGHT INTO TEMBISA OAKMOOR TAXI RANK DROP OFF AND LOAD.

RETURN BACK THE SAME ROUTE.

7.1.1.3 DENNEBOOM/MAMELODI EAST TAXI RANK (Origin), CENTURION TAXI RANK (Destination) -GPTSHMATA1926(1001MY1001KT00052120)FROM DENNEBOOM/MAMELODI EAST MAIN TAXI RANK, LOAD, PROCEED INTO MASAKHANE ROAD, PROCEED INTO WATLOO ROAD, PROCEED INTO WATERMEYER ROAD, PROCEED AND TURN RIGHT INTO N4 WEST, PROCEED ANDD TURN LEFT INTO N1 SOUTH, PROCEED AND OFFRAMP LEFT INTO JOHN VOSTER DRIVE, PROCEED AND TURN RIGHT INTO LENCHEN AVENUE, TURN LEFT INTO SOUTH STREET, TURN LEFT INTO CENTURION MAIN TAXI RANK, OFFLOAD AND LOAD.

RETURN TRIP.

FROM CENTURION MAIN TAXI RANK, LOAD, TURN RIGHT INTO SOUTH STREET, PROCEED AND TURN RIGHT INTO HEUEEL STREET, PROCEED AND TURN LEFT INTO JOHN VOSTER DRIVE, PROCEED AND TURN LEFT INTO N1 NORTH, PROCEED AND TURN LEFT INTO N4 EAST, PROCEED AND TURN LEFT INTO WATERMEYER ROAD, PROCEED AINTO WATLOO ROAD, TURN LEFT INTO ZASM STREET, PROCEED AND TURN RIGHT INTO MASAKHANE ROAD, PROCEED AND ENTER DENNEBOOM STATION MAIN TAXI RANK, OFFLOAD AND LOAD,

7.1.1.3 DENNEBOOM/MAMELODI EAST TAXI RANK (Origin), HAMMANSKRAAL/KOPANONG MAIN TAXI RANK (Destination) 156 - GPTSHMATA1928(1001MY1001N100052122)FROM DENNEBOOM STATION MAIN TAXI RANK, LOAD, TURN LEFT INTO TSAMAYA ROAD, PROCEED STRAIGHT INTO STORMVOEL STREET, PROCEED AND TURN RIGHT INTO N1 NORTH, PROCEED TURN LEFT AT WALLMANSTHAL OFF RAMP, TURN RIGHT INTO R101 NORTH, PROCEED AND CROSS DOUGLAS ROAD, PROCEED AND TURN LEFT INTO HAMMANSKRAAL/KOPANONG MAIN TAXI RANK.

FROM HAMMANSKRAAL KOPANONG MAIN TAXI RANK, LOAD, TURN RIGHT INTO HERMAN STREET, TURN RIGHT INTO R101, TURN LEFT TOWARDS WALLMANSTHAL ROAD, PROCEED AND TURN RIGHT INTO N1 SOUTH, PROCEED AND TURN LEFT INTO STORMVOEL/MAMELODI OFF RAMP, PROCEED AND TURN LEFT STORMVOEL ROAD, PROCEED AND TURN RIGHT INTO MASAKHANE ROAD, TURN RIGHT INTO ZASM STREET, PROCEE INTO DENNEBOOM MAIN TAXI RANK. OFFLOAD AND LOAD

7.1.1.3 DENNEBOOM/MAMELODI EAST TAXI RANK (Origin), WONDERBOOM STATION/WONDERPARK/ROSSLYN (Destination) - GPTSHMATA1931(1001MY1000N800052124)FROM DENNEBOOM/MAMELODI EAST TAXI RANK LOAD, INTO TSAMAYA ROAD PROCEED AND JOIN STORMVOEL PROCEED TURN RIGHT INTO N1 TO PIETERSBURG PROCEED TURN LEFT INTO ZAMBESI DRIVE PROCEED PASS KOLONADE, SINOVILLE PROCEED AND TURN RIGHT INTO LAVENDER ROAD, TURN LEFT INTO ONDERSTEPOORT ROAD TURN LEFT INTO M1 TO PRETORIA PROCEED UPTO WONDERBOOM STATION DROP OFF AND LOAD, TURN RIGHT INTO RACHEL DE BEER STREET PROCEED PASS THERESA PARK DROP OFF, PROCEED ON RACHEL DE BEER, PROCEED AND JOIN BRITS ROAD, CROSS OVER (R80) MABOPANE HIGHWAY TURN RIGHT INTO HEINRICH AVENUE TURN RIGHT INTO WONDERPARK SHOPPING CENTRE DROP OFF AND LOAD, FROM WONDERPARK SHOPPING CENTRE TURN LEFT INTO HEINRICH AVENUE TURN LEFT INTO BRITS ROAD PROCEED AND TURN LEFT INTO R80 MABOPANE HIGHWAY PROCEED UNTIL AT ROSSLYN OFF RAMP TURN LEFT INTO BRITS ROAD PROCEED AND JOIN ROSSLYN ROAD INTO ROSSLYN SHOPPING CENTRE DROP OFF AND LOAD,

RETURN BACK SAME ROUTE TO WONDERBOOM STATION, TURN RIGHT INTO ONDERSTEPOORT ROAD PROCEED AND TURN RIGHT INTO LAVENDER ROAD PROCEED AND TURN LEFT INTO ZAMBESI ROAD PROCEED, PASS SINOVILLE, PASS KOLONADE PROCEED AND TURN RIGHT INTO N1 SOUTH PROCEED AND TURN LEFT INTO STORNVOEL / MAMELODI OFF RAMP PROCEED AND TURN LEFT STORMVOEL ROAD TURN RIGHT INTO MASAKHANE ROAD TURN RIGHT INTO ZASM STREET, TURN RIGHT INTO DENNEBOOM STATION DROP OFF.

7.1.1.3 DENNEBOOM/MAMELODI EAST TAXI RANK (Origin), TEMBISA OAKMOOR TAXI RANK (Destination) -GPTSHMATA1932(1001MY1001MK10052126)FROM DENNEBOOM/MAMELODI EAST TAXI RANK LOAD, PROCEED AND JOIN MASAKHANE ROAD, PROCEED AND JOIN WATLOO ROAD, PROCEED AND JOIN WATER MEYER ROAD, TURN RIGHT INTO N4 WEST, PROCEED AND TURN LEFT INTO N1 SOUTH, PROCEED TURN LEFT INTO JAN SMUTS OFF RAMP (R21) PROCEED AND TURN LEFT INTO OLIFANTSFONTEIN OFF RAMP, TURN RIGHT OLD KEMPTON PARK ROAD DROP OFF, PROCEED STRAIGHT AND TURN LEFT INTO OLD KEMPTON PARK DROP OFF ROAD, TURN RIGHT INTO TEMBISA SOUTH ROAD DROP OFF, PROCEED AND TURN LEFT INTO BRIAN MAZIBUKO STREET DROP OFF, PROCEED STRAIGHT INTO TEMBISA OAKMOOR TAXI RANK DROP OFF AND LOAD.

RETURN BACK THE SAME ROUTE.

7.1.1.4 DENNEBOOM/MAMELODI EAST TAXI RANK (Origin), Cullinan (Oak Ave & R513) (Destination) -GPTSH(MATA)1930(1001QA1000Q210120460)FROM DENNEBOOM/ MAMELODI EAST TAXI RANK LOAD, TURN RIGHT INTO TSAMAYA ROAD, PROCEED AND TURN LEFT INTO BAVIAAN ROAD, PROCEED AND RIGHT INTO CULLINAN ROAD, PROCEED STRAIGHT INTO CULLINAN SHOPPING CENTRE DROP OFF AND LOAD, AND RETURN BACK SAME ROUTE TO DENNEBOOM /MAMELODI EAST TAXI RANK.

7.1.1.4 DENNEBOOM\MAMELODI MAIN TAXI RANK (Origin), CENTURION TAXI RANK (Destination) -GPTSH(MATA)1935(1001P91001KT00170561)ALTERNATIVE: From N1 turn left into Rigel Avenue, turn right into Rigel Avenue proceed straight and turn left into Nepture street proceed and turn left into Orion street and turn right into Muskejaad street proceed turn right into Cliff street proceed into Skilpal street proceed and turn left into Elephant street

proceed and turn left into Cliff street. Proceed and off rand into Delmas Road turn right into Hans strydom proceed and join M10 Sunderland Ridge turn left into Kruger Avenue turn right into Hofmeyer turn left into Botha Avenue proceed and turn right into M19 Cantonment Road.

Proceed and join Rabie proceed and turn left into Jean Avenue proceed and turn right into Hendrick Verwoed Avenue. Proceed and turn left into Embarkment road proceed and turn right into Gordon Hood and turn left into Heuwel Avenue proceed and turn right into Mike Crawford street proceed into Centurion taxi rank.

RETURN ROUTE FROM CENTURION TO MAMELODI

Nellmapius to John Voster.

From Centurion main taxi rank proceed and turn right into South street proceed and turn right into Heuwel street proceed and turn left into John Voster proceed and turn left into Nellmapius road proceed straight pass R21 proceed and turn left

into Delmas Road proceed and turn right into N1 north proceed and join N4 proceed and turn left into Water Meyer proceed and join Watloo Road proceed and turn right into Tsamaya Road, proceed and turn right into Denneboom main taxi rank.

7.1.1.4 DENNEBOOM STATION MAIN TAXI RANK (Origin), DENNILTON MAIN TAXI RANK* (Destination) -GPSTH(MATA)1933 (1001MY10020G00170533)FROM DENNEBOOM/ MAMELODI EAST TAXI RANK LOAD, TURN RIGHT INTO TSAMAYA ROAD, PROCEED AND TURN LEFT INTO BAVIAAN ROAD, PROCEED STRAIGHT AND JOIN MOLOTO, PROCEED AND PASS MOLOTO VILLAGE, PROCEED AND TURN LEFT INTO KWAMHLANGA TAXI RANK, OFF LOAD AND RETURN BACK TO MOLOTO ROAD, PROCEED AND TURN RIGHT INTO DENNILTON ROAD, PROCEED AND OFFF LOAD AT MOTHETSI SHOPPING CENTER, PHILADELPHIA HOSPITAL, TURN RIGHT INTO VERINA ROAD, TURN LEFT INTO DENNILTON TAXI RANK, OFFLOAD AND LOAD.

RETURN BACK SAME ROUTE TO DENNEBOOM /MAMELODI EAST TAXI RANK.

7.1.1.4 Silverton (Old Pretoria Rd) (Origin), Silverton (Old Pretoria Rd) (Destination) -

GPTSH(MATA)1937(1000PH1000PH00170570)FROM SILVERTON RAILWAY STATION TO AROUND SILVERTON AREA

From Silverton station on Moreleta street towards west proceed straight turn left into Cresswell street proceed turn right into Pretoria Road proceed straight turn left into Cussonia street proceed straight turn left into Onida street proceed join Fakkel street proceed straight turn left into Moreleta street to Silverton station load and off load. Drop off and load all the way.

B. From Silverton station on Moreleta street toward west into Dykor street proceed straight turn left into Pretoria street proceed and turn right into Fakkel street proceed and turn left into President street proceed straight turn left into Van wyk street proceed straight turn left into Jansmyn street proceed and turn right into Fountain street proceed turn left into Moreleta street. Proceed up to Silverton station informal taxi rank, drop off and load all the way.

7.1.1.4 Silverton (Old Pretoria Rd) (Origin), EASTLYN PLAZA MAIN TAXI RANK (Destination) -GPTSH(MATA)1936(1000PH1001TZ00170565)From Silverton station on Moreleta street proceed straight towards west turn right into Dykor street proceed straight, turn left into Stormvoel street proceed straight turn right into Malgas road and turn left into East Lynn taxi rank. Drop off and load all the way.
B. From Silverton station on Moreleta street towards west proceed straight turn right into Cresswell street proceed turn left into koedoespoort street proceed straight into Baviaanspoort road and turn left into Malgas street and turn left into East Lynn taxi tank. Drop off and load all the way.

7.1.1.4 DENNEBOOM\MAMELODI MAIN TAXI RANK (Origin), DE LA REY (Lyttleton Manor) (Destination) -GPTSH(MATA)1938(1001P91372YD00170574)ALTERNATIVE

From Denneboom – Simon Ver Mooten turn left proceed – drop and load on corner Hans Strydom (M10) and R104 (Bronkhorstpruit) proceed straight drop and load into Mooiplaas A.H. proceed into Pienaarspoort A.H. area drop and load proceed and turn right on R515 (R25) Kempton park.

Proceed into Bapsfontein A.H. Road. Proceed drop & load in Donkerhoek A.H. area proceed drop/load in Boschkop A.H. area proceed drop/load in Kanana informal settlement area.

Proceed and turn left into R25 drop/load on Rietfontein A.H. area proceed drop/load in Dorstfontein A.H. area proceed drop/load in Vaalbank A.H. area. Proceed and turn left into Dela Ray street proceed turn right into Lamhan street informal taxi rank.

Return the same route drop off and load all the way.

RETURN ROUTE

From Onbekend informal taxi rank proceed straight on R25 Bronkhorstpruit Road proceed and pass corner M6 and R25 informal taxi rank proceed on R25 north and turn left into R515 (R25) proceed and turn left into R104 proceed and turn right into Hans Strydom proceed into Mamelodi East taxi rank drop off and load all the way.

7.1.1.4 DENNEBOOM/MAMELODI EAST TAXI RANK (Origin), SOSHANGUVE (SOSHANGUVE) (Destination) -

GPTSH(MATA)1936A(1001QA1000MW00170899)From Denneboom Taxi Rank in Mamelodi via Stormvoel Road into N1 High way join to Bakwena Platinum Road- join Mabopane High Way (R80) – join Commissioner Street- proceed and turn right into Buitekant Street – proceed and turn left into Rietgat Taxi Rank and back to Mamelodi using the same route off loading only.

From Rietgat Taxi rank in Soshanguve- turn right into Buitekant Street- proceed into Commissioner Street – join Mabopane High Way (R80) join Bakwena Platinum Road join N1 High Way into Stormvoel Road turn right into Denneboom Taxi rank off loading only and return back to Soshanguve using the same route. ALTERNATIVE ROUTE

From Denneboom Taxi Rank in Mamelodi turn left into Stormvoel road, proceed with Stormvoel road, turn right into N1 Pietersburg High Way proceed and turn left into Walmanstal R163 road proceed and turn right into Hammanskraal R101 road, turn right into Rooival R101 road proceed and turn right into Soutpans M35 road, proceed and turn left into Soshanguve road and turn right into Commissioner road proceed and turn right into Buitekant Street proceed and turn left into Rietgat Taxi Rank in Soshanguve and return using the same route(back to denneboom taxi rank) in Mamelodi.

7.1.1.4 MAMELODI EAST TEMPORARY ALLOCATED TAXI RANK (Origin), ROSSLYN MAIN TAXI RANK (Destination) -GPTSH(MATA)1931A1(10024D1001Q600170903)From Mamelodi East informal Taxi Rank join Baviaan Road proceed and turn left into Zambezi/ cullinan Road proceed, drop and load at Baviaanspoort, kameeldrift, Zambezi Shopping mall, kolonade, Sinoville proceed and turn right into Lavender road, turn left into Onderstepoort, proceed and pass Akasia proceed and join Brits Road proceed and join Rosslyn road proceed and turn left into Rosslyn Shopping Centre proceed

and turn left into Rosslyn Taxi Rank drop and load all the way.

7.1.1.4 DENNEBOOM STATION MAIN TAXI RANK (Origin), NELLMAPIUS\EXT1,2,3,4 (Destination) -GPTSHMATA1916(1001MY1001PO00052312)FROM DENNEBOOM STATION MAIN TAXI RANK .TURN LEFT INTO MASAKHANE ROAD,JOIN SIMON VERMOOTEN ROAD,DROP OFF AND LOAD,TURN LEFT INTO PRETORIA ROAD,TURN LEFT INTO LOV DRIVE AVENUE INTO NELLMAPIUS. DROP OFF AND LOAD.

RETURN BACK THE SAME ROUTES.

7.1.1.4 DENNEBOOM STATION MAIN TAXI RANK (Origin), Ga-Kgapane (Duiwelskloof) (Destination) -GPTSH(MATA)1939(1001MY1208Q810278267)DENNEBOOM /MAMELODI EAST TAXI RANK. GA-KGAPANE MAIN TAXI RANK FROM DENNEBOOM/MAMELODI EAST TAXI RANK, LOAD, TURN LEFT INTO TSAMAYA ROAD, PROCEED STRAIGHT AND JOIN STORMVOEL ROAD, TURN RIGHT INTO N1 NORTH, OFFRAMP INTO TZANEEN ROAD, PROCEED AND PASS PIETERSBURG, TURN RIGHT INTO SOLOMON DALE ROAD, PROCEED AND PASS MOEKETSI RAILWAY STATION, JOIN DUIWELKLOOF ROAD, TURN LEFT INTO MODJADJI DRIVE , TURN LEFT INTO GA-KGAPANE MAIN TAXI RANK. OFF-LOAD AND LOAD. RETURN BACK SAME ROUTE TO DENNEBOOM /MAMELODI EAST TAXI RANK.

1) AOGPGP0127662 2) MS TSOKU 7402265718081	 4394 TEMBA, TEMBA, TEMBA, 0407 Temba Taxi
2	Association
4) not available New OL	5) 1 x 15 (Seating)
6)	Gazette Number: GPGTSHW912 (18 Jul 2019)
6)	Gazelle Number. GPG15HW912 (16 Jul 2019)

7.1.) Proposed List of Routes

7.1.1.) Minibus taxi-type service

- 7.1.1.1. Kopanong Shopping Complex (Origin), Makapanstad Taxi Rank (Destination) -GPTSH(TTA)3901(1001DE10011H00152883)FROM KOPANONG SHOPPING COMPLEX TAXI RANK TURN LEFT INTO HARRY GWALA STREET, PROCEED STRAIHGT TO TEMBA, PASS THROUGH MAJANENG, BABELEGI, BOSPLAAS EAST, PROCEED TO DAN HOUSE VILLAGE, THOUGH MATHIBE STAD,AND PROCEED TO MAKANSTAD TAXI RANK AND RETURN BACK THE SAME ROUTE KOPANONG SHOPPING COMLEX TAXI RANK
- 7.1.1.2. Kopanong Shopping Complex (Origin), Temba NU (Moretele Rural) (Destination) -GPTSH(TTA)3902(1001DE1201GD00152882)FROM KOPANONG SHOPPING COMPLEX TAXI RANK TURN LEFT INTO HARRY GWALA STREET, PROCEED STRAIHGT TO TEMBA, PASS THROUGH KANANA VILLGE (LEHWELERENG), TEMBA VILLAGE, TAMBO VILLAGE, UNIT D VILLAGE, UNIT 5,6 AND 7, ROCKVILL, LEBONENG, MAJANENG, LEPHENG VILLAGE, SUURMAN VILLAGE (TWEEFONTEIN), DILOPYE, DRYGIN, BOSPLAAS EAST AND WEST, BABEGI, PROCEED AND JOIN R101 TO CAROUSEL, RAMOTSE, SEKAMPANENG, MAROKONG, POSION 9 AND 12, REFILWE, KEKANA GARDENS, RENS TOWN, MANDELA VILLAGE, PIENAARS RIVIER, MAUBANE VILLAGE, GREEN SIDE, ONE AND TEN, OPPERMAN, THULWE, PRISKA, POTOANE AND TEMBA CITY SHOPPING COMPLEX RETURN BACK THE SAME ROUTE.
- 7.1.1.3. TEMBA CITY (TEMBA) (Origin), Kwamhlanga (Kwamahlanga) (Destination) -GPTSH(TTA)3907(1000NS8201D610199135)FROM TEMBA CITY RANK THROUGH JUBILEE MALL, RENBRO CENTRE, RUST DE VENTER, RENSTOWN, PROCEED STRAIGHT TO RUSTE VENTER ROAD, LOAD /OFF LOAD PORTION 12,/REFILWE, KEKANA GARDENS, KWALATA LODGE, KLIPDRIFT P SCHOOL, MPHIHLO MILLING, MONGENA GAME LODGE, SAFARI MALL/ELIFE P SCHOOL, DIDIMALA LODGE, DE WAGEN DRIFT, DOOREN SHOP, TURN LEFT INTO KORWE LODGE, ROOIBANK KALLAAGTE, MOLOTO MALL, MOLOTO ROAD LOAD/OFF LOAD AND PROCEED TO MHLANGA SHOPPING CENTRE AND RETURN.
- 7.1.1.4. TEMBA MAGISTRATE COURT TAXI RANK (Origin), Rustenburg Taxi Rank(Rustenburg) (Destination) -GPTSH(TTA)3904(1001T66000YJ10199129)FROM TEMBA CITY TAXI RANK, TAMBOVILLE, SEKAMPANENG, SUURMAN, DILOPYE, STINKWATER,EERSTERUS F4, SOUTPAN, SOSHANGUVE, BAKWENA HIGHWAY (R4), RUSTENBURG TAXI RANK AND RETURN,ALTERNATIVE ROUTE: TEMBA CITY TAXI RANK THROUGH JUBILEE MALL AND KOPANONG TAXI RANK, INTO R101 PASS PETRONELLA, PASS VASFONTEIN, PASS PYRAMID, TURN LEFT AT BONACCORD INTO N4, BAKWENA HIGHWAY PROCEED TO RUSTENBURG LOAD/OFF LOAD AT RUSTENBURG AND RETURN USING THE SAME ROUTE TO TEMBA CITY TAXI RANK
- 7.1.1.5. TEMBA CITY (TEMBA) (Origin), Mmabatho Shopping Centre Terminus (Destination) -GPTSH(TTA)3905(1000NS60017G10199132)FROM TEMBA CITY TAXI RANK, INTO M17 ROAD PROCEED STRAIGHT PASS SEKAMPANENG,SUURMAN, DILOPYE, STINKWATER, EERSTERUS F4, SOUTPAN, SOSHANGUVE, WINTERVELDT, MABOPANE,HEBRON, GA-RANKUWA TURN RIGHT INTO R566 PROCEED STRAIGHT TO BRITS TURN RIGHT INTO N4 BAKWENA INTO N4 RUSTENBURG LOAD/OFF LOAD,

SWARTRUGGENS, ZEERUST M17, MAFIKENG.

ALTERNATIVE ROUTE: TEMBA CITY TAXI RANK, THROUGH JUBILEEMALL, KOPANONG TAXI RANK, INTO R101, PASS PETRONELLA, PASS

VASFONTEIN, PASS PYRAMID, TURN LEFT AT BONACCORD, INTO N4 BAKWEN HIGHWAY, PROCEED TO RUSTENBURG, LOAD/OFF LOAD PROCEED TO

SWARTRUGGENS LOAD/OFF LOAD, PROCEED TO ZEERUST LOAD/OFF LOAD, PROCEED TO MAFIKENG LOAD/OFF LOAD RETURN USING SAME ROUTE RUSTENBURG

FROM N4 TURN LEFT AT RUSTENBURG, INTO R52 KRUGERDORP ROAD PROCEED STRAIGHT TURN RIGHT, PROCEED STRAIGHT TO DERBY, TURN RIGHT INTO DERBY LOAD/OFF LOAD, PROCEED STRAIGHT INTO R52 TO KOSTER LOAD/OFF LOAD, PROCEED WITH R52 TO LICHTENBURG, TURN RIGHT TO MAFIKENG ROAD, PASS ITSOSENG OFF RAMP PROCEED TO ROOIGROND PRISON LOAD/OFF LOAD, PROCEED INTO MAFIKENG, TURN RIGHT INTO VRYBURG ROAD, TURN RIGHT TO MMABATHO TAXI RANK AND RETURN USING THE SAME ROUTE.

7.1.1.6. TEMBA CITY (TEMBA) (Origin), MABOPANE STATION TAXI RANK (Destination) -GPTSH(TTA)3906(1000NS1001QI00199133)FROM TEMBA CITY TAXI RANK, TAMBOVILLE TURN INTO M17 SEKAMPANENG LOAD/OFF LOAD, SUURMAN LOAD/OFF LOAD, DILOPYE LOAD/OFF LOAD, STINKWATER LOAD /OFF LOAD, EERSTERUS LOAD/OFF LOAD, F4, TURN LEFT INTO SOUTPAN ROAD, PROCEED RIGHT INTO SOSHANGUVE OFF LOAD, PROCEED STRAIGHT TO MABOPANE STATION TAXI RANK AND RETURN.

1) AOGPGP0127662 2) MALULEKE TJ 670508543108	 3) 4394 TEMBA, TEMBA, TEMBA, 0407 Temba Taxi
5	Association
4) not available New OL6)	5) 1 x 15 (Seating) Gazette Number: GPGTSHW912 (18 Jul 2019)

7.1.) Proposed List of Routes

7.1.1.) Minibus taxi-type service

- 7.1.1.1. Kopanong Shopping Complex (Origin), Temba NU (Moretele Rural) (Destination) -GPTSH(TTA)3902(1001DE1201GD00152882)FROM KOPANONG SHOPPING COMPLEX TAXI RANK TURN LEFT INTO HARRY GWALA STREET, PROCEED STRAIHGT TO TEMBA, PASS THROUGH KANANA VILLGE (LEHWELERENG), TEMBA VILLAGE, TAMBO VILLAGE, UNIT D VILLAGE, UNIT 5,6 AND 7, ROCKVILL, LEBONENG, MAJANENG, LEPHENG VILLAGE, SUURMAN VILLAGE (TWEEFONTEIN), DILOPYE, DRYGIN, BOSPLAAS EAST AND WEST, BABEGI, PROCEED AND JOIN R101 TO CAROUSEL, RAMOTSE, SEKAMPANENG, MAROKONG, POSION 9 AND 12, REFILWE, KEKANA GARDENS, RENS TOWN, MANDELA VILLAGE, PIENAARS RIVIER, MAUBANE VILLAGE, GREEN SIDE, ONE AND TEN, OPPERMAN, THULWE, PRISKA, POTOANE AND TEMBA CITY SHOPPING COMPLEX RETURN BACK THE SAME ROUTE.
- 7.1.1.2. Kopanong Shopping Complex (Origin), Makapanstad Taxi Rank (Destination) -GPTSH(TTA)3901(1001DE10011H00152883)FROM KOPANONG SHOPPING COMPLEX TAXI RANK TURN LEFT INTO HARRY GWALA STREET, PROCEED STRAIHGT TO TEMBA, PASS THROUGH MAJANENG, BABELEGI, BOSPLAAS EAST, PROCEED TO DAN HOUSE VILLAGE, THOUGH MATHIBE STAD,AND PROCEED TO MAKANSTAD TAXI RANK AND RETURN BACK THE SAME ROUTE KOPANONG SHOPPING COMLEX TAXI RANK

7.1.1.3. TEMBA CITY (TEMBA) (Origin), Mmabatho Shopping Centre Terminus (Destination) -GPTSH(TTA)3905(1000NS60017G10199132)FROM TEMBA CITY TAXI RANK, INTO M17 ROAD PROCEED STRAIGHT PASS SEKAMPANENG, SUURMAN, DILOPYE, STINKWATER, EERSTERUS F4, SOUTPAN, SOSHANGUVE, WINTERVELDT, MABOPANE, HEBRON, GA-RANKUWA TURN RIGHT INTO R566 PROCEED STRAIGHT TO BRITS TURN RIGHT INTO N4 BAKWENA INTO N4 RUSTENBURG LOAD/OFF LOAD, SWARTRUGGENS, ZEERUST M17, MAFIKENG ALTERNATIVE ROUTE: TEMBA CITY TAXI RANK, THROUGH JUBILEEMALL, KOPANONG TAXI RANK, INTO R101, PASS PETRONELLA, PASS VASFONTEIN, PASS PYRAMID, TURN LEFT AT BONACCORD, INTO N4 BAKWEN HIGHWAY, PROCEED TO RUSTENBURG, LOAD/OFF LOAD PROCEED TO SWARTRUGGENS LOAD/OFF LOAD, PROCEED TO ZEERUST LOAD/OFF LOAD, PROCEED TO MAFIKENG LOAD/OFF LOAD RETURN USING SAME ROUTE RUSTENBURG FROM N4 TURN LEFT AT RUSTENBURG, INTO R52 KRUGERDORP ROAD PROCEED STRAIGHT TURN RIGHT PROCEED STRAIGHT TO DERBY, TURN RIGHT INTO DERBY LOAD/OFF LOAD, PROCEED STRAIGHT INTO R52 TO KOSTER LOAD/OFF LOAD, PROCEED WITH R52 TO LICHTENBURG, TURN RIGHT TO MAFIKENG ROAD, PASS ITSOSENG OFF RAMP PROCEED TO ROOIGROND PRISON LOAD/OFF LOAD, PROCEED INTO MAFIKENG, TURN RIGHT INTO VRYBURG ROAD, TURN RIGHT TO MMABATHO TAXI RANK AND RETURN USING THE SAME ROUTE.

7.1.1.4. TEMBA CITY (TEMBA) (Origin), MABOPANE STATION TAXI RANK (Destination) -GPTSH(TTA)3906(1000NS1001QI00199133)FROM TEMBA CITY TAXI RANK, TAMBOVILLE TURN INTO M17 SEKAMPANENG LOAD/OFF LOAD, SUURMAN LOAD/OFF LOAD, DILOPYE LOAD/OFF LOAD, STINKWATER LOAD

/OFF LOAD, EERSTERUS LOAD/OFF LOAD, F4, TURN LEFT INTO SOUTPAN ROAD, PROCEED RIGHT INTO SOSHANGUVE OFF LOAD, PROCEED STRAIGHT TO MABOPANE STATION TAXI RANK AND RETURN.

7.1.1.5. TEMBA MAGISTRATE COURT TAXI RANK (Origin), Rustenburg Taxi Rank(Rustenburg) (Destination) -GPTSH(TTA)3904(1001T66000YJ10199129)FROM TEMBA CITY TAXI RANK, TAMBOVILLE, SEKAMPANENG, SUURMAN, DILOPYE, STINKWATER,EERSTERUS F4, SOUTPAN, SOSHANGUVE, BAKWENA HIGHWAY (R4), RUSTENBURG TAXI RANK AND RETURN,ALTERNATIVE ROUTE: TEMBA CITY TAXI RANK THROUGH JUBILEE MALL AND KOPANONG TAXI RANK, INTO R101 PASS PETRONELLA, PASS VASFONTEIN, PASS PYRAMID, TURN LEFT AT BONACCORD INTO N4, BAKWENA HIGHWAY PROCEED TO RUSTENBURG LOAD/OFF LOAD AT RUSTENBURG AND RETURN USING THE SAME ROUTE TO TEMBA CITY TAXI RANK

7.1.1.6. TEMBA CITY (TEMBA) (Origin), Kwamhlanga (Kwamahlanga) (Destination) -GPTSH(TTA)3907(1000NS8201D610199135)FROM TEMBA CITY RANK THROUGH JUBILEE MALL, RENBRO CENTRE, RUST DE VENTER, RENSTOWN, PROCEED STRAIGHT TO RUSTE VENTER ROAD, LOAD /OFF LOAD PORTION 12,/REFILWE, KEKANA GARDENS, KWALATA LODGE, KLIPDRIFT P SCHOOL, MPHIHLO MILLING, MONGENA GAME LODGE, SAFARI MALL/ELIFE P SCHOOL, DIDIMALA LODGE, DE WAGEN DRIFT, DOOREN SHOP, TURN LEFT INTO KORWE LODGE, ROOIBANK KALLAAGTE, MOLOTO MALL, MOLOTO ROAD LOAD/OFF LOAD AND PROCEED TO MHLANGA SHOPPING CENTRE AND RETURN.

1) AOGPGP012766 3	64 2) KABELO MOLAU SEBATI 7709095450085	3) P.O. BOX RETHABILE, MAMELODI WEST, TSHWANE, 0122 MAMELODI AMALGAMATED TAXI ASSOCIATION
 4) not available 6) 	New OL	5) 1 x 15 (Seating) Gazette Number: GPGTSHW912 (18 Jul 2019)

7.1.) Proposed List of Routes

7.1.1.) Minibus taxi-type service

7.1.1.1. NELLMAPIUS TAXI RANK (Origin), MARABASTAD\JERUSELEM TAXI RANK (Destination) -GPTSHMATA1904(1000PO1001IF00052069)FROM NELLMAPIUS TOWNSHIP MAIN TAXI RANK, LOAD, PROCEED TO ALWYN STREET, TURN RIGHT INTO OLD PRETORIA STREET, TURN RIGHT INTO HANS STRYDOM, TURN RIGHT INTO N4 WEST, PROCEED TO PRETORIUS STREET, PROCEED AND TURN RIGHT INTO BOSMAN STREET,PROCEED TURN LEFT INTO BLOEDSTREET, PROCEED TURN RIGHT INTO JERUSALEM STREET, PROCEED AND ENTER JERUSALEM TAXI RANK, OFFLOAD AND LOAD.

RETURN ROUTE:

FROM JERUSALEM TAXI RANK, LOAD, PROCEED TO BOOM STREET, PROCEED AND TURN RIGHTY INTO ANDRIES STREET, PROCEED AND TUR NLEFT INTO SCHOEMAN STREET, PROCEED TO N2 EAST, PROCEED, TURN HANS STRYDOM STREET, PROCEED AN D TURN LEFT INTO OLD PRETORIA ROAD, PROCEED AND TURN ALWYN STREET, PROCEED AND ENTER NELLMAPIUS TOWN, OFFLAOD AND LOAD ALL THE WAY.

7.1.1.2. NELLMAPIUS MAIN TAXI RANK (Origin), PRINSLOO TEMPORARY ALLOCATED TAXI RANK (Destination) -GPTSHMATA1905(1000PN1000LT00052070)FROM NELLMAPIUS MAIN TAXI RANK, LOAD, PROCEED TO ALWYN STREET, TURN RIGHT INTO OLD PRETORIA ROAD, PROCEED TO CHURCH STREET, PROCEED AND TUR NLEFT IJNTO PRINSLOO STREET, TURN RIGHT INTO PRETORIA STREET, PROCEED AND TURN RIGHT INTO VANDERWALT STREET, PROCEED TO BLOED TAXI RANK, OFFLOAD, PROCEED AND TURN RIGHT INTO BOOM STREET, PROCEED INTO PRINSLOO STREET, AND ENTER PRINSLOO STREET TEMPORARY RANK, OFFLOAD AND LOAD ALL THE WAY.

RETURN ROUTE:

FROM PRINSLOO STREET TEMPORARY TAXI RANK, LOAD, PROCEED AND TURN LEFT INTO CHURCH STREET, PROCEED TO OLD PRETORIA ROAD, PROCEED AND TURN LEFT INTO ALWYN STREET, AND ENTER NELLMAPIUS TAXI RANK, OFFLOAD AND LOAD ALL THE WAY.

7.1.1.3. NELLMAPIUS MAIN TAXI RANK (Origin), BOSMAN STATION TAXI RANK (Destination) -

GPTSHMATA1906(1000PN10012J00052071)FROM NELLMAPIUS TAXI RANK, LOAD, PROCEED TO ALWYN STREET, TURN LEFT INTO LESEDI STREET, PROCEED TO OLD PRETORIA ROAD, TURN LEFT INTO SIMON VERMOTEN, PROCEED AND TURN RIGHT INTO N4, PROCEED TO PRETORIUS STREET, TURN LEFT INTO PAUL KRUGER STREET, TURN RIGHT INTO SCHIDING STREET, PROCEED TO BOSMAN STATION, OFFLOAD,

RETURN BY TURNING RIGHT INTO JACOB MAREE STREET, TURN RIGHT INTO SCHOEMAN STREET, BACK INTO N4 EAST, PROCEED TURN LEFT INTO SIMON VERMOTEN, PROCEED AND TURN RIGHT INTO OLD PRETORIA ROAD, PROCEED AND ENTER NELLMAPIUS TAXI RANK, OFFLOAD AND LOAD ALL THE WAY.

7.1.1.4. NELLMAPIUS MAIN TAXI RANK (Origin), PRETORIA BLOED STREET MAIN TAXI RANK (Destination) -GPTSHMATA1907(1000PN10010L00052072)FROM NELLMIPIUS TAXI RANK, LOAD, PROCEED INTO ALWYN STREET, TURN RIGHT INTO OLD PRETORIA ROAD, PROCEED AND TURN LEFT INTO WATERMEYER ROAD, PROCEED AND TURN RIGHT INTO N4 WEST, PROCEED TO PRETORIA STREET, PROCEED AND TURN RIGHT INTO BEATRICE STREET, PROCEEDAND TURN LEFT INTO DR SALVAGE ROAD, PROCEED TO BLOED STREET, OFFLOAD AND LOAD ALL THE WAY.

RETURN ROUTE:

FROM BLOED STREET, LOAD, TURN RIGHT INTO BOOM STREET, PROCEED AND TURN RIGHT INTO PRINSLOO STREET, PROCEED AND TURN RIGHT INOT PRINSLOO STREET, PROCEED AND TURN LEFT INTO WATERMEYER ROAD, PROCEED AND TURN RIGHT INTO PRETORIA ROAD, PROCEED AND TURN LEFT INTO ALWYN STREET, PROCEED AND ENTER NELLMAPIUS TAXI RANK, OFFLOAD AND LOAD ALL THE WAY.

7.1.1.5. NELLMAPIUS MAIN TAXI RANK (Origin), PRETORIA BLOED STREET MAIN TAXI RANK (Destination) -GPTSHMATA1907A1(1000PN10010L00052073)FROM NELLMIPIUS TAXI RANK, LOAD, PROCEED ALWYN STREET, TURN RIGHT INTO OLD PRETORIA ROAD, PROCEED TRURN RIGHT INTO SILVERTON OAKLAND ROAD, PROCEED TO STORMVOEL ROAD, PROCEED TO MICHAEL BRINK ROAD, PROCEED AND TURN LEFT INTO H.F. VERWOED DRIVE, PROCEED AND TURN RIGHT INTO DOCTOR SAVAGE ROAD, PROCEDD TO BLOED STREET RANK OFFLOAD AND LOAD ALL THE WAY.

RETURN ROUTE:

FROM BLOED STREET TAXI RANK, TURN RIGHT INTO BOOM STREET, PROCEED TO DR SALVAGE ROAD, TURN LEFT INOT VOORTREKKER ROAD, PROCEED TURN RIGHT INTO FREDERIKA STREET, PROCEED AND TURN RIGHT INTO FRATES DRIVE, TURN LEFT INTO MICHAEL BRINK STREET, PROCEED TO STORMVOEL ROAD, PROCEED AND TURN RIGHT INTO SILVERTON AUCKLAND ROAD, PROCEED AND TURN RIGHT INTO PRETORIA ROAD, PROCEED AND TURN LEFT INTO ALWYN ROAD, PROCEED AND ENTER NELLMAPIUS TAXI RANK, OFFLOAD AND LOAD ALL THE WAY.

7.1.1.6. DENNEBOOM STATION MAIN TAXI RANK (Origin), BUFFERZONE/IKAGENG/PHOMOLONG/MAMELODI EXTENSION 6 TEMPORARY ALLOCATED TAXI RANK (Destination) -GPTSHMATA1908(1001MY1000GX00052074)FROM DENNEBOOM STATION MAIN TAXI RANK, LOAD, TURN RIGHT INTO TSAMAYA ROAD PROCEED INTO SERAPENG STREET, PASS MAMELODI DAY HOSPITAL PROCEED ,TURN LEFT INTO MOTIMALENYORA STREET, DROP OFF AND LOAD,PROCEED AND TURN RIGHT INTO POLOMETSI STREET, DROP OFF AND LOAD,TURN RIGHT INTO MOLOKOLOKO STREET DROP OFF AND LOAD ,PROCEED TURN RIGHT INTO HINTER LAND DRIVE,PROCEED AND PASS HANS STRYDOM ROAD, DROP OFF AND LOAD,PROCEED AND CHANGE INTO MOHWELERENG STREET PROCEED UP TO HANS STRYDOM ROAD DROP OFF AND LOAD.

RETURN BACK USING THE SAME ROUTES LOAD.

7.1.1.7. DENNEBOOM STATION MAIN TAXI RANK (Origin), SHELL GARAGE\PHOMOLONG\EXT 6 TEMPORARY ALLOCATED TAXI RANK (Destination) - GPTSHMATA1909(1001MY1000GX00052075)FROM DENNEBOOM STATION MAIN TAXI RANK, LOAD, TURN RIGHT INTO TSAMAYA ROAD PROCEED AND TURN RIGHT INTO HINTER LAND DRIVE PROCEED AND PASS HANS STRYDOM ROAD, DROP OFF AND LOAD,PROCEED AND CHANGE INTO MOHWELERENG STREET PROCEED UP TO HANS STRYDOM ROAD DROP OFF AND LOAD.

RETURN1: FROM MAHWELERENG TURN LEFT INTO HANS STRYDOM ROAD, PROCEED TURN RIGHT INTO HINTER LAND DRIVE, PROCEED TURN LEFT INTO TSAMAYA ROAD PROCEED TURN LEFT INTO DENNEBOOM MAIN TAXI RANK, DROP OFF AND LOAD.

- 7.1.1.8. DENNEBOOM STATION MAIN TAXI RANK (Origin), LION BRIDGE\MOTIMALENYORA\EXT 4 TEMPORARY ALLOCATED TAXI RANK (Destination) - GPTSHMATA1910(1001MY1001MY00052076)FROM DENNEBOOM STATION MAIN TAXI RANK .TURN RIGHT INTO TSAMAYA ROAD PROCEED AND TURN RIGHT INTO PHIRI STREET PROCEED TURN LEFT INTO HINTER LAND DRIVE PROCEED AND TURN LEFT INTO BROADWAY DRIVE ,PROCEED AND JOIN PHATUDI STREET,PROCEED TURN LEFT INTO TSAMAYA ROAD ,PROCEED NAD TURN LEFT INTO THE DENNEBOOM MAIN TAXI RANK.DROP OFF AND LOAD.
- 7.1.1.9. DENNEBOOM STATION MAIN TAXI RANK (Origin), PHASE 5\RDP\LUSAKA\EXT11\EXT 5 TEMPORARY ALLOACTED TAXI RANK (Destination) - GPTSHMATA1911(1001MY1205RN00052079)FROM DENNEBOOM STATION MAIN TAXI RANK .TURN RIGHT INTO TSAMAYA ROAD PROCEED AND TURN RIGHT INTO SHILOBANE STREET DROP OFF AND LOAD, PROCEED TURN LEFT INTO HANS STRYDOM ROAD, PROCEED AND TURN RIGHT INTO HECTOR PIETERSON DRIVE DROP OFF AND LOAD.

RETURN BACK USING THE SAME ROUTES.

- 7.1.1.1 DENNEBOOM STATION MAIN TAXI RANK (Origin), MAHUBE\EXT10\EXT17 TEMPORARY ALLOCATED TAXI RANK (Destination) - GPTSHMATA1912(1001MY1000NP00052081)FROM DENNEBOOM STATION MAIN TAXI RANK .TURN RIGHT INTO TSAMAYA ROAD PROCEED AND TURN RIGHT INTO MALULEKE STREET, JOIN HANS STRYDOM,TURN LEFT IN TSAMAYA ROAD PROCEED AND TURN LEFT INTO DENNEBOOM STATION MAIN TAXI RANK.
- 7.1.1.1 DENNEBOOM STATION MAIN TAXI RANK (Origin), SANDS\MASEKO TEMPORARY ALLOCATED TAXI RANK (Destination) - GPTSHMATA1913(1001MY138EEQ00052086)FROM DENNEBOOM STATION MAIN TAXI RANK .TURN RIGHT INTO TSAMAYA ROAD PROCEED AND TURN LEFT INTO DR REBEIRO DRIVE, TURN RIGHT INTO SHABANGU STREET, AND PROCEED PASS MASEKO SHOPPING CENTRE, PROCEED AND JOIN TSOMO STREET, TURN LEFT INTO SIBANDA STREET, DROP OFF AND LOAD PROCEED TO WATERKLOOF STREET.THEN JOIN TSAMAYA ROAD, DROP OFF AND LOAD, THE PROCEED TO DENNEBOOM STATION MAIN TAXI RANK,

RETURN BACK USING THE SAME ROUTES.

7.1.1.1 DENNEBOOM STATION MAIN TAXI RANK (Origin), SANDS\KUBONE TEMPORARY ALLOCATED TAXI RANK (Destination) - GPTSHMATA1914(1001MY138AP600052094)FROM DENNEBOOM STATION MAIN TAXI RANK .TURN LEFT INTO TSAMAYA ROAD ,TURN RIGHT INTO MAKHUBELA STREET,DROP OFF AND LOAD ,JOIN KUBONE STREET,PROCEED INTO H.M PITJE STREET,TURN LEFT INTO TSOMO STREET DROP OFF AND LOAD,PROCEED TO BALEBOGENG CENTRE,DROP OFF AND LOAD.

RETURN BACK USING THE SAME ROUTES.

7.1.1.1 DENNEBOOM STATION MAIN TAXI RANK (Origin), NEW ROAD\B3 TEMPORARY ALLOCATED TAXI RANK (Destination) - GPTSHMATA1915(1001MY13743Y00052095)FROM DENNEBOOM STATION MAIN TAXI RANK LOAD, TURN LEFT INTO TSAMAYA ROAD, TURN RIGHT INTO MAKHUBELA STREET, DROP OFF AND LOAD, TURN LEFT INTO SHABANGU STREET, DROP OFF AND LOAD, TURN RIGHT INTO SIBANDA STREET, DROP OFF AND LOAD, PROCEED AND TURN RIGHT INTO MASEHLE STREET, DROP OFF AND LOAD, TURN RIGHT INTO KUBONE STREET, DROP OFF AND LOAD,

RETURN

FROM KUBONE STREET, PROCEED INTO MAKHUBELA STREET, DROP OFF AND LOAD, PROCEED AND TURN LEFT INTO TSAMAYA ROAD, DROP OFF AND LOAD, TURN RIGHT INTO DENNEBOOM STATION MAIN TAXI RANK.DROP OFF AND LOAD.

7.1.1.1 DENNEBOOM/MAMELODI EAST TAXI RANK (Origin), WATERKLOOF VIA HYPERAMA (INFORMALTAXI RANK) (Destination) - GPTSHMATA1917(1001MY1205O400052097)FROM DENNEBOOM/MAMELODI EAST TAXI RANK LOAD, PROCEED INTO MASAKHANE ROAD, DROP OFF AND LOAD PROCEED AND JOIN WATLOO ROAD, DROP OFF AND LOAD, PROCEED AND JOIN WATER MEYER STREET, DROP OFF AND LOAD, TURN LEFT INTO GLENWOOD ROAD, DROP OFF AND LOAD PROCEED AND TURN RIGHT INTO INGERSOL ROAD DROP OFF AND LOAD, PROCEED AND JOIN LOIS AVENUE DROP OFF AND LOAD, PROCEED STRAIGHT AND TURN RIGHT INTO HYPERAMA SHOPPING CENTRE DROP OFF AND LOAD.

RETURN BACK THE SAME ROUTE TO DENNEBOOM/ MAMELODI EAST TAXI RANK DROP OFF AND LOAD.

7.1.1.1 DENNEBOOM/MAMELODI EAST TAXI RANK (Origin), WATERKLOOF VIA LYNWOOD ROAD (BROOKLYN SHOPPING CENTRE) (Destination) - GPTSHMATA1918(1001MY1205O400052098)FROM DENNEBOOM/MAMELODI EAST TAXI RANK LOAD, PROCEED INTO MASAKHANE ROAD, PROCEED AND JOIN WATLOO ROAD, PROCEED AND JOIN WATER MEYER ROAD DROP OFF AND LOAD, PROCEED AND JOIN WATER MEYER ROAD DROP OFF AND LOAD, PROCEED AND JOIN LYNBURG STREET DROP OFF AND LOAD, PROCEED AND TURN LEFT INTO GLENWOOD ROAD DROP OFF AND LOAD, TURN RIGHT INTO LYNWOOD ROAD DROP OFF AND LOAD, PROCEED STRAIGHT AND TURN LEFT INTO DUNCAN ROAD DROP OFF AND LOAD, TURN LEFT INTO CROWN STREET DROP OFF AND LOAD, PROCEED AND TURN RIGHT INTO BROOKLYN SHOPPING CENTRE DROP OFF AND LOAD.

RETURN BACK THE SAME ROUTE, DROP OFF AND LOAD.

7.1.1.1 DENNEBOOM/MAMELODI EAST TAXI RANK (Origin), ERASMUS KLOOF TAXI RANK (Destination) -GPTSHMATA1919(1001MY10011Q00052099)FROM DENNEBOOM/MAMELODI EAST TAXI RANK LOAD, PROCEED INTO MASAKHANE ROAD, TURN LEFT INTO SIMON VER MOOTEN ROAD DROP OFF AND LOAD, PROCEED

STRAIGHT AND TURN LEFT INTO LYNWOOD ROAD DROP OFF AND LOAD, TURN RIGHT INTO HANS STRYDOM ROAD DROP OFF AND LOAD, PROCEED AND TURN LEFT INTO DELFY STREET DROP OFF AND LOAD, PROCEED AND TURN RIGHT INTO RUBEN STEIN ROAD DROP OFF AND LOAD, PROCEED STRAIGHT INTO ERASMUS KLOOF TAXI RANK DROP OFF AND LOAD.

RETURN BACK THE SAME ROUTE, AND DROPPING OFF AND LOAD.

7.1.1.1 DENNEBOOM/MAMELODI EAST TAXI RANK (Origin), SILVERLAKE TEMORARY ALLOCATED TAXI RANK (Destination) - GPTSHMATA1920(1001MY1000MM00052112)FROM DENNEBOOM/MAMELODI EAST TAXI RANK LOAD, PROCEED AND JOIN MASAKHANE ROAD, PROCEED AND JOIN SIMON VER MOOTEN ROAD DROP OFF AND LOAD, PROCEED AND TURN LEFT INTO LYNWOOD ROAD DROP OFF AND LOAD, PROCEED AND PASS HANSDRIJDOM ROAD, PROCEED STRAIGHT INTO SILVERLAKE TEMPORARY ALLOCATED TAXI RANK DROP OFF AND LOAD.

RETURN

FROM SILVERLAKE TEMPORARY ALLOCATED TAXI RANK LOAD, PROCEED AND JOIN LYNWOOD ROAD, PROCEED STRAIGHT AND TURN RIGHT INTO SIMON VER MOOTEN ROAD DROP OFF AND LOAD, PROCEED AND JOIN ZASAM STREET DROP OFF AND LOAD, PROCEED AND TURN RIGHT INTO MASAKHANE ROAD, PROCEED INTO DENNEBOOM/MAMELODI EAST TAXI RANK.

7.1.1.1 DENNEBOOM/MAMELODI EAST TAXI RANK (Origin), SILVERLAKE TEMORARY ALLOCATED TAXI RANK (Destination) - GPTSHMATA1920A1(1001MY1000MM00052113)FROM DENNEBOOM/MAMELODI EAST TAXI RANK LOAD, PROCEED INTO MASAKHANE ROAD, PROCEED AND JOIN SIMON VER MOOTEN ROAD DROP OFF AND LOAD, PROCEED AND TURN LEFT INTO OLD PRETORIA ROAD DROP OFF AND LOAD, PROCEED AND TURN RIGHT INTO LIBERTAS ROAD DROP OFF AND LOAD, PROCEED AND TURN LEFT INTO STELLENBERG ROAD DROP OFF AND LOAD, PROCEED AND PASS HANSDRIJDOM ROAD, PROCEED INTO TRADE CENTRE DROP OFF AND LOAD.

RETURN BACK THE SAME ROUTE, DROP OFF AND LOAD.

7.1.1.1 DENNEBOOM/MAMELODI EAST TAXI RANK (Origin), CONSTANTIA PARK TEMPORARY ALLOCATED TAXI RANK (Destination) - GPTSHMATA1921(1001MY1205OE00052114)FROM DENNEBOOM/MAMELODI EAST TAXI RANK LOAD, PROCEED AND JOIN MASAKHANE ROAD, PROCEED AND JOIN SIMON VER MOOTEN ROAD DROP OFF AND LOAD, PROCEED AND TURN RIGHT INTO LYNWOOD ROAD DROP OFF AND LOAD, PROCEED AND TURN LEFT INTO GENERAL LOUIS BOTHA AVENUE DROP OFF AND LOAD, PROCEED STRAIGHT AND TURN LEFT INTO ATTER BURY ROAD DROP OFF AND LOAD, PROCEED TURN RIGHT INTO WINDSOR DRIVE DROP OFF AND LOAD, PROCEED AND TURN RIGHT INTO JAQUELINE STREET DROP OFF AND LOAD, PROCEED TURN LEFT INTO SERENE STREET DROP OFF AND LOAD, PROCEED AND TURN LEFT INTO SERENE STREET DROP OFF AND LOAD, PROCEED AND TURN LEFT INTO ISIE SMUTS STREET DROP OFF AND LOAD, PROCEED AND TURN LEFT INTO DUVERNOY STREET DROP OFF AND LOAD, PROCEED STRAIGHT INTO CONSTANTIA PARK TEMPORARY ALLOCATED TAXI RANK DROP OFF AND LOAD.

RETURN BACK THE SAME ROUTE, DROP OFF AND LOAD.

7.1.1.2 DENNEBOOM/MAMELODI EAST TAXI RANK (Origin), ELARDUSPARK VIA MORELETA PARK TEMPORARY ALLOCATED TAXI RANK (Destination) - GPTSHMATA1922(1001MY1205MT00052115)FROM DENNEBOOM/MAMELODI EAST TAXI RANK LOAD, PROCEED AND JOIN MASAKHANE ROAD, PROCEED AND JOIN WATLOO ROAD, PROCEED AND JOIN WATER MEYER STREET DROP OFF AND LOAD, PROCEED AND TURN RIGHT INTO CUSSONIA STREET DROP OFF AND LOAD, PROCEED AND TURN LEFT INTO MEIRING NAUDE STREET DROP OFF AND LOAD, PROCEED AND CROSS LYNWOOD ROAD, PROCEED STRAIGHT INTO N1 SOUTH, PROCEED STRIAGHT AND TURN LEFT INTO DELMAS OFF RAMP, TURN RIGHT INTO ELARDUS PARK SHOPPING CENTRE DROP OFF AND LOAD.

RETURN BACK THE SAME ROUTE, DROP OFF AND LOAD.

7.1.1.2 DENNEBOOM/MAMELODI EAST TAXI RANK (Origin), WOODLOANDS/MORELETA EAST TEMPORARY ALLOCATED TAXI RANK (Destination) - GPTSHMATA1923(1001MY1205MW00052116)FROM DENNEBOOM/MAMELODI EAST TAXI RANK LOAD, PROCEED AND JOIN MASAKHANE ROAD, TURN LEFT INTO SIMON VER MOOTEN ROAD DROP OFF AND LOAD, PROCEED AND TURN LEFT INTO OLD PRETORIA ROAD DROP OFF AND LOAD, PROCEED TURN RIGHT INTO LIBERTAS ROAD DROP OFF AND LOAD, PROCEED TURN LEFT INTO STELLENBERG AVENUE DROP OFF AND LOAD, PROCEED AND TURN LEFT INTO OLYMPUS DRIVE DROP OFF AND LOAD, PROCEED AND TURN RIGHT INTO HANS STRYDOM ROAD DROP OFF AND LOAD, PROCEED AND TURN LEFT INTO OLYMPUS DRIVE DROP OFF AND LOAD, PROCEED AND JOIN DEVILLE BOIS MARVIL DRIVE DROP OFF AND LOAD, PROCEED STRAIGHT UPTO OLIVEWOOD CENTRE DROP OFF AND LOAD, PROCEED STRAIGHT UPTO ELARDUS PARK SHOPPING CENTRE DROP OFF AND LOAD.

RETURN BACK THE SAME ROUTE. DROP OFF AND LOAD.

7.1.1.2 DENNEBOOM/MAMELODI EAST TAXI RANK (Origin), ONBEKEND/WELBEKEND TEMPORARY ALLOCATED TAXI RANK (Destination) - GPTSHMATA1924(1001MY1205UD00052118)FROM DENNEBOOM/MAMELODI EAST TAXI RANK LOAD, PROCEED AND JOIN MASAKHANE ROAD, PROCEED AND JOIN SIMON VER MOOTEN ROAD DROP OFF AND LOAD. PROCEED AND TURN LEFT INTO LYWOOD ROAD DROP OFF AND LOAD. PROCEED AND TURN RIGHT INTO HANS STRYDOM ROAD DROP OFF AND LOAD, PROCEED AND TURN LEFT INTO GARSFONTEIN ROAD DROP OFF AND LOAD, PROCEED AND PASS PRETORIA EAST HOSPITAL DROP OFF AND LOAD, PASS WOODLANDS BOULEVARD, MOOIKLOOF, RIETFONTIEN, GROOTFONTEIN, TIERPOORT, PROCEED AND TURN LEFT INTO R25 TO BRONKHORSPRUIT, PROCEED AND TURN LEFT INTO M6(LYNWOOD ROAD) DROP OFF AND LOAD.

RETURN BACK THE SAME ROUTE, DROP OFF AND LOAD.

7.1.1.2 DENNEBOOM/MAMELODI EAST TAXI RANK (Origin), MARABASTAD VIA GEZINA/SOUTPAN/CHAMBELIN (Destination) - GPTSHMATA1903A3(1001MY1001IF00052051)FROM MAMELODI EAST TAXI RANK, LOAD, TURN LEFT INTO TSAMAYA ROAD, TURN RIGHT INTO CROSS ROAD, PROCEED INTO LEDWABA STREET, PROCEED INTO SIBANDA STREET, TURN RIGHT INTO TSAMAYA ROAD, PASS DENNEBOOM TAXI RANK, PROCEED TO STORMVEOL ROAD, PROCEED TO MICHAEL BRINK STREET, TURN LEFT INTO D.F. MALAN, TURN RIGHT INTO H.F VERWOED DRIVE, PROCEED AND TURN RIGHT INTO DR SALVAGE ROAD, PROCEED TURN LEFT INTO BLOED STREET. PROCEED TURN RIGHT INTO JERUSALEM STREET. PROCEED AND ENTER JERUSALEM TAXI RANK, OFFLOAD AND LOAD ALL THE WAY.

RETURN ROUTE:

FROM JERUSALEM TAXI RANK, LOAD, PROCEED TO BOOM STREET, PROCEED AND TURN LEFT INTO DR SALVAGE STREET, PROCEED AND TURN LEFT INTO VOORTREKKER ROAD, PROCEED TURN RIGHT INTO FREDERIKA STREET. PROCEED AND TURN RIGHT INTO FRATES STREET. PROCEED AND TURN LEFT INTO MICHAEL BRINK, PROCEED TO STORMVOEL ROAD, PROCEED AND TURN RIGHT INTO MASAKHANE ROAD, PROCEED INTO TSAMAYA ROAD, TURN LEFT INTO SIBANDA STREET, TURN RIGHT INTO LEDWABA STREET, PROCEED INTO CROSS ROAD, PROCEED AND TURN LEFT INTO TSAMAYA ROAD, PROCEED AND ENTER MAMELODI EAST TAXI RANK, OFFLOAD AND ALL THE WAY.

7.1.1.2 DENNEBOOM/MAMELODI EAST TAXI RANK (Origin), MARABASTAD VIA GEZINA/SOUTPAN/CHAMBELIN (Destination) - GPTSHMATA1903A4(1001MY1001IF00052052)FROM MAMELODI EAST TAXI RANK, LOAD, TURN LEFT INTO TSAMAYA ROAD, TURN RIGHT INTO CROSS RÓAD, PROCEED INTO LEDWABA STREET, PROCEED INTO SIBANDA STREET, TURN RIGHT INTO TSAMAYA ROAD, PASS DENNEBOOM TAXI RANK, PROCEED TO STORMVEOL ROAD, TURN LEFT INTO SOUTPAN ROAD, PROCEED TO DR SALVAGE ROAD, PROCEED STRAIGHT INTO BLOED STREET, OFFLOAD AND LOAD, PROCEED AND TURN RIGHT INTO JERUSALEM STREET, PROCEED AND ENTER MARABASTAD MAIN TAXI RANK, OFFLOAD AND LOAD.

RETURN USING SAME ROUTE

7.1.1.2 DENNEBOOM STATION MAIN TAXI RANK (Origin), PRETORIA BLOED STREET MAIN TAXI RANK (Destination) -GPTSHMATA1901(1001MY1001OL00052037)FROM DENNEBOOM/MAMELODI EAST TAXI RANK, LOAD, TURN LEFT INTO TSAMAYA ROAD PROCEED TO WATLOO ROAD. TURN RIGHT INTO OLD PRETORIA ROAD. PROCEED INTO CHURCH STREET, PROCEED AND TURN LEFT INTO PRINSLOO STREET, TURN RIGHT INTO PRETORIUS STREET, TURN RIGHT INTO VANDER WALT STREET, PROCEED AND TURN RIGHT INTO BLOED STREET TAXI RANK, OFFLOAD AND LOAD. OFFLOAD AND LOAD ALL THE WAY.

RETURN ROUTE:

FROM BLOED STREET MAIN TAXI RANK, LOAD, TURN RIGHT INTO PRINSLOO STREET, PROCEED AND TURN LEFT INTO VERMELEUN STREET, PROCEED INTO CHURCH STREET, PROCEED TO OLD PRETORIA ROAD. PROCEED AND TURN LEFT INTO WATLOO ROAD, TURN INTO ZASM STREET, TURN INTO MASAKHANE ROAD, PROCEED AND ENTER DENNEBOOM/ MAMELODI EAST TAXI RANK, OFFLOAD AND LOAD ALL THE WAY.

7.1.1.2 DENNEBOOM\MAMELODI MAIN TAXI RANK (Origin), PRETORIA CBD (Destination) -GPTSHMATA1901A1(1001MY1001OL00052038)ALTERNATIVE 1. FROM DENNEBOOM STATION MAIN TAXI RANK, PROCEED AND JOIN PRETORIUS STREET, COLBAYN, PROCEED AND TURN LEFT INTO HEMILTON ROAD, TURN RIGHT IN EASLYN STREET, PROCEED TO SUNNYSIDE, JOIN SKINNER STREET, TURN RIGHT VAN DER WALT STRET, PROCEED INTO BLOED STREET, PROCEED TO BLOED STREET MAIN TAXI RANK, OFFLOAD ONLY,

RETURN ROUTE:

FROM BLOED STREET MAIN TAXI RANK, TURN RIGHT INTO BOOM STREET, TURN RIGHT INTO PRINSLOO STREET, LOAD, PROCEED AND TURN LEFT INTO SCHOEMAN STREET, PROCEED STRAIGHT INTO N4 EAST,

TURN LEFT INTO WATERMEYER STREET, PROCEED STRAIGHT INTO WATLOO ROAD, PROCEED AND TURN LEFT INTO ZASM STREET, PROCEED AND TURN RIGHT INTO MASAKHANE STREET, PROCEED AND ENTER DENNEBOOM STATION MAIN TAXI RANK. OFFLOAD AND LOAD.

7.1.1.2 DENNEBOOM STATION MAIN TAXI RANK (Origin), BOSMAN STATION TAXI RANK (Destination) -GPTSHMATA1902(1001MY1001K100052041)FROM DENNEBOOM STATION MAIN TAXI RANK, LOAD, PROCEED STRAIGHT INTO MASAKHANE ROAD, PROCEED STRAIGHT INTO WATLOO ROAD, PROCEED STRAIGHT INTO WATERMEYER ROAD, PROCEED AND TURN RIGHT INTO N4 WEST, PROCEED STRAIGHT INTO PRETORIUS STREET, PROCEED AND TURN LEFT INTO GORDON ROAD, LOAD AND OFFLOAD, PROCEED AND TURN RIGHT INTO DUNCAN STREET, OFFLOAD ONLY, PROCEED AND TURN RIGHT INTO LYNWOOD ROAD, LOAD AND OFFLOAD, PROCEED AND TURN RIGHT INTO PARK STREET, OFFLOAD, PROCEED AND PASS LOFTUS STADIUM, PROCEED AND TURN LEFT INTO ANDRIES STREET OFFLOAD PROCEED AND TURN RIGHT INTO BOSMAN STATION MAIN TAXI RANK, LOAD AND OFFLOAD.

RETURN USING SAME ROUTE:

7.1.1.2 DENNEBOOM/MAMELODI EAST TAXI RANK (Origin), MARABASTAD VIA GEZINA/SOUTPAN/CHAMBELIN (Destination) - GPTSHMATA1903(1001MY1001IF00052042)(A) FROM DENNEBOOM TAXI RANK, LOAD, TURN LEFT INTO TSAMAYA ROAD, PROCEED TO STORMVEOL ROAD, PROCEED TO MICHAEL BRINK STREET, TURN LEFT INTO D.F. MALAN, TURN RIGHT INTO H.F VERWOED DRIVE, PROCEED AND TURN RIGHT INTO DR SALVAGE ROAD, PROCEED TURN LEFT INTO BLOED STREET, PROCEED TURN RIGHT INTO JERUSALEM STREET, PROCEED AND ENTER JERUSALEM TAXI RANK, OFFLOAD AND LOAD ALL THE WAY.

RETURN ROUTE:

FROM JERUSALEM TAXI RANK, LOAD, PROCEED TO BOOM STREET, PROCEED AND TURN LEFT INTO DR SALVAGE STREET, PROCEED AND TURN LEFT INTO VOORTREKKER ROAD, PROCEED TURN RIGHT INTO FREDERIKA STREET, PROCEED AND STURN RIGHT INTO FRATES STREET, PROCED AND TURN LEFT INTO MICHAEL BRIK, PROCEED TO STORMVOEL ROAD, PROCEED AND TURN RIGHT INTO MASAKHANE ROAD, PROCEED AND TURN RIGHT INTO ZASM STREET, TURN RIGHT INTO MASAKHANE STREET, PROCEED AND ENTER DENNEBOOM TAXI RANK, OFFLOAD AND LOAD ALL THE WAY.

7.1.1.2 DENNEBOOM/MAMELODI EAST TAXI RANK (Origin), MARABASTAD VIA GEZINA/SOUTPAN/CHAMBELIN (Destination) - GPTSHMATA1903A1(1001MY1001IF00052044)FROM DENNEBOOM TAXI RANK, LOAD, TURN LEFT INTO TSAMAYA ROAD, PROCEED TO STORMVOEL, PROCEED AND TURN LEFT INTO SOUTPAN ROAD, PROCEED TO BLOED STREET, OFFLOAD ONLY, TURN RIGHT INTO JERUSALEM STREET, PROCEED AND ENTER JERUSALEM TAXI RANK, OFFLOAD AND LOAD ALL THE WAY.

RETURN ROUTE:

FROM JERUSALEM TAXI RANK, LOAD, TURN RIGHT INTO BOOM STREET, PROCEED TO DR SALVAGE, PROCEED TO SOUTPAN ROAD, PROCEED AND TURN LEFT INTO SOUTPAN, PROCEED INTO MICHAEL BRINK, PROCEED TO STORMVOEL, PROCEED TO MASAKHANE ROAD, PROCEED AND TURN RIGHT INTO ZASM STREET, TURN RIGHT INTO MASAKHANE STREET, PROCEED AND ENTER DENNEBOOM TAXI RANK, OFFLOAD AND LOAD ALL THE WAY.

7.1.1.3 DENNEBOOM/MAMELODI EAST TAXI RANK (Origin), MARABASTAD VIA GEZINA/SOUTPAN/CHAMBELIN (Destination) - GPTSHMATA1903A2(1001MY1001IF00052045)FROM DENNEBOOM TAXI RANK, TURN RIGHT INTO TSAMAYA ROAD, PROCEED TO STORMVOEL ROAD,PROCEED TO MICHAEL BRINK, TURN LEFT INTO CHAMBERLIAN ROAD, PROCEED TURN RIGHT INTO SOUTPAN ROAD,PROCEED TO BLOED STREET, OFFLOAD ONLY, TURN RIGHT INTO JERUSALEM STREET, PROCEED AND ENTER JERUSALEM TAXI RANK, OFFLOAD AND LOAD ALL THE WAY.

RETURN ROUTE:

FROM JERUSALEM TAXI RANK, LOAD, TURN RIGHT INTO BOOM STREET, PROCEED TO DR SALVAGE, PROCEED TO SOUTPAN ROAD, PROCEED AND TURN LEFT INTO SOUTPAN, PROCEED TO STORMVOEL, PROCEED TO MASAKHANE ROAD, PROCEED AND TURN RIGHT INTO ZASM STREET, TURN RIGHT INTO MASAKHANE STREET, PROCEED AND ENTER DENNEBOOM TAXI RANK, OFFLOAD AND LOAD ALL THE WAY

7.1.1.3 DENNEBOOM/MAMELODI EAST TAXI RANK (Origin), TEMBISA OAKMOOR TAXI RANK (Destination) -GPTSHMATA1932A1(1001MY1001MK10052127)FROM DENNEBOOM/MAMELODI EAST TAXI RANK LOAD, PROCEED AND JOIN MASAKHANE ROAD, PROCEED AND JOIN WATLOO ROAD, PROCEED AND JOIN WATER MEYER ROAD, TURN RIGHT INTO N4 WEST, PROCEED AND TURN LEFT INTO N1 SOUTH, PROCEED TURN LEFT INTO BOTHA AVENUE, DROP OFF AT IRENE STATION, PROCEED AND JOIN IRENE ROAD, PROCEED STRAIGHT UNTIL AT OLIFANTS FONTEIN ROAD DROP OFF, PROCEED AND PASS TEMBISA HOSPITAL DROP OFF, PROCEED AND JOIN BRIAN MAZIBUKO STREET, PROCEED STRAIGHT INTO TEMBISA OAKMOOR TAXI RANK DROP OFF AND LOAD.

RETURN BACK THE SAME ROUTE.

7.1.1.3 DENNEBOOM/MAMELODI EAST TAXI RANK (Origin), BROOKLYN TAXI RANK (Destination) -GPTSHMATA1925(1001MY1000L300052119)FROM DENNEBOOM/MAMELODI EAST TAXI RANK LOAD, PROCEED AND JOIN MASAKHANE ROAD, PROCEED AND JOIN SIMON VER MOOTEN ROAD DROP OFF AND LOAD, PROCEED AND TURN RIGHT INTO N4, TO PRETORIA, PROCEED AND TURN LEFT INTO GORDON ROAD DROP OFF AND LOAD, PROCEED AND JOIN DUNCAN ROAD DROP OFF AND LOAD, PROCEED UPTO BROOKLYN SHOPPING CENTRE TAXI RANK DROP OFF AND LOAD.

RETURN ROUTE:

FROM BROOKLYN SHOPPING CENTRE TAXI RANK LOAD, PROCEED INTO DUNCAN STREET, PROCEED AND TURN RIGHT INTO LYNWOOD ROAD DROP OFF AND LOAD, PROCEED AND TURN LEFT INTO LYNBURN ROAD DROP OFF AND LOAD, PROCEED TURN RIGHT INTO WATER MEYER STREET DROP OFF AND LOAD, PROCEED AND JOIN WATLOO ROAD, TURN LEFT INTO ZASM ROAD, PROCEED STRAIGHT INTO DENNEBOOM/MAMELODI EAST TAXI RANK.

7.1.1.3 DENNEBOOM/MAMELODI EAST TAXI RANK (Origin), CENTURION TAXI RANK (Destination) -GPTSHMATA1926(1001MY1001KT00052120)FROM DENNEBOOM/MAMELODI EAST MAIN TAXI RANK, LOAD, PROCEED INTO MASAKHANE ROAD, PROCEED INTO WATLOO ROAD, PROCEED INTO WATERMEYER ROAD, PROCEED AND TURN RIGHT INTO N4 WEST, PROCEED ANDD TURN LEFT INTO N1 SOUTH, PROCEED AND OFFRAMP LEFT INTO JOHN VOSTER DRIVE, PROCEED AND TURN RIGHT INTO LENCHEN AVENUE, TURN LEFT INTO SOUTH STREET, TURN LEFT INTO CENTURION MAIN TAXI RANK, OFFLOAD AND LOAD.

RETURN TRIP.

FROM CENTURION MAIN TAXI RANK, LOAD, TURN RIGHT INTO SOUTH STREET, PROCEED AND TURN RIGHT INTO HEUEEL STREET, PROCEED AND TURN LEFT INTO JOHN VOSTER DRIVE, PROCEED AND TURN LEFT INTO N1 NORTH, PROCEED AND TURN LEFT INTO N4 EAST, PROCEED AND TURN LEFT INTO WATERMEYER ROAD, PROCEED AINTO WATLOO ROAD, TURN LEFT INTO ZASM STREET, PROCEED AND TURN RIGHT INTO MASAKHANE ROAD, PROCEED AND ENTER DENNEBOOM STATION MAIN TAXI RANK, OFFLOAD AND LOAD,

7.1.1.3 DENNEBOOM/MAMELODI EAST TAXI RANK (Origin), MIDRAND/ALEXANDRA/SANDTON CITY (Destination) -GPTSHMATA1927(1001MY1001KO10052121)FROM DENNEBOOM/MAMELODI EAST MAIN TAXI RANK, LOAD, PROCEED INTO MASAKHANE ROAD, PROCEED INTO WATLOO ROAD, PROCEED STRAIGHT INTO WATERMEYER ROAD, PROCEED AND TURN RIGHT INTO N4 WEST, PROCEED AND TURN LEFT N1 SOUTH, PROCEED AND PASS CENTURION, PROCEED TURN LEFT INTO OLD JOHANNESBURG ROAD, PROCEED AND TURN RIGHT INTO BRAKFONTEIN ROAD, PROCEED AND TURN LEFT INTO OLD JOHANNESBURG ROAD. PROCEED AND TURN RIGHT INTO R562 WEST, TURN LEFT INTO NOORDWYK LEYER ROAD, PLROCEED AND TURN LEFT INTO VODACOM BOULEVARD, OFFLOAD ONLY, TURN BACK INTO BOULEVARD ROAD, PROCEED AND TURN LEFT INTO NOORDWYK LEYER ROAD, PROCEED AND TURN LEFT INTO NEW ROAD AVENUE, PROCEED AND TURN RIGHT INTO OLD PRETORIA MAIN ROAD, PROCEED AND TURN LEFT INTO SUID STREET, PROCEED INTO MIDRAND TAXI RANK, OFFLOAD ONLY, TURN RIGHT INTO SUID STREET, TURN LEFT INTO OLD PRETORIA MAIN ROAD, PROCEED AND TURN RIGHT INTO ALLENDALE ROAD, TURN LEFT MI SOUTH, PROCEED AND OFFRAMP LEFT INTO WOODMEAD ROAD, PROCEED AND TURN LEFT INTO WOODMEAD DRIVE, PROCEED AND TURN RIGHT INTO PRETORIA MAIN ROAD, PROCEED AND TURN LEFT INTO WATT AVENUE, PROCEED AND TURN LEFT INTO THIRD AVENUE, PROCEED INTO ALEXANDER MAIN TAXI RANK, OFFLOAD ONLY, PROCEED AND TURN RIGHT INTO THIRD AVENUE, PROCEED AND TURN LEFT INTO OLD PRETORIA MAIN ROAD, PROCEED AND TURN RIGHT INTO M85 (ARTRIGHT DRIVE), PROCEED AND TURN LEFT INTO KATHERINE AVENUE, TURN RIGHT SANDTON CITY MAIN TAXI RANK, OFFLOAD AND LOAD.

RETURN BACK USING SAME ROUTE.

7.1.1.3 DENNEBOOM/MAMELODI EAST TAXI RANK (Origin), HAMMANSKRAAL/KOPANONG MAIN TAXI RANK (Destination) - GPTSHMATA1928(1001MY1001N100052122)FROM DENNEBOOM STATION MAIN TAXI RANK, LOAD, TURN LEFT INTO TSAMAYA ROAD, PROCEED STRAIGHT INTO STORMVOEL STREET, PROCEED AND TURN RIGHT INTO N1 NORTH, PROCEED TURN LEFT AT WALLMANSTHAL OFF RAMP, TURN RIGHT INTO R101 NORTH, PROCEED AND CROSS DOUGLAS ROAD, PROCEED AND TURN LEFT INTO HAMMANSKRAAL/KOPANONG MAIN TAXI RANK.

FROM HAMMANSKRAAL KOPANONG MAIN TAXI RANK, LOAD, TURN RIGHT INTO HERMAN STREET, TURN RIGHT INTO R101, TURN LEFT TOWARDS WALLMANSTHAL ROAD, PROCEED AND TURN RIGHT INTO N1 SOUTH, PROCEED AND TURN LEFT INTO STORMVOEL/MAMELODI OFF RAMP, PROCEED AND TURN LEFT STORMVOEL ROAD, PROCEED AND TURN RIGHT INTO MASAKHANE ROAD, TURN RIGHT INTO ZASM STREET, PROCEE INTO DENNEBOOM MAIN TAXI RANK. OFFLOAD AND LOAD 7.1.1.3 DENNEBOOM STATION MAIN TAXI RANK (Origin), EKANGALA TEMPORARY ALLOCATED TAXI RANK (Destination) - GPTSHMATA1929(1001MY1201D410052123)FROM DENNEBOOM STATION LOAD, TURN RIGHT INTO TSAMAYA ROAD, PROCEED AND TURN LEFT INTO BAVIAAN ROAD,PROCEED AND RIGHT INTO CULLINAN ROAD, PROCEED AND PASS CULLINAN SHOPPING CENTRE, PROCEED AND TURN LEFT INTO BRONKORSPRUIT ROAD, PROCEED AND TURN RIGHT INTO EKANGALA TAXI RANK, OFFLOAD AND LOAD.

RETURN SAME ROUTE

7.1.1.3 DENNEBOOM/MAMELODI EAST TAXI RANK (Origin), WONDERBOOM STATION/WONDERPARK/ROSSLYN (Destination) - GPTSHMATA1931(1001MY1000N800052124)FROM DENNEBOOM/MAMELODI EAST TAXI RANK LOAD, INTO TSAMAYA ROAD PROCEED AND JOIN STORMVOEL PROCEED TURN RIGHT INTO N1 TO PIETERSBURG PROCEED TURN LEFT INTO ZAMBESI DRIVE PROCEED PASS KOLONADE, SINOVILLE PROCEED AND TURN RIGHT INTO LAVENDER ROAD, TURN LEFT INTO ONDERSTEPOORT ROAD TURN LEFT INTO M1 TO PRETORIA PROCEED UPTO WONDERBOOM STATION DROP OFF AND LOAD, TURN RIGHT INTO RACHEL DE BEER STREET PROCEED PASS THERESA PARK DROP OFF, PROCEED ON RACHEL DE BEER, PROCEED AND JOIN BRITS ROAD, CROSS OVER (R80) MABOPANE HIGHWAY TURN RIGHT INTO HEINRICH AVENUE TURN RIGHT INTO WONDERPARK SHOPPING CENTRE DROP OFF AND LOAD, FROM WONDERPARK SHOPPING CENTRE TURN LEFT INTO HINRICH AVENUE TURN LEFT INTO BRITS ROAD PROCEED AND TURN LEFT INTO R80 MABOPANE HIGHWAY PROCEED UNTIL AT ROSSLYN OFF RAMP TURN LEFT INTO BRITS ROAD PROCEED AND JOIN ROSSLYN ROAD INTO ROSSLYN SHOPPING CENTRE DROP OFF AND LOAD,

RETURN BACK SAME ROUTE TO WONDERBOOM STATION, TURN RIGHT INTO ONDERSTEPOORT ROAD PROCEED AND TURN RIGHT INTO LAVENDER ROAD PROCEED AND TURN LEFT INTO ZAMBESI ROAD PROCEED, PASS SINOVILLE, PASS KOLONADE PROCEED AND TURN RIGHT INTO N1 SOUTH PROCEED AND TURN LEFT INTO STORNVOEL / MAMELODI OFF RAMP PROCEED AND TURN LEFT STORMVOEL ROAD TURN RIGHT INTO MASAKHANE ROAD TURN RIGHT INTO ZASM STREET, TURN RIGHT INTO DENNEBOOM STATION DROP OFF.

7.1.1.3 DENNEBOOM/MAMELODI EAST TAXI RANK (Origin), WONDERBOOM STATION/WONDERPARK/ROSSLYN (Destination) - GPTSHMATA1931A1(1001MY1000N900052125)FROM DENNEBOOM/MAMELODI EAST TAXI RANK LOAD, INTO TSAMAYA ROAD PROCEED AND JOIN STORMVOEL PROCEED TURN RIGHT INTO N1 TO PIETERSBURG PROCEED TURN LEFT INTO ZAMBESI DRIVE PROCEED PASS KOLONADE, SINOVILLE PROCEED AND TURN RIGHT INTO LAVENDER ROAD, TURN LEFT INTO ONDERSTEPOORT, PROCEED AND PASS AKASIA, PROCEED AND JOIN BRITS ROAD PROCEED AND JOIN ROSSELYN ROAD, PROCEED STRAIGHT INTO ROSSLYN TAXI RANK DROP OFF AND LOAD.

RETURN BACK THE SAME ROUTE. DROP OFF AND LOAD.

7.1.1.3 DENNEBOOM/MAMELODI EAST TAXI RANK (Origin), TEMBISA OAKMOOR TAXI RANK (Destination) -GPTSHMATA1932(1001MY1001MK10052126)FROM DENNEBOOM/MAMELODI EAST TAXI RANK LOAD, PROCEED AND JOIN MASAKHANE ROAD, PROCEED AND JOIN WATLOO ROAD, PROCEED AND JOIN WATER MEYER ROAD, TURN RIGHT INTO N4 WEST, PROCEED AND TURN LEFT INTO N1 SOUTH, PROCEED TURN LEFT INTO JAN SMUTS OFF RAMP (R21) PROCEED AND TURN LEFT INTO OLIFANTSFONTEIN OFF RAMP, TURN RIGHT OLD KEMPTON PARK ROAD DROP OFF, PROCEED STRAIGHT AND TURN LEFT INTO OLD KEMPTON PARK DROP OFF ROAD, TURN RIGHT INTO TEMBISA SOUTH ROAD DROP OFF, PROCEED AND TURN LEFT INTO BRIAN MAZIBUKO STREET DROP OFF, PROCEED STRAIGHT INTO TEMBISA OAKMOOR TAXI RANK DROP OFF AND LOAD.

RETURN BACK THE SAME ROUTE.

- 7.1.1.4 DENNEBOOM STATION MAIN TAXI RANK (Origin), Ga-Kgapane (Duiwelskloof) (Destination) -GPTSH(MATA)1939(1001MY1208Q810278267)DENNEBOOM /MAMELODI EAST TAXI RANK. GA-KGAPANE MAIN TAXI RANK FROM DENNEBOOM/MAMELODI EAST TAXI RANK, LOAD, TURN LEFT INTO TSAMAYA ROAD, PROCEED STRAIGHT AND JOIN STORMVOEL ROAD, TURN RIGHT INTO N1 NORTH, OFFRAMP INTO TZANEEN ROAD, PROCEED AND PASS PIETERSBURG, TURN RIGHT INTO SOLOMON DALE ROAD, PROCEED AND PASS MOEKETSI RAILWAY STATION, JOIN DUIWELKLOOF ROAD, TURN LEFT INTO MODJADJI DRIVE , TURN LEFT INTO GA-KGAPANE MAIN TAXI RANK. OFF-LOAD AND LOAD. RETURN BACK SAME ROUTE TO DENNEBOOM /MAMELODI EAST TAXI RANK.
- 7.1.1.4 DENNEBOOM/MAMELODI EAST TAXI RANK (Origin), SOSHANGUVE (SOSHANGUVE) (Destination) -GPTSH(MATA)1936A(1001QA1000MW00170899)From Denneboom Taxi Rank in Mamelodi via Stormvoel Road into N1 High way join to Bakwena Platinum Road- join Mabopane High Way (R80) – join Commissioner Street- proceed and turn right into Buitekant Street – proceed and turn left into Rietgat Taxi Rank and back to Mamelodi using the same route off loading only.

From Rietgat Taxi rank in Soshanguve- turn right into Buitekant Street- proceed into Commissioner Street – join Mabopane High Way (R80) join Bakwena Platinum Road join N1 High Way into Stormvoel Road turn right into Denneboom Taxi rank off loading only and return back to Soshanguve using the same route. ALTERNATIVE ROUTE

From Denneboom Taxi Rank in Mamelodi turn left into Stormvoel road, proceed with Stormvoel road, turn right into N1 Pietersburg High Way proceed and turn left into Walmanstal R163 road proceed and turn right into Hammanskraal R101 road, turn right into Rooival R101 road proceed and turn right into Soutpans M35 road, proceed and turn left into Soshanguve road and turn right into Commissioner road proceed and turn right into Buitekant Street proceed and turn left into Rietgat Taxi Rank in Soshanguve and return using the same route(back to denneboom taxi rank) in Mamelodi.

7.1.1.4 MAMELODI EAST TEMPORARY ALLOCATED TAXI RANK (Origin), ROSSLYN MAIN TAXI RANK (Destination) -GPTSH(MATA)1931A1(10024D1001Q600170903)From Mamelodi East informal Taxi Rank join Baviaan Road proceed and turn left into Zambezi/ cullinan Road proceed, drop and load at Baviaanspoort, kameeldrift, Zambezi Shopping mall, kolonade, Sinoville proceed and turn right into Lavender road, turn left into Onderstepoort, proceed and pass Akasia proceed and join Brits Road proceed and join Rosslyn road proceed and turn left into Rosslyn Shopping Centre proceed and turn left into Rosslyn Taxi Rank drop and load all the way.

7.1.1.4 Silverton (Old Pretoria Rd) (Origin), Silverton (Old Pretoria Rd) (Destination) -

GPTSH(MATA)1937(1000PH1000PH00170570)FROM SILVERTON RAILWAY STATION TO AROUND SILVERTON AREA

From Silverton station on Moreleta street towards west proceed straight turn left into Cresswell street proceed turn right into Pretoria Road proceed straight turn left into Cussonia street proceed straight turn left into Onida street proceed join Fakkel street proceed straight turn left into Moreleta street to Silverton station load and off load. Drop off and load all the way.

B. From Silverton station on Moreleta street toward west into Dykor street proceed straight turn left into Pretoria street proceed and turn right into Fakkel street proceed and turn left into President street proceed straight turn left into Van wyk street proceed straight turn left into Jansmyn street proceed and turn right into Fountain street proceed turn left into Moreleta street. Proceed up to Silverton station informal taxi rank, drop off and load all the way.

7.1.1.4 DENNEBOOM\MAMELODI MAIN TAXI RANK (Origin), DE LA REY (Lyttleton Manor) (Destination) -GPTSH(MATA)1938(1001P91372YD00170574)ALTERNATIVE

From Denneboom – Simon Ver Mooten turn left proceed – drop and load on corner Hans Strydom (M10) and R104 (Bronkhorstpruit) proceed straight drop and load into Mooiplaas A.H. proceed into Pienaarspoort A.H. area drop and load proceed and turn right on R515 (R25) Kempton park.

Proceed into Bapsfontein A.H. Road. Proceed drop & load in Donkerhoek A.H. area proceed drop/load in Boschkop A.H. area proceed drop/load in Kanana informal settlement area.

Proceed and turn left into R25 drop/load on Rietfontein A.H. area proceed drop/load in Dorstfontein A.H. area proceed drop/load in Vaalbank A.H. area. Proceed and turn left into Dela Ray street proceed turn right into Lamhan street informal taxi rank.

Return the same route drop off and load all the way.

RETURN ROUTE

From Onbekend informal taxi rank proceed straight on R25 Bronkhorstpruit Road proceed and pass corner M6 and R25 informal taxi rank proceed on R25 north and turn left into R515 (R25) proceed and turn left into R104 proceed and turn right into Hans Strydom proceed into Mamelodi East taxi rank drop off and load all the way.

7.1.1.4 DENNEBOOM STATION MAIN TAXI RANK (Origin), DENNILTON MAIN TAXI RANK* (Destination) -

GPSTH(MATA)1933 (1001MY10020G00170533) FROM DENNEBOOM/ MAMELODI EAST TAXÍ RANK LOAD, TURN RIGHT INTO TSAMAYA ROAD, PROCEED AND TURN LEFT INTO BAVIAAN ROAD, PROCEED STRAIGHT AND JOIN MOLOTO, PROCEED AND PASS MOLOTO VILLAGE, PROCEED AND TURN LEFT INTO KWAMHLANGA TAXI RANK, OFF LOAD AND RETURN BACK TO MOLOTO ROAD, PROCEED AND TURN RIGHT INTO DENNILTON ROAD, PROCEED AND OFFF LOAD AT MOTHETSI SHOPPING CENTER, PHILADELPHIA HOSPITAL, TURN RIGHT INTO VERINA ROAD, TURN LEFT INTO DENNILTON TAXI RANK, OFFLOAD AND LOAD.

RETURN BACK SAME ROUTE TO DENNEBOOM /MAMELODI EAST TAXI RANK.

7.1.1.4 DENNEBOOM/MAMELODI MAIN TAXI RANK (Origin), CENTURION TAXI RANK (Destination) -

GPTSH(MATA)1935(1001P91001KT00170561)ALTERNATIVE: From N1 turn left into Rigel Avenue, turn right into Rigel Avenue proceed straight and turn left into Nepture street proceed and turn left into Orion street and turn right into Muskejaad street proceed turn right into Cliff street proceed into Skilpal street proceed and turn left into Elephant street proceed and turn left into Cliff street.

Proceed and off rand into Delmas Road turn right into Hans strydom proceed and join M10 Sunderland Ridge turn left into Kruger Avenue turn right into Hofmeyer turn left into Botha Avenue proceed and turn right into M19 Cantonment Road.

Proceed and join Rabie proceed and turn left into Jean Avenue proceed and turn right into Hendrick Verwoed Avenue. Proceed and turn left into Embarkment road proceed and turn right into Gordon Hood and turn left into Heuwel Avenue proceed and turn right into Mike Crawford street proceed into Centurion taxi rank.

RETURN ROUTE FROM CENTURION TO MAMELODI

Nellmapius to John Voster.

From Centurion main taxi rank proceed and turn right into South street proceed and turn right into Heuwel street proceed and turn left into John Voster proceed and turn left into Nellmapius road proceed straight pass R21 proceed and turn left

into Delmas Road proceed and turn right into N1 north proceed and join N4 proceed and turn left into Water Meyer proceed and join Watloo Road proceed and turn right into Tsamaya Road, proceed and turn right into Denneboom main taxi rank.

7.1.1.4 Silverton (Old Pretoria Rd) (Origin), EASTLYN PLAZA MAIN TAXI RANK (Destination) -GPTSH(MATA)1936(1000PH1001TZ00170565)From Silverton station on Moreleta street proceed straight towards west turn right into Dykor street proceed straight, turn left into Stormvoel street proceed straight turn right into Malgas road and turn left into East Lynn taxi rank. Drop off and load all the way.
B. From Silverton station on Moreleta street towards west proceed straight turn right into Cresswell street proceed turn left into koedoespoort street proceed straight into Baviaanspoort road and turn left into Malgas street and turn left into East Lynn taxi tank. Drop off and load all the way.

- 7.1.1.4 DENNEBOOM/MAMELODI EAST TAXI RANK (Origin), Cullinan (Oak Ave & R513) (Destination) -GPTSH(MATA)1930(1001QA1000Q210120460)FROM DENNEBOOM/ MAMELODI EAST TAXI RANK LOAD, TURN RIGHT INTO TSAMAYA ROAD, PROCEED AND TURN LEFT INTO BAVIAAN ROAD, PROCEED AND RIGHT INTO CULLINAN ROAD, PROCEED STRAIGHT INTO CULLINAN SHOPPING CENTRE DROP OFF AND LOAD, AND RETURN BACK SAME ROUTE TO DENNEBOOM /MAMELODI EAST TAXI RANK.
- 7.1.1.4 DENNEBOOM STATION MAIN TAXI RANK (Origin), NELLMAPIUS\EXT1,2,3,4 (Destination) -GPTSHMATA1916(1001MY1001PO00052312)FROM DENNEBOOM STATION MAIN TAXI RANK .TURN LEFT INTO MASAKHANE ROAD,JOIN SIMON VERMOOTEN ROAD,DROP OFF AND LOAD,TURN LEFT INTO PRETORIA ROAD,TURN LEFT INTO LOV DRIVE AVENUE INTO NELLMAPIUS. DROP OFF AND LOAD.

RETURN BACK THE SAME ROUTES.

1) AOGPGP0127665 2) PL MAPHURUMA 6503025957082	3) 4394 TEMBA, TEMBA, TEMBA, 0407 Temba Taxi
1	Association
4) not available New OL	5) 1 x 15 (Seating)
6)	Gazette Number: GPGTSHW912 (18 Jul 2019)

- .
- 7.1.) Proposed List of Routes
- 7.1.1.) Minibus taxi-type service
- 7.1.1.1. Kopanong Shopping Complex (Origin), Makapanstad Taxi Rank (Destination) -GPTSH(TTA)3901(1001DE10011H00152883)FROM KOPANONG SHOPPING COMPLEX TAXI RANK TURN LEFT INTO HARRY GWALA STREET, PROCEED STRAIHGT TO TEMBA, PASS THROUGH MAJANENG, BABELEGI, BOSPLAAS EAST, PROCEED TO DAN HOUSE VILLAGE, THOUGH MATHIBE STAD,AND PROCEED TO MAKANSTAD TAXI RANK AND RETURN BACK THE SAME ROUTE KOPANONG SHOPPING COMLEX TAXI RANK
- 7.1.1.2. Kopanong Shopping Complex (Origin), Temba NU (Moretele Rural) (Destination) -GPTSH(TTA)3902(1001DE1201GD00152882)FROM KOPANONG SHOPPING COMPLEX TAXI RANK TURN LEFT INTO HARRY GWALA STREET, PROCEED STRAIHGT TO TEMBA, PASS THROUGH KANANA VILLGE (LEHWELERENG), TEMBA VILLAGE, TAMBO VILLAGE, UNIT D VILLAGE, UNIT 5,6 AND 7, ROCKVILL, LEBONENG, MAJANENG, LEPHENG VILLAGE, SUURMAN VILLAGE (TWEEFONTEIN), DILOPYE, DRYGIN, BOSPLAAS EAST AND WEST, BABEGI, PROCEED AND JOIN R101 TO CAROUSEL, RAMOTSE, SEKAMPANENG, MAROKONG, POSION 9 AND 12, REFILWE, KEKANA GARDENS, RENS TOWN, MANDELA VILLAGE, PIENAARS RIVIER, MAUBANE VILLAGE, GREEN SIDE, ONE AND TEN, OPPERMAN, THULWE, PRISKA, POTOANE AND TEMBA CITY SHOPPING COMPLEX RETURN BACK THE SAME ROUTE.
- 7.1.1.3. TEMBA CITY (TEMBA) (Origin), MABOPANE STATION TAXI RANK (Destination) -GPTSH(TTA)3906(1000NS1001QI00199133)FROM TEMBA CITY TAXI RANK, TAMBOVILLE TURN INTO M17 SEKAMPANENG LOAD/OFF LOAD, SUURMAN LOAD/OFF LOAD, DILOPYE LOAD/OFF LOAD, STINKWATER LOAD /OFF LOAD, EERSTERUS LOAD/OFF LOAD, F4, TURN LEFT INTO SOUTPAN ROAD, PROCEED RIGHT INTO SOSHANGUVE OFF LOAD, PROCEED STRAIGHT TO MABOPANE STATION TAXI RANK AND RETURN.
- 7.1.1.4. TEMBA CITY (TEMBA) (Origin), Kwamhlanga (Kwamahlanga) (Destination) -GPTSH(TTA)3907(1000NS8201D610199135)FROM TEMBA CITY RANK THROUGH JUBILEE MALL, RENBRO CENTRE, RUST DE VENTER, RENSTOWN, PROCEED STRAIGHT TO RUSTE VENTER ROAD, LOAD /OFF LOAD PORTION 12,/REFILWE, KEKANA GARDENS, KWALATA LODGE, KLIPDRIFT P SCHOOL, MPHIHLO MILLING, MONGENA GAME LODGE, SAFARI MALL/ELIFE P SCHOOL, DIDIMALA LODGE, DE WAGEN DRIFT, DOOREN SHOP, TURN LEFT INTO KORWE LODGE, ROOIBANK KALLAAGTE, MOLOTO MALL, MOLOTO ROAD LOAD/OFF LOAD AND PROCEED TO MHLANGA SHOPPING CENTRE AND RETURN.

- 7.1.1.5. TEMBA MAGISTRATE COURT TAXI RANK (Origin), Rustenburg Taxi Rank(Rustenburg) (Destination) -GPTSH(TTA)3904(1001T66000YJ10199129)FROM TEMBA CITY TAXI RANK, TAMBOVILLE, SEKAMPANENG, SUURMAN, DILOPYE, STINKWATER, EERSTERUS F4, SOUTPAN, SOSHANGUVE, BAKWENA HIGHWAY (R4), RUSTENBURG TAXI RANK AND RETURN, ALTERNATIVE ROUTE: TEMBA CITY TAXI RANK THROUGH JUBILEE MALL AND KOPANONG TAXI RANK, INTO R101 PASS PETRONELLA, PASS VASFONTEIN, PASS PYRAMID, TURN LEFT AT BONACCORD INTO N4, BAKWENA HIGHWAY PROCEED TO RUSTENBURG LOAD/OFF LOAD AT RUSTENBURG AND RETURN USING THE SAME ROUTE TO TEMBA CITY TAXI RANK
- 7.1.1.6. TEMBA CITY (TEMBA) (Origin), Mmabatho Shopping Centre Terminus (Destination) -GPTSH(TTA)3905(1000NS60017G10199132)FROM TEMBA CITY TAXI RANK, INTO M17 ROAD PROCEED STRAIGHT PASS SEKAMPANENG, SUURMAN, DILOPYE, STINKWATER, EERSTERUS F4, SOUTPAN, SOSHANGUVE, WINTERVELDT, MABOPANE, HEBRON, GA-RANKUWA TURN RIGHT INTO R566 PROCEED STRAIGHT TO BRITS TURN RIGHT INTO N4 BAKWENA INTO N4 RUSTENBURG LOAD/OFF LOAD, SWARTRUGGENS, ZEERUST M17, MAFIKENG. ALTERNATIVE ROUTE: TEMBA CITY TAXI RANK, THROUGH JUBILEEMALL, KOPANONG TAXI RANK, INTO R101, PASS PETRONELLA, PASS VASFONTEIN, PASS PYRAMID, TURN LEFT AT BONACCORD, INTO N4 BAKWEN HIGHWAY, PROCEED TO RUSTENBURG, LOAD/OFF LOAD PROCEED TO SWARTRUGGENS LOAD/OFF LOAD, PROCEED TO ZEERUST LOAD/OFF LOAD, PROCEED TO MAFIKENG LOAD/OFF LOAD RETURN USING SAME ROUTE RUSTENBURG FROM N4 TURN LEFT AT RUSTENBURG, INTO R52 KRUGERDORP ROAD PROCEED STRAIGHT TURN RIGHT PROCEED STRAIGHT TO DERBY, TURN RIGHT INTO DERBY LOAD/OFF LOAD, PROCEED STRAIGHT INTO R52 TO KOSTER LOAD/OFF LOAD, PROCEED WITH R52 TO LICHTENBURG, TURN RIGHT TO MAFIKENG ROAD, PASS ITSOSENG OFF RAMP PROCEED TO ROOIGROND PRISON LOAD/OFF LOAD, PROCEED INTO MAFIKENG, TURN RIGHT INTO VRYBURG ROAD, TURN RIGHT TO MMABATHO TAXI RANK AND RETURN USING THE SAME ROUTE.


1) AOGPGP0127665 2) SM KHOZA 6604215276083 9	 4394 TEMBA, TEMBA, TEMBA, 0407 Temba Taxi Association
4) not available New OL	5) 1 x 15 (Seating)
6)	Gazette Number: GPGTSHW912 (18 Jul 2019)

7.1.) Proposed List of Routes

- 7.1.1.) Minibus taxi-type service
- 7.1.1.1. Kopanong Shopping Complex (Origin), Temba NU (Moretele Rural) (Destination) -GPTSH(TTA)3902(1001DE1201GD00152882)FROM KOPANONG SHOPPING COMPLEX TAXI RANK TURN LEFT INTO HARRY GWALA STREET, PROCEED STRAIHGT TO TEMBA, PASS THROUGH KANANA VILLGE (LEHWELERENG), TEMBA VILLAGE, TAMBO VILLAGE, UNIT D VILLAGE, UNIT 5,6 AND 7, ROCKVILL, LEBONENG, MAJANENG, LEPHENG VILLAGE, SUURMAN VILLAGE (TWEEFONTEIN), DILOPYE, DRYGIN, BOSPLAAS EAST AND WEST, BABEGI, PROCEED AND JOIN R101 TO CAROUSEL, RAMÓTSE, SEKAMPANENG, MAROKONG, POSION 9 AND 12, REFILWE, KEKANA GARDENS, RENS TOWN, MANDELA VILLAGE, PIENAARS RIVIER, MAUBANE VILLAGE, GREEN SIDE, ONE AND TEN, OPPERMAN, THULWE, PRISKA, POTOANE AND TEMBA CITY SHOPPING COMPLEX RETURN BACK THE SAME ROUTE.
- 7.1.1.2. Kopanong Shopping Complex (Origin), Makapanstad Taxi Rank (Destination) -GPTSH(TTA)3901(1001DE10011H00152883)FROM KOPANONG SHOPPING COMPLEX TAXI RANK TURN LEFT INTO HARRY GWALA STREET, PROCEED STRAIHGT TO TEMBA, PASS THROUGH MAJANENG, BABELEGI, BOSPLAAS EAST, PROCEED TO DAN HOUSE VILLAGE, THOUGH MATHIBE STAD, AND PROCEED TO MAKANSTAD TAXI RANK AND RETURN BACK THE SAME ROUTE KOPANONG SHOPPING COMLEX TAXI RANK
- 7.1.1.3. TEMBA CITY (TEMBA) (Origin), Mmabatho Shopping Centre Terminus (Destination) -GPTSH(TTA)3905(1000NS60017G10199132)FROM TEMBA CITY TAXI RANK, INTO M17 ROAD PROCEED STRAIGHT PASS SEKAMPANENG, SUURMAN, DILOPYE, STINKWATER, EERSTERUS F4, SOUTPAN, SOSHANGUVE, WINTERVELDT, MABOPANE, HEBRON, GA-RANKUWA TURN RIGHT INTO R566 PROCEED STRAIGHT TO BRITS TURN RIGHT INTO N4 BAKWENA INTO N4 RUSTENBURG LOAD/OFF LOAD, SWARTRUGGENS, ZEERUST M17, MAFIKENG. ALTERNATIVE ROUTE: TEMBA CITY TAXI RANK, THROUGH JUBILEEMALL, KOPANONG TAXI RANK, INTO R101, PASS PETRONELLA, PASS VASFONTEIN, PASS PYRAMID, TURN LEFT AT BONACCORD, INTO N4 BAKWEN HIGHWAY, PROCEED TO RUSTENBURG, LOAD/OFF LOAD PROCEED TO SWARTRUGGENS LOAD/OFF LOAD, PROCEED TO ZEERUST LOAD/OFF LOAD, PROCEED TO MAFIKENG LOAD/OFF LOAD RETURN USING SAME ROUTE RUSTENBURG FROM N4 TURN LEFT AT RUSTENBURG, INTO R52 KRUGERDORP ROAD PROCEED STRAIGHT TURN RIGHT PROCEED STRAIGHT TO DERBY, TURN RIGHT INTO DERBY LOAD/OFF LOAD, PROCEED STRAIGHT INTO R52 171

CONTINUES ON PAGE 258 - PART 3

This gazette is also available free online at www.gpwonline.co.za



TO KOSTER LOAD/OFF LOAD, PROCEED WITH R52 TO LICHTENBURG, TURN RIGHT TO MAFIKENG ROAD, PASS ITSOSENG OFF RAMP PROCEED TO ROOIGROND PRISON LOAD/OFF LOAD, PROCEED INTO MAFIKENG, TURN RIGHT INTO VRYBURG ROAD, TURN RIGHT TO MMABATHO TAXI RANK AND RETURN USING THE SAME ROUTE.

- 7.1.1.4. TEMBA MAGISTRATE COURT TAXI RANK (Origin), Rustenburg Taxi Rank(Rustenburg) (Destination) -GPTSH(TTA)3904(1001T66000YJ10199129)FROM TEMBA CITY TAXI RANK, TAMBOVILLE, SEKAMPANENG, SUURMAN, DILOPYE, STINKWATER, EERSTERUS F4, SOUTPAN, SOSHANGUVE, BAKWENA HIGHWAY (R4), RUSTENBURG TAXI RANK AND RETURN, ALTERNATIVE ROUTE: TEMBA CITY TAXI RANK THROUGH JUBILEE MALL AND KOPANONG TAXI RANK, INTO R101 PASS PETRONELLA, PASS VASFONTEIN, PASS PYRAMID, TURN LEFT AT BONACCORD INTO N4, BAKWENA HIGHWAY PROCEED TO RUSTENBURG LOAD/OFF LOAD AT RUSTENBURG AND RETURN USING THE SAME ROUTE TO TEMBA CITY TAXI RANK
- 7.1.1.5. TEMBA CITY (TEMBA) (Origin), MABOPANE STATION TAXI RANK (Destination) -GPTSH(TTA)3906(1000NS1001QI00199133)FROM TEMBA CITY TAXI RANK, TAMBOVILLE TURN INTO M17 SEKAMPANENG LOAD/OFF LOAD, SUURMAN LOAD/OFF LOAD, DILOPYE LOAD/OFF LOAD, STINKWATER LOAD /OFF LOAD, EERSTERUS LOAD/OFF LOAD, F4, TURN LEFT INTO SOUTPAN ROAD, PROCEED RIGHT INTO SOSHANGUVE OFF LOAD, PROCEED STRAIGHT TO MABOPANE STATION TAXI RANK AND RETURN.

7.1.1.6. TEMBA CITY (TEMBA) (Origin), Kwamhlanga (Kwamahlanga) (Destination) -GPTSH(TTA)3907(1000NS8201D610199135)FROM TEMBA CITY RANK THROUGH JUBILEE MALL, RENBRO CENTRE, RUST DE VENTER, RENSTOWN, PROCEED STRAIGHT TO RUSTE VENTER ROAD, LOAD /OFF LOAD PORTION 12,/REFILWE, KEKANA GARDENS, KWALATA LODGE, KLIPDRIFT P SCHOOL, MPHIHLO MILLING, MONGENA GAME LODGE, SAFARI MALL/ELIFE P SCHOOL, DIDIMALA LODGE, DE WAGEN DRIFT, DOOREN SHOP, TURN LEFT INTO KORWE LODGE, ROOIBANK KALLAAGTE, MOLOTO MALL, MOLOTO ROAD LOAD/OFF LOAD AND PROCEED TO MHLANGA SHOPPING CENTRE AND RETURN.

1) AOGPGP0127666 2) SJ MTSHWENI 6910135507089 1	 4394 TEMBA, TEMBA, TEMBA, 0407 Temba Taxi Association
4) not available New OL	5) 1 x 15 (Seating)
6)	Gazette Number: GPGTSHW912 (18 Jul 2019)

7.1.) Proposed List of Routes

- 7.1.1.) Minibus taxi-type service
- 7.1.1.1. Kopanong Shopping Complex (Origin), Makapanstad Taxi Rank (Destination) -GPTSH(TTA)3901(1001DE10011H00152883)FROM KOPANONG SHOPPING COMPLEX TAXI RANK TURN LEFT INTO HARRY GWALA STREET, PROCEED STRAIHGT TO TEMBA, PASS THROUGH MAJANENG, BABELEGI,
 - BOSPLAAS EAST, PROCEED TO DAN HOUSE VILLAGE, THOUGH MATHIBE STAD, AND PROCEED TO MAKANSTAD TAXI RANK AND RETURN BACK THE SAME ROUTE KOPANONG SHOPPING COMLEX TAXI RANK
- 7.1.1.2. Kopanong Shopping Complex (Origin), Temba NU (Moretele Rural) (Destination) -GPTSH(TTA)3902(1001DE1201GD00152882)FROM KOPANONG SHOPPING COMPLEX TAXI RANK TURN LEFT INTO HARRY GWALA STREET, PROCEED STRAIHGT TO TEMBA, PASS THROUGH KANANA VILLGE (LEHWELERENG), TEMBA VILLAGE, TAMBO VILLAGE, UNIT D VILLAGE, UNIT 5,6 AND 7, ROCKVILL, LEBONENG, MAJANENG, LEPHENG VILLAGE, SUURMAN VILLAGE (TWEEFONTEIN), DILOPYE, DRYGIN, BOSPLAAS EAST AND WEST, BABEGI, PROCEED AND JOIN R101 TO CAROUSEL, RAMOTSE, SEKAMPANENG, MAROKONG, POSION 9 AND 12, REFILWE, KEKANA GARDENS, RENS TOWN, MANDELA VILLAGE, PIENAARS RIVIER, MAUBANE VILLAGE, GREEN SIDE, ONE AND TEN, OPPERMAN, THULWE, PRISKA, POTOANE AND TEMBA CITY SHOPPING COMPLEX RETURN BACK THE SAME ROUTE.
- 7.1.1.3. TEMBA CITY (TEMBA) (Origin), Kwamhlanga (Kwamahlanga) (Destination) -GPTSH(TTA)3907(1000NS8201D610199135)FROM TEMBA CITY RANK THROUGH JUBILEE MALL, RENBRO CENTRE, RUST DE VENTER, RENSTOWN, PROCEED STRAIGHT TO RUSTE VENTER ROAD, LOAD /OFF LOAD PORTION 12,/REFILWE, KEKANA GARDENS, KWALATA LODGE, KLIPDRIFT P SCHOOL, MPHIHLO MILLING, MONGENA GAME LODGE, SAFARI MALL/ELIFE P SCHOOL, DIDIMALA LODGE, DE WAGEN DRIFT, DOOREN SHOP, TURN LEFT INTO KORWE LODGE, ROOIBANK KALLAAGTE, MOLOTO MALL, MOLOTO ROAD LOAD/OFF LOAD AND PROCEED TO MHLANGA SHOPPING CENTRE AND RETURN.
- 7.1.1.4. TEMBA CITY (TEMBA) (Origin), MABOPANE STATION TAXI RANK (Destination) -GPTSH(TTA)3906(1000NS1001QI00199133)FROM TEMBA CITY TAXI RANK, TAMBOVILLE TURN INTO M17 SEKAMPANENG LOAD/OFF LOAD, SUURMAN LOAD/OFF LOAD, DILOPYE LOAD/OFF LOAD, STINKWATER LOAD /OFF LOAD, EERSTERUS LOAD/OFF LOAD, F4, TURN LEFT INTO SOUTPAN ROAD, PROCEED RIGHT INTO

SOSHANGUVE OFF LOAD, PROCEED STRAIGHT TO MABOPANE STATION TAXI RANK AND RETURN.

- 7.1.1.5. TEMBA MAGISTRATE COURT TAXI RANK (Origin), Rustenburg Taxi Rank(Rustenburg) (Destination) -GPTSH(TTA)3904(1001T66000YJ10199129)FROM TEMBA CITY TAXI RANK, TAMBOVILLE, SEKAMPANENG, SUURMAN, DILOPYE, STINKWATER,EERSTERUS F4, SOUTPAN, SOSHANGUVE, BAKWENA HIGHWAY (R4), RUSTENBURG TAXI RANK AND RETURN,ALTERNATIVE ROUTE: TEMBA CITY TAXI RANK THROUGH JUBILEE MALL AND KOPANONG TAXI RANK, INTO R101 PASS PETRONELLA, PASS VASFONTEIN, PASS PYRAMID, TURN LEFT AT BONACCORD INTO N4, BAKWENA HIGHWAY PROCEED TO RUSTENBURG LOAD/OFF LOAD AT RUSTENBURG AND RETURN USING THE SAME ROUTE TO TEMBA CITY TAXI RANK
- 7.1.1.6. TEMBA CITY (TEMBA) (Origin), Mmabatho Shopping Centre Terminus (Destination) -GPTSH(TTA)3905(1000NS60017G10199132)FROM TEMBA CITY TAXI RANK. INTO M17 ROAD PROCEED STRAIGHT PASS SEKAMPANENG, SUURMAN, DILOPYE, STINKWATER, EERSTERUS F4, SOUTPAN, SOSHANGUVE, WINTERVELDT, MABOPANE, HEBRON, GA-RANKUWA TURN RIGHT INTO R566 PROCEED STRAIGHT TO BRITS TURN RIGHT INTO N4 BAKWENA INTO N4 RUSTENBURG LOAD/OFF LOAD, SWARTRUGGENS, ZEERUST M17, MAFIKENG. ALTERNATIVE ROUTE: TEMBA CITY TAXI RANK, THROUGH JUBILEEMALL, KOPANONG TAXI RANK, INTO R101, PASS PETRONELLA, PASS VASFONTEIN, PASS PYRAMID, TURN LEFT AT BONACCORD, INTO N4 BAKWEN HIGHWAY, PROCEED TO RUSTENBURG, LOAD/OFF LOAD PROCEED TO SWARTRUGGENS LOAD/OFF LOAD. PROCEED TO ZEERUST LOAD/OFF LOAD. PROCEED TO MAFIKENG LOAD/OFF LOAD RETURN USING SAME ROUTE RUSTENBURG FROM N4 TURN LEFT AT RUSTENBURG, INTO R52 KRUGERDORP ROAD PROCEED STRAIGHT TURN RIGHT PROCEED STRAIGHT TO DERBY, TURN RIGHT INTO DERBY LOAD/OFF LOAD, PROCEED STRAIGHT INTO R52 TO KOSTER LOAD/OFF LOAD, PROCEED WITH R52 TO LICHTENBURG, TURN RIGHT TO MAFIKENG ROAD, PASS ITSOSENG OFF RAMP PROCEED TO ROOIGROND PRISON LOAD/OFF LOAD, PROCEED INTO MAFIKENG, TURN RIGHT INTO VRYBURG ROAD, TURN RIGHT TO MMABATHO TAXI RANK AND RETURN USING THE SAME ROUTE

1) AOGPGP0127667 1	2) W MOABI 6808035741081	3) 4394 TEMBA, ⁻ Association	TEMBA, TEMBA, 0407 Temba Taxi
 4) not available 6) 	New OL	5) 1 x 15 (Seating Gazette Number:) GPGTSHW912 (18 Jul 2019)

7.1.) Proposed List of Routes

7.1.1.) Minibus taxi-type service

- 7.1.1.1. Kopanong Shopping Complex (Origin), Makapanstad Taxi Rank (Destination) -GPTSH(TTA)3901(1001DE10011H00152883)FROM KOPANONG SHOPPING COMPLEX TAXI RANK TURN LEFT INTO HARRY GWALA STREET, PROCEED STRAIHGT TO TEMBA, PASS THROUGH MAJANENG, BABELEGI, BOSPLAAS EAST, PROCEED TO DAN HOUSE VILLAGE, THOUGH MATHIBE STAD,AND PROCEED TO MAKANSTAD TAXI RANK AND RETURN BACK THE SAME ROUTE KOPANONG SHOPPING COMLEX TAXI RANK
- 7.1.1.2. Kopanong Shopping Complex (Origin), Temba NU (Moretele Rural) (Destination) -GPTSH(TTA)3902(1001DE1201GD00152882)FROM KOPANONG SHOPPING COMPLEX TAXI RANK TURN LEFT INTO HARRY GWALA STREET, PROCEED STRAIHGT TO TEMBA, PASS THROUGH KANANA VILLGE (LEHWELERENG), TEMBA VILLAGE, TAMBO VILLAGE, UNIT D VILLAGE, UNIT 5,6 AND 7, ROCKVILL, LEBONENG, MAJANENG, LEPHENG VILLAGE, SUURMAN VILLAGE (TWEEFONTEIN), DILOPYE, DRYGIN, BOSPLAAS EAST AND WEST, BABEGI, PROCEED AND JOIN R101 TO CAROUSEL, RAMOTSE, SEKAMPANENG, MAROKONG, POSION 9 AND 12, REFILWE, KEKANA GARDENS, RENS TOWN, MANDELA VILLAGE, PIENAARS RIVIER, MAUBANE VILLAGE, GREEN SIDE, ONE AND TEN, OPPERMAN, THULWE, PRISKA, POTOANE AND TEMBA CITY SHOPPING COMPLEX RETURN BACK THE SAME ROUTE.

7.1.1.3. TEMBA CITY (TEMBA) (Origin), Mmabatho Shopping Centre Terminus (Destination) -GPTSH(TTA)3905(1000NS60017G10199132)FROM TEMBA CITY TAXI RANK, INTO M17 ROAD PROCEED STRAIGHT PASS SEKAMPANENG, SUURMAN, DILOPYE, STINKWATER, EERSTERUS F4, SOUTPAN, SOSHANGUVE, WINTERVELDT, MABOPANE, HEBRON, GA-RANKUWA TURN RIGHT INTO R566 PROCEED STRAIGHT TO BRITS TURN RIGHT INTO N4 BAKWENA INTO N4 RUSTENBURG LOAD/OFF LOAD, SWARTRUGGENS, ZEERUST M17, MAFIKENG.
ALTERNATIVE ROUTE: TEMBA CITY TAXI RANK, THROUGH JUBILEEMALL, KOPANONG TAXI RANK, INTO R101, PASS PETRONELLA, PASS VASFONTEIN, PASS PYRAMID, TURN LEFT AT BONACCORD, INTO N4 BAKWEN HIGHWAY, PROCEED TO RUSTENBURG, LOAD/OFF LOAD PROCEED TO SWARTRUGGENS LOAD/OFF LOAD, PROCEED TO ZEERUST LOAD/OFF LOAD, PROCEED TO MAFIKENG LOAD/OFF LOAD RETURN USING SAME ROUTE RUSTENBURG

FROM N4 TURN LEFT AT RUSTENBURG, INTO R52 KRUGERDORP ROAD PROCEED STRAIGHT TURN RIGHT, PROCEED STRAIGHT TO DERBY, TURN RIGHT INTO DERBY LOAD/OFF LOAD, PROCEED STRAIGHT INTO R52 TO KOSTER LOAD/OFF LOAD, PROCEED WITH R52 TO LICHTENBURG, TURN RIGHT TO MAFIKENG ROAD, PASS ITSOSENG OFF RAMP PROCEED TO ROOIGROND PRISON LOAD/OFF LOAD, PROCEED INTO MAFIKENG, TURN RIGHT INTO VRYBURG ROAD, TURN RIGHT TO MMABATHO TAXI RANK AND RETURN USING THE SAME ROUTE.

- 7.1.1.4. TEMBA MAGISTRATE COURT TAXI RANK (Origin), Rustenburg Taxi Rank(Rustenburg) (Destination) -GPTSH(TTA)3904(1001T66000YJ10199129)FROM TEMBA CITY TAXI RANK, TAMBOVILLE, SEKAMPANENG, SUURMAN, DILOPYE, STINKWATER,EERSTERUS F4, SOUTPAN, SOSHANGUVE, BAKWENA HIGHWAY (R4), RUSTENBURG TAXI RANK AND RETURN,ALTERNATIVE ROUTE: TEMBA CITY TAXI RANK THROUGH JUBILEE MALL AND KOPANONG TAXI RANK, INTO R101 PASS PETRONELLA, PASS VASFONTEIN, PASS PYRAMID, TURN LEFT AT BONACCORD INTO N4, BAKWENA HIGHWAY PROCEED TO RUSTENBURG LOAD/OFF LOAD AT RUSTENBURG AND RETURN USING THE SAME ROUTE TO TEMBA CITY TAXI RANK
- 7.1.1.5. TEMBA CITY (TEMBA) (Origin), MABOPANE STATION TAXI RANK (Destination) -GPTSH(TTA)3906(1000NS1001QI00199133)FROM TEMBA CITY TAXI RANK, TAMBOVILLE TURN INTO M17 SEKAMPANENG LOAD/OFF LOAD, SUURMAN LOAD/OFF LOAD, DILOPYE LOAD/OFF LOAD, STINKWATER LOAD /OFF LOAD, EERSTERUS LOAD/OFF LOAD, F4, TURN LEFT INTO SOUTPAN ROAD, PROCEED RIGHT INTO SOSHANGUVE OFF LOAD, PROCEED STRAIGHT TO MABOPANE STATION TAXI RANK AND RETURN.

7.1.1.6. TEMBA CITY (TEMBA) (Origin), Kwamhlanga (Kwamahlanga) (Destination) -GPTSH(TTA)3907(1000NS8201D610199135)FROM TEMBA CITY RANK THROUGH JUBILEE MALL, RENBRO CENTRE, RUST DE VENTER, RENSTOWN, PROCEED STRAIGHT TO RUSTE VENTER ROAD, LOAD /OFF LOAD PORTION 12,/REFILWE, KEKANA GARDENS, KWALATA LODGE, KLIPDRIFT P SCHOOL, MPHIHLO MILLING, MONGENA GAME LODGE, SAFARI MALL/ELIFE P SCHOOL, DIDIMALA LODGE, DE WAGEN DRIFT, DOOREN SHOP, TURN LEFT INTO KORWE LODGE, ROOIBANK KALLAAGTE, MOLOTO MALL, MOLOTO ROAD LOAD/OFF LOAD AND PROCEED TO MHLANGA SHOPPING CENTRE AND RETURN.

1) AOGPGP012771 8	1 2) LUCKY FREEMAN MALUMANE 7906275507086	3) 3685 ERASMUS PHASE 3, ITSOSENG, TSHWANE, 0190 SOSHANGUVE LOCAL & LONG DISTANCE TAXI ASSOCIATION
 4) not available 6) 	New OL	5) 1 x 15 (Seating) Gazette Number: GPGTSHW912 (18 Jul 2019)

- 7.1.) Proposed List of Routes
- 7.1.1.) Minibus taxi-type service
- 7.1.1.1. RIET-GAT TAXI RANK (MABOPANE) (Origin), WONDERBOOM STATION MAIN TAXI RANK (Destination) -GPTSH(SOLLDTA)3524(1001KJ1001U300056747)FROM RIETGAT MAIN TAXI RANK, LOAD, TURN RIGHT INTO BUITERKANT STREET, TURN LEFT INTO COMMISIONER STREET, OFF- RAMP INTO R566 (ROSSLYN ROAD), TURN RIGHT INTO WILLEM KRUYWAGEL ROAD, DROP OFF AND LOAD, PROCEED AND TURN LEFT INTO DAAN DEWAT NEL ROAD, OFFLOAD AND LOAD, PROCEED AND TURN LEFT INTO GERRIET MARITZ STREET, OFFLOAD AND LOAD, PROCEED AND TO OK SHOPPING COMPLEX, OFFLOAD AND LOAD, PROCEED INTO GERITZ MARITZ STREET, OFFLOAD AND LOAD, TURN RIGHT INTO KOOS DELAREY STREET, OFFLAOD AND LOAD, TURN LEFT INTO RACHEL- DE BEER STREET, DROP OFF AND LOAD, PROCEED UNTIL WONDERBOOOM STATION MAIN TAXI RANK, DROP OFF AND LOAD.

RETURN:

FROM WONERBOOM MAIN TAXI RANK, LOAD, TURN RIGHT INTO RACHEL DE-BEER STREET, TURN LEFT INTO KOOS DELAREY ROAD, PROCEED AND TURN RIGHT INTO DAAN DE-WET NEL SREET, TURN LEFT INTO WILLEM KRYWAGEL ROAD, TURN RIGHT AND JOIN R566, PROCEED AND ON RAMP LEFT ONTO R80, PROCED INTO COMMISSIONER STREET, OFFLOAD, TURN RIGHT INTO BUITERKANT STREET, OFFLOAD, PROCEED AND TURN LEFT INTO RIETGAT MAIN TAXI RANK, OFFLOAD AND LAOD,

7.1.1.2. RIET-GAT TAXI RANK (MABOPANE) (Origin), SOSHANGUVE EXTENTION 10, 12 AND 13 (Destination) - GPTSH(SOLLDTA)3523.A1(1001KJ10021C00056744)ALTERNATIVE:

FROM RIETGAT MAIN TAXI RANK, LOAD, TURN RIGHT INTO BUITERKANT STREET, TURN RIGHT INTO RUTH FIRST STREET, OFFLOAD AND LOAD, TURN LEFT INTO M17, OFFLOAD AND LOAD, PROCEED STRAIGHT BETWEEN BLOCK TT AND EXTENTION 1, OFFLOAD AND LOAD, PROCEED AND TURN LEFT IKNTO HEBRON ROAD, OFFLOAD AND LOAD, TURN LEFT INTO EXTENTION 13 AND 12, DROP OFF AND LOAD, PROCEED AND TURN LEFT INTO EXTENTION 10, DROP OFF AND LOAD, PROCEED AND TURN RIGHT INTO KGETHEGO DAY CARE CENTRE ROAD, OFFLOAD AND LOAD, PROCEED TO AYANDA DAY CARE CENTRE, OFFLOAD AND LOAD, RETURN BACK USING THE SAME ROUTE. 7.1.1.3. RIET-GAT TAXI RANK (MABOPANE) (Origin), SOSHANGUVE EXTENTION 1 (Destination) -GPTSH(SOLLDTA)3523.A2(1001KJ10021D00056745)ALTERNATIVE:

FROM RIETGAT MAIN TAXI RANK, LOAD, TURN RIGHT INTO BUITERKANT STREET, TURN RIGHT INTO RUTH FIRST ROAD, TURN LEFT INTO M17, TURN RIGHT AT FOURWAY STOP, PROCEED AND ENTER EXTENTION 1, DROP OFF AND LOAD, RETURN:

FROM SOSHANGUVE EXTENSION 1, LOAD, PROCEED STRAIGHT INTO HEBRON ROAD, OFFLOAD AND LOAD, PROCEED AND TURN LEFT INTO M17, PROCEED AND TURN RIGHT INTO RUTH FIRST ROAD, PROCEED AND TURN LEFT INTO BUITEKANT STREET, PROCEED AND TURN LEFT INTO RIETGAT MAIN TAXI RANK,

7.1.1.4. RIET-GAT TAXI RANK (MABOPANE) (Origin), SOSHANGUVE BLOCK NN (Destination) -

GPTSH(SOLLDTA)3512.A1(1001KJ10020200057152)ALTERNATIVE:A1 FROM SOSHANGUVE RIETGAT MAIN TAXI RANK, LOAD, PROCEED STRAIGHT INTO CARAVAN ROAD, OFFLOAD AND LOAD, TURN LEFT BETWEEN BLOCK BB AND DD, OFFLOAD AND LOAD, TURN RIGHT INTO BLOCK DD, OFFLOAD AND LOAD, PROCEED AND MAKE A U-TURN AT END OF ROAD CIRCLE, DROP OFF AND LOAD,

RETURN

FROM BLOCK DD END OF ROAD CIRCLE, PROCEED AND TURN RIGHT BETWEEN BLOCK DD AND BB, OFFLOAD AND LOAD, PROCEED AND TURN LEFT INTO MASHAMAITE GARAGE ROAD, OFFLOAD AND LOAD, PROCEED AND TURN LEFT INTO BUITERKANT STREET, PROCEED AND TURN RIGHT INTO RIETGAT MAIN TAXI RANK, OFFLOAD AND LOAD.

7.1.1.5. SOSHANGUVE RIETGAT MAIN TAXI RANK (Origin), SOSHANGUVE BLOCK F, G AND H. (TRANSFER) (Destination) -GPTSH(SOLLDTA)3501(1001OK10020W00056661)FROM RIETGAT MAIN TAXI RANK, LOAD, TURN RIGHT INTO BUITEKANT STREET, TURN LEFT INTO F WEST ROUTE, PROCEED STRAIGHT, TURN LEFT INTO OLD OFFICE ROAD, AT 3 WAY STOP TURN LEFT INTO TOTAL GARAGE ROAD BLOCK F, PROCEED STRAIGHT BETWEEN BLOCK F AND H, PROCEED STRAIGHT PASS FALALA UNTIL ENGEN GARAGE, BLOCK CC. RETURN BACK LOADING AND OFFLOADING, TURN LEFT INTO VILAKAZI ROAD, PROCEED STRAIGHT AND TURN RIGHT INTO COLLEGE ROAD PROCEED STRAIGHT UNTIL TRANSFER, DROP OFF AND LOAD ALONG THE ROUTE.

RETURN BACK THE SAME ROUTE TO RIETGAT MAIN TAXI RANK.

7.1.1.6. SOSHANGUVE RIETGAT MAIN TAXI RANK (Origin), SOSHANGUVE BLOCK F, G AND H. (TRANSFER) (Destination) - GPTSH(SOLLDTA)3501.A1(1001OK10020W00056663)ALTERNATIVE :A1

FROM RIETGAT MAIN TAXI RANK, LOAD, PROCEED STRAIGHT INTO CARAVAN ROAD, TURN RIGHT INTO BLOCK AA, DROP OFF AND LOAD, PROCEED INTO NYATHIKAZI ROAD. DROP OFF AND LOAD, PROCEED AND TURN LEFT INTO BUITEKANT STREET, DROP OFF AND LOAD, TURN LEFT INTO F WEST ROAD, DROP OFF AND LOAD, PROCEED STRAIGHT AND TURN LEFT INTO OLD OFFICE ROAD, AT 3 WAY STOP TURN LEFT INTO TOTAL GARAGE ROAD BLOCK F, PROCEED STRAIGHT BETWEEN BLOCK F AND H, PROCEED STRAIGHT PASS FALALA UNTIL ENGEN GARAGE, BLOCK CC. RETURN BACK LOADING AND OFFLOADING, TURN LEFT INTO VILAKAZI ROAD, PROCEED STRAIGHT AND TURN RIGHT INTO COLLEGE ROAD PROCEED STRAIGHT UNTIL TRANSFER, DROP OFF AND LOAD ALONG THE ROUTE.

7.1.1.7. RIET-GAT TAXI RANK (MABOPANE) (Origin), SOSHANGUVE BLOCK K, L AND M ENDING AT CIRCUIT OFFICE (Destination) - GPTSH(SOLLDTA)3501.A3(1001KJ10020X00056672)ALTERNATIVE:3 FROM RIETGAT MAIN TAXI RANK, LOAD, TURN RIGHT INTO BUITERKANT STREET, PROCEED AND TURN RIGHT INTO BLOCK K, DROP OFF AND LOAD, PROCEED STRAIGHT INTO BLOCK M, DROP OFF AND LOAD, PROCEED UNTIL SOSHANGUVE TSHWANE UNIVERSITY OF TECHNOLOGY, DROP OFF AND LOAD, TURN RIGHT INTO T.U.T ROAD, PROCEED UNTIL CIRCUIT OFFICE, DROP OFF AND LOAD.

RETURN:

FROM CIRUIT OFFICE, LOAD, PROCEED STRAIGHT UNTIL T.U.T MAIN GATE, DROP OFF AND LOAD, PROCEED AND TURN RIGHT INTO PHILLIP ROAD, TURN RIGHT INTO BLOCK V V, PROCEED WITHIN BLOCK V V, TURN RIGHT INTO PHILLIP ROAD, PROCEED UNTIL TRANSFER ROAD, DROP OFF AND LOAD, PROCEED STRAIGHT AND RETURN BACK TO RIERGAT MAIN TAXI RANK.

7.1.1.8. RIET-GAT TAXI RANK (MABOPANE) (Origin), SOSHANGUVE BLOCK K, L AND M ENDING AT CIRCUIT OFFICE (Destination) - GPTSH(SOLLDTA)3501.A4(1001KJ10020X00056674)ALTERNATIVE:A4 FROM RIETGAT MAIN TAXI RANK, LOAD, TURN RIGHT INTO BUITERKANT STREET, PROCEED AND TURN RIGHT UNTIL BLOCK K (POWER STATION) PROCEED WITHIN BLOCK K, PROCEED AND PASS MASHIGO FUNERAL UNDERTAKER, PROCEED TURN RIGHT AT KALALA SHOPPING CENTRE (HILTOP), PROCEED STRAIGHT UNTIL T.JUNCTION AND TURN LEFT INTO T.U.T ROAD, TURN RIGHT AND PROCEED TOWARDS T.U.T MAIN GATE, PROCEED AND TURN LEFT INTO PHILLIP ROAD, DROP OFF AND LOAD, TURN RIGHT INTO BLOCK V V,

PROCEED WITHIN BLOCK V V, TURN RIGHT INTO PHILLIP ROAD, PROCEED UNTIL TRANSFER ROAD, DROP OFF AND LOAD,

PROCEED STRAIGHT AND RETURN BACK TO RIERGAT MAIN TAXI RANK.

7.1.1.9. RIET-GAT TAXI RANK (MABOPANE) (Origin), ROSSLYN MAIN TAXI RANK (Destination) -GPTSH(SOLLDTA)3502(1001KJ1001Q600056680)NO INFORMATION ON ARTA FORM FROM REITGAT MAIN TAXI RANK, LOAD, TURN RIGHT INTO BUITERKANT STREET, PROCEED AND PASS COMMISIONER STREET, TURN RIGHT INTO RUTH FIRST STREET, TURN LEFT INTO M17, TURN LEFT INTO M20 (HEBRON ROAD), PROCEED AND TURN RIGHT INTO M20 (ROSSLYN ROAD), TURN RIGHT INTO KITSHOFF STREET, DROP OFF ONLY, TURN LEFT INTO PIET RAUTERNBACH STREET, DROP OFF ONLY, TURN LEFT INTO R566, DROP OFF, TURN RIGHT INTO HARDIE MULLER STREET, DROP OFF, PROCEED AND TURN RIGHT INTO FRANCE DU TOIT STREET, DROP OFF, PROCEED UNTIL BMW FACTORY, DROP OFF, TURN RIGHT INTO COR DELFOS STREET, DROP OFF, TURN RIGHT INTO HENDRIC VAN ECK STREET, DROP OFF, PROCEED AND TURN RIGHT INTO ERNEST OPPENHEIMER STREET, DROP OFF, PROCEED AND TURN RIGHT INTO PIET PRETORIUS STREET, PROCEED AND TURN RIGHT INTO M20 (ROSSLYN ROAD), PROCEED AND TURN RIGHT INTO PIET PRETORIUS STREET, PROCEED AND TURN RIGHT INTO M20 (ROSSLYN ROAD), PROCEED AND TURN RIGHT INTO PIET PRETORIUS STREET, PROCEED AND TURN RIGHT INTO ROSSLYN MAIN TAXI RANK, DROP OFF AND LOAD. RETURN FROM ROSSLYN MAIN TAXI RANK, TURN LEFT INTO PIET PRETORIUS STREET, TURN LEFT INTO M20 ROSSLYN PROCEED AND TURN LEFT INTO PIET PRETORIUS STREET, TURN LEFT INTO M20 ROSSLYN PROCEED AND TURN LEFT INTO PIET PRETORIUS STREET, TURN LEFT INTO M20 ROSSLYN PROCEED AND TURN LEFT INTO PIET PRETORIUS STREET, TURN LEFT INTO M20 ROSSLYN PROCEED AND TURN LEFT INTO PIET PRETORIUS STREET, TURN LEFT INTO M20 ROSSLYN PROCEED AND TURN LEFT INTO PIET PRETORIUS STREET, TURN LEFT INTO M20 ROSSLYN PROCEED AND TURN LEFT INTO PIET PRETORIUS STREET, TURN LEFT INTO M20 ROSSLYN PROCEED AND TURN LEFT M20 (HEBRON PROAD). TURN RIGHT INTO M17, PROCEED AND

ROSSLYN MAIN TAXI RANK, TURN LEFT INTO PIET PRETORIUS STREET, TURN LEFT INTO M20 ROSSLYN ROAD, PROCEED AND TURN LEFT M20 (HEBRON ROAD), TURN RIGHT INTO M17, PROCEED AND TURN RIGHT INTO RUTH FIRST ROAD, TURN LEFT INTO BUITEKANT STREET, PROCEED STRAIGHT TO RIETGAT MAIN TAXI RANK DROP OFF AND LOAD.

7.1.1.1 RIET-GAT TAXI RANK (MABOPANE) (Origin), AKASIA STATION MAIN TAXI RANK (Destination) -GPTSH(SOLLDTA)3503(1001KJ10020Y00056685)FROM RIETGAT MAIN TAXI RANK, LOAD, TURN RIGHT INTO BUITEKANT STREET, PROCEED AND PASS COMMISIONER STREET, TURN RIGHT INTO RUTH FIRST STREET, TURN LEFT INTO M17, TURN LEFT INTO M20 (HEBRON ROAD), PROCEED AND TURN RIGHT INTO M20 (ROSSLYN ROAD), TURN RIGHT INTO PIET PRETORIUS STREET, PROCEED AND TURN LEFT INTO DE-WAAL STREET, TURN RIGHT INTO DOREEN LAAN STREEET, PROCEED AND TURN LEFT INTO FRED OTTO STREET, PROCEED AND ENTER AKASIA STATION MAIN TAXI RANK, DROP OFF AND LOAD.

RETURN USING SAME ROUTE

7.1.1.1 RIET-GAT TAXI RANK (MABOPANE) (Origin), PRETORIA BLOED STREET RETAIL PARK MAIN TAXI RANK (Destination) - GPTSH(SOLLDTA)3505(1001KJ1001MX00056687)FROM RIETGAT MAIN TAXI RANK, LOAD, TURN RIGHT INTO BUITERKANT STREET, PROCEED AND TURN LEFT INTO COMMISIONER STREET, PROCEED STRAIGHT INTO R80, PROCEED STRAIGHT AND TURN RIGHT INTO DF MALAN ROAD, TURN LEFT INTO BOOM STREET, OFFLOAD, TURN RIGH INTO SCHURBAT STREET, DROP OFF ONLY, TURN LEFT INTO VERMEULEN STREET, DROP OFF, TURN LEFT INTO VAN DER- WALT STREET, DROP OFF ONLY, TURN RIGHT INTO BOOM STREET, DROP OFF, TURN RIGHT INTO PRINSLO STREET, TURN RIGHT INTO BLOED STREET, PROCEED AND TURN RIGHT INTO BLOED STREET RETAIL PARK MAIN TAXI RANK. DROP OFF AND LOAD.

RETURN :

FROM BLOED MAIN TAXI RANK, LOAD, TURN RIGHT INTO BLOED STREET, TURN RIGHT INTO DF MALAN ROAD, TURN LEFT INTO R80, PROCEED STRAIGHT INTO COMMISSIONER STREET, PROCEED AND TURN RIGHT INTO BUITERKANT STREET, PROCEED AND TURN LEFT IINTO RIETGAT MAIN TAXI RANK. DROP OFF.

7.1.1.1 RIET-GAT TAXI RANK (MABOPANE) (Origin), PRETORIA BLOED STREET RETAIL PARK MAIN TAXI RANK (Destination) - GPTSH(SOLLDTA)3505.A1(1001KJ1001MX00056690)A1 ALTERNATIVE:A1 FROM RIETGAT MAIN TAXI RANK, LOAD, TURN RIGHT INTO BUITERKANT STREET, PROCEED AND TURN LEFT INTO COMMISIONER STREET, PROCEED STRAIGHT INTO R80, PROCEED STRAIGHT AND TURN RIGHT INTO DF MALAN ROAD, TURN LEFT INTO BOOM STREET, OFFLOAD, TURN RIGHT INTO SCHUBARD STREET, OFFLOAD, TURN LEFT INTO VERMEULEN STREET, OFFLOAD, TURN LEFT INTO DU TOIT STREET, OFFLOAD, PROCEED AND TURN LEFT INTO BLOED STREET, OFFLOAD, PROCEED AND TURN RIGHT INTO BLOED STREET RETAIL PARK MAIN TAXI RANK, DROP OFF AND LOAD.

RETURN :

FROM BLOED MAIN TAXI RANK, LOAD, TURN RIGHT INTO BLOED STREET, TURN RIGHT INTO DF MALAN ROAD, TURN LEFT INTO R80, PROCEED STRAIGHT INTO COMMISSIONER STREET, PROCEED AND TURN RIGHT INTO BUITERKANT STREET, PROCEED AND TURN LEFT IINTO RIETGAT MAIN TAXI RANK. DROP OFF.

7.1.1.1 RIET-GAT TAXI RANK (MABOPANE) (Origin), WONDERPARK SHOPPING COMPLEX TAXI RANK (Destination) -GPTSH(SOLLDTA)3504(1001KJ1001UM00056697)FROM RIETGAT MAIN TAXI RANK, LOAD, TURN RIGHT INTO BUITEKANT STREET, PROCEED AND PASS COMMISIONER STREET, TURN RIGHT INTO RUTH FIRST STREET, TURN LEFT INTO M17, TURN LEFT INTO M20 (HEBRON ROAD), PROCEED AND TURN RIGHT INTO M20

(ROSSLYN ROAD), TURN RIGHT INTO PIET PRETORIUS STREET, PROCEED AND TURN LEFT INTO DE-WAAL STREET, TURN RIGHT INTO DOREEN LAAN STREET, TURN LEFT INTO FIRST AVENUE, TURN RIGHT INTO REGINALD LAAN STREET, TURN LEFT INTO DALE LAAN, DROP OFF AND LOAD, PROCEED TO AKASIA MUNICIPALITY OFFICES, OFFLOAD AND LOAD, TURN RIGHT INTO HENDRICK STREET, TURN LEFT INTO WONDERPARK SHOPPING COMPLEX, OFFLOAD AND LOAD.

RETURN BACK USING THE SAME ROUTE.

7.1.1.1 RIET-GAT TAXI RANK (MABOPANE) (Origin), PRETORIA BLOED STREET RETAIL PARK MAIN TAXI RANK (Destination) - GPTSH(SOLLDTA)3505.A4(1001KJ1001MX00056702)ALTERNATIVE:A4 FROM RIETGAT MAIN TAXI RANK, LOAD, TURN RIGHT INTO BUITERKANT STREET, PROCEED AND TURN LEFT INTO COMMISIONER STREET, PROCEED STRAIGHT INTO R80, PROCEED AND TURN RIGHT INTO DF MALAN ROAD, TURN LEFT INTO BOOM STREET, OFFLOAD, PROCEED AND TURN RIGHT INTO PAUL KRUGER, OFFOAD, TURNLEFT INTO VERMEULIN STREET, OFFLOAD, TURN LEFT INTO VANDER WALT STREET, OFFLOAD, TURN RIGHT INTO BOOM STREET, OFFLOAD, TURN RIGHT INTO PRINSLO STREET, PROCEED AND TURN RIGHT INTO BLOED STREET RATEIL PARK MAIN TAXI RANK.

RETURN :

FROM BLOED MAIN TAXI RANK, LOAD, TURN RIGHT INTO BLOED STREET, TURN RIGHT INTO DF MALAN ROAD, TURN LEFT INTO R80, PROCEED STRAIGHT INTO COMMISSIONER STREET, PROCEED AND TURN RIGHT INTO BUITERKANT STREET, PROCEED AND TURN LEFT IINTO RIETGAT MAIN TAXI RANK. DROP OFF.

7.1.1.1 RIET-GAT TAXI RANK (MABOPANE) (Origin), PRETORIA BLOED STREET RETAIL PARK MAIN TAXI RANK (Destination) - GPTSH(SOLLDTA)3505.A5(1001KJ1001MX00056709)ALTERNATIVE :A5 FROM RIETGAT MAIN TAXI RANK, LOAD, TURN RIGHT INTO BUITERKANT STREET, PROCEED AND TURN LEFT INTO COMMISIONER STREET, PROCEED STRAIGHT INTO R80, PROCEED AND OFF-RAMP LEFT INTO BREMMER STREET, OFFLOAD, PROCEED AND TURN LEFT INTO MOOT STREET, OFFLOAD, TURN RIGHT INTO DF MALAN ROAD, OFFLOAD, PROCEED AND TURN LEFT INTO BOOM STREET, OFFLOAD, PROCEED AND TURN RIGHT INTO PRINSLO STREET, OFFLOAD, TURN RIGHT INTO BLOED STREET, PROCEED AND TURN RIGHT INTO BLOED STREET MAIN TAXI RANK.

RETURN :

FROM BLOED MAIN TAXI RANK, LOAD, TURN RIGHT INTO BLOED STREET, TURN RIGHT INTO DF MALAN ROAD, TURN LEFT INTO R80, PROCEED STRAIGHT INTO COMMISSIONER STREET, PROCEED AND TURN RIGHT INTO BUITERKANT STREET, PROCEED AND TURN LEFT IINTO RIETGAT MAIN TAXI RANK. DROP OFF.

7.1.1.1 RIET-GAT TAXI RANK (MABOPANE) (Origin), SOSHANGUVE BLOCK HH (Destination) -GPTSH(SOLLDTA)3510(1001KJ10021100056710)FROM RIETGAT MAIN TAXI RANK, LOAD, TURN LEFT INTO BUITEKANT STREET, PROCEED TO BLOCK IA TO FF, DROP OFF AND LOAD, PROCEED TO BLOCK LL AND GG, OFFLOAD AND LOAD, PROCEED TO BLOCK JJ AND HH, DROP OFF AND LOAD, TURN RIGHT INTO BLOCK HH, DROP OFF AND LOAD,

RETURN:

FROM SOSHANGUVE BLOCK HH, LOAD, PROCEED AND TURN LEFT INTO LERATO BOTTLE STORE ROAD, OFFLOAD AND LOAD, TURN LEFT INTO BUITEKANT STREET, LOAD AND OFFLOAD, PROCEED AND TURN RIGHT INTO RIETGAT MAIN TAXI RANK.

7.1.1.1 SOSHANGUVE RIETGAT MAIN TAXI RANK (Origin), SOSHANGUVE BLOCK F, G AND H. (TRANSFER) (Destination) -GPTSH(SOLLDTA)3501.A2(10010K10020W00056711)ALTERNATIVE : FROM REITGAT MAIN TAXI RANK, LOAD, TURN RIGHT INTO BUITEKANT STREET, TURN LEFT AT GARDEN CENTRE, PROCEED STRAIGHT AND TURN LEFT INTO TOTAL GARAGE ROAD, PROCEED AND TURN RIGHT INTO HALALA ROAD, TURN RIGHT INTO COLLEGE ROAD. PROCEED STRAIGHT UNTIL TRANSFER, DROP OFF AND LOAD ALONG THE ROUTE.

RETURN BACK THE SAME ROUTE TO RIETGAT MAIN TAXI RANK.

7.1.1.1 RIET-GAT TAXI RANK (MABOPANE) (Origin), PRETORIA BLOED STREET RETAIL PARK MAIN TAXI RANK (Destination) - GPTSH(SOLLDTA)3505.A2(1001KJ1001MX00056712)ALTERNATIVE: FROM RIETGAT MAIN TAXI RANK, LOAD, TURN RIGHT INTO BUITERKANT STREET, PROCEED AND TURN LEFT INTO COMMISIONER STREET, PROCEED STRAIGHT INTO R80, PROCEED STRAIGHT AND TURN RIGHT INTO DF MALAN, TURN LEFT INTO BOOM STREET, DROP OFF, TURN RIGH INTO SCHURBAT STREET, DROP OFF ONLY, TURN LEFT INTO VERMEULEN STREET, DROP OFF, PROCEED STRAIGHT AND TURN LEFT INTO BEATRIX STREET, DROP OFF, TURN RIGHT INTO DR SAVAGE ROAD, DROP OFF, PROCEED AND TURN RIGHT INTO BLOED STREET, DROP OFF, PROCEED AND TURN RIGHT INTO BLOED STREET MAIN TAXI RANK, DROP OFF

AND LOAD.

RETURN :

FROM BLOED MAIN TAXI RANK, LOAD, TURN RIGHT INTO BLOED STREET, TURN RIGHT INTO DF MALAN ROAD, TURN LEFT INTO R80, PROCEED STRAIGHT INTO COMMISSIONER STREET, PROCEED AND TURN RIGHT INTO BUITERKANT STREET, PROCEED AND TURN LEFT IINTO RIETGAT MAIN TAXI RANK. DROP OFF.

7.1.1.1 RIET-GAT TAXI RANK (MABOPANE) (Origin), PRETORIA BLOED STREET RETAIL PARK MAIN TAXI RANK (Destination) - GPTSH(SOLLDTA)3505.A3(1001KJ1001MX00056713)ALTERNATIVE : FROM RIETGAT MAIN TAXI RANK, LOAD, TURN RIGHT INTO BUITERKANT STREET, PROCEED AND TURN LEFT INTO COMMISIONER STREET, PROCEED UNTIL R80, PROCEED STRAIGHT AND TURN RIGHT INTO DF MALAN ROAD, TURN LEFT INTO BOOM STREET, OFFLOAD, TURN RIGHT INTO SCHURBAT STREET, DROP OFF ONLY, TURN LEFT INTO VERMEULEN STREET, OFFLOAD, PROCEED AND TURN LEFT INTO BEATRIX STREET, OFFLOAD, PROCEED AND TURN LEFT INTO PROES STREET, OFFLOAD, TURN RIGHT INTO DU TOIT STREET, OFFLOAD, PROCEED STRAIGHT AND JOIN BLOED STREET, TURN RIGHT INTO BLOED STREET MAIN TAXI RANK. DROP OFF AND LOAD.

RETURN :

FROM BLOED MAIN TAXI RANK, LOAD, TURN RIGHT INTO BLOED STREET, TURN RIGHT INTO DF MALAN ROAD, TURN LEFT INTO R80, PROCEED STRAIGHT INTO COMMISSIONER STREET, PROCEED AND TURN RIGHT INTO BUITERKANT STREET, PROCEED AND TURN LEFT IINTO RIETGAT MAIN TAXI RANK. DROP OFF.

7.1.1.2 RIET-GAT TAXI RANK (MABOPANE) (Origin), PRETORIA BELLE OMBRE MAIN TAXI RANK (Destination) -GPTSH(SOLLDTA)3506(1001KJ1001R800056714)FROM RIETGAT MAIN TAXI RANK, LOAD, TURN RIGHT INTO BUITERKANT STREET, PROCEED AND TURN LEFT INTO COMMISIONER STREET, PROCEED STRAIGHT INTO R80, OFF RAMP AND TURN LEFT INTO BREMMER STREET, OFFLOAD, PROCEED AND TURN LEFT INTO MOOT STREET, OFFLOAD, TURN RIGHT INTO DF MALAN ROAD, OFFLOAD, PROCEED AND TURN LEFT INTO BOOM STREET, OFFLOAD, PROCEED AND TURN LEFT INTO PORTGITER STREET, OFFLOAD, PROCEED AND TURN RIGHT INTO BELLE OMBRE PLAZA MAIN TAXI RANK, DROP OFF AND LOAD.

RETURN :

FROM BELLE OMBRE PLAZA MAIN TAXI RANK, LOAD, PROCEED STRAIGHT INTO SCHUBARD STREET, TURN RIGHT INTO BLOED STREET, PROCEED AND TURN RIGHT INTO DF MALAN ROAD, PROCEED AND TURN LEFT INTO R80, PROCEED STRAIGHT INTO COMMISSIONER STREET, OFFLOAD, PROCEED AND TURN RIGHT INTO BUITERKANT STREET, OFFLOAD, PROCEED AND TURN LEFT INTO RIETGAT MAIN TAXI RANK.

7.1.1.2 RIET-GAT TAXI RANK (MABOPANE) (Origin), BELLE OMBRE STATION MAIN TAXI RANK (Destination) -GPTSH(SOLLDTA)3506.A1(1001KJ1001RA00056715)ALTERNATIVE: FROM RIETGAT MAIN TAXI RANK, LOAD, TURN RIGHT INTO BUITERKANT STREET, PROCEED AND TURN LEFT INTO COMMISIONER STREET, PROCEED STAIGHT INTO R80, OFF RAMP AND TURN LEFT INTO BREMMER STREET, OFFLOAD, PROCEED AND TURN LEFT INTO MOOT STREET, OFFLOAD, TURN RIGHT INTO DF MALAN ROAD, OFFLOAD, PROCEED AND TURN LEFT INTO BOOM STREET, OFFLOAD, PROCEED AND TURN LEFT INTO COWIE STREET, PROCEED AND TURN RIGHT INTO BELLE OMBRE STATION MAIN TAXI RANK, DROP OFF AND LOAD.

RETURN:

FROM BELLE OMBRE MAIN TAXI RANK, LOAD, TURN LEFT INTO COWIE STREET, TURN RIGHT INTO BLOED STREET, PROCEED AND TURN RIGHT INTO DF MALAN ROAD, TURN LEFT INTO MABOPANE HIGH-WAY (R80), PROCEED STAIGHT INTO COMMISIONER STREET, OFFLOAD, PROCEED AND TURN RIGHT INTO BUITERKANT STREET, OFFLOAD, PROCEED AND TURN LEFT INTO RIETGAT MAIN TAXI RANK, DROP OFF AND LOAD.

7.1.1.2 RIET-GAT TAXI RANK (MABOPANE) (Origin), PRETORIA BLOED STREET RETAIL PARK MAIN TAXI RANK (Destination) - GPTSH(SOLLDTA)3507(1001KJ1001MX00056716)FROM RIETGAT MAIN TAXI RANK, LOAD, TURN RIGHT INTO BUITERKANT STREET, PROCEEED AND TURN LEFT INTO COMMISIONER STREET, PROCEED STRAIGHT INTO R80, TURN LEFT INTO MOPANE ROAD, TURN RIGHT INTO SOUTPAN ROAD (M35), OFFLOAD, PROCEEED TO ONDERSTERPOORT HOSPITAL, OFFLOAD, TURN LEFT INTO R566, PROCEED AND TURN RIGHT INTO M1 SOUTH, PROCEED TO PRETORIA ROAD, DROP OFF AND LOAD, PROCEED AND TURN RIGHT INTO PAUL KRUGER STREET, OFFLOAD AND LOAD, TURN LEFT INTO BOOM STREET, OFFLOAD, TURN RIGHT INTO PRINSLOO STREET, OFFLOAD, TURN RIGHT INTO BLOED STREET, PROCEED AND TURN RIGHT INTO BLOED STREET MAIN TAXI RANK, DROP OFF AND LOAD.

RETURN:

FROM BLOED STREET MAIN TAXI RANK, LOAD, TURN RIGHT INTO BLOED STREET, TURN RIGHT INTO PAUL KRUGER STREET, PROCEED STRAIGHT INTO MANSFIELD ROAD OR PAULKRUGER STREET, OFFLOAD, PROCEED AND STRAIGHT INTO DF MALAN ROAD, TURN LEFT INTO R566, TURN RIGHT INTO M35 (SOUTPAN ROAD), OFFLOAD, TURN LEFT INTO MOPANE ROAD, OFFLOAD, TURN RIGHT INTO COMMISIONER STREET,

OFFLOAD, PROCEED AND TURN RIGHT INTO BUITERKANT STREET, OFFLOAD, PROCEED AND TURN LEFT INTO RIETGAT MAIN TAXI RANK.

7.1.1.2 RIET-GAT TAXI RANK (MABOPANE) (Origin), PRETORIA BLOED STREET RETAIL PARK MAIN TAXI RANK (Destination) - GPTSH(SOLLDTA)3507.A1(1001KJ1001KJ00056717)ALTERNATIVE: FROM RIETGAT MAIN TAXI RANK, LOAD, TURN RIGHT INTO BUITERKANT STREET, PROCEEED, TURN LEFT INTO COMMISIONER STREET, PROCEED STRAIGHT INTO R80, TURN LEFT INTO MOPANE ROAD, TURN RIGHT INTO SOUTPAN ROAD (M35), OFFLOAD, PROCEEED TO ONDERSTERPOORT HOSPITAL, OFFLOAD, TURN LEFT INTO R556, PROCEED AND TURN RIGHT INTO M1, PROCEED AND PASS PRETORIA ROAD, DROP OFF AND LOAD, PROCEED AND TURN RIGHT INTO PAUL KRUGER STREET, DROP OFF AND LOAD, PROCEED AND TURN LEFT INTO VERMEULIN STREET, OFFLOAD, TURN LEFT INTO VAN DER WALT STREET, OFFLOAD, TURN RIGHT INTO BOOM STREET, OFFLOAD, TURN RIGHT INTO PRINSLOO STREET, OFFLOAD, PROCEED AND TURN RIGHT INTO BLOED STREET RETAIL PARK MAIN TAXI RANK, DROP OFF AND LOAD.

RETURN:

FROM BLOED STREET MAIN TAXI RANK, LOAD, TURN RIGHT INTO BLOED STREET, TURN RIGHT INTO PAUL KRUGER STREET, PROCEED STRAIGHT INTO MANSFIELD ROAD OR PAUL KRUGER STREET, PROCEED STRAIGHT INTO DF MALAN ROAD, TURN LEFT INTO R566, TURN RIGHT INTO M35 SOUTPAN ROAD, OFFLOAD, TURN LEFT INTO MOPANE ROAD, OFFLOAD, TURN RIGHT INTO COMMISIONER STREET, OFFLOAD, PROCEED AND TURN RIGHT INTO BUITERKANT STREET OFFLOAD, PROCEED AND TURN LEFT INTO RIETGAT MAIN TAXI RANK.

ALTERNATIVE RETURN:

FROM BLOED STREET MAIN TAXI RANK, LOAD, TURN RIGHT INTO BLOED STREET, TURN RIGHT INTO PAUL KRUGER STREET, PROCEED STRAIGHT INTO MANSFIELD ROAD OR PAULKRUGER STREET, PROCEED STRAIGHT INTO DF MALAN ROAD, TURN LEFT INTO R566, PROCEED STRAIGHT AND TURN LEFT INTO R80, PROCEED STRAIGHT INTO COMMISINER STREET, OFFLOAD, TURN RIGHT INTO BUITERKANT STREET, OFFLOAD, PROCEED AND TURN LEFT INTO RIETGAT MAIN TAXI RANK.

7.1.1.2 RIET-GAT TAXI RANK (MABOPANE) (Origin), PRETORIA BLOED STREET RETAIL PARK MAIN TAXI RANK (Destination) - GPTSH(SOLLDTA)3507.A3(1001KJ1001MX00056719)ALTERNATIVE:

FROM RIETGAT MAIN TAXI RANK, LOAD, TURN RIGHT INTO BUITEKANT STREET, PROCEED AND TURN LEFT INTO RUTH FIRST ROAD, PROCEED TO BLOCK UU, WW, LKK, LOAD, PROCEED AND TURN LEFT INTO M20, LOAD, TURN RIGHT INTO BLOCK XX, LOAD, TURN RIGHT INTO THAPELO KHUNGWANA FUNERAL PARLOUR, LOAD, TURN RIGHT WITHIN BLOCK XX AND PROCEED TO WHITE HOUSE, LOAD, PROCEED TO BIG TIME CELL C, LOAD, TURN RIGHT INTO LETLAPENG PASSAGE, LOAD, TURN LEFT NEXT TO MASHIPISANE SHOP, LOAD, TURN RIGHT INTO UMPHOKO STREET, LAOD, TURN RIGHT INTO UMPHAFA STREET, LAOD, TURN LEFT INTO RETHUSASECHABA TUCK SHOP, LOAD, PROCEED TO THANDABANTU TUCK SHOP, LOAD, TURN AT PAULINE TACK SHOP, LOAD, TURN RIGHT INTO M20, TURN LEFT INTO R80, PROCEED AND TURN RIGHT INTO DF MALAN ROAD, TURN LEFT INTO BOOM STREET, OFFLOAD, TURN RIGHT INTO PRINSLOO STREET, OFFLOAD, TURN RIGHT INTO BLOED STREET, OFFLOAD, PROCEED AND TURN RIGHT INTO BLOED STREET MAIN TAXI RANK. OFFLOAD AND LOAD.

RETURN:

FROM BLOED STREET MAIN TAXI RANK, LOAD, TURN RIGHT INTO BLOED STREET, TURN RIGHT INTO DF MALAN ROAD, TURN LEFT INTO R80, PROCEED AND TURN LEFT INTO M20 (HEBRON ROAD), TURN LEFT INTO BLOCK XX, OFFLOAD, TURN RIGHT INTO THAPELO KHUNGWANA FUNERAL PARLOUR, OFFLOAD, TURN RIGHT AND PROCEED STRAIGHT TO WHITE HOUSE, OFFLOAD, PROCEED TO BIG TIME CELL C, OFFLOAD, TURN RIGHT AND TURN LEFT INTO LETLAPENG, OFFLOAD, TURN LEFT NEXT TO MASHIPISANE SHOP, OFFLOAD, TURN RIGHT INTO UMPHOKO STREET, OFFLOAD, TURN RIGHT INTO UMPHAFA STREET, OFFLOAD, TURN LEFT AND RIGHT INTO RETHUSASECHABA TUCK SHOP, OFFLOAD, PROCEED TO THANDABANTU TUCK SHOP OFFLOAD, MAKE A U-TURN TURN AT PAULINE TACK SHOP, TURN LEFT INTO M20, PROCEED AND TURN RIGHT INTO BLCKS UU AND WW, PROCEED STRAIGHT INTO BUITEKANT STREET, PROCEED AND CROSS COMMISSIONER STREET, PROCEED AND TURN LEFT INTO RETGAT MAIN TAXI RANK. OFFLOAD AND LOAD.

7.1.1.2 SOSHANGUVE RIETGAT MAIN TAXI RANK (Origin), SOSHANGUVE BLOCK NN (Destination) -GPTSH(SOLLDTA)3508(1001OK10020200056720)FROM SOSHANGUVE RIETGAT MAIN TAXI RANK, LOAD, TURN LEFT INTO BUITEKANT STREET, PROCEED AND TURN LEFT INTO MASHAMAITE ROAD, TURN RIGHT INTO BUS DEPOT ROAD, TURN LEFT INTO BLOCK NN, DROP OFF AND LOAD,

RETURN

FROM SOSHANGUVE BLOCK NN, LOAD, TURN RIGHT INTO LUCAS MANGOPE HIGH-WAY, DROP OFF AND LOAD, TURN RIGHT INTO BUITEKANT STREET, TURN RIGHT INTO SOSHANGUVE RIETGAT MAIN TAXI RANK.

7.1.1.2 SOSHANGUVE RIETGAT MAIN TAXI RANK (Origin), SOSHANGUVE APLA SECTION (Destination) -

GPTSH(SOLLDTA)3509(1001OK10021000056721)FROM RIETGAT MAIN TAXI RANK, LOAD, TURN LEFT INTO BUITEKANT STREET, PROCEED STRAIGHT TO BLOCK IA AND FF, DROP OFF AND LOAD, PROCEED TO BLOCK LL AND GG, DROP OFF AND LOAD, PROCEED TO BLOCK JJ AND HH, DROP OFF AND LOAD, TURN LEFT INTO BLOCK JJ, PROCEED STRAIGHT UNTIL SOSHANGUVE APLA SECTION, DROP OFF AND LOAD,

RETURN BACK USING THE SAME ROUTE

7.1.1.2 RIET-GAT TAXI RANK (MABOPANE) (Origin), SOSHANGUVE BLOCK F, G AND H. (TRANSFER) (Destination) -GPTSH(SOLLDTA)3511(1001KJ10020W00056722)3511 FROM REITGAT MAIN TAXI RANK, LOAD, TURN RIGHT INTO BUITERKANT STREET, DROP OFF AND LOAD, TURN LEFT INTO GARDEN CENTER ROAD, OFFLOAD AND LOAD, PROCEED BETWEEN BLOCK AA AND F, OFFLOAD AND LOAD, TURN LEFT INTO TOTAL GARAGE ROAD, OFFLOAD AND LOAD, TURN RIGHT INTO HALALA ROAD, DROP OFF AND LOAD, PROCEED AND TURN RIGHT INTO COLLEGE ROAD, PROCEED UNTIL TRANSFER, OFFLOAD AND LOAD.

RETURN BACK THE SAME ROUTE

7.1.1.2 RIET-GAT TAXI RANK (MABOPANE) (Origin), SOSHANGUVE BLOCK F, G AND H. (TRANSFER) (Destination) -GPTSH(SOLLDTA)3512(1001KJ10020W00056726)FROM SOSHANGUVE REITGAT MAIN TAXI RANK, LOAD, PROCEED STRAIGHT INTO CARAVAN ROAD, TURN LEFT INTO SOSHANGUVE BLOCK BB, PROCEED ACROSS FOURWAY STOP, PROCEED INTO BLOCK DD, OFFLOAD AND OFFLOAD, PROCEED AND MAKE A U-TURN AT CIRCLE, OFFLOAD AND LOAD.

RETURN USING SAME ROUTE:

3512.A1 ALTERNATIVE:A1

FROM SOSHANGUVE RIETGAT MAIN TAXI RANK, LOAD, PROCEED STRAIGHT INTO CARAVAN ROAD, OFFLOAD AND LOAD, TURN LEFT BETWEEN BLOCK BB AND DD, OFFLOAD AND LOAD, TURN RIGHT INTO BLOCK DD, OFFLOAD AND LOAD, PROCEED AND MAKE AU-TURN AT END OF ROAD CIRCLE, DROP OFF AND LOAD,

RETURN

FROM BLOCK DD END OF ROAD CIRCLE, PROCEED AND TURN RIGHT BETWEEN BLOCK DD AND BB, OFFLOAD AND LOAD, PROCEED AND TURN LEFT INTO MASHAMAITE GARAGE ROAD, OFFLOAD AND LOAD, PROCEED AND TURN LEFT INTO BUITERKANT STREET, PROCEED AND TURN RIGHT INTO RIETGAT MAIN TAXI RANK, OFFLOAD AND LOAD.

7.1.1.2 RIET-GAT TAXI RANK (MABOPANE) (Origin), SOSHANGUVE BLOCK P AND Y (Destination) -GPTSH(SOLLDTA)3513(1001KJ10021200056728)FROM SOSHANGUVE RETGAT MAIN TAXI RANK, LOAD, TURN LEFT INTO BUITEKANT STREET, PROCEED AND TURN RIGHT IN TO MASHAMAITE GARAGE ROAD, OFFLOAD AND LOAD, PROCEED AND TURN RIGHT INTO BLOCK SS, OFFLOAD AND LOAD, PROCEED STRAIGHT AND TURN LEFT INTO BLOCK P, OFFLOAD AND LOAD, PROCEED STRAIGHT INTO BLOCK Y, DROP OFF AND LOAD, TURN LEFT WITHIN BLOCK Y, OFFLOAD AND LOAD,

RETURN

FROM SOSHANGUVE BLOCK Y, LOAD, PROCEED INTO BLOCK P, TURN LEFT INTO MASHAMAITE ROAD, OFFLOAD AND LOAD, TURN LEFT INTO BUITERKANT STREET, OFFLOAD AND LOAD, PROCEED AND TURN RIGHT INTO RIETGAT MAIN TAXI RANK, DROP OFF AND LOAD.

7.1.1.3 RIET-GAT TAXI RANK (MABOPANE) (Origin), SOSHANGUVE BLOCK MM (Destination) -GPTSH(SOLLDTA)3514(1001KJ10021300056729)FROM SOSHANGUVE RETGAT MAIN TAXI RANK, LOAD, TURN LEFT INTO BUITEKANT STREET, PROCEED AND TURN RIGHT IN TO MASHAMAITE GARAGE ROAD, OFFLOAD AND LOAD, PROCEED AND TURN RIGHT INTO BLOCK SS, OFFLOAD AND LOAD, PROCEED STRAIGHT AND TURN LEFT INTO BLOCK P, OFFLOAD AND LOAD, PROCEED STRAIGHT INTO BLOCK Y, DROP OFF AND LOAD, TURN LEFT WITHIN BLOCK Y, OFFLOAD AND LOAD, PROCEED STRAIGHT AND TURN LEFT AT INTERSECTION, TURN LEFT INTO BLOCK MM, DROP OFF AND LOAD WITHIN BLOCK MM.

RETURN USING SAME ROUTE (OFFLOAD AND LOAD ALL THE WAY)

7.1.1.3 RIET-GAT TAXI RANK (MABOPANE) (Origin), SOSHANGUVE BLOCK KK, R, S, X AND P (Destination) -GPTSH(SOLLDTA)3515(1001KJ10021400056731)FROM RIETGAT MAIN TAXI RANK, LOAD, PROCEED AND TURN LEFT INTO BUITEKANT STREET, TURN RIGHT INTO MASHAMAITE ROAD, PROCEED TO BLOCK KK, OFFLOAD AND LOAD, TURN LEFT INTO BLOCK KK, TURN LEFT INTO SOUTPAN ROAD, PROCEED AND TURN RIGHT BETWEEEN BLOCK S AND R, OFFLOAD AND LOAD, PROCEED AND TURN RIGHT BETWEEEN BLOCK R AND X, OFFLOAD AND LOAD, PROCEED AND TURN RIGHT BETWEEEN BLOCK R AND LOAD, PROCEED AND CROSS SOUTPAN ROAD, PROCEED STRAIGHT INTO MASHAMAITE ROAD, TURN LEFT INTO BUITEKANT STREET, OFFLOAD AND LOAD, PROCEED AND TURN RIGHT INTO RIETGAT MAIN TAXI RANK. 7.1.1.3 RIET-GAT TAXI RANK (MABOPANE) (Origin), SOSHANGUVE BLOCK X (Destination) -

GPTSH(SOLLDTA)3516(1001KJ10021500056733)FROM RIETGAT MAIN TAXI RANK, LOAD, TURN LEFT INTO BUITEKANT STREET, TURN RIGHT INTO MASHAMAITE ROAD, OFFLOAD AND LOAD, PROCEED TO BLOCK KK, OFFLAOD AND LOAD, PROCEED AND TURN LEFT INTO M35, PROCEED AND TURN RIGHT BETWEEN BLOCK S AND R, PROCEED STRAIGHT AND ENTER SOSHANGUVE BLOLCK X, PROCEED AND CIRCULATE WITHIN BLOCK X, OFFLOAD AND LOAD,

RETURN WITH THE SAME ROUTE BACK TO RIETGAT TAXI RANK, OFFLOADING AND LOAD ALL THE WAY.

7.1.1.3 RIET-GAT TAXI RANK (MABOPANE) (Origin), SOSHANGUVE BLOCK S AND W (Destination) -GPTSH(SOLLDTA)3517(1001KJ10021600056734)FROM RIETGAT MAIN TAXI RANK, LOAD, PROCEED AND TURN LEFT INTO BUITEKANT STREET, TURN RIGHT INTO MASHAMAITE ROAD, PROCEED TO KK, OFFLOAD AND LOAD, PROCEED AND TURN LEFT INTO SOUTPAN ROAD (M35), OFFLOAD AND LOAD, TURN RIGHT AND PROCEED BETWEEN BLOCK S AND R, OFFLOAD AND LOAD, TURN LEFT BETWEEN BLOCK S AND W, PROCEED AND TURN RIGHT INTO BLOCK W, OFFLOAD AND LOAD,

RETURN

FROM SOSHANGUVE BLOCK S AND W, LOAD, PROCEED AND TURN RIGHT BETWEEN S AND R, OFFLOAD AND LOAD, PROCEED AND TURN LEFT INTO SOUTPAN ROAD, OFFLOAD AND LOAD, TURN RIGHT INTO MASHAMAITE ROAD, OFFLOAD AND LOAD, TURN RIGHT INTO BUITEKANT ROAD, OFFLOAD AND LOAD, PROCEED AND TURN RIGHT INTO RIETGAT MAIN TAXI RANK, OFFLOAD AND LOAD

7.1.1.3 RIET-GAT TAXI RANK (MABOPANE) (Origin), SOSHANGUVE BLOCK FF, GG AND PP (Destination) -GPTSH(SOLLDTA)3518(1001KJ10021700056735)FROM RIETGAT MAIN TAXI RANK, LOAD, PROCEED AND TURN LEFT INTO BUITEKANT STREET, PROCEED AND TURN RIGHT INTO MASHAMAITE STREET, OFFLOAD AND LOAD, TURN LEFT INTO BLOCK FF, OFFLOAD AND LOAD, PROCEED AND TURN LEFT BETWEEN BLOCK FF AND GG, OFFLOAD AND LAOD, TURN RIGHT INTO BLOCK GG, OFFLOAD AND LOAD, PROCEED AND TURN RIGHT MANGOPE HIGHWAY, PROCEED AND TURN LEFT BETWEEN BLOCK HH AND CHRIS- HANI, OFFLOAD AND LOAD, PROCEED AND TURN RIGHT INTO BLOCK PP, OFFLOAD AND LOAD,

RETURN

FROM SOSHANGUVE CHRIS HANI (BLOCK PP), LOAD, PROCEED TO BLOCK HH, OFFLOAD AND LOAD, TURN LEFT BETWEEN BLOCK HH AND JJ, OFFLOAD AND LOAD, PROCEED STRAIGHT INTO BUITEKANT STREET, OFFLOAD AND LOAD, PROCEED AND TURN RIGHT INTO RIETGAT MAIN TAXI RANK, OFFLOAD AND LOAD.

7.1.1.3 RIET-GAT TAXI RANK (MABOPANE) (Origin), SOSHANGUVE BLOCK T AND V (Destination) -GPTSH(SOLLDTA)3519(1001KJ10021800056736)FROM RIETGAT MAIN TAXI RANK, LOAD, PROCEED AND TURN LEFT INTO BUITEKANT STREET, PROCEED AND TURN RIGHT INTO MASHAMAITE STREET, PROCEED AND TURN LEFT INTO SOUTPAN ROAD, PROCEED STRAIGHT UNTIL STOOTSKOOL, OFFLOAD AND LOAD, TURN RIGHT INTO HAMMANSKRAAL ROAD, TURN LEFT INTO BLOCK T, OFFLOAD AND LOAD, PROCEED AND TURN RIGHT INTO BLOCK V, OFFLOAD AND LOAD,

RETURN

FROM SOSHANGUVE BLOCK V, PROCEED AND TURN RIGHT INTO HAMMANSKRAAL ROAD, PROCEED AND TURN LEFT INTO BLOCKS W, R, X, Y, P, S, MM, OFFLOAD AND LOD, TURN RIGHT INTO SOUTPAN ROAD, TURN LEFT INTO MASHAMAITE ROAD, PROCEED STRAIGHT AND TURN RIGHT INTO RIETGAT MAIN TAXI RANK, OFFLOAD AND LOAD, ALL THE WAY.

7.1.1.3 RIET-GAT TAXI RANK (MABOPANE) (Origin), SOSHANGUVE BLOCK T AND V (Destination) -GPTSH(SOLLDTA)3520(1001KJ10021800056737)FROM RIETGAT MAIN TAXI RANK, LOAD, TURN LEFT INTO BUITEKANT STREET, PROCEED AND TURN RIGHT INTO MASHAMAITE ROAD, PROCEED STRAIGHT UNTIL BLOCK DD CROSSROAD, TURN LEFT INTO BLOCK FF OUTLINE, PROCEED AND TURN RIGHT INTO HAMMANSKRAL ROAD, PROCEED AND TURN LEFT INTO BLOCK T, OFFLOAD AND LOAD, PROCEED AND TURN RIGHT INTO BLOCK V, PROCEED AND TURN RIGHT INTO HAMMANSKRAAL ROAD,

RETURN

ROM SOSHANGUVE BLOCK V, PROCEED AND TURN RIGHT INTO HAMMANSKRAAL ROAD, PROCEED AND TURN LEFT INTO BLOCKS W, R, X, Y, P, S, MM, OFFLOAD AND LOD, TURN RIGHT INTO SOUTPAN ROAD, TURN LEFT INTO MASHAMAITE ROAD, PROCEED STRAIGHT AND TURN RIGHT INTO RIETGAT MAIN TAXI RANK, OFFLOAD AND LOAD, ALL THE WAY.

7.1.1.3 RIET-GAT TAXI RANK (MABOPANE) (Origin), SOUTPAN TEMPORARY ALLOCATED TAXI RANK (Destination) -GPTSH(SOLLDTA)3521(1001KJ10021900056738)FROM RIETGAT MAIN TAXI RANK, LOAD, PROCEED AND TURN LEFT INTO BUITEKANT STREET, PROCEED AND TURN RIGHT INTO MASHAMAITE ROAD, PROCEED STRAIGHT

UNTIL BLOCK DD CROSSROAD, TURN LEFT INTO BLOCK FF OUTLINE, PROCEED AND TURN RIGHT INTO HAMMANSKRAL ROAD, TURN LEFT INTO M35, PROCEED STRAIGHT UNTIL SOUTPAN TRADING STORE, OFFLOAD AND LOAD, TURN RIGHT INTO SOSHANGUVE SOUTPAN SECTION, PROCEED TO SOUTPAN TEMPORARY ALLOCATED TAXI RANK, DROP OFF AND LOAD. RETURN USING SAME ROUTE:

7.1.1.3 RIET-GAT TAXI RANK (MABOPANE) (Origin), GA-RANKUWA MAIN TAXI RANK (Destination) -GPTSH(SOLLDTA)3522(1001KJ10021A00056739)FROM RIETGAT MAIN TAXI RANK, LOAD, TURN RIGHT INTO BUITERKANT STREET, PROCEED AND TURN RIGHT INTO COMMISIONER STREET, PROCEED UNTIL WALTER GARAGE, TURN LEFT BETWEEN BLOCK A AND B, DROP OFF ONLY, PROCEED INTO GARANKUWA ZONE 16, PROCEED TO RAMOGODU SECTION, OFFLOAD, TURN LEFT INTO TAILUS STATION, OFFLOAD, PROCEED AND TURN RIGHT INTO HOSPITAL ROAD, OFFLOAD, PROCEED AND TURN LEFT INTO GEORGE MOKHARI HOSPITAL MAIN TAXI RANK, DROP OFF AND LOAD.

RETURN BACK THE SAME ROUTE.

- 7.1.1.3 RIET-GAT TAXI RANK (MABOPANE) (Origin), GA-RANKUWA GEORGE MUKHARI HOSPITAL TAXI RANK (Destination) - GPTSH(SOLLDTA)3522.A1(1001KJ1001ON00056740)ALTERNATIVE: FROM RIETGAT MAIN TAXI RANK, LOAD, TURN RIGHT INTO BUITERKANT STREET, PROCEED AND TURN RIGHT INTO COMMISIONER STREET, PROCEED UNTIL WALTER GARAGE, TURN LEFT BETWEEN BLOCK A AND B, PROCEED UNTIL OLD BUS TERMINUS, TURN LEFT AND PROCEED AND PROCEED AND TURN RIGHT INTO LOVEDAY STREET AT TRAFFIC CIRCLE, TURN LEFT INTO MORULA SUN ROAD, PROCEED TO HEBRON ROAD, DROP OFF ONLY, PROCEED AND TURN LEFT INTO OK SHOPPING CENTRE, DROP OFF ONLY, PROCEED STRAIGHT AND JOIN GEORGE MOKHARI ROAD, PROCEED STRAIGHT AND TURN LEFT INTO GEORGE MOKHARI HOSPITAL MAIN TAXI RANK. DROP OFF AND LOAD, RETURN BACK USING SAME ROUTE.
- 7.1.1.4 RIET-GAT TAXI RANK (MABOPANE) (Origin), Ga-Rankuwa Hospital (Ga-Rankuwa) (Destination) -GPTSH(SOLLDTA)3522.A2(1001KJ1000MP00056741)ALTERNATIVE: FROM REITGAT MAIN TAXI RANK, LOAD, TURN RIGHT INTO BUITERKANT STREET, TURN RIGHT INTO RUTH FIRST ROAD, TURN LEFT INTO M17, PROCEED STRAIGHT AND TURN RIGHT INTO GEORGE MOKHARI ROAD, PROCEED AND TURN RIGHT INTO GEORGE MOKHARI MAIN TAXI RANK ENTER MAIN TAXI RANK, DROP OFF AND LOAD,

RETURN BACK USING THE SAME ROUTE.

7.1.1.4 RIET-GAT TAXI RANK (MABOPANE) (Origin), SOSHANGUVE EXTENSION 10 (Destination) -GPTSH(SOLLDTA)3523(1001KJ10021B00056742)FROM REITGAT MAIN TAXI RANK, LOAD, TURN RIGHT INTO BUITEKANT STREET, TURN RIGHT INTO RUTH FIRST ROAD, TURN LEFT INTO M17, TURN LEFT INTO BLOCK TT SHOPPING COMPLEX, PROCEED TO REFITLHILEPELE PRIMARY SCHOOL, OFFLOAD AND LOAD, TURN RIGHT INTO COLLEN TAVERN, OFFLOAD AND LOAD, TURN LEFT INTO MADIBA PRIMARY SCHOOL, OFFLOAD AND LOAD, PROCEED AND PASS DITAUNG SECTION NEXT TO ZCC CHURCH, TURN RIGHT INTO EXTENTION 3, OFFLOAD AND LOAD, PROCEED STRAIGHT UNTIL M20 CROSS ROAD, TURN RIGHT INTO KOPANONG RAILWAY STATION, DROP OFF AND LOAD, TURN RIGHT INTO SOSHANGUVE EXTENTION 4, DROP OFF AND LOAD, PROCEED TO PHOMOLONG STATION, OFFLOAD AND LOAD, TURN LEFT INTO M20, PROCEED UNTIL SOSHANGUVE EXTENTION 5, DROP OFF AND LOAD, TURN LEFT INTO SOSHANGUVE EXTENTION 9, DROP OFF AND LOAD, TURN RIGHT INTO EXTENTION 10, DROP OFF AND LOAD, PROCEED STRAIGHT AND PASS TUMISANG DAY CARE CENTRE, PROCEED TO BOIPELO DAY CARE CENTRE, DROP OFF AND LOAD, PROCEED TO KGETHEGO DAY CARE CENTRE, DROP OFF AND LOAD, PROCEED TO AYANDA PRIMARY SCHOOL, OFFLOAD AND LOAD, PROCEED TO NEW SOUTH AFRICA HARDWARE, OFFLOAD AND LOAD, TURN LEFT INTO SOSHANGUVE EXTENTION 2, OFFLOAD AND LOAD, PROCEED AND TURN RIGHT INTO ITUMELENG PRIMARY SCHOOL ROAD, DROP OFF AND LOAD, TURN LEFT INTO SEKHIKHUNI STREET, PROCEED STRAIGHT AND JOIN M17, DROP OFF AND LOAD,

RETURN BACK THE SAME ROUTE

7.1.1.4 SOSHANGUVE RIETGAT MAIN TAXI RANK (Origin), polokwane pick `n pay taxi rank (Pietersburg) (Destination) -GPTSH(SOLLDTA)3525.INP(10010K520AJX10119560)FROM RIETGAT TAXI RANK LOAD, TURN LEFT INTO BUITEKANT STREET, TURN RIGHT INTO MASHMAID STREET, PROCEED STRAIGHT AND TURN LEFT INTO OUTLINE ROAD, PROCEED AND TURN RIGHT INTO LUCAS MANGOPE ROAD, PROCEED STRAIGHT UNTIL HAMMANSKRAAL AND TURN RIGHT INTO SAPS COLLEGE ROAD AND TURN RIGHT INTO R101, TURN LEFT INTO SECOND ROBOTS, PROCEED STRAIGHT AND TURN LEFT INTO N1 NORTH, PROCEED STRAIGHT AND PASS MANZOLE, MANTSOLE, OFF RAMP INTO MOKGOPONG, ON R101, PROCEED STRAIGHT ON MOKOPANE ON THABO MBEKI ROAD, PROCEED STRAIGHT INTO RISSIK STREET,TURN RIGHT INTO PAUL KRUGER STREET UNTIL POLOKWANE PICK'N PAY TAXI RANK DROP OFF AND LOAD AND RETURN BACK SAME ROUTE TO RIETGAT TAXI RANK.

- 7.1.1.4 SOSHANGUVE RIETGAT MAIN TAXI RANK (Origin), polokwane pick 'n pay taxi rank (Pietersburg) (Destination) -GPTSH(SOLLDTA)3525.A1.INP(1001OK520AJX10119561)FROM RIETGAT TAXI RANK LOAD, TURN LEFT INTO BUITEKANT STREET, TURN RIGHT INTO MASHMAID STREET, PROCEED STRAIGHT AND TURN LEFT INTO OUTLINE ROAD, PROCEED AND TURN RIGHT INTO LUCAS MANGOPE ROAD, PROCEED STRAIGHT UNTIL HAMMANSKRAAL, PROCEED STRAIGHT ON LUCAS MANGOPE TURN RIGHT INTO TEMBA SHOPPING COMPLEX AND TURN RIGHT AN DPROCEED STRAIGHT SND TURN LEFT INTO R101, PASS MOKOPONG, PROCEED STRAIGHT ON MOKOPANE ON THABO MBEKI ROAD, PROCEED STRAIGHT ON R101 UNTIL POLOKWANE TURN LEFT INTO BOK STREET PROCEED STRAIGHT AND TURN RIGHT INTO RISSIK STREET, TURN RIGHT INTO PAUL KRUGER STREET UNTIL POLOKWANE PICK'N PAY TAXI RANK DROP OFF AND LOAD AND RETURN BACK SAME ROUTE TO RIETGAT TAXI RANK.
- 7.1.1.4 SOSHANGUVE RIETGAT MAIN TAXI RANK (Origin), polokwane pick `n pay taxi rank (Pietersburg) (Destination) -GPTSH(SOLLDTA)3525.A2.INP(1001OK520AJX10119562)FROM RIETGAT TAXI RANK LOAD, TURN LEFT INTO BUITEKANT STREET, TURN LEFT INTO COMMISIONER STREET, TURN LEFT INTI MOPANE STREET TUTN LEFT INTO ROOIVAAL ROAD, TURN LEFT INTO BUILT ROAD, TURN LEFT INTO LESHOF ROAD, TURN LEFT INTO WARMBATH ROAD TURN LEFT INTO MARRY HILL ROAD, TURN LEFT INTO N1 NORTH, PROCEED STRAIGHT INTO POLOKWANE PICK'N PAY TAXI RANK AND RETURN BACK SAME ROUTE TO RIETGAT TAXI RANK.
- 7.1.1.4 SOSHANGUVE RIETGAT MAIN TAXI RANK (Origin), Giyani Taxi Rank (Destination) -GPTSH(SOLLDTA)3526.INP(10010K520AJX10119563)FROM RIETGAT TAXI RANK LOAD,TURN TURN LEFT INTO BUITEKANT STREET, TURN RIGHT INTO MASHMAID STREET, PROCEED STRAIGHT AND TURN LEFT INTO OUTLINE ROAD, PROCEED AND TURN RIGHT INTO LUCAS MANGOPE ROAD, PROCEED STRAIGHT UNTIL HAMMANSKRAAL AND TURN RIGHT INTO SAPS COLLEGE ROAD AND TURN RIGHT INTO R101, TURN LEFT INTO SECOND ROBOTS, PROCEED STRAIGHT AND TURN LEFT INTO N1 NORTH, PROCEED STRAIGHT AND PASS MANZOLE, MANTSOLE, OFF RAMP INTO MOKGOPONG, ON R101, PROCEED STRAIGHT ON MOKOPANE ON THABO MBEKI ROAD,PROCEED STRAIGHT ON R101 UNTIL POLOKWANE, PROCEED STRAIGHT IN GROBLER STREET, TURN LEFT INTO MOEKETSI ROAD, PROCEED STRIGHT INTO MAPALOLE AND PROCEED STRAIGHT INTO MAPAPATI VILLAGE, TURN RIGHT INTO GIYANE TAXI RANK LOFF LOAD AND LOAD AND RETURN BACK SAME ROUTE TO RIETGAT TAXI RANK.
- 7.1.1.4 SOSHANGUVE RIETGAT MAIN TAXI RANK (Origin), Kwamhlanga NU (Kwamahlanga) (Destination) -GPTSH(SOLLDTA)3527(1001OK8201D510119564)3527 FROM RIETGAT TAXI RANK LOAD TURN RIGHT INTO BUITEKANT STREET TURN LEFT INTO COMMISIONER TURNLEFT INTO MOPANE ROAD, TURN RIGHT INTO M35 SOUTPAN ROAD, TRUN LEFT INTO ROOIVAAL ROAD, TURN LEFT INTI WARMBATH ROAD, TURN LEFT INTO VAALMASDAL ROAD AND PASS VAALMANSDAL MILITARY BASE, PROCEED STRAIGHT AND TURN RIGHT INTO 573 ROAD MOLOTO ROAD, PROCEED STRAIGHT AND PASS MOLOTO PROCEED AND TURN INTO KWAMHLANGA TAXI RANK FROP OFF AND LOAD AND RETURN BACK SAME ROUTE TO RIETGAT TAXI RANK.

JOHANNESBURG

Address to which representations must be submitted: The Secretary, Local Road Transportation Board, Private Bag X12, Johannesburg, 2000, and the respective applicant.

Adres waarheen vertoë gerig moet word: Die Sekretaris, Plaaslike Padvervoerraad, Privaat Sak X12, Johannesburg, 2000, en die betrokke applikant.

Full particulars in respect of each application are open to inspection at the Local Road Transportation Board's office.

Volle besonderhede ten opsigte van elke aansoek lê ter insae by die Plaaslike Padvervoerraad se kantoor.

Association 5) 1 x 15 (Seating)

3) 17/18 FLAMINGO BUILDING, MAMELODI EAST,

Gazette Number: GPGTSHW913 (16 Jul 2019)

MAMELODI, 0012 Mamelodi Local Long Distance Taxi

GPGTSHW913

1) AOGPGP0126394 2) LW MASOMBUKA 8411165921082 8

4) not available New OL

6)

- 7.1.) Proposed List of Routes
- 7.1.1.) Minibus taxi-type service
- 7.1.1.1. DENNEBOOM STATION MAIN TAXI RANK (Origin), BELLE OMBRE MAIN TAXI RANK (Destination) -GPTSH(MALLDTA)2001(1001MY1001R900056743)FROM DENNEBOOM STATION MAIN TAXI RANK, LOAD, TURN LEFT INTO TSAMAYA ROAD, PROCEED INTO STORMVOEL ROAD, PROCEED TO WATLOO STATION, OFFLOAD AND LOAD, PROCEED TO EERSTERUS STATION, OFFLOAD AND LOAD, PROCEED TO EASTLY SHOPPING CENTER, OFFLOAD AND LOAD, PROCEED AND TURN LEFT INTO C.R SWART AVENUE, PROCEED TO KILNER PARK SHOPPING CENTER, OFFLOAD AND LOAD, PROCEED AND TURN RIGHT INTO SOUTPANSBERG ROAD, OFFLOAD AND LOAD, PROCEED TO QUEENSWOOD SHOPPING CENTER, OFFLOAD AND LOAD, PROCEED TO RIETEN DALE OLD AGE HOSPITAL, OFFLOAD AND LOAD, PROCEED STRAIGHT INTO DOCTOR SAVAGE ROAD, TURN RIGHT INTO BLOED STREET, PROCEED TO BLOED STREET TAXI RANK, OFFLOAD, PROCEED AND TURN RIGHT INTO JERUSALEM STREET, OFFLOAD, TURN RIGHT INTO BOOM STREET, OFFLOAD, PROCEED TO MARABASTAD/BELLE OMBRE MAIN TAXI RANK, OFFLOAD AND LOAD, RETURN BACK USING THE SAME ROUTE.
- 7.1.1.2. DENNEBOOM STATION MAIN TAXI RANK (Origin), BELLE OMBRE MAIN TAXI RANK (Destination) -GPTSH(MALLDTA)2001.A1(1001MY1001R900056746)FROM DENNEBOOM STATION MAIN TAXI RANK, LOAD, TURN LEFT INTO TSAMAYA ROAD, PROCEED INTO STORMVOEL ROAD, PROCEED TO WATLOO STATION, OFFLOAD AND LOAD, PROCEED TO EERSTERUS STATION, OFFLOAD AND LOAD, PROCEED TO EASTLY SHOPPING CENTER, OFFLOAD AND LOAD, PROCEED AND TURN LEFT INTO C.R SWART AVENUE, PROCEED INTO MICHEAL BRINK STREET, PROCEED TO VILLERIA, DROP OFF AN DLOAD, PROCEED TO GEZINA, DROP OFF AND LOAD, PROCEED AND TURN LEFT INTO HVERWOERD 9TH AVENUE, DROP OFF AND LOAD, TURN RIGHT INTO DOCTOR SAVAGE ROAD, PROCEED TO HF VERWOERD HOSPITAL, DROP OFF AND LOAD, PROCEED AND TURN RIGHT INTO BLOED STREET, PROCEED TO PRINSLOO TAXI RANK, OFFLOAD, AND TURN RIGHT INTO JERUSALEM STREET, PROCEED AND TURN RIGHT INTO BOOM STREET, OFFLOAD, PROCEED TO MARABASTAD/BELLE OMBRE MAIN TAXI RANK, OFFLOAD AND LOAD,

RETURN ROUTE:

FROM MARABASTAD/BELLE OMBRE MAIN TAXI RANK, LOAD, TURN LEFT INTO BOOM STREET, TURN LEFT INTO VOORTEKKER ROAD, PROCEED AND TURN RIGHT INTO FREDERIKA STREET, OFFLOAD AND LOAD, TURN RIGHT INTO FRATES STRET, PROCEED AND TURN LEFT INTO MICHAEL BRINK STREET, OFFLOAD AND LOAD,...CONTINUE USING SAME ROUTE AS TAKEN WHEN COMING TO BELLE OMBRE, ALL THE WAY BACK TO DENNEBOOM STATIO MAIN TAXI RANK.

7.1.1.3. DENNEBOOM STATION MAIN TAXI RANK (Origin), Pretorius & Van Der Waldt (Pretorius & Van Der Waldt) (Destination) - GPTSH(MALLDTA)2002(1001MY1000L800056748)FROM DENNEBOOM STATION MAIN TAXI RANK, LOAD, TURN LEFT INTO MASAKHANE ROAD, PROCEED STRAIGHT INTO WATLOO ROAD, TURN RIGHT INTO PRETORIA STREET, PROCEED TO SILVERTON, OFFLOAD AND LOAD, PROCEED STRAIGHT INTO CHURCH STREET, OFFLOAD AND LOAD, PROCEED AND TURN RIGHT INTO VAN DER WALT STREET, OFFLOAD AND LOAD.

RETURN ROUTE:

FROM PRETORIA VAN DER WALT STREET INFORMAL TAXI, LOAD, TURN RIGHT INTO BOOM STREET, TURN RIGHT INTO PRINSLOO STREET, PROCEED AND TURN LEFT INTO CHURCH STREET,...PROCEED USING THE SAME ROUTE BACK TO DENNEBOOM STATION MAIN TAXI RANK.

7.1.1.4. DENNEBOOM STATION MAIN TAXI RANK (Origin), MAMELODI DENNEBOOM TAXI RANK (Destination) -GPTSH(MALLDTA)2003(1001MY1001KB00056749)FROM DENNEBOOM TAXI RANK LOAD AND PROCEED AND TURN RIGHT INTO TSAMAYA, PROCEED AND TURN RIGHT INTO BUFFERZONE SECTION, OFFLOAD AND LOAD, PROCEED TO IKAGENG SECTION, OFFLOAD AND LOAD, PROCEED TO EXTENTION 6, OFFLOAD AND LOAD ALL THE WAY, PROCEED TO EXTENTION 5, OFFLOAD AND LOAD.

RETURN ROUTE, FROM EXTENTION 5 TO DENNEBOOOM, FROM EXTENTION FIVE LOAD, RETURN USING THE SAME ROUTE, LOADING AND OFFLOADNG ALL THE WAY.

7.1.1.5. DENNEBOOM STATION MAIN TAXI RANK (Origin), MAMELODI DENNEBOOM TAXI RANK (Destination) -GPTSH(MALLDTA)2004(1001MY1001KB00056750)FROM DENNEBOOM TAXI RANK , LOAD AND TURN RIGHT INTO TSAMAYA ROAD , OFFLOAD AND LOAD , PROCEED TO MAHUBE VALLEY , TURN RIGHT INTO BOKAMOSO ROAD , OFFLOAD AND LOAD , PROCEED AND TURN RIGHT INTO HECTOR PETERSON STREET , OFFLOAD AND

LOAD , PROCEED AND TURN LEFT INTO TSAMAYA ROAD , OFFLOADN AND LOAD ALONG THE WAY ,AND TURN LEFT INTO DENNEBOOM TAXI RANK , OFFLOAD AND LOAD.

RETURN USING SAME ROUTE

- 7.1.1.6. DENNEBOOM STATION MAIN TAXI RANK (Origin), MAMELODI DENNEBOOM TAXI RANK (Destination) -GPTSH(MALLDTA)2005(1001MY1001KB00056751)FROM DENNEBOOM TAXI RANK TURN RIGHT INTO TSAMAYA ROAD, PROCEED AND TURN RIGHT INTO SHILOVANE STREET, PROCEED AND TURN LEFT INTO HANS STRYDOM STREET, PROCEED AND TURN RIGHT INTO HECTOR PETERSON, PROCEED AND PASS PHASE 5 SECTION, PROCEED TO SECTION 11, OFFLOAD AND LOAD, PROCEED TO SECTION EXTENTION 22, OFFLOAD AND LOAD AFTER TRAFFIC CIRCLE MAKE A U-TURN INTO HECTOR PETERSON AND RETURN USING THE SAME ROUTE.
- 7.1.1.7. DENNEBOOM STATION MAIN TAXI RANK (Origin), MACHIDING MAIN TAXI RANK* (Destination) -GPTSH(MALLDTA)2006.INP(1001MY10021Q00056755)FROM DENNEBOOM STATION MAIN TAXI RANK, LOAD, TURN RIGHT INTO TSAMAYA ROAD, TURN LEFT INTO HANS STRYDOM ROAD, PROCEED STRAIGHT INTO R573, PROCEED AND TURN RIGHT INTO MOLOTO ROAD, PROCEED AND PASS KWA MHLANGA, PROCEED AND TURN RIGHT INTO DENILTON TAXI RANK, OFFLOAD ONLY, PROCEED AND TURN RIGHT INTO MOLOTO ROAD, PROCEED AND TURN LEFT INTO MACHIDING ROAD, PROCEED AND TURN RIGHT INTO MOLOTO ROAD, RIGHT INTO DENILTON TAXI RANK, OFFLOAD ONLY, PROCEED AND TURN RIGHT INTO MACHIDING MAIN TAXI RANK, OFFLOAD AND LOAD.

RETURN BACK USING SAME ROUTE:

7.1.1.8. DENNEBOOM STATION MAIN TAXI RANK (Origin), KWANDEBELE – KWA MHLANGA MAIN TAXI RANK* (Destination) - GPTSH(MALLDTA)2007.INP(1001MY10021R00056758)FROM DENNEBOOM STATION MAIN TAXI RANK, LOAD, TURN RIGHT INTO TSAMAYA ROAD, PROCEED AND TURN LEFT INTO HANS STRYDOM ROAD, PROCEED STRAIGHT R573, PROCEED AND TURN RIGHT INTO MOLOTO ROAD, PROCEED AND TURN LEFT INTO KWA MHLANGA TAXI RANK, OFFLOAD AND LOAD.

RETURN BACK USING SAME ROUTE.

7.1.1.9. DENNEBOOM STATION MAIN TAXI RANK (Origin), FALBANK MAIN TAXI RANK* (Destination) -GPTSH(MALLDTA)2008.INP(1001MY10021S00056759)FROM DENNEBOOM STATION MAIN TAXI RANK, LOAD, TURN RIGHT INTO TSAMAYA ROAD, PROCEED AND TURN LEFT INTO HANS STRYDOM STREET, PROCEED STRAIGHT INTO R573, PROCEED AND TURN RIGHT INTO MOLOTO ROAD, PROCEED TO MOLOTO VILLAGE, OFFLOAD, PROCEED AND TURN INTO R568, PROCEED AND TURN LEFT INTO VALBANK ROAD, PROCEED AND TURN RIGHT INTO VALBANK MAIN TAXI RANK. OFFLOAD AND LOAD.

RETURN BACK USING SAME ROUTE

7.1.1.1 DENNEBOOM STATION MAIN TAXI RANK (Origin), BRONKHORSPRUIT MAIN TAXI RANK (Destination) -GPTSH(MALLDTA)2010.INP(1001MY10020800056761)FROM DENNEBOOM STATION MAIN TAXI RANK, LOAD, TURN LEFT INTO MASAKHANE ROAD, PROCEED STRAIGHT INTO WATLOO ROAD, TURN LEFT INTO CHURCH STREET, PROCEED SILVERTON, PROCEED INTO PRETORIA STREET, LOAD, PROCEED AND TURN LEFT INTO KRUGER STREET, PROCEED AND TURN RIGHT INTO BRONKHOSPRUIT MAIN TAXI RANK, OFFLAOD AND LOAD,

RETURN USING THE SAME ROUTE.

- 7.1.1.1 DENNEBOOM STATION MAIN TAXI RANK (Origin), Monsterloos (Greater Groblersdal Rural) (Destination) -GPTSH(MALLDTA)2011(1001MY520B5S10170127)FROM DENNEBOOM TAXI RANK VIA TSAMAYA ROAD, TURN LEFT AT HANS STRYDJOM ROAD, PROCEED AND JOIN R573 ROAD, TURN RIGHT AT MOLOTO ROAD, PROCEED STRAIGHT PAST KWAMHLANGA, TURN RIGHT AT MOTETI ROAD PAST PHILADELPHIA HOSPITAL. TURN LEFT AT R25 ROAD, PROCEED RIGHT AT R33 ROAD AND PROCEED PAST GROBLERSOAL THROUGH JAN VAN RIEBECK STREET, TURN LEFT AT MOTETEMA ROAD, PROCEED PAST MOTETEMA, PROCEED PAST TAFELKOP, TURN RIGHT AT R759 ROAD PROCEED AND GET INTO MONSERLUS TAXI RANK, OFFLOAD AND LOAD RETURN BACK TO DENNEBOOM TAXI RANK USING THE SAME ROUTE.
- 7.1.1.1 MAMELODI DENNEBOOM TAXI RANK (Origin), Akasia (Northern Pretoria) (Destination) -GPTSH(MALLDTA)2012(1001KB1201GG00170129)MAMELODI TO WONDERPARK FROM MAMELODI EAST TAXI RANK(MAHUBE) TURN RIGHT INTO HANS STRYDJOM, TURN LEFT INTO BAVIAANSPOORT WEG, PROCEED INTO ZAMBESI DRIVE, PROCEED PASS KOLONADE SHOPPING COMPLEX OFFLOADING, PROCEED PASS SINOVILLE. OFFLOAD AND PROCEED PASS

WONDERBOOM STATION, OFFLOAD AND TURN LEFT INTO GERITZ MARITZ STREET, PROCEED AND TURN LEFT INTO BRITS ROAD, PROCEED AND TURN RIGHT INTO WONDERPARK SHOPPING CENTRE. OFFLOAD AND LOAD, RETURN BACK TO MAMELODI EAST (MAHUBE) TAXI RANK USING THE SAME ROUTE.

7.1.1.1 MAMELODI DENNEBOOM TAXI RANK (Origin), Daveyton Square (Daveyton Square) (Destination) -GPTSH(MALLDTA) 2113(1001KB1000P610195630)From Mahube Maxcity Taxi Rank turn left into M8 proceed to Hans Strydom (Solomon Mahlangu) M10 road load and offload, pass Vista University load and offload proceed to Nellmaphius load and offload proceed to Trade Centre Six Fountains load and offload , proceed turn left into Graham road M6 (Onbekend), proceed pass Silverlakes offload and turn into R25 load and offload , proceed pass Wellbekend Police Station load and offload, turn left into R50 Delmas road proceed and turn right into Hollfontein road proceed into Ethwathwa proceed into Esselen street load and offload, proceed into the Circle turn left and proceed into SquareTaxi Rank load and offload using the same route back to Mamelodi Maxcity Taxi Rank.

On return: From Square Mall Taxi Rank turn right into Esselen street straight to the Circle Jan Heald street proceed straight to Kingsway road and turn right into Pretoria R51, proceed straight into M44 Bronkhorspruit road and turn left into Pamona M32, proceed straight into R24 and turn right, proceed into R21 to N1 North, proceed into N4 East ramp, proceed into Watermeyer off ramp North, proceed straight into Watloo road over Masakhane Bridge into Tsamaya turn right into Denneboom Taxi Rank load and offload, proceed into Tsamaya turn right and proceed to Mahube Maxcity Taxi Rank, turn back using the same route to Daveyton Square Taxi Rank.

From Square Mall Taxi Rank turn right into Esselen street straight to the Circle Jan Heald street proceed straight to Kingsway road and turn right straight to Springs road R51 turn right into M44 Bronkhorspruit road, turn left into M32 Pamona road, proceed into R23 and proceed into R21 to N1 North, proceed into Stormvoel offramp, proceed and turn right into Stormvoel road, proceed into baviaanspoort and turn left and proceed turn right into Eastlynn Satelite Taxi rank load and offload, proceed into Stormvoel road proceed load and offload pass Eersterust load and offload, proceed into Denlyn Satelite Taxi Rank load and offload, proceed into Tsamaya road turn right into Denneboom Taxi Rank load and offload, proceed to Mahube Maxcity Taxi Rank.

7.1.1.1 MAHUBE VALLEY (MAMELODI EAST) (Origin), CENTURION CBD MAIN TAXI RANK (Destination) -

GPTSH(MALLDTA)2114(1000PR1001U900195631)From Mahube Maxcity Taxi Rank turn left to Hans Strydjom Road proceed turn left into Hector Peterson Avenue proceed to Lusaka at Trafic Circle on Konyane Street offload and load and get back to Hector Peterson Road proceed into Hector Peterson Avenue proceed past Kgarara Avenue on the left proceed past Tepanyeko Avenue on the right proceed pick - up at corner at Tshukudu street next to Victory General Dealer proceed past Meetsee – A – Bophelo Primary School on the right proceed past Benjamin Seema street proceed past Maswanganye street proceed past Benjamin Seema street on the right proceed Shubane Street on the left past Napasadi Street on the right proceed past the clinic on the left past Ndwandwa Street on the right past Rev. Smith Street on the right turn left into Hans Strydjom proceed past Shilovane Street proceed past Mohwelere street / Hintercand Avenue and Vista University Campus on the right proceed past Hartherland Landfill Road on the left proceed past Nellmapuis on the right proceed past Alwyn street on the right proceed past Pretoria road (104) proceed and turn right into the N4 Pretoria highway past Gateway industrial park on the right proceed to Simon Vermooten drive off- ramp on the left past Rousseau road off - ramp on the left past Watermeyer street off -ramp on the left proceed past CSIR on the left and turn left into the (N1) Johannesburg proceed past the King highway bridge proceed past Meiring Nause (M6) off ramp on the laft proceed past Lynnwood road off- ramp on the left past Garsfontein road bridge (M10) proceed past Rigel Avenue off-ramp on the left proceed past OR Tambo International Airport (21) proceed at (M18) Botha Avenue. From (N1) Johannesburg South proceed on (M18) Botha Avenue and turn right into Alexandra roads proceed past Jean Avenue proceed past Agri company offices on the right offload and load proceed and turn left into john Vooster Drive (M17) proceed past the engine garage on the right proceed past the highveld Spar shopping centre on the right offload and load proceed past Golf Estate on the left offload and load proceed past Golf Estate on the left offload and load past Damelin College on the right on the right and proceed past Nellmapius Raod and turn right into South downs Mall drop off and load proceed and back with John Vooster Drive (M17) to the CBD Taxi Rank, Centurion Drop Off. RETURN JOURNEY

Pick- up from the CBD Taxi Rank in Centurion turn right into Lechen Avenue and turn right into South Street past Continental Tyres and Tiger Wheel and tyre and turn right into Heuwel Street proceed and turn left into John Vooster Drive 0(M17) proceed past the Centurion gate Mall and turn left into (N1) Polokwane Highway and proceed in the same route in reverse and drop – off Lusaka at the Traffic Circle on Kenyana street.

7.1.1.1 MAHUBE VALLEY (MAMELODI EAST) (Origin), Akasia (Northern Pretoria) (Destination) -

GPTSH(MALLDTA)2012A1(1000PR1201GG00195633)From Mamelodi East Taxi Rank (Mahube) turn left into Tsamaya Drive proceed at Balebogeng turn right into Cross Street proceed turn left into Ledwaba street proceed turn left into Sibande street proceed turn left into Tsomo Street proceed at the Traffic Circle turn left into Shabangu Street proceed at Maseko temporary allocated Taxi Rank load and turn right into Pitje Street proceed at Traffic Circle turn left into Sekhukhune Street proceed at Traffic Circle turn left into Maphalla Street proceed at Traffic Circle load and turn left into Denneboom Drive proceed turn right at Stormvoel Road proceed turn right Jan Cotzee Street proceed at Spar Shopping Centre offload proceed at Baviaan Road turn right proceed turn left into Zambezi Drive using our original Road to Akasia and back.

7.1.1.1 DENNEBOOM/MAMELODI EAST TAXI RANK (Origin), DENNEBOOM/MAMELODI MAIN TAXI RANK (Destination) -GPTSH(MALLDTA)2115(1001QA1001P900195634)Dennboom into Tsamaya road and turn left and proceed into Stormvoel road proceed and pass Eersterus load and offload and proceed straight to East Lynn load and offload and proceed into Traffic Circle turn right into Fry Street proceed and turn left into Benswart Street proceed into Cordonia street offload and load proceed into Waverley Mall load and offload turn left into Heritzog proceed into Frates road and turn left load and offload proceed into Benswart Street turn right load and offload proceed into Voortrekker road load and offload proceed into Lavender road pass Wonderboom Junction load and offload proceed into D. F. Malan Drive proceed into Mayville mall load and offload using Van Rensberg road turn right Mansfield Ave proceed into Fred Nicholson Street load and offload proceed pass Eugen Marais Hospital load and offload proceed cross Voortrekker road load and offload turn right into Hendrick Verwoed Drive proceed and turn left into Benswart road load and offload proceed and turn left into Stormvoel road load and offload proceed pass EastLynn load and offload pass Eersterus load and offload proceed into Denneboom.

- 7.1.1.1 Eerste Fabrieke (Eerste Fabrieke Station) (Origin), NELLMAPIUS MAIN TAXI RANK (Destination) -GPTSH(MALLDTA)2116(1000PP1001Q900195635)EERSTE FABRIEKE TAXI RANK TO LUSAKA VIA NELLMAPUIS From Eerste Fabrieke Taxi rank proceed turn left into Alwyn Street load and offload proceed into Traffic circle load and offload turn left into Hanstrydom road load and offload proceed turn right into Hatherley road load and offload proceed into Hatherley Cemetry and surrounding sections (Areas) load and offload turn and return back to Hanstrydom turn right proceed load and offload proceed turn right into Mohwelere Street load and offload proceed turn right to Hanstrydom proceed load and offload into Mahube Valley Maxcity proceed to StoffelPark load and offload return using the same route to Eerste Fabrieke Station.
- 7.1.1.1 DENNEBOOM STATION MAIN TAXI RANK (Origin), CENTURION CBD MAIN TAXI RANK (Destination) -GPTSH(MALLDTA)2117(1001MY1001U900195637)From DenneboomTaxi rank turn left into Tsamaya Road proceed at Masakhane Bridge ¡V turn left into Watloo road proceed and join Watermeyer road, turn right into N4 highway proceed and turn left into N1 Johannesburg highway ¡V proceed until John Vorster Drive offramp ¡V proceed until Lenchen Avenue North ¡V turn right and turn left into Centurion Taxi Rank and return (Back to Denneboom) turn into South street and turn left into Hendrick Verwoed (R25)street change into John Vorster drive Witbank and proceed / turn left into Watermeyer road ¡V change into Watloo road and turn left into Zasm road into Denneboom Taxi Rank. fæ ALTENATIVE ROAD FROM DENNEBOOM TO CENTURION TAXI RANK

From Denneboom Taxi rank turn left to Tsamaya road, proceed straight to Sternvoort Road _iV turn left into Petrolium road, proceed, turn right to Watloo Road, turn left into Pretoria Road proceed and turn right into Hans Strydjom road _iV proceed straight and join Delmas road join Littleton road _iV turn right into Centurion Taxi rank _iV offload and load turn right into Botha street, again go back to Denneboom Taxi Rank in Mamelodi using the same route. fæ ALTENATIVE ROAD FROM CENTURION TO DENNEBOOM TAXI RANK

Turn left into Botha Ave, proceed turn right into M10, left into Sunderland Ridge, proceed to M10 Garsfontein, proceed pass R21, proceed pass M29 proceed pass M57, proceed pass M50 Delmas Road, proceed pass M33 into Lynwood Ridge, proceed pass M30 into Menlyn proceed pass Gildah Street proceed pass S. T. Barnard Road proceed pass M11 Atterbury Road proceed pass M6 Onbekend Road, proceed pass Silverlake, proceed to Circle pass over N4 Witbank Highway turn into Pretoria Road, proceed turn left into Simon Vermoeten Road ¡V proceed into Watlooo Road and turn into right into Tsamaya Road into Denneboom Taxi Rank.

1) AOGPGP0126832 2) MK KABINI 5804035384080 6	3) 34954 EXTENSION 6, MAMELODI EAST, PRETORIA, 0122 JERUSALEM UNITED LONG DISTANCE TAXI ASSOCIATION
4) not available New OL6)	5) 1 x 15 (Seating) Gazette Number: GPGTSHW913 (16 Jul 2019)

7.1.) Proposed List of Routes

7.1.1.) Minibus taxi-type service

7.1.1.1. MARABASTAD MAIN TAXI RANK (Origin), Middelburg - MP (Destination) -GPTSH(JULDTA)1501(1001IF8100DN10058414)FROM MARABASTAD TAXI RANK ,LOAD TURN RIGHT INTO JERUSALEM,TURN RIGHT INTO BOOM STREET TURN RIGHT INTO SCHUBART STREET,JOIN N4,TURN LEFT INTO R25 OFF RAMP,TURN LEFT INTO CHURCH STREET,TURN RIGHT INTO BRONKHORSTPRUIT TAXI RANK DROP OFF AND TURN RIGHT AND JOIN R25,PROCEED STRAIGHT INTO WITBANK,TURN LEFT INTO EDDIE STREET,TURN RIGHT INTO LEYLAND STREET,INTO WITBANK TAXI RANK DROP OFF AND RETURN TO N4 AND PROCEED STRAIGHT INTO MIDDLEBURG TAXI RANK DROP OFF AND LOAD.

RETURN BACK SAME ROUTE UNTIL PRETORIUS STREET AND TURN RIGHT INTO PRINCESS PARK STREET,TURN LEFT INTO CHURCH STREET,TURN RIGHT INTO COWIE STREET TURN LEFT INTO BLOED STREET, TURN RIGHT INTO JERUSALEM TAXI RANK TO MARABASTAD TAXI RANK.

7.1.1.2. MARABASTAD MAIN TAXI RANK (Origin), Vaalbank (Dr J S Moroka Rural) (Destination) -

GPTSH(JULDTA)1502(1001IF8201D610058415)FROM MARABAASTAD TAXI RANK LOAD,TURN RIGHT INTO GRAND STREET,JOIN STRUBEN STREET,TURN LEFT INTO BEATRIX STREET, TURN RIGHT INTO SOUTPAN ROAD,TURN LFT INTO C.R. SWART STREET,TURN RIGHT INTO STORMVOEL ROAD,TURN LEFT INTO N1,OFF RAMP INTO ZAMBEZI, TURN LEFT INTO R573 MOLOTO ROAD, JOIN R568(R115 BATALLION ROAD)TURN LEFT INTO D2906, TURN RIGHT INTO VAAL BANK TAXI RANK DROP OFF AND LOAD. RETURN BACK THE SAME ROUTE TO MARABASTAD TAXI RANK.

7.1.1.3. MARABASTAD MAIN TAXI RANK (Origin), Groblersdal (Groblersdal) (Destination) -GPTSH(JULDTA)1503(1001IF8201NM10058416)FROM MARABASTAD TAXI RANK LOAD,TURN LEFT INTO JERUSALEM STREET,TURN RIGHT INTO GRAND STREET,TURN RIGHT INTO COWIE STREET,TURN LEFT INTO STRUEBEN STREET,TURN LEFT INTO BEATRIX STREET, AND TURN RIGHT INTO SOUTPAN ROAD,TURN LEFT INTO C.R. SWART STREET, TURN RIGHT INTO STORMVOEL STREET, TURN LEFT INTO N1, OFF RAMP INTO ZAMBEZI ROAD,TURN RIGHT AND JOIN R573 MOLOTO ROAD, TURN RIGHT INTO D856, TURN LEFT INTO P951(R25 ROAD),TURN RIGHT INTO VAN RIEBEECK STREET,TURN RIGHT INTO VOORTREKKER STREET, TURN LEFT INTO KLIP STREET,TURN LEFT INTO GROBLERSDAL TAXI RANK DROP OFF AND LOAD AND RETURN BACK TO KLIPSTREET AND TURN RIGHT INTO VAN RIEBEECK STREET AND TURN RIGHT INTO MOSTERLOOS TAXI RANK. RETURN BACK SAME ROUTE TO MARABASTAD TAXI RANK.

7.1.1.4. MARABASTAD MAIN TAXI RANK (Origin), Kwamhlanga (Kwamahlanga) (Destination) -GPTSH(JULDTA)1504(1001IF8201D610058417)FROM MARABASTAD TAXI RANK LOAD, TURN RIGHT INTO BOOM STREET PROCEED STRAIGHT INTO SOUTPAN STREET, TURN LEFT INTO C. R. SWART STREET, TURN RIGHT INTO STORMVOEL ROAD, TURN LEFT INTO BAVANSPOORT AND PROCEED STRAIGHT INTO R573 MOLOTO ROAD,TURN LEFT INTO R568 (115 BATALLION ROAD)AND TURN RIGHT INTO KWAMHLANGA TAXI RANK DROP OFF AND LOAD

RETURN BACK SAME ROUTE TO MARABASTAD TAXI RANK.

7.1.1.5. MARABASTAD MAIN TAXI RANK (Origin), Siyabuswa (Dr J S Moroka Rural) (Destination) -GPTSH(JULDTA)1505(1001IF8201MS10058418)FROM MARASTAD TAXI RANK LOAD,TURN RIGHT INTO BOOM STREET PROCEED STRAIGHT INTO SOUTPAN STREET, TURN LEFT INTO C. R. SWART STREET,TURN RIGHT INTO STORMVOEL ROAD,TURN LEFT INTO BAVANS POORT AND PROCEED STRAIGHT INTO R573 MOLOTO ROAD,TURN RIGHT INTO KWAGGAFONTEIN TAXI RANK DROP OFF, AND BACK TO R573 MOLOTO ROAD AND TURN RIGHT INTO KGOBOKWANE TAXI RANK DROP OFF AND BACK TO R573 MOLOTO ROAD,TURN LEFT INTO SIYABUSWA TAXI RANK DROP OFF AND LOAD AND RETURN BACK SAME ROUTE UNTIL SOUTPAN STREET JOINING DR. SALVAGE STREET,TURN RIGHT INTO BLOED STRET, TURN RIGHT INTO JERUSALEM STREET IN MARABASTED TAXI RANK.

1) AOGPGP01268 8	62 2) MANDLA JEFFREY MGCINA 8110156126087	 M1383 BLOCK MM, SOSHANGUVE, TSHWANE, 0152 Bazaar Pretoria Local and Long Distance Taxi
		Association
not available	New OL	5) 1 x 15 (Seating)
6)		Gazette Number: GPGTSHW913 (16 Jul 2019)

7.1.) Proposed List of Routes

7.1.1.) Minibus taxi-type service

7.1.1.1. MARABASTAD MAIN TAXI RANK (Origin), Marble Hall (Marblehall) (Via Point 1), Marble Hall (Marblehall) (Destination) -GPTSH(BPLALDTA)0303.INP(1001IF8201N610058112)0304 FROM MARABASTAD TAXI RANK, LOAD TURN LEFT INTO BOOM STREET, TURN LEFT INTO SOUTPAN ROAD, PROCEED AND ENTER THE CIRCLE, TURN LEFT INTO BAVIANSPOORT ROAD, PROCEED INTO MOLOTO ROAD, PROCEED INTO R573 IN MHLANGA, TURN LEFT INTO 15 BATALION ROAD, TURN RIGHT INTO VALBANK ROAD, PROCEED AND TURN LEFT INTO R573, PROCEED AND TURN LEFT INTO MARBLE HALL TAXI RANK.

RETURN USING SAME ROUTE

7.1.1.2. MARABASTAD MAIN TAXI RANK (Origin), Brits Taxi Rank (Destination) -

GPTSH(BPLALDTA)0303a.INP(1001IF6000Z810058114)0303 FROM PRETORIA MARABASTAD TAXI RANK, LOAD, TURN LEFT INTO COWIE STREET, PROCEED AND PASS BOOM STREET, TURN RIGHT INTO DF MALAN, OFFRAMP INTO VAN DER HOF ROAD, PROCEED STRAIGHT PASS SWARTSPRUIT, PROCEED AND PASS BOKENHOUTKLOOF ROAD, PROCEED AND PASS R511, PROCEED STRAIGHT INTO N4, PROCEED PASS R566, TURN RIGHT INTO CROCODILE STREET, PROCEED STRAIGHT INTO BRITS TAXI RANK. DROP OFF AND LOAD.

RETURN BACK USING THE SAME ROUTE.

ON RETURN: FROM VAN DER HOF ROAD, TURN LEFT INTO BAZAAR STREET, TURN RIGHT INTO COWIE STREET, PROCEED AND ENTER PRETORIA MARABASTAD TAXI RANK.

7.1.1.3. MARABASTAD MAIN TAXI RANK (Origin), SOSHANGUVE BLOCK T AND V (Destination) -

GPTSH(BPLLDTA)0302(1001IF10021800058454)FROM PRETORIA MARABASTAD TAXI RANK, LOAD, TURN LEFT INTO COWIE STREET, PROCEED AND PASS BOOM STREET, TURN RIGHT INTO DF MALAN, PROCEED AND TURN LEFT INTO PAUL KRUGER STREET, PROCEED TO WONDERBOOM ROAD, TURN LEFT INTO R566, AT THE ROBBOT TURN RIGHT INTO ONDERSTEPOORT RD, PROCEED AND ENTER SOSHANGUVE BLOCK MM, ENTER BLOCK P, ENTER BLOCK Y, R, X, W, S, T, V AND BLOCK KK, DROP OFF ONLY, TURN AT BLOCK T, DROP OFF AND LOAD AND RETURN BACK THE SAME ROUTE TO PRETORIA MARABASTAD TAXI RANK. PICK UP ALL THE WAY UP TO PRETORIA MARABASTAD TAXI RANK

ALTERNATIVELY:

FROM DF MALAN TURN LEFT INTO MABOPANE HIGHWAY, PROCEED AND PASS BLOCK XX, PROCEED AND PASS BLOCK L, TURN RIGHT AT TOTAL GARAGE, PROCEED STRAIGHT INTO BLOCK H, G, F, BB, GG. DROP OFF, PROCEED UNTIL BLOCK JJ DROP OFF AND LOAD. RETURN BACK THE SAME ROUTE

7.1.1.4. MARABASTAD MAIN TAXI RANK (Origin), MABOPANE STATION MAIN TAXI RANK (Destination) -GPTSH(BPLLDTA)0304(1001IF1001T900058456)FROM MARABASTAD MAIN TAXI RANK, LOAD, TURN LEFT INTO MABOPANE HIGHWAY, PROCEED STRAIGHT INTO COMMISSIONER STREET, PROCEED AND TURN RIGHT INTO BUITEKANT STREET, PROCEED AND TURN LEFT INTO MABOPANE STATION, OFFLOAD AND LOAD.

RETURN BACK THE SAME ROUTE

- 7.1.1.5. MARABASTAD MAIN TAXI RANK (Origin), Brits Taxi Rank (Destination) -GPTSH(BPLALDTA)0303(1001IF6000Z810198844)FROM PRETORIA MARABASTAD TAXI RANK, LOAD, TURN LEFT INTO COWIE STREET, PROCEED AND PASS BOOM STREET, TURN RIGHT INTO DF MALAN, OFFRAMP INTO VAN DER HOF ROAD, PROCEED STRAIGHT PASS SWARTSPRUIT, PROCEED AND PASS BOKENHOUTKLOOF ROAD DROP OFF AND LOAD AND PASS R566, TURN RIGHT INTO CROCODILE STREET, PROCEED STRAIGHT INTO BRITS TAXI RANK DROP OFF AND RETURN INTO, TURN R511, TURN LEFT INTO PIENAAR STREET, PROCEED INTO HYPER TRUNK TAXI RANK DROP OFF AND LOAD. ON RETURN: FROM VAN DER HOF ROAD, TURN LEFT INTO BAZAAR STREET, TURN RIGHT INTO COWIE STREET, PROCEED AND ENTER PRETORIA MARABASTAD TAXI RANK.
- 7.1.1.6. MARABASTAD MAIN TAXI RANK (Origin), modimolle (Nylstroom) (Destination) -GPTSH(BPLALDTA)0301(1001IF520ANG10198845)FROM MARABASTAD TAXI RANK, LOAD TURN LEFT INTO BOOM STREET, TURN LEFT INTO SOUTPAN ROAD, PROCEED AND ENTER THE CIRCLE, TURN RIGHT INTO N1. PROCEED STRAIGHT AND OFF RAMP INTO MARBLE HALL ROAD R33, PROCEED STRAIGHT INTO MODIMOLLE PLAZA TAXI RANK OFFLOAD AND LOAD AND RETURN BACK THE SAME ROUTE.

ALTINATIVE:MODIMOLLE B ROUTE: FROM MARABASTAD TAXI RANK, LOAD AND TURN LEFT INTO COWIE STREET, PROCEED STRAIGHT AND TURN RIHGT INTO BLOED STREET, TURN RIGHT INTO DF MALAN, PROCEED TO WONDERBOOM ROAD AND TURN RIGHT INTO R566, PRCEED AND TURN LEFT INTO R101 AND THEN RIGHT INTO MODIMOLLE TAXI RANK OFFLOAD AND LOAD, RETURN BACK THE SAME ROUTE

- 7.1.1.7. MARABASTAD MAIN TAXI RANK (Origin), JANE FURSE MAIN TAXI RANK* (Destination) -GPTSH(BPLALDTA)0305(1001IF1001ZA10198846)FROM PRETORIA MARABASTAD TAXI RANK LOAD, TURN LEFT INTO BOOM STREET, TURN RIGHT INTO SCHUBERT STREET, PROCEED AND TURN LEFT INTO SCHOEMAN STREET, PROCEED STRAIGHT AND JOIN N4 TO BRONKORSTPRUIT, PROCEED AND JOIN R25 PROCEED STRAIGHT AND TURN RIGHT INTO R25, AT THE FOURWAYS STOP TURN LEFT TO BRONKONSPRUIT, PROCEED STRAIGHT ON R25, PASS BRONKONSPRUIT, VERENA, DENNILTON UP TO GROBLERSDAL DROP OFF, PROCEED STRAIGHT ON R25, PROCEED AND TURN LEFT AND DROP OFF AT THE FOLLOWING TOWNS: MOTETEMA, TAFELKOP, EENSGEVONDEN, ZUIKERBOSCPLAAS, LUCKAU, VRISCHGEWAAS, GEMSOBOKSPRUIT, KLIPSPRUIT, VIERFONTEIN, VLEESCHBOOM, NEBO, RIETFONTEIN, UITKYK, GLENCOWIE, OUDE STAD, MASELEROEM STAD, VERGELEGEN, PROCEED STRAIGHT AND TURN RIGHT INTO JANE FURSE TAXI RANK DROP OFF AND LOAD, RETURN BACK THE SAME ROUTE TO PRETORIA MARABASTAD TAXI RANK.
- 7.1.1.8. MARABASTAD MAIN TAXI RANK (Origin), WONDERKOP TAXI RANK (Destination) -GPTSH(BPLALDTA)0306(1001IF10024N00198849)FROM BAZAAR TAXI RANK LOADTURN LEFT INTO COWIE STREET, RIGHT INTO BLOED STREET, PROCEED AND TURN RIGHT INTO DF MALAN, PROCEED AND JOIN R511, PROCEED THROUGH HARTEBEES TO MAJAKANENG, TURN RIGHT NITO PILANES R566 THROUGH TO BAPONG, TURN LEFT INTO SEGWAILANE TO WONDERKOP TAXI RANK OFFLOAD AND LOAD, RETURN BACK THE SAME ROUTE TO BAZAAR TAXI RANK.

ALTINATIVE: FROM BAZAAR TAXI RANK LOADTURN LEFT INTO COWIE STREET, RIGHT INTO BLOED STREET, PROCEED AND TURN RIGHT INTO DF MALAN, PROCEED AND JOIN R511, PROCEED THROUGH HARTEBEES ROAD TURN LEFT INTO R104, PROCEED TO DAMDORAIN OFFLOAD AND PROCEED TO MAJAKANENG, TURN RIGHT INTO PILANES R566 THROUGH TO BAPONG, TURN LEFT INTO BOP MINE OFFLOAD AND RETURN TO WONDERKOP ROAD, PROCEED AND TURN LEFT INTO SEGWAILANE OFFLOAD AND LOAD AND PROCEED TO WONDERKOP TAXI RANK OFFLOAD AND LOAD AND RETURN BACK THE SAME ROUTE.

7.1.1.9. BELLE OMBRE MAIN TAXI RANK (Origin), Northam (Thabazimbi Rural) (Destination) -GPTSH(BPLADTA)0307(1001R91201J810278341)FROM PRETORIA BELLE-OMBRE TAXI RANK, LOAD TURN LEFT INTO COWIE STREET, PROCEED AND PASS BOOM STREET, TURN RIGHT INTO BLOED STREET, TURN RIGHT INTO DF MALAN ROAD, OFF RAMP INTO VAN DER HOF ROAD, PROCEED STRAIGHT PASS SWARTSPRUIT, PROCEED INTO BOKENHOUTKLOOF ROAD DROP OFF AND LOAD, PROCEED AND PASS R55, TURN RIGHT INTO CROCODILE STREET, PROCEED STRAIGHT INTO BRITS TAXI RANK, DROP OFF AND LOAD. RETURN TO R511 PROCEED AND PASS WOLWELKRANS ROAD, PASS BETHABIE ROAD, PROCEED TO KLIPOP OFF LOAD AND LOAD, PROCEED IN R511 TO SANDDRIFT OFF AND LOAD, PROCEED PASS KAMEEL DRIFT ROAD, KLIP PLAAT ROAD, PASS R530, PASS LEEUPORT ROAD, TURN LEFT INTO R510 PROCEED PASS PYLKOP ROAD PASS BESTERKRAAL ROAD, PASS KOEDOESKOPP ROAD TURN LEFT INTO BOTHA STREET PROCEED AND TURN LEFT INTO NORTHAM TAXI RANK, DROP OFF AND LOAD. RETURN THE SAME ROUTE TO BELLE-OMBRE TAXI RANK IN PRETORIA.

7.1.1.1 BELLE OMBRE MAIN TAXI RANK (Origin), Northam (Thabazimbi Rural) (Destination) -GPTSH(BPLALDTA)0307A(1001R91201J810278344)FROM BELLE-OMBRE TAXI RANK IN PRETORIA, PROCEED INTO N4, PROCEED TO R511 THROUGH HARTEBEESPOORT TO MAJAKANENG, TURN RIGHT INTO PILANESBERG R566 ROAD THROUGH BAPONG, DROP OFF AND LOAD, PROCEED ON R566 PASS SEGWAILANE PASS WONDERKOP, PASS MOLOKWANE VILLAGE, BARSEBE, RANKELENYANE, MODIKWEW, LESUNG AT TSITSING TURN AT TSITSING TURN RIGHT INTO R510, PROCEED PASSING FONTEIN, MOGWASE, GA-RAMOKOKA, PROCEED AND TURN RIGHT INTO NORTHAM TAXI RANK TO DROP OFF AND LOAD. RETURN THE SAME ROUTE TO BELLE-OMBRE TAXI RANK IN PRETORIA.

7.1.1.1 MARABASTAD MAIN TAXI RANK (Origin), Marblehall (Destination) -GPTSH(BPLALDTA)0303.A(1001IF1100CX10318831)FROM MARABASTAD TAXI RANK, LOAD TURN LEFT INTO BOOM STREET, TURN LEFT INTO SOUTPAN ROAD, PROCEED AND ENTER THE CIRCLE, TURN LEFT INTO BAVIANSPOORT ROAD, PROCEED INTO MOLOTO ROAD, PROCEED INTO R573 IN MHLANGA, TURN LEFT INTO 115 BATALION ROAD, TURN RIGHT INTO R573, PROCEED STRAIGHT AND TURN LEFT INTO MARBLE HALL TAXI RANK. RETURN BACK THE SAME ROUTE. ALTERNATIVE: FROM MARABASTAD TAXI RANK, LOAD TURN LEFT INTO BOOM STREET, TURN LEFT INTO SOUTPAN ROAD, PROCEED AND ENTER THE CIRCLE, TURN LEFT INTO BAVIANSPOORT ROAD, PROCEED INTO MOLOTO ROAD, PROCEED INTO R573 IN MHLANGA, PROCEED ON R573 TURN LEFT INTO MARBLE HALL TAXI RANK AND BACK THE SAME ROUTE.

1) AOGPGP0126889 2) B DLAMINI 7711105314087 1	3) 101 NORTHERN FARM, BRYANSTON, JOHANNESBURG, 2021 PRETORIA RANDBURG SOSHANGUVE TAXI ASSOCIATION
4) not available New OL6)	5) 1 x 15 (Seating) Gazette Number: GPGTSHW913 (16 Jul 2019)

7.1.) Proposed List of Routes

7.1.1.) Minibus taxi-type service

7.1.1.1. PRETORIA BELLE OMBRE MAIN TAXI RANK (Origin), RANDBURG MAIN TAXI RANK (Destination) -GPTSHPRSTA2901(1001N41001NU10052704)FROM PRETORIA BELLE OMBRE MAINTAXI RANK ,LOAD TURN LEFT INTO COWIE STREET,PROCEED STRAIGHT INTO CHURCH STREET TURN RIGHT INTO CHURCH STREET,TURN LEFT INTO QUAGGA ROAD, PROCEED STRAIGHT INTO JOIN R55, LOAD ONLY, PROCEED STRAIGHT TURN RIGHT INTO R511,DROP OF AND LOAD, PROCEED TO ERASMIA, OFFLOAD AND LOAD, PROCEED TO GEHARDSVILLE, OFFLOAD AND LOAD, PROCEED TO LAEZONIA, DROP OFF AND LOAD, PROCEED TO GEHARDSVILLE, OFFLOAD AND LOAD, PROCEED TO LAEZONIA, DROP OFF AND LOAD, PROCEED TO DIEPSLOOT MAIN TAXI RANK, OFFLOAD ONLY, RETURN AND TURN RIGHT INTO R511, PROCEED TO DIEPSLLOT EXTENTIONS 1, 2, 4, 5, 7, DROP OFF ONLY, PROCEED STRAIGHT TO FOURWAYS CROSSING, DROP OFF ONLY, PROCEED STRAIGHT INTO WILLIAM NICOL, DROP OFF ONLY, TURN RIGHT INTO HENDRIEK VERWOERD STREET, OFFLOAD ONLY, TURN RIGHT INTO BIG BEN MAIN TAXI RANK DROP OFF ONLY, PROCEED AND TURN LEFT INTO JAN SMUTS AVENUE, PROCEED AND TURN RIGHT INTO (HILL TOP TAXI RANK)RANDBURG MAIN TAXI RANK . DROP OFF AND LOAD.

RETURN:

FROM RANDBURG MAIN TAXI RANK, LOAD, TURN LEFT INTO JAN SMUTS AVENUE, TURN RIGHT INTO HENDRIEK VERWOERD STREET, PROCEED AND TURN LEFT INTO BIG BEN MAIN TAXI RANK, LOAD ONLY, PROCEED AND TURN LEFT INTO HENDRIEK VERWOERD STREET, PROCEED AND TURN LEFT INTO, WILLIAM NICOL STREET, PROCEED AND STRAIGHT AND JOIN R511, LOAD AT FOURWAYS CROSSING, TURN LEFT INTO DIEPSLOOT MAIN TAXI RANK, LOAD, PROCEED STRAIGHT INTO R511, PROCEED TO LAEZONIA, DROP OFF AND LOAD, PROCEED TO GEHARDSVILLE, DROP OFF AND LOAD, PROCEED STRAIGHT INTO M26, PROCEED TO ERASMIA, DROP OFF AND LOAD, TURN LEFT INTO R55, DROP OFF ONLY, PROCEED INTO LAUDIUM, DROP OFF ONLY, PROCEED TO ISCOR, DROP OFF ONLY, PROCEED STRAIGHT INTO, QUAGGA ROAD, TURN RIGHT INTO CHURCH STREET, DROP OFF ONLY, PROCEED AND TURN LEFT INTO POTGITER STREET, DROP OFF ONLY, TURN RIGHT INTO VERMEULEN, DROP OFF ONLY, TURN LEFT INTO DUTOIT STREET, DROP OFF,

PROCEED STRAIGHT BLOED STREET, PROCEED TO BLOED STREET MAIN TAXI RANK, OFFLOAD AND LOAD, PROCEED AND TURN RIGHT INTO POTGITER STREET, OFFLOAD, PROCEED AND ENTER INTO BELLE OMBRE MAIN TAXI RANK, OFFLOAD AND LOAD.

- 7.1.1.2. BELLE OMBRE MAIN TAXI RANK (Origin), RANDBURG MAIN TAXI RANK (Destination) -
 - GPTSHPRSTA2901A1(1001R91001RB10052706)ALTERNATIVE:A1

FROM PRETORIA BELLE OMBRE MAIN TAXI RÁNK, LOAD, TURN LEFT INTO COWIE STREET, PROCEED AND TURN RIGHT INTO CHURCH STREET, TURN LEFT INTO QUAGGA ROAD, PROCEED STRAIGHT INTO R55, LOAD AT ISCOR, PROCEED TO LAUDIUM, LOAD, PROCEED AND TURN RIGHT INTO SUNDERLAND RIDGE ELIMAN STREET INFORMAL TAXI RANK, DROP AND LOAD, PROCEED WITH R55, TURN RIGHT INTO MIMOSA ROAD, PROCEED INTO MOOI PLAS INFORMAL SETTLEMENT, DROP OFF AND LOAD, MAKE A U-TURN ON MIMOSSA ROAD, PROCEED AND TURN RIGHT INTO R55, PROCEED TO HEUWELOORD, DROP OFF AND LOAD, PROCEED INTO BLUEHILLS INFORMAL TAXI RANK, DROP ONLY, PROCEED AND TURN RIGHT INTO MINOSSA PFONLY, PROCEED LEEUKOP CORRECTIONAL SERVICES, DROP ONLY, PROCEED STRAIGHT INTO MONSTREET, DROP OFF ONLY, PROCEED LEEUKOP CORRECTIONAL SERVICES, DROP ONLY, PROCEED STRAIGHT INTO HENDRIEK VERWOERD DRIVE, TURN RIGHT BIG BEN MAIN TAXI RANK, DROP OFF, PROCEED STRAIGHT INTO HENDRIEK VERWOERD DRIVE, TURN LEFT INTO JOIN JAN SMUTS AVENUE, PROCEED AND TURN RIGHT INTO RANDBURG MALL MAIN TAXI RANK, DROP OFF AND LOAD,

RETURN ROUTE:

FROM RANDBURG MAIN TAXI RANK , LOAD, TURN LEFT INTO JAN SMUTS AVENUE, TURN RIGHT INTO HENDRIEK VERWOERD STREET, PROCEED AND TURN LEFT INTO BIG BEN MAIN TAXI RANK, LOAD ONLY, PROCEED AND TURN LEFT INTO HENDRIEK VERWOERD STREET, PROCEED AND TURN LEFT INTO, WILLIAM NICOL STREET, PROCEED AND STRAIGHT AND JOIN R511, LOAD AT FOURWAYS CROSSING, TURN LEFT INTO DIEPSLOOT MAIN TAXI RANK, LOAD, PROCEED STRAIGHT INTO R511, PROCEED TO LAEZONIA, DROP OFF AND LOAD, PROCEED TO GEHARDSVILLE, DROP OFF AND LOAD, PROCEED STRAIGHT INTO M26, PROCEED TO ERASMIA, DROP OFF AND LOAD, TURN LEFT INTO R55, DROP OFF ONLY, PROCEED INTO LAUDIUM, DROP OFF ONLY, PROCEED TO ISCOR, DROP OFF ONLY, PROCEED STRAIGHT INTO, QUAGGA ROAD, TURN RIGHT INTO CHURCH STREET, DROP OFF ONLY, PROCEED AND TURN LEFT INTO POTGITER STREET, DROP OFF ONLY, TURN RIGHT INTO VERMEULEN, DROP OFF ONLY, TURN LEFT INTO DUTOIT STREET, DROP OFF, PROCEED STRAIGHT BLOED STREET, PROCEED TO BLOED STREET MAIN TAXI RANK, OFFLOAD AND LOAD, PROCEED AND TURN RIGHT INTO POTGITER STREET, OFFLOAD, PROCEED AND ENTER INTO BELLE OMBRE MAIN TAXI RANK, OFFLOAD AND LOAD.

7.1.1.3. BELLE OMBRE STATION MAIN TAXI RANK (Origin), MIDRAND BLUEHILLS TEMPORARY ALLOCATED TAXI RANK (Destination) - GPTSHPRSTA2902(1001RA1001RC10052707)FROM PRETORIA BELLE OMBRE MAIN TAXI RANK, LOAD, TURN LEFT INTO COWIE STREET, PROCEED AND TURN RIGHT INTO CHURCH STREET, TURN LEFT INTO QUAGGA ROAD, PROCEED STRAIGHT INTO R55, PROCEED TO ISCOR, LOAD, PROCEED TO LAUDIUM, LOAD, PROCEED AND TURN LEFT INTO WIERDER ROAD, LOAD AND OFFLOAD, PROCEED INTO ELDO GLEN, DROP OFF AND LOAD, TURN RIGHT INTO WILLEM BOTHA STREET, DROP OFF AND LOAD, MAKE A U-TURN ON WILLEM BOTHA, PROCEED AND TURN LEFT INTO R55, OFFLOAD AND LOAD, PROCEED AND TURN RIGHT INTO SUNDERLAND RIDGE ELIMAN STREET INFORMAL TAXI RANK, DROP OFF AND LOAD, MAKE A U-TURN ON ELIMAN STREET, PROCEED AND TURN RIGHT INTO R55, PROCEED AND TURN RIGHT INTO MIMOSA STREET, PROCEED TO MOOI PLASS INFORMAL SETTLEMENT, DROP OFF AND LOAD, MAKE A U-TURN ON MIMOSA STREET, PROCEED AND TURN RIGHT INTO JOHAN STREET, DROP OFF AND LOAD, TURN LEFT INTO LOCHER ROAD, DROP OFF AND LOAD, TURN RIGHT INTO R55, DROP OFF AND LOAD, PROCEED TURN RIGHT INTO OLIVENHOUTBOSCH ROAD, PROCEED INTO OLIVENHOUTBOSCH EXTENSION 1 UP TO 26, DROP OFF AND LOAD, MAKE A U-TURN ON OLVENHOUTBOSCH ROAD, TURN RIGHT INTO R55, DROP OFF AND LOAD, PROCEED AND TURN RIGHT INTO BLUE HILLS INFORMAL TAXI RANK, LOAD AN OFFLOAD, PROCEED AND TURN LEFT INTO R55, PROCEED AND TURN LEFT INTO OLIVENHOUTBOSCH TEMPORARY ALLOCATED RANK, LOAD AND OFFLOAD, TURN RIGHT INTO R55, PROCEED AND TURN RIGHT INTO R114, OFFLOAD AND LOAD, TURN RIGHT INTO ALETA AVENUE, DROP OFF, TURN LEFT INTO LOUISE ROAD, DROP OFF AND LOAD, TURN RIGHT INTO ROOIHUISKRAAL ROAD, TURN LEFT INTO HENDRIEK VERWOERD ROAD, OFFLOAD AND LOAD, TURN LEFT INTO ESCOURT AVENUE, OFFLOAD AND LOAD, TURN RIGHT INTO R101 (OLD JOHANNESBURG ROAD) TURN LEFT INTO GATEWAY INFORMAL TAXI RANK, PROCEED WITH R101 AND TURN RIGHT INTO M31, TURN LEFT INTO ROOIHUISKRAAL ROAD, PROCEED AND ENTER THE REEDS PICK N PAY, OFFLOAD AND LOAD, TURN RIGHT INTO ROOIHUISKRAAL ROAD, TURN RIGHT INTO SAMRAND ROAD, PROCEED AND ENTER OLIVENHOUTBOSCH MAIN TAXI RANK. DROP OFF AND LOAD.

PROCEED BACK TO PRETORIA BELLE OMBRE MAIN TAXI RANK USING SAME ROUTE

7.1.1.4. BELLE OMBRE MAIN TAXI RANK (Origin), MIDRAND BLUEHILLS TEMPORARY ALLOCATED TAXI RANK (Destination) - GPTSHPRSTA2902A1(1001R91001RC10052708)ALTERNATIVE ROUTE: FROM BELLE OMBRE MAIN TAXI RANK, LOAD, TURN LEFT INTO COWIE STREET, TURN LEFT INTO BOOM STREET, TURN RIGHT INTO SCHUBART STREET, PROCEED STRAIGHT INTO R28, PROCEED AND TURN LEFT INTO N14, TURN LEFT INTO R55, PROCEED AND TURN LEFT INTO OLIVENHOUTBOSCH INFORMAL TAXI RANK, OFFLOAD AND LOAD, PROCEED BACK TO PRETORIA BELLE OMBRE MAIN TAXI RANK USING SAME ROUTE

RETURN ROUTE: (....TOUT)

FROM OLIVENHOUTBOSCH INFORMAL TAXI RANK, TURN RIGHT INTO R55, TURN LEFT INTO N14, PROCEED AND TURN LEFT INTO N1 SOUTH, OFFRAMP AND TURN LEFT INTO OLD JOHANNESBURG ROAD, TURN LEFT INTO MIDSTREAM ROAD, PROCEED AND MAKE A U-TURN ON MIDSTREAM ROAD, OFFLOAD AND LOAD AT MIDTREAM INFORMAL TAXI RANK, PROCEED AND TURN RIGHT INTO OLD JOHANNESBURG ROAD, TURN RIGHT INTO N1 NORTH, PROCEED AND TURN LEFT INTO N14 WEST, PROCEED AND TURN LEFT INTO R55, TURN RIGHT INTO OLIVENHOUTBOSCH ROAD, LOAD AND OFFLOAD, PROCEED TO OLIVENHOUTBOSCH EXTENSION 1 – 26, MAKE A U-TURN ON OLIVENHOUTBOSCH ROAD, PROCEED AND ENTER OLIVEHOUTBOSCH INFORMAL TAXI RANK, OFFLOAD.

PROCEED AND RETURN BACK TO PRETORIA USING SAME ROUTE:

7.1.1.5. SOSHANGUVE RIETGAT MAIN TAXI RANK (Origin), RANDBURG MAIN TAXI RANK (Destination) -

GPTSHPRSTA2903(10010K1001RB10052709)FROM SOSHANGUVE RIETGAT MAIN TAXI RANK, LOAD, TURN RIGHT INTO BUITEKANT STREET, TURN LEFT INTO COMMISIONER STREET, PROCEED INTO MABOPANE HIGH WAY (R80), TURN LEFT INTO DASPOORT TUNNEL ROAD, TURN LEFT INTO TRANSORANGE ROAD, TURN RIGHT INTO QUAGGA ROAD, PROCEED STRAIGHT INTO JOIN R55, LOAD ONLY, PROCEED STRAIGHT TURN RIGHT INTO RS11,DROP OF AND LOAD, PROCEED TO ERASMIA, OFFLOAD AND LOAD, PROCEED TO GEHARDSVILLE, OFFLOAD AND LOAD, PROCEED TO LAEZONIA, DROP OFF AND LOAD, PROCEED AND TURN INTO DIEPSLOOT MAIN TAXI RANK, OFFLOAD ONLY, RETURN AND TURN RIGHT INTO R511, PROCEED TO DIEPSLLOT EXTENTIONS 1, 2, 4, 5, 7, DROP OFF ONLY, PROCEED STRAIGHT TO FOURWAYS CROSSING, DROP OFF ONLY, PROCEED STRAIGHT INTO WILLIAM NICOL, DROP OFF ONLY, TURN RIGHT INTO HENDRIEK VERWOERD STREET, OFFLOAD ONLY, TURN RIGHT INTO BIG BEN MAIN TAXI RANK DROP OFF ONLY, PROCEED AND TURN LEFT INTO JAN SMUTS AVENUE, PROCEED AND TURN RIGHT INTO (HILL TOP TAXI RANK)RANDBURG MAIN TAXI RANK . DROP OFF AND LOAD.

RETURN:

FROM RANDBURG MAIN TAXI RANK, LOAD, TURN LEFT INTO JAN SMUTS AVENUE, TURN RIGHT INTO HENDRIEK VERWOERD STREET, PROCEED AND TURN LEFT INTO BIG BEN MAIN TAXI RANK, LOAD ONLY, PROCEED AND TURN LEFT INTO HENDRIEK VERWOERD STREET, PROCEED AND TURN LEFT INTO, WILLIAM NICOL STREET, PROCEED AND STRAIGHT AND JOIN R511, LOAD AT FOURWAYS CROSSING, TURN LEFT INTO DIEPSLOOT MAIN TAXI RANK, LOAD, PROCEED STRAIGHT INTO R511, PROCEED TO LAEZONIA, DROP OFF AND LOAD, PROCEED TO GEHARDSVILLE, DROP OFF AND LOAD, PROCEED STRAIGHT INTO M26, PROCEED TO ERASMIA, DROP OFF AND LOAD, TURN LEFT INTO R55, DROP OFF ONLY, PROCEED INTO LAUDIUM, DROP OFF ONLY, PROCEED TO ISCOR, DROP OFF ONLY, PROCEED STRAIGHT INTO QUAGGA ROAD, TURN LEFT INTO TRANSORANGE ROAD, PROCEED STRAIGHT INTO DASPOORT TUNNEL ROAD, TURN RIGHT INTO R80 (MABOPANE HIGHWAY), PROCEED STRAIGHT INTO COMMISSIONER STREET, OFFLOAD, TURN RIGHT INTO BUITEKANT STREET, OFFLOAD, TURN LEFT INTO RIETGAT TAXI RANK, OFFLOAD AND LOAD,

7.1.1.6. BELLE OMBRE MAIN TAXI RANK (Origin), KOEDOE KAFFE INFORMAL TAXI RANK (Destination) -GPTSHPRSTA2904(1001R91001RD10052710)FROM BELLE OMBRE MARABASTAD MAIN TAXI RANK, LOAD TURN LEFT INTO COWIE STREET,PROCEED STRAIGHT INTO CHURCH STREET TURN RIGHTN INTO CHURCH STREET,TURN LEFT INTO QUAGGA ROAD, PROCEED STRAIGHT INTO JOIN R55, LOAD ONLY, PROCEED STRAIGHT TURN RIGHT INTO R511,DROP OF AND LOAD, PROCEED TO ERASMIA, OFFLOAD AND LOAD, PROCEED TO GEHARDSVILLE, OFFLOAD AND LOAD, PROCEED TO LAEZONIA, DROP OFF AND LOAD, TURN RIGHT INTO R114, PROCEED AND OFFLOAD ONLY, PROCEED AND TURN LEFT INTO BEYERS NAUDE ROAD, PROCEED AND TURN LEFT INTO KOEDOE KAFFE (HONEYDEW)INFORMAL TAXI RANK, OFFLOAD AND LOAD,

RETURN BACK USING SAME ROUTE:

- 7.1.1.7. BELLE OMBRE MAIN TAXI RANK (Origin), DIEPSLOOT MAIN TAXI RANK (Destination) -GPTSHPRSTA2905(1001RE1001RF00052711)FROM BELLE OMBRE MAIN TAXI RANK, LOAD, TURN LEFT INTO COWIE STREET, TURN LEFT INTO BOOM STREET, TURN RIGHT INTO SCHUBART STREET, PROCEED STRAIGHT INTO R28, PROCEED AND TURN LEFT INTO N14, TURN LEFT INTO R55, PROCEED AND TURN RIGHT INTO MIDRAND BLUE HILLS TAXI RANK, OFFLOAD AND LOAD, PROCEED AND TURN LEFT INTO OLD PRETORIA ROAD, PROCEED AND STRAIGHT INTO NEW ROAD, PROCEED AND PASS THORNTON SHOPPING CENTER, TURN LEFT INTO ARTHUR AVENUE, TURN RIGHT INTO R562, TURN LEFT INTO R55, TURN RIGHT INTO DIEPSLOOT EXTENTIONS, OFFLOAD, PROCEED TO DIEPSLOOT MAIN TAXI RANK, OFFLOAD AND LOAD.
- 7.1.1.8. BELLE OMBRE MAIN TAXI RANK (Origin), DIEPSLOOT MAIN TAXI RANK (Destination) -GPTSH(PRSTA)2905.A1(1001R91001RE10121814)FROM BELLE OMBRE MAIN TAXI RANK, LOAD, TURN LEFT INTO COWIE STREET, TURN LEFT INTO BOOM STREET, TURN RIGHT INTO SCHUBART STREET, PROCEED STRAIGHT INTO R28, PROCEED AND TURN LEFT INTO N14, TURN RIGHT INTO R55, TURN RIGHT INTO R114,

DROP OFF AND LOAD, TURN RIGHT INTO GARDENER ROSS WEST STREET, PROCEED INTO WIERDAPARK MAIN TAXI RANK, DROP OFF AND LOAD, PROCEED AND TURN LEFT INTO R114, PROCCED TO KNOPPIESLAAGTE SECTION, DROP OFF AND LOAD, TURN LEFT NTO R511, TURN RIGHT INTO DIEPLOOT SECTIONS, DROP OFF, PROCEED AND ENTER DIEPSLOOT MAIN TAXI RANK. DROP OFF AND LOAD

PROCEED BACK TO PRETORIA BELLE OMBRE MAIN TAXI RANK USING SAME ROUTE

- 7.1.1.9. BELLE OMBRE STATION MAIN TAXI RANK (Origin), MIDRAND BLUEHILLS TEMPORARY ALLOCATED TAXI RANK (Destination) - GPTSH(PRSTA)2902A1(1001RA1001RC10164580)FROM PRETORIA BELLE OMBRE MAIN TAXI RANK,LOAD, TURN LEFT INTO COWIE STREET, PROCEED AND TURN RIGHT INTO CHURCH STREET, TURN LEFT INTO QUAGGA ROAD, PROCEED STRAIGHT INTO R55 TO ISCOR, LOAD, PROCEED TO LAUDIUM, LOAD, PROCEED AND TURN LEFT INTO WIERDE ROAD, LOAD AND OFFLOAD, PROCEED INTO ELDO GLEN, DROP OFF AND LOAD, TURN RIGHT INTO WILLEM BOTHA STREET DROP OFF AND LOAD, MAKE A U-TURN ON WILLEM BOTHA, PROCEED AND TURN LEFT INTO R55, OFFLOAD AND LOAD, PROCEED AND TURNN RIGHT INTO SUNDERLAND RIDGE ELIMAN STREET INFORMAL TAXI RANK, DROP OFF AND LOAD, MAKE A U-TURN ON ELIMAN STREET, PROCEED AND TURN RIGHT INTO R55, PROCEED AND TURN RIGHT INTO MIMOSA STREET, PROCEED TO MOOI PLAAS INFORMAL SETTLEMENT, DROP OFF AND LOAD, MAKE A U-TURN ON MIMOSA STREET, PROCEED AND TURN RIGHT INTO JOHAN STREET, DROP OFF AND LOAD , TURN LEFT INTO LOCHER ROAD, DROP OFF AND LOAD, TURN RIGHT INTO R55, DROP OFF AND LOAD, PROCEED TURN RIGHT INTO OLIEVENHOUTBOSCH ROAD, PROCEED INTO OLIEVENHOUTBOSCH EXTENSION 1 UP TO 26, DROP OFF AND LOAD, MAKE A U-TURN ON OLIEVENHOUTBOSCH ROAD, TURN RIGHT INTO R55, DROP OFF AND LOAD, PROCEED AND TURN RIGHT INTO BLUEHILLS INFORMAL TAXI RANK, LOAD AND OFFLOAD, PROCEED AND TURN LEFT INTO R55, PROCEED AND TURN LEFT INTO OLIEVENHOUTBOSCH TEMPORARY ALLOCATED TAXI RANK, LOAD AND OFFLOAD, TURN RIGHT INTO R55, PROCEED AND TURN RIGHT INTO R114, OFFLOAD AND LOAD, TURN RIHGT INTO ALETA AVENUE, DROP OFF AND LOAD, TURN LEFT INTO LOUISE ROAD, DROP OFF AND LOAD, TURN RIGHT INTO ROOIHUISKRAAL ROAD, TURN LEFT INTO HENDRIEK VERWOERD ROAD, OFFLOAD AND LOAD TURN LEFT INTO ESCOURT AVENUE, OFFLOAD AND LOAD, TURN RIGHT INTO R101 (OLD JOHANNESBURG ROAD) TURN LEFT INTO LENCHEN AVENUE NORTH, WILLEN BOTHA, JOHN FOSTER DRIVE INTO CENTURION CENTRAL BUSINESS DISTRICT (CBD) TAXI RANK, OFF LOAD AND LOAD, PROCEED BACK TO R101 AND INTO GATEWAY INFORMAL TAXI RANK INTO M31 TURN LEFT INTO ROOIHUISKRAAL ROAD, PROCEED AND ENTER THE REEDS PICK N PAY, OFFLOAD AND LOAD, TURN RIGHT INTO ROOIHUISKRAAL ROAD, TURN RIGHT INTO SAMRAND ROAD, PROCEED AND ENTER OLIEVENHOUTBOSCH MAIN TAXI RANK, DROP OFF AND LOAD. PROCEED BACK TO PRETORIA BELLE OMBRE MAIN TAXI RANK USING THE SAME ROUTE
- 7.1.1.1 PRETORIA DAIRY MALL MAIN TAXI RANK (Origin), BARAGWANATH HOSPITAL MAIN TAXI RANK (Destination) -GPTSHPRSTA2907A1(1001YH1001S310174257)FROM PRETORIA PROCEED STRAIGHT AND JOIN N1 TOWARDS JOHANNESBURG, PROCEED AND JOIN M1, PROCEED AND OFFRAMP INTO OLD POTCHEFSTROOM ROAD TO BARAGWANATH HOSPITAL TAXI RANK AND RETURN VIA UNISA, RETURN BACK THE SAME ROUTE. MARABASTAD TAXI RANK STRAIGHT AND JOIN N1 TOWARDS JOHANNESBURG, PROCEED AND JOIN M1, PROCEED AND OFFRAMP INTO OLD POTCHEFSTROOM ROAD TO BARAGWANATH HOSPITAL TAXI RANK AND RETURN VIA UNISA, RETURN BACK THE SAME ROUTE FROM BARAGWANATH TAXI RANK TO SOSHANGUVE VIA UNISA, SUNNYSIDE OR CENTRAL PRISON IN POTGIETER STREET TO VIA BROWN STREET, MARABASTAD TO SOSHANGUVE STATION,
- 7.1.1.1 BELLE OMBRE MAIN TAXI RANK (Origin), OLIVAENHOUTBOSCH TEMPORARY ALLOCATED TAXI RANK (Destination) - GPTSHPRSTA2902A2(1001R910024C10175824)FROM PRETORIA BELLE OMBRE MAIN TAXI RANK, LOAD, TURN LEFT INTO COWIE STREET, PROCEED AND TURN RIGHT INTO CHURCH STREET, TURN LEFT INTO QUAGGA ROAD, PROCEED STRAIGHT INTO R55, PROCEED TO ISCOR, LOAD, PROCEED TO LAUDIUM, LOAD, PROCEED AND TURN LEFT INTO WIERDER ROAD, LOAD AND OFFLOAD, PROCEED INTO ELDO GLEN DROP OFF AND LOAD, TURN RIGHT INTO WILLEM BOTHA STREET, DROP OFF AND LOAD, MAKE A U-TURN ON WILLEM BOTHA, PROCEED AND TURN LEFT INTO R55, OFFLOAD AND LOAD, PROCEED AND TURN RIGHT INTO SUNDERLAND RIDGE ELIMAN STREET INFORMAL TAXI RANK, DROP OFF AND LOAD, MAKE A U-TURN ON ELIMAN STREET. PROCEED AND TURN RIGHT INTO R55. PROCEED AND TURN RIGHT INTO MIMOSA STREET. PROCEED TO MOOI PLASS INFORMAL SETTLEMENT, DROP OFF AND LOAD, MAKE A U-TURN ON MIMOSA STREET, PROCEED AND TURN RIGHT INTO JOHAN STREET, DROP OFF AND LOAD, TURN LEFT INTO LOCHER ROAD, DROP OFF AND LOAD, TURN RIGHT INTO R55, DROP OFF AND LOAD, PROCEED TURN RIGHT INTO OLIVENHOUTBOSCH ROAD, PROCEED INTO OLIVENHOUTBOSCH EXTENSION 1 UP TO 26, DROP OFF AND LOAD, MAKE A U-TURN ON OLVENHOUTBOSCH ROAD, TURN RIGHT INTO R55, DROP OFF AND LOAD, PROCEED AND TURN RIGHT INTO BLUE HILLS INFORMAL TAXI RANK, LOAD AN OFFLOAD, PROCEED AND TURN LEFT INTO R55, PROCEED AND TURN LEFT INTO OLIVENHOUTBOSCH TEMPORARY ALLOCATED RANK. LOAD AND OFFLOAD, TURN RIGHT INTO R55, PROCEED AND TURN RIGHT INTO R114, CRHIMTE WEG OFFLOAD AND LOAD, TURN RIGHT INTO ALETA AVENUE, WIERDA PARK TAXI RANK DROP OFF AND LOAD, TURN LEFT INTO LOUISE ROAD, DROP OFF AND LOAD, TURN RIGHT INTO ROOIHUISKRAAL ROAD, TURN LEFT INTO HENDRIEK VERWOERD ROAD, OFFLOAD AND LOAD, TURN LEFT INTO ESCOURT AVENUE, OFFLOAD AND LOAD, TURN RIGHT INTO R101 (OLD JOHANNESBURG ROAD) TURN LEFT INTO GATEWAY INFORMAL TAXI RANK, PROCEED WITH R101 AND TURN RIGHT INTO M31, TURN LEFT INTO ROOIHUISKRAAL ROAD, PROCEED AND ENTER THE REEDS PICK N PAY, OFFLOAD AND LOAD, TURN RIGHT INTO ROOIHUISKRAAL ROAD, TURN

RIGHT INTO SAMRAND ROAD. PROCEED AND ENTER OLIVENHOUTBOSCH MAIN TAXI RANK. DROP OFF AND LOAD.

PROCEED BACK TO PRETORIA BELLE OMBRE MAIN TAXI RANK USING SAME ROUTE

1) AOGPGP0126907 2) KE KHALO 6004025272085	3) 130X 1134, MAJARRENS, HAMMANSKRAAL, 0400
5	HAMMANSKRAAL TAXI ORGANISATION
4) not available New OL	5) 1 x 15 (Seating)
6)	Gazette Number: GPGTSHW913 (16 Jul 2019)

- 7.1.) Proposed List of Routes
- 7.1.1.) Minibus taxi-type service
- 7.1.1.1. HAMMANSKRAAL/(TEMBA CITY) MAIN TAXI RANK (Origin), PRETORIA BLOED STREET RETAIL PARK MAIN TAXI RANK (Destination) - GPTSHHATO1401A2(1000NU1001K100051772)ALTERNATIVE ROUTE: A2 FROM TEMBA CITY\HAMMANSKRAAL MAIN TAXI RANK, LOAD, TURN RIGHT INTO MABOPANE ROAD, PROCEED AND TURN LEFT INTO JUBILEE ROAD, PROCEED INTO KANANA, LOAD ONLY, PROCEED TO MOTSUMI BUSH CAMP, LOAD, TURN RIGHT INTO R101 SOUTH, PROCEED TO PETRONELLA, OFFLOAD AND LOAD, PROCEED TO VASFONTEIN, OFFLOAD AND LOAD, PROCEED TO PYRAMID, OFFLOAD AND LOAD, PROCEED TO BON ACCORD, LOAD AND OFFLOAD, PROCEED INTO LAVENDER ROAD, LOAD AND OFFLOAD, TURN LEFT INTO PAUL KRUGER OR MANSFIELD AVENUE, PROCEED AND TURN LEFT BOOM STREET, TURN RIGHT PRINSLOO STREET, OFFLOAD ONLY, TURN LEFT INTO SCHOEMAN STREET, OFFLOAD ONLY, PROCEED AND TURN LEFT INTO BEATRIX STREET, OFFLOAD ONLY, PROCEED INTO PROES STREET, OFFLOAD, TURN RIGHT DU TOIT STREET, PROCEED INTO BLOED STREET, TURN RIGHT INTO VAN DER WALT STREET, PROCEED AND TURN LEFT INTO BLOED STREET RETAIL PARK MAIN TAXI RANK.OFFLOAD AND LOAD.

RETURN ROUTE:

FROM BLOED STREET RETAI PARK MAIN TAXI RANK, LOAD, TURN RIGHT INTO BLOED STREET, TURN RIGHT INTO PAUL KRUGER STREET/MANSFIELD, PROCEED AND TURN RIGHT INTO ONDERSTEPOORT ROAD, PROCEED AND TURNLEFT INTO R101, OFFLOADING AND LOADING, PROCEED TO BON ACCORD, OFFLOAD AND LOAD, PROCEED TO PYRAMID, OFFLOAD AND LOAD, PROCEED TO VASFONTEIN, OFFLOAD AND LOAD, PROCEED TO PETRONELLA, OFFLOAD AND LOAD, PROCEED AND TURN LEFT INTO MOTSUMI BUSH CAMP ROAD, PROCEED AND TURN RIGHT INOT KANANA ROAD, OFFLOAD ONLY, PROCEED TO JUBILEE ROAD, OFFLOAD, TURN RIGHT INTO MABOPANE ROAD, PROCEED AND TURN LEFT INTO HAMMANSKRAAL/TEMBA CITY MAIN TAXI RANK. OFFLOAD AND LOAD.

7.1.1.2. HAMMANSKRAAL/(TEMBA CITY) MAIN TAXI RANK (Origin), PRETORIA BLOED STREET RETAIL PARK MAIN TAXI RANK (Destination) - GPTSHHATO1401A1(1000NU1001K100051773)ALTERNATIVE: A1 FROM HAMMANSKRAAL/TEMBA CITY MAIN TAXI RANK, LOAD, TURN RIGHT INTO MABOPANE ROAD, PROCEED AND TURN LEFT INTO JUBILEE ROAD, LOAD ONLY, TURN LEFT INTO KUDUBE ROAD, PROCEED AND PASS HAMMANSKRAAL POLICE STATION, TURN RIGHT INTO R101, DO NOT LOAD UP TO DOUGLAS RENS STREET, PROCEED TO PETRONELLA, OFFLOAD AND LOAD, PROCEED TO VASFONTEIN, OFFLOAD AND LOAD, PROCEED TO PYRAMID, OFFLOAD AND LOAD, PROCEED TO BON ACCORD, OFFLOAD AND LOAD, PROCEED AND TURN LEFT INTO VOORTREKKER ROAD. PROCEED AND INTO HENDRIK VERWOERD ROAD. TURN RIGHT INTO SOUTPAN ROAD, OFFLOAD ONLY, PROCEED INTO BLOED STREET, PROCEED AND TURN RIGHT INTO VAN DER WALT STREET, PROCEED AND TURN LEFT INTO PRETORIA BLOED STREET RETAIL PARK MAIN TAXI RANK, OFFLOAD AND LOAD.

RETURN ROUTE:

FROM PRETORIA BLOED STREET RETAIL PARK MAIN TAXI RANK, LOAD, TURN RIGHT INTO BOOM STREET, PROCEED AND TURN LEFT INTO DOCTOR SAVAGE ROAD, PROCEED INTO SOUTPAN ROAD, TURN LEFT INTO VOORTREKKER ROAD, PROCEED LOADING, PROCEED AND JOIN LAVENDER ROAD, PROCEED INTO R101, OFFLOADING AND LOADING, PROCEED TO BON ACCORD, OFFLOAD AND LOAD, PROCEED TO PYRAMID, OFFLOAD AND LOAD, PROCEED TO VASFONTEIN, OFFLOAD AND LOAD, PROCEED TO PETRONELLA, OFFLOAD AND LOAD, PROCEED AND TURN LEFT INTO DOUGLASRENS ROAD, PROCEED AND TURN LEFT INTO KOPANONG TAXI RANK, OFFLOAD ONLY, PROCEED INTO HERMAN STREET, TURN LEFT INTO R101, PROCEED AND TURN LEFT INTO KUDUBE ROAD, OFFLOAD ONLY, PROCEED AND TURN RIGHT INTO JUBILLE ROAD, OFFLOAD ONLY, TURN RIGHT INTO MABOPANE ROAD, PROCEED AND TURN LEFT INTO TEMBA CITY\ HAMMANSKRAAL MAIN TAXI RANK. DROP OFF AND LOAD.

7.1.1.3. HAMMANSKRAAL MAIN TAXI RANK (Origin), KEKANA GARDENS TEMPORARY ALLOCATED TAXI RANK (Destination) - GPTSHHATO1405(1000NU1204R300051774)FROM HAMMANSKRAAL MAIN TAXI RANK, LOAD, TURN RIGHT INTO HERMAN STREET, PROCEED AND PASS MANDELA SETTLEMENT, PROCEED AND TURN LEFT INTO RUS DE VENTER ROAD, TURN LEFT INTO KEKANA GARDENS FARM JR90, PORCEED TO

DEWITSKRAAL, LOAD AND OFFLOAD.

RETURN USING SAME ROUTE.

7.1.1.4. HAMMANSKRAAL MAIN TAXI RANK (Origin), GERMISTON STATION MAIN TAXI RANK (Destination) -GPTSHHATO1406(1000NU1001MM10051775)FROM HAMMANSKRAAL MAIN TAXI RANK, LOAD, TURN RIGHT INTO HERMAN STREET, PROCEED AND TURN RIGHT INTO N1 SOUTH, PROCEED AND TURN LEFT INTO R21, PROCEED TO KALFONTEIN OLD ROAD, PROCEED TO KAALFONTEIN STATION, OFFLOAD ONLY, PROCEED TO KEMPTON PARK, OFFLOAD ONLY, PROCEED INTO R24, PROCEED TO GERMISTON STATION, DROP OFF AND LOAD.

RETURN USING SAME ROUTE LOAD ON RETURN ON ALL OFFLOADING POINTS ON FORWARD JOURNEY.

7.1.1.5. HAMMANSKRAAL/(TEMBA CITY) MAIN TAXI RANK (Origin), MENLYN SHOPPING CENTRE MAIN TAXI RANK (Destination) - GPTSHHATO1403(1000NU1000M800051776)FROM HAMMANSKRAAL/ TEMBA CITY MAIN TAXI RANK, LOAD, TURN RIGHT INTO MABOPANE ROAD, PROCEED AND TURN LEFT INTO JUBILEE ROAD, LOAD ONLY, TURN LEFT INTO KUDUBE ROAD, PROCEED AND PASS HAMMANSKRAAL POLICE STATION, TURN RIGHT INTO R101, DO NOT LOAD UP TO DOUGLAS STREET, PROCEED TO PETRONELLA, OFFLOAD AND LOAD, PROCEED TO VASFONTEIN, OFFLOAD AND LOAD, TURN LEFT INTO WALLMANSTHALL ROAD, LOAD AND OFFLOAD, TURN RIGHT INTO N1 SOUTH, PROCEED AND OFFRAMP INTO WALLMANSTHALL PETROPORT, OFFLOAD AND LOAD, PROCEED BACK INTO N1 SOUTH, PROCEED AND TURN LEFT INTO ATTURBURY ROAD, PROCEED AND ENTER MENLYN SHOPPING MALL MAIN TAXI RANK, OFFLOAD LOAD.

RETURN ROUTE:

FROM MENLYN SHOPPING CENTER MAIN TAXI RANK, LOAD, TURN LEFT INTO ATTERBURY, TURN LEFT INTO N1 NORTH, PROCEED AND OFFRAMP LEFT INTO ZAMBEZI ROAD, LOAD AND OFFLOAD, TURN RIGHT INTO R101, OFFLOADING AND LOADING, PROCEED TO BON ACCORD, OFFLOAD AND LOAD, PROCEED TO PYRAMID, OFFLOAD AND LOAD, PROCEED TO VASFONTEIN, OFFLOAD AND LOAD, PROCEED TO PETRONELLA, OFFLOAD AND LOAD, PROCEED AND TURN LEFT INTO DOUGLASRENS ROAD, PROCEED AND TURN LEFT INTO KOPANONG TAXI RANK, OFFLOAD ONLY, PROCEED INTO HERMAN STREET, TURN LEFT INTO R101, PROCEED AND TURN LEFT INTO MABOPANE ROAD, PROCEED AND TURN RIGHT INTO JUBILLE ROAD, OFFLOAD ONLY, TURN RIGHT INTO MABOPANE ROAD, PROCEED AND TURN LEFT INTO HAMMANSKRAAL/TEMBA CITY MAIN TAXI RANK. DROP OFF AND LOAD.

7.1.1.6. HAMMANSKRAAL/(TEMBA CITY) MAIN TAXI RANK (Origin), PRETORIA BLOED STREET RETAIL PARK MAIN TAXI RANK (Destination) - GPTSHHATO1401(1000NU1001K100051777)FROM HAMMANSKRAAL/TEMBA CITY MAIN TAXI RANK, LOAD, TURN LEFT INTO DOUGLASRENS ROAD, PROCEED AND TURN RIGHT INTO R101, PROCEED TO PETRONELLA, OFFLOAD AND LOAD, PROCEED TO VASFONTEIN, OFFLOAD AND LOAD, PROCEED TO PYRAMID, OFFLOAD AND LOAD, PROCEED TO BON ACCORD, LOAD AND OFFLOAD, PROCEED INTO LAVENDER ROAD, LOAD AND OFFLOAD, TURN LEFT INTO PAUL KRUGER OR MANSFIELD AVENUE, PROCEED AND TURN LEFT BOOM STREET, TURN RIGHT ANDRIES STREET, OFFLOAD ONLY, TURN RIGHT SCHEIDING STREET, OFFLOAD ONLY PROCEED TO BOSMAN STATION, OFFLOAD ONLY, PROCEED INTO BOSMAN STREET, TURN RIGHT BOOM STREET, PROCEED AND TURN RIGHT INTO BLOED STREET RETAIL PARK MAIN TAXI RANK.OFFLOAD AND LOAD.

RETURN ROUTE

FROM PRETORIA BLOED STREET RETAIL PARK MAIN TAXI RANK, LOAD, TURN RIGHT INTO BLOED STREET, PROCEED AND TURN RIGHT INTO PAUL KRUGER STREET, PROCEED AND TURN RIGHT INTO ONDERSTEPOORT ROAD (R566), TURN LEFT INTO R101, PROCEED TO BON ACCORD, LOAD AND OFFLOAD, PROCEED TO PYRAMID, OFFLOAD AND LOAD, PROCEED TO PETRONELLA, OFFLOAD AND LOAD, PROCEED AND TURN LEFT INTO DOUGLASRENS ROAD, TURN LEFT INTO KOPANONG TAXI RANK IN HAMMANSKRAAL, OFFLOAD ONLY, PROCEED INTO HERMAN STREET, TURN LEFT INTO R101, PROCEED AND TURN LEFT INTO KOPANONG TAXI RANK IN HAMMANSKRAAL, OFFLOAD ONLY, PROCEED INTO HERMAN STREET, TURN LEFT INTO R101, PROCEED AND TURN LEFT INTO KUDUBE AVENUE, OFFLOAD ONLY, PROCEED AND TURN RIGHT INTO JUBILEE ROAD, PROCEED AND TURN RIGHT INTO MABOPANE ROAD, PROCEED AND TURN LEFT TO ENTER TEMBA CITY/HAMMANSKRAAL MAIN TAXI RANK, OFFLOAD AND LOAD.

7.1.1.7. HAMMANSKRAAL/(TEMBA CITY) MAIN TAXI RANK (Origin), DENNEBOOM STATION MAIN TAXI RANK (Destination) - GPTSHHATO1402(1000NU1000PM00051778)FROM HAMMANSKRAAL/TEMBA CITY MAIN TAXI RANK, LOAD, TURN RIGHT INTO MABOPANE ROAD, PROCEED AND TURN LEFT INTO JUBILEE ROAD, LOAD ONLY, TURN LEFT INTO KUDUBE ROAD, PROCEED AND PASS HAMMANSKRAAL POLICE STATION, TURN RIGHT INTO R101, DO NOT LOAD UP TO DOUGLAS STREET, PROCEED TO PETRONELLA, OFFLOAD AND LOAD, PROCEED TO VASFONTEIN, OFFLOAD AND LOAD, TURN LEFT INTO WALLMANSTHALL ROAD, LOAD AND OFFLOAD, TURN RIGHT INTO N1 SOUTH, PROCEED AND OFFRAMP INTO WALLMANSTHALLL PETROPORT, OFFLOAD AND LOAD, PROCEED BACK INTO N1 SOUTH, PROCEED AND OFFRAMP LEFT INTO ZAMBEZI ROAD, TURN RIGHT INTO KOOS DE LAREY ROAD, TURN RIGHT INTO BAVIANSPOORT ROAD OFFLOAD ONLY, PROCEED TO EASTLYN TAXI RANK, OFFLOAD ONLY, AND TURN LEFT INTO STORMVOEL ROAD, PROCEED INTO TSAMAYA ROAD, TURN RIGHT INTO WATLOO ROAD, PROCEED AND TURN RIGHT INTO ZASM STREET, PROCEED AND ENTER INTO DENNEBOOM TAXI RANK, OFFLOAD AND LOAD.

RETURN ROUTE:

FROM DENNEBOOM STATION MAIN TAXI RANK, LOAD, TURN LEFT INTO ZASM ROAD, TURN LEFT INTO WATLOO ROAD AND TURN LEFT INTO TSAMAYA ROAD, PROCEED INTO STORMVOEL ROAD, TURN RIGHT INTO BAVIANSPOORT ROAD, TURN LEFT INTO EASTLYN TAXI RANK, LOAD ONLY, PROCEED AND TURN RIGHT INTO BAVIANSPOORT ROAD, TURN RIGHT INTO STORMVOEL ROAD, TURN RIGHT TOWARDS NI NORTH AND LOAD, PROCEED INTO N1 NORTH, PROCEED AND OFFRAMP INTO WALLMANSTHALL PETROPORT, OFFLOAD AND LOAD, PROCEED BACK ONTO N1 NORTH, PROCEED AND OFFRAMP LEFT INTO WALLMANSTHALL ROAD, TURN RIGHT INTO R101, PROCEED TO VASFONTEIN, OFFLOAD AND LOAD, PROCEED AND TURN LEFT INTO DUGLASRENS ROAD, PROCEED AND ENTER KOPANONG TAXI RANK, OFFLOAD ONLY, PROCEED INTO HERMAN STREET, TURN LEFT INTO R101, PROCEED AND OFFLOAD INTO HERMAN STREET, TURN LEFT INTO R101, PROCEED AND TURN LEFT INTO HERMAN STREET, TURN LEFT INTO R101, PROCEED AND NUP, PROCEED INTO HERMAN STREET, TURN LEFT INTO R101, PROCEED AND TURN LEFT INTO HERMAN STREET, TURN LEFT INTO R101, PROCEED AND TURN LEFT INTO HERMAN STREET, TURN LEFT INTO R101, PROCEED AND TURN LEFT INTO HERMAN STREET, TURN LEFT INTO R101, PROCEED AND TURN LEFT INTO HERMAN STREET, TURN LEFT INTO R101, PROCEED AND TURN LEFT INTO HERMAN STREET, TURN LEFT INTO R101, PROCEED AND TURN LEFT INTO TURN RIGHT INTO R101, PROCEED AND TURN LEFT INTO HERMAN STREET, TURN LEFT INTO R101, PROCEED AND TURN LEFT INTO TURN RIGHT INTO MABOPANE ROAD, OFFLOAD ONLY, PROCEED AND TURN RIGHT INTO MABOPANE ROAD, OFFLOAD ONLY ALONG THE WAY, PROCEED AND TURN LEFT INTO TEMBA CITY\HAMMANSKRAAL MAIN TAXI RANK.

7.1.1.8. HAMMANSKRAAL(TEMBA CITY/KOPANONG) (Origin), PRETORIA(MARABASTAD/BELLE OMBRE) MAIN TAXI RANK (Destination) - GPTSHHATO1407(1000NU1001K100051779)FROM TEMBA CITY/HAMMANSKRAAL MAIN TAXI RANK, LOAD, TURN LEFT OR RIGHT INTO MABOPANE ROAD, TURN LEFT INTO JUBILEE ROAD, PROCEED OFFLOADING AND LOADING, TURN LEFT KUDUBE ROAD, TURN RIGHT INTO R101, PROCEED TO PETRONELLA, OFFLOAD AND LOAD, PROCEED TO VASFONTEIN, OFFLOAD AND LOAD, PROCEED TO PYRAMID, OFFLOAD AND LOAD, PROCEED TO BON ACCORD, OFFLOAD AND LOAD, PROCEED INTO LAVENDER STREET, TURN RIGHT INTO ONDERSTEPOORT ROAD, TURN LEFT INTO PAUL KRUGER STREET, OFFLOAD ONLY, PROCEED TO WONDERBOOM STATION, OFFLOAD ONLY, PROCEED AND TURN RIGHT INTO DF MALAN DRIVE, OFFLOAD ONLY, PROCEED AND TURN LEFT INTO BOOM STREET, OFFLOAD ONLY, PROCEED AND TURN LEFT INTO POTGITER STREET, PROCEED AND ENTER BELLE OMBRE MAIN TAXI RANK, OFFLOAD AND LOAD.

RETURN ROUTE:

FROM PRETORIA MARABASTAD/BELLE OMBRE MAIN TAXI RANK, LOAD, TURN RIGHT INTO SCHUBART STREET, TURN LEFT INTO BOOM STREET, PROCEED AND TURN LEFT INTO PAUL KRUGER STREET, PROCEED WITH PAUL KRUGER STREET OR MANSFIELD STREET, OFFLOAD AND LOAD, PROCEED AND TURN RIGHT INTO ONDERSTEPOORT ROAD (R566), TURN LEFT INTO R101, LOAD AND OFFLOAD, PROCEED TO BON ACCORD, OFFLOAD AND LOAD, PROCEED TO PYRAMID, OFFLOAD AND LOAD, PROCEED TO VASFONTEIN, OFFLOAD AND LOAD, PROCEED TO PETRONELLA, OFFLOAD AND LOAD, PROCEED AND TURN LEFT INTO DOUGLASRENS STREET, PROCEED AND ENTER KOPANONG TAXI RANK, OFFLOAD ONLY, PROCEED INTO HERMAN STREET, TURN LEFT INTO R101, PROCEED AND TURN LEFT INTO KUDUBE ROAD, OFFLOAD, PROCEED AND TURN RIGHT INTO JUBILLE ROAD, OFFLOAD ONLY, PROCEED OFFLOADING AND TURN RIGHT INTO MABOPANE ROAD, OFFLOAD ONLY, PROCEED AND ENTER HAMMANSKRAAL/TEMBA CITY MAIN TAXI RANK. OFFLOAD AND LOAD.

7.1.1.9. PRETORIA BLOED STREET RETAIL PARK MAIN TAXI RANK (Origin), Marapyane (Dr J S Moroka Rural) (Destination) - GPTSHHATO1404INP(1001MX8201M610051891)FROM PRETORIA BLOED STREET RETAIL PARK MAIN TAXI RANK, LOAD, TURN RIGHT INTO BOOM STREET, TURN LEFT INTO DOCTOR SAVAGE ROAD, PROCEED INTO SOUTPAN ROAD, PROCEED AND TURN LEFT INTO C.R SWART ROAD, TURN RIGHT INTO STORMVOEL ROAD, TURN LEFT INTO N1 NORTH, PROCEED AND TURN LEFT INTO WALLMANSTHALL PETROPORT, DROP OFF AND LOAD, PROCEED BACK INTO N1 NORTH, PROCEED AND OFFRAMP LEFT INTO HERMAN STREET, TURN LEFT INTO RUS DE VENTER ROAD, PROCEED AND TURN LEFT INTO PIENAAS RIVIER ROAD, TURN RIGHT INTO PANKOP ROAD, OFFLOAD, PROCEED TO PHAKE 1, OFFLOAD ONLY, PROCEED TO PHAKE 2, OFFLOAD ONLY, PROCEED TO MAMETLAKE, OFFLOAD ONLY, PROCEED AND TURN INTO NOKANENG ROAD, OFFLOAD ONLY, PROCEED TO SEABE, DROP OFF ONLY, PROCEED TO GREENSIDE, OFFLOAD ONLY, PROCEED AND TURN RIGHT INTO MARAPYANE MAIN TAXI RANK. OFFLOAD AND LOAD

RETURN ROUTE:

FROM MARAPYANE MAIN TAXI RANK, LOAD, TURN LEFT INTO MARAPYANE ROAD, PROCEED TO GREENSIDE, LOAD, PROCEED TO SEABE, LOAD, PROCEED TO NOKANENG, LOAD, PROCEED AND TURN RIGHT INTO MAMETHLAKE ROAD, LOAD, PROCEED TO PHAKE 2, LOAD AND OFFLOAD, PROCEED TO PHAKE 1, LOAD AND OFFLOAD, PROCEED TO PANKOP, LOAD AND OFFLOAD, PROCEED AND TURN LEFT INTO PINAS RIVIER ROAD, PROCEED AND TURN RIGHT INTO RUS DE VENTER ROAD, PROCEED AND TURN LEFT INTO PINAS RIVIER ROAD, PROCEED TO AND TURN RIGHT INTO RUS DE VENTER ROAD, PROCEED AND TURN LEFT INTO PINAS RIVIER ROAD, PROCEED TO KEKANA GARDENS, LOAD AND OFFLOAD, PROCEED TO AND TURN LEFT INTO N1 SOUTH, PROCEED AND OFFRAMP INTO WALLMANSTHALL PETROPORT, OFFLOAD AND LOAD, PROCEED BACK ONTO N1 SOUTH, PROCEED AND OFFRAMP RIGHT INTO SOUTPAN ROAD, OFFLOAD ONLY, PROCEED AND TURN LEFT INTO HEMALTON ROAD, TURN RIGHT INTO SOUTPAN ROAD, OFFLOAD ONLY, PROCEED AND TURN LEFT INTO PROES STREET, OFFLOAD ONLY, TURN RIGHT INTO VAN DER WALT STREET, OFFLOAD ONLY, PROCEED AND TURN LEFT INTO VAN DER WALT STREET, OFFLOAD ONLY, PROCEED AND TURN LEFT INTO VAN DER WALT STREET, OFFLOAD ONLY, PROCEED AND TURN LEFT INTO VAN DER WALT STREET, OFFLOAD ONLY, PROCEED AND TURN LEFT INTO VAN DER WALT STREET, OFFLOAD ONLY, PROCEED AND TURN LEFT INTO VAN DER WALT STREET, OFFLOAD ONLY, PROCEED AND TURN LEFT INTO VAN DER WALT STREET, OFFLOAD ONLY, PROCEED AND TURN LEFT INTO VAN DER WALT STREET, OFFLOAD ONLY, PROCEED AND TURN LEFT INTO VAN DER WALT STREET, OFFLOAD ONLY, PROCEED AND TURN LEFT INTO MAIN TAXI RANK. DROP OFF AND LOAD.

7.1.1.1 PRETORIA BLOED STREET RETAIL PARK MAIN TAXI RANK (Origin), Makapanstad Taxi Rank (Destination) -GPTSHHATO1408INP(1001MX60011H10051892)FROM PRETORIA BLOED STREET RETAIL PARK MAIN TAXI RANK, LOAD, TURN RIGHT INTO BLOED STREET, TURN RIGHT INTO PAUL KRUGER STREET, PROCEED AND TURN LEFT INTO ONDERSTEPOORT ROAD, TURN RIGHT INTO SOUTPAN ROAD, PROCEED AND PASS SOSHANGUVE BLOCK XX, PROCEED TO MOTLE VILLAGE OFFLOAD ONLY, PROCEED MOEKA, OFFLOAD, PROCEED TO SWARTDAM, OFFLOAD, TURN LEFT INTO HAMMANSKRAAL ROAD, OFFLOAD, TURN LEFT INTO MAKAPANSTAD TAXI RANK. DROP OFF AND LOAD.

RETURN ROUTE:

FROM MAKAPANSTAD MAIN TAXI RANK, LOAD, TURN RIGHT INTO SWARTDAM ROAD, LOAD, PROCEED TO MOEKA, LOAD, PROCEED TO MOTLE, LOAD, PROCEED AND PASS SOSHANGUVE BLOCK XX, PROCEED AND TURN LEFT INTO ONDERSTEPOORT, OFFLOAD, TURN RIGHT INTO PAUL KRUGER STREET, OFFLOAD, PROCEED AND TURN LEFT INTO BOOM STREET, PROCEED AND TURN RIGHT INTO BLOED STREET RETAIL PARK MAIN TAXI RANK.LOAD AND OFFLOAD.

7.1.1.1 BLOED STREET TAXI RANK (Origin), Warmbad (Warmbad) (Destination) -GPTSHHATO1409INP(1001055201KC10051893)FROM PRETORIA BLOED STREET RETAIL PARK MAIN TAXI RANK, LOAD, TURN RIGHT INTO BLOED STREET, PROCEED AND TURN RIGHT INTO PAUL KRUGER STREET, PROCEED AND TURN RIGHT ONDERSTEPOORT ROAD, TURN LEFT INTO R101, PROCEED TO BON ACCORD, LOAD AND OFFLOAD, PROCEED TO PYRAMID, LOAD AND OFFLOAD, PROCEED TO VAFONTEIN, LOAD AND OFFLOAD, PROCEED TO PETRONELLA, LOAD AND OFFLOAD, PROCEED AND PASS HAMMANSKRAAL, PROCEED AND PASS MAROKULUNG VILLAGE, PROCEED AND PASS CAROUSELVILLE, PROCEED TO PIENAARSRIVIER, OFFLOAD, PROCEED TO RADIUM, OFFLOAD, PROCEED TO WARMBAD AND TURN LEFT INTO VOORTREKKER ROAD, TURN LEFT INTO BELLA BELLA MAIN TAXI RANK, OFFLOAD AND LAOD.

RETURN USING SAME ROUTE:

7.1.1.1 PRETORIA BLOED STREET RETAIL PARK MAIN TAXI RANK (Origin), Makapanstad Taxi Rank (Destination) -GPTSHHATO1408A1INP(1001MX60011H10051894)ALTERNATIVE ROUTE: A1 FROM PRETORIA BLOED STREET RETAIL PARK MAIN TAXI RANK, LOAD, TURN RIGHT INTO BLOED STREET, PROCEED AND TURN RIGHT INTO PAUL KRUGER STREET, PROCEED ON PAUL KRUGER/MANSFIELD AVENUE, TURN RIGHT INTO ONDERSTEPOORT ROAD (R566), TURN LEFT INTO R101, PROCEED AND PASS BON ACCORD, PASS PYRAMID, PASS VAFONTEIN, PASS PETRONELLA, PASS HAMMANSKRAAL, TURN LEFT INTO, KUDUBE ROAD, PROCEED AND PASS HAMMANSKRAAL POLICE STATION, PASS KANANA, TURN RIGHT INTO MAKAPANSTAD ROAD, PROCEED AND PASS TEMBA EXTENSION D, PROCEED AND PASS MAJANENG, PROCEED AND PASS BOSPLAAS WEST, OFFLOAD, PROCEED TO DANHOUSE, OFFLOAD, PROCEED DERTIG, OFFLOAD, PROCEED TO LEFATHLENG, OFFLOAD ONLY, PROCEED TO MATHIBESTAD, OFFLOAD, PROCEED TO MAKAPANSTAD, OFFLOAD, PROCEED AND ENTER MAKAPANSTAD MAIN TAXI RANK, OFFLOAD AND LOAD

RETURN USING THE SAME ROUTE.

7.1.1.1 HAMMANSKRAAL MAIN TAXI RANK (Origin), Kwamahlanga (Destination) -

GPTSHHATO1410INP(1001N18100BÀ10051895)FROM HÀMMANSKRAÁL MAIN TAXI RANK, LOAD, TURN RIGHT INTO DOUGLARENS ROAD, TURN RIGHT INTO HERMAN STREET, TURN LEFT INTO R101, PROCEED INTO PIENAARSRIVIER ROAD, TURN RIGHT INTO RAS DE VENTE ROAD, PROCEED AND TURN RIGHT INTO BRONKHONSPRUIT ROAD, TURN LEFT INTO MOLOTO ROAD, PROCEED AND TURN LEFT INTO KWA-MHLANGA MAIN TAXI RANK, OFFLOAD AND LOAD.

RETURN USING SAME ROUTE

1) AOGPGP0126919 2) JEREMIAH LESIBA MANAMELA 8 5901255774089

4) not available New OL

6)

3) PO BOX 77750, MAMELODI, TSHWANE, 0101 MAMELODI AMALGAMATED TAXI ASSOCIATION
5) 1 x 15 (Seating)
Gazette Number: GPGTSHW913 (16 Jul 2019)

7.1.) Proposed List of Routes

7.1.1.) Minibus taxi-type service

7.1.1.1. DENNEBOOM STATION MAIN TAXI RANK (Origin), PRETORIA BLOED STREET MAIN TAXI RANK (Destination) -GPTSHMATA1901(1001MY10010L00052037)FROM DENNEBOOM/MAMELODI EAST TAXI RANK, LOAD, TURN LEFT INTO TSAMAYA ROAD, PROCEED TO WATLOO ROAD, TURN RIGHT INTO OLD PRETORIA ROAD,

PROCEED INTO CHURCH STREET, PROCEED AND TURN LEFT INTO PRINSLOO STREET, TURN RIGHT INTO PRETORIUS STREET, TURN RIGHT INTO VANDER WALT STREET, PROCEED AND TURN RIGHT INTO BLOED STREET TAXI RANK, OFFLOAD AND LOAD. OFFLOAD AND LOAD ALL THE WAY.

RETURN ROUTE:

FROM BLOED STREET MAIN TAXI RANK, LOAD, TURN RIGHT INTO PRINSLOO STREET, PROCEED AND TURN LEFT INTO VERMELEUN STREET, PROCEED INTO CHURCH STREET, PROCEED TO OLD PRETORIA ROAD, PROCEED AND TURN LEFT INTO WATLOO ROAD, TURN INTO ZASM STREET, TURN INTO MASAKHANE ROAD, PROCEED AND ENTER DENNEBOOM/ MAMELODI EAST TAXI RANK, OFFLOAD AND LOAD ALL THE WAY.

7.1.1.2. DENNEBOOM\MAMELODI MAIN TAXI RANK (Origin), PRETORIA CBD (Destination) -GPTSHMATA1901A1(1001MY1001OL00052038)ALTERNATIVE 1. FROM DENNEBOOM STATION MAIN TAXI RANK, PROCEED AND JOIN PRETORIUS STREET, COLBAYN, PROCEED AND TURN LEFT INTO HEMILTON ROAD, TURN RIGHT IN EASLYN STREET, PROCEED TO SUNNYSIDE, JOIN SKINNER STREET, TURN RIGHT VAN DER WALT STRET, PROCEED INTO BLOED STREET, PROCEED TO BLOED STREET MAIN TAXI RANK, OFFLOAD ONLY,

RETURN ROUTE:

FROM BLOED STREET MAIN TAXI RANK, TURN RIGHT INTO BOOM STREET, TURN RIGHT INTO PRINSLOO STREET, LOAD, PROCEED AND TURN LEFT INTO SCHOEMAN STREET, PROCEED STRAIGHT INTO N4 EAST, TURN LEFT INTO WATERMEYER STREET, PROCEED STRAIGHT INTO WATLOO ROAD, PROCEED AND TURN LEFT INTO ZASM STREET, PROCEED AND TURN RIGHT INTO MASAKHANE STREET, PROCEED AND ENTER DENNEBOOM STATION MAIN TAXI RANK. OFFLOAD AND LOAD.

7.1.1.3. DENNEBOOM STATION MAIN TAXI RANK (Origin), BOSMAN STATION TAXI RANK (Destination) -GPTSHMATA1902(1001MY1001K100052041)FROM DENNEBOOM STATION MAIN TAXI RANK, LOAD, PROCEED STRAIGHT INTO MASAKHANE ROAD, PROCEED STRAIGHT INTO WATLOO ROAD, PROCEED STRAIGHT INTO WATERMEYER ROAD, PROCEED AND TURN RIGHT INTO N4 WEST, PROCEED STRAIGHT INTO PRETORIUS STREET, PROCEED AND TURN LEFT INTO GORDON ROAD, LOAD AND OFFLOAD, PROCEED AND TURN RIGHT INTO DUNCAN STREET, OFFLOAD ONLY, PROCEED AND TURN RIGHT INTO LYNWOOD ROAD, LOAD AND OFFLOAD, PROCEED AND TURN RIGHT INTO PARK STREET, OFFLOAD, PROCEED AND PASS LOFTUS STADIUM, PROCEED AND TURN LEFT INTO ANDRIES STREET OFFLOAD PROCEED AND TURN RIGHT INTO BOSMAN STATION MAIN TAXI RANK, LOAD AND OFFLOAD.

RETURN USING SAME ROUTE:

7.1.1.4. DENNEBOOM/MAMELODI EAST TAXI RANK (Origin), MARABASTAD VIA GEZINA/SOUTPAN/CHAMBELIN (Destination) - GPTSHMATA1903(1001MY1001IF00052042)(A) FROM DENNEBOOM TAXI RANK, LOAD, TURN LEFT INTO TSAMAYA ROAD, PROCEED TO STORMVEOL ROAD, PROCEED TO MICHAEL BRINK STREET, TURN LEFT INTO D.F. MALAN, TURN RIGHT INTO H.F VERWOED DRIVE, PROCEED AND TURN RIGHT INTO DR SALVAGE ROAD, PROCEED TURN LEFT INTO BLOED STREET, PROCEED TURN RIGHT INTO JERUSALEM STREET, PROCEED AND ENTER JERUSALEM TAXI RANK, OFFLOAD AND LOAD ALL THE WAY.

RETURN ROUTE:

FROM JERUSALEM TAXI RANK, LOAD, PROCEED TO BOOM STREET, PROCEED AND TURN LEFT INTO DR SALVAGE STREET, PROCEED AND TURN LEFT INTO VOORTREKKER ROAD, PROCEED TURN RIGHT INTO FREDERIKA STREET, PROCEED AND STURN RIGHT INTO FRATES STREET, PROCED AND TURN LEFT INTO MICHAEL BRIK, PROCEED TO STORMVOEL ROAD, PROCEED AND TURN RIGHT INTO MASAKHANE ROAD, PROCEED AND TURN RIGHT INTO ZASM STREET, TURN RIGHT INTO MASAKHANE STREET, PROCEED AND ENTER DENNEBOOM TAXI RANK, OFFLOAD AND LOAD ALL THE WAY.

7.1.1.5. DENNEBOOM/MAMELODI EAST TAXI RANK (Origin), MARABASTAD VIA GEZINA/SOUTPAN/CHAMBELIN (Destination) - GPTSHMATA1903A1(1001MY1001IF00052044)FROM DENNEBOOM TAXI RANK, LOAD, TURN LEFT INTO TSAMAYA ROAD, PROCEED TO STORMVOEL, PROCEED AND TURN LEFT INTO SOUTPAN ROAD, PROCEED TO BLOED STREET, OFFLOAD ONLY, TURN RIGHT INTO JERUSALEM STREET, PROCEED AND ENTER JERUSALEM TAXI RANK, OFFLOAD AND LOAD ALL THE WAY.

RETURN ROUTE:

FROM JERUSALEM TAXI RANK, LOAD, TURN RIGHT INTO BOOM STREET, PROCEED TO DR SALVAGE, PROCEED TO SOUTPAN ROAD, PROCEED AND TURN LEFT INTO SOUTPAN, PROCEED INTO MICHAEL BRINK, PROCEED TO STORMVOEL, PROCEED TO MASAKHANE ROAD, PROCEED AND TURN RIGHT INTO ZASM STREET, TURN RIGHT INTO MASAKHANE STREET, PROCEED AND ENTER DENNEBOOM TAXI RANK, OFFLOAD AND LOAD ALL THE WAY.

7.1.1.6. DENNEBOOM/MAMELODI EAST TAXI RANK (Origin), MARABASTAD VIA GEZINA/SOUTPAN/CHAMBELIN (Destination) - GPTSHMATA1903A2(1001MY1001IF00052045)FROM DENNEBOOM TAXI RANK, TURN RIGHT INTO

TSAMAYA ROAD, PROCEED TO STORMVOEL ROAD, PROCEED TO MICHAEL BRINK, TURN LEFT INTO CHAMBERLIAN ROAD, PROCEED TURN RIGHT INTO SOUTPAN ROAD, PROCEED TO BLOED STREET, OFFLOAD ONLY, TURN RIGHT INTO JERUSALEM STREET, PROCEED AND ENTER JERUSALEM TAXI RANK, OFFLOAD AND LOAD ALL THE WAY.

RETURN ROUTE:

FROM JERUSALEM TAXI RANK, LOAD, TURN RIGHT INTO BOOM STREET, PROCEED TO DR SALVAGE, PROCEED TO SOUTPAN ROAD, PROCEED AND TURN LEFT INTO SOUTPAN, PROCEED TO STORMVOEL, PROCEED TO MASAKHANE ROAD, PROCEED AND TURN RIGHT INTO ZASM STREET, TURN RIGHT INTO MASAKHANE STREET, PROCEED AND ENTER DENNEBOOM TAXI RANK, OFFLOAD AND LOAD ALL THE WAY

7.1.1.7. DENNEBOOM/MAMELODI EAST TAXI RANK (Origin), MARABASTAD VIA GEZINA/SOUTPAN/CHAMBELIN (Destination) - GPTSHMATA1903A3(1001MY1001IF00052051)FROM MAMELODI EAST TAXI RANK, LOAD, TURN LEFT INTO TSAMAYA ROAD, TURN RIGHT INTO CROSS ROAD, PROCEED INTO LEDWABA STREET, PROCEED INTO SIBANDA STREET, TURN RIGHT INTO TSAMAYA ROAD, PASS DENNEBOOM TAXI RANK, PROCEED TO STORMVEOL ROAD, PROCEED TO MICHAEL BRINK STREET, TURN LEFT INTO D.F. MALAN, TURN RIGHT INTO H.F VERWOED DRIVE, PROCEED AND TURN RIGHT INTO DR SALVAGE ROAD, PROCEED TURN LEFT INTO BLOED STREET, PROCEED TURN RIGHT INTO JERUSALEM STREET, PROCEED AND ENTER JERUSALEM TAXI RANK, OFFLOAD AND LOAD ALL THE WAY.

RETURN ROUTE:

FROM JERUSALEM TAXI RANK, LOAD, PROCEED TO BOOM STREET, PROCEED AND TURN LEFT INTO DR SALVAGE STREET, PROCEED AND TURN LEFT INTO VOORTREKKER ROAD, PROCEED TURN RIGHT INTO FREDERIKA STREET, PROCEED AND TURN RIGHT INTO FRATES STREET, PROCEED AND TURN LEFT INTO MICHAEL BRINK, PROCEED TO STORMVOEL ROAD, PROCEED AND TURN RIGHT INTO MASAKHANE ROAD, PROCEED INTO TSAMAYA ROAD, TURN LEFT INTO SIBANDA STREET, TURN RIGHT INTO LEDWABA STREET, PROCEED INTO CROSS ROAD, PROCEED AND TURN LEFT INTO TSAMAYA ROAD, PROCEED AND ENTER MAMELODI EAST TAXI RANK, OFFLOAD AND ALL THE WAY.

7.1.1.8. DENNEBOOM/MAMELODI EAST TAXI RANK (Origin), MARABASTAD VIA GEZINA/SOUTPAN/CHAMBELIN (Destination) - GPTSHMATA1903A4(1001MY1001IF00052052)FROM MAMELODI EAST TAXI RANK, LOAD, TURN LEFT INTO TSAMAYA ROAD, TURN RIGHT INTO CROSS ROAD, PROCEED INTO LEDWABA STREET, PROCEED INTO SIBANDA STREET, TURN RIGHT INTO TSAMAYA ROAD, PASS DENNEBOOM TAXI RANK, PROCEED TO STORMVEOL ROAD, TURN LEFT INTO SOUTPAN ROAD, PROCEED TO DR SALVAGE ROAD, PROCEED STRAIGHT INTO BLOED STREET, OFFLOAD AND LOAD, PROCEED AND TURN RIGHT INTO JERUSALEM STREET, PROCEED AND ENTER MARABASTAD MAIN TAXI RANK, OFFLOAD AND LOAD.

RETURN USING SAME ROUTE

7.1.1.9. NELLMAPIUS TAXI RANK (Origin), MARABASTAD\JERUSELEM TAXI RANK (Destination) -GPTSHMATA1904(1000PO1001IF00052069)FROM NELLMAPIUS TOWNSHIP MAIN TAXI RANK, LOAD, PROCEED TO ALWYN STREET, TURN RIGHT INTO OLD PRETORIA STREET,TURN RIGHT INTO HANS STRYDOM, TURN RIGHT INTO N4 WEST,PROCEED TO PRETORIUS STREET, PROCEED AND TURN RIGHT INTO BOSMAN STREET,PROCEED TURN LEFT INTO BLOEDSTREET, PROCEED TURN RIGHT INTO JERUSALEM STREET, PROCEED AND ENTER JERUSALEM TAXI RANK, OFFLOAD AND LOAD.

RETURN ROUTE:

FROM JERUSALEM TAXI RANK, LOAD, PROCEED TO BOOM STREET, PROCEED AND TURN RIGHTY INTO ANDRIES STREET, PROCEED AND TUR NLEFT INTO SCHOEMAN STREET, PROCEED TO N2 EAST, PROCEED, TURN HANS STRYDOM STREET, PROCEED AN D TURN LEFT INTO OLD PRETORIA ROAD, PROCEED AND TURN ALWYN STREET, PROCEED AND ENTER NELLMAPIUS TOWN, OFFLAOD AND LOAD ALL THE WAY.

7.1.1.1 NELLMAPIUS MAIN TAXI RANK (Origin), PRINSLOO TEMPORARY ALLOCATED TAXI RANK (Destination) -GPTSHMATA1905(1000PN1000LT00052070)FROM NELLMAPIUS MAIN TAXI RANK, LOAD, PROCEED TO ALWYN STREET, TURN RIGHT INTO OLD PRETORIA ROAD, PROCEED TO CHURCH STREET, PROCEED AND TUR NLEFT IJNTO PRINSLOO STREET, TURN RIGHT INTO PRETORIA STREET, PROCEED AND TURN RIGHT INTO VANDERWALT STREET, PROCEED TO BLOED TAXI RANK, OFFLOAD, PROCEED AND TURN RIGHT INTO BOOM STREET, PROCEED INTO PRINSLOO STREET, AND ENTER PRINSLOO STREET TEMPORARY RANK, OFFLOAD AND LOAD ALL THE WAY.

RETURN ROUTE:

FROM PRINSLOO STREET TEMPORARY TAXI RANK, LOAD, PROCEED AND TURN LEFT INTO CHURCH STREET, PROCEED TO OLD PRETORIA ROAD, PROCEED AND TURN LEFT INTO ALWYN STREET, AND ENTER NELLMAPIUS TAXI RANK, OFFLOAD AND LOAD ALL THE WAY.

7.1.1.1 NELLMAPIUS MAIN TAXI RANK (Origin), BOSMAN STATION TAXI RANK (Destination) -

GPTSHMATA1906(1000PN10012)00052071)FROM NELLMAPIUS TAXI RANK, LOAD, PROCEED TO ALWYN STREET, TURN LEFT INTO LESEDI STREET, PROCEED TO OLD PRETORIA ROAD, TURN LEFT INTO SIMON VERMOTEN, PROCEED AND TURN RIGHT INTO N4, PROCEED TO PRETORIUS STREET, TURN LEFT INTO PAUL KRUGER STREET,TURN RIGHT INTO SCHIDING STREET,PROCEED TO BOSMAN STATION, OFFLOAD,

RETURN BY TURNING RIGHT INTO JACOB MAREE STREET, TURN RIGHT INTO SCHOEMAN STREET, BACK INTO N4 EAST, PROCEED TURN LEFT INTO SIMON VERMOTEN, PROCEED AND TURN RIGHT INTO OLD PRETORIA ROAD, PROCEED AND ENTER NELLMAPIUS TAXI RANK, OFFLOAD AND LOAD ALL THE WAY.

7.1.1.1 NELLMAPIUS MAIN TAXI RANK (Origin), PRETORIA BLOED STREET MAIN TAXI RANK (Destination) -GPTSHMATA1907(1000PN1001OL00052072)FROM NELLMIPIUS TAXI RANK, LOAD, PROCEED INTO ALWYN STREET, TURN RIGHT INTO OLD PRETORIA ROAD, PROCEED AND TURN LEFT INTO WATERMEYER ROAD, PROCEED AND TURN RIGHT INTO N4 WEST, PROCEED TO PRETORIA STREET, PROCEED AND TURN RIGHT INTO BEATRICE STREET, PROCEEDAND TURN LEFT INTO DR SALVAGE ROAD, PROCEED TO BLOED STREET, OFFLOAD AND LOAD ALL THE WAY.

RETURN ROUTE:

FROM BLOED STREET, LOAD, TURN RIGHT INTO BOOM STREET, PROCEED AND TURN RIGHT INTO PRINSLOO STREET, PROCEED AND TURN RIGHT INOT PRINSLOO STREET, PROCEED AND TURN LEFT INTO WATERMEYER ROAD, PROCEED AND TURN RIGHT INTO PRETORIA ROAD, PROCEED AND TURN LEFT INTO ALWYN STREET, PROCEED AND ENTER NELLMAPIUS TAXI RANK, OFFLOAD AND LOAD ALL THE WAY.

7.1.1.1 NELLMAPIUS MAIN TAXI RANK (Origin), PRETORIA BLOED STREET MAIN TAXI RANK (Destination) -GPTSHMATA1907A1(1000PN10010L00052073)FROM NELLMIPIUS TAXI RANK, LOAD, PROCEED ALWYN STREET, TURN RIGHT INTO OLD PRETORIA ROAD, PROCEED TRURN RIGHT INTO SILVERTON OAKLAND ROAD, PROCEED TO STORMVOEL ROAD, PROCEED TO MICHAEL BRINK ROAD, PROCEED AND TURN LEFT INTO H.F. VERWOED DRIVE, PROCEED AND TURN RIGHT INTO DOCTOR SAVAGE ROAD, PROCEDD TO BLOED STREET RANK OFFLOAD AND LOAD ALL THE WAY.

RETURN ROUTE:

FROM BLOED STREET TAXI RANK, TURN RIGHT INTO BOOM STREET, PROCEED TO DR SALVAGE ROAD, TURN LEFT INOT VOORTREKKER ROAD, PROCEED TURN RIGHT INTO FREDERIKA STREET, PROCEED AND TURN RIGHT INTO FRATES DRIVE, TURN LEFT INTO MICHAEL BRINK STREET, PROCEED TO STORMVOEL ROAD, PROCEED AND TURN RIGHT INTO SILVERTON AUCKLAND ROAD, PROCEED AND TURN RIGHT INTO PRETORIA ROAD, PROCEED AND TURN LEFT INTO ALWYN ROAD, PROCEED AND ENTER NELLMAPIUS TAXI RANK, OFFLOAD AND LOAD ALL THE WAY.

7.1.1.1 DENNEBOOM STATION MAIN TAXI RANK (Origin), BUFFERZONE/IKAGENG/PHOMOLONG/MAMELODI EXTENSION 6 TEMPORARY ALLOCATED TAXI RANK (Destination) -GPTSHMATA1908(1001MY1000GX00052074)FROM DENNEBOOM STATION MAIN TAXI RANK, LOAD, TURN RIGHT INTO TSAMAYA ROAD PROCEED INTO SERAPENG STREET, PASS MAMELODI DAY HOSPITAL PROCEED ,TURN LEFT INTO MOTIMALENYORA STREET, DROP OFF AND LOAD,PROCEED AND TURN RIGHT INTO POLOMETSI STREET, DROP OFF AND LOAD,TURN RIGHT INTO MOLOKOLOKO STREET DROP OFF AND LOAD ,PROCEED TURN RIGHT INTO HINTER LAND DRIVE,PROCEED AND PASS HANS STRYDOM ROAD, DROP OFF AND LOAD,PROCEED AND CHANGE INTO MOHWELERENG STREET PROCEED UP TO HANS STRYDOM ROAD DROP OFF AND LOAD.

RETURN BACK USING THE SAME ROUTES LOAD.

7.1.1.1 DENNEBOOM STATION MAIN TAXI RANK (Origin), SHELL GARAGE\PHOMOLONG\EXT 6 TEMPORARY ALLOCATED TAXI RANK (Destination) - GPTSHMATA1909(1001MY1000GX00052075)FROM DENNEBOOM STATION MAIN TAXI RANK, LOAD, TURN RIGHT INTO TSAMAYA ROAD PROCEED AND TURN RIGHT INTO HINTER LAND DRIVE PROCEED AND PASS HANS STRYDOM ROAD, DROP OFF AND LOAD,PROCEED AND CHANGE INTO MOHWELERENG STREET PROCEED UP TO HANS STRYDOM ROAD DROP OFF AND LOAD.

RETURN1:

FROM MAHWELERENG TURN LEFT INTO HANS STRYDOM ROAD, PROCEED TURN RIGHT INTO HINTER LAND DRIVE, PROCEED TURN LEFT INTO TSAMAYA ROAD PROCEED TURN LEFT INTO DENNEBOOM MAIN TAXI RANK, DROP OFF AND LOAD.

7.1.1.1 DENNEBOOM STATION MAIN TAXI RANK (Origin), LION BRIDGE\MOTIMALENYORA\EXT 4 TEMPORARY ALLOCATED TAXI RANK (Destination) - GPTSHMATA1910(1001MY1001MY00052076)FROM DENNEBOOM STATION MAIN TAXI RANK .TURN RIGHT INTO TSAMAYA ROAD PROCEED AND TURN RIGHT INTO PHIRI STREET

PROCEED TURN LEFT INTO HINTER LAND DRIVE PROCEED AND TURN LEFT INTO BROADWAY DRIVE ,PROCEED AND JOIN PHATUDI STREET,PROCEED TURN LEFT INTO TSAMAYA ROAD ,PROCEED NAD TURN LEFT INTO THE DENNEBOOM MAIN TAXI RANK.DROP OFF AND LOAD.

7.1.1.1 DENNEBOOM STATION MAIN TAXI RANK (Origin), PHASE 5\RDP\LUSAKA\EXT1\EXT 5 TEMPORARY ALLOACTED TAXI RANK (Destination) - GPTSHMATA1911(1001MY1205RN00052079)FROM DENNEBOOM STATION MAIN TAXI RANK .TURN RIGHT INTO TSAMAYA ROAD PROCEED AND TURN RIGHT INTO SHILOBANE STREET DROP OFF AND LOAD,PROCEED TURN LEFT INTO HANS STRYDOM ROAD,PROCEED AND TURN RIGHT INTO HECTOR PIETERSON DRIVE DROP OFF AND LOAD.

RETURN BACK USING THE SAME ROUTES.

- 7.1.1.1 DENNEBOOM STATION MAIN TAXI RANK (Origin), MAHUBE\EXT10\EXT17 TEMPORARY ALLOCATED TAXI RANK (Destination) GPTSHMATA1912(1001MY1000NP00052081)FROM DENNEBOOM STATION MAIN TAXI RANK .TURN RIGHT INTO TSAMAYA ROAD PROCEED AND TURN RIGHT INTO MALULEKE STREET, JOIN HANS STRYDOM,TURN LEFT IN TSAMAYA ROAD PROCEED AND TURN LEFT INTO DENNEBOOM STATION MAIN TAXI RANK.
- 7.1.1.1 DENNEBOOM STATION MAIN TAXI RANK (Origin), SANDS\MASEKO TEMPORARY ALLOCATED TAXI RANK (Destination) - GPTSHMATA1913(1001MY138EEQ00052086)FROM DENNEBOOM STATION MAIN TAXI RANK .TURN RIGHT INTO TSAMAYA ROAD PROCEED AND TURN LEFT INTO DR REBEIRO DRIVE, TURN RIGHT INTO SHABANGU STREET, AND PROCEED PASS MASEKO SHOPPING CENTRE, PROCEED AND JOIN TSOMO STREET, TURN LEFT INTO SIBANDA STREET, DROP OFF AND LOAD PROCEED TO WATERKLOOF STREET.THEN JOIN TSAMAYA ROAD, DROP OFF AND LOAD, THE PROCEED TO DENNEBOOM STATION MAIN TAXI RANK,

RETURN BACK USING THE SAME ROUTES.

7.1.1.2 DENNEBOOM STATION MAIN TAXI RANK (Origin), SANDS\KUBONE TEMPORARY ALLOCATED TAXI RANK (Destination) - GPTSHMATA1914(1001MY138AP600052094)FROM DENNEBOOM STATION MAIN TAXI RANK .TURN LEFT INTO TSAMAYA ROAD ,TURN RIGHT INTO MAKHUBELA STREET,DROP OFF AND LOAD ,JOIN KUBONE STREET,PROCEED INTO H.M PITJE STREET,TURN LEFT INTO TSOMO STREET DROP OFF AND LOAD,PROCEED TO BALEBOGENG CENTRE,DROP OFF AND LOAD.

RETURN BACK USING THE SAME ROUTES.

7.1.1.2 DENNEBOOM STATION MAIN TAXI RANK (Origin), NEW ROAD\B3 TEMPORARY ALLOCATED TAXI RANK (Destination) - GPTSHMATA1915(1001MY13743Y00052095)FROM DENNEBOOM STATION MAIN TAXI RANK LOAD, TURN LEFT INTO TSAMAYA ROAD ,TURN RIGHT INTO MAKHUBELA STREET, DROP OFF AND LOAD,TURN LEFT INTO SHABANGU STREET, DROP OFF AND LOAD, TURN RIGHT INTO SIBANDA STREET, DROP OFF AND LOAD, PROCEED AND TURN RIGHT INTO MASEHLE STREET, DROP OFF AND LOAD, TURN RIGHT INTO KUBONE STREET, DROP OFF AND LOAD,

RETURN

FROM KUBONE STREET, PROCEED INTO MAKHUBELA STREET, DROP OFF AND LOAD, PROCEED AND TURN LEFT INTO TSAMAYA ROAD, DROP OFF AND LOAD, TURN RIGHT INTO DENNEBOOM STATION MAIN TAXI RANK.DROP OFF AND LOAD.

7.1.1.2 DENNEBOOM/MAMELODI EAST TAXI RANK (Origin), WATERKLOOF VIA HYPERAMA (INFORMALTAXI RANK) (Destination) - GPTSHMATA1917(1001MY1205O400052097)FROM DENNEBOOM/MAMELODI EAST TAXI RANK LOAD, PROCEED INTO MASAKHANE ROAD, DROP OFF AND LOAD PROCEED AND JOIN WATLOO ROAD, DROP OFF AND LOAD, PROCEED AND JOIN WATER MEYER STREET, DROP OFF AND LOAD, TURN LEFT INTO GLENWOOD ROAD, DROP OFF AND LOAD PROCEED AND TURN RIGHT INTO INGERSOL ROAD DROP OFF AND LOAD, PROCEED AND JOIN LOIS AVENUE DROP OFF AND LOAD, PROCEED STRAIGHT AND TURN RIGHT INTO HYPERAMA SHOPPING CENTRE DROP OFF AND LOAD.

RETURN BACK THE SAME ROUTE TO DENNEBOOM/ MAMELODI EAST TAXI RANK DROP OFF AND LOAD.

7.1.1.2 DENNEBOOM/MAMELODI EAST TAXI RANK (Origin), WATERKLOOF VIA LYNWOOD ROAD (BROOKLYN SHOPPING CENTRE) (Destination) - GPTSHMATA1918(1001MY1205O400052098)FROM DENNEBOOM/MAMELODI EAST TAXI RANK LOAD, PROCEED INTO MASAKHANE ROAD, PROCEED AND JOIN WATLOO ROAD, PROCEED AND JOIN WATER MEYER ROAD DROP OFF AND LOAD, PROCEED AND JOIN LYNBURG STREET DROP OFF

AND LOAD, PROCEED AND TURN LEFT INTO GLENWOOD ROAD DROP OFF AND LOAD, TURN RIGHT INTO LYNWOOD ROAD DROP OFF AND LOAD, PROCEED STRAIGHT AND TURN LEFT INTO DUNCAN ROAD DROP OFF AND LOAD, TURN LEFT INTO CROWN STREET DROP OFF AND LOAD, PROCEED AND TURN RIGHT INTO BROOKLYN SHOPPING CENTRE DROP OFF AND LOAD.

RETURN BACK THE SAME ROUTE, DROP OFF AND LOAD.

7.1.1.2 DENNEBOOM/MAMELODI EAST TAXI RANK (Origin), ERASMUS KLOOF TAXI RANK (Destination) -GPTSHMATA1919(1001MY10011Q00052099)FROM DENNEBOOM/MAMELODI EAST TAXI RANK LOAD, PROCEED INTO MASAKHANE ROAD, TURN LEFT INTO SIMON VER MOOTEN ROAD DROP OFF AND LOAD, PROCEED STRAIGHT AND TURN LEFT INTO LYNWOOD ROAD DROP OFF AND LOAD, TURN RIGHT INTO HANS STRYDOM ROAD DROP OFF AND LOAD, PROCEED AND TURN LEFT INTO DELFY STREET DROP OFF AND LOAD, PROCEED AND TURN RIGHT INTO RUBEN STEIN ROAD DROP OFF AND LOAD, PROCEED STRAIGHT INTO ERASMUS KLOOF TAXI RANK DROP OFF AND LOAD.

RETURN BACK THE SAME ROUTE, AND DROPPING OFF AND LOAD.

7.1.1.2 DENNEBOOM/MAMELODI EAST TAXI RANK (Origin), SILVERLAKE TEMORARY ALLOCATED TAXI RANK (Destination) - GPTSHMATA1920(1001MY1000MM00052112)FROM DENNEBOOM/MAMELODI EAST TAXI RANK LOAD, PROCEED AND JOIN MASAKHANE ROAD, PROCEED AND JOIN SIMON VER MOOTEN ROAD DROP OFF AND LOAD, PROCEED AND TURN LEFT INTO LYNWOOD ROAD DROP OFF AND LOAD, PROCEED AND PASS HANSDRIJDOM ROAD, PROCEED STRAIGHT INTO SILVERLAKE TEMPORARY ALLOCATED TAXI RANK DROP OFF AND LOAD.

RETURN

FROM SILVERLAKE TEMPORARY ALLOCATED TAXI RANK LOAD, PROCEED AND JOIN LYNWOOD ROAD, PROCEED STRAIGHT AND TURN RIGHT INTO SIMON VER MOOTEN ROAD DROP OFF AND LOAD, PROCEED AND JOIN ZASAM STREET DROP OFF AND LOAD, PROCEED AND TURN RIGHT INTO MASAKHANE ROAD, PROCEED INTO DENNEBOOM/MAMELODI EAST TAXI RANK.

7.1.1.2 DENNEBOOM/MAMELODI EAST TAXI RANK (Origin), SILVERLAKE TEMORARY ALLOCATED TAXI RANK (Destination) - GPTSHMATA1920A1(1001MY1000MM00052113)FROM DENNEBOOM/MAMELODI EAST TAXI RANK LOAD, PROCEED INTO MASAKHANE ROAD, PROCEED AND JOIN SIMON VER MOOTEN ROAD DROP OFF AND LOAD, PROCEED AND TURN LEFT INTO OLD PRETORIA ROAD DROP OFF AND LOAD, PROCEED AND TURN RIGHT INTO LIBERTAS ROAD DROP OFF AND LOAD, PROCEED AND TURN LEFT INTO STELLENBERG ROAD DROP OFF AND LOAD, PROCEED AND PASS HANSDRIJDOM ROAD, PROCEED INTO TRADE CENTRE DROP OFF AND LOAD.

RETURN BACK THE SAME ROUTE, DROP OFF AND LOAD.

7.1.1.2 DENNEBOOM/MAMELODI EAST TAXI RANK (Origin), CONSTANTIA PARK TEMPORARY ALLOCATED TAXI RANK (Destination) - GPTSHMATA1921(1001MY1205OE00052114)FROM DENNEBOOM/MAMELODI EAST TAXI RANK LOAD, PROCEED AND JOIN MASAKHANE ROAD, PROCEED AND JOIN SIMON VER MOOTEN ROAD DROP OFF AND LOAD, PROCEED AND TURN RIGHT INTO LYNWOOD ROAD DROP OFF AND LOAD, PROCEED AND TURN LEFT INTO GENERAL LOUIS BOTHA AVENUE DROP OFF AND LOAD, PROCEED STRAIGHT AND TURN LEFT INTO ATTER BURY ROAD DROP OFF AND LOAD, PROCEED TURN RIGHT INTO WINDSOR DRIVE DROP OFF AND LOAD, PROCEED AND TURN RIGHT INTO JAQUELINE STREET DROP OFF AND LOAD, PROCEED TURN LEFT INTO SERENE STREET DROP OFF AND LOAD, PROCEED AND TURN LEFT INTO SERENE STREET DROP OFF AND LOAD, PROCEED AND TURN LEFT INTO SERENE STREET DROP OFF AND LOAD, PROCEED AND TURN LEFT INTO DUVERNOY STREET DROP OFF AND LOAD, PROCEED STRAIGHT INTO CONSTANTIA PARK TEMPORARY ALLOCATED TAXI RANK DROP OFF AND LOAD.

RETURN BACK THE SAME ROUTE, DROP OFF AND LOAD.

7.1.1.2 DENNEBOOM/MAMELODI EAST TAXI RANK (Origin), ELARDUSPARK VIA MORELETA PARK TEMPORARY ALLOCATED TAXI RANK (Destination) - GPTSHMATA1922(1001MY1205MT00052115)FROM DENNEBOOM/MAMELODI EAST TAXI RANK LOAD, PROCEED AND JOIN MASAKHANE ROAD, PROCEED AND JOIN WATLOO ROAD, PROCEED AND JOIN WATER MEYER STREET DROP OFF AND LOAD, PROCEED AND TURN RIGHT INTO CUSSONIA STREET DROP OFF AND LOAD, PROCEED AND TURN LEFT INTO MEIRING NAUDE STREET DROP OFF AND LOAD, PROCEED AND CROSS LYNWOOD ROAD, PROCEED STRAIGHT INTO N1 SOUTH, PROCEED STRIAGHT AND TURN LEFT INTO DELMAS OFF RAMP, TURN RIGHT INTO ELARDUS PARK SHOPPING CENTRE DROP OFF AND LOAD.

RETURN BACK THE SAME ROUTE, DROP OFF AND LOAD.

290 No. 42580

7.1.1.2 DENNEBOOM/MAMELODI EAST TAXI RANK (Origin), WOODLOANDS/MORELETA EAST TEMPORARY ALLOCATED TAXI RANK (Destination) - GPTSHMATA1923(1001MY1205MW00052116)FROM DENNEBOOM/MAMELODI EAST TAXI RANK LOAD, PROCEED AND JOIN MASAKHANE ROAD, TURN LEFT INTO SIMON VER MOOTEN ROAD DROP OFF AND LOAD, PROCEED AND TURN LEFT INTO OLD PRETORIA ROAD DROP OFF AND LOAD, PROCEED TURN RIGHT INTO LIBERTAS ROAD DROP OFF AND LOAD, PROCEED TURN LEFT INTO STELLENBERG AVENUE DROP OFF AND LOAD, PROCEED AND TURN RIGHT INTO HANS STRYDOM ROAD DROP OFF AND LOAD, PROCEED AND TURN LEFT INTO OLYMPUS DRIVE DROP OFF AND LOAD, PROCEED AND JOIN DEVILLE BOIS MARVIL DRIVE DROP OFF AND LOAD, PROCEED AND PROCEED AND PROCEED BOULEVARD AND GOLF COURT DROP OFF AND LOAD, PROCEED STRAIGHT UPTO OLIVEWOOD CENTRE DROP OFF AND LOAD, PROCEED STRAIGHT UPTO ELARDUS PARK SHOPPING CENTRE DROP OFF AND LOAD.

RETURN BACK THE SAME ROUTE, DROP OFF AND LOAD.

7.1.1.3 DENNEBOOM/MAMELODI EAST TAXI RANK (Origin), ONBEKEND/WELBEKEND TEMPORARY ALLOCATED TAXI RANK (Destination) - GPTSHMATA1924(1001MY1205UD00052118)FROM DENNEBOOM/MAMELODI EAST TAXI RANK LOAD, PROCEED AND JOIN MASAKHANE ROAD, PROCEED AND JOIN SIMON VER MOOTEN ROAD DROP OFF AND LOAD, PROCEED AND TURN LEFT INTO LYWOOD ROAD DROP OFF AND LOAD, PROCEED AND TURN RIGHT INTO HANS STRYDOM ROAD DROP OFF AND LOAD, PROCEED AND TURN LEFT INTO GARSFONTEIN ROAD DROP OFF AND LOAD, PROCEED AND PASS PRETORIA EAST HOSPITAL DROP OFF AND LOAD, PASS WOODLANDS BOULEVARD, MOOIKLOOF, RIETFONTIEN, GROOTFONTEIN, TIERPOORT, PROCEED AND TURN LEFT INTO R25 TO BRONKHORSPRUIT, PROCEED AND TURN LEFT INTO M6(LYNWOOD ROAD) DROP OFF AND LOAD.

RETURN BACK THE SAME ROUTE, DROP OFF AND LOAD.

7.1.1.3 DENNEBOOM/MAMELODI EAST TAXI RANK (Origin), BROOKLYN TAXI RANK (Destination) -GPTSHMATA1925(1001MY1000L300052119)FROM DENNEBOOM/MAMELODI EAST TAXI RANK LOAD, PROCEED AND JOIN MASAKHANE ROAD, PROCEED AND JOIN SIMON VER MOOTEN ROAD DROP OFF AND LOAD, PROCEED AND TURN RIGHT INTO N4, TO PRETORIA, PROCEED AND TURN LEFT INTO GORDON ROAD DROP OFF AND LOAD, PROCEED AND JOIN DUNCAN ROAD DROP OFF AND LOAD, PROCEED UPTO BROOKLYN SHOPPING CENTRE TAXI RANK DROP OFF AND LOAD.

RETURN ROUTE:

FROM BROOKLYN SHOPPING CENTRE TAXI RANK LOAD, PROCEED INTO DUNCAN STREET, PROCEED AND TURN RIGHT INTO LYNWOOD ROAD DROP OFF AND LOAD, PROCEED AND TURN LEFT INTO LYNBURN ROAD DROP OFF AND LOAD, PROCEED TURN RIGHT INTO WATER MEYER STREET DROP OFF AND LOAD, PROCEED AND JOIN WATLOO ROAD, TURN LEFT INTO ZASM ROAD, PROCEED STRAIGHT INTO DENNEBOOM/MAMELODI EAST TAXI RANK.

7.1.1.3 DENNEBOOM/MAMELODI EAST TAXI RANK (Origin), CENTURION TAXI RANK (Destination) -GPTSHMATA1926(1001MY1001KT00052120)FROM DENNEBOOM/MAMELODI EAST MAIN TAXI RANK, LOAD, PROCEED INTO MASAKHANE ROAD, PROCEED INTO WATLOO ROAD, PROCEED INTO WATERMEYER ROAD, PROCEED AND TURN RIGHT INTO N4 WEST, PROCEED ANDD TURN LEFT INTO N1 SOUTH, PROCEED AND OFFRAMP LEFT INTO JOHN VOSTER DRIVE, PROCEED AND TURN RIGHT INTO LENCHEN AVENUE, TURN LEFT INTO SOUTH STREET, TURN LEFT INTO CENTURION MAIN TAXI RANK, OFFLOAD AND LOAD.

RETURN TRIP.

FROM CENTURION MAIN TAXI RANK, LOAD, TURN RIGHT INTO SOUTH STREET, PROCEED AND TURN RIGHT INTO HEUEEL STREET, PROCEED AND TURN LEFT INTO JOHN VOSTER DRIVE, PROCEED AND TURN LEFT INTO N1 NORTH, PROCEED AND TURN LEFT INTO N4 EAST, PROCEED AND TURN LEFT INTO WATERMEYER ROAD, PROCEED AINTO WATLOO ROAD, TURN LEFT INTO ZASM STREET, PROCEED AND TURN RIGHT INTO MASAKHANE ROAD, PROCEED AND ENTER DENNEBOOM STATION MAIN TAXI RANK, OFFLOAD AND LOAD,

7.1.1.3 DENNEBOOM/MAMELODI EAST TAXI RANK (Origin), MIDRAND/ALEXANDRA/SANDTON CITY (Destination) -GPTSHMATA1927(1001MY1001KO10052121)FROM DENNEBOOM/MAMELODI EAST MAIN TAXI RANK, LOAD, PROCEED INTO MASAKHANE ROAD, PROCEED INTO WATLOO ROAD, PROCEED STRAIGHT INTO WATERMEYER ROAD, PROCEED AND TURN RIGHT INTO N4 WEST, PROCEED AND TURN LEFT N1 SOUTH, PROCEED AND PASS CENTURION, PROCEED TURN LEFT INTO OLD JOHANNESBURG ROAD, PROCEED AND TURN RIGHT INTO BRAKFONTEIN ROAD, PROCEED AND TURN LEFT INTO OLD JOHANNESBURG ROAD, PROCEED AND TURN RIGHT INTO R562 WEST, TURN LEFT INTO NOORDWYK LEYER ROAD, PLROCEED AND TURN LEFT INTO VODACOM BOULEVARD, OFFLOAD ONLY, TURN BACK INTO BOULEVARD ROAD, PROCEED AND TURN LEFT INTO NOORDWYK LEYER ROAD, PROCEED AND TURN LEFT INTO NEW ROAD AVENUE, PROCEED AND TURN RIGHT INTO OLD PRETORIA MAIN ROAD, PROCEED AND TURN LEFT INTO SUID STREET, PROCEED INTO MIDRAND TAXI RANK, OFFLOAD ONLY, TURN RIGHT INTO SUID STREET, TURN LEFT INTO OLD PRETORIA MAIN ROAD, PROCEED AND TURN RIGHT INTO ALLENDALE ROAD, TURN LEFT INTO SUID STREET, PROCEED AND OFFRAMP LEFT INTO WOODMEAD ROAD, PROCEED AND TURN LEFT INTO WOODMEAD DRIVE, PROCEED AND TURN RIGHT INTO PRETORIA MAIN ROAD, PROCEED AND TURN LEFT INTO WATT AVENUE, PROCEED AND TURN LEFT INTO THIRD AVENUE, PROCEED INTO ALEXANDER MAIN TAXI RANK, OFFLOAD ONLY, PROCEED AND TURN RIGHT INTO THIRD AVENUE, PROCEED AND TURN LEFT INTO OLD PRETORIA MAIN ROAD, PROCEED AND TURN RIGHT INTO M85 (ARTRIGHT DRIVE), PROCEED AND TURN LEFT INTO KATHERINE AVENUE, TURN RIGHT SANDTON CITY MAIN TAXI RANK, OFFLOAD AND LOAD.

RETURN BACK USING SAME ROUTE.

7.1.1.3 DENNEBOOM/MAMELODI EAST TAXI RANK (Origin), HAMMANSKRAAL/KOPANONG MAIN TAXI RANK (Destination) - GPTSHMATA1928(1001MY1001N100052122)FROM DENNEBOOM STATION MAIN TAXI RANK, LOAD, TURN LEFT INTO TSAMAYA ROAD, PROCEED STRAIGHT INTO STORMVOEL STREET, PROCEED AND TURN RIGHT INTO N1 NORTH, PROCEED TURN LEFT AT WALLMANSTHAL OFF RAMP, TURN RIGHT INTO R101 NORTH, PROCEED AND CROSS DOUGLAS ROAD, PROCEED AND TURN LEFT INTO HAMMANSKRAAL/KOPANONG MAIN TAXI RANK.

FROM HAMMANSKRAAL KOPANONG MAIN TAXI RANK, LOAD, TURN RIGHT INTO HERMAN STREET, TURN RIGHT INTO R101, TURN LEFT TOWARDS WALLMANSTHAL ROAD, PROCEED AND TURN RIGHT INTO N1 SOUTH, PROCEED AND TURN LEFT INTO STORMVOEL/MAMELODI OFF RAMP, PROCEED AND TURN LEFT STORMVOEL ROAD, PROCEED AND TURN RIGHT INTO MASAKHANE ROAD, TURN RIGHT INTO ZASM STREET, PROCEE INTO DENNEBOOM MAIN TAXI RANK. OFFLOAD AND LOAD

7.1.1.3 DENNEBOOM STATION MAIN TAXI RANK (Origin), EKANGALA TEMPORARY ALLOCATED TAXI RANK (Destination) - GPTSHMATA1929(1001MY1201D410052123)FROM DENNEBOOM STATION LOAD, TURN RIGHT INTO TSAMAYA ROAD, PROCEED AND TURN LEFT INTO BAVIAAN ROAD,PROCEED AND RIGHT INTO CULLINAN ROAD, PROCEED AND PASS CULLINAN SHOPPING CENTRE, PROCEED AND TURN LEFT INTO BRONKORSPRUIT ROAD, PROCEED AND TURN RIGHT INTO EKANGALA TAXI RANK, OFFLOAD AND LOAD.

RETURN SAME ROUTE

7.1.1.3 DENNEBOOM/MAMELODI EAST TAXI RANK (Origin), WONDERBOOM STATION/WONDERPARK/ROSSLYN (Destination) - GPTSHMATA1931(1001MY1000N800052124)FROM DENNEBOOM/MAMELODI EAST TAXI RANK LOAD, INTO TSAMAYA ROAD PROCEED AND JOIN STORMVOEL PROCEED TURN RIGHT INTO N1 TO PIETERSBURG PROCEED TURN LEFT INTO ZAMBESI DRIVE PROCEED PASS KOLONADE, SINOVILLE PROCEED AND TURN RIGHT INTO LAVENDER ROAD, TURN LEFT INTO ONDERSTEPOORT ROAD TURN LEFT INTO M1 TO PRETORIA PROCEED UPTO WONDERBOOM STATION DROP OFF AND LOAD, TURN RIGHT INTO RACHEL DE BEER STREET PROCEED PASS THERESA PARK DROP OFF, PROCEED ON RACHEL DE BEER, PROCEED AND JOIN BRITS ROAD, CROSS OVER (R80) MABOPANE HIGHWAY TURN RIGHT INTO HEINRICH AVENUE TURN RIGHT INTO WONDERPARK SHOPPING CENTRE DROP OFF AND LOAD, FROM WONDERPARK SHOPPING CENTRE TURN LEFT INTO HEINRICH AVENUE TURN LEFT INTO BRITS ROAD PROCEED AND TURN LEFT INTO R80 MABOPANE HIGHWAY PROCEED UNTIL AT ROSSLYN OFF RAMP TURN LEFT INTO BRITS ROAD PROCEED AND JOIN ROSSLYN ROAD INTO ROSSLYN SHOPPING CENTRE DROP OFF AND LOAD,

RETURN BACK SAME ROUTE TO WONDERBOOM STATION, TURN RIGHT INTO ONDERSTEPOORT ROAD PROCEED AND TURN RIGHT INTO LAVENDER ROAD PROCEED AND TURN LEFT INTO ZAMBESI ROAD PROCEED, PASS SINOVILLE, PASS KOLONADE PROCEED AND TURN RIGHT INTO N1 SOUTH PROCEED AND TURN LEFT INTO STORNVOEL / MAMELODI OFF RAMP PROCEED AND TURN LEFT STORMVOEL ROAD TURN RIGHT INTO MASAKHANE ROAD TURN RIGHT INTO ZASM STREET, TURN RIGHT INTO DENNEBOOM STATION DROP OFF.

7.1.1.3 DENNEBOOM/MAMELODI EAST TAXI RANK (Origin), WONDERBOOM STATION/WONDERPARK/ROSSLYN (Destination) - GPTSHMATA1931A1(1001MY1000N900052125)FROM DENNEBOOM/MAMELODI EAST TAXI RANK LOAD, INTO TSAMAYA ROAD PROCEED AND JOIN STORMVOEL PROCEED TURN RIGHT INTO N1 TO PIETERSBURG PROCEED TURN LEFT INTO ZAMBESI DRIVE PROCEED PASS KOLONADE, SINOVILLE PROCEED AND TURN RIGHT INTO LAVENDER ROAD, TURN LEFT INTO ONDERSTEPOORT, PROCEED AND PASS AKASIA, PROCEED AND JOIN BRITS ROAD PROCEED AND JOIN ROSSELYN ROAD, PROCEED STRAIGHT INTO ROSSLYN TAXI RANK DROP OFF AND LOAD.

RETURN BACK THE SAME ROUTE. DROP OFF AND LOAD.

7.1.1.3 DENNEBOOM/MAMELODI EAST TAXI RANK (Origin), TEMBISA OAKMOOR TAXI RANK (Destination) -GPTSHMATA1932(1001MY1001MK10052126)FROM DENNEBOOM/MAMELODI EAST TAXI RANK LOAD, PROCEED AND JOIN MASAKHANE ROAD, PROCEED AND JOIN WATLOO ROAD, PROCEED AND JOIN WATER MEYER ROAD, TURN RIGHT INTO N4 WEST, PROCEED AND TURN LEFT INTO N1 SOUTH, PROCEED TURN LEFT INTO JAN SMUTS OFF RAMP (R21) PROCEED AND TURN LEFT INTO OLIFANTSFONTEIN OFF RAMP, TURN RIGHT OLD KEMPTON PARK ROAD DROP OFF, PROCEED STRAIGHT AND TURN LEFT INTO OLD KEMPTON PARK DROP OFF ROAD, TURN RIGHT INTO TEMBISA SOUTH ROAD DROP OFF, PROCEED AND TURN LEFT INTO BRIAN MAZIBUKO STREET DROP OFF, PROCEED STRAIGHT INTO TEMBISA OAKMOOR TAXI RANK DROP OFF AND LOAD.

RETURN BACK THE SAME ROUTE.

- 7.1.1.3 DENNEBOOM/MAMELODI EAST TAXI RANK (Origin), Cullinan (Oak Ave & R513) (Destination) -GPTSH(MATA)1930(1001QA1000Q210120460)FROM DENNEBOOM/ MAMELODI EAST TAXI RANK LOAD, TURN RIGHT INTO TSAMAYA ROAD, PROCEED AND TURN LEFT INTO BAVIAAN ROAD, PROCEED AND RIGHT INTO CULLINAN ROAD, PROCEED STRAIGHT INTO CULLINAN SHOPPING CENTRE DROP OFF AND LOAD,AND RETURN BACK SAME ROUTE TO DENNEBOOM /MAMELODI EAST TAXI RANK.
- 7.1.1.4 DENNEBOOM/MAMELODI EAST TAXI RANK (Origin), TEMBISA OAKMOOR TAXI RANK (Destination) -GPTSHMATA1932A1(1001MY1001MK10052127)FROM DENNEBOOM/MAMELODI EAST TAXI RANK LOAD, PROCEED AND JOIN MASAKHANE ROAD, PROCEED AND JOIN WATLOO ROAD, PROCEED AND JOIN WATER MEYER ROAD, TURN RIGHT INTO N4 WEST, PROCEED AND TURN LEFT INTO N1 SOUTH, PROCEED TURN LEFT INTO BOTHA AVENUE, DROP OFF AT IRENE STATION, PROCEED AND JOIN IRENE ROAD, PROCEED STRAIGHT UNTIL AT OLIFANTS FONTEIN ROAD DROP OFF, PROCEED AND PASS TEMBISA HOSPITAL DROP OFF, PROCEED AND JOIN BRIAN MAZIBUKO STREET, PROCEED STRAIGHT INTO TEMBISA OAKMOOR TAXI RANK DROP OFF AND LOAD.

RETURN BACK THE SAME ROUTE.

7.1.1.4 DENNEBOOM STATION MAIN TAXI RANK (Origin), NELLMAPIUS\EXT1,2,3,4 (Destination) -GPTSHMATA1916(1001MY1001PO00052312)FROM DENNEBOOM STATION MAIN TAXI RANK .TURN LEFT INTO MASAKHANE ROAD,JOIN SIMON VERMOOTEN ROAD,DROP OFF AND LOAD,TURN LEFT INTO PRETORIA ROAD,TURN LEFT INTO LOV DRIVE AVENUE INTO NELLMAPIUS. DROP OFF AND LOAD.

RETURN BACK THE SAME ROUTES.

7.1.1.4 DENNEBOOM STATION MAIN TAXI RANK (Origin), DENNILTON MAIN TAXI RANK* (Destination) -GPSTH(MATA)1933 (1001MY10020G00170533)FROM DENNEBOOM/ MAMELODI EAST TAXI RANK LOAD, TURN RIGHT INTO TSAMAYA ROAD, PROCEED AND TURN LEFT INTO BAVIAAN ROAD, PROCEED STRAIGHT AND JOIN MOLOTO, PROCEED AND PASS MOLOTO VILLAGE, PROCEED AND TURN LEFT INTO KWAMHLANGA TAXI RANK, OFF LOAD AND RETURN BACK TO MOLOTO ROAD, PROCEED AND TURN RIGHT INTO DENNILTON ROAD, PROCEED AND OFFF LOAD AT MOTHETSI SHOPPING CENTER, PHILADELPHIA HOSPITAL, TURN RIGHT INTO VERINA ROAD, TURN LEFT INTO DENNILTON TAXI RANK, OFFLOAD AND LOAD.

RETURN BACK SAME ROUTE TO DENNEBOOM /MAMELODI EAST TAXI RANK.

7.1.1.4 DENNEBOOM\MAMELODI MAIN TAXI RANK (Origin), CENTURION TAXI RANK (Destination) -GPTSH(MATA)1935(1001P91001KT00170561)ALTERNATIVE: From N1 turn left into Rigel Avenue, turn right into Rigel Avenue proceed straight and turn left into Nepture street proceed and turn left into Orion street and turn right into Muskejaad street proceed turn right into Cliff street proceed into Skilpal street proceed and turn left into Elephant street proceed and turn left into Cliff street.

Proceed and off rand into Delmas Road turn right into Hans strydom proceed and join M10 Sunderland Ridge turn left into Kruger Avenue turn right into Hofmeyer turn left into Botha Avenue proceed and turn right into M19 Cantonment Road.

Proceed and join Rabie proceed and turn left into Jean Avenue proceed and turn right into Hendrick Verwoed Avenue. Proceed and turn left into Embarkment road proceed and turn right into Gordon Hood and turn left into Heuwel Avenue proceed and turn right into Mike Crawford street proceed into Centurion taxi rank. RETURN ROUTE FROM CENTURION TO MAMELODI

Nellmapius to John Voster

From Centurion main taxi rank proceed and turn right into South street proceed and turn right into Heuwel street proceed and turn left into John Voster proceed and turn left into Nellmapius road proceed straight pass R21 proceed and turn left into Delmas Road proceed and turn right into N1 north proceed and join N4 proceed and turn left into Water Meyer proceed and join Watloo Road proceed and turn right into Tsamaya Road, proceed and turn right into Denneboom main taxi rank.

7.1.1.4 Silverton (Old Pretoria Rd) (Origin), EASTLYN PLAZA MAIN TAXI RANK (Destination) -

GPTSH(MATA)1936(1000PH1001TZ00170565)From Silverton station on Moreleta street proceed straight towards west turn right into Dykor street proceed straight, turn left into Stormvoel street proceed straight turn right into Malgas road and turn left into East Lynn taxi rank. Drop off and load all the way.

B. From Silverton station on Moreleta street towards west proceed straight turn right into Cresswell street proceed turn

left into koedoespoort street proceed straight into Baviaanspoort road and turn left into Malgas street and turn left into East Lynn taxi tank. Drop off and load all the way.

7114 Silverton (Old Pretoria Rd) (Origin), Silverton (Old Pretoria Rd) (Destination) -

GPTSH(MATA)1937(1000PH1000PH00170570)FROM SILVERTON RAILWAY STATION TO AROUND SILVERTON AREA

From Silverton station on Moreleta street towards west proceed straight turn left into Cresswell street proceed turn right into Pretoria Road proceed straight turn left into Cussonia street proceed straight turn left into Onida street proceed join Fakkel street proceed straight turn left into Moreleta street to Silverton station load and off load. Drop off and load all the way

B. From Silverton station on Moreleta street toward west into Dykor street proceed straight turn left into Pretoria street proceed and turn right into Fakkel street proceed and turn left into President street proceed straight turn left into Van wyk street proceed straight turn left into Jansmyn street proceed and turn right into Fountain street proceed turn left into Moreleta street. Proceed up to Silverton station informal taxi rank, drop off and load all the way.

7.1.1.4

DENNEBOOM/MAMELODI EAST TAXI RANK (Origin), SOSHANGUVE (SOSHANGUVE) (Destination) -GPTSH(MATA)1936A(1001QA1000MW00170899)From Denneboom Taxi Rank in Mamelodi via Stormvoel Road into N1 High way join to Bakwena Platinum Road- join Mabopane High Way (R80) - join Commissioner Street- proceed and turn right into Buitekant Street - proceed and turn left into Rietgat Taxi Rank and back to Mamelodi using the same route off loading only.

From Rietgat Taxi rank in Soshanguve- turn right into Buitekant Street- proceed into Commissioner Street - join Mabopane High Way (R80) join Bakwena Platinum Road join N1 High Way into Stormvoel Road turn right into Denneboom Taxi rank off loading only and return back to Soshanguve using the same route. ALTERNATIVE ROUTE

From Denneboom Taxi Rank in Mamelodi turn left into Stormvoel road, proceed with Stormvoel road, turn right into N1 Pietersburg High Way proceed and turn left into Walmanstal R163 road proceed and turn right into Hammanskraal R101 road, turn right into Rooival R101 road proceed and turn right into Soutpans M35 road, proceed and turn left into Soshanguve road and turn right into Commissioner road proceed and turn right into Buitekant Street proceed and turn left into Rietgat Taxi Rank in Soshanguve and return using the same route(back to denneboom taxi rank) in Mamelodi.

- 7.1.1.4 MAMELODI EAST TEMPORARY ALLOCATED TAXI RANK (Origin), ROSSLYN MAIN TAXI RANK (Destination) -GPTSH(MATA)1931A1(10024D1001Q600170903)From Mamelodi East informal Taxi Rank join Baviaan Road proceed and turn left into Zambezi/ cullinan Road proceed, drop and load at Baviaanspoort, kameeldrift, Zambezi Shopping mall, kolonade. Sinoville proceed and turn right into Lavender road, turn left into Onderstepport, proceed and pass Akasia proceed and join Brits Road proceed and join Rosslyn road proceed and turn left into Rosslyn Shopping Centre proceed and turn left into Rosslyn Taxi Rank drop and load all the way.
- 7.1.1.4 DENNEBOOM\MAMELODI MAIN TAXI RANK (Origin), DE LA REY (Lyttleton Manor) (Destination) -

GPTSH(MATA)1938(1001P91372YD00170574)ALTERNATIVE

From Denneboom - Simon Ver Mooten turn left proceed - drop and load on corner Hans Strydom (M10) and R104 (Bronkhorstpruit) proceed straight drop and load into Mooiplaas A.H. proceed into Pienaarspoort A.H. area drop and load proceed and turn right on R515 (R25) Kempton park.

Proceed into Bapsfontein A.H. Road. Proceed drop & load in Donkerhoek A.H. area proceed drop/load in Boschkop A.H. area proceed drop/load in Kanana informal settlement area.

Proceed and turn left into R25 drop/load on Rietfontein A.H. area proceed drop/load in Dorstfontein A.H. area proceed drop/load in Vaalbank A.H. area. Proceed and turn left into Dela Ray street proceed turn right into Lamhan street informal taxi rank

Return the same route drop off and load all the way.

RETURN ROUTE

From Onbekend informal taxi rank proceed straight on R25 Bronkhorstpruit Road proceed and pass corner M6 and R25 informal taxi rank proceed on R25 north and turn left into R515 (R25) proceed and turn left into R104 proceed and turn right into Hans Strydom proceed into Mamelodi East taxi rank drop off and load all the way.

7.1.1.4 DENNEBOOM STATION MAIN TAXI RANK (Origin), Ga-Kgapane (Duiwelskloof) (Destination) -

GPTSH(MATA)1939(1001MY1208Q810278267)DENNEBOOM /MAMELODI EAST TAXI RANK. GA-KGAPANE MAIN TAXI RANK FROM DENNEBOOM/MAMELODI EAST TAXI RANK, LOAD, TURN LEFT INTO TSAMAYA ROAD. PROCEED STRAIGHT AND JOIN STORMVOEL ROAD, TURN RIGHT INTO N1 NORTH, OFFRAMP INTO TZANEEN ROAD, PROCEED AND PASS PIETERSBURG, TURN RIGHT INTO SOLOMON DALE ROAD, PROCEED AND PASS MOEKETSI RAILWAY STATION, JOIN DUIWELKLOOF ROAD, TURN LEFT INTO MODJADJI DRIVE . TURN LEFT INTO GA-KGAPANE MAIN TAXI RANK. OFF-LOAD AND LOAD. RETURN BACK SAME ROUTE TO DENNEBOOM /MAMELODI EAST TAXI RANK.

1) AOGPGP0127084 2) MASHIENYANE JANE PHAAHLA		3) 3656 RIKHOTSO STREET, PHOMOLONG SECTION,
9	5703130854080	EKURHULENI, 1632 MAMELODI AMALGAMATED
		TAXI ASSOCIATION
not available	New OL	5) 1 x 15 (Seating)
6)		Gazette Number: GPGTSHW913 (16 Jul 2019)

- 7.1.) Proposed List of Routes
- 7.1.1.) Minibus taxi-type service
- 7.1.1.1. DENNEBOOM\MAMELODI MAIN TAXI RANK (Origin), DE LA REY (Lyttleton Manor) (Destination) -GPTSH(MATA)1938(1001P91372YD00170574)ALTERNATIVE

From Denneboom – Simon Ver Mooten turn left proceed – drop and load on corner Hans Strydom (M10) and R104 (Bronkhorstpruit) proceed straight drop and load into Mooiplaas A.H. proceed into Pienaarspoort A.H. area drop and load proceed and turn right on R515 (R25) Kempton park.

Proceed into Bapsfontein A.H. Road. Proceed drop & load in Donkerhoek A.H. area proceed drop/load in Boschkop A.H. area proceed drop/load in Kanana informal settlement area.

Proceed and turn left into R25 drop/load on Rietfontein A.H. area proceed drop/load in Dorstfontein A.H. area proceed drop/load in Vaalbank A.H. area. Proceed and turn left into Dela Ray street proceed turn right into Lamhan street informal taxi rank.

Return the same route drop off and load all the way.

RETURN ROUTE

From Onbekend informal taxi rank proceed straight on R25 Bronkhorstpruit Road proceed and pass corner M6 and R25 informal taxi rank proceed on R25 north and turn left into R515 (R25) proceed and turn left into R104 proceed and turn right into Hans Strydom proceed into Mamelodi East taxi rank drop off and load all the way.

7.1.1.2. DENNEBOOM/MAMELODI EAST TAXI RANK (Origin), SOSHANGUVE (SOSHANGUVE) (Destination) -GPTSH(MATA)1936A(1001QA1000MW00170899)From Denneboom Taxi Rank in Mamelodi via Stormvoel Road into N1 High way join to Bakwena Platinum Road- join Mabopane High Way (R80) – join Commissioner Street- proceed and turn right into Buitekant Street – proceed and turn left into Rietgat Taxi Rank and back to Mamelodi using the same route off loading only.

From Rietgat Taxi rank in Soshanguve- turn right into Buitekant Street- proceed into Commissioner Street – join Mabopane High Way (R80) join Bakwena Platinum Road join N1 High Way into Stormvoel Road turn right into Denneboom Taxi rank off loading only and return back to Soshanguve using the same route. ALTERNATIVE ROUTE

From Denneboom Taxi Rank in Mamelodi turn left into Stormvoel road, proceed with Stormvoel road, turn right into N1 Pietersburg High Way proceed and turn left into Walmanstal R163 road proceed and turn right into Hammanskraal R101 road, turn right into Rooival R101 road proceed and turn right into Soutpans M35 road, proceed and turn left into Soshanguve road and turn right into Commissioner road proceed and turn right into Buitekant Street proceed and turn left into Rietgat Taxi Rank in Soshanguve and return using the same route(back to denneboom taxi rank) in Mamelodi.

- 7.1.1.3. MAMELODI EAST TEMPORARY ALLOCATED TAXI RANK (Origin), ROSSLYN MAIN TAXI RANK (Destination) -GPTSH(MATA)1931A1(10024D1001Q600170903)From Mamelodi East informal Taxi Rank join Baviaan Road proceed and turn left into Zambezi/ cullinan Road proceed, drop and load at Baviaanspoort, kameeldrift, Zambezi Shopping mall, kolonade, Sinoville proceed and turn right into Lavender road, turn left into Onderstepoort, proceed and pass Akasia proceed and join Brits Road proceed and join Rosslyn road proceed and turn left into Rosslyn Shopping Centre proceed and turn left into Rosslyn Taxi Rank drop and load all the way.
- 7.1.1.4. DENNEBOOM STATION MAIN TAXI RANK (Origin), Ga-Kgapane (Duiwelskloof) (Destination) -GPTSH(MATA)1939(1001MY1208Q810278267)DENNEBOOM /MAMELODI EAST TAXI RANK. GA-KGAPANE MAIN TAXI RANK FROM DENNEBOOM/MAMELODI EAST TAXI RANK, LOAD, TURN LEFT INTO TSAMAYA ROAD, PROCEED STRAIGHT AND JOIN STORMVOEL ROAD, TURN RIGHT INTO N1 NORTH, OFFRAMP INTO TZANEEN ROAD, PROCEED AND PASS PIETERSBURG, TURN RIGHT INTO SOLOMON DALE ROAD, PROCEED AND PASS MOEKETSI RAILWAY STATION, JOIN DUIWELKLOOF ROAD, TURN LEFT INTO MODJADJI DRIVE , TURN LEFT INTO GA-KGAPANE MAIN TAXI RANK. OFF-LOAD AND LOAD. RETURN BACK SAME ROUTE TO DENNEBOOM /MAMELODI EAST TAXI RANK.

7.1.1.5. Silverton (Old Pretoria Rd) (Origin), EASTLYN PLAZA MAIN TAXI RANK (Destination) -GPTSH(MATA)1936(1000PH1001TZ00170565)From Silverton station on Moreleta street proceed straight towards west turn right into Dykor street proceed straight, turn left into Stormvoel street proceed straight turn right into Malgas road and turn left into East Lynn taxi rank. Drop off and load all the way.
B. From Silverton station on Moreleta street towards west proceed straight turn right into Cresswell street proceed turn left into koedoespoort street proceed straight into Baviaanspoort road and turn left into Malgas street and turn left into East Lynn taxi tank. Drop off and load all the way.

 7.1.1.6. Silverton (Old Pretoria Rd) (Origin), Silverton (Old Pretoria Rd) (Destination) -GPTSH(MATA)1937(1000PH1000PH00170570)FROM SILVERTON RAILWAY STATION TO AROUND SILVERTON AREA
 From Silverton station on Moreleta street towards west proceed straight turn left into Cresswell street proceed turn right into Pretoria Road proceed straight turn left into Cussonia street proceed straight turn left into Onida street proceed join

Fakkel street proceed straight turn left into Moreleta street to Silverton station load and off load. Drop off and load all the way.
B. From Silverton station on Moreleta street toward west into Dykor street proceed straight turn left into Pretoria street proceed and turn right into Fakkel street proceed and turn left into President street proceed straight turn left into Van wyk street proceed straight turn left into Jansmyn street proceed and turn right into Fountain street proceed turn left into Moreleta street proceed and turn left into Fountain street proceed turn left into Moreleta street proceed and turn right into Fountain street proceed turn left into Moreleta street.

7.1.1.7. DENNEBOOM STATION MAIN TAXI RANK (Origin), DENNILTON MAIN TAXI RANK* (Destination) -GPSTH(MATA)1933 (1001MY10020G00170533)FROM DENNEBOOM/ MAMELODI EAST TAXI RANK LOAD, TURN RIGHT INTO TSAMAYA ROAD, PROCEED AND TURN LEFT INTO BAVIAAN ROAD, PROCEED STRAIGHT AND JOIN MOLOTO, PROCEED AND PASS MOLOTO VILLAGE, PROCEED AND TURN LEFT INTO KWAMHLANGA TAXI RANK, OFF LOAD AND RETURN BACK TO MOLOTO ROAD, PROCEED AND TURN RIGHT INTO DENNILTON ROAD, PROCEED AND OFFF LOAD AT MOTHETSI SHOPPING CENTER, PHILADELPHIA HOSPITAL, TURN RIGHT INTO VERINA ROAD, TURN LEFT INTO DENNILTON TAXI RANK, OFFLOAD AND LOAD.

RETURN BACK SAME ROUTE TO DENNEBOOM /MAMELODI EAST TAXI RANK.

7.1.1.8. DENNEBOOM\MAMELODI MAIN TAXI RANK (Origin), CENTURION TAXI RANK (Destination) -

GPTSH(MATA)1935(1001P91001KT00170561)ALTERNATIVE: From N1 turn left into Rigel Avenue, turn right into Rigel Avenue proceed straight and turn left into Nepture street proceed and turn left into Orion street and turn right into Muskejaad street proceed turn right into Cliff street proceed into Skilpal street proceed and turn left into Elephant street proceed and turn left into Cliff street.

Proceed and off rand into Delmas Road turn right into Hans strydom proceed and join M10 Sunderland Ridge turn left into Kruger Avenue turn right into Hofmeyer turn left into Botha Avenue proceed and turn right into M19 Cantonment Road.

Proceed and join Rabie proceed and turn left into Jean Avenue proceed and turn right into Hendrick Verwoed Avenue. Proceed and turn left into Embarkment road proceed and turn right into Gordon Hood and turn left into Heuwel Avenue proceed and turn right into Mike Crawford street proceed into Centurion taxi rank.

RETURN ROUTE FROM CENTURION TO MAMELODI

Nellmapius to John Voster.

From Centurion main taxi rank proceed and turn right into South street proceed and turn right into Heuwel street proceed and turn left into John Voster proceed and turn left into Nellmapius road proceed straight pass R21 proceed and turn left into Delmas Road proceed and turn right into N1 north proceed and join N4 proceed and turn left into Water Meyer proceed and join Watloo Road proceed and turn right into Tsamaya Road, proceed and turn right into Denneboom main taxi rank.

7.1.1.9. DENNEBOOM STATION MAIN TAXI RANK (Origin), NELLMAPIUS\EXT1,2,3,4 (Destination) -GPTSHMATA1916(1001MY1001PO00052312)FROM DENNEBOOM STATION MAIN TAXI RANK .TURN LEFT INTO MASAKHANE ROAD,JOIN SIMON VERMOOTEN ROAD,DROP OFF AND LOAD,TURN LEFT INTO PRETORIA ROAD,TURN LEFT INTO LOV DRIVE AVENUE INTO NELLMAPIUS. DROP OFF AND LOAD.

RETURN BACK THE SAME ROUTES.

- 7.1.1.1 DENNEBOOM/MAMELODI EAST TAXI RANK (Origin), Cullinan (Oak Ave & R513) (Destination) -GPTSH(MATA)1930(1001QA1000Q210120460)FROM DENNEBOOM/ MAMELODI EAST TAXI RANK LOAD, TURN RIGHT INTO TSAMAYA ROAD, PROCEED AND TURN LEFT INTO BAVIAAN ROAD, PROCEED AND RIGHT INTO CULLINAN ROAD, PROCEED STRAIGHT INTO CULLINAN SHOPPING CENTRE DROP OFF AND LOAD, AND RETURN BACK SAME ROUTE TO DENNEBOOM /MAMELODI EAST TAXI RANK.
- 7.1.1.1 DENNEBOOM/MAMELODI EAST TAXI RANK (Origin), TEMBISA OAKMOOR TAXI RANK (Destination) -GPTSHMATA1932(1001MY1001MK10052126)FROM DENNEBOOM/MAMELODI EAST TAXI RANK LOAD, PROCEED AND JOIN MASAKHANE ROAD, PROCEED AND JOIN WATLOO ROAD, PROCEED AND JOIN WATER MEYER ROAD, TURN RIGHT INTO N4 WEST, PROCEED AND TURN LEFT INTO N1 SOUTH, PROCEED TURN LEFT INTO JAN SMUTS OFF RAMP (R21) PROCEED AND TURN LEFT INTO OLIFANTSFONTEIN OFF RAMP, TURN RIGHT OLD KEMPTON PARK ROAD DROP OFF, PROCEED STRAIGHT AND TURN LEFT INTO OLD KEMPTON PARK DROP OFF ROAD, TURN RIGHT INTO TEMBISA SOUTH ROAD DROP OFF, PROCEED AND TURN LEFT INTO BRIAN MAZIBUKO STREET DROP OFF, PROCEED STRAIGHT INTO TEMBISA OAKMOOR TAXI RANK DROP OFF AND LOAD.

RETURN BACK THE SAME ROUTE.

7.1.1.1 DENNEBOOM/MAMELODI EAST TAXI RANK (Origin), TEMBISA OAKMOOR TAXI RANK (Destination) -GPTSHMATA1932A1(1001MY1001MK10052127)FROM DENNEBOOM/MAMELODI EAST TAXI RANK LOAD, PROCEED AND JOIN MASAKHANE ROAD, PROCEED AND JOIN WATLOO ROAD, PROCEED AND JOIN WATER MEYER ROAD, TURN RIGHT INTO N4 WEST, PROCEED AND TURN LEFT INTO N1 SOUTH, PROCEED TURN LEFT INTO BOTHA AVENUE, DROP OFF AT IRENE STATION, PROCEED AND JOIN IRENE ROAD, PROCEED STRAIGHT UNTIL AT OLIFANTS FONTEIN ROAD DROP OFF, PROCEED AND PASS TEMBISA HOSPITAL DROP OFF, PROCEED AND JOIN BRIAN MAZIBUKO STREET, PROCEED STRAIGHT INTO TEMBISA OAKMOOR TAXI RANK DROP OFF AND LOAD.

RETURN BACK THE SAME ROUTE.

7.1.1.1 DENNEBOOM/MAMELODI EAST TAXI RANK (Origin), WONDERBOOM STATION/WONDERPARK/ROSSLYN (Destination) - GPTSHMATA1931(1001MY1000N800052124)FROM DENNEBOOM/MAMELODI EAST TAXI RANK LOAD, INTO TSAMAYA ROAD PROCEED AND JOIN STORMVOEL PROCEED TURN RIGHT INTO N1 TO PIETERSBURG PROCEED TURN LEFT INTO ZAMBESI DRIVE PROCEED PASS KOLONADE, SINOVILLE PROCEED AND TURN RIGHT INTO LAVENDER ROAD, TURN LEFT INTO ONDERSTEPOORT ROAD TURN LEFT INTO M1 TO PRETORIA PROCEED UPTO WONDERBOOM STATION DROP OFF AND LOAD, TURN RIGHT INTO RACHEL DE BEER STREET PROCEED PASS THERESA PARK DROP OFF, PROCEED ON RACHEL DE BEER, PROCEED AND JOIN BRITS ROAD, CROSS OVER (R80) MABOPANE HIGHWAY TURN RIGHT INTO HEINRICH AVENUE TURN RIGHT INTO WONDERPARK SHOPPING CENTRE DROP OFF AND LOAD, FROM WONDERPARK SHOPPING CENTRE TURN LEFT INTO HEINRICH AVENUE TURN LEFT INTO BRITS ROAD PROCEED AND TURN LEFT INTO R80 MABOPANE HIGHWAY PROCEED UNTIL AT ROSSLYN OFF RAMP TURN LEFT INTO BRITS ROAD PROCEED AND JOIN ROSSLYN ROAD INTO ROSSLYN SHOPPING CENTRE DROP OFF AND LOAD,

RETURN BACK SAME ROUTE TO WONDERBOOM STATION, TURN RIGHT INTO ONDERSTEPOORT ROAD PROCEED AND TURN RIGHT INTO LAVENDER ROAD PROCEED AND TURN LEFT INTO ZAMBESI ROAD PROCEED, PASS SINOVILLE, PASS KOLONADE PROCEED AND TURN RIGHT INTO N1 SOUTH PROCEED AND TURN LEFT INTO STORNVOEL / MAMELODI OFF RAMP PROCEED AND TURN LEFT STORMVOEL ROAD TURN RIGHT INTO MASAKHANE ROAD TURN RIGHT INTO ZASM STREET, TURN RIGHT INTO DENNEBOOM STATION DROP OFF.

7.1.1.1 DENNEBOOM/MAMELODI EAST TAXI RANK (Origin), WONDERBOOM STATION/WONDERPARK/ROSSLYN (Destination) - GPTSHMATA1931A1(1001MY1000N900052125)FROM DENNEBOOM/MAMELODI EAST TAXI RANK LOAD, INTO TSAMAYA ROAD PROCEED AND JOIN STORMVOEL PROCEED TURN RIGHT INTO N1 TO PIETERSBURG PROCEED TURN LEFT INTO ZAMBESI DRIVE PROCEED PASS KOLONADE, SINOVILLE PROCEED AND TURN RIGHT INTO LAVENDER ROAD, TURN LEFT INTO ONDERSTEPOORT, PROCEED AND PASS AKASIA, PROCEED AND JOIN BRITS ROAD PROCEED AND JOIN ROSSELYN ROAD, PROCEED STRAIGHT INTO ROSSLYN TAXI RANK DROP OFF AND LOAD.

RETURN BACK THE SAME ROUTE. DROP OFF AND LOAD.

7.1.1.1 DENNEBOOM/MAMELODI EAST TAXI RANK (Origin), HAMMANSKRAAL/KOPANONG MAIN TAXI RANK (Destination) - GPTSHMATA1928(1001MY1001N100052122)FROM DENNEBOOM STATION MAIN TAXI RANK, LOAD, TURN LEFT INTO TSAMAYA ROAD, PROCEED STRAIGHT INTO STORMVOEL STREET, PROCEED AND TURN RIGHT INTO N1 NORTH, PROCEED TURN LEFT AT WALLMANSTHAL OFF RAMP, TURN RIGHT INTO R101 NORTH, PROCEED AND CROSS DOUGLAS ROAD, PROCEED AND TURN LEFT INTO HAMMANSKRAAL/KOPANONG MAIN TAXI RANK.

FROM HAMMANSKRAAL KOPANONG MAIN TAXI RANK, LOAD, TURN RIGHT INTO HERMAN STREET, TURN RIGHT INTO R101, TURN LEFT TOWARDS WALLMANSTHAL ROAD, PROCEED AND TURN RIGHT INTO N1 SOUTH, PROCEED AND TURN LEFT INTO STORMVOEL/MAMELODI OFF RAMP, PROCEED AND TURN LEFT STORMVOEL ROAD, PROCEED AND TURN RIGHT INTO MASAKHANE ROAD, TURN RIGHT INTO ZASM STREET, PROCEE INTO DENNEBOOM MAIN TAXI RANK. OFFLOAD AND LOAD

7.1.1.1 DENNEBOOM STATION MAIN TAXI RANK (Origin), EKANGALA TEMPORARY ALLOCATED TAXI RANK (Destination) - GPTSHMATA1929(1001MY1201D410052123)FROM DENNEBOOM STATION LOAD, TURN RIGHT INTO TSAMAYA ROAD, PROCEED AND TURN LEFT INTO BAVIAAN ROAD,PROCEED AND RIGHT INTO CULLINAN ROAD, PROCEED AND PASS CULLINAN SHOPPING CENTRE, PROCEED AND TURN LEFT INTO BRONKORSPRUIT ROAD, PROCEED AND TURN RIGHT INTO EKANGALA TAXI RANK, OFFLOAD AND LOAD.

RETURN SAME ROUTE

7.1.1.1 DENNEBOOM/MAMELODI EAST TAXI RANK (Origin), CENTURION TAXI RANK (Destination) -GPTSHMATA1926(1001MY1001KT00052120)FROM DENNEBOOM/MAMELODI EAST MAIN TAXI RANK, LOAD, PROCEED INTO MASAKHANE ROAD, PROCEED INTO WATLOO ROAD, PROCEED INTO WATERMEYER ROAD, PROCEED AND TURN RIGHT INTO N4 WEST, PROCEED ANDD TURN LEFT INTO N1 SOUTH, PROCEED AND OFFRAMP LEFT INTO JOHN VOSTER DRIVE, PROCEED AND TURN RIGHT INTO LENCHEN AVENUE, TURN LEFT INTO SOUTH STREET, TURN LEFT INTO CENTURION MAIN TAXI RANK, OFFLOAD AND LOAD.

RETURN TRIP.

FROM CENTURION MAIN TAXI RANK, LOAD, TURN RIGHT INTO SOUTH STREET, PROCEED AND TURN RIGHT INTO HEUEEL STREET, PROCEED AND TURN LEFT INTO JOHN VOSTER DRIVE, PROCEED AND TURN LEFT INTO N1 NORTH, PROCEED AND TURN LEFT INTO N4 EAST, PROCEED AND TURN LEFT INTO WATERMEYER ROAD, PROCEED AINTO WATLOO ROAD, TURN LEFT INTO ZASM STREET, PROCEED AND TURN RIGHT INTO MASAKHANE ROAD, PROCEED AND ENTER DENNEBOOM STATION MAIN TAXI RANK, OFFLOAD AND LOAD,

7.1.1.1 DENNEBOOM/MAMELODI EAST TAXI RANK (Origin), MIDRAND/ALEXANDRA/SANDTON CITY (Destination) GPTSHMATA1927(1001MY1001KO10052121)FROM DENNEBOOM/MAMELODI EAST MAIN TAXI RANK, LOAD, PROCEED INTO MASAKHANE ROAD, PROCEED INTO WATLOO ROAD, PROCEED STRAIGHT INTO WATERMEYER ROAD, PROCEED AND TURN RIGHT INTO N4 WEST, PROCEED AND TURN LEFT N1 SOUTH, PROCEED AND PASS CENTURION. PROCEED TURN LEFT INTO OLD JOHANNESBURG ROAD. PROCEED AND TURN RIGHT INTO BRAKFONTEIN ROAD, PROCEED AND TURN LEFT INTO OLD JOHANNESBURG ROAD, PROCEED AND TURN RIGHT INTO R562 WEST, TURN LEFT INTO NOORDWYK LEYER ROAD, PLROCEED AND TURN LEFT INTO VODACOM BOULEVARD, OFFLOAD ONLY, TURN BACK INTO BOULEVARD ROAD, PROCEED AND TURN LEFT INTO NOORDWYK LEYER ROAD, PROCEED AND TURN LEFT INTO NEW ROAD AVENUE, PROCEED AND TURN RIGHT INTO OLD PRETORIA MAIN ROAD, PROCEED AND TURN LEFT INTO SUID STREET, PROCEED INTO MIDRAND TAXI RANK, OFFLOAD ONLY, TURN RIGHT INTO SUID STREET, TURN LEFT INTO OLD PRETORIA MAIN ROAD, PROCEED AND TURN RIGHT INTO ALLENDALE ROAD, TURN LEFT MI SOUTH, PROCEED AND OFFRAMP LEFT INTO WOODMEAD ROAD, PROCEED AND TURN LEFT INTO WOODMEAD DRIVE, PROCEED AND TURN RIGHT INTO PRETORIA MAIN ROAD, PROCEED AND TURN LEFT INTO WATT AVENUE, PROCEED AND TURN LEFT INTO THIRD AVENUE, PROCEED INTO ALEXANDER MAIN TAXI RANK, OFFLOAD ONLY, PROCEED AND TURN RIGHT INTO THIRD AVENUE, PROCEED AND TURN LEFT INTO OLD PRETORIA MAIN ROAD, PROCEED AND TURN RIGHT INTO M85 (ARTRIGHT DRIVE), PROCEED AND TURN LEFT INTO KATHERINE AVENUE, TURN RIGHT SANDTON CITY MAIN TAXI RANK, OFFLOAD AND LOAD.

RETURN BACK USING SAME ROUTE.

7.1.1.1 DENNEBOOM/MAMELODI EAST TAXI RANK (Origin), ONBEKEND/WELBEKEND TEMPORARY ALLOCATED TAXI RANK (Destination) - GPTSHMATA1924(1001MY1205UD00052118)FROM DENNEBOOM/MAMELODI EAST TAXI RANK LOAD, PROCEED AND JOIN MASAKHANE ROAD, PROCEED AND JOIN SIMON VER MOOTEN ROAD DROP OFF AND LOAD, PROCEED AND TURN LEFT INTO LYWOOD ROAD DROP OFF AND LOAD, PROCEED AND TURN RIGHT INTO HANS STRYDOM ROAD DROP OFF AND LOAD, PROCEED AND TURN LEFT INTO GARSFONTEIN ROAD DROP OFF AND LOAD, PROCEED AND PASS PRETORIA EAST HOSPITAL DROP OFF AND LOAD, PASS WOODLANDS BOULEVARD, MOOIKLOOF, RIETFONTIEN, GROOTFONTEIN, TIERPOORT, PROCEED AND TURN LEFT INTO R25 TO BRONKHORSPRUIT, PROCEED AND TURN LEFT INTO M6(LYNWOOD ROAD) DROP OFF AND LOAD.

RETURN BACK THE SAME ROUTE, DROP OFF AND LOAD.

7.1.1.2 DENNEBOOM/MAMELODI EAST TAXI RANK (Origin), BROOKLYN TAXI RANK (Destination) -GPTSHMATA1925(1001MY1000L300052119)FROM DENNEBOOM/MAMELODI EAST TAXI RANK LOAD, PROCEED AND JOIN MASAKHANE ROAD, PROCEED AND JOIN SIMON VER MOOTEN ROAD DROP OFF AND LOAD, PROCEED AND TURN RIGHT INTO N4, TO PRETORIA, PROCEED AND TURN LEFT INTO GORDON ROAD DROP OFF AND LOAD, PROCEED AND JOIN DUNCAN ROAD DROP OFF AND LOAD, PROCEED UPTO BROOKLYN SHOPPING CENTRE TAXI RANK DROP OFF AND LOAD.

RETURN ROUTE:

FROM BROOKLYN SHOPPING CENTRE TAXI RANK LOAD, PROCEED INTO DUNCAN STREET, PROCEED AND TURN RIGHT INTO LYNWOOD ROAD DROP OFF AND LOAD, PROCEED AND TURN LEFT INTO LYNBURN ROAD DROP OFF AND LOAD, PROCEED TURN RIGHT INTO WATER MEYER STREET DROP OFF AND LOAD, PROCEED AND JOIN WATLOO ROAD, TURN LEFT INTO ZASM ROAD, PROCEED STRAIGHT INTO DENNEBOOM/MAMELODI EAST TAXI RANK.

7.1.1.2 DENNEBOOM/MAMELODI EAST TAXI RANK (Origin), ELARDUSPARK VIA MORELETA PARK TEMPORARY ALLOCATED TAXI RANK (Destination) - GPTSHMATA1922(1001MY1205MT00052115)FROM DENNEBOOM/MAMELODI EAST TAXI RANK LOAD, PROCEED AND JOIN MASAKHANE ROAD, PROCEED AND JOIN WATLOO ROAD, PROCEED AND JOIN WATER MEYER STREET DROP OFF AND LOAD, PROCEED AND TURN RIGHT INTO CUSSONIA STREET DROP OFF AND LOAD, PROCEED AND TURN LEFT INTO MEIRING NAUDE STREET DROP OFF AND LOAD, PROCEED AND CROSS LYNWOOD ROAD, PROCEED STRAIGHT INTO N1 SOUTH, PROCEED STRIAGHT AND TURN LEFT INTO DELMAS OFF RAMP, TURN RIGHT INTO ELARDUS PARK SHOPPING CENTRE DROP OFF AND LOAD.

RETURN BACK THE SAME ROUTE, DROP OFF AND LOAD.

7.1.1.2 DENNEBOOM/MAMELODI EAST TAXI RANK (Origin), WOODLOANDS/MORELETA EAST TEMPORARY ALLOCATED TAXI RANK (Destination) - GPTSHMATA1923(1001MY1205MW00052116)FROM DENNEBOOM/MAMELODI EAST TAXI RANK LOAD, PROCEED AND JOIN MASAKHANE ROAD, TURN LEFT INTO SIMON VER MOOTEN ROAD DROP OFF AND LOAD, PROCEED AND TURN LEFT INTO OLD PRETORIA ROAD DROP OFF AND LOAD, PROCEED TURN RIGHT INTO LIBERTAS ROAD DROP OFF AND LOAD, PROCEED TURN LEFT INTO STELLENBERG AVENUE DROP OFF AND LOAD, PROCEED AND TURN RIGHT INTO HANS STRYDOM ROAD DROP OFF AND LOAD, PROCEED AND TURN LEFT INTO OLYMPUS DRIVE DROP OFF AND LOAD, PROCEED AND JOIN DEVILLE BOIS MARVIL DRIVE DROP OFF AND LOAD, PROCEED AND PASS WOOD LANDS BOULEVARD AND GOLF COURT DROP OFF AND LOAD, PROCEED STRAIGHT UPTO OLIVEWOOD CENTRE DROP OFF AND LOAD, PROCEED STRAIGHT UPTO ELARDUS PARK SHOPPING CENTRE DROP OFF AND LOAD.

RETURN BACK THE SAME ROUTE, DROP OFF AND LOAD.

7.1.1.2 DENNEBOOM/MAMELODI EAST TAXI RANK (Origin), SILVERLAKE TEMORARY ALLOCATED TAXI RANK (Destination) - GPTSHMATA1920A1(1001MY1000MM00052113)FROM DENNEBOOM/MAMELODI EAST TAXI RANK LOAD, PROCEED INTO MASAKHANE ROAD, PROCEED AND JOIN SIMON VER MOOTEN ROAD DROP OFF AND LOAD, PROCEED AND TURN LEFT INTO OLD PRETORIA ROAD DROP OFF AND LOAD, PROCEED AND TURN RIGHT INTO LIBERTAS ROAD DROP OFF AND LOAD, PROCEED AND TURN LEFT INTO STELLENBERG ROAD DROP OFF AND LOAD, PROCEED AND PASS HANSDRIJDOM ROAD, PROCEED INTO TRADE CENTRE DROP OFF AND LOAD.

RETURN BACK THE SAME ROUTE, DROP OFF AND LOAD.

7.1.1.2 DENNEBOOM/MAMELODI EAST TAXI RANK (Origin), CONSTANTIA PARK TEMPORARY ALLOCATED TAXI RANK (Destination) - GPTSHMATA1921(1001MY1205OE00052114)FROM DENNEBOOM/MAMELODI EAST TAXI RANK LOAD, PROCEED AND JOIN MASAKHANE ROAD, PROCEED AND JOIN SIMON VER MOOTEN ROAD DROP OFF AND LOAD, PROCEED AND TURN RIGHT INTO LYNWOOD ROAD DROP OFF AND LOAD, PROCEED AND TURN LEFT INTO GENERAL LOUIS BOTHA AVENUE DROP OFF AND LOAD, PROCEED STRAIGHT AND TURN LEFT INTO ATTER BURY ROAD DROP OFF AND LOAD, PROCEED TURN RIGHT INTO WINDSOR DRIVE DROP OFF AND LOAD, PROCEED AND TURN RIGHT INTO JAQUELINE STREET DROP OFF AND LOAD, PROCEED TURN LEFT INTO SERENE STREET DROP OFF AND LOAD, PROCEED AND TURN LEFT INTO SERENE STREET DROP OFF AND LOAD, PROCEED AND TURN LEFT INTO ISIE SMUTS STREET DROP OFF AND LOAD, PROCEED AND TURN LEFT INTO DUVERNOY STREET DROP OFF AND LOAD, PROCEED STRAIGHT INTO CONSTANTIA PARK TEMPORARY ALLOCATED TAXI RANK DROP OFF AND LOAD.

RETURN BACK THE SAME ROUTE, DROP OFF AND LOAD.

7.1.1.2 DENNEBOOM/MAMELODI EAST TAXI RANK (Origin), ERASMUS KLOOF TAXI RANK (Destination) -GPTSHMATA1919(1001MY10011Q00052099)FROM DENNEBOOM/MAMELODI EAST TAXI RANK LOAD, PROCEED INTO MASAKHANE ROAD, TURN LEFT INTO SIMON VER MOOTEN ROAD DROP OFF AND LOAD, PROCEED STRAIGHT AND TURN LEFT INTO LYNWOOD ROAD DROP OFF AND LOAD, TURN RIGHT INTO HANS STRYDOM ROAD DROP OFF AND LOAD, PROCEED AND TURN LEFT INTO DELFY STREET DROP OFF AND LOAD, PROCEED AND TURN RIGHT INTO RUBEN STEIN ROAD DROP OFF AND LOAD, PROCEED STRAIGHT INTO ERASMUS KLOOF TAXI RANK DROP OFF AND LOAD.

RETURN BACK THE SAME ROUTE, AND DROPPING OFF AND LOAD.

7.1.1.2 DENNEBOOM/MAMELODI EAST TAXI RANK (Origin), SILVERLAKE TEMORARY ALLOCATED TAXI RANK (Destination) - GPTSHMATA1920(1001MY1000MM00052112)FROM DENNEBOOM/MAMELODI EAST TAXI RANK LOAD, PROCEED AND JOIN MASAKHANE ROAD, PROCEED AND JOIN SIMON VER MOOTEN ROAD DROP OFF AND LOAD, PROCEED AND TURN LEFT INTO LYNWOOD ROAD DROP OFF AND LOAD, PROCEED AND PASS HANSDRIJDOM ROAD, PROCEED STRAIGHT INTO SILVERLAKE TEMPORARY ALLOCATED TAXI RANK DROP OFF AND LOAD.

RETURN

FROM SILVERLAKE TEMPORARY ALLOCATED TAXI RANK LOAD, PROCEED AND JOIN LYNWOOD ROAD, PROCEED STRAIGHT AND TURN RIGHT INTO SIMON VER MOOTEN ROAD DROP OFF AND LOAD, PROCEED AND JOIN ZASAM STREET DROP OFF AND LOAD, PROCEED AND TURN RIGHT INTO MASAKHANE ROAD, PROCEED INTO DENNEBOOM/MAMELODI EAST TAXI RANK.

7.1.1.2 DENNEBOOM/MAMELODI EAST TAXI RANK (Origin), WATERKLOOF VIA HYPERAMA (INFORMALTAXI RANK) (Destination) - GPTSHMATA1917(1001MY1205O400052097)FROM DENNEBOOM/MAMELODI EAST TAXI RANK LOAD, PROCEED INTO MASAKHANE ROAD, DROP OFF AND LOAD PROCEED AND JOIN WATLOO ROAD, DROP OFF AND LOAD, PROCEED AND JOIN WATER MEYER STREET, DROP OFF AND LOAD, TURN LEFT INTO GLENWOOD ROAD, DROP OFF AND LOAD PROCEED AND TURN RIGHT INTO INGERSOL ROAD DROP OFF AND LOAD, PROCEED AND JOIN LOIS AVENUE DROP OFF AND LOAD, PROCEED STRAIGHT AND TURN RIGHT INTO HYPERAMA SHOPPING CENTRE DROP OFF AND LOAD.

RETURN BACK THE SAME ROUTE TO DENNEBOOM/ MAMELODI EAST TAXI RANK DROP OFF AND LOAD.

7.1.1.2 DENNEBOOM/MAMELODI EAST TAXI RANK (Origin), WATERKLOOF VIA LYNWOOD ROAD (BROOKLYN SHOPPING CENTRE) (Destination) - GPTSHMATA1918(1001MY1205O400052098)FROM DENNEBOOM/MAMELODI

EAST TAXI RANK LOAD, PROCEED INTO MASAKHANE ROAD, PROCEED AND JOIN WATLOO ROAD, PROCEED AND JOIN WATER MEYER ROAD DROP OFF AND LOAD, PROCEED AND JOIN LYNBURG STREET DROP OFF AND LOAD, PROCEED AND TURN LEFT INTO GLENWOOD ROAD DROP OFF AND LOAD, TURN RIGHT INTO LYNWOOD ROAD DROP OFF AND LOAD, PROCEED STRAIGHT AND TURN LEFT INTO DUNCAN ROAD DROP OFF AND LOAD, TURN LEFT INTO CROWN STREET DROP OFF AND LOAD, PROCEED AND TURN RIGHT INTO BROOKLYN SHOPPING CENTRE DROP OFF AND LOAD.

RETURN BACK THE SAME ROUTE, DROP OFF AND LOAD.

7.1.1.2 DENNEBOOM STATION MAIN TAXI RANK (Origin), SANDS\KUBONE TEMPORARY ALLOCATED TAXI RANK (Destination) - GPTSHMATA1914(1001MY138AP600052094)FROM DENNEBOOM STATION MAIN TAXI RANK .TURN LEFT INTO TSAMAYA ROAD ,TURN RIGHT INTO MAKHUBELA STREET,DROP OFF AND LOAD ,JOIN KUBONE STREET,PROCEED INTO H.M PITJE STREET,TURN LEFT INTO TSOMO STREET DROP OFF AND LOAD,PROCEED TO BALEBOGENG CENTRE,DROP OFF AND LOAD.

RETURN BACK USING THE SAME ROUTES.

7.1.1.3 DENNEBOOM STATION MAIN TAXI RANK (Origin), NEW ROAD\B3 TEMPORARY ALLOCATED TAXI RANK (Destination) - GPTSHMATA1915(1001MY13743Y00052095)FROM DENNEBOOM STATION MAIN TAXI RANK LOAD, TURN LEFT INTO TSAMAYA ROAD, TURN RIGHT INTO MAKHUBELA STREET, DROP OFF AND LOAD, TURN LEFT INTO SHABANGU STREET, DROP OFF AND LOAD, TURN RIGHT INTO SIBANDA STREET, DROP OFF AND LOAD, PROCEED AND TURN RIGHT INTO MASEHLE STREET, DROP OFF AND LOAD, TURN RIGHT INTO KUBONE STREET, DROP OFF AND LOAD,

RETURN

FROM KUBONE STREET, PROCEED INTO MAKHUBELA STREET, DROP OFF AND LOAD, PROCEED AND TURN LEFT INTO TSAMAYA ROAD, DROP OFF AND LOAD, TURN RIGHT INTO DENNEBOOM STATION MAIN TAXI RANK.DROP OFF AND LOAD.

- 7.1.1.3 DENNEBOOM STATION MAIN TAXI RANK (Origin), MAHUBE\EXT10\EXT17 TEMPORARY ALLOCATED TAXI RANK (Destination) - GPTSHMATA1912(1001MY1000NP00052081)FROM DENNEBOOM STATION MAIN TAXI RANK .TURN RIGHT INTO TSAMAYA ROAD PROCEED AND TURN RIGHT INTO MALULEKE STREET, JOIN HANS STRYDOM,TURN LEFT IN TSAMAYA ROAD PROCEED AND TURN LEFT INTO DENNEBOOM STATION MAIN TAXI RANK.
- 7.1.1.3 DENNEBOOM STATION MAIN TAXI RANK (Origin), SANDS\MASEKO TEMPORARY ALLOCATED TAXI RANK (Destination) - GPTSHMATA1913(1001MY138EEQ00052086)FROM DENNEBOOM STATION MAIN TAXI RANK .TURN RIGHT INTO TSAMAYA ROAD PROCEED AND TURN LEFT INTO DR REBEIRO DRIVE, TURN RIGHT INTO SHABANGU STREET, AND PROCEED PASS MASEKO SHOPPING CENTRE, PROCEED AND JOIN TSOMO STREET, TURN LEFT INTO SIBANDA STREET, DROP OFF AND LOAD PROCEED TO WATERKLOOF STREET.THEN JOIN TSAMAYA ROAD, DROP OFF AND LOAD, THE PROCEED TO DENNEBOOM STATION MAIN TAXI RANK,

RETURN BACK USING THE SAME ROUTES.

- 7.1.1.3 DENNEBOOM STATION MAIN TAXI RANK (Origin), LION BRIDGE\MOTIMALENYORA\EXT 4 TEMPORARY ALLOCATED TAXI RANK (Destination) - GPTSHMATA1910(1001MY1001MY00052076)FROM DENNEBOOM STATION MAIN TAXI RANK .TURN RIGHT INTO TSAMAYA ROAD PROCEED AND TURN RIGHT INTO PHIRI STREET PROCEED TURN LEFT INTO HINTER LAND DRIVE PROCEED AND TURN LEFT INTO BROADWAY DRIVE ,PROCEED AND JOIN PHATUDI STREET,PROCEED TURN LEFT INTO TSAMAYA ROAD ,PROCEED NAD TURN LEFT INTO THE DENNEBOOM MAIN TAXI RANK.DROP OFF AND LOAD.
- 7.1.1.3 DENNEBOOM STATION MAIN TAXI RANK (Origin), PHASE 5\RDP\LUSAKA\EXT1\EXT 5 TEMPORARY ALLOACTED TAXI RANK (Destination) - GPTSHMATA1911(1001MY1205RN00052079)FROM DENNEBOOM STATION MAIN TAXI RANK .TURN RIGHT INTO TSAMAYA ROAD PROCEED AND TURN RIGHT INTO SHILOBANE STREET DROP OFF AND LOAD,PROCEED TURN LEFT INTO HANS STRYDOM ROAD,PROCEED AND TURN RIGHT INTO HECTOR PIETERSON DRIVE DROP OFF AND LOAD.

RETURN BACK USING THE SAME ROUTES.

7.1.1.3 DENNEBOOM STATION MAIN TAXI RANK (Origin), BUFFERZONE/IKAGENG/PHOMOLONG/MAMELODI EXTENSION 6 TEMPORARY ALLOCATED TAXI RANK (Destination) -

GPTSHMATA1908(1001MY1000GX00052074)FROM DENNEBOOM STATION MAIN TAXI RANK, LOAD, TURN RIGHT INTO TSAMAYA ROAD PROCEED INTO SERAPENG STREET, PASS MAMELODI DAY HOSPITAL PROCEED ,TURN LEFT INTO MOTIMALENYORA STREET, DROP OFF AND LOAD,PROCEED AND TURN RIGHT INTO POLOMETSI STREET, DROP OFF AND LOAD,TURN RIGHT INTO MOLOKOLOKO STREET DROP OFF AND LOAD ,PROCEED TURN RIGHT INTO HINTER LAND DRIVE,PROCEED AND PASS HANS STRYDOM ROAD, DROP OFF AND LOAD,PROCEED AND CHANGE INTO MOHWELERENG STREET PROCEED UP TO HANS STRYDOM ROAD DROP OFF AND LOAD.

RETURN BACK USING THE SAME ROUTES LOAD.

7.1.1.3 DENNEBOOM STATION MAIN TAXI RANK (Origin), SHELL GARAGE\PHOMOLONG\EXT 6 TEMPORARY ALLOCATED TAXI RANK (Destination) - GPTSHMATA1909(1001MY1000GX00052075)FROM DENNEBOOM STATION MAIN TAXI RANK, LOAD, TURN RIGHT INTO TSAMAYA ROAD PROCEED AND TURN RIGHT INTO HINTER LAND DRIVE PROCEED AND PASS HANS STRYDOM ROAD, DROP OFF AND LOAD,PROCEED AND CHANGE INTO MOHWELERENG STREET PROCEED UP TO HANS STRYDOM ROAD DROP OFF AND LOAD.

RETURN1:

FROM MAHWELERENG TURN LEFT INTO HANS STRYDOM ROAD, PROCEED TURN RIGHT INTO HINTER LAND DRIVE, PROCEED TURN LEFT INTO TSAMAYA ROAD PROCEED TURN LEFT INTO DENNEBOOM MAIN TAXI RANK, DROP OFF AND LOAD.

7.1.1.3 NELLMAPIUS MAIN TAXI RANK (Origin), PRETORIA BLOED STREET MAIN TAXI RANK (Destination) -GPTSHMATA1907(1000PN1001OL00052072)FROM NELLMIPIUS TAXI RANK, LOAD, PROCEED INTO ALWYN STREET, TURN RIGHT INTO OLD PRETORIA ROAD, PROCEED AND TURN LEFT INTO WATERMEYER ROAD, PROCEED AND TURN RIGHT INTO N4 WEST, PROCEED TO PRETORIA STREET, PROCEED AND TURN RIGHT INTO BEATRICE STREET, PROCEEDAND TURN LEFT INTO DR SALVAGE ROAD, PROCEED TO BLOED STREET, OFFLOAD AND LOAD ALL THE WAY.

RETURN ROUTE:

FROM BLOED STREET, LOAD, TURN RIGHT INTO BOOM STREET, PROCEED AND TURN RIGHT INTO PRINSLOO STREET, PROCEED AND TURN RIGHT INOT PRINSLOO STREET, PROCEED AND TURN LEFT INTO WATERMEYER ROAD, PROCEED AND TURN RIGHT INTO PRETORIA ROAD, PROCEED AND TURN LEFT INTO ALWYN STREET, PROCEED AND ENTER NELLMAPIUS TAXI RANK, OFFLOAD AND LOAD ALL THE WAY.

7.1.1.3 NELLMAPIUS MAIN TAXI RANK (Origin), PRETORIA BLOED STREET MAIN TAXI RANK (Destination) -GPTSHMATA1907A1(1000PN10010L00052073)FROM NELLMIPIUS TAXI RANK, LOAD, PROCEED ALWYN STREET, TURN RIGHT INTO OLD PRETORIA ROAD, PROCEED TRURN RIGHT INTO SILVERTON OAKLAND ROAD, PROCEED TO STORMVOEL ROAD, PROCEED TO MICHAEL BRINK ROAD, PROCEED AND TURN LEFT INTO H.F. VERWOED DRIVE, PROCEED AND TURN RIGHT INTO DOCTOR SAVAGE ROAD, PROCEDD TO BLOED STREET RANK OFFLOAD AND LOAD ALL THE WAY.

RETURN ROUTE:

FROM BLOED STREET TAXI RANK, TURN RIGHT INTO BOOM STREET, PROCEED TO DR SALVAGE ROAD, TURN LEFT INOT VOORTREKKER ROAD, PROCEED TURN RIGHT INTO FREDERIKA STREET, PROCEED AND TURN RIGHT INTO FRATES DRIVE, TURN LEFT INTO MICHAEL BRINK STREET, PROCEED TO STORMVOEL ROAD, PROCEED AND TURN RIGHT INTO SILVERTON AUCKLAND ROAD, PROCEED AND TURN RIGHT INTO PRETORIA ROAD, PROCEED AND TURN LEFT INTO ALWYN ROAD, PROCEED AND ENTER NELLMAPIUS TAXI RANK, OFFLOAD AND LOAD ALL THE WAY.

7.1.1.3 DENNEBOOM/MAMELODI EAST TAXI RANK (Origin), MARABASTAD VIA GEZINA/SOUTPAN/CHAMBELIN (Destination) - GPTSHMATA1903A4(1001MY1001IF00052052)FROM MAMELODI EAST TAXI RANK, LOAD, TURN LEFT INTO TSAMAYA ROAD, TURN RIGHT INTO CROSS ROAD, PROCEED INTO LEDWABA STREET, PROCEED INTO SIBANDA STREET, TURN RIGHT INTO TSAMAYA ROAD, PASS DENNEBOOM TAXI RANK, PROCEED TO STORMVEOL ROAD, TURN LEFT INTO SOUTPAN ROAD, PROCEED TO DR SALVAGE ROAD, PROCEED STRAIGHT INTO BLOED STREET, OFFLOAD AND LOAD, PROCEED AND TURN RIGHT INTO JERUSALEM STREET, PROCEED AND ENTER MARABASTAD MAIN TAXI RANK, OFFLOAD AND LOAD.

RETURN USING SAME ROUTE

7.1.1.4 NELLMAPIUS TAXI RANK (Origin), MARABASTAD\JERUSELEM TAXI RANK (Destination) -GPTSHMATA1904(1000PO1001IF00052069)FROM NELLMAPIUS TOWNSHIP MAIN TAXI RANK, LOAD, PROCEED TO ALWYN STREET, TURN RIGHT INTO OLD PRETORIA STREET,TURN RIGHT INTO HANS STRYDOM, TURN RIGHT INTO N4 WEST,PROCEED TO PRETORIUS STREET, PROCEED AND TURN RIGHT INTO BOSMAN STREET,PROCEED TURN LEFT INTO BLOEDSTREET, PROCEED TURN RIGHT INTO JERUSALEM STREET, PROCEED AND ENTER JERUSALEM TAXI RANK, OFFLOAD AND LOAD.

RETURN ROUTE:

FROM JERUSALEM TAXI RANK, LOAD, PROCEED TO BOOM STREET, PROCEED AND TURN RIGHTY INTO ANDRIES STREET, PROCEED AND TUR NLEFT INTO SCHOEMAN STREET, PROCEED TO N2 EAST, PROCEED, TURN HANS STRYDOM STREET, PROCEED AND TURN LEFT INTO OLD PRETORIA ROAD, PROCEED AND TURN ALWYN STREET, PROCEED AND ENTER NELLMAPIUS TOWN, OFFLAOD AND LOAD ALL THE WAY.

7.1.1.4 NELLMAPIUS MAIN TAXI RANK (Origin), PRINSLOO TEMPORARY ALLOCATED TAXI RANK (Destination) -GPTSHMATA1905(1000PN1000LT00052070)FROM NELLMAPIUS MAIN TAXI RANK, LOAD, PROCEED TO ALWYN STREET, TURN RIGHT INTO OLD PRETORIA ROAD, PROCEED TO CHURCH STREET, PROCEED AND TUR NLEFT IJNTO PRINSLOO STREET, TURN RIGHT INTO PRETORIA STREET, PROCEED AND TURN RIGHT INTO VANDERWALT STREET, PROCEED TO BLOED TAXI RANK, OFFLOAD, PROCEED AND TURN RIGHT INTO BOOM STREET, PROCEED INTO PRINSLOO STREET, AND ENTER PRINSLOO STREET TEMPORARY RANK, OFFLOAD AND LOAD ALL THE WAY.

RETURN ROUTE:

FROM PRINSLOO STREET TEMPORARY TAXI RANK, LOAD, PROCEED AND TURN LEFT INTO CHURCH STREET, PROCEED TO OLD PRETORIA ROAD, PROCEED AND TURN LEFT INTO ALWYN STREET, AND ENTER NELLMAPIUS TAXI RANK, OFFLOAD AND LOAD ALL THE WAY.

7.1.1.4 NELLMAPIUS MAIN TAXI RANK (Origin), BOSMAN STATION TAXI RANK (Destination) -GPTSHMATA1906(1000PN10012J00052071)FROM NELLMAPIUS TAXI RANK, LOAD, PROCEED TO ALWYN STREET, TURN LEFT INTO LESEDI STREET, PROCEED TO OLD PRETORIA ROAD, TURN LEFT INTO SIMON VERMOTEN, PROCEED AND TURN RIGHT INTO N4, PROCEED TO PRETORIUS STREET, TURN LEFT INTO PAUL KRUGER STREET,TURN RIGHT INTO SCHIDING STREET,PROCEED TO BOSMAN STATION, OFFLOAD,

RETURN BY TURNING RIGHT INTO JACOB MAREE STREET, TURN RIGHT INTO SCHOEMAN STREET, BACK INTO N4 EAST, PROCEED TURN LEFT INTO SIMON VERMOTEN, PROCEED AND TURN RIGHT INTO OLD PRETORIA ROAD, PROCEED AND ENTER NELLMAPIUS TAXI RANK, OFFLOAD AND LOAD ALL THE WAY.

7.1.1.4 DENNEBOOM/MAMELODI MAIN TAXI RANK (Origin), PRETORIA CBD (Destination) -GPTSHMATA1901A1(1001MY1001OL00052038)ALTERNATIVE 1. FROM DENNEBOOM STATION MAIN TAXI RANK, PROCEED AND JOIN PRETORIUS STREET, COLBAYN, PROCEED AND TURN LEFT INTO HEMILTON ROAD, TURN RIGHT IN EASLYN STREET, PROCEED TO SUNNYSIDE, JOIN SKINNER STREET, TURN RIGHT VAN DER WALT STRET, PROCEED INTO BLOED STREET, PROCEED TO BLOED STREET MAIN TAXI RANK, OFFLOAD ONLY,

RETURN ROUTE:

FROM BLOED STREET MAIN TAXI RANK, TURN RIGHT INTO BOOM STREET, TURN RIGHT INTO PRINSLOO STREET, LOAD, PROCEED AND TURN LEFT INTO SCHOEMAN STREET, PROCEED STRAIGHT INTO N4 EAST, TURN LEFT INTO WATERMEYER STREET, PROCEED STRAIGHT INTO WATLOO ROAD, PROCEED AND TURN LEFT INTO ZASM STREET, PROCEED AND TURN RIGHT INTO MASAKHANE STREET, PROCEED AND ENTER DENNEBOOM STATION MAIN TAXI RANK. OFFLOAD AND LOAD.

7.1.1.4 DENNEBOOM STATION MAIN TAXI RANK (Origin), BOSMAN STATION TAXI RANK (Destination) -GPTSHMATA1902(1001MY1001K100052041)FROM DENNEBOOM STATION MAIN TAXI RANK, LOAD, PROCEED STRAIGHT INTO MASAKHANE ROAD, PROCEED STRAIGHT INTO WATLOO ROAD, PROCEED STRAIGHT INTO WATERMEYER ROAD, PROCEED AND TURN RIGHT INTO N4 WEST, PROCEED STRAIGHT INTO PRETORIUS STREET, PROCEED AND TURN LEFT INTO GORDON ROAD, LOAD AND OFFLOAD, PROCEED AND TURN RIGHT INTO DUNCAN STREET, OFFLOAD ONLY, PROCEED AND TURN RIGHT INTO LYNWOOD ROAD, LOAD AND OFFLOAD, PROCEED AND TURN RIGHT INTO PARK STREET, OFFLOAD, PROCEED AND PASS LOFTUS STADIUM, PROCEED AND TURN LEFT INTO ANDRIES STREET OFFLOAD PROCEED AND TURN RIGHT INTO BOSMAN STATION MAIN TAXI RANK, LOAD AND OFFLOAD.

RETURN USING SAME ROUTE:

7.1.1.4 DENNEBOOM/MAMELODI EAST TAXI RANK (Origin), MARABASTAD VIA GEZINA/SOUTPAN/CHAMBELIN (Destination) - GPTSHMATA1903(1001MY1001IF00052042)(A) FROM DENNEBOOM TAXI RANK, LOAD, TURN LEFT INTO TSAMAYA ROAD, PROCEED TO STORMVEOL ROAD, PROCEED TO MICHAEL BRINK STREET, TURN LEFT INTO D.F. MALAN, TURN RIGHT INTO H.F VERWOED DRIVE, PROCEED AND TURN RIGHT INTO DR SALVAGE ROAD, PROCEED TURN LEFT INTO BLOED STREET, PROCEED TURN RIGHT INTO JERUSALEM STREET, PROCEED AND ENTER JERUSALEM TAXI RANK, OFFLOAD AND LOAD ALL THE WAY.

RETURN ROUTE:

FROM JERUSALEM TAXI RANK, LOAD, PROCEED TO BOOM STREET, PROCEED AND TURN LEFT INTO DR SALVAGE STREET, PROCEED AND TURN LEFT INTO VOORTREKKER ROAD, PROCEED TURN RIGHT INTO

FREDERIKA STREET, PROCEED AND STURN RIGHT INTO FRATES STREET, PROCED AND TURN LEFT INTO MICHAEL BRIK, PROCEED TO STORMVOEL ROAD, PROCEED AND TURN RIGHT INTO MASAKHANE ROAD, PROCEED AND TURN RIGHT INTO ZASM STREET, TURN RIGHT INTO MASAKHANE STREET, PROCEED AND ENTER DENNEBOOM TAXI RANK, OFFLOAD AND LOAD ALL THE WAY.

7.1.1.4 DENNEBOOM/MAMELODI EAST TAXI RANK (Origin), MARABASTAD VIA GEZINA/SOUTPAN/CHAMBELIN (Destination) - GPTSHMATA1903A1(1001MY1001IF00052044)FROM DENNEBOOM TAXI RANK, LOAD, TURN LEFT INTO TSAMAYA ROAD, PROCEED TO STORMVOEL, PROCEED AND TURN LEFT INTO SOUTPAN ROAD, PROCEED TO BLOED STREET, OFFLOAD ONLY, TURN RIGHT INTO JERUSALEM STREET, PROCEED AND ENTER JERUSALEM TAXI RANK, OFFLOAD AND LOAD ALL THE WAY.

RETURN ROUTE:

FROM JERUSALEM TAXI RANK, LOAD, TURN RIGHT INTO BOOM STREET, PROCEED TO DR SALVAGE, PROCEED TO SOUTPAN ROAD, PROCEED AND TURN LEFT INTO SOUTPAN, PROCEED INTO MICHAEL BRINK, PROCEED TO STORMVOEL, PROCEED TO MASAKHANE ROAD, PROCEED AND TURN RIGHT INTO ZASM STREET, TURN RIGHT INTO MASAKHANE STREET, PROCEED AND ENTER DENNEBOOM TAXI RANK, OFFLOAD AND LOAD ALL THE WAY.

7.1.1.4 DENNEBOOM/MAMELODI EAST TAXI RANK (Origin), MARABASTAD VIA GEZINA/SOUTPAN/CHAMBELIN (Destination) - GPTSHMATA1903A2(1001MY1001IF00052045)FROM DENNEBOOM TAXI RANK, TURN RIGHT INTO TSAMAYA ROAD, PROCEED TO STORMVOEL ROAD,PROCEED TO MICHAEL BRINK, TURN LEFT INTO CHAMBERLIAN ROAD, PROCEED TURN RIGHT INTO SOUTPAN ROAD,PROCEED TO BLOED STREET, OFFLOAD ONLY, TURN RIGHT INTO JERUSALEM STREET, PROCEED AND ENTER JERUSALEM TAXI RANK, OFFLOAD AND LOAD ALL THE WAY.

RETURN ROUTE:

FROM JERUSALEM TAXI RANK, LOAD, TURN RIGHT INTO BOOM STREET, PROCEED TO DR SALVAGE, PROCEED TO SOUTPAN ROAD, PROCEED AND TURN LEFT INTO SOUTPAN, PROCEED TO STORMVOEL, PROCEED TO MASAKHANE ROAD, PROCEED AND TURN RIGHT INTO ZASM STREET, TURN RIGHT INTO MASAKHANE STREET, PROCEED AND ENTER DENNEBOOM TAXI RANK, OFFLOAD AND LOAD ALL THE WAY

7.1.1.4 DENNEBOOM/MAMELODI EAST TAXI RANK (Origin), MARABASTAD VIA GEZINA/SOUTPAN/CHAMBELIN (Destination) - GPTSHMATA1903A3(1001MY1001IF00052051)FROM MAMELODI EAST TAXI RANK, LOAD, TURN LEFT INTO TSAMAYA ROAD, TURN RIGHT INTO CROSS ROAD, PROCEED INTO LEDWABA STREET, PROCEED INTO SIBANDA STREET, TURN RIGHT INTO TSAMAYA ROAD, PASS DENNEBOOM TAXI RANK, PROCEED TO STORMVEOL ROAD, PROCEED TO MICHAEL BRINK STREET, TURN LEFT INTO D.F. MALAN, TURN RIGHT INTO H.F VERWOED DRIVE, PROCEED AND TURN RIGHT INTO DR SALVAGE ROAD, PROCEED TURN LEFT INTO BLOED STREET, PROCEED TURN RIGHT INTO JERUSALEM STREET, PROCEED AND ENTER JERUSALEM TAXI RANK, OFFLOAD AND LOAD ALL THE WAY.

RETURN ROUTE:

FROM JERUSALEM TAXI RANK, LOAD, PROCEED TO BOOM STREET, PROCEED AND TURN LEFT INTO DR SALVAGE STREET, PROCEED AND TURN LEFT INTO VOORTREKKER ROAD, PROCEED TURN RIGHT INTO FREDERIKA STREET, PROCEED AND TURN RIGHT INTO FRATES STREET, PROCEED AND TURN LEFT INTO MICHAEL BRINK, PROCEED TO STORMVOEL ROAD, PROCEED AND TURN RIGHT INTO MASAKHANE ROAD, PROCEED INTO TSAMAYA ROAD, TURN LEFT INTO SIBANDA STREET, TURN RIGHT INTO LEDWABA STREET, PROCEED INTO CROSS ROAD, PROCEED AND TURN LEFT INTO TSAMAYA ROAD, PROCEED AND ENTER MAMELODI EAST TAXI RANK, OFFLOAD AND ALL THE WAY.

7.1.1.4 DENNEBOOM STATION MAIN TAXI RANK (Origin), PRETORIA BLOED STREET MAIN TAXI RANK (Destination) -GPTSHMATA1901(1001MY10010L00052037)FROM DENNEBOOM/MAMELODI EAST TAXI RANK, LOAD, TURN LEFT INTO TSAMAYA ROAD,PROCEED TO WATLOO ROAD, TURN RIGHT INTO OLD PRETORIA ROAD, PROCEED INTO CHURCH STREET, PROCEED AND TURN LEFT INTO PRINSLOO STREET,TURN RIGHT INTO PRETORIUS STREET, TURN RIGHT INTO VANDER WALT STREET, PROCEED AND TURN RIGHT INTO BLOED STREET TAXI RANK, OFFLOAD AND LOAD. OFFLOAD AND LOAD ALL THE WAY.

RETURN ROUTE:

FROM BLOED STREET MAIN TAXI RANK, LOAD, TURN RIGHT INTO PRINSLOO STREET, PROCEED AND TURN LEFT INTO VERMELEUN STREET, PROCEED INTO CHURCH STREET, PROCEED TO OLD PRETORIA ROAD, PROCEED AND TURN LEFT INTO WATLOO ROAD, TURN INTO ZASM STREET, TURN INTO MASAKHANE ROAD, PROCEED AND ENTER DENNEBOOM/ MAMELODI EAST TAXI RANK, OFFLOAD AND LOAD ALL THE WAY.

- 1) AOGPGP0127152 2) KA MASEDI 7306115454088 9
- 3) 34321 MONGANA STREET, MAMELODI, PRETORIA, 0122 MAMELODI AMALGAMATED TAXI ASSOCIATION

4) not available New OL

- 5) 1 x 15 (Seating)
- Gazette Number: GPGTSHW913 (16 Jul 2019)

7.1.) Proposed List of Routes

6)

7.1.1.) Minibus taxi-type service

- 7.1.1.1. DENNEBOOM/MAMELODI EAST TAXI RANK (Origin), Cullinan (Oak Ave & R513) (Destination) -GPTSH(MATA)1930(1001QA1000Q210120460)FROM DENNEBOOM/ MAMELODI EAST TAXI RANK LOAD, TURN RIGHT INTO TSAMAYA ROAD, PROCEED AND TURN LEFT INTO BAVIAAN ROAD, PROCEED AND RIGHT INTO CULLINAN ROAD, PROCEED STRAIGHT INTO CULLINAN SHOPPING CENTRE DROP OFF AND LOAD,AND RETURN BACK SAME ROUTE TO DENNEBOOM /MAMELODI EAST TAXI RANK.
- 7.1.1.2. DENNEBOOM/MAMELODI EAST TAXI RANK (Origin), WONDERBOOM STATION/WONDERPARK/ROSSLYN (Destination) - GPTSHMATA1931A1(1001MY1000N900052125)FROM DENNEBOOM/MAMELODI EAST TAXI RANK LOAD, INTO TSAMAYA ROAD PROCEED AND JOIN STORMVOEL PROCEED TURN RIGHT INTO N1 TO PIETERSBURG PROCEED TURN LEFT INTO ZAMBESI DRIVE PROCEED PASS KOLONADE, SINOVILLE PROCEED AND TURN RIGHT INTO LAVENDER ROAD, TURN LEFT INTO ONDERSTEPOORT, PROCEED AND PASS AKASIA, PROCEED AND JOIN BRITS ROAD PROCEED AND JOIN ROSSELYN ROAD, PROCEED STRAIGHT INTO ROSSLYN TAXI RANK DROP OFF AND LOAD.

RETURN BACK THE SAME ROUTE. DROP OFF AND LOAD.

7.1.1.3. DENNEBOOM/MAMELODI EAST TAXI RANK (Origin), TEMBISA OAKMOOR TAXI RANK (Destination) -GPTSHMATA1932(1001MY1001MK10052126)FROM DENNEBOOM/MAMELODI EAST TAXI RANK LOAD, PROCEED AND JOIN MASAKHANE ROAD, PROCEED AND JOIN WATLOO ROAD, PROCEED AND JOIN WATER MEYER ROAD, TURN RIGHT INTO N4 WEST, PROCEED AND TURN LEFT INTO N1 SOUTH, PROCEED TURN LEFT INTO JAN SMUTS OFF RAMP (R21) PROCEED AND TURN LEFT INTO OLIFANTSFONTEIN OFF RAMP, TURN RIGHT OLD KEMPTON PARK ROAD DROP OFF, PROCEED STRAIGHT AND TURN LEFT INTO OLD KEMPTON PARK DROP OFF ROAD, TURN RIGHT INTO TEMBISA SOUTH ROAD DROP OFF, PROCEED AND TURN LEFT INTO BRIAN MAZIBUKO STREET DROP OFF, PROCEED STRAIGHT INTO TEMBISA OAKMOOR TAXI RANK DROP OFF AND LOAD.

RETURN BACK THE SAME ROUTE.

7.1.1.4. DENNEBOOM/MAMELODI EAST TAXI RANK (Origin), TEMBISA OAKMOOR TAXI RANK (Destination) -GPTSHMATA1932A1(1001MY1001MK10052127)FROM DENNEBOOM/MAMELODI EAST TAXI RANK LOAD, PROCEED AND JOIN MASAKHANE ROAD, PROCEED AND JOIN WATLOO ROAD, PROCEED AND JOIN WATER MEYER ROAD, TURN RIGHT INTO N4 WEST, PROCEED AND TURN LEFT INTO N1 SOUTH, PROCEED TURN LEFT INTO BOTHA AVENUE, DROP OFF AT IRENE STATION, PROCEED AND JOIN IRENE ROAD, PROCEED STRAIGHT UNTIL AT OLIFANTS FONTEIN ROAD DROP OFF, PROCEED AND PASS TEMBISA HOSPITAL DROP OFF, PROCEED AND JOIN BRIAN MAZIBUKO STREET, PROCEED STRAIGHT INTO TEMBISA OAKMOOR TAXI RANK DROP OFF AND LOAD.

RETURN BACK THE SAME ROUTE.

7.1.1.5. DENNEBOOM STATION MAIN TAXI RANK (Origin), NELLMAPIUS\EXT1,2,3,4 (Destination) -GPTSHMATA1916(1001MY1001PO00052312)FROM DENNEBOOM STATION MAIN TAXI RANK .TURN LEFT INTO MASAKHANE ROAD,JOIN SIMON VERMOOTEN ROAD,DROP OFF AND LOAD,TURN LEFT INTO PRETORIA ROAD,TURN LEFT INTO LOV DRIVE AVENUE INTO NELLMAPIUS. DROP OFF AND LOAD.

RETURN BACK THE SAME ROUTES.

7.1.1.6. DENNEBOOM STATION MAIN TAXI RANK (Origin), SANDS\MASEKO TEMPORARY ALLOCATED TAXI RANK (Destination) - GPTSHMATA1913(1001MY138EEQ00052086)FROM DENNEBOOM STATION MAIN TAXI RANK .TURN RIGHT INTO TSAMAYA ROAD PROCEED AND TURN LEFT INTO DR REBEIRO DRIVE, TURN RIGHT INTO SHABANGU STREET, AND PROCEED PASS MASEKO SHOPPING CENTRE, PROCEED AND JOIN TSOMO STREET, TURN LEFT INTO SIBANDA STREET, DROP OFF AND LOAD PROCEED TO WATERKLOOF STREET.THEN JOIN TSAMAYA ROAD, DROP OFF AND LOAD, THE PROCEED TO DENNEBOOM STATION MAIN TAXI RANK,

RETURN BACK USING THE SAME ROUTES.

7.1.1.7. DENNEBOOM STATION MAIN TAXI RANK (Origin), SANDS\KUBONE TEMPORARY ALLOCATED TAXI RANK (Destination) - GPTSHMATA1914(1001MY138AP600052094)FROM DENNEBOOM STATION MAIN TAXI RANK .TURN LEFT INTO TSAMAYA ROAD ,TURN RIGHT INTO MAKHUBELA STREET,DROP OFF AND LOAD ,JOIN KUBONE STREET,PROCEED INTO H.M PITJE STREET,TURN LEFT INTO TSOMO STREET DROP OFF AND LOAD,PROCEED TO BALEBOGENG CENTRE,DROP OFF AND LOAD.

RETURN BACK USING THE SAME ROUTES.

7.1.1.8. DENNEBOOM STATION MAIN TAXI RANK (Origin), NEW ROAD\B3 TEMPORARY ALLOCATED TAXI RANK (Destination) - GPTSHMATA1915(1001MY13743Y00052095)FROM DENNEBOOM STATION MAIN TAXI RANK LOAD, TURN LEFT INTO TSAMAYA ROAD ,TURN RIGHT INTO MAKHUBELA STREET, DROP OFF AND LOAD,TURN LEFT INTO SHABANGU STREET, DROP OFF AND LOAD, TURN RIGHT INTO SIBANDA STREET, DROP OFF AND LOAD, PROCEED AND TURN RIGHT INTO MASEHLE STREET, DROP OFF AND LOAD, TURN RIGHT INTO KUBONE STREET, DROP OFF AND LOAD,

RETURN

FROM KUBONE STREET, PROCEED INTO MAKHUBELA STREET, DROP OFF AND LOAD, PROCEED AND TURN LEFT INTO TSAMAYA ROAD, DROP OFF AND LOAD, TURN RIGHT INTO DENNEBOOM STATION MAIN TAXI RANK.DROP OFF AND LOAD.

7.1.1.9. DENNEBOOM/MAMELODI EAST TAXI RANK (Origin), WATERKLOOF VIA HYPERAMA (INFORMALTAXI RANK) (Destination) - GPTSHMATA1917(1001MY1205O400052097)FROM DENNEBOOM/MAMELODI EAST TAXI RANK LOAD, PROCEED INTO MASAKHANE ROAD, DROP OFF AND LOAD PROCEED AND JOIN WATLOO ROAD, DROP OFF AND LOAD, PROCEED AND JOIN WATER MEYER STREET, DROP OFF AND LOAD, TURN LEFT INTO GLENWOOD ROAD, DROP OFF AND LOAD PROCEED AND TURN RIGHT INTO INGERSOL ROAD DROP OFF AND LOAD, PROCEED AND JOIN LOIS AVENUE DROP OFF AND LOAD, PROCEED STRAIGHT AND TURN RIGHT INTO HYPERAMA SHOPPING CENTRE DROP OFF AND LOAD.

RETURN BACK THE SAME ROUTE TO DENNEBOOM/ MAMELODI EAST TAXI RANK DROP OFF AND LOAD.

7.1.1.1 DENNEBOOM/MAMELODI EAST TAXI RANK (Origin), WATERKLOOF VIA LYNWOOD ROAD (BROOKLYN SHOPPING CENTRE) (Destination) - GPTSHMATA1918(1001MY1205O400052098)FROM DENNEBOOM/MAMELODI EAST TAXI RANK LOAD, PROCEED INTO MASAKHANE ROAD, PROCEED AND JOIN WATLOO ROAD, PROCEED AND JOIN WATER MEYER ROAD DROP OFF AND LOAD, PROCEED AND JOIN LYNBURG STREET DROP OFF AND LOAD, PROCEED AND TURN LEFT INTO GLENWOOD ROAD DROP OFF AND LOAD, TURN RIGHT INTO LYNWOOD ROAD DROP OFF AND LOAD, PROCEED STRAIGHT AND TURN LEFT INTO DUNCAN ROAD DROP OFF AND LOAD, TURN LEFT INTO CROWN STREET DROP OFF AND LOAD, PROCEED AND TURN RIGHT INTO BROOKLYN SHOPPING CENTRE DROP OFF AND LOAD.

RETURN BACK THE SAME ROUTE, DROP OFF AND LOAD.

7.1.1.1 DENNEBOOM/MAMELODI EAST TAXI RANK (Origin), ERASMUS KLOOF TAXI RANK (Destination) -GPTSHMATA1919(1001MY10011Q00052099)FROM DENNEBOOM/MAMELODI EAST TAXI RANK LOAD, PROCEED INTO MASAKHANE ROAD, TURN LEFT INTO SIMON VER MOOTEN ROAD DROP OFF AND LOAD, PROCEED STRAIGHT AND TURN LEFT INTO LYNWOOD ROAD DROP OFF AND LOAD, TURN RIGHT INTO HANS STRYDOM ROAD DROP OFF AND LOAD, PROCEED AND TURN LEFT INTO DELFY STREET DROP OFF AND LOAD, PROCEED AND TURN RIGHT INTO RUBEN STEIN ROAD DROP OFF AND LOAD, PROCEED STRAIGHT INTO ERASMUS KLOOF TAXI RANK DROP OFF AND LOAD.

RETURN BACK THE SAME ROUTE, AND DROPPING OFF AND LOAD.

7.1.1.1 DENNEBOOM/MAMELODI EAST TAXI RANK (Origin), SILVERLAKE TEMORARY ALLOCATED TAXI RANK (Destination) - GPTSHMATA1920(1001MY1000MM00052112)FROM DENNEBOOM/MAMELODI EAST TAXI RANK LOAD, PROCEED AND JOIN MASAKHANE ROAD, PROCEED AND JOIN SIMON VER MOOTEN ROAD DROP OFF AND LOAD, PROCEED AND TURN LEFT INTO LYNWOOD ROAD DROP OFF AND LOAD, PROCEED AND PASS HANSDRIJDOM ROAD, PROCEED STRAIGHT INTO SILVERLAKE TEMPORARY ALLOCATED TAXI RANK DROP OFF AND LOAD.

RETURN

FROM SILVERLAKE TEMPORARY ALLOCATED TAXI RANK LOAD, PROCEED AND JOIN LYNWOOD ROAD, PROCEED STRAIGHT AND TURN RIGHT INTO SIMON VER MOOTEN ROAD DROP OFF AND LOAD, PROCEED AND JOIN ZASAM STREET DROP OFF AND LOAD, PROCEED AND TURN RIGHT INTO MASAKHANE ROAD,

PROCEED INTO DENNEBOOM/MAMELODI EAST TAXI RANK.

7.1.1.1 DENNEBOOM/MAMELODI EAST TAXI RANK (Origin), SILVERLAKE TEMORARY ALLOCATED TAXI RANK (Destination) - GPTSHMATA1920A1(1001MY1000MM00052113)FROM DENNEBOOM/MAMELODI EAST TAXI RANK LOAD, PROCEED INTO MASAKHANE ROAD, PROCEED AND JOIN SIMON VER MOOTEN ROAD DROP OFF AND LOAD, PROCEED AND TURN LEFT INTO OLD PRETORIA ROAD DROP OFF AND LOAD, PROCEED AND TURN RIGHT INTO LIBERTAS ROAD DROP OFF AND LOAD, PROCEED AND TURN LEFT INTO STELLENBERG ROAD DROP OFF AND LOAD, PROCEED AND PASS HANSDRIJDOM ROAD, PROCEED INTO TRADE CENTRE DROP OFF AND LOAD.

RETURN BACK THE SAME ROUTE, DROP OFF AND LOAD.

7.1.1.1 DENNEBOOM/MAMELODI EAST TAXI RANK (Origin), CONSTANTIA PARK TEMPORARY ALLOCATED TAXI RANK (Destination) - GPTSHMATA1921(1001MY1205OE00052114)FROM DENNEBOOM/MAMELODI EAST TAXI RANK LOAD, PROCEED AND JOIN MASAKHANE ROAD, PROCEED AND JOIN SIMON VER MOOTEN ROAD DROP OFF AND LOAD, PROCEED AND TURN RIGHT INTO LYNWOOD ROAD DROP OFF AND LOAD, PROCEED AND TURN LEFT INTO GENERAL LOUIS BOTHA AVENUE DROP OFF AND LOAD, PROCEED STRAIGHT AND TURN LEFT INTO ATTER BURY ROAD DROP OFF AND LOAD, PROCEED TURN RIGHT INTO WINDSOR DRIVE DROP OFF AND LOAD, PROCEED AND TURN RIGHT INTO JAQUELINE STREET DROP OFF AND LOAD, PROCEED TURN LEFT INTO SERENE STREET DROP OFF AND LOAD, PROCEED AND TURN LEFT INTO SERENE STREET DROP OFF AND LOAD, PROCEED AND TURN LEFT INTO SILE SMUTS STREET DROP OFF AND LOAD, PROCEED AND TURN LEFT INTO DUVERNOY STREET DROP OFF AND LOAD, PROCEED STRAIGHT INTO CONSTANTIA PARK TEMPORARY ALLOCATED TAXI RANK DROP OFF AND LOAD.

RETURN BACK THE SAME ROUTE, DROP OFF AND LOAD.

7.1.1.1 DENNEBOOM/MAMELODI EAST TAXI RANK (Origin), ELARDUSPARK VIA MORELETA PARK TEMPORARY ALLOCATED TAXI RANK (Destination) - GPTSHMATA1922(1001MY1205MT00052115)FROM DENNEBOOM/MAMELODI EAST TAXI RANK LOAD, PROCEED AND JOIN MASAKHANE ROAD, PROCEED AND JOIN WATLOO ROAD, PROCEED AND JOIN WATER MEYER STREET DROP OFF AND LOAD, PROCEED AND TURN RIGHT INTO CUSSONIA STREET DROP OFF AND LOAD, PROCEED AND TURN LEFT INTO MEIRING NAUDE STREET DROP OFF AND LOAD, PROCEED AND CROSS LYNWOOD ROAD, PROCEED STRAIGHT INTO N1 SOUTH, PROCEED STRIAGHT AND TURN LEFT INTO DELMAS OFF RAMP, TURN RIGHT INTO ELARDUS PARK SHOPPING CENTRE DROP OFF AND LOAD.

RETURN BACK THE SAME ROUTE, DROP OFF AND LOAD.

7.1.1.1 DENNEBOOM/MAMELODI EAST TAXI RANK (Origin), WOODLOANDS/MORELETA EAST TEMPORARY ALLOCATED TAXI RANK (Destination) - GPTSHMATA1923(1001MY1205MW00052116)FROM DENNEBOOM/MAMELODI EAST TAXI RANK LOAD, PROCEED AND JOIN MASAKHANE ROAD, TURN LEFT INTO SIMON VER MOOTEN ROAD DROP OFF AND LOAD, PROCEED AND TURN LEFT INTO OLD PRETORIA ROAD DROP OFF AND LOAD, PROCEED TURN RIGHT INTO LIBERTAS ROAD DROP OFF AND LOAD, PROCEED TURN LEFT INTO STELLENBERG AVENUE DROP OFF AND LOAD, PROCEED AND TURN RIGHT INTO HANS STRYDOM ROAD DROP OFF AND LOAD, PROCEED AND TURN LEFT INTO OLYMPUS DRIVE DROP OFF AND LOAD, PROCEED AND JOIN DEVILLE BOIS MARVIL DRIVE DROP OFF AND LOAD, PROCEED AND PASS WOOD LANDS BOULEVARD AND GOLF COURT DROP OFF AND LOAD, PROCEED STRAIGHT UPTO OLIVEWOOD CENTRE DROP OFF AND LOAD, PROCEED STRAIGHT UPTO ELARDUS PARK SHOPPING CENTRE DROP OFF AND LOAD.

RETURN BACK THE SAME ROUTE, DROP OFF AND LOAD.

7.1.1.1 DENNEBOOM/MAMELODI EAST TAXI RANK (Origin), ONBEKEND/WELBEKEND TEMPORARY ALLOCATED TAXI RANK (Destination) - GPTSHMATA1924(1001MY1205UD00052118)FROM DENNEBOOM/MAMELODI EAST TAXI RANK LOAD, PROCEED AND JOIN MASAKHANE ROAD, PROCEED AND JOIN SIMON VER MOOTEN ROAD DROP OFF AND LOAD, PROCEED AND TURN LEFT INTO LYWOOD ROAD DROP OFF AND LOAD, PROCEED AND TURN RIGHT INTO HANS STRYDOM ROAD DROP OFF AND LOAD, PROCEED AND TURN LEFT INTO GARSFONTEIN ROAD DROP OFF AND LOAD, PROCEED AND PASS PRETORIA EAST HOSPITAL DROP OFF AND LOAD, PASS WOODLANDS BOULEVARD, MOOIKLOOF, RIETFONTIEN, GROOTFONTEIN, TIERPOORT, PROCEED AND TURN LEFT INTO R25 TO BRONKHORSPRUIT, PROCEED AND TURN LEFT INTO M6(LYNWOOD ROAD) DROP OFF AND LOAD.

RETURN BACK THE SAME ROUTE, DROP OFF AND LOAD.

7.1.1.1 DENNEBOOM/MAMELODI EAST TAXI RANK (Origin), BROOKLYN TAXI RANK (Destination) -GPTSHMATA1925(1001MY1000L300052119)FROM DENNEBOOM/MAMELODI EAST TAXI RANK LOAD, PROCEED AND JOIN MASAKHANE ROAD, PROCEED AND JOIN SIMON VER MOOTEN ROAD DROP OFF AND LOAD, PROCEED AND TURN RIGHT INTO N4, TO PRETORIA, PROCEED AND TURN LEFT INTO GORDON ROAD DROP

OFF AND LOAD, PROCEED AND JOIN DUNCAN ROAD DROP OFF AND LOAD, PROCEED UPTO BROOKLYN SHOPPING CENTRE TAXI RANK DROP OFF AND LOAD.

RETURN ROUTE:

FROM BROOKLYN SHOPPING CENTRE TAXI RANK LOAD, PROCEED INTO DUNCAN STREET, PROCEED AND TURN RIGHT INTO LYNWOOD ROAD DROP OFF AND LOAD, PROCEED AND TURN LEFT INTO LYNBURN ROAD DROP OFF AND LOAD, PROCEED TURN RIGHT INTO WATER MEYER STREET DROP OFF AND LOAD, PROCEED AND JOIN WATLOO ROAD, TURN LEFT INTO ZASM ROAD, PROCEED STRAIGHT INTO DENNEBOOM/MAMELODI EAST TAXI RANK.

7.1.1.1 DENNEBOOM/MAMELODI EAST TAXI RANK (Origin), CENTURION TAXI RANK (Destination) -GPTSHMATA1926(1001MY1001KT00052120)FROM DENNEBOOM/MAMELODI EAST MAIN TAXI RANK, LOAD, PROCEED INTO MASAKHANE ROAD, PROCEED INTO WATLOO ROAD, PROCEED INTO WATERMEYER ROAD, PROCEED AND TURN RIGHT INTO N4 WEST, PROCEED ANDD TURN LEFT INTO N1 SOUTH, PROCEED AND OFFRAMP LEFT INTO JOHN VOSTER DRIVE, PROCEED AND TURN RIGHT INTO LENCHEN AVENUE, TURN LEFT INTO SOUTH STREET, TURN LEFT INTO CENTURION MAIN TAXI RANK, OFFLOAD AND LOAD.

RETURN TRIP.

FROM CENTURION MAIN TAXI RANK, LOAD, TURN RIGHT INTO SOUTH STREET, PROCEED AND TURN RIGHT INTO HEUEEL STREET, PROCEED AND TURN LEFT INTO JOHN VOSTER DRIVE, PROCEED AND TURN LEFT INTO N1 NORTH, PROCEED AND TURN LEFT INTO N4 EAST, PROCEED AND TURN LEFT INTO WATERMEYER ROAD, PROCEED AINTO WATLOO ROAD, TURN LEFT INTO ZASM STREET, PROCEED AND TURN RIGHT INTO MASAKHANE ROAD, PROCEED AND ENTER DENNEBOOM STATION MAIN TAXI RANK, OFFLOAD AND LOAD,

7.1.1.2 DENNEBOOM/MAMELODI EAST TAXI RANK (Origin), MIDRAND/ALEXANDRA/SANDTON CITY (Destination) -GPTSHMATA1927(1001MY1001KO10052121)FROM DENNEBOOM/MAMELODI EAST MAIN TAXI RANK, LOAD, PROCEED INTO MASAKHANE ROAD, PROCEED INTO WATLOO ROAD, PROCEED STRAIGHT INTO WATERMEYER ROAD, PROCEED AND TURN RIGHT INTO N4 WEST, PROCEED AND TURN LEFT N1 SOUTH, PROCEED AND PASS CENTURION, PROCEED TURN LEFT INTO OLD JOHANNESBURG ROAD, PROCEED AND TURN RIGHT INTO BRAKFONTEIN ROAD, PROCEED AND TURN LEFT INTO OLD JOHANNESBURG ROAD, PROCEED AND TURN RIGHT INTO R562 WEST, TURN LEFT INTO NOORDWYK LEYER ROAD, PLROCEED AND TURN LEFT INTO VODACOM BOULEVARD, OFFLOAD ONLY, TURN BACK INTO BOULEVARD ROAD, PROCEED AND TURN LEFT INTO NOORDWYK LEYER ROAD, PROCEED AND TURN LEFT INTO NEW ROAD AVENUE, PROCEED AND TURN RIGHT INTO OLD PRETORIA MAIN ROAD, PROCEED AND TURN LEFT INTO SUID STREET, PROCEED INTO MIDRAND TAXI RANK, OFFLOAD ONLY, TURN RIGHT INTO SUID STREET, TURN LEFT INTO OLD PRETORIA MAIN ROAD, PROCEED AND TURN RIGHT INTO ALLENDALE ROAD, TURN LEFT MI SOUTH, PROCEED AND OFFRAMP LEFT INTO WOODMEAD ROAD. PROCEED AND TURN LEFT INTO WOODMEAD DRIVE. PROCEED AND TURN RIGHT INTO PRETORIA MAIN ROAD, PROCEED AND TURN LEFT INTO WATT AVENUE, PROCEED AND TURN LEFT INTO THIRD AVENUE, PROCEED INTO ALEXANDER MAIN TAXI RANK, OFFLOAD ONLY, PROCEED AND TURN RIGHT INTO THIRD AVENUE, PROCEED AND TURN LEFT INTO OLD PRETORIA MAIN ROAD, PROCEED AND TURN RIGHT INTO M85 (ARTRIGHT DRIVE), PROCEED AND TURN LEFT INTO KATHERINE AVENUE, TURN RIGHT SANDTON CITY MAIN TAXI RANK, OFFLOAD AND LOAD.

RETURN BACK USING SAME ROUTE.

7.1.1.2 DENNEBOOM/MAMELODI EAST TAXI RANK (Origin), HAMMANSKRAAL/KOPANONG MAIN TAXI RANK (Destination) - GPTSHMATA1928(1001MY1001N100052122)FROM DENNEBOOM STATION MAIN TAXI RANK, LOAD, TURN LEFT INTO TSAMAYA ROAD, PROCEED STRAIGHT INTO STORMVOEL STREET, PROCEED AND TURN RIGHT INTO N1 NORTH, PROCEED TURN LEFT AT WALLMANSTHAL OFF RAMP, TURN RIGHT INTO R101 NORTH, PROCEED AND CROSS DOUGLAS ROAD, PROCEED AND TURN LEFT INTO HAMMANSKRAAL/KOPANONG MAIN TAXI RANK.

FROM HAMMANSKRAAL KOPANONG MAIN TAXI RANK, LOAD, TURN RIGHT INTO HERMAN STREET, TURN RIGHT INTO R101, TURN LEFT TOWARDS WALLMANSTHAL ROAD, PROCEED AND TURN RIGHT INTO N1 SOUTH, PROCEED AND TURN LEFT INTO STORMVOEL/MAMELODI OFF RAMP, PROCEED AND TURN LEFT STORMVOEL ROAD, PROCEED AND TURN RIGHT INTO MASAKHANE ROAD, TURN RIGHT INTO ZASM STREET, PROCEE INTO DENNEBOOM MAIN TAXI RANK. OFFLOAD AND LOAD

7.1.1.2 DENNEBOOM STATION MAIN TAXI RANK (Origin), EKANGALA TEMPORARY ALLOCATED TAXI RANK (Destination) - GPTSHMATA1929(1001MY1201D410052123)FROM DENNEBOOM STATION LOAD, TURN RIGHT INTO TSAMAYA ROAD, PROCEED AND TURN LEFT INTO BAVIAAN ROAD,PROCEED AND RIGHT INTO CULLINAN ROAD, PROCEED AND PASS CULLINAN SHOPPING CENTRE, PROCEED AND TURN LEFT INTO BRONKORSPRUIT ROAD, PROCEED AND TURN RIGHT INTO EKANGALA TAXI RANK, OFFLOAD AND LOAD.

RETURN SAME ROUTE

7.1.1.2 DENNEBOOM/MAMELODI EAST TAXI RANK (Origin), WONDERBOOM STATION/WONDERPARK/ROSSLYN (Destination) - GPTSHMATA1931(1001MY1000N800052124)FROM DENNEBOOM/MAMELODI EAST TAXI RANK LOAD, INTO TSAMAYA ROAD PROCEED AND JOIN STORMVOEL PROCEED TURN RIGHT INTO N1 TO PIETERSBURG PROCEED TURN LEFT INTO ZAMBESI DRIVE PROCEED PASS KOLONADE, SINOVILLE PROCEED AND TURN RIGHT INTO LAVENDER ROAD, TURN LEFT INTO ONDERSTEPOORT ROAD TURN LEFT INTO M1 TO PRETORIA PROCEED UPTO WONDERBOOM STATION DROP OFF AND LOAD, TURN RIGHT INTO RACHEL DE BEER STREET PROCEED PASS THERESA PARK DROP OFF, PROCEED ON RACHEL DE BEER, PROCEED AND JOIN BRITS ROAD, CROSS OVER (R80) MABOPANE HIGHWAY TURN RIGHT INTO HEINRICH AVENUE TURN RIGHT INTO WONDERPARK SHOPPING CENTRE DROP OFF AND LOAD, FROM WONDERPARK SHOPPING CENTRE TURN LEFT INTO HEINRICH AVENUE TURN LEFT INTO BRITS ROAD PROCEED AND TURN LEFT INTO R80 MABOPANE HIGHWAY PROCEED UNTIL AT ROSSLYN OFF RAMP TURN LEFT INTO BRITS ROAD PROCEED AND JOIN ROSSLYN ROAD INTO ROSSLYN SHOPPING CENTRE DROP OFF AND LOAD,

RETURN BACK SAME ROUTE TO WONDERBOOM STATION, TURN RIGHT INTO ONDERSTEPOORT ROAD PROCEED AND TURN RIGHT INTO LAVENDER ROAD PROCEED AND TURN LEFT INTO ZAMBESI ROAD PROCEED, PASS SINOVILLE, PASS KOLONADE PROCEED AND TURN RIGHT INTO N1 SOUTH PROCEED AND TURN LEFT INTO STORNVOEL / MAMELODI OFF RAMP PROCEED AND TURN LEFT STORMVOEL ROAD TURN RIGHT INTO MASAKHANE ROAD TURN RIGHT INTO ZASM STREET, TURN RIGHT INTO DENNEBOOM STATION DROP OFF.

7.1.1.2 DENNEBOOM STATION MAIN TAXI RANK (Origin), PRETORIA BLOED STREET MAIN TAXI RANK (Destination) -GPTSHMATA1901(1001MY1001OL00052037)FROM DENNEBOOM/MAMELODI EAST TAXI RANK, LOAD, TURN LEFT INTO TSAMAYA ROAD,PROCEED TO WATLOO ROAD, TURN RIGHT INTO OLD PRETORIA ROAD, PROCEED INTO CHURCH STREET, PROCEED AND TURN LEFT INTO PRINSLOO STREET,TURN RIGHT INTO PRETORIUS STREET, TURN RIGHT INTO VANDER WALT STREET, PROCEED AND TURN RIGHT INTO BLOED STREET TAXI RANK, OFFLOAD AND LOAD. OFFLOAD AND LOAD ALL THE WAY.

RETURN ROUTE:

FROM BLOED STREET MAIN TAXI RANK, LOAD, TURN RIGHT INTO PRINSLOO STREET, PROCEED AND TURN LEFT INTO VERMELEUN STREET, PROCEED INTO CHURCH STREET, PROCEED TO OLD PRETORIA ROAD, PROCEED AND TURN LEFT INTO WATLOO ROAD, TURN INTO ZASM STREET, TURN INTO MASAKHANE ROAD, PROCEED AND ENTER DENNEBOOM/ MAMELODI EAST TAXI RANK, OFFLOAD AND LOAD ALL THE WAY.

7.1.1.2 DENNEBOOM\MAMELODI MAIN TAXI RANK (Origin), PRETORIA CBD (Destination) -GPTSHMATA1901A1(1001MY1001OL00052038)ALTERNATIVE 1. FROM DENNEBOOM STATION MAIN TAXI RANK, PROCEED AND JOIN PRETORIUS STREET, COLBAYN, PROCEED AND TURN LEFT INTO HEMILTON ROAD, TURN RIGHT IN EASLYN STREET, PROCEED TO

SUNNYSIDE, JOIN SKINNER STREET, TURN RIGHT VAN DER WALT STREET, PROCEED INTO BLOED STREET, PROCEED TO BLOED STREET MAIN TAXI RANK, OFFLOAD ONLY,

RETURN ROUTE:

FROM BLOED STREET MAIN TAXI RANK, TURN RIGHT INTO BOOM STREET, TURN RIGHT INTO PRINSLOO STREET, LOAD, PROCEED AND TURN LEFT INTO SCHOEMAN STREET, PROCEED STRAIGHT INTO N4 EAST, TURN LEFT INTO WATERMEYER STREET, PROCEED STRAIGHT INTO WATLOO ROAD, PROCEED AND TURN LEFT INTO ZASM STREET, PROCEED AND TURN RIGHT INTO MASAKHANE STREET, PROCEED AND ENTER DENNEBOOM STATION MAIN TAXI RANK. OFFLOAD AND LOAD.

7.1.1.2 DENNEBOOM STATION MAIN TAXI RANK (Origin), BOSMAN STATION TAXI RANK (Destination) -GPTSHMATA1902(1001MY1001K100052041)FROM DENNEBOOM STATION MAIN TAXI RANK, LOAD, PROCEED STRAIGHT INTO MASAKHANE ROAD, PROCEED STRAIGHT INTO WATLOO ROAD, PROCEED STRAIGHT INTO WATERMEYER ROAD, PROCEED AND TURN RIGHT INTO N4 WEST, PROCEED STRAIGHT INTO PRETORIUS STREET, PROCEED AND TURN LEFT INTO GORDON ROAD, LOAD AND OFFLOAD, PROCEED AND TURN RIGHT INTO DUNCAN STREET, OFFLOAD ONLY, PROCEED AND TURN RIGHT INTO LYNWOOD ROAD, LOAD AND OFFLOAD, PROCEED AND TURN RIGHT INTO PARK STREET, OFFLOAD, PROCEED AND PASS LOFTUS STADIUM, PROCEED AND TURN LEFT INTO ANDRIES STREET OFFLOAD PROCEED AND TURN RIGHT INTO BOSMAN STATION MAIN TAXI RANK, LOAD AND OFFLOAD.

RETURN USING SAME ROUTE:

7.1.1.2 DENNEBOOM/MAMELODI EAST TAXI RANK (Origin), MARABASTAD VIA GEZINA/SOUTPAN/CHAMBELIN (Destination) - GPTSHMATA1903(1001MY1001IF00052042)(A) FROM DENNEBOOM TAXI RANK, LOAD, TURN LEFT INTO TSAMAYA ROAD, PROCEED TO STORMVEOL ROAD, PROCEED TO MICHAEL BRINK STREET, TURN LEFT INTO D.F. MALAN, TURN RIGHT INTO H.F VERWOED DRIVE, PROCEED AND TURN RIGHT INTO DR SALVAGE ROAD, PROCEED TURN LEFT INTO BLOED STREET, PROCEED TURN RIGHT INTO JERUSALEM STREET, PROCEED AND ENTER JERUSALEM TAXI RANK, OFFLOAD

AND LOAD ALL THE WAY.

RETURN ROUTE:

FROM JERUSALEM TAXI RANK, LOAD, PROCEED TO BOOM STREET, PROCEED AND TURN LEFT INTO DR SALVAGE STREET, PROCEED AND TURN LEFT INTO VOORTREKKER ROAD, PROCEED TURN RIGHT INTO FREDERIKA STREET, PROCEED AND STURN RIGHT INTO FRATES STREET, PROCED AND TURN LEFT INTO MICHAEL BRIK, PROCEED TO STORMVOEL ROAD, PROCEED AND TURN RIGHT INTO MASAKHANE ROAD, PROCEED AND TURN RIGHT INTO ZASM STREET, TURN RIGHT INTO MASAKHANE STREET, PROCEED AND ENTER DENNEBOOM TAXI RANK, OFFLOAD AND LOAD ALL THE WAY.

7.1.1.2 DENNEBOOM/MAMELODI EAST TAXI RANK (Origin), MARABASTAD VIA GEZINA/SOUTPAN/CHAMBELIN (Destination) - GPTSHMATA1903A1(1001MY1001IF00052044)FROM DENNEBOOM TAXI RANK, LOAD, TURN LEFT INTO TSAMAYA ROAD, PROCEED TO STORMVOEL, PROCEED AND TURN LEFT INTO SOUTPAN ROAD, PROCEED TO BLOED STREET, OFFLOAD ONLY, TURN RIGHT INTO JERUSALEM STREET, PROCEED AND ENTER JERUSALEM TAXI RANK, OFFLOAD AND LOAD ALL THE WAY.

RETURN ROUTE:

FROM JERUSALEM TAXI RANK, LOAD, TURN RIGHT INTO BOOM STREET, PROCEED TO DR SALVAGE, PROCEED TO SOUTPAN ROAD, PROCEED AND TURN LEFT INTO SOUTPAN, PROCEED INTO MICHAEL BRINK, PROCEED TO STORMVOEL, PROCEED TO MASAKHANE ROAD, PROCEED AND TURN RIGHT INTO ZASM STREET, TURN RIGHT INTO MASAKHANE STREET, PROCEED AND ENTER DENNEBOOM TAXI RANK, OFFLOAD AND LOAD ALL THE WAY.

7.1.1.2 DENNEBOOM/MAMELODI EAST TAXI RANK (Origin), MARABASTAD VIA GEZINA/SOUTPAN/CHAMBELIN (Destination) - GPTSHMATA1903A2(1001MY1001IF00052045)FROM DENNEBOOM TAXI RANK, TURN RIGHT INTO TSAMAYA ROAD, PROCEED TO STORMVOEL ROAD,PROCEED TO MICHAEL BRINK, TURN LEFT INTO CHAMBERLIAN ROAD, PROCEED TURN RIGHT INTO SOUTPAN ROAD,PROCEED TO BLOED STREET, OFFLOAD ONLY, TURN RIGHT INTO JERUSALEM STREET, PROCEED AND ENTER JERUSALEM TAXI RANK, OFFLOAD AND LOAD ALL THE WAY.

RETURN ROUTE:

FROM JERUSALEM TAXI RANK, LOAD, TURN RIGHT INTO BOOM STREET, PROCEED TO DR SALVAGE, PROCEED TO SOUTPAN ROAD, PROCEED AND TURN LEFT INTO SOUTPAN, PROCEED TO STORMVOEL, PROCEED TO MASAKHANE ROAD, PROCEED AND TURN RIGHT INTO ZASM STREET, TURN RIGHT INTO MASAKHANE STREET, PROCEED AND ENTER DENNEBOOM TAXI RANK, OFFLOAD AND LOAD ALL THE WAY

7.1.1.3 DENNEBOOM/MAMELODI EAST TAXI RANK (Origin), MARABASTAD VIA GEZINA/SOUTPAN/CHAMBELIN (Destination) - GPTSHMATA1903A3(1001MY1001IF00052051)FROM MAMELODI EAST TAXI RANK, LOAD, TURN LEFT INTO TSAMAYA ROAD, TURN RIGHT INTO CROSS ROAD, PROCEED INTO LEDWABA STREET, PROCEED INTO SIBANDA STREET, TURN RIGHT INTO TSAMAYA ROAD, PASS DENNEBOOM TAXI RANK, PROCEED TO STORMVEOL ROAD, PROCEED TO MICHAEL BRINK STREET, TURN LEFT INTO D.F. MALAN, TURN RIGHT INTO H.F VERWOED DRIVE, PROCEED AND TURN RIGHT INTO DR SALVAGE ROAD, PROCEED TURN LEFT INTO BLOED STREET, PROCEED TURN RIGHT INTO JERUSALEM STREET, PROCEED AND ENTER JERUSALEM TAXI RANK, OFFLOAD AND LOAD ALL THE WAY.

RETURN ROUTE:

FROM JERUSALEM TAXI RANK, LOAD, PROCEED TO BOOM STREET, PROCEED AND TURN LEFT INTO DR SALVAGE STREET, PROCEED AND TURN LEFT INTO VOORTREKKER ROAD, PROCEED TURN RIGHT INTO FREDERIKA STREET, PROCEED AND TURN RIGHT INTO FRATES STREET, PROCEED AND TURN LEFT INTO MICHAEL BRINK, PROCEED TO STORMVOEL ROAD, PROCEED AND TURN RIGHT INTO MASAKHANE ROAD, PROCEED INTO TSAMAYA ROAD, TURN LEFT INTO SIBANDA STREET, TURN RIGHT INTO LEDWABA STREET, PROCEED INTO CROSS ROAD, PROCEED AND TURN LEFT INTO TSAMAYA ROAD, PROCEED AND ENTER MAMELODI EAST TAXI RANK, OFFLOAD AND ALL THE WAY.

7.1.1.3 DENNEBOOM/MAMELODI EAST TAXI RANK (Origin), MARABASTAD VIA GEZINA/SOUTPAN/CHAMBELIN (Destination) - GPTSHMATA1903A4(1001MY1001IF00052052)FROM MAMELODI EAST TAXI RANK, LOAD, TURN LEFT INTO TSAMAYA ROAD, TURN RIGHT INTO CROSS ROAD, PROCEED INTO LEDWABA STREET, PROCEED INTO SIBANDA STREET, TURN RIGHT INTO TSAMAYA ROAD, PASS DENNEBOOM TAXI RANK, PROCEED TO STORMVEOL ROAD, TURN LEFT INTO SOUTPAN ROAD, PROCEED TO DR SALVAGE ROAD, PROCEED STRAIGHT INTO BLOED STREET, OFFLOAD AND LOAD, PROCEED AND TURN RIGHT INTO JERUSALEM STREET, PROCEED AND ENTER MARABASTAD MAIN TAXI RANK, OFFLOAD AND LOAD.

RETURN USING SAME ROUTE

7.1.1.3 NELLMAPIUS TAXI RANK (Origin), MARABASTAD\JERUSELEM TAXI RANK (Destination) -

GPTSHMATA1904(1000PO1001IF00052069)FROM NELLMAPIUS TOWNSHIP MAIN TAXI RANK, LOAD, PROCEED TO ALWYN STREET, TURN RIGHT INTO OLD PRETORIA STREET, TURN RIGHT INTO HANS STRYDOM, TURN RIGHT INTO N4 WEST, PROCEED TO PRETORIUS STREET, PROCEED AND TURN RIGHT INTO BOSMAN STREET, PROCEED TURN LEFT INTO BLOEDSTREET, PROCEED TURN RIGHT INTO JERUSALEM STREET, PROCEED AND ENTER JERUSALEM TAXI RANK, OFFLOAD AND LOAD.

RETURN ROUTE:

FROM JERUSALEM TAXI RANK, LOAD, PROCEED TO BOOM STREET, PROCEED AND TURN RIGHTY INTO ANDRIES STREET, PROCEED AND TUR NLEFT INTO SCHOEMAN STREET, PROCEED TO N2 EAST, PROCEED, TURN HANS STRYDOM STREET, PROCEED AND TURN LEFT INTO OLD PRETORIA ROAD, PROCEED AND TURN ALWYN STREET, PROCEED AND ENTER NELLMAPIUS TOWN, OFFLAOD AND LOAD ALL THE WAY.

7.1.1.3 NELLMAPIUS MAIN TAXI RANK (Origin), PRINSLOO TEMPORARY ALLOCATED TAXI RANK (Destination) -GPTSHMATA1905(1000PN1000LT00052070)FROM NELLMAPIUS MAIN TAXI RANK, LOAD, PROCEED TO ALWYN STREET, TURN RIGHT INTO OLD PRETORIA ROAD, PROCEED TO CHURCH STREET, PROCEED AND TUR NLEFT IJNTO PRINSLOO STREET, TURN RIGHT INTO PRETORIA STREET, PROCEED AND TURN RIGHT INTO VANDERWALT STREET, PROCEED TO BLOED TAXI RANK, OFFLOAD, PROCEED AND TURN RIGHT INTO BOOM STREET, PROCEED INTO PRINSLOO STREET, AND ENTER PRINSLOO STREET TEMPORARY RANK, OFFLOAD AND LOAD ALL THE WAY.

RETURN ROUTE:

FROM PRINSLOO STREET TEMPORARY TAXI RANK, LOAD, PROCEED AND TURN LEFT INTO CHURCH STREET, PROCEED TO OLD PRETORIA ROAD, PROCEED AND TURN LEFT INTO ALWYN STREET, AND ENTER NELLMAPIUS TAXI RANK, OFFLOAD AND LOAD ALL THE WAY.

7.1.1.3 NELLMAPIUS MAIN TAXI RANK (Origin), BOSMAN STATION TAXI RANK (Destination) -GPTSHMATA1906(1000PN10012J00052071)FROM NELLMAPIUS TAXI RANK, LOAD, PROCEED TO ALWYN STREET, TURN LEFT INTO LESEDI STREET, PROCEED TO OLD PRETORIA ROAD, TURN LEFT INTO SIMON VERMOTEN, PROCEED AND TURN RIGHT INTO N4, PROCEED TO PRETORIUS STREET, TURN LEFT INTO PAUL KRUGER STREET,TURN RIGHT INTO SCHIDING STREET,PROCEED TO BOSMAN STATION, OFFLOAD,

RETURN BY TURNING RIGHT INTO JACOB MAREE STREET, TURN RIGHT INTO SCHOEMAN STREET, BACK INTO N4 EAST, PROCEED TURN LEFT INTO SIMON VERMOTEN, PROCEED AND TURN RIGHT INTO OLD PRETORIA ROAD, PROCEED AND ENTER NELLMAPIUS TAXI RANK, OFFLOAD AND LOAD ALL THE WAY.

7.1.1.3 NELLMAPIUS MAIN TAXI RANK (Origin), PRETORIA BLOED STREET MAIN TAXI RANK (Destination) -GPTSHMATA1907(1000PN1001OL00052072)FROM NELLMIPIUS TAXI RANK, LOAD, PROCEED INTO ALWYN STREET, TURN RIGHT INTO OLD PRETORIA ROAD, PROCEED AND TURN LEFT INTO WATERMEYER ROAD, PROCEED AND TURN RIGHT INTO N4 WEST, PROCEED TO PRETORIA STREET, PROCEED AND TURN RIGHT INTO BEATRICE STREET, PROCEEDAND TURN LEFT INTO DR SALVAGE ROAD, PROCEED TO BLOED STREET, OFFLOAD AND LOAD ALL THE WAY.

RETURN ROUTE:

FROM BLOED STREET, LOAD, TURN RIGHT INTO BOOM STREET, PROCEED AND TURN RIGHT INTO PRINSLOO STREET, PROCEED AND TURN RIGHT INOT PRINSLOO STREET, PROCEED AND TURN LEFT INTO WATERMEYER ROAD, PROCEED AND TURN RIGHT INTO PRETORIA ROAD, PROCEED AND TURN LEFT INTO ALWYN STREET, PROCEED AND ENTER NELLMAPIUS TAXI RANK, OFFLOAD AND LOAD ALL THE WAY.

7.1.1.3 NELLMAPIUS MAIN TAXI RANK (Origin), PRETORIA BLOED STREET MAIN TAXI RANK (Destination) -GPTSHMATA1907A1(1000PN10010L00052073)FROM NELLMIPIUS TAXI RANK, LOAD, PROCEED ALWYN STREET, TURN RIGHT INTO OLD PRETORIA ROAD, PROCEED TRURN RIGHT INTO SILVERTON OAKLAND ROAD, PROCEED TO STORMVOEL ROAD, PROCEED TO MICHAEL BRINK ROAD, PROCEED AND TURN LEFT INTO H.F. VERWOED DRIVE, PROCEED AND TURN RIGHT INTO DOCTOR SAVAGE ROAD, PROCEDD TO BLOED STREET RANK OFFLOAD AND LOAD ALL THE WAY.

RETURN ROUTE:

FROM BLOED STREET TAXI RANK, TURN RIGHT INTO BOOM STREET, PROCEED TO DR SALVAGE ROAD, TURN LEFT INOT VOORTREKKER ROAD, PROCEED TURN RIGHT INTO FREDERIKA STREET, PROCEED AND TURN RIGHT INTO FRATES DRIVE, TURN LEFT INTO MICHAEL BRINK STREET, PROCEED TO STORMVOEL ROAD, PROCEED AND TURN RIGHT INTO SILVERTON AUCKLAND ROAD, PROCEED AND TURN RIGHT INTO PRETORIA ROAD, PROCEED AND TURN LEFT INTO ALWYN ROAD, PROCEED AND ENTER NELLMAPIUS TAXI RANK, OFFLOAD AND LOAD ALL THE WAY.

7.1.1.3 DENNEBOOM STATION MAIN TAXI RANK (Origin), BUFFERZONE/IKAGENG/PHOMOLONG/MAMELODI

EXTENSION 6 TEMPORARY ALLOCATED TAXI RANK (Destination) -

GPTSHMATA1908(1001MY1000GX00052074)FROM DENNEBOOM STATION MAIN TAXI RANK, LOAD, TURN RIGHT INTO TSAMAYA ROAD PROCEED INTO SERAPENG STREET, PASS MAMELODI DAY HOSPITAL PROCEED ,TURN LEFT INTO MOTIMALENYORA STREET, DROP OFF AND LOAD,PROCEED AND TURN RIGHT INTO POLOMETSI STREET, DROP OFF AND LOAD,TURN RIGHT INTO MOLOKOLOKO STREET DROP OFF AND LOAD ,PROCEED TURN RIGHT INTO HINTER LAND DRIVE,PROCEED AND PASS HANS STRYDOM ROAD, DROP OFF AND LOAD,PROCEED AND CHANGE INTO MOHWELERENG STREET PROCEED UP TO HANS STRYDOM ROAD DROP OFF AND LOAD.

RETURN BACK USING THE SAME ROUTES LOAD.

7.1.1.3 DENNEBOOM STATION MAIN TAXI RANK (Origin), SHELL GARAGE\PHOMOLONG\EXT 6 TEMPORARY ALLOCATED TAXI RANK (Destination) - GPTSHMATA1909(1001MY1000GX00052075)FROM DENNEBOOM STATION MAIN TAXI RANK, LOAD, TURN RIGHT INTO TSAMAYA ROAD PROCEED AND TURN RIGHT INTO HINTER LAND DRIVE PROCEED AND PASS HANS STRYDOM ROAD, DROP OFF AND LOAD,PROCEED AND CHANGE INTO MOHWELERENG STREET PROCEED UP TO HANS STRYDOM ROAD DROP OFF AND LOAD.

RETURN1:

FROM MAHWELERENG TURN LEFT INTO HANS STRYDOM ROAD, PROCEED TURN RIGHT INTO HINTER LAND DRIVE, PROCEED TURN LEFT INTO TSAMAYA ROAD PROCEED TURN LEFT INTO DENNEBOOM MAIN TAXI RANK, DROP OFF AND LOAD.

- 7.1.1.3 DENNEBOOM STATION MAIN TAXI RANK (Origin), LION BRIDGE\MOTIMALENYORA\EXT 4 TEMPORARY ALLOCATED TAXI RANK (Destination) - GPTSHMATA1910(1001MY1001MY00052076)FROM DENNEBOOM STATION MAIN TAXI RANK .TURN RIGHT INTO TSAMAYA ROAD PROCEED AND TURN RIGHT INTO PHIRI STREET PROCEED TURN LEFT INTO HINTER LAND DRIVE PROCEED AND TURN LEFT INTO BROADWAY DRIVE ,PROCEED AND JOIN PHATUDI STREET,PROCEED TURN LEFT INTO TSAMAYA ROAD ,PROCEED NAD TURN LEFT INTO THE DENNEBOOM MAIN TAXI RANK.DROP OFF AND LOAD.
- 7.1.1.4 DENNEBOOM STATION MAIN TAXI RANK (Origin), PHASE 5\RDP\LUSAKA\EXT1\EXT 5 TEMPORARY ALLOACTED TAXI RANK (Destination) - GPTSHMATA1911(1001MY1205RN00052079)FROM DENNEBOOM STATION MAIN TAXI RANK .TURN RIGHT INTO TSAMAYA ROAD PROCEED AND TURN RIGHT INTO SHILOBANE STREET DROP OFF AND LOAD,PROCEED TURN LEFT INTO HANS STRYDOM ROAD,PROCEED AND TURN RIGHT INTO HECTOR PIETERSON DRIVE DROP OFF AND LOAD.

RETURN BACK USING THE SAME ROUTES.

- 7.1.1.4 DENNEBOOM STATION MAIN TAXI RANK (Origin), MAHUBE\EXT10\EXT17 TEMPORARY ALLOCATED TAXI RANK (Destination) - GPTSHMATA1912(1001MY1000NP00052081)FROM DENNEBOOM STATION MAIN TAXI RANK .TURN RIGHT INTO TSAMAYA ROAD PROCEED AND TURN RIGHT INTO MALULEKE STREET, JOIN HANS STRYDOM,TURN LEFT IN TSAMAYA ROAD PROCEED AND TURN LEFT INTO DENNEBOOM STATION MAIN TAXI RANK.
- 7.1.1.4 DENNEBOOM STATION MAIN TAXI RANK (Origin), DENNILTON MAIN TAXI RANK* (Destination) -GPSTH(MATA)1933 (1001MY10020G00170533)FROM DENNEBOOM/ MAMELODI EAST TAXI RANK LOAD, TURN RIGHT INTO TSAMAYA ROAD, PROCEED AND TURN LEFT INTO BAVIAAN ROAD, PROCEED STRAIGHT AND JOIN MOLOTO, PROCEED AND PASS MOLOTO VILLAGE, PROCEED AND TURN LEFT INTO KWAMHLANGA TAXI RANK, OFF LOAD AND RETURN BACK TO MOLOTO ROAD, PROCEED AND TURN RIGHT INTO DENNILTON ROAD, PROCEED AND OFFF LOAD AT MOTHETSI SHOPPING CENTER, PHILADELPHIA HOSPITAL, TURN RIGHT INTO VERINA ROAD, TURN LEFT INTO DENNILTON TAXI RANK, OFFLOAD AND LOAD.

RETURN BACK SAME ROUTE TO DENNEBOOM /MAMELODI EAST TAXI RANK.

7.1.1.4 DENNEBOOM\MAMELODI MAIN TAXI RANK (Origin), CENTURION TAXI RANK (Destination) GPTSH(MATA)1935(1001P91001KT00170561)ALTERNATIVE: From N1 turn left into Rigel Avenue, turn right into Rigel
 Avenue proceed straight and turn left into Nepture street proceed and turn left into Orion street and turn right into
 Muskejaad street proceed turn right into Cliff street proceed into Skilpal street proceed and turn left into Elephant street
 proceed and off rand into Delmas Road turn right into Hans strydom proceed and join M10 Sunderland Ridge turn left
 into Kruger Avenue turn right into Hofmeyer turn left into Botha Avenue proceed and turn right into M19 Cantonment
 Road.

Proceed and join Rabie proceed and turn left into Jean Avenue proceed and turn right into Hendrick Verwoed Avenue. Proceed and turn left into Embarkment road proceed and turn right into Gordon Hood and turn left into Heuwel Avenue proceed and turn right into Mike Crawford street proceed into Centurion taxi rank. RETURN ROUTE FROM CENTURION TO MAMELODI Nellmapius to John Voster.

From Centurion main taxi rank proceed and turn right into South street proceed and turn right into Heuwel street proceed and turn left into John Voster proceed and turn left into Nellmapius road proceed straight pass R21 proceed and turn left into Delmas Road proceed and turn right into N1 north proceed and join N4 proceed and turn left into Water Meyer proceed and join Watloo Road proceed and turn right into Tsamaya Road, proceed and turn right into Denneboom main taxi rank.

7.1.1.4 Silverton (Old Pretoria Rd) (Origin), EASTLYN PLAZA MAIN TAXI RANK (Destination) -

GPTSH(MATA)1936(1000PH1001TZ00170565)From Silverton station on Moreleta street proceed straight towards west turn right into Dykor street proceed straight, turn left into Stormvoel street proceed straight turn right into Malgas road and turn left into East Lynn taxi rank. Drop off and load all the way.

B. From Silverton station on Moreleta street towards west proceed straight turn right into Cresswell street proceed turn left into koedoespoort street proceed straight into Baviaanspoort road and turn left into Malgas street and turn left into East Lynn taxi tank. Drop off and load all the way.

7.1.1.4 DENNEBOOM/MAMELODI EAST TAXI RANK (Origin), SOSHANGUVE (SOSHANGUVE) (Destination) -

GPTSH(MATA)1936A(1001QA1000MW00170899)From Denneboom Taxi Rank in Mamelodi via Stormvoel Road into N1 High way join to Bakwena Platinum Road- join Mabopane High Way (R80) – join Commissioner Street- proceed and turn right into Buitekant Street – proceed and turn left into Rietgat Taxi Rank and back to Mamelodi using the same route off loading only.

From Rietgat Taxi rank in Soshanguve- turn right into Buitekant Street- proceed into Commissioner Street – join Mabopane High Way (R80) join Bakwena Platinum Road join N1 High Way into Stormvoel Road turn right into Denneboom Taxi rank off loading only and return back to Soshanguve using the same route. ALTERNATIVE ROUTE

From Denneboom Taxi Rank in Mamelodi turn left into Stormvoel road, proceed with Stormvoel road, turn right into N1 Pietersburg High Way proceed and turn left into Walmanstal R163 road proceed and turn right into Hammanskraal R101 road, turn right into Rooival R101 road proceed and turn right into Soutpans M35 road, proceed and turn left into Soshanguve road and turn right into Commissioner road proceed and turn right into Buitekant Street proceed and turn left into Rietgat Taxi Rank in Soshanguve and return using the same route(back to denneboom taxi rank) in Mamelodi.

- 7.1.1.4 MAMELODI EAST TEMPORARY ALLOCATED TAXI RANK (Origin), ROSSLYN MAIN TAXI RANK (Destination) -GPTSH(MATA)1931A1(10024D1001Q600170903)From Mamelodi East informal Taxi Rank join Baviaan Road proceed and turn left into Zambezi/ cullinan Road proceed, drop and load at Baviaanspoort, kameeldrift, Zambezi Shopping mall, kolonade, Sinoville proceed and turn right into Lavender road, turn left into Onderstepoort, proceed and pass Akasia proceed and join Brits Road proceed and join Rosslyn road proceed and turn left into Rosslyn Shopping Centre proceed and turn left into Rosslyn Taxi Rank drop and load all the way.
- 7.1.1.4 Silverton (Old Pretoria Rd) (Origin), Silverton (Old Pretoria Rd) (Destination) -

GPTSH(MATA)1937(1000PH1000PH00170570)FROM SILVERTON RAILWAY STATION TO AROUND SILVERTON AREA

From Silverton station on Moreleta street towards west proceed straight turn left into Cresswell street proceed turn right into Pretoria Road proceed straight turn left into Cussonia street proceed straight turn left into Onida street proceed join Fakkel street proceed straight turn left into Moreleta street to Silverton station load and off load. Drop off and load all the way.

B. From Silverton station on Moreleta street toward west into Dykor street proceed straight turn left into Pretoria street proceed and turn right into Fakkel street proceed and turn left into President street proceed straight turn left into Van wyk street proceed straight turn left into Jansmyn street proceed and turn right into Fountain street proceed turn left into Moreleta street. Proceed up to Silverton station informal taxi rank, drop off and load all the way.

7.1.1.4 DENNEBOOM\MAMELODI MAIN TAXI RANK (Origin), DE LA REY (Lyttleton Manor) (Destination) - GPTSH(MATA)1938(1001P91372YD00170574)ALTERNATIVE

From Denneboom – Simon Ver Mooten turn left proceed – drop and load on corner Hans Strydom (M10) and R104 (Bronkhorstpruit) proceed straight drop and load into Mooiplaas A.H. proceed into Pienaarspoort A.H. area drop and load proceed and turn right on R515 (R25) Kempton park.

Proceed into Bapsfontein A.H. Road. Proceed drop & load in Donkerhoek A.H. area proceed drop/load in Boschkop A.H. area proceed drop/load in Kanana informal settlement area.

Proceed and turn left into R25 drop/load on Rietfontein A.H. area proceed drop/load in Dorstfontein A.H. area proceed drop/load in Vaalbank A.H. area. Proceed and turn left into Dela Ray street proceed turn right into Lamhan street informal taxi rank.

Return the same route drop off and load all the way.

RETURN ROUTE

From Onbekend informal taxi rank proceed straight on R25 Bronkhorstpruit Road proceed and pass corner M6 and R25 informal taxi rank proceed on R25 north and turn left into R515 (R25) proceed and turn left into R104 proceed and turn right into Hans Strydom proceed into Mamelodi East taxi rank drop off and load all the way.

7.1.1.4 DENNEBOOM STATION MAIN TAXI RANK (Origin), Ga-Kgapane (Duiwelskloof) (Destination) -

GPTSH(MATA)1939(1001MY1208Q810278267)DENNEBOOM /MÀMELODI EAST TAXI RANK. GA-KGAPANE MAIN TAXI RANK FROM DENNEBOOM/MAMELODI EAST TAXI RANK, LOAD, TURN LEFT INTO TSAMAYA ROAD, PROCEED STRAIGHT AND JOIN STORMVOEL ROAD, TURN RIGHT INTO N1 NORTH, OFFRAMP INTO TZANEEN ROAD, PROCEED AND PASS PIETERSBURG, TURN RIGHT INTO SOLOMON DALE ROAD, PROCEED

AND PASS MOEKETSI RAILWAY STATION, JOIN DUIWELKLOOF ROAD, TURN LEFT INTO MODJADJI DRIVE, TURN LEFT INTO GA-KGAPANE MAIN TAXI RANK. OFF-LOAD AND LOAD. RETURN BACK SAME ROUTE TO DENNEBOOM /MAMELODI EAST TAXI RANK.

1) AOGPGP012715 5	4 2) LESIBA ALFRED MAKGAHLELA 7501175620087	3) 701 LETHABONG, MAMELODI EAST, PRETORIA, 0122 MAMELODI AMALGAMATED TAXI ASSOCIATION		
 4) not available 6) 	New OL	5) 1 x 15 (Seating) Gazette Number: GPGTSHW913 (16 Jul 2019)		
7.1.) Proposed List of Routes7.1.1.) Minibus taxi-type service				
 7.1.1.1. DENNEBOOM\MAMELODI MAIN TAXI RANK (Origin), DE LA REY (Lyttleton Manor) (Destination) - GPTSH(MATA)1938(1001P91372YD00170574)ALTERNATIVE From Denneboom – Simon Ver Mooten turn left proceed – drop and load on corner Hans Strydom (M10) and R104 (Bronkhorstpruit) proceed straight drop and load into Mooiplaas A.H. proceed into Pienaarspoort A.H. area drop and load proceed and turn right on R515 (R25) Kempton park. Proceed into Bapsfontein A.H. Road. Proceed drop & load in Donkerhoek A.H. area proceed drop/load in Boschkop A.H. area proceed and turn left into R25 drop/load on Rietfontein A.H. area proceed drop/load in Dorstfontein A.H. area proceed drop/load in Vaalbank A.H. area. Proceed and turn left into Dela Ray street proceed turn right into Lamhan street informal taxi rank. Return the same route drop off and load all the way. RETURN ROUTE From Onbekend informal taxi rank proceed straight on R25 Bronkhorstpruit Road proceed and turn left into R104 proceed and turn right into Hans Strydom proceed into Mamelodi East taxi rank drop off and load all the way. 				
GPTSH(M/ AREA From Silver into Pretori Fakkel stre way. B. From Sil proceed an street proce	rton station on Moreleta street towards west a Road proceed straight turn left into Cusso et proceed straight turn left into Moreleta str verton station on Moreleta street toward we id turn right into Fakkel street proceed and to	I SILVERTON RAILWAY STATION TO AROUND SILVERTON proceed straight turn left into Cresswell street proceed turn right nia street proceed straight turn left into Onida street proceed join eet to Silverton station load and off load. Drop off and load all the st into Dykor street proceed straight turn left into Pretoria street urn left into President street proceed straight turn left into Van wyk ceed and turn right into Fountain street proceed turn left into		
GPTSH(M/ High way jo right into Bi loading onl From Rietg Mabopane Denneboor ALTERNAT From Den Pietersburg road, turn r Soshanguv	ATA)1936A(1001QA1000MW00170899)Fro bin to Bakwena Platinum Road-join Mabopa uitekant Street – proceed and turn left into R y. at Taxi rank in Soshanguve- turn right into E High Way (R80) join Bakwena Platinum Roa n Taxi rank off loading only and return back FIVE ROUTE neboom Taxi Rank in Mamelodi turn left into g High Way proceed and turn left into Walma ight into Rooival R101 road proceed and tur re road and turn right into Commissioner roa	, SOSHANGUVE (SOSHANGUVE) (Destination) - m Denneboom Taxi Rank in Mamelodi via Stormvoel Road into N1 ane High Way (R80) – join Commissioner Street- proceed and turn lietgat Taxi Rank and back to Mamelodi using the same route off Buitekant Street- proceed into Commissioner Street – join ad join N1 High Way into Stormvoel Road turn right into to Soshanguve using the same route. Stormvoel road, proceed with Stormvoel road, turn right into N1 anstal R163 road proceed and turn right into Hammanskraal R101 n right into Soutpans M35 road, proceed and turn left into d proceed and turn right into Buitekant Street proceed and turn left the same route(back to denneboom taxi rank) in Mamelodi.		
GPTSH(MA and turn lef kolonade, S proceed an	ATA)1931A1(10024D1001Q600170903)Froi ft into Zambezi/ cullinan Road proceed, drop Sinoville proceed and turn right into Lavende	RANK (Origin), ROSSLYN MAIN TAXI RANK (Destination) - m Mamelodi East informal Taxi Rank join Baviaan Road proceed and load at Baviaanspoort, kameeldrift, Zambezi Shopping mall, er road, turn left into Onderstepoort, proceed and pass Akasia road proceed and turn left into Rosslyn Shopping Centre proceed ne way.		
GPTSH(MA		MAIN TAXI RANK (Destination) - Silverton station on Moreleta street proceed straight towards west o Stormvoel street proceed straight turn right into Malgas road and		

turn left into East Lynn taxi rank. Drop off and load all the way. B. From Silverton station on Moreleta street towards west proceed straight turn right into Cresswell street proceed turn

left into koedoespoort street proceed straight into Baviaanspoort road and turn left into Malgas street and turn left into East Lynn taxi tank. Drop off and load all the way.

7.1.1.6. DENNEBOOM\MAMELODI MAIN TAXI RANK (Origin), CENTURION TAXI RANK (Destination) -

GPTSH(MATA)1935(1001P91001KT00170561)ALTERNATIVE: From N1 turn left into Rigel Avenue, turn right into Rigel Avenue proceed straight and turn left into Nepture street proceed and turn left into Orion street and turn right into Muskejaad street proceed turn right into Cliff street proceed into Skilpal street proceed and turn left into Elephant street proceed and turn left into Cliff street.

Proceed and off rand into Delmas Road turn right into Hans strydom proceed and join M10 Sunderland Ridge turn left into Kruger Avenue turn right into Hofmeyer turn left into Botha Avenue proceed and turn right into M19 Cantonment Road.

Proceed and join Rabie proceed and turn left into Jean Avenue proceed and turn right into Hendrick Verwoed Avenue. Proceed and turn left into Embarkment road proceed and turn right into Gordon Hood and turn left into Heuwel Avenue proceed and turn right into Mike Crawford street proceed into Centurion taxi rank. RETURN ROUTE FROM CENTURION TO MAMELODI

Nellmapius to John Voster.

From Centurion main taxi rank proceed and turn right into South street proceed and turn right into Heuwel street proceed and turn left into John Voster proceed and turn left into Nellmapius road proceed straight pass R21 proceed and turn left into Delmas Road proceed and turn right into N1 north proceed and join N4 proceed and turn left into Water Meyer proceed and join Watloo Road proceed and turn right into Tsamaya Road, proceed and turn right into Denneboom main taxi rank.

7.1.1.7. DENNEBOOM STATION MAIN TAXI RANK (Origin), DENNILTON MAIN TAXI RANK* (Destination) -GPSTH(MATA)1933 (1001MY10020G00170533)FROM DENNEBOOM/ MAMELODI EAST TAXI RANK LOAD, TURN RIGHT INTO TSAMAYA ROAD, PROCEED AND TURN LEFT INTO BAVIAAN ROAD, PROCEED STRAIGHT AND JOIN MOLOTO, PROCEED AND PASS MOLOTO VILLAGE, PROCEED AND TURN LEFT INTO KWAMHLANGA TAXI RANK, OFF LOAD AND RETURN BACK TO MOLOTO ROAD, PROCEED AND TURN RIGHT INTO DENNILTON ROAD, PROCEED AND OFFF LOAD AT MOTHETSI SHOPPING CENTER, PHILADELPHIA HOSPITAL, TURN RIGHT INTO VERINA ROAD, TURN LEFT INTO DENNILTON TAXI RANK, OFFLOAD AND LOAD.

RETURN BACK SAME ROUTE TO DENNEBOOM /MAMELODI EAST TAXI RANK.

- 7.1.1.8. DENNEBOOM STATION MAIN TAXI RANK (Origin), Ga-Kgapane (Duiwelskloof) (Destination) -GPTSH(MATA)1939(1001MY1208Q810278267)DENNEBOOM /MAMELODI EAST TAXI RANK. GA-KGAPANE MAIN TAXI RANK FROM DENNEBOOM/MAMELODI EAST TAXI RANK, LOAD, TURN LEFT INTO TSAMAYA ROAD, PROCEED STRAIGHT AND JOIN STORMVOEL ROAD, TURN RIGHT INTO N1 NORTH, OFFRAMP INTO TZANEEN ROAD, PROCEED AND PASS PIETERSBURG, TURN RIGHT INTO SOLOMON DALE ROAD, PROCEED AND PASS MOEKETSI RAILWAY STATION, JOIN DUIWELKLOOF ROAD, TURN LEFT INTO MODJADJI DRIVE , TURN LEFT INTO GA-KGAPANE MAIN TAXI RANK. OFF-LOAD AND LOAD. RETURN BACK SAME ROUTE TO DENNEBOOM /MAMELODI EAST TAXI RANK.
- 7.1.1.9. DENNEBOOM STATION MAIN TAXI RANK (Origin), MAHUBE\EXT10\EXT17 TEMPORARY ALLOCATED TAXI RANK (Destination) - GPTSHMATA1912(1001MY1000NP00052081)FROM DENNEBOOM STATION MAIN TAXI RANK .TURN RIGHT INTO TSAMAYA ROAD PROCEED AND TURN RIGHT INTO MALULEKE STREET, JOIN HANS STRYDOM,TURN LEFT IN TSAMAYA ROAD PROCEED AND TURN LEFT INTO DENNEBOOM STATION MAIN TAXI RANK.
- 7.1.1.1 DENNEBOOM STATION MAIN TAXI RANK (Origin), LION BRIDGE\MOTIMALENYORA\EXT 4 TEMPORARY ALLOCATED TAXI RANK (Destination) - GPTSHMATA1910(1001MY1001MY00052076)FROM DENNEBOOM STATION MAIN TAXI RANK .TURN RIGHT INTO TSAMAYA ROAD PROCEED AND TURN RIGHT INTO PHIRI STREET PROCEED TURN LEFT INTO HINTER LAND DRIVE PROCEED AND TURN LEFT INTO BROADWAY DRIVE ,PROCEED AND JOIN PHATUDI STREET,PROCEED TURN LEFT INTO TSAMAYA ROAD ,PROCEED NAD TURN LEFT INTO THE DENNEBOOM MAIN TAXI RANK.DROP OFF AND LOAD.
- 7.1.1.1 DENNEBOOM STATION MAIN TAXI RANK (Origin), BUFFERZONE/IKAGENG/PHOMOLONG/MAMELODI EXTENSION 6 TEMPORARY ALLOCATED TAXI RANK (Destination) -GPTSHMATA1908(1001MY1000GX00052074)FROM DENNEBOOM STATION MAIN TAXI RANK, LOAD, TURN RIGHT INTO TSAMAYA ROAD PROCEED INTO SERAPENG STREET, PASS MAMELODI DAY HOSPITAL PROCEED ,TURN LEFT INTO MOTIMALENYORA STREET, DROP OFF AND LOAD,PROCEED AND TURN RIGHT INTO POLOMETSI STREET, DROP OFF AND LOAD,TURN RIGHT INTO MOLOKOLOKO STREET DROP OFF AND LOAD,PROCEED TURN RIGHT INTO HINTER LAND DRIVE,PROCEED AND PASS HANS STRYDOM ROAD, DROP OFF AND LOAD,PROCEED AND CHANGE INTO MOHWELERENG STREET PROCEED UP TO HANS STRYDOM ROAD DROP OFF AND LOAD.

RETURN BACK USING THE SAME ROUTES LOAD.

7.1.1.1 DENNEBOOM/MAMELODI EAST TAXI RANK (Origin), MARABASTAD VIA GEZINA/SOUTPAN/CHAMBELIN

(Destination) - GPTSHMATA1903A3(1001MY1001IF00052051)FROM MAMELODI EAST TAXI RANK, LOAD, TURN LEFT INTO TSAMAYA ROAD, TURN RIGHT INTO CROSS ROAD, PROCEED INTO LEDWABA STREET, PROCEED INTO SIBANDA STREET, TURN RIGHT INTO TSAMAYA ROAD, PASS DENNEBOOM TAXI RANK, PROCEED TO STORMVEOL ROAD, PROCEED TO MICHAEL BRINK STREET, TURN LEFT INTO D.F. MALAN, TURN RIGHT INTO H.F VERWOED DRIVE, PROCEED AND TURN RIGHT INTO DR SALVAGE ROAD, PROCEED TURN LEFT INTO BLOED STREET, PROCEED TURN RIGHT INTO JERUSALEM STREET, PROCEED AND ENTER JERUSALEM TAXI RANK, OFFLOAD AND LOAD ALL THE WAY.

RETURN ROUTE:

FROM JERUSALEM TAXI RANK, LOAD, PROCEED TO BOOM STREET, PROCEED AND TURN LEFT INTO DR SALVAGE STREET, PROCEED AND TURN LEFT INTO VOORTREKKER ROAD, PROCEED TURN RIGHT INTO FREDERIKA STREET, PROCEED AND TURN RIGHT INTO FRATES STREET, PROCEED AND TURN LEFT INTO MICHAEL BRINK, PROCEED TO STORMVOEL ROAD, PROCEED AND TURN RIGHT INTO MASAKHANE ROAD, PROCEED INTO TSAMAYA ROAD, TURN LEFT INTO SIBANDA STREET, TURN RIGHT INTO LEDWABA STREET, PROCEED INTO CROSS ROAD, PROCEED AND TURN LEFT INTO TSAMAYA ROAD, PROCEED AND ENTER MAMELODI EAST TAXI RANK, OFFLOAD AND ALL THE WAY.

7.1.1.1 NELLMAPIUS TAXI RANK (Origin), MARABASTAD\JERUSELEM TAXI RANK (Destination) -GPTSHMATA1904(1000PO1001)F00052069)FROM NELLMAPIUS TOWNSHIP MAIN TAXI RANK, LOAD, PROCEED TO ALWYN STREET, TURN RIGHT INTO OLD PRETORIA STREET, TURN RIGHT INTO HANS STRYDOM, TURN RIGHT INTO N4 WEST, PROCEED TO PRETORIUS STREET, PROCEED AND TURN RIGHT INTO BOSMAN STREET,PROCEED TURN LEFT INTO BLOEDSTREET, PROCEED TURN RIGHT INTO JERUSALEM STREET, PROCEED AND ENTER JERUSALEM TAXI RANK, OFFLOAD AND LOAD.

RETURN ROUTE:

FROM JERUSALEM TAXI RANK, LOAD, PROCEED TO BOOM STREET, PROCEED AND TURN RIGHTY INTO ANDRIES STREET, PROCEED AND TUR NLEFT INTO SCHOEMAN STREET, PROCEED TO N2 EAST, PROCEED, TURN HANS STRYDOM STREET, PROCEED AN D TURN LEFT INTO OLD PRETORIA ROAD, PROCEED AND TURN ALWYN STREET, PROCEED AND ENTER NELLMAPIUS TOWN, OFFLAOD AND LOAD ALL THE WAY.

7.1.1.1 NELLMAPIUS MAIN TAXI RANK (Origin), BOSMAN STATION TAXI RANK (Destination) -GPTSHMATA1906(1000PN10012J00052071)FROM NELLMAPIUS TAXI RANK, LOAD, PROCEED TO ALWYN STREET, TURN LEFT INTO LESEDI STREET, PROCEED TO OLD PRETORIA ROAD, TURN LEFT INTO SIMON VERMOTEN, PROCEED AND TURN RIGHT INTO N4, PROCEED TO PRETORIUS STREET, TURN LEFT INTO PAUL KRUGER STREET,TURN RIGHT INTO SCHIDING STREET,PROCEED TO BOSMAN STATION, OFFLOAD,

RETURN BY TURNING RIGHT INTO JACOB MAREE STREET, TURN RIGHT INTO SCHOEMAN STREET, BACK INTO N4 EAST, PROCEED TURN LEFT INTO SIMON VERMOTEN, PROCEED AND TURN RIGHT INTO OLD PRETORIA ROAD, PROCEED AND ENTER NELLMAPIUS TAXI RANK, OFFLOAD AND LOAD ALL THE WAY.

7.1.1.1 NELLMAPIUS MAIN TAXI RANK (Origin), PRETORIA BLOED STREET MAIN TAXI RANK (Destination) -GPTSHMATA1907A1(1000PN10010L00052073)FROM NELLMIPIUS TAXI RANK, LOAD, PROCEED ALWYN STREET, TURN RIGHT INTO OLD PRETORIA ROAD, PROCEED TRURN RIGHT INTO SILVERTON OAKLAND ROAD, PROCEED TO STORMVOEL ROAD, PROCEED TO MICHAEL BRINK ROAD, PROCEED AND TURN LEFT INTO H.F. VERWOED DRIVE, PROCEED AND TURN RIGHT INTO DOCTOR SAVAGE ROAD, PROCEDD TO BLOED STREET RANK OFFLOAD AND LOAD ALL THE WAY.

RETURN ROUTE:

FROM BLOED STREET TAXI RANK, TURN RIGHT INTO BOOM STREET, PROCEED TO DR SALVAGE ROAD, TURN LEFT INOT VOORTREKKER ROAD, PROCEED TURN RIGHT INTO FREDERIKA STREET, PROCEED AND TURN RIGHT INTO FRATES DRIVE, TURN LEFT INTO MICHAEL BRINK STREET, PROCEED TO STORMVOEL ROAD, PROCEED AND TURN RIGHT INTO SILVERTON AUCKLAND ROAD, PROCEED AND TURN RIGHT INTO PRETORIA ROAD, PROCEED AND TURN LEFT INTO ALWYN ROAD, PROCEED AND ENTER NELLMAPIUS TAXI RANK, OFFLOAD AND LOAD ALL THE WAY.

7.1.1.1 NELLMAPIUS MAIN TAXI RANK (Origin), PRETORIA BLOED STREET MAIN TAXI RANK (Destination) -GPTSHMATA1907(1000PN10010L00052072)FROM NELLMIPIUS TAXI RANK, LOAD, PROCEED INTO ALWYN STREET, TURN RIGHT INTO OLD PRETORIA ROAD, PROCEED AND TURN LEFT INTO WATERMEYER ROAD, PROCEED AND TURN RIGHT INTO N4 WEST, PROCEED TO PRETORIA STREET, PROCEED AND TURN RIGHT INTO BEATRICE STREET, PROCEEDAND TURN LEFT INTO DR SALVAGE ROAD, PROCEED TO BLOED STREET, OFFLOAD AND LOAD ALL THE WAY.

RETURN ROUTE:

FROM BLOED STREET, LOAD, TURN RIGHT INTO BOOM STREET, PROCEED AND TURN RIGHT INTO PRINSLOO STREET, PROCEED AND TURN RIGHT INOT PRINSLOO STREET, PROCEED AND TURN LEFT INTO

WATERMEYER ROAD, PROCEED AND TURN RIGHT INTO PRETORIA ROAD, PROCEED AND TURN LEFT INTO ALWYN STREET, PROCEED AND ENTER NELLMAPIUS TAXI RANK, OFFLOAD AND LOAD ALL THE WAY.

7.1.1.1 NELLMAPIUS MAIN TAXI RANK (Origin), PRINSLOO TEMPORARY ALLOCATED TAXI RANK (Destination) -GPTSHMATA1905(1000PN1000LT00052070)FROM NELLMAPIUS MAIN TAXI RANK, LOAD, PROCEED TO ALWYN STREET, TURN RIGHT INTO OLD PRETORIA ROAD, PROCEED TO CHURCH STREET, PROCEED AND TUR NLEFT IJNTO PRINSLOO STREET, TURN RIGHT INTO PRETORIA STREET, PROCEED AND TURN RIGHT INTO VANDERWALT STREET, PROCEED TO BLOED TAXI RANK, OFFLOAD, PROCEED AND TURN RIGHT INTO BOOM STREET, PROCEED INTO PRINSLOO STREET, AND ENTER PRINSLOO STREET TEMPORARY RANK, OFFLOAD AND LOAD ALL THE WAY.

RETURN ROUTE:

FROM PRINSLOO STREET TEMPORARY TAXI RANK, LOAD, PROCEED AND TURN LEFT INTO CHURCH STREET, PROCEED TO OLD PRETORIA ROAD, PROCEED AND TURN LEFT INTO ALWYN STREET, AND ENTER NELLMAPIUS TAXI RANK, OFFLOAD AND LOAD ALL THE WAY.

7.1.1.1 DENNEBOOM/MAMELODI EAST TAXI RANK (Origin), MARABASTAD VIA GEZINA/SOUTPAN/CHAMBELIN (Destination) - GPTSHMATA1903A4(1001MY1001IF00052052)FROM MAMELODI EAST TAXI RANK, LOAD, TURN LEFT INTO TSAMAYA ROAD, TURN RIGHT INTO CROSS ROAD, PROCEED INTO LEDWABA STREET, PROCEED INTO SIBANDA STREET, TURN RIGHT INTO TSAMAYA ROAD, PASS DENNEBOOM TAXI RANK, PROCEED TO STORMVEOL ROAD, TURN LEFT INTO SOUTPAN ROAD, PROCEED TO DR SALVAGE ROAD, PROCEED STRAIGHT INTO BLOED STREET, OFFLOAD AND LOAD, PROCEED AND TURN RIGHT INTO JERUSALEM STREET, PROCEED AND ENTER MARABASTAD MAIN TAXI RANK, OFFLOAD AND LOAD.

RETURN USING SAME ROUTE

7.1.1.1 DENNEBOOM/MAMELODI EAST TAXI RANK (Origin), MARABASTAD VIA GEZINA/SOUTPAN/CHAMBELIN (Destination) - GPTSHMATA1903A2(1001MY1001IF00052045)FROM DENNEBOOM TAXI RANK, TURN RIGHT INTO TSAMAYA ROAD, PROCEED TO STORMVOEL ROAD,PROCEED TO MICHAEL BRINK, TURN LEFT INTO CHAMBERLIAN ROAD, PROCEED TURN RIGHT INTO SOUTPAN ROAD,PROCEED TO BLOED STREET, OFFLOAD ONLY, TURN RIGHT INTO JERUSALEM STREET, PROCEED AND ENTER JERUSALEM TAXI RANK, OFFLOAD AND LOAD ALL THE WAY.

RETURN ROUTE:

FROM JERUSALEM TAXI RANK, LOAD, TURN RIGHT INTO BOOM STREET, PROCEED TO DR SALVAGE, PROCEED TO SOUTPAN ROAD, PROCEED AND TURN LEFT INTO SOUTPAN, PROCEED TO STORMVOEL, PROCEED TO MASAKHANE ROAD, PROCEED AND TURN RIGHT INTO ZASM STREET, TURN RIGHT INTO MASAKHANE STREET, PROCEED AND ENTER DENNEBOOM TAXI RANK, OFFLOAD AND LOAD ALL THE WAY

7.1.1.2 DENNEBOOM/MAMELODI EAST TAXI RANK (Origin), MARABASTAD VIA GEZINA/SOUTPAN/CHAMBELIN (Destination) - GPTSHMATA1903(1001MY1001IF00052042)(A) FROM DENNEBOOM TAXI RANK, LOAD, TURN LEFT INTO TSAMAYA ROAD, PROCEED TO STORMVEOL ROAD, PROCEED TO MICHAEL BRINK STREET, TURN LEFT INTO D.F. MALAN, TURN RIGHT INTO H.F VERWOED DRIVE, PROCEED AND TURN RIGHT INTO DR SALVAGE ROAD, PROCEED TURN LEFT INTO BLOED STREET, PROCEED TURN RIGHT INTO JERUSALEM STREET, PROCEED AND ENTER JERUSALEM TAXI RANK, OFFLOAD AND LOAD ALL THE WAY.

RETURN ROUTE:

FROM JERUSALEM TAXI RANK, LOAD, PROCEED TO BOOM STREET, PROCEED AND TURN LEFT INTO DR SALVAGE STREET, PROCEED AND TURN LEFT INTO VOORTREKKER ROAD, PROCEED TURN RIGHT INTO FREDERIKA STREET, PROCEED AND STURN RIGHT INTO FRATES STREET, PROCED AND TURN LEFT INTO MICHAEL BRIK, PROCEED TO STORMVOEL ROAD, PROCEED AND TURN RIGHT INTO MASAKHANE ROAD, PROCEED AND TURN RIGHT INTO ZASM STREET, TURN RIGHT INTO MASAKHANE STREET, PROCEED AND ENTER DENNEBOOM TAXI RANK, OFFLOAD AND LOAD ALL THE WAY.

7.1.1.2 DENNEBOOM STATION MAIN TAXI RANK (Origin), PRETORIA BLOED STREET MAIN TAXI RANK (Destination) -GPTSHMATA1901(1001MY1001OL00052037)FROM DENNEBOOM/MAMELODI EAST TAXI RANK, LOAD, TURN LEFT INTO TSAMAYA ROAD,PROCEED TO WATLOO ROAD, TURN RIGHT INTO OLD PRETORIA ROAD, PROCEED INTO CHURCH STREET, PROCEED AND TURN LEFT INTO PRINSLOO STREET,TURN RIGHT INTO PRETORIUS STREET, TURN RIGHT INTO VANDER WALT STREET, PROCEED AND TURN RIGHT INTO BLOED STREET TAXI RANK, OFFLOAD AND LOAD. OFFLOAD AND LOAD ALL THE WAY.

RETURN ROUTE:

FROM BLOED STREET MAIN TAXI RANK, LOAD, TURN RIGHT INTO PRINSLOO STREET, PROCEED AND TURN LEFT INTO VERMELEUN STREET, PROCEED INTO CHURCH STREET, PROCEED TO OLD PRETORIA ROAD,

PROCEED AND TURN LEFT INTO WATLOO ROAD, TURN INTO ZASM STREET, TURN INTO MASAKHANE ROAD, PROCEED AND ENTER DENNEBOOM/ MAMELODI EAST TAXI RANK, OFFLOAD AND LOAD ALL THE WAY.

7.1.1.2 DENNEBOOM STATION MAIN TAXI RANK (Origin), BOSMAN STATION TAXI RANK (Destination) -GPTSHMATA1902(1001MY1001K100052041)FROM DENNEBOOM STATION MAIN TAXI RANK, LOAD, PROCEED STRAIGHT INTO MASAKHANE ROAD, PROCEED STRAIGHT INTO WATLOO ROAD, PROCEED STRAIGHT INTO WATERMEYER ROAD, PROCEED AND TURN RIGHT INTO N4 WEST, PROCEED STRAIGHT INTO PRETORIUS STREET, PROCEED AND TURN LEFT INTO GORDON ROAD, LOAD AND OFFLOAD, PROCEED AND TURN RIGHT INTO DUNCAN STREET, OFFLOAD ONLY, PROCEED AND TURN RIGHT INTO LYNWOOD ROAD, LOAD AND OFFLOAD, PROCEED AND TURN RIGHT INTO PARK STREET, OFFLOAD, PROCEED AND TURN RIGHT INTO STADIUM, PROCEED AND TURN LEFT INTO ANDRIES STREET OFFLOAD PROCEED AND TURN RIGHT INTO BOSMAN STATION MAIN TAXI RANK, LOAD AND OFFLOAD.

RETURN USING SAME ROUTE:

7.1.1.2 DENNEBOOM/MAMELODI EAST TAXI RANK (Origin), MARABASTAD VIA GEZINA/SOUTPAN/CHAMBELIN (Destination) - GPTSHMATA1903A1(1001MY1001IF00052044)FROM DENNEBOOM TAXI RANK, LOAD, TURN LEFT INTO TSAMAYA ROAD, PROCEED TO STORMVOEL, PROCEED AND TURN LEFT INTO SOUTPAN ROAD, PROCEED TO BLOED STREET, OFFLOAD ONLY, TURN RIGHT INTO JERUSALEM STREET, PROCEED AND ENTER JERUSALEM TAXI RANK, OFFLOAD AND LOAD ALL THE WAY.

RETURN ROUTE:

FROM JERUSALEM TAXI RANK, LOAD, TURN RIGHT INTO BOOM STREET, PROCEED TO DR SALVAGE, PROCEED TO SOUTPAN ROAD, PROCEED AND TURN LEFT INTO SOUTPAN, PROCEED INTO MICHAEL BRINK, PROCEED TO STORMVOEL, PROCEED TO MASAKHANE ROAD, PROCEED AND TURN RIGHT INTO ZASM STREET, TURN RIGHT INTO MASAKHANE STREET, PROCEED AND ENTER DENNEBOOM TAXI RANK, OFFLOAD AND LOAD ALL THE WAY.

7.1.1.2 DENNEBOOM\MAMELODI MAIN TAXI RANK (Origin), PRETORIA CBD (Destination) -GPTSHMATA1901A1(1001MY1001OL00052038)ALTERNATIVE 1. FROM DENNEBOOM STATION MAIN TAXI RANK, PROCEED AND JOIN PRETORIUS STREET, COLBAYN, PROCEED AND TURN LEFT INTO HEMILTON ROAD, TURN RIGHT IN EASLYN STREET, PROCEED TO SUNNYSIDE, JOIN SKINNER STREET, TURN RIGHT VAN DER WALT STRET, PROCEED INTO BLOED STREET, PROCEED TO BLOED STREET MAIN TAXI RANK, OFFLOAD ONLY,

RETURN ROUTE:

FROM BLOED STREET MAIN TAXI RANK, TURN RIGHT INTO BOOM STREET, TURN RIGHT INTO PRINSLOO STREET, LOAD, PROCEED AND TURN LEFT INTO SCHOEMAN STREET, PROCEED STRAIGHT INTO N4 EAST, TURN LEFT INTO WATERMEYER STREET, PROCEED STRAIGHT INTO WATLOO ROAD, PROCEED AND TURN LEFT INTO ZASM STREET, PROCEED AND TURN RIGHT INTO MASAKHANE STREET, PROCEED AND ENTER DENNEBOOM STATION MAIN TAXI RANK. OFFLOAD AND LOAD.

7.1.1.2 DENNEBOOM/MAMELODI EAST TAXI RANK (Origin), WONDERBOOM STATION/WONDERPARK/ROSSLYN (Destination) - GPTSHMATA1931(1001MY1000N800052124)FROM DENNEBOOM/MAMELODI EAST TAXI RANK LOAD, INTO TSAMAYA ROAD PROCEED AND JOIN STORMVOEL PROCEED TURN RIGHT INTO N1 TO PIETERSBURG PROCEED TURN LEFT INTO ZAMBESI DRIVE PROCEED PASS KOLONADE, SINOVILLE PROCEED AND TURN RIGHT INTO LAVENDER ROAD, TURN LEFT INTO ONDERSTEPOORT ROAD TURN LEFT INTO M1 TO PRETORIA PROCEED UPTO WONDERBOOM STATION DROP OFF AND LOAD, TURN RIGHT INTO RACHEL DE BEER STREET PROCEED PASS THERESA PARK DROP OFF, PROCEED ON RACHEL DE BEER, PROCEED AND JOIN BRITS ROAD, CROSS OVER (R80) MABOPANE HIGHWAY TURN RIGHT INTO HEINRICH AVENUE TURN RIGHT INTO WONDERPARK SHOPPING CENTRE DROP OFF AND LOAD, FROM WONDERPARK SHOPPING CENTRE TURN LEFT INTO HEINRICH AVENUE TURN LEFT INTO BRITS ROAD PROCEED AND TURN LEFT INTO R80 MABOPANE HIGHWAY PROCEED UNTIL AT ROSSLYN OFF RAMP TURN LEFT INTO BRITS ROAD PROCEED AND JOIN ROSSLYN ROAD INTO ROSSLYN SHOPPING CENTRE DROP OFF AND LOAD,

RETURN BACK SAME ROUTE TO WONDERBOOM STATION, TURN RIGHT INTO ONDERSTEPOORT ROAD PROCEED AND TURN RIGHT INTO LAVENDER ROAD PROCEED AND TURN LEFT INTO ZAMBESI ROAD PROCEED, PASS SINOVILLE, PASS KOLONADE PROCEED AND TURN RIGHT INTO N1 SOUTH PROCEED AND TURN LEFT INTO STORNVOEL / MAMELODI OFF RAMP PROCEED AND TURN LEFT STORMVOEL ROAD TURN RIGHT INTO MASAKHANE ROAD TURN RIGHT INTO ZASM STREET, TURN RIGHT INTO DENNEBOOM STATION DROP OFF.

7.1.1.2 DENNEBOOM/MAMELODI EAST TAXI RANK (Origin), BROOKLYN TAXI RANK (Destination) -GPTSHMATA1925(1001MY1000L300052119)FROM DENNEBOOM/MAMELODI EAST TAXI RANK LOAD, PROCEED AND JOIN MASAKHANE ROAD, PROCEED AND JOIN SIMON VER MOOTEN ROAD DROP OFF AND LOAD, PROCEED AND TURN RIGHT INTO N4, TO PRETORIA, PROCEED AND TURN LEFT INTO GORDON ROAD DROP OFF AND LOAD, PROCEED AND JOIN DUNCAN ROAD DROP OFF AND LOAD, PROCEED UPTO BROOKLYN

SHOPPING CENTRE TAXI RANK DROP OFF AND LOAD.

RETURN ROUTE:

FROM BROOKLYN SHOPPING CENTRE TAXI RANK LOAD, PROCEED INTO DUNCAN STREET, PROCEED AND TURN RIGHT INTO LYNWOOD ROAD DROP OFF AND LOAD, PROCEED AND TURN LEFT INTO LYNBURN ROAD DROP OFF AND LOAD, PROCEED TURN RIGHT INTO WATER MEYER STREET DROP OFF AND LOAD, PROCEED AND JOIN WATLOO ROAD, TURN LEFT INTO ZASM ROAD, PROCEED STRAIGHT INTO DENNEBOOM/MAMELODI EAST TAXI RANK.

7.1.1.2 DENNEBOOM/MAMELODI EAST TAXI RANK (Origin), MIDRAND/ALEXANDRA/SANDTON CITY (Destination) -GPTSHMATA1927(1001MY1001KO10052121)FROM DENNEBOOM/MAMELODI EAST MAIN TAXI RANK, LOAD, PROCEED INTO MASAKHANE ROAD, PROCEED INTO WATLOO ROAD, PROCEED STRAIGHT INTO WATERMEYER ROAD, PROCEED AND TURN RIGHT INTO N4 WEST, PROCEED AND TURN LEFT N1 SOUTH, PROCEED AND PASS CENTURION, PROCEED TURN LEFT INTO OLD JOHANNESBURG ROAD, PROCEED AND TURN RIGHT INTO BRAKFONTEIN ROAD, PROCEED AND TURN LEFT INTO OLD JOHANNESBURG ROAD, PROCEED AND TURN RIGHT INTO R562 WEST, TURN LEFT INTO NOORDWYK LEYER ROAD, PLROCEED AND TURN LEFT INTO VODACOM BOULEVARD, OFFLOAD ONLY, TURN BACK INTO BOULEVARD ROAD, PROCEED AND TURN LEFT INTO NOORDWYK LEYER ROAD, PROCEED AND TURN LEFT INTO NEW ROAD AVENUE. PROCEED AND TURN RIGHT INTO OLD PRETORIA MAIN ROAD, PROCEED AND TURN LEFT INTO SUID STREET, PROCEED INTO MIDRAND TAXI RANK, OFFLOAD ONLY, TURN RIGHT INTO SUID STREET, TURN LEFT INTO OLD PRETORIA MAIN ROAD, PROCEED AND TURN RIGHT INTO ALLENDALE ROAD, TURN LEFT MI SOUTH, PROCEED AND OFFRAMP LEFT INTO WOODMEAD ROAD, PROCEED AND TURN LEFT INTO WOODMEAD DRIVE, PROCEED AND TURN RIGHT INTO PRETORIA MAIN ROAD, PROCEED AND TURN LEFT INTO WATT AVENUE, PROCEED AND TURN LEFT INTO THIRD AVENUE, PROCEED INTO ALEXANDER MAIN TAXI RANK, OFFLOAD ONLY, PROCEED AND TURN RIGHT INTO THIRD AVENUE, PROCEED AND TURN LEFT INTO OLD PRETORIA MAIN ROAD, PROCEED AND TURN RIGHT INTO M85 (ARTRIGHT DRIVE), PROCEED AND TURN LEFT INTO KATHERINE AVENUE, TURN RIGHT SANDTON CITY MAIN TAXI RANK, OFFLOAD AND LOAD.

RETURN BACK USING SAME ROUTE.

7.1.1.2 DENNEBOOM STATION MAIN TAXI RANK (Origin), EKANGALA TEMPORARY ALLOCATED TAXI RANK (Destination) - GPTSHMATA1929(1001MY1201D410052123)FROM DENNEBOOM STATION LOAD, TURN RIGHT INTO TSAMAYA ROAD, PROCEED AND TURN LEFT INTO BAVIAAN ROAD,PROCEED AND RIGHT INTO CULLINAN ROAD, PROCEED AND PASS CULLINAN SHOPPING CENTRE, PROCEED AND TURN LEFT INTO BRONKORSPRUIT ROAD, PROCEED AND TURN RIGHT INTO EKANGALA TAXI RANK, OFFLOAD AND LOAD.

RETURN SAME ROUTE

7.1.1.2 DENNEBOOM/MAMELODI EAST TAXI RANK (Origin), WONDERBOOM STATION/WONDERPARK/ROSSLYN (Destination) - GPTSHMATA1931A1(1001MY1000N900052125)FROM DENNEBOOM/MAMELODI EAST TAXI RANK LOAD, INTO TSAMAYA ROAD PROCEED AND JOIN STORMVOEL PROCEED TURN RIGHT INTO N1 TO PIETERSBURG PROCEED TURN LEFT INTO ZAMBESI DRIVE PROCEED PASS KOLONADE, SINOVILLE PROCEED AND TURN RIGHT INTO LAVENDER ROAD, TURN LEFT INTO ONDERSTEPOORT, PROCEED AND PASS AKASIA, PROCEED AND JOIN BRITS ROAD PROCEED AND JOIN ROSSELYN ROAD, PROCEED STRAIGHT INTO ROSSLYN TAXI RANK DROP OFF AND LOAD.

RETURN BACK THE SAME ROUTE. DROP OFF AND LOAD.

7.1.1.3 DENNEBOOM/MAMELODI EAST TAXI RANK (Origin), HAMMANSKRAAL/KOPANONG MAIN TAXI RANK (Destination) - GPTSHMATA1928(1001MY1001N100052122)FROM DENNEBOOM STATION MAIN TAXI RANK, LOAD, TURN LEFT INTO TSAMAYA ROAD, PROCEED STRAIGHT INTO STORMVOEL STREET, PROCEED AND TURN RIGHT INTO N1 NORTH, PROCEED TURN LEFT AT WALLMANSTHAL OFF RAMP, TURN RIGHT INTO R101 NORTH, PROCEED AND CROSS DOUGLAS ROAD, PROCEED AND TURN LEFT INTO HAMMANSKRAAL/KOPANONG MAIN TAXI RANK.

FROM HAMMANSKRAAL KOPANONG MAIN TAXI RANK, LOAD, TURN RIGHT INTO HERMAN STREET, TURN RIGHT INTO R101, TURN LEFT TOWARDS WALLMANSTHAL ROAD, PROCEED AND TURN RIGHT INTO N1 SOUTH, PROCEED AND TURN LEFT INTO STORMVOEL/MAMELODI OFF RAMP, PROCEED AND TURN LEFT STORMVOEL ROAD, PROCEED AND TURN RIGHT INTO MASAKHANE ROAD, TURN RIGHT INTO ZASM STREET, PROCEE INTO DENNEBOOM MAIN TAXI RANK. OFFLOAD AND LOAD

7.1.1.3 DENNEBOOM/MAMELODI EAST TAXI RANK (Origin), CENTURION TAXI RANK (Destination) -GPTSHMATA1926(1001MY1001KT00052120)FROM DENNEBOOM/MAMELODI EAST MAIN TAXI RANK, LOAD, PROCEED INTO MASAKHANE ROAD, PROCEED INTO WATLOO ROAD, PROCEED INTO WATERMEYER ROAD, PROCEED AND TURN RIGHT INTO N4 WEST, PROCEED ANDD TURN LEFT INTO N1 SOUTH, PROCEED AND

OFFRAMP LEFT INTO JOHN VOSTER DRIVE, PROCEED AND TURN RIGHT INTO LENCHEN AVENUE, TURN LEFT INTO SOUTH STREET, TURN LEFT INTO CENTURION MAIN TAXI RANK, OFFLOAD AND LOAD.

RETURN TRIP.

FROM CENTURION MAIN TAXI RANK, LOAD, TURN RIGHT INTO SOUTH STREET, PROCEED AND TURN RIGHT INTO HEUEEL STREET, PROCEED AND TURN LEFT INTO JOHN VOSTER DRIVE, PROCEED AND TURN LEFT INTO N1 NORTH, PROCEED AND TURN LEFT INTO N4 EAST, PROCEED AND TURN LEFT INTO WATERMEYER ROAD, PROCEED AINTO WATLOO ROAD, TURN LEFT INTO ZASM STREET, PROCEED AND TURN RIGHT INTO MASAKHANE ROAD, PROCEED AND ENTER DENNEBOOM STATION MAIN TAXI RANK, OFFLOAD AND LOAD,

7.1.1.3 DENNEBOOM/MAMELODI EAST TAXI RANK (Origin), ONBEKEND/WELBEKEND TEMPORARY ALLOCATED TAXI RANK (Destination) - GPTSHMATA1924(1001MY1205UD00052118)FROM DENNEBOOM/MAMELODI EAST TAXI RANK LOAD, PROCEED AND JOIN MASAKHANE ROAD, PROCEED AND JOIN SIMON VER MOOTEN ROAD DROP OFF AND LOAD, PROCEED AND TURN LEFT INTO LYWOOD ROAD DROP OFF AND LOAD, PROCEED AND TURN RIGHT INTO HANS STRYDOM ROAD DROP OFF AND LOAD, PROCEED AND TURN LEFT INTO GARSFONTEIN ROAD DROP OFF AND LOAD, PROCEED AND PASS PRETORIA EAST HOSPITAL DROP OFF AND LOAD, PASS WOODLANDS BOULEVARD, MOOIKLOOF, RIETFONTIEN, GROOTFONTEIN, TIERPOORT, PROCEED AND TURN LEFT INTO R25 TO BRONKHORSPRUIT, PROCEED AND TURN LEFT INTO M6(LYNWOOD ROAD) DROP OFF AND LOAD.

RETURN BACK THE SAME ROUTE, DROP OFF AND LOAD.

7.1.1.3 DENNEBOOM/MAMELODI EAST TAXI RANK (Origin), WATERKLOOF VIA LYNWOOD ROAD (BROOKLYN SHOPPING CENTRE) (Destination) - GPTSHMATA1918(1001MY1205O400052098)FROM DENNEBOOM/MAMELODI EAST TAXI RANK LOAD, PROCEED INTO MASAKHANE ROAD, PROCEED AND JOIN WATLOO ROAD, PROCEED AND JOIN WATER MEYER ROAD DROP OFF AND LOAD, PROCEED AND JOIN LYNBURG STREET DROP OFF AND LOAD, PROCEED AND TURN LEFT INTO GLENWOOD ROAD DROP OFF AND LOAD, TURN RIGHT INTO LYNWOOD ROAD DROP OFF AND LOAD, PROCEED STRAIGHT AND TURN LEFT INTO DUNCAN ROAD DROP OFF AND LOAD, TURN LEFT INTO CROWN STREET DROP OFF AND LOAD, PROCEED AND TURN RIGHT INTO BROOKLYN SHOPPING CENTRE DROP OFF AND LOAD.

RETURN BACK THE SAME ROUTE, DROP OFF AND LOAD.

7.1.1.3 DENNEBOOM/MAMELODI EAST TAXI RANK (Origin), SILVERLAKE TEMORARY ALLOCATED TAXI RANK (Destination) - GPTSHMATA1920(1001MY1000MM00052112)FROM DENNEBOOM/MAMELODI EAST TAXI RANK LOAD, PROCEED AND JOIN MASAKHANE ROAD, PROCEED AND JOIN SIMON VER MOOTEN ROAD DROP OFF AND LOAD, PROCEED AND TURN LEFT INTO LYNWOOD ROAD DROP OFF AND LOAD, PROCEED AND PASS HANSDRIJDOM ROAD, PROCEED STRAIGHT INTO SILVERLAKE TEMPORARY ALLOCATED TAXI RANK DROP OFF AND LOAD.

RETURN

FROM SILVERLAKE TEMPORARY ALLOCATED TAXI RANK LOAD, PROCEED AND JOIN LYNWOOD ROAD, PROCEED STRAIGHT AND TURN RIGHT INTO SIMON VER MOOTEN ROAD DROP OFF AND LOAD, PROCEED AND JOIN ZASAM STREET DROP OFF AND LOAD, PROCEED AND TURN RIGHT INTO MASAKHANE ROAD, PROCEED INTO DENNEBOOM/MAMELODI EAST TAXI RANK.

7.1.1.3 DENNEBOOM/MAMELODI EAST TAXI RANK (Origin), CONSTANTIA PARK TEMPORARY ALLOCATED TAXI RANK (Destination) - GPTSHMATA1921(1001MY1205OE00052114)FROM DENNEBOOM/MAMELODI EAST TAXI RANK LOAD, PROCEED AND JOIN MASAKHANE ROAD, PROCEED AND JOIN SIMON VER MOOTEN ROAD DROP OFF AND LOAD, PROCEED AND TURN RIGHT INTO LYNWOOD ROAD DROP OFF AND LOAD, PROCEED AND TURN LEFT INTO GENERAL LOUIS BOTHA AVENUE DROP OFF AND LOAD, PROCEED STRAIGHT AND TURN LEFT INTO ATTER BURY ROAD DROP OFF AND LOAD, PROCEED TURN RIGHT INTO WINDSOR DRIVE DROP OFF AND LOAD, PROCEED AND TURN RIGHT INTO JAQUELINE STREET DROP OFF AND LOAD, PROCEED TURN LEFT INTO SERENE STREET DROP OFF AND LOAD, PROCEED AND TURN LEFT INTO SERENE STREET DROP OFF AND LOAD, PROCEED AND TURN LEFT INTO SERENE STREET DROP OFF AND LOAD, PROCEED AND TURN LEFT INTO DUVERNOY STREET DROP OFF AND LOAD, PROCEED STRAIGHT INTO CONSTANTIA PARK TEMPORARY ALLOCATED TAXI RANK DROP OFF AND LOAD.

RETURN BACK THE SAME ROUTE, DROP OFF AND LOAD.

7.1.1.3 DENNEBOOM/MAMELODI EAST TAXI RANK (Origin), WOODLOANDS/MORELETA EAST TEMPORARY ALLOCATED TAXI RANK (Destination) - GPTSHMATA1923(1001MY1205MW00052116)FROM DENNEBOOM/MAMELODI EAST TAXI RANK LOAD, PROCEED AND JOIN MASAKHANE ROAD, TURN LEFT INTO SIMON VER MOOTEN ROAD DROP OFF AND LOAD, PROCEED AND TURN LEFT INTO OLD PRETORIA ROAD DROP OFF AND LOAD, PROCEED TURN RIGHT INTO LIBERTAS ROAD DROP OFF AND LOAD, PROCEED TURN LEFT INTO

STELLENBERG AVENUE DROP OFF AND LOAD, PROCEED AND TURN RIGHT INTO HANS STRYDOM ROAD DROP OFF AND LOAD, PROCEED AND TURN LEFT INTO OLYMPUS DRIVE DROP OFF AND LOAD, PROCEED AND JOIN DEVILLE BOIS MARVIL DRIVE DROP OFF AND LOAD, PROCEED AND PASS WOOD LANDS BOULEVARD AND GOLF COURT DROP OFF AND LOAD, PROCEED STRAIGHT UPTO OLIVEWOOD CENTRE DROP OFF AND LOAD, PROCEED STRAIGHT UPTO ELARDUS PARK SHOPPING CENTRE DROP OFF AND LOAD.

RETURN BACK THE SAME ROUTE, DROP OFF AND LOAD.

7.1.1.3 DENNEBOOM/MAMELODI EAST TAXI RANK (Origin), ELARDUSPARK VIA MORELETA PARK TEMPORARY ALLOCATED TAXI RANK (Destination) - GPTSHMATA1922(1001MY1205MT00052115)FROM DENNEBOOM/MAMELODI EAST TAXI RANK LOAD, PROCEED AND JOIN MASAKHANE ROAD, PROCEED AND JOIN WATLOO ROAD, PROCEED AND JOIN WATER MEYER STREET DROP OFF AND LOAD, PROCEED AND TURN RIGHT INTO CUSSONIA STREET DROP OFF AND LOAD, PROCEED AND TURN LEFT INTO MEIRING NAUDE STREET DROP OFF AND LOAD, PROCEED AND CROSS LYNWOOD ROAD, PROCEED STRAIGHT INTO N1 SOUTH, PROCEED STRIAGHT AND TURN LEFT INTO DELMAS OFF RAMP, TURN RIGHT INTO ELARDUS PARK SHOPPING CENTRE DROP OFF AND LOAD.

RETURN BACK THE SAME ROUTE, DROP OFF AND LOAD.

7.1.1.3 DENNEBOOM/MAMELODI EAST TAXI RANK (Origin), SILVERLAKE TEMORARY ALLOCATED TAXI RANK (Destination) - GPTSHMATA1920A1(1001MY1000MM00052113)FROM DENNEBOOM/MAMELODI EAST TAXI RANK LOAD, PROCEED INTO MASAKHANE ROAD, PROCEED AND JOIN SIMON VER MOOTEN ROAD DROP OFF AND LOAD, PROCEED AND TURN LEFT INTO OLD PRETORIA ROAD DROP OFF AND LOAD, PROCEED AND TURN RIGHT INTO LIBERTAS ROAD DROP OFF AND LOAD, PROCEED AND TURN LEFT INTO STELLENBERG ROAD DROP OFF AND LOAD, PROCEED AND PASS HANSDRIJDOM ROAD, PROCEED INTO TRADE CENTRE DROP OFF AND LOAD.

RETURN BACK THE SAME ROUTE, DROP OFF AND LOAD.

7.1.1.3 DENNEBOOM/MAMELODI EAST TAXI RANK (Origin), ERASMUS KLOOF TAXI RANK (Destination) -GPTSHMATA1919(1001MY10011Q00052099)FROM DENNEBOOM/MAMELODI EAST TAXI RANK LOAD, PROCEED INTO MASAKHANE ROAD, TURN LEFT INTO SIMON VER MOOTEN ROAD DROP OFF AND LOAD, PROCEED STRAIGHT AND TURN LEFT INTO LYNWOOD ROAD DROP OFF AND LOAD, TURN RIGHT INTO HANS STRYDOM ROAD DROP OFF AND LOAD, PROCEED AND TURN LEFT INTO DELFY STREET DROP OFF AND LOAD, PROCEED AND TURN RIGHT INTO RUBEN STEIN ROAD DROP OFF AND LOAD, PROCEED STRAIGHT INTO ERASMUS KLOOF TAXI RANK DROP OFF AND LOAD.

RETURN BACK THE SAME ROUTE, AND DROPPING OFF AND LOAD.

7.1.1.4 DENNEBOOM/MAMELODI EAST TAXI RANK (Origin), WATERKLOOF VIA HYPERAMA (INFORMALTAXI RANK) (Destination) - GPTSHMATA1917(1001MY1205O400052097)FROM DENNEBOOM/MAMELODI EAST TAXI RANK LOAD, PROCEED INTO MASAKHANE ROAD, DROP OFF AND LOAD PROCEED AND JOIN WATLOO ROAD, DROP OFF AND LOAD, PROCEED AND JOIN WATER MEYER STREET, DROP OFF AND LOAD, TURN LEFT INTO GLENWOOD ROAD, DROP OFF AND LOAD PROCEED AND TURN RIGHT INTO INGERSOL ROAD DROP OFF AND LOAD, PROCEED AND JOIN LOIS AVENUE DROP OFF AND LOAD, PROCEED STRAIGHT AND TURN RIGHT INTO HYPERAMA SHOPPING CENTRE DROP OFF AND LOAD.

RETURN BACK THE SAME ROUTE TO DENNEBOOM/ MAMELODI EAST TAXI RANK DROP OFF AND LOAD.

7.1.1.4 DENNEBOOM STATION MAIN TAXI RANK (Origin), SANDS\KUBONE TEMPORARY ALLOCATED TAXI RANK (Destination) - GPTSHMATA1914(1001MY138AP600052094)FROM DENNEBOOM STATION MAIN TAXI RANK .TURN LEFT INTO TSAMAYA ROAD ,TURN RIGHT INTO MAKHUBELA STREET,DROP OFF AND LOAD ,JOIN KUBONE STREET,PROCEED INTO H.M PITJE STREET,TURN LEFT INTO TSOMO STREET DROP OFF AND LOAD,PROCEED TO BALEBOGENG CENTRE,DROP OFF AND LOAD.

RETURN BACK USING THE SAME ROUTES.

7.1.1.4 DENNEBOOM STATION MAIN TAXI RANK (Origin), SHELL GARAGE\PHOMOLONG\EXT 6 TEMPORARY ALLOCATED TAXI RANK (Destination) - GPTSHMATA1909(1001MY1000GX00052075)FROM DENNEBOOM STATION MAIN TAXI RANK, LOAD, TURN RIGHT INTO TSAMAYA ROAD PROCEED AND TURN RIGHT INTO HINTER LAND DRIVE PROCEED AND PASS HANS STRYDOM ROAD, DROP OFF AND LOAD,PROCEED AND CHANGE INTO MOHWELERENG STREET PROCEED UP TO HANS STRYDOM ROAD DROP OFF AND LOAD.

RETURN1:

FROM MAHWELERENG TURN LEFT INTO HANS STRYDOM ROAD, PROCEED TURN RIGHT INTO HINTER LAND DRIVE, PROCEED TURN LEFT INTO TSAMAYA ROAD PROCEED TURN LEFT INTO DENNEBOOM MAIN TAXI RANK, DROP OFF AND LOAD.

7.1.1.4 DENNEBOOM STATION MAIN TAXI RANK (Origin), PHASE 5\RDP\LUSAKA\EXT1\EXT 5 TEMPORARY ALLOACTED TAXI RANK (Destination) - GPTSHMATA1911(1001MY1205RN00052079)FROM DENNEBOOM STATION MAIN TAXI RANK .TURN RIGHT INTO TSAMAYA ROAD PROCEED AND TURN RIGHT INTO SHILOBANE STREET DROP OFF AND LOAD,PROCEED TURN LEFT INTO HANS STRYDOM ROAD,PROCEED AND TURN RIGHT INTO HECTOR PIETERSON DRIVE DROP OFF AND LOAD.

RETURN BACK USING THE SAME ROUTES.

7.1.1.4 DENNEBOOM STATION MAIN TAXI RANK (Origin), SANDS\MASEKO TEMPORARY ALLOCATED TAXI RANK (Destination) - GPTSHMATA1913(1001MY138EEQ00052086)FROM DENNEBOOM STATION MAIN TAXI RANK .TURN RIGHT INTO TSAMAYA ROAD PROCEED AND TURN LEFT INTO DR REBEIRO DRIVE, TURN RIGHT INTO SHABANGU STREET, AND PROCEED PASS MASEKO SHOPPING CENTRE, PROCEED AND JOIN TSOMO STREET, TURN LEFT INTO SIBANDA STREET, DROP OFF AND LOAD PROCEED TO WATERKLOOF STREET.THEN JOIN TSAMAYA ROAD, DROP OFF AND LOAD, THE PROCEED TO DENNEBOOM STATION MAIN TAXI RANK,

RETURN BACK USING THE SAME ROUTES.

7.1.1.4 DENNEBOOM STATION MAIN TAXI RANK (Origin), NEW ROAD\B3 TEMPORARY ALLOCATED TAXI RANK (Destination) - GPTSHMATA1915(1001MY13743Y00052095)FROM DENNEBOOM STATION MAIN TAXI RANK LOAD, TURN LEFT INTO TSAMAYA ROAD ,TURN RIGHT INTO MAKHUBELA STREET, DROP OFF AND LOAD,TURN LEFT INTO SHABANGU STREET, DROP OFF AND LOAD, TURN RIGHT INTO SIBANDA STREET, DROP OFF AND LOAD, PROCEED AND TURN RIGHT INTO MASEHLE STREET, DROP OFF AND LOAD, TURN RIGHT INTO KUBONE STREET, DROP OFF AND LOAD,

RETURN

FROM KUBONE STREET, PROCEED INTO MAKHUBELA STREET, DROP OFF AND LOAD, PROCEED AND TURN LEFT INTO TSAMAYA ROAD, DROP OFF AND LOAD, TURN RIGHT INTO DENNEBOOM STATION MAIN TAXI RANK.DROP OFF AND LOAD.

7.1.1.4 DENNEBOOM STATION MAIN TAXI RANK (Origin), NELLMAPIUS\EXT1,2,3,4 (Destination) -GPTSHMATA1916(1001MY1001PO00052312)FROM DENNEBOOM STATION MAIN TAXI RANK .TURN LEFT INTO MASAKHANE ROAD,JOIN SIMON VERMOOTEN ROAD,DROP OFF AND LOAD,TURN LEFT INTO PRETORIA ROAD,TURN LEFT INTO LOV DRIVE AVENUE INTO NELLMAPIUS. DROP OFF AND LOAD.

RETURN BACK THE SAME ROUTES.

7.1.1.4 DENNEBOOM/MAMELODI EAST TAXI RANK (Origin), TEMBISA OAKMOOR TAXI RANK (Destination) -GPTSHMATA1932(1001MY1001MK10052126)FROM DENNEBOOM/MAMELODI EAST TAXI RANK LOAD, PROCEED AND JOIN MASAKHANE ROAD, PROCEED AND JOIN WATLOO ROAD, PROCEED AND JOIN WATER MEYER ROAD, TURN RIGHT INTO N4 WEST, PROCEED AND TURN LEFT INTO N1 SOUTH, PROCEED TURN LEFT INTO JAN SMUTS OFF RAMP (R21) PROCEED AND TURN LEFT INTO OLIFANTSFONTEIN OFF RAMP, TURN RIGHT OLD KEMPTON PARK ROAD DROP OFF, PROCEED STRAIGHT AND TURN LEFT INTO OLD KEMPTON PARK DROP OFF ROAD, TURN RIGHT INTO TEMBISA SOUTH ROAD DROP OFF, PROCEED AND TURN LEFT INTO BRIAN MAZIBUKO STREET DROP OFF, PROCEED STRAIGHT INTO TEMBISA OAKMOOR TAXI RANK DROP OFF AND LOAD.

RETURN BACK THE SAME ROUTE.

7.1.1.4 DENNEBOOM/MAMELODI EAST TAXI RANK (Origin), TEMBISA OAKMOOR TAXI RANK (Destination) -GPTSHMATA1932A1(1001MY1001MK10052127)FROM DENNEBOOM/MAMELODI EAST TAXI RANK LOAD, PROCEED AND JOIN MASAKHANE ROAD, PROCEED AND JOIN WATLOO ROAD, PROCEED AND JOIN WATER MEYER ROAD, TURN RIGHT INTO N4 WEST, PROCEED AND TURN LEFT INTO N1 SOUTH, PROCEED TURN LEFT INTO BOTHA AVENUE, DROP OFF AT IRENE STATION, PROCEED AND JOIN IRENE ROAD, PROCEED STRAIGHT UNTIL AT OLIFANTS FONTEIN ROAD DROP OFF, PROCEED AND PASS TEMBISA HOSPITAL DROP OFF, PROCEED AND JOIN BRIAN MAZIBUKO STREET, PROCEED STRAIGHT INTO TEMBISA OAKMOOR TAXI RANK DROP OFF AND LOAD. RETURN BACK THE SAME ROUTE.

7.1.1.4 DENNEBOOM/MAMELODI EAST TAXI RANK (Origin), Cullinan (Oak Ave & R513) (Destination) -GPTSH(MATA)1930(1001QA1000Q210120460)FROM DENNEBOOM/ MAMELODI EAST TAXI RANK LOAD, TURN RIGHT INTO TSAMAYA ROAD, PROCEED AND TURN LEFT INTO BAVIAAN ROAD, PROCEED AND RIGHT INTO CULLINAN ROAD, PROCEED STRAIGHT INTO CULLINAN SHOPPING CENTRE DROP OFF AND LOAD,AND RETURN BACK SAME ROUTE TO DENNEBOOM /MAMELODI EAST TAXI RANK.

1) AOGPGP0127154 2) LESIBA ALFRED MAKGAHLELA		3) 701 LETHABONG, MAMELODI EAST, PRETORIA,
7	7501175620087	0122 MAMELODI AMALGAMATED TAXI
		ASSOCIATION
not available	New OL	5) 1 x 15 (Seating)
6)		Gazette Number: GPGTSHW913 (16 Jul 2019)

7.1.) Proposed List of Routes

7.1.1.) Minibus taxi-type service

- 7.1.1.1. DENNEBOOM/MAMELODI EAST TAXI RANK (Origin), Cullinan (Oak Ave & R513) (Destination) -GPTSH(MATA)1930(1001QA1000Q210120460)FROM DENNEBOOM/ MAMELODI EAST TAXI RANK LOAD, TURN RIGHT INTO TSAMAYA ROAD, PROCEED AND TURN LEFT INTO BAVIAAN ROAD, PROCEED AND RIGHT INTO CULLINAN ROAD, PROCEED STRAIGHT INTO CULLINAN SHOPPING CENTRE DROP OFF AND LOAD, AND RETURN BACK SAME ROUTE TO DENNEBOOM /MAMELODI EAST TAXI RANK.
- 7.1.1.2. DENNEBOOM/MAMELODI EAST TAXI RANK (Origin), TEMBISA OAKMOOR TAXI RANK (Destination) -GPTSHMATA1932(1001MY1001MK10052126)FROM DENNEBOOM/MAMELODI EAST TAXI RANK LOAD, PROCEED AND JOIN MASAKHANE ROAD, PROCEED AND JOIN WATLOO ROAD, PROCEED AND JOIN WATER MEYER ROAD, TURN RIGHT INTO N4 WEST, PROCEED AND TURN LEFT INTO N1 SOUTH, PROCEED TURN LEFT INTO JAN SMUTS OFF RAMP (R21) PROCEED AND TURN LEFT INTO OLIFANTSFONTEIN OFF RAMP, TURN RIGHT OLD KEMPTON PARK ROAD DROP OFF, PROCEED STRAIGHT AND TURN LEFT INTO OLD KEMPTON PARK DROP OFF ROAD, TURN RIGHT INTO TEMBISA SOUTH ROAD DROP OFF, PROCEED AND TURN LEFT INTO BRIAN MAZIBUKO STREET DROP OFF, PROCEED STRAIGHT INTO TEMBISA OAKMOOR TAXI RANK DROP OFF AND LOAD.

RETURN BACK THE SAME ROUTE.

7.1.1.3. DENNEBOOM/MAMELODI EAST TAXI RANK (Origin), TEMBISA OAKMOOR TAXI RANK (Destination) -GPTSHMATA1932A1(1001MY1001MK10052127)FROM DENNEBOOM/MAMELODI EAST TAXI RANK LOAD, PROCEED AND JOIN MASAKHANE ROAD, PROCEED AND JOIN WATLOO ROAD, PROCEED AND JOIN WATER MEYER ROAD, TURN RIGHT INTO N4 WEST, PROCEED AND TURN LEFT INTO N1 SOUTH, PROCEED TURN LEFT INTO BOTHA AVENUE, DROP OFF AT IRENE STATION, PROCEED AND JOIN IRENE ROAD, PROCEED STRAIGHT UNTIL AT OLIFANTS FONTEIN ROAD DROP OFF, PROCEED AND PASS TEMBISA HOSPITAL DROP OFF, PROCEED AND JOIN BRIAN MAZIBUKO STREET, PROCEED STRAIGHT INTO TEMBISA OAKMOOR TAXI RANK DROP OFF AND LOAD.

RETURN BACK THE SAME ROUTE.

7.1.1.4. DENNEBOOM STATION MAIN TAXI RANK (Origin), NELLMAPIUS\EXT1,2,3,4 (Destination) -GPTSHMATA1916(1001MY1001PO00052312)FROM DENNEBOOM STATION MAIN TAXI RANK .TURN LEFT INTO MASAKHANE ROAD,JOIN SIMON VERMOOTEN ROAD,DROP OFF AND LOAD,TURN LEFT INTO PRETORIA ROAD,TURN LEFT INTO LOV DRIVE AVENUE INTO NELLMAPIUS. DROP OFF AND LOAD.

RETURN BACK THE SAME ROUTES.

7.1.1.5. DENNEBOOM STATION MAIN TAXI RANK (Origin), SANDS\KUBONE TEMPORARY ALLOCATED TAXI RANK (Destination) - GPTSHMATA1914(1001MY138AP600052094)FROM DENNEBOOM STATION MAIN TAXI RANK .TURN LEFT INTO TSAMAYA ROAD ,TURN RIGHT INTO MAKHUBELA STREET,DROP OFF AND LOAD ,JOIN KUBONE STREET,PROCEED INTO H.M PITJE STREET,TURN LEFT INTO TSOMO STREET DROP OFF AND LOAD,PROCEED TO BALEBOGENG CENTRE,DROP OFF AND LOAD.

RETURN BACK USING THE SAME ROUTES.

7.1.1.6. DENNEBOOM STATION MAIN TAXI RANK (Origin), NEW ROAD\B3 TEMPORARY ALLOCATED TAXI RANK (Destination) - GPTSHMATA1915(1001MY13743Y00052095)FROM DENNEBOOM STATION MAIN TAXI RANK LOAD, TURN LEFT INTO TSAMAYA ROAD, TURN RIGHT INTO MAKHUBELA STREET, DROP OFF AND LOAD, TURN LEFT INTO SHABANGU STREET, DROP OFF AND LOAD, TURN RIGHT INTO SIBANDA STREET, DROP OFF AND LOAD, PROCEED AND TURN RIGHT INTO MASEHLE STREET, DROP OFF AND LOAD, TURN RIGHT INTO KUBONE STREET, DROP OFF AND LOAD,

RETURN

FROM KUBONE STREET, PROCEED INTO MAKHUBELA STREET, DROP OFF AND LOAD, PROCEED AND TURN LEFT INTO TSAMAYA ROAD, DROP OFF AND LOAD, TURN RIGHT INTO DENNEBOOM STATION MAIN TAXI RANK.DROP OFF AND LOAD.

7.1.1.7. DENNEBOOM/MAMELODI EAST TAXI RANK (Origin), WATERKLOOF VIA HYPERAMA (INFORMALTAXI RANK) (Destination) - GPTSHMATA1917(1001MY1205O400052097)FROM DENNEBOOM/MAMELODI EAST TAXI RANK LOAD, PROCEED INTO MASAKHANE ROAD, DROP OFF AND LOAD PROCEED AND JOIN WATLOO ROAD, DROP OFF AND LOAD, PROCEED AND JOIN WATER MEYER STREET, DROP OFF AND LOAD, TURN LEFT INTO GLENWOOD ROAD, DROP OFF AND LOAD PROCEED AND TURN RIGHT INTO INGERSOL ROAD DROP OFF AND LOAD, PROCEED AND JOIN LOIS AVENUE DROP OFF AND LOAD, PROCEED STRAIGHT AND TURN RIGHT INTO HYPERAMA SHOPPING CENTRE DROP OFF AND LOAD.

RETURN BACK THE SAME ROUTE TO DENNEBOOM/ MAMELODI EAST TAXI RANK DROP OFF AND LOAD.

7.1.1.8. DENNEBOOM/MAMELODI EAST TAXI RANK (Origin), WATERKLOOF VIA LYNWOOD ROAD (BROOKLYN SHOPPING CENTRE) (Destination) - GPTSHMATA1918(1001MY1205O400052098)FROM DENNEBOOM/MAMELODI EAST TAXI RANK LOAD, PROCEED INTO MASAKHANE ROAD, PROCEED AND JOIN WATLOO ROAD, PROCEED AND JOIN WATER MEYER ROAD DROP OFF AND LOAD, PROCEED AND JOIN LYNBURG STREET DROP OFF AND LOAD, PROCEED AND TURN LEFT INTO GLENWOOD ROAD DROP OFF AND LOAD, TURN RIGHT INTO LYNWOOD ROAD DROP OFF AND LOAD, PROCEED STRAIGHT AND TURN LEFT INTO DUNCAN ROAD DROP OFF AND LOAD, TURN LEFT INTO CROWN STREET DROP OFF AND LOAD, PROCEED AND TURN RIGHT INTO BROOKLYN SHOPPING CENTRE DROP OFF AND LOAD.

RETURN BACK THE SAME ROUTE, DROP OFF AND LOAD.

7.1.1.9. DENNEBOOM/MAMELODI EAST TAXI RANK (Origin), ERASMUS KLOOF TAXI RANK (Destination) -GPTSHMATA1919(1001MY10011Q00052099)FROM DENNEBOOM/MAMELODI EAST TAXI RANK LOAD, PROCEED INTO MASAKHANE ROAD, TURN LEFT INTO SIMON VER MOOTEN ROAD DROP OFF AND LOAD, PROCEED STRAIGHT AND TURN LEFT INTO LYNWOOD ROAD DROP OFF AND LOAD, TURN RIGHT INTO HANS STRYDOM ROAD DROP OFF AND LOAD, PROCEED AND TURN LEFT INTO DELFY STREET DROP OFF AND LOAD, PROCEED AND TURN RIGHT INTO RUBEN STEIN ROAD DROP OFF AND LOAD, PROCEED STRAIGHT INTO ERASMUS KLOOF TAXI RANK DROP OFF AND LOAD.

RETURN BACK THE SAME ROUTE, AND DROPPING OFF AND LOAD.

7.1.1.1 DENNEBOOM/MAMELODI EAST TAXI RANK (Origin), SILVERLAKE TEMORARY ALLOCATED TAXI RANK (Destination) - GPTSHMATA1920(1001MY1000MM00052112)FROM DENNEBOOM/MAMELODI EAST TAXI RANK LOAD, PROCEED AND JOIN MASAKHANE ROAD, PROCEED AND JOIN SIMON VER MOOTEN ROAD DROP OFF AND LOAD, PROCEED AND TURN LEFT INTO LYNWOOD ROAD DROP OFF AND LOAD, PROCEED AND PASS HANSDRIJDOM ROAD, PROCEED STRAIGHT INTO SILVERLAKE TEMPORARY ALLOCATED TAXI RANK DROP OFF AND LOAD.

RETURN

FROM SILVERLAKE TEMPORARY ALLOCATED TAXI RANK LOAD, PROCEED AND JOIN LYNWOOD ROAD, PROCEED STRAIGHT AND TURN RIGHT INTO SIMON VER MOOTEN ROAD DROP OFF AND LOAD, PROCEED AND JOIN ZASAM STREET DROP OFF AND LOAD, PROCEED AND TURN RIGHT INTO MASAKHANE ROAD, PROCEED INTO DENNEBOOM/MAMELODI EAST TAXI RANK.

7.1.1.1 DENNEBOOM/MAMELODI EAST TAXI RANK (Origin), SILVERLAKE TEMORARY ALLOCATED TAXI RANK (Destination) - GPTSHMATA1920A1(1001MY1000MM00052113)FROM DENNEBOOM/MAMELODI EAST TAXI RANK LOAD, PROCEED INTO MASAKHANE ROAD, PROCEED AND JOIN SIMON VER MOOTEN ROAD DROP OFF AND LOAD, PROCEED AND TURN LEFT INTO OLD PRETORIA ROAD DROP OFF AND LOAD, PROCEED AND TURN RIGHT INTO LIBERTAS ROAD DROP OFF AND LOAD, PROCEED AND TURN LEFT INTO STELLENBERG ROAD DROP OFF AND LOAD, PROCEED AND PASS HANSDRIJDOM ROAD, PROCEED INTO TRADE CENTRE DROP OFF AND LOAD.

RETURN BACK THE SAME ROUTE, DROP OFF AND LOAD.

7.1.1.1 DENNEBOOM/MAMELODI EAST TAXI RANK (Origin), CONSTANTIA PARK TEMPORARY ALLOCATED TAXI RANK (Destination) - GPTSHMATA1921(1001MY1205OE00052114)FROM DENNEBOOM/MAMELODI EAST TAXI RANK LOAD, PROCEED AND JOIN MASAKHANE ROAD, PROCEED AND JOIN SIMON VER MOOTEN ROAD DROP OFF AND LOAD, PROCEED AND TURN RIGHT INTO LYNWOOD ROAD DROP OFF AND LOAD, PROCEED AND TURN LEFT INTO GENERAL LOUIS BOTHA AVENUE DROP OFF AND LOAD, PROCEED STRAIGHT AND TURN LEFT INTO ATTER BURY ROAD DROP OFF AND LOAD, PROCEED AND TURN RIGHT INTO JAQUELINE STREET DROP OFF AND LOAD, PROCEED TURN LEFT INTO SERENE STREET DROP OFF AND LOAD, PROCEED AND TURN LEFT INTO SERENE STREET DROP OFF AND LOAD, PROCEED AND TURN LEFT INTO SERENE STREET DROP OFF AND LOAD, PROCEED AND TURN LEFT INTO SERENE STREET DROP OFF AND LOAD, PROCEED AND TURN LEFT INTO SERENE STREET DROP OFF AND LOAD, PROCEED AND TURN LEFT INTO SERENE STREET DROP OFF AND LOAD, PROCEED AND TURN LEFT INTO SERENE STREET DROP OFF AND LOAD, PROCEED AND TURN LEFT INTO DUVERNOY STREET DROP OFF AND LOAD, PROCEED STRAIGHT INTO CONSTANTIA PARK TEMPORARY ALLOCATED TAXI RANK DROP OFF AND LOAD.

RETURN BACK THE SAME ROUTE, DROP OFF AND LOAD.

7.1.1.1 DENNEBOOM/MAMELODI EAST TAXI RANK (Origin), ELARDUSPARK VIA MORELETA PARK TEMPORARY ALLOCATED TAXI RANK (Destination) - GPTSHMATA1922(1001MY1205MT00052115)FROM DENNEBOOM/MAMELODI EAST TAXI RANK LOAD, PROCEED AND JOIN MASAKHANE ROAD, PROCEED AND JOIN WATLOO ROAD, PROCEED AND JOIN WATER MEYER STREET DROP OFF AND LOAD, PROCEED AND TURN RIGHT INTO CUSSONIA STREET DROP OFF AND LOAD, PROCEED AND TURN LEFT INTO MEIRING NAUDE STREET DROP OFF AND LOAD, PROCEED AND CROSS LYNWOOD ROAD, PROCEED STRAIGHT INTO N1 SOUTH, PROCEED STRIAGHT AND TURN LEFT INTO DELMAS OFF RAMP, TURN RIGHT INTO ELARDUS PARK SHOPPING CENTRE DROP OFF AND LOAD.

RETURN BACK THE SAME ROUTE, DROP OFF AND LOAD.

7.1.1.1 DENNEBOOM/MAMELODI EAST TAXI RANK (Origin), WOODLOANDS/MORELETA EAST TEMPORARY ALLOCATED TAXI RANK (Destination) - GPTSHMATA1923(1001MY1205MW00052116)FROM DENNEBOOM/MAMELODI EAST TAXI RANK LOAD, PROCEED AND JOIN MASAKHANE ROAD, TURN LEFT INTO SIMON VER MOOTEN ROAD DROP OFF AND LOAD, PROCEED AND TURN LEFT INTO OLD PRETORIA ROAD DROP OFF AND LOAD, PROCEED TURN RIGHT INTO LIBERTAS ROAD DROP OFF AND LOAD, PROCEED TURN LEFT INTO STELLENBERG AVENUE DROP OFF AND LOAD, PROCEED AND TURN RIGHT INTO HANS STRYDOM ROAD DROP OFF AND LOAD, PROCEED AND TURN LEFT INTO OLYMPUS DRIVE DROP OFF AND LOAD, PROCEED AND JOIN DEVILLE BOIS MARVIL DRIVE DROP OFF AND LOAD, PROCEED AND PROCEED AND PROCEED BOULEVARD AND GOLF COURT DROP OFF AND LOAD, PROCEED STRAIGHT UPTO OLIVEWOOD CENTRE DROP OFF AND LOAD, PROCEED STRAIGHT UPTO ELARDUS PARK SHOPPING CENTRE DROP OFF AND LOAD.

RETURN BACK THE SAME ROUTE, DROP OFF AND LOAD.

7.1.1.1 DENNEBOOM/MAMELODI EAST TAXI RANK (Origin), ONBEKEND/WELBEKEND TEMPORARY ALLOCATED TAXI RANK (Destination) - GPTSHMATA1924(1001MY1205UD00052118)FROM DENNEBOOM/MAMELODI EAST TAXI RANK LOAD, PROCEED AND JOIN MASAKHANE ROAD, PROCEED AND JOIN SIMON VER MOOTEN ROAD DROP OFF AND LOAD, PROCEED AND TURN LEFT INTO LYWOOD ROAD DROP OFF AND LOAD, PROCEED AND TURN RIGHT INTO HANS STRYDOM ROAD DROP OFF AND LOAD, PROCEED AND TURN LEFT INTO GARSFONTEIN ROAD DROP OFF AND LOAD, PROCEED AND PASS PRETORIA EAST HOSPITAL DROP OFF AND LOAD, PASS WOODLANDS BOULEVARD, MOOIKLOOF, RIETFONTIEN, GROOTFONTEIN, TIERPOORT, PROCEED AND TURN LEFT INTO R25 TO BRONKHORSPRUIT, PROCEED AND TURN LEFT INTO M6(LYNWOOD ROAD) DROP OFF AND LOAD.

RETURN BACK THE SAME ROUTE, DROP OFF AND LOAD.

7.1.1.1 DENNEBOOM/MAMELODI EAST TAXI RANK (Origin), BROOKLYN TAXI RANK (Destination) -GPTSHMATA1925(1001MY1000L300052119)FROM DENNEBOOM/MAMELODI EAST TAXI RANK LOAD, PROCEED AND JOIN MASAKHANE ROAD, PROCEED AND JOIN SIMON VER MOOTEN ROAD DROP OFF AND LOAD, PROCEED AND TURN RIGHT INTO N4, TO PRETORIA, PROCEED AND TURN LEFT INTO GORDON ROAD DROP OFF AND LOAD, PROCEED AND JOIN DUNCAN ROAD DROP OFF AND LOAD, PROCEED UPTO BROOKLYN SHOPPING CENTRE TAXI RANK DROP OFF AND LOAD.

RETURN ROUTE:

FROM BROOKLYN SHOPPING CENTRE TAXI RANK LOAD, PROCEED INTO DUNCAN STREET, PROCEED AND TURN RIGHT INTO LYNWOOD ROAD DROP OFF AND LOAD, PROCEED AND TURN LEFT INTO LYNBURN ROAD DROP OFF AND LOAD, PROCEED TURN RIGHT INTO WATER MEYER STREET DROP OFF AND LOAD, PROCEED AND JOIN WATLOO ROAD, TURN LEFT INTO ZASM ROAD, PROCEED STRAIGHT INTO DENNEBOOM/MAMELODI EAST TAXI RANK. 7.1.1.1 DENNEBOOM/MAMELODI EAST TAXI RANK (Origin), CENTURION TAXI RANK (Destination) -

GPTSHMATA1926(1001MY1001KT00052120)FROM DENNEBOOM/MAMELODI EAST MAIN TAXI RANK, LOAD, PROCEED INTO MASAKHANE ROAD, PROCEED INTO WATLOO ROAD, PROCEED INTO WATERMEYER ROAD, PROCEED AND TURN RIGHT INTO N4 WEST, PROCEED ANDD TURN LEFT INTO N1 SOUTH, PROCEED AND OFFRAMP LEFT INTO JOHN VOSTER DRIVE, PROCEED AND TURN RIGHT INTO LENCHEN AVENUE, TURN LEFT INTO SOUTH STREET, TURN LEFT INTO CENTURION MAIN TAXI RANK, OFFLOAD AND LOAD.

RETURN TRIP.

FROM CENTURION MAIN TAXI RANK, LOAD, TURN RIGHT INTO SOUTH STREET, PROCEED AND TURN RIGHT INTO HEUEEL STREET, PROCEED AND TURN LEFT INTO JOHN VOSTER DRIVE, PROCEED AND TURN LEFT INTO N1 NORTH, PROCEED AND TURN LEFT INTO N4 EAST, PROCEED AND TURN LEFT INTO WATERMEYER ROAD, PROCEED AINTO WATLOO ROAD, TURN LEFT INTO ZASM STREET, PROCEED AND TURN RIGHT INTO MASAKHANE ROAD, PROCEED AND ENTER DENNEBOOM STATION MAIN TAXI RANK, OFFLOAD AND LOAD,

7.1.1.1 DENNEBOOM/MAMELODI EAST TAXI RANK (Origin), MIDRAND/ALEXANDRA/SANDTON CITY (Destination) -GPTSHMATA1927(1001MY1001KO10052121)FROM DENNEBOOM/MAMELODI EAST MAIN TAXI RANK, LOAD, PROCEED INTO MASAKHANE ROAD, PROCEED INTO WATLOO ROAD, PROCEED STRAIGHT INTO WATERMEYER ROAD, PROCEED AND TURN RIGHT INTO N4 WEST, PROCEED AND TURN LEFT N1 SOUTH, PROCEED AND PASS CENTURION, PROCEED TURN LEFT INTO OLD JOHANNESBURG ROAD, PROCEED AND TURN RIGHT INTO BRAKFONTEIN ROAD, PROCEED AND TURN LEFT INTO OLD JOHANNESBURG ROAD. PROCEED AND TURN RIGHT INTO R562 WEST, TURN LEFT INTO NOORDWYK LEYER ROAD, PLROCEED AND TURN LEFT INTO VODACOM BOULEVARD, OFFLOAD ONLY, TURN BACK INTO BOULEVARD ROAD, PROCEED AND TURN LEFT INTO NOORDWYK LEYER ROAD, PROCEED AND TURN LEFT INTO NEW ROAD AVENUE. PROCEED AND TURN RIGHT INTO OLD PRETORIA MAIN ROAD, PROCEED AND TURN LEFT INTO SUID STREET, PROCEED INTO MIDRAND TAXI RANK, OFFLOAD ONLY, TURN RIGHT INTO SUID STREET, TURN LEFT INTO OLD PRETORIA MAIN ROAD, PROCEED AND TURN RIGHT INTO ALLENDALE ROAD, TURN LEFT MI SOUTH, PROCEED AND OFFRAMP LEFT INTO WOODMEAD ROAD, PROCEED AND TURN LEFT INTO WOODMEAD DRIVE, PROCEED AND TURN RIGHT INTO PRETORIA MAIN ROAD, PROCEED AND TURN LEFT INTO WATT AVENUE, PROCEED AND TURN LEFT INTO THIRD AVENUE, PROCEED INTO ALEXANDER MAIN TAXI RANK, OFFLOAD ONLY, PROCEED AND TURN RIGHT INTO THIRD AVENUE, PROCEED AND TURN LEFT INTO OLD PRETORIA MAIN ROAD, PROCEED AND TURN RIGHT INTO M85 (ARTRIGHT DRIVE), PROCEED AND TURN LEFT INTO KATHERINE AVENUE, TURN RIGHT SANDTON CITY MAIN TAXI RANK, OFFLOAD AND LOAD.

RETURN BACK USING SAME ROUTE.

7.1.1.1 DENNEBOOM/MAMELODI EAST TAXI RANK (Origin), HAMMANSKRAAL/KOPANONG MAIN TAXI RANK (Destination) - GPTSHMATA1928(1001MY1001N100052122)FROM DENNEBOOM STATION MAIN TAXI RANK, LOAD, TURN LEFT INTO TSAMAYA ROAD, PROCEED STRAIGHT INTO STORMVOEL STREET, PROCEED AND TURN RIGHT INTO N1 NORTH, PROCEED TURN LEFT AT WALLMANSTHAL OFF RAMP, TURN RIGHT INTO R101 NORTH, PROCEED AND CROSS DOUGLAS ROAD, PROCEED AND TURN LEFT INTO HAMMANSKRAAL/KOPANONG MAIN TAXI RANK.

FROM HAMMANSKRAAL KOPANONG MAIN TAXI RANK, LOAD, TURN RIGHT INTO HERMAN STREET, TURN RIGHT INTO R101, TURN LEFT TOWARDS WALLMANSTHAL ROAD, PROCEED AND TURN RIGHT INTO N1 SOUTH, PROCEED AND TURN LEFT INTO STORMVOEL/MAMELODI OFF RAMP, PROCEED AND TURN LEFT STORMVOEL ROAD, PROCEED AND TURN RIGHT INTO MASAKHANE ROAD, TURN RIGHT INTO ZASM STREET, PROCEE INTO DENNEBOOM MAIN TAXI RANK. OFFLOAD AND LOAD

7.1.1.2 DENNEBOOM STATION MAIN TAXI RANK (Origin), EKANGALA TEMPORARY ALLOCATED TAXI RANK (Destination) - GPTSHMATA1929(1001MY1201D410052123)FROM DENNEBOOM STATION LOAD, TURN RIGHT INTO TSAMAYA ROAD, PROCEED AND TURN LEFT INTO BAVIAAN ROAD,PROCEED AND RIGHT INTO CULLINAN ROAD, PROCEED AND PASS CULLINAN SHOPPING CENTRE, PROCEED AND TURN LEFT INTO BRONKORSPRUIT ROAD, PROCEED AND TURN RIGHT INTO EKANGALA TAXI RANK, OFFLOAD AND LOAD.

RETURN SAME ROUTE

7.1.1.2 DENNEBOOM/MAMELODI EAST TAXI RANK (Origin), WONDERBOOM STATION/WONDERPARK/ROSSLYN (Destination) - GPTSHMATA1931(1001MY1000N800052124)FROM DENNEBOOM/MAMELODI EAST TAXI RANK LOAD, INTO TSAMAYA ROAD PROCEED AND JOIN STORMVOEL PROCEED TURN RIGHT INTO N1 TO PIETERSBURG PROCEED TURN LEFT INTO ZAMBESI DRIVE PROCEED PASS KOLONADE, SINOVILLE PROCEED AND TURN RIGHT INTO LAVENDER ROAD, TURN LEFT INTO ONDERSTEPOORT ROAD TURN LEFT INTO M1 TO PRETORIA PROCEED UPTO WONDERBOOM STATION DROP OFF AND LOAD, TURN RIGHT INTO RACHEL DE BEER STREET PROCEED PASS THERESA PARK DROP OFF, PROCEED ON RACHEL DE BEER, PROCEED AND

JOIN BRITS ROAD, CROSS OVER (R80) MABOPANE HIGHWAY TURN RIGHT INTO HEINRICH AVENUE TURN RIGHT INTO WONDERPARK SHOPPING CENTRE DROP OFF AND LOAD, FROM WONDERPARK SHOPPING CENTRE TURN LEFT INTO HEINRICH AVENUE TURN LEFT INTO BRITS ROAD PROCEED AND TURN LEFT INTO R80 MABOPANE HIGHWAY PROCEED UNTIL AT ROSSLYN OFF RAMP TURN LEFT INTO BRITS ROAD PROCEED AND JOIN ROSSLYN ROAD INTO ROSSLYN SHOPPING CENTRE DROP OFF AND LOAD,

RETURN BACK SAME ROUTE TO WONDERBOOM STATION, TURN RIGHT INTO ONDERSTEPOORT ROAD PROCEED AND TURN RIGHT INTO LAVENDER ROAD PROCEED AND TURN LEFT INTO ZAMBESI ROAD PROCEED, PASS SINOVILLE, PASS KOLONADE PROCEED AND TURN RIGHT INTO N1 SOUTH PROCEED AND TURN LEFT INTO STORNVOEL / MAMELODI OFF RAMP PROCEED AND TURN LEFT STORMVOEL ROAD TURN RIGHT INTO MASAKHANE ROAD TURN RIGHT INTO ZASM STREET, TURN RIGHT INTO DENNEBOOM STATION DROP OFF.

7.1.1.2 DENNEBOOM/MAMELODI EAST TAXI RANK (Origin), WONDERBOOM STATION/WONDERPARK/ROSSLYN (Destination) - GPTSHMATA1931A1(1001MY1000N900052125)FROM DENNEBOOM/MAMELODI EAST TAXI RANK LOAD, INTO TSAMAYA ROAD PROCEED AND JOIN STORMVOEL PROCEED TURN RIGHT INTO N1 TO PIETERSBURG PROCEED TURN LEFT INTO ZAMBESI DRIVE PROCEED PASS KOLONADE, SINOVILLE PROCEED AND TURN RIGHT INTO LAVENDER ROAD, TURN LEFT INTO ONDERSTEPOORT, PROCEED AND PASS AKASIA, PROCEED AND JOIN BRITS ROAD PROCEED AND JOIN ROSSELYN ROAD, PROCEED STRAIGHT INTO ROSSLYN TAXI RANK DROP OFF AND LOAD.

RETURN BACK THE SAME ROUTE. DROP OFF AND LOAD.

7.1.1.2 DENNEBOOM\MAMELODI MAIN TAXI RANK (Origin), PRETORIA CBD (Destination) -GPTSHMATA1901A1(1001MY1001OL00052038)ALTERNATIVE 1. FROM DENNEBOOM STATION MAIN TAXI RANK, PROCEED AND JOIN PRETORIUS STREET, COLBAYN, PROCEED AND TURN LEFT INTO HEMILTON ROAD, TURN RIGHT IN EASLYN STREET, PROCEED TO SUNNYSIDE, JOIN SKINNER STREET, TURN RIGHT VAN DER WALT STRET, PROCEED INTO BLOED STREET, PROCEED TO BLOED STREET MAIN TAXI RANK, OFFLOAD ONLY,

RETURN ROUTE:

FROM BLOED STREET MAIN TAXI RANK, TURN RIGHT INTO BOOM STREET, TURN RIGHT INTO PRINSLOO STREET, LOAD, PROCEED AND TURN LEFT INTO SCHOEMAN STREET, PROCEED STRAIGHT INTO N4 EAST, TURN LEFT INTO WATERMEYER STREET, PROCEED STRAIGHT INTO WATLOO ROAD, PROCEED AND TURN LEFT INTO ZASM STREET, PROCEED AND TURN RIGHT INTO MASAKHANE STREET, PROCEED AND ENTER DENNEBOOM STATION MAIN TAXI RANK. OFFLOAD AND LOAD.

7.1.1.2 DENNEBOOM STATION MAIN TAXI RANK (Origin), BOSMAN STATION TAXI RANK (Destination) -GPTSHMATA1902(1001MY1001K100052041)FROM DENNEBOOM STATION MAIN TAXI RANK, LOAD, PROCEED STRAIGHT INTO MASAKHANE ROAD, PROCEED STRAIGHT INTO WATLOO ROAD, PROCEED STRAIGHT INTO WATERMEYER ROAD, PROCEED AND TURN RIGHT INTO N4 WEST, PROCEED STRAIGHT INTO PRETORIUS STREET, PROCEED AND TURN LEFT INTO GORDON ROAD, LOAD AND OFFLOAD, PROCEED AND TURN RIGHT INTO DUNCAN STREET, OFFLOAD ONLY, PROCEED AND TURN RIGHT INTO LYNWOOD ROAD, LOAD AND OFFLOAD, PROCEED AND TURN RIGHT INTO PARK STREET, OFFLOAD, PROCEED AND PASS LOFTUS STADIUM, PROCEED AND TURN LEFT INTO ANDRIES STREET OFFLOAD PROCEED AND TURN RIGHT INTO BOSMAN STATION MAIN TAXI RANK, LOAD AND OFFLOAD.

RETURN USING SAME ROUTE:

7.1.1.2 DENNEBOOM STATION MAIN TAXI RANK (Origin), PRETORIA BLOED STREET MAIN TAXI RANK (Destination) -GPTSHMATA1901(1001MY1001OL00052037)FROM DENNEBOOM/MAMELODI EAST TAXI RANK, LOAD, TURN LEFT INTO TSAMAYA ROAD,PROCEED TO WATLOO ROAD, TURN RIGHT INTO OLD PRETORIA ROAD, PROCEED INTO CHURCH STREET, PROCEED AND TURN LEFT INTO PRINSLOO STREET,TURN RIGHT INTO PRETORIUS STREET, TURN RIGHT INTO VANDER WALT STREET, PROCEED AND TURN RIGHT INTO BLOED STREET TAXI RANK, OFFLOAD AND LOAD. OFFLOAD AND LOAD ALL THE WAY.

RETURN ROUTE:

FROM BLOED STREET MAIN TAXI RANK, LOAD, TURN RIGHT INTO PRINSLOO STREET, PROCEED AND TURN LEFT INTO VERMELEUN STREET, PROCEED INTO CHURCH STREET, PROCEED TO OLD PRETORIA ROAD, PROCEED AND TURN LEFT INTO WATLOO ROAD, TURN INTO ZASM STREET, TURN INTO MASAKHANE ROAD, PROCEED AND ENTER DENNEBOOM/ MAMELODI EAST TAXI RANK, OFFLOAD AND LOAD ALL THE WAY.

7.1.1.2 DENNEBOOM/MAMELODI EAST TAXI RANK (Origin), MARABASTAD VIA GEZINA/SOUTPAN/CHAMBELIN (Destination) - GPTSHMATA1903(1001MY1001IF00052042)(A) FROM DENNEBOOM TAXI RANK, LOAD, TURN LEFT INTO TSAMAYA ROAD, PROCEED TO STORMVEOL ROAD, PROCEED TO MICHAEL BRINK STREET, TURN LEFT INTO D.F. MALAN, TURN RIGHT INTO H.F VERWOED DRIVE, PROCEED AND TURN RIGHT INTO DR SALVAGE ROAD, PROCEED TURN LEFT INTO BLOED STORET,

PROCEED TURN RIGHT INTO JERUSALEM STREET, PROCEED AND ENTER JERUSALEM TAXI RANK, OFFLOAD AND LOAD ALL THE WAY.

RETURN ROUTE:

FROM JERUSALEM TAXI RANK, LOAD, PROCEED TO BOOM STREET, PROCEED AND TURN LEFT INTO DR SALVAGE STREET, PROCEED AND TURN LEFT INTO VOORTREKKER ROAD, PROCEED TURN RIGHT INTO FREDERIKA STREET, PROCEED AND STURN RIGHT INTO FRATES STREET, PROCED AND TURN LEFT INTO MICHAEL BRIK, PROCEED TO STORMVOEL ROAD, PROCEED AND TURN RIGHT INTO MASAKHANE ROAD, PROCEED AND TURN RIGHT INTO ZASM STREET, TURN RIGHT INTO MASAKHANE STREET, PROCEED AND ENTER DENNEBOOM TAXI RANK, OFFLOAD AND LOAD ALL THE WAY.

7.1.1.2 DENNEBOOM/MAMELODI EAST TAXI RANK (Origin), MARABASTAD VIA GEZINA/SOUTPAN/CHAMBELIN (Destination) - GPTSHMATA1903A1(1001MY1001IF00052044)FROM DENNEBOOM TAXI RANK, LOAD, TURN LEFT INTO TSAMAYA ROAD, PROCEED TO STORMVOEL, PROCEED AND TURN LEFT INTO SOUTPAN ROAD, PROCEED TO BLOED STREET, OFFLOAD ONLY, TURN RIGHT INTO JERUSALEM STREET, PROCEED AND ENTER JERUSALEM TAXI RANK, OFFLOAD AND LOAD ALL THE WAY.

RETURN ROUTE:

FROM JERUSALEM TAXI RANK, LOAD, TURN RIGHT INTO BOOM STREET, PROCEED TO DR SALVAGE, PROCEED TO SOUTPAN ROAD, PROCEED AND TURN LEFT INTO SOUTPAN, PROCEED INTO MICHAEL BRINK, PROCEED TO STORMVOEL, PROCEED TO MASAKHANE ROAD, PROCEED AND TURN RIGHT INTO ZASM STREET, TURN RIGHT INTO MASAKHANE STREET, PROCEED AND ENTER DENNEBOOM TAXI RANK, OFFLOAD AND LOAD ALL THE WAY.

7.1.1.2 DENNEBOOM/MAMELODI EAST TAXI RANK (Origin), MARABASTAD VIA GEZINA/SOUTPAN/CHAMBELIN (Destination) - GPTSHMATA1903A2(1001MY1001IF00052045)FROM DENNEBOOM TAXI RANK, TURN RIGHT INTO TSAMAYA ROAD, PROCEED TO STORMVOEL ROAD,PROCEED TO MICHAEL BRINK, TURN LEFT INTO CHAMBERLIAN ROAD, PROCEED TURN RIGHT INTO SOUTPAN ROAD,PROCEED TO BLOED STREET, OFFLOAD ONLY, TURN RIGHT INTO JERUSALEM STREET, PROCEED AND ENTER JERUSALEM TAXI RANK, OFFLOAD AND LOAD ALL THE WAY.

RETURN ROUTE:

FROM JERUSALEM TAXI RANK, LOAD, TURN RIGHT INTO BOOM STREET, PROCEED TO DR SALVAGE, PROCEED TO SOUTPAN ROAD, PROCEED AND TURN LEFT INTO SOUTPAN, PROCEED TO STORMVOEL, PROCEED TO MASAKHANE ROAD, PROCEED AND TURN RIGHT INTO ZASM STREET, TURN RIGHT INTO MASAKHANE STREET, PROCEED AND ENTER DENNEBOOM TAXI RANK, OFFLOAD AND LOAD ALL THE WAY

7.1.1.2 DENNEBOOM/MAMELODI EAST TAXI RANK (Origin), MARABASTAD VIA GEZINA/SOUTPAN/CHAMBELIN (Destination) - GPTSHMATA1903A3(1001MY1001IF00052051)FROM MAMELODI EAST TAXI RANK, LOAD, TURN LEFT INTO TSAMAYA ROAD, TURN RIGHT INTO CROSS ROAD, PROCEED INTO LEDWABA STREET, PROCEED INTO SIBANDA STREET, TURN RIGHT INTO TSAMAYA ROAD, PASS DENNEBOOM TAXI RANK, PROCEED TO STORMVEOL ROAD, PROCEED TO MICHAEL BRINK STREET, TURN LEFT INTO D.F. MALAN, TURN RIGHT INTO H.F VERWOED DRIVE, PROCEED AND TURN RIGHT INTO DR SALVAGE ROAD, PROCEED TURN LEFT INTO BLOED STREET, PROCEED TURN RIGHT INTO JERUSALEM STREET, PROCEED AND ENTER JERUSALEM TAXI RANK, OFFLOAD AND LOAD ALL THE WAY.

RETURN ROUTE:

FROM JERUSALEM TAXI RANK, LOAD, PROCEED TO BOOM STREET, PROCEED AND TURN LEFT INTO DR SALVAGE STREET, PROCEED AND TURN LEFT INTO VOORTREKKER ROAD, PROCEED TURN RIGHT INTO FREDERIKA STREET, PROCEED AND TURN RIGHT INTO FRATES STREET, PROCEED AND TURN LEFT INTO MICHAEL BRINK, PROCEED TO STORMVOEL ROAD, PROCEED AND TURN RIGHT INTO MASAKHANE ROAD, PROCEED INTO TSAMAYA ROAD, TURN LEFT INTO SIBANDA STREET, TURN RIGHT INTO LEDWABA STREET, PROCEED INTO CROSS ROAD, PROCEED AND TURN LEFT INTO TSAMAYA ROAD, PROCEED AND ENTER MAMELODI EAST TAXI RANK, OFFLOAD AND ALL THE WAY.

7.1.1.3 DENNEBOOM/MAMELODI EAST TAXI RANK (Origin), MARABASTAD VIA GEZINA/SOUTPAN/CHAMBELIN (Destination) - GPTSHMATA1903A4(1001MY1001IF00052052)FROM MAMELODI EAST TAXI RANK, LOAD, TURN LEFT INTO TSAMAYA ROAD, TURN RIGHT INTO CROSS ROAD, PROCEED INTO LEDWABA STREET, PROCEED INTO SIBANDA STREET, TURN RIGHT INTO TSAMAYA ROAD, PASS DENNEBOOM TAXI RANK, PROCEED TO STORMVEOL ROAD, TURN LEFT INTO SOUTPAN ROAD, PROCEED TO DR SALVAGE ROAD, PROCEED STRAIGHT INTO BLOED STREET, OFFLOAD AND LOAD, PROCEED AND TURN RIGHT INTO JERUSALEM STREET, PROCEED AND ENTER MARABASTAD MAIN TAXI RANK, OFFLOAD AND LOAD.

RETURN USING SAME ROUTE

7.1.1.3 NELLMAPIUS TAXI RANK (Origin), MARABASTAD\JERUSELEM TAXI RANK (Destination) -

GPTSHMATA1904(1000PO1001IF00052069)FROM NELLMAPIUS TOWNSHIP MAIN TAXI RANK, LOAD, PROCEED TO ALWYN STREET, TURN RIGHT INTO OLD PRETORIA STREET, TURN RIGHT INTO HANS STRYDOM, TURN RIGHT INTO N4 WEST, PROCEED TO PRETORIUS STREET, PROCEED AND TURN RIGHT INTO BOSMAN STREET, PROCEED TURN LEFT INTO BLOEDSTREET, PROCEED TURN RIGHT INTO JERUSALEM STREET, PROCEED AND ENTER JERUSALEM TAXI RANK, OFFLOAD AND LOAD.

RETURN ROUTE:

FROM JERUSALEM TAXI RANK, LOAD, PROCEED TO BOOM STREET, PROCEED AND TURN RIGHTY INTO ANDRIES STREET, PROCEED AND TUR NLEFT INTO SCHOEMAN STREET, PROCEED TO N2 EAST, PROCEED, TURN HANS STRYDOM STREET, PROCEED AND TURN LEFT INTO OLD PRETORIA ROAD, PROCEED AND TURN ALWYN STREET, PROCEED AND ENTER NELLMAPIUS TOWN, OFFLAOD AND LOAD ALL THE WAY.

7.1.1.3 NELLMAPIUS MAIN TAXI RANK (Origin), PRINSLOO TEMPORARY ALLOCATED TAXI RANK (Destination) -GPTSHMATA1905(1000PN1000LT00052070)FROM NELLMAPIUS MAIN TAXI RANK, LOAD, PROCEED TO ALWYN STREET, TURN RIGHT INTO OLD PRETORIA ROAD, PROCEED TO CHURCH STREET, PROCEED AND TUR NLEFT IJNTO PRINSLOO STREET, TURN RIGHT INTO PRETORIA STREET, PROCEED AND TURN RIGHT INTO VANDERWALT STREET, PROCEED TO BLOED TAXI RANK, OFFLOAD, PROCEED AND TURN RIGHT INTO BOOM STREET, PROCEED INTO PRINSLOO STREET, AND ENTER PRINSLOO STREET TEMPORARY RANK, OFFLOAD AND LOAD ALL THE WAY.

RETURN ROUTE:

FROM PRINSLOO STREET TEMPORARY TAXI RANK, LOAD, PROCEED AND TURN LEFT INTO CHURCH STREET, PROCEED TO OLD PRETORIA ROAD, PROCEED AND TURN LEFT INTO ALWYN STREET, AND ENTER NELLMAPIUS TAXI RANK, OFFLOAD AND LOAD ALL THE WAY.

7.1.1.3 NELLMAPIUS MAIN TAXI RANK (Origin), BOSMAN STATION TAXI RANK (Destination) -GPTSHMATA1906(1000PN10012J00052071)FROM NELLMAPIUS TAXI RANK, LOAD, PROCEED TO ALWYN STREET, TURN LEFT INTO LESEDI STREET, PROCEED TO OLD PRETORIA ROAD, TURN LEFT INTO SIMON VERMOTEN, PROCEED AND TURN RIGHT INTO N4, PROCEED TO PRETORIUS STREET, TURN LEFT INTO PAUL KRUGER STREET,TURN RIGHT INTO SCHIDING STREET,PROCEED TO BOSMAN STATION, OFFLOAD,

RETURN BY TURNING RIGHT INTO JACOB MAREE STREET, TURN RIGHT INTO SCHOEMAN STREET, BACK INTO N4 EAST, PROCEED TURN LEFT INTO SIMON VERMOTEN, PROCEED AND TURN RIGHT INTO OLD PRETORIA ROAD, PROCEED AND ENTER NELLMAPIUS TAXI RANK, OFFLOAD AND LOAD ALL THE WAY.

7.1.1.3 NELLMAPIUS MAIN TAXI RANK (Origin), PRETORIA BLOED STREET MAIN TAXI RANK (Destination) -GPTSHMATA1907(1000PN1001OL00052072)FROM NELLMIPIUS TAXI RANK, LOAD, PROCEED INTO ALWYN STREET, TURN RIGHT INTO OLD PRETORIA ROAD, PROCEED AND TURN LEFT INTO WATERMEYER ROAD, PROCEED AND TURN RIGHT INTO N4 WEST, PROCEED TO PRETORIA STREET, PROCEED AND TURN RIGHT INTO BEATRICE STREET, PROCEEDAND TURN LEFT INTO DR SALVAGE ROAD, PROCEED TO BLOED STREET, OFFLOAD AND LOAD ALL THE WAY.

RETURN ROUTE:

FROM BLOED STREET, LOAD, TURN RIGHT INTO BOOM STREET, PROCEED AND TURN RIGHT INTO PRINSLOO STREET, PROCEED AND TURN RIGHT INOT PRINSLOO STREET, PROCEED AND TURN LEFT INTO WATERMEYER ROAD, PROCEED AND TURN RIGHT INTO PRETORIA ROAD, PROCEED AND TURN LEFT INTO ALWYN STREET, PROCEED AND ENTER NELLMAPIUS TAXI RANK, OFFLOAD AND LOAD ALL THE WAY.

7.1.1.3 NELLMAPIUS MAIN TAXI RANK (Origin), PRETORIA BLOED STREET MAIN TAXI RANK (Destination) -GPTSHMATA1907A1(1000PN10010L00052073)FROM NELLMIPIUS TAXI RANK, LOAD, PROCEED ALWYN STREET, TURN RIGHT INTO OLD PRETORIA ROAD, PROCEED TRURN RIGHT INTO SILVERTON OAKLAND ROAD, PROCEED TO STORMVOEL ROAD, PROCEED TO MICHAEL BRINK ROAD, PROCEED AND TURN LEFT INTO H.F. VERWOED DRIVE, PROCEED AND TURN RIGHT INTO DOCTOR SAVAGE ROAD, PROCEDD TO BLOED STREET RANK OFFLOAD AND LOAD ALL THE WAY.

RETURN ROUTE:

FROM BLOED STREET TAXI RANK, TURN RIGHT INTO BOOM STREET, PROCEED TO DR SALVAGE ROAD, TURN LEFT INOT VOORTREKKER ROAD, PROCEED TURN RIGHT INTO FREDERIKA STREET, PROCEED AND TURN RIGHT INTO FRATES DRIVE, TURN LEFT INTO MICHAEL BRINK STREET, PROCEED TO STORMVOEL ROAD, PROCEED AND TURN RIGHT INTO SILVERTON AUCKLAND ROAD, PROCEED AND TURN RIGHT INTO PRETORIA ROAD, PROCEED AND TURN LEFT INTO ALWYN ROAD, PROCEED AND ENTER NELLMAPIUS TAXI RANK, OFFLOAD AND LOAD ALL THE WAY. 7.1.1.3 DENNEBOOM STATION MAIN TAXI RANK (Origin), BUFFERZONE/IKAGENG/PHOMOLONG/MAMELODI EXTENSION 6 TEMPORARY ALLOCATED TAXI RANK (Destination) -

GPTSHMATA1908(1001MY1000GX00052074)FROM DENNEBOOM STATION MAIN TAXI RANK, LOAD, TURN RIGHT INTO TSAMAYA ROAD PROCEED INTO SERAPENG STREET, PASS MAMELODI DAY HOSPITAL PROCEED ,TURN LEFT INTO MOTIMALENYORA STREET, DROP OFF AND LOAD, PROCEED AND TURN RIGHT INTO POLOMETSI STREET, DROP OFF AND LOAD, TURN RIGHT INTO MOLOKOLOKO STREET DROP OFF AND LOAD, PROCEED TURN RIGHT INTO HINTER LAND DRIVE PROCEED AND PASS HANS STRYDOM ROAD, DROP OFF AND LOAD, PROCEED AND CHANGE INTO MOHWELERENG STREET PROCEED UP TO HANS STRYDOM ROAD DROP OFF AND LOAD.

RETURN BACK USING THE SAME ROUTES LOAD.

7.1.1.3 DENNEBOOM STATION MAIN TAXI RANK (Origin), SHELL GARAGE\PHOMOLONG\EXT 6 TEMPORARY ALLOCATED TAXI RANK (Destination) - GPTSHMATA1909(1001MY1000GX00052075)FROM DENNEBOOM STATION MAIN TAXI RANK, LOAD, TURN RIGHT INTO TSAMAYA ROAD PROCEED AND TURN RIGHT INTO HINTER LAND DRIVE PROCEED AND PASS HANS STRYDOM ROAD, DROP OFF AND LOAD, PROCEED AND CHANGE INTO MOHWELERENG STREET PROCEED UP TO HANS STRYDOM ROAD DROP OFF AND LOAD.

RFTURN1.

FROM MAHWELERENG TURN LEFT INTO HANS STRYDOM ROAD, PROCEED TURN RIGHT INTO HINTER LAND DRIVE, PROCEED TURN LEFT INTO TSAMAYA ROAD PROCEED TURN LEFT INTO DENNEBOOM MAIN TAXI RANK, DROP OFF AND LOAD.

- 7.1.1.3 DENNEBOOM STATION MAIN TAXI RANK (Origin), LION BRIDGE\MOTIMALENYORA\EXT 4 TEMPORARY ALLOCATED TAXI RANK (Destination) - GPTSHMATA1910(1001MY1001MY00052076)FROM DENNEBOOM STATION MAIN TAXI RANK. TURN RIGHT INTO TSAMAYA ROAD PROCEED AND TURN RIGHT INTO PHIRI STREET PROCEED TURN LEFT INTO HINTER LAND DRIVE PROCEED AND TURN LEFT INTO BROADWAY DRIVE ,PROCEED AND JOIN PHATUDI STREET, PROCEED TURN LEFT INTO TSAMAYA ROAD , PROCEED NAD TURN LEFT INTO THE DENNEBOOM MAIN TAXI RANK.DROP OFF AND LOAD.
- 7.1.1.3 DENNEBOOM STATION MAIN TAXI RANK (Origin), PHASE 5\RDP\LUSAKA\EXT1\EXT 5 TEMPORARY ALLOACTED TAXI RANK (Destination) - GPTSHMATA1911(1001MY1205RN00052079)FROM DENNEBOOM STATION MAIN TAXI RANK .TURN RIGHT INTO TSAMAYA ROAD PROCEED AND TURN RIGHT INTO SHILOBANE STREET DROP OFF AND LOAD, PROCEED TURN LEFT INTO HANS STRYDOM ROAD, PROCEED AND TURN RIGHT INTO HECTOR PIETERSON DRIVE DROP OFF AND LOAD.

RETURN BACK USING THE SAME ROUTES.

- 7.1.1.4 DENNEBOOM STATION MAIN TAXI RANK (Origin), MAHUBE\EXT10\EXT17 TEMPORARY ALLOCATED TAXI RANK (Destination) - GPTSHMATA1912(1001MY1000NP00052081)FROM DENNEBOOM STATION MAIN TAXI RANK .TURN RIGHT INTO TSAMAYA ROAD PROCEED AND TURN RIGHT INTO MALULEKE STREET, JOIN HANS STRYDOM, TURN LEFT IN TSAMAYA ROAD PROCEED AND TURN LEFT INTO DENNEBOOM STATION MAIN TAXI RANK
- 7.1.1.4 DENNEBOOM STATION MAIN TAXI RANK (Origin), SANDS\MASEKO TEMPORARY ALLOCATED TAXI RANK (Destination) - GPTSHMATA1913(1001MY138EEQ00052086)FROM DENNEBOOM STATION MAIN TAXI RANK .TURN RIGHT INTO TSAMAYA ROAD PROCEED AND TURN LEFT INTO DR REBEIRO DRIVE, TURN RIGHT INTO SHABANGU STREET, AND PROCEED PASS MASEKO SHOPPING CENTRE, PROCEED AND JOIN TSOMO STREET, TURN LEFT INTO SIBANDA STREET, DROP OFF AND LOAD PROCEED TO WATERKLOOF STREET THEN JOIN TSAMAYA ROAD, DROP OFF AND LOAD, THE PROCEED TO DENNEBOOM STATION MAIN TAXI RANK.

RETURN BACK USING THE SAME ROUTES.

7.1.1.4 DENNEBOOM STATION MAIN TAXI RANK (Origin), DENNILTON MAIN TAXI RANK* (Destination) -GPSTH(MATA)1933 (1001MY10020G00170533) FROM DENNEBOOM/ MAMELODI EAST TAXÍ RANK LOAD, TURN RIGHT INTO TSAMAYA ROAD, PROCEED AND TURN LEFT INTO BAVIAAN ROAD, PROCEED STRAIGHT AND JOIN MOLOTO, PROCEED AND PASS MOLOTO VILLAGE, PROCEED AND TURN LEFT INTO KWAMHLANGA TAXI RANK, OFF LOAD AND RETURN BACK TO MOLOTO ROAD, PROCEED AND TURN RIGHT INTO DENNILTON ROAD, PROCEED AND OFFF LOAD AT MOTHETSI SHOPPING CENTER, PHILADELPHIA HOSPITAL, TURN RIGHT INTO VERINA ROAD, TURN LEFT INTO DENNILTON TAXI RANK, OFFLOAD AND I OAD

RETURN BACK SAME ROUTE TO DENNEBOOM /MAMELODI EAST TAXI RANK.

7.1.1.4 DENNEBOOM\MAMELODI MAIN TAXI RANK (Origin), CENTURION TAXI RANK (Destination) -

GPTSH(MATA)1935(1001P91001KT00170561)ALTERNATIVE: From N1 turn left into Rigel Avenue, turn right into Rigel Avenue proceed straight and turn left into Nepture street proceed and turn left into Orion street and turn right into Muskejaad street proceed turn right into Cliff street proceed into Skilpal street proceed and turn left into Elephant street proceed and turn left into Cliff street.

Proceed and off rand into Delmas Road turn right into Hans strydom proceed and join M10 Sunderland Ridge turn left into Kruger Avenue turn right into Hofmeyer turn left into Botha Avenue proceed and turn right into M19 Cantonment Road.

Proceed and join Rabie proceed and turn left into Jean Avenue proceed and turn right into Hendrick Verwoed Avenue. Proceed and turn left into Embarkment road proceed and turn right into Gordon Hood and turn left into Heuwel Avenue proceed and turn right into Mike Crawford street proceed into Centurion taxi rank.

RETURN ROUTE FROM CENTURION TO MAMELODI

Nellmapius to John Voster.

From Centurion main taxi rank proceed and turn right into South street proceed and turn right into Heuwel street proceed and turn left into John Voster proceed and turn left into Nellmapius road proceed straight pass R21 proceed and turn left into Delmas Road proceed and turn right into N1 north proceed and join N4 proceed and turn left into Water Meyer proceed and join Watloo Road proceed and turn right into Tsamaya Road, proceed and turn right into Denneboom main taxi rank.

7.1.1.4 Silverton (Old Pretoria Rd) (Origin), EASTLYN PLAZA MAIN TAXI RANK (Destination) -

GPTSH(MATA)1936(1000PH1001TZ00170565)From Silverton station on Moreleta street proceed straight towards west turn right into Dykor street proceed straight, turn left into Stormvoel street proceed straight turn right into Malgas road and turn left into East Lynn taxi rank. Drop off and load all the way.

B. From Silverton station on Moreleta street towards west proceed straight turn right into Cresswell street proceed turn left into koedoespoort street proceed straight into Baviaanspoort road and turn left into Malgas street and turn left into East Lynn taxi tank. Drop off and load all the way.

7.1.1.4 Silverton (Old Pretoria Rd) (Origin), Silverton (Old Pretoria Rd) (Destination) -

GPTSH(MATA)1937(1000PH1000PH00170570)FROM SILVERTON RAILWAY STATION TO AROUND SILVERTON AREA

From Silverton station on Moreleta street towards west proceed straight turn left into Cresswell street proceed turn right into Pretoria Road proceed straight turn left into Cussonia street proceed straight turn left into Onida street proceed join Fakkel street proceed straight turn left into Moreleta street to Silverton station load and off load. Drop off and load all the way.

B. From Silverton station on Moreleta street toward west into Dykor street proceed straight turn left into Pretoria street proceed and turn right into Fakkel street proceed and turn left into President street proceed straight turn left into Van wyk street proceed straight turn left into Jansmyn street proceed and turn right into Fountain street proceed turn left into Moreleta street. Proceed up to Silverton station informal taxi rank, drop off and load all the way.

7.1.1.4 MAMELODI EAST TEMPORARY ALLOCATED TAXI RANK (Origin), ROSSLYN MAIN TAXI RANK (Destination) -GPTSH(MATA)1931A1(10024D1001Q600170903)From Mamelodi East informal Taxi Rank join Baviaan Road proceed and turn left into Zambezi/ cullinan Road proceed, drop and load at Baviaanspoort, kameeldrift, Zambezi Shopping mall, kolonade, Sinoville proceed and turn right into Lavender road, turn left into Onderstepoort, proceed and pass Akasia proceed and join Brits Road proceed and join Rosslyn road proceed and turn left into Rosslyn Shopping Centre proceed and turn left into Rosslyn Taxi Rank drop and load all the way.

7.1.1.4 DENNEBOOM/MAMELODI EAST TAXI RANK (Origin), SOSHANGUVE (SOSHANGUVE) (Destination) -

GPTSH(MATA)1936A(1001QA1000MW00170899) From Denneboom Taxi Rank in Mamelodi via Stormvoel Road into N1 High way join to Bakwena Platinum Road- join Mabopane High Way (R80) – join Commissioner Street- proceed and turn right into Buitekant Street – proceed and turn left into Rietgat Taxi Rank and back to Mamelodi using the same route off loading only.

From Rietgat Taxi rank in Soshanguve- turn right into Buitekant Street- proceed into Commissioner Street – join Mabopane High Way (R80) join Bakwena Platinum Road join N1 High Way into Stormvoel Road turn right into Denneboom Taxi rank off loading only and return back to Soshanguve using the same route. ALTERNATIVE ROUTE

From Denneboom Taxi Rank in Mamelodi turn left into Stormvoel road, proceed with Stormvoel road, turn right into N1 Pietersburg High Way proceed and turn left into Walmanstal R163 road proceed and turn right into Hammanskraal R101 road, turn right into Rooival R101 road proceed and turn right into Soutpans M35 road, proceed and turn left into Soshanguve road and turn right into Commissioner road proceed and turn right into Buitekant Street proceed and turn left into Rietgat Taxi Rank in Soshanguve and return using the same route(back to denneboom taxi rank) in Mamelodi.

7.1.1.4 DENNEBOOM\MAMELODI MAIN TAXI RANK (Origin), DE LA REY (Lyttleton Manor) (Destination) -GPTSH(MATA)1938(1001P91372YD00170574)ALTERNATIVE

From Denneboom – Simon Ver Mooten turn left proceed – drop and load on corner Hans Strydom (M10) and R104 (Bronkhorstpruit) proceed straight drop and load into Mooiplaas A.H. proceed into Pienaarspoort A.H. area drop and load proceed and turn right on R515 (R25) Kempton park.

Proceed into Bapsfontein A.H. Road. Proceed drop & load in Donkerhoek A.H. area proceed drop/load in Boschkop A.H. area proceed drop/load in Kanana informal settlement area.

Proceed and turn left into R25 drop/load on Rietfontein A.H. area proceed drop/load in Dorstfontein A.H. area proceed drop/load in Vaalbank A.H. area. Proceed and turn left into Dela Ray street proceed turn right into Lamhan street informal

taxi rank.

Return the same route drop off and load all the way.

RETURN ROUTE

From Onbekend informal taxi rank proceed straight on R25 Bronkhorstpruit Road proceed and pass corner M6 and R25 informal taxi rank proceed on R25 north and turn left into R515 (R25) proceed and turn left into R104 proceed and turn right into Hans Strydom proceed into Mamelodi East taxi rank drop off and load all the way.

7.1.1.4 DENNEBOOM STATION MAIN TAXI RANK (Origin), Ga-Kgapane (Duiwelskloof) (Destination) -GPTSH(MATA)1939(1001MY1208Q810278267)DENNEBOOM /MAMELODI EAST TAXI RANK. GA-KGAPANE MAIN TAXI RANK FROM DENNEBOOM/MAMELODI EAST TAXI RANK, LOAD, TURN LEFT INTO TSAMAYA ROAD, PROCEED STRAIGHT AND JOIN STORMVOEL ROAD, TURN RIGHT INTO N1 NORTH, OFFRAMP INTO TZANEEN ROAD, PROCEED AND PASS PIETERSBURG, TURN RIGHT INTO SOLOMON DALE ROAD, PROCEED AND PASS MOEKETSI RAILWAY STATION, JOIN DUIWELKLOOF ROAD, TURN LEFT INTO MODJADJI DRIVE , TURN LEFT INTO GA-KGAPANE MAIN TAXI RANK. OFF-LOAD AND LOAD. RETURN BACK SAME ROUTE TO DENNEBOOM /MAMELODI EAST TAXI RANK.

1) AOGPGP0127154 2) LESIBA ALFRED MAKGAHLELA 8 7501175620087	 701 LETHABONG, MAMELODI EAST, PRETORIA, 0122 MAMELODI AMALGAMATED TAXI
0 / 5011/502000/	ASSOCIATION
4) not available New OL	5) 1 x 15 (Seating)
6)	Gazette Number: GPGTSHW913 (16 Jul 2019)

7.1.) Proposed List of Routes

- 7.1.1.) Minibus taxi-type service
- 7.1.1.1. DENNEBOOM\MAMELODI MAIN TAXI RANK (Origin), DE LA REY (Lyttleton Manor) (Destination) -GPTSH(MATA)1938(1001P91372YD00170574)ALTERNATIVE

From Denneboom – Simon Ver Mooten turn left proceed – drop and load on corner Hans Strydom (M10) and R104 (Bronkhorstpruit) proceed straight drop and load into Mooiplaas A.H. proceed into Pienaarspoort A.H. area drop and load proceed and turn right on R515 (R25) Kempton park.

Proceed into Bapsfontein A.H. Road. Proceed drop & load in Donkerhoek A.H. area proceed drop/load in Boschkop A.H. area proceed drop/load in Kanana informal settlement area.

Proceed and turn left into R25 drop/load on Rietfontein A.H. area proceed drop/load in Dorstfontein A.H. area proceed drop/load in Vaalbank A.H. area. Proceed and turn left into Dela Ray street proceed turn right into Lamhan street informal taxi rank.

Return the same route drop off and load all the way.

RETURN ROUTE

From Onbekend informal taxi rank proceed straight on R25 Bronkhorstpruit Road proceed and pass corner M6 and R25 informal taxi rank proceed on R25 north and turn left into R515 (R25) proceed and turn left into R104 proceed and turn right into Hans Strydom proceed into Mamelodi East taxi rank drop off and load all the way.

7.1.1.2. DENNEBOOM/MAMELODI EAST TAXI RANK (Origin), SOSHANGUVE (SOSHANGUVE) (Destination) -

GPTSH(MATA)1936A(1001QA1000MW00170899)From Denneboom Taxi Rank in Mamelodi via Stormvoel Road into N1 High way join to Bakwena Platinum Road- join Mabopane High Way (R80) – join Commissioner Street- proceed and turn right into Buitekant Street – proceed and turn left into Rietgat Taxi Rank and back to Mamelodi using the same route off loading only.

From Rietgat Taxi rank in Soshanguve- turn right into Buitekant Street- proceed into Commissioner Street – join Mabopane High Way (R80) join Bakwena Platinum Road join N1 High Way into Stormvoel Road turn right into Denneboom Taxi rank off loading only and return back to Soshanguve using the same route. ALTERNATIVE ROUTE

From Denneboom Taxi Rank in Mamelodi turn left into Stormvoel road, proceed with Stormvoel road, turn right into N1 Pietersburg High Way proceed and turn left into Walmanstal R163 road proceed and turn right into Hammanskraal R101 road, turn right into Rooival R101 road proceed and turn right into Soutpans M35 road, proceed and turn left into Soshanguve road and turn right into Commissioner road proceed and turn right into Buitekant Street proceed and turn left into Rietgat Taxi Rank in Soshanguve and return using the same route(back to denneboom taxi rank) in Mamelodi.

- 7.1.1.3. MAMELODI EAST TEMPORARY ALLOCATED TAXI RANK (Origin), ROSSLYN MAIN TAXI RANK (Destination) -GPTSH(MATA)1931A1(10024D1001Q600170903)From Mamelodi East informal Taxi Rank join Baviaan Road proceed and turn left into Zambezi/ cullinan Road proceed, drop and load at Baviaanspoort, kameeldrift, Zambezi Shopping mall, kolonade, Sinoville proceed and turn right into Lavender road, turn left into Onderstepoort, proceed and pass Akasia proceed and join Brits Road proceed and join Rosslyn road proceed and turn left into Rosslyn Shopping Centre proceed and turn left into Rosslyn Taxi Rank drop and load all the way.
- 7.1.1.4. DENNEBOOM STATION MAIN TAXI RANK (Origin), Ga-Kgapane (Duiwelskloof) (Destination) -GPTSH(MATA)1939(1001MY1208Q810278267)DENNEBOOM /MAMELODI EAST TAXI RANK. GA-KGAPANE MAIN TAXI RANK FROM DENNEBOOM/MAMELODI EAST TAXI RANK, LOAD, TURN LEFT INTO TSAMAYA ROAD, PROCEED STRAIGHT AND JOIN STORMVOEL ROAD, TURN RIGHT INTO N1 NORTH, OFFRAMP INTO TZANEEN ROAD, PROCEED AND PASS PIETERSBURG, TURN RIGHT INTO SOLOMON DALE ROAD, PROCEED

AND PASS MOEKETSI RAILWAY STATION, JOIN DUIWELKLOOF ROAD, TURN LEFT INTO MODJADJI DRIVE, TURN LEFT INTO GA-KGAPANE MAIN TAXI RANK. OFF-LOAD AND LOAD. RETURN BACK SAME ROUTE TO DENNEBOOM /MAMELODI EAST TAXI RANK.

7.1.1.5. DENNEBOOM STATION MAIN TAXI RANK (Origin), DENNILTON MAIN TAXI RANK* (Destination) -GPSTH(MATA)1933 (1001MY10020G00170533)FROM DENNEBOOM/ MAMELODI EAST TAXI RANK LOAD, TURN RIGHT INTO TSAMAYA ROAD, PROCEED AND TURN LEFT INTO BAVIAAN ROAD, PROCEED STRAIGHT AND JOIN MOLOTO, PROCEED AND PASS MOLOTO VILLAGE, PROCEED AND TURN LEFT INTO KWAMHLANGA TAXI RANK, OFF LOAD AND RETURN BACK TO MOLOTO ROAD, PROCEED AND TURN RIGHT INTO DENNILTON ROAD, PROCEED AND OFFF LOAD AT MOTHETSI SHOPPING CENTER, PHILADELPHIA HOSPITAL, TURN RIGHT INTO VERINA ROAD, TURN LEFT INTO DENNILTON TAXI RANK, OFFLOAD AND LOAD.

RETURN BACK SAME ROUTE TO DENNEBOOM /MAMELODI EAST TAXI RANK.

7.1.1.6. DENNEBOOM\MAMELODI MAIN TAXI RANK (Origin), CENTURION TAXI RANK (Destination) -

GPTSH(MATA)1935(1001P91001KT00170561)ALTERNATIVE: From N1 turn left into Rigel Avenue, turn right into Rigel Avenue proceed straight and turn left into Nepture street proceed and turn left into Orion street and turn right into Muskejaad street proceed turn right into Cliff street proceed into Skilpal street proceed and turn left into Elephant street proceed and turn left into Cliff street.

Proceed and off rand into Delmas Road turn right into Hans strydom proceed and join M10 Sunderland Ridge turn left into Kruger Avenue turn right into Hofmeyer turn left into Botha Avenue proceed and turn right into M19 Cantonment Road.

Proceed and join Rabie proceed and turn left into Jean Avenue proceed and turn right into Hendrick Verwoed Avenue. Proceed and turn left into Embarkment road proceed and turn right into Gordon Hood and turn left into Heuwel Avenue proceed and turn right into Mike Crawford street proceed into Centurion taxi rank. RETURN ROUTE FROM CENTURION TO MAMELODI

Nellmapius to John Voster.

From Centurion main taxi rank proceed and turn right into South street proceed and turn right into Heuwel street proceed and turn left into John Voster proceed and turn left into Nellmapius road proceed straight pass R21 proceed and turn left into Delmas Road proceed and turn right into N1 north proceed and join N4 proceed and turn left into Water Meyer proceed and join Watloo Road proceed and turn right into Tsamaya Road, proceed and turn right into Denneboom main taxi rank.

7.1.1.7. Silverton (Old Pretoria Rd) (Origin), EASTLYN PLAZA MAIN TAXI RANK (Destination) -

GPTSH(MATA)1936(1000PH1001TZ00170565)From Silverton station on Moreleta street proceed straight towards west turn right into Dykor street proceed straight, turn left into Stormvoel street proceed straight turn right into Malgas road and turn left into East Lynn taxi rank. Drop off and load all the way.

B. From Silverton station on Moreleta street towards west proceed straight turn right into Cresswell street proceed turn left into koedoespoort street proceed straight into Baviaanspoort road and turn left into Malgas street and turn left into East Lynn taxi tank. Drop off and load all the way.

7.1.1.8. Silverton (Old Pretoria Rd) (Origin), Silverton (Old Pretoria Rd) (Destination) -GPTSH(MATA)1937(1000PH1000PH00170570)FROM SILVERTON RAILWAY STATION TO AROUND SILVERTON AREA

From Silverton station on Moreleta street towards west proceed straight turn left into Cresswell street proceed turn right into Pretoria Road proceed straight turn left into Cussonia street proceed straight turn left into Onida street proceed join Fakkel street proceed straight turn left into Moreleta street to Silverton station load and off load. Drop off and load all the way.

B. From Silverton station on Moreleta street toward west into Dykor street proceed straight turn left into Pretoria street proceed and turn right into Fakkel street proceed and turn left into President street proceed straight turn left into Van wyk street proceed straight turn left into Jansmyn street proceed and turn right into Fountain street proceed turn left into Moreleta street. Proceed up to Silverton station informal taxi rank, drop off and load all the way.

7.1.1.9. DENNEBOOM STATION MAIN TAXI RANK (Origin), BOSMAN STATION TAXI RANK (Destination) -GPTSHMATA1902(1001MY1001K100052041)FROM DENNEBOOM STATION MAIN TAXI RANK, LOAD, PROCEED STRAIGHT INTO MASAKHANE ROAD, PROCEED STRAIGHT INTO WATLOO ROAD, PROCEED STRAIGHT INTO WATERMEYER ROAD, PROCEED AND TURN RIGHT INTO N4 WEST, PROCEED STRAIGHT INTO PRETORIUS STREET, PROCEED AND TURN LEFT INTO GORDON ROAD, LOAD AND OFFLOAD, PROCEED AND TURN RIGHT INTO DUNCAN STREET, OFFLOAD ONLY, PROCEED AND TURN RIGHT INTO LYNWOOD ROAD, LOAD AND OFFLOAD, PROCEED AND TURN RIGHT INTO PARK STREET, OFFLOAD, PROCEED AND PASS LOFTUS STADIUM, PROCEED AND TURN LEFT INTO ANDRIES STREET OFFLOAD PROCEED AND TURN RIGHT INTO BOSMAN STATION MAIN TAXI RANK, LOAD AND OFFLOAD.

RETURN USING SAME ROUTE:

7.1.1.1 DENNEBOOM/MAMELODI EAST TAXI RANK (Origin), MARABASTAD VIA GEZINA/SOUTPAN/CHAMBELIN (Destination) - GPTSHMATA1903(1001MY1001IF00052042)(A) FROM DENNEBOOM TAXI RANK, LOAD, TURN LEFT INTO TSAMAYA ROAD, PROCEED TO STORMVEOL ROAD, PROCEED TO MICHAEL BRINK STREET, TURN LEFT INTO D.F. MALAN, TURN RIGHT INTO H.F VERWOED DRIVE, PROCEED AND TURN RIGHT INTO DR SALVAGE ROAD, PROCEED TURN LEFT INTO BLOED STREET,

PROCEED TURN RIGHT INTO JERUSALEM STREET, PROCEED AND ENTER JERUSALEM TAXI RANK, OFFLOAD AND LOAD ALL THE WAY.

RETURN ROUTE:

FROM JERUSALEM TAXI RANK, LOAD, PROCEED TO BOOM STREET, PROCEED AND TURN LEFT INTO DR SALVAGE STREET, PROCEED AND TURN LEFT INTO VOORTREKKER ROAD, PROCEED TURN RIGHT INTO FREDERIKA STREET, PROCEED AND STURN RIGHT INTO FRATES STREET, PROCED AND TURN LEFT INTO MICHAEL BRIK, PROCEED TO STORMVOEL ROAD, PROCEED AND TURN RIGHT INTO MASAKHANE ROAD, PROCEED AND TURN RIGHT INTO ZASM STREET, TURN RIGHT INTO MASAKHANE STREET, PROCEED AND ENTER DENNEBOOM TAXI RANK, OFFLOAD AND LOAD ALL THE WAY.

7.1.1.1 DENNEBOOM/MAMELODI EAST TAXI RANK (Origin), MARABASTAD VIA GEZINA/SOUTPAN/CHAMBELIN (Destination) - GPTSHMATA1903A3(1001MY1001IF00052051)FROM MAMELODI EAST TAXI RANK, LOAD, TURN LEFT INTO TSAMAYA ROAD, TURN RIGHT INTO CROSS ROAD, PROCEED INTO LEDWABA STREET, PROCEED INTO SIBANDA STREET, TURN RIGHT INTO TSAMAYA ROAD, PASS DENNEBOOM TAXI RANK, PROCEED TO STORMVEOL ROAD, PROCEED TO MICHAEL BRINK STREET, TURN LEFT INTO D.F. MALAN, TURN RIGHT INTO H.F VERWOED DRIVE, PROCEED AND TURN RIGHT INTO DR SALVAGE ROAD, PROCEED TURN LEFT INTO BLOED STREET, PROCEED TURN RIGHT INTO JERUSALEM STREET, PROCEED AND ENTER JERUSALEM TAXI RANK, OFFLOAD AND LOAD ALL THE WAY.

RETURN ROUTE:

FROM JERUSALEM TAXI RANK, LOAD, PROCEED TO BOOM STREET, PROCEED AND TURN LEFT INTO DR SALVAGE STREET, PROCEED AND TURN LEFT INTO VOORTREKKER ROAD, PROCEED TURN RIGHT INTO FREDERIKA STREET, PROCEED AND TURN RIGHT INTO FRATES STREET, PROCEED AND TURN LEFT INTO MICHAEL BRINK, PROCEED TO STORMVOEL ROAD, PROCEED AND TURN RIGHT INTO MASAKHANE ROAD, PROCEED INTO TSAMAYA ROAD, TURN LEFT INTO SIBANDA STREET, TURN RIGHT INTO LEDWABA STREET, PROCEED INTO CROSS ROAD, PROCEED AND TURN LEFT INTO TSAMAYA ROAD, PROCEED AND ENTER MAMELODI EAST TAXI RANK, OFFLOAD AND ALL THE WAY.

7.1.1.1 DENNEBOOM/MAMELODI EAST TAXI RANK (Origin), MARABASTAD VIA GEZINA/SOUTPAN/CHAMBELIN (Destination) - GPTSHMATA1903A4(1001MY1001IF00052052)FROM MAMELODI EAST TAXI RANK, LOAD, TURN LEFT INTO TSAMAYA ROAD, TURN RIGHT INTO CROSS ROAD, PROCEED INTO LEDWABA STREET, PROCEED INTO SIBANDA STREET, TURN RIGHT INTO TSAMAYA ROAD, PASS DENNEBOOM TAXI RANK, PROCEED TO STORMVEOL ROAD, TURN LEFT INTO SOUTPAN ROAD, PROCEED TO DR SALVAGE ROAD, PROCEED STRAIGHT INTO BLOED STREET, OFFLOAD AND LOAD, PROCEED AND TURN RIGHT INTO JERUSALEM STREET, PROCEED AND ENTER MARABASTAD MAIN TAXI RANK, OFFLOAD AND LOAD.

RETURN USING SAME ROUTE

7.1.1.1 DENNEBOOM/MAMELODI EAST TAXI RANK (Origin), MARABASTAD VIA GEZINA/SOUTPAN/CHAMBELIN (Destination) - GPTSHMATA1903A1(1001MY1001IF00052044)FROM DENNEBOOM TAXI RANK, LOAD, TURN LEFT INTO TSAMAYA ROAD, PROCEED TO STORMVOEL, PROCEED AND TURN LEFT INTO SOUTPAN ROAD, PROCEED TO BLOED STREET, OFFLOAD ONLY, TURN RIGHT INTO JERUSALEM STREET, PROCEED AND ENTER JERUSALEM TAXI RANK, OFFLOAD AND LOAD ALL THE WAY.

RETURN ROUTE:

FROM JERUSALEM TAXI RANK, LOAD, TURN RIGHT INTO BOOM STREET, PROCEED TO DR SALVAGE, PROCEED TO SOUTPAN ROAD, PROCEED AND TURN LEFT INTO SOUTPAN, PROCEED INTO MICHAEL BRINK, PROCEED TO STORMVOEL, PROCEED TO MASAKHANE ROAD, PROCEED AND TURN RIGHT INTO ZASM STREET, TURN RIGHT INTO MASAKHANE STREET, PROCEED AND ENTER DENNEBOOM TAXI RANK, OFFLOAD AND LOAD ALL THE WAY.

7.1.1.1 DENNEBOOM/MAMELODI EAST TAXI RANK (Origin), MARABASTAD VIA GEZINA/SOUTPAN/CHAMBELIN (Destination) - GPTSHMATA1903A2(1001MY1001IF00052045)FROM DENNEBOOM TAXI RANK, TURN RIGHT INTO TSAMAYA ROAD, PROCEED TO STORMVOEL ROAD,PROCEED TO MICHAEL BRINK, TURN LEFT INTO CHAMBERLIAN ROAD, PROCEED TURN RIGHT INTO SOUTPAN ROAD,PROCEED TO BLOED STREET, OFFLOAD ONLY, TURN RIGHT INTO JERUSALEM STREET, PROCEED AND ENTER JERUSALEM TAXI RANK, OFFLOAD AND LOAD ALL THE WAY.

RETURN ROUTE:

FROM JERUSALEM TAXI RANK, LOAD, TURN RIGHT INTO BOOM STREET, PROCEED TO DR SALVAGE, PROCEED TO SOUTPAN ROAD, PROCEED AND TURN LEFT INTO SOUTPAN, PROCEED TO STORMVOEL, PROCEED TO MASAKHANE ROAD, PROCEED AND TURN RIGHT INTO ZASM STREET, TURN RIGHT INTO MASAKHANE STREET, PROCEED AND ENTER DENNEBOOM TAXI RANK, OFFLOAD AND LOAD ALL THE WAY 7.1.1.1 NELLMAPIUS TAXI RANK (Origin), MARABASTAD\JERUSELEM TAXI RANK (Destination) -

GPTSHMATA1904(1000PO1001IF00052069)FROM NELLMAPIUS TOWNSHIP MAIN TAXI RANK, LOAD, PROCEED TO ALWYN STREET, TURN RIGHT INTO OLD PRETORIA STREET, TURN RIGHT INTO HANS STRYDOM, TURN RIGHT INTO N4 WEST, PROCEED TO PRETORIUS STREET, PROCEED AND TURN RIGHT INTO BOSMAN STREET, PROCEED TURN LEFT INTO BLOEDSTREET, PROCEED TURN RIGHT INTO JERUSALEM STREET, PROCEED AND ENTER JERUSALEM TAXI RANK, OFFLOAD AND LOAD.

RETURN ROUTE:

FROM JERUSALEM TAXI RANK, LOAD, PROCEED TO BOOM STREET, PROCEED AND TURN RIGHTY INTO ANDRIES STREET, PROCEED AND TUR NLEFT INTO SCHOEMAN STREET, PROCEED TO N2 EAST, PROCEED, TURN HANS STRYDOM STREET, PROCEED AN D TURN LEFT INTO OLD PRETORIA ROAD, PROCEED AND TURN ALWYN STREET, PROCEED AND ENTER NELLMAPIUS TOWN, OFFLAOD AND LOAD ALL THE WAY.

7.1.1.1 NELLMAPIUS MAIN TAXI RANK (Origin), PRINSLOO TEMPORARY ALLOCATED TAXI RANK (Destination) -GPTSHMATA1905(1000PN1000LT00052070)FROM NELLMAPIUS MAIN TAXI RANK, LOAD, PROCEED TO ALWYN STREET, TURN RIGHT INTO OLD PRETORIA ROAD, PROCEED TO CHURCH STREET, PROCEED AND TUR NLEFT IJNTO PRINSLOO STREET, TURN RIGHT INTO PRETORIA STREET, PROCEED AND TURN RIGHT INTO VANDERWALT STREET, PROCEED TO BLOED TAXI RANK, OFFLOAD, PROCEED AND TURN RIGHT INTO BOOM STREET, PROCEED INTO PRINSLOO STREET, AND ENTER PRINSLOO STREET TEMPORARY RANK, OFFLOAD AND LOAD ALL THE WAY.

RETURN ROUTE:

FROM PRINSLOO STREET TEMPORARY TAXI RANK, LOAD, PROCEED AND TURN LEFT INTO CHURCH STREET, PROCEED TO OLD PRETORIA ROAD, PROCEED AND TURN LEFT INTO ALWYN STREET, AND ENTER NELLMAPIUS TAXI RANK, OFFLOAD AND LOAD ALL THE WAY.

7.1.1.1 NELLMAPIUS MAIN TAXI RANK (Origin), BOSMAN STATION TAXI RANK (Destination) -GPTSHMATA1906(1000PN10012J00052071)FROM NELLMAPIUS TAXI RANK, LOAD, PROCEED TO ALWYN STREET, TURN LEFT INTO LESEDI STREET, PROCEED TO OLD PRETORIA ROAD, TURN LEFT INTO SIMON VERMOTEN, PROCEED AND TURN RIGHT INTO N4, PROCEED TO PRETORIUS STREET, TURN LEFT INTO PAUL KRUGER STREET,TURN RIGHT INTO SCHIDING STREET,PROCEED TO BOSMAN STATION, OFFLOAD,

RETURN BY TURNING RIGHT INTO JACOB MAREE STREET, TURN RIGHT INTO SCHOEMAN STREET, BACK INTO N4 EAST, PROCEED TURN LEFT INTO SIMON VERMOTEN, PROCEED AND TURN RIGHT INTO OLD PRETORIA ROAD, PROCEED AND ENTER NELLMAPIUS TAXI RANK, OFFLOAD AND LOAD ALL THE WAY.

7.1.1.1 NELLMAPIUS MAIN TAXI RANK (Origin), PRETORIA BLOED STREET MAIN TAXI RANK (Destination) -GPTSHMATA1907(1000PN1001OL00052072)FROM NELLMIPIUS TAXI RANK, LOAD, PROCEED INTO ALWYN STREET, TURN RIGHT INTO OLD PRETORIA ROAD, PROCEED AND TURN LEFT INTO WATERMEYER ROAD, PROCEED AND TURN RIGHT INTO N4 WEST, PROCEED TO PRETORIA STREET, PROCEED AND TURN RIGHT INTO BEATRICE STREET, PROCEEDAND TURN LEFT INTO DR SALVAGE ROAD, PROCEED TO BLOED STREET, OFFLOAD AND LOAD ALL THE WAY.

RETURN ROUTE:

FROM BLOED STREET, LOAD, TURN RIGHT INTO BOOM STREET, PROCEED AND TURN RIGHT INTO PRINSLOO STREET, PROCEED AND TURN RIGHT INOT PRINSLOO STREET, PROCEED AND TURN LEFT INTO WATERMEYER ROAD, PROCEED AND TURN RIGHT INTO PRETORIA ROAD, PROCEED AND TURN LEFT INTO ALWYN STREET, PROCEED AND ENTER NELLMAPIUS TAXI RANK, OFFLOAD AND LOAD ALL THE WAY.

7.1.1.1 NELLMAPIUS MAIN TAXI RANK (Origin), PRETORIA BLOED STREET MAIN TAXI RANK (Destination) -GPTSHMATA1907A1(1000PN10010L00052073)FROM NELLMIPIUS TAXI RANK, LOAD, PROCEED ALWYN STREET, TURN RIGHT INTO OLD PRETORIA ROAD, PROCEED TRURN RIGHT INTO SILVERTON OAKLAND ROAD, PROCEED TO STORMVOEL ROAD, PROCEED TO MICHAEL BRINK ROAD, PROCEED AND TURN LEFT INTO H.F. VERWOED DRIVE, PROCEED AND TURN RIGHT INTO DOCTOR SAVAGE ROAD, PROCEDD TO BLOED STREET RANK OFFLOAD AND LOAD ALL THE WAY.

RETURN ROUTE:

FROM BLOED STREET TAXI RANK, TURN RIGHT INTO BOOM STREET, PROCEED TO DR SALVAGE ROAD, TURN LEFT INOT VOORTREKKER ROAD, PROCEED TURN RIGHT INTO FREDERIKA STREET, PROCEED AND TURN RIGHT INTO FRATES DRIVE, TURN LEFT INTO MICHAEL BRINK STREET, PROCEED TO STORMVOEL ROAD, PROCEED AND TURN RIGHT INTO SILVERTON AUCKLAND ROAD, PROCEED AND TURN RIGHT INTO PRETORIA ROAD, PROCEED AND TURN LEFT INTO ALWYN ROAD, PROCEED AND ENTER NELLMAPIUS TAXI RANK, OFFLOAD AND LOAD ALL THE WAY. 7.1.1.2 DENNEBOOM STATION MAIN TAXI RANK (Origin), BUFFERZONE/IKAGENG/PHOMOLONG/MAMELODI EXTENSION 6 TEMPORARY ALLOCATED TAXI RANK (Destination) -

GPTSHMATA1908(1001MY1000GX00052074)FROM DENNEBOOM STATION MAIN TAXI RANK, LOAD, TURN RIGHT INTO TSAMAYA ROAD PROCEED INTO SERAPENG STREET, PASS MAMELODI DAY HOSPITAL PROCEED, TURN LEFT INTO MOTIMALENYORA STREET, DROP OFF AND LOAD, PROCEED AND TURN RIGHT INTO POLOMETSI STREET, DROP OFF AND LOAD, TURN RIGHT INTO MOLOKOLOKO STREET DROP OFF AND LOAD, PROCEED TURN RIGHT INTO HINTER LAND DRIVE, PROCEED AND PASS HANS STRYDOM ROAD, DROP OFF AND LOAD, PROCEED AND CHANGE INTO MOHWELERENG STREET PROCEED UP TO HANS STRYDOM ROAD DROP OFF AND LOAD.

RETURN BACK USING THE SAME ROUTES LOAD.

7.1.1.2 DENNEBOOM STATION MAIN TAXI RANK (Origin), PRETORIA BLOED STREET MAIN TAXI RANK (Destination) -GPTSHMATA1901(1001MY1001OL00052037)FROM DENNEBOOM/MAMELODI EAST TAXI RANK, LOAD, TURN LEFT INTO TSAMAYA ROAD,PROCEED TO WATLOO ROAD, TURN RIGHT INTO OLD PRETORIA ROAD, PROCEED INTO CHURCH STREET, PROCEED AND TURN LEFT INTO PRINSLOO STREET,TURN RIGHT INTO PRETORIUS STREET, TURN RIGHT INTO VANDER WALT STREET, PROCEED AND TURN RIGHT INTO BLOED STREET TAXI RANK, OFFLOAD AND LOAD. OFFLOAD AND LOAD ALL THE WAY.

RETURN ROUTE:

FROM BLOED STREET MAIN TAXI RANK, LOAD, TURN RIGHT INTO PRINSLOO STREET, PROCEED AND TURN LEFT INTO VERMELEUN STREET, PROCEED INTO CHURCH STREET, PROCEED TO OLD PRETORIA ROAD, PROCEED AND TURN LEFT INTO WATLOO ROAD, TURN INTO ZASM STREET, TURN INTO MASAKHANE ROAD, PROCEED AND ENTER DENNEBOOM/ MAMELODI EAST TAXI RANK, OFFLOAD AND LOAD ALL THE WAY.

7.1.1.2 DENNEBOOM\MAMELODI MAIN TAXI RANK (Origin), PRETORIA CBD (Destination) -GPTSHMATA1901A1(1001MY1001OL00052038)ALTERNATIVE 1. FROM DENNEBOOM STATION MAIN TAXI RANK, PROCEED AND JOIN PRETORIUS STREET, COLBAYN, PROCEED AND TURN LEFT INTO HEMILTON ROAD, TURN RIGHT IN EASLYN STREET, PROCEED TO SUNNYSIDE, JOIN SKINNER STREET, TURN RIGHT VAN DER WALT STRET, PROCEED INTO BLOED STREET, PROCEED TO BLOED STREET MAIN TAXI RANK, OFFLOAD ONLY,

RETURN ROUTE:

FROM BLOED STREET MAIN TAXI RANK, TURN RIGHT INTO BOOM STREET, TURN RIGHT INTO PRINSLOO STREET, LOAD, PROCEED AND TURN LEFT INTO SCHOEMAN STREET, PROCEED STRAIGHT INTO N4 EAST, TURN LEFT INTO WATERMEYER STREET, PROCEED STRAIGHT INTO WATLOO ROAD, PROCEED AND TURN LEFT INTO ZASM STREET, PROCEED AND TURN RIGHT INTO MASAKHANE STREET, PROCEED AND ENTER DENNEBOOM STATION MAIN TAXI RANK. OFFLOAD AND LOAD.

7.1.1.2 DENNEBOOM STATION MAIN TAXI RANK (Origin), SHELL GARAGE\PHOMOLONG\EXT 6 TEMPORARY ALLOCATED TAXI RANK (Destination) - GPTSHMATA1909(1001MY1000GX00052075)FROM DENNEBOOM STATION MAIN TAXI RANK, LOAD, TURN RIGHT INTO TSAMAYA ROAD PROCEED AND TURN RIGHT INTO HINTER LAND DRIVE PROCEED AND PASS HANS STRYDOM ROAD, DROP OFF AND LOAD,PROCEED AND CHANGE INTO MOHWELERENG STREET PROCEED UP TO HANS STRYDOM ROAD DROP OFF AND LOAD.

RETURN1:

FROM MAHWELERENG TURN LEFT INTO HANS STRYDOM ROAD, PROCEED TURN RIGHT INTO HINTER LAND DRIVE, PROCEED TURN LEFT INTO TSAMAYA ROAD PROCEED TURN LEFT INTO DENNEBOOM MAIN TAXI RANK, DROP OFF AND LOAD.

- 7.1.1.2 DENNEBOOM STATION MAIN TAXI RANK (Origin), LION BRIDGE\MOTIMALENYORA\EXT 4 TEMPORARY ALLOCATED TAXI RANK (Destination) - GPTSHMATA1910(1001MY1001MY00052076)FROM DENNEBOOM STATION MAIN TAXI RANK .TURN RIGHT INTO TSAMAYA ROAD PROCEED AND TURN RIGHT INTO PHIRI STREET PROCEED TURN LEFT INTO HINTER LAND DRIVE PROCEED AND TURN LEFT INTO BROADWAY DRIVE ,PROCEED AND JOIN PHATUDI STREET,PROCEED TURN LEFT INTO TSAMAYA ROAD ,PROCEED NAD TURN LEFT INTO THE DENNEBOOM MAIN TAXI RANK.DROP OFF AND LOAD.
- 7.1.1.2 DENNEBOOM STATION MAIN TAXI RANK (Origin), PHASE 5\RDP\LUSAKA\EXT1\EXT 5 TEMPORARY ALLOACTED TAXI RANK (Destination) - GPTSHMATA1911(1001MY1205RN00052079)FROM DENNEBOOM STATION MAIN TAXI RANK .TURN RIGHT INTO TSAMAYA ROAD PROCEED AND TURN RIGHT INTO SHILOBANE STREET DROP OFF AND LOAD,PROCEED TURN LEFT INTO HANS STRYDOM ROAD,PROCEED AND TURN RIGHT INTO HECTOR PIETERSON DRIVE DROP OFF AND LOAD.

RETURN BACK USING THE SAME ROUTES.

- 7.1.1.2 DENNEBOOM STATION MAIN TAXI RANK (Origin), MAHUBE\EXT10\EXT17 TEMPORARY ALLOCATED TAXI RANK (Destination) - GPTSHMATA1912(1001MY1000NP00052081)FROM DENNEBOOM STATION MAIN TAXI RANK .TURN RIGHT INTO TSAMAYA ROAD PROCEED AND TURN RIGHT INTO MALULEKE STREET, JOIN HANS STRYDOM,TURN LEFT IN TSAMAYA ROAD PROCEED AND TURN LEFT INTO DENNEBOOM STATION MAIN TAXI RANK.
- 7.1.1.2 DENNEBOOM STATION MAIN TAXI RANK (Origin), SANDS\MASEKO TEMPORARY ALLOCATED TAXI RANK (Destination) - GPTSHMATA1913(1001MY138EEQ00052086)FROM DENNEBOOM STATION MAIN TAXI RANK .TURN RIGHT INTO TSAMAYA ROAD PROCEED AND TURN LEFT INTO DR REBEIRO DRIVE, TURN RIGHT INTO SHABANGU STREET, AND PROCEED PASS MASEKO SHOPPING CENTRE, PROCEED AND JOIN TSOMO STREET, TURN LEFT INTO SIBANDA STREET, DROP OFF AND LOAD PROCEED TO WATERKLOOF STREET.THEN JOIN TSAMAYA ROAD, DROP OFF AND LOAD, THE PROCEED TO DENNEBOOM STATION MAIN TAXI RANK,

RETURN BACK USING THE SAME ROUTES.

7.1.1.2 DENNEBOOM STATION MAIN TAXI RANK (Origin), SANDS\KUBONE TEMPORARY ALLOCATED TAXI RANK (Destination) - GPTSHMATA1914(1001MY138AP600052094)FROM DENNEBOOM STATION MAIN TAXI RANK .TURN LEFT INTO TSAMAYA ROAD ,TURN RIGHT INTO MAKHUBELA STREET,DROP OFF AND LOAD ,JOIN KUBONE STREET,PROCEED INTO H.M PITJE STREET,TURN LEFT INTO TSOMO STREET DROP OFF AND LOAD,PROCEED TO BALEBOGENG CENTRE,DROP OFF AND LOAD.

RETURN BACK USING THE SAME ROUTES.

7.1.1.2 DENNEBOOM STATION MAIN TAXI RANK (Origin), NEW ROAD\B3 TEMPORARY ALLOCATED TAXI RANK (Destination) - GPTSHMATA1915(1001MY13743Y00052095)FROM DENNEBOOM STATION MAIN TAXI RANK LOAD, TURN LEFT INTO TSAMAYA ROAD, TURN RIGHT INTO MAKHUBELA STREET, DROP OFF AND LOAD, TURN LEFT INTO SHABANGU STREET, DROP OFF AND LOAD, TURN RIGHT INTO SIBANDA STREET, DROP OFF AND LOAD, PROCEED AND TURN RIGHT INTO MASEHLE STREET, DROP OFF AND LOAD, TURN RIGHT INTO KUBONE STREET, DROP OFF AND LOAD,

RETURN

FROM KUBONE STREET, PROCEED INTO MAKHUBELA STREET, DROP OFF AND LOAD, PROCEED AND TURN LEFT INTO TSAMAYA ROAD, DROP OFF AND LOAD, TURN RIGHT INTO DENNEBOOM STATION MAIN TAXI RANK.DROP OFF AND LOAD.

7.1.1.3 DENNEBOOM/MAMELODI EAST TAXI RANK (Origin), WATERKLOOF VIA HYPERAMA (INFORMALTAXI RANK) (Destination) - GPTSHMATA1917(1001MY1205O400052097)FROM DENNEBOOM/MAMELODI EAST TAXI RANK LOAD, PROCEED INTO MASAKHANE ROAD, DROP OFF AND LOAD PROCEED AND JOIN WATLOO ROAD, DROP OFF AND LOAD, PROCEED AND JOIN WATER MEYER STREET, DROP OFF AND LOAD, TURN LEFT INTO GLENWOOD ROAD, DROP OFF AND LOAD PROCEED AND TURN RIGHT INTO INGERSOL ROAD DROP OFF AND LOAD, PROCEED AND JOIN LOIS AVENUE DROP OFF AND LOAD, PROCEED STRAIGHT AND TURN RIGHT INTO HYPERAMA SHOPPING CENTRE DROP OFF AND LOAD.

RETURN BACK THE SAME ROUTE TO DENNEBOOM/ MAMELODI EAST TAXI RANK DROP OFF AND LOAD.

7.1.1.3 DENNEBOOM/MAMELODI EAST TAXI RANK (Origin), WATERKLOOF VIA LYNWOOD ROAD (BROOKLYN SHOPPING CENTRE) (Destination) - GPTSHMATA1918(1001MY1205O400052098)FROM DENNEBOOM/MAMELODI EAST TAXI RANK LOAD, PROCEED INTO MASAKHANE ROAD, PROCEED AND JOIN WATLOO ROAD, PROCEED AND JOIN WATER MEYER ROAD DROP OFF AND LOAD, PROCEED AND JOIN LYNBURG STREET DROP OFF AND LOAD, PROCEED AND TURN LEFT INTO GLENWOOD ROAD DROP OFF AND LOAD, TURN RIGHT INTO LYNWOOD ROAD DROP OFF AND LOAD, PROCEED STRAIGHT AND TURN LEFT INTO DUNCAN ROAD DROP OFF AND LOAD, TURN LEFT INTO CROWN STREET DROP OFF AND LOAD, PROCEED AND TURN RIGHT INTO BROOKLYN SHOPPING CENTRE DROP OFF AND LOAD.

RETURN BACK THE SAME ROUTE, DROP OFF AND LOAD.

7.1.1.3 DENNEBOOM/MAMELODI EAST TAXI RANK (Origin), ERASMUS KLOOF TAXI RANK (Destination) -GPTSHMATA1919(1001MY10011Q00052099)FROM DENNEBOOM/MAMELODI EAST TAXI RANK LOAD, PROCEED INTO MASAKHANE ROAD, TURN LEFT INTO SIMON VER MOOTEN ROAD DROP OFF AND LOAD, PROCEED STRAIGHT AND TURN LEFT INTO LYNWOOD ROAD DROP OFF AND LOAD, TURN RIGHT INTO HANS STRYDOM ROAD DROP OFF AND LOAD, PROCEED AND TURN LEFT INTO DELFY STREET DROP OFF AND LOAD, PROCEED AND TURN RIGHT INTO RUBEN STEIN ROAD DROP OFF AND LOAD, PROCEED STRAIGHT INTO O

ERASMUS KLOOF TAXI RANK DROP OFF AND LOAD.

RETURN BACK THE SAME ROUTE, AND DROPPING OFF AND LOAD.

7.1.1.3 DENNEBOOM/MAMELODI EAST TAXI RANK (Origin), SILVERLAKE TEMORARY ALLOCATED TAXI RANK (Destination) - GPTSHMATA1920(1001MY1000MM00052112)FROM DENNEBOOM/MAMELODI EAST TAXI RANK LOAD, PROCEED AND JOIN MASAKHANE ROAD, PROCEED AND JOIN SIMON VER MOOTEN ROAD DROP OFF AND LOAD, PROCEED AND TURN LEFT INTO LYNWOOD ROAD DROP OFF AND LOAD, PROCEED AND PASS HANSDRIJDOM ROAD, PROCEED STRAIGHT INTO SILVERLAKE TEMPORARY ALLOCATED TAXI RANK DROP OFF AND LOAD.

RETURN

FROM SILVERLAKE TEMPORARY ALLOCATED TAXI RANK LOAD, PROCEED AND JOIN LYNWOOD ROAD, PROCEED STRAIGHT AND TURN RIGHT INTO SIMON VER MOOTEN ROAD DROP OFF AND LOAD, PROCEED AND JOIN ZASAM STREET DROP OFF AND LOAD, PROCEED AND TURN RIGHT INTO MASAKHANE ROAD, PROCEED INTO DENNEBOOM/MAMELODI EAST TAXI RANK.

7.1.1.3 DENNEBOOM/MAMELODI EAST TAXI RANK (Origin), SILVERLAKE TEMORARY ALLOCATED TAXI RANK (Destination) - GPTSHMATA1920A1(1001MY1000MM00052113)FROM DENNEBOOM/MAMELODI EAST TAXI RANK LOAD, PROCEED INTO MASAKHANE ROAD, PROCEED AND JOIN SIMON VER MOOTEN ROAD DROP OFF AND LOAD, PROCEED AND TURN LEFT INTO OLD PRETORIA ROAD DROP OFF AND LOAD, PROCEED AND TURN RIGHT INTO LIBERTAS ROAD DROP OFF AND LOAD, PROCEED AND TURN LEFT INTO STELLENBERG ROAD DROP OFF AND LOAD, PROCEED AND PASS HANSDRIJDOM ROAD, PROCEED INTO TRADE CENTRE DROP OFF AND LOAD.

RETURN BACK THE SAME ROUTE, DROP OFF AND LOAD.

7.1.1.3 DENNEBOOM/MAMELODI EAST TAXI RANK (Origin), CONSTANTIA PARK TEMPORARY ALLOCATED TAXI RANK (Destination) - GPTSHMATA1921(1001MY1205OE00052114)FROM DENNEBOOM/MAMELODI EAST TAXI RANK LOAD, PROCEED AND JOIN MASAKHANE ROAD, PROCEED AND JOIN SIMON VER MOOTEN ROAD DROP OFF AND LOAD, PROCEED AND TURN RIGHT INTO LYNWOOD ROAD DROP OFF AND LOAD, PROCEED AND TURN LEFT INTO GENERAL LOUIS BOTHA AVENUE DROP OFF AND LOAD, PROCEED STRAIGHT AND TURN LEFT INTO ATTER BURY ROAD DROP OFF AND LOAD, PROCEED TURN RIGHT INTO WINDSOR DRIVE DROP OFF AND LOAD, PROCEED AND TURN RIGHT INTO JAQUELINE STREET DROP OFF AND LOAD, PROCEED TURN LEFT INTO SERENE STREET DROP OFF AND LOAD, PROCEED AND TURN LEFT INTO SERENE STREET DROP OFF AND LOAD, PROCEED AND TURN LEFT INTO SERENE STREET DROP OFF AND LOAD, PROCEED AND TURN LEFT INTO DUVERNOY STREET DROP OFF AND LOAD, PROCEED STRAIGHT INTO CONSTANTIA PARK TEMPORARY ALLOCATED TAXI RANK DROP OFF AND LOAD.

RETURN BACK THE SAME ROUTE, DROP OFF AND LOAD.

7.1.1.3 DENNEBOOM/MAMELODI EAST TAXI RANK (Origin), ELARDUSPARK VIA MORELETA PARK TEMPORARY ALLOCATED TAXI RANK (Destination) - GPTSHMATA1922(1001MY1205MT00052115)FROM DENNEBOOM/MAMELODI EAST TAXI RANK LOAD, PROCEED AND JOIN MASAKHANE ROAD, PROCEED AND JOIN WATLOO ROAD, PROCEED AND JOIN WATER MEYER STREET DROP OFF AND LOAD, PROCEED AND TURN RIGHT INTO CUSSONIA STREET DROP OFF AND LOAD, PROCEED AND TURN LEFT INTO MEIRING NAUDE STREET DROP OFF AND LOAD, PROCEED AND CROSS LYNWOOD ROAD, PROCEED STRAIGHT INTO N1 SOUTH, PROCEED STRIAGHT AND TURN LEFT INTO DELMAS OFF RAMP, TURN RIGHT INTO ELARDUS PARK SHOPPING CENTRE DROP OFF AND LOAD.

RETURN BACK THE SAME ROUTE, DROP OFF AND LOAD.

7.1.1.3 DENNEBOOM/MAMELODI EAST TAXI RANK (Origin), WOODLOANDS/MORELETA EAST TEMPORARY ALLOCATED TAXI RANK (Destination) - GPTSHMATA1923(1001MY1205MW00052116)FROM DENNEBOOM/MAMELODI EAST TAXI RANK LOAD, PROCEED AND JOIN MASAKHANE ROAD, TURN LEFT INTO SIMON VER MOOTEN ROAD DROP OFF AND LOAD, PROCEED AND TURN LEFT INTO OLD PRETORIA ROAD DROP OFF AND LOAD, PROCEED TURN RIGHT INTO LIBERTAS ROAD DROP OFF AND LOAD, PROCEED TURN LEFT INTO STELLENBERG AVENUE DROP OFF AND LOAD, PROCEED AND TURN RIGHT INTO HANS STRYDOM ROAD DROP OFF AND LOAD, PROCEED AND TURN LEFT INTO OLYMPUS DRIVE DROP OFF AND LOAD, PROCEED AND JOIN DEVILLE BOIS MARVIL DRIVE DROP OFF AND LOAD, PROCEED AND PASS WOOD LANDS BOULEVARD AND GOLF COURT DROP OFF AND LOAD, PROCEED STRAIGHT UPTO OLIVEWOOD CENTRE DROP OFF AND LOAD, PROCEED STRAIGHT UPTO ELARDUS PARK SHOPPING CENTRE DROP OFF AND LOAD.

RETURN BACK THE SAME ROUTE, DROP OFF AND LOAD.

7.1.1.3 DENNEBOOM/MAMELODI EAST TAXI RANK (Origin), ONBEKEND/WELBEKEND TEMPORARY ALLOCATED TAXI RANK (Destination) - GPTSHMATA1924(1001MY1205UD00052118)FROM DENNEBOOM/MAMELODI EAST TAXI RANK LOAD, PROCEED AND JOIN MASAKHANE ROAD, PROCEED AND JOIN SIMON VER MOOTEN ROAD DROP OFF AND LOAD, PROCEED AND TURN LEFT INTO LYWOOD ROAD DROP OFF AND LOAD, PROCEED AND TURN RIGHT INTO HANS STRYDOM ROAD DROP OFF AND LOAD, PROCEED AND TURN LEFT INTO GARSFONTEIN ROAD DROP OFF AND LOAD, PROCEED AND PASS PRETORIA EAST HOSPITAL DROP OFF AND LOAD, PASS WOODLANDS BOULEVARD, MOOIKLOOF, RIETFONTIEN, GROOTFONTEIN, TIERPOORT, PROCEED AND TURN LEFT INTO R25 TO BRONKHORSPRUIT, PROCEED AND TURN LEFT INTO M6(LYNWOOD ROAD) DROP OFF AND LOAD.

RETURN BACK THE SAME ROUTE, DROP OFF AND LOAD.

7.1.1.3 DENNEBOOM/MAMELODI EAST TAXI RANK (Origin), BROOKLYN TAXI RANK (Destination) -GPTSHMATA1925(1001MY1000L300052119)FROM DENNEBOOM/MAMELODI EAST TAXI RANK LOAD, PROCEED AND JOIN MASAKHANE ROAD, PROCEED AND JOIN SIMON VER MOOTEN ROAD DROP OFF AND LOAD, PROCEED AND TURN RIGHT INTO N4, TO PRETORIA, PROCEED AND TURN LEFT INTO GORDON ROAD DROP OFF AND LOAD, PROCEED AND JOIN DUNCAN ROAD DROP OFF AND LOAD, PROCEED UPTO BROOKLYN SHOPPING CENTRE TAXI RANK DROP OFF AND LOAD.

RETURN ROUTE:

FROM BROOKLYN SHOPPING CENTRE TAXI RANK LOAD, PROCEED INTO DUNCAN STREET, PROCEED AND TURN RIGHT INTO LYNWOOD ROAD DROP OFF AND LOAD, PROCEED AND TURN LEFT INTO LYNBURN ROAD DROP OFF AND LOAD, PROCEED TURN RIGHT INTO WATER MEYER STREET DROP OFF AND LOAD, PROCEED AND JOIN WATLOO ROAD, TURN LEFT INTO ZASM ROAD, PROCEED STRAIGHT INTO DENNEBOOM/MAMELODI EAST TAXI RANK.

7.1.1.4 DENNEBOOM/MAMELODI EAST TAXI RANK (Origin), CENTURION TAXI RANK (Destination) -GPTSHMATA1926(1001MY1001KT00052120)FROM DENNEBOOM/MAMELODI EAST MAIN TAXI RANK, LOAD, PROCEED INTO MASAKHANE ROAD, PROCEED INTO WATLOO ROAD, PROCEED INTO WATERMEYER ROAD, PROCEED AND TURN RIGHT INTO N4 WEST, PROCEED ANDD TURN LEFT INTO N1 SOUTH, PROCEED AND OFFRAMP LEFT INTO JOHN VOSTER DRIVE, PROCEED AND TURN RIGHT INTO LENCHEN AVENUE, TURN LEFT INTO SOUTH STREET, TURN LEFT INTO CENTURION MAIN TAXI RANK, OFFLOAD AND LOAD.

RETURN TRIP.

FROM CENTURION MAIN TAXI RANK, LOAD, TURN RIGHT INTO SOUTH STREET, PROCEED AND TURN RIGHT INTO HEUEEL STREET, PROCEED AND TURN LEFT INTO JOHN VOSTER DRIVE, PROCEED AND TURN LEFT INTO N1 NORTH, PROCEED AND TURN LEFT INTO N4 EAST, PROCEED AND TURN LEFT INTO WATERMEYER ROAD, PROCEED AINTO WATLOO ROAD, TURN LEFT INTO ZASM STREET, PROCEED AND TURN RIGHT INTO MASAKHANE ROAD, PROCEED AND ENTER DENNEBOOM STATION MAIN TAXI RANK, OFFLOAD AND LOAD,

7.1.1.4 DENNEBOOM/MAMELODI EAST TAXI RANK (Origin), MIDRAND/ALEXANDRA/SANDTON CITY (Destination) -GPTSHMATA1927(1001MY1001KO10052121)FROM DENNEBOOM/MAMELODI EAST MAIN TAXI RANK, LOAD, PROCEED INTO MASAKHANE ROAD, PROCEED INTO WATLOO ROAD, PROCEED STRAIGHT INTO WATERMEYER ROAD, PROCEED AND TURN RIGHT INTO N4 WEST, PROCEED AND TURN LEFT N1 SOUTH, PROCEED AND PASS CENTURION, PROCEED TURN LEFT INTO OLD JOHANNESBURG ROAD, PROCEED AND TURN RIGHT INTO BRAKFONTEIN ROAD, PROCEED AND TURN LEFT INTO OLD JOHANNESBURG ROAD, PROCEED AND TURN RIGHT INTO R562 WEST, TURN LEFT INTO NOORDWYK LEYER ROAD, PLROCEED AND TURN LEFT INTO VODACOM BOULEVARD, OFFLOAD ONLY, TURN BACK INTO BOULEVARD ROAD, PROCEED AND TURN LEFT INTO NOORDWYK LEYER ROAD, PROCEED AND TURN LEFT INTO NEW ROAD AVENUE. PROCEED AND TURN RIGHT INTO OLD PRETORIA MAIN ROAD, PROCEED AND TURN LEFT INTO SUID STREET, PROCEED INTO MIDRAND TAXI RANK, OFFLOAD ONLY, TURN RIGHT INTO SUID STREET, TURN LEFT INTO OLD PRETORIA MAIN ROAD, PROCEED AND TURN RIGHT INTO ALLENDALE ROAD, TURN LEFT MI SOUTH. PROCEED AND OFFRAMP LEFT INTO WOODMEAD ROAD, PROCEED AND TURN LEFT INTO WOODMEAD DRIVE, PROCEED AND TURN RIGHT INTO PRETORIA MAIN ROAD, PROCEED AND TURN LEFT INTO WATT AVENUE, PROCEED AND TURN LEFT INTO THIRD AVENUE, PROCEED INTO ALEXANDER MAIN TAXI RANK, OFFLOAD ONLY, PROCEED AND TURN RIGHT INTO THIRD AVENUE, PROCEED AND TURN LEFT INTO OLD PRETORIA MAIN ROAD, PROCEED AND TURN RIGHT INTO M85 (ARTRIGHT DRIVE), PROCEED AND TURN LEFT INTO KATHERINE AVENUE, TURN RIGHT SANDTON CITY MAIN TAXI RANK, OFFLOAD AND LOAD.

RETURN BACK USING SAME ROUTE.

7.1.1.4 DENNEBOOM/MAMELODI EAST TAXI RANK (Origin), HAMMANSKRAAL/KOPANONG MAIN TAXI RANK (Destination) - GPTSHMATA1928(1001MY1001N100052122)FROM DENNEBOOM STATION MAIN TAXI RANK, LOAD, TURN LEFT INTO TSAMAYA ROAD, PROCEED STRAIGHT INTO STORMVOEL STREET, PROCEED AND TURN RIGHT INTO N1 NORTH, PROCEED TURN LEFT AT WALLMANSTHAL OFF RAMP, TURN RIGHT INTO R101 NORTH, PROCEED

AND CROSS DOUGLAS ROAD, PROCEED AND TURN LEFT INTO HAMMANSKRAAL/KOPANONG MAIN TAXI RANK.

FROM HAMMANSKRAAL KOPANONG MAIN TAXI RANK, LOAD, TURN RIGHT INTO HERMAN STREET, TURN RIGHT INTO R101, TURN LEFT TOWARDS WALLMANSTHAL ROAD, PROCEED AND TURN RIGHT INTO N1 SOUTH, PROCEED AND TURN LEFT INTO STORMVOEL/MAMELODI OFF RAMP, PROCEED AND TURN LEFT STORMVOEL ROAD, PROCEED AND TURN RIGHT INTO MASAKHANE ROAD, TURN RIGHT INTO ZASM STREET, PROCEE INTO DENNEBOOM MAIN TAXI RANK. OFFLOAD AND LOAD

7.1.1.4 DENNEBOOM STATION MAIN TAXI RANK (Origin), EKANGALA TEMPORARY ALLOCATED TAXI RANK (Destination) - GPTSHMATA1929(1001MY1201D410052123)FROM DENNEBOOM STATION LOAD, TURN RIGHT INTO TSAMAYA ROAD, PROCEED AND TURN LEFT INTO BAVIAAN ROAD,PROCEED AND RIGHT INTO CULLINAN ROAD, PROCEED AND PASS CULLINAN SHOPPING CENTRE, PROCEED AND TURN LEFT INTO BRONKORSPRUIT ROAD, PROCEED AND TURN RIGHT INTO EKANGALA TAXI RANK, OFFLOAD AND LOAD.

RETURN SAME ROUTE

7.1.1.4 DENNEBOOM/MAMELODI EAST TAXI RANK (Origin), WONDERBOOM STATION/WONDERPARK/ROSSLYN (Destination) - GPTSHMATA1931(1001MY1000N800052124)FROM DENNEBOOM/MAMELODI EAST TAXI RANK LOAD, INTO TSAMAYA ROAD PROCEED AND JOIN STORMVOEL PROCEED TURN RIGHT INTO N1 TO PIETERSBURG PROCEED TURN LEFT INTO ZAMBESI DRIVE PROCEED PASS KOLONADE, SINOVILLE PROCEED AND TURN RIGHT INTO LAVENDER ROAD, TURN LEFT INTO ONDERSTEPOORT ROAD TURN LEFT INTO M1 TO PRETORIA PROCEED UPTO WONDERBOOM STATION DROP OFF AND LOAD, TURN RIGHT INTO RACHEL DE BEER STREET PROCEED PASS THERESA PARK DROP OFF, PROCEED ON RACHEL DE BEER, PROCEED AND JOIN BRITS ROAD, CROSS OVER (R80) MABOPANE HIGHWAY TURN RIGHT INTO HEINRICH AVENUE TURN RIGHT INTO WONDERPARK SHOPPING CENTRE DROP OFF AND LOAD, FROM WONDERPARK SHOPPING CENTRE TURN LEFT INTO HEINRICH AVENUE TURN LEFT INTO BRITS ROAD PROCEED AND TURN LEFT INTO R80 MABOPANE HIGHWAY PROCEED UNTIL AT ROSSLYN OFF RAMP TURN LEFT INTO BRITS ROAD PROCEED AND JOIN ROSSLYN ROAD INTO ROSSLYN SHOPPING CENTRE DROP OFF AND LOAD,

RETURN BACK SAME ROUTE TO WONDERBOOM STATION, TURN RIGHT INTO ONDERSTEPOORT ROAD PROCEED AND TURN RIGHT INTO LAVENDER ROAD PROCEED AND TURN LEFT INTO ZAMBESI ROAD PROCEED, PASS SINOVILLE, PASS KOLONADE PROCEED AND TURN RIGHT INTO N1 SOUTH PROCEED AND TURN LEFT INTO STORNVOEL / MAMELODI OFF RAMP PROCEED AND TURN LEFT STORMVOEL ROAD TURN RIGHT INTO MASAKHANE ROAD TURN RIGHT INTO ZASM STREET, TURN RIGHT INTO DENNEBOOM STATION DROP OFF.

7.1.1.4 DENNEBOOM/MAMELODI EAST TAXI RANK (Origin), WONDERBOOM STATION/WONDERPARK/ROSSLYN (Destination) - GPTSHMATA1931A1(1001MY1000N900052125)FROM DENNEBOOM/MAMELODI EAST TAXI RANK LOAD, INTO TSAMAYA ROAD PROCEED AND JOIN STORMVOEL PROCEED TURN RIGHT INTO N1 TO PIETERSBURG PROCEED TURN LEFT INTO ZAMBESI DRIVE PROCEED PASS KOLONADE, SINOVILLE PROCEED AND TURN RIGHT INTO LAVENDER ROAD, TURN LEFT INTO ONDERSTEPOORT, PROCEED AND PASS AKASIA, PROCEED AND JOIN BRITS ROAD PROCEED AND JOIN ROSSELYN ROAD, PROCEED STRAIGHT INTO ROSSLYN TAXI RANK DROP OFF AND LOAD.

RETURN BACK THE SAME ROUTE. DROP OFF AND LOAD.

7.1.1.4 DENNEBOOM/MAMELODI EAST TAXI RANK (Origin), TEMBISA OAKMOOR TAXI RANK (Destination) -GPTSHMATA1932(1001MY1001MK10052126)FROM DENNEBOOM/MAMELODI EAST TAXI RANK LOAD, PROCEED AND JOIN MASAKHANE ROAD, PROCEED AND JOIN WATLOO ROAD, PROCEED AND JOIN WATER MEYER ROAD, TURN RIGHT INTO N4 WEST, PROCEED AND TURN LEFT INTO N1 SOUTH, PROCEED TURN LEFT INTO JAN SMUTS OFF RAMP (R21) PROCEED AND TURN LEFT INTO OLIFANTSFONTEIN OFF RAMP, TURN RIGHT OLD KEMPTON PARK ROAD DROP OFF, PROCEED STRAIGHT AND TURN LEFT INTO OLD KEMPTON PARK DROP OFF ROAD, TURN RIGHT INTO TEMBISA SOUTH ROAD DROP OFF, PROCEED AND TURN LEFT INTO BRIAN MAZIBUKO STREET DROP OFF, PROCEED STRAIGHT INTO TEMBISA OAKMOOR TAXI RANK DROP OFF AND LOAD.

RETURN BACK THE SAME ROUTE.

7.1.1.4 DENNEBOOM/MAMELODI EAST TAXI RANK (Origin), TEMBISA OAKMOOR TAXI RANK (Destination) -GPTSHMATA1932A1(1001MY1001MK10052127)FROM DENNEBOOM/MAMELODI EAST TAXI RANK LOAD, PROCEED AND JOIN MASAKHANE ROAD, PROCEED AND JOIN WATLOO ROAD, PROCEED AND JOIN WATER MEYER ROAD, TURN RIGHT INTO N4 WEST, PROCEED AND TURN LEFT INTO N1 SOUTH, PROCEED TURN LEFT INTO BOTHA AVENUE, DROP OFF AT IRENE STATION, PROCEED AND JOIN IRENE ROAD, PROCEED STRAIGHT

UNTIL AT OLIFANTS FONTEIN ROAD DROP OFF, PROCEED AND PASS TEMBISA HOSPITAL DROP OFF, PROCEED AND JOIN BRIAN MAZIBUKO STREET, PROCEED STRAIGHT INTO TEMBISA OAKMOOR TAXI RANK DROP OFF AND LOAD.

RETURN BACK THE SAME ROUTE.

7.1.1.4 DENNEBOOM STATION MAIN TAXI RANK (Origin), NELLMAPIUS\EXT1,2,3,4 (Destination) -GPTSHMATA1916(1001MY1001PO00052312)FROM DENNEBOOM STATION MAIN TAXI RANK .TURN LEFT INTO MASAKHANE ROAD,JOIN SIMON VERMOOTEN ROAD,DROP OFF AND LOAD,TURN LEFT INTO PRETORIA ROAD,TURN LEFT INTO LOV DRIVE AVENUE INTO NELLMAPIUS. DROP OFF AND LOAD.

RETURN BACK THE SAME ROUTES.

7.1.1.4 DENNEBOOM/MAMELODI EAST TAXI RANK (Origin), Cullinan (Oak Ave & R513) (Destination) -GPTSH(MATA)1930(1001QA1000Q210120460)FROM DENNEBOOM/ MAMELODI EAST TAXI RANK LOAD, TURN RIGHT INTO TSAMAYA ROAD, PROCEED AND TURN LEFT INTO BAVIAAN ROAD, PROCEED AND RIGHT INTO CULLINAN ROAD, PROCEED STRAIGHT INTO CULLINAN SHOPPING CENTRE DROP OFF AND LOAD, AND RETURN BACK SAME ROUTE TO DENNEBOOM /MAMELODI EAST TAXI RANK.

1) AOGPGP0127155 2) PM NKWE 7308165717083 2	3) 533 HARRY GWALA AVE, BLOCK A MANDELA VILLAGE, HAMMANSKRAAL, 0001 KENTUCKY UNITED TAXI ASSOCIATION
4) not available New OL6)	5) 1 x 15 (Seating) Gazette Number: GPGTSHW913 (16 Jul 2019)

- 7.1.) Proposed List of Routes
- 7.1.1.) Minibus taxi-type service
- 7.1.1.1. DIEPSLOOT MAIN TAXI RANK (Origin), HAMMANSKRAAL/KOPANONG MAIN TAXI RANK (Destination) -GPCOJ(KUTA)7602(1001RE1001Q010120782)FROM DIEPSLOOT TAXI RANK LOAD, TURN RIGHT INTO R511 PROCEED AND JOIN WILLIAM NICOL DRIVE, TURN RIGHT INTO JAN SMUTS AVENUE, TURN RIGHT INTO RANDBURG MALL TAXI RANK LOAD, TURN LEFT INTO JAN SMUTS AVENUE, TURN LEFT INTO WILLIAHM NICOL DRIVE PROCEED AND JOIN R511, TURN RIGHT INTO R28 KRUGERSDORP HIGHWAY PROCEED STRAIGHT AND JOIN N1 NORTH PROCEED AND TURN LEFT INTO DOUGLAS RENDS STREET ALONG THE ROUTE DROP OFF, PROCEED STRAIGHT INTO HAMMANSKRAAL KOPANG TAXI RANK DROP OFF AND LOAD, RETURN BACK THE SAME ROUTE TO DIEPSLOOT TAXI RANK.
- 7.1.1.2. JOHANNESBURG PARK CITY MAIN TAXI RANK (Origin), HAMMANSKRAAL/KOPANONG MAIN TAXI RANK (Destination) GPCOJ(KUTA)7601(1001S01001Q010120783)FROM JOHANNESBURG PARK CITY TAXI RANK LOAD, TURN RIGHT INTO WANDERERS, TURN RIGHT INTO DE VILLIERS STREET, TURN RIGHT INTO RISSIK STREET, PROCEED AND TURN RIGHT INTO SMITH STREET, TURN LEFT INTO KLEIN STREET, PROCEED AND JOIN CLAREDON STREET, TURN LEFT INTO JOE SLOVO DRIVE, PROCEED AND JOIN BEN SCHOEMAN M1 PROCEED TURN RIGHT INTO CORLETT DRIVE, TURN LEFT INTO LOUIS BOTH AVENUE, TURN RIGHT INTO WATT STREET, PROCEED STRAIGHT INTO ALEXANDRA PAN AFRICA TAXI RANK LOAD, TURN LEFT INTO 1ST AVENUE, TURN RIGHT INTO OLD PRETORIA ROAD PROCEED STRAIGHT AND TURN LEFT INTO MALBORO DRIVE, TURN RIGHT INTO BEN SCHOEMAN M1 NORTH, PROCEED AND TURN RIGHT INTO ALLANDALE ROAD PROCEED AND TURN LEFT INTO MAIN PRETORIA ROAD, TURN RIGHT INTO MARKET STREET AND TURN LEFT INTO BOULDESS TAXI RANK LOAD, RETURN BACK TO MARKET STREET, TURN RIGHT INTO OLD PRETORIA ROAD, TURN RIGHT INTO MARKET STREET AND TURN LEFT INTO BOULDESS TAXI RANK LOAD, RETURN BACK TO MARKET STREET, TURN RIGHT INTO OLD PRETORIA ROAD, TURN RIGHT M1 NORTH, PROCEED AND JOIN N1 PROCEED STRAIGHT AND TURN LEFT INTO MARKET STREIT AND TURN LEFT INTO MARKET STREIT AND TURN LEFT INTO MARKET STRAIGHT INTO NEW ROAD PROCEED AND TURN RIGHT M1 NORTH, PROCEED AND JOIN N1 PROCEED STRAIGHT AND TURN LEFT INTO MARKET STREET ALONG THE ROUTE DROP OFF, PROCEED STRAIGHT INTO HAMMANSKRAAL KOPANONG TAXI RANK DROP OFF AND LOAD, RETURN BACK THE SAME ROUTE TO JOHANNESBURG PARK CITY TAXI RANK.
- 7.1.1.3. JOHANNESBURG PARK CITY MAIN TAXI RANK (Origin), HAMMANSKRAAL/KOPANONG MAIN TAXI RANK (Destination) - GPCOJ(KUTA)7601.A1(1001S01001Q010120784)FROM JOHNNESBURG PARK CITY TAXI RAN LOAD, TURN RIGHT INTO WANDERERS, TURN RIGHT INTO DE VILLIERS STREET, TURN RIGHT INTO RISSIK STREET, PROCEED AND TURN RIGHT INTO SMITH STREET, PROCEED AND JOIN SARATOGA AVENUE, PROCEED AND JOIN CHARLETON TERRACE AVENUE, PROCEED AND JOIN BETRAM ROAD, PROCEED AND TURN LEFT INTO BEZUIDENHOUT STREET, TURN LEFT INTO KICHENER ROAD, PROCEED AND JOIN BROADWAY AVENUE, PROCEED AND JOIN R22, PROCEED AND JOIN R24, PROCEED AND JOIN R21 PROCEED STRAIGHT AND TURN LEFT INTO OLIFANTSFONTEIN ROAD, TURN LEFT INTO PRETORIA TURN RIGHT INTO OAKMOOR EAST TAXI RANK LOAD, RETURN BACK TO R21 PROCEED STRAIGHT AND TURN RIGHT INTO N1 PROCEED STRAIGHT AND TURN LEFT INTO DOUGLAS RENDS STREET ALONG THE ROUTE DROP OFF, PROCEED STRAIGHT INTO

HAMMANSKRAAL KOPANONG TAXI RANK DROP OFF AND LOAD, RETURN BACK THE SAME ROUTE TO JOHANNESBURG PARK CITY TAXI RANK.

1) AOGP 7	GP0127167	2) STIFI SIAS QASANE 7611075239084	 STAND NO 437 EXT 11, MAMELODI, TSHWANE, 0122 Mamelodi Local Long Distance Taxi Association
4) not ava 6)	ailable	New OL	5) 1 x 15 (Seating) Gazette Number: GPGTSHW913 (16 Jul 2019)
,			Gazette Humber. Gronowsh5 (10 Sur 2019)
, ,	posed List o 1inibus taxi-t		
,			
	GPTSH(MAI LEFT AT HA PROCEED A KWAMHLAN PROCEED F RIEBECK S TAFELKOP,	LLDTA)2011(1001MY520B5S10170127)FR NS STRYDJOM ROAD, AND JOIN R573 ROAD, TURN RIGHT AT M IGA, TURN RIGHT AT MOTETI ROAD PAS RIGHT AT R33 ROAD AND PROCEED PAS TREET, TURN LEFT AT MOTETEMA ROA TURN RIGHT AT R759 ROAD PROCEED	ONSTERIOOS (Greater Groblersdal Rural) (Destination) - OM DENNEBOOM TAXI RANK VIA TSAMAYA ROAD, TURN MOLOTO ROAD, PROCEED STRAIGHT PAST ST PHILADELPHIA HOSPITAL. TURN LEFT AT R25 ROAD, ST GROBLERSOAL THROUGH JAN VAN D, PROCEED PAST MOTETEMA, PROCEED PAST AND GET INTO MONSERLUS TAXI RANK, OM TAXI RANK USING THE SAME ROUTE.
	GPTSH(MAI FROM MAM INTO BAVIA SHOPPING WONDERBO LEFT INTO	ANSPOORT WEG, PROCEED INTÓ ZAMI COMPLEX OFFLOADING, PROCEED PAS DOM STATION, OFFLOAD AND TURN LEI BRITS ROAD, PROCEED AND TURN RIGI FFLOAD AND LOAD, RETURN BACK TO I	MÈLODI TO WONDERPARK NRIGHT INTO HANS STRYDJOM, TURN LEFT BESI DRIVE, PROCEED PASS KOLONADE SS SINOVILLE. OFFLOAD AND PROCEED PASS FT INTO GERITZ MARITZ STREET, PROCEED AND TURN
	GPTSH(MAI Strydom (So load and offl (Onbekend), Station load Ethwathwa p Rank load ai On return:Fr straight to Ki Pamona M3: proceed into right into Dei Rank, turn b Alternative F	LLDTA) 2113(1001KB1000P610195630)Fro lomon Mahlangu) M10 road load and offloa oad proceed to Trade Centre Six Fountains proceed pass Silverlakes offload and turn i and offload, turn left into R50 Delmas road proceed into Esselen street load and offload nd offload using the same route back to Ma om Square Mall Taxi Rank turn right into Es ngsway road and turn right into Pretoria R5 2, proceed straight into R24 and turn right, p Watermeyer off ramp North, proceed straig nneboom Taxi Rank load and offload, proce ack using the same route to Daveyton Squa Route	eselen street straight to the Circle Jan Heald street proceed 1, proceed straight into M44 Bronkhorspruit road and turn left into proceed into R21 to N1 North, proceed into N4 East ramp, wht into Watloo road over Masakhane Bridge into Tsamaya turn eed into Tsamaya turn right and proceed to Mahube Maxcity Taxi are Taxi Rank.
 	Kingsway ro Pamona roa right into Sto load and offl Denlyn Sate	ad and turn right straight to Springs road R d, proceed into R23 and proceed into R21 t rrmvoel road, proceed into baviaanspoort ar oad, proceed into Stormvoel road proceed I	et straight to the Circle Jan Heald street proceed straight to 51 turn right into M44 Bronkhorspruit road, turn left into M32 o N1 North, proceed into Stormvoel offramp, proceed and turn nd turn left and proceed turn right into Eastlynn Satelite Taxi rank oad and offload pass Eersterust load and offload, proceed into o Tsamaya road turn right into Denneboom Taxi Rank load and o Mahube Maxcity Taxi Rank.
	GPTSH(MAI proceed turn get back to H proceed pas Dealer proce past Maswai Napasadi St on the right t Avenue and Nellmapuis o into the N4 F	LLDTA)2114(1000PR1001U900195631)Fro left into Hector Peterson Avenue proceed to Hector Peterson Road proceed into Hector F t Tepanyeko Avenue on the right proceed p bed past Meetsee – A – Bophelo Primary So nganye street proceed past Benjamin Seem reet on the right proceed past the clinic on t urn left into Hans Strydjom proceed past SF Vista University Campus on the right proce on the right proceed past Alwyn street on the Pretoria highway past Gateway industrial pa	JRION CBD MAIN TAXI RANK (Destination) - m Mahube Maxcity Taxi Rank turn left to Hans Strydjom Road to Lusaka at Trafic Circle on Konyane Street offload and load and Peterson Avenue proceed past Kgarara Avenue on the left ick – up at corner at Tshukudu street next to Victory General chool on the right proceed past Benjamin Seema street proceed ha street on the right proceed Shubane Street on the left past he left past Ndwandwa Street on the right past Rev. Smith Street hilovane Street proceed past Mohwelere street / Hintercand ed past Hartherland Landfill Road on the left proceed past e right proceed past Pretoria road (104) proceed and turn right rk on the right proceed to Simon Vermooten drive off- ramp on Vatermeyer street off –ramp on the left proceed past CSIR on the

left and turn left into the (N1) Johannesburg proceed past the King highway bridge proceed past Meiring Nause (M6) off – ramp on the laft proceed past Lynnwood road off- ramp on the left past Garsfontein road bridge (M10) proceed past Rigel Avenue off-ramp on the left proceed past OR Tambo International Airport (21) proceed at (M18) Botha Avenue. From (N1) Johannesburg South proceed on (M18) Botha Avenue and turn right into Alexandra roads proceed past Jean Avenue proceed past Agri company offices on the right offload and load proceed and turn left into john Vooster Drive (M17) proceed past Golf Estate on the left offload and load proceed past Golf Estate on the left offload and load proceed past Golf Estate on the right and proceed past Nellmapius Raod and turn right into South downs Mall drop off and load proceed and back with John Vooster Drive (M17) to the CBD Taxi Rank, Centurion Drop Off. RETURN JOURNEY

Pick- up from the CBD Taxi Rank in Centurion turn right into Lechen Avenue and turn right into South Street past Continental Tyres and Tiger Wheel and tyre and turn right into Heuwel Street proceed and turn left into John Vooster Drive 0(M17) proceed past the Centurion gate Mall and turn left into (N1) Polokwane Highway and proceed in the same route in reverse and drop – off Lusaka at the Traffic Circle on Kenyana street.

7.1.1.5. MAHUBE VALLEY (MAMELODI EAST) (Origin), Akasia (Northern Pretoria) (Destination) -

GPTSH(MALLDTA)2012A1(1000PR1201GG00195633)From Mamelodi East Taxi Rank (Mahube) turn left into Tsamaya Drive proceed at Balebogeng turn right into Cross Street proceed turn left into Ledwaba street proceed turn left into Sibande street proceed turn left into Tsomo Street proceed at the Traffic Circle turn left into Shabangu Street proceed at Maseko temporary allocated Taxi Rank load and turn right into Pitje Street proceed at Traffic Circle turn left into Sekhukhune Street proceed at Traffic Circle turn right into Kubone Street proceed at Traffic Circle turn left into Maphalla Street proceed at Traffic Circle load and turn left into Denneboom Drive proceed turn right at Stormvoel Road proceed turn right Jan Cotzee Street proceed at Spar Shopping Centre offload proceed at Baviaan Road turn right proceed turn left into Zambezi Drive using our original Road to Akasia and back.

- 7.1.1.6. DENNEBOOM/MAMELODI EAST TAXI RANK (Origin), DENNEBOOM\MAMELODI MAIN TAXI RANK (Destination) -GPTSH(MALLDTA)2115(1001QA1001P900195634)Dennboom into Tsamaya road and turn left and proceed into Stormvoel road proceed and pass Eersterus load and offload and proceed straight to East Lynn load and offload and proceed into Traffic Circle turn right into Fry Street proceed and turn left into Benswart Street proceed into Cordonia street offload and load proceed into Waverley Mall load and offload turn left into Heritzog proceed into Frates road and turn left load and offload proceed into Benswart Street turn right load and offload proceed into D. F. Malan Drive proceed into Mayville mall load and offload using Van Rensberg road turn right Mansfield Ave proceed into Fred Nicholson Street load and offload proceed pass Eugen Marais Hospital load and offload proceed cross Voortrekker road load and offload turn right into Hendrick Verwoed Drive proceed and turn left into Benswart road load and offload proceed and turn left into Stormvoel road load and offload proceed pass EastLynn load and offload pass Eersterus load and offload proceed into Treed into Denneboom.
- 7.1.1.7. Eerste Fabrieke (Eerste Fabrieke Station) (Origin), NELLMAPIUS MAIN TAXI RANK (Destination) -GPTSH(MALLDTA)2116(1000PP1001Q900195635)EERSTE FABRIEKE TAXI RANK TO LUSAKA VIA NELLMAPUIS From Eerste Fabrieke Taxi rank proceed turn left into Alwyn Street load and offload proceed into Traffic circle load and offload turn left into Hanstrydom road load and offload proceed turn right into Hatherley road load and offload proceed into Hatherley Cemetry and surrounding sections (Areas) load and offload turn and return back to Hanstrydom turn right proceed load and offload proceed turn right into Mohwelere Street load and offload proceed turn right to Hanstrydom proceed load and offload into Mahube Valley Maxcity proceed to StoffelPark load and offload return using the same route to Eerste Fabrieke Station.

7.1.1.8. DENNEBOOM STATION MAIN TAXI RANK (Origin), CENTURION CBD MAIN TAXI RANK (Destination) -GPTSH(MALLDTA)2117(1001MY1001U900195637)From DenneboomTaxi rank turn left into Tsamaya Road proceed at Masakhane Bridge ¡V turn left into Watloo road proceed and join Watermeyer road, turn right into N4 highway proceed and turn left into N1 Johannesburg highway iV proceed until John Vorster Drive offramp iV proceed until Lenchen Avenue North ¡V turn right and turn left into Centurion Taxi Rank and return (Back to Denneboom) turn into South street and turn left into Hendrick Verwoed (R25)street change into John Vorster drive Witbank and proceed / turn left into Watermeyer road iV change into Watloo road and turn left into Zasm road into Denneboom Taxi Rank. ALTENATIVE ROAD FROM DENNEBOOM TO CENTURION TAXI RANK fæ From Denneboom Taxi rank turn left to Tsamaya road, proceed straight to Sternvoort Road ¡V turn left into Petrolium road, proceed, turn right to Watloo Road, turn left into Pretoria Road proceed and turn right into Hans Strydjom road iV proceed straight and join Delmas road join Littleton road iV turn right into Centurion Taxi rank iV offload and load turn right into Botha street, again go back to Denneboom Taxi Rank in Mamelodi using the same route. ALTENATIVE ROAD FROM CENTURION TO DENNEBOOM TAXI RANK fæ Turn left into Botha Ave, proceed turn right into M10, left into Sunderland Ridge, proceed to M10 Garsfontein, proceed pass R21, proceed pass M29 proceed pass M57, proceed pass M50 Delmas Road, proceed pass M33 into Lynwood Ridge, proceed pass M30 into Menlyn proceed pass Gildah Street proceed pass S. T. Barnard Road proceed pass M11 Atterbury Road proceed pass M6 Onbekend Road, proceed pass Silverlake, proceed to Circle pass over N4 Witbank Highway turn into Pretoria Road, proceed turn left into Simon Vermoeten Road iV proceed into Watlooo Road and turn into right into Tsamaya Road into Denneboom Taxi Rank.

7.1.1.9. DENNEBOOM STATION MAIN TAXI RANK (Origin), MACHIDING MAIN TAXI RANK* (Destination) -GPTSH(MALLDTA)2006.INP(1001MY10021Q00056755)FROM DENNEBOOM STATION MAIN TAXI RANK, LOAD,

TURN RIGHT INTO TSAMAYA ROAD, TURN LEFT INTO HANS STRYDOM ROAD, PROCEED STRAIGHT INTO R573, PROCEED AND TURN RIGHT INTO MOLOTO ROAD, PROCEED AND PASS KWA MHLANGA, PROCEED AND TURN RIGHT INTO DENILTON TAXI RANK, OFFLOAD ONLY, PROCEED AND TURN RIGHT INTO MOLOTO ROAD, PROCEED AND TURN LEFT INTO MACHIDING ROAD, PROCEED AND TURN RIGHT INTO MACHIDING MAIN TAXI RANK, OFFLOAD AND LOAD.

RETURN BACK USING SAME ROUTE:

7.1.1.1 DENNEBOOM STATION MAIN TAXI RANK (Origin), KWANDEBELE – KWA MHLANGA MAIN TAXI RANK* (Destination) - GPTSH(MALLDTA)2007.INP(1001MY10021R00056758)FROM DENNEBOOM STATION MAIN TAXI RANK, LOAD, TURN RIGHT INTO TSAMAYA ROAD, PROCEED AND TURN LEFT INTO HANS STRYDOM ROAD, PROCEED STRAIGHT R573, PROCEED AND TURN RIGHT INTO MOLOTO ROAD, PROCEED AND TURN LEFT INTO KWA MHLANGA TAXI RANK, OFFLOAD AND LOAD.

RETURN BACK USING SAME ROUTE.

7.1.1.1 DENNEBOOM STATION MAIN TAXI RANK (Origin), FALBANK MAIN TAXI RANK* (Destination) -GPTSH(MALLDTA)2008.INP(1001MY10021S00056759)FROM DENNEBOOM STATION MAIN TAXI RANK, LOAD, TURN RIGHT INTO TSAMAYA ROAD, PROCEED AND TURN LEFT INTO HANS STRYDOM STREET, PROCEED STRAIGHT INTO R573, PROCEED AND TURN RIGHT INTO MOLOTO ROAD, PROCEED TO MOLOTO VILLAGE, OFFLOAD, PROCEED AND TURN INTO R568, PROCEED AND TURN LEFT INTO VALBANK ROAD, PROCEED AND TURN RIGHT INTO VALBANK MAIN TAXI RANK. OFFLOAD AND LOAD.

RETURN BACK USING SAME ROUTE

7.1.1.1 DENNEBOOM STATION MAIN TAXI RANK (Origin), BRONKHORSPRUIT MAIN TAXI RANK (Destination) -GPTSH(MALLDTA)2010.INP(1001MY10020800056761)FROM DENNEBOOM STATION MAIN TAXI RANK, LOAD, TURN LEFT INTO MASAKHANE ROAD, PROCEED STRAIGHT INTO WATLOO ROAD, TURN LEFT INTO CHURCH STREET, PROCEED SILVERTON, PROCEED INTO PRETORIA STREET, LOAD, PROCEED AND TURN LEFT INTO KRUGER STREET, PROCEED AND TURN RIGHT INTO BRONKHOSPRUIT MAIN TAXI RANK, OFFLAOD AND LOAD,

RETURN USING THE SAME ROUTE.

- 7.1.1.1 DENNEBOOM STATION MAIN TAXI RANK (Origin), BELLE OMBRE MAIN TAXI RANK (Destination) -GPTSH(MALLDTA)2001(1001MY1001R900056743)FROM DENNEBOOM STATION MAIN TAXI RANK, LOAD, TURN LEFT INTO TSAMAYA ROAD, PROCEED INTO STORMVOEL ROAD, PROCEED TO WATLOO STATION, OFFLOAD AND LOAD, PROCEED TO EERSTERUS STATION, OFFLOAD AND LOAD, PROCEED TO EASTLY SHOPPING CENTER, OFFLOAD AND LOAD, PROCEED AND TURN LEFT INTO C.R SWART AVENUE, PROCEED TO KILNER PARK SHOPPING CENTER, OFFLOAD AND LOAD, PROCEED AND TURN RIGHT INTO SOUTPANSBERG ROAD, OFFLOAD AND LOAD, PROCEED TO QUEENSWOOD SHOPPING CENTER, OFFLOAD AND LOAD, PROCEED TO RIETEN DALE OLD AGE HOSPITAL, OFFLOAD AND LOAD, PROCEED STRAIGHT INTO DOCTOR SAVAGE ROAD, TURN RIGHT INTO BLOED STREET, PROCEED TO BLOED STREET TAXI RANK, OFFLOAD, PROCEED AND TURN RIGHT INTO JERUSALEM STREET, OFFLOAD, TURN RIGHT INTO BOOM STREET, OFFLOAD, PROCEED TO MARABASTAD/BELLE OMBRE MAIN TAXI RANK, OFFLOAD AND LOAD, RETURN BACK USING THE SAME ROUTE.
- 7.1.1.1 DENNEBOOM STATION MAIN TAXI RANK (Origin), BELLE OMBRE MAIN TAXI RANK (Destination) -GPTSH(MALLDTA)2001.A1(1001MY1001R900056746)FROM DENNEBOOM STATION MAIN TAXI RANK, LOAD, TURN LEFT INTO TSAMAYA ROAD, PROCEED INTO STORMVOEL ROAD, PROCEED TO WATLOO STATION, OFFLOAD AND LOAD, PROCEED TO EERSTERUS STATION, OFFLOAD AND LOAD, PROCEED TO EASTLY SHOPPING CENTER, OFFLOAD AND LOAD, PROCEED AND TURN LEFT INTO C.R SWART AVENUE, PROCEED INTO MICHEAL BRINK STREET, PROCEED TO VILLERIA, DROP OFF AN DLOAD, PROCEED TO GEZINA, DROP OFF AND LOAD, PROCEED AND TURN LEFT INTO HF VERWOERD 9TH AVENUE, DROP OFF AND LOAD, TURN RIGHT INTO DOCTOR SAVAGE ROAD, PROCEED TO HF VERWOERD HOSPITAL, DROP OFF AND LOAD, PROCEED AND TURN RIGHT INTO BLOED STREET, PROCEED TO PRINSLOO TAXI RANK, OFFLOA, PROCEED AND TURN RIGHT INTO JERUSALEM STREET, PROCEED AND TURN RIGHT INTO BOOM STREET, OFFLOAD, PROCEED TO MARABASTAD/BELLE OMBRE MAIN TAXI RANK, OFFLOAD AND LOAD,

RETURN ROUTE:

FROM MARABASTAD/BELLE OMBRE MAIN TAXI RANK, LOAD, TURN LEFT INTO BOOM STREET, TURN LEFT INTO VOORTEKKER ROAD, PROCEED AND TURN RIGHT INTO FREDERIKA STREET, OFFLOAD AND LOAD, TURN RIGHT INTO FRATES STRET, PROCEED AND TURN LEFT INTO MICHAEL BRINK STREET, OFFLOAD AND LOAD,...CONTINUE USING SAME ROUTE AS TAKEN WHEN COMING TO BELLE OMBRE, ALL THE WAY BACK TO DENNEBOOM STATIO MAIN TAXI RANK.

7.1.1.1 DENNEBOOM STATION MAIN TAXI RANK (Origin), Pretorius & Van Der Waldt (Pretorius & Van Der Waldt) (Destination) - GPTSH(MALLDTA)2002(1001MY1000L800056748)FROM DENNEBOOM STATION MAIN TAXI RANK, LOAD, TURN LEFT INTO MASAKHANE ROAD, PROCEED STRAIGHT INTO WATLOO ROAD, TURN RIGHT INTO PRETORIA STREET, PROCEED TO SILVERTON, OFFLOAD AND LOAD, PROCEED STRAIGHT INTO CHURCH STREET, OFFLOAD AND LOAD, PROCEED AND TURN RIGHT INTO VAN DER WALT STREET, OFFLOAD AND LOAD.

RETURN ROUTE: FROM PRETORIA VAN DER WALT STREET INFORMAL TAXI, LOAD, TURN RIGHT INTO BOOM STREET, TURN RIGHT INTO PRINSLOO STREET, PROCEED AND TURN LEFT INTO CHURCH STREET,...PROCEED USING THE SAME ROUTE BACK TO DENNEBOOM STATION MAIN TAXI RANK.

7.1.1.1 DENNEBOOM STATION MAIN TAXI RANK (Origin), MAMELODI DENNEBOOM TAXI RANK (Destination) -GPTSH(MALLDTA)2003(1001MY1001KB00056749)FROM DENNEBOOM TAXI RANK LOAD AND PROCEED AND TURN RIGHT INTO TSAMAYA, PROCEED AND TURN RIGHT INTO BUFFERZONE SECTION, OFFLOAD AND LOAD, PROCEED TO IKAGENG SECTION, OFFLOAD AND LOAD, PROCEED TO EXTENTION 6, OFFLOAD AND LOAD ALL THE WAY, PROCEED TO EXTENTION 5, OFFLOAD AND LOAD.

RETURN ROUTE, FROM EXTENTION 5 TO DENNEBOOOM, FROM EXTENTION FIVE LOAD, RETURN USING THE SAME ROUTE, LOADING AND OFFLOADNG ALL THE WAY.

7.1.1.1 DENNEBOOM STATION MAIN TAXI RANK (Origin), MAMELODI DENNEBOOM TAXI RANK (Destination) -GPTSH(MALLDTA)2004(1001MY1001KB00056750)FROM DENNEBOOM TAXI RANK , LOAD AND TURN RIGHT INTO TSAMAYA ROAD , OFFLOAD AND LOAD , PROCEED TO MAHUBE VALLEY , TURN RIGHT INTO BOKAMOSO ROAD , OFFLOAD AND LOAD , PROCEED AND TURN RIGHT INTO HECTOR PETERSON STREET , OFFLOAD AND LOAD , PROCEED AND TURN LEFT INTO TSAMAYA ROAD , OFFLOADN AND LOAD ALONG THE WAY ,AND TURN LEFT INTO DENNEBOOM TAXI RANK , OFFLOAD AND LOAD.

RETURN USING SAME ROUTE

7.1.1.1 DENNEBOOM STATION MAIN TAXI RANK (Origin), MAMELODI DENNEBOOM TAXI RANK (Destination) -GPTSH(MALLDTA)2005(1001MY1001KB00056751)FROM DENNEBOOM TAXI RANK TURN RIGHT INTO TSAMAYA ROAD, PROCEED AND TURN RIGHT INTO SHILOVANE STREET, PROCEED AND TURN LEFT INTO HANS STRYDOM STREET, PROCEED AND TURN RIGHT INTO HECTOR PETERSON, PROCEED AND PASS PHASE 5 SECTION, PROCEED TO SECTION 11, OFFLOAD AND LOAD, PROCEED TO SECTION EXTENTION 22, OFFLOAD AND LOAD AFTER TRAFFIC CIRCLE MAKE A U-TURN INTO HECTOR PETERSON AND RETURN USING THE SAME ROUTE.

1) AOGPGP012716	7 2) STIFI SIAS QASANE 7611075239084	,	EXT 11, MAMELODI, TSHWANE, Local Long Distance Taxi Association
4) not available	New OL	5) 1 x 15 (Seating)	5
6)		Gazette Number:	GPGTSHW913 (16 Jul 2019)

7.1.) Proposed List of Routes

7.1.1.) Minibus taxi-type service

- 7.1.1.1. DENNEBOOM STATION MAIN TAXI RANK (Origin), MAMELODI DENNEBOOM TAXI RANK (Destination) -GPTSH(MALLDTA)2005(1001MY1001KB00056751)FROM DENNEBOOM TAXI RANK TURN RIGHT INTO TSAMAYA ROAD, PROCEED AND TURN RIGHT INTO SHILOVANE STREET, PROCEED AND TURN LEFT INTO HANS STRYDOM STREET, PROCEED AND TURN RIGHT INTO HECTOR PETERSON, PROCEED AND PASS PHASE 5 SECTION, PROCEED TO SECTION 11, OFFLOAD AND LOAD, PROCEED TO SECTION EXTENTION 22, OFFLOAD AND LOAD AFTER TRAFFIC CIRCLE MAKE A U-TURN INTO HECTOR PETERSON AND RETURN USING THE SAME ROUTE.
- 7.1.1.2. DENNEBOOM STATION MAIN TAXI RANK (Origin), MAMELODI DENNEBOOM TAXI RANK (Destination) -GPTSH(MALLDTA)2003(1001MY1001KB00056749)FROM DENNEBOOM TAXI RANK LOAD AND PROCEED AND TURN RIGHT INTO TSAMAYA, PROCEED AND TURN RIGHT INTO BUFFERZONE SECTION, OFFLOAD AND LOAD, PROCEED TO IKAGENG SECTION, OFFLOAD AND LOAD, PROCEED TO EXTENTION 6, OFFLOAD AND LOAD ALL THE WAY, PROCEED TO EXTENTION 5, OFFLOAD AND LOAD.

RETURN ROUTE, FROM EXTENTION 5 TO DENNEBOOOM, FROM EXTENTION FIVE LOAD, RETURN USING THE SAME ROUTE, LOADING AND OFFLOADNG ALL THE WAY.

7.1.1.3. DENNEBOOM STATION MAIN TAXI RANK (Origin), BELLE OMBRE MAIN TAXI RANK (Destination) -GPTSH(MALLDTA)2001.A1(1001MY1001R900056746)FROM DENNEBOOM STATION MAIN TAXI RANK, LOAD, TURN LEFT INTO TSAMAYA ROAD, PROCEED INTO STORMVOEL ROAD, PROCEED TO WATLOO STATION, OFFLOAD AND LOAD, PROCEED TO EERSTERUS STATION, OFFLOAD AND LOAD, PROCEED TO EASTLY SHOPPING CENTER, OFFLOAD AND LOAD, PROCEED AND TURN LEFT INTO C.R SWART AVENUE, PROCEED INTO MICHEAL BRINK STREET, PROCEED TO VILLERIA, DROP OFF AN DLOAD, PROCEED TO GEZINA, DROP OFF AND LOAD, PROCEED AND TURN LEFT INTO HF VERWOERD 9TH AVENUE, DROP OFF AND LOAD, TURN RIGHT INTO DOCTOR SAVAGE ROAD, PROCEED TO HF VERWOERD HOSPITAL, DROP OFF AND LOAD, PROCEED AND TURN RIGHT INTO BLOED STREET, PROCEED TO PRINSLOO TAXI RANK, OFFLOA, PROCEED AND TURN RIGHT INTO JERUSALEM STREET, PROCEED AND TURN RIGHT INTO BOOM STREET, OFFLOAD, PROCEED TO MARABASTAD/BELLE OMBRE MAIN TAXI RANK, OFFLOAD AND LOAD,

RETURN ROUTE:

FROM MARABASTAD/BELLE OMBRE MAIN TAXI RANK, LOAD, TURN LEFT INTO BOOM STREET, TURN LEFT INTO VOORTEKKER ROAD, PROCEED AND TURN RIGHT INTO FREDERIKA STREET, OFFLOAD AND LOAD, TURN RIGHT INTO FRATES STRET, PROCEED AND TURN LEFT INTO MICHAEL BRINK STREET, OFFLOAD AND LOAD,...CONTINUE USING SAME ROUTE AS TAKEN WHEN COMING TO BELLE OMBRE, ALL THE WAY BACK TO DENNEBOOM STATIO MAIN TAXI RANK.

- 7.1.1.4. DENNEBOOM STATION MAIN TAXI RANK (Origin), BELLE OMBRE MAIN TAXI RANK (Destination) -GPTSH(MALLDTA)2001(1001MY1001R900056743)FROM DENNEBOOM STATION MAIN TAXI RANK, LOAD, TURN LEFT INTO TSAMAYA ROAD, PROCEED INTO STORMVOEL ROAD, PROCEED TO WATLOO STATION, OFFLOAD AND LOAD, PROCEED TO EERSTERUS STATION, OFFLOAD AND LOAD, PROCEED TO EASTLY SHOPPING CENTER, OFFLOAD AND LOAD, PROCEED AND TURN LEFT INTO C.R SWART AVENUE, PROCEED TO KILNER PARK SHOPPING CENTER, OFFLOAD AND LOAD, PROCEED AND TURN RIGHT INTO SOUTPANSBERG ROAD, OFFLOAD AND LOAD, PROCEED TO QUEENSWOOD SHOPPING CENTER, OFFLOAD AND LOAD, PROCEED TO RIETEN DALE OLD AGE HOSPITAL, OFFLOAD AND LOAD, PROCEED STRAIGHT INTO DOCTOR SAVAGE ROAD, TURN RIGHT INTO BLOED STREET, PROCEED TO BLOED STREET TAXI RANK, OFFLOAD, PROCEED AND TURN RIGHT INTO JERUSALEM STREET, OFFLOAD, TURN RIGHT INTO BOOM STREET, OFFLOAD, PROCEED TO MARABASTAD/BELLE OMBRE MAIN TAXI RANK, OFFLOAD AND LOAD, RETURN BACK USING THE SAME ROUTE.
- 7.1.1.5. DENNEBOOM STATION MAIN TAXI RANK (Origin), BRONKHORSPRUIT MAIN TAXI RANK (Destination) -GPTSH(MALLDTA)2010.INP(1001MY10020800056761)FROM DENNEBOOM STATION MAIN TAXI RANK, LOAD, TURN LEFT INTO MASAKHANE ROAD, PROCEED STRAIGHT INTO WATLOO ROAD, TURN LEFT INTO CHURCH STREET, PROCEED SILVERTON, PROCEED INTO PRETORIA STREET, LOAD, PROCEED AND TURN LEFT INTO KRUGER STREET, PROCEED AND TURN RIGHT INTO BRONKHOSPRUIT MAIN TAXI RANK, OFFLAOD AND LOAD,

RETURN USING THE SAME ROUTE.

7.1.1.6. DENNEBOOM STATION MAIN TAXI RANK (Origin), KWANDEBELE – KWA MHLANGA MAIN TAXI RANK* (Destination) - GPTSH(MALLDTA)2007.INP(1001MY10021R00056758)FROM DENNEBOOM STATION MAIN TAXI RANK, LOAD, TURN RIGHT INTO TSAMAYA ROAD, PROCEED AND TURN LEFT INTO HANS STRYDOM ROAD, PROCEED STRAIGHT R573, PROCEED AND TURN RIGHT INTO MOLOTO ROAD, PROCEED AND TURN LEFT INTO KWA MHLANGA TAXI RANK, OFFLOAD AND LOAD.

RETURN BACK USING SAME ROUTE.

7.1.1.7. DENNEBOOM STATION MAIN TAXI RANK (Origin), Pretorius & Van Der Waldt (Pretorius & Van Der Waldt) (Destination) - GPTSH(MALLDTA)2002(1001MY1000L800056748)FROM DENNEBOOM STATION MAIN TAXI RANK, LOAD, TURN LEFT INTO MASAKHANE ROAD, PROCEED STRAIGHT INTO WATLOO ROAD, TURN RIGHT INTO PRETORIA STREET, PROCEED TO SILVERTON, OFFLOAD AND LOAD, PROCEED STRAIGHT INTO CHURCH STREET, OFFLOAD AND LOAD, PROCEED AND TURN RIGHT INTO VAN DER WALT STREET, OFFLOAD AND LOAD.

RETURN ROUTE:

FROM PRETORIA VAN DER WALT STREET INFORMAL TAXI, LOAD, TURN RIGHT INTO BOOM STREET, TURN RIGHT INTO PRINSLOO STREET, PROCEED AND TURN LEFT INTO CHURCH STREET,...PROCEED USING THE SAME ROUTE BACK TO DENNEBOOM STATION MAIN TAXI RANK.

7.1.1.8. DENNEBOOM STATION MAIN TAXI RANK (Origin), MAMELODI DENNEBOOM TAXI RANK (Destination) -GPTSH(MALLDTA)2004(1001MY1001KB00056750)FROM DENNEBOOM TAXI RANK , LOAD AND TURN RIGHT INTO TSAMAYA ROAD , OFFLOAD AND LOAD , PROCEED TO MAHUBE VALLEY , TURN RIGHT INTO BOKAMOSO ROAD , OFFLOAD AND LOAD , PROCEED AND TURN RIGHT INTO HECTOR PETERSON STREET , OFFLOAD AND LOAD , PROCEED AND TURN LEFT INTO TSAMAYA ROAD , OFFLOADN AND LOAD ALONG THE WAY ,AND TURN LEFT INTO DENNEBOOM TAXI RANK , OFFLOAD AND LOAD.

RETURN USING SAME ROUTE

7.1.1.9. DENNEBOOM STATION MAIN TAXI RANK (Origin), MACHIDING MAIN TAXI RANK* (Destination) -GPTSH(MALLDTA)2006.INP(1001MY10021Q00056755)FROM DENNEBOOM STATION MAIN TAXI RANK, LOAD, TURN RIGHT INTO TSAMAYA ROAD, TURN LEFT INTO HANS STRYDOM ROAD, PROCEED STRAIGHT INTO R573, PROCEED AND TURN RIGHT INTO MOLOTO ROAD, PROCEED AND PASS KWA MHLANGA, PROCEED AND TURN RIGHT INTO DENILTON TAXI RANK, OFFLOAD ONLY, PROCEED AND TURN RIGHT INTO MOLOTO ROAD, PROCEED AND TURN LEFT INTO MACHIDING ROAD, PROCEED AND TURN RIGHT INTO MACHIDING MAIN TAXI RANK, OFFLOAD AND LOAD.

RETURN BACK USING SAME ROUTE:

7.1.1.1 DENNEBOOM STATION MAIN TAXI RANK (Origin), CENTURION CBD MAIN TAXI RANK (Destination) -GPTSH(MALLDTA)2117(1001MY1001U900195637)From DenneboomTaxi rank turn left into Tsamaya Road proceed at Masakhane Bridge ¡V turn left into Watloo road proceed and join Watermeyer road, turn right into N4 highway proceed and turn left into N1 Johannesburg highway ¡V proceed until John Vorster Drive offramp ¡V proceed until Lenchen Avenue North ¡V turn right and turn left into Centurion Taxi Rank and return (Back to Denneboom) turn into South street and turn left into Hendrick Verwoed (R25)street change into John Vorster drive Witbank and proceed / turn left into Watermeyer road ¡V change into Watloo road and turn left into Zasm road into Denneboom Taxi Rank. fæ ALTENATIVE ROAD FROM DENNEBOOM TO CENTURION TAXI RANK

From Denneboom Taxi rank turn left to Tsamaya road, proceed straight to Sternvoort Road ¡V turn left into Petrolium road, proceed, turn right to Watloo Road, turn left into Pretoria Road proceed and turn right into Hans Strydjom road ¡V proceed straight and join Delmas road join Littleton road ¡V turn right into Centurion Taxi rank ¡V offload and load turn right into Botha street, again go back to Denneboom Taxi Rank in Mamelodi using the same route. fæ ALTENATIVE ROAD FROM CENTURION TO DENNEBOOM TAXI RANK

fæ ALTENATIVE ROAD FROM CENTURION TO DENNEBOOM TAXI RANK Turn left into Botha Ave, proceed turn right into M10, left into Sunderland Ridge, proceed to M10 Garsfontein, proceed pass R21, proceed pass M29 proceed pass M57, proceed pass M50 Delmas Road, proceed pass M33 into Lynwood Ridge, proceed pass M30 into Menlyn proceed pass Gildah Street proceed pass S. T. Barnard Road proceed pass M11 Atterbury Road proceed pass M6 Onbekend Road, proceed pass Silverlake, proceed to Circle pass over N4 Witbank Highway turn into Pretoria Road, proceed turn left into Simon Vermoeten Road ¡V proceed into Watlooo Road and turn into right into Tsamaya Road into Denneboom Taxi Rank.

- 7.1.1.1 DENNEBOOM/MAMELODI EAST TAXI RANK (Origin), DENNEBOOM/MAMELODI MAIN TAXI RANK (Destination) -GPTSH(MALLDTA)2115(1001QA1001P900195634)Dennboom into Tsamaya road and turn left and proceed into Stormvoel road proceed and pass Eersterus load and offload and proceed straight to East Lynn load and offload and proceed into Traffic Circle turn right into Fry Street proceed and turn left into Benswart Street proceed into Cordonia street offload and load proceed into Waverley Mall load and offload turn left into Heritzog proceed into Frates road and turn left load and offload proceed into Benswart Street turn right load and offload proceed into Voortrekker road load and offload proceed into Lavender road pass Wonderboom Junction load and offload proceed into Fred Nicholson Street load and offload proceed pass Eugen Marais Hospital load and offload proceed cross Voortrekker road load and offload turn right into Hendrick Verwoed Drive proceed and turn left into Benswart road load and offload proceed and turn left into Stormvoel road load and offload proceed pass EastLynn load and offload pass Eersterus load and offload proceed into Tread pass Eersterus load and offload proceed into Droceed into Fred Nicholson Street load and offload proceed pass Eugen Marais Hospital load and offload proceed cross Voortrekker road load and turn left into Stormvoel road load and offload proceed pass EastLynn load and offload pass Eersterus load and offload proceed into Denneboom.
- 7.1.1.1 Eerste Fabrieke (Eerste Fabrieke Station) (Origin), NELLMAPIUS MAIN TAXI RANK (Destination) -GPTSH(MALLDTA)2116(1000PP1001Q900195635)EERSTE FABRIEKE TAXI RANK TO LUSAKA VIA NELLMAPUIS From Eerste Fabrieke Taxi rank proceed turn left into Alwyn Street load and offload proceed into Traffic circle load and offload turn left into Hanstrydom road load and offload proceed turn right into Hatherley road load and offload proceed into Hatherley Cemetry and surrounding sections (Areas) load and offload turn and return back to Hanstrydom turn right proceed load and offload proceed turn right into Mohwelere Street load and offload proceed turn right to Hanstrydom proceed load and offload into Mahube Valley Maxcity proceed to StoffelPark load and offload return using the same route to Eerste Fabrieke Station.
- 7.1.1.1 MAHUBE VALLEY (MAMELODI EAST) (Origin), CENTURION CBD MAIN TAXI RANK (Destination) -GPTSH(MALLDTA)2114(1000PR1001U900195631)From Mahube Maxcity Taxi Rank turn left to Hans Strydjom Road proceed turn left into Hector Peterson Avenue proceed to Lusaka at Trafic Circle on Konyane Street offload and load and get back to Hector Peterson Road proceed into Hector Peterson Avenue proceed past Kgarara Avenue on the left proceed past Tepanyeko Avenue on the right proceed pick – up at corner at Tshukudu street next to Victory General Dealer proceed past Meetsee – A – Bophelo Primary School on the right proceed past Benjamin Seema street proceed past Maswanganye street proceed past Benjamin Seema street on the right proceed Shubane Street on the left past

Napasadi Street on the right proceed past the clinic on the left past Ndwandwa Street on the right past Rev. Smith Street on the right turn left into Hans Strydjom proceed past Shilovane Street proceed past Mohwelere street / Hintercand Avenue and Vista University Campus on the right proceed past Hartherland Landfill Road on the left proceed past Nellmapuis on the right proceed past Alwyn street on the right proceed past Pretoria road (104) proceed and turn right into the N4 Pretoria highway past Gateway industrial park on the right proceed to Simon Vermooten drive off- ramp on the left past Rousseau road off - ramp on the left past Watermeyer street off -ramp on the left proceed past CSIR on the left and turn left into the (N1) Johannesburg proceed past the King highway bridge proceed past Meiring Nause (M6) off - ramp on the laft proceed past Lynnwood road off- ramp on the left past Garsfontein road bridge (M10) proceed past Rigel Avenue off-ramp on the left proceed past OR Tambo International Airport (21) proceed at (M18) Botha Avenue. From (N1) Johannesburg South proceed on (M18) Botha Avenue and turn right into Alexandra roads proceed past Jean Avenue proceed past Agri company offices on the right offload and load proceed and turn left into john Vooster Drive (M17) proceed past the engine garage on the right proceed past the highveld Spar shopping centre on the right offload and load proceed past Golf Estate on the left offload and load proceed past Golf Estate on the left offload and load past Damelin College on the right on the right and proceed past Nellmapius Raod and turn right into South downs Mall drop off and load proceed and back with John Vooster Drive (M17) to the CBD Taxi Rank, Centurion Drop Off. RETURN JOURNEY

Pick- up from the CBD Taxi Rank in Centurion turn right into Lechen Avenue and turn right into South Street past Continental Tyres and Tiger Wheel and tyre and turn right into Heuwel Street proceed and turn left into John Vooster Drive 0(M17) proceed past the Centurion gate Mall and turn left into (N1) Polokwane Highway and proceed in the same route in reverse and drop – off Lusaka at the Traffic Circle on Kenyana street.

7.1.1.1 MAMELODI DENNEBOOM TAXI RANK (Origin), Daveyton Square (Daveyton Square) (Destination) -

GPTSH(MALLDTA) 2113(1001KB1000P610195630)From Mahube Maxcity Taxi Rank turn left into M8 proceed to Hans Strydom (Solomon Mahlangu) M10 road load and offload, pass Vista University load and offload proceed to Nellmaphius load and offload proceed to Trade Centre Six Fountains load and offload , proceed turn left into Graham road M6 (Onbekend), proceed pass Silverlakes offload and turn into R25 load and offload , proceed pass Wellbekend Police Station load and offload, turn left into R50 Delmas road proceed and turn right into Hollfontein road proceed into Ethwathwa proceed into Esselen street load and offload, proceed into the Circle turn left and proceed into SquareTaxi Rank load and offload using the same route back to Mamelodi Maxcity Taxi Rank.

On return:From Square Mall Taxi Rank turn right into Esselen street straight to the Circle Jan Heald street proceed straight to Kingsway road and turn right into Pretoria R51, proceed straight into M44 Bronkhorspruit road and turn left into Pamona M32, proceed straight into R24 and turn right, proceed into R21 to N1 North, proceed into N4 East ramp, proceed into Watermeyer off ramp North, proceed straight into Watloo road over Masakhane Bridge into Tsamaya turn right into Denneboom Taxi Rank load and offload, proceed into Tsamaya turn right and proceed to Mahube Maxcity Taxi Rank, turn back using the same route to Daveyton Square Taxi Rank.

From Square Mall Taxi Rank turn right into Esselen street straight to the Circle Jan Heald street proceed straight to Kingsway road and turn right straight to Springs road R51 turn right into M44 Bronkhorspruit road, turn left into M32 Pamona road, proceed into R23 and proceed into R21 to N1 North, proceed into Stormvoel offramp, proceed and turn right into Stormvoel road, proceed into baviaanspoort and turn left and proceed turn right into Eastlynn Satelite Taxi rank load and offload, proceed into Stormvoel road proceed load and offload pass Eersterust load and offload, proceed into Denlyn Satelite Taxi Rank load and offload, proceed into Tsamaya road turn right into Denneboom Taxi Rank load and offload, proceed to Mahube Maxcity Taxi Rank.

7.1.1.1 MAHUBE VALLEY (MAMELODI EAST) (Origin), Akasia (Northern Pretoria) (Destination) -

GPTSH(MALLDTA)2012A1(1000PR1201GG00195633)From Mamelodi East Taxi Rank (Mahube) turn left into Tsamaya Drive proceed at Balebogeng turn right into Cross Street proceed turn left into Ledwaba street proceed turn left into Sibande street proceed turn left into Tsomo Street proceed at the Traffic Circle turn left into Shabangu Street proceed at Maseko temporary allocated Taxi Rank load and turn right into Pitje Street proceed at Traffic Circle turn left into Sekhukhune Street proceed at Traffic Circle turn left into Maphalla Street proceed at Traffic Circle load and turn left into Denneboom Drive proceed turn right at Stormvoel Road proceed turn right Jan Cotzee Street proceed at Spar Shopping Centre offload proceed at Baviaan Road turn right proceed turn left into Zambezi Drive using our original Road to Akasia and back.

- 7.1.1.1 MAMELODI DENNEBOOM TAXI RANK (Origin), Akasia (Northern Pretoria) (Destination) -GPTSH(MALLDTA)2012(1001KB1201GG00170129)MAMELODI TO WONDERPARK FROM MAMELODI EAST TAXI RANK(MAHUBE) TURN RIGHT INTO HANS STRYDJOM, TURN LEFT INTO BAVIAANSPOORT WEG, PROCEED INTO ZAMBESI DRIVE, PROCEED PASS KOLONADE SHOPPING COMPLEX OFFLOADING, PROCEED PASS SINOVILLE. OFFLOAD AND PROCEED PASS WONDERBOOM STATION, OFFLOAD AND TURN LEFT INTO GERITZ MARITZ STREET, PROCEED AND TURN LEFT INTO BRITS ROAD, PROCEED AND TURN RIGHT INTO WONDERPARK SHOPPING CENTRE. OFFLOAD AND LOAD, RETURN BACK TO MAMELODI EAST (MAHUBE) TAXI RANK USING THE SAME ROUTE.
- 7.1.1.1 DENNEBOOM STATION MAIN TAXI RANK (Origin), Monsterloos (Greater Groblersdal Rural) (Destination) -GPTSH(MALLDTA)2011(1001MY520B5S10170127)FROM DENNEBOOM TAXI RANK VIA TSAMAYA ROAD, TURN LEFT AT HANS STRYDJOM ROAD, PROCEED AND JOIN R573 ROAD, TURN RIGHT AT MOLOTO ROAD, PROCEED STRAIGHT PAST KWAMHLANGA, TURN RIGHT AT MOTETI ROAD PAST PHILADELPHIA HOSPITAL. TURN LEFT AT R25 ROAD, PROCEED RIGHT AT R33 ROAD AND PROCEED PAST GROBLERSOAL THROUGH JAN VAN

RIEBECK STREET, TURN LEFT AT MOTETEMA ROAD, PROCEED PAST MOTETEMA, PROCEED PAST TAFELKOP, TURN RIGHT AT R759 ROAD PROCEED AND GET INTO MONSERLUS TAXI RANK, OFFLOAD AND LOAD RETURN BACK TO DENNEBOOM TAXI RANK USING THE SAME ROUTE.

7.1.1.1 DENNEBOOM STATION MAIN TAXI RANK (Origin), FALBANK MAIN TAXI RANK* (Destination) -GPTSH(MALLDTA)2008.INP(1001MY10021S00056759)FROM DENNEBOOM STATION MAIN TAXI RANK, LOAD, TURN RIGHT INTO TSAMAYA ROAD, PROCEED AND TURN LEFT INTO HANS STRYDOM STREET, PROCEED STRAIGHT INTO R573, PROCEED AND TURN RIGHT INTO MOLOTO ROAD, PROCEED TO MOLOTO VILLAGE, OFFLOAD, PROCEED AND TURN INTO R568, PROCEED AND TURN LEFT INTO VALBANK ROAD, PROCEED AND TURN RIGHT INTO VALBANK MAIN TAXI RANK. OFFLOAD AND LOAD.

RETURN BACK USING SAME ROUTE

1) AOGPGP0127177 2) A MALEBOHO 6809155814088 2	3) 30650MOSOMA AVENUE, MAMELODI, PRETORIA, 0122 BLOEDFONTEIN TAXI ASSOCIATION
4) not available New OL	5) 1 x 15 (Seating)
6)	Gazette Number: GPGTSHW913 (16 Jul 2019)

7.1.) Proposed List of Routes

7.1.1.) Minibus taxi-type service

7.1.1.1. DENNEBOOM STATION MAIN TAXI RANK (Origin), Makometsane/Rhenosterkop (Dr J S Moroka Rural) (Destination) -GPTSH(BTA)0501(1001MY8201MG10128310)FROM DENNEBOOM MAIN TAXI RANK, LOAD, TURN RIGHT INTO TSAMAYA ROAD, PROCEED INTO BABIANSPOORT ROAD, PASS CULLINAN ROAD, PROCEED AND ENTER R573, PROCEED INTO WAGENDRIFT, TURN RIGHT AT THE T-JUNCTIOIN, PROCEED AND TURN RIGHT INTO MOLOTO ROAD, PROCEED TO KWAMHLANGA, TURN LEFT INTO R115 BATALION ROAD, PROCEED AND PASS KLIPFONTEIN, DROP OFF AND LOAD, PROCEED TO KAMERPOORT, OFFLOAD AND LOAD, PROCEED TO DIGWALE PROCEED AND PASS DIBANGENI, PROCEED TO MAKOMETSANE DROP OFF AND LOAD, PROCEED TO BLOEDFONTEIN TAXI RANK, OFFLOAD AND LOAD.

RETURN ON THE SAME ROUTE.

7.1.1.2. BELLE OMBRE MAIN TAXI RANK (Origin), Makometsane/Rhenosterkop (Dr J S Moroka Rural) (Destination) -GPTSH(BTA)0502(1001R98201MG10128311)FROM BELLE OMBRE MAIN TAXI RANK, LOAD, TURN LEFT INTO SOUTPAN ROAD, PROCEED AND ENTER THE TRAFFIC CIRCLE, TURN LEFT INTO EASTTLANE ROAD, PROCEED AND TURN LEFT INTO BAVIANSPOORT ROAD, PROCEED INTO MOLOTO ROAD, PROCEED TO MHLANGA, TURN LEFT INTO R115 BATALION ROAD, PROCEED AND PASS KLIPFONTEIN, DROP OFF AND LOAD, PROCEED TO KAMERPOORT, OFFLOAD AND LOAD, PROCEED TO DIGWALE PROCEED AND PASS DIBANGENI, PROCEED TO MAKOMETSANE DROP OFF AND LOAD, PROCEED TO BLOEDFONTEIN MAIN TAXI RANK. OFFLOAD AND LOAD.

3) P.O. BOX 300, WATERVAAL B, SIYABUSWA, 0472

Centurion Taxi Association

RETURN ON THE SAME ROUTE.

1) AOGPGP0127177 2) CN MASEMOLA 6704210334083

4) not available New OL

6)

- 5) 1 x 15 (Seating) Gazette Number: GPGTSHW913 (16 Jul 2019)
- 7.1.) Proposed List of Routes
- 7.1.1.) Minibus taxi-type service
- 7.1.1.1. CENTURION CBD MAIN TAXI RANK (Origin), PRETORIA BLOED STREET RETAIL PARK MAIN TAXI RANK (Destination) - GPTSH(CETA)0801(1001U91001MX00055073)FROM CENTURION CBD MAIN TAXI RANK, LOAD, TURN LEFT INTO SOUTH STREET, PROCEED AND TURN RIGHT INTO GEHARD STREET,OFFLOAD AND LAOD, PROCEED AND TUN LEFT INTO JEAN AVENUE, OFFLOAD AND LAOD, PROCEED AND TURN RIGHT INTO RABIE STREET, OFFLOAD AND LAOD, PROCEED TO CANTONMENT, OFFLOAD AND LOAD, PROCEED AND TURN NLEFT INTO BOTHA AVENUE, OFFLOAD AND LAOD, PROCEED WITH M18 TO PRETORIA, OFFLOAD AND LOAD, PROCEED TO RAILWAY STREET, PROCEED AND TURN LEFT INTO SCHEIDING STREET,OFFLOAD AND LOAD, PROCEED AND TUR NRIGHT INTO BOSMAN STREET, OFFFLOAD AND LOAD, PROCEED AND TURN LEFT INTO BLOED STREET, OFFLOAD AND LOAD, PROCEEDAND TURN RIGHT INTO POTGIETER STREET, OFFLOAD AND LAOD, TURN LEFT INTO BELLE OMBRE STATION, OFFLOAD, TURN LEFT INTO BOOM STREET, TURN LDFT INTO POTGIETER STREET, PROCEEDAND TURN RIGHT INTO BELLE OMBRE TAXI RANK, OFFLOAD

AND LOAD, TURN LEFT INTO BOOM STREET, PROCEED AND TURN RIGHT INTO BLOED STREET RETAIL PARK TAXI RANK, OFFLOAD AND LOAD. RETURN BACK TO BLOED STREET, TURN LEFT INTO ANDRIES STREET, LOAD, PROCEED WITH ANDRIES STREET, TURN RIGHT INTO MINAAR, PROCEED AND TURN LEFT INTO PAUL KRUGER STREET, PROCEED TO SCHIEDING STREET, LOAD, PROCEED BACK TO CENTURION CBD MAIN TAXI RANK WITH THE SAME ROUTE. ROUTE 'A' WITHIN THE MUNICIPALITY BOUNDARIES OF CENTURION.

- 7.1.1.2. MARABASTAD/ BELLE OMBRE MAIN TAXI RANK (Origin), PIERRE VAN RYN SHOPPING CENTRE TAXI RANK (Destination) GPTSH (CETA)0802(1001UA1001UB00055076)FROM MARABASTAD/ BELLE OMBRE, LOAD, TURN LEFT INTO BOOM STREET, TURN LEFT INTO POTGIETER STREET, PROCEED AND TURN RIGHT INTO BELLE OMBRE TAXI RANK, OFFLOAD AND LOAD, TURN LEFT INTO BOOM STREET, PROCEED AND TURN RIGHT INTO BLOED STREET RETAIL PARK TAXI RANK, OFFLOAD AND LOAD. RETURN BACK TO BLOED STREET, TURN LEFT INTO ANDRIES STREET, LOAD, PROCEED WITH ANDRIES STREET, TURN RIGHT INTO MINAAR, PROCEED AND TURN LEFT INTO PAUL KRUGER STREET, PROCEED TO SCHIEDING STREET, PROCED TO ANDRIES STREET, PROCED TO ANDRIES STREET, PROCED TO ANDRIES STREET, PROCEED TO NELSON MANDELA DRIVE/R21, PROCEED TO SCHIEDING STREET, PROCED TO ANDRIES STREET, INTO HANS STRIJDOM DRIVE, PROCEED AND TURN RIGHT INTO KIRRIE KLAPPER STREET, OFFLOAD AND LOAD, PROCEED TO PIERRE VAN RYNEVELDT SHOPPING CENTRE, OFFLOAD AND LOAD, PROCEED TO NELMAPIUS DRIVE AND BACK WITH RYNEVELD STREET, TURN RIGHT INTO DAN PIENAAR, OFFLOAD AND LOAD, AND TURN LEFT INTO KIRKNEST AND RETURN BACK TO MARABASTAD/ BELLE OMBRE TAXI RANK.
- 7.1.1.3. MARABASTAD/ BELLE OMBRE MAIN TAXI RANK (Origin), PINE DENE RAILWAY STATION TAXI RANK (Destination) - GPTSH(CETA)0803(1001UA1001UC00055079)FROM MARABASTAD/ BELLE OMBRE TAXI RANK, LOAD, TUR NLEFT ITO BOOM STREET, PROCEED TO BLOED STREET RETAIL PARK TAXI RANK,OFFLOAD AND LOAD, PROCEED AND TURN LEFT INTO ANDRIES STREET TAXI RANK, OFFLOAD AND LAOD, PROCEED AND TURN RIGHT INTO MINAAR STEET, OFFLOAD AND LOAD, TURN LEFT INTO PAUL KRUGER STREET, OFFLOAD AND LOAD, PROCEED AND TURN RIGHT INTO ANDRIES STREET, TURN RIGHT INTO NELSON MANDELA DRIVE, OFFLOAD AND LOAD, PROCEED TO M18, OFFLOAD AT FOUNTAIN, PROCEED TO BOTHA AVENUE, OFFLOAD AND LOAD, PROCEED TO CENTURION STATION TAXI RANK, OFFLOAD AND LOAD,PROCEED TO DOREENKLOOF TAXI RANK, OFFLOAD AND LOAD, PROCEED TO IRENE STATION TAXI RANK, OFFLOAD AND LAOD, PROCEED AND ENTER PINEDENE RAILWAY STATION TAXI RANK, OFFLOAD AND LOAD. RETURN BACK TO MARABASTAD/ BELLE OMBRE TAXI RANK.
- 7.1.1.4. CENTURION CBD MAIN TAXI RANK (Origin), CENTURION STATION TAXI RANK (Destination) -GPTSH(CETA)0804(1001U91001UD00055082)FROM CENTURION CBD MAIN TAXI RANK, LOAD, TURN LEFT INTO SOUTH STREET, TURN RIGHT INTO GEHARD STREET,OFFLOAD AND LAOD, PROCEED TO STATION ROAD,OFFLOAD AND LOAD, PROCEE AND ENTER CENTURION STATION TAXI RANK, OFFLOAD AND LOAD.

RETURN BACK WITH THE SAME ROUTE TO CENTURION CBD MAIN TAXI RANK.

7.1.1.5. CENTURION CBD MAIN TAXI RANK (Origin), CENTURION STATION TAXI RANK (Destination) -GPTSH(CETA)0804-A1(1001U91001UD00055084)ALTERNATIVE A1: FROM CENTURION STATION TAXI RANK, LOAD, TURN LEFT INTO LENCHEN STREET, PROCEED STRAIGHT WITH LENCHEN STREET, OFFLOAD AND LOAD ALL THE WAY, TURN LEDT INTO CLIFTEN STREET, TURN RIGHT INTO STATION ROAD, OFFLOAD AND LOAD, PROCEED STRAIGHT AND ENTER CENTURION STATION TAXI RANK, OFFLOAD AND LOAD.

RETURN BACK WITH THE SAME ROUTE TO CENTURION CBD MAIN TAXI RANK.

- 7.1.1.6. CENTURION CBD MAIN TAXI RANK (Origin), R21 BUSINESS PARK (Destination) -GPTSH(CETA)0805(1001U91001UE00055086)FROM CENTURION CBD MAIN TAXI RANK, LOAD, TURN RIGHT INTO SOUTH STREET, LEFT INTO JOHN VORSTER DRIVE, OFFLOAD AND LOAD, PROCED AND TUR NLEFT INTO NELMAPIUS ROAD, OFFFLOAD AND LOAD, PROCEED TO IRENE STATION TAXI RANK, OFFLOAD AND LOAD, TURN LEFT INTO NELMAPIUS ROAD, PROCEED STRAIGHT WHILE OFFLOAD AND LOADING ONT THE WAY, TURN LEFT INTO RYNEVELDT STREET, OFFLOAD AND LOAD, PROCEED TO RYNEVELDT SHOPPING CENTRE, OFFLOAD AND LOAD, RETURN BACK BY TURNING LEFT INTO NELMAPIUS STREET, OFFLOADING AND LOADING ALL THE WAY BACK TO CENTURION CBD MAIN TAXI RANK
- 7.1.1.7. CENTURION CBD MAIN TAXI RANK (Origin), OLIVENHOUTBOSCH TAXI RANK (Destination) -GPTSH(CETA)0806(1001U91001QK00055091)FROM CENTURION CBD MAIN TAXI RANK, LOAD, TURN LEFT INTO SOUTH EAST STREET, TURN RIGHT INTO LENCHEN STREET, TUR NLEFT INTO JOHN VORSTER DRIVE, TURN RIGHT INTO N1/KRUGERSDORP FREEWAY, TURN LEFT INTO R55, TURN RIGHT INTO OLIVENHOUTBOSCH EXT. 12 & 13, OFFLOAD AND LOAD, PROCEED AND ENTER OLIVENHOUTBOSCH TAXI RANK, OFFLOAD AND LOAD

RETURN BACK TO OLIVENHOUTBOSCH TAXI RANK WITH THE SAME ROUTE.

7.1.1.8. CENTURION CBD MAIN TAXI RANK (Origin), OLIVENHOUTBOSCH TAXI RANK (Destination) -GPTSH(CETA)0806.A1(1001U91001QK00055092)ALTERNATIVE A1: FROM CENTURION CBD MAIN TAXI RANK, LOAD, TURN LEFT INTO SOUTH EAST STREET, TURN LEFT INTO HENDRICK VERWOED DRIVE, OFFLOAD AND LOAD, PROCEED AND TURN RIGHT INTO WILLEM BOTHA STREET, OFFLOAD AND LOAD, PROCEED TURN LEFT INTO RUIMTE AND ROOIHUSKRAAL, OFFLOAD AND LOAD, PROCEED AND TURN LEFT INTO R55, OFFLOAD AN LOAD, PROCEED TO OLIVENHOUTBOSCH EXT. 12 & 13, OFFLOAD AND LOAD, PROCEED AND ENTER OLIVENHOUTBOSCH TAXI RANK, OFFLOAD AND LOAD.

RETURN BACK TO OLIVENHOUTBOSCH TAXI RANK WITH THE SAME ROUTE.

7.1.1.9. IRENE RAILWAY STATION TAXI RANK (Origin), HIGHVELD /TEKNOPARK (Destination) -GPTSH(CETA)0807(1000KT1001UF00055093)FROM IRENE RAILWAY STATION TAXI RANK, LOAD, TURN LEFT INTO M18, TURN RIGHT INTO NELMAPIUS DRIVE, TURN RIHGT INTO JIHN VORSTER DRIVE, OFFLOAD AND LOAD, TURN LEFT INTO OAK AVENUE, OFFLOAD AND LOAD, PROCEED TO 91 OAK AVENUE, OFFLOAD AND LOAD, RETURN BACK WITH OAK AVENUE, TURN LEFT INTO WITCH HEZEL AVENUE, OFFLOAD AND LOAD, PROCEED TO ECO SHOPPING COMPLEX, OFFLOAD AND LOAD.

RETURN WITH THE SAME ROUTE BACK TO IRENE RAILWAY STATION TAXI RANK.

7.1.1.1 IRENE RAILWAY STATION TAXI RANK (Origin), BRACKFONTEIN INFORMAL TAXI RANK (Destination) -GPTSH(CETA)0808(1000KT1001UG00055094)FROM IRENE RAILWAY STATION TAXI RANK, LOAD, TURN LEFT INTO M18, TURN RIGHT INTO NELMAPIUS DRIVE,OFFLOAD AND LOAD, PROCEED AND TURN LEFT INTO OLD JOHANNESBURG ROAD,OFFLOAD ND LOAD, TURN LEFT INTO BRACKFONTEIN, OFFLOAD AND LOAD, PROCEED AND TURN RIGHTOLIVENHOUTBOSCH M36, OFFLOAD AND LOAD, PROCEED TO CHECKERS WAREHOUSE, OFFLOAD AND LOAD.

RETURN BACK WITH THE SAME ROUTE, OLD JOHANNESBURG ROAD, PROCEED AND PASS NELMAPIUS, PROCEED TO GATEWAY INDUSTRIAL PARK, OFFLOAD AND LOAD, PROCEED STRAIGHT AND ENTER IRENE RAILWAY STATION TAXI RANK.

7.1.1.1 CENTURION CBD MAIN TAXI RANK (Origin), WIERDAPARK MAIN TAXI RANK (Destination) -GPTSH(CETA)0809(1001U91001QL00055095)FROM CENTURION CBD MAIN TAXI RANK, LOAD, TURN LEFT INTO SOUTH EAST STREET, TURN LEFT INTO HENDRICK VERWOED DRIVE, OFFLOAD AND LOAD, PROCEED AND TURN RIGHT INTO WILLEM BOTHA STREET, OFFLOAD AND LOAD, PROCEED TURN LEFT INTO RUIMTE AND ROOIHUSKRAAL, OFFLOAD AND LOAD, PROCEED AND ENTER WIERDA PARK TAXI RANK, OFFLOADA ND LOAD.

RETURN BACK TO CENTURION CBD MAIN TAXI RANK USING THE SAME ROUTE.

1) AOGPGP0127273 2) NL KOKOTLA 6707035290083 2	3) 526 CONTATUA BUILDING, CLO ANDRIES SCHOEMAN STR, PRETORIA, 0002 LENGANENG TAXI ASSOCIATION
4) LGPGP0158580 Transfer of OL6)	5) 1 x 13 (Seating) Gazette Number: GPGTSHW913 (16 Jul 2019)

- 7.1.) Proposed List of Routes
- 7.1.1.) Minibus taxi-type service
- 7.1.1.1. BOSMAN STREET/ DAIRY MALL TAXI RANK (Origin), LEPHALALE SHOPRITE TAXI RANK* (Destination) -GPTSH(LETA)1801(1001XR1001XS00056286)FROM BOSMAN STREET/ DAIRY MALL TAXI RANK, LOAD, TURN RIGHT INTO JACOB MARE STREET, LEFT INTO BOSMAN STREET, TURN RIGHT INTO SCHOEMAN /SKINNER STREET, PROCEED AND ON RAMP INTO N1 NORTH, PROCEED OFF RAMP AT R33 ROAD, OFF LOAD ONLY, PROCEED INTO MABATLANE TOWN, OFF LOAD ONLY, PROCEED AND TURN RIGHT INTO R517 ROAD, TURN RIGHT INTO R510 ROAD, TURN LEFT INTO PIKA STREET,TURN RIGHT INTO HENDRICK STREET, TURN LEFT INTO LEPHALALE TAXI RANK. OFF LOAD AND LOAD.

RETURN TRIP

FROM LEPHALALE MAIN TAXI RANK,LOADTURN RIGHT INTO HENDRICK STREET, TURN LEFT INTO PIKA STREET, TURN RIGHT INTO R510,TURN LEFT INTO R517,TURN LEFT INTO R33 ROADS, PROCEED INTO MABATLANE TOWN OFF LOAD AND LOAD, PROCEED AND ON RAMP INTO N1 SOUTH, PROCEED AND OFF RAMP INTO PRETORIUS STREET,TURN RIGHT INTO DU TOIT STREET,TURN LEFT INTO BLOED STREET,OFF LOAD,TURN LEFT INTO ANDRIES STREET,TURN RIGHT INTO SCHEIDING STREET, TURN RIGHT INTO BOSMAN

STREET, TURN RIGHT INTO BOSMAN STREET/DAIRY MALL TAXI RANK, OFF LOAD AND LOAD.

- 7.1.1.2. BOSMAN STREET/ DAIRY MALL TAXI RANK (Origin), LEPHALALE SHOPRITE TAXI RANK* (Destination) -GPTSH(LETA)1801.A1(1001XR1001XS00056287)FROM BOSMAN STREET/DAIRY MALL TAXI RANK TURN RIGHT INTO JACOB MARE STREET, TURN LEFT INTO BOSMAN STREET, TURN RIGHT INTO BOOM STREET, TURN LEFT INTO PAUL KRUGER STREET TURN RIGHT INTO R101 ROAD,PASS HAMMANSKRAAL,PROCEED STRAIGHT AND PASS BELA BELA,PROCEED STRAIGHT INTO THABO MBEKI STREET IN MODIMOLLE,OFF LOAD AT MODIMOLLE TAXI RANK TURN LEFT I NTO R33 ROAD,PASS MABATLANE,OFF LOAD,TURN RIGHT INTO MELKREVIER ROAD, LEFT INTO R518 TO MARKIEN, RIGHT INTO MARKIEN TAXI RANK OFFLOAD AND LOAD, BACK TO R518 TO SHONGOANE VILLAGE OFFLOAD PROCEED TO LEPHALALE, TURN LEFT INTO R510, RIGHT INTO FOX ORDINDAAL STREET AND TURN LEFT INTO HENDRICK STREET, RIGHT INTO SHOPRITE TAXI RANK OFFLOAD AND LOAD OR PROCEED STRAIGHT AND TURN RIGHT INTO R517,TURN RIGHT INTO S10, TURN LEFT INTO PIKA STREET IN LEPHALALE,TURN RIGHT INTO HENDRICK STREET,TURN LEFT INTO SHOPRITE (LEPHALALE) TAXI RANK OFF LOAD AND LOAD, AND RETURN BACK SAME ROUTE UNTIL HAMMANSKRAAL, OFF LOAD AT HAMMANSKRAAL TAXI RANK,PROCEED STRAIGHT INTO PAUL KRUGER TURN LEFT INTO BOOM STREET AND TURN RIGHT INTO ANDRIES STREET AND TURN RIGHT INTO SCHEIDIENG STREET,AND TURN RIGHT INTO BOSMAN STREET AND TURN LEFT INTO THE BOSMAN DAIRY MALL TAXI RANK.
- 7.1.1.3. Johannesburg Taxi Rank (Origin), Lephalale Shoprite (Lephalale Rural) (Destination) GPGJMC (LETA)1804A1(1000Z3520AOK10140013)FROM JOHANNESBURG KING GEORGE TEMPORARY TAXI RANK LOAD, TURN RIHGT INTO SMITH STREET, PROCEED STRAIGHT AND JOIN CHARLTON STREET, PROCEED AND JOIN BETH-RAMS STREET. TURN LEFT AND JOIN BEZUIDENHOUT, PROCEED AND JOIN KITCHENER STREET, PROCEED TO BROADWAY ROAD, PROCEED AND JOIN R24 TO OR TAMBO AIRPORT, PROCEED AND JOIN R21 TO PRETORIA, OFF RAMP TO M87, TURN RIGHT INTO TEMBISA SOUTH, TURN RIGHT TO M57 TO OAKMOOR, TURN LEFT TO M18, TURN LEFT INTO IMBISA STREET TO AOKMOOR TAXI RANK OFFLOAD AND LOAD, BACK TO M18, TURN LEFT INTO R57, TURN RIGHT INTO R562 TO TURN LE TO R21 TO PRETORIA, OFF RAMP AND PROCEED TO R33 ROADS OFFLOAD , PROCEED INTO MABATLANE TOWN OFFLOAD, PROCEED AND TURN RIGHT INTO R517 TURN RIGHT INTO R510, TURN LEFT INTO PIKA STREET IN LEPHALALE, TURN RIGHT INTO HENDRICK STREET, TURN LEFT INTO SHOPRITE TAXI RANK OFFLOAD AND BACK TO R510, TURN RIGHT TO R572, TURN LEFT TO N11 PROCEED TO GROBLESBRIDGE TAXI RANK LOAD AND OFFLOAD..

BACK THE SAME ROOUTE TO JOHANNESBURG

7.1.1.4. Johannesburg Taxi Rank (Origin), Lephalale Shoprite (Lephalale Rural) (Destination) -GPGJMC(LETA)1804(1000Z3520AOK10140205)FROM JOHANNESBURG KING GEORGE TEMPORARY TAXI RANK LOAD, TURN RIHGT INTO WOLMARANS STREET, ON RAMP INTO M1 NORTH, PROCEEED STRAIHGT INTO POTGIETER STREET, TURN LEFT INTO FISSAGE STREET, TURN RIHGT INTO DF MALAN, PROCEED INTO M1 NORTH, TURN INTO VAN DER HOFF ROAD, THROUGH HERCULES R514 ROAD, PROCEED TO R511 ROAD TO HENDRICK VERWOED AVE, IN BRITZ PROCEED TO R511 AND TURN RIHGT INTO R510 TO THABA ZIMBI OFF LOAD AND BACK TO R510 TO LEPHALALE AND TURN LEFT INTO PIKA STREET, TURN RIHGT INTO HENDRICK STREET, TURN LEFT INTO SHORPRITE TAXI RANK OFFLOAD, BACK TO R510 TURN RIGHT INTO NELSON MANDELA STREET,, TURN LEFT TO STEENBOKPAN, PROCEED AND RIHGT INTO STEENBOKPAN TAXI RANK OFFLOAD AND LOAD, PROCEED TO STOKPOORT OFFLOAD AND LOAD AND RETURN BACK THE SAME ROUTE AND OFFLOAD AT BRITZ TAXI RANK, PROCEED STRAIHGT AND OFFLOAD AT BOSMAN DAIRY TAXI RANK, TURN LEFT INTO JACOB MARE, TURN LEFT TO M1 SOUTH TO JOHANNESBURG KING GEORGE TEMPORARY ALLOCATED TAXI RANK OFFLOAD.

1) AOGPGP01272	86 2) JOHN MAJANE SHALANG	3) 36993 KHUTO STREET, MAMELODI EAST,
8	8202275469082	TSHWANE, 0122 MAMELODI AMALGAMATED TAXI
		ASSOCIATION
not available	New OL	5) 1 x 15 (Seating)
6)		Gazette Number: GPGTSHW913 (16 Jul 2019)

7.1.) Proposed List of Routes

7.1.1.) Minibus taxi-type service

7.1.1.1. DENNEBOOM\MAMELODI MAIN TAXI RANK (Origin), PRETORIA CBD (Destination) -GPTSHMATA1901A1(1001MY1001OL00052038)ALTERNATIVE 1. FROM DENNEBOOM STATION MAIN TAXI RANK, PROCEED AND JOIN PRETORIUS STREET, COLBAYN, PROCEED AND TURN LEFT INTO HEMILTON ROAD, TURN RIGHT IN EASLYN STREET, PROCEED TO SUNNYSIDE, JOIN SKINNER STREET, TURN RIGHT VAN DER WALT STRET, PROCEED INTO BLOED STREET, PROCEED TO BLOED STREET MAIN TAXI RANK, OFFLOAD ONLY,

RETURN ROUTE:

FROM BLOED STREET MAIN TAXI RANK, TURN RIGHT INTO BOOM STREET, TURN RIGHT INTO PRINSLOO STREET, LOAD, PROCEED AND TURN LEFT INTO SCHOEMAN STREET, PROCEED STRAIGHT INTO N4 EAST, TURN LEFT INTO WATERMEYER STREET, PROCEED STRAIGHT INTO WATLOO ROAD, PROCEED AND TURN

LEFT INTO ZASM STREET, PROCEED AND TURN RIGHT INTO MASAKHANE STREET, PROCEED AND ENTER DENNEBOOM STATION MAIN TAXI RANK. OFFLOAD AND LOAD.

7.1.1.2. DENNEBOOM STATION MAIN TAXI RANK (Origin), BOSMAN STATION TAXI RANK (Destination) -GPTSHMATA1902(1001MY1001K100052041)FROM DENNEBOOM STATION MAIN TAXI RANK, LOAD, PROCEED STRAIGHT INTO MASAKHANE ROAD, PROCEED STRAIGHT INTO WATLOO ROAD, PROCEED STRAIGHT INTO WATERMEYER ROAD, PROCEED AND TURN RIGHT INTO N4 WEST, PROCEED STRAIGHT INTO PRETORIUS STREET, PROCEED AND TURN LEFT INTO GORDON ROAD, LOAD AND OFFLOAD, PROCEED AND TURN RIGHT INTO DUNCAN STREET, OFFLOAD ONLY, PROCEED AND TURN RIGHT INTO LYNWOOD ROAD, LOAD AND OFFLOAD, PROCEED AND TURN RIGHT INTO PARK STREET, OFFLOAD, PROCEED AND PASS LOFTUS STADIUM, PROCEED AND TURN LEFT INTO ANDRIES STREET OFFLOAD PROCEED AND TURN RIGHT INTO BOSMAN STATION MAIN TAXI RANK, LOAD AND OFFLOAD.

RETURN USING SAME ROUTE:

7.1.1.3. DENNEBOOM STATION MAIN TAXI RANK (Origin), PRETORIA BLOED STREET MAIN TAXI RANK (Destination) -GPTSHMATA1901(1001MY1001OL00052037)FROM DENNEBOOM/MAMELODI EAST TAXI RANK, LOAD, TURN LEFT INTO TSAMAYA ROAD,PROCEED TO WATLOO ROAD, TURN RIGHT INTO OLD PRETORIA ROAD, PROCEED INTO CHURCH STREET, PROCEED AND TURN LEFT INTO PRINSLOO STREET,TURN RIGHT INTO PRETORIUS STREET, TURN RIGHT INTO VANDER WALT STREET, PROCEED AND TURN RIGHT INTO BLOED STREET TAXI RANK, OFFLOAD AND LOAD. OFFLOAD AND LOAD ALL THE WAY.

RETURN ROUTE:

FROM BLOED STREET MAIN TAXI RANK, LOAD, TURN RIGHT INTO PRINSLOO STREET, PROCEED AND TURN LEFT INTO VERMELEUN STREET, PROCEED INTO CHURCH STREET, PROCEED TO OLD PRETORIA ROAD, PROCEED AND TURN LEFT INTO WATLOO ROAD, TURN INTO ZASM STREET, TURN INTO MASAKHANE ROAD, PROCEED AND ENTER DENNEBOOM/ MAMELODI EAST TAXI RANK, OFFLOAD AND LOAD ALL THE WAY.

7.1.1.4. DENNEBOOM/MAMELODI EAST TAXI RANK (Origin), MARABASTAD VIA GEZINA/SOUTPAN/CHAMBELIN (Destination) - GPTSHMATA1903(1001MY1001IF00052042)(A) FROM DENNEBOOM TAXI RANK, LOAD, TURN LEFT INTO TSAMAYA ROAD, PROCEED TO STORMVEOL ROAD, PROCEED TO MICHAEL BRINK STREET, TURN LEFT INTO D.F. MALAN, TURN RIGHT INTO H.F VERWOED DRIVE, PROCEED AND TURN RIGHT INTO DR SALVAGE ROAD, PROCEED TURN LEFT INTO BLOED STREET, PROCEED TURN RIGHT INTO JERUSALEM STREET, PROCEED AND ENTER JERUSALEM TAXI RANK, OFFLOAD AND LOAD ALL THE WAY.

RETURN ROUTE:

FROM JERUSALEM TAXI RANK, LOAD, PROCEED TO BOOM STREET, PROCEED AND TURN LEFT INTO DR SALVAGE STREET, PROCEED AND TURN LEFT INTO VOORTREKKER ROAD, PROCEED TURN RIGHT INTO FREDERIKA STREET, PROCEED AND STURN RIGHT INTO FRATES STREET, PROCED AND TURN LEFT INTO MICHAEL BRIK, PROCEED TO STORMVOEL ROAD, PROCEED AND TURN RIGHT INTO MASAKHANE ROAD, PROCEED AND TURN RIGHT INTO ZASM STREET, TURN RIGHT INTO MASAKHANE STREET, PROCEED AND ENTER DENNEBOOM TAXI RANK, OFFLOAD AND LOAD ALL THE WAY.

7.1.1.5. DENNEBOOM/MAMELODI EAST TAXI RANK (Origin), MARABASTAD VIA GEZINA/SOUTPAN/CHAMBELIN (Destination) - GPTSHMATA1903A1(1001MY1001IF00052044)FROM DENNEBOOM TAXI RANK, LOAD, TURN LEFT INTO TSAMAYA ROAD, PROCEED TO STORMVOEL, PROCEED AND TURN LEFT INTO SOUTPAN ROAD, PROCEED TO BLOED STREET, OFFLOAD ONLY, TURN RIGHT INTO JERUSALEM STREET, PROCEED AND ENTER JERUSALEM TAXI RANK, OFFLOAD AND LOAD ALL THE WAY.

RETURN ROUTE:

FROM JERUSALEM TAXI RANK, LOAD, TURN RIGHT INTO BOOM STREET, PROCEED TO DR SALVAGE, PROCEED TO SOUTPAN ROAD, PROCEED AND TURN LEFT INTO SOUTPAN, PROCEED INTO MICHAEL BRINK, PROCEED TO STORMVOEL, PROCEED TO MASAKHANE ROAD, PROCEED AND TURN RIGHT INTO ZASM STREET, TURN RIGHT INTO MASAKHANE STREET, PROCEED AND ENTER DENNEBOOM TAXI RANK, OFFLOAD AND LOAD ALL THE WAY.

7.1.1.6. DENNEBOOM/MAMELODI EAST TAXI RANK (Origin), MARABASTAD VIA GEZINA/SOUTPAN/CHAMBELIN (Destination) - GPTSHMATA1903A2(1001MY1001IF00052045)FROM DENNEBOOM TAXI RANK, TURN RIGHT INTO TSAMAYA ROAD, PROCEED TO STORMVOEL ROAD,PROCEED TO MICHAEL BRINK, TURN LEFT INTO CHAMBERLIAN ROAD, PROCEED TURN RIGHT INTO SOUTPAN ROAD,PROCEED TO BLOED STREET, OFFLOAD ONLY, TURN RIGHT INTO JERUSALEM STREET, PROCEED AND ENTER JERUSALEM TAXI RANK, OFFLOAD AND LOAD ALL THE WAY.

RETURN ROUTE:

FROM JERUSALEM TAXI RANK, LOAD, TURN RIGHT INTO BOOM STREET, PROCEED TO DR SALVAGE, PROCEED TO SOUTPAN ROAD, PROCEED AND TURN LEFT INTO SOUTPAN, PROCEED TO STORMVOEL,

PROCEED TO MASAKHANE ROAD, PROCEED AND TURN RIGHT INTO ZASM STREET, TURN RIGHT INTO MASAKHANE STREET, PROCEED AND ENTER DENNEBOOM TAXI RANK, OFFLOAD AND LOAD ALL THE WAY

7.1.1.7. DENNEBOOM/MAMELODI EAST TAXI RANK (Origin), MARABASTAD VIA GEZINA/SOUTPAN/CHAMBELIN (Destination) - GPTSHMATA1903A3(1001MY1001IF00052051)FROM MAMELODI EAST TAXI RANK, LOAD, TURN LEFT INTO TSAMAYA ROAD, TURN RIGHT INTO CROSS ROAD, PROCEED INTO LEDWABA STREET, PROCEED INTO SIBANDA STREET, TURN RIGHT INTO TSAMAYA ROAD, PASS DENNEBOOM TAXI RANK, PROCEED TO STORMVEOL ROAD, PROCEED TO MICHAEL BRINK STREET, TURN LEFT INTO D.F. MALAN, TURN RIGHT INTO H.F VERWOED DRIVE, PROCEED AND TURN RIGHT INTO DR SALVAGE ROAD, PROCEED TURN LEFT INTO BLOED STREET, PROCEED TURN RIGHT INTO JERUSALEM STREET, PROCEED AND ENTER JERUSALEM TAXI RANK, OFFLOAD AND LOAD ALL THE WAY.

RETURN ROUTE:

FROM JERUSALEM TAXI RANK, LOAD, PROCEED TO BOOM STREET, PROCEED AND TURN LEFT INTO DR SALVAGE STREET, PROCEED AND TURN LEFT INTO VOORTREKKER ROAD, PROCEED TURN RIGHT INTO FREDERIKA STREET, PROCEED AND TURN RIGHT INTO FRATES STREET, PROCEED AND TURN LEFT INTO MICHAEL BRINK, PROCEED TO STORMVOEL ROAD, PROCEED AND TURN RIGHT INTO MASAKHANE ROAD, PROCEED INTO TSAMAYA ROAD, TURN LEFT INTO SIBANDA STREET, TURN RIGHT INTO LEDWABA STREET, PROCEED INTO CROSS ROAD, PROCEED AND TURN LEFT INTO TSAMAYA ROAD, PROCEED AND ENTER MAMELODI EAST TAXI RANK, OFFLOAD AND ALL THE WAY.

7.1.1.8. DENNEBOOM/MAMELODI EAST TAXI RANK (Origin), MARABASTAD VIA GEZINA/SOUTPAN/CHAMBELIN (Destination) - GPTSHMATA1903A4(1001MY1001IF00052052)FROM MAMELODI EAST TAXI RANK, LOAD, TURN LEFT INTO TSAMAYA ROAD, TURN RIGHT INTO CROSS ROAD, PROCEED INTO LEDWABA STREET, PROCEED INTO SIBANDA STREET, TURN RIGHT INTO TSAMAYA ROAD, PASS DENNEBOOM TAXI RANK, PROCEED TO STORMVEOL ROAD, TURN LEFT INTO SOUTPAN ROAD, PROCEED TO DR SALVAGE ROAD, PROCEED STRAIGHT INTO BLOED STREET, OFFLOAD AND LOAD, PROCEED AND TURN RIGHT INTO JERUSALEM STREET, PROCEED AND ENTER MARABASTAD MAIN TAXI RANK, OFFLOAD AND LOAD.

RETURN USING SAME ROUTE

7.1.1.9. NELLMAPIUS TAXI RANK (Origin), MARABASTAD\JERUSELEM TAXI RANK (Destination) -GPTSHMATA1904(1000PO1001IF00052069)FROM NELLMAPIUS TOWNSHIP MAIN TAXI RANK, LOAD, PROCEED TO ALWYN STREET, TURN RIGHT INTO OLD PRETORIA STREET,TURN RIGHT INTO HANS STRYDOM, TURN RIGHT INTO N4 WEST ,PROCEED TO PRETORIUS STREET, PROCEED AND TURN RIGHT INTO BOSMAN STREET,PROCEED TURN LEFT INTO BLOEDSTREET, PROCEED TURN RIGHT INTO JERUSALEM STREET, PROCEED AND ENTER JERUSALEM TAXI RANK, OFFLOAD AND LOAD.

RETURN ROUTE:

FROM JERUSALEM TAXI RANK, LOAD, PROCEED TO BOOM STREET, PROCEED AND TURN RIGHTY INTO ANDRIES STREET, PROCEED AND TUR NLEFT INTO SCHOEMAN STREET, PROCEED TO N2 EAST, PROCEED, TURN HANS STRYDOM STREET, PROCEED AND TURN LEFT INTO OLD PRETORIA ROAD, PROCEED AND TURN ALWYN STREET, PROCEED AND ENTER NELLMAPIUS TOWN, OFFLAOD AND LOAD ALL THE WAY.

7.1.1.1 NELLMAPIUS MAIN TAXI RANK (Origin), PRINSLOO TEMPORARY ALLOCATED TAXI RANK (Destination) -GPTSHMATA1905(1000PN1000LT00052070)FROM NELLMAPIUS MAIN TAXI RANK, LOAD, PROCEED TO ALWYN STREET, TURN RIGHT INTO OLD PRETORIA ROAD, PROCEED TO CHURCH STREET, PROCEED AND TUR NLEFT IJNTO PRINSLOO STREET, TURN RIGHT INTO PRETORIA STREET, PROCEED AND TURN RIGHT INTO VANDERWALT STREET, PROCEED TO BLOED TAXI RANK, OFFLOAD, PROCEED AND TURN RIGHT INTO BOOM STREET, PROCEED INTO PRINSLOO STREET, AND ENTER PRINSLOO STREET TEMPORARY RANK, OFFLOAD AND LOAD ALL THE WAY.

RETURN ROUTE:

FROM PRINSLOO STREET TEMPORARY TAXI RANK, LOAD, PROCEED AND TURN LEFT INTO CHURCH STREET, PROCEED TO OLD PRETORIA ROAD, PROCEED AND TURN LEFT INTO ALWYN STREET, AND ENTER NELLMAPIUS TAXI RANK, OFFLOAD AND LOAD ALL THE WAY.

7.1.1.1 NELLMAPIUS MAIN TAXI RANK (Origin), BOSMAN STATION TAXI RANK (Destination) -GPTSHMATA1906(1000PN10012J00052071)FROM NELLMAPIUS TAXI RANK, LOAD, PROCEED TO ALWYN STREET, TURN LEFT INTO LESEDI STREET, PROCEED TO OLD PRETORIA ROAD, TURN LEFT INTO SIMON VERMOTEN, PROCEED AND TURN RIGHT INTO N4, PROCEED TO PRETORIUS STREET, TURN LEFT INTO PAUL KRUGER STREET,TURN RIGHT INTO SCHIDING STREET,PROCEED TO BOSMAN STATION, OFFLOAD,

RETURN BY TURNING RIGHT INTO JACOB MAREE STREET, TURN RIGHT INTO SCHOEMAN STREET, BACK 82

INTO N4 EAST, PROCEED TURN LEFT INTO SIMON VERMOTEN, PROCEED AND TURN RIGHT INTO OLD PRETORIA ROAD, PROCEED AND ENTER NELLMAPIUS TAXI RANK, OFFLOAD AND LOAD ALL THE WAY.

7.1.1.1 NELLMAPIUS MAIN TAXI RANK (Origin), PRETORIA BLOED STREET MAIN TAXI RANK (Destination) -GPTSHMATA1907(1000PN10010L00052072)FROM NELLMIPIUS TAXI RANK, LOAD, PROCEED INTO ALWYN STREET, TURN RIGHT INTO OLD PRETORIA ROAD, PROCEED AND TURN LEFT INTO WATERMEYER ROAD, PROCEED AND TURN RIGHT INTO N4 WEST, PROCEED TO PRETORIA STREET, PROCEED AND TURN RIGHT INTO BEATRICE STREET, PROCEEDAND TURN LEFT INTO DR SALVAGE ROAD, PROCEED TO BLOED STREET, OFFLOAD AND LOAD ALL THE WAY.

RETURN ROUTE:

FROM BLOED STREET, LOAD, TURN RIGHT INTO BOOM STREET, PROCEED AND TURN RIGHT INTO PRINSLOO STREET, PROCEED AND TURN RIGHT INOT PRINSLOO STREET, PROCEED AND TURN LEFT INTO WATERMEYER ROAD, PROCEED AND TURN RIGHT INTO PRETORIA ROAD, PROCEED AND TURN LEFT INTO ALWYN STREET, PROCEED AND ENTER NELLMAPIUS TAXI RANK, OFFLOAD AND LOAD ALL THE WAY.

7.1.1.1 NELLMAPIUS MAIN TAXI RANK (Origin), PRETORIA BLOED STREET MAIN TAXI RANK (Destination) -GPTSHMATA1907A1(1000PN10010L00052073)FROM NELLMIPIUS TAXI RANK, LOAD, PROCEED ALWYN STREET, TURN RIGHT INTO OLD PRETORIA ROAD, PROCEED TRURN RIGHT INTO SILVERTON OAKLAND ROAD, PROCEED TO STORMVOEL ROAD, PROCEED TO MICHAEL BRINK ROAD, PROCEED AND TURN LEFT INTO H.F. VERWOED DRIVE, PROCEED AND TURN RIGHT INTO DOCTOR SAVAGE ROAD, PROCEDD TO BLOED STREET RANK OFFLOAD AND LOAD ALL THE WAY.

RETURN ROUTE:

FROM BLOED STREET TAXI RANK, TURN RIGHT INTO BOOM STREET, PROCEED TO DR SALVAGE ROAD, TURN LEFT INOT VOORTREKKER ROAD, PROCEED TURN RIGHT INTO FREDERIKA STREET, PROCEED AND TURN RIGHT INTO FRATES DRIVE, TURN LEFT INTO MICHAEL BRINK STREET, PROCEED TO STORMVOEL ROAD, PROCEED AND TURN RIGHT INTO SILVERTON AUCKLAND ROAD, PROCEED AND TURN RIGHT INTO PRETORIA ROAD, PROCEED AND TURN LEFT INTO ALWYN ROAD, PROCEED AND ENTER NELLMAPIUS TAXI RANK, OFFLOAD AND LOAD ALL THE WAY.

7.1.1.1 DENNEBOOM STATION MAIN TAXI RANK (Origin), BUFFERZONE/IKAGENG/PHOMOLONG/MAMELODI EXTENSION 6 TEMPORARY ALLOCATED TAXI RANK (Destination) -GPTSHMATA1908(1001MY1000GX00052074)FROM DENNEBOOM STATION MAIN TAXI RANK, LOAD, TURN RIGHT INTO TSAMAYA ROAD PROCEED INTO SERAPENG STREET, PASS MAMELODI DAY HOSPITAL PROCEED ,TURN LEFT INTO MOTIMALENYORA STREET, DROP OFF AND LOAD,PROCEED AND TURN RIGHT INTO POLOMETSI STREET, DROP OFF AND LOAD,TURN RIGHT INTO MOLOKOLOKO STREET DROP OFF AND LOAD ,PROCEED TURN RIGHT INTO HINTER LAND DRIVE,PROCEED AND PASS HANS STRYDOM ROAD, DROP OFF AND LOAD,PROCEED AND CHANGE INTO MOHWELERENG STREET PROCEED UP TO HANS STRYDOM ROAD DROP OFF AND LOAD.

RETURN BACK USING THE SAME ROUTES LOAD.

7.1.1.1 DENNEBOOM STATION MAIN TAXI RANK (Origin), SHELL GARAGE\PHOMOLONG\EXT 6 TEMPORARY ALLOCATED TAXI RANK (Destination) - GPTSHMATA1909(1001MY1000GX00052075)FROM DENNEBOOM STATION MAIN TAXI RANK, LOAD, TURN RIGHT INTO TSAMAYA ROAD PROCEED AND TURN RIGHT INTO HINTER LAND DRIVE PROCEED AND PASS HANS STRYDOM ROAD, DROP OFF AND LOAD,PROCEED AND CHANGE INTO MOHWELERENG STREET PROCEED UP TO HANS STRYDOM ROAD DROP OFF AND LOAD.

RETURN1:

FROM MAHWELERENG TURN LEFT INTO HANS STRYDOM ROAD, PROCEED TURN RIGHT INTO HINTER LAND DRIVE, PROCEED TURN LEFT INTO TSAMAYA ROAD PROCEED TURN LEFT INTO DENNEBOOM MAIN TAXI RANK, DROP OFF AND LOAD.

- 7.1.1.1 DENNEBOOM STATION MAIN TAXI RANK (Origin), LION BRIDGE\MOTIMALENYORA\EXT 4 TEMPORARY ALLOCATED TAXI RANK (Destination) - GPTSHMATA1910(1001MY1001MY00052076)FROM DENNEBOOM STATION MAIN TAXI RANK .TURN RIGHT INTO TSAMAYA ROAD PROCEED AND TURN RIGHT INTO PHIRI STREET PROCEED TURN LEFT INTO HINTER LAND DRIVE PROCEED AND TURN LEFT INTO BROADWAY DRIVE ,PROCEED AND JOIN PHATUDI STREET,PROCEED TURN LEFT INTO TSAMAYA ROAD ,PROCEED NAD TURN LEFT INTO THE DENNEBOOM MAIN TAXI RANK.DROP OFF AND LOAD.
- 7.1.1.1 DENNEBOOM STATION MAIN TAXI RANK (Origin), PHASE 5\RDP\LUSAKA\EXT1\EXT 5 TEMPORARY ALLOACTED TAXI RANK (Destination) - GPTSHMATA1911(1001MY1205RN00052079)FROM DENNEBOOM STATION MAIN TAXI RANK .TURN RIGHT INTO TSAMAYA ROAD PROCEED AND TURN RIGHT INTO SHILOBANE STREET DROP OFF

AND LOAD, PROCEED TURN LEFT INTO HANS STRYDOM ROAD, PROCEED AND TURN RIGHT INTO HECTOR PIETERSON DRIVE DROP OFF AND LOAD.

RETURN BACK USING THE SAME ROUTES.

- 7.1.1.1 DENNEBOOM STATION MAIN TAXI RANK (Origin), MAHUBE\EXT10\EXT17 TEMPORARY ALLOCATED TAXI RANK (Destination) - GPTSHMATA1912(1001MY1000NP00052081)FROM DENNEBOOM STATION MAIN TAXI RANK .TURN RIGHT INTO TSAMAYA ROAD PROCEED AND TURN RIGHT INTO MALULEKE STREET, JOIN HANS STRYDOM,TURN LEFT IN TSAMAYA ROAD PROCEED AND TURN LEFT INTO DENNEBOOM STATION MAIN TAXI RANK.
- 7.1.1.1 DENNEBOOM STATION MAIN TAXI RANK (Origin), SANDS\MASEKO TEMPORARY ALLOCATED TAXI RANK (Destination) - GPTSHMATA1913(1001MY138EEQ00052086)FROM DENNEBOOM STATION MAIN TAXI RANK .TURN RIGHT INTO TSAMAYA ROAD PROCEED AND TURN LEFT INTO DR REBEIRO DRIVE, TURN RIGHT INTO SHABANGU STREET, AND PROCEED PASS MASEKO SHOPPING CENTRE, PROCEED AND JOIN TSOMO STREET, TURN LEFT INTO SIBANDA STREET, DROP OFF AND LOAD PROCEED TO WATERKLOOF STREET.THEN JOIN TSAMAYA ROAD, DROP OFF AND LOAD, THE PROCEED TO DENNEBOOM STATION MAIN TAXI RANK,

RETURN BACK USING THE SAME ROUTES.

7.1.1.2 DENNEBOOM STATION MAIN TAXI RANK (Origin), SANDS\KUBONE TEMPORARY ALLOCATED TAXI RANK (Destination) - GPTSHMATA1914(1001MY138AP600052094)FROM DENNEBOOM STATION MAIN TAXI RANK .TURN LEFT INTO TSAMAYA ROAD ,TURN RIGHT INTO MAKHUBELA STREET,DROP OFF AND LOAD ,JOIN KUBONE STREET,PROCEED INTO H.M PITJE STREET,TURN LEFT INTO TSOMO STREET DROP OFF AND LOAD,PROCEED TO BALEBOGENG CENTRE,DROP OFF AND LOAD.

RETURN BACK USING THE SAME ROUTES.

7.1.1.2 DENNEBOOM STATION MAIN TAXI RANK (Origin), NEW ROAD\B3 TEMPORARY ALLOCATED TAXI RANK (Destination) - GPTSHMATA1915(1001MY13743Y00052095)FROM DENNEBOOM STATION MAIN TAXI RANK LOAD, TURN LEFT INTO TSAMAYA ROAD ,TURN RIGHT INTO MAKHUBELA STREET, DROP OFF AND LOAD,TURN LEFT INTO SHABANGU STREET, DROP OFF AND LOAD, TURN RIGHT INTO SIBANDA STREET, DROP OFF AND LOAD, PROCEED AND TURN RIGHT INTO MASEHLE STREET, DROP OFF AND LOAD, TURN RIGHT INTO KUBONE STREET, DROP OFF AND LOAD,

RETURN

FROM KUBONE STREET, PROCEED INTO MAKHUBELA STREET, DROP OFF AND LOAD, PROCEED AND TURN LEFT INTO TSAMAYA ROAD, DROP OFF AND LOAD, TURN RIGHT INTO DENNEBOOM STATION MAIN TAXI RANK.DROP OFF AND LOAD.

7.1.1.2 DENNEBOOM/MAMELODI EAST TAXI RANK (Origin), WATERKLOOF VIA HYPERAMA (INFORMALTAXI RANK) (Destination) - GPTSHMATA1917(1001MY1205O400052097)FROM DENNEBOOM/MAMELODI EAST TAXI RANK LOAD, PROCEED INTO MASAKHANE ROAD, DROP OFF AND LOAD PROCEED AND JOIN WATLOO ROAD, DROP OFF AND LOAD, PROCEED AND JOIN WATER MEYER STREET, DROP OFF AND LOAD, TURN LEFT INTO GLENWOOD ROAD, DROP OFF AND LOAD PROCEED AND TURN RIGHT INTO INGERSOL ROAD DROP OFF AND LOAD, PROCEED AND JOIN LOIS AVENUE DROP OFF AND LOAD, PROCEED STRAIGHT AND TURN RIGHT INTO HYPERAMA SHOPPING CENTRE DROP OFF AND LOAD.

RETURN BACK THE SAME ROUTE TO DENNEBOOM/ MAMELODI EAST TAXI RANK DROP OFF AND LOAD.

7.1.1.2 DENNEBOOM/MAMELODI EAST TAXI RANK (Origin), WATERKLOOF VIA LYNWOOD ROAD (BROOKLYN SHOPPING CENTRE) (Destination) - GPTSHMATA1918(1001MY1205O400052098)FROM DENNEBOOM/MAMELODI EAST TAXI RANK LOAD, PROCEED INTO MASAKHANE ROAD, PROCEED AND JOIN WATLOO ROAD, PROCEED AND JOIN WATER MEYER ROAD DROP OFF AND LOAD, PROCEED AND JOIN LYNBURG STREET DROP OFF AND LOAD, PROCEED AND TURN LEFT INTO GLENWOOD ROAD DROP OFF AND LOAD, TURN RIGHT INTO LYNWOOD ROAD DROP OFF AND LOAD, PROCEED STRAIGHT AND TURN LEFT INTO DUNCAN ROAD DROP OFF AND LOAD, TURN LEFT INTO CROWN STREET DROP OFF AND LOAD, PROCEED AND TURN RIGHT INTO BROOKLYN SHOPPING CENTRE DROP OFF AND LOAD.

RETURN BACK THE SAME ROUTE, DROP OFF AND LOAD.

7.1.1.2 DENNEBOOM/MAMELODI EAST TAXI RANK (Origin), ERASMUS KLOOF TAXI RANK (Destination) -GPTSHMATA1919(1001MY10011Q00052099)FROM DENNEBOOM/MAMELODI EAST TAXI RANK LOAD, PROCEED INTO MASAKHANE ROAD, TURN LEFT INTO SIMON VER MOOTEN ROAD DROP OFF AND LOAD, PROCEED STRAIGHT AND TURN LEFT INTO LYNWOOD ROAD DROP OFF AND LOAD, TURN RIGHT INTO HANS STRYDOM ROAD DROP OFF AND LOAD, PROCEED AND TURN LEFT INTO DELFY STREET DROP OFF AND LOAD, PROCEED AND TURN RIGHT INTO RUBEN STEIN ROAD DROP OFF AND LOAD, PROCEED STRAIGHT INTO ERASMUS KLOOF TAXI RANK DROP OFF AND LOAD.

RETURN BACK THE SAME ROUTE, AND DROPPING OFF AND LOAD.

7.1.1.2 DENNEBOOM/MAMELODI EAST TAXI RANK (Origin), SILVERLAKE TEMORARY ALLOCATED TAXI RANK (Destination) - GPTSHMATA1920(1001MY1000MM00052112)FROM DENNEBOOM/MAMELODI EAST TAXI RANK LOAD, PROCEED AND JOIN MASAKHANE ROAD, PROCEED AND JOIN SIMON VER MOOTEN ROAD DROP OFF AND LOAD, PROCEED AND TURN LEFT INTO LYNWOOD ROAD DROP OFF AND LOAD, PROCEED AND PASS HANSDRIJDOM ROAD, PROCEED STRAIGHT INTO SILVERLAKE TEMPORARY ALLOCATED TAXI RANK DROP OFF AND LOAD.

RETURN

FROM SILVERLAKE TEMPORARY ALLOCATED TAXI RANK LOAD, PROCEED AND JOIN LYNWOOD ROAD, PROCEED STRAIGHT AND TURN RIGHT INTO SIMON VER MOOTEN ROAD DROP OFF AND LOAD, PROCEED AND JOIN ZASAM STREET DROP OFF AND LOAD, PROCEED AND TURN RIGHT INTO MASAKHANE ROAD, PROCEED INTO DENNEBOOM/MAMELODI EAST TAXI RANK.

7.1.1.2 DENNEBOOM STATION MAIN TAXI RANK (Origin), DENNILTON MAIN TAXI RANK* (Destination) -GPSTH(MATA)1933 (1001MY10020G00170533)FROM DENNEBOOM/ MAMELODI EAST TAXI RANK LOAD, TURN RIGHT INTO TSAMAYA ROAD, PROCEED AND TURN LEFT INTO BAVIAAN ROAD, PROCEED STRAIGHT AND JOIN MOLOTO, PROCEED AND PASS MOLOTO VILLAGE, PROCEED AND TURN LEFT INTO KWAMHLANGA TAXI RANK, OFF LOAD AND RETURN BACK TO MOLOTO ROAD, PROCEED AND TURN RIGHT INTO DENNILTON ROAD, PROCEED AND OFFF LOAD AT MOTHETSI SHOPPING CENTER, PHILADELPHIA HOSPITAL, TURN RIGHT INTO VERINA ROAD, TURN LEFT INTO DENNILTON TAXI RANK, OFFLOAD AND LOAD.

RETURN BACK SAME ROUTE TO DENNEBOOM /MAMELODI EAST TAXI RANK.

7.1.1.2 DENNEBOOM\MAMELODI MAIN TAXI RANK (Origin), CENTURION TAXI RANK (Destination) -

GPTSH(MATA)1935(1001P91001KT00170561)ALTERNATIVE: From N1 turn left into Rigel Avenue, turn right into Rigel Avenue proceed straight and turn left into Nepture street proceed and turn left into Orion street and turn right into Muskejaad street proceed turn right into Cliff street proceed into Skilpal street proceed and turn left into Elephant street proceed and turn left into Cliff street.

Proceed and off rand into Delmas Road turn right into Hans strydom proceed and join M10 Sunderland Ridge turn left into Kruger Avenue turn right into Hofmeyer turn left into Botha Avenue proceed and turn right into M19 Cantonment Road.

Proceed and join Rabie proceed and turn left into Jean Avenue proceed and turn right into Hendrick Verwoed Avenue. Proceed and turn left into Embarkment road proceed and turn right into Gordon Hood and turn left into Heuwel Avenue proceed and turn right into Mike Crawford street proceed into Centurion taxi rank. RETURN ROUTE FROM CENTURION TO MAMELODI

Nellmapius to John Voster.

From Centurion main taxi rank proceed and turn right into South street proceed and turn right into Heuwel street proceed and turn left into John Voster proceed and turn left into Nellmapius road proceed straight pass R21 proceed and turn left into Delmas Road proceed and turn right into N1 north proceed and join N4 proceed and turn left into Water Meyer proceed and join Watloo Road proceed and turn right into Tsamaya Road, proceed and turn right into Denneboom main taxi rank.

7.1.1.2 Silverton (Old Pretoria Rd) (Origin), EASTLYN PLAZA MAIN TAXI RANK (Destination) -GPTSH(MATA)1936(1000PH1001TZ00170565)From Silverton station on Moreleta street proceed straight towards west turn right into Dykor street proceed straight, turn left into Stormvoel street proceed straight turn right into Malgas road and turn left into East Lynn taxi rank. Drop off and load all the way.
B. From Silverton station on Moreleta street towards west proceed straight turn right into Cresswell street proceed turn left into koedoespoort street proceed straight into Baviaanspoort road and turn left into Malgas street and turn left into East Lynn taxi tank. Drop off and load all the way.

7.1.1.2 Silverton (Old Pretoria Rd) (Origin), Silverton (Old Pretoria Rd) (Destination) -GPTSH(MATA)1937(1000PH1000PH00170570)FROM SILVERTON RAILWAY STATION TO AROUND SILVERTON

AREA

From Silverton station on Moreleta street towards west proceed straight turn left into Cresswell street proceed turn right into Pretoria Road proceed straight turn left into Cussonia street proceed straight turn left into Onida street proceed join Fakkel street proceed straight turn left into Moreleta street to Silverton station load and off load. Drop off and load all the way.

B. From Silverton station on Moreleta street toward west into Dykor street proceed straight turn left into Pretoria street

proceed and turn right into Fakkel street proceed and turn left into President street proceed straight turn left into Van wyk street proceed straight turn left into Jansmyn street proceed and turn right into Fountain street proceed turn left into Moreleta street. Proceed up to Silverton station informal taxi rank, drop off and load all the way.

7.1.1.3 DENNEBOOM\MAMELODI MAIN TAXI RANK (Origin), DE LA REY (Lyttleton Manor) (Destination) -GPTSH(MATA)1938(1001P91372YD00170574)ALTERNATIVE

From Denneboom – Simon Ver Mooten turn left proceed – drop and load on corner Hans Strydom (M10) and R104 (Bronkhorstpruit) proceed straight drop and load into Mooiplaas A.H. proceed into Pienaarspoort A.H. area drop and load proceed and turn right on R515 (R25) Kempton park.

Proceed into Bapsfontein A.H. Road. Proceed drop & load in Donkerhoek A.H. area proceed drop/load in Boschkop A.H. area proceed drop/load in Kanana informal settlement area.

Proceed and turn left into R25 drop/load on Rietfontein A.H. area proceed drop/load in Dorstfontein A.H. area proceed drop/load in Vaalbank A.H. area. Proceed and turn left into Dela Ray street proceed turn right into Lamhan street informal taxi rank.

Return the same route drop off and load all the way.

RETURN ROUTE

From Onbekend informal taxi rank proceed straight on R25 Bronkhorstpruit Road proceed and pass corner M6 and R25 informal taxi rank proceed on R25 north and turn left into R515 (R25) proceed and turn left into R104 proceed and turn right into Hans Strydom proceed into Mamelodi East taxi rank drop off and load all the way.

7.1.1.3 DENNEBOOM/MAMELODI EAST TAXI RANK (Origin), SOSHANGUVE (SOSHANGUVE) (Destination) -

GPTSH(MATA)1936A(1001QA1000MW00170899)From Denneboom Taxi Rank in Mamelodi via Stormvoel Road into N1 High way join to Bakwena Platinum Road- join Mabopane High Way (R80) – join Commissioner Street- proceed and turn right into Buitekant Street – proceed and turn left into Rietgat Taxi Rank and back to Mamelodi using the same route off loading only.

From Rietgat Taxi rank in Soshanguve- turn right into Buitekant Street- proceed into Commissioner Street – join Mabopane High Way (R80) join Bakwena Platinum Road join N1 High Way into Stormvoel Road turn right into Denneboom Taxi rank off loading only and return back to Soshanguve using the same route. ALTERNATIVE ROUTE

From Denneboom Taxi Rank in Mamelodi turn left into Stormvoel road, proceed with Stormvoel road, turn right into N1 Pietersburg High Way proceed and turn left into Walmanstal R163 road proceed and turn right into Hammanskraal R101 road, turn right into Rooival R101 road proceed and turn right into Soutpans M35 road, proceed and turn left into Soshanguve road and turn right into Commissioner road proceed and turn right into Buitekant Street proceed and turn left into Rietgat Taxi Rank in Soshanguve and return using the same route(back to denneboom taxi rank) in Mamelodi.

- 7.1.1.3 MAMELODI EAST TEMPORARY ALLOCATED TAXI RANK (Origin), ROSSLYN MAIN TAXI RANK (Destination) -GPTSH(MATA)1931A1(10024D1001Q600170903)From Mamelodi East informal Taxi Rank join Baviaan Road proceed and turn left into Zambezi/ cullinan Road proceed, drop and load at Baviaanspoort, kameeldrift, Zambezi Shopping mall, kolonade, Sinoville proceed and turn right into Lavender road, turn left into Onderstepoort, proceed and pass Akasia proceed and join Brits Road proceed and join Rosslyn road proceed and turn left into Rosslyn Shopping Centre proceed and turn left into Rosslyn Taxi Rank drop and load all the way.
- 7.1.1.3 DENNEBOOM STATION MAIN TAXI RANK (Origin), Ga-Kgapane (Duiwelskloof) (Destination) -GPTSH(MATA)1939(1001MY1208Q810278267)DENNEBOOM /MAMELODI EAST TAXI RANK. GA-KGAPANE MAIN TAXI RANK FROM DENNEBOOM/MAMELODI EAST TAXI RANK, LOAD, TURN LEFT INTO TSAMAYA ROAD, PROCEED STRAIGHT AND JOIN STORMVOEL ROAD, TURN RIGHT INTO N1 NORTH, OFFRAMP INTO TZANEEN ROAD, PROCEED AND PASS PIETERSBURG, TURN RIGHT INTO SOLOMON DALE ROAD, PROCEED AND PASS MOEKETSI RAILWAY STATION, JOIN DUIWELKLOOF ROAD, TURN LEFT INTO MODJADJI DRIVE , TURN LEFT INTO GA-KGAPANE MAIN TAXI RANK. OFF-LOAD AND LOAD. RETURN BACK SAME ROUTE TO DENNEBOOM /MAMELODI EAST TAXI RANK.
- 7.1.1.3 DENNEBOOM/MAMELODI EAST TAXI RANK (Origin), SILVERLAKE TEMORARY ALLOCATED TAXI RANK (Destination) - GPTSHMATA1920A1(1001MY1000MM00052113)FROM DENNEBOOM/MAMELODI EAST TAXI RANK LOAD, PROCEED INTO MASAKHANE ROAD, PROCEED AND JOIN SIMON VER MOOTEN ROAD DROP OFF AND LOAD, PROCEED AND TURN LEFT INTO OLD PRETORIA ROAD DROP OFF AND LOAD, PROCEED AND TURN RIGHT INTO LIBERTAS ROAD DROP OFF AND LOAD, PROCEED AND TURN LEFT INTO STELLENBERG ROAD DROP OFF AND LOAD, PROCEED AND PASS HANSDRIJDOM ROAD, PROCEED INTO TRADE CENTRE DROP OFF AND LOAD.

RETURN BACK THE SAME ROUTE, DROP OFF AND LOAD.

7.1.1.3 DENNEBOOM/MAMELODI EAST TAXI RANK (Origin), CONSTANTIA PARK TEMPORARY ALLOCATED TAXI RANK (Destination) - GPTSHMATA1921(1001MY1205OE00052114)FROM DENNEBOOM/MAMELODI EAST TAXI RANK LOAD, PROCEED AND JOIN MASAKHANE ROAD, PROCEED AND JOIN SIMON VER MOOTEN ROAD DROP OFF AND LOAD, PROCEED AND TURN RIGHT INTO LYNWOOD ROAD DROP OFF AND LOAD, PROCEED AND TURN LEFT INTO GENERAL LOUIS BOTHA AVENUE DROP OFF AND LOAD, PROCEED STRAIGHT AND TURN LEFT INTO ATTER BURY ROAD DROP OFF AND LOAD, PROCEED TURN RIGHT INTO JAQUELINE STREET DROP OFF AND LOAD, PROCEED TURN LEFT INTO SERENE STREET DROP OFF AND LOAD, PROCEED AND TURN RIGHT INTO JAQUELINE STREET DROP OFF AND LOAD, PROCEED TURN

DROP OFF AND LOAD, PROCEED AND TURN LEFT INTO DUVERNOY STREET DROP OFF AND LOAD, PROCEED STRAIGHT INTO CONSTANTIA PARK TEMPORARY ALLOCATED TAXI RANK DROP OFF AND LOAD.

RETURN BACK THE SAME ROUTE, DROP OFF AND LOAD.

7.1.1.3 DENNEBOOM/MAMELODI EAST TAXI RANK (Origin), ELARDUSPARK VIA MORELETA PARK TEMPORARY ALLOCATED TAXI RANK (Destination) - GPTSHMATA1922(1001MY1205MT00052115)FROM DENNEBOOM/MAMELODI EAST TAXI RANK LOAD, PROCEED AND JOIN MASAKHANE ROAD, PROCEED AND JOIN WATLOO ROAD, PROCEED AND JOIN WATER MEYER STREET DROP OFF AND LOAD, PROCEED AND TURN RIGHT INTO CUSSONIA STREET DROP OFF AND LOAD, PROCEED AND TURN LEFT INTO MEIRING NAUDE STREET DROP OFF AND LOAD, PROCEED AND CROSS LYNWOOD ROAD, PROCEED STRAIGHT INTO N1 SOUTH, PROCEED STRIAGHT AND TURN LEFT INTO DELMAS OFF RAMP, TURN RIGHT INTO ELARDUS PARK SHOPPING CENTRE DROP OFF AND LOAD.

RETURN BACK THE SAME ROUTE, DROP OFF AND LOAD.

7.1.1.3 DENNEBOOM/MAMELODI EAST TAXI RANK (Origin), WOODLOANDS/MORELETA EAST TEMPORARY ALLOCATED TAXI RANK (Destination) - GPTSHMATA1923(1001MY1205MW00052116)FROM DENNEBOOM/MAMELODI EAST TAXI RANK LOAD, PROCEED AND JOIN MASAKHANE ROAD, TURN LEFT INTO SIMON VER MOOTEN ROAD DROP OFF AND LOAD, PROCEED AND TURN LEFT INTO OLD PRETORIA ROAD DROP OFF AND LOAD, PROCEED TURN RIGHT INTO LIBERTAS ROAD DROP OFF AND LOAD, PROCEED TURN LEFT INTO STELLENBERG AVENUE DROP OFF AND LOAD, PROCEED AND TURN RIGHT INTO HANS STRYDOM ROAD DROP OFF AND LOAD, PROCEED AND TURN LEFT INTO OLYMPUS DRIVE DROP OFF AND LOAD, PROCEED AND JOIN DEVILLE BOIS MARVIL DRIVE DROP OFF AND LOAD, PROCEED AND PROCEED AND PROCEED BOULEVARD AND GOLF COURT DROP OFF AND LOAD, PROCEED STRAIGHT UPTO OLIVEWOOD CENTRE DROP OFF AND LOAD, PROCEED STRAIGHT UPTO ELARDUS PARK SHOPPING CENTRE DROP OFF AND LOAD.

RETURN BACK THE SAME ROUTE, DROP OFF AND LOAD.

7.1.1.3 DENNEBOOM/MAMELODI EAST TAXI RANK (Origin), ONBEKEND/WELBEKEND TEMPORARY ALLOCATED TAXI RANK (Destination) - GPTSHMATA1924(1001MY1205UD00052118)FROM DENNEBOOM/MAMELODI EAST TAXI RANK LOAD, PROCEED AND JOIN MASAKHANE ROAD, PROCEED AND JOIN SIMON VER MOOTEN ROAD DROP OFF AND LOAD, PROCEED AND TURN LEFT INTO LYWOOD ROAD DROP OFF AND LOAD, PROCEED AND TURN RIGHT INTO HANS STRYDOM ROAD DROP OFF AND LOAD, PROCEED AND TURN LEFT INTO GARSFONTEIN ROAD DROP OFF AND LOAD, PROCEED AND PASS PRETORIA EAST HOSPITAL DROP OFF AND LOAD, PASS WOODLANDS BOULEVARD, MOOIKLOOF, RIETFONTIEN, GROOTFONTEIN, TIERPOORT, PROCEED AND TURN LEFT INTO R25 TO BRONKHORSPRUIT, PROCEED AND TURN LEFT INTO M6(LYNWOOD ROAD) DROP OFF AND LOAD.

RETURN BACK THE SAME ROUTE, DROP OFF AND LOAD.

7.1.1.3 DENNEBOOM/MAMELODI EAST TAXI RANK (Origin), BROOKLYN TAXI RANK (Destination) -GPTSHMATA1925(1001MY1000L300052119)FROM DENNEBOOM/MAMELODI EAST TAXI RANK LOAD, PROCEED AND JOIN MASAKHANE ROAD, PROCEED AND JOIN SIMON VER MOOTEN ROAD DROP OFF AND LOAD, PROCEED AND TURN RIGHT INTO N4, TO PRETORIA, PROCEED AND TURN LEFT INTO GORDON ROAD DROP OFF AND LOAD, PROCEED AND JOIN DUNCAN ROAD DROP OFF AND LOAD, PROCEED UPTO BROOKLYN SHOPPING CENTRE TAXI RANK DROP OFF AND LOAD.

RETURN ROUTE:

FROM BROOKLYN SHOPPING CENTRE TAXI RANK LOAD, PROCEED INTO DUNCAN STREET, PROCEED AND TURN RIGHT INTO LYNWOOD ROAD DROP OFF AND LOAD, PROCEED AND TURN LEFT INTO LYNBURN ROAD DROP OFF AND LOAD, PROCEED TURN RIGHT INTO WATER MEYER STREET DROP OFF AND LOAD, PROCEED AND JOIN WATLOO ROAD, TURN LEFT INTO ZASM ROAD, PROCEED STRAIGHT INTO DENNEBOOM/MAMELODI EAST TAXI RANK.

7.1.1.4 DENNEBOOM/MAMELODI EAST TAXI RANK (Origin), CENTURION TAXI RANK (Destination) -GPTSHMATA1926(1001MY1001KT00052120)FROM DENNEBOOM/MAMELODI EAST MAIN TAXI RANK, LOAD, PROCEED INTO MASAKHANE ROAD, PROCEED INTO WATLOO ROAD, PROCEED INTO WATERMEYER ROAD, PROCEED AND TURN RIGHT INTO N4 WEST, PROCEED ANDD TURN LEFT INTO N1 SOUTH, PROCEED AND OFFRAMP LEFT INTO JOHN VOSTER DRIVE, PROCEED AND TURN RIGHT INTO LENCHEN AVENUE, TURN LEFT INTO SOUTH STREET, TURN LEFT INTO CENTURION MAIN TAXI RANK, OFFLOAD AND LOAD.

RETURN TRIP.

FROM CENTURION MAIN TAXI RANK, LOAD, TURN RIGHT INTO SOUTH STREET, PROCEED AND TURN RIGHT INTO HEUEEL STREET, PROCEED AND TURN LEFT INTO JOHN VOSTER DRIVE, PROCEED AND TURN LEFT INTO N1 NORTH, PROCEED AND TURN LEFT INTO N4 EAST, PROCEED AND TURN LEFT INTO WATERMEYER

ROAD, PROCEED AINTO WATLOO ROAD, TURN LEFT INTO ZASM STREET, PROCEED AND TURN RIGHT INTO MASAKHANE ROAD, PROCEED AND ENTER DENNEBOOM STATION MAIN TAXI RANK, OFFLOAD AND LOAD,

7.1.1.4 DENNEBOOM/MAMELODI EAST TAXI RANK (Origin), MIDRAND/ALEXANDRA/SANDTON CITY (Destination) -GPTSHMATA1927(1001MY1001KO10052121)FROM DENNEBOOM/MAMELODI EAST MAIN TAXI RANK, LOAD, PROCEED INTO MASAKHANE ROAD, PROCEED INTO WATLOO ROAD, PROCEED STRAIGHT INTO WATERMEYER ROAD, PROCEED AND TURN RIGHT INTO N4 WEST, PROCEED AND TURN LEFT N1 SOUTH, PROCEED AND PASS CENTURION, PROCEED TURN LEFT INTO OLD JOHANNESBURG ROAD, PROCEED AND TURN RIGHT INTO BRAKFONTEIN ROAD, PROCEED AND TURN LEFT INTO OLD JOHANNESBURG ROAD. PROCEED AND TURN RIGHT INTO R562 WEST, TURN LEFT INTO NOORDWYK LEYER ROAD, PLROCEED AND TURN LEFT INTO VODACOM BOULEVARD, OFFLOAD ONLY, TURN BACK INTO BOULEVARD ROAD, PROCEED AND TURN LEFT INTO NOORDWYK LEYER ROAD, PROCEED AND TURN LEFT INTO NEW ROAD AVENUE, PROCEED AND TURN RIGHT INTO OLD PRETORIA MAIN ROAD, PROCEED AND TURN LEFT INTO SUID STREET, PROCEED INTO MIDRAND TAXI RANK, OFFLOAD ONLY, TURN RIGHT INTO SUID STREET, TURN LEFT INTO OLD PRETORIA MAIN ROAD, PROCEED AND TURN RIGHT INTO ALLENDALE ROAD, TURN LEFT MI SOUTH, PROCEED AND OFFRAMP LEFT INTO WOODMEAD ROAD, PROCEED AND TURN LEFT INTO WOODMEAD DRIVE, PROCEED AND TURN RIGHT INTO PRETORIA MAIN ROAD, PROCEED AND TURN LEFT INTO WATT AVENUE, PROCEED AND TURN LEFT INTO THIRD AVENUE, PROCEED INTO ALEXANDER MAIN TAXI RANK, OFFLOAD ONLY, PROCEED AND TURN RIGHT INTO THIRD AVENUE, PROCEED AND TURN LEFT INTO OLD PRETORIA MAIN ROAD, PROCEED AND TURN RIGHT INTO M85 (ARTRIGHT DRIVE), PROCEED AND TURN LEFT INTO KATHERINE AVENUE, TURN RIGHT SANDTON CITY MAIN TAXI RANK, OFFLOAD AND LOAD.

RETURN BACK USING SAME ROUTE.

7.1.1.4 DENNEBOOM/MAMELODI EAST TAXI RANK (Origin), HAMMANSKRAAL/KOPANONG MAIN TAXI RANK (Destination) - GPTSHMATA1928(1001MY1001N100052122)FROM DENNEBOOM STATION MAIN TAXI RANK, LOAD, TURN LEFT INTO TSAMAYA ROAD, PROCEED STRAIGHT INTO STORMVOEL STREET, PROCEED AND TURN RIGHT INTO N1 NORTH, PROCEED TURN LEFT AT WALLMANSTHAL OFF RAMP, TURN RIGHT INTO R101 NORTH, PROCEED AND CROSS DOUGLAS ROAD, PROCEED AND TURN LEFT INTO HAMMANSKRAAL/KOPANONG MAIN TAXI RANK.

FROM HAMMANSKRAAL KOPANONG MAIN TAXI RANK, LOAD, TURN RIGHT INTO HERMAN STREET, TURN RIGHT INTO R101, TURN LEFT TOWARDS WALLMANSTHAL ROAD, PROCEED AND TURN RIGHT INTO N1 SOUTH, PROCEED AND TURN LEFT INTO STORMVOEL/MAMELODI OFF RAMP, PROCEED AND TURN LEFT STORMVOEL ROAD, PROCEED AND TURN RIGHT INTO MASAKHANE ROAD, TURN RIGHT INTO ZASM STREET, PROCEE INTO DENNEBOOM MAIN TAXI RANK. OFFLOAD AND LOAD

7.1.1.4 DENNEBOOM STATION MAIN TAXI RANK (Origin), EKANGALA TEMPORARY ALLOCATED TAXI RANK (Destination) - GPTSHMATA1929(1001MY1201D410052123)FROM DENNEBOOM STATION LOAD, TURN RIGHT INTO TSAMAYA ROAD, PROCEED AND TURN LEFT INTO BAVIAAN ROAD,PROCEED AND RIGHT INTO CULLINAN ROAD, PROCEED AND PASS CULLINAN SHOPPING CENTRE, PROCEED AND TURN LEFT INTO BRONKORSPRUIT ROAD, PROCEED AND TURN RIGHT INTO EKANGALA TAXI RANK, OFFLOAD AND LOAD.

RETURN SAME ROUTE

7.1.1.4 DENNEBOOM/MAMELODI EAST TAXI RANK (Origin), WONDERBOOM STATION/WONDERPARK/ROSSLYN (Destination) - GPTSHMATA1931(1001MY1000N800052124)FROM DENNEBOOM/MAMELODI EAST TAXI RANK LOAD, INTO TSAMAYA ROAD PROCEED AND JOIN STORMVOEL PROCEED TURN RIGHT INTO N1 TO PIETERSBURG PROCEED TURN LEFT INTO ZAMBESI DRIVE PROCEED PASS KOLONADE, SINOVILLE PROCEED AND TURN RIGHT INTO LAVENDER ROAD, TURN LEFT INTO ONDERSTEPOORT ROAD TURN LEFT INTO M1 TO PRETORIA PROCEED UPTO WONDERBOOM STATION DROP OFF AND LOAD, TURN RIGHT INTO RACHEL DE BEER STREET PROCEED PASS THERESA PARK DROP OFF, PROCEED ON RACHEL DE BEER, PROCEED AND JOIN BRITS ROAD, CROSS OVER (R80) MABOPANE HIGHWAY TURN RIGHT INTO HEINRICH AVENUE TURN RIGHT INTO WONDERPARK SHOPPING CENTRE DROP OFF AND LOAD, FROM WONDERPARK SHOPPING CENTRE TURN LEFT INTO HEINRICH AVENUE TURN LEFT INTO BRITS ROAD PROCEED AND TURN LEFT INTO R80 MABOPANE HIGHWAY PROCEED UNTIL AT ROSSLYN OFF RAMP TURN LEFT INTO BRITS ROAD PROCEED AND JOIN ROSSLYN ROAD INTO ROSSLYN SHOPPING CENTRE DROP OFF AND LOAD,

RETURN BACK SAME ROUTE TO WONDERBOOM STATION, TURN RIGHT INTO ONDERSTEPOORT ROAD PROCEED AND TURN RIGHT INTO LAVENDER ROAD PROCEED AND TURN LEFT INTO ZAMBESI ROAD PROCEED, PASS SINOVILLE, PASS KOLONADE PROCEED AND TURN RIGHT INTO N1 SOUTH PROCEED AND TURN LEFT INTO STORNVOEL / MAMELODI OFF RAMP PROCEED AND TURN LEFT STORMVOEL ROAD TURN RIGHT INTO MASAKHANE ROAD TURN RIGHT INTO ZASM STREET, TURN RIGHT INTO DENNEBOOM STATION DROP OFF. 7.1.1.4 DENNEBOOM/MAMELODI EAST TAXI RANK (Origin), WONDERBOOM STATION/WONDERPARK/ROSSLYN (Destination) - GPTSHMATA1931A1(1001MY1000N900052125)FROM DENNEBOOM/MAMELODI EAST TAXI RANK LOAD, INTO TSAMAYA ROAD PROCEED AND JOIN STORMVOEL PROCEED TURN RIGHT INTO N1 TO PIETERSBURG PROCEED TURN LEFT INTO ZAMBESI DRIVE PROCEED PASS KOLONADE, SINOVILLE PROCEED AND TURN RIGHT INTO LAVENDER ROAD, TURN LEFT INTO ONDERSTEPOORT, PROCEED AND PASS AKASIA, PROCEED AND JOIN BRITS ROAD PROCEED AND JOIN ROSSELYN ROAD, PROCEED STRAIGHT INTO ROSSLYN TAXI RANK DROP OFF AND LOAD.

RETURN BACK THE SAME ROUTE. DROP OFF AND LOAD.

7.1.1.4 DENNEBOOM/MAMELODI EAST TAXI RANK (Origin), TEMBISA OAKMOOR TAXI RANK (Destination) -GPTSHMATA1932(1001MY1001MK10052126)FROM DENNEBOOM/MAMELODI EAST TAXI RANK LOAD, PROCEED AND JOIN MASAKHANE ROAD, PROCEED AND JOIN WATLOO ROAD, PROCEED AND JOIN WATER MEYER ROAD, TURN RIGHT INTO N4 WEST, PROCEED AND TURN LEFT INTO N1 SOUTH, PROCEED TURN LEFT INTO JAN SMUTS OFF RAMP (R21) PROCEED AND TURN LEFT INTO OLIFANTSFONTEIN OFF RAMP, TURN RIGHT OLD KEMPTON PARK ROAD DROP OFF, PROCEED STRAIGHT AND TURN LEFT INTO OLD KEMPTON PARK DROP OFF ROAD, TURN RIGHT INTO TEMBISA SOUTH ROAD DROP OFF, PROCEED AND TURN LEFT INTO BRIAN MAZIBUKO STREET DROP OFF, PROCEED STRAIGHT INTO TEMBISA OAKMOOR TAXI RANK DROP OFF AND LOAD.

RETURN BACK THE SAME ROUTE.

7.1.1.4 DENNEBOOM/MAMELODI EAST TAXI RANK (Origin), TEMBISA OAKMOOR TAXI RANK (Destination) -GPTSHMATA1932A1(1001MY1001MK10052127)FROM DENNEBOOM/MAMELODI EAST TAXI RANK LOAD, PROCEED AND JOIN MASAKHANE ROAD, PROCEED AND JOIN WATLOO ROAD, PROCEED AND JOIN WATER MEYER ROAD, TURN RIGHT INTO N4 WEST, PROCEED AND TURN LEFT INTO N1 SOUTH, PROCEED TURN LEFT INTO BOTHA AVENUE, DROP OFF AT IRENE STATION, PROCEED AND JOIN IRENE ROAD, PROCEED STRAIGHT UNTIL AT OLIFANTS FONTEIN ROAD DROP OFF, PROCEED AND PASS TEMBISA HOSPITAL DROP OFF, PROCEED AND JOIN BRIAN MAZIBUKO STREET, PROCEED STRAIGHT INTO TEMBISA OAKMOOR TAXI RANK DROP OFF AND LOAD.

RETURN BACK THE SAME ROUTE.

7.1.1.4 DENNEBOOM STATION MAIN TAXI RANK (Origin), NELLMAPIUS\EXT1,2,3,4 (Destination) -GPTSHMATA1916(1001MY1001PO00052312)FROM DENNEBOOM STATION MAIN TAXI RANK .TURN LEFT INTO MASAKHANE ROAD,JOIN SIMON VERMOOTEN ROAD,DROP OFF AND LOAD,TURN LEFT INTO PRETORIA ROAD,TURN LEFT INTO LOV DRIVE AVENUE INTO NELLMAPIUS. DROP OFF AND LOAD.

RETURN BACK THE SAME ROUTES.

7.1.1.4 DENNEBOOM/MAMELODI EAST TAXI RANK (Origin), Cullinan (Oak Ave & R513) (Destination) -GPTSH(MATA)1930(1001QA1000Q210120460)FROM DENNEBOOM/ MAMELODI EAST TAXI RANK LOAD, TURN RIGHT INTO TSAMAYA ROAD, PROCEED AND TURN LEFT INTO BAVIAAN ROAD, PROCEED AND RIGHT INTO CULLINAN ROAD, PROCEED STRAIGHT INTO CULLINAN SHOPPING CENTRE DROP OFF AND LOAD, AND RETURN BACK SAME ROUTE TO DENNEBOOM /MAMELODI EAST TAXI RANK.

1) AOGPGP0127287	2) JOHN ZAKHELE ZWANE 71010560810	085 STAND 19467 EXT 10, SOSHANGUVE, TSHWANE,	
8		0152 SOSHANGUVE LOCAL & LONG DISTANCE	
		TAXI ASSOCIATION	
not available	New OL	5) 1 x 15 (Seating)	
6)		Gazette Number: GPGTSHW913 (16 Jul 2019)	

7.1.) Proposed List of Routes

7.1.1.) Minibus taxi-type service

7.1.1.1. SOSHANGUVE RIETGAT MAIN TAXI RANK (Origin), polokwane pick `n pay taxi rank (Pietersburg) (Destination) -GPTSH(SOLLDTA)3525.INP(1001OK520AJX10119560)FROM RIETGAT TAXI RANK LOAD, TURN LEFT INTO BUITEKANT STREET, TURN RIGHT INTO MASHMAID STREET, PROCEED STRAIGHT AND TURN LEFT INTO OUTLINE ROAD, PROCEED AND TURN RIGHT INTO LUCAS MANGOPE ROAD, PROCEED STRAIGHT UNTIL HAMMANSKRAAL AND TURN RIGHT INTO SAPS COLLEGE ROAD AND TURN RIGHT INTO R101, TURN LEFT

INTO SECOND ROBOTS, PROCEED STRAIGHT AND TURN LEFT INTO N1 NORTH, PROCEED STRAIGHT AND PASS MANZOLE, MANTSOLE, OFF RAMP INTO MOKGOPONG, ON R101, PROCEED STRAIGHT ON MOKOPANE ON THABO MBEKI ROAD, PROCEED STRAIGHT ON R101 UNTIL POLOKWANE TURN LEFT INTO BOK STREET PROCEED STRAIGHT AND TURN RIGHT INTO RISSIK STREET, TURN RIGHT INTO PAUL KRUGER STREET UNTIL POLOKWANE PICK'N PAY TAXI RANK DROP OFF AND LOAD AND RETURN BACK SAME ROUTE TO RIETGAT TAXI RANK.

7.1.1.2. SOSHANGUVE RIETGAT MAIN TAXI RANK (Origin), Giyani Taxi Rank (Destination) -

GPTSH(SOLLDTA)3526.INP(10010K520AJX10119563)FROM RIETGAT TAXI RANK LOAD, TURN TURN LEFT INTO BUITEKANT STREET, TURN RIGHT INTO MASHMAID STREET, PROCEED STRAIGHT AND TURN LEFT INTO OUTLINE ROAD, PROCEED AND TURN RIGHT INTO LUCAS MANGOPE ROAD, PROCEED STRAIGHT UNTIL HAMMANSKRAAL AND TURN RIGHT INTO SAPS COLLEGE ROAD AND TURN RIGHT INTO R101, TURN LEFT INTO SECOND ROBOTS, PROCEED STRAIGHT AND TURN LEFT INTO N1 NORTH, PROCEED STRAIGHT AND PASS MANZOLE, MANTSOLE, OFF RAMP INTO MOKGOPONG, ON R101, PROCEED STRAIGHT ON MOKOPANE ON THABO MBEKI ROAD,PROCEED STRAIGHT ON R101 UNTIL POLOKWANE, PROCEED STRAIGHT IN GROBLER STREET, TURN LEFT INTO MOEKETSI ROAD, PROCEED STRAIGHT INTO MAPALOLE AND PROCEED STRAIGHT INTO MAPAPATI VILLAGE, TURN RIGHT INTO GIYANE TAXI RANK LOFF LOAD AND LOAD AND RETURN BACK SAME ROUTE TO RIETGAT TAXI RANK.

- 7.1.1.3. SOSHANGUVE RIETGAT MAIN TAXI RANK (Origin), Kwamhlanga NU (Kwamahlanga) (Destination) -GPTSH(SOLLDTA)3527(10010K8201D510119564)3527 FROM RIETGAT TAXI RANK LOAD TURN RIGHT INTO BUITEKANT STREET TURN LEFT INTO COMMISIONER TURNLEFT INTO MOPANE ROAD, TURN RIGHT INTO M35 SOUTPAN ROAD, TRUN LEFT INTO ROOIVAAL ROAD, TURN LEFT INTI WARMBATH ROAD, TURN LEFT INTO VAALMASDAL ROAD AND PASS VAALMANSDAL MILITARY BASE, PROCEED STRAIGHT AND TURN RIGHT INTO 573 ROAD MOLOTO ROAD, PROCEED STRAIGHT AND PASS MOLOTO PROCEED AND TURN INTO KWAMHLANGA TAXI RANK FROP OFF AND LOAD AND RETURN BACK SAME ROUTE TO RIETGAT TAXI RANK.
- 7.1.1.4. RIET-GAT TAXI RANK (MABOPANE) (Origin), SOSHANGUVE BLOCK NN (Destination) -GPTSH(SOLLDTA)3512.A1(1001KJ10020200057152)ALTERNATIVE:A1 FROM SOSHANGUVE RIETGAT MAIN TAXI RANK, LOAD, PROCEED STRAIGHT INTO CARAVAN ROAD, OFFLOAD AND LOAD, TURN LEFT BETWEEN BLOCK BB AND DD, OFFLOAD AND LOAD, TURN RIGHT INTO BLOCK DD, OFFLOAD AND LOAD, PROCEED AND MAKE A U-TURN AT END OF ROAD CIRCLE, DROP OFF AND LOAD,

RETURN

FROM BLOCK DD END OF ROAD CIRCLE, PROCEED AND TURN RIGHT BETWEEN BLOCK DD AND BB, OFFLOAD AND LOAD, PROCEED AND TURN LEFT INTO MASHAMAITE GARAGE ROAD, OFFLOAD AND LOAD, PROCEED AND TURN LEFT INTO BUITERKANT STREET, PROCEED AND TURN RIGHT INTO RIETGAT MAIN TAXI RANK, OFFLOAD AND LOAD.

- 7.1.1.5. SOSHANGUVE RIETGAT MAIN TAXI RANK (Origin), polokwane pick 'n pay taxi rank (Pietersburg) (Destination) -GPTSH(SOLLDTA)3525.A1.INP(1001OK520AJX10119561)FROM RIETGAT TAXI RANK LOAD, TURN LEFT INTO BUITEKANT STREET, TURN RIGHT INTO MASHMAID STREET, PROCEED STRAIGHT AND TURN LEFT INTO OUTLINE ROAD, PROCEED AND TURN RIGHT INTO LUCAS MANGOPE ROAD, PROCEED STRAIGHT UNTIL HAMMANSKRAAL, PROCEED STRAIGHT ON LUCAS MANGOPE TURN RIGHT INTO TEMBA SHOPPING COMPLEX AND TURN RIGHT AN DPROCEED STRAIGHT SND TURN LEFT INTO R101, PASS MOKOPONG, PROCEED STRAIGHT ON MOKOPANE ON THABO MBEKI ROAD, PROCEED STRAIGHT ON R101 UNTIL POLOKWANE TURN LEFT INTO BOK STREET PROCEED STRAIGHT AND TURN RIGHT INTO RISSIK STREET, TURN RIGHT INTO PAUL KRUGER STREET UNTIL POLOKWANE PICK'N PAY TAXI RANK DROP OFF AND LOAD AND RETURN BACK SAME ROUTE TO RIETGAT TAXI RANK.
- 7.1.1.6. SOSHANGUVE RIETGAT MAIN TAXI RANK (Origin), polokwane pick 'n pay taxi rank (Pietersburg) (Destination) -GPTSH(SOLLDTA)3525.A2.INP(1001OK520AJX10119562)FROM RIETGAT TAXI RANK LOAD, TURN LEFT INTO BUITEKANT STREET, TURN LEFT INTO COMMISIONER STREET, TURN LEFT INTI MOPANE STREET TUTN LEFT INTO ROOIVAAL ROAD, TURN LEFT INTO BUILT ROAD, TURN LEFT INTO LESHOF ROAD, TURN LEFT INTO WARMBATH ROAD TURN LEFT INTO MARRY HILL ROAD, TURN LEFT INTO N1 NORTH, PROCEED STRAIGHT INTO POLOKWANE PICK'N PAY TAXI RANK AND RETURN BACK SAME ROUTE TO RIETGAT TAXI RANK.
- 7.1.1.7. SOSHANGUVE RIETGAT MAIN TAXI RANK (Origin), SOSHANGUVE BLOCK F, G AND H. (TRANSFER) (Destination) -GPTSH(SOLLDTA)3501(1001OK10020W00056661)FROM RIETGAT MAIN TAXI RANK, LOAD, TURN RIGHT INTO BUITEKANT STREET, TURN LEFT INTO F WEST ROUTE, PROCEED STRAIGHT, TURN LEFT INTO OLD OFFICE ROAD, AT 3 WAY STOP TURN LEFT INTO TOTAL GARAGE ROAD BLOCK F, PROCEED STRAIGHT BETWEEN BLOCK F AND H, PROCEED STRAIGHT PASS FALALA UNTIL ENGEN GARAGE, BLOCK CC. RETURN BACK LOADING AND OFFLOADING, TURN LEFT INTO VILAKAZI ROAD, PROCEED STRAIGHT AND TURN RIGHT INTO COLLEGE ROAD PROCEED STRAIGHT UNTIL TRANSFER. DROP OFF AND LOAD ALONG THE ROUTE.

RETURN BACK THE SAME ROUTE TO RIETGAT MAIN TAXI RANK.

7.1.1.8. SOSHANGUVE RIETGAT MAIN TAXI RANK (Origin), SOSHANGUVE BLOCK F, G AND H. (TRANSFER) (Destination) - GPTSH(SOLLDTA)3501.A1(1001OK10020W00056663)ALTERNATIVE :A1

FROM RIETGAT MAIN TAXI RANK, LOAD, PROCEED STRAIGHT INTO CARAVAN ROAD, TURN RIGHT INTO BLOCK AA, DROP OFF AND LOAD, PROCEED INTO NYATHIKAZI ROAD. DROP OFF AND LOAD, PROCEED AND TURN LEFT INTO BUITEKANT STREET, DROP OFF AND LOAD, TURN LEFT INTO F WEST ROAD, DROP OFF AND LOAD, PROCEED STRAIGHT AND TURN LEFT INTO OLD OFFICE ROAD, AT 3 WAY STOP TURN LEFT INTO TOTAL GARAGE ROAD BLOCK F, PROCEED STRAIGHT BETWEEN BLOCK F AND H, PROCEED STRAIGHT PASS FALALA UNTIL ENGEN GARAGE, BLOCK CC. RETURN BACK LOADING AND OFFLOADING, TURN LEFT INTO VILAKAZI ROAD, PROCEED STRAIGHT AND TURN RIGHT INTO COLLEGE ROAD PROCEED STRAIGHT UNTIL TRANSFER, DROP OFF AND LOAD ALONG THE ROUTE.

7.1.1.9. RIET-GAT TAXI RANK (MABOPANE) (Origin), SOSHANGUVE BLOCK K, L AND M ENDING AT CIRCUIT OFFICE (Destination) - GPTSH(SOLLDTA)3501.A3(1001KJ10020X00056672)ALTERNATIVE:3 FROM RIETGAT MAIN TAXI RANK, LOAD, TURN RIGHT INTO BUITERKANT STREET, PROCEED AND TURN RIGHT INTO BLOCK K, DROP OFF AND LOAD, PROCEED STRAIGHT INTO BLOCK M, DROP OFF AND LOAD, PROCEED UNTIL SOSHANGUVE TSHWANE UNIVERSITY OF TECHNOLOGY, DROP OFF AND LOAD, TURN RIGHT INTO T.U.T ROAD, PROCEED UNTIL CIRCUIT OFFICE, DROP OFF AND LOAD.

RETURN:

FROM CIRUIT OFFICE, LOAD, PROCEED STRAIGHT UNTIL T.U.T MAIN GATE, DROP OFF AND LOAD, PROCEED AND TURN RIGHT INTO PHILLIP ROAD, TURN RIGHT INTO BLOCK V V, PROCEED WITHIN BLOCK V V, TURN RIGHT INTO PHILLIP ROAD, PROCEED UNTIL TRANSFER ROAD, DROP OFF AND LOAD, PROCEED STRAIGHT AND RETURN BACK TO RIERGAT MAIN TAXI RANK.

7.1.1.1 RIET-GAT TAXI RANK (MABOPANE) (Origin), SOSHANGUVE BLOCK K, L AND M ENDING AT CIRCUIT OFFICE (Destination) - GPTSH(SOLLDTA)3501.A4(1001KJ10020X00056674)ALTERNATIVE:A4 FROM RIETGAT MAIN TAXI RANK, LOAD, TURN RIGHT INTO BUITERKANT STREET, PROCEED AND TURN RIGHT UNTIL BLOCK K (POWER STATION) PROCEED WITHIN BLOCK K, PROCEED AND PASS MASHIGO FUNERAL UNDERTAKER, PROCEED TURN RIGHT AT KALALA SHOPPING CENTRE (HILTOP), PROCEED STRAIGHT UNTIL T.JUNCTION AND TURN LEFT INTO T.U.T ROAD, TURN RIGHT AND PROCEED TOWARDS T.U.T MAIN GATE, PROCEED AND TURN LEFT INTO PHILLIP ROAD, DROP OFF AND LOAD, TURN RIGHT INTO BLOCK V V, PROCEED WITHIN BLOCK V V, TURN RIGHT INTO PHILLIP ROAD, PROCEED UNTIL TRANSFER ROAD, DROP OFF AND LOAD,

PROCEED STRAIGHT AND RETURN BACK TO RIERGAT MAIN TAXI RANK.

7.1.1.1 RIET-GAT TAXI RANK (MABOPANE) (Origin), ROSSLYN MAIN TAXI RANK (Destination) -GPTSH(SOLLDTA)3502(1001KJ1001Q600056680)NO INFORMATION ON ARTA FORM FROM REITGAT MAIN TAXI RANK, LOAD, TURN RIGHT INTO BUITERKANT STREET, PROCEED AND PASS COMMISIONER STREET, TURN RIGHT INTO RUTH FIRST STREET, TURN LEFT INTO M17, TURN LEFT INTO M20 (HEBRON ROAD), PROCEED AND TURN RIGHT INTO M20 (ROSSLYN ROAD), TURN RIGHT INTO KITSHOFF STREET, DROP OFF ONLY, TURN LEFT INTO PIET RAUTERNBACH STREET, DROP OFF ONLY, TURN LEFT INTO R566, DROP OFF, TURN RIGHT INTO HARDIE MULLER STREET, DROP OFF, PROCEED AND TURN RIGHT INTO FRANCE DU TOIT STREET, DROP OFF, PROCEED UNTIL BMW FACTORY, DROP OFF, TURN RIGHT INTO COR DELFOS STREET, DROP OFF, TURN RIGHT INTO HENDRIC VAN ECK STREET, DROP OFF, PROCEED AND TURN RIGHT INTO ERNEST OPPENHEIMER STREET, DROP OFF, PROCEED AND TURN RIGHT INTO HILIUM STREET, DROP OFF, PROCEED AND TURN RIGHT INTO M20 (ROSSLYN ROAD), PROCEED AND TURN RIGHT INTO PIET PRETORIUS STREET, PROCEED AND TURN RIGHT INTO ROSSLYN MAIN TAXI RANK, DROP OFF AND LOAD. RETURN

FROM ROSSLYN MAIN TAXI RANK, TURN LEFT INTO PIET PRETORIUS STREET, TURN LEFT INTO M20 ROSSLYN ROAD, PROCEED AND TURN LEFT M20 (HEBRON ROAD), TURN RIGHT INTO M17, PROCEED AND TURN RIGHT INTO RUTH FIRST ROAD, TURN LEFT INTO BUITEKANT STREET, PROCEED STRAIGHT TO RIETGAT MAIN TAXI RANK DROP OFF AND LOAD.

7.1.1.1 RIET-GAT TAXI RANK (MABOPANE) (Origin), AKASIA STATION MAIN TAXI RANK (Destination) -GPTSH(SOLLDTA)3503(1001KJ10020Y00056685)FROM RIETGAT MAIN TAXI RANK, LOAD, TURN RIGHT INTO BUITEKANT STREET, PROCEED AND PASS COMMISIONER STREET, TURN RIGHT INTO RUTH FIRST STREET, TURN LEFT INTO M17, TURN LEFT INTO M20 (HEBRON ROAD), PROCEED AND TURN RIGHT INTO M20 (ROSSLYN ROAD), TURN RIGHT INTO PIET PRETORIUS STREET, PROCEED AND TURN LEFT INTO DE-WAAL STREET, TURN RIGHT INTO DOREEN LAAN STREEET, PROCEED AND TURN LEFT INTO FRED OTTO STREET, PROCEED AND ENTER AKASIA STATION MAIN TAXI RANK, DROP OFF AND LOAD.

RETURN USING SAME ROUTE

7.1.1.1 RIET-GAT TAXI RANK (MABOPANE) (Origin), PRETORIA BLOED STREET RETAIL PARK MAIN TAXI RANK (Destination) - GPTSH(SOLLDTA)3505(1001KJ1001MX00056687)FROM RIETGAT MAIN TAXI RANK, LOAD, TURN RIGHT INTO BUITERKANT STREET, PROCEED AND TURN LEFT INTO COMMISIONER STREET, PROCEED STRAIGHT INTO R80, PROCEED STRAIGHT AND TURN RIGHT INTO DF MALAN ROAD, TURN LEFT INTO BOOM STREET, OFFLOAD, TURN RIGH INTO SCHURBAT STREET, DROP OFF ONLY, TURN LEFT INTO VERMEULEN STREET, DROP OFF, TURN LEFT INTO VAN DER- WALT STREET, DROP OFF ONLY, TURN RIGHT INTO BOOM STREET, DROP OFF, TURN RIGHT INTO PRINSLO STREET, TURN RIGHT INTO BLOED STREET, PROCEED AND TURN RIGHT INTO BLOED STREET RETAIL PARK MAIN TAXI RANK. DROP OFF AND LOAD.

RETURN :

FROM BLOED MAIN TAXI RANK, LOAD, TURN RIGHT INTO BLOED STREET, TURN RIGHT INTO DF MALAN ROAD, TURN LEFT INTO R80, PROCEED STRAIGHT INTO COMMISSIONER STREET, PROCEED AND TURN RIGHT INTO BUITERKANT STREET, PROCEED AND TURN LEFT IINTO RIETGAT MAIN TAXI RANK. DROP OFF.

7.1.1.1 RIET-GAT TAXI RANK (MABOPANE) (Origin), PRETORIA BLOED STREET RETAIL PARK MAIN TAXI RANK (Destination) - GPTSH(SOLLDTA)3505.A1(1001KJ1001MX00056690)A1 ALTERNATIVE:A1 FROM RIETGAT MAIN TAXI RANK, LOAD, TURN RIGHT INTO BUITERKANT STREET, PROCEED AND TURN LEFT INTO COMMISIONER STREET, PROCEED STRAIGHT INTO R80, PROCEED STRAIGHT AND TURN RIGHT INTO DF MALAN ROAD, TURN LEFT INTO BOOM STREET, OFFLOAD, TURN RIGHT INTO SCHUBARD STREET, OFFLOAD, TURN LEFT INTO VERMEULEN STREET, OFFLOAD, TURN LEFT INTO DU TOIT STREET, OFFLOAD, PROCEED AND TURN LEFT INTO BLOED STREET, OFFLOAD, PROCEED AND TURN RIGHT INTO BLOED STREET RETAIL PARK MAIN TAXI RANK, DROP OFF AND LOAD.

RETURN :

FROM BLOED MAIN TAXI RANK, LOAD, TURN RIGHT INTO BLOED STREET, TURN RIGHT INTO DF MALAN ROAD, TURN LEFT INTO R80, PROCEED STRAIGHT INTO COMMISSIONER STREET, PROCEED AND TURN RIGHT INTO BUITERKANT STREET, PROCEED AND TURN LEFT IINTO RIETGAT MAIN TAXI RANK. DROP OFF.

7.1.1.1 RIET-GAT TAXI RANK (MABOPANE) (Origin), WONDERPARK SHOPPING COMPLEX TAXI RANK (Destination) -GPTSH(SOLLDTA)3504(1001KJ1001UM00056697)FROM RIETGAT MAIN TAXI RANK, LOAD, TURN RIGHT INTO BUITEKANT STREET, PROCEED AND PASS COMMISIONER STREET, TURN RIGHT INTO RUTH FIRST STREET, TURN LEFT INTO M17, TURN LEFT INTO M20 (HEBRON ROAD), PROCEED AND TURN RIGHT INTO M20 (ROSSLYN ROAD), TURN RIGHT INTO PIET PRETORIUS STREET, PROCEED AND TURN LEFT INTO DE-WAAL STREET, TURN RIGHT INTO DOREEN LAAN STREEET, TURN LEFT INTO FIRST AVENUE, TURN RIGHT INTO REGINALD LAAN STREET, TURN LEFT INTO DALE LAAN, DROP OFF AND LOAD, PROCEED TO AKASIA MUNICIPALITY OFFICES, OFFLOAD AND LOAD, TURN RIGHT INTO HENDRICK STREET, TURN LEFT INTO WONDERPARK SHOPPING COMPLEX, OFFLOAD AND LOAD.

RETURN BACK USING THE SAME ROUTE.

7.1.1.1 RIET-GAT TAXI RANK (MABOPANE) (Origin), PRETORIA BLOED STREET RETAIL PARK MAIN TAXI RANK (Destination) - GPTSH(SOLLDTA)3505.A4(1001KJ1001MX00056702)ALTERNATIVE:A4 FROM RIETGAT MAIN TAXI RANK, LOAD, TURN RIGHT INTO BUITERKANT STREET, PROCEED AND TURN LEFT INTO COMMISIONER STREET, PROCEED STRAIGHT INTO R80, PROCEED AND TURN RIGHT INTO DF MALAN ROAD, TURN LEFT INTO BOOM STREET, OFFLOAD, PROCEED AND TURN RIGHT INTO PAUL KRUGER, OFFOAD, TURNLEFT INTO VERMEULIN STREET, OFFLOAD, TURN LEFT INTO VANDER WALT STREET, OFFLOAD, TURN RIGHT INTO BOOM STREET, OFFLOAD, TURN RIGHT INTO PRINSLO STREET, PROCEED AND TURN RIGHT INTO BLOED STREET RATEIL PARK MAIN TAXI RANK.

RETURN :

FROM BLOED MAIN TAXI RANK, LOAD, TURN RIGHT INTO BLOED STREET, TURN RIGHT INTO DF MALAN ROAD, TURN LEFT INTO R80, PROCEED STRAIGHT INTO COMMISSIONER STREET, PROCEED AND TURN RIGHT INTO BUITERKANT STREET, PROCEED AND TURN LEFT IINTO RIETGAT MAIN TAXI RANK. DROP OFF.

7.1.1.1 RIET-GAT TAXI RANK (MABOPANE) (Origin), PRETORIA BLOED STREET RETAIL PARK MAIN TAXI RANK (Destination) - GPTSH(SOLLDTA)3505.A5(1001KJ1001MX00056709)ALTERNATIVE :A5 FROM RIETGAT MAIN TAXI RANK, LOAD, TURN RIGHT INTO BUITERKANT STREET, PROCEED AND TURN LEFT INTO COMMISIONER STREET, PROCEED STRAIGHT INTO R80, PROCEED AND OFF-RAMP LEFT INTO BREMMER STREET, OFFLOAD, PROCEED AND TURN LEFT INTO MOOT STREET, OFFLOAD, TURN RIGHT INTO DF MALAN ROAD, OFFLOAD, PROCEED AND TURN LEFT INTO BOOM STREET, OFFLOAD, PROCEED AND TURN RIGHT INTO PRINSLO STREET, OFFLOAD, TURN RIGHT INTO BLOED STREET, PROCEED AND TURN RIGHT INTO BLOED STREET MAIN TAXI RANK. RETURN :

FROM BLOED MAIN TAXI RANK, LOAD, TURN RIGHT INTO BLOED STREET, TURN RIGHT INTO DF MALAN ROAD, TURN LEFT INTO R80, PROCEED STRAIGHT INTO COMMISSIONER STREET, PROCEED AND TURN RIGHT INTO BUITERKANT STREET, PROCEED AND TURN LEFT IINTO RIETGAT MAIN TAXI RANK. DROP OFF.

7.1.1.1 RIET-GAT TAXI RANK (MABOPANE) (Origin), SOSHANGUVE BLOCK HH (Destination) -GPTSH(SOLLDTA)3510(1001KJ10021100056710)FROM RIETGAT MAIN TAXI RANK, LOAD, TURN LEFT INTO BUITEKANT STREET, PROCEED TO BLOCK IA TO FF, DROP OFF AND LOAD, PROCEED TO BLOCK LL AND GG, OFFLOAD AND LOAD, PROCEED TO BLOCK JJ AND HH, DROP OFF AND LOAD, TURN RIGHT INTO BLOCK HH, DROP OFF AND LOAD,

RETURN:

FROM SOSHANGUVE BLOCK HH, LOAD, PROCEED AND TURN LEFT INTO LERATO BOTTLE STORE ROAD, OFFLOAD AND LOAD, TURN LEFT INTO BUITEKANT STREET, LOAD AND OFFLOAD, PROCEED AND TURN RIGHT INTO RIETGAT MAIN TAXI RANK.

7.1.1.1 SOSHANGUVE RIETGAT MAIN TAXI RANK (Origin), SOSHANGUVE BLOCK F, G AND H. (TRANSFER) (Destination) -GPTSH(SOLLDTA)3501.A2(10010K10020W00056711)ALTERNATIVE : FROM REITGAT MAIN TAXI RANK, LOAD, TURN RIGHT INTO BUITEKANT STREET, TURN LEFT AT GARDEN CENTRE, PROCEED STRAIGHT AND TURN LEFT INTO TOTAL GARAGE ROAD, PROCEED AND TURN RIGHT INTO HALALA ROAD, TURN RIGHT INTO COLLEGE ROAD. PROCEED STRAIGHT UNTIL TRANSFER, DROP OFF AND LOAD ALONG THE ROUTE.

RETURN BACK THE SAME ROUTE TO RIETGAT MAIN TAXI RANK.

7.1.1.2 RIET-GAT TAXI RANK (MABOPANE) (Origin), PRETORIA BLOED STREET RETAIL PARK MAIN TAXI RANK (Destination) - GPTSH(SOLLDTA)3505.A2(1001KJ1001MX00056712)ALTERNATIVE: FROM RIETGAT MAIN TAXI RANK, LOAD, TURN RIGHT INTO BUITERKANT STREET, PROCEED AND TURN LEFT INTO COMMISIONER STREET, PROCEED STRAIGHT INTO R80, PROCEED STRAIGHT AND TURN RIGHT INTO DF MALAN, TURN LEFT INTO BOOM STREET, DROP OFF, TURN RIGH INTO SCHURBAT STREET, DROP OFF ONLY, TURN LEFT INTO VERMEULEN STREET, DROP OFF, PROCEED STRAIGHT AND TURN LEFT INTO BEATRIX STREET, DROP OFF, TURN RIGHT INTO DR SAVAGE ROAD, DROP OFF, PROCEED AND TURN RIGHT INTO BLOED STREET, DROP OFF, PROCEED AND TURN RIGHT INTO BLOED STREET MAIN TAXI RANK, DROP OFF AND LOAD.

RETURN :

FROM BLOED MAIN TAXI RANK, LOAD, TURN RIGHT INTO BLOED STREET, TURN RIGHT INTO DF MALAN ROAD, TURN LEFT INTO R80, PROCEED STRAIGHT INTO COMMISSIONER STREET, PROCEED AND TURN RIGHT INTO BUITERKANT STREET, PROCEED AND TURN LEFT IINTO RIETGAT MAIN TAXI RANK. DROP OFF.

7.1.1.2 RIET-GAT TAXI RANK (MABOPANE) (Origin), PRETORIA BLOED STREET RETAIL PARK MAIN TAXI RANK (Destination) - GPTSH(SOLLDTA)3505.A3(1001KJ1001MX00056713)ALTERNATIVE : FROM RIETGAT MAIN TAXI RANK, LOAD, TURN RIGHT INTO BUITERKANT STREET, PROCEED AND TURN LEFT INTO COMMISIONER STREET, PROCEED UNTIL R80, PROCEED STRAIGHT AND TURN RIGHT INTO DF MALAN ROAD, TURN LEFT INTO BOOM STREET, OFFLOAD, TURN RIGHT INTO SCHURBAT STREET, DROP OFF ONLY, TURN LEFT INTO VERMEULEN STREET, OFFLOAD, PROCEED AND TURN LEFT INTO BEATRIX STREET, OFFLOAD, PROCEED AND TURN LEFT INTO PROES STREET, OFFLOAD, TURN RIGHT INTO DU TOIT STREET, OFFLOAD, PROCEED STRAIGHT AND JOIN BLOED STREET, TURN RIGHT INTO BLOED STREET MAIN TAXI RANK. DROP OFF AND LOAD.

RETURN :

FROM BLOED MAIN TAXI RANK, LOAD, TURN RIGHT INTO BLOED STREET, TURN RIGHT INTO DF MALAN ROAD, TURN LEFT INTO R80, PROCEED STRAIGHT INTO COMMISSIONER STREET, PROCEED AND TURN RIGHT INTO BUITERKANT STREET, PROCEED AND TURN LEFT IINTO RIETGAT MAIN TAXI RANK. DROP OFF.

7.1.1.2 RIET-GAT TAXI RANK (MABOPANE) (Origin), PRETORIA BELLE OMBRE MAIN TAXI RANK (Destination) -GPTSH(SOLLDTA)3506(1001KJ1001R800056714)FROM RIETGAT MAIN TAXI RANK, LOAD, TURN RIGHT INTO BUITERKANT STREET, PROCEED AND TURN LEFT INTO COMMISIONER STREET, PROCEED STRAIGHT INTO R80, OFF RAMP AND TURN LEFT INTO BREMMER STREET, OFFLOAD, PROCEED AND TURN LEFT INTO MOOT STREET, OFFLOAD, TURN RIGHT INTO DF MALAN ROAD, OFFLOAD, PROCEED AND TURN LEFT INTO BOOM STREET, OFFLOAD, PROCEED AND TURN LEFT INTO PORTGITER STREET, OFFLOAD, PROCEED AND TURN RIGHT INTO BELLE OMBRE PLAZA MAIN TAXI RANK, DROP OFF AND LOAD.

RETURN :

FROM BELLE OMBRE PLAZA MAIN TAXI RANK, LOAD, PROCEED STRAIGHT INTO SCHUBARD STREET, TURN

RIGHT INTO BLOED STREET, PROCEED AND TURN RIGHT INTO DF MALAN ROAD, PROCEED AND TURN LEFT INTO R80, PROCEED STRAIGHT INTO COMMISSIONER STREET, OFFLOAD, PROCEED AND TURN RIGHT INTO BUITERKANT STREET, OFFLOAD, PROCEED AND TURN LEFT INTO RIETGAT MAIN TAXI RANK.

7.1.1.2 RIET-GAT TAXI RANK (MABOPANE) (Origin), BELLE OMBRE STATION MAIN TAXI RANK (Destination) -GPTSH(SOLLDTA)3506.A1(1001KJ1001RA00056715)ALTERNATIVE:

FROM RIETGAT MAIN TAXI RANK, LOAD, TURN RIGHT INTO BUITERKANT STREET, PROCEED AND TURN LEFT INTO COMMISIONER STREET, PROCEED STAIGHT INTO R80, OFF RAMP AND TURN LEFT INTO BREMMER STREET, OFFLOAD, PROCEED AND TURN LEFT INTO MOOT STREET, OFFLOAD, TURN RIGHT INTO DF MALAN ROAD, OFFLOAD, PROCEED AND TURN LEFT INTO BOOM STREET, OFFLOAD, PROCEED AND TURN LEFT INTO COWIE STREET, PROCEED AND TURN RIGHT INTO BELLE OMBRE STATION MAIN TAXI RANK, DROP OFF AND LOAD.

RETURN:

FROM BELLE OMBRE MAIN TAXI RANK, LOAD, TURN LEFT INTO COWIE STREET, TURN RIGHT INTO BLOED STREET, PROCEED AND TURN RIGHT INTO DF MALAN ROAD, TURN LEFT INTO MABOPANE HIGH-WAY (R80), PROCEED STAIGHT INTO COMMISIONER STREET, OFFLOAD, PROCEED AND TURN RIGHT INTO BUITERKANT STREET, OFFLOAD, PROCEED AND TURN LEFT INTO RIETGAT MAIN TAXI RANK, DROP OFF AND LOAD.

7.1.1.2 RIET-GAT TAXI RANK (MABOPANE) (Origin), PRETORIA BLOED STREET RETAIL PARK MAIN TAXI RANK (Destination) - GPTSH(SOLLDTA)3507(1001KJ1001MX00056716)FROM RIETGAT MAIN TAXI RANK, LOAD, TURN RIGHT INTO BUITERKANT STREET, PROCEEED AND TURN LEFT INTO COMMISIONER STREET, PROCEED STRAIGHT INTO R80, TURN LEFT INTO MOPANE ROAD, TURN RIGHT INTO SOUTPAN ROAD (M35), OFFLOAD, PROCEEED TO ONDERSTERPOORT HOSPITAL, OFFLOAD, TURN LEFT INTO R566, PROCEED AND TURN RIGHT INTO M1 SOUTH, PROCEED TO PRETORIA ROAD, DROP OFF AND LOAD, PROCEED AND TURN RIGHT INTO PAUL KRUGER STREET, OFFLOAD AND LOAD, TURN LEFT INTO BOOM STREET, OFFLOAD, TURN RIGHT INTO PRINSLOO STREET, OFFLOAD, TURN RIGHT INTO BLOED STREET, PROCEED AND TURN RIGHT INTO STREET MAIN TAXI RANK, DROP OFF AND LOAD.

RETURN:

FROM BLOED STREET MAIN TAXI RANK, LOAD, TURN RIGHT INTO BLOED STREET, TURN RIGHT INTO PAUL KRUGER STREET, PROCEED STRAIGHT INTO MANSFIELD ROAD OR PAULKRUGER STREET, OFFLOAD, PROCEED AND STRAIGHT INTO DF MALAN ROAD, TURN LEFT INTO R566, TURN RIGHT INTO M35 (SOUTPAN ROAD), OFFLOAD, TURN LEFT INTO MOPANE ROAD, OFFLOAD, TURN RIGHT INTO COMMISIONER STREET, OFFLOAD, PROCEED AND TURN RIGHT INTO BUITERKANT STREET, OFFLOAD, PROCEED AND TURN LEFT INTO RIETGAT MAIN TAXI RANK.

7.1.1.2 RIET-GAT TAXI RANK (MABOPANE) (Origin), PRETORIA BLOED STREET RETAIL PARK MAIN TAXI RANK (Destination) - GPTSH(SOLLDTA)3507.A1(1001KJ1001MX00056717)ALTERNATIVE: FROM RIETGAT MAIN TAXI RANK, LOAD, TURN RIGHT INTO BUITERKANT STREET, PROCEEED, TURN LEFT INTO COMMISIONER STREET, PROCEED STRAIGHT INTO R80, TURN LEFT INTO MOPANE ROAD, TURN RIGHT INTO SOUTPAN ROAD (M35), OFFLOAD, PROCEED TO ONDERSTERPOORT HOSPITAL, OFFLOAD, TURN LEFT INTO R556, PROCEED AND TURN RIGHT INTO M1, PROCEED AND PASS PRETORIA ROAD, DROP OFF AND LOAD, PROCEED AND TURN RIGHT INTO PAUL KRUGER STREET, DROP OFF AND LOAD, PROCEED AND TURN LEFT INTO VERMEULIN STREET, OFFLOAD, TURN LEFT INTO VAN DER WALT STREET, OFFLOAD, TURN RIGHT INTO BOOM STREET, OFFLOAD, TURN RIGHT INTO PRINSLOO STREET, OFFLOAD, PROCEED AND TURN RIGHT INTO BLOED STREET RETAIL PARK MAIN TAXI RANK, DROP OFF AND LOAD.

RETURN:

FROM BLOED STREET MAIN TAXI RANK, LOAD, TURN RIGHT INTO BLOED STREET, TURN RIGHT INTO PAUL KRUGER STREET, PROCEED STRAIGHT INTO MANSFIELD ROAD OR PAUL KRUGER STREET, PROCEED STRAIGHT INTO DF MALAN ROAD, TURN LEFT INTO R566, TURN RIGHT INTO M35 SOUTPAN ROAD, OFFLOAD, TURN LEFT INTO MOPANE ROAD, OFFLOAD, TURN RIGHT INTO COMMISIONER STREET, OFFLOAD, PROCEED AND TURN RIGHT INTO BUITERKANT STREET OFFLOAD, PROCEED AND TURN LEFT INTO RIETGAT MAIN TAXI RANK.

ALTERNATIVE RETURN:

FROM BLOED STREET MAIN TAXI RANK, LOAD, TURN RIGHT INTO BLOED STREET, TURN RIGHT INTO PAUL KRUGER STREET, PROCEED STRAIGHT INTO MANSFIELD ROAD OR PAULKRUGER STREET, PROCEED STRAIGHT INTO DF MALAN ROAD, TURN LEFT INTO R566, PROCEED STRAIGHT AND TURN LEFT INTO R80, PROCEED STRAIGHT INTO COMMISINER STREET, OFFLOAD, TURN RIGHT INTO BUITERKANT STREET, OFFLOAD, PROCEED AND TURN LEFT INTO RIETGAT MAIN TAXI RANK.

7.1.1.2 RIET-GAT TAXI RANK (MABOPANE) (Origin), PRETORIA BLOED STREET RETAIL PARK MAIN TAXI RANK (Destination) - GPTSH(SOLLDTA)3507.A3(1001KJ1001MX00056719)ALTERNATIVE:

FROM RIETGAT MAIN TAXI RANK, LOAD, TURN RIGHT INTO BUITEKANT STREET, PROCEED AND TURN LEFT INTO RUTH FIRST ROAD, PROCEED TO BLOCK UU, WW, LKK, LOAD, PROCEED AND TURN LEFT INTO M20, LOAD, TURN RIGHT INTO BLOCK XX, LOAD, TURN RIGHT INTO THAPELO KHUNGWANA FUNERAL PARLOUR, LOAD, TURN RIGHT WITHIN BLOCK XX AND PROCEED TO WHITE HOUSE, LOAD, PROCEED TO BIG TIME CELL C, LOAD, TURN RIGHT INTO LETLAPENG PASSAGE, LOAD, TURN LEFT NEXT TO MASHIPISANE SHOP, LOAD, TURN RIGHT INTO UMPHOKO STREET, LAOD, TURN RIGHT INTO UMPHAFA STREET, LAOD, TURN RIGHT INTO MPHOKO STREET, LAOD, TURN RIGHT INTO UMPHAFA STREET, LAOD, TURN RIGHT INTO RETHUSASECHABA TUCK SHOP, LOAD, PROCEED TO THANDABANTU TUCK SHOP, LOAD, TURN AT PAULINE TACK SHOP, LOAD, TURN LEFT INTO R80, PROCEED AND TURN RIGHT INTO DF MALAN ROAD, TURN LEFT INTO BOOM STREET, OFFLOAD, TURN RIGHT INTO PRINSLOO STREET, OFFLOAD, PROCEED AND TURN RIGHT INTO BLOED STREET MAIN TAXI RANK. OFFLOAD AND LOAD.

RETURN:

FROM BLOED STREET MAIN TAXI RANK, LOAD, TURN RIGHT INTO BLOED STREET, TURN RIGHT INTO DF MALAN ROAD, TURN LEFT INTO R80, PROCEED AND TURN LEFT INTO M20 (HEBRON ROAD), TURN LEFT INTO BLOCK XX, OFFLOAD, TURN RIGHT INTO THAPELO KHUNGWANA FUNERAL PARLOUR, OFFLOAD, TURN RIGHT AND PROCEED STRAIGHT TO WHITE HOUSE, OFFLOAD, PROCEED TO BIG TIME CELL C, OFFLOAD, TURN RIGHT AND TURN LEFT INTO LETLAPENG, OFFLOAD, TURN LEFT NEXT TO MASHIPISANE SHOP, OFFLOAD, TURN RIGHT INTO UMPHOKO STREET, OFFLOAD, TURN RIGHT INTO UMPHAFA STREET, OFFLOAD, TURN LEFT AND RIGHT INTO RETHUSASECHABA TUCK SHOP, OFFLOAD, PROCEED TO THANDABANTU TUCK SHOP OFFLOAD, MAKE A U-TURN TURN AT PAULINE TACK SHOP, TURN LEFT INTO M20, PROCEED AND TURN RIGHT INTO BLCKS UU AND WW, PROCEED STRAIGHT INTO BUITEKANT STREET, PROCEED AND CROSS COMMISSIONER STREET, PROCEED AND TURN LEFT INTO RIETGAT MAIN TAXI RANK. OFFLOAD AND LOAD.

7.1.1.2 SOSHANGUVE RIETGAT MAIN TAXI RANK (Origin), SOSHANGUVE BLOCK NN (Destination) -GPTSH(SOLLDTA)3508(1001OK10020200056720)FROM SOSHANGUVE RIETGAT MAIN TAXI RANK, LOAD, TURN LEFT INTO BUITEKANT STREET, PROCEED AND TURN LEFT INTO MASHAMAITE ROAD, TURN RIGHT INTO BUS DEPOT ROAD, TURN LEFT INTO BLOCK NN, DROP OFF AND LOAD,

RETURN

FROM SOSHANGUVE BLOCK NN, LOAD, TURN RIGHT INTO LUCAS MANGOPE HIGH-WAY, DROP OFF AND LOAD, TURN RIGHT INTO BUITEKANT STREET, TURN RIGHT INTO SOSHANGUVE RIETGAT MAIN TAXI RANK.

7.1.1.2 SOSHANGUVE RIETGAT MAIN TAXI RANK (Origin), SOSHANGUVE APLA SECTION (Destination) -GPTSH(SOLLDTA)3509(10010K10021000056721)FROM RIETGAT MAIN TAXI RANK, LOAD, TURN LEFT INTO BUITEKANT STREET, PROCEED STRAIGHT TO BLOCK IA AND FF, DROP OFF AND LOAD, PROCEED TO BLOCK LL AND GG, DROP OFF AND LOAD, PROCEED TO BLOCK JJ AND HH, DROP OFF AND LOAD, TURN LEFT INTO BLOCK JJ, PROCEED STRAIGHT UNTIL SOSHANGUVE APLA SECTION, DROP OFF AND LOAD,

RETURN BACK USING THE SAME ROUTE

7.1.1.2 RIET-GAT TAXI RANK (MABOPANE) (Origin), SOSHANGUVE BLOCK F, G AND H. (TRANSFER) (Destination) -GPTSH(SOLLDTA)3511(1001KJ10020W00056722)3511 FROM REITGAT MAIN TAXI RANK, LOAD, TURN RIGHT INTO BUITERKANT STREET, DROP OFF AND LOAD, TURN LEFT INTO GARDEN CENTER ROAD, OFFLOAD AND LOAD, PROCEED BETWEEN BLOCK AA AND F, OFFLOAD AND LOAD, TURN LEFT INTO TOTAL GARAGE ROAD, OFFLOAD AND LOAD, TURN RIGHT INTO HALALA ROAD, DROP OFF AND LOAD, PROCEED AND TURN RIGHT INTO COLLEGE ROAD, PROCEED UNTIL TRANSFER, OFFLOAD AND LOAD.

RETURN BACK THE SAME ROUTE

7.1.1.3 RIET-GAT TAXI RANK (MABOPANE) (Origin), SOSHANGUVE BLOCK F, G AND H. (TRANSFER) (Destination) -GPTSH(SOLLDTA)3512(1001KJ10020W00056726)FROM SOSHANGUVE REITGAT MAIN TAXI RANK, LOAD, PROCEED STRAIGHT INTO CARAVAN ROAD, TURN LEFT INTO SOSHANGUVE BLOCK BB, PROCEED ACROSS FOURWAY STOP, PROCEED INTO BLOCK DD, OFFLOAD AND OFFLOAD, PROCEED AND MAKE A U-TURN AT CIRCLE, OFFLOAD AND LOAD.

RETURN USING SAME ROUTE:

3512.A1 ALTERNATIVE:A1

FROM SOSHANGUVE RIETGAT MAIN TAXI RANK, LOAD, PROCEED STRAIGHT INTO CARAVAN ROAD, OFFLOAD AND LOAD, TURN LEFT BETWEEN BLOCK BB AND DD, OFFLOAD AND LOAD, TURN RIGHT INTO BLOCK DD, OFFLOAD AND LOAD, PROCEED AND MAKE AU-TURN AT END OF ROAD CIRCLE, DROP OFF AND LOAD,

RETURN

FROM BLOCK DD END OF ROAD CIRCLE, PROCEED AND TURN RIGHT BETWEEN BLOCK DD AND BB, OFFLOAD AND LOAD, PROCEED AND TURN LEFT INTO MASHAMAITE GARAGE ROAD, OFFLOAD AND LOAD, PROCEED AND TURN LEFT INTO BUITERKANT STREET, PROCEED AND TURN RIGHT INTO RIETGAT MAIN TAXI RANK,

OFFLOAD AND LOAD.

7.1.1.3 RIET-GAT TAXI RANK (MABOPANE) (Origin), SOSHANGUVE BLOCK P AND Y (Destination) -GPTSH(SOLLDTA)3513(1001KJ10021200056728)FROM SOSHANGUVE RETGAT MAIN TAXI RANK, LOAD, TURN LEFT INTO BUITEKANT STREET, PROCEED AND TURN RIGHT IN TO MASHAMAITE GARAGE ROAD, OFFLOAD AND LOAD, PROCEED AND TURN RIGHT INTO BLOCK SS, OFFLOAD AND LOAD, PROCEED STRAIGHT AND TURN LEFT INTO BLOCK P, OFFLOAD AND LOAD, PROCEED STRAIGHT INTO BLOCK Y, DROP OFF AND LOAD, TURN LEFT WITHIN BLOCK Y, OFFLOAD AND LOAD,

RETURN

FROM SOSHANGUVE BLOCK Y, LOAD, PROCEED INTO BLOCK P, TURN LEFT INTO MASHAMAITE ROAD, OFFLOAD AND LOAD, TURN LEFT INTO BUITERKANT STREET, OFFLOAD AND LOAD, PROCEED AND TURN RIGHT INTO RIETGAT MAIN TAXI RANK, DROP OFF AND LOAD.

7.1.1.3 RIET-GAT TAXI RANK (MABOPANE) (Origin), SOSHANGUVE BLOCK MM (Destination) -GPTSH(SOLLDTA)3514(1001KJ10021300056729)FROM SOSHANGUVE RETGAT MAIN TAXI RANK, LOAD, TURN LEFT INTO BUITEKANT STREET, PROCEED AND TURN RIGHT IN TO MASHAMAITE GARAGE ROAD, OFFLOAD AND LOAD, PROCEED AND TURN RIGHT INTO BLOCK SS, OFFLOAD AND LOAD, PROCEED STRAIGHT AND TURN LEFT INTO BLOCK P, OFFLOAD AND LOAD, PROCEED STRAIGHT INTO BLOCK Y, DROP OFF AND LOAD, TURN LEFT WITHIN BLOCK Y, OFFLOAD AND LOAD, PROCEED STRAIGHT AND TURN LEFT AT INTERSECTION, TURN LEFT INTO BLOCK MM, DROP OFF AND LOAD WITHIN BLOCK MM.

RETURN USING SAME ROUTE (OFFLOAD AND LOAD ALL THE WAY)

- 7.1.1.3 RIET-GAT TAXI RANK (MABOPANE) (Origin), SOSHANGUVE BLOCK KK, R, S, X AND P (Destination) -GPTSH(SOLLDTA)3515(1001KJ10021400056731)FROM RIETGAT MAIN TAXI RANK, LOAD, PROCEED AND TURN LEFT INTO BUITEKANT STREET, TURN RIGHT INTO MASHAMAITE ROAD, PROCEED TO BLOCK KK, OFFLOAD AND LOAD, TURN LEFT INTO BLOCK KK, TURN LEFT INTO SOUTPAN ROAD, PROCEED AND TURN RIGHT BETWEEEN BLOCK S AND R, OFFLOAD AND LOAD, PROCEED AND TURN RIGHT BETWEEEN BLOCK R AND X, OFFLOAD AND LOAD, PROCEED AND TURN RIGHT BETWEEEN BLOCK R AND LOAD, PROCEED AND CROSS SOUTPAN ROAD, PROCEED STRAIGHT INTO MASHAMAITE ROAD, TURN LEFT INTO BUITEKANT STREET, OFFLOAD AND LOAD, PROCEED AND TURN RIGHT INTO MASHAMAITE ROAD, TURN LEFT INTO BUITEKANT STREET, OFFLOAD AND LOAD, PROCEED AND TURN RIGHT INTO RIETGAT MAIN TAXI RANK.
- 7.1.1.3 RIET-GAT TAXI RANK (MABOPANE) (Origin), SOSHANGUVE BLOCK X (Destination) -GPTSH(SOLLDTA)3516(1001KJ10021500056733)FROM RIETGAT MAIN TAXI RANK, LOAD, TURN LEFT INTO BUITEKANT STREET, TURN RIGHT INTO MASHAMAITE ROAD, OFFLOAD AND LOAD, PROCEED TO BLOCK KK, OFFLAOD AND LOAD, PROCEED AND TURN LEFT INTO M35, PROCEED AND TURN RIGHT BETWEEN BLOCK S AND R, PROCEED STRAIGHT AND ENTER SOSHANGUVE BLOLCK X, PROCEED AND CIRCULATE WITHIN BLOCK X, OFFLOAD AND LOAD,

RETURN WITH THE SAME ROUTE BACK TO RIETGAT TAXI RANK, OFFLOADING AND LOAD ALL THE WAY.

7.1.1.3 RIET-GAT TAXI RANK (MABOPANE) (Origin), SOSHANGUVE BLOCK S AND W (Destination) -GPTSH(SOLLDTA)3517(1001KJ10021600056734)FROM RIETGAT MAIN TAXI RANK, LOAD, PROCEED AND TURN LEFT INTO BUITEKANT STREET, TURN RIGHT INTO MASHAMAITE ROAD, PROCEED TO KK, OFFLOAD AND LOAD, PROCEED AND TURN LEFT INTO SOUTPAN ROAD (M35), OFFLOAD AND LOAD, TURN RIGHT AND PROCEED BETWEEN BLOCK S AND R, OFFLOAD AND LOAD, TURN LEFT BETWEEN BLOCK S AND W, PROCEED AND TURN RIGHT INTO BLOCK W, OFFLOAD AND LOAD,

RETURN

FROM SOSHANGUVE BLOCK S AND W, LOAD, PROCEED AND TURN RIGHT BETWEEN S AND R, OFFLOAD AND LOAD, PROCEED AND TURN LEFT INTO SOUTPAN ROAD, OFFLOAD AND LOAD, TURN RIGHT INTO MASHAMAITE ROAD, OFFLOAD AND LOAD, TURN RIGHT INTO BUITEKANT ROAD, OFFLOAD AND LOAD, PROCEED AND TURN RIGHT INTO RIETGAT MAIN TAXI RANK, OFFLOAD AND LOAD

7.1.1.3 RIET-GAT TAXI RANK (MABOPANE) (Origin), SOSHANGUVE BLOCK FF, GG AND PP (Destination) -GPTSH(SOLLDTA)3518(1001KJ10021700056735)FROM RIETGAT MAIN TAXI RANK, LOAD, PROCEED AND TURN LEFT INTO BUITEKANT STREET, PROCEED AND TURN RIGHT INTO MASHAMAITE STREET, OFFLOAD AND LOAD, TURN LEFT INTO BLOCK FF, OFFLOAD AND LOAD, PROCEED AND TURN LEFT BETWEEN BLOCK FF AND GG, OFFLOAD AND LAOD, TURN RIGHT INTO BLOCK GG, OFFLOAD AND LOAD, PROCEED AND TURN RIGHT MANGOPE HIGHWAY, PROCEED AND TURN LEFT BETWEEN BLOCK HH AND CHRIS- HANI, OFFLOAD AND LOAD, PROCEED AND TURN RIGHT INTO BLOCK PP, OFFLOAD AND LOAD,

RETURN

FROM SOSHANGUVE CHRIS HANI (BLOCK PP), LOAD, PROCEED TO BLOCK HH, OFFLOAD AND LOAD, TURN LEFT BETWEEN BLOCK HH AND JJ, OFFLOAD AND LOAD, PROCEED STRAIGHT INTO BUITEKANT STREET, OFFLOAD AND LOAD, PROCEED AND TURN RIGHT INTO RIETGAT MAIN TAXI RANK, OFFLOAD AND LOAD.

7.1.1.3 RIET-GAT TAXI RANK (MABOPANE) (Origin), SOSHANGUVE BLOCK T AND V (Destination) -GPTSH(SOLLDTA)3519(1001KJ10021800056736)FROM RIETGAT MAIN TAXI RANK, LOAD, PROCEED AND TURN LEFT INTO BUITEKANT STREET, PROCEED AND TURN RIGHT INTO MASHAMAITE STREET, PROCEED AND TURN LEFT INTO SOUTPAN ROAD, PROCEED STRAIGHT UNTIL STOOTSKOOL, OFFLOAD AND LOAD, TURN RIGHT INTO HAMMANSKRAAL ROAD, TURN LEFT INTO BLOCK T, OFFLOAD AND LOAD, PROCEED AND TURN RIGHT INTO BLOCK V, OFFLOAD AND LOAD,

RETURN

FROM SOSHANGUVE BLOCK V, PROCEED AND TURN RIGHT INTO HAMMANSKRAAL ROAD, PROCEED AND TURN LEFT INTO BLOCKS W, R, X, Y, P, S, MM, OFFLOAD AND LOD, TURN RIGHT INTO SOUTPAN ROAD, TURN LEFT INTO MASHAMAITE ROAD, PROCEED STRAIGHT AND TURN RIGHT INTO RIETGAT MAIN TAXI RANK, OFFLOAD AND LOAD, ALL THE WAY.

7.1.1.3 RIET-GAT TAXI RANK (MABOPANE) (Origin), SOSHANGUVE BLOCK T AND V (Destination) -GPTSH(SOLLDTA)3520(1001KJ10021800056737)FROM RIETGAT MAIN TAXI RANK, LOAD, TURN LEFT INTO BUITEKANT STREET, PROCEED AND TURN RIGHT INTO MASHAMAITE ROAD, PROCEED STRAIGHT UNTIL BLOCK DD CROSSROAD, TURN LEFT INTO BLOCK FF OUTLINE, PROCEED AND TURN RIGHT INTO HAMMANSKRAL ROAD, PROCEED AND TURN LEFT INTO BLOCK T, OFFLOAD AND LOAD, PROCEED AND TURN RIGHT INTO BLOCK V, PROCEED AND TURN RIGHT INTO HAMMANSKRAAL ROAD,

RETURN

ROM SOSHANGUVE BLOCK V, PROCEED AND TURN RIGHT INTO HAMMANSKRAAL ROAD, PROCEED AND TURN LEFT INTO BLOCKS W, R, X, Y, P, S , MM, OFFLOAD AND LOD, TURN RIGHT INTO SOUTPAN ROAD, TURN LEFT INTO MASHAMAITE ROAD, PROCEED STRAIGHT AND TURN RIGHT INTO RIETGAT MAIN TAXI RANK, OFFLOAD AND LOAD, ALL THE WAY.

- 7.1.1.3 RIET-GAT TAXI RANK (MABOPANE) (Origin), SOUTPAN TEMPORARY ALLOCATED TAXI RANK (Destination) -GPTSH(SOLLDTA)3521(1001KJ10021900056738)FROM RIETGAT MAIN TAXI RANK, LOAD, PROCEED AND TURN LEFT INTO BUITEKANT STREET, PROCEED AND TURN RIGHT INTO MASHAMAITE ROAD, PROCEED STRAIGHT UNTIL BLOCK DD CROSSROAD, TURN LEFT INTO BLOCK FF OUTLINE, PROCEED AND TURN RIGHT INTO HAMMANSKRAL ROAD, TURN LEFT INTO M35, PROCEED STRAIGHT UNTIL SOUTPAN TRADING STORE, OFFLOAD AND LOAD, TURN RIGHT INTO SOSHANGUVE SOUTPAN SECTION, PROCEED TO SOUTPAN TEMPORARY ALLOCATED TAXI RANK, DROP OFF AND LOAD. RETURN USING SAME ROUTE:
- 7.1.1.4 RIET-GAT TAXI RANK (MABOPANE) (Origin), GA-RANKUWA MAIN TAXI RANK (Destination) -GPTSH(SOLLDTA)3522(1001KJ10021A00056739)FROM RIETGAT MAIN TAXI RANK, LOAD, TURN RIGHT INTO BUITERKANT STREET, PROCEED AND TURN RIGHT INTO COMMISIONER STREET, PROCEED UNTIL WALTER GARAGE, TURN LEFT BETWEEN BLOCK A AND B, DROP OFF ONLY, PROCEED INTO GARANKUWA ZONE 16, PROCEED TO RAMOGODU SECTION, OFFLOAD, TURN LEFT INTO TAILUS STATION, OFFLOAD, PROCEED AND TURN RIGHT INTO HOSPITAL ROAD, OFFLOAD, PROCEED AND TURN LEFT INTO GEORGE MOKHARI HOSPITAL MAIN TAXI RANK, DROP OFF AND LOAD.

RETURN BACK THE SAME ROUTE.

- 7.1.1.4 RIET-GAT TAXI RANK (MABOPANE) (Origin), GA-RANKUWA GEORGE MUKHARI HOSPITAL TAXI RANK (Destination) - GPTSH(SOLLDTA)3522.A1(1001KJ1001ON00056740)ALTERNATIVE: FROM RIETGAT MAIN TAXI RANK, LOAD, TURN RIGHT INTO BUITERKANT STREET, PROCEED AND TURN RIGHT INTO COMMISIONER STREET, PROCEED UNTIL WALTER GARAGE, TURN LEFT BETWEEN BLOCK A AND B, PROCEED UNTIL OLD BUS TERMINUS, TURN LEFT AND PROCEED AND PROCEED AND TURN RIGHT INTO LOVEDAY STREET AT TRAFFIC CIRCLE, TURN LEFT INTO MORULA SUN ROAD, PROCEED TO HEBRON ROAD, DROP OFF ONLY, PROCEED AND TURN LEFT INTO OK SHOPPING CENTRE, DROP OFF ONLY, PROCEED STRAIGHT AND JOIN GEORGE MOKHARI ROAD, PROCEED STRAIGHT AND TURN LEFT INTO GEORGE MOKHARI HOSPITAL MAIN TAXI RANK. DROP OFF AND LOAD, RETURN BACK USING SAME ROUTE.
- 7.1.1.4 RIET-GAT TAXI RANK (MABOPANE) (Origin), Ga-Rankuwa Hospital (Ga-Rankuwa) (Destination) -GPTSH(SOLLDTA)3522.A2(1001KJ1000MP00056741)ALTERNATIVE: FROM REITGAT MAIN TAXI RANK, LOAD, TURN RIGHT INTO BUITERKANT STREET, TURN RIGHT INTO RUTH FIRST ROAD, TURN LEFT INTO M17, PROCEED STRAIGHT AND TURN RIGHT INTO GEORGE MOKHARI ROAD, PROCEED AND TURN RIGHT INTO GEORGE MOKHARI MAIN TAXI RANK ENTER MAIN TAXI RANK, DROP OFF AND LOAD,

RETURN BACK USING THE SAME ROUTE.

7.1.1.4 RIET-GAT TAXI RANK (MABOPANE) (Origin), SOSHANGUVE EXTENSION 10 (Destination) -GPTSH(SOLLDTA)3523(1001KJ10021B00056742)FROM REITGAT MAIN TAXI RANK, LOAD, TURN RIGHT INTO BUITEKANT STREET, TURN RIGHT INTO RUTH FIRST ROAD, TURN LEFT INTO M17, TURN LEFT INTO BLOCK TT SHOPPING COMPLEX, PROCEED TO REFITLHILEPELE PRIMARY SCHOOL, OFFLOAD AND LOAD, TURN RIGHT INTO COLLEN TAVERN, OFFLOAD AND LOAD, TURN LEFT INTO MADIBA PRIMARY SCHOOL, OFFLOAD AND LOAD, PROCEED AND PASS DITAUNG SECTION NEXT TO ZCC CHURCH, TURN RIGHT INTO EXTENTION 3, OFFLOAD AND LOAD, PROCEED STRAIGHT UNTIL M20 CROSS ROAD, TURN RIGHT INTO KOPANONG RAILWAY STATION, DROP OFF AND LOAD, TURN RIGHT INTO SOSHANGUVE EXTENTION 4, DROP OFF AND LOAD, PROCEED TO PHOMOLONG STATION, OFFLOAD AND LOAD, TURN LEFT INTO M20, PROCEED UNTIL SOSHANGUVE EXTENTION 5, DROP OFF AND LOAD, TURN LEFT INTO SOSHANGUVE EXTENTION 9, DROP OFF AND LOAD, TURN RIGHT INTO EXTENTION 10, DROP OFF AND LOAD, PROCEED STRAIGHT AND PASS TUMISANG DAY CARE CENTRE, PROCEED TO BOIPELO DAY CARE CENTRE, DROP OFF AND LOAD, PROCEED TO KGETHEGO DAY CARE CENTRE, DROP OFF AND LOAD, PROCEED TO AYANDA PRIMARY SCHOOL OFFLOAD AND LOAD, PROCEED TO NEW SOUTH AFRICA HARDWARE, OFFLOAD AND LOAD, TURN LEFT INTO SOSHANGUVE EXTENTION 2, OFFLOAD AND LOAD, PROCEED AND TURN RIGHT INTO ITUMELENG PRIMARY SCHOOL ROAD, DROP OFF AND LOAD, TURN LEFT INTO SEKHIKHUNI STREET, PROCEED STRAIGHT AND JOIN M17, DROP OFF AND LOAD,

RETURN BACK THE SAME ROUTE

- 7.1.1.4 RIET-GAT TAXI RANK (MABOPANE) (Origin), SOSHANGUVE EXTENTION 10, 12 AND 13 (Destination) -GPTSH(SOLLDTA)3523.A1(1001KJ10021C00056744)ALTERNATIVE: FROM RIETGAT MAIN TAXI RANK, LOAD, TURN RIGHT INTO BUITERKANT STREET, TURN RIGHT INTO RUTH FIRST STREET, OFFLOAD AND LOAD, TURN LEFT INTO M17, OFFLOAD AND LOAD, PROCEED STRAIGHT BETWEEN BLOCK TT AND EXTENTION 1, OFFLOAD AND LOAD, PROCEED AND TURN LEFT IKNTO HEBRON ROAD, OFFLOAD AND LOAD, TURN LEFT INTO EXTENTION 13 AND 12, DROP OFF AND LOAD, PROCEED AND TURN LEFT INTO EXTENTION 10, DROP OFF AND LOAD, PROCEED AND TURN RIGHT INTO KGETHEGO DAY CARE CENTRE ROAD, OFFLOAD AND LOAD, PROCEED TO AYANDA DAY CARE CENTRE, OFFLOAD AND LOAD, RETURN BACK USING THE SAME ROUTE.
- 7.1.1.4 RIET-GAT TAXI RANK (MABOPANE) (Origin), SOSHANGUVE EXTENTION 1 (Destination) -GPTSH(SOLLDTA)3523.A2(1001KJ10021D00056745)ALTERNATIVE: FROM RIETGAT MAIN TAXI RANK, LOAD, TURN RIGHT INTO BUITERKANT STREET, TURN RIGHT INTO RUTH FIRST ROAD, TURN LEFT INTO M17, TURN RIGHT AT FOURWAY STOP, PROCEED AND ENTER EXTENTION 1, DROP OFF AND LOAD, RETURN: FROM SOSHANGUVE EXTENSION 1, LOAD, PROCEED STRAIGHT INTO HEBRON ROAD, OFFLOAD AND LOAD, PROCEED AND TURN LEFT INTO M17, PROCEED AND TURN RIGHT INTO RUTH FIRST ROAD, PROCEED AND TURN LEFT INTO BUITEKANT STREET, PROCEED AND TURN LEFT INTO RIETGAT MAIN TAXI RANK,
- 7.1.1.4 RIET-GAT TAXI RANK (MABOPANE) (Origin), WONDERBOOM STATION MAIN TAXI RANK (Destination) -GPTSH(SOLLDTA)3524(1001KJ1001U300056747)FROM RIETGAT MAIN TAXI RANK, LOAD, TURN RIGHT INTO BUITERKANT STREET, TURN LEFT INTO COMMISIONER STREET, OFF- RAMP INTO R566 (ROSSLYN ROAD), TURN RIGHT INTO WILLEM KRUYWAGEL ROAD, DROP OFF AND LOAD, PROCEED AND TURN LEFT INTO DAAN DEWAT NEL ROAD, OFFLOAD AND LOAD, PROCEED AND TURN LEFT INTO GERRIET MARITZ STREET, OFFLOAD AND LOAD, PROCEED AND TO OK SHOPPING COMPLEX, OFFLOAD AND LOAD, PROCEED INTO GERITZ MARITZ STREET, OFFLOAD AND LOAD, TURN RIGHT INTO KOOS DELAREY STREET, OFFLAOD AND LOAD, TURN LEFT INTO RACHEL- DE BEER STREET, DROP OFF AND LOAD, PROCEED UNTIL WONDERBOOOM STATION MAIN TAXI RANK, DROP OFF AND LOAD.

RETURN:

FROM WONERBOOM MAIN TAXI RANK, LOAD, TURN RIGHT INTO RACHEL DE-BEER STREET, TURN LEFT INTO KOOS DELAREY ROAD, PROCEED AND TURN RIGHT INTO DAAN DE-WET NEL SREET, TURN LEFT INTO WILLEM KRYWAGEL ROAD, TURN RIGHT AND JOIN R566, PROCEED AND ON RAMP LEFT ONTO R80, PROCED INTO COMMISSIONER STREET, OFFLOAD, TURN RIGHT INTO BUITERKANT STREET, OFFLOAD, PROCEED AND TURN LEFT INTO RIETGAT MAIN TAXI RANK, OFFLOAD AND LAOD,

1) AOGPGP0127287 2) STANDFORD GANETSANG NONYANE3) 742 BLOCK A, MABOPANE, TSHWANE, 0190 9 7303215715088 MABOPANE WINTERVELDT KLIPGAT TAXI ASSOCIATION

5) 1 x 15 (Seating)

GPGTSHW913 (16 Jul 2019)

Gazette Number:

0)	
7.1.) Pro	oposed List of Routes
7.1.1.)	Minibus taxi-type service
7.1.1.1.	Mabopane railway Station Taxi Rank(Brits) (Origin), Klipgat (Brits Rural) (Destination) - GPTSH(MAWIKTA)4503(1000ZC12062N00152893)Mabopane railway Station taxi rank(Brits) Klipgat(Brits rural) From Mabopane railway station taxi rank through Odi prison to klipgat and back. ALTERNATIVE
	From Mabopane railway station taxi rank through Ipeleng Multipurpose centre Morula sun turn right into Odi hospital to klipgat and back
7.1.1.2.	Mabopane railway Station Taxi Rank(Brits) (Origin), Winterveldt Ward11 (Winterveld) (Destination) - GPTSH(MAWIKTA)4505(1000ZC12056F10153016)From Mabopane railway taxi rank through Makgatho,Flats,Nkuna, Checkers to Makaunyane and back. ALTERNATIVE 1
	From Mabopane railway taxi rank through Manamelong School,Pinkies,Seloane,Mabitsela,Phalane,Slovo and back ALTERNATIVE 2
	From Mabopane railway station taxi rank through Jakalas,Maloka,Nonyane and back ALTERNATIVE 3
	From Mabopane railway station taxi rank through Cosmos,Boekenhout office,turn right at Anglican church straight to winterveldt,Beirut,Slovo,Lebanon,Block U through malathleng to Terminus and back.
7.1.1.3.	MABOPANE STATION MAIN TAXI RANK (Origin), Brits Taxi Rank (Destination) - GPTSH(PSTA)4502(1001T91000Z810152754)From Mabopane Railway Station taxi rank through M17 Turn left into Rosslyn road turn right into Brits road to Brits taxi rank. ALTERNATIVE ROUTE
	From Mabopane railway station through Morula Sun, Hebron, Garankuwa through zone 16 Ramogodi turn right into Brits road to Brits Taxi rank and back.
7.1.1.4.	MABOPANE STATION MAIN TAXI RANK (Origin), Mahikeng Taxi Rank (Destination) - GPTSH(MAWIKTA)4504(1001T96000YX10152755)From Mabopane railway station through M17,turn left into Rosslyn road at Garankuwa T junction, turn right into brits road, turn left into haartebees road turn right into Bakwena Platinum Mine highway through Rusternburg,Swartruggens,Zeerust to Mafikeng taxi Rank and Back. ALTERNATIVE ROUTE
	From Mabopane railway station through M17 turn left into rosslyn road at Garankuwa T junction,turn right into Brits road,hartebeest road,bakwena Platinum highway,turn left into old rusternburg road,rex road,turn left into derby road,right into koster road through lichternburg,rooigrond to Mafikeng taxi rank and back.
7.1.1.5.	MABOPANE STATION MAIN TAXI RANK (Origin), BLOED STREET TAXI RANK (Destination) - GPTSH(MAWIKTA)4506(1001T91001O500279076)Mabopane railway Station Taxi Rank(Brits) Bloed Street Taxi Rank(Pretoria)From various parts of Winterveldt and Mabopane through Sun valley,M17 into Ruth First into R80 Mabopane Highway joinWellen street,Claremont street to Moot street, DF Malan street,Schubart street,Vermuelen street.DU Toit street,Bloed street to Bloed street taxi rank and back. ALTERNATIVE 1
	From Mabopane to Pretoria through Sun valley,M17 into Ruth First join Bremmer street into Wellen street connecting Claremont street to Moot street,DF Malan street into Bloed street to Bloed street Taxi Rank and back. ALTERNATIVE 2
	From mahanana through and estanoart Protoria parth into DE Malan Room streat andrias streat du toit streat into blood

New OL

4) not available

6)

From mabopane through onderstepoort Pretoria north into DF Malan, Boom street, and ries street, du toit street into bloed street to bloed street taxi rank.

ALTERNATIVE 3

From Mabopane through onderstepoort into DF Malan, Boom street, paul kruger street, andries street, du doit street into bloed street to bloed street taxi rank and back.

1) AOGPGP01272	288 2) STANDFORD GANETSAN	G NONYANE3) 742 BLOCK A, MABOPANE, TSHWANE, 0190
2	7303215715088	MABOPANE WINTERVELDT KLIPGAT TAXI
		ASSOCIATION
not available	New OL	5) 1 x 15 (Seating)
6)		Gazette Number: GPGTSHW913 (16 Jul 2019)

7.1.) Proposed List of Routes

7.1.1.) Minibus taxi-type service

7.1.1.1. Mabopane railway Station Taxi Rank(Brits) (Origin), Winterveldt Ward11 (Winterveld) (Destination) -GPTSH(MAWIKTA)4505(1000ZC12056F10153016)From Mabopane railway taxi rank through Makgatho, Flats, Nkuna, Checkers to Makaunyane and back. **ALTERNATIVE 1**

From Mabopane railway taxi rank through Manamelong School,Pinkies,Seloane,Mabitsela,Phalane,Slovo and back ALTERNATIVE 2

From Mabopane railway station taxi rank through Jakalas, Maloka, Nonyane and back

ALTERNATIVE 3

From Mabopane railway station taxi rank through Cosmos,Boekenhout office,turn right at Anglican church straight to winterveldt,Beirut,Slovo,Lebanon,Block U through malathleng to Terminus and back.

7.1.1.2. Mabopane railway Station Taxi Rank(Brits) (Origin), Klipgat (Brits Rural) (Destination) -

GPTSH(MAWIKTA)4503(1000ZC12062N00152893)Mabopane railway Station taxi rank(Brits) Klipgat(Brits rural) From Mabopane railway station taxi rank through Odi prison to klipgat and back.

ALTERNATIVE

From Mabopane railway station taxi rank through Ipeleng Multipurpose centre Morula sun turn right into Odi hospital to klipgat and back

7.1.1.3. MABOPANE STATION MAIN TAXI RANK (Origin), BLOED STREET TAXI RANK (Destination) -

GPTSH(MAWIKTA)4506(1001T91001O500279076)Mabopane railway Station Taxi Rank(Brits) Bloed Street Taxi Rank(Pretoria)From various parts of Winterveldt and Mabopane through Sun valley,M17 into Ruth First into R80 Mabopane Highway joinWellen street,Claremont street to Moot street, DF Malan street,Schubart street,Vermuelen street.DU Toit street,Beatrix street,Bloed street to Bloed street taxi rank and back. ALTERNATIVE 1

From Mabopane to Pretoria through Sun valley,M17 into Ruth First join Bremmer street into Wellen street connecting Claremont street to Moot street,DF Malan street into Bloed street to Bloed street Taxi Rank and back. ALTERNATIVE 2

From mabopane through onderstepoort Pretoria north into DF Malan, Boom street, and ries street, du toit street into bloed street to bloed street taxi rank.

ALTERNATIVE 3

From Mabopane through onderstepoort into DF Malan,Boom street, paul kruger street,andries street,du doit street into bloed street to bloed street taxi rank and back.

7.1.1.4. MABOPANE STATION MAIN TAXI RANK (Origin), Mahikeng Taxi Rank (Destination) -

GPTSH(MAWIKTA)4504(1001T96000YX10152755)From Mabopane railway station through M17,turn left into Rosslyn road at Garankuwa T junction, turn right into brits road, turn left into haartebees road turn right into Bakwena Platinum Mine highway through Rusternburg,Swartruggens,Zeerust to Mafikeng taxi Rank and Back. ALTERNATIVE ROUTE

From Mabopane railway station through M17 turn left into rosslyn road at Garankuwa T junction,turn right into Brits road,hartebeest road,bakwena Platinum highway,turn left into old rusternburg road,rex road,turn left into derby road,right into koster road through lichternburg,rooigrond to Mafikeng taxi rank and back.

7.1.1.5. MABOPANE STATION MAIN TAXI RANK (Origin), Brits Taxi Rank (Destination) -

GPTSH(PSTA)4502(1001T91000Z810152754)From Mabopane Railway Station taxi rank through M17 Turn left into Rosslyn road turn right into Brits road to Brits taxi rank.

ALTERNATIVE ROUTE

From Mabopane railway station through Morula Sun, Hebron, Garankuwa through zone 16 Ramogodi turn right into Brits road to Brits Taxi rank and back.

1) AOGPGP0127288 2) MARIA CONSTANCE JIYANA 9 9509180506082	3) 94 WESTFORT VANDERNBERG STREET, ATTERIDGEVILLE, TSHWANE, 0002 ELARDUS PARK
	TAXI ASSOCIATION
4) not available New OL	5) 1 x 15 (Seating)
6)	Gazette Number: GPGTSHW913 (16 Jul 2019)

- 7.1.) Proposed List of Routes
- 7.1.1.) Minibus taxi-type service
- 7.1.1.1. DR SAVAGE MAIN TAXI RANK. (Origin), WATERKLOOF HEIGHTS CLUB STREET INFORMAL TAXI RANK (Destination) - GPTSH(EPTA)1004(1001U41001U800054804)FROM DR SAVAGE TAXI RANK LOAD, TURN RIGHT INTO PRINSLOO STREET, PROCEED TO JACOB MAREE, OFFLOAD AND LOAD, PROCEED AND JOIN RISSIK STREET, OFFLOAD AND LOAD, PROCEED INTO WALKER STREET, OFFLOAD AND LOAD, PROCEED AND TURN RIGHT INTO QUEEN WILLEMINAH STREET, OFFLOAD AND LOAD, PROCEED AND TURN RIGHT INTO TITUS STREET, OFFLOAD AND LOAD, PROCEED AND TURN LEFT INTO GEORGE STORER STREET, OFFLOAD AND LOAD, PROCEED AND TURN RIGHT INTO QUEEN WILLEMINAH STREET, OFFLOAD AND LOAD, PROCEED AND TURN LEFT INTO RIGEL STREET, OFFLOAD AND LOAD, PROCEED AND TURN LEFT INTO RIDINUS STREET, OFFLOAD AND LOAD, PROCEED INTO TAURUS STREET, OFFLOAD AND LOAD, PROCEED AND TURN RIGHT INTO RIGEL STREET, OFFLOAD AND LOAD, PROCEED AND TURN LEFT INTO ERIDINUS STREET, OFFLOAD AND LOAD, PROCEED INTO TAURUS STREET, OFFLOAD AND LOAD, PROCEED AND TURN RIGHT INTO FORBES STREET, OFFLOAD AND LOAD, PROCEED INTO CLUB STREET INFORMAL TAXI RANK, OFFLOAD AND LOAD.

RETURN ROUTE FROM CLUB STREET INFORMAL RANK TO DR SAVAGE TAXI RANK

RETURN USING THE SAME ROUTE

7.1.1.2. DR SAVAGE MAIN TAXI RANK. (Origin), PIERRE VAN REYNEVELD INFORMAL TAXI RANK (Destination) -GPTSH(EPTA)1003(1001U41001U700054802)FROM DR SAVAGE TAXI RANK,LOAD, TURN RIGHT INTO PRINSLOO STREET, PROCEED AND TURN LEFT INTO JACOB MAREE STREET, OFFLOAD AND LOAD, PROCEED AND JOIN RISSIK STREET, OFFLOAD AND LOAD, PROCEED TO WALKER STREET, OFFLOAD AND LOAD, PROCEED AND TURN RIGHT INTO QUEEN WILLEMINAH STREET, OFFLOAD AND LOAD, PROCEED AND TURN RIGHT INTO TITUS STREET, OFFLOAD AND LOAD, PROCEED AND TURN LEFT INTO GEORGE STORER ROAD, OFFLOAD AND LOAD, PROCEED AND TURN RIGHT INTO QUEEN WILLEMINAH, OFFLOAD AND LOAD, PROCEED AND TURN LEFT INTO RIGEL STREET, OFFLOAD AND LOAD, PROCEED AND TURN RIGHT INTO ERIDANUS, OFFLOAD AND LOAD, PROCEED AND TURN RIGHT INTO SKILPAD STREET, OFFLOAD AND LOAD, PROCEED TO CLIFF STREET, OFFLOAD AND LOAD, PROCEED AND TURN TO THE RIGHT INTO KIERRIE KLAPPER STREET, OFFLOAD AND LOAD, PROCEED INTO PIERIE VAN RYNEVELD ROAD, OFFLOAD AND LOAD, PROCEED TURN RIGHT INTO HERTZOG STREET, OFFLOAD AND LOAD, PROCEED AND TURN LEFT INTO DANIE PIENAAR STREET, OFFLOAD AND LOAD, PROCEED AND TURN LEFT INTO DANIE PIENAAR STREET, OFFLOAD AND LOAD, PROCEED AND TURN LEFT INTO DANIE PIENAAR STREET, OFFLOAD AND LOAD, PROCEED AND TURN LEFT INTO DANIE PIENAAR STREET, OFFLOAD AND LOAD, PROCEED AND TURN LEFT INTO PIERRE VAN RYNEVELD TEMPORARY TAXI RANK, OFFLOAD AND LOAD .

RETURN BACK TO DR SAVAGE TAXI RANK USING THE SAME ROUTE

7.1.1.3. DR SAVAGE MAIN TAXI RANK. (Origin), PIERRE VAN REYNEVELD INFORMAL TAXI RANK (Destination) -GPTSH(EPTA)1003.A1(1001U41001U700054803)ALTERNATIVE ROUTE A1: FROM DR SAVAGE TAXI RANK ,LOAD, TURN RIGHT INTO PRINSLOO, PROCEED AND TURN LEFT INTO JACOB MAREE STREET , OFFLOAD AND LOAD , PROCEED AND JOIN RISSIK STREET , OFFLOAD AND LOAD , PROCEED TO WALKER STREET , OFFLOAD AND LOAD , PROCEED AND TURN RIGHT INTO QUEEN WILLEMINAH STREET, OFFLOAD AND LOAD , PROCEED AND TURN RIGHT INTO TITUS STREET , OFFLOAD AND LOAD , PROCEED AND TURN LEFT INTO GEORGE STORER ROAD , OFFLOAD AND LOAD , PROCEED AND TURN RIGHT INTO QUEEN WILLEMINAH STREET , OFFLOAD AND LOAD , PROCEED AND TURN LEFT INTO RIGEL STREET , OFFLOAD AND LOAD , PROCEEDAND TURN RIGHT INTO ERIDANUS STREET, OFFLOAD AND LOAD , PROCEED AND TURN RIGHT INTO SKILPAD STREET , OFFLOAD AND LOAD , PROCEED AND TURN LEFT INTO ELEPHANT STREET , OFFLOAD AND LOAD , PROCEED AND TURN RIGHT INTO ORION STREET , OFFLOAD AND LOAD , PROCEED AND LOAD , PROCEED AND TURN RIGHT INTO ORION STREET , OFFLOAD AND LOAD , PROCEED AND LOAD , PROCEED AND TURN RIGHT INTO ORION STREET , OFFLOAD AND LOAD , PROCEED AND RIGHT INTO MUSKEJAAT STREET , OFFLOAD AND LOAD, PROCEED AND TURN LEFT INTO CLIFF ROAD , OFFLOAD AND LOAD , PROCEED AND TURN LEFT INTO CLIFF ROAD , OFFLOAD AND LOAD , PROCEED AND TURN RIGHT KIERRIE KLAPPER STREET , OFFLOAD AND LOAD , PROCEED INTO PIERRE VAN RYNEVELD ROAD TEMPORARY TAXI RANK , OFFLOAD AND LOAD .

RETURN BACK TO DR SAVAGE USING THE SAME ROUTE

7.1.1.4. DR SAVAGE MAIN TAXI RANK. (Origin), ELARDUS PARK 7 ELEVEN SHOPPING CENTER INFORMAL TAXI RANK. (Destination) - GPTSH(EPTA)1001.A1(1001U41001U500054800)FROM DOCTOR SAVAGE MAIN TAXI RANK, LOAD, TURN RIGHT INTO PRINSLOO STREET, TURN LEFT INTO DOCTOR MANDELA DRIVE, TURN LEFT INTO R21, PROCEED AND TURN LEFT INTO HANS STRYDOM DRIVE, OFFLOAD AND LOAD, PROCEED STRAIGHT WITH HANS STRYDOM AND TURN LEFT INTO ELARDUS PARK INFORMAL TAXI RANK, OFFLOAD AND LOAD.

RETURN USING SAME ROUTE

7.1.1.5. DR SAVAGE MAIN TAXI RANK. (Origin), ERUSMASKLOOF BARNARD STREET INFORMAL TAXI RANK. (Destination) - GPTSH(EPTA)1002(1001U41001U600054801)FROM DR SAVAGE TAXI RANK, TURN RIGHT INTO PRINSLOO STREET, TURN LEFT INTO JACOB MARE, OFFLOAD AND LOAD, PROCEED INTO RISSIK STREET, PROCEED INTO WALKER STREET, OFFLOAD AND LOAD, PROCEED AND TURN RIGHT INTO QUEEN WELLEMINA ,PROCEED AND TURN RIGHT INTO TOTIUS STREET, OFFLOAD AND LOAD, PROCEED AND TURN LEFT INTO GEORGE STORRAR, OFFLOAD AND LOAD, PROCEED AND TURN RIGHT INTO QUEEN WILLEMIAH, OFFLOAD AND LOAD, PROCEED AND TURN LEFT INTO RIGEL AVENUE NORTH, OFFLOAD AND LOAD PROCEED AND TURN RIGHT INTO NOSOB STREET, PROCEED AND TURN RIGHT INTO LOUIS STREET OFF LOAD AND LOAD, PROCEED INTO REUBEN STEYN, PROCEED AND TURN RIGHT INTO PEDI STREET, OFFLOAD AND LOAD, PROCEED AND TURN RIGHT INTO KLIPBANK STREET, OFFLOAD AND LOAD, PROCEED AND TURN LEFT INTO BARNARD STREET, OFFLOAD AND LOAD.

RETURN ROUTE ERUSMASKLOOF TO DR SAVAGE. RETURN USING THE SAME ROUTE

7.1.1.6. DR SAVAGE MAIN TAXI RANK. (Origin), ELARDUS PARK 7 ELEVEN SHOPPING CENTER INFORMAL TAXI RANK. (Destination) - GPTSH(EPTA)1001(1001U41001U500054799)FROM DOCTOR SAVAGE MAIN TAXI RANK, LOAD, TURN RIGHT INTO PRINSLOO STREET, PROCEED AND TURN LEFT INTO JACOB MAREE STREET, OFFLOAD AND LOAD, PROCEED INTO RISSIK STREET, OFFLOAD AND LOAD , PROCEED TO WALKER STREET, OFFLOAD AND LOAD , TURN RIGHT INTO QUEEN WELLEMINAH STREET, PROCEED STRAGHT AND TURN RIGHT INTO 101

TITUS STREET. OFFLOAD AND LOAD. PROCEED AND TURN LEFT INTO GEORGE STORER STREET. OFFLOAD AND LOAD, PROCEED AND TURN RIGHT INTO QUEEN WILLEMINAH, OFFLOAD AND LOAD, PROCEED AND TURN LEFT RIGEL AVENUE, OFFLOAD AND LOAD , PROCEED AND TURN RIGHT INTO ERIDANUS STREET OFFLOAD AND LOAD , PROCEED AND TURN RIGHT INTO SKILPAD STREET, OFFLOAD AND LOAD , PROCEED AND TURN LEFT INTO ELEPHANT STREET , PROCEED AND TURN RIGHT INTO ORION STREET , PROCEED AND TURN RIGHT INTO MUSKETJAAT, OFFLOAD AND LOAD , PROCEED AND TURN LEFT INTO CLIFF AVENUE OFFLOAD AND LOAD, PROCEED AND TURN RIGHT KOEDOESNEK STREET, OFFLOAD AND LOAD, PROCEED AND TURN LEFT INTO HANS STRYDOM DRIVE, OFFLOAD AND LOAD, PROCEED AND TURN RIGHT INTO BOEING STREET, OFFLOAD AND LOAD, PROCEED AND TURN LEFT INTO ALLEN DALE STREET, OFFLOAD AND LOAD , PROCEED AND TURN LEFT INTO ALOETE STREET, OFFLOAD AND LOAD , PROCEED AND TURN LEFT VISCOT STREET, OFFLOAD AND LOAD, PROCEED AND TURN LEFT INTO PIERING STREET, OFFLOAD AND LOAD , PROCEED INTO DEVILLEBOSMAREE STREET , DROP OFF AND LOAD , PROCEED AND TURN RIGHT INTO 7 ELVEN SHOPPING CENTRE INFORMAL TAXI RANK IN ELARDUS PARK, OFFLOAD AND LOAD .

RETURN TO DR SAVAGE USING THE SAME ROUTE.

7.1.1.7. DR SAVAGE MAIN TAXI RANK. (Origin), Delmas NU (Delmas Rural) (Destination) -

GPTSH(EPTA)1005(1001U48205RV10166817) DR SAVAGE MAIN TAXI RANK to MBALENHLE TAXI RANK (DELMAS) FROM DR. SAVAGE TAXI RANK TO PRINSLOO, STRAIGHT TO OR. TAMBO HIGH WAY, TURN LEFT TO HANSTRYDOM, TURN RIGHT INTO DELMAS ROAD OFFLOAD AND LOAD, PROCEED TO BAPSTONTEIN OFFLOAD AND LOAD, PROCEED STRAIGHT TO DELMAS OFFLOADD AND LOAD, PROCEED TO MBALENHLE AND RETURN BACK THE SAME ROUTE.

1) AOGPGP0127289 2) J.M KHUMALO 7701165689080 0	 271 BLOCK PP, SOSHANGUVE, PRETORIA, 0152 Bazaar Pretoria Local and Long Distance Taxi Association 	
4) not available New OL6)	5) 1 x 15 (Seating) Gazette Number: GPGTSHW913 (16 Jul 2019)	

7.1.) Proposed List of Routes

7.1.1.) Minibus taxi-type service

7.1.1.1. MARABASTAD MAIN TAXI RANK (Origin), Marblehall (Destination) -GPTSH(BPLALDTA)0303.A(1001IF1100CX10318831)FROM MARABASTAD TAXI RANK, LOAD TURN LEFT INTO BOOM STREET, TURN LEFT INTO SOUTPAN ROAD, PROCEED AND ENTER THE CIRCLE, TURN LEFT INTO BAVIANSPOORT ROAD, PROCEED INTO MOLOTO ROAD, PROCEED INTO R573 IN MHLANGA, TURN LEFT INTO 115 BATALION ROAD, TURN RIGHT INTO R573, PROCEED STRAIGHT AND TURN LEFT INTO MARBLE HALL TAXI RANK. RETURN BACK THE SAME ROUTE ALTERNATIVE: FROM MARABASTAD TAXI RANK, LOAD TURN LEFT INTO BOOM STREET, TURN LEFT INTO SOUTPAN ROAD, PROCEED AND ENTER THE CIRCLE, TURN LEFT INTO BAVIANSPOORT ROAD, PROCEED INTO MOLOTO ROAD, PROCEED INTO R573 IN MHLANGA, PROCEED ON R573 TURN LEFT INTO MARBLE HALL

TAXI RANK AND BACK THE SAME ROUTE.

7.1.1.2. BELLE OMBRE MAIN TAXI RANK (Origin), Northam (Thabazimbi Rural) (Destination) -

GPTSH(BPLADTA)0307(1001R91201J810278341)FROM PRETORIA BELLE-OMBRE TAXI RANK, LOAD TURN LEFT INTO COWIE STREET, PROCEED AND PASS BOOM STREET, TURN RIGHT INTO BLOED STREET, TURN RIGHT INTO DF MALAN ROAD, OFF RAMP INTO VAN DER HOF ROAD, PROCEED STRAIGHT PASS SWARTSPRUIT, PROCEED INTO BOKENHOUTKLOOF ROAD DROP OFF AND LOAD, PROCEED AND PASS R55, TURN RIGHT INTO CROCODILE STREET, PROCEED STRAIGHT INTO BRITS TAXI RANK, DROP OFF AND LOAD. RETURN TO R511 PROCEED AND PASS WOLWELKRANS ROAD, PASS BETHABIE ROAD, PROCEED TO KLIPOP OFF LOAD AND LOAD, PROCEED IN R511 TO SANDDRIFT OFF AND LOAD, PROCEED PASS KAMEEL DRIFT ROAD, KLIP PLAAT ROAD, PASS R530, PASS LEEUPORT ROAD, TURN LEFT INTO R510 PROCEED PASS PYLKOP ROAD PASS BESTERKRAAL ROAD, PASS KOEDOESKOPP ROAD TURN LEFT INTO BOTHA STREET PROCEED AND TURN LEFT INTO NORTHAM TAXI RANK, DROP OFF AND LOAD. RETURN THE SAME ROUTE TO BELLE-OMBRE TAXI RANK IN PRETORIA.

- 7.1.1.3. BELLE OMBRE MAIN TAXI RANK (Origin), Northam (Thabazimbi Rural) (Destination) -GPTSH(BPLALDTA)0307A(1001R91201J810278344)FROM BELLE-OMBRE TAXI RANK IN PRETORIA, PROCEED INTO N4, PROCEED TO R511 THROUGH HARTEBEESPOORT TO MAJAKANENG, TURN RIGHT INTO PILANESBERG R566 ROAD THROUGH BAPONG, DROP OFF AND LOAD, PROCEED ON R566 PASS SEGWAILANE PASS WONDERKOP, PASS MOLOKWANE VILLAGE, BARSEBE, RANKELENYANE, MODIKWEW, LESUNG AT TSITSING TURN AT TSITSING TURN RIGHT INTO R510, PROCEED PASSING FONTEIN, MOGWASE GA-RAMOKOKA, PROCEED AND TURN RIGHT INTO NORTHAM TAXI RANK TO DROP OFF AND LOAD. RETURN THE SAME ROUTE TO BELLE-OMBRE TAXI RANK IN PRETORIA.
- 7.1.1.4. MARABASTAD MAIN TAXI RANK (Origin), Brits Taxi Rank (Destination) -GPTSH(BPLALDTA)0303(1001IF6000Z810198844)FROM PRETORIA MARABASTAD TAXI RANK, LOAD, TURN LEFT

INTO COWIE STREET, PROCEED

AND PASS BOOM STREET, TURN RIGHT INTO DF MALAN, OFFRAMP INTO VAN DER HOF ROAD, PROCEED STRAIGHT PASS SWARTSPRUIT, PROCEED AND PASS BOKENHOUTKLOOF ROAD DROP OFF AND LOAD AND PASS R566, TURN RIGHT INTO CROCODILE STREET, PROCEED STRAIGHT INTO BRITS TAXI RANK DROP OFF AND RETURN INTO, TURN R511, TURN LEFT INTO PIENAAR STREET, PROCEED INTO HYPER TRUNK TAXI RANK DROP OFF AND LOAD.

ON RETURN: FROM VAN DER HOF ROAD, TURN LEFT INTO BAZAAR STREET, TURN RIGHT INTO COWIE STREET, PROCEED AND ENTER PRETORIA MARABASTAD TAXI RANK.

7.1.1.5. MARABASTAD MAIN TAXI RANK (Origin), modimolle (Nylstroom) (Destination) -GPTSH(BPLALDTA)0301(1001IF520ANG10198845)FROM MARABASTAD TAXI RANK, LOAD TURN LEFT INTO BOOM STREET, TURN LEFT INTO SOUTPAN ROAD, PROCEED AND ENTER THE CIRCLE, TURN RIGHT INTO N1. PROCEED STRAIGHT AND OFF RAMP INTO MARBLE HALL ROAD R33, PROCEED STRAIGHT INTO MODIMOLLE PLAZA TAXI RANK OFFLOAD AND LOAD AND RETURN BACK THE SAME ROUTE.

ALTINATIVE:MODIMOLLE B ROUTE: FROM MARABASTAD TAXI RANK, LOAD AND TURN LEFT INTO COWIE STREET, PROCEED STRAIGHT AND TURN RIHGT INTO BLOED STREET, TURN RIGHT INTO DF MALAN, PROCEED TO WONDERBOOM ROAD AND TURN RIGHT INTO R566, PRCEED AND TURN LEFT INTO R101 AND THEN RIGHT INTO MODIMOLLE TAXI RANK OFFLOAD AND LOAD, RETURN BACK THE SAME ROUTE

7.1.1.6. MARABASTAD MAIN TAXI RANK (Origin), JANE FURSE MAIN TAXI RANK* (Destination) -GPTSH(BPLALDTA)0305(1001IF1001ZA10198846)FROM PRETORIA MARABASTAD TAXI RANK LOAD, TURN LEFT INTO BOOM STREET, TURN RIGHT INTO SCHUBERT STREET, PROCEED AND TURN LEFT INTO SCHOEMAN STREET, PROCEED STRAIGHT AND JOIN N4 TO BRONKORSTPRUIT, PROCEED AND JOIN R25 PROCEED STRAIGHT AND TURN RIGHT INTO R25, AT THE FOURWAYS STOP TURN LEFT TO BRONKONSPRUIT, PROCEED STRAIGHT ON R25, PASS BRONKONSPRUIT, VERENA, DENNILTON UP TO GROBLERSDAL DROP OFF, PROCEED STRAIGHT ON R25, PROCEED AND TURN LEFT AND DROP OFF AT THE FOLLOWING TOWNS: MOTETEMA, TAFELKOP, EENSGEVONDEN, ZUIKERBOSCPLAAS, LUCKAU, VRISCHGEWAAS, GEMSOBOKSPRUIT, KLIPSPRUIT, VERFONTEIN, VLEESCHBOOM, NEBO, RIETFONTEIN, UITKYK, GLENCOWIE, OUDE STAD, MASELEROEM STAD, VERGELEGEN, PROCEED STRAIGHT AND TURN RIGHT INTO JANE FURSE TAXI RANK DROP OFF AND LOAD, RETURN BACK THE SAME ROUTE TO PRETORIA MARABASTAD TAXI RANK.

7.1.1.7. MARABASTAD MAIN TAXI RANK (Origin), WONDERKOP TAXI RANK (Destination) -GPTSH(BPLALDTA)0306(1001IF10024N00198849)FROM BAZAAR TAXI RANK LOADTURN LEFT INTO COWIE STREET, RIGHT INTO BLOED STREET, PROCEED AND TURN RIGHT INTO DF MALAN, PROCEED AND JOIN R511, PROCEED THROUGH HARTEBEES TO MAJAKANENG, TURN RIGHT NITO PILANES R566 THROUGH TO BAPONG, TURN LEFT INTO SEGWAILANE TO WONDERKOP TAXI RANK OFFLOAD AND LOAD, RETURN BACK THE SAME ROUTE TO BAZAAR TAXI RANK. ALTINATIVE: FROM BAZAAR TAXI RANK LOADTURN LEFT INTO COWIE STREET, RIGHT INTO BLOED STREET, PROCEED AND TURN RIGHT INTO DF MALAN, PROCEED AND JOIN R511, PROCEED THROUGH HARTEBEES ROAD TURN LEFT INTO R104, PROCEED TO DAMDORAIN OFFLOAD AND PROCEED TO MAJAKANENG, TURN RIGHT INTO PILANES R566 THROUGH TO BAPONG, TURN LEFT INTO BOP MINE OFFLOAD AND RETURN TO WONDERKOP ROAD, PROCEED AND TURN LEFT INTO SEGWAILANE OFFLOAD AND LOAD AND PROCEED TO WONDERKOP TAXI RANK OFFLOD AND LOAD AND RETURN BACK THE SAME ROUTE.

7.1.1.8. MARABASTAD MAIN TAXI RANK (Origin), Marble Hall (Marblehall) (Via Point 1), Marble Hall (Marblehall) (Destination) -GPTSH(BPLALDTA)0303.INP(1001IF8201N610058112)0304 FROM MARABASTAD TAXI RANK, LOAD TURN LEFT INTO BOOM STREET, TURN LEFT INTO SOUTPAN ROAD, PROCEED AND ENTER THE CIRCLE, TURN LEFT INTO BAVIANSPOORT ROAD, PROCEED INTO MOLOTO ROAD, PROCEED INTO R573 IN MHLANGA, TURN LEFT INTO 15 BATALION ROAD, TURN RIGHT INTO VALBANK ROAD, PROCEED AND TURN LEFT INTO R573, PROCEED AND TURN LEFT INTO MARBLE HALL TAXI RANK.

RETURN USING SAME ROUTE

7.1.1.9. MARABASTAD MAIN TAXI RANK (Origin), Brits Taxi Rank (Destination) -GPTSH(BPLALDTA)0303a.INP(1001IF6000Z810058114)0303 FROM PRETORIA MARABASTAD TAXI RANK, LOAD, TURN LEFT INTO COWIE STREET, PROCEED AND PASS BOOM STREET, TURN RIGHT INTO DF MALAN, OFFRAMP INTO VAN DER HOF ROAD, PROCEED STRAIGHT PASS SWARTSPRUIT, PROCEED AND PASS BOKENHOUTKLOOF ROAD, PROCEED AND PASS R511, PROCEED STRAIGHT INTO N4, PROCEED PASS R566, TURN RIGHT INTO CROCODILE STREET, PROCEED STRAIGHT INTO BRITS TAXI RANK. DROP OFF AND LOAD.

RETURN BACK USING THE SAME ROUTE.

ON RETURN: FROM VAN DER HOF ROAD, TURN LEFT INTO BAZAAR STREET, TURN RIGHT INTO COWIE STREET, PROCEED AND ENTER PRETORIA MARABASTAD TAXI RANK.

7.1.1.1 MARABASTAD MAIN TAXI RANK (Origin), SOSHANGUVE BLOCK T AND V (Destination) -

GPTSH(BPLLDTA)0302(1001IF10021800058454)FROM PRETORIA MARABASTAD TAXI RANK, LOAD, TURN LEFT INTO COWIE STREET, PROCEED AND PASS BOOM STREET, TURN RIGHT INTO DF MALAN, PROCEED AND TURN LEFT INTO PAUL KRUGER STREET, PROCEED TO WONDERBOOM ROAD, TURN LEFT INTO R566, AT THE ROBBOT TURN RIGHT INTO ONDERSTEPOORT RD, PROCEED AND ENTER SOSHANGUVE BLOCK MM, ENTER BLOCK P, ENTER BLOCK Y, R, X, W, S, T, V AND BLOCK KK, DROP OFF ONLY, TURN AT BLOCK T, DROP OFF AND LOAD AND RETURN BACK THE SAME ROUTE TO PRETORIA MARABASTAD TAXI RANK. PICK UP ALL THE WAY UP TO PRETORIA MARABASTAD TAXI RANK

ALTERNATIVELY:

FROM DF MALAN TURN LEFT INTO MABOPANE HIGHWAY, PROCEED AND PASS BLOCK XX, PROCEED AND PASS BLOCK L, TURN RIGHT AT TOTAL GARAGE, PROCEED STRAIGHT INTO BLOCK H, G, F, BB, GG. DROP OFF, PROCEED UNTIL BLOCK JJ DROP OFF AND LOAD. RETURN BACK THE SAME ROUTE

7.1.1.1 MARABASTAD MAIN TAXI RANK (Origin), MABOPANE STATION MAIN TAXI RANK (Destination) -GPTSH(BPLLDTA)0304(1001IF1001T900058456)FROM MARABASTAD MAIN TAXI RANK, LOAD, TURN LEFT INTO MABOPANE HIGHWAY, PROCEED STRAIGHT INTO COMMISSIONER STREET, PROCEED AND TURN RIGHT INTO BUITEKANT STREET, PROCEED AND TURN LEFT INTO MABOPANE STATION, OFFLOAD AND LOAD.

RETURN BACK THE SAME ROUTE

1) AOGPGP0127289 2) W.A NDOU 6003145709083 1	3) 148N GEHARD LUTZ, THE ORCHARDS, PRETORIA, 0201 SOSHANGUVE LOCAL & LONG DISTANCE TAXI ASSOCIATION
4) not available New OL6)	5) 1 x 15 (Seating) Gazette Number: GPGTSHW913 (16 Jul 2019)

7.1.) Proposed List of Routes

7.1.1.) Minibus taxi-type service

- 7.1.1.1. SOSHANGUVE RIETGAT MAIN TAXI RANK (Origin), polokwane pick `n pay taxi rank (Pietersburg) (Destination) -GPTSH(SOLLDTA)3525.A2.INP(1001OK520AJX10119562)FROM RIETGAT TAXI RANK LOAD, TURN LEFT INTO BUITEKANT STREET, TURN LEFT INTO COMMISIONER STREET, TURN LEFT INTI MOPANE STREET TUTN LEFT INTO ROOIVAAL ROAD, TURN LEFT INTO BUILT ROAD, TURN LEFT INTO LESHOF ROAD, TURN LEFT INTO WARMBATH ROAD TURN LEFT INTO MARRY HILL ROAD, TURN LEFT INTO N1 NORTH, PROCEED STRAIGHT INTO POLOKWANE PICK'N PAY TAXI RANK AND RETURN BACK SAME ROUTE TO RIETGAT TAXI RANK.
- 7.1.1.2. SOSHANGUVE RIETGAT MAIN TAXI RANK (Origin), Giyani Taxi Rank (Destination) -GPTSH(SOLLDTA)3526.INP(1001OK520AJX10119563)FROM RIETGAT TAXI RANK LOAD, TURN TURN LEFT INTO BUITEKANT STREET, TURN RIGHT INTO MASHMAID STREET, PROCEED STRAIGHT AND TURN LEFT INTO OUTLINE ROAD, PROCEED AND TURN RIGHT INTO LUCAS MANGOPE ROAD, PROCEED STRAIGHT UNTIL HAMMANSKRAAL AND TURN RIGHT INTO SAPS COLLEGE ROAD AND TURN RIGHT INTO R101, TURN LEFT INTO SECOND ROBOTS, PROCEED STRAIGHT AND TURN LEFT INTO N1 NORTH, PROCEED STRAIGHT AND PASS MANZOLE, MANTSOLE, OFF RAMP INTO MOKGOPONG, ON R101, PROCEED STRAIGHT ON MOKOPANE ON THABO MBEKI ROAD,PROCEED STRAIGHT ON R101 UNTIL POLOKWANE, PROCEED STRAIGHT IN GROBLER STREET, TURN LEFT INTO MOEKETSI ROAD, PROCEED STRIGHT INTO MAPALOLE AND PROCEED STRAIGHT INTO MAPAPATI VILLAGE, TURN RIGHT INTO GIYANE TAXI RANK LOFF LOAD AND LOAD AND RETURN BACK SAME ROUTE TO RIETGAT TAXI RANK.
- 7.1.1.3. SOSHANGUVE RIETGAT MAIN TAXI RANK (Origin), Kwamhlanga NU (Kwamahlanga) (Destination) -GPTSH(SOLLDTA)3527(10010K8201D510119564)3527 FROM RIETGAT TAXI RANK LOAD TURN RIGHT INTO BUITEKANT STREET TURN LEFT INTO COMMISIONER TURNLEFT INTO MOPANE ROAD, TURN RIGHT INTO M35 SOUTPAN ROAD, TRUN LEFT INTO ROOIVAAL ROAD, TURN LEFT INTI WARMBATH ROAD, TURN LEFT INTO VAALMASDAL ROAD AND PASS VAALMANSDAL MILITARY BASE, PROCEED STRAIGHT AND TURN RIGHT INTO 573 ROAD MOLOTO ROAD, PROCEED STRAIGHT AND PASS MOLOTO PROCEED AND TURN INTO KWAMHLANGA TAXI RANK FROP OFF AND LOAD AND RETURN BACK SAME ROUTE TO RIETGAT TAXI RANK.
- 7.1.1.4. SOSHANGUVE RIETGAT MAIN TAXI RANK (Origin), polokwane pick `n pay taxi rank (Pietersburg) (Destination) -GPTSH(SOLLDTA)3525.INP(10010K520AJX10119560)FROM RIETGAT TAXI RANK LOAD, TURN LEFT INTO BUITEKANT STREET, TURN RIGHT INTO MASHMAID STREET, PROCEED STRAIGHT AND TURN LEFT INTO OUTLINE ROAD, PROCEED AND TURN RIGHT INTO LUCAS MANGOPE ROAD, PROCEED STRAIGHT UNTIL HAMMANSKRAAL AND TURN RIGHT INTO SAPS COLLEGE ROAD AND TURN RIGHT INTO R101, TURN LEFT INTO SECOND ROBOTS, PROCEED STRAIGHT AND TURN LEFT INTO N1 NORTH, PROCEED STRAIGHT AND PASS MANZOLE, MANTSOLE, OFF RAMP INTO MOKGOPONG, ON R101, PROCEED STRAIGHT ON MOKOPANE

ON THABO MBEKI ROAD, PROCEED STRAIGHT ON R101 UNTIL POLOKWANE TURN LEFT INTO BOK STREET PROCEED STRAIGHT AND TURN RIGHT INTO RISSIK STREET, TURN RIGHT INTO PAUL KRUGER STREET UNTIL POLOKWANE PICK'N PAY TAXI RANK DROP OFF AND LOAD AND RETURN BACK SAME ROUTE TO RIETGAT TAXI RANK.

- 7.1.1.5. SOSHANGUVE RIETGAT MAIN TAXI RANK (Origin), polokwane pick `n pay taxi rank (Pietersburg) (Destination) -GPTSH(SOLLDTA)3525.A1.INP(1001OK520AJX10119561)FROM RIETGAT TAXI RANK LOAD, TURN LEFT INTO BUITEKANT STREET, TURN RIGHT INTO MASHMAID STREET, PROCEED STRAIGHT AND TURN LEFT INTO OUTLINE ROAD, PROCEED AND TURN RIGHT INTO LUCAS MANGOPE ROAD, PROCEED STRAIGHT UNTIL HAMMANSKRAAL, PROCEED STRAIGHT ON LUCAS MANGOPE TURN RIGHT INTO TEMBA SHOPPING COMPLEX AND TURN RIGHT AN DPROCEED STRAIGHT ON TURN LEFT INTO R101, PASS MOKOPONG, PROCEED STRAIGHT ON MOKOPANE ON THABO MBEKI ROAD, PROCEED STRAIGHT ON R101 UNTIL POLOKWANE TURN LEFT INTO BOK STREET PROCEED STRAIGHT AND TURN RIGHT INTO RISSIK STREET, TURN RIGHT INTO PAUL KRUGER STREET UNTIL POLOKWANE PICK'N PAY TAXI RANK DROP OFF AND LOAD AND RETURN BACK SAME ROUTE TO RIETGAT TAXI RANK.
- 7.1.1.6. RIET-GAT TAXI RANK (MABOPANE) (Origin), SOSHANGUVE BLOCK NN (Destination) -GPTSH(SOLLDTA)3512.A1(1001KJ10020200057152)ALTERNATIVE:A1 FROM SOSHANGUVE RIETGAT MAIN TAXI RANK, LOAD, PROCEED STRAIGHT INTO CARAVAN ROAD, OFFLOAD AND LOAD, TURN LEFT BETWEEN BLOCK BB AND DD, OFFLOAD AND LOAD, TURN RIGHT INTO BLOCK DD, OFFLOAD AND LOAD, PROCEED AND MAKE A U-TURN AT END OF ROAD CIRCLE, DROP OFF AND LOAD,

RETURN

FROM BLOCK DD END OF ROAD CIRCLE, PROCEED AND TURN RIGHT BETWEEN BLOCK DD AND BB, OFFLOAD AND LOAD, PROCEED AND TURN LEFT INTO MASHAMAITE GARAGE ROAD, OFFLOAD AND LOAD, PROCEED AND TURN LEFT INTO BUITERKANT STREET, PROCEED AND TURN RIGHT INTO RIETGAT MAIN TAXI RANK, OFFLOAD AND LOAD.

7.1.1.7. SOSHANGUVE RIETGAT MAIN TAXI RANK (Origin), SOSHANGUVE BLOCK F, G AND H. (TRANSFER) (Destination) - GPTSH(SOLLDTA)3501.A1(1001OK10020W00056663)ALTERNATIVE :A1

FROM RIETGAT MAIN TAXI RANK, LOAD, PROCEED STRAIGHT INTO CARAVAN ROAD, TURN RIGHT INTO BLOCK AA, DROP OFF AND LOAD, PROCEED INTO NYATHIKAZI ROAD. DROP OFF AND LOAD, PROCEED AND TURN LEFT INTO BUITEKANT STREET, DROP OFF AND LOAD, TURN LEFT INTO F WEST ROAD, DROP OFF AND LOAD, PROCEED STRAIGHT AND TURN LEFT INTO OLD OFFICE ROAD, AT 3 WAY STOP TURN LEFT INTO TOTAL GARAGE ROAD BLOCK F, PROCEED STRAIGHT BETWEEN BLOCK F AND H, PROCEED STRAIGHT PASS FALALA UNTIL ENGEN GARAGE, BLOCK CC. RETURN BACK LOADING AND OFFLOADING, TURN LEFT INTO VILAKAZI ROAD, PROCEED STRAIGHT AND TURN RIGHT INTO COLLEGE ROAD PROCEED STRAIGHT UNTIL TRANSFER, DROP OFF AND LOAD ALONG THE ROUTE.

7.1.1.8. RIET-GAT TAXI RANK (MABOPANE) (Origin), SOSHANGUVE BLOCK K, L AND M ENDING AT CIRCUIT OFFICE (Destination) - GPTSH(SOLLDTA)3501.A3(1001KJ10020X00056672)ALTERNATIVE:3 FROM RIETGAT MAIN TAXI RANK, LOAD, TURN RIGHT INTO BUITERKANT STREET, PROCEED AND TURN RIGHT INTO BLOCK K, DROP OFF AND LOAD, PROCEED STRAIGHT INTO BLOCK M, DROP OFF AND LOAD, PROCEED UNTIL SOSHANGUVE TSHWANE UNIVERSITY OF TECHNOLOGY, DROP OFF AND LOAD, TURN RIGHT INTO T.U.T ROAD, PROCEED UNTIL CIRCUIT OFFICE, DROP OFF AND LOAD.

RETURN:

FROM CIRUIT OFFICE, LOAD, PROCEED STRAIGHT UNTIL T.U.T MAIN GATE, DROP OFF AND LOAD, PROCEED AND TURN RIGHT INTO PHILLIP ROAD, TURN RIGHT INTO BLOCK V V, PROCEED WITHIN BLOCK V V, TURN RIGHT INTO PHILLIP ROAD, PROCEED UNTIL TRANSFER ROAD, DROP OFF AND LOAD, PROCEED STRAIGHT AND RETURN BACK TO RIERGAT MAIN TAXI RANK.

7.1.1.9. RIET-GAT TAXI RANK (MABOPANE) (Origin), PRETORIA BLOED STREET RETAIL PARK MAIN TAXI RANK (Destination) - GPTSH(SOLLDTA)3507(1001KJ1001MX00056716)FROM RIETGAT MAIN TAXI RANK, LOAD, TURN RIGHT INTO BUITERKANT STREET, PROCEEED AND TURN LEFT INTO COMMISIONER STREET, PROCEED STRAIGHT INTO R80, TURN LEFT INTO MOPANE ROAD, TURN RIGHT INTO SOUTPAN ROAD (M35), OFFLOAD, PROCEEED TO ONDERSTERPOORT HOSPITAL, OFFLOAD, TURN LEFT INTO R566, PROCEED AND TURN RIGHT INTO M1 SOUTH, PROCEED TO PRETORIA ROAD, DROP OFF AND LOAD, PROCEED AND TURN RIGHT INTO PAUL KRUGER STREET, OFFLOAD AND LOAD, TURN LEFT INTO BOOM STREET, OFFLOAD, TURN RIGHT INTO PRINSLOO STREET, OFFLOAD, TURN RIGHT INTO BLOED STREET, PROCEED AND TURN RIGHT INTO BLOED STREET MAIN TAXI RANK, DROP OFF AND LOAD.

RETURN:

FROM BLOED STREET MAIN TAXI RANK, LOAD, TURN RIGHT INTO BLOED STREET, TURN RIGHT INTO PAUL KRUGER STREET, PROCEED STRAIGHT INTO MANSFIELD ROAD OR PAULKRUGER STREET, OFFLOAD,

PROCEED AND STRAIGHT INTO DF MALAN ROAD, TURN LEFT INTO R566, TURN RIGHT INTO M35 (SOUTPAN ROAD), OFFLOAD, TURN LEFT INTO MOPANE ROAD, OFFLOAD, TURN RIGHT INTO COMMISIONER STREET, OFFLOAD, PROCEED AND TURN RIGHT INTO BUITERKANT STREET, OFFLOAD, PROCEED AND TURN LEFT INTO RIETGAT MAIN TAXI RANK.

7.1.1.1 RIET-GAT TAXI RANK (MABOPANE) (Origin), PRETORIA BLOED STREET RETAIL PARK MAIN TAXI RANK (Destination) - GPTSH(SOLLDTA)3507.A1(1001KJ1001MX00056717)ALTERNATIVE:

FROM RIETGAT MAIN TAXI RANK, LOAD, TURN RIGHT INTO BUITERKANT STREET, PROCEEED, TURN LEFT INTO COMMISIONER STREET, PROCEED STRAIGHT INTO BUITERKANT STREET, PROCEEED, TURN LEFT INTO SOUTPAN ROAD (M35), OFFLOAD, PROCEEED TO ONDERSTERPOORT HOSPITAL, OFFLOAD, TURN RIGHT INTO R556, PROCEED AND TURN RIGHT INTO M1, PROCEED AND PASS PRETORIA ROAD, DROP OFF AND LOAD, PROCEED AND TURN RIGHT INTO PAUL KRUGER STREET, DROP OFF AND LOAD, PROCEED AND TURN LEFT INTO VERMEULIN STREET, OFFLOAD, TURN LEFT INTO VAN DER WALT STREET, OFFLOAD, TURN RIGHT INTO BOOM STREET, OFFLOAD, TURN RIGHT INTO PRINSLOO STREET, OFFLOAD, PROCEED AND TURN RIGHT INTO BLOED STREET RETAIL PARK MAIN TAXI RANK, DROP OFF AND LOAD.

RETURN:

FROM BLOED STREET MAIN TAXI RANK, LOAD, TURN RIGHT INTO BLOED STREET, TURN RIGHT INTO PAUL KRUGER STREET, PROCEED STRAIGHT INTO MANSFIELD ROAD OR PAUL KRUGER STREET, PROCEED STRAIGHT INTO DF MALAN ROAD, TURN LEFT INTO R566, TURN RIGHT INTO M35 SOUTPAN ROAD, OFFLOAD, TURN LEFT INTO MOPANE ROAD, OFFLOAD, TURN RIGHT INTO COMMISIONER STREET, OFFLOAD, PROCEED AND TURN RIGHT INTO BUITERKANT STREET OFFLOAD, PROCEED AND TURN LEFT INTO RIETGAT MAIN TAXI RANK.

ALTERNATIVE RETURN:

FROM BLOED STREET MAIN TAXI RANK, LOAD, TURN RIGHT INTO BLOED STREET, TURN RIGHT INTO PAUL KRUGER STREET, PROCEED STRAIGHT INTO MANSFIELD ROAD OR PAULKRUGER STREET, PROCEED STRAIGHT INTO DF MALAN ROAD, TURN LEFT INTO R566, PROCEED STRAIGHT AND TURN LEFT INTO R80, PROCEED STRAIGHT INTO COMMISINER STREET, OFFLOAD, TURN RIGHT INTO BUITERKANT STREET, OFFLOAD, PROCEED AND TURN LEFT INTO RIETGAT MAIN TAXI RANK.

7.1.1.1 RIET-GAT TAXI RANK (MABOPANE) (Origin), PRETORIA BELLE OMBRE MAIN TAXI RANK (Destination) -GPTSH(SOLLDTA)3506(1001KJ1001R800056714)FROM RIETGAT MAIN TAXI RANK, LOAD, TURN RIGHT INTO BUITERKANT STREET, PROCEED AND TURN LEFT INTO COMMISIONER STREET, PROCEED STRAIGHT INTO R80, OFF RAMP AND TURN LEFT INTO BREMMER STREET, OFFLOAD, PROCEED AND TURN LEFT INTO MOOT STREET, OFFLOAD, TURN RIGHT INTO DF MALAN ROAD, OFFLOAD, PROCEED AND TURN LEFT INTO BOOM STREET, OFFLOAD, PROCEED AND TURN LEFT INTO PORTGITER STREET, OFFLOAD, PROCEED AND TURN RIGHT INTO BELLE OMBRE PLAZA MAIN TAXI RANK, DROP OFF AND LOAD.

RETURN :

FROM BELLE OMBRE PLAZA MAIN TAXI RANK, LOAD, PROCEED STRAIGHT INTO SCHUBARD STREET, TURN RIGHT INTO BLOED STREET, PROCEED AND TURN RIGHT INTO DF MALAN ROAD, PROCEED AND TURN LEFT INTO R80, PROCEED STRAIGHT INTO COMMISSIONER STREET, OFFLOAD, PROCEED AND TURN RIGHT INTO BUITERKANT STREET, OFFLOAD, PROCEED AND TURN LEFT INTO RIETGAT MAIN TAXI RANK.

7.1.1.1 RIET-GAT TAXI RANK (MABOPANE) (Origin), BELLE OMBRE STATION MAIN TAXI RANK (Destination) -GPTSH(SOLLDTA)3506.A1(1001KJ1001RA00056715)ALTERNATIVE: FROM RIETGAT MAIN TAXI RANK, LOAD, TURN RIGHT INTO BUITERKANT STREET, PROCEED AND TURN LEFT INTO COMMISIONER STREET, PROCEED STAIGHT INTO R80, OFF RAMP AND TURN LEFT INTO BREMMER STREET, OFFLOAD, PROCEED AND TURN LEFT INTO MOOT STREET, OFFLOAD, TURN RIGHT INTO DF MALAN ROAD, OFFLOAD, PROCEED AND TURN LEFT INTO BOOM STREET, OFFLOAD, PROCEED AND TURN LEFT INTO COWIE STREET, PROCEED AND TURN RIGHT INTO BELLE OMBRE STATION MAIN TAXI RANK, DROP OFF AND LOAD.

RETURN:

FROM BELLE OMBRE MAIN TAXI RANK, LOAD, TURN LEFT INTO COWIE STREET, TURN RIGHT INTO BLOED STREET, PROCEED AND TURN RIGHT INTO DF MALAN ROAD, TURN LEFT INTO MABOPANE HIGH-WAY (R80), PROCEED STAIGHT INTO COMMISIONER STREET, OFFLOAD, PROCEED AND TURN RIGHT INTO BUITERKANT STREET, OFFLOAD, PROCEED AND TURN LEFT INTO RIETGAT MAIN TAXI RANK, DROP OFF AND LOAD.

7.1.1.1 RIET-GAT TAXI RANK (MABOPANE) (Origin), PRETORIA BLOED STREET RETAIL PARK MAIN TAXI RANK (Destination) - GPTSH(SOLLDTA)3505.A2(1001KJ1001MX00056712)ALTERNATIVE: FROM RIETGAT MAIN TAXI RANK, LOAD, TURN RIGHT INTO BUITERKANT STREET, PROCEED AND TURN LEFT INTO COMMISIONER STREET, PROCEED STRAIGHT INTO R80, PROCEED STRAIGHT AND TURN RIGHT INTO DF MALAN, TURN LEFT INTO BOOM STREET, DROP OFF, TURN RIGH INTO SCHURBAT STREET, DROP OFF ONLY,

TURN LEFT INTO VERMEULEN STREET, DROP OFF, PROCEED STRAIGHT AND TURN LEFT INTO BEATRIX STREET, DROP OFF, TURN RIGHT INTO DR SAVAGE ROAD, DROP OFF, PROCEED AND TURN RIGHT INTO BLOED STREET, DROP OFF, PROCEED AND TURN RIGHT INTO BLOED STREET MAIN TAXI RANK, DROP OFF AND LOAD.

RETURN :

FROM BLOED MAIN TAXI RANK, LOAD, TURN RIGHT INTO BLOED STREET, TURN RIGHT INTO DF MALAN ROAD, TURN LEFT INTO R80, PROCEED STRAIGHT INTO COMMISSIONER STREET, PROCEED AND TURN RIGHT INTO BUITERKANT STREET, PROCEED AND TURN LEFT IINTO RIETGAT MAIN TAXI RANK. DROP OFF.

7.1.1.1 RIET-GAT TAXI RANK (MABOPANE) (Origin), PRETORIA BLOED STREET RETAIL PARK MAIN TAXI RANK (Destination) - GPTSH(SOLLDTA)3505.A3(1001KJ1001MX00056713)ALTERNATIVE : FROM RIETGAT MAIN TAXI RANK, LOAD, TURN RIGHT INTO BUITERKANT STREET, PROCEED AND TURN LEFT INTO COMMISIONER STREET, PROCEED UNTIL R80, PROCEED STRAIGHT AND TURN RIGHT INTO DF MALAN ROAD, TURN LEFT INTO BOOM STREET, OFFLOAD, TURN RIGHT INTO SCHURBAT STREET, DROP OFF ONLY, TURN LEFT INTO VERMEULEN STREET, OFFLOAD, PROCEED AND TURN LEFT INTO BEATRIX STREET, OFFLOAD, PROCEED AND TURN LEFT INTO PROES STREET, OFFLOAD, TURN RIGHT INTO DU TOIT STREET, OFFLOAD, PROCEED STRAIGHT AND JOIN BLOED STREET, TURN RIGHT INTO BLOED STREET MAIN TAXI RANK. DROP OFF AND LOAD.

RETURN :

FROM BLOED MAIN TAXI RANK, LOAD, TURN RIGHT INTO BLOED STREET, TURN RIGHT INTO DF MALAN ROAD, TURN LEFT INTO R80, PROCEED STRAIGHT INTO COMMISSIONER STREET, PROCEED AND TURN RIGHT INTO BUITERKANT STREET, PROCEED AND TURN LEFT IINTO RIETGAT MAIN TAXI RANK. DROP OFF.

7.1.1.1 RIET-GAT TAXI RANK (MABOPANE) (Origin), SOSHANGUVE BLOCK HH (Destination) -GPTSH(SOLLDTA)3510(1001KJ10021100056710)FROM RIETGAT MAIN TAXI RANK, LOAD, TURN LEFT INTO BUITEKANT STREET, PROCEED TO BLOCK IA TO FF, DROP OFF AND LOAD, PROCEED TO BLOCK LL AND GG, OFFLOAD AND LOAD, PROCEED TO BLOCK JJ AND HH, DROP OFF AND LOAD, TURN RIGHT INTO BLOCK HH, DROP OFF AND LOAD,

RETURN:

FROM SOSHANGUVE BLOCK HH, LOAD, PROCEED AND TURN LEFT INTO LERATO BOTTLE STORE ROAD, OFFLOAD AND LOAD, TURN LEFT INTO BUITEKANT STREET, LOAD AND OFFLOAD, PROCEED AND TURN RIGHT INTO RIETGAT MAIN TAXI RANK.

7.1.1.1 SOSHANGUVE RIETGAT MAIN TAXI RANK (Origin), SOSHANGUVE BLOCK F, G AND H. (TRANSFER) (Destination) -GPTSH(SOLLDTA)3501.A2(10010K10020W00056711)ALTERNATIVE : FROM REITGAT MAIN TAXI RANK, LOAD, TURN RIGHT INTO BUITEKANT STREET, TURN LEFT AT GARDEN CENTRE, PROCEED STRAIGHT AND TURN LEFT INTO TOTAL GARAGE ROAD, PROCEED AND TURN RIGHT INTO HALALA ROAD, TURN RIGHT INTO COLLEGE ROAD. PROCEED STRAIGHT UNTIL TRANSFER, DROP OFF AND LOAD ALONG THE ROUTE.

RETURN BACK THE SAME ROUTE TO RIETGAT MAIN TAXI RANK.

7.1.1.1 RIET-GAT TAXI RANK (MABOPANE) (Origin), PRETORIA BLOED STREET RETAIL PARK MAIN TAXI RANK (Destination) - GPTSH(SOLLDTA)3505.A4(1001KJ1001MX00056702)ALTERNATIVE:A4 FROM RIETGAT MAIN TAXI RANK, LOAD, TURN RIGHT INTO BUITERKANT STREET, PROCEED AND TURN LEFT INTO COMMISIONER STREET, PROCEED STRAIGHT INTO R80, PROCEED AND TURN RIGHT INTO DF MALAN ROAD, TURN LEFT INTO BOOM STREET, OFFLOAD, PROCEED AND TURN RIGHT INTO PAUL KRUGER, OFFOAD, TURNLEFT INTO VERMEULIN STREET, OFFLOAD, TURN LEFT INTO VANDER WALT STREET, OFFLOAD, TURN RIGHT INTO BOOM STREET, OFFLOAD, TURN RIGHT INTO PRINSLO STREET, PROCEED AND TURN RIGHT INTO BLOED STREET RATEIL PARK MAIN TAXI RANK.

RETURN :

FROM BLOED MAIN TAXI RANK, LOAD, TURN RIGHT INTO BLOED STREET, TURN RIGHT INTO DF MALAN ROAD, TURN LEFT INTO R80, PROCEED STRAIGHT INTO COMMISSIONER STREET, PROCEED AND TURN RIGHT INTO BUITERKANT STREET, PROCEED AND TURN LEFT IINTO RIETGAT MAIN TAXI RANK. DROP OFF.

7.1.1.1 RIET-GAT TAXI RANK (MABOPANE) (Origin), PRETORIA BLOED STREET RETAIL PARK MAIN TAXI RANK (Destination) - GPTSH(SOLLDTA)3505.A5(1001KJ1001MX00056709)ALTERNATIVE :A5 FROM RIETGAT MAIN TAXI RANK, LOAD, TURN RIGHT INTO BUITERKANT STREET, PROCEED AND TURN LEFT INTO COMMISIONER STREET, PROCEED STRAIGHT INTO R80, PROCEED AND OFF-RAMP LEFT INTO BREMMER STREET, OFFLOAD, PROCEED AND TURN LEFT INTO MOOT STREET, OFFLOAD, TURN RIGHT INTO

DF MALAN ROAD, OFFLOAD, PROCEED AND TURN LEFT INTO BOOM STREET, OFFLOAD, PROCEED AND TURN RIGHT INTO PRINSLO STREET, OFFLOAD, TURN RIGHT INTO BLOED STREET, PROCEED AND TURN RIGHT INTO BLOED STREET MAIN TAXI RANK.

RETURN :

FROM BLOED MAIN TAXI RANK, LOAD, TURN RIGHT INTO BLOED STREET, TURN RIGHT INTO DF MALAN ROAD, TURN LEFT INTO R80, PROCEED STRAIGHT INTO COMMISSIONER STREET, PROCEED AND TURN RIGHT INTO BUITERKANT STREET, PROCEED AND TURN LEFT IINTO RIETGAT MAIN TAXI RANK. DROP OFF.

7.1.1.1 RIET-GAT TAXI RANK (MABOPANE) (Origin), PRETORIA BLOED STREET RETAIL PARK MAIN TAXI RANK (Destination) - GPTSH(SOLLDTA)3505.A1(1001KJ1001MX00056690)A1 ALTERNATIVE:A1 FROM RIETGAT MAIN TAXI RANK, LOAD, TURN RIGHT INTO BUITERKANT STREET, PROCEED AND TURN LEFT INTO COMMISIONER STREET, PROCEED STRAIGHT INTO R80, PROCEED STRAIGHT AND TURN RIGHT INTO DF MALAN ROAD, TURN LEFT INTO BOOM STREET, OFFLOAD, TURN RIGHT INTO SCHUBARD STREET, OFFLOAD, TURN LEFT INTO VERMEULEN STREET, OFFLOAD, TURN LEFT INTO DU TOIT STREET, OFFLOAD, PROCEED AND TURN LEFT INTO BLOED STREET, OFFLOAD, PROCEED AND TURN RIGHT INTO BLOED STREET RETAIL PARK MAIN TAXI RANK, DROP OFF AND LOAD.

RETURN :

FROM BLOED MAIN TAXI RANK, LOAD, TURN RIGHT INTO BLOED STREET, TURN RIGHT INTO DF MALAN ROAD, TURN LEFT INTO R80, PROCEED STRAIGHT INTO COMMISSIONER STREET, PROCEED AND TURN RIGHT INTO BUITERKANT STREET, PROCEED AND TURN LEFT IINTO RIETGAT MAIN TAXI RANK. DROP OFF.

7.1.1.2 RIET-GAT TAXI RANK (MABOPANE) (Origin), WONDERPARK SHOPPING COMPLEX TAXI RANK (Destination) -GPTSH(SOLLDTA)3504(1001KJ1001UM00056697)FROM RIETGAT MAIN TAXI RANK, LOAD, TURN RIGHT INTO BUITEKANT STREET, PROCEED AND PASS COMMISIONER STREET, TURN RIGHT INTO RUTH FIRST STREET, TURN LEFT INTO M17, TURN LEFT INTO M20 (HEBRON ROAD), PROCEED AND TURN RIGHT INTO M20 (ROSSLYN ROAD), TURN RIGHT INTO PIET PRETORIUS STREET, PROCEED AND TURN LEFT INTO DE-WAAL STREET, TURN RIGHT INTO DOREEN LAAN STREEET, TURN LEFT INTO FIRST AVENUE, TURN RIGHT INTO REGINALD LAAN STREET, TURN LEFT INTO DALE LAAN, DROP OFF AND LOAD, PROCEED TO AKASIA MUNICIPALITY OFFICES, OFFLOAD AND LOAD, TURN RIGHT INTO HENDRICK STREET, TURN LEFT INTO WONDERPARK SHOPPING COMPLEX, OFFLOAD AND LOAD.

RETURN BACK USING THE SAME ROUTE.

7.1.1.2 RIET-GAT TAXI RANK (MABOPANE) (Origin), AKASIA STATION MAIN TAXI RANK (Destination) -GPTSH(SOLLDTA)3503(1001KJ10020Y00056685)FROM RIETGAT MAIN TAXI RANK, LOAD, TURN RIGHT INTO BUITEKANT STREET, PROCEED AND PASS COMMISIONER STREET, TURN RIGHT INTO RUTH FIRST STREET, TURN LEFT INTO M17, TURN LEFT INTO M20 (HEBRON ROAD), PROCEED AND TURN RIGHT INTO M20 (ROSSLYN ROAD), TURN RIGHT INTO PIET PRETORIUS STREET, PROCEED AND TURN LEFT INTO DE-WAAL STREET, TURN RIGHT INTO DOREEN LAAN STREEET, PROCEED AND TURN LEFT INTO FRED OTTO STREET, PROCEED AND ENTER AKASIA STATION MAIN TAXI RANK, DROP OFF AND LOAD.

RETURN USING SAME ROUTE

7.1.1.2 RIET-GAT TAXI RANK (MABOPANE) (Origin), PRETORIA BLOED STREET RETAIL PARK MAIN TAXI RANK (Destination) - GPTSH(SOLLDTA)3505(1001KJ1001MX00056687)FROM RIETGAT MAIN TAXI RANK, LOAD, TURN RIGHT INTO BUITERKANT STREET, PROCEED AND TURN LEFT INTO COMMISIONER STREET, PROCEED STRAIGHT INTO R80, PROCEED STRAIGHT AND TURN RIGHT INTO DF MALAN ROAD, TURN LEFT INTO BOOM STREET, OFFLOAD, TURN RIGH INTO SCHURBAT STREET, DROP OFF ONLY, TURN LEFT INTO VERMEULEN STREET, DROP OFF, TURN LEFT INTO VAN DER- WALT STREET, DROP OFF ONLY, TURN RIGHT INTO BOOM STREET, DROP OFF, TURN RIGHT INTO PRINSLO STREET, TURN RIGHT INTO BLOED STREET, PROCEED AND TURN RIGHT INTO BLOED STREET RETAIL PARK MAIN TAXI RANK. DROP OFF AND LOAD.

RETURN :

FROM BLOED MAIN TAXI RANK, LOAD, TURN RIGHT INTO BLOED STREET, TURN RIGHT INTO DF MALAN ROAD, TURN LEFT INTO R80, PROCEED STRAIGHT INTO COMMISSIONER STREET, PROCEED AND TURN RIGHT INTO BUITERKANT STREET, PROCEED AND TURN LEFT IINTO RIETGAT MAIN TAXI RANK. DROP OFF.

7.1.1.2 RIET-GAT TAXI RANK (MABOPANE) (Origin), SOSHANGUVE BLOCK K, L AND M ENDING AT CIRCUIT OFFICE (Destination) - GPTSH(SOLLDTA)3501.A4(1001KJ10020X00056674)ALTERNATIVE:A4 FROM RIETGAT MAIN TAXI RANK, LOAD, TURN RIGHT INTO BUITERKANT STREET, PROCEED AND TURN RIGHT UNTIL BLOCK K (POWER STATION) PROCEED WITHIN BLOCK K, PROCEED AND PASS MASHIGO FUNERAL UNDERTAKER, PROCEED TURN RIGHT AT KALALA SHOPPING CENTRE (HILTOP), PROCEED STRAIGHT UNTIL

T.JUNCTION AND TURN LEFT INTO T.U.T ROAD, TURN RIGHT AND PROCEED TOWARDS T.U.T MAIN GATE, PROCEED AND TURN LEFT INTO PHILLIP ROAD, DROP OFF AND LOAD, TURN RIGHT INTO BLOCK V V, PROCEED WITHIN BLOCK V V, TURN RIGHT INTO PHILLIP ROAD, PROCEED UNTIL TRANSFER ROAD, DROP OFF AND LOAD,

PROCEED STRAIGHT AND RETURN BACK TO RIERGAT MAIN TAXI RANK.

7.1.1.2 RIET-GAT TAXI RANK (MABOPANE) (Origin), ROSSLYN MAIN TAXI RANK (Destination) -GPTSH(SOLLDTA)3502(1001KJ1001Q600056680)NO INFORMATION ON ARTA FORM FROM REITGAT MAIN TAXI RANK, LOAD, TURN RIGHT INTO BUITERKANT STREET, PROCEED AND PASS COMMISIONER STREET, TURN RIGHT INTO RUTH FIRST STREET, TURN LEFT INTO M17, TURN LEFT INTO M20 (HEBRON ROAD), PROCEED AND TURN RIGHT INTO M20 (ROSSLYN ROAD), TURN RIGHT INTO KITSHOFF STREET, DROP OFF ONLY, TURN LEFT INTO PIET RAUTERNBACH STREET, DROP OFF ONLY, TURN LEFT INTO R566, DROP OFF, TURN RIGHT INTO HARDIE MULLER STREET, DROP OFF, PROCEED AND TURN RIGHT INTO FRANCE DU TOIT STREET, DROP OFF, PROCEED UNTIL BMW FACTORY, DROP OFF, TURN RIGHT INTO COR DELFOS STREET, DROP OFF, TURN RIGHT INTO HENDRIC VAN ECK STREET, DROP OFF, PROCEED AND TURN RIGHT INTO ERNEST OPPENHEIMER STREET, DROP OFF, PROCEED AND TURN LEFT INTO HILIUM STREET, DROP OFF, PROCEED AND TURN RIGHT INTO M20 (ROSSLYN ROAD), PROCEED AND TURN RIGHT INTO PIET PRETORIUS STREET, PROCEED AND TURN RIGHT INTO M20 ROSSLYN MAIN TAXI RANK, DROP OFF AND LOAD. RETURN

FROM ROSSLYN MAIN TAXI RANK, TURN LEFT INTO PIET PRETORIUS STREET, TURN LEFT INTO M20 ROSSLYN ROAD, PROCEED AND TURN LEFT M20 (HEBRON ROAD), TURN RIGHT INTO M17, PROCEED AND TURN RIGHT INTO RUTH FIRST ROAD, TURN LEFT INTO BUITEKANT STREET, PROCEED STRAIGHT TO RIETGAT MAIN TAXI RANK DROP OFF AND LOAD.

7.1.1.2 SOSHANGUVE RIETGAT MAIN TAXI RANK (Origin), SOSHANGUVE BLOCK F, G AND H. (TRANSFER) (Destination) -GPTSH(SOLLDTA)3501(1001OK10020W00056661)FROM RIETGAT MAIN TAXI RANK, LOAD, TURN RIGHT INTO BUITEKANT STREET, TURN LEFT INTO F WEST ROUTE, PROCEED STRAIGHT, TURN LEFT INTO OLD OFFICE ROAD, AT 3 WAY STOP TURN LEFT INTO TOTAL GARAGE ROAD BLOCK F, PROCEED STRAIGHT BETWEEN BLOCK F AND H, PROCEED STRAIGHT PASS FALALA UNTIL ENGEN GARAGE, BLOCK CC. RETURN BACK LOADING AND OFFLOADING, TURN LEFT INTO VILAKAZI ROAD, PROCEED STRAIGHT AND TURN RIGHT INTO COLLEGE ROAD PROCEED STRAIGHT UNTIL TRANSFER, DROP OFF AND LOAD ALONG THE ROUTE.

RETURN BACK THE SAME ROUTE TO RIETGAT MAIN TAXI RANK.

7.1.1.2 RIET-GAT TAXI RANK (MABOPANE) (Origin), SOSHANGUVE EXTENTION 10, 12 AND 13 (Destination) -GPTSH(SOLLDTA)3523.A1(1001KJ10021C00056744)ALTERNATIVE: FROM RIETGAT MAIN TAXI RANK, LOAD, TURN RIGHT INTO BUITERKANT STREET, TURN RIGHT INTO RUTH FIRST STREET, OFFLOAD AND LOAD, TURN LEFT INTO M17, OFFLOAD AND LOAD, PROCEED STRAIGHT BETWEEN BLOCK TT AND EXTENTION 1, OFFLOAD AND LOAD, PROCEED AND TURN LEFT IKNTO HEBRON ROAD, OFFLOAD AND LOAD, TURN LEFT INTO EXTENTION 13 AND 12, DROP OFF AND LOAD, PROCEED AND TURN LEFT INTO EXTENTION 10, DROP OFF AND LOAD, PROCEED AND TURN RIGHT INTO KGETHEGO DAY CARE CENTRE ROAD, OFFLOAD AND LOAD, PROCEED TO AYANDA DAY CARE CENTRE, OFFLOAD AND LOAD, RETURN BACK USING THE SAME ROUTE.

7.1.1.2 RIET-GAT TAXI RANK (MABOPANE) (Origin), SOSHANGUVE EXTENTION 1 (Destination) -GPTSH(SOLLDTA)3523.A2(1001KJ10021D00056745)ALTERNATIVE: FROM RIETGAT MAIN TAXI RANK, LOAD, TURN RIGHT INTO BUITERKANT STREET, TURN RIGHT INTO RUTH FIRST ROAD, TURN LEFT INTO M17, TURN RIGHT AT FOURWAY STOP, PROCEED AND ENTER EXTENTION 1, DROP OFF AND LOAD, RETURN:
FROM SOSHANGUVE EXTENSION 1, LOAD, PROCEED STRAIGHT INTO HEBRON ROAD, OFFLOAD AND LOAD, PROCEED AND TURN LEFT INTO M17, PROCEED AND TURN RIGHT INTO RUTH FIRST ROAD, PROCEED AND TURN LEFT INTO BUITEKANT STREET, PROCEED AND TURN LEFT INTO RIETGAT MAIN TAXI RANK,

7.1.1.2 RIET-GAT TAXI RANK (MABOPANE) (Origin), Ga-Rankuwa Hospital (Ga-Rankuwa) (Destination) -GPTSH(SOLLDTA)3522.A2(1001KJ1000MP00056741)ALTERNATIVE: FROM REITGAT MAIN TAXI RANK, LOAD, TURN RIGHT INTO BUITERKANT STREET, TURN RIGHT INTO RUTH FIRST ROAD, TURN LEFT INTO M17, PROCEED STRAIGHT AND TURN RIGHT INTO GEORGE MOKHARI ROAD, PROCEED AND TURN RIGHT INTO GEORGE MOKHARI MAIN TAXI RANK ENTER MAIN TAXI RANK, DROP OFF AND LOAD,

RETURN BACK USING THE SAME ROUTE.

7.1.1.2 RIET-GAT TAXI RANK (MABOPANE) (Origin), SOSHANGUVE EXTENSION 10 (Destination) -

GPTSH(SOLLDTA)3523(1001KJ10021B00056742)FROM REITGAT MAIN TAXI RANK, LOAD, TURN RIGHT INTO BUITEKANT STREET, TURN RIGHT INTO RUTH FIRST ROAD, TURN LEFT INTO M17, TURN LEFT INTO BLOCK TT SHOPPING COMPLEX, PROCEED TO REFITLHILEPELE PRIMARY SCHOOL, OFFLOAD AND LOAD, TURN RIGHT INTO COLLEN TAVERN, OFFLOAD AND LOAD, TURN LEFT INTO MADIBA PRIMARY SCHOOL, OFFLOAD AND LOAD, PROCEED AND PASS DITAUNG SECTION NEXT TO ZCC CHURCH, TURN RIGHT INTO EXTENTION 3, OFFLOAD AND LOAD, PROCEED STRAIGHT UNTIL M20 CROSS ROAD, TURN RIGHT INTO KOPANONG RAILWAY STATION, DROP OFF AND LOAD, TURN RIGHT INTO SOSHANGUVE EXTENTION 4, DROP OFF AND LOAD, PROCEED TO PHOMOLONG STATION, OFFLOAD AND LOAD, TURN LEFT INTO M20, PROCEED UNTIL SOSHANGUVE EXTENTION 5, DROP OFF AND LOAD, TURN LEFT INTO SOSHANGUVE EXTENTION 9, DROP OFF AND LOAD, TURN RIGHT INTO EXTENTION 10, DROP OFF AND LOAD, PROCEED STRAIGHT AND PASS TUMISANG DAY CARE CENTRE, PROCEED TO BOIPELO DAY CARE CENTRE, DROP OFF AND LOAD, PROCEED TO KGETHEGO DAY CARE CENTRE, DROP OFF AND LOAD, PROCEED TO AYANDA PRIMARY SCHOOL. OFFLOAD AND LOAD, PROCEED TO NEW SOUTH AFRICA HARDWARE, OFFLOAD AND LOAD, TURN LEFT INTO SOSHANGUVE EXTENTION 2. OFFLOAD AND LOAD, PROCEED AND TURN RIGHT INTO ITUMELENG PRIMARY SCHOOL ROAD, DROP OFF AND LOAD, TURN LEFT INTO SEKHIKHUNI STREET, PROCEED STRAIGHT AND JOIN M17, DROP OFF AND LOAD,

RETURN BACK THE SAME ROUTE

7.1.1.3 RIET-GAT TAXI RANK (MABOPANE) (Origin), WONDERBOOM STATION MAIN TAXI RANK (Destination) -GPTSH(SOLLDTA)3524(1001KJ1001U300056747)FROM RIETGAT MAIN TAXI RANK, LOAD, TURN RIGHT INTO BUITERKANT STREET, TURN LEFT INTO COMMISIONER STREET, OFF- RAMP INTO R566 (ROSSLYN ROAD), TURN RIGHT INTO WILLEM KRUYWAGEL ROAD, DROP OFF AND LOAD, PROCEED AND TURN LEFT INTO DAAN DEWAT NEL ROAD, OFFLOAD AND LOAD, PROCEED AND TURN LEFT INTO GERRIET MARITZ STREET, OFFLOAD AND LOAD, PROCEED AND TO OK SHOPPING COMPLEX, OFFLOAD AND LOAD, PROCEED INTO GERITZ MARITZ STREET, OFFLOAD AND LOAD, TURN RIGHT INTO KOOS DELAREY STREET, OFFLAOD AND LOAD, TURN LEFT INTO RACHEL- DE BEER STREET, DROP OFF AND LOAD, PROCEED UNTIL WONDERBOOOM STATION MAIN TAXI RANK, DROP OFF AND LOAD.

RETURN:

FROM WONERBOOM MAIN TAXI RANK, LOAD, TURN RIGHT INTO RACHEL DE-BEER STREET, TURN LEFT INTO KOOS DELAREY ROAD, PROCEED AND TURN RIGHT INTO DAAN DE-WET NEL SREET, TURN LEFT INTO WILLEM KRYWAGEL ROAD, TURN RIGHT AND JOIN R566, PROCEED AND ON RAMP LEFT ONTO R80, PROCED INTO COMMISSIONER STREET, OFFLOAD, TURN RIGHT INTO BUITERKANT STREET, OFFLOAD, PROCEED AND TURN LEFT INTO RIETGAT MAIN TAXI RANK, OFFLOAD AND LAOD,

7.1.1.3 RIET-GAT TAXI RANK (MABOPANE) (Origin), GA-RANKUWA MAIN TAXI RANK (Destination) -GPTSH(SOLLDTA)3522(1001KJ10021A00056739)FROM RIETGAT MAIN TAXI RANK, LOAD, TURN RIGHT INTO BUITERKANT STREET, PROCEED AND TURN RIGHT INTO COMMISIONER STREET, PROCEED UNTIL WALTER GARAGE, TURN LEFT BETWEEN BLOCK A AND B, DROP OFF ONLY, PROCEED INTO GARANKUWA ZONE 16, PROCEED TO RAMOGODU SECTION, OFFLOAD, TURN LEFT INTO TAILUS STATION, OFFLOAD, PROCEED AND TURN RIGHT INTO HOSPITAL ROAD, OFFLOAD, PROCEED AND TURN LEFT INTO GEORGE MOKHARI HOSPITAL MAIN TAXI RANK, DROP OFF AND LOAD.

RETURN BACK THE SAME ROUTE.

- 7.1.1.3 RIET-GAT TAXI RANK (MABOPANE) (Origin), GA-RANKUWA GEORGE MUKHARI HOSPITAL TAXI RANK (Destination) - GPTSH(SOLLDTA)3522.A1(1001KJ1001ON00056740)ALTERNATIVE: FROM RIETGAT MAIN TAXI RANK, LOAD, TURN RIGHT INTO BUITERKANT STREET, PROCEED AND TURN RIGHT INTO COMMISIONER STREET, PROCEED UNTIL WALTER GARAGE, TURN LEFT BETWEEN BLOCK A AND B, PROCEED UNTIL OLD BUS TERMINUS, TURN LEFT AND PROCEED AND PROCEED AND TURN RIGHT INTO LOVEDAY STREET AT TRAFFIC CIRCLE, TURN LEFT INTO MORULA SUN ROAD, PROCEED TO HEBRON ROAD, DROP OFF ONLY, PROCEED AND TURN LEFT INTO OK SHOPPING CENTRE, DROP OFF ONLY, PROCEED STRAIGHT AND JOIN GEORGE MOKHARI ROAD, PROCEED STRAIGHT AND TURN LEFT INTO GEORGE MOKHARI HOSPITAL MAIN TAXI RANK. DROP OFF AND LOAD, RETURN BACK USING SAME ROUTE.
- 7.1.1.3 RIET-GAT TAXI RANK (MABOPANE) (Origin), SOSHANGUVE BLOCK T AND V (Destination) -GPTSH(SOLLDTA)3520(1001KJ10021800056737)FROM RIETGAT MAIN TAXI RANK, LOAD, TURN LEFT INTO BUITEKANT STREET, PROCEED AND TURN RIGHT INTO MASHAMAITE ROAD, PROCEED STRAIGHT UNTIL BLOCK DD CROSSROAD, TURN LEFT INTO BLOCK FF OUTLINE, PROCEED AND TURN RIGHT INTO HAMMANSKRAL ROAD, PROCEED AND TURN LEFT INTO BLOCK T, OFFLOAD AND LOAD, PROCEED AND TURN RIGHT INTO BLOCK V, PROCEED AND TURN RIGHT INTO HAMMANSKRAAL ROAD,

RETURN

ROM SOSHANGUVE BLOCK V, PROCEED AND TURN RIGHT INTO HAMMANSKRAAL ROAD, PROCEED AND TURN LEFT INTO BLOCKS W, R, X, Y, P, S , MM, OFFLOAD AND LOD, TURN RIGHT INTO SOUTPAN ROAD, TURN

LEFT INTO MASHAMAITE ROAD, PROCEED STRAIGHT AND TURN RIGHT INTO RIETGAT MAIN TAXI RANK, OFFLOAD AND LOAD, ALL THE WAY.

- 7.1.1.3 RIET-GAT TAXI RANK (MABOPANE) (Origin), SOUTPAN TEMPORARY ALLOCATED TAXI RANK (Destination) -GPTSH(SOLLDTA)3521(1001KJ10021900056738)FROM RIETGAT MAIN TAXI RANK, LOAD, PROCEED AND TURN LEFT INTO BUITEKANT STREET, PROCEED AND TURN RIGHT INTO MASHAMAITE ROAD, PROCEED STRAIGHT UNTIL BLOCK DD CROSSROAD, TURN LEFT INTO BLOCK FF OUTLINE, PROCEED AND TURN RIGHT INTO HAMMANSKRAL ROAD, TURN LEFT INTO M35, PROCEED STRAIGHT UNTIL SOUTPAN TRADING STORE, OFFLOAD AND LOAD, TURN RIGHT INTO SOSHANGUVE SOUTPAN SECTION, PROCEED TO SOUTPAN TEMPORARY ALLOCATED TAXI RANK, DROP OFF AND LOAD. RETURN USING SAME ROUTE:
- 7.1.1.3 RIET-GAT TAXI RANK (MABOPANE) (Origin), SOSHANGUVE BLOCK FF, GG AND PP (Destination) -GPTSH(SOLLDTA)3518(1001KJ10021700056735)FROM RIETGAT MAIN TAXI RANK, LOAD, PROCEED AND TURN LEFT INTO BUITEKANT STREET, PROCEED AND TURN RIGHT INTO MASHAMAITE STREET, OFFLOAD AND LOAD, TURN LEFT INTO BLOCK FF, OFFLOAD AND LOAD, PROCEED AND TURN LEFT BETWEEN BLOCK FF AND GG, OFFLOAD AND LAOD, TURN RIGHT INTO BLOCK GG, OFFLOAD AND LOAD, PROCEED AND TURN RIGHT MANGOPE HIGHWAY, PROCEED AND TURN LEFT BETWEEN BLOCK HH AND CHRIS- HANI, OFFLOAD AND LOAD, PROCEED AND TURN RIGHT INTO BLOCK PP, OFFLOAD AND LOAD,

RETURN

FROM SOSHANGUVE CHRIS HANI (BLOCK PP), LOAD, PROCEED TO BLOCK HH, OFFLOAD AND LOAD, TURN LEFT BETWEEN BLOCK HH AND JJ, OFFLOAD AND LOAD, PROCEED STRAIGHT INTO BUITEKANT STREET, OFFLOAD AND LOAD, PROCEED AND TURN RIGHT INTO RIETGAT MAIN TAXI RANK, OFFLOAD AND LOAD.

7.1.1.3 RIET-GAT TAXI RANK (MABOPANE) (Origin), SOSHANGUVE BLOCK T AND V (Destination) -GPTSH(SOLLDTA)3519(1001KJ10021800056736)FROM RIETGAT MAIN TAXI RANK, LOAD, PROCEED AND TURN LEFT INTO BUITEKANT STREET, PROCEED AND TURN RIGHT INTO MASHAMAITE STREET, PROCEED AND TURN LEFT INTO SOUTPAN ROAD, PROCEED STRAIGHT UNTIL STOOTSKOOL, OFFLOAD AND LOAD, TURN RIGHT INTO HAMMANSKRAAL ROAD, TURN LEFT INTO BLOCK T, OFFLOAD AND LOAD, PROCEED AND TURN RIGHT INTO BLOCK V, OFFLOAD AND LOAD,

RETURN

FROM SOSHANGUVE BLOCK V, PROCEED AND TURN RIGHT INTO HAMMANSKRAAL ROAD, PROCEED AND TURN LEFT INTO BLOCKS W, R, X, Y, P, S, MM, OFFLOAD AND LOD, TURN RIGHT INTO SOUTPAN ROAD, TURN LEFT INTO MASHAMAITE ROAD, PROCEED STRAIGHT AND TURN RIGHT INTO RIETGAT MAIN TAXI RANK, OFFLOAD AND LOAD, ALL THE WAY.

7.1.1.3 RIET-GAT TAXI RANK (MABOPANE) (Origin), SOSHANGUVE BLOCK X (Destination) -GPTSH(SOLLDTA)3516(1001KJ10021500056733)FROM RIETGAT MAIN TAXI RANK, LOAD, TURN LEFT INTO BUITEKANT STREET, TURN RIGHT INTO MASHAMAITE ROAD, OFFLOAD AND LOAD, PROCEED TO BLOCK KK, OFFLAOD AND LOAD, PROCEED AND TURN LEFT INTO M35, PROCEED AND TURN RIGHT BETWEEN BLOCK S AND R, PROCEED STRAIGHT AND ENTER SOSHANGUVE BLOLCK X, PROCEED AND CIRCULATE WITHIN BLOCK X, OFFLOAD AND LOAD,

RETURN WITH THE SAME ROUTE BACK TO RIETGAT TAXI RANK, OFFLOADING AND LOAD ALL THE WAY.

7.1.1.3 RIET-GAT TAXI RANK (MABOPANE) (Origin), SOSHANGUVE BLOCK S AND W (Destination) -GPTSH(SOLLDTA)3517(1001KJ10021600056734)FROM RIETGAT MAIN TAXI RANK, LOAD, PROCEED AND TURN LEFT INTO BUITEKANT STREET, TURN RIGHT INTO MASHAMAITE ROAD, PROCEED TO KK, OFFLOAD AND LOAD, PROCEED AND TURN LEFT INTO SOUTPAN ROAD (M35), OFFLOAD AND LOAD, TURN RIGHT AND PROCEED BETWEEN BLOCK S AND R, OFFLOAD AND LOAD, TURN LEFT BETWEEN BLOCK S AND W, PROCEED AND TURN RIGHT INTO BLOCK W, OFFLOAD AND LOAD,

RETURN

FROM SOSHANGUVE BLOCK S AND W, LOAD, PROCEED AND TURN RIGHT BETWEEN S AND R, OFFLOAD AND LOAD, PROCEED AND TURN LEFT INTO SOUTPAN ROAD, OFFLOAD AND LOAD, TURN RIGHT INTO MASHAMAITE ROAD, OFFLOAD AND LOAD, TURN RIGHT INTO BUITEKANT ROAD, OFFLOAD AND LOAD, PROCEED AND TURN RIGHT INTO RIETGAT MAIN TAXI RANK, OFFLOAD AND LOAD

7.1.1.3 RIET-GAT TAXI RANK (MABOPANE) (Origin), SOSHANGUVE BLOCK MM (Destination) -GPTSH(SOLLDTA)3514(1001KJ10021300056729)FROM SOSHANGUVE RETGAT MAIN TAXI RANK, LOAD, TURN LEFT INTO BUITEKANT STREET, PROCEED AND TURN RIGHT IN TO MASHAMAITE GARAGE ROAD, OFFLOAD AND LOAD, PROCEED AND TURN RIGHT INTO BLOCK SS, OFFLOAD AND LOAD, PROCEED STRAIGHT AND TURN LEFT INTO BLOCK P, OFFLOAD AND LOAD, PROCEED STRAIGHT INTO BLOCK Y, DROP OFF AND LOAD,

TURN LEFT WITHIN BLOCK Y, OFFLOAD AND LOAD, PROCEED STRAIGHT AND TURN LEFT AT INTERSECTION, TURN LEFT INTO BLOCK MM, DROP OFF AND LOAD WITHIN BLOCK MM.

RETURN USING SAME ROUTE (OFFLOAD AND LOAD ALL THE WAY)

- 7.1.1.4 RIET-GAT TAXI RANK (MABOPANE) (Origin), SOSHANGUVE BLOCK KK, R, S, X AND P (Destination) -GPTSH(SOLLDTA)3515(1001KJ10021400056731)FROM RIETGAT MAIN TAXI RANK, LOAD, PROCEED AND TURN LEFT INTO BUITEKANT STREET, TURN RIGHT INTO MASHAMAITE ROAD, PROCEED TO BLOCK KK, OFFLOAD AND LOAD, TURN LEFT INTO BLOCK KK, TURN LEFT INTO SOUTPAN ROAD, PROCEED AND TURN RIGHT BETWEEEN BLOCK S AND R, OFFLOAD AND LOAD, PROCEED AND TURN RIGHT BETWEEEN BLOCK R AND X, OFFLOAD AND LOAD, PROCEED AND TURN RIGHT BETWEEEN BLOCK R AND P, OFFLOAD AND LOAD, PROCEED AND CROSS SOUTPAN ROAD, PROCEED STRAIGHT INTO MASHAMAITE ROAD, TURN LEFT INTO BUITEKANT STREET, OFFLOAD AND LOAD, PROCEED AND TURN RIGHT INTO RIETGAT MAIN TAXI RANK.
- 7.1.1.4 RIET-GAT TAXI RANK (MABOPANE) (Origin), SOSHANGUVE BLOCK F, G AND H. (TRANSFER) (Destination) -GPTSH(SOLLDTA)3512(1001KJ10020W00056726)FROM SOSHANGUVE REITGAT MAIN TAXI RANK, LOAD, PROCEED STRAIGHT INTO CARAVAN ROAD, TURN LEFT INTO SOSHANGUVE BLOCK BB, PROCEED ACROSS FOURWAY STOP, PROCEED INTO BLOCK DD, OFFLOAD AND OFFLOAD, PROCEED AND MAKE A U-TURN AT CIRCLE, OFFLOAD AND LOAD.

RETURN USING SAME ROUTE:

3512.A1 ALTERNATIVE:A1

FROM SOSHANGUVE RIETGAT MAIN TAXI RANK, LOAD, PROCEED STRAIGHT INTO CARAVAN ROAD, OFFLOAD AND LOAD, TURN LEFT BETWEEN BLOCK BB AND DD, OFFLOAD AND LOAD, TURN RIGHT INTO BLOCK DD, OFFLOAD AND LOAD, PROCEED AND MAKE AU-TURN AT END OF ROAD CIRCLE, DROP OFF AND LOAD,

RETURN

FROM BLOCK DD END OF ROAD CIRCLE, PROCEED AND TURN RIGHT BETWEEN BLOCK DD AND BB, OFFLOAD AND LOAD, PROCEED AND TURN LEFT INTO MASHAMAITE GARAGE ROAD, OFFLOAD AND LOAD, PROCEED AND TURN LEFT INTO BUITERKANT STREET, PROCEED AND TURN RIGHT INTO RIETGAT MAIN TAXI RANK, OFFLOAD AND LOAD.

7.1.1.4 RIET-GAT TAXI RANK (MABOPANE) (Origin), SOSHANGUVE BLOCK P AND Y (Destination) -GPTSH(SOLLDTA)3513(1001KJ10021200056728)FROM SOSHANGUVE RETGAT MAIN TAXI RANK, LOAD, TURN LEFT INTO BUITEKANT STREET, PROCEED AND TURN RIGHT IN TO MASHAMAITE GARAGE ROAD, OFFLOAD AND LOAD, PROCEED AND TURN RIGHT INTO BLOCK SS, OFFLOAD AND LOAD, PROCEED STRAIGHT AND TURN LEFT INTO BLOCK P, OFFLOAD AND LOAD, PROCEED STRAIGHT INTO BLOCK Y, DROP OFF AND LOAD, TURN LEFT WITHIN BLOCK Y, OFFLOAD AND LOAD,

RETURN

FROM SOSHANGUVE BLOCK Y, LOAD, PROCEED INTO BLOCK P, TURN LEFT INTO MASHAMAITE ROAD, OFFLOAD AND LOAD, TURN LEFT INTO BUITERKANT STREET, OFFLOAD AND LOAD, PROCEED AND TURN RIGHT INTO RIETGAT MAIN TAXI RANK, DROP OFF AND LOAD.

7.1.1.4 SOSHANGUVE RIETGAT MAIN TAXI RANK (Origin), SOSHANGUVE APLA SECTION (Destination) -GPTSH(SOLLDTA)3509(10010K10021000056721)FROM RIETGAT MAIN TAXI RANK, LOAD, TURN LEFT INTO BUITEKANT STREET, PROCEED STRAIGHT TO BLOCK IA AND FF, DROP OFF AND LOAD, PROCEED TO BLOCK LL AND GG, DROP OFF AND LOAD, PROCEED TO BLOCK JJ AND HH, DROP OFF AND LOAD, TURN LEFT INTO BLOCK JJ, PROCEED STRAIGHT UNTIL SOSHANGUVE APLA SECTION, DROP OFF AND LOAD,

RETURN BACK USING THE SAME ROUTE

7.1.1.4 RIET-GAT TAXI RANK (MABOPANE) (Origin), SOSHANGUVE BLOCK F, G AND H. (TRANSFER) (Destination) -GPTSH(SOLLDTA)3511(1001KJ10020W00056722)3511 FROM REITGAT MAIN TAXI RANK, LOAD, TURN RIGHT INTO BUITERKANT STREET, DROP OFF AND LOAD, TURN LEFT INTO GARDEN CENTER ROAD, OFFLOAD AND LOAD, PROCEED BETWEEN BLOCK AA AND F, OFFLOAD AND LOAD, TURN LEFT INTO TOTAL GARAGE ROAD, OFFLOAD AND LOAD, TURN RIGHT INTO HALALA ROAD, DROP OFF AND LOAD, PROCEED AND TURN RIGHT INTO COLLEGE ROAD, PROCEED UNTIL TRANSFER, OFFLOAD AND LOAD.

RETURN BACK THE SAME ROUTE

7.1.1.4 RIET-GAT TAXI RANK (MABOPANE) (Origin), PRETORIA BLOED STREET RETAIL PARK MAIN TAXI RANK (Destination) - GPTSH(SOLLDTA)3507.A3(1001KJ1001MX00056719)ALTERNATIVE: FROM RIETGAT MAIN TAXI RANK, LOAD, TURN RIGHT INTO BUITEKANT STREET, PROCEED AND TURN LEFT

INTO RUTH FIRST ROAD, PROCEED TO BLOCK UU, WW, LKK, LOAD, PROCEED AND TURN LEFT INTO M20, LOAD, TURN RIGHT INTO BLOCK XX, LOAD, TURN RIGHT INTO THAPELO KHUNGWANA FUNERAL PARLOUR, LOAD, TURN RIGHT WITHIN BLOCK XX AND PROCEED TO WHITE HOUSE, LOAD, PROCEED TO BIG TIME CELL C, LOAD, TURN RIGHT INTO LETLAPENG PASSAGE, LOAD, TURN LEFT NEXT TO MASHIPISANE SHOP, LOAD, TURN RIGHT INTO UMPHOKO STREET, LAOD, TURN RIGHT INTO UMPHAFA STREET, LAOD, TURN LEFT INTO RETHUSASECHABA TUCK SHOP, LOAD, PROCEED TO THANDABANTU TUCK SHOP, LOAD, TURN AT PAULINE TACK SHOP, LOAD, TURN RIGHT INTO BOOM STREET, OFFLOAD, TURN RIGHT INTO PRINSLOO STREET, OFFLOAD, TURN RIGHT INTO BLOED STREET, OFFLOAD, ROCEED AND TURN RIGHT INTO BLOED STREET, OFFLOAD, ROCEED AND TURN RIGHT INTO BLOED STREET MAIN TAXI RANK. OFFLOAD AND LOAD.

RETURN:

FROM BLOED STREET MAIN TAXI RANK, LOAD, TURN RIGHT INTO BLOED STREET, TURN RIGHT INTO DF MALAN ROAD, TURN LEFT INTO R80, PROCEED AND TURN LEFT INTO M20 (HEBRON ROAD), TURN LEFT INTO BLOCK XX, OFFLOAD, TURN RIGHT INTO THAPELO KHUNGWANA FUNERAL PARLOUR, OFFLOAD, TURN RIGHT AND PROCEED STRAIGHT TO WHITE HOUSE, OFFLOAD, PROCEED TO BIG TIME CELL C, OFFLOAD, TURN RIGHT AND TURN LEFT INTO LETLAPENG, OFFLOAD, TURN LEFT NEXT TO MASHIPISANE SHOP, OFFLOAD, TURN RIGHT INTO UMPHOKO STREET, OFFLOAD, TURN RIGHT INTO UMPHAFA STREET, OFFLOAD, TURN LEFT AND RIGHT INTO RETHUSASECHABA TUCK SHOP, OFFLOAD, PROCEED TO THANDABANTU TUCK SHOP OFFLOAD, MAKE A U-TURN TURN AT PAULINE TACK SHOP, TURN LEFT INTO M20, PROCEED AND TURN RIGHT INTO BLCKS UU AND WW, PROCEED STRAIGHT INTO BUITEKANT STREET, PROCEED AND CROSS COMMISSIONER STREET, PROCEED AND TURN LEFT INTO RIETGAT MAIN TAXI RANK. OFFLOAD AND LOAD.

7.1.1.4 SOSHANGUVE RIETGAT MAIN TAXI RANK (Origin), SOSHANGUVE BLOCK NN (Destination) -GPTSH(SOLLDTA)3508(1001OK10020Z00056720)FROM SOSHANGUVE RIETGAT MAIN TAXI RANK, LOAD, TURN LEFT INTO BUITEKANT STREET, PROCEED AND TURN LEFT INTO MASHAMAITE ROAD, TURN RIGHT INTO BUS DEPOT ROAD, TURN LEFT INTO BLOCK NN, DROP OFF AND LOAD,

RETURN

FROM SOSHANGUVE BLOCK NN, LOAD, TURN RIGHT INTO LUCAS MANGOPE HIGH-WAY, DROP OFF AND LOAD, TURN RIGHT INTO BUITEKANT STREET, TURN RIGHT INTO SOSHANGUVE RIETGAT MAIN TAXI RANK.

- 1) AOGPGP0127290 2) MAHLARE PONTSHO MPHOFELA
4 86041855110873) 6875 STAND, MAMELODI WEST, TSHWANE, 0122
Mamelodi Local Long Distance Taxi Association4) not available
6)New OL5) 1 x 15 (Seating)
Gazette Number:6)GPGTSHW913 (16 Jul 2019)
- 7.1.) Proposed List of Routes
- 7.1.1.) Minibus taxi-type service
- 7.1.1.1. DENNEBOOM STATION MAIN TAXI RANK (Origin), Pretorius & Van Der Waldt (Pretorius & Van Der Waldt) (Destination) - GPTSH(MALLDTA)2002(1001MY1000L800056748)FROM DENNEBOOM STATION MAIN TAXI RANK, LOAD, TURN LEFT INTO MASAKHANE ROAD, PROCEED STRAIGHT INTO WATLOO ROAD, TURN RIGHT INTO PRETORIA STREET, PROCEED TO SILVERTON, OFFLOAD AND LOAD, PROCEED STRAIGHT INTO CHURCH STREET, OFFLOAD AND LOAD, PROCEED AND TURN RIGHT INTO VAN DER WALT STREET, OFFLOAD AND LOAD.

RETURN ROUTE:


FROM PRETORIA VAN DER WALT STREET INFORMAL TAXI, LOAD, TURN RIGHT INTO BOOM STREET, TURN RIGHT INTO PRINSLOO STREET, PROCEED AND TURN LEFT INTO CHURCH STREET,...PROCEED USING THE SAME ROUTE BACK TO DENNEBOOM STATION MAIN TAXI RANK.

7.1.1.2. DENNEBOOM STATION MAIN TAXI RANK (Origin), BELLE OMBRE MAIN TAXI RANK (Destination) -GPTSH(MALLDTA)2001.A1(1001MY1001R900056746)FROM DENNEBOOM STATION MAIN TAXI RANK, LOAD, TURN LEFT INTO TSAMAYA ROAD, PROCEED INTO STORMVOEL ROAD, PROCEED TO WATLOO STATION, OFFLOAD AND LOAD, PROCEED TO EERSTERUS STATION, OFFLOAD AND LOAD, PROCEED TO EASTLY SHOPPING CENTER, OFFLOAD AND LOAD, PROCEED AND TURN LEFT INTO C.R SWART AVENUE, PROCEED INTO MICHEAL BRINK STREET, PROCEED TO VILLERIA, DROP OFF AN DLOAD, PROCEED TO GEZINA, DROP OFF AND LOAD, PROCEED AND TURN LEFT INTO HF VERWOERD 9TH AVENUE, DROP OFF AND LOAD, TURN RIGHT INTO DOCTOR SAVAGE ROAD, PROCEED TO HF VERWOERD HOSPITAL, DROP OFF AND LOAD, PROCEED AND TURN RIGHT INTO BLOED STREET, PROCEED TO PRINSLOO TAXI RANK, OFFLOA, PROCEED AND TURN RIGHT INTO JERUSALEM STREET, PROCEED AND TURN RIGHT INTO BOOM STREET, OFFLOAD, PROCEED TO MARABASTAD/BELLE OMBRE MAIN TAXI RANK, OFFLOAD AND LOAD,

RETURN ROUTE:

CONTINUES ON PAGE 386 - PART 4

This gazette is also available free online at www.gpwonline.co.za



FROM MARABASTAD/BELLE OMBRE MAIN TAXI RANK, LOAD, TURN LEFT INTO BOOM STREET, TURN LEFT INTO VOORTEKKER ROAD, PROCEED AND TURN RIGHT INTO FREDERIKA STREET, OFFLOAD AND LOAD, TURN RIGHT INTO FRATES STRET, PROCEED AND TURN LEFT INTO MICHAEL BRINK STREET, OFFLOAD AND LOAD,...CONTINUE USING SAME ROUTE AS TAKEN WHEN COMING TO BELLE OMBRE, ALL THE WAY BACK TO DENNEBOOM STATIO MAIN TAXI RANK.

- 7.1.1.3. DENNEBOOM STATION MAIN TAXI RANK (Origin), BELLE OMBRE MAIN TAXI RANK (Destination) -GPTSH(MALLDTA)2001(1001MY1001R900056743)FROM DENNEBOOM STATION MAIN TAXI RANK, LOAD, TURN LEFT INTO TSAMAYA ROAD, PROCEED INTO STORMVOEL ROAD, PROCEED TO WATLOO STATION, OFFLOAD AND LOAD, PROCEED TO EERSTERUS STATION, OFFLOAD AND LOAD, PROCEED TO EASTLY SHOPPING CENTER, OFFLOAD AND LOAD, PROCEED AND TURN LEFT INTO C.R SWART AVENUE, PROCEED TO KILNER PARK SHOPPING CENTER, OFFLOAD AND LOAD, PROCEED AND TURN RIGHT INTO SOUTPANSBERG ROAD, OFFLOAD AND LOAD, PROCEED TO QUEENSWOOD SHOPPING CENTER, OFFLOAD AND LOAD, PROCEED TO RIETEN DALE OLD AGE HOSPITAL, OFFLOAD AND LOAD, PROCEED STRAIGHT INTO DOCTOR SAVAGE ROAD, TURN RIGHT INTO BLOED STREET, PROCEED TO BLOED STREET TAXI RANK, OFFLOAD, PROCEED AND TURN RIGHT INTO JERUSALEM STREET, OFFLOAD, TURN RIGHT INTO BOOM STREET, OFFLOAD, PROCEED TO MARABASTAD/BELLE OMBRE MAIN TAXI RANK, OFFLOAD AND LOAD, RETURN BACK USING THE SAME ROUTE.
- 7.1.1.4. DENNEBOOM STATION MAIN TAXI RANK (Origin), BRONKHORSPRUIT MAIN TAXI RANK (Destination) -GPTSH(MALLDTA)2010.INP(1001MY10020800056761)FROM DENNEBOOM STATION MAIN TAXI RANK, LOAD, TURN LEFT INTO MASAKHANE ROAD, PROCEED STRAIGHT INTO WATLOO ROAD, TURN LEFT INTO CHURCH STREET, PROCEED SILVERTON, PROCEED INTO PRETORIA STREET, LOAD, PROCEED AND TURN LEFT INTO KRUGER STREET, PROCEED AND TURN RIGHT INTO BRONKHOSPRUIT MAIN TAXI RANK, OFFLAOD AND LOAD,

RETURN USING THE SAME ROUTE.

7.1.1.5. DENNEBOOM STATION MAIN TAXI RANK (Origin), MAMELODI DENNEBOOM TAXI RANK (Destination) -GPTSH(MALLDTA)2003(1001MY1001KB00056749)FROM DENNEBOOM TAXI RANK LOAD AND PROCEED AND TURN RIGHT INTO TSAMAYA, PROCEED AND TURN RIGHT INTO BUFFERZONE SECTION, OFFLOAD AND LOAD, PROCEED TO IKAGENG SECTION, OFFLOAD AND LOAD, PROCEED TO EXTENTION 6, OFFLOAD AND LOAD ALL THE WAY, PROCEED TO EXTENTION 5, OFFLOAD AND LOAD.

RETURN ROUTE, FROM EXTENTION 5 TO DENNEBOOOM, FROM EXTENTION FIVE LOAD, RETURN USING THE SAME ROUTE, LOADING AND OFFLOADNG ALL THE WAY.

7.1.1.6. DENNEBOOM STATION MAIN TAXI RANK (Origin), MAMELODI DENNEBOOM TAXI RANK (Destination) -GPTSH(MALLDTA)2004(1001MY1001KB00056750)FROM DENNEBOOM TAXI RANK, LOAD AND TURN RIGHT INTO TSAMAYA ROAD, OFFLOAD AND LOAD, PROCEED TO MAHUBE VALLEY, TURN RIGHT INTO BOKAMOSO ROAD, OFFLOAD AND LOAD, PROCEED AND TURN RIGHT INTO HECTOR PETERSON STREET, OFFLOAD AND LOAD, PROCEED AND TURN LEFT INTO TSAMAYA ROAD, OFFLOADN AND LOAD ALONG THE WAY, AND TURN LEFT INTO DENNEBOOM TAXI RANK, OFFLOAD AND LOAD.

RETURN USING SAME ROUTE

- 7.1.1.7. DENNEBOOM STATION MAIN TAXI RANK (Origin), MAMELODI DENNEBOOM TAXI RANK (Destination) -GPTSH(MALLDTA)2005(1001MY1001KB00056751)FROM DENNEBOOM TAXI RANK TURN RIGHT INTO TSAMAYA ROAD , PROCEED AND TURN RIGHT INTO SHILOVANE STREET , PROCEED AND TURN LEFT INTO HANS STRYDOM STREET , PROCEED AND TURN RIGHT INTO HECTOR PETERSON , PROCEED AND PASS PHASE 5 SECTION , PROCEED TO SECTION 11 ,OFFLOAD AND LOAD , PROCEED TO SECTION EXTENTION 22 , OFFLOAD AND LOAD AFTER TRAFFIC CIRCLE MAKE A U-TURN INTO HECTOR PETERSON AND RETURN USING THE SAME ROUTE.
- 7.1.1.8. DENNEBOOM STATION MAIN TAXI RANK (Origin), MACHIDING MAIN TAXI RANK* (Destination) -GPTSH(MALLDTA)2006.INP(1001MY10021Q00056755)FROM DENNEBOOM STATION MAIN TAXI RANK, LOAD, TURN RIGHT INTO TSAMAYA ROAD, TURN LEFT INTO HANS STRYDOM ROAD, PROCEED STRAIGHT INTO R573, PROCEED AND TURN RIGHT INTO MOLOTO ROAD, PROCEED AND PASS KWA MHLANGA, PROCEED AND TURN RIGHT INTO DENILTON TAXI RANK, OFFLOAD ONLY, PROCEED AND TURN RIGHT INTO MOLOTO ROAD, PROCEED AND TURN LEFT INTO MACHIDING ROAD, PROCEED AND TURN RIGHT INTO MOLOTO ROAD, RIGHT INTO DENILTON TAXI RANK, OFFLOAD ONLY, PROCEED AND TURN RIGHT INTO MACHIDING MAIN TAXI RANK, OFFLOAD AND LOAD.

RETURN BACK USING SAME ROUTE:

7.1.1.9. DENNEBOOM STATION MAIN TAXI RANK (Origin), KWANDEBELE – KWA MHLANGA MAIN TAXI RANK* (Destination) - GPTSH(MALLDTA)2007.INP(1001MY10021R00056758)FROM DENNEBOOM STATION MAIN TAXI RANK, LOAD, TURN RIGHT INTO TSAMAYA ROAD, PROCEED AND TURN LEFT INTO HANS STRYDOM ROAD, PROCEED STRAIGHT R573, PROCEED AND TURN RIGHT INTO MOLOTO ROAD, PROCEED AND TURN LEFT INTO KWA MHLANGA TAXI RANK, OFFLOAD AND LOAD.

RETURN BACK USING SAME ROUTE.

7.1.1.1 DENNEBOOM STATION MAIN TAXI RANK (Origin), FALBANK MAIN TAXI RANK* (Destination) -GPTSH(MALLDTA)2008.INP(1001MY10021S00056759)FROM DENNEBOOM STATION MAIN TAXI RANK, LOAD, TURN RIGHT INTO TSAMAYA ROAD, PROCEED AND TURN LEFT INTO HANS STRYDOM STREET, PROCEED STRAIGHT INTO R573, PROCEED AND TURN RIGHT INTO MOLOTO ROAD, PROCEED TO MOLOTO VILLAGE, OFFLOAD, PROCEED AND TURN INTO R568, PROCEED AND TURN LEFT INTO VALBANK ROAD, PROCEED AND TURN RIGHT INTO VALBANK MAIN TAXI RANK. OFFLOAD AND LOAD.

RETURN BACK USING SAME ROUTE

- 7.1.1.1 Eerste Fabrieke (Eerste Fabrieke Station) (Origin), NELLMAPIUS MAIN TAXI RANK (Destination) -GPTSH(MALLDTA)2116(1000PP1001Q900195635)EERSTE FABRIEKE TAXI RANK TO LUSAKA VIA NELLMAPUIS From Eerste Fabrieke Taxi rank proceed turn left into Alwyn Street load and offload proceed into Traffic circle load and offload turn left into Hanstrydom road load and offload proceed turn right into Hatherley road load and offload proceed into Hatherley Cemetry and surrounding sections (Areas) load and offload turn and return back to Hanstrydom turn right proceed load and offload proceed turn right into Mohwelere Street load and offload proceed turn right to Hanstrydom proceed load and offload into Mahube Valley Maxcity proceed to StoffelPark load and offload return using the same route to Eerste Fabrieke Station.
- 7.1.1.1 DENNEBOOM STATION MAIN TAXI RANK (Origin), CENTURION CBD MAIN TAXI RANK (Destination) -GPTSH(MALLDTA)2117(1001MY1001U900195637)From DenneboomTaxi rank turn left into Tsamaya Road proceed at Masakhane Bridge ¡V turn left into Watloo road proceed and join Watermeyer road, turn right into N4 highway proceed and turn left into N1 Johannesburg highway ¡V proceed until John Vorster Drive offramp ¡V proceed until Lenchen Avenue North ¡V turn right and turn left into Centurion Taxi Rank and return (Back to Denneboom) turn into South street and turn left into Hendrick Verwoed (R25)street change into John Vorster drive Witbank and proceed / turn left into Watermeyer road ¡V change into Watloo road and turn left into Zasm road into Denneboom Taxi Rank. fæ ALTENATIVE ROAD FROM DENNEBOOM TO CENTURION TAXI RANK

From Denneboom Taxi rank turn left to Tsamaya road, proceed straight to Sternvoort Road iV turn left into Petrolium road, proceed, turn right to Watloo Road, turn left into Pretoria Road proceed and turn right into Hans Strydjom road iV proceed straight and join Delmas road join Littleton road iV turn right into Centurion Taxi rank iV offload and load turn right into Botha street, again go back to Denneboom Taxi Rank in Mamelodi using the same route. fæ ALTENATIVE ROAD FROM CENTURION TO DENNEBOOM TAXI RANK

fæ ALTENATIVE ROAD FROM CENTURION TO DENNEBOOM TAXI RANK Turn left into Botha Ave, proceed turn right into M10, left into Sunderland Ridge, proceed to M10 Garsfontein, proceed pass R21, proceed pass M29 proceed pass M57, proceed pass M50 Delmas Road, proceed pass M33 into Lynwood Ridge, proceed pass M30 into Menlyn proceed pass Gildah Street proceed pass S. T. Barnard Road proceed pass M11 Atterbury Road proceed pass M6 Onbekend Road, proceed pass Silverlake, proceed to Circle pass over N4 Witbank Highway turn into Pretoria Road, proceed turn left into Simon Vermoeten Road ¡V proceed into Watlooo Road and turn into right into Tsamaya Road into Denneboom Taxi Rank.

- 7.1.1.1 MAHUBE VALLEY (MAMELODI EAST) (Origin), CENTURION CBD MAIN TAXI RANK (Destination) -
 - GPTSH(MALLDTA)2114(1000PR1001U900195631)From Mahube Maxcity Taxi Rank turn left to Hans Strydjom Road proceed turn left into Hector Peterson Avenue proceed to Lusaka at Trafic Circle on Konyane Street offload and load and get back to Hector Peterson Road proceed into Hector Peterson Avenue proceed past Kgarara Avenue on the left proceed past Tepanyeko Avenue on the right proceed pick - up at corner at Tshukudu street next to Victory General Dealer proceed past Meetsee – A – Bophelo Primary School on the right proceed past Benjamin Seema street proceed past Maswanganye street proceed past Benjamin Seema street on the right proceed Shubane Street on the left past Napasadi Street on the right proceed past the clinic on the left past Ndwandwa Street on the right past Rev. Smith Street on the right turn left into Hans Strydjom proceed past Shilovane Street proceed past Mohwelere street / Hintercand Avenue and Vista University Campus on the right proceed past Hartherland Landfill Road on the left proceed past Nellmapuis on the right proceed past Alwyn street on the right proceed past Pretoria road (104) proceed and turn right into the N4 Pretoria highway past Gateway industrial park on the right proceed to Simon Vermooten drive off- ramp on the left past Rousseau road off - ramp on the left past Watermeyer street off -ramp on the left proceed past CSIR on the left and turn left into the (N1) Johannesburg proceed past the King highway bridge proceed past Meiring Nause (M6) off - ramp on the laft proceed past Lynnwood road off- ramp on the left past Garsfontein road bridge (M10) proceed past Rigel Avenue off-ramp on the left proceed past OR Tambo International Airport (21) proceed at (M18) Botha Avenue. From (N1) Johannesburg South proceed on (M18) Botha Avenue and turn right into Alexandra roads proceed past Jean Avenue proceed past Agri company offices on the right offload and load proceed and turn left into john Vooster Drive (M17) proceed past the engine garage on the right proceed past the highveld Spar shopping centre on the right offload and load proceed past Golf Estate on the left offload and load proceed past Golf Estate on the left offload and load past

Damelin College on the right on the right and proceed past Nellmapius Raod and turn right into South downs Mall drop off and load proceed and back with John Vooster Drive (M17) to the CBD Taxi Rank, Centurion Drop Off. RETURN JOURNEY

Pick- up from the CBD Taxi Rank in Centurion turn right into Lechen Avenue and turn right into South Street past Continental Tyres and Tiger Wheel and tyre and turn right into Heuwel Street proceed and turn left into John Vooster Drive 0(M17) proceed past the Centurion gate Mall and turn left into (N1) Polokwane Highway and proceed in the same route in reverse and drop – off Lusaka at the Traffic Circle on Kenyana street.

7.1.1.1 MAHUBE VALLEY (MAMELODI EAST) (Origin), Akasia (Northern Pretoria) (Destination) -

GPTSH(MALLDTA)2012A1(1000PR1201GG00195633)From Mamelodi East Taxi Rank (Mahube) turn left into Tsamaya Drive proceed at Balebogeng turn right into Cross Street proceed turn left into Ledwaba street proceed turn left into Sibande street proceed turn left into Tsomo Street proceed at the Traffic Circle turn left into Shabangu Street proceed at Maseko temporary allocated Taxi Rank load and turn right into Pitje Street proceed at Traffic Circle turn left into Sekhukhune Street proceed at Traffic Circle turn right into Kubone Street proceed at Traffic Circle turn left into Maphalla Street proceed at Traffic Circle load and turn left into Denneboom Drive proceed turn right at Stormvoel Road proceed turn right Jan Cotzee Street proceed at Spar Shopping Centre offload proceed at Baviaan Road turn right proceed turn left into Zambezi Drive using our original Road to Akasia and back.

- 7.1.1.1 DENNEBOOM/MAMELODI EAST TAXI RANK (Origin), DENNEBOOM\MAMELODI MAIN TAXI RANK (Destination) -GPTSH(MALLDTA)2115(1001QA1001P900195634)Dennboom into Tsamaya road and turn left and proceed into Stormvoel road proceed and pass Eersterus load and offload and proceed straight to East Lynn load and offload and proceed into Traffic Circle turn right into Fry Street proceed and turn left into Benswart Street proceed into Cordonia street offload and load proceed into Waverley Mall load and offload turn left into Heritzog proceed into Frates road and turn left load and offload proceed into Benswart Street turn right load and offload proceed into D. F. Malan Drive proceed into Mayville mall load and offload using Van Rensberg road turn right Mansfield Ave proceed into Fred Nicholson Street load and offload proceed pass Eugen Marais Hospital load and offload proceed cross Voortrekker road load and offload turn right into Hendrick Verwoed Drive proceed and turn left into Benswart road load and offload proceed and turn left into Stormvoel road load and offload proceed pass EastLynn load and offload pass Eersterus load and offload proceed into Treed into Denneboom.
- 7.1.1.1 DENNEBOOM STATION MAIN TAXI RANK (Origin), Monsterloos (Greater Groblersdal Rural) (Destination) -GPTSH(MALLDTA)2011(1001MY520B5S10170127)FROM DENNEBOOM TAXI RANK VIA TSAMAYA ROAD, TURN LEFT AT HANS STRYDJOM ROAD, PROCEED AND JOIN R573 ROAD, TURN RIGHT AT MOLOTO ROAD, PROCEED STRAIGHT PAST KWAMHLANGA, TURN RIGHT AT MOTETI ROAD PAST PHILADELPHIA HOSPITAL. TURN LEFT AT R25 ROAD, PROCEED RIGHT AT R33 ROAD AND PROCEED PAST GROBLERSOAL THROUGH JAN VAN RIEBECK STREET, TURN LEFT AT MOTETEMA ROAD, PROCEED PAST MOTETEMA, PROCEED PAST TAFELKOP, TURN RIGHT AT R759 ROAD PROCEED AND GET INTO MONSERLUS TAXI RANK, OFFLOAD AND LOAD RETURN BACK TO DENNEBOOM TAXI RANK USING THE SAME ROUTE.
- 7.1.1.1 MAMELODI DENNEBOOM TAXI RANK (Origin), Akasia (Northern Pretoria) (Destination) -GPTSH(MALLDTA)2012(1001KB1201GG00170129)MAMELODI TO WONDERPARK FROM MAMELODI EAST TAXI RANK(MAHUBE) TURN RIGHT INTO HANS STRYDJOM, TURN LEFT INTO BAVIAANSPOORT WEG, PROCEED INTO ZAMBESI DRIVE, PROCEED PASS KOLONADE SHOPPING COMPLEX OFFLOADING, PROCEED PASS SINOVILLE. OFFLOAD AND PROCEED PASS WONDERBOOM STATION, OFFLOAD AND TURN LEFT INTO GERITZ MARITZ STREET, PROCEED AND TURN LEFT INTO BRITS ROAD, PROCEED AND TURN RIGHT INTO WONDERPARK SHOPPING CENTRE. OFFLOAD AND LOAD, RETURN BACK TO MAMELODI EAST (MAHUBE) TAXI RANK USING THE SAME ROUTE.
- 7.1.1.1 MAMELODI DENNEBOOM TAXI RANK (Origin), Daveyton Square (Daveyton Square) (Destination) -GPTSH(MALLDTA) 2113(1001KB1000P610195630)From Mahube Maxcity Taxi Rank turn left into M8 proceed to Hans Strydom (Solomon Mahlangu) M10 road load and offload, pass Vista University load and offload proceed to Nellmaphius load and offload proceed to Trade Centre Six Fountains load and offload , proceed turn left into Graham road M6 (Onbekend), proceed pass Silverlakes offload and turn into R25 load and offload , proceed pass Wellbekend Police Station load and offload, turn left into R50 Delmas road proceed and turn right into Holfontein road proceed into Ethwathwa proceed into Esselen street load and offload, proceed into the Circle turn left and proceed into SquareTaxi Rank load and offload using the same route back to Mamelodi Maxcity Taxi Rank. On return:From Square Mall Taxi Rank turn right into Esselen street straight to the Circle Jan Heald street proceed straight to Kingsway road and turn right into Pretoria R51, proceed straight into M44 Bronkhorspruit road and turn left into Pamona M32, proceed straight into R24 and turn right, proceed into R21 to N1 North, proceed into N4 East ramp, proceed into Watermeyer off ramp North, proceed straight into Watloo road over Masakhane Bridge into Tsamaya turn right into Denneboom Taxi Rank load and offload, proceed into Tsamaya turn right and proceed to Mahube Maxcity Taxi Rank, turn back using the same route to Daveyton Square Taxi Rank.

Alternative Route

From Square Mall Taxi Rank turn right into Esselen street straight to the Circle Jan Heald street proceed straight to Kingsway road and turn right straight to Springs road R51 turn right into M44 Bronkhorspruit road, turn left into M32 Pamona road, proceed into R23 and proceed into R21 to N1 North, proceed into Stormvoel offramp, proceed and turn right into Stormvoel road, proceed into baviaanspoort and turn left and proceed turn right into Eastlynn Satelite Taxi rank

load and offload, proceed into Stormvoel road proceed load and offload pass Eersterust load and offload, proceed into Denlyn Satelite Taxi Rank load and offload, proceed into Tsamaya road turn right into Denneboom Taxi Rank load and offload, proceed into Tsamaya and turn right, proceed to Mahube Maxcity Taxi Rank.

1)	AOGPGP0127290	2) BOPANE JEOFFREY MATLOHA	3) 05 MOTLOPI ST	REET, LOTUS GARDENS, LOTUS,
	8	7509195390086	0008 Atteridgevi	Ile Saulsville Taxi Owners Association
4)	not available	New OL	5) 1 x 15 (Seating)	
6)			Gazette Number:	GPGTSHW913 (16 Jul 2019)

7.1.) Proposed List of Routes

7.1.1.) Minibus taxi-type service

7.1.1.1. MPHALANE MAIN TAXI RANK (Origin), BLOED STREET RETAIL PARK MAIN TAXI RANK (Destination) -GPTSHASTOA0201(1000K01001Q500052573)FROM MPHALANE MAIN TAXI RANK,LOAD,TURN INTO RIGHT INTO MAUNDE STREET,TURN LEFT INTO HLAHLA STREET,TURN RIGHT INTO MAREKA STREET,JOIN SEISO STREET,TURN RIGHT INTO R104, PROCEED ,DROP OFF AND LOAD,TURN LEFT INTO BOOM STREET,TURN LEFT INTO ANDRIES STREET,TURN RIGHT INTO VERMEULIN STREET,TURN LEFT INTO DU-TOIT STREET, ENTER BLOED STREET RETAIL PARK MAIN TAXI RANK.

RETURN:

FROM PRETORIA RETAIL PARK MAIN TAXI RANK,LOAD,TURN LEFT INTO BLOED STREET,TURN LEFT INTO DF MALAN ROAD,TURN RIGHT INTO R104, DROP OFF AND LOAD,PROCEED STRAIGHT,TURN LEFT INTO SEISO STREET,JOIN MAREKA STREET,TURN LEFT INTO HLAHLA STREET, TURN RIGHT MAUNDE STREET,DROP OFF AND LOAD,PROCEED INTO EXTENTION 6,7,17 DROP OFF ONLY,RETURN BACK TO MPHALANE MAIN TAXI RANK.

7.1.1.2. MPHALANE MAIN TAXI RANK (Origin), BLOED STREET RETAIL PARK MAIN TAXI RANK (Destination) -GPTSHASTOA0201A1(1000K01001Q500052574)ALTERNATIVE:A1 FROM MPHALANE MAIN TAXI RANK,LOAD,TURN RIGHT INTO R104,TURN LEFT INTO PAND ROAD,DROP OFF AND LOAD,PROCEED TO LUITUS TURN RIGHT INTO ARCADIAN,OFFRAMP INTO N4 TO KWAGAA PLAZA,JOIN VOM HAGEN STREET,TURN RIGHT DF MALN ,TURN LEFT INTO STRUBEN STREET,TURN RIGHT INTO SHURBAT STREET,TURN LEFT INTO VERMEULIN STREET,TURN LEFT INTO DU-TOIT STREET,ENTER BLOED STREET RETAIL PARK MAIN TAXI RANK.

RETURN:

FROM PRETORIA RETAIL PARK MAIN TAXI RANK,LOAD,TURN LEFT INTO BLOED STREET,TURN LEFT INTO DF MALAN ROAD,TURN LEFT INTO VOM-HAGEN STREET,JOIN N4,OFF-RAMP JOIN ARCADIAN STREET,PROCEED TURN LEFT INTO LAUTUS STREET,PASS LUITUS SECTION JOIN R104,DROP OFF,TURN LEFT INTO MASUPA STREET,ENTRE MPHALANE MAIN TAXI RANK.

7.1.1.3. MPHALANE MAIN TAXI RANK (Origin), VANDERWALT STREET TAXI RANK (Destination) -GPTSHASTOA0202(1000K01000LC00052575)FROM MPHALANE MAIN TAXI RANK,LOAD,TURN RIGHT INTO MAUNDE STREET,TURN LEFT INTO KWAGGA ROAD,TURN RIGHT INTO SOUTER STREET,DROP OFF AND LOAD,JOIN SCHUMAN STREET,DROP OFF ONLY,PROCEED ,TURN LEFT INTO DU-TOIT STREET,DROP OFF,TURN LEFT INTO PRETORIUS STREET,TURN RIGHT INTO WANDER-WALT STREET, WANDER WALT TAXI RANK.

RETURN:

FROM WANDER- WALT MAIN TAXI RANK,LOAD,TURN LEFT INTO PROES STREET,TURN LEFT INTO SCHURBAT STREET,TURN RIGHT INTO SKINNNER STREET, JOIN MICHEL STREET,DROP OFF AND LOAD,TURN LEFT INTO KWAGGA ROAD,DROP OFF AND LOAD,TURN RIHGT INTO MAUNDE STREET,ENTER MPHALANE MAIN TAXI RANK.

ALTERNATIVE RETURN:

FROM WANDER- WALT MAIN TAXI RANK,LOAD,TURN LEFT INTO PROES STREET,RIGHT INTO DF MALAN ROAD TURN LEFT INTO VOM-HAGEN STREET,JOIN N4 PROCEED INTO KWAGGA PLAZAAR,OFF-RAMP AND JOIN ACADIAN STREET,PROCEED INTO KALAFONG HOSPITAL ,DROP OFF ONLY,TURN RIGHT INTO MORWE STREET,TURN LEFT INTO KOMANE STREET,TURN RIGHT INTO RAMUSHU STREET,DROP OFF ONLY,TURN LEFT INTO SEKHU STREET,TURN RIGHT INTO RAMOKGOPA STREET,ENTER MPHALANE MAIN TAXI RANK.

7.1.1.4. ATTERIDGEVILLE MPHALANE MAIN TAXI RANK (Origin), LAUDIUM MAIN TAXI RANK (Destination) -GPTSHASTOA0203(1000JT1001QF00052576)FROM MPHALANE MAIN TAXI RANK,LOAD,TURN RIGHT INTO MAUNDE STREET,PROCEED STRAIGHT INTO ISCOR TAXI RANK DROP ONLY,ALONG THE ROUTE OF DROP OFF AND LOAD,TURN LEFT INTO KWAGA ROAD,TURN RIGHT INTO TRANSORANGE STREET,DROP OFF AND LOAD,TURN LEFT INTO KWAGA ROAD,TURN RIGHT INTO JEWEL STREET,TURN RIGHT INTO TANGERINE STREET,PROCEED STRAIGHT TO 9TH STREET,ENTER LAUDIUM MAIN TAXI RANK.

RETURN:

FROM LAUDIUM MAIN TAXI RANK,LOAD,TURN LEFT INTO JEWEL STREET,PROCEED AND TURN LEFT INTO KWAGA ROAD,TURN LEFT INTO ISCOR TAXI RANK DROP OFF AND LOAD,TURN RIGHT INTO MAUNDE STREET,DROP OFF ONLY,PROCEED AND DROP OFF INTO BRAZAVILLE,EXTENTION 6,DROP OFF ONLY,EXTERNTION 17, PHOMOLONG DROP OFF ONLY,JOIN MAUNDE STREET, ENTER MPHALANE MAIN TAXI RANK.

- 7.1.1.5. MPHALANE MAIN TAXI RANK (Origin), ISCOR MAIN TAXI RANK (Destination) -GPTSHASTOA0204(1000K01000K900052581)FROM MPHALANE MAIN TAXI RANK,TURN RIGHT INTO MAUNDE STREET,PROCEED STRAIGHT TURN LEFT INTO SEKHU STREET,TURN RIGHT INTO MORWE STREET,TURN LEFT INTO TLOU STREET,TURN RIGHT INTO R104,TURN LEFT INTO CITRON STREET,TURN LEFT INTO MAKHOSONKE STREET,TURN LEFT INTO RUTH FIRST,JOIN CITRON STREET,TURN LEFT INTO TLOU STREET,TURN RIGHT INTO MORWE STREET,TURN LEFT INTO SEKHU STREET,TURN LEFT INTO MAUNDE STREET,TURN RIGHT INTO MORWE STREET,TURN LEFT INTO SEKHU STREET,TURN LEFT INTO MAUNDE STREET,PROCEED STRAIGHT INTO ISCOR MAIN TAXI RANK, RETURN SAME ROUTE
- 7.1.1.6. ATTERIDGEVILLE MPHALANE MAIN TAXI RANK (Origin), SAUSVILLE STATION MAIN TAXI RANK (Destination) -GPTSHASTOA0205(1000JT1000K100052583)FROM ATTRIDGEVILLE MAIN TAXI RANK,LOAD,TURN LEFT INTO MAUNDE STREET,TURN RIGHT INTO MASUPA STREET,PROCEED STRAIGHT,PASS SAULSVILLE STATION,DROP OFF AND LOAD,TURN RIGHT INTO SEKHU STREET,DROP OFF AND LOAD,TURN RIGHT INTO MAUNDE STREET,ENTRE MPHALANE MAIN TAXI RANK.RETURN BACK USING THE SAME ROUTE
- 7.1.1.7. ATTERIDGEVILLE MPHALANE MAIN TAXI RANK (Origin), SAUSVILLE STATION MAIN TAXI RANK (Destination) -GPSHASTOA0205A1(1000JS1000K100052586)ALTERNATIVE:A1 FROM MPHALANE MAIN TAXI RANK ,LOAD,TURN LEFT INTO MAUNDE STREET,PROCEED STRAIGHT INTO PHOMOLONG SECTION,DROP OFF AND LOAD ,BRAZAVILLE, DROP OFF AND LOAD MABUNDA SECTION,DROP OFF AND LOAD,EXTENTION 17,DROP OFF AND LOAD,SUPERMAKET DROP OFF AND LOAD,TURN LEFT INTO MOJAJI STREET,TURN LEFT INTO TLHAKOLE STREET,TURN RIGHT INTO CHAUKE STREET, PROCEED TURN LEFT INTO MASUPA STREET,PROCEED STRAIGHT INTO SAUSVILLE STATION.RETUN BACK SAME ROUTE. BACK TO MPHALANE MAIN TAXI RANK.
- 7.1.1.8. MPHALANE MAIN TAXI RANK (Origin), KALAFONG HOSPITAL TAXI RANK (Destination) -GPTSHASTOA0206(1000K01000K300052588)FROM MPHALANE MAIN TAXI RANK, ,TURN LEFT INTO MAUNDE STREET,TURN LEFT INTO KHOZA STREET,DROP OFF AND LOAD,PROCEED STRAIGHT TO TECHNICAL,DROP OFF AND LOAD,TURN RIGHT INTO KALAFONG MAIN TAXI RANK,RETURN BACK SAME ROUTE TO MPHALANE MAIN TAXI RANK
- 7.1.1.9. MPHALANE MAIN TAXI RANK (Origin), KALAFONG HOSPITAL TAXI RANK (Destination) -GPTSHASTOA0206A1(1000K01000K300052589)ALTERNATIVE A1: FROM MPHALANE MAIN TAXI RANK,LOAD,TURN RIGHT INTO MAUNDE STREET,DROP OFF AND LOAD,TURN LEFT INTO HLAHLA STREET,TURN RIGHT INTO MAREKA STREET,JOIN SEEISO STREET,DFROP OFF AND LOAD,TURN RIGHT INTO KALAFONG HOSPITAL,DROP OFF AND LOAD,RETURN BACK SAME ROUTE TO MPHALANE MAIN TAXI RANK
- 7.1.1.1 MPHALANE MAIN TAXI RANK (Origin), LAUDIUM MAIN TAXI RANK (Destination) -GPTSHASTOA0207(1000K01001QF00052590)FROM MPHALANE MAIN TAXI RANK,LOAD,TURN INTO RIGHT INTO MAUNDE STREET,DROP OFF AND LOAD,TURN RIGHT INTO KWAGA ROAD,TURN RIGHT INTO SCHURINEBERG STREET,ENTRE LADIUM MAIN TAXI RANK

RETURN:

FROM LAUDIUM MAIN TAXI RANK,LOAD,TURN RIGHT INTO SCHURINEBERG STREET,TURN LEFT INTO KWAGA ROAD,TURN LEFT INTO MAUNDE STREET,DROP OFF AND LOAD,PROCEED INTO EXTENTION 6,7,17,DROP OFF AND LOAD,RETURN BACK TO MPHALANE MAIN TAXI RANK.

- 7.1.1.1 MPHALANE MAIN TAXI RANK (Origin), ATTERIDGEVILLE STATION TAXI RANK (Destination) -GPTSHASTOA0208(1000K01000JT00052592)FROM MPHALANE MAIN TAXI RANK,TURN RIGHT INTO MAUNDE STREET,TURN RIGHT INTO HLAHLA STREER,PROCEED STRAIGHT TURN LEFT INTO LETSWALO STREET,TURN LEFT INTO MADIBA STREET,DROP OFF AND LOAD,TURN RIGHT INTO MAGOMBANE STREET,TURN LEFT INTO MAUNDE STREET,TURN RIGHT INTO HLAHLA STREET,PROCEED STRIAGHT INTO MORWE STREET,TURN LEFT INTO MAUNDE STREET,TURN RIGHT INTO HLAHLA STREET,PROCEED STRIAGHT INTO MORWE STREET,TURN RIGHT ENTER ATTRIDGEVILLE STATION,DROP OFF AND LOAD,RETURN BACK SAME ROUTE BACK TO MPHALANE MAIN TAXI RANK.
- 7.1.1.1 MPHALANE MAIN TAXI RANK (Origin), EXTENSION 6,7&17;RAZAVILLE;PHOMOLONG (Destination) -GPTSHASTOA0209(1000K01000GX00052593)FROM MPHALANE MAIN TAXI RANK,TURN LEFT INTO MAUNDE STREET,PROCEED,PASS PHOMOLONG SECTION,DROP OFF AND LOAD,BRAZAVILLE,SUPERMARKET DROP OFF AND LOAD,TURN LEFT INTO MASUPA STREET,TURN RIGHT INTO RAMOKGOPA STREET DROP OFF AND

LOAD, TURN LEFT INTO KOMANE STREET, TURN RIGHT INTO MORWE STREET, RETURN BACK SAME ROUTE TO MPHALANE MAIN TAXI RANK.

7.1.1.1 MPHALANE MAIN TAXI RANK (Origin), PRETORIA RETAIL PARK MAIN TAXI RANK (Destination) -GPTSHASTOA0210(1000K01001MX00052594)FROM MPHALANE MAIN TAXI RANK,TURN LEFT INTO MASUPA STREET,TURN RIGHT INTO CHURCH STREET (R104),TURN LEFT INTO DF MALAN ROAD,TURN RIGHT INTO BOOM STREET,TURN LEFT INTO MARABASTARD MAIN TAXI RANK,DROP OFF ONLY,TURN RIGHT INTO ANDRIES STREET,TURN LEFT INTO VERMEULIN STREET,TURN LEFT INTO VANDER-WALT MAIN TAXI RANK.

RETURN:

FROM WANDER- WALT MAIN TAXI RANK,LOAD,TURN LEFT INTO PROED STREET,RIGHT INTO DF MALAN ROAD,OFF-RAMP INTO T.U.T,TURN LEFT INTO VAN-DEMBERG STREET,TURN RIGHT INTO STAATSARTILLERIE STREET,TURN LEFT INTO DUPLESSI STREET,TURN LEFT INTO ALBERTINO STREET,TURN RIGHT INTO MOKEL STREET,TURN LEFT INTO SECHARACHANG STREET,TURN RIGHT INTO N4,OFFRAMP INTO ARCADIAN STREET,TURN LEFT INTO LAUTUS STREET,PROCEED TO LAUTUAS EXTENTION,TURN RIGHT JOIN R104,TURN LEFT INTO MASUPA STREET,TURN RIGHT INTO MAUNDE STREET,JOIN R511,TURN LEFT INTO R512,TURN LEFT INTO R104, PROCEED INTO BROEDERSTROOM TAXI RANK,DROP OFF AND LOAD,PROCEED AND TURN RIGHT INTO MPHALANE MAIN TAXI RANK.

1) AOGPGP0127293 2) J.M KHUMALO 7701165689080 3	 271 BLOCK PP, SOSHANGUVE, PRETORIA, 0152 Bazaar Pretoria Local and Long Distance Taxi Association 	
4) not available New OL6)	5) 1 x 15 (Seating) Gazette Number: GPGTSHW913 (16 Jul 2019)	

7.1.) Proposed List of Routes

7.1.1.) Minibus taxi-type service

7.1.1.1. MARABASTAD MAIN TAXI RANK (Origin), Marble Hall (Marblehall) (Via Point 1), Marble Hall (Marblehall) (Destination) -GPTSH(BPLALDTA)0303.INP(1001IF8201N610058112)0304 FROM MARABASTAD TAXI RANK, LOAD TURN LEFT INTO BOOM STREET, TURN LEFT INTO SOUTPAN ROAD, PROCEED AND ENTER THE CIRCLE, TURN LEFT INTO BAVIANSPOORT ROAD, PROCEED INTO MOLOTO ROAD, PROCEED INTO R573 IN MHLANGA, TURN LEFT INTO 15 BATALION ROAD, TURN RIGHT INTO VALBANK ROAD, PROCEED AND TURN LEFT INTO R573, PROCEED AND TURN LEFT INTO MARBLE HALL TAXI RANK.

RETURN USING SAME ROUTE

7.1.1.2. MARABASTAD MAIN TAXI RANK (Origin), Brits Taxi Rank (Destination) -

GPTSH(BPLALDTA)0303a.INP(1001IF60002810058114)0303 FROM PRETORIA MARABASTAD TAXI RANK, LOAD, TURN LEFT INTO COWIE STREET, PROCEED AND PASS BOOM STREET, TURN RIGHT INTO DF MALAN, OFFRAMP INTO VAN DER HOF ROAD, PROCEED STRAIGHT PASS SWARTSPRUIT, PROCEED AND PASS BOKENHOUTKLOOF ROAD, PROCEED AND PASS R511, PROCEED STRAIGHT INTO N4, PROCEED PASS R566, TURN RIGHT INTO CROCODILE STREET, PROCEED STRAIGHT INTO BRITS TAXI RANK. DROP OFF AND LOAD.

RETURN BACK USING THE SAME ROUTE.

ON RETURN: FROM VAN DER HOF ROAD, TURN LEFT INTO BAZAAR STREET, TURN RIGHT INTO COWIE STREET, PROCEED AND ENTER PRETORIA MARABASTAD TAXI RANK.

7.1.1.3. MARABASTAD MAIN TAXI RANK (Origin), SOSHANGUVE BLOCK T AND V (Destination) -

GPTSH(BPLLDTA)0302(1001IF10021800058454)FROM PRETORIA MARABÀSTAD TAXI RANK, LOAD, TURN LEFT INTO COWIE STREET, PROCEED AND PASS BOOM STREET, TURN RIGHT INTO DF MALAN, PROCEED AND TURN LEFT INTO PAUL KRUGER STREET, PROCEED TO WONDERBOOM ROAD, TURN LEFT INTO R566, AT THE ROBBOT TURN RIGHT INTO ONDERSTEPOORT RD, PROCEED AND ENTER SOSHANGUVE BLOCK MM, ENTER BLOCK P, ENTER BLOCK Y, R, X, W, S, T, V AND BLOCK KK, DROP OFF ONLY, TURN AT BLOCK T, DROP OFF AND LOAD AND RETURN BACK THE SAME ROUTE TO PRETORIA MARABASTAD TAXI RANK. PICK UP ALL THE WAY UP TO PRETORIA MARABASTAD TAXI RANK

ALTERNATIVELY:

FROM DF MALAN TURN LEFT INTO MABOPANE HIGHWAY, PROCEED AND PASS BLOCK XX, PROCEED AND PASS BLOCK L, TURN RIGHT AT TOTAL GARAGE, PROCEED STRAIGHT INTO BLOCK H, G, F, BB, GG. DROP OFF, PROCEED UNTIL BLOCK JJ DROP OFF AND LOAD. RETURN BACK THE SAME ROUTE 7.1.1.4. MARABASTAD MAIN TAXI RANK (Origin), MABOPANE STATION MAIN TAXI RANK (Destination) -GPTSH(BPLLDTA)0304(1001IF1001T900058456)FROM MARABASTAD MAIN TAXI RANK, LOAD, TURN LEFT INTO MABOPANE HIGHWAY, PROCEED STRAIGHT INTO COMMISSIONER STREET, PROCEED AND TURN RIGHT INTO BUITEKANT STREET, PROCEED AND TURN LEFT INTO MABOPANE STATION, OFFLOAD AND LOAD.

RETURN BACK THE SAME ROUTE

7.1.1.5. MARABASTAD MAIN TAXI RANK (Origin), Brits Taxi Rank (Destination) -GPTSH(BPLALDTA)0303(1001IF60002810198844)FROM PRETORIA MARABASTAD TAXI RANK, LOAD, TURN LEFT INTO COWIE STREET, PROCEED AND PASS BOOM STREET, TURN RIGHT INTO DF MALAN, OFFRAMP INTO VAN DER HOF ROAD, PROCEED STRAIGHT PASS SWARTSPRUIT, PROCEED AND PASS BOKENHOUTKLOOF ROAD DROP OFF AND LOAD AND PASS R566, TURN RIGHT INTO CROCODILE STREET, PROCEED STRAIGHT INTO BRITS TAXI RANK DROP OFF AND RETURN INTO, TURN R511, TURN LEFT INTO PIENAAR STREET, PROCEED INTO HYPER TRUNK TAXI RANK DROP OFF AND LOAD. ON RETURN: FROM VAN DER HOF ROAD, TURN LEFT INTO BAZAAR STREET, TURN RIGHT INTO COWIE STREET, PROCEED AND ENTER PRETORIA MARABASTAD TAXI RANK.

7.1.1.6. MARABASTAD MAIN TAXI RANK (Origin), modimolle (Nylstroom) (Destination) -GPTSH(BPLALDTA)0301(1001IF520ANG10198845)FROM MARABASTAD TAXI RANK, LOAD TURN LEFT INTO BOOM STREET, TURN LEFT INTO SOUTPAN ROAD, PROCEED AND ENTER THE CIRCLE, TURN RIGHT INTO N1. PROCEED STRAIGHT AND OFF RAMP INTO MARBLE HALL ROAD R33, PROCEED STRAIGHT INTO MODIMOLLE PLAZA TAXI RANK OFFLOAD AND LOAD AND RETURN BACK THE SAME ROUTE.

ALTINATIVE:MODIMOLLE B ROUTE: FROM MARABASTAD TAXI RANK, LOAD AND TURN LEFT INTO COWIE STREET, PROCEED STRAIGHT AND TURN RIHGT INTO BLOED STREET, TURN RIGHT INTO DF MALAN, PROCEED TO WONDERBOOM ROAD AND TURN RIGHT INTO R566, PRCEED AND TURN LEFT INTO R101 AND THEN RIGHT INTO MODIMOLLE TAXI RANK OFFLOAD AND LOAD, RETURN BACK THE SAME ROUTE

7.1.1.7. MARABASTAD MAIN TAXI RANK (Origin), JANE FURSE MAIN TAXI RANK* (Destination) -

GPTSH(BPLALDTA)0305(1001IF1001ZA10198846)FROM PRETORIA MARABASTAD TAXI RANK LOAD, TURN LEFT INTO BOOM STREET, TURN RIGHT INTO SCHUBERT STREET, PROCEED AND TURN LEFT INTO SCHOEMAN STREET, PROCEED STRAIGHT AND JOIN N4 TO BRONKORSTPRUIT, PROCEED AND JOIN R25 PROCEED STRAIGHT AND TURN RIGHT INTO R25, AT THE FOURWAYS STOP TURN LEFT TO BRONKONSPRUIT, PROCEED STRAIGHT ON R25, PASS BRONKONSPRUIT, VERENA, DENNILTON UP TO GROBLERSDAL DROP OFF, PROCEED STRAIGHT ON R25, PROCEED AND TURN LEFT AND DROP OFF AT THE FOLLOWING TOWNS: MOTETEMA, TAFELKOP, EENSGEVONDEN, ZUIKERBOSCPLAAS, LUCKAU, VRISCHGEWAAS, GEMSOBOKSPRUIT, KLIPSPRUIT, VIERFONTEIN, VLEESCHBOOM, NEBO, RIETFONTEIN, UITKYK, GLENCOWIE, OUDE STAD, MASELEROEM STAD, VERGELEGEN, PROCEED STRAIGHT AND TURN RIGHT INTO JANE FURSE TAXI RANK DROP OFF AND LOAD, RETURN BACK THE SAME ROUTE TO PRETORIA MARABASTAD TAXI RANK.

7.1.1.8. MARABASTAD MAIN TAXI RANK (Origin), WONDERKOP TAXI RANK (Destination) -GPTSH(BPLALDTA)0306(1001IF10024N00198849)FROM BAZAAR TAXI RANK LOADTURN LEFT INTO COWIE STREET, RIGHT INTO BLOED STREET, PROCEED AND TURN RIGHT INTO DF MALAN, PROCEED AND JOIN R511, PROCEED THROUGH HARTEBEES TO MAJAKANENG, TURN RIGHT NITO PILANES R566 THROUGH TO BAPONG, TURN LEFT INTO SEGWAILANE TO WONDERKOP TAXI RANK OFFLOAD AND LOAD, RETURN BACK THE SAME ROUTE TO BAZAAR TAXI RANK. ALTINATIVE: FROM BAZAAR TAXI RANK LOADTURN LEFT INTO COWIE STREET, RIGHT INTO BLOED STREET, PROCEED AND TURN RIGHT INTO DF MALAN, PROCEED AND JOIN R511, PROCEED THROUGH HARTEBEES

PROCEED AND TURN RIGHT INTO DF MALAN, PROCEED AND JOIN R511, PROCEED THROUGH HARTEBEES ROAD TURN LEFT INTO R104, PROCEED TO DAMDORAIN OFFLOAD AND PROCEED TO MAJAKANENG, TURN RIGHT INTO PILANES R566 THROUGH TO BAPONG, TURN LEFT INTO BOP MINE OFFLOAD AND RETURN TO WONDERKOP ROAD, PROCEED AND TURN LEFT INTO SEGWAILANE OFFLOAD AND LOAD AND PROCEED TO WONDERKOP TAXI RANK OFFLOD AND LOAD AND RETURN BACK THE SAME ROUTE.

- 7.1.1.9. BELLE OMBRE MAIN TAXI RANK (Origin), Northam (Thabazimbi Rural) (Destination) -GPTSH(BPLALDTA)0307A(1001R91201J810278344)FROM BELLE-OMBRE TAXI RANK IN PRETORIA, PROCEED INTO N4, PROCEED TO R511 THROUGH HARTEBEESPOORT TO MAJAKANENG, TURN RIGHT INTO PILANESBERG R566 ROAD THROUGH BAPONG, DROP OFF AND LOAD, PROCEED ON R566 PASS SEGWAILANE PASS WONDERKOP, PASS MOLOKWANE VILLAGE, BARSEBE, RANKELENYANE, MODIKWEW, LESUNG AT TSITSING TURN AT TSITSING TURN RIGHT INTO R510, PROCEED PASSING FONTEIN, MOGWASE, GA-RAMOKOKA, PROCEED AND TURN RIGHT INTO NORTHAM TAXI RANK TO DROP OFF AND LOAD. RETURN THE SAME ROUTE TO BELLE-OMBRE TAXI RANK IN PRETORIA.
- 7.1.1.1 BELLE OMBRE MAIN TAXI RANK (Origin), Northam (Thabazimbi Rural) (Destination) -GPTSH(BPLADTA)0307(1001R91201J810278341)FROM PRETORIA BELLE-OMBRE TAXI RANK, LOAD TURN LEFT INTO COWIE STREET, PROCEED AND PASS BOOM STREET, TURN RIGHT INTO BLOED STREET, TURN RIGHT INTO DF MALAN ROAD, OFF RAMP INTO VAN DER HOF ROAD, PROCEED STRAIGHT PASS SWARTSPRUIT,

PROCEED INTO BOKENHOUTKLOOF ROAD DROP OFF AND LOAD, PROCEED AND PASS R55, TURN RIGHT INTO CROCODILE STREET, PROCEED STRAIGHT INTO BRITS TAXI RANK, DROP OFF AND LOAD. RETURN TO R511 PROCEED AND PASS WOLWELKRANS ROAD, PASS BETHABIE ROAD, PROCEED TO KLIPOP OFF LOAD AND LOAD, PROCEED IN R511 TO SANDDRIFT OFF AND LOAD, PROCEED PASS KAMEEL DRIFT ROAD, KLIP PLAAT ROAD, PASS R530, PASS LEEUPORT ROAD, TURN LEFT INTO R510 PROCEED PASS PYLKOP ROAD PASS BESTERKRAAL ROAD, PASS KOEDOESKOPP ROAD TURN LEFT INTO BOTHA STREET PROCEED AND TURN LEFT INTO NORTHAM TAXI RANK, DROP OFF AND LOAD. RETURN THE SAME ROUTE TO BELLE-OMBRE TAXI RANK IN PRETORIA.

7.1.1.1 MARABASTAD MAIN TAXI RANK (Origin), Marblehall (Destination) -GPTSH(BPLALDTA)0303.A(1001IF1100CX10318831)FROM MARABASTAD TAXI RANK, LOAD TURN LEFT INTO BOOM STREET, TURN LEFT INTO SOUTPAN ROAD, PROCEED AND ENTER THE CIRCLE, TURN LEFT INTO BAVIANSPOORT ROAD, PROCEED INTO MOLOTO ROAD, PROCEED INTO R573 IN MHLANGA, TURN LEFT INTO 115 BATALION ROAD, TURN RIGHT INTO R573, PROCEED STRAIGHT AND TURN LEFT INTO MARBLE HALL TAXI RANK. RETURN BACK THE SAME ROUTE. ALTERNATIVE: FROM MARABASTAD TAXI RANK, LOAD TURN LEFT INTO BOOM STREET, TURN LEFT INTO SOUTPAN ROAD, PROCEED AND ENTER THE CIRCLE, TURN LEFT INTO BAVIANSPOORT ROAD, PROCEED INTO MOLOTO ROAD, PROCEED INTO R573 IN MHLANGA, PROCEED ON R573 TURN LEFT INTO MARBLE HALL TAXI RANK AND BACK THE SAME ROUTE.

1) AOGPGP0127297 2) HLABISI REUBEN MTSWENI 7 7906135471085	 STAND 26167 MAMELODI EXT 8, MAMELODI EAST, TSHWANE, 0122 Mamelodi Local Long Distance Taxi Association 	
4) not available New OL6)	5) 1 x 15 (Seating) Gazette Number: GPGTSHW913 (16 Jul 2019)	

^{7.1.)} Proposed List of Routes

7.1.1.) Minibus taxi-type service

- 7.1.1.1. Eerste Fabrieke (Eerste Fabrieke Station) (Origin), NELLMAPIUS MAIN TAXI RANK (Destination) -GPTSH(MALLDTA)2116(1000PP1001Q900195635)EERSTE FABRIEKE TAXI RANK TO LUSAKA VIA NELLMAPUIS From Eerste Fabrieke Taxi rank proceed turn left into Alwyn Street load and offload proceed into Traffic circle load and offload turn left into Hanstrydom road load and offload proceed turn right into Hatherley road load and offload proceed into Hatherley Cemetry and surrounding sections (Areas) load and offload turn and return back to Hanstrydom turn right proceed load and offload proceed turn right into Mohwelere Street load and offload proceed turn right to Hanstrydom proceed load and offload into Mahube Valley Maxcity proceed to StoffelPark load and offload return using the same route to Eerste Fabrieke Station.
- 7.1.1.2. DENNEBOOM/MAMELODI EAST TAXI RANK (Origin), DENNEBOOM/MAMELODI MAIN TAXI RANK (Destination) -GPTSH(MALLDTA)2115(1001QA1001P900195634)Dennboom into Tsamaya road and turn left and proceed into Stormvoel road proceed and pass Eersterus load and offload and proceed straight to East Lynn load and offload and proceed into Traffic Circle turn right into Fry Street proceed and turn left into Benswart Street proceed into Cordonia street offload and load proceed into Waverley Mall load and offload turn left into Heritzog proceed into Frates road and turn left load and offload proceed into Benswart Street turn right load and offload proceed into D. F. Malan Drive proceed into Mayville mall load and offload using Van Rensberg road turn right Mansfield Ave proceed into Fred Nicholson Street load and offload proceed pass Eugen Marais Hospital load and offload proceed cross Voortrekker road load and offload turn right into Hendrick Verwoed Drive proceed and turn left into Benswart road load and offload proceed into turn left into Stormvoel road load and offload proceed pass EastLynn load and offload pass Eersterus load and offload proceed into Free Nicholson Street load and offload proceed pass Eugen Marais Hospital load and offload pass Eersterus load and offload proceed into Denneboom.

7.1.1.3. DENNEBOOM STATION MAIN TAXI RANK (Origin), CENTURION CBD MAIN TAXI RANK (Destination) -GPTSH(MALLDTA)2117(1001MY1001U900195637)From DenneboomTaxi rank turn left into Tsamaya Road proceed at Masakhane Bridge ¡V turn left into Watloo road proceed and join Watermeyer road, turn right into N4 highway proceed and turn left into N1 Johannesburg highway ¡V proceed until John Vorster Drive offramp ¡V proceed until Lenchen Avenue North ¡V turn right and turn left into Centurion Taxi Rank and return (Back to Denneboom) turn into South street and turn left into Hendrick Verwoed (R25)street change into John Vorster drive Witbank and proceed / turn left into Watermeyer road ¡V change into Watloo road and turn left into Zasm road into Denneboom Taxi Rank. fæ ALTENATIVE ROAD FROM DENNEBOOM TO CENTURION TAXI RANK

From Denneboom Taxi rank turn left to Tsamaya road, proceed straight to Sternvoort Road _iV turn left into Petrolium road, proceed, turn right to Watloo Road, turn left into Pretoria Road proceed and turn right into Hans Strydjom road _iV proceed straight and join Delmas road join Littleton road _iV turn right into Centurion Taxi rank _iV offload and load turn right into Botha street, again go back to Denneboom Taxi Rank in Mamelodi using the same route. fæ ALTENATIVE ROAD FROM CENTURION TO DENNEBOOM TAXI RANK

Turn left into Botha Ave, proceed turn right into M10, left into Sunderland Ridge, proceed to M10 Garsfontein, proceed pass R21, proceed pass M29 proceed pass M57, proceed pass M50 Delmas Road, proceed pass M33 into Lynwood Ridge, proceed pass M30 into Menlyn proceed pass Gildah Street proceed pass S. T. Barnard Road proceed pass M11

394 No. 42580

Atterbury Road proceed pass M6 Onbekend Road, proceed pass Silverlake, proceed to Circle pass over N4 Witbank Highway turn into Pretoria Road, proceed turn left into Simon Vermoeten Road ¡V proceed into Watlooo Road and turn into right into Tsamaya Road into Denneboom Taxi Rank.

7.1.1.4. MAHUBE VALLEY (MAMELODI EAST) (Origin), Akasia (Northern Pretoria) (Destination) -

GPTSH(MALLDTA)2012A1(1000PR1201GG00195633)From Mamelodi East Taxi Rank (Mahube) turn left into Tsamaya Drive proceed at Balebogeng turn right into Cross Street proceed turn left into Ledwaba street proceed turn left into Sibande street proceed turn left into Tsomo Street proceed at the Traffic Circle turn left into Shabangu Street proceed at Maseko temporary allocated Taxi Rank load and turn right into Pitje Street proceed at Traffic Circle turn left into Sekhukhune Street proceed at Traffic Circle turn right into Kubone Street proceed at Traffic Circle turn left into Maphalla Street proceed at Traffic Circle load and turn left into Denneboom Drive proceed turn right at Stormvoel Road proceed turn right Jan Cotzee Street proceed at Spar Shopping Centre offload proceed at Baviaan Road turn right proceed turn left into Zambezi Drive using our original Road to Akasia and back.

7.1.1.5. MAMELODI DENNEBOOM TAXI RANK (Origin), Daveyton Square (Daveyton Square) (Destination) -

GPTSH(MALLDTA) 2113(1001KB1000P610195630)From Mahube Maxcity Taxi Rank turn left into M8 proceed to Hans Strydom (Solomon Mahlangu) M10 road load and offload, pass Vista University load and offload proceed to Nellmaphius load and offload proceed to Trade Centre Six Fountains load and offload , proceed turn left into Graham road M6 (Onbekend), proceed pass Silverlakes offload and turn into R25 load and offload , proceed pass Wellbekend Police Station load and offload, turn left into R50 Delmas road proceed and turn right into Hollfontein road proceed into Ethwathwa proceed into Esselen street load and offload, proceed into the Circle turn left and proceed into SquareTaxi Rank load and offload using the same route back to Mamelodi Maxcity Taxi Rank.

On return:From Square Mall Taxi Rank turn right into Esselen street straight to the Circle Jan Heald street proceed straight to Kingsway road and turn right into Pretoria R51, proceed straight into M44 Bronkhorspruit road and turn left into Pamona M32, proceed straight into R24 and turn right, proceed into R21 to N1 North, proceed into N4 East ramp, proceed into Watermeyer off ramp North, proceed straight into Watloo road over Masakhane Bridge into Tsamaya turn right into Denneboom Taxi Rank load and offload, proceed into Tsamaya turn right and proceed to Mahube Maxcity Taxi Rank, turn back using the same route to Daveyton Square Taxi Rank.

From Square Mall Taxi Rank turn right into Esselen street straight to the Circle Jan Heald street proceed straight to Kingsway road and turn right straight to Springs road R51 turn right into M44 Bronkhorspruit road, turn left into M32 Pamona road, proceed into R23 and proceed into R21 to N1 North, proceed into Stormvoel offramp, proceed and turn right into Stormvoel road, proceed into baviaanspoort and turn left and proceed turn right into Eastlynn Satelite Taxi rank load and offload, proceed into Stormvoel road proceed load and offload pass Eersterust load and offload, proceed into Denlyn Satelite Taxi Rank load and offload, proceed into Tsamaya road turn right into Denneboom Taxi Rank load and offload, proceed to Mahube Maxcity Taxi Rank.

7.1.1.6. MAHUBE VALLEY (MAMELODI EAST) (Origin), CENTURION CBD MAIN TAXI RANK (Destination) -

GPTSH(MALLDTA)2114(1000PR1001U900195631)From Mahube Maxcity Taxi Rank turn left to Hans Strydjom Road proceed turn left into Hector Peterson Avenue proceed to Lusaka at Trafic Circle on Konyane Street offload and load and get back to Hector Peterson Road proceed into Hector Peterson Avenue proceed past Kgarara Avenue on the left proceed past Tepanyeko Avenue on the right proceed pick - up at corner at Tshukudu street next to Victory General Dealer proceed past Meetsee – A – Bophelo Primary School on the right proceed past Benjamin Seema street proceed past Maswanganye street proceed past Benjamin Seema street on the right proceed Shubane Street on the left past Napasadi Street on the right proceed past the clinic on the left past Ndwandwa Street on the right past Rev. Smith Street on the right turn left into Hans Strydjom proceed past Shilovane Street proceed past Mohwelere street / Hintercand Avenue and Vista University Campus on the right proceed past Hartherland Landfill Road on the left proceed past Nellmapuis on the right proceed past Alwyn street on the right proceed past Pretoria road (104) proceed and turn right into the N4 Pretoria highway past Gateway industrial park on the right proceed to Simon Vermooten drive off- ramp on the left past Rousseau road off - ramp on the left past Watermeyer street off -ramp on the left proceed past CSIR on the left and turn left into the (N1) Johannesburg proceed past the King highway bridge proceed past Meiring Nause (M6) off - ramp on the laft proceed past Lynnwood road off- ramp on the left past Garsfontein road bridge (M10) proceed past Rigel Avenue off-ramp on the left proceed past OR Tambo International Airport (21) proceed at (M18) Botha Avenue. From (N1) Johannesburg South proceed on (M18) Botha Avenue and turn right into Alexandra roads proceed past Jean Avenue proceed past Agri company offices on the right offload and load proceed and turn left into john Vooster Drive (M17) proceed past the engine garage on the right proceed past the highveld Spar shopping centre on the right offload and load proceed past Golf Estate on the left offload and load proceed past Golf Estate on the left offload and load past Damelin College on the right on the right and proceed past Nellmapius Raod and turn right into South downs Mall drop off and load proceed and back with John Vooster Drive (M17) to the CBD Taxi Rank, Centurion Drop Off. RETURN JOURNEY

Pick- up from the CBD Taxi Rank in Centurion turn right into Lechen Avenue and turn right into South Street past Continental Tyres and Tiger Wheel and tyre and turn right into Heuwel Street proceed and turn left into John Vooster Drive 0(M17) proceed past the Centurion gate Mall and turn left into (N1) Polokwane Highway and proceed in the same route in reverse and drop – off Lusaka at the Traffic Circle on Kenyana street.

7.1.1.7. MAMELODI DENNEBOOM TAXI RANK (Origin), Akasia (Northern Pretoria) (Destination) -GPTSH(MALLDTA)2012(1001KB1201GG00170129)MAMELODI TO WONDERPARK FROM MAMELODI EAST TAXI RANK(MAHUBE) TURN RIGHT INTO HANS STRYDJOM, TURN LEFT INTO BAVIAANSPOORT WEG, PROCEED INTO ZAMBESI DRIVE, PROCEED PASS KOLONADE SHOPPING COMPLEX OFFLOADING, PROCEED PASS SINOVILLE. OFFLOAD AND PROCEED PASS

WONDERBOOM STATION, OFFLOAD AND TURN LEFT INTO GERITZ MARITZ STREET, PROCEED AND TURN LEFT INTO BRITS ROAD, PROCEED AND TURN RIGHT INTO WONDERPARK SHOPPING CENTRE. OFFLOAD AND LOAD, RETURN BACK TO MAMELODI EAST (MAHUBE) TAXI RANK USING THE SAME ROUTE.

- 7.1.1.8. DENNEBOOM STATION MAIN TAXI RANK (Origin), Monsterloos (Greater Groblersdal Rural) (Destination) -GPTSH(MALLDTA)2011(1001MY520B5S10170127)FROM DENNEBOOM TAXI RANK VIA TSAMAYA ROAD, TURN LEFT AT HANS STRYDJOM ROAD, PROCEED AND JOIN R573 ROAD, TURN RIGHT AT MOLOTO ROAD, PROCEED STRAIGHT PAST KWAMHLANGA, TURN RIGHT AT MOTETI ROAD PAST PHILADELPHIA HOSPITAL. TURN LEFT AT R25 ROAD, PROCEED RIGHT AT R33 ROAD AND PROCEED PAST GROBLERSOAL THROUGH JAN VAN RIEBECK STREET, TURN LEFT AT MOTETEMA ROAD, PROCEED PAST MOTETEMA, PROCEED PAST TAFELKOP, TURN RIGHT AT R759 ROAD PROCEED AND GET INTO MONSERLUS TAXI RANK, OFFLOAD AND LOAD RETURN BACK TO DENNEBOOM TAXI RANK USING THE SAME ROUTE.
- 7.1.1.9. DENNEBOOM STATION MAIN TAXI RANK (Origin), BRONKHORSPRUIT MAIN TAXI RANK (Destination) -GPTSH(MALLDTA)2010.INP(1001MY10020800056761)FROM DENNEBOOM STATION MAIN TAXI RANK, LOAD, TURN LEFT INTO MASAKHANE ROAD, PROCEED STRAIGHT INTO WATLOO ROAD, TURN LEFT INTO CHURCH STREET, PROCEED SILVERTON, PROCEED INTO PRETORIA STREET, LOAD, PROCEED AND TURN LEFT INTO KRUGER STREET, PROCEED AND TURN RIGHT INTO BRONKHOSPRUIT MAIN TAXI RANK, OFFLAOD AND LOAD,

RETURN USING THE SAME ROUTE.

7.1.1.1 DENNEBOOM STATION MAIN TAXI RANK (Origin), MACHIDING MAIN TAXI RANK* (Destination) -GPTSH(MALLDTA)2006.INP(1001MY10021Q00056755)FROM DENNEBOOM STATION MAIN TAXI RANK, LOAD, TURN RIGHT INTO TSAMAYA ROAD, TURN LEFT INTO HANS STRYDOM ROAD, PROCEED STRAIGHT INTO R573, PROCEED AND TURN RIGHT INTO MOLOTO ROAD, PROCEED AND PASS KWA MHLANGA, PROCEED AND TURN RIGHT INTO DENILTON TAXI RANK, OFFLOAD ONLY, PROCEED AND TURN RIGHT INTO MOLOTO ROAD, PROCEED AND TURN LEFT INTO MACHIDING ROAD, PROCEED AND TURN RIGHT INTO MOLOTO ROAD, RIGHT INTO DENILTON TAXI RANK, OFFLOAD ONLY, PROCEED AND TURN RIGHT INTO MACHIDING MAIN TAXI RANK, OFFLOAD AND LOAD.

RETURN BACK USING SAME ROUTE:

7.1.1.1 DENNEBOOM STATION MAIN TAXI RANK (Origin), MAMELODI DENNEBOOM TAXI RANK (Destination) -GPTSH(MALLDTA)2004(1001MY1001KB00056750)FROM DENNEBOOM TAXI RANK, LOAD AND TURN RIGHT INTO TSAMAYA ROAD, OFFLOAD AND LOAD, PROCEED TO MAHUBE VALLEY, TURN RIGHT INTO BOKAMOSO ROAD, OFFLOAD AND LOAD, PROCEED AND TURN RIGHT INTO HECTOR PETERSON STREET, OFFLOAD AND LOAD, PROCEED AND TURN LEFT INTO TSAMAYA ROAD, OFFLOADN AND LOAD ALONG THE WAY ,AND TURN LEFT INTO DENNEBOOM TAXI RANK, OFFLOAD AND LOAD.

RETURN USING SAME ROUTE

7.1.1.1 DENNEBOOM STATION MAIN TAXI RANK (Origin), KWANDEBELE – KWA MHLANGA MAIN TAXI RANK* (Destination) - GPTSH(MALLDTA)2007.INP(1001MY10021R00056758)FROM DENNEBOOM STATION MAIN TAXI RANK, LOAD, TURN RIGHT INTO TSAMAYA ROAD, PROCEED AND TURN LEFT INTO HANS STRYDOM ROAD, PROCEED STRAIGHT R573, PROCEED AND TURN RIGHT INTO MOLOTO ROAD, PROCEED AND TURN LEFT INTO KWA MHLANGA TAXI RANK, OFFLOAD AND LOAD.

RETURN BACK USING SAME ROUTE.

7.1.1.1 DENNEBOOM STATION MAIN TAXI RANK (Origin), FALBANK MAIN TAXI RANK* (Destination) -GPTSH(MALLDTA)2008.INP(1001MY10021S00056759)FROM DENNEBOOM STATION MAIN TAXI RANK, LOAD, TURN RIGHT INTO TSAMAYA ROAD, PROCEED AND TURN LEFT INTO HANS STRYDOM STREET, PROCEED STRAIGHT INTO R573, PROCEED AND TURN RIGHT INTO MOLOTO ROAD, PROCEED TO MOLOTO VILLAGE, OFFLOAD, PROCEED AND TURN INTO R568, PROCEED AND TURN LEFT INTO VALBANK ROAD, PROCEED AND TURN RIGHT INTO VALBANK MAIN TAXI RANK. OFFLOAD AND LOAD.

RETURN BACK USING SAME ROUTE

7.1.1.1 DENNEBOOM STATION MAIN TAXI RANK (Origin), Pretorius & Van Der Waldt (Pretorius & Van Der Waldt) (Destination) - GPTSH(MALLDTA)2002(1001MY1000L800056748)FROM DENNEBOOM STATION MAIN TAXI RANK, LOAD, TURN LEFT INTO MASAKHANE ROAD, PROCEED STRAIGHT INTO WATLOO ROAD, TURN RIGHT INTO PRETORIA STREET, PROCEED TO SILVERTON, OFFLOAD AND LOAD, PROCEED STRAIGHT INTO CHURCH STREET, OFFLOAD AND LOAD, PROCEED AND TURN RIGHT INTO VAN DER WALT STREET, OFFLOAD AND LOAD.

RETURN ROUTE:

FROM PRETORIA VAN DER WALT STREET INFORMAL TAXI, LOAD, TURN RIGHT INTO BOOM STREET, TURN RIGHT INTO PRINSLOO STREET, PROCEED AND TURN LEFT INTO CHURCH STREET,...PROCEED USING THE SAME ROUTE BACK TO DENNEBOOM STATION MAIN TAXI RANK.

- 7.1.1.1 DENNEBOOM STATION MAIN TAXI RANK (Origin), BELLE OMBRE MAIN TAXI RANK (Destination) -GPTSH(MALLDTA)2001(1001MY1001R900056743)FROM DENNEBOOM STATION MAIN TAXI RANK, LOAD, TURN LEFT INTO TSAMAYA ROAD, PROCEED INTO STORMVOEL ROAD, PROCEED TO WATLOO STATION, OFFLOAD AND LOAD, PROCEED TO EERSTERUS STATION, OFFLOAD AND LOAD, PROCEED TO EASTLY SHOPPING CENTER, OFFLOAD AND LOAD, PROCEED AND TURN LEFT INTO C.R SWART AVENUE, PROCEED TO KILNER PARK SHOPPING CENTER, OFFLOAD AND LOAD, PROCEED AND TURN RIGHT INTO SOUTPANSBERG ROAD, OFFLOAD AND LOAD, PROCEED TO QUEENSWOOD SHOPPING CENTER, OFFLOAD AND LOAD, PROCEED TO RIETEN DALE OLD AGE HOSPITAL, OFFLOAD AND LOAD, PROCEED STRAIGHT INTO DOCTOR SAVAGE ROAD, TURN RIGHT INTO BLOED STREET, PROCEED TO BLOED STREET TAXI RANK, OFFLOAD, PROCEED AND TURN RIGHT INTO JERUSALEM STREET, OFFLOAD, TURN RIGHT INTO BOOM STREET, OFFLOAD, PROCEED TO MARABASTAD/BELLE OMBRE MAIN TAXI RANK, OFFLOAD AND LOAD, RETURN BACK USING THE SAME ROUTE.
- 7.1.1.1 DENNEBOOM STATION MAIN TAXI RANK (Origin), BELLE OMBRE MAIN TAXI RANK (Destination) -GPTSH(MALLDTA)2001.A1(1001MY1001R900056746)FROM DENNEBOOM STATION MAIN TAXI RANK, LOAD, TURN LEFT INTO TSAMAYA ROAD, PROCEED INTO STORMVOEL ROAD, PROCEED TO WATLOO STATION, OFFLOAD AND LOAD, PROCEED TO EERSTERUS STATION, OFFLOAD AND LOAD, PROCEED TO EASTLY SHOPPING CENTER, OFFLOAD AND LOAD, PROCEED AND TURN LEFT INTO C.R SWART AVENUE, PROCEED INTO MICHEAL BRINK STREET, PROCEED TO VILLERIA, DROP OFF AN DLOAD, PROCEED TO GEZINA, DROP OFF AND LOAD, PROCEED AND TURN LEFT INTO HF VERWOERD 9TH AVENUE, DROP OFF AND LOAD, TURN RIGHT INTO DOCTOR SAVAGE ROAD, PROCEED TO HF VERWOERD HOSPITAL, DROP OFF AND LOAD, PROCEED AND TURN RIGHT INTO BLOED STREET, PROCEED TO PRINSLOO TAXI RANK, OFFLOA, PROCEED AND TURN RIGHT INTO JERUSALEM STREET, PROCEED AND TURN RIGHT INTO BOOM STREET, OFFLOAD, PROCEED TO MARABASTAD/BELLE OMBRE MAIN TAXI RANK, OFFLOAD AND LOAD,

RETURN ROUTE:

FROM MARABASTAD/BELLE OMBRE MAIN TAXI RANK, LOAD, TURN LEFT INTO BOOM STREET, TURN LEFT INTO VOORTEKKER ROAD, PROCEED AND TURN RIGHT INTO FREDERIKA STREET, OFFLOAD AND LOAD, TURN RIGHT INTO FRATES STRET, PROCEED AND TURN LEFT INTO MICHAEL BRINK STREET, OFFLOAD AND LOAD,...CONTINUE USING SAME ROUTE AS TAKEN WHEN COMING TO BELLE OMBRE, ALL THE WAY BACK TO DENNEBOOM STATIO MAIN TAXI RANK.

7.1.1.1 DENNEBOOM STATION MAIN TAXI RANK (Origin), MAMELODI DENNEBOOM TAXI RANK (Destination) -GPTSH(MALLDTA)2003(1001MY1001KB00056749)FROM DENNEBOOM TAXI RANK LOAD AND PROCEED AND TURN RIGHT INTO TSAMAYA, PROCEED AND TURN RIGHT INTO BUFFERZONE SECTION, OFFLOAD AND LOAD, PROCEED TO IKAGENG SECTION, OFFLOAD AND LOAD, PROCEED TO EXTENTION 6, OFFLOAD AND LOAD ALL THE WAY, PROCEED TO EXTENTION 5, OFFLOAD AND LOAD.

RETURN ROUTE, FROM EXTENTION 5 TO DENNEBOOOM, FROM EXTENTION FIVE LOAD, RETURN USING THE SAME ROUTE, LOADING AND OFFLOADNG ALL THE WAY.

7.1.1.1 DENNEBOOM STATION MAIN TAXI RANK (Origin), MAMELODI DENNEBOOM TAXI RANK (Destination) -GPTSH(MALLDTA)2005(1001MY1001KB00056751)FROM DENNEBOOM TAXI RANK TURN RIGHT INTO TSAMAYA ROAD, PROCEED AND TURN RIGHT INTO SHILOVANE STREET, PROCEED AND TURN LEFT INTO HANS STRYDOM STREET, PROCEED AND TURN RIGHT INTO HECTOR PETERSON, PROCEED AND PASS PHASE 5 SECTION, PROCEED TO SECTION 11, OFFLOAD AND LOAD, PROCEED TO SECTION EXTENTION 22, OFFLOAD AND LOAD AFTER TRAFFIC CIRCLE MAKE A U-TURN INTO HECTOR PETERSON AND RETURN USING THE SAME ROUTE.

1) AOGPGP0127297 2) HLABISI REUBEN MTSWENI 8 7906135471085

- 4) not available New OL
- 6)
- 7.1.) Proposed List of Routes

 STAND 26167 MAMELODI EXT 8, MAMELODI EAST, TSHWANE, 0122 Mamelodi Local Long Distance Taxi Association
 1 x 15 (Seating)
 Gazette Number: GPGTSHW913 (16 Jul 2019)

7.1.1.) Minibus taxi-type service

7.1.1.1. DENNEBOOM STATION MAIN TAXI RANK (Origin), MAMELODI DENNEBOOM TAXI RANK (Destination) -GPTSH(MALLDTA)2005(1001MY1001KB00056751)FROM DENNEBOOM TAXI RANK TURN RIGHT INTO TSAMAYA ROAD, PROCEED AND TURN RIGHT INTO SHILOVANE STREET, PROCEED AND TURN LEFT INTO HANS STRYDOM STREET, PROCEED AND TURN RIGHT INTO HECTOR PETERSON, PROCEED AND PASS PHASE 5 SECTION, PROCEED TO SECTION 11, OFFLOAD AND LOAD, PROCEED TO SECTION EXTENTION 22, OFFLOAD AND LOAD AFTER TRAFFIC CIRCLE MAKE A U-TURN INTO HECTOR PETERSON AND RETURN USING THE SAME ROUTE.

7.1.1.2. DENNEBOOM STATION MAIN TAXI RANK (Origin), MACHIDING MAIN TAXI RANK* (Destination) -GPTSH(MALLDTA)2006.INP(1001MY10021Q00056755)FROM DENNEBOOM STATION MAIN TAXI RANK, LOAD, TURN RIGHT INTO TSAMAYA ROAD, TURN LEFT INTO HANS STRYDOM ROAD, PROCEED STRAIGHT INTO R573, PROCEED AND TURN RIGHT INTO MOLOTO ROAD, PROCEED AND PASS KWA MHLANGA, PROCEED AND TURN RIGHT INTO DENILTON TAXI RANK, OFFLOAD ONLY, PROCEED AND TURN RIGHT INTO MOLOTO ROAD, PROCEED AND TURN LEFT INTO MACHIDING ROAD, PROCEED AND TURN RIGHT INTO MOLOTO ROAD, RIGHT INTO DENILTON TAXI RANK, OFFLOAD ONLY, PROCEED AND TURN RIGHT INTO MACHIDING MAIN TAXI RANK, OFFLOAD AND LOAD.

RETURN BACK USING SAME ROUTE:

7.1.1.3. DENNEBOOM STATION MAIN TAXI RANK (Origin), MAMELODI DENNEBOOM TAXI RANK (Destination) -GPTSH(MALLDTA)2003(1001MY1001KB00056749)FROM DENNEBOOM TAXI RANK LOAD AND PROCEED AND TURN RIGHT INTO TSAMAYA, PROCEED AND TURN RIGHT INTO BUFFERZONE SECTION, OFFLOAD AND LOAD, PROCEED TO IKAGENG SECTION, OFFLOAD AND LOAD, PROCEED TO EXTENTION 6, OFFLOAD AND LOAD ALL THE WAY, PROCEED TO EXTENTION 5, OFFLOAD AND LOAD.

RETURN ROUTE, FROM EXTENTION 5 TO DENNEBOOOM, FROM EXTENTION FIVE LOAD, RETURN USING THE SAME ROUTE, LOADING AND OFFLOADNG ALL THE WAY.

7.1.1.4. DENNEBOOM STATION MAIN TAXI RANK (Origin), MAMELODI DENNEBOOM TAXI RANK (Destination) -GPTSH(MALLDTA)2004(1001MY1001KB00056750)FROM DENNEBOOM TAXI RANK , LOAD AND TURN RIGHT INTO TSAMAYA ROAD , OFFLOAD AND LOAD , PROCEED TO MAHUBE VALLEY , TURN RIGHT INTO BOKAMOSO ROAD , OFFLOAD AND LOAD , PROCEED AND TURN RIGHT INTO HECTOR PETERSON STREET , OFFLOAD AND LOAD , PROCEED AND TURN LEFT INTO TSAMAYA ROAD , OFFLOADN AND LOAD ALONG THE WAY ,AND TURN LEFT INTO DENNEBOOM TAXI RANK , OFFLOAD AND LOAD.

RETURN USING SAME ROUTE

7.1.1.5. DENNEBOOM STATION MAIN TAXI RANK (Origin), BELLE OMBRE MAIN TAXI RANK (Destination) -GPTSH(MALLDTA)2001.A1(1001MY1001R900056746)FROM DENNEBOOM STATION MAIN TAXI RANK, LOAD, TURN LEFT INTO TSAMAYA ROAD, PROCEED INTO STORMVOEL ROAD, PROCEED TO WATLOO STATION, OFFLOAD AND LOAD, PROCEED TO EERSTERUS STATION, OFFLOAD AND LOAD, PROCEED TO EASTLY SHOPPING CENTER, OFFLOAD AND LOAD, PROCEED AND TURN LEFT INTO C.R SWART AVENUE, PROCEED INTO MICHEAL BRINK STREET, PROCEED TO VILLERIA, DROP OFF AN DLOAD, PROCEED TO GEZINA, DROP OFF AND LOAD, PROCEED AND TURN LEFT INTO HF VERWOERD 9TH AVENUE, DROP OFF AND LOAD, TURN RIGHT INTO DOCTOR SAVAGE ROAD, PROCEED TO HF VERWOERD HOSPITAL, DROP OFF AND LOAD, PROCEED AND TURN RIGHT INTO BLOED STREET, PROCEED TO PRINSLOO TAXI RANK, OFFLOA, PROCEED AND TURN RIGHT INTO JERUSALEM STREET, PROCEED AND TURN RIGHT INTO BOOM STREET, OFFLOAD, PROCEED TO MARABASTAD/BELLE OMBRE MAIN TAXI RANK, OFFLOAD AND LOAD,

RETURN ROUTE: FROM MARABASTAD/BELLE OMBRE MAIN TAXI RANK, LOAD, TURN LEFT INTO BOOM STREET, TURN LEFT INTO VOORTEKKER ROAD, PROCEED AND TURN RIGHT INTO FREDERIKA STREET, OFFLOAD AND LOAD, TURN RIGHT INTO FRATES STRET, PROCEED AND TURN LEFT INTO MICHAEL BRINK STREET, OFFLOAD AND LOAD,...CONTINUE USING SAME ROUTE AS TAKEN WHEN COMING TO BELLE OMBRE, ALL THE WAY BACK TO DENNEBOOM STATIO MAIN TAXI RANK.

7.1.1.6. DENNEBOOM STATION MAIN TAXI RANK (Origin), Pretorius & Van Der Waldt (Pretorius & Van Der Waldt) (Destination) - GPTSH(MALLDTA)2002(1001MY1000L800056748)FROM DENNEBOOM STATION MAIN TAXI RANK, LOAD, TURN LEFT INTO MASAKHANE ROAD, PROCEED STRAIGHT INTO WATLOO ROAD, TURN RIGHT INTO PRETORIA STREET, PROCEED TO SILVERTON, OFFLOAD AND LOAD, PROCEED STRAIGHT INTO CHURCH STREET, OFFLOAD AND LOAD, PROCEED AND TURN RIGHT INTO VAN DER WALT STREET, OFFLOAD AND LOAD.

RETURN ROUTE:

FROM PRETORIA VAN DER WALT STREET INFORMAL TAXI, LOAD, TURN RIGHT INTO BOOM STREET, TURN RIGHT INTO PRINSLOO STREET, PROCEED AND TURN LEFT INTO CHURCH STREET,...PROCEED USING THE SAME ROUTE BACK TO DENNEBOOM STATION MAIN TAXI RANK.

- 7.1.1.7. DENNEBOOM STATION MAIN TAXI RANK (Origin), BELLE OMBRE MAIN TAXI RANK (Destination) -GPTSH(MALLDTA)2001(1001MY1001R900056743)FROM DENNEBOOM STATION MAIN TAXI RANK, LOAD, TURN LEFT INTO TSAMAYA ROAD, PROCEED INTO STORMVOEL ROAD, PROCEED TO WATLOO STATION, OFFLOAD AND LOAD, PROCEED TO EERSTERUS STATION, OFFLOAD AND LOAD, PROCEED TO EASTLY SHOPPING CENTER, OFFLOAD AND LOAD, PROCEED AND TURN LEFT INTO C.R SWART AVENUE, PROCEED TO KILNER PARK SHOPPING CENTER, OFFLOAD AND LOAD, PROCEED AND TURN RIGHT INTO SOUTPANSBERG ROAD, OFFLOAD AND LOAD, PROCEED TO QUEENSWOOD SHOPPING CENTER, OFFLOAD AND LOAD, PROCEED TO RIETEN DALE OLD AGE HOSPITAL, OFFLOAD AND LOAD, PROCEED STRAIGHT INTO DOCTOR SAVAGE ROAD, TURN RIGHT INTO BLOED STREET, PROCEED TO BLOED STREET TAXI RANK, OFFLOAD, PROCEED AND TURN RIGHT INTO JERUSALEM STREET, OFFLOAD, TURN RIGHT INTO BOOM STREET, OFFLOAD, PROCEED TO MARABASTAD/BELLE OMBRE MAIN TAXI RANK, OFFLOAD AND LOAD, RETURN BACK USING THE SAME ROUTE.
- 7.1.1.8. DENNEBOOM STATION MAIN TAXI RANK (Origin), KWANDEBELE KWA MHLANGA MAIN TAXI RANK* (Destination) - GPTSH(MALLDTA)2007.INP(1001MY10021R00056758)FROM DENNEBOOM STATION MAIN TAXI RANK, LOAD, TURN RIGHT INTO TSAMAYA ROAD, PROCEED AND TURN LEFT INTO HANS STRYDOM ROAD, PROCEED STRAIGHT R573, PROCEED AND TURN RIGHT INTO MOLOTO ROAD, PROCEED AND TURN LEFT INTO KWA MHLANGA TAXI RANK, OFFLOAD AND LOAD.

RETURN BACK USING SAME ROUTE.

7.1.1.9. DENNEBOOM STATION MAIN TAXI RANK (Origin), FALBANK MAIN TAXI RANK* (Destination) -GPTSH(MALLDTA)2008.INP(1001MY10021S00056759)FROM DENNEBOOM STATION MAIN TAXI RANK, LOAD, TURN RIGHT INTO TSAMAYA ROAD, PROCEED AND TURN LEFT INTO HANS STRYDOM STREET, PROCEED STRAIGHT INTO R573, PROCEED AND TURN RIGHT INTO MOLOTO ROAD, PROCEED TO MOLOTO VILLAGE, OFFLOAD, PROCEED AND TURN INTO R568, PROCEED AND TURN LEFT INTO VALBANK ROAD, PROCEED AND TURN RIGHT INTO VALBANK MAIN TAXI RANK. OFFLOAD AND LOAD.

RETURN BACK USING SAME ROUTE

7.1.1.1 DENNEBOOM STATION MAIN TAXI RANK (Origin), BRONKHORSPRUIT MAIN TAXI RANK (Destination) -GPTSH(MALLDTA)2010.INP(1001MY10020800056761)FROM DENNEBOOM STATION MAIN TAXI RANK, LOAD, TURN LEFT INTO MASAKHANE ROAD, PROCEED STRAIGHT INTO WATLOO ROAD, TURN LEFT INTO CHURCH STREET, PROCEED SILVERTON, PROCEED INTO PRETORIA STREET, LOAD, PROCEED AND TURN LEFT INTO KRUGER STREET, PROCEED AND TURN RIGHT INTO BRONKHOSPRUIT MAIN TAXI RANK, OFFLAOD AND LOAD,

RETURN USING THE SAME ROUTE.

7.1.1.1 DENNEBOOM STATION MAIN TAXI RANK (Origin), Monsterloos (Greater Groblersdal Rural) (Destination) -GPTSH(MALLDTA)2011(1001MY520B5S10170127)FROM DENNEBOOM TAXI RANK VIA TSAMAYA ROAD, TURN LEFT AT HANS STRYDJOM ROAD, PROCEED AND JOIN R573 ROAD, TURN RIGHT AT MOLOTO ROAD, PROCEED STRAIGHT PAST KWAMHLANGA, TURN RIGHT AT MOTETI ROAD PAST PHILADELPHIA HOSPITAL. TURN LEFT AT R25 ROAD, PROCEED RIGHT AT R33 ROAD AND PROCEED PAST GROBLERSOAL THROUGH JAN VAN RIEBECK STREET, TURN LEFT AT MOTETEMA ROAD, PROCEED PAST MOTETEMA, PROCEED PAST TAFELKOP, TURN RIGHT AT R759 ROAD PROCEED AND GET INTO MONSERLUS TAXI RANK, OFFLOAD AND LOAD RETURN BACK TO DENNEBOOM TAXI RANK USING THE SAME ROUTE.

- 7.1.1.1 MAMELODI DENNEBOOM TAXI RANK (Origin), Akasia (Northern Pretoria) (Destination) -GPTSH(MALLDTA)2012(1001KB1201GG00170129)MAMELODI TO WONDERPARK FROM MAMELODI EAST TAXI RANK(MAHUBE) TURN RIGHT INTO HANS STRYDJOM, TURN LEFT INTO BAVIAANSPOORT WEG, PROCEED INTO ZAMBESI DRIVE, PROCEED PASS KOLONADE SHOPPING COMPLEX OFFLOADING, PROCEED PASS SINOVILLE. OFFLOAD AND PROCEED PASS WONDERBOOM STATION, OFFLOAD AND TURN LEFT INTO GERITZ MARITZ STREET, PROCEED AND TURN LEFT INTO BRITS ROAD, PROCEED AND TURN RIGHT INTO WONDERPARK SHOPPING CENTRE. OFFLOAD AND LOAD, RETURN BACK TO MAMELODI EAST (MAHUBE) TAXI RANK USING THE SAME ROUTE.
- 7.1.1.1 MAHUBE VALLEY (MAMELODI EAST) (Origin), CENTURION CBD MAIN TAXI RANK (Destination) -GPTSH(MALLDTA)2114(1000PR1001U900195631)From Mahube Maxcity Taxi Rank turn left to Hans Strydjom Road

proceed turn left into Hector Peterson Avenue proceed to Lusaka at Trafic Circle on Konvane Street offload and load and get back to Hector Peterson Road proceed into Hector Peterson Avenue proceed past Kgarara Avenue on the left proceed past Tepanyeko Avenue on the right proceed pick - up at corner at Tshukudu street next to Victory General Dealer proceed past Meetsee – A – Bophelo Primary School on the right proceed past Benjamin Seema street proceed past Maswanganye street proceed past Benjamin Seema street on the right proceed Shubane Street on the left past Napasadi Street on the right proceed past the clinic on the left past Ndwandwa Street on the right past Rev. Smith Street on the right turn left into Hans Strydjom proceed past Shilovane Street proceed past Mohwelere street / Hintercand Avenue and Vista University Campus on the right proceed past Hartherland Landfill Road on the left proceed past Nellmapuis on the right proceed past Alwyn street on the right proceed past Pretoria road (104) proceed and turn right into the N4 Pretoria highway past Gateway industrial park on the right proceed to Simon Vermooten drive off- ramp on the left past Rousseau road off - ramp on the left past Watermeyer street off -ramp on the left proceed past CSIR on the left and turn left into the (N1) Johannesburg proceed past the King highway bridge proceed past Meiring Nause (M6) off - ramp on the laft proceed past Lynnwood road off- ramp on the left past Garsfontein road bridge (M10) proceed past Rigel Avenue off-ramp on the left proceed past OR Tambo International Airport (21) proceed at (M18) Botha Avenue. From (N1) Johannesburg South proceed on (M18) Botha Avenue and turn right into Alexandra roads proceed past Jean Avenue proceed past Agri company offices on the right offload and load proceed and turn left into john Vooster Drive (M17) proceed past the engine garage on the right proceed past the highveld Spar shopping centre on the right offload and load proceed past Golf Estate on the left offload and load proceed past Golf Estate on the left offload and load past Damelin College on the right on the right and proceed past Nellmapius Raod and turn right into South downs Mall drop off and load proceed and back with John Vooster Drive (M17) to the CBD Taxi Rank, Centurion Drop Off. **RETURN JOURNEY**

Pick- up from the CBD Taxi Rank in Centurion turn right into Lechen Avenue and turn right into South Street past Continental Tyres and Tiger Wheel and tyre and turn right into Heuwel Street proceed and turn left into John Vooster Drive 0(M17) proceed past the Centurion gate Mall and turn left into (N1) Polokwane Highway and proceed in the same route in reverse and drop – off Lusaka at the Traffic Circle on Kenyana street.

7.1.1.1 MAHUBE VALLEY (MAMELODI EAST) (Origin), Akasia (Northern Pretoria) (Destination) -

GPTSH(MALLDTA)2012A1(1000PR1201GG00195633)From Mamelodi East Taxi Rank (Mahube) turn left into Tsamaya Drive proceed at Balebogeng turn right into Cross Street proceed turn left into Ledwaba street proceed turn left into Sibande street proceed turn left into Tsomo Street proceed at the Traffic Circle turn left into Shabangu Street proceed at Maseko temporary allocated Taxi Rank load and turn right into Pitje Street proceed at Traffic Circle turn left into Sekhukhune Street proceed at Traffic Circle turn right into Kubone Street proceed at Traffic Circle turn left into Maphalla Street proceed at Traffic Circle load and turn left into Denneboom Drive proceed turn right at Stormvoel Road proceed turn right Jan Cotzee Street proceed at Spar Shopping Centre offload proceed at Baviaan Road turn right proceed turn left into Zambezi Drive using our original Road to Akasia and back.

7.1.1.1 MAMELODI DENNEBOOM TAXI RANK (Origin), Daveyton Square (Daveyton Square) (Destination) -GPTSH(MALLDTA) 2113(1001KB1000P610195630)From Mahube Maxcity Taxi Rank turn left into M8 proceed to Hans Strydom (Solomon Mahlangu) M10 road load and offload, pass Vista University load and offload proceed to Nellmaphius load and offload proceed to Trade Centre Six Fountains load and offload , proceed turn left into Graham road M6 (Onbekend), proceed pass Silverlakes offload and turn into R25 load and offload , proceed pass Wellbekend Police Station load and offload, turn left into R50 Delmas road proceed and turn right into Hollfontein road proceed into Ethwathwa proceed into Esselen street load and offload, proceed into the Circle turn left and proceed into SquareTaxi Rank load and offload using the same route back to Mamelodi Maxcity Taxi Rank.

On return:From Square Mall Taxi Rank turn right into Esselen street straight to the Circle Jan Heald street proceed straight to Kingsway road and turn right into Pretoria R51, proceed straight into M44 Bronkhorspruit road and turn left into Pamona M32, proceed straight into R24 and turn right, proceed into R21 to N1 North, proceed into N4 East ramp, proceed into Watermeyer off ramp North, proceed straight into Watloo road over Masakhane Bridge into Tsamaya turn right into Denneboom Taxi Rank load and offload, proceed into Tsamaya turn right and proceed to Mahube Maxcity Taxi Rank, turn back using the same route to Daveyton Square Taxi Rank.

From Square Mall Taxi Rank turn right into Esselen street straight to the Circle Jan Heald street proceed straight to Kingsway road and turn right straight to Springs road R51 turn right into M44 Bronkhorspruit road, turn left into M32 Pamona road, proceed into R23 and proceed into R21 to N1 North, proceed into Stormvoel offramp, proceed and turn right into Stormvoel road, proceed into baviaanspoort and turn left and proceed turn right into Eastlynn Satelite Taxi rank load and offload, proceed into Stormvoel road proceed into Tsamaya road turn right into Denneboom Taxi Rank load and offload, proceed to Mahube Maxcity Taxi Rank.

7.1.1.1 DENNEBOOM STATION MAIN TAXI RANK (Origin), CENTURION CBD MAIN TAXI RANK (Destination) -

GPTSH(MALLDTA)2117(1001MY1001U900195637) From DenneboomTaxi rank turn left into Tsamaya Road proceed at Masakhane Bridge ¡V turn left into Watloo road proceed and join Watermeyer road, turn right into N4 highway proceed and turn left into N1 Johannesburg highway ¡V proceed until John Vorster Drive offramp ¡V proceed until Lenchen Avenue North ¡V turn right and turn left into Centurion Taxi Rank and return (Back to Denneboom) turn into South street and turn left into Hendrick Verwoed (R25)street change into John Vorster drive Witbank and proceed / turn left into Watermeyer road ¡V change into Watloo road and turn left into Zasm road into Denneboom Taxi Rank. *fæ* ALTENATIVE ROAD FROM DENNEBOOM TO CENTURION TAXI RANK

From Denneboom Taxi rank turn left to Tsamaya road, proceed straight to Sternvoort Road ¡V turn left into Petrolium road, proceed, turn right to Watloo Road, turn left into Pretoria Road proceed and turn right into Hans Strydjom road ¡V proceed straight and join Delmas road join Littleton road ¡V turn right into Centurion Taxi rank ¡V offload and load turn

right into Botha street, again go back to Denneboom Taxi Rank in Mamelodi using the same route.

fæ ALTENATIVE ROAD FROM CENTURION TO DENNEBOOM TAXI RANK

Turn left into Botha Ave, proceed turn right into M10, left into Sunderland Ridge, proceed to M10 Garsfontein, proceed pass R21, proceed pass M29 proceed pass M57, proceed pass M50 Delmas Road, proceed pass M33 into Lynwood Ridge, proceed pass M30 into Menlyn proceed pass Gildah Street proceed pass S. T. Barnard Road proceed pass M11 Atterbury Road proceed pass M6 Onbekend Road, proceed pass Silverlake, proceed to Circle pass over N4 Witbank Highway turn into Pretoria Road, proceed turn left into Simon Vermoeten Road ¡V proceed into Watlooo Road and turn into right into Tsamaya Road into Denneboom Taxi Rank.

- 7.1.1.1 DENNEBOOM/MAMELODI EAST TAXI RANK (Origin), DENNEBOOM\MAMELODI MAIN TAXI RANK (Destination) -GPTSH(MALLDTA)2115(1001QA1001P900195634)Dennboom into Tsamaya road and turn left and proceed into Stormvoel road proceed and pass Eersterus load and offload and proceed straight to East Lynn load and offload and proceed into Traffic Circle turn right into Fry Street proceed and turn left into Benswart Street proceed into Cordonia street offload and load proceed into Waverley Mall load and offload turn left into Heritzog proceed into Frates road and turn left load and offload proceed into Benswart Street turn right load and offload proceed into Voortrekker road load and offload proceed into Lavender road pass Wonderboom Junction load and offload proceed into Fred Nicholson Street load and offload proceed pass Eugen Marais Hospital load and offload proceed cross Voortrekker road load and offload turn right into Hendrick Verwoed Drive proceed and turn left into Benswart road load and offload proceed and turn left into Stormvoel road load and offload proceed pass EastLynn load and offload pass Eersterus load and offload proceed into Treed load and offload turn right into Hendrick Verwoed Drive proceed pass EastLynn load and offload pass Eersterus load and offload proceed into Denneboom.
- 7.1.1.1 Eerste Fabrieke (Eerste Fabrieke Station) (Origin), NELLMAPIUS MAIN TAXI RANK (Destination) -GPTSH(MALLDTA)2116(1000PP1001Q900195635)EERSTE FABRIEKE TAXI RANK TO LUSAKA VIA NELLMAPUIS From Eerste Fabrieke Taxi rank proceed turn left into Alwyn Street load and offload proceed into Traffic circle load and offload turn left into Hanstrydom road load and offload proceed turn right into Hatherley road load and offload proceed into Hatherley Cemetry and surrounding sections (Areas) load and offload turn and return back to Hanstrydom turn right proceed load and offload proceed turn right into Mohwelere Street load and offload proceed turn right to Hanstrydom proceed load and offload into Mahube Valley Maxcity proceed to StoffelPark load and offload return using the same route to Eerste Fabrieke Station.

1) AOGPGP0127298 2) AE MAIMELA 7506055989080 5	 PO BOX 145, MAJANENG, PRETORIA, 0402 GAMOKONE STINKWATER HAMMANSKRAAL TAXI ASSOCIATION.
4) not available New OL6)	5) 1 x 15 (Seating) Gazette Number: GPGTSHW913 (16 Jul 2019)

- 7.1.) Proposed List of Routes
- 7.1.1.) Minibus taxi-type service
- 7.1.1.1. MARABASTAD MAIN TAXI RANK (Origin), Newcastle Taxi Rank (Destination) -

GPTSH(GSHTA)1206-INP(1001IF20018Z10175862)FROM MARABASTAD BAZAAR TAXI RANK LOAD, TURN LEFT TO SEVENTH STREET, TURN LEFT INTO BOOM STREET, TURN RIGHT TO SCHUBART STREET, TURN LEFT TO SKINNER STREET, TURN RIGHT TO PAUL KRUGER STREET, TURN RIGHT TO SCHUBART STREET, PROCEED TO BOSMAN STREET, TURN LEFT TO JACOB MARIE LOAD AT BOSMAN STATION TAXI RANK, PROCEED ON JACOB MARIE AND TURN LEFT TO N1, PROCEED TO M1 SOUTH AND PROCEED TO N1, ,TURN LEFT INTO M2 EAST,TURN LEFT INTO N3, PROCEED AND TURN LEFT INTO R26 IN VILLIERS,TURN RIGHT INTO R103,PROCEED AND TURN LEFT INTO R543,TURN RIGHT INTO NEWCASTLE ROAD,PROCEED AND TURN RIGHT INTO VOLKRUST ROAD,TURN RIGHT INTO MURCHISON STREET,TURN RIGHT INTO VOORTREKKER ROAD, PROCEED AND ENTER NEWCASTLE MAIN TAXI RANK,DROP OFF AND LOAD, RETURN BACK USING THE SAME ROUTE

- 7.1.1.2. MARABASTAD MAIN TAXI RANK (Origin), Umtata Main Rank (Destination) -
 - GPTSH(GSHTA)1207-INP(1001IF30014B10175863)FROM MARABASTAD BAZAAR TAXI RANK LOAD, TURN LEFT TO SEVENTH STREET, TURN LEFT INTO BOOM STREET, TURN RIGHT TO SCHUBART STREET, TURN LEFT TO SKINNER STREET, TURN RIGHT TO PAUL KRUGER STREET, TURN RIGHT TO SCHUBART STREET, PROCEED TO BOSMAN STREET, TURN LEFT TO JACOB MARIE LOAD AT BOSMAN STATION TAXI RANK, PROCEED ON JACOB MARIE AND TURN LEFT TO N1, PROCEED TO M1 SOUTH AND PROCEED TO JOIN N1. TOWARDS JOHANNESBURG, TAKE THE EXIT TOWARDS EASTERN BYPASS/N3, KEEP LEFT TOWARDS N3 EAST AND JOIN N3 EAST TOWARDS HEIDELBURG/DURBAN/ N17 SPRINGS, PROCEED STRAIGHT AND PASS HEIDELBERG, VILLIERS, WARDEN, HARRISMITH, ESCOURT, MOOI RIVER, HOWICK, PROCEED STRAIGHT AND TURN RIGHT INTO CITY STREET AT PETERMARITZBURG, PROCEED AND TURN LEFT INTO CHURCH STREET, PROCEED AND TURN RIGHT INTO R56, PROCEED STRAIGHT PASS RICHMOND, IXOPO,UMZIMKHULU DROP OFF AND PROCEED STRAIGHT TO KOKSATAD DROP OFF, PROCEED TO MATATIELE DROP OFF AND RETURN TO KOKSTAD PROCEED AND JOIN N2 TOWARDS MT AYLIFF DROP OFF, MT FRERE DROP OFF, QUMBU DROP OFF, TSOLO DROP OFF PROCEED STRAIGHT INTO MADEIRA STREET, TURN LEFT INTO EAGLE STREET TEMPORALY ALLOCATED TAXI RANK, LOAD AND RETURN THE SAME ROUTE.

- 7.1.1.3. HAMMANSKRAAL MAIN TAXI RANK (Origin), Thabazimbi (Thabazimbi) (Destination) -GPTSH(GSHTA)1208-INP(1001N15201JO10175864)FROM HAMMANSKRAAL TAXI RANK TO R101, PROCEED TURN LEFT AT BONACORD, PROCEED TURN RIGHT TO N4 ROAD PROCEED, TURN LEFT TO ROSLYN R566, TURN LEFT AGAIN, PROCEED ROSLYN, PROCEED STRAIGHT TO DE WILDT SETTLEMENT LOAD AND OFF LOAD, PROCEED TO BRITS AND TURN RIGHT AT R512, HENDRICVERVOED AVENUE, TURN RIGHT AT CROCODILE STREET TO BRITS TAXI RANK, LOAD AND OFF LOAD, RETURN SAME ROAD TO R566 PROCEED, TURN LEFT TO N4 ROAD PROCEED ,OFF RAMP AT SUN CITY ROAD, PROCEED, TURN RIGHT TO MAJAKANENG ROAD, PROCEED AND TURN RIGHT AT FOUR WAY STOP, JOIN NORTHEM ROAD, PROCEED TILL NORTHEM TAXI RANK, LOAD AND OFF LOAD, PROCEED TO THOMELA TAXI RANK, LOAD AND OFF LOAD, PROCEED TO THABAZIMBI TAXI RANK, LOAD AND OFF LOAD. RETURN SAME ROADS LOAD AND OFF LOAD.
- 7.1.1.4. MARABASTAD MAIN TAXI RANK (Origin), Umtata Main Rank (Destination) -GPTSH(GSHTA)1207A(1001IF30014B10178613)FROM MARABASTAD BAZAAR TAXI RANK LOAD, TURN LEFT TO SEVENTH STREET, TURN LEFT INTO BOOM STREET, TURN RIGHT TO SCHUBART STREET, TURN LEFT TO SKINNER STREET, TURN RIGHT TO PAUL KRUGER STREET, TURN RIGHT TO SCHEIDING STREET, PROCEED TO BOSMAN STREET, TURN LEFT TO JACOB MARIE LOAD AT BOSMAN STATION TAXI RANK, PROCEED ON JACOB MARIE AND TURN LEFT TO N1, PROCEED TO M1 SOUTH AND PROCEED TO JOIN N1. PROCEED AND PASS KROONSTAD, VENTERSBURG, WELKOM, PROCCED TO WYNBURG, PROCEED TO BLOEMFONTEIN, OFFRAMP AND JOIN N6, PROCEED TO RIEDERSBURG DROP OFF, PROCEED AND PASS SMITHFIELD, ROUXVILLE, ALIWAL NORTH DROP OFF ALL THE WAY, PROCEED AND TURN LEFT INTO R56, PROCEED TO LADYGREY, BARKLEY EAST PROCEED TO ELLIOT OFF RAMP ALL THE WAY, PROCEED TO ENGCOBO, TURN LEFT INTO R61, TURN RIGHT INTO MADEIRA STREET, TURN LEFT INTO EAGLE STREET TEMPORARY ALLOCATED TAXI RANK, OFFLOAD AND LOAD. RETURN BACK THE SAME ROUTE.
- 7.1.1.5. MARABASTAD MAIN TAXI RANK (Origin), Moria City (Polokwane Rural) (Destination) -GPTSH(GSHTA)1208A(1001IF520Al810178617)FROM MARABASTAD TAXI RANK LOAD, PROCEED AND TURN LEFT INTO SENTH STREET, TURN LEFT TO BOOM STREET, PROCEED AND TURN LEFT INTO PAUL KRUGER STREET, TURN RIGHT INTO ROSSLYN ROAD, TURN LEFT INTO R101, PROCEED AND TURN LEFT INTO HAMMANSKRAAL TAXI RANK, LOAD AND OFFLOAD, PROCEED TO JOIN N1 NORTH, PROCEED TO MOKOPANE TAXI RANK OFFLOAD, PROCEED AND JOIN N1 AGAIN TO POLOKWANE, OFFRAMP INTO GROBLER STREET, PROCEED STRAIGHT TO MORIA CITY AND RETURN BACK THE SAME ROUTE
- 7.1.1.6. MARABASTAD MAIN TAXI RANK (Origin), Postmasburg Taxi Rank (Destination) -GPTSH(GSHTA)1289INP(1001IF9001DM10181013)FROM MARABASTAD TAXI RANK, LOAD, PROCEED TO SEVENTH STREET, TURN RIGHT INTO BLOED STREET, TURN RIGHTI INTO N1, TURN LEFT INTO N14 PROCEED STRAIGHT AND TURN RIGHT INTO KRUGERSDORP TO VENTERSDORP (N.WEST)PROCEED WITH N14 TO OLIFANTSHOEK, PROCEED STRAGHT TO POSTMASBURG TAXI RANK. ALTINATIVE ROUTE: FROM N1 TURN LEFT INTO N12, PROCEED AND OFFRAMP INTO R54, PROCEED TO BLOEMHOFF, PROCEED STRAIGHT TO WARRENTON, PROCEED AND TURN RIGHT INTO R374 TO BAKLY WEST, TURN RIGHT INTO R31 TO KURUMAN, PROCEED TO POSTMASBURG TAXI RANK OFF-LOAD AND LOAD, RETURN BACK THE SAME ROUTE. No. Route Description Route Name National Route Code Board Route Code Route Nodes Printed
- 7.1.1.7. MARABASTAD MAIN TAXI RANK (Origin), HAMMANSKRAAL/(TEMBA CITY) MAIN TAXI RANK (Destination) -GPTSHGSHTA1201(1001IF1001MW00052375)FROM MARABASTAD TAXI RANK, LOAD, PROCEED TO SEVENTH STREET, TURN RIGHT INTO BLOED STREET, TURN RIGHTI INTO D.F. MALAN STREET, PROCEED AND TURN LEFT INTO PAULKRUGER STREET TURN RIGHT INTO (ROSSLYN ROAD) R101, PROCEED AND TURN LEFT TO HAMMANSKRAAL ROAD, OFFLOAD, , , PROCEED AND TURN LEFT INTO KUDUBE ROAD, PROCEED AND TURN RIGHT INTO JUBILEE ROAD, OFFLOAD, PROCEED TO TEMBA CITY SHOPPING CENTRE TEMPORARY ALLOCATED RANK, OFFLOAD, RETURN BACK TO JUBILEE ROAD AND TURN LEFT INTO KUDUBE ROAD PROCEED AND TURN RIGHT INTO R101, PASS HAMMANSKRAAL TAXI RANK, PROCEED WITH R101 UNTIL ROSSLYN ROAD, OFFLOAD AND LOAD, PROCEED AND TURN LEFT INTO PAUL KRUGER STREET, OFFLOAD AND LOAD, PROCEED TO WONDERBOOM OFFLOAD AND LOAD, PROCEED AND TURN RIGHT INTO D.F MALAN STREET, OFFLOAD AND LAOD, TURN LEFT INTO BOOM STREET, OFFLOAD, PROCEED AND TURN RIGHT INTO SCHURBART STREET, OFFLAOD, PROCEED AND TURN LEFT INTO VERMULEN STREET, OFFLOAD, PROCEED AND TURN LEFT INTO BEATRIX STREET, OFFLOAD, TURN LEFT INTO PROES STREET, PROCEED AND TURN RIGHT INTO DU TOIT STREET, PROCEED AND TURN LEFT INTO BLOED STREET, PROCEED AND TURN RIGHT INTO VADERWALDT STREET, PROCEED AND ENTER BLOED STREET TAXI RANK, OFFLOAD AND LOAD. NO LOADING OF PASSENGERS ON RETURN TRIP AT HAMMANSKRAAL TAXI RANK AND ON THE ROUTE IN HAMMANSKRAAL.
- 7.1.1.8. BAZAAR MAIN TAXI RANK (Origin), MAKAPANSTAD MAIN TAXI RANK (Destination) -GPTSH(GSHTA)1202(1001TA1001T400054323)FROM BAZAAR TAXI RANK,LOAD, PROCEED TO SEVENTH STREET,PROCEED AND TURN LEFT INTO BOOM STREET,PROCEED AND TURN LEFT INTO PAUL KRUGER STREET, PROCEED TO WONDERBOOM, OFFLOAD AND LOAD, PROCEED AND TURN LEFT INTO ROSSLYN ROAD, TURN RIGHT INTO SOUTPAN ROAD,OFFLOAD

AND LOAD, PROCEED TO BLOCK R, OFFLOAD AND LOAD, PROCEED TO BLOCK V, OFFLOAD AND LOAD, PROCEED TO MOTLE, OFFLOAD AND LOAD, PROCEED TO SWARTDAM, OFFLOAD AND LOAD, PROCEED TO MAKAPANSTAD TAXI RANK, OFFLOAD AND LOAD.

RETURN BACK THE SAME ROUTE TO BAZAAR.

- 7.1.1.9. KOPANONG TAXI RANK (Origin), MABOPANE STATION MAIN TAXI RANK (Destination) -GPTSH(GSHTA)1205(1001T81001T900054324)FROM KOPANONG TAXI RANK, LOAD, PROCEED AND TURN LEFT INTO R101, TURN LEFT INTO KUDUBE ROAD, PROCEED TO KANAKA, OFFLOAD AND LOAD, PROCEED TO SEKAMPANENG, DROP OFF AND LOAD, PROCEED TO SUURMAN, DROP OFF AND LOAD, PROCEED TO DILOPYE DROP OFF AND LOAD, PROCEED TO STINKWATER ,DROP OFF AND LOAD, PROCEED TO EESTERUS DROP OFF AND LOAD, PROCEED TO F4 DROP OFF AND LOAD PROCEED TO MABOPANE TAXI RANK DROP OFF AND LOAD RETURN BACK THE SAME ROUTE
- 7.1.1.1 SOUTPAN MAIN TAXI RANK (Origin), TEMBA MAGISTRATE COURT TAXI RANK (Destination) -GPTSH(GSHTA)1204(1001T71001T600054325)FROM SOUTPAN TAXI RANK,LOAD, PROCEED TO SOUTPAN ROAD, PROCEED STRAIGHT TO MOTLE,OFFLOAD AND LOAD, PROCEED TO MOGOGELE,OFFLOAD AND LOAD, PROCEEDAND TURN LEFT INTO STINKWATER,OFFLOAD AND LAOD, PROCEED TO DILOPYE,OFFLOAD AND LAOD, PROCEED TO SUURMAN,OFFLOAD AND LOAD, PROCEED TO SEKAMPANENG,OFFLOAD AND LOAD, PROCEED TO TEMBA MAGISTRATE COURT, OFFLOAD AND LOAD.

RETURN THE SAME ROUTE.

7.1.1.1 BLOED STREET TAXI RANK (Origin), STINKWATER (Destination) -

GPTSHGSHTA1203(1001051001T500054683)FROM BLOED STREET MAIN TAXI RANK,LOAD, PROCEED AND TURN RIGHT INTO PAUL KRUGER STREET, OFFLOAD AND LOAD, PROCEED TO WONDERBOOM, OFFLOAD AND LOAD, PROCEED INTO ONDERSTEPOORT, INTO LEFT INTO ROSSLYN ROAD, TURN RIGHT INTO ROSSLYN ROAD ,OFFLOAD AND LOAD, TURN RIGHT INTO SOUTPAN ROAD,PROCEED TO BLOCK R, OFFLOAD AND LOAD, TURN RIGHT INTO KUDUBE ROAD, OFFLOAD AND LOAD, PROCEED TO BLOCK T, OFFLOAD AND LOAD, PROCEED TO F4, PROCEED TO EERSTERUS, OFFLOAD AND LOAD, PROCEED TO MOGOGELO, OFFLOAD AND LOAD, PROCEED TO STINKWATER, OFFLOAD AND LOAD, PROCEED TO REFENTSE RDP SETLEMENT, OFFLOAD AND LOAD, PROCEED TO DILOPYE SUURMAN SKAMPANENG, OFF LOAD AND LOAD, PROCEED TO KANANA OFFLAOD AND LAOD.

RETURN BACK THE SAME WAY TO BLOED STREET MAIN TAXI I RANK.

1) AOGPGP01273	304 2) John Ramaphanla Sebotsane	 1545 Zone 7, Garankuwa, GARANKUWA, 0208
2	4207145579089	Ga-Rankuwa United Taxi Association
 4) not available 6) 	New OL	5) 1 x 15 (Seating) Gazette Number: GPGTSHW913 (16 Jul 2019)

7.1.) Proposed List of Routes

7.1.1.) Minibus taxi-type service

- 7.1.1.1. GA-RANKUWA MAIN TAXI RANK (Origin), Bloed Street Taxi Rank(Pretoria) (Destination) -GPTSH(GUTA)4013(10021A10010O00202146)From Ga-rankuwa taxi rank to Pretoria Bloed Street Taxi rank via Rosslyn, Orchards, Chantelle, WonderPark, Tereza Park, PTA North, Wonderboom, Park town, DF Malan, Capital Park, Paul Kruger St, Andries St, Vermeulen St, Du Toit St, Bloed Street Taxi Rank and Back.
- 7.1.1.2. Ga-Rankuwa Taxi Rank(Ga-Rankuwa) (Origin), Van Der Waldt & Bloed (Van Der Waldt & Bloed) (Destination) -GPTSH(GUTA)4014(1000ZJ1000LF00202147)From Ga-Rankuwa taxi Rank to Pretoria Taxi Rank (Van der Walt Street) via Rosslyn, Orchards, WonderPark via R80, VanderHoff St, Marabastad to Pretoria Taxi Rank-Van Der Walt Street and return.ALTERNATIVE 1. From Ga-Rankuwa taxi Rank through Klersroord, Wonderboom, D.F. Malan drive, Boom Street, Schubart street, Paul Kruger, Andries street, into Vermeulen Street, Beatrix Street, Du Toit street into Bloed Street to Bloede Street Taxi Rank and Back.
- 7.1.1.3. Ga-Rankuwa Zone1 (Ga Rankuwa) (Origin), Soshanguve (Northern Pretoria) (Destination) -GPTSH(GUTA)4006(12062012055T00202094)GARANKUWA TAXI RANK TO SOSHANGUVE:FROM GARANKUWA TAXI RANK AND GEORGE MUKHARI HOSPITAL LOAD AND TURN LEFT PASS MEDUNSA AND MEDUNSA STATION.PROCEED AND TURN LEFT INTO (M17) DROP OFF/LOAD.PROCEED INTO EXTENSION 10 AND 11 DROP OFF/LOAD. PROCEED INTO T.T EXTENSION DROP OFF/LOAD. PROCEED INTO SOSHANGUVE EXT UU AND WW DROP OFF/LOAD. PROCEED TURN LEFT INTO BUITEKANT ROAD (LEBALENG) DROP OFF/LOAD PROCEED, TURN LEFT INTO SOSHANGUVE BLUE MAIN TAXI RANK DROP OFF/LOAD TURN BACK SAME ROUTE TO GARANKUWA TAXI RANK AND GEORGE MUKHARI HOSPITAL.

7.1.1.4. Ga-Rankuwa NU (Brits Rural) (Origin), Mahikeng Taxi Rank (Destination) -GPTSH(GUTA)4001(1201FP6000YX10152885)FROM GA-RANKUWA TAXI RANK TURN LEFT INTO PILANE STREET. PROCEED STRAIHGT AND TURN LEFT INTO KGWARE ROAD (M21), TURN RIGHT INTO (OLD N4) ROAD, PROCEED TO SPOORWEG R566,TURN RIGHT HERWOED(R511),TURN LEFT PIENAAR STREET,TURN LEFT DEWITS STREET INTO BRITS TAXI RANK OFFLOAD/LOAD BACK INTO RUGTER STREET, TURN RIGHT INTO(N4) PROCEEDTHROUGH SHELL ULTRA CITY MARIKANA TOLL PLAZA OFF RAMP(R30), NELSON MANDELA DRIVE,TURN RIGHT BOSCH STREET,PROCEED TURN LEFT.PRESS MBEKI STREET STRAIGHT INTO RUSTERNBURG TAXI RANK OFFLOAD /LOAD AND BACK INTO WATSONIA STREET, BACK INTO RUSTERNBURG KLOOF(N4), PROCEED STRAIGHT MOGWASE (R566)HIGHWAY LOST CITY (R566) PROCEED STRAIGHT INTO SWARTRUGENS (N4), TURN INTO (R509) PROCEED STRAIGHT TO TAXI RANK OFFLOAD, PROCEED STRAIGHT INTO (N4) HIGHWAY MAIN STREET TO MAFIKENG TURN LEFT GERRIT MARITS , TURN LEFT TO SHIPPART STREET (R49) TURN RIGHT INTO RISSIK STREET INTO MAFIKENG TAXI RANK AND RETURN THE SAME THE

SAME ROUTE.

- 7.1.1.5. Ga-Rankuwa NU (Brits Rural) (Origin), Mahikeng Taxi Rank (Destination) -GPTSH(GUTA)4001A1(1201FP6000YX10152886)FROM GARANKUWA TAXI RANK THROUGH PILANE STREET TURN LEFT KGWARE ROAD ,JUMP OLD (N4) HIGHWAY ,DE WILD (R566) ROAD PROCEED STRAIGHT BRITS (R512) ROAD PROCEED STRAIGHT MARIKANA TOLL PLAZA ,PROCEED STRAIGHT RUSTERNBURG (R513) TURN LEFT KOSTER ROAD (R52) PROCEED STRAIGHT LICHTENBURG(R503) TURN RIGHT RISSIK STREET TURN RIGHT GERRIT MARITS(R18) DRIVE PROCEED STRAIGHT TURN LEFT ROOIGROUND (ITSOSENG)DRIVE TURN RIGHT BAKERVILLE (505) ROAD TURN RIGHT INTO SHIPPORT (R49) TURN LEFT INTO SLURRY ROAD INTO MAFIKENG TAXI RANK OFFLOAD/LOAD BACK INTO MOFOLO STREET LEFT INTO VALLEY STRAIGHT PROCEED TO MMABATHO TAXI RANK OFFLOAD/LOAD RETURN THE SAME ROUTE.
- 7.1.1.6. Ga-Rankuwa NU (Brits Rural) (Origin), Rustenburg Taxi Rank(Rustenburg) (Destination) -GPTSH(GUTA)4002(1201FP6000YJ10152887)FROM GARANKUWA TAXI RANK TURN LEFT INTO PILANE STREET TURN LEFT INTO KGWARI ROAD (M21),TURN RIGHT INTO DE WILD (R566) ROAD PROCEED STRAIGHT BOKFONTEIN STREET TURN LEFT(R30) ROAD TURN RIGHT INTO (N4) FREEWAY NEXT TO SHELL GARAGE POROCEED STRAIGHT MOOI NOOI TOLL PLAZA,PROCEED INTO (N4) HIGHWAY INTO (R30) ROAD TURN LEFT ENGINE GARAGE ,LEFT INTO NELSON MANDELA DRIVE, STRAIGHT BETWEEN TWO BP GARAGE TURN LEFT,INTO MALAN STREET LEFT INTO RUSTERNBURG TAXI RANK OFFLOAD/LOAD AND RETURN THE SAME ROUTE.
- 7.1.1.7. Ga-Rankuwa NU (Brits Rural) (Origin), Rustenburg Taxi Rank(Rustenburg) (Destination) -GPTSH(GUTA)4002A1(1201FP6000YJ10152888)FROM GARANKUWA TAXI RANK MOLOTLE STREET TURN LEFT PILANE STREET, TURN LEFT INTO KWARI ROAD(M21) PROCEED UP TO SKIETFONTEIN BUTCHERY TURN RIGHT INTO SILKAATSNEK STREET TURN LEFT XANADU ROAD(R512) PELINDABA TOLL PLAZA BROEDESTROOM ROAD(R512) TURN LEFT INTO (R512) TUNNEL PROCEED STRAIGHT NEXT TO IFAFA MALL TURN LEFT ECO-PARK STREET TURN RIGHT WESTLAKE STREET PROCEED STRAIGHT INTO RIETFONTEIN(CHARLES STREET) TURN RIGHT INTO BYEKOS STREET (R514) BEETHOVEN STREET (R511) TURN LEFT RUSTERNBURG ROAD THEN INTO SCOTT STREET HAKUNA MATATA TUNNEL NEXT TO ENGINE GARAGE PROCEED STRAIGHT(R512) ROAD TYHEN INTO MOOI NOOI ROAD(R104),BUFFELSFONTEIN STREET INTO MAJAKANENI STREET STRAIGHT INTO ELANDSDRIF ROAD (R104) AND PROCEED ALONG (R104) INTO (N4) FREEWAY OFFRAMP.TURN INTO VALENCIA STREET(R24) TURN RIGHT WATERVAL ROAD (R30) TURN LEFT MOLEM STREET INTO NELSON MANDELA DRIVE TURN RIGHT MALAN STREET LEFT INTO RUSTERNBURG TAXI RANK OFFLOAD/LOAD RETURN THE SAME ROUTE.
- 7.1.1.8. Ga-Rankuwa NU (Brits Rural) (Origin), Brits Taxi Rank (Destination) -GPTSH(GUTA)4004(1201FP1000Z800152889)FROM GOERGE MUKHARI HOSPITAL TAXI RANK LOAD,TURN RIGHT INTO PILANE STREET AND LEFT PROCEED STRAIGHT AND TURN LEFT INTO KGWARE ROAD PROCEED AND TURN RIGHT INTO (R566) PROCEED STRAIGHT INTO INDUSTRIAL SITE TURN RIGHT INTO KROKODIL DRIFT AVENUE PROCEED AND TURN RIGHT INTO PIET-PRETORIUS STREET PROCEED AND TURN LEFT INTO TARF STREET PROCEED AND TURN LEFT INTO MARTHINUS RUS STREET DROP OFF PROCEED TURN RIGHT INTO BRITS HENDRICK VERWOED AVENUE PROCEED STRAIGHT AND TURN RIGHT INTO BRITS MAIN TAXI RANK DROP OFF GO BACK AND JOIN CROCODILE,TURN RIGHT PROCEED,TURN LEFT INTO PIENAAR STREET BRITS C.B.D DROP OFF PROCEED AND TURN LEFT INTO BEHRENSSTREET PROCEED TURN RRIGHT INTO BEHRENS GARAGE ,TAXI RANK DROP OFF/LOAD TURN RIGHT INTO BEHRENS STREET TURN LEFT INTO RAILWAY STREET PROCEED AND TURN RIGHT INTO RAILWAY LINE,TURN LEFT INTO TOM STREET PROCEED,STOP SIGN TURN INTO CAREL STREET PROCEED AND TURN LEFT INTO CROCODILE STREET PROCEED,ROBOT TURN RIGHT INTO HENDRIK VERWOED AVENUE GO BACK TO GARANKUWA USING THE SAME ROUTE.
- 7.1.1.9. Ga-Rankuwa NU (Brits Rural) (Origin), Mabopane railway Station Taxi Rank(Brits) (Destination) -GPTSH(GUTA)4005(1201FP1000ZC00152890)FROM GARANKUWA TAXI RANK, LOAD, TURN LEFT INTO MOLOTLEGI STREET, TURN RIGHT INTO GARANKUWA SHOPPING COMPLEX. DROPOFF/LOAD, TURN INTO Various ZONES (1,2,3,4,5,6,7,8,15RDP,16 & 20) TURN BACK INTO MOLOTLEGI STREET PROCEED AND TURN RIGHT INTO LUCAS MANGOPE DRIVE (M21) DROP OFF/LOAD PROCEED THROUGH TSUNAMI VILLAGE.DROP OFF/LOAD PROCEED INTO UNIT 17 DROP OFF/LOAD PROCEED INTO GARANKUWA INDUSTRIAL SITE DOP

OFF/LOAD.PROCEED INTO HEBRON DROP OFF/LOAD PROCEED INTO ODI HOSPITAL DROP OFF/LOAD. PROCEED STRAIGHT WITH ODINBURG ROAD, PROCEED TO KLIPGAT TAXI RAK OFFLOAD, BACK TO ODINBURG ROAD TURN LEFT TO ODI PRESON STREET, TURN BACK INTO LUCAS MANGOPE DRIVE PROCEED INTO MORULA SUN DROP OFF/LOAD,PROCEED INTO MABOPANE TOWNSHIP DROP OFF/LOAD PROCEED TURN LEFT INTO LUCAS MANGOPE ROAD DROP OFF/LOAD PROCEED TO LEBANON STREET. TURN RIGHT INTO NGAKA MASEKO HIGH SCHOOL, DROP OFF/LOAD PROCEED TURN RIGHT MATHLENG STREET ,DROP OFF/LOAD PROCEED INTO SIAMISANG PRIMARY SCHOOL DROP OFF/LOAD. PROCEED AND TURN RIGHT AND LEFT DROP OFF/LOAD PROCEED INTO MABOPANE SHOPPING COMPLEX DROP OFF. PROCEED AND TURN RIGHT INTO MABOPANE STATION TAXI RANK.DROP OFF/LOAD TURN BACK THE SAME ROUTE TO GARANKUWA.

7.1.1.1 Ga-Rankuwa NU (Brits Rural) (Origin), BLOED STREET TAXI RANK (Destination) -GPTSH(GUTA)4007(1201FP1001O510152891)FROM GARANKUWA HOSPITAL TAXI RANK INTO PILANE PILANE STREET,TURN RIGHT INTO MOLOTLEGI,TURN RIGHT INTO(R566)ROSSLYN ROAD PROCEED STRAIGHT,TURN RIGHT INTO DOREEN ROAD(M20) SPAR COMPLEX.TURN LEFT TO DAAN DE WET NEL DRIVE INTO FIRST STREET TO PRETORIA NORTH INTO GERRIT MARITZ, TURN RIGHT KOOS DE LANEY DROP OFF/LOAD TURN LEFT PRESIDENT STEYN,TURN RIGHT TO RACHEL DE BEER STREET DROP OFF/LOAD,PAUL KRUGER TO WONDERBOOM DROP OFF/LOAD, DF MALAN(M1) DRIVE.TURN LEFT TO LAVENDER DRIVE,MAKRO TO LOUIS TRIECHARTT STREET, TO FRED NICHOLSON STREET, FRANCINAHSTREET, VOORTREKKER STREET, Y-JUNCTION,HF VERWOED STREET TO VOORTREKKER STREET(M5), DR SAVAGE STREET,SOUTPANSBERG STREET,BOOM STREET DROP OFF/LOAD AND TURN RIGHT INTO PRINSLOO STREET,TURN LEFT TO VAN DER WALDT STREET AND TO BLOED STREET TAXI RANK.

7.1.1.1 Ga-Rankuwa NU (Brits Rural) (Origin), Mothutlung Taxi Rank(Brits) (Destination) -GPTSH(GUTA)4003(1201FP10010C00152892)FROM GARANKUWA OK TAXI RANK,LOAD,TURN RIGHT AND LEFT INTO KGWARE ROAD PROCEED STRAIGHT INTO ZONE 16,JEALOUS DOWN TURN RIGHT PROCEED-STRAIGHT INTO MMAKAU DROP OFF AND LOAD,PROCEED STRAIGHT TO MOUMONG DROP OFF/LOAD TURN RIGHT INTO MOTHUTLUNG DROPOFF/LOAD,PROCEED TO ENGEN GARAGE TURN LEFT DROP OFF/LOAD. PROCEED STRAIGHT AND TURN RIGHT DROP OFF/ LOAD,PROCEED STRAIGHT TO STOP SIGN,TURN RIGHT DROP OFF/LOAD.PROCEED STRAIGHT BACK TO GARANKUWA SAME ROUTE.

1) AOGPGP0127306 2) ERIC LEHU APHANE 8010175795088	3) 627 EXT 1, SOSHANGUVE, TSHWANE, 0152
7	ERASMUS AKASIA TAXI ASSOCIATION
4) LGPGP01119551 Transfer of OL	5) 1 x 15 (Seating)
6)	Gazette Number: GPGTSHW913 (16 Jul 2019)

7.1.) Proposed List of Routes

- 7.1.1.) Minibus taxi-type service
- 7.1.1.1. ROSSLYN MAIN TAXI RANK (Origin), ERASMUS MAIN TAXI RANK (Destination) -GPTSHEATA1101(1001Q610011Q00052225)FROM ROSSLYN TAXI RANK, LOAD TURN LEFT INTO PIET PRETORIUS STREET, PROCEED AND TURN LEFT INTO M20, PROCEED AND CROSS M17, PROCEED AND TURN LEFT INTO ERUSMUS TAXI RANK. DROP OFF AND LOAD PICK UP AND DROP OFF ALONG THE ROUTE.

RETURN ROUTE:

FROM ERASMUS TAXI RANK, LOAD, TIRN RIGHT INTO M20, PROCEED AND CROSS M17, PROCEED AND TURN RIGHT INTO KITSHOF STREET, TURN LEFT INTO PIET RAUTEMBACH STREET, TURN LEFT INTO R566, TURN RIGHT INTO HAARDE MULLER STREET, TURN RIGHT INTO WILLIAM HOY STREET, TURN LEFT INTO HENDRIEK VAN DER BIJL STREET, TURN LEFT INTO HENDRIEK VAN ECK STREET, TURN RIGHT INTO HAARDE MULLER STREET, MAKE A U-TURN AT ROSSLYN STATION, BACK ONTO HAARDE MULLER STREET, TURN LEFT INTO HENDRIEK VAN ECK STREET, MAKE A U-TURN AT ROSSLYN STATION, BACK ONTO HAARDE MULLER STREET, TURN LEFT INTO HENDRIEK VAN ECK STREET, TURN EFT INTO HENDRIEK VAN ECK STREET, TURN RIGHT INTO HEARDE MULLER STREET, TURN STREET, PROCEED STRAIGHT AND TURN RIGHT INTO ERNEST OPPENHEIMER STREET, TURN RIGHT INTO R566, PROCEED AND TURN LEFT INTO M20, TURN RIGHT INTO FRED OTTO STREET, MAKE A U-TURN AT AKASIA STATION AND REJOIN FRED OTTO STREET, TURN LEFT INTO DEVAAL STREET, PROCEED UNTIL YOU ENTER ROSSLYN TAXI RANK. DROP OFF AND LOAD PICK UP AND DROP OFF ALONG THE ROUTE

7.1.1.2. ERASMUS MAIN TAXI RANK (Origin), ROSSLYN MAIN TAXI RANK (Destination) -

GPTSHEATA1103(10011Q1001Q600052226)FROM ERASMUS TAXI RANK, LOAD, TURN RIGHT INTO M20, PROCEED AND CROSS M17, PROCEED AND TURN RIGHT INTO KITSHOF STREET, TURN LEFT INTO PIET RAUTEMBACH STREET, TURN LEFT INTO R566, TURN RIGHT INTO HAARDE MULLER STREET, TURN RIGHT INTO WILLIAM HOY STREET, TURN LEFT INTO HENDRIEK VAN DER BIJL STREET, TURN LEFT INTO HENDRIEK VAN ECK STREET, TURN RIGHT INTO HAARDE MULLER STREET, MAKE A U-TURN AT ROSSLYN STATION, BACK ONTO HAARDE MULLER STREET, TURN LEFT INTO HENDRIEK VAN ECK STREET, PROCEED STRAIGHT AND TURN RIGHT INTO ERNEST OPPENHEIMER STREET, TURN RIGHT INTO R566, PROCEED AND TURN LEFT INTO M20, TURN RIGHT INTO FRED OTTO STREET, MAKE A U-TURN AT AKASIA STATION AND REJOIN FRED

OTTO STREET, TURN LEFT INTO DEVAAL STREET, PROCEED UNTIL YOU ENTER ROSSLYN TAXI RANK. DROP OFF AND LOAD PICK UP AND DROP OFF ALONG THE ROUTE

RETURN ROUTE: FROM ROSSLYN TAXI RANK, LOAD, TURN LEFT INTO PIET PRETORIUS STREET, PROCEED AND TURN LEFT INTO M20, PROCEED AND CROSS M17, PROCEED AND TURN LEFT INTO ERUSMUS MAIN TAXI RANK. PICK UP AND DROP OFF PICK UP AND DROP OFF ALONG THE ROUTE

7.1.1.3. ERASMUS MAIN TAXI RANK (Origin), PRETORIA MARABASTAD STATION MAIN TAXI RANK (Destination) -GPTSH(EATA)1102(1001QJ1001QC00168184)FROM ERASMUS MAIN TAXI RANK, LOAD, TURN RIGHT INTO M20, TURN LEFT INTO SEKOKO ROAD, PROCEED AND TURN LEFT INTO M17, TURN LEFT INTO BLOCK TT, PROCEED THROUGH EXTENTIONS 2,3 & 4, TURN LEFT INTO M20. PROCEED STRAIGHT AND CROSS R566 INTERSECTION, PROCEED AND INTO DOREEN AVENUE, TURN LEFT INTO DAN DE WET NEL ROAD, TURN LEFT INTO GERT MARITZ STREET, PROCEED AND TURN RIGHT KOOS DE LA REY STREET, TURN LEFT INTO RACHEL DE BEER STREET, TURN RIGHT INTO PAUL KRUGER STREET, PROCEED AND TURN RIGHT INTO DF MALAN ROAD, TURN LEFT INOT BOOM STREET, TURN LEFT INTO POTGITER STREET, PROCEED AND ENTER PRETORIA MARABASTAD MAIN TAXI RANK.DROP OFF AND LOAD. PASSENGERS TO BE LOADED AND OFFLOADED ALONG THE ROUTE.

RETURN ROUTE:

FROM PRETORIA MARABASTAD MAIN TAXI RANK, LOAD, TURN LEFT INTO BOOM STREET, TURN LEFT INTO PAUL KRUGER STREET, PROCEED AND TURN LEFT INTO RACHEL DE BEER STREET, TURN LEFT INTO BRITS ROAD, TURN RIGHT INTO DOREEN AVENUE, PROCEED STRAIGHT INTO M20, PROCEED AND CROSS M35, PROCEED INTO EXTENTIONS 2 AND 4, PROCEED INTO BLOCK TT, TURN LEFT INTO M17, TURN RIGHT INTO M20, PROCEED AND TURN LEFT INTO ERASMUS MAIN TAXI RANK. DROP OFF AND LOAD PASSENGERS WILL BE PICKED UP ALONG THE ROUTE:

ALTERNATIVE A1

FROM ERASMUS MAIN TAXI RANK, LOAD, TURN RIGHT INTO M20, PROCEED TO ROSSLYN, TURN LEFT INTO R566, TURN RIGHT INTO PAUL KRUGER STREET, TURN LEFT INTO VERMOELEN STREET, TURN LEFT INTO BETRIX STREET, TURN LEFT INTO SOUTPANSBERG STREET, TURN LEFT INTO DOCTOR SAVAGE STREET, TURN RIGHT INTO BLOED STREET, PROCEED AND TURN RIGHT INTO POTGITER, PROCEED AND ENTER INTO PRETORIA MARABASTAD MAIN TAXI RANK. DROP OFF AND LOAD PASSENGERS WILL BE PICKED UP AND DROPPED OFF ALONG THE ROUTE.

RETURN ROUTE:

7.1.1.4. ERASMUS MAIN TAXI RANK (Origin), PRETORIA BLOED STREET MAIN TAXI RANK (Destination) -GPTSH(EATA)1104(1001QJ1001OL00168185)

FROM ERASMUS MAIN TAXI RANK, LOAD, TURN RIGHT INTO M20, PROCEED AND CROSS M17 INTERSECTION, TURN RIGHT INTO AYANDA SCHOOL ROAD, PROCEED INTO EXTENTIONS 8, 9 AND 10, PROCEED AND TURN RIGHT INTO M20, TURN LEFT INTO R566, TURN LEFT INTO R80, PROCEED AND TURN LEFT INTO R55, TURN LEFT INTO WILLEM STREET, TURN LEFT INTO CLEREMONT STREET, TURN LEFT INTO MOOT STREET, TURN RIGHT INTO DF MALAN ROAD, TURN LEFT INTO BOOM STREET, TURN RIGHT INTO SCHUBBAT STREET TURN LEFT INTO VERMOELEN STREET, TURN LEFT INTO DU TOIT STREET, TURN LEFT INTO BLOED STREET, PROCEED AND TURN RIGHT INTO PRETORIA BLOED STREET MAIN TAXI RANK. DROP OFF AND LOAD

PASSENGERS WILL BE PICKED UP AND DROPPED OFF ALONG THIS ROUTE EXCEPT ON R80 AND R55 ROADS.

RETURN ROUTE:

FROM PRETORIA BLOED STREET MAIN TAXI RANK, LOAD, TURN RIGHT INTO BLOED STREET, TURN RIGHT INTO PAUL KRUGER STREET, TURN LEFT INTO R566, TURN RIGHT INTO M20, TURN LEFT INTO AYANDA SCHOOL ROAD, TURN LEFT INTO M20, PROCEED AND TURN LEFT INTO ERASMUS MAIN TAXI RANK.

PASSENGERS WILL BE PICKED UP AND DROPPED OFF ALONG THIS ROUTE EXCEPT ON R80 AND R55 ROADS.

ALTERNATIVE RETURN ROUTE:A1

FROM PRETORIA BLOED STREET MAIN TAXI RANK, LOAD, TURN RIGHT INTO BLOED STREET, PROCEED AND TURN RIGHT INTO DF MALAN, TURN LEFT INTO R80, TURN LEFT INTO HEBRON ROAD, PROCEED AND TURN LEFT INTO ERASMUS MAIN TAXI RANK. DROP OFF AND LOAD.

PASSENGERS WILL BE PICKED UP AND DROPPED OFF ALONG THIS ROUTE EXCEPT ON R80 AND R55 ROADS.

- 7.1.1.5. ERASMUS MAIN TAXI RANK (Origin), WONDERBOOM STATION MAIN TAXI RANK (Destination) -GPTSH(EATA)1109(1001QJ1001U300168187)FROM ERASMUS TAXI RANK TURN LEFT INTO M20, PROCEED AND JOIN DOREEN AVENUE IN ROSSLYN AND TURN LEFT INTO R566, TURN RIGHT INTO PAUL KRUGER STREET, TURN LEFT INTO LAVENDER ROAD, PROCEED AND TURN LEFT INTO WONDERBOOM JUNCTION MALL. ALTERNATIVE1: FROM ERASMUS TAXI RANK TURN LEFT INTO M20, PROCEED AND JOIN DOREEN AVENUE, TURN LEFT INTO R566, TURN LEFT INTO LAVENDER ROAD, PROCEED AND TURN RIGHT INTO WONDERBOOM JUNCTION MALL.
 RETURN ROUTE: FROM WONDERBOOM JUNCTION TURN RIGHT INTO LAVENDER ROAD, TURN RIGHT INTO PAUL KRUGER STREET, PROCEED STRAIGHT AND TURN LEFT INTO R566, TURN RIGHT INTO DOREEN AVENUE, PROCEED STRAIGHT AND TURN LEFT INTO M20 AND LEFT INTO R566, TURN LEFT INTO DOREEN AVENUE, PROCEED STRAIGHT AND TURN LEFT INTO M20 AND LEFT INTO R566, TURN LEFT INTO DOREEN AVENUE, PROCEED STRAIGHT AND TURN LEFT INTO M20 AND LEFT INTO R566, TURN LEFT INTO DOREEN AVENUE, PROCEED STRAIGHT AND TURN LEFT INTO M20 AND LEFT INTO R566, TURN LEFT INTO DOREEN AVENUE, PROCEED STRAIGHT AND TURN LEFT INTO M20 AND LEFT INTO R566, TURN LEFT INTO
- 7.1.1.6. ERASMUS MAIN TAXI RANK (Origin), PRETORIA NORTH SHOPPING CENTRE MAIN TAXI RANK (Destination) -GPTSH(EATA)1108(1001QJ1001Q700168188)FROM ERASMUS TAXI RANK TURN LEFT INTO M20, TURN RIGHT INTO DOREEN AVENUE, TURN RIGHT INTO DAN DE WET NEL ROAD, PROCEED AND JOIN ORCHARDS STREET, TURN RIGHT INTO MISPEL AVENUE, PROCEED AND JOIN RAILWAY AVENUE THROUGH EXTENTION 21,22,23,42,43,46,47 AND 48 INTO LONGMORE STREET, TURN LEFT INTO HULTON STREET, TURN RIGHT INTO DOREEN ROAD, TURN LEFT INTO FIRST AVENUERIGHT INTO HEINRICK AVENUE, LEFT INTO R513, PROCEED TO RACHEL DE BEER THROUGH TO KAREN PARK, THERESA PARK TO FLORAUNA INTO PRETORIA NORTH, TURN LEFT INTO KOOS DE LA REY STREET AND LEFT INTO GERRIT MARITZ STREET, PROCEED INTO DAN DE WET NEL ROAD AND RIGHT INTO DOREEN AVENUE, PROCEED INTO M20 AND TURN LEFT INTO ERASMUS TAXI RANK
- 7.1.1.7. ERASMUS MAIN TAXI RANK (Origin), STEVE BIKO HOSPITAL TAXI RANK (Destination) -GPTSH(EATA)1107(1001QJ10024B00168191)FROM ERASMUS TAXI RANK TURN LEFT INTO M20, PROCEED AND TURN LEFT INTO M17, PROCEED STRAIGHT AND TURN LEFT INTO GA-RANKUWA ROAD, PROCEED STRAIGHT AND TURN RIGHT INTO R566, PROCEED AND TURN LEFT INTO M17, TURN LEFT VAN DER HOFF STREET, TURN RIGHT INTO DF MALAN DRIVE, TURN LEFT INTO BOOM STREET, TURN LEFT INTO DR. SAVAGE DRIVE, TURN LEFT INTO VOORTREKKER ROAD, PROCEED INTO STEVE BIKO ACADEMIC HOSPITAL, RETURN BACK THE SAME ROUTE.

ALTERNATIVE1: FROM ERASMUS TAXI RANK TURN LEFT INTO M20, PROCEED AND TURN LEFT INTO R556, TURN RIGHT INTO PAUL KRUGER STREET, TURN LEFT INTO LOUIS TRICHARDT STREET, TURN RIGHT INTO VOORTREKKER STREET AND PROCEED STRAIGHT AND TURN RIGHT INTO STEVE BIKO ACADEMIC HOSPITAL. RETURN ROUTE: FROM STEVE BIKO LOAD, TURN LEFT INTO VOORTREKKER STREET, TURN LEFT INTO LOUIS TRICHARDT STREET, TURN RIGHT INTO PAUL KRUGER, TURN RIGHT INTO R566, TURN RIGHT INTO DOREEN AVENUE AND LEFT INTO M20, LEFT INTO ERASMUS TAXI RANK

- 7.1.1.8. ERASMUS MAIN TAXI RANK (Origin), Central City(ok) (Central City(ok)) (Destination) -GPTSH(EATA)1106(1001QJ1000N00168192)FROM ERASMUS TAXI RANK TURN LEFT INTO M20, PROCEED AND TURN LEFT INTO M17, PROCEED STRAIGHT AND TURN LEFT INTO CENTRAL CITY TAXI RANK, ALTERNATIVELY PROCEED FROM M20 TO MANGOPE HIGH-WAY, PROCEED STRAIGHT AND TURN RIGHT AT IPELENG TRAFFIC DEPARTMENT, TURN RIGHT INTO M17, TURN RIGHT INTO CENTRAL CITY TAXI RANK, RETURN BACK THE SAME ROUTE.
- 7.1.1.9. ERASMUS MAIN TAXI RANK (Origin), Brits Taxi Rank (Destination) -GPTSH(EATA)1105(1001QJ6000Z810169663)FROM ERASMUS TAXI RANK TURN LEFT INTO M20, PROCEED AND TURN RIGHT INTO M17, TURN RIGHT INTO R566, PROCEED AND TURN LEFT INTO BEHRENS AVENUE, PROCEED STRAIGHT AND TURN LEFT INTO BEHRENS TAXI RANK BRITS

ALTERNATIVE RETURN ROUTE:A1 FROM ERASMUS TAXI RANK TURN LEFT INTO M20, PROCEED STRAIGHT TO MANGOPE, HEBRON, KGABALATSANE, RABOKALA, OSKRAAL, CENTREVILLE TO LETLHABILE, TURN LEFT INTO LETLHABILE NEW ROAD, TURN RIGHT INTO R566, RIGHT INTO R511 AND LEFT INTO PIENAAR STREET, TURN LEFT INTO BEHRENS AVENUE TO BEHRENS TAXI RANK, RETURN BACK THE SAME ROUTE.

1) AOGPGP0127307 2) SYDNEY BABILI 8206046184086	3) K 225 LINDELAN
5	1501 Mamelodi Lo
4) LGPGP01115572 Transfer of OL	5) 1 x 15 (Seating)

6)

3) K 225 LINDELANI SECTION, KINGSWAY, TSWANE, 1501 Mamelodi Local Long Distance Taxi Association
5) 1 x 15 (Seating)
Gazette Number: GPGTSHW913 (16 Jul 2019)

7.1.) Proposed List of Routes

7.1.1.) Minibus taxi-type service

7.1.1.1. MAMELODI DENNEBOOM TAXI RANK (Origin), Akasia (Northern Pretoria) (Destination) -GPTSH(MALLDTA)2012(1001KB1201GG00170129)MAMELODI TO WONDERPARK FROM MAMELODI EAST TAXI RANK(MAHUBE) TURN RIGHT INTO HANS STRYDJOM, TURN LEFT

INTO BAVIAANSPOORT WEG, PROCEED INTO ZAMBESI DRIVE, PROCEED PASS KOLONADE SHOPPING COMPLEX OFFLOADING, PROCEED PASS SINOVILLE. OFFLOAD AND PROCEED PASS WONDERBOOM STATION, OFFLOAD AND TURN LEFT INTO GERITZ MARITZ STREET, PROCEED AND TURN LEFT INTO BRITS ROAD, PROCEED AND TURN RIGHT INTO WONDERPARK SHOPPING CENTRE. OFFLOAD AND LOAD, RETURN BACK TO MAMELODI EAST (MAHUBE) TAXI RANK USING THE SAME ROUTE.

- 7.1.1.2. DENNEBOOM STATION MAIN TAXI RANK (Origin), Monsterloos (Greater Groblersdal Rural) (Destination) -GPTSH(MALLDTA)2011(1001MY520B5S10170127)FROM DENNEBOOM TAXI RANK VIA TSAMAYA ROAD, TURN LEFT AT HANS STRYDJOM ROAD, PROCEED AND JOIN R573 ROAD, TURN RIGHT AT MOLOTO ROAD, PROCEED STRAIGHT PAST KWAMHLANGA, TURN RIGHT AT MOTETI ROAD PAST PHILADELPHIA HOSPITAL. TURN LEFT AT R25 ROAD, PROCEED RIGHT AT R33 ROAD AND PROCEED PAST GROBLERSOAL THROUGH JAN VAN RIEBECK STREET, TURN LEFT AT MOTETEMA ROAD, PROCEED PAST MOTETEMA, PROCEED PAST TAFELKOP, TURN RIGHT AT R759 ROAD PROCEED AND GET INTO MONSERLUS TAXI RANK, OFFLOAD AND LOAD RETURN BACK TO DENNEBOOM TAXI RANK USING THE SAME ROUTE.
- 7.1.1.3. Eerste Fabrieke (Eerste Fabrieke Station) (Origin), NELLMAPIUS MAIN TAXI RANK (Destination) -GPTSH(MALLDTA)2116(1000PP1001Q900195635)EERSTE FABRIEKE TAXI RANK TO LUSAKA VIA NELLMAPUIS From Eerste Fabrieke Taxi rank proceed turn left into Alwyn Street load and offload proceed into Traffic circle load and offload turn left into Hanstrydom road load and offload proceed turn right into Hatherley road load and offload proceed into Hatherley Cemetry and surrounding sections (Areas) load and offload turn and return back to Hanstrydom turn right proceed load and offload proceed turn right into Mohwelere Street load and offload proceed turn right to Hanstrydom proceed load and offload into Mahube Valley Maxcity proceed to StoffelPark load and offload return using the same route to Eerste Fabrieke Station.
- 7.1.1.4. DENNEBOOM STATION MAIN TAXI RANK (Origin), CENTURION CBD MAIN TAXI RANK (Destination) -GPTSH(MALLDTA)2117(1001MY1001U900195637)From DenneboomTaxi rank turn left into Tsamaya Road proceed at Masakhane Bridge ¡V turn left into Watloo road proceed and join Watermeyer road, turn right into N4 highway proceed and turn left into N1 Johannesburg highway ¡V proceed until John Vorster Drive offramp ¡V proceed until Lenchen Avenue North ¡V turn right and turn left into Centurion Taxi Rank and return (Back to Denneboom) turn into South street and turn left into Hendrick Verwoed (R25)street change into John Vorster drive Witbank and proceed / turn left into Watermeyer road ¡V change into Watloo road and turn left into Zasm road into Denneboom Taxi Rank. fæ ALTENATIVE ROAD FROM DENNEBOOM TO CENTURION TAXI RANK

From Denneboom Taxi rank turn left to Tsamaya road, proceed straight to Sternvoort Road ¡V turn left into Petrolium road, proceed, turn right to Watloo Road, turn left into Pretoria Road proceed and turn right into Hans Strydjom road ¡V proceed straight and join Delmas road join Littleton road ¡V turn right into Centurion Taxi rank ¡V offload and load turn right into Botha street, again go back to Denneboom Taxi Rank in Mamelodi using the same route.

Turn left into Botha Ave, proceed turn right into M10, left into Sunderland Ridge, proceed to M10 Garsfontein, proceed pass R21, proceed pass M29 proceed pass M57, proceed pass M50 Delmas Road, proceed pass M33 into Lynwood Ridge, proceed pass M30 into Menlyn proceed pass Gildah Street proceed pass S. T. Barnard Road proceed pass M11 Atterbury Road proceed pass M6 Onbekend Road, proceed pass Silverlake, proceed to Circle pass over N4 Witbank Highway turn into Pretoria Road, proceed turn left into Simon Vermoeten Road ¡V proceed into Watlooo Road and turn into right into Tsamaya Road into Denneboom Taxi Rank.

7.1.1.5. MAHUBE VALLEY (MAMELODI EAST) (Origin), Akasia (Northern Pretoria) (Destination) -

GPTSH(MALLDTA)2012A1(1000PR1201GG00195633)From Mamelodi East Taxi Rank (Mahube) turn left into Tsamaya Drive proceed at Balebogeng turn right into Cross Street proceed turn left into Ledwaba street proceed turn left into Sibande street proceed turn left into Tsomo Street proceed at the Traffic Circle turn left into Shabangu Street proceed at Maseko temporary allocated Taxi Rank load and turn right into Pitje Street proceed at Traffic Circle turn left into Sekhukhune Street proceed at Traffic Circle turn right into Kubone Street proceed at Traffic Circle turn left into Maphalla Street proceed at Traffic Circle load and turn left into Denneboom Drive proceed turn right at Stormvoel Road proceed turn right Jan Cotzee Street proceed at Spar Shopping Centre offload proceed at Baviaan Road turn right proceed turn left into Zambezi Drive using our original Road to Akasia and back.

7.1.1.6. DENNEBOOM/MAMELODI EAST TAXI RANK (Origin), DENNEBOOM/MAMELODI MAIN TAXI RANK (Destination) -GPTSH(MALLDTA)2115(1001QA1001P900195634)Dennboom into Tsamaya road and turn left and proceed into Stormvoel road proceed and pass Eersterus load and offload and proceed straight to East Lynn load and offload and proceed into Traffic Circle turn right into Fry Street proceed and turn left into Benswart Street proceed into Cordonia street offload and load proceed into Waverley Mall load and offload turn left into Heritzog proceed into Frates road and turn left load and offload proceed into Benswart Street turn right load and offload proceed into Voortrekker road load and offload proceed into Lavender road pass Wonderboom Junction load and offload proceed into Fred Nicholson Street load and offload proceed pass Eugen Marais Hospital load and offload proceed cross Voortrekker road load and offload turn right into Hendrick Verwoed Drive proceed and turn left into Benswart road load and offload proceed and turn left into Stormvoel road load and offload proceed pass EastLynn load and offload pass Eersterus load and offload proceed into Into Benswart road load and offload proceed into Drive proceed into Drive proceed into Denneboom. 7.1.1.7. MAMELODI DENNEBOOM TAXI RANK (Origin), Daveyton Square (Daveyton Square) (Destination) -

GPTSH(MALLDTA) 2113(1001KB1000P610195630)From Mahube Maxcity Taxi Rank turn left into M8 proceed to Hans Strydom (Solomon Mahlangu) M10 road load and offload, pass Vista University load and offload proceed to Nellmaphius load and offload proceed to Trade Centre Six Fountains load and offload , proceed turn left into Graham road M6 (Onbekend), proceed pass Silverlakes offload and turn into R25 load and offload , proceed pass Wellbekend Police Station load and offload, turn left into R50 Delmas road proceed and turn right into Hollfontein road proceed into Ethwathwa proceed into Esselen street load and offload, proceed into the Circle turn left and proceed into SquareTaxi Rank load and offload using the same route back to Mamelodi Maxcity Taxi Rank.

On return: From Square Mall Taxi Rank turn right into Esselen street straight to the Circle Jan Heald street proceed straight to Kingsway road and turn right into Pretoria R51, proceed straight into M44 Bronkhorspruit road and turn left into Pamona M32, proceed straight into R24 and turn right, proceed into R21 to N1 North, proceed into N4 East ramp, proceed into Watermeyer off ramp North, proceed straight into Watloo road over Masakhane Bridge into Tsamaya turn right into Denneboom Taxi Rank load and offload, proceed into Tsamaya turn right and proceed to Mahube Maxcity Taxi Rank, turn back using the same route to Daveyton Square Taxi Rank.

From Square Mall Taxi Rank turn right into Esselen street straight to the Circle Jan Heald street proceed straight to Kingsway road and turn right straight to Springs road R51 turn right into M44 Bronkhorspruit road, turn left into M32 Pamona road, proceed into R23 and proceed into R21 to N1 North, proceed into Stormvoel offramp, proceed and turn right into Stormvoel road, proceed into baviaanspoort and turn left and proceed turn right into Eastlynn Satelite Taxi rank load and offload, proceed into Stormvoel road proceed load and offload pass Eersterust load and offload, proceed into Denlyn Satelite Taxi Rank load and offload, proceed into Tsamaya road turn right into Denneboom Taxi Rank load and offload, proceed to Mahube Maxcity Taxi Rank.

7.1.1.8. MAHUBE VALLEY (MAMELODI EAST) (Origin), CENTURION CBD MAIN TAXI RANK (Destination) -

GPTSH(MALLDTA)2114(1000PR1001U900195631)From Mahube Maxcity Taxi Rank turn left to Hans Strydjom Road proceed turn left into Hector Peterson Avenue proceed to Lusaka at Trafic Circle on Konyane Street offload and load and get back to Hector Peterson Road proceed into Hector Peterson Avenue proceed past Kgarara Avenue on the left proceed past Tepanyeko Avenue on the right proceed pick - up at corner at Tshukudu street next to Victory General Dealer proceed past Meetsee – A – Bophelo Primary School on the right proceed past Benjamin Seema street proceed past Maswanganye street proceed past Benjamin Seema street on the right proceed Shubane Street on the left past Napasadi Street on the right proceed past the clinic on the left past Ndwandwa Street on the right past Rev. Smith Street on the right turn left into Hans Strydjom proceed past Shilovane Street proceed past Mohwelere street / Hintercand Avenue and Vista University Campus on the right proceed past Hartherland Landfill Road on the left proceed past Nellmapuis on the right proceed past Alwyn street on the right proceed past Pretoria road (104) proceed and turn right into the N4 Pretoria highway past Gateway industrial park on the right proceed to Simon Vermooten drive off- ramp on the left past Rousseau road off - ramp on the left past Watermeyer street off -ramp on the left proceed past CSIR on the left and turn left into the (N1) Johannesburg proceed past the King highway bridge proceed past Meiring Nause (M6) off - ramp on the laft proceed past Lynnwood road off- ramp on the left past Garsfontein road bridge (M10) proceed past Rigel Avenue off-ramp on the left proceed past OR Tambo International Airport (21) proceed at (M18) Botha Avenue. From (N1) Johannesburg South proceed on (M18) Botha Avenue and turn right into Alexandra roads proceed past Jean Avenue proceed past Agri company offices on the right offload and load proceed and turn left into john Vooster Drive (M17) proceed past the engine garage on the right proceed past the highveld Spar shopping centre on the right offload and load proceed past Golf Estate on the left offload and load proceed past Golf Estate on the left offload and load past Damelin College on the right on the right and proceed past Nellmapius Raod and turn right into South downs Mall drop off and load proceed and back with John Vooster Drive (M17) to the CBD Taxi Rank, Centurion Drop Off. RETURN JOURNEY

Pick- up from the CBD Taxi Rank in Centurion turn right into Lechen Avenue and turn right into South Street past Continental Tyres and Tiger Wheel and tyre and turn right into Heuwel Street proceed and turn left into John Vooster Drive 0(M17) proceed past the Centurion gate Mall and turn left into (N1) Polokwane Highway and proceed in the same route in reverse and drop – off Lusaka at the Traffic Circle on Kenyana street.

- 7.1.1.9. DENNEBOOM STATION MAIN TAXI RANK (Origin), BELLE OMBRE MAIN TAXI RANK (Destination) -GPTSH(MALLDTA)2001(1001MY1001R900056743)FROM DENNEBOOM STATION MAIN TAXI RANK, LOAD, TURN LEFT INTO TSAMAYA ROAD, PROCEED INTO STORMVOEL ROAD, PROCEED TO WATLOO STATION, OFFLOAD AND LOAD, PROCEED TO EERSTERUS STATION, OFFLOAD AND LOAD, PROCEED TO EASTLY SHOPPING CENTER, OFFLOAD AND LOAD, PROCEED AND TURN LEFT INTO C.R SWART AVENUE, PROCEED TO KILNER PARK SHOPPING CENTER, OFFLOAD AND LOAD, PROCEED AND TURN RIGHT INTO SOUTPANSBERG ROAD, OFFLOAD AND LOAD, PROCEED TO QUEENSWOOD SHOPPING CENTER, OFFLOAD AND LOAD, PROCEED TO RIETEN DALE OLD AGE HOSPITAL, OFFLOAD AND LOAD, PROCEED STRAIGHT INTO DOCTOR SAVAGE ROAD, TURN RIGHT INTO BLOED STREET, PROCEED TO BLOED STREET TAXI RANK, OFFLOAD, PROCEED AND TURN RIGHT INTO JERUSALEM STREET, OFFLOAD, TURN RIGHT INTO BOOM STREET, OFFLOAD, PROCEED TO MARABASTAD/BELLE OMBRE MAIN TAXI RANK, OFFLOAD AND LOAD, RETURN BACK USING THE SAME ROUTE.
- 7.1.1.1 DENNEBOOM STATION MAIN TAXI RANK (Origin), BELLE OMBRE MAIN TAXI RANK (Destination) -GPTSH(MALLDTA)2001.A1(1001MY1001R900056746)FROM DENNEBOOM STATION MAIN TAXI RANK, LOAD, TURN LEFT INTO TSAMAYA ROAD, PROCEED INTO STORMVOEL ROAD, PROCEED TO WATLOO STATION, OFFLOAD AND LOAD, PROCEED TO EERSTERUS STATION, OFFLOAD AND LOAD, PROCEED TO EASTLY SHOPPING CENTER, OFFLOAD AND LOAD, PROCEED AND TURN LEFT INTO C.R SWART AVENUE, PROCEED

INTO MICHEAL BRINK STREET, PROCEED TO VILLERIA, DROP OFF AN DLOAD, PROCEED TO GEZINA, DROP OFF AND LOAD, PROCEED AND TURN LEFT INTO HF VERWOERD 9TH AVENUE, DROP OFF AND LOAD, TURN RIGHT INTO DOCTOR SAVAGE ROAD, PROCEED TO HF VERWOERD HOSPITAL, DROP OFF AND LOAD, PROCEED AND TURN RIGHT INTO BLOED STREET, PROCEED TO PRINSLOO TAXI RANK, OFFLOA, PROCEED AND TURN RIGHT INTO JERUSALEM STREET, PROCEED AND TURN RIGHT INTO BOOM STREET, OFFLOAD, PROCEED TO MARABASTAD/BELLE OMBRE MAIN TAXI RANK, OFFLOAD AND LOAD,

RETURN ROUTE:

FROM MARABASTAD/BELLE OMBRE MAIN TAXI RANK, LOAD, TURN LEFT INTO BOOM STREET, TURN LEFT INTO VOORTEKKER ROAD, PROCEED AND TURN RIGHT INTO FREDERIKA STREET, OFFLOAD AND LOAD, TURN RIGHT INTO FRATES STRET, PROCEED AND TURN LEFT INTO MICHAEL BRINK STREET, OFFLOAD AND LOAD,...CONTINUE USING SAME ROUTE AS TAKEN WHEN COMING TO BELLE OMBRE, ALL THE WAY BACK TO DENNEBOOM STATIO MAIN TAXI RANK.

7.1.1.1 DENNEBOOM STATION MAIN TAXI RANK (Origin), Pretorius & Van Der Waldt (Pretorius & Van Der Waldt) (Destination) - GPTSH(MALLDTA)2002(1001MY1000L800056748)FROM DENNEBOOM STATION MAIN TAXI RANK, LOAD, TURN LEFT INTO MASAKHANE ROAD, PROCEED STRAIGHT INTO WATLOO ROAD, TURN RIGHT INTO PRETORIA STREET, PROCEED TO SILVERTON, OFFLOAD AND LOAD, PROCEED STRAIGHT INTO CHURCH STREET, OFFLOAD AND LOAD, PROCEED AND TURN RIGHT INTO VAN DER WALT STREET, OFFLOAD AND LOAD.

RETURN ROUTE:

FROM PRETORIA VAN DER WALT STREET INFORMAL TAXI, LOAD, TURN RIGHT INTO BOOM STREET, TURN RIGHT INTO PRINSLOO STREET, PROCEED AND TURN LEFT INTO CHURCH STREET,...PROCEED USING THE SAME ROUTE BACK TO DENNEBOOM STATION MAIN TAXI RANK.

7.1.1.1 DENNEBOOM STATION MAIN TAXI RANK (Origin), BRONKHORSPRUIT MAIN TAXI RANK (Destination) -GPTSH(MALLDTA)2010.INP(1001MY10020800056761)FROM DENNEBOOM STATION MAIN TAXI RANK, LOAD, TURN LEFT INTO MASAKHANE ROAD, PROCEED STRAIGHT INTO WATLOO ROAD, TURN LEFT INTO CHURCH STREET, PROCEED SILVERTON, PROCEED INTO PRETORIA STREET, LOAD, PROCEED AND TURN LEFT INTO KRUGER STREET, PROCEED AND TURN RIGHT INTO BRONKHOSPRUIT MAIN TAXI RANK, OFFLAOD AND LOAD,

RETURN USING THE SAME ROUTE.

7.1.1.1 DENNEBOOM STATION MAIN TAXI RANK (Origin), FALBANK MAIN TAXI RANK* (Destination) -GPTSH(MALLDTA)2008.INP(1001MY10021S00056759)FROM DENNEBOOM STATION MAIN TAXI RANK, LOAD, TURN RIGHT INTO TSAMAYA ROAD, PROCEED AND TURN LEFT INTO HANS STRYDOM STREET, PROCEED STRAIGHT INTO R573, PROCEED AND TURN RIGHT INTO MOLOTO ROAD, PROCEED TO MOLOTO VILLAGE, OFFLOAD, PROCEED AND TURN INTO R568, PROCEED AND TURN LEFT INTO VALBANK ROAD, PROCEED AND TURN RIGHT INTO VALBANK MAIN TAXI RANK. OFFLOAD AND LOAD.

RETURN BACK USING SAME ROUTE

7.1.1.1 DENNEBOOM STATION MAIN TAXI RANK (Origin), KWANDEBELE – KWA MHLANGA MAIN TAXI RANK* (Destination) - GPTSH(MALLDTA)2007.INP(1001MY10021R00056758)FROM DENNEBOOM STATION MAIN TAXI RANK, LOAD, TURN RIGHT INTO TSAMAYA ROAD, PROCEED AND TURN LEFT INTO HANS STRYDOM ROAD, PROCEED STRAIGHT R573, PROCEED AND TURN RIGHT INTO MOLOTO ROAD, PROCEED AND TURN LEFT INTO KWA MHLANGA TAXI RANK, OFFLOAD AND LOAD.

RETURN BACK USING SAME ROUTE.

- 7.1.1.1 DENNEBOOM STATION MAIN TAXI RANK (Origin), MAMELODI DENNEBOOM TAXI RANK (Destination) -GPTSH(MALLDTA)2005(1001MY1001KB00056751)FROM DENNEBOOM TAXI RANK TURN RIGHT INTO TSAMAYA ROAD, PROCEED AND TURN RIGHT INTO SHILOVANE STREET, PROCEED AND TURN LEFT INTO HANS STRYDOM STREET, PROCEED AND TURN RIGHT INTO HECTOR PETERSON, PROCEED AND PASS PHASE 5 SECTION, PROCEED TO SECTION 11, OFFLOAD AND LOAD, PROCEED TO SECTION EXTENTION 22, OFFLOAD AND LOAD AFTER TRAFFIC CIRCLE MAKE A U-TURN INTO HECTOR PETERSON AND RETURN USING THE SAME ROUTE.
- 7.1.1.1 DENNEBOOM STATION MAIN TAXI RANK (Origin), MACHIDING MAIN TAXI RANK* (Destination) -GPTSH(MALLDTA)2006.INP(1001MY10021Q00056755)FROM DENNEBOOM STATION MAIN TAXI RANK, LOAD, TURN RIGHT INTO TSAMAYA ROAD, TURN LEFT INTO HANS STRYDOM ROAD, PROCEED STRAIGHT INTO R573,

PROCEED AND TURN RIGHT INTO MOLOTO ROAD, PROCEED AND PASS KWA MHLANGA, PROCEED AND TURN RIGHT INTO DENILTON TAXI RANK, OFFLOAD ONLY, PROCEED AND TURN RIGHT INTO MOLOTO ROAD, PROCEED AND TURN LEFT INTO MACHIDING ROAD, PROCEED AND TURN RIGHT INTO MACHIDING MAIN TAXI RANK, OFFLOAD AND LOAD.

RETURN BACK USING SAME ROUTE:

7.1.1.1 DENNEBOOM STATION MAIN TAXI RANK (Origin), MAMELODI DENNEBOOM TAXI RANK (Destination) -GPTSH(MALLDTA)2003(1001MY1001KB00056749)FROM DENNEBOOM TAXI RANK LOAD AND PROCEED AND TURN RIGHT INTO TSAMAYA, PROCEED AND TURN RIGHT INTO BUFFERZONE SECTION, OFFLOAD AND LOAD, PROCEED TO IKAGENG SECTION, OFFLOAD AND LOAD, PROCEED TO EXTENTION 6, OFFLOAD AND LOAD ALL THE WAY, PROCEED TO EXTENTION 5, OFFLOAD AND LOAD.

RETURN ROUTE, FROM EXTENTION 5 TO DENNEBOOOM, FROM EXTENTION FIVE LOAD, RETURN USING THE SAME ROUTE, LOADING AND OFFLOADNG ALL THE WAY.

5) 1 x 15 (Seating)

3) 33 VERMAAK STREET, EAST LYNNE, TSHWANE,

0186 ELARDUS PARK TAXI ASSOCIATION

Gazette Number: GPGTSHW913 (16 Jul 2019)

7.1.1.1 DENNEBOOM STATION MAIN TAXI RANK (Origin), MAMELODI DENNEBOOM TAXI RANK (Destination) -GPTSH(MALLDTA)2004(1001MY1001KB00056750)FROM DENNEBOOM TAXI RANK , LOAD AND TURN RIGHT INTO TSAMAYA ROAD , OFFLOAD AND LOAD , PROCEED TO MAHUBE VALLEY , TURN RIGHT INTO BOKAMOSO ROAD , OFFLOAD AND LOAD , PROCEED AND TURN RIGHT INTO HECTOR PETERSON STREET , OFFLOAD AND LOAD , PROCEED AND TURN LEFT INTO TSAMAYA ROAD , OFFLOADN AND LOAD ALONG THE WAY ,AND TURN LEFT INTO DENNEBOOM TAXI RANK , OFFLOAD AND LOAD.

RETURN USING SAME ROUTE

1) AOGPGP0127376 2) WE JIYANE 7002255875089 5

4) LGPGP0111632 Amendment of Route

6)

7.1.) Proposed List of Routes

7.1.1.) Minibus taxi-type service

7.1.1.1. DR SAVAGE MAIN TAXI RANK. (Origin), WATERKLOOF HEIGHTS CLUB STREET INFORMAL TAXI RANK (Destination) - GPTSH(EPTA)1004(1001U41001U800054804)FROM DR SAVAGE TAXI RANK LOAD, TURN RIGHT INTO PRINSLOO STREET, PROCEED TO JACOB MAREE, OFFLOAD AND LOAD, PROCEED AND JOIN RISSIK STREET, OFFLOAD AND LOAD, PROCEED INTO WALKER STREET, OFFLOAD AND LOAD, PROCEED AND TURN RIGHT INTO QUEEN WILLEMINAH STREET, OFFLOAD AND LOAD, PROCEED AND TURN RIGHT INTO TITUS STREET, OFFLOAD AND LOAD, PROCEED AND TURN LEFT INTO GEORGE STORER STREET, OFFLOAD AND LOAD, PROCEED AND TURN RIGHT INTO QUEEN WILLEMINAH STREET, OFFLOAD AND LOAD, PROCEED AND TURN LEFT INTO RIGEL STREET, OFFLOAD AND LOAD, PROCEED AND TURN LEFT INTO RIGHT INTO RIGHT INTO QUEEN WILLEMINAH STREET, OFFLOAD AND LOAD, PROCEED AND TURN LEFT INTO RIGEL STREET, OFFLOAD AND LOAD, PROCEED AND TURN LEFT INTO RIGHT INTO RIGHT INTO TAURUS STREET, OFFLOAD AND LOAD, PROCEED AND TURN RIGHT INTO FORBES STREET, OFFLOAD AND LOAD, PROCEED INTO CLUB STREET INFORMAL TAXI RANK, OFFLOAD AND LOAD.

RETURN ROUTE FROM CLUB STREET INFORMAL RANK TO DR SAVAGE TAXI RANK

RETURN USING THE SAME ROUTE

7.1.1.2. DR SAVAGE MAIN TAXI RANK. (Origin), ELARDUS PARK 7 ELEVEN SHOPPING CENTER INFORMAL TAXI RANK. (Destination) - GPTSH(EPTA)1001(1001U41001U500054799)FROM DOCTOR SAVAGE MAIN TAXI RANK, LOAD, TURN RIGHT INTO PRINSLÓO STREET, PROCEED AND TÚRN LEFT INTO JACOB MAREE STREET, OFFLOAD AND LOAD, PROCEED INTO RISSIK STREET, OFFLOAD AND LOAD , PROCEED TO WALKER STREET, OFFLOAD AND LOAD , TURN RIGHT INTO QUEEN WELLEMINAH STREET, PROCEED STRAGHT AND TURN RIGHT INTO TITUS STREET, OFFLOAD AND LOAD, PROCEED AND TURN LEFT INTO GEORGE STORER STREET, OFFLOAD AND LOAD, PROCEED AND TURN RIGHT INTO QUEEN WILLEMINAH, OFFLOAD AND LOAD, PROCEED AND TURN LEFT RIGEL AVENUE, OFFLOAD AND LOAD , PROCEED AND TURN RIGHT INTO ERIDANUS STREET OFFLOAD AND LOAD , PROCEED AND TURN RIGHT INTO SKILPAD STREET, OFFLOAD AND LOAD , PROCEED AND TURN LEFT INTO ELEPHANT STREET , PROCEED AND TURN RIGHT INTO ORION STREET , PROCEED AND TURN RIGHT INTO MUSKETJAAT, OFFLOAD AND LOAD, PROCEED AND TURN LEFT INTO CLIFF AVENUE OFFLOAD AND LOAD , PROCEED AND TURN RIGHT KOEDOESNEK STREET , OFFLOAD AND LOAD , PROCEED AND TURN LEFT INTO HANS STRYDOM DRIVE , OFFLOAD AND LOAD , PROCEED AND TURN RIGHT INTO BOEING STREET, OFFLOAD AND LOAD, PROCEED AND TURN LEFT INTO ALLEN DALE STREET, OFFLOAD AND LOAD , PROCEED AND TURN LEFT INTO ALOETE STREET, OFFLOAD AND LOAD , PROCEED AND TURN LEFT VISCOT STREET, OFFLOAD AND LOAD, PROCEED AND TURN LEFT INTO PIERING STREET, OFFLOAD AND LOAD , PROCEED INTO DEVILLEBOSMAREE STREET , DROP OFF AND LOAD , PROCEED AND TURN

RIGHT INTO 7 ELVEN SHOPPING CENTRE INFORMAL TAXI RANK IN ELARDUS PARK, OFFLOAD AND LOAD .

RETURN TO DR SAVAGE USING THE SAME ROUTE.

7.1.1.3. DR SAVAGE MAIN TAXI RANK. (Origin), PIERRE VAN REYNEVELD INFORMAL TAXI RANK (Destination) -GPTSH(EPTA)1003.A1(1001U41001U700054803)ALTERNATIVE ROUTE A1: FROM DR SAVAGE TAXI RANK ,LOAD, TURN RIGHT INTO PRINSLOO, PROCEED AND TURN LEFT INTO JACOB MAREE STREET , OFFLOAD AND LOAD , PROCEED AND JOIN RISSIK STREET , OFFLOAD AND LOAD , PROCEED TO WALKER STREET , OFFLOAD AND LOAD , PROCEED AND TURN RIGHT INTO QUEEN WILLEMINAH STREET, OFFLOAD AND LOAD , PROCEED AND TURN RIGHT INTO TITUS STREET , OFFLOAD AND LOAD , PROCEED AND TURN LEFT INTO GEORGE STORER ROAD , OFFLOAD AND LOAD , PROCEED AND TURN RIGHT INTO QUEEN WILLEMINAH STREET , OFFLOAD AND LOAD , PROCEED AND TURN LEFT INTO RIGEL STREET , OFFLOAD AND LOAD , PROCEEDAND TURN RIGHT INTO ERIDANUS STREET, OFFLOAD AND LOAD , PROCEED AND TURN RIGHT INTO SKILPAD STREET , OFFLOAD AND LOAD , PROCEED AND TURN LEFT INTO ELEPHANT STREET , OFFLOAD AND LOAD , PROCEED AND TURN RIGHT INTO ORION STREET , OFFLOAD AND LOAD , PROCEED AND TURN LEFT INTO MUSKEJAAT STREET , OFFLOAD AND LOAD , PROCEED AND TURN LEFT INTO CLIFF ROAD , OFFLOAD AND LOAD , PROCEED AND TURN RIGHT KIERRIE KLAPPER STREET , OFFLOAD AND LOAD , PROCEED INTO PIERRE VAN RYNEVELD ROAD TEMPORARY TAXI RANK , OFFLOAD AND LOAD .

RETURN BACK TO DR SAVAGE USING THE SAME ROUTE

7.1.1.4. DR SAVAGE MAIN TAXI RANK. (Origin), ERUSMASKLOOF BARNARD STREET INFORMAL TAXI RANK. (Destination) - GPTSH(EPTA)1002(1001U41001U600054801)FROM DR SAVAGE TAXI RANK, TURN RIGHT INTO PRINSLOO STREET, TURN LEFT INTO JACOB MARE, OFFLOAD AND LOAD, PROCEED INTO RISSIK STREET, PROCEED INTO WALKER STREET, OFFLOAD AND LOAD, PROCEED AND TURN RIGHT INTO QUEEN WELLEMINA ,PROCEED AND TURN RIGHT INTO TOTIUS STREET, OFFLOAD AND LOAD, PROCEED AND TURN LEFT INTO GEORGE STORRAR, OFFLOAD AND LOAD, PROCEED AND TURN RIGHT INTO QUEEN WILLEMIAH, OFFLOAD AND LOAD, PROCEED AND TURN LEFT INTO RIGEL AVENUE NORTH, OFFLOAD AND LOAD PROCEED AND TURN RIGHT INTO NOSOB STREET, PROCEED AND TURN RIGHT INTO LOUIS STREET OFF LOAD AND LOAD, PROCEED INTO REUBEN STEYN, PROCEED AND TURN RIGHT INTO PEDI STREET, OFFLOAD AND LOAD, PROCEED AND TURN RIGHT INTO KLIPBANK STREET, OFFLOAD AND LOAD, PROCEED AND TURN LEFT INTO BARNARD STREET, OFFLOAD AND LOAD.

RETURN ROUTE ERUSMASKLOOF TO DR SAVAGE. RETURN USING THE SAME ROUTE

7.1.1.5. DR SAVAGE MAIN TAXI RANK. (Origin), ELARDUS PARK 7 ELEVEN SHOPPING CENTER INFORMAL TAXI RANK. (Destination) - GPTSH(EPTA)1001.A1(1001U41001U500054800)FROM DOCTOR SAVAGE MAIN TAXI RANK, LOAD, TURN RIGHT INTO PRINSLOO STREET, TURN LEFT INTO DOCTOR MANDELA DRIVE, TURN LEFT INTO R21, PROCEED AND TURN LEFT INTO HANS STRYDOM DRIVE, OFFLOAD AND LOAD, PROCEED STRAIGHT WITH HANS STRYDOM AND TURN LEFT INTO ELARDUS PARK INFORMAL TAXI RANK, OFFLOAD AND LOAD.

RETURN USING SAME ROUTE

7.1.1.6. DR SAVAGE MAIN TAXI RANK. (Origin), PIERRE VAN REYNEVELD INFORMAL TAXI RANK (Destination) -GPTSH(EPTA)1003(1001U41001U700054802)FROM DR SAVAGE TAXI RANK,LOAD, TURN RIGHT INTO PRINSLOO STREET, PROCEED AND TURN LEFT INTO JACOB MAREE STREET, OFFLOAD AND LOAD, PROCEED AND JOIN RISSIK STREET, OFFLOAD AND LOAD, PROCEED TO WALKER STREET, OFFLOAD AND LOAD, PROCEED AND TURN RIGHT INTO QUEEN WILLEMINAH STREET, OFFLOAD AND LOAD, PROCEED AND TURN RIGHT INTO TITUS STREET, OFFLOAD AND LOAD, PROCEED AND TURN LEFT INTO GEORGE STORER ROAD, OFFLOAD AND LOAD, PROCEED AND TURN RIGHT INTO QUEEN WILLEMINAH, OFFLOAD AND LOAD, PROCEED AND TURN LEFT INTO RIGEL STREET, OFFLOAD AND LOAD, PROCEED AND TURN RIGHT INTO ERIDANUS, OFFLOAD AND LOAD, PROCEED AND TURN RIGHT INTO SKILPAD STREET, OFFLOAD AND LOAD, PROCEED TO CLIFF STREET, OFFLOAD AND LOAD, PROCEED AND TURN TO THE RIGHT INTO KIERRIE KLAPPER STREET, OFFLOAD AND LOAD, PROCEED INTO PIERIE VAN RYNEVELD ROAD, OFFLOAD AND LOAD, PROCEED TURN RIGHT INTO HERTZOG STREET, OFFLOAD AND LOAD, PROCEED AND TURN LEFT INTO DANIE PIENAAR STREET, OFFLOAD AND LOAD, PROCEED AND TURN LEFT INTO DANIE PIENAAR STREET, OFFLOAD AND LOAD, PROCEED AND TURN LEFT INTO DANIE PIENAAR STREET, OFFLOAD AND LOAD, PROCEED AND TURN LEFT INTO DANIE PIENAAR STREET, OFFLOAD AND LOAD, PROCEED AND TURN LEFT INTO DANIE PIENAAR STREET, OFFLOAD AND LOAD, PROCEED AND TURN LEFT INTO DANIE PIENAAR STREET, OFFLOAD AND LOAD, PROCEED AND TURN LEFT INTO DANIE PIENAAR STREET, OFFLOAD AND LOAD, PROCEED AND TURN LEFT INTO PIERRE VAN RYNEVELD TEMPORARY TAXI RANK, OFFLOAD AND LOAD.

RETURN BACK TO DR SAVAGE TAXI RANK USING THE SAME ROUTE

7.1.1.7. DR SAVAGE MAIN TAXI RANK. (Origin), Delmas NU (Delmas Rural) (Destination) -GPTSH(EPTA)1005(1001U48205RV10166817) DR SAVAGE MAIN TAXI RANK to MBALENHLE TAXI RANK

(DELMAS) FROM DR. SAVAGE TAXI RANK TO PRINSLOO, STRAIGHT TO OR. TAMBO HIGH WAY, TURN LEFT TO HANSTRYDOM, TURN RIGHT INTO DELMAS ROAD OFFLOAD AND LOAD, PROCEED TO BAPSTONTEIN OFFLOAD AND LOAD, PROCEED STRAIGHT TO DELMAS OFFLOADD AND LOAD, PROCEED TO MBALENHLE AND RETURN BACK THE SAME ROUTE.

- 7.2.) Current List of Routes
- 7.2.1.) Minibus taxi-type service
- 7.2.1.1. DR SAVAGE MAIN TAXI RANK. (Origin), ERUSMASKLOOF BARNARD STREET INFORMAL TAXI RANK. (Destination) - GPTSH(EPTA)1002(1001U41001U600054801)FROM DR SAVAGE TAXI RANK, TURN RIGHT INTO PRINSLOO STREET, TURN LEFT INTO JACOB MARE, OFFLOAD AND LOAD, PROCEED INTO RISSIK STREET, PROCEED INTO WALKER STREET, OFFLOAD AND LOAD, PROCEED AND TURN RIGHT INTO QUEEN WELLEMINA ,PROCEED AND TURN RIGHT INTO TOTIUS STREET, OFFLOAD AND LOAD, PROCEED AND TURN LEFT INTO GEORGE STORRAR, OFFLOAD AND LOAD, PROCEED AND TURN RIGHT INTO QUEEN WILLEMIAH, OFFLOAD AND LOAD, PROCEED AND TURN LEFT INTO RIGEL AVENUE NORTH, OFFLOAD AND LOAD PROCEED AND TURN RIGHT INTO NOSOB STREET, PROCEED AND TURN RIGHT INTO LOUIS STREET OFF LOAD AND LOAD, PROCEED INTO REUBEN STEYN, PROCEED AND TURN RIGHT INTO PEDI STREET, OFFLOAD AND LOAD, PROCEED AND TURN RIGHT INTO KLIPBANK STREET, OFFLOAD AND LOAD, PROCEED AND TURN LEFT INTO BARNARD STREET, OFFLOAD AND LOAD.

RETURN ROUTE ERUSMASKLOOF TO DR SAVAGE. RETURN USING THE SAME ROUTE

7.2.1.2. DR SAVAGE MAIN TAXI RANK. (Origin), PIERRE VAN REYNEVELD INFORMAL TAXI RANK (Destination) -GPTSH(EPTA)1003(1001U41001U700054802)FROM DR SAVAGE TAXI RANK,LOAD, TURN RIGHT INTO PRINSLOO STREET, PROCEED AND TURN LEFT INTO JACOB MAREE STREET, OFFLOAD AND LOAD, PROCEED AND JOIN RISSIK STREET, OFFLOAD AND LOAD, PROCEED TO WALKER STREET, OFFLOAD AND LOAD, PROCEED AND TURN RIGHT INTO QUEEN WILLEMINAH STREET, OFFLOAD AND LOAD, PROCEED AND TURN RIGHT INTO TITUS STREET, OFFLOAD AND LOAD, PROCEED AND TURN LEFT INTO GEORGE STORER ROAD, OFFLOAD AND LOAD, PROCEED AND TURN RIGHT INTO QUEEN WILLEMINAH, OFFLOAD AND LOAD, PROCEED AND TURN LEFT INTO RIGEL STREET, OFFLOAD AND LOAD, PROCEED AND TURN RIGHT INTO ERIDANUS, OFFLOAD AND LOAD, PROCEED AND TURN RIGHT INTO SKILPAD STREET, OFFLOAD AND LOAD, PROCEED TO CLIFF STREET, OFFLOAD AND LOAD, PROCEED AND TURN RIGHT INTO KLAPPER STREET, OFFLOAD AND LOAD, PROCEED INTO PIERIE VAN RYNEVELD ROAD, OFFLOAD AND LOAD, PROCEED TURN RIGHT INTO HERTZOG STREET, OFFLOAD AND LOAD, PROCEED AND TURN LEFT INTO DANIE PIENAAR STREET, OFFLOAD AND LOAD, PROCEED AND TURN LEFT INTO DANIE PIENAAR STREET, OFFLOAD AND LOAD, PROCEED AND TURN LEFT INTO DANIE PIENAAR STREET, OFFLOAD AND LOAD, PROCEED AND TURN LEFT INTO PIERRE VAN RYNEVELD TEMPORARY TAXI RANK, OFFLOAD AND LOAD.

RETURN BACK TO DR SAVAGE TAXI RANK USING THE SAME ROUTE

7.2.1.3. DR SAVAGE MAIN TAXI RANK. (Origin), PIERRE VAN REYNEVELD INFORMAL TAXI RANK (Destination) -GPTSH(EPTA)1003.A1(1001U41001U700054803)ALTERNATIVE ROUTE A1: FROM DR SAVAGE TAXI RANK ,LOAD, TURN RIGHT INTO PRINSLOO, PROCEED AND TURN LEFT INTO JACOB MAREE STREET, OFFLOAD AND LOAD, PROCEED AND JOIN RISSIK STREET, OFFLOAD AND LOAD, PROCEED TO WALKER STREET, OFFLOAD AND LOAD, PROCEED AND TURN RIGHT INTO QUEEN WILLEMINAH STREET, OFFLOAD AND LOAD, PROCEED AND TURN RIGHT INTO QUEEN WILLEMINAH STREET, OFFLOAD AND LOAD, PROCEED AND TURN RIGHT INTO TITUS STREET, OFFLOAD AND LOAD, PROCEED AND TURN LEFT INTO GEORGE STORER ROAD, OFFLOAD AND LOAD, PROCEED AND TURN RIGHT INTO QUEEN WILLEMINAH STREET, OFFLOAD AND LOAD , PROCEED AND TURN LEFT INTO RIGEL STREET, OFFLOAD AND LOAD , PROCEEDAND TURN RIGHT INTO ERIDANUS STREET, OFFLOAD AND LOAD , PROCEED AND TURN RIGHT INTO SKILPAD STREET, OFFLOAD AND LOAD , PROCEED AND TURN LEFT INTO ELEPHANT STREET, OFFLOAD AND LOAD , PROCEED AND TURN RIGHT INTO ORION STREET, OFFLOAD AND LOAD , PROCEED AND RIGHT INTO MUSKEJAAT STREET , OFFLOAD AND LOAD, PROCEED AND TURN LEFT INTO CLIFF ROAD, OFFLOAD AND LOAD , PROCEED AND TURN RIGHT KIERRIE KLAPPER STREET , OFFLOAD AND LOAD , PROCEED INTO PIERRE VAN RYNEVELD ROAD TEMPORARY TAXI RANK, OFFLOAD AND LOAD .

RETURN BACK TO DR SAVAGE USING THE SAME ROUTE

7.2.1.4. DR SAVAGE MAIN TAXI RANK. (Origin), WATERKLOOF HEIGHTS CLUB STREET INFORMAL TAXI RANK (Destination) - GPTSH(EPTA)1004(1001U41001U800054804)FROM DR SAVAGE TAXI RANK LOAD, TURN RIGHT INTO PRINSLOO STREET, PROCEED TO JACOB MAREE, OFFLOAD AND LOAD, PROCEED AND JOIN RISSIK STREET, OFFLOAD AND LOAD, PROCEED INTO WALKER STREET, OFFLOAD AND LOAD, PROCEED AND TURN RIGHT INTO QUEEN WILLEMINAH STREET, OFFLOAD AND LOAD, PROCEED AND TURN RIGHT INTO TITUS STREET, OFFLOAD AND LOAD, PROCEED AND TURN LEFT INTO GEORGE STORER STREET, OFFLOAD AND LOAD , PROCEED AND TURN RIGHT INTO QUEEN WILLEMINAH STREET , OFFLOAD AND LOAD , PROCEED AND TURN LEFT INTO RIGEL STREET , OFFLOAD AND LOAD , PROCEED AND TURN LEFT INTO ERIDINUS STREET , OFFLOAD AND LOAD , PROCEED INTO TAURUS STREET , OFFLOAD AND LOAD , PROCEED AND TURN RIGHT INTO FORBES STREET , OFFFLOAD AND LOAD , PROCEED INTO CLUB STREET INFORMAL TAXI RANK , OFFLOAD AND LOAD .

RETURN ROUTE FROM CLUB STREET INFORMAL RANK TO DR SAVAGE TAXI RANK

RETURN USING THE SAME ROUTE

7.2.1.5. DR SAVAGE MAIN TAXI RANK. (Origin), ELARDUS PARK 7 ELEVEN SHOPPING CENTER INFORMAL TAXI RANK. (Destination) - GPTSH(EPTA)1001(1001U41001U500054799)FROM DOCTOR SAVAGE MAIN TAXI RANK, LOAD, TURN RIGHT INTO PRINSLOO STREET, PROCEED AND TURN LEFT INTO JACOB MAREE STREET, OFFLOAD AND LOAD, PROCEED INTO RISSIK STREET, OFFLOAD AND LOAD, PROCEED TO WALKER STREET, OFFLOAD AND LOAD , TURN RIGHT INTO QUEEN WELLEMINAH STREET, PROCEED STRAGHT AND TURN RIGHT INTO TITUS STREET, OFFLOAD AND LOAD, PROCEED AND TURN LEFT INTO GEORGE STORER STREET, OFFLOAD AND LOAD, PROCEED AND TURN RIGHT INTO QUEEN WILLEMINAH, OFFLOAD AND LOAD , PROCEED AND TURN LEFT RIGEL AVENUE, OFFLOAD AND LOAD , PROCEED AND TURN RIGHT INTO ERIDANUS STREET OFFLOAD AND LOAD , PROCEED AND TURN RIGHT INTO SKILPAD STREET, OFFLOAD AND LOAD , PROCEED AND TURN LEFT INTO ELEPHANT STREET , PROCEED AND TURN RIGHT INTO ORION STREET , PROCEED AND TURN RIGHT INTO MUSKETJAAT, OFFLOAD AND LOAD, PROCEED AND TURN LEFT INTO CLIFF AVENUE OFFLOAD AND LOAD , PROCEED AND TURN RIGHT KOEDOESNEK STREET , OFFLOAD AND LOAD , PROCEED AND TURN LEFT INTO HANS STRYDOM DRIVE, OFFLOAD AND LOAD, PROCEED AND TURN RIGHT INTO BOEING STREET, OFFLOAD AND LOAD, PROCEED AND TURN LEFT INTO ALLEN DALE STREET, OFFLOAD AND LOAD , PROCEED AND TURN LEFT INTO ALOETE STREET, OFFLOAD AND LOAD , PROCEED AND TURN LEFT VISCOT STREET, OFFLOAD AND LOAD, PROCEED AND TURN LEFT INTO PIERING STREET, OFFLOAD AND LOAD , PROCEED INTO DEVILLEBOSMAREE STREET , DROP OFF AND LOAD , PROCEED AND TURN RIGHT INTO 7 ELVEN SHOPPING CENTRE INFORMAL TAXI RANK IN ELARDUS PARK, OFFLOAD AND LOAD .

RETURN TO DR SAVAGE USING THE SAME ROUTE.

7.2.1.6. DR SAVAGE MAIN TAXI RANK. (Origin), ELARDUS PARK 7 ELEVEN SHOPPING CENTER INFORMAL TAXI RANK. (Destination) - GPTSH(EPTA)1001.A1(1001U41001U500054800)FROM DOCTOR SAVAGE MAIN TAXI RANK, LOAD, TURN RIGHT INTO PRINSLOO STREET, TURN LEFT INTO DOCTOR MANDELA DRIVE, TURN LEFT INTO R21, PROCEED AND TURN LEFT INTO HANS STRYDOM DRIVE, OFFLOAD AND LOAD, PROCEED STRAIGHT WITH HANS STRYDOM AND TURN LEFT INTO ELARDUS PARK INFORMAL TAXI RANK, OFFLOAD AND LOAD.

RETURN USING SAME ROUTE

1) AOGPGP0127391 2) K.A MSIZA 8107095306085 3	 19581 MAMELODI EAST, P.O RETHABILE, MAMELODI, 0122 Mamelodi Local Long Distance Taxi Association
4) LGPGP0132395 Amendment of Route6)	5) 1 x 15 (Seating) Gazette Number: GPGTSHW913 (16 Jul 2019)

7.1.) Proposed List of Routes

7.1.1.) Minibus taxi-type service

7.1.1.1. DENNEBOOM STATION MAIN TAXI RANK (Origin), Pretorius & Van Der Waldt (Pretorius & Van Der Waldt) (Destination) - GPTSH(MALLDTA)2002(1001MY1000L800056748)FROM DENNEBOOM STATION MAIN TAXI RANK, LOAD, TURN LEFT INTO MASAKHANE ROAD, PROCEED STRAIGHT INTO WATLOO ROAD, TURN RIGHT INTO PRETORIA STREET, PROCEED TO SILVERTON, OFFLOAD AND LOAD, PROCEED STRAIGHT INTO CHURCH STREET, OFFLOAD AND LOAD, PROCEED AND TURN RIGHT INTO VAN DER WALT STREET, OFFLOAD AND LOAD.

RETURN ROUTE: FROM PRETORIA VAN DER WALT STREET INFORMAL TAXI, LOAD, TURN RIGHT INTO BOOM STREET, TURN RIGHT INTO PRINSLOO STREET, PROCEED AND TURN LEFT INTO CHURCH STREET,...PROCEED USING THE SAME ROUTE BACK TO DENNEBOOM STATION MAIN TAXI RANK.

7.1.1.2. DENNEBOOM STATION MAIN TAXI RANK (Origin), BELLE OMBRE MAIN TAXI RANK (Destination) -GPTSH(MALLDTA)2001.A1(1001MY1001R900056746)FROM DENNEBOOM STATION MAIN TAXI RANK, LOAD, TURN LEFT INTO TSAMAYA ROAD, PROCEED INTO STORMVOEL ROAD, PROCEED TO WATLOO STATION, OFFLOAD AND LOAD, PROCEED TO EERSTERUS STATION, OFFLOAD AND LOAD, PROCEED TO EASTLY SHOPPING CENTER, OFFLOAD AND LOAD, PROCEED AND TURN LEFT INTO C.R SWART AVENUE, PROCEED

INTO MICHEAL BRINK STREET, PROCEED TO VILLERIA, DROP OFF AN DLOAD, PROCEED TO GEZINA, DROP OFF AND LOAD, PROCEED AND TURN LEFT INTO HF VERWOERD 9TH AVENUE, DROP OFF AND LOAD, TURN RIGHT INTO DOCTOR SAVAGE ROAD, PROCEED TO HF VERWOERD HOSPITAL, DROP OFF AND LOAD, PROCEED AND TURN RIGHT INTO BLOED STREET, PROCEED TO PRINSLOO TAXI RANK, OFFLOA, PROCEED AND TURN RIGHT INTO JERUSALEM STREET, PROCEED AND TURN RIGHT INTO BOOM STREET, OFFLOAD, PROCEED TO MARABASTAD/BELLE OMBRE MAIN TAXI RANK, OFFLOAD AND LOAD,

RETURN ROUTE:

FROM MARABASTAD/BELLE OMBRE MAIN TAXI RANK, LOAD, TURN LEFT INTO BOOM STREET, TURN LEFT INTO VOORTEKKER ROAD, PROCEED AND TURN RIGHT INTO FREDERIKA STREET, OFFLOAD AND LOAD, TURN RIGHT INTO FRATES STRET, PROCEED AND TURN LEFT INTO MICHAEL BRINK STREET, OFFLOAD AND LOAD,...CONTINUE USING SAME ROUTE AS TAKEN WHEN COMING TO BELLE OMBRE, ALL THE WAY BACK TO DENNEBOOM STATIO MAIN TAXI RANK.

- 7.1.1.3. DENNEBOOM STATION MAIN TAXI RANK (Origin), BELLE OMBRE MAIN TAXI RANK (Destination) -GPTSH(MALLDTA)2001(1001MY1001R900056743)FROM DENNEBOOM STATION MAIN TAXI RANK, LOAD, TURN LEFT INTO TSAMAYA ROAD, PROCEED INTO STORMVOEL ROAD, PROCEED TO WATLOO STATION, OFFLOAD AND LOAD, PROCEED TO EERSTERUS STATION, OFFLOAD AND LOAD, PROCEED TO EASTLY SHOPPING CENTER, OFFLOAD AND LOAD, PROCEED AND TURN LEFT INTO C.R SWART AVENUE, PROCEED TO KILNER PARK SHOPPING CENTER, OFFLOAD AND LOAD, PROCEED AND TURN RIGHT INTO SOUTPANSBERG ROAD, OFFLOAD AND LOAD, PROCEED TO QUEENSWOOD SHOPPING CENTER, OFFLOAD AND LOAD, PROCEED TO RIETEN DALE OLD AGE HOSPITAL, OFFLOAD AND LOAD, PROCEED STRAIGHT INTO DOCTOR SAVAGE ROAD, TURN RIGHT INTO BLOED STREET, PROCEED TO BLOED STREET TAXI RANK, OFFLOAD, PROCEED AND TURN RIGHT INTO JERUSALEM STREET, OFFLOAD, TURN RIGHT INTO BOOM STREET, OFFLOAD, PROCEED TO MARABASTAD/BELLE OMBRE MAIN TAXI RANK, OFFLOAD AND LOAD, RETURN BACK USING THE SAME ROUTE.
- 7.1.1.4. DENNEBOOM STATION MAIN TAXI RANK (Origin), MAMELODI DENNEBOOM TAXI RANK (Destination) -GPTSH(MALLDTA)2003(1001MY1001KB00056749)FROM DENNEBOOM TAXI RANK LOAD AND PROCEED AND TURN RIGHT INTO TSAMAYA, PROCEED AND TURN RIGHT INTO BUFFERZONE SECTION, OFFLOAD AND LOAD, PROCEED TO IKAGENG SECTION, OFFLOAD AND LOAD, PROCEED TO EXTENTION 6, OFFLOAD AND LOAD ALL THE WAY, PROCEED TO EXTENTION 5, OFFLOAD AND LOAD.

RETURN ROUTE, FROM EXTENTION 5 TO DENNEBOOOM, FROM EXTENTION FIVE LOAD, RETURN USING THE SAME ROUTE, LOADING AND OFFLOADNG ALL THE WAY.

7.1.1.5. DENNEBOOM STATION MAIN TAXI RANK (Origin), MAMELODI DENNEBOOM TAXI RANK (Destination) -GPTSH(MALLDTA)2004(1001MY1001KB00056750)FROM DENNEBOOM TAXI RANK , LOAD AND TURN RIGHT INTO TSAMAYA ROAD , OFFLOAD AND LOAD , PROCEED TO MAHUBE VALLEY , TURN RIGHT INTO BOKAMOSO ROAD , OFFLOAD AND LOAD , PROCEED AND TURN RIGHT INTO HECTOR PETERSON STREET , OFFLOAD AND LOAD , PROCEED AND TURN LEFT INTO TSAMAYA ROAD , OFFLOADN AND LOAD ALONG THE WAY ,AND TURN LEFT INTO DENNEBOOM TAXI RANK , OFFLOAD AND LOAD.

RETURN USING SAME ROUTE

7.1.1.6. DENNEBOOM STATION MAIN TAXI RANK (Origin), MACHIDING MAIN TAXI RANK* (Destination) -GPTSH(MALLDTA)2006.INP(1001MY10021Q00056755)FROM DENNEBOOM STATION MAIN TAXI RANK, LOAD, TURN RIGHT INTO TSAMAYA ROAD, TURN LEFT INTO HANS STRYDOM ROAD, PROCEED STRAIGHT INTO R573, PROCEED AND TURN RIGHT INTO MOLOTO ROAD, PROCEED AND PASS KWA MHLANGA, PROCEED AND TURN RIGHT INTO DENILTON TAXI RANK, OFFLOAD ONLY, PROCEED AND TURN RIGHT INTO MOLOTO ROAD, PROCEED AND TURN LEFT INTO MACHIDING ROAD, PROCEED AND TURN RIGHT INTO MOLOTO ROAD, RIGHT INTO DENILTON TAXI RANK, OFFLOAD ONLY, PROCEED AND TURN RIGHT INTO MACHIDING MAIN TAXI RANK, OFFLOAD AND LOAD.

RETURN BACK USING SAME ROUTE:

7.1.1.7. DENNEBOOM STATION MAIN TAXI RANK (Origin), KWANDEBELE – KWA MHLANGA MAIN TAXI RANK* (Destination) - GPTSH(MALLDTA)2007.INP(1001MY10021R00056758)FROM DENNEBOOM STATION MAIN TAXI RANK, LOAD, TURN RIGHT INTO TSAMAYA ROAD, PROCEED AND TURN LEFT INTO HANS STRYDOM ROAD, PROCEED STRAIGHT R573, PROCEED AND TURN RIGHT INTO MOLOTO ROAD, PROCEED AND TURN LEFT INTO KWA MHLANGA TAXI RANK, OFFLOAD AND LOAD.

RETURN BACK USING SAME ROUTE.

7.1.1.8. DENNEBOOM STATION MAIN TAXI RANK (Origin), FALBANK MAIN TAXI RANK* (Destination) -GPTSH(MALLDTA)2008.INP(1001MY10021S00056759)FROM DENNEBOOM STATION MAIN TAXI RANK, LOAD,

TURN RIGHT INTO TSAMAYA ROAD, PROCEED AND TURN LEFT INTO HANS STRYDOM STREET, PROCEED STRAIGHT INTO R573, PROCEED AND TURN RIGHT INTO MOLOTO ROAD, PROCEED TO MOLOTO VILLAGE, OFFLOAD, PROCEED AND TURN INTO R568, PROCEED AND TURN LEFT INTO VALBANK ROAD, PROCEED AND TURN RIGHT INTO VALBANK MAIN TAXI RANK. OFFLOAD AND LOAD.

RETURN BACK USING SAME ROUTE

7.1.1.9. DENNEBOOM STATION MAIN TAXI RANK (Origin), BRONKHORSPRUIT MAIN TAXI RANK (Destination) -GPTSH(MALLDTA)2010.INP(1001MY10020800056761)FROM DENNEBOOM STATION MAIN TAXI RANK, LOAD, TURN LEFT INTO MASAKHANE ROAD, PROCEED STRAIGHT INTO WATLOO ROAD, TURN LEFT INTO CHURCH STREET, PROCEED SILVERTON, PROCEED INTO PRETORIA STREET, LOAD, PROCEED AND TURN LEFT INTO KRUGER STREET, PROCEED AND TURN RIGHT INTO BRONKHOSPRUIT MAIN TAXI RANK, OFFLAOD AND LOAD,

RETURN USING THE SAME ROUTE.

- 7.1.1.1 DENNEBOOM STATION MAIN TAXI RANK (Origin), MAMELODI DENNEBOOM TAXI RANK (Destination) -GPTSH(MALLDTA)2005(1001MY1001KB00056751)FROM DENNEBOOM TAXI RANK TURN RIGHT INTO TSAMAYA ROAD, PROCEED AND TURN RIGHT INTO SHILOVANE STREET, PROCEED AND TURN LEFT INTO HANS STRYDOM STREET, PROCEED AND TURN RIGHT INTO HECTOR PETERSON, PROCEED AND PASS PHASE 5 SECTION, PROCEED TO SECTION 11, OFFLOAD AND LOAD, PROCEED TO SECTION EXTENTION 22, OFFLOAD AND LOAD AFTER TRAFFIC CIRCLE MAKE A U-TURN INTO HECTOR PETERSON AND RETURN USING THE SAME ROUTE.
- 7.1.1.1 MAMELODI DENNEBOOM TAXI RANK (Origin), Akasia (Northern Pretoria) (Destination) -GPTSH(MALLDTA)2012(1001KB1201GG00170129)MAMELODI TO WONDERPARK FROM MAMELODI EAST TAXI RANK(MAHUBE) TURN RIGHT INTO HANS STRYDJOM, TURN LEFT INTO BAVIAANSPOORT WEG, PROCEED INTO ZAMBESI DRIVE, PROCEED PASS KOLONADE SHOPPING COMPLEX OFFLOADING, PROCEED PASS SINOVILLE. OFFLOAD AND PROCEED PASS WONDERBOOM STATION, OFFLOAD AND TURN LEFT INTO GERITZ MARITZ STREET, PROCEED AND TURN LEFT INTO BRITS ROAD, PROCEED AND TURN RIGHT INTO WONDERPARK SHOPPING CENTRE. OFFLOAD AND LOAD, RETURN BACK TO MAMELODI EAST (MAHUBE) TAXI RANK USING THE SAME ROUTE.
- 7.1.1.1 DENNEBOOM STATION MAIN TAXI RANK (Origin), Monsterloos (Greater Groblersdal Rural) (Destination) -GPTSH(MALLDTA)2011(1001MY520B5S10170127)FROM DENNEBOOM TAXI RANK VIA TSAMAYA ROAD, TURN LEFT AT HANS STRYDJOM ROAD, PROCEED AND JOIN R573 ROAD, TURN RIGHT AT MOLOTO ROAD, PROCEED STRAIGHT PAST KWAMHLANGA, TURN RIGHT AT MOTETI ROAD PAST PHILADELPHIA HOSPITAL. TURN LEFT AT R25 ROAD, PROCEED RIGHT AT R33 ROAD AND PROCEED PAST GROBLERSOAL THROUGH JAN VAN RIEBECK STREET, TURN LEFT AT MOTETEMA ROAD, PROCEED PAST MOTETEMA, PROCEED PAST TAFELKOP, TURN RIGHT AT R759 ROAD PROCEED AND GET INTO MONSERLUS TAXI RANK, OFFLOAD AND LOAD RETURN BACK TO DENNEBOOM TAXI RANK USING THE SAME ROUTE.

7.1.1.1 MAMELODI DENNEBOOM TAXI RANK (Origin), Daveyton Square (Daveyton Square) (Destination) -GPTSH(MALLDTA) 2113(1001KB1000P610195630)From Mahube Maxcity Taxi Rank turn left into M8 proceed to Hans Strydom (Solomon Mahlangu) M10 road load and offload, pass Vista University load and offload proceed to Nellmaphius load and offload proceed to Trade Centre Six Fountains load and offload , proceed turn left into Graham road M6 (Onbekend), proceed pass Silverlakes offload and turn into R25 load and offload , proceed pass Wellbekend Police Station load and offload, turn left into R50 Delmas road proceed and turn right into Hollfontein road proceed into Ethwathwa proceed into Esselen street load and offload, proceed into the Circle turn left and proceed into SquareTaxi Rank load and offload using the same route back to Mamelodi Maxcity Taxi Rank. On return:From Square Mall Taxi Rank turn right into Esselen street straight to the Circle Jan Heald street proceed straight to Kingsway road and turn right into Pretoria R51, proceed straight into M44 Bronkhorspruit road and turn left into Pamona M32, proceed straight into R24 and turn right, proceed into R21 to N1 North, proceed into N4 East ramp,

Pamona M32, proceed straight into R24 and turn right, proceed into R21 to N1 North, proceed into N4 East ramp, proceed into Watermeyer off ramp North, proceed straight into Watloo road over Masakhane Bridge into Tsamaya turn right into Denneboom Taxi Rank load and offload, proceed into Tsamaya turn right and proceed to Mahube Maxcity Taxi Rank, turn back using the same route to Daveyton Square Taxi Rank.

From Square Mall Taxi Rank turn right into Esselen street straight to the Circle Jan Heald street proceed straight to Kingsway road and turn right straight to Springs road R51 turn right into M44 Bronkhorspruit road, turn left into M32 Pamona road, proceed into R23 and proceed into R21 to N1 North, proceed into Stormvoel offramp, proceed and turn right into Stormvoel road, proceed into baviaanspoort and turn left and proceed turn right into Eastlynn Satelite Taxi rank load and offload, proceed into Stormvoel road proceed load and offload pass Eersterust load and offload, proceed into Denlyn Satelite Taxi Rank load and offload, proceed into Tsamaya road turn right into Denneboom Taxi Rank load and offload, proceed to Mahube Maxcity Taxi Rank.

7.1.1.1 MAHUBE VALLEY (MAMELODI EAST) (Origin), CENTURION CBD MAIN TAXI RANK (Destination) -GPTSH(MALLDTA)2114(1000PR1001U900195631)From Mahube Maxcity Taxi Rank turn left to Hans Strydjom Road proceed turn left into Hector Peterson Avenue proceed to Lusaka at Trafic Circle on Konyane Street offload and load and get back to Hector Peterson Road proceed into Hector Peterson Avenue proceed past Kgarara Avenue on the left proceed past Tepanyeko Avenue on the right proceed pick - up at corner at Tshukudu street next to Victory General Dealer proceed past Meetsee – A – Bophelo Primary School on the right proceed past Benjamin Seema street proceed past Maswanganye street proceed past Benjamin Seema street on the right proceed Shubane Street on the left past Napasadi Street on the right proceed past the clinic on the left past Ndwandwa Street on the right past Rev. Smith Street on the right turn left into Hans Strydjom proceed past Shilovane Street proceed past Mohwelere street / Hintercand Avenue and Vista University Campus on the right proceed past Hartherland Landfill Road on the left proceed past Nellmapuis on the right proceed past Alwyn street on the right proceed past Pretoria road (104) proceed and turn right into the N4 Pretoria highway past Gateway industrial park on the right proceed to Simon Vermooten drive off- ramp on the left past Rousseau road off - ramp on the left past Watermeyer street off -ramp on the left proceed past CSIR on the left and turn left into the (N1) Johannesburg proceed past the King highway bridge proceed past Meiring Nause (M6) off - ramp on the laft proceed past Lynnwood road off- ramp on the left past Garsfontein road bridge (M10) proceed past Rigel Avenue off-ramp on the left proceed past OR Tambo International Airport (21) proceed at (M18) Botha Avenue. From (N1) Johannesburg South proceed on (M18) Botha Avenue and turn right into Alexandra roads proceed past Jean Avenue proceed past Agri company offices on the right offload and load proceed and turn left into john Vooster Drive (M17) proceed past the engine garage on the right proceed past the highveld Spar shopping centre on the right offload and load proceed past Golf Estate on the left offload and load proceed past Golf Estate on the left offload and load past Damelin College on the right on the right and proceed past Nellmapius Raod and turn right into South downs Mall drop off and load proceed and back with John Vooster Drive (M17) to the CBD Taxi Rank, Centurion Drop Off. RETURN JOURNEY

Pick- up from the CBD Taxi Rank in Centurion turn right into Lechen Avenue and turn right into South Street past Continental Tyres and Tiger Wheel and tyre and turn right into Heuwel Street proceed and turn left into John Vooster Drive 0(M17) proceed past the Centurion gate Mall and turn left into (N1) Polokwane Highway and proceed in the same route in reverse and drop – off Lusaka at the Traffic Circle on Kenyana street.

- 7.1.1.1 DENNEBOOM/MAMELODI EAST TAXI RANK (Origin), DENNEBOOM/MAMELODI MAIN TAXI RANK (Destination) -GPTSH(MALLDTA)2115(1001QA1001P900195634)Dennboom into Tsamaya road and turn left and proceed into Stormvoel road proceed and pass Eersterus load and offload and proceed straight to East Lynn load and offload and proceed into Traffic Circle turn right into Fry Street proceed and turn left into Benswart Street proceed into Cordonia street offload and load proceed into Waverley Mall load and offload turn left into Heritzog proceed into Frates road and turn left load and offload proceed into Benswart Street turn right load and offload proceed into Voortrekker road load and offload proceed into Lavender road pass Wonderboom Junction load and offload proceed into Fred Nicholson Street load and offload proceed pass Eugen Marais Hospital load and offload proceed cross Voortrekker road load and offload turn right into Hendrick Verwoed Drive proceed and turn left into Benswart road load and offload proceed and turn left into Stormvoel road load and offload proceed pass EastLynn load and offload pass Eersterus load and offload proceed into Denneboom.
- 7.1.1.1 MAHUBE VALLEY (MAMELODI EAST) (Origin), Akasia (Northern Pretoria) (Destination) -GPTSH(MALLDTA)2012A1(1000PR1201GG00195633)From Mamelodi East Taxi Rank (Mahube) turn left into Tsamaya Drive proceed at Balebogeng turn right into Cross Street proceed turn left into Ledwaba street proceed turn left into Sibande street proceed turn left into Tsomo Street proceed at the Traffic Circle turn left into Shabangu Street proceed at Maseko temporary allocated Taxi Rank load and turn right into Pitje Street proceed at Traffic Circle turn left into Sekhukhune Street proceed at Traffic Circle turn right into Kubone Street proceed at Traffic Circle turn left into Maphalla Street proceed at Traffic Circle load and turn left into Denneboom Drive proceed turn right at Stormvoel Road proceed turn right Jan Cotzee Street proceed at Spar Shopping Centre offload proceed at Baviaan Road turn right proceed turn left into Zambezi Drive using our original Road to Akasia and back.
- 7.1.1.1 DENNEBOOM STATION MAIN TAXI RANK (Origin), CENTURION CBD MAIN TAXI RANK (Destination) -GPTSH(MALLDTA)2117(1001MY1001U900195637)From DenneboomTaxi rank turn left into Tsamaya Road proceed at Masakhane Bridge ¡V turn left into Watloo road proceed and join Watermeyer road, turn right into N4 highway proceed and turn left into N1 Johannesburg highway ¡V proceed until John Vorster Drive offramp ¡V proceed until Lenchen Avenue North ¡V turn right and turn left into Centurion Taxi Rank and return (Back to Denneboom) turn into South street and turn left into Hendrick Verwoed (R25)street change into John Vorster drive Witbank and proceed / turn left into Watermeyer road ¡V change into Watloo road and turn left into Zasm road into Denneboom Taxi Rank. fæ ALTENATIVE ROAD FROM DENNEBOOM TO CENTURION TAXI RANK

From Denneboom Taxi rank turn left to Tsamaya road, proceed straight to Sternvoort Road iV turn left into Petrolium road, proceed, turn right to Watloo Road, turn left into Pretoria Road proceed and turn right into Hans Strydjom road iV proceed straight and join Delmas road join Littleton road iV turn right into Centurion Taxi rank iV offload and load turn right into Botha street, again go back to Denneboom Taxi Rank in Mamelodi using the same route. fæ ALTENATIVE ROAD FROM CENTURION TO DENNEBOOM TAXI RANK

Turn left into Botha Ave, proceed turn right into M10, left into Sunderland Ridge, proceed to M10 Garsfontein, proceed pass R21, proceed pass M29 proceed pass M57, proceed pass M50 Delmas Road, proceed pass M33 into Lynwood Ridge, proceed pass M30 into Menlyn proceed pass Gildah Street proceed pass S. T. Barnard Road proceed pass M11 Atterbury Road proceed pass M6 Onbekend Road, proceed pass Silverlake, proceed to Circle pass over N4 Witbank Highway turn into Pretoria Road, proceed turn left into Simon Vermoeten Road ¡V proceed into Watlooo Road and turn

into right into Tsamaya Road into Denneboom Taxi Rank.

- 7.1.1.1 Eerste Fabrieke (Eerste Fabrieke Station) (Origin), NELLMAPIUS MAIN TAXI RANK (Destination) -GPTSH(MALLDTA)2116(1000PP1001Q900195635)EERSTE FABRIEKE TAXI RANK TO LUSAKA VIA NELLMAPUIS From Eerste Fabrieke Taxi rank proceed turn left into Alwyn Street load and offload proceed into Traffic circle load and offload turn left into Hanstrydom road load and offload proceed turn right into Hatherley road load and offload proceed into Hatherley Cemetry and surrounding sections (Areas) load and offload turn and return back to Hanstrydom turn right proceed load and offload proceed turn right into Mohwelere Street load and offload proceed turn right to Hanstrydom proceed load and offload into Mahube Valley Maxcity proceed to StoffelPark load and offload return using the same route to Eerste Fabrieke Station.
- 7.2.) Current List of Routes
- 7.2.1.) Minibus taxi-type service
- 7.2.1.1. DENNEBOOM STATION MAIN TAXI RANK (Origin), MAMELODI DENNEBOOM TAXI RANK (Destination) -GPTSH(MALLDTA)2005(1001MY1001KB00056751)FROM DENNEBOOM TAXI RANK TURN RIGHT INTO TSAMAYA ROAD, PROCEED AND TURN RIGHT INTO SHILOVANE STREET, PROCEED AND TURN LEFT INTO HANS STRYDOM STREET, PROCEED AND TURN RIGHT INTO HECTOR PETERSON, PROCEED AND PASS PHASE 5 SECTION, PROCEED TO SECTION 11, OFFLOAD AND LOAD, PROCEED TO SECTION EXTENTION 22, OFFLOAD AND LOAD AFTER TRAFFIC CIRCLE MAKE A U-TURN INTO HECTOR PETERSON AND RETURN USING THE SAME ROUTE.
- 7.2.1.2. DENNEBOOM STATION MAIN TAXI RANK (Origin), MAMELODI DENNEBOOM TAXI RANK (Destination) -GPTSH(MALLDTA)2004(1001MY1001KB00056750)FROM DENNEBOOM TAXI RANK , LOAD AND TURN RIGHT INTO TSAMAYA ROAD , OFFLOAD AND LOAD , PROCEED TO MAHUBE VALLEY , TURN RIGHT INTO BOKAMOSO ROAD , OFFLOAD AND LOAD , PROCEED AND TURN RIGHT INTO HECTOR PETERSON STREET , OFFLOAD AND LOAD , PROCEED AND TURN LEFT INTO TSAMAYA ROAD , OFFLOADN AND LOAD ALONG THE WAY ,AND TURN LEFT INTO DENNEBOOM TAXI RANK , OFFLOAD AND LOAD.

RETURN USING SAME ROUTE

7.2.1.3. DENNEBOOM STATION MAIN TAXI RANK (Origin), MAMELODI DENNEBOOM TAXI RANK (Destination) -GPTSH(MALLDTA)2003(1001MY1001KB00056749)FROM DENNEBOOM TAXI RANK LOAD AND PROCEED AND TURN RIGHT INTO TSAMAYA, PROCEED AND TURN RIGHT INTO BUFFERZONE SECTION, OFFLOAD AND LOAD, PROCEED TO IKAGENG SECTION, OFFLOAD AND LOAD, PROCEED TO EXTENTION 6, OFFLOAD AND LOAD ALL THE WAY, PROCEED TO EXTENTION 5, OFFLOAD AND LOAD.

RETURN ROUTE, FROM EXTENTION 5 TO DENNEBOOOM, FROM EXTENTION FIVE LOAD, RETURN USING THE SAME ROUTE, LOADING AND OFFLOADNG ALL THE WAY.

- 7.2.1.4. DENNEBOOM STATION MAIN TAXI RANK (Origin), BELLE OMBRE MAIN TAXI RANK (Destination) -GPTSH(MALLDTA)2001(1001MY1001R900056743)FROM DENNEBOOM STATION MAIN TAXI RANK, LOAD, TURN LEFT INTO TSAMAYA ROAD, PROCEED INTO STORMVOEL ROAD, PROCEED TO WATLOO STATION, OFFLOAD AND LOAD, PROCEED TO EERSTERUS STATION, OFFLOAD AND LOAD, PROCEED TO EASTLY SHOPPING CENTER, OFFLOAD AND LOAD, PROCEED AND TURN LEFT INTO C.R SWART AVENUE, PROCEED TO KILNER PARK SHOPPING CENTER, OFFLOAD AND LOAD, PROCEED AND TURN RIGHT INTO SOUTPANSBERG ROAD, OFFLOAD AND LOAD, PROCEED TO QUEENSWOOD SHOPPING CENTER, OFFLOAD AND LOAD, PROCEED TO RIETEN DALE OLD AGE HOSPITAL, OFFLOAD AND LOAD, PROCEED STRAIGHT INTO DOCTOR SAVAGE ROAD, TURN RIGHT INTO BLOED STREET, PROCEED TO BLOED STREET TAXI RANK, OFFLOAD, PROCEED AND TURN RIGHT INTO JERUSALEM STREET, OFFLOAD, TURN RIGHT INTO BOOM STREET, OFFLOAD, PROCEED TO MARABASTAD/BELLE OMBRE MAIN TAXI RANK, OFFLOAD AND LOAD, RETURN BACK USING THE SAME ROUTE.
- 7.2.1.5. DENNEBOOM STATION MAIN TAXI RANK (Origin), BELLE OMBRE MAIN TAXI RANK (Destination) -GPTSH(MALLDTA)2001.A1(1001MY1001R900056746)FROM DENNEBOOM STATION MAIN TAXI RANK, LOAD, TURN LEFT INTO TSAMAYA ROAD, PROCEED INTO STORMVOEL ROAD, PROCEED TO WATLOO STATION, OFFLOAD AND LOAD, PROCEED TO EERSTERUS STATION, OFFLOAD AND LOAD, PROCEED TO EASTLY SHOPPING CENTER, OFFLOAD AND LOAD, PROCEED AND TURN LEFT INTO C.R SWART AVENUE, PROCEED INTO MICHEAL BRINK STREET, PROCEED TO VILLERIA, DROP OFF AN DLOAD, PROCEED TO GEZINA, DROP OFF AND LOAD, PROCEED AND TURN LEFT INTO HVERWOERD 9TH AVENUE, DROP OFF AND LOAD, TURN RIGHT INTO DOCTOR SAVAGE ROAD, PROCEED TO HF VERWOERD HOSPITAL, DROP OFF AND LOAD, PROCEED AND TURN RIGHT INTO BLOED STREET, PROCEED TO PRINSLOO TAXI RANK, OFFLOA, PROCEED

AND TURN RIGHT INTO JERUSALEM STREET, PROCEED AND TURN RIGHT INTO BOOM STREET, OFFLOAD, PROCEED TO MARABASTAD/BELLE OMBRE MAIN TAXI RANK, OFFLOAD AND LOAD,

RETURN ROUTE:

FROM MARABASTAD/BELLE OMBRE MAIN TAXI RANK, LOAD, TURN LEFT INTO BOOM STREET, TURN LEFT INTO VOORTEKKER ROAD, PROCEED AND TURN RIGHT INTO FREDERIKA STREET, OFFLOAD AND LOAD, TURN RIGHT INTO FRATES STRET, PROCEED AND TURN LEFT INTO MICHAEL BRINK STREET, OFFLOAD AND LOAD,...CONTINUE USING SAME ROUTE AS TAKEN WHEN COMING TO BELLE OMBRE, ALL THE WAY BACK TO DENNEBOOM STATIO MAIN TAXI RANK.

7.2.1.6. DENNEBOOM STATION MAIN TAXI RANK (Origin), Pretorius & Van Der Waldt (Pretorius & Van Der Waldt) (Destination) - GPTSH(MALLDTA)2002(1001MY1000L800056748)FROM DENNEBOOM STATION MAIN TAXI RANK, LOAD, TURN LEFT INTO MASAKHANE ROAD, PROCEED STRAIGHT INTO WATLOO ROAD, TURN RIGHT INTO PRETORIA STREET, PROCEED TO SILVERTON, OFFLOAD AND LOAD, PROCEED STRAIGHT INTO CHURCH STREET, OFFLOAD AND LOAD, PROCEED AND TURN RIGHT INTO VAN DER WALT STREET, OFFLOAD AND LOAD.

RETURN ROUTE:

FROM PRETORIA VAN DER WALT STREET INFORMAL TAXI, LOAD, TURN RIGHT INTO BOOM STREET, TURN RIGHT INTO PRINSLOO STREET, PROCEED AND TURN LEFT INTO CHURCH STREET,...PROCEED USING THE SAME ROUTE BACK TO DENNEBOOM STATION MAIN TAXI RANK.

1) AOGPGP012748	1 2) KHEHLA PATRICK ZULU 6105155860	00 8 # 208/212 JEPPE AND VONWEILIG STREET,	
4		VONWEILIG, JOHANNESBURG, 2001 ERASMUS	
		AKASIA TAXI ASSOCIATION	
not available	New OL	5) 1 x 15 (Seating)	
6)		Gazette Number: GPGTSHW913 (16 Jul 2019)	

7.1.) Proposed List of Routes

7.1.1.) Minibus taxi-type service

7.1.1.1. ERASMUS MAIN TAXI RANK (Origin), PRETORIA MARABASTAD STATION MAIN TAXI RANK (Destination) -GPTSH(EATA)1102(1001QJ1001QC00168184)FROM ERASMUS MAIN TAXI RANK, LOAD, TURN RIGHT INTO M20, TURN LEFT INTO SEKOKO ROAD, PROCEED AND TURN LEFT INTO M17, TURN LEFT INTO BLOCK TT, PROCEED THROUGH EXTENTIONS 2,3 & 4, TURN LEFT INTO M20. PROCEED STRAIGHT AND CROSS R566 INTERSECTION, PROCEED AND INTO DOREEN AVENUE, TURN LEFT INTO DAN DE WET NEL ROAD, TURN LEFT INTO GERT MARITZ STREET, PROCEED AND TURN RIGHT KOOS DE LA REY STREET, TURN LEFT INTO RACHEL DE BEER STREET, TURN RIGHT INTO PAUL KRUGER STREET, PROCEED AND TURN RIGHT INTO DF MALAN ROAD, TURN LEFT INOT BOOM STREET, TURN LEFT INTO POTGITER STREET, PROCEED AND ENTER PRETORIA MARABASTAD MAIN TAXI RANK.DROP OFF AND LOAD. PASSENGERS TO BE LOADED AND OFFLOADED ALONG THE ROUTE.

RETURN ROUTE:

FROM PRETORIA MARABASTAD MAIN TAXI RANK, LOAD, TURN LEFT INTO BOOM STREET, TURN LEFT INTO PAUL KRUGER STREET, PROCEED AND TURN LEFT INTO RACHEL DE BEER STREET, TURN LEFT INTO BRITS ROAD, TURN RIGHT INTO DOREEN AVENUE, PROCEED STRAIGHT INTO M20, PROCEED AND CROSS M35, PROCEED INTO EXTENTIONS 2 AND 4, PROCEED INTO BLOCK TT, TURN LEFT INTO M17, TURN RIGHT INTO M20, PROCEED AND TURN LEFT INTO ERASMUS MAIN TAXI RANK. DROP OFF AND LOAD PASSENGERS WILL BE PICKED UP ALONG THE ROUTE:

ALTERNATIVE A1

FROM ERASMUS MAIN TAXI RANK, LOAD, TURN RIGHT INTO M20, PROCEED TO ROSSLYN, TURN LEFT INTO R566, TURN RIGHT INTO PAUL KRUGER STREET, TURN LEFT INTO VERMOELEN STREET, TURN LEFT INTO BETRIX STREET, TURN LEFT INTO SOUTPANSBERG STREET, TURN LEFT INTO DOCTOR SAVAGE STREET, TURN RIGHT INTO BLOED STREET, PROCEED AND TURN RIGHT INTO POTGITER, PROCEED AND ENTER INTO PRETORIA MARABASTAD MAIN TAXI RANK. DROP OFF AND LOAD PASSENGERS WILL BE PICKED UP AND DROPPED OFF ALONG THE ROUTE.

RETURN ROUTE:

7.1.1.2. ERASMUS MAIN TAXI RANK (Origin), PRETORIA BLOED STREET MAIN TAXI RANK (Destination) -GPTSH(EATA)1104(1001QJ10010L00168185) FROM ERASMUS MAIN TAXI RANK, LOAD, TURN RIGHT INTO M20, PROCEED AND CROSS M17 INTERSECTION, TURN RIGHT INTO AYANDA SCHOOL ROAD, PROCEED INTO EXTENTIONS 8, 9 AND 10, PROCEED AND TURN

RIGHT INTO M20, TURN LEFT INTO R566, TURN LEFT INTO R80, PROCEED AND TURN LEFT INTO R55, TURN LEFT INTO WILLEM STREET, TURN LEFT INTO CLEREMONT STREET, TURN LEFT INTO MOOT STREET, TURN RIGHT INTO DF MALAN ROAD, TURN LEFT INTO BOOM STREET, TURN RIGHT INTO SCHUBBAT STREET TURN LEFT INTO VERMOELEN STREET, TURN LEFT INTO DU TOIT STREET, TURN LEFT INTO BLOED STREET, PROCEED AND TURN RIGHT INTO PRETORIA BLOED STREET MAIN TAXI RANK. DROP OFF AND LOAD

PASSENGERS WILL BE PICKED UP AND DROPPED OFF ALONG THIS ROUTE EXCEPT ON R80 AND R55 ROADS.

RETURN ROUTE:

FROM PRETORIA BLOED STREET MAIN TAXI RANK, LOAD, TURN RIGHT INTO BLOED STREET, TURN RIGHT INTO PAUL KRUGER STREET, TURN LEFT INTO R566, TURN RIGHT INTO M20, TURN LEFT INTO AYANDA SCHOOL ROAD, TURN LEFT INTO M20, PROCEED AND TURN LEFT INTO ERASMUS MAIN TAXI RANK.

PASSENGERS WILL BE PICKED UP AND DROPPED OFF ALONG THIS ROUTE EXCEPT ON R80 AND R55 ROADS.

ALTERNATIVE RETURN ROUTE:A1

FROM PRETORIA BLOED STREET MAIN TAXI RANK, LOAD, TURN RIGHT INTO BLOED STREET, PROCEED AND TURN RIGHT INTO DF MALAN, TURN LEFT INTO R80, TURN LEFT INTO HEBRON ROAD, PROCEED AND TURN LEFT INTO ERASMUS MAIN TAXI RANK. DROP OFF AND LOAD.

PASSENGERS WILL BE PICKED UP AND DROPPED OFF ALONG THIS ROUTE EXCEPT ON R80 AND R55 ROADS.

- 7.1.1.3. ERASMUS MAIN TAXI RANK (Origin), WONDERBOOM STATION MAIN TAXI RANK (Destination) -GPTSH(EATA)1109(1001QJ1001U300168187)FROM ERASMUS TAXI RANK TURN LEFT INTO M20, PROCEED AND JOIN DOREEN AVENUE IN ROSSLYN AND TURN LEFT INTO R566, TURN RIGHT INTO PAUL KRUGER STREET, TURN LEFT INTO LAVENDER ROAD, PROCEED AND TURN LEFT INTO WONDERBOOM JUNCTION MALL. ALTERNATIVE1: FROM ERASMUS TAXI RANK TURN LEFT INTO M20, PROCEED AND JOIN DOREEN AVENUE, TURN LEFT INTO R566, TURN LEFT INTO LAVENDER ROAD, PROCEED AND TURN RIGHT INTO WONDERBOOM JUNCTION MALL. RETURN ROUTE: FROM WONDERBOOM JUNCTION TURN RIGHT INTO LAVENDER ROAD, TURN RIGHT INTO PAUL KRUGER STREET, PROCEED STRAIGHT AND TURN LEFT INTO R566, TURN RIGHT INTO DOREEN AVENUE, PROCEED STRAIGHT AND TURN LEFT INTO R566, TURN RIGHT INTO DOREEN AVENUE, PROCEED STRAIGHT INTO LAVENDER ROAD AND LEFT INTO R566, TURN LEFT INTO DOREEN AVENUE, PROCEED STRAIGHT AND TURN LEFT INTO M20 AND LEFT INTO R566, TURN LEFT INTO DOREEN AVENUE, PROCEED STRAIGHT AND TURN LEFT INTO M20 AND LEFT INTO R566, TURN LEFT INTO
- 7.1.1.4. ERASMUS MAIN TAXI RANK (Origin), PRETORIA NORTH SHOPPING CENTRE MAIN TAXI RANK (Destination) -GPTSH(EATA)1108(1001QJ1001Q700168188)FROM ERASMUS TAXI RANK TURN LEFT INTO M20, TURN RIGHT INTO DOREEN AVENUE, TURN RIGHT INTO DAN DE WET NEL ROAD, PROCEED AND JOIN ORCHARDS STREET, TURN RIGHT INTO MISPEL AVENUE, PROCEED AND JOIN RAILWAY AVENUE THROUGH EXTENTION 21,22,23,42,43,46,47 AND 48 INTO LONGMORE STREET, TURN LEFT INTO HULTON STREET, TURN RIGHT INTO DOREEN ROAD, TURN LEFT INTO FIRST AVENUERIGHT INTO HEINRICK AVENUE, LEFT INTO R513, PROCEED TO RACHEL DE BEER THROUGH TO KAREN PARK, THERESA PARK TO FLORAUNA INTO PRETORIA NORTH, TURN LEFT INTO KOOS DE LA REY STREET AND LEFT INTO GERRIT MARITZ STREET, PROCEED INTO DAN DE WET NEL ROAD AND RIGHT INTO DOREEN AVENUE, PROCEED INTO M20 AND TURN LEFT INTO ERASMUS TAXI RANK
- 7.1.1.5. ERASMUS MAIN TAXI RANK (Origin), STEVE BIKO HOSPITAL TAXI RANK (Destination) -GPTSH(EATA)1107(1001QJ10024B00168191)FROM ERASMUS TAXI RANK TURN LEFT INTO M20, PROCEED AND TURN LEFT INTO M17, PROCEED STRAIGHT AND TURN LEFT INTO GA-RANKUWA ROAD, PROCEED STRAIGHT AND TURN RIGHT INTO R566, PROCEED AND TURN LEFT INTO M17, TURN LEFT VAN DER HOFF STREET, TURN RIGHT INTO DF MALAN DRIVE, TURN LEFT INTO BOOM STREET, TURN LEFT INTO DR. SAVAGE DRIVE, TURN LEFT INTO VOORTREKKER ROAD, PROCEED INTO STEVE BIKO ACADEMIC HOSPITAL, RETURN BACK THE SAME ROUTE.

ALTERNATIVE1: FROM ERASMUS TAXI RANK TURN LEFT INTO M20, PROCEED AND TURN LEFT INTO R556, TURN RIGHT INTO PAUL KRUGER STREET, TURN LEFT INTO LOUIS TRICHARDT STREET, TURN RIGHT INTO VOORTREKKER STREET AND PROCEED STRAIGHT AND TURN RIGHT INTO STEVE BIKO ACADEMIC HOSPITAL. RETURN ROUTE: FROM STEVE BIKO LOAD, TURN LEFT INTO VOORTREKKER STREET, TURN LEFT INTO LOUIS TRICHARDT STREET, TURN RIGHT INTO PAUL KRUGER, TURN RIGHT INTO R566, TURN RIGHT INTO DOREEN AVENUE AND LEFT INTO M20, LEFT INTO ERASMUS TAXI RANK

7.1.1.6. ERASMUS MAIN TAXI RANK (Origin), Central City(ok) (Central City(ok)) (Destination) -

GPTSH(EATA)1106(1001QJ1000N000168192)FROM ERASMUS TAXI RANK TURN LEFT INTO M20, PROCEED AND TURN LEFT INTO M17, PROCEED STRAIGHT AND TURN LEFT INTO CENTRAL CITY TAXI RANK, ALTERNATIVELY PROCEED FROM M20 TO MANGOPE HIGH-WAY, PROCEED STRAIGHT AND TURN RIGHT AT IPELENG TRAFFIC DEPARTMENT, TURN RIGHT INTO M17, TURN RIGHT INTO CENTRAL CITY TAXI RANK, RETURN BACK THE SAME ROUTE. 7.1.1.7. ERASMUS MAIN TAXI RANK (Origin), Brits Taxi Rank (Destination) -

GPTSH(EATA)1105(1001QJ6000Z810169663)FROM ERASMUS TAXI RANK TURN LEFT INTO M20, PROCEED AND TURN RIGHT INTO M17, TURN RIGHT INTO R566, PROCEED AND TURN LEFT INTO BEHRENS AVENUE, PROCEED STRAIGHT AND TURN LEFT INTO BEHRENS TAXI RANK BRITS

ALTERNATIVE RETURN ROUTE:A1

FROM ERASMUS TAXI RANK TURN LEFT INTO M20, PROCEED STRAIGHT TO MANGOPE, HEBRON, KGABALATSANE, RABOKALA, OSKRAAL, CENTREVILLE TO LETLHABILE, TURN LEFT INTO LETLHABILE NEW ROAD, TURN RIGHT INTO R566, RIGHT INTO R511 AND LEFT INTO PIENAAR STREET, TURN LEFT INTO BEHRENS AVENUE TO BEHRENS TAXI RANK, RETURN BACK THE SAME ROUTE.

7.1.1.8. ROSSLYN MAIN TAXI RANK (Origin), ERASMUS MAIN TAXI RANK (Destination) -GPTSHEATA1101(1001Q610011Q00052225)FROM ROSSLYN TAXI RANK, LOAD TURN LEFT INTO PIET PRETORIUS STREET, PROCEED AND TURN LEFT INTO M20, PROCEED AND CROSS M17, PROCEED AND TURN LEFT INTO ERUSMUS TAXI RANK. DROP OFF AND LOAD PICK UP AND DROP OFF ALONG THE ROUTE.

RETURN ROUTE:

FROM ERASMUS TAXI RANK, LOAD, TIRN RIGHT INTO M20, PROCEED AND CROSS M17, PROCEED AND TURN RIGHT INTO KITSHOF STREET, TURN LEFT INTO PIET RAUTEMBACH STREET, TURN LEFT INTO R566, TURN RIGHT INTO HAARDE MULLER STREET, TURN RIGHT INTO WILLIAM HOY STREET, TURN LEFT INTO HENDRIEK VAN DER BIJL STREET, TURN LEFT INTO HENDRIEK VAN ECK STREET, TURN RIGHT INTO HAARDE MULLER STREET, MAKE A U-TURN AT ROSSLYN STATION, BACK ONTO HAARDE MULLER STREET, TURN LEFT INTO HENDRIEK VAN ECK STREET, MAKE A U-TURN AT ROSSLYN STATION, BACK ONTO HAARDE MULLER STREET, TURN LEFT INTO HENDRIEK VAN ECK STREET, TURN STREET, PROCEED STRAIGHT AND TURN RIGHT INTO ERNEST OPPENHEIMER STREET, TURN RIGHT INTO R566, PROCEED AND TURN LEFT INTO M20, TURN RIGHT INTO FRED OTTO STREET, MAKE A U-TURN AT AKASIA STATION AND REJOIN FRED OTTO STREET, TURN LEFT INTO DEVAAL STREET, PROCEED UNTIL YOU ENTER ROSSLYN TAXI RANK. DROP OFF AND LOAD PICK UP AND DROP OFF ALONG THE ROUTE

7.1.1.9. ERASMUS MAIN TAXI RANK (Origin), ROSSLYN MAIN TAXI RANK (Destination) -

GPTSHEATA1103(10011Q1001Q600052226)FROM ERASMUS TAXÌ RANK, LOAD, TURN RIGHT INTO M20, PROCEED AND CROSS M17, PROCEED AND TURN RIGHT INTO KITSHOF STREET, TURN LEFT INTO PIET RAUTEMBACH STREET, TURN LEFT INTO R566, TURN RIGHT INTO HAARDE MULLER STREET, TURN RIGHT INTO WILLIAM HOY STREET, TURN LEFT INTO HENDRIEK VAN DER BIJL STREET, TURN LEFT INTO HENDRIEK VAN ECK STREET, TURN RIGHT INTO HAARDE MULLER STREET, MAKE A U-TURN AT ROSSLYN STATION, BACK ONTO HAARDE MULLER STREET, TURN LEFT INTO HENDRIEK VAN ECK STREET, PROCEED STRAIGHT AND TURN RIGHT INTO ERNEST OPPENHEIMER STREET, TURN RIGHT INTO R566, PROCEED AND TURN LEFT INTO M20, TURN RIGHT INTO FRED OTTO STREET, MAKE A U-TURN AT AKASIA STATION AND REJOIN FRED OTTO STREET, TURN LEFT INTO DEVAAL STREET, PROCEED UNTIL YOU ENTER ROSSLYN TAXI RANK. DROP OFF AND LOAD

PICK UP AND DROP OFF ALONG THE ROUTE

RETURN ROUTE:

FROM ROSSLYN TAXI RANK, LOAD, TURN LEFT INTO PIET PRETORIUS STREET, PROCEED AND TURN LEFT INTO M20, PROCEED AND CROSS M17, PROCEED AND TURN LEFT INTO ERUSMUS MAIN TAXI RANK. PICK UP AND DROP OFF PICK UP AND DROP OFF ALONG THE ROUTE

1) AOGPGP0127526 2) P MBOWENI 7909065485083 4	3) 1043 BLOCK NN, SOSHANGUVE, TSHWANE, 0152 MABOPANE WINTERVELDT KLIPGAT TAXI ASSOCIATION
4) not available New OL	5) 1 x 15 (Seating)
6)	Gazette Number: GPGTSHW913 (16 Jul 2019)
7.1.) Proposed List of Routes	
7.1.1.) Minibus taxi-type service	
 7.1.1.1. Mabopane railway Station Taxi Rank(Brits) (Origin), K GPTSH(MAWIKTA)4503(1000ZC12062N00152893)M From Mabopane railway station taxi rank through C ALTERNATIVE From Mabopane railway station taxi rank through Ipele klipgat and back 	Abopane railway Station taxi rank(Brits) Klipgat(Brits rural)
7.1.1.2. Mabopane railway Station Taxi Rank(Brits) (Origin), W GPTSH(MAWIKTA)4505(1000ZC12056F10153016)F	Vinterveldt Ward11 (Winterveld) (Destination) - rom Mabopane railway taxi rank through Makgatho,Flats,Nkuna, 148

Checkers to Makaunyane and back. ALTERNATIVE 1 From Mabopane railway taxi rank through Manamelong School,Pinkies,Seloane,Mabitsela,Phalane,Slovo and back ALTERNATIVE 2 From Mabopane railway station taxi rank through Jakalas,Maloka,Nonyane and back ALTERNATIVE 3 From Mabopane railway station taxi rank through Cosmos,Boekenhout office,turn right at Anglican church straight to winterveldt,Beirut,Slovo,Lebanon,Block U through malathleng to Terminus and back. 7.1.1.3. MABOPANE STATION MAIN TAXI RANK (Origin), Brits Taxi Rank (Destination) -

- GPTSH(PSTA)4502(1001T91000Z810152754)From Mabopane Railway Station taxi rank through M17 Turn left into Rosslyn road turn right into Brits road to Brits taxi rank. ALTERNATIVE ROUTE From Mabopane railway station through Morula Sun,Hebron,Garankuwa through zone 16 Ramogodi turn right into Brits road to Brits Taxi rank and back.
- 7.1.1.4. MABOPANE STATION MAIN TAXI RANK (Origin), Mahikeng Taxi Rank (Destination) -

GPTSH(MAWIKTA)4504(1001T96000YX10152755)From Mabopane railway station through M17,turn left into Rosslyn road at Garankuwa T junction, turn right into brits road, turn left into haartebees road turn right into Bakwena Platinum Mine highway through Rusternburg,Swartruggens,Zeerust to Mafikeng taxi Rank and Back. ALTERNATIVE ROUTE

From Mabopane railway station through M17 turn left into rosslyn road at Garankuwa T junction,turn right into Brits road,hartebeest road,bakwena Platinum highway,turn left into old rusternburg road,rex road,turn left into derby road,right into koster road through lichternburg,rooigrond to Mafikeng taxi rank and back.

7.1.1.5. MABOPANE STATION MAIN TAXI RANK (Origin), BLOED STREET TAXI RANK (Destination) -

GPTSH(MAWIKTA)4506(1001T91001O500279076)Mabopane railway Station Taxi Rank(Brits) Bloed Street Taxi Rank(Pretoria)From various parts of Winterveldt and Mabopane through Sun valley,M17 into Ruth First into R80 Mabopane Highway joinWellen street,Claremont street to Moot street, DF Malan street,Schubart street,Vermuelen street.DU Toit street,Beatrix street,Bloed street to Bloed street taxi rank and back. ALTERNATIVE 1

From Mabopane to Pretoria through Sun valley,M17 into Ruth First join Bremmer street into Wellen street connecting Claremont street to Moot street,DF Malan street into Bloed street to Bloed street Taxi Rank and back. ALTERNATIVE 2

From mabopane through onderstepoort Pretoria north into DF Malan, Boom street, and ries street, du toit street into bloed street to bloed street taxi rank.

ALTERNATIVE 3

From Mabopane through onderstepoort into DF Malan, Boom street, paul kruger street, and ries street, du doit street into bloed street to bloed street taxi rank and back.

5) 1 x 15 (Seating)

3) 1275 BLOCK MM, SOSHANGUVE, PRETORIA, 0152

Zwanani Marabastad Taxi Association

Gazette Number: GPGTSHW913 (16 Jul 2019)

1) AOGPGP0127526 2)	SL NKOSI 8511215544089
7	

4) not available New OL

6)

7.1.) Proposed List of Routes

7.1.1.) Minibus taxi-type service

7.1.1.1. OLIVENHOUTBOSCH TAXI RANK (Origin), PRETORIA(MARABASTAD/BELLE OMBRE) MAIN TAXI RANK (Destination) - GPTSHZMTA3801(1000JQ1001N400052233)FROM OLIVENHOUTBOSCH TEMPORARY TAXI RANK,LOAD, PROCEED TO BOHLALE STREET, TURN RIGHT INTO NALEDI STREET, TURN LEFT INTO LEGONG STREET, TURN RIGHT INTO NALEDI, TURN LEFT INTO BOHLALE STREET, PROCEED BACK TO OLIVENHOUTBOSCH TEMPORARY TAXI RANK, TURN RIGHT INTO R55, OFFLOAD AND LOAD, PROCEED STRAIGHT AND TURN LEFT INTO LOGNER STREET, TURN RIGHT INTO JOHAN, AVENUE, TURN RIGHT INTO MIMOSA STREET, LOAD AND OFF LOAD, PROCEED AND TURN RIGHT INTO R55, OFFLOAD AND LOAD, PROCEED STRAIGHT AND PASS LADIUM, TURN RIGHT INTO M2 EAST, TURN LEFT INTO BUITEKANT STREET, RIGHT INTO SOUTER STREET, PROCEED STRAIGHT INTO SCHOEMAN STREET, OFFLOAD AND LOAD, TURN LEFT INTO VANDERWALT STREET, TURN LEFT INTO BLOED STREET, OFFLOAD AND LOAD, TURN RIGHT INTO BLOED STREET, TURN RIGHT INTO POTGOITER AND PRCOCEED INTO BELLE OMBRE/MARABASTAD TAXI RANK, OFF LOAD AND LOAD.

RETURN TRIP:

FROM BELLE OMBRE/MAARABATAD TAXI RANK, LOAD, PROCEED STRAIGH INTO SCHURBERT STREET, TURN RIGHT INTO M2 WEST, PROCEED AND TURN LEFT INTO MITCHELL STREET, OFFLOAD AND LOAD, PROCEED AND TURN LEFT INTO R55, PROCEED AND TURN RIGHT INTO MIMOSA STREET, TURN LEFT JOHAN AVENUE, OFF LOAD AND LOAD, TURN LEFT INTO LOCHNER STREET, OFFLOAD AND LOAD, AND TURN RIGHT INTO R55, OFFLOAD AND LOAD, PROCEED AND TURN RIGHT INTO SAAMRAND STREET, PROCEED AND ENTER OLIVENHOUTBOSCH TEMPORARY TAXI RANK.

7.1.1.2. PRETORIA(MARABASTAD/BELLE OMBRE) MAIN TAXI RANK (Origin), WIERDAPARK MAIN TAXI RANK (Destination) - GPTSHZMTA3802(1001N41000JZ00052234)FROM BELLE OMBRE /MARABASTAD TAXI RANK, LOAD, PROCEED INTO SCHUBERT STREET, PROCED AND TURN LEFT INTO R101, OFFLOAD AND LOAD, PROCEED AND TURN RIGHT INTO R114, LOAD AND OFF LOAD, TURN LEFT INTO WILLEM BOTHA STREET, TURN INTO RUIMTE STREET, OFF LOAD ONLY, TURN LEFT INTO CHRIS HOUGAARD STREET, TRUN RIGHT SUSAN STREET, TURN LEFT INTO THUINS VAN NIEKERK STREET, PROCEED STRAIGHT LOAD AND OFF LOAD, TURN RIGHT INTO ROOIHUISKRAAL ROAD, OFF LOAD AND LOAD, TURN LEFT INTO REDDENBURG STREET, OFF LOAD AND LOAD, PROCEED STRAIGHT INTO LENCHEN STREET, TURN LEFT INTO ROOIHUISKRAAL ROAD, TURN RIGHT INTO RUIMTE STREET, PROCEED STRAIGHT AND ENTER WIEDAPARK MAIN TAXI RANK, OFF LOAD AND LOAD.

RETURN TRIP:

FROM WIERDAPARK MAIN TAXI RANK, LOAD, TURN RIGHT INTO RUIMTE STREET, LEFT INTO WILLEM BOTHA STREET, TURN RIGHT INTO R114, TURN LEFT R101, OFFLOAD AND LOAD, PROCEED STRAIGHTAND TURN LEFT INTO GULFOSS STREET, RIGHT INTO WIENDELA STREET, LEFT INTO BERENITIA STREET, TURN RIGHT INTO F. JORD STREET, PROCEED AND TURN RIGHT INTO M24, PROCEED AND TURN LEFT INTO R101, PROCEED INTO POTGITER STREET, TURN RIGHT INTO JACOB MAER STREET, TURN LEFT INTO WANDERWALT STREET, OFF LOAD ONLY, TURN LEFT INTO BLOED STREET, PROCEED STRAIGHT AND TURN RIGHT INTO JERUSALEM STREET, TURN RIGHT INTO BOOM STREET, TURN LEFT INTO POTGIETER STREET, PROCEED AND ENTER BELLE OMBRE/MARABASTAD TAXI RANK, OFF LOAD AND LOAD.

7.1.1.3. PRETORIA(MARABASTAD/BELLE OMBRE) MAIN TAXI RANK (Origin), ROOIHUISKRAAL TEMPORARY RANK (Destination) - GPTSHZMTA3803(1001N41205MA00052235)FROM BELLE OMBRE TAXI RANK, LOAD, PROCEED AND ENTER INTO SCHUBERT STREET, PROCEED AND TURN RIGHT INTO N14, PROCEED STRAIGHT AND TURN RIGHT INTO LITTLETEN ROAD,LOAD AND OFF LOAD, TURN LEFT INTO R101, PROCEED LOAD AND OFF LOAD, TURN RIGHT INTO UITSIG STREET, TURN LEFT INTO MARABOE STREET, TURN RIGHT INTO HOFSANGER STREET, TURN RIGHT INTO KESTREN STREET, TURN LEFT INTO SEDRICK STREET, TURN LEFT INTO ROOIHUISKRAAL ROAD, TURN RIGHT INTO BOTHRILL STREET, TURN LEFT INTO SEDRICK STREET, LEFT OVER RIGHT INTO BRADLEY STREET, TURN INTO CROSSLEY STREET, TURN LEFT KATZ STREET, LEFT INTO PORTER STREET, TURN RIGHT INTO BECKER STREET, TURN RIGHT INTO BEDFORD STREET, TURN RIGHT INTO PANORAMA STREET, LOAD AND OFF LOAD , PROCEED STRAIGHT BACK TO ROOIHUISKRAAL TEMPORAY RANK OFF LOAD AND LOAD.

RETURN TRIP:

FROM ROOIHUISKRAALTEMPORAY RANK, TURN RIGHT INTO KESTREL STREET, TURN LEFT INTO HOFSANGER STREET, TURN LEFT INTO MARABOE STREET, TURN RIGHT INTO UITSIG STREET, TURN LEFT INTO R101, LOAD AND OFF LOAD, PROCEED STRAIGHTAND TURN RIGHT INTO LITTLETEN ROAD, TURN LEFT INTO N14, PROCEED INTO POTGIETER STREET, PROCEED AND TURGHT RIGHT INTO STRUBEN STREET, TURN LEFT INTO VANDERWLT STREET, OFF LOAD AND LOAD, TURN LEFT INTO BLOED STREET, TURN RIGHT INTO JERUSALEM STREET, TURN RIGHT INTO BOOM STREET, TURN LEFT INO POTGIETER STREET, PROCEED AND ENTER BELLE OMBRE/ MARABASTAD TAXI RANK OFF LOAD AND LOAD.

7.1.1.4. OLIVENHOUTBOSCH TAXI RANK (Origin), CENTURION MAIN TAXI RANK (Destination) -GPTSHZMTA3804(1000JQ1001PY00052236)FROM OLIVENHOUTBOSCH TEMPORARY TAXI RANK, LOAD, TURN RIGHT INTO R55, TURN RIGHT INTO N14, PROCEED STRAIGHT AND TURN LEFT INTO JOHN VORSTER DRIVE OFF LOAD AND LOAD, TURN RIGHT INTO LENCHEN STREET, TURN LEFT INTO SOUTH STREET, PROCEED AND ENTER CENTURION TAXI RANK, OFF LOAD AND LOAD.

RETURN TRIP:

FROM CENTURION TAXI RANK, LOAD AND TURN RIGHT INTO SOUTH STREET, TURN RIGHT INTO AKERBOOM STREET, TURN LEFT INTO JOHN VOSTER STREET, TURN RIGHT INTO KRUGERSDORP HIGHWAY, PROCEED AND TURN LEFT INTO R55, TURN LEFT INTO SAAMRAAND STREET, PROCEED AND ENTER OLIVENHOUTBOSCH TEMPORAY TAXI RANK, OFF LOAD AND LOAD.

7.1.1.5. OLIVENHOUTBOSCH TAXI RANK (Origin), CENTURION MAIN TAXI RANK (Destination) -GPTSHZMTA3804A1(1000JQ1001PY00052237)ALTERNATIVE ROUTE: FROM OLIVENHOUTBOSCH TEMPORARY TAXI RANK, LOAD, TURN RIGHT INTO R55, TURN RIGHT INTO LOCHNER STREET, TURN RIGHT INTO BARD STREET, LEFT R114, RIGHT INTO CHRIS HOGAARD STREET, LEFT INTO RUIMTE STREET, LOAD AND OFF LOAD, TURN RIGHT INTO WILLEM BOTHA STREET, TURN LEFT INTO HENDRIEK VERWOED STREET, PROCEED AND TURN RIGHT INTO JOHN VOSTER DRIVE, TURN LESFT INTO LOCCHEN STREET, TURN LEFT INTO SOUTH STREET AND ENTER THE CENTURION TAXI RANK, LOAD AND OFF LOAD.

RETURN ROUTE:

FROM CENTURION MAIN TAXI RANK, LOAD, TURN LEFT INTO LANCHEN STREET, TURN LEFT INTO SOUTH STREET, TURN LEFT INTO HENDRIEK VERWOERD STREET, OFFLOAD AND LOAD, TURN RIGTH INTO WILLEM BOTHA STREET, OFFLOAD AND LOAD, TURN LEFT INTO RUIMTE STREET, OFFLOAD AND LOAD, TURN RIGHT INTO CHRIS HOUGARD STREET, TURN LEFT INTO R114, OFFLOAD AND LOAD, TURN LEFT INTO R55, OFFLOAD AND LOAD, TURN LET INTO SAAMRAND STREET, PROCEED AND TURN LEFT INTO OLIVENHOUTSBOSCH MAIN TAXI RANK.

- 7.1.1.6. PRETORIA(MARABASTAD/BELLE OMBRE) MAIN TAXI RANK (Origin), KNOEPIESLANGTE K52 TEMPORARY RANK (Destination) - GPTSHZMTA3805(1001N41001PA00052238)FROM BELLE OMBRE TAXI RANK, LOAD, PROCEED AND ENTER INTO SCHUBERT STREET,PROCEED AND ENTER R101, PROCEED AND TURN RIGHT INTO M10, TURN LEFT INTO R55, TURN RIGHT INTO MIMOSA, PROCEED STRAIGHT AND TURN RIGHT INTO K52, OFF LOAD AND LOAD. RETURN USING THE SAME ROUTE
- 7.1.1.7. PRETORIA(MARABASTAD/BELLE OMBRE) MAIN TAXI RANK (Origin), VOORTREKKERHOOGTE TEMPORARY TAXI RANK (Destination) - GPTSHZMTA3806(1001N41000K800052239)FROM BELLE OMBRE TAXI RANK, LOAD, TURN LEFT INTO BOOM STREET, TURN RIGHT INTO PRINSLOO STREET, TURN RIGHT INTO PRETORIUS STREET,LOAD AND OFF LOAD, TURN LEFT INTO SCHUBERT STREET, PROCEED INTO R101, TURN RIGHT INTO ROGER DYASON STREET, PROCEED INTO VOORTREKKER ROAD, TURN RIGHT INTO HENDRICK POTGITIER STREET, TURN LEFT INTO ALBERT STREET, TURN RIGHT INTO TOBIAS STREET, TURN LEFT INTO JAN WOLMARANS STREET, TURN RIGHT INTO TOBIAS STREET, TURN RIGHT INTO ALBERT STREET, TURN RIGHT INTO ALBERT STREET, TURN LEFT INTO ANDRIES PIETORIOUS STREET, TURN RIGHT INTO VOORTREKKER ROAD, OFFLOAD AND LOAD, TURN LEFT INTO M24, PROCEED STRAIGHT AND ENTER VOORTREKKERHOOGTE TEMPORARY TAXI RANK, OFF LOAD AND LOAD. RETURN USING THE SAME ROUTE.
- 7.1.1.8. PRETORIA(MARABASTAD/BELLE OMBRE) MAIN TAXI RANK (Origin), THE REEDS INFORMAL TAXI RANK (Destination) GPTSHZMTA3807(1001N41001KL00052240)FROM BELLE OMBER MAIN TAXI RANK, LOAD, PROCEED AND TURN RIGHT INTO MOGAL STREET, TURN LEFT INTO COWIE STREET, TURN LEFT INTO STREUBEN STREET, TURN RIGHT INTO SCHUBART STREET, PROCEED INTO R101, OFFLOAD AND LOAD, TURN RIGHT INTO M10, OFFLOAD AND LOAD, TURN LEFT INTO WILLEM BOTHA STREET, OFFLOAD AND LOAD, TURN RIGHT INTO R114, OFFLOAD AND LOAD, TURN LEFT INTO ROOIHUISKRAAL ROAD, PROCEED STRAIGHT AND TURN LEFT INTO HENDRIEK VERWOERD STREET, TURN RIGHT INTO R101, OFFLOAD AND LOAD, TURN RIGHT INTO R114, OFFLOAD AND LOAD, TURN RIGHT INTO R114, OFFLOAD AND LOAD, TURN RIGHT INTO R114, OFFLOAD AND LOAD, TURN RIGHT INTO R001HUISKRAAL ROAD, PROCEED STRAIGHT AND TURN LEFT INTO HENDRIEK VERWOERD STREET, TURN RIGHT INTO THEUNS VAN NIEKERK, OFFLOAD AND LOAD, TURN RIGHT INTO ESCOURT STREET, OFFLOAD AND LOAD, TURN RIGHT INTO R101, OFFLOAD AND LOAD, TURN RIGHT INTO PANORAMA STREET, OFFLOAD AND LOAD, TURN LEFT INTO ROOIHUIKRAAL ROAD, OFFLOAD AND LOAD, TURN RIGHT INTO PANORAMA STREET, OFFLOAD AND LOAD, TURN LEFT INTO NAIL STREET, TURN RIGHT INTO JAN ELLIS STREET, OFFLOAD AND LOAD, TURN LEFT INTO NAIL STREET, TURN RIGHT INTO JAN ELLIS STREET, OFFLOAD AND LOAD, TURN LEFT INTO PANORAMA STREET, PROCEED AND TURN LEFT INTO PANORAMA STREET, PROCEED TO THE REEDS INFORMAL TAXI RANK, OFFLOAD AND LOAD.

RETURN ROUTE: PROCEED WITH THE SAME ROUTE ON RETURN UNTIL R101, FROM THERE PROCEED STRAIGHT INTO POTGIETER STREET, PROCEED STRAIGHT AND ENTER BELLE OMBRE MAIN TAXI RANK, OFFLOAD AND LOAD.

1) AOGPGP0127528 2) S.P MAHLANGU 5904205485087	 P O BOX 24596, INNESDALE, GEZINA, 0121 Menlyn
2	Taxi Association
4) not available New OL	5) 1 x 15 (Seating)
6)	Gazette Number: GPGTSHW913 (16 Jul 2019)

7.1.) Proposed List of Routes

- 7.1.1.) Minibus taxi-type service
- 7.1.1.1. BELLE OMBRE MAIN TAXI RANK (Origin), WILLOWS SHOPPING COMPLEX INFORMAL TAXI RANK (Destination) -GPTSH(MEPTA)2301(1001R91001R300058565)FROM BELLE OMBRE STATION MAINTAXI RANK, LOAD; PROCEED INTO PRINSLOO STREET SUB-RANK, PROCEED WITH PRINSLOO STREET, TURN LEFT INTO SCHOEMAN STREET, JOIN PARK STREET, LOAD AND OFF-LOAD, PROCEED WITH PARK STREET INTO BURNETT STREET OR TURN RIGHT INTO KIRKNESS STREET, LOAD AND OFF-LOAD, TURN LEFT INTO LYNWOOD STREET, LOAD AND OFF-LOAD, PROCEED WITH LYNWOOD ROAD, TURN RIGHT INTO SIMON VERMOOTEN STREET, TURN RIGHT INTO ROSSOUW STREET OR PROCEED STRAIGHT WITH LYNWOOD ROAD TO WAPADRAND.

THE SAME ROUTE BACK TO BELLE-OMBRE. USING SKINNER STREET, TURN RIGHT INTO VAN DER WALT STREET. PROCEED AND TURN LEFT INTO BLOED STREET. PROCEED INTO JERUSALEM STREET. TURN RIGHT INTO BOOM STREET AND TURN LEFT INTO POTGIETER STREET; PROCEED INTO BELLE-OMBRE STATION MAIN TAXI RANK.

7.1.1.2. LYNWOODRIDGE SHOPPING CENTRE TAXI RANK (TEMPORARY ALLOCATED RANK) (Origin), BELLE OMBRE MAIN TAXI RANK (Destination) - GPTSHBOTA0601(1000MH1001KK00052437)FROM LYNWOODRIDGE SHOPPING

CENTRE MAIN TAXI RANK, LOAD, TURN LEFT INTO KERKNESS STREET, PROCEED AND TURN LEFT INTO FRESIA STREET, TURN LEFT INTO JACOSON DRIVE, TURN RIGHT INTO LYNWOOD ROAD, PROCEED STRAIGHT, OFFLOAD AND LOAD UNTIL EASTWOOD STREET, TURN RIGHT AND LEFT INTO PARK STREET, OFFLOAD AND LOAD, PROCEED AND TURN LEFT INTO NELSON MANDELA DRIVE, PROCEED UNTIL WALKER STREET, TURN RIGHT INTO VANDER WALT STREET, (EXCHANGE PASSENGERS), PROCEED STRAIGHT UNTIL BLOED STREET, OFFLOAD AND LOAD, OTHER PROCEED LEFT WITH VISAGIE STREET, AND TURN RIGHT INTO POTGIETER STREET, TURN LEFT INTO BLOED STREET, TUR NRIGHT INTO JERUSALEM STREET, OFFLOAD AND LOAD, TURN RIGHT INTO BOOM STREET, PROCEED STRAIGHT AND TURN LEFT INTO POTGIETER STREET, PROCEED AND ENTER BELLE OMBRE TAXI RANK,OFFLOAD AND LOAD.

RETURN ROUTE:

FROM BELLE OMBRE MAIN TAXI RANK, LOAD, TURN LEFT INTO BOOM STREET, PROCEED INTO SCHUBAART STREET, LEFT INTO STREUBEN STREET, LOAD, TURN RIGHT INTO DU TOIT STREET, TURN RIGHT INTO NELSON MANDELA DRIVE, PROCEED AND TURN LEFT INTO SCHOEMAN STREET, TURN RIGHT INTO PARK STREET, OFFLOAD AND LOAD, TURN RIGHT INTO BONNET STREET, OFFLOAD AND LOAD, PROCEED AND TURN RIGHT INTO DUNKELD STREET, OFFLOAD AND LOAD, TURN RIGHT INTO MINN LEFT INTO LYNWOOD ROAD, OFFLOAD AND LOAD, PROCEED AND TURN RIGHT INTO M11, TURN LEFT INTO M10, TURN LEFT INTO M6 LYNWOOD ROAD, OFFLOAD AND LOAD, TURN RIGHT INTO JACOBSON DRIVE, TURN RIGHT INTO FRESSIA AND ENTER LYNWOOD SHOPPING CENTRE MAIN TAXI RANK. DROP OFF AND LOAD.

7.1.1.3. LYNWOODRIDGE SHOPPING CENTRE TAXI RANK (TEMPORARY ALLOCATED RANK) (Origin), BOSCHKOP TEMPORARY ALLOCATED TAXI RANK (Destination) - GPTSHBOTA0602(1000MH1000MI00052438)FROM LYNWOOD TEMPORARY ALLOCATED TAXI RANK, LOAD, TURN LEFT TO FREESIE STREET, TURN LEFT INTO JACKOBSON DRIVE, TURN LEFT INTO M6 (LYNNWOOD ROAD), PROCEED STRAIGHT TO ZWAVESPORT, OFFLOAD AND LOAD ALONG THE WAY, PROCEED STRAIGHT TO TIEGERPOORT PLOTS, OFFLOAD AND LOAD, PROCEED AND TURN RIGHT INTO R25, TURN LEFT INTO GTA SHOPPING CENTRE, OFFLOAD AND LOAD,

RETURN ROUTE.

FROM BOSCHKOP TEMPORARY ALLOCATED TAXI RANK, LOAD, PROCEED INTO R25, TURN LEFT TO R515, PROCEED AND TURN LEFT INTO R631, OFFLOAD AND LOAD, PROCEED TO TIERGERPOORT PLOTS, OFFLOAD AND LOAD, PROCEED STRAIGHT TO ZWAVESPORT, OFFLOAD AND LOAD, PROCEED STRAIGHT TO BOSCHKOP POLICE STATION, OFFLOAD AND LOAD, PROCEED STRAIGHT TO MOOIPLAAS, OFFLOAD AND LOAD, PROCEED STRAIGHT TO M6 WAPADRAND, OFFLOAD AND LOAD, PROCEED STRAIGHT TO LYNNWOOD SHOPPING CENTRE, OFFLOAD AND LOAD.

7.1.1.4. LYNNWOOD TEMPORARY ALLOCATED RANK (Origin), MOOIKLOOF TEMPORARY ALLOCATED TAXI RANK (Destination) - GPTSHBOTA0603(1000MH1001MC00052439)FROM LYNNWOOD TEMPORARY ALLOCATED TAXI RANK, LOAD, TURN LEFT INTO FRASIEER STREET, TURN LEFT INTO JACKOBSON DRIVE, TURN LEFT INTO M6 LYNNWOOD ROAD, OFFLOAD AND LOAD, TURN RIGHT INTO M10 (HANS STRYDOM ROAD), OFFLOAD AND LOAD, PROCEED AND TURN LEFT INTO M11, OFFLOAD AND LOAD, PROCEED TO MOOIKLOOF, OFFLOAD AND LOAD. RETURN ROUTE

FROM MOOIKLOOF JOIN M11, PRECEDE STRAIGHT INTO M6 (LYNNWOOD ROAD), OFFLOAD AND ROAD, PROCEED AND TURN RIGHT INTO LYNNWOOD SHOPPING CENTRE.

7.1.1.5. LYNWOODRIDGE SHOPPING CENTRE TAXI RANK (TEMPORARY ALLOCATED RANK) (Origin), SILVERLAKE TEMPORARY ALLOCATED TAXI RANK (Destination) - GPTSHBOTA0604(1000MH1001PS00052440)FROM LYNNWOOD SHOPPING CENTER TEMPORARY ALLOCATED TAXI RANK, LOAD, TURN LEFT INTO FRASIEER STREET, TURN LEFT INTO JACOBSON DRIVE, TURN LEFT INTO M6, OFFLOAD ONLY, TURN LEFT INTO SIMON VERMOOTEN, OFFLOAD AND LOAD, PROCEED AND TURN RIGHT INTO FURROW WEG, OFFLOAD AND LOAD, TURN LEFT VERGELEGEN, TURN RIGHT INTO STELLBURG WEG, OFFLOAD AND LAOD, TURN LEFT INTO HANS STRIJDOM, TURN RIGHT INTO VON BACKSTROM PROCEED AND ENTER SILVER LAKES SHOPPING CENTRE, OFFLOAD AND LOAD.

RETURN ROUTE

FROM SILVERLAKES TURN LEFT INTO M10 (HANS STRYDOM), TURN RIGHT INTO STELLEBURG WEG, TURN LEFT INTO VERGELEGEN, TURN RIGHT INTO FURROW WEG, TURN LEFT INTO SIMON VERMOTEN, TURN RIGHT INTO M6 LYNNWOOD ROAD, OFF-LOAD AND LOAD, PROCEED AND TURN RIGHT INTO JACOBSON ROAD, TURN RIGHT INTO FRASIEER STREET, PROCEED INTO LYNNWOOD SHOPPING CENTRE TEMPORARY ALLOCATED TAXI RANK, OFFLOAD AND LOAD.

7.1.1.6. BELLE OMBRE STATION MAIN TAXI RANK (Origin), GASFONTEIN MAIN TAXI RANK (Destination) -GPTSHMEPTA2302(1001RA1001UI00055451)FROM BELLE-OMBRE STATION MAIN TAXI RANK, LOAD, PROCEED INTO SCHUBART STREET, TURN LEFT INTO STRUBEN STREET, PROCEED AND TURN RIGHT INTO PRINSLOO

STREET SUB-RANK, PROCEED WITH PRINSLOO STREET AND TURN LEFT INTO SCHOEMAN STREET, JOIN PARK STREET, LOAD AND OFF-LOAD, TURN RIGHT INTO KIRKNNESS STREET, LOAD AND OFF-LOAD, TURN LEFT INTO LYNWOOD ROAD, LOAD AND OFF-LOAD, PROCEED WITH LYNWOOD ROAD AND TURN RIGHT INTO GLENWOOD, ROAD LOAD AND OFF-LOAD, JOIN JACQUELINE ROAD AND PROCEED TO GARSFONTEIN EXTENSION 10 TAXI RANK, DROP OFF AND LOAD.

RETURN USING SAME ROUTE.

7.1.1.7. BELLE OMBRE STATION MAIN TAXI RANK (Origin), FARIE GLEN MAIN TAXI RANK (Destination) -GPTSHMEPTA2303(1001RA1001UJ00055453)FROM BELLE-OMBRE STATION MAIN TAXI RANK, LOAD, PROCEED INTO SCHUBART STREET, TURN LEFT INTO STRUBEN STREET, PROCEED AND TURN RIGHT INTO PRINSLOO STREET SUB-RANK, PROCEED WITH PRINSLOO STREET AND TURN LEFT INTO SCHOEMAN STREET, JOIN PARK STREET, LOAD AND OFF-LOAD, TURN RIGHT INTO KIRKNNESS STREET, LOAD AND OFF-LOAD, TURN LEFT INTO LYNWOOD ROAD, LOAD AND OFF-LOAD, PROCEED WITH LYNWOOD ROAD AND TURN RIGHT INTO ATTERBURY ROAD, OFFLOAD AND LOAD, TURN LEFT INTO CLIFFENDALE ROAD, PROCEED TO OLD FARM ROAD, TURN RIGHT INTO OBERON STREET, LOAD AND OFF-LOAD, TURN LEFT INTO ATTERBURY ROAD, LOAD AND OFF-LOAD, TURN RIGHT INTO HANS STRYDOM DRIVE. PROCEED AND TURN RIGHT INTO ATTEBURY ROAD, SAME ROUTE OPPOSITE TO BELLE-OMBRE

USING THE SAME ROUTE UP TO SKINNER STREET. PROCEED WITH SKINNER STREET AND TURN RIGHT INTO VAN DER WALT STREET. PROCEED AND TURN LEFT INTO BLOED STREET. PROCEED AND TURN LEFT INTO JERUSALEM STREET. PROCEED AND TURN RIGHT INTO BOOM STREET. PROCEED AND TURN LEFT INTO BELLE-OMBRE STATION MAIN TAXI RANK.

7.1.1.8. BELLE OMBRE STATION MAIN TAXI RANK (Origin), CONSTANTIA PARK TAXI RANK (Destination) -GPTSHMEPTA2304(1001RA1001UK00055454)FROM BELLE-OMBRE STATION MAIN TAXI RANK, LOAD, PROCEED INTO SCHUBART STREET, TURN LEFT INTO STRUBEN STREET, PROCEED AND TURN RIGHT INTO TO PRINSLOO STREET SUB-RANK, PROCEED WITH PRINSLOO STREET, TURN LEFT INTO RISSIK STREET, LOAD AND OFF-LOAD, PROCEED WITH RISSIK STREET INTO WALKER STREET, LOAD AND OFF-LOAD, PROCEED TO CHARLES STREET, TURN RIGHT INTO FERHESEN STREET, LOAD AND OFF-LOAD AT BROOKLYN SQUARE, JOIN WATERKLOOF ROAD AND TURN LEFT INTO ALBERT STREET, TURN RIGHT INTO DELY ROAD, LOAD AND OFF-LOAD, PROCEED TO LOIS STREET AND TURN LEFT INTO ROSSLYN STREET, LOAD AND OFF-LOAD, TURN RIGHT AT GEN-LOUIS BOTHA DRIVE, TURN LEFT INTO ISSISMUTS STREET, LOAD AND OFF-LOAD, TURN LEFT INTO GARSFONTEIN ROAD, PROCEED TO DELY ROAD, ENTER CONSTANTIA PARK TAXI RANK, OFFLOAD AND LOAD,

FOLLOW THE SAME ROUTE BACK TO BELLE-OMBRE VIA VAN DER WALT STREET, TURN LEFT INTO BLOED STREET, PROCEED AND JOIN JERUSALEM STREET. PROCEED AND TURN RIGHT INTO BOOM STREET. TURN LEFT INTO POTGIETER STREET, PROCEED INTO BELLE OMBRE STATION MAIN TAXI RANK.

7.1.1.9. BELLE OMBRE STATION MAIN TAXI RANK (Origin), MORELETA PARK TAXI RANK (Destination) -GPTSHMEPTA2305(1001RA1001UL00055456)FROM BELLE-OMBRE STATION MAIN TAXI RANK, LOAD, JOIN SCHUBART STREET, TURN LEFT INTO STRUBEN STREET, PROCEED AND TURN RIGHT INTO TO PRINSLOO STREET SUB-RANK, PROCEED AND TURN LEFT INTO RISSIK STREET, LOAD AND OFF-LOAD PROCEED TO WALKER STREET, LOAD AND OFF-LOAD, PROCEED TO CHARLES STREET, LOAD AND OFF-LOAD, TURN RIGHT INTO ATTERBURY ROAD, LOAD AND OFF-LOAD AT MENLYN CENTRE, TURN RIGHT INTO LOIS STREET, TURN LEFT INTO GARSFONTEIN ROAD, LOAD AND OFF-LOAD, TURN RIGHT INTO RUBENSTEIN ROAD, LOAD AND OFF-LOAD, TURN LEFT INTO WEKKER STREET, LOAD AND OFF-LOAD, TURN RIGHT INTO JACQUES STREET, TURN LEFT INTO RUBENSTEIN ROAD, LOAD AND OFF-LOAD, TURN LEFT INTO GARSFONTEIN ROAD, LOAD AND OFF-LOAD, TURN LEFT INTO GEN. LOUIS BOTHA AVENUE, LOAD AND OFF-LOAD, TURN LEFT INTO GARSFONTEIN ROAD, LOAD AND OFF-LOAD, TURN LEFT INTO COIS STREET, TURN LEFT INTO GEN. LOUIS BOTHA AVENUE, LOAD AND OFF-LOAD, TURN LEFT INTO GARSFONTEIN ROAD, LOAD AND OFF-LOAD, TURN LEFT INTO GARSFONTEIN ROAD, TURN RIGHT INTO LOIS STREET, PROCEED INTO GARSFONTEIN ROAD TO MOOIKLOOF RIDGE, LOAD AND OFF-LOAD.

1) AOGPGP012759	3 2) RUDZANI OBERT NETHENGWE	3) 4419 VAN DAM BERG STREET, DANVILLE EXT 16,
9	7510115877087	TSHWANE, 0183 Atteridgeville Saulsville Taxi Owners
		Association
not available	New OL	5) 1 x 15 (Seating)
6)		Gazette Number: GPGTSHW913 (16 Jul 2019)

7.1.) Proposed List of Routes

7.1.1.) Minibus taxi-type service

7.1.1.1. MPHALANE MAIN TAXI RANK (Origin), BLOED STREET RETAIL PARK MAIN TAXI RANK (Destination) -GPTSHASTOA0201(1000K01001Q500052573)FROM MPHALANE MAIN TAXI RANK,LOAD,TURN INTO RIGHT INTO MAUNDE STREET,TURN LEFT INTO HLAHLA STREET,TURN RIGHT INTO MAREKA STREET,JOIN SEISO STREET,TURN RIGHT INTO R104, PROCEED ,DROP OFF AND LOAD,TURN LEFT INTO BOOM STREET,TURN LEFT INTO ANDRIES STREET,TURN RIGHT INTO VERMEULIN STREET,TURN LEFT INTO DU-TOIT STREET, ENTER BLOED STREET RETAIL PARK MAIN TAXI RANK.

RETURN:

FROM PRETORIA RETAIL PARK MAIN TAXI RANK,LOAD,TURN LEFT INTO BLOED STREET,TURN LEFT INTO DF MALAN ROAD,TURN RIGHT INTO R104, DROP OFF AND LOAD,PROCEED STRAIGHT,TURN LEFT INTO SEISO STREET,JOIN MAREKA STREET,TURN LEFT INTO HLAHLA STREET, TURN RIGHT MAUNDE STREET,DROP OFF AND LOAD,PROCEED INTO EXTENTION 6,7,17 DROP OFF ONLY,RETURN BACK TO MPHALANE MAIN TAXI RANK.

7.1.1.2. MPHALANE MAIN TAXI RANK (Origin), BLOED STREET RETAIL PARK MAIN TAXI RANK (Destination) -GPTSHASTOA0201A1(1000K01001Q500052574)ALTERNATIVE:A1

FROM MPHALANE MAIN TAXI RANK, LOAD, TURN RIGHT INTO R104, TURN LEFT INTO PAND ROAD, DROP OFF AND LOAD, PROCEED TO LUITUS TURN RIGHT INTO ARCADIAN, OFFRAMP INTO N4 TO KWAGAA PLAZA, JOIN VOM HAGEN STREET, TURN RIGHT DF MALN, TURN LEFT INTO STRUBEN STREET, TURN RIGHT INTO SHURBAT STREET, TURN LEFT INTO VERMEULIN STREET, TURN LEFT INTO DU-TOIT STREET, ENTER BLOED STREET RETAIL PARK MAIN TAXI RANK.

RETURN:

FROM PRETORIA RETAIL PARK MAIN TAXI RANK,LOAD,TURN LEFT INTO BLOED STREET,TURN LEFT INTO DF MALAN ROAD,TURN LEFT INTO VOM-HAGEN STREET,JOIN N4,OFF-RAMP JOIN ARCADIAN STREET,PROCEED TURN LEFT INTO LAUTUS STREET,PASS LUITUS SECTION JOIN R104,DROP OFF,TURN LEFT INTO MASUPA STREET,ENTRE MPHALANE MAIN TAXI RANK.

7.1.1.3. MPHALANE MAIN TAXI RANK (Origin), VANDERWALT STREET TAXI RANK (Destination) -GPTSHASTOA0202(1000K01000LC00052575)FROM MPHALANE MAIN TAXI RANK,LOAD,TURN RIGHT INTO MAUNDE STREET,TURN LEFT INTO KWAGGA ROAD,TURN RIGHT INTO SOUTER STREET,DROP OFF AND LOAD,JOIN SCHUMAN STREET,DROP OFF ONLY,PROCEED ,TURN LEFT INTO DU-TOIT STREET,DROP OFF,TURN LEFT INTO PRETORIUS STREET,TURN RIGHT INTO WANDER-WALT STREET, WANDER WALT TAXI RANK.

RETURN:

FROM WANDER- WALT MAIN TAXI RANK,LOAD,TURN LEFT INTO PROES STREET,TURN LEFT INTO SCHURBAT STREET,TURN RIGHT INTO SKINNNER STREET, JOIN MICHEL STREET,DROP OFF AND LOAD,TURN LEFT INTO KWAGGA ROAD,DROP OFF AND LOAD,TURN RIHGT INTO MAUNDE STREET,ENTER MPHALANE MAIN TAXI RANK.

ALTERNATIVE RETURN:

FROM WANDER- WALT MAIN TAXI RANK,LOAD,TURN LEFT INTO PROES STREET,RIGHT INTO DF MALAN ROAD TURN LEFT INTO VOM-HAGEN STREET,JOIN N4 PROCEED INTO KWAGGA PLAZAAR,OFF-RAMP AND JOIN ACADIAN STREET,PROCEED INTO KALAFONG HOSPITAL ,DROP OFF ONLY,TURN RIGHT INTO MORWE STREET,TURN LEFT INTO KOMANE STREET,TURN RIGHT INTO RAMUSHU STREET,DROP OFF ONLY,TURN LEFT INTO SEKHU STREET,TURN RIGHT INTO RAMOKGOPA STREET,ENTER MPHALANE MAIN TAXI RANK.

7.1.1.4. ATTERIDGEVILLE MPHALANE MAIN TAXI RANK (Origin), LAUDIUM MAIN TAXI RANK (Destination) -GPTSHASTOA0203(1000JT1001QF00052576)FROM MPHALANE MAIN TAXI RANK,LOAD,TURN RIGHT INTO MAUNDE STREET,PROCEED STRAIGHT INTO ISCOR TAXI RANK DROP ONLY,ALONG THE ROUTE OF DROP OFF AND LOAD,TURN LEFT INTO KWAGA ROAD,TURN RIGHT INTO TRANSORANGE STREET,DROP OFF AND LOAD,TURN LEFT INTO KWAGA ROAD,TURN RIGHT INTO JEWEL STREET,TURN RIGHT INTO TANGERINE STREET,PROCEED STRAIGHT TO 9TH STREET,ENTER LAUDIUM MAIN TAXI RANK.

RETURN:

FROM LAUDIUM MAIN TAXI RANK,LOAD,TURN LEFT INTO JEWEL STREET,PROCEED AND TURN LEFT INTO KWAGA ROAD,TURN LEFT INTO ISCOR TAXI RANK DROP OFF AND LOAD,TURN RIGHT INTO MAUNDE STREET,DROP OFF ONLY,PROCEED AND DROP OFF INTO BRAZAVILLE,EXTENTION 6,DROP OFF ONLY,EXTERNTION 17, PHOMOLONG DROP OFF ONLY,JOIN MAUNDE STREET, ENTER MPHALANE MAIN TAXI RANK.

7.1.1.5. MPHALANE MAIN TAXI RANK (Origin), ISCOR MAIN TAXI RANK (Destination) -GPTSHASTOA0204(1000K01000K900052581)FROM MPHALANE MAIN TAXI RANK, TURN RIGHT INTO MAUNDE STREET, PROCEED STRAIGHT TURN LEFT INTO SEKHU STREET, TURN RIGHT INTO MORWE STREET, TURN LEFT INTO TLOU STREET, TURN RIGHT INTO R104, TURN LEFT INTO CITRON STREET, TURN LEFT INTO

MAKHOSONKE STREET, TURN LEFT INTO RUTH FIRST, JOIN CITRON STREET, TURN LEFT INTO TLOU STREET, TURN RIGHT INTO MORWE STREET, TURN LEFT INTO SEKHU STREET, TUNR LEFT INTO MAUNDE STREET, PROCEED STRAIGHT INTO ISCOR MAIN TAXI RANK, RETURN SAME ROUTE

- 7.1.1.6. ATTERIDGEVILLE MPHALANE MAIN TAXI RANK (Origin), SAUSVILLE STATION MAIN TAXI RANK (Destination) -GPTSHASTOA0205(1000JT1000K100052583)FROM ATTRIDGEVILLE MAIN TAXI RANK,LOAD,TURN LEFT INTO MAUNDE STREET,TURN RIGHT INTO MASUPA STREET,PROCEED STRAIGHT,PASS SAULSVILLE STATION,DROP OFF AND LOAD,TURN RIGHT INTO SEKHU STREET,DROP OFF AND LOAD,TURN RIGHT INTO MAUNDE STREET,ENTRE MPHALANE MAIN TAXI RANK.RETURN BACK USING THE SAME ROUTE
- 7.1.1.7. ATTERIDGEVILLE MPHALANE MAIN TAXI RANK (Origin), SAUSVILLE STATION MAIN TAXI RANK (Destination) -GPSHASTOA0205A1(1000JS1000K100052586)ALTERNATIVE:A1 FROM MPHALANE MAIN TAXI RANK ,LOAD,TURN LEFT INTO MAUNDE STREET,PROCEED STRAIGHT INTO PHOMOLONG SECTION,DROP OFF AND LOAD ,BRAZAVILLE, DROP OFF AND LOAD MABUNDA SECTION,DROP OFF AND LOAD,EXTENTION 17,DROP OFF AND LOAD,SUPERMAKET DROP OFF AND LOAD,TURN LEFT INTO MOJAJI STREET,TURN LEFT INTO TLHAKOLE STREET,TURN RIGHT INTO CHAUKE STREET, PROCEED TURN LEFT INTO MASUPA STREET,PROCEED STRAIGHT INTO SAUSVILLE STATION.RETUN BACK SAME ROUTE. BACK TO MPHALANE MAIN TAXI RANK.
- 7.1.1.8. MPHALANE MAIN TAXI RANK (Origin), KALAFONG HOSPITAL TAXI RANK (Destination) -GPTSHASTOA0206(1000K01000K300052588)FROM MPHALANE MAIN TAXI RANK, ,TURN LEFT INTO MAUNDE STREET,TURN LEFT INTO KHOZA STREET,DROP OFF AND LOAD,PROCEED STRAIGHT TO TECHNICAL,DROP OFF AND LOAD,TURN RIGHT INTO KALAFONG MAIN TAXI RANK,RETURN BACK SAME ROUTE TO MPHALANE MAIN TAXI RANK
- 7.1.1.9. MPHALANE MAIN TAXI RANK (Origin), KALAFONG HOSPITAL TAXI RANK (Destination) -GPTSHASTOA0206A1(1000K01000K300052589)ALTERNATIVE A1: FROM MPHALANE MAIN TAXI RANK,LOAD,TURN RIGHT INTO MAUNDE STREET,DROP OFF AND LOAD,TURN LEFT INTO HLAHLA STREET,TURN RIGHT INTO MAREKA STREET,JOIN SEEISO STREET,DFROP OFF AND LOAD,TURN RIGHT INTO KALAFONG HOSPITAL,DROP OFF AND LOAD,RETURN BACK SAME ROUTE TO MPHALANE MAIN TAXI RANK
- 7.1.1.1 MPHALANE MAIN TAXI RANK (Origin), LAUDIUM MAIN TAXI RANK (Destination) -GPTSHASTOA0207(1000K01001QF00052590)FROM MPHALANE MAIN TAXI RANK,LOAD,TURN INTO RIGHT INTO MAUNDE STREET,DROP OFF AND LOAD,TURN RIGHT INTO KWAGA ROAD,TURN RIGHT INTO SCHURINEBERG STREET,ENTRE LADIUM MAIN TAXI RANK

RETURN:

FROM LAUDIUM MAIN TAXI RANK,LOAD,TURN RIGHT INTO SCHURINEBERG STREET,TURN LEFT INTO KWAGA ROAD,TURN LEFT INTO MAUNDE STREET,DROP OFF AND LOAD,PROCEED INTO EXTENTION 6,7,17,DROP OFF AND LOAD,RETURN BACK TO MPHALANE MAIN TAXI RANK.

- 7.1.1.1 MPHALANE MAIN TAXI RANK (Origin), ATTERIDGEVILLE STATION TAXI RANK (Destination) -GPTSHASTOA0208(1000K01000JT00052592)FROM MPHALANE MAIN TAXI RANK,TURN RIGHT INTO MAUNDE STREET,TURN RIGHT INTO HLAHLA STREER,PROCEED STRAIGHT TURN LEFT INTO LETSWALO STREET,TURN LEFT INTO MADIBA STREET,DROP OFF AND LOAD,TURN RIGHT INTO MAGOMBANE STREET,TURN LEFT INTO MAUNDE STREET,TURN RIGHT INTO HLAHLA STREET,PROCEED STRIAGHT INTO MORWE STREET,TURN RIGHT ENTER ATTRIDGEVILLE STATION,DROP OFF AND LOAD,RETURN BACK SAME ROUTE BACK TO MPHALANE MAIN TAXI RANK.
- 7.1.1.1 MPHALANE MAIN TAXI RANK (Origin), EXTENSION 6,7&17;RAZAVILLE;PHOMOLONG (Destination) -GPTSHASTOA0209(1000K01000GX00052593)FROM MPHALANE MAIN TAXI RANK,TURN LEFT INTO MAUNDE STREET,PROCEED,PASS PHOMOLONG SECTION,DROP OFF AND LOAD,BRAZAVILLE,SUPERMARKET DROP OFF AND LOAD,TURN LEFT INTO MASUPA STREET,TURN RIGHT INTO RAMOKGOPA STREET DROP OFF AND LOAD,TURN LEFT INTO KOMANE STREET,TURN RIGHT INTO MORWE STREET,RETURN BACK SAME ROUTE TO MPHALANE MAIN TAXI RANK.
- 7.1.1.1 MPHALANE MAIN TAXI RANK (Origin), PRETORIA RETAIL PARK MAIN TAXI RANK (Destination) -GPTSHASTOA0210(1000K01001MX00052594)FROM MPHALANE MAIN TAXI RANK,TURN LEFT INTO MASUPA STREET,TURN RIGHT INTO CHURCH STREET (R104),TURN LEFT INTO DF MALAN ROAD,TURN RIGHT INTO BOOM STREET,TURN LEFT INTO MARABASTARD MAIN TAXI RANK,DROP OFF ONLY,TURN RIGHT INTO ANDRIES STREET,TURN LEFT INTO VERMEULIN STREET,TURN LEFT INTO VANDER-WALT MAIN TAXI RANK.

RETURN:

FROM WANDER- WALT MAIN TAXI RANK, LOAD, TURN LEFT INTO PROED STREET, RIGHT INTO DF MALAN

ROAD, OFF-RAMP INTO T.U.T, TURN LEFT INTO VAN-DEMBERG STREET, TURN RIGHT INTO STAATSARTILLERIE STREET, TURN LEFT INTO DUPLESSI STREET, TURN LEFT INTO ALBERTINO STREET, TURN RIGHT INTO MOKEL STREET, TURN LEFT INTO SECHARACHANG STREET, TURN RIGHT INTO N4, OFFRAMP INTO ARCADIAN STREET, TURN LEFT INTO LAUTUS STREET, PROCEED TO LAUTUAS EXTENTION, TURN RIGHT JOIN R104, TURN LEFT INTO MASUPA STREET, TURN RIGHT INTO MAUNDE STREET, JOIN R511, TURN LEFT INTO R512, TURN LEFT INTO R104, PROCEED INTO BROEDERSTROOM TAXI RANK, DROP OFF AND LOAD, PROCEED AND TURN RIGHT INTO MPHALANE MAIN TAXI RANK.

1) AOGPGP0127594 2) S SKHOSANA 9110195214083 5	 17/18 FLAMINGO BUILDING, MAMELODI EAST, TSHWANE, 0122 Mamelodi Local Long Distance Taxi Association
4) not available New OL6)	5) 1 x 15 (Seating) Gazette Number: GPGTSHW913 (16 Jul 2019)

7.1.) Proposed List of Routes

7.1.1.) Minibus taxi-type service

7.1.1.1. DENNEBOOM STATION MAIN TAXI RANK (Origin), Pretorius & Van Der Waldt (Pretorius & Van Der Waldt) (Destination) - GPTSH(MALLDTA)2002(1001MY1000L800056748)FROM DENNEBOOM STATION MAIN TAXI RANK, LOAD, TURN LEFT INTO MASAKHANE ROAD, PROCEED STRAIGHT INTO WATLOO ROAD, TURN RIGHT INTO PRETORIA STREET, PROCEED TO SILVERTON, OFFLOAD AND LOAD, PROCEED STRAIGHT INTO CHURCH STREET, OFFLOAD AND LOAD, PROCEED AND TURN RIGHT INTO VAN DER WALT STREET, OFFLOAD AND LOAD.

RETURN ROUTE:

FROM PRETORIA VAN DER WALT STREET INFORMAL TAXI, LOAD, TURN RIGHT INTO BOOM STREET, TURN RIGHT INTO PRINSLOO STREET, PROCEED AND TURN LEFT INTO CHURCH STREET,...PROCEED USING THE SAME ROUTE BACK TO DENNEBOOM STATION MAIN TAXI RANK.

7.1.1.2. DENNEBOOM STATION MAIN TAXI RANK (Origin), BELLE OMBRE MAIN TAXI RANK (Destination) -GPTSH(MALLDTA)2001.A1(1001MY1001R900056746)FROM DENNEBOOM STATION MAIN TAXI RANK, LOAD, TURN LEFT INTO TSAMAYA ROAD, PROCEED INTO STORMVOEL ROAD, PROCEED TO WATLOO STATION, OFFLOAD AND LOAD, PROCEED TO EERSTERUS STATION, OFFLOAD AND LOAD, PROCEED TO EASTLY SHOPPING CENTER, OFFLOAD AND LOAD, PROCEED AND TURN LEFT INTO C.R SWART AVENUE, PROCEED INTO MICHEAL BRINK STREET, PROCEED TO VILLERIA, DROP OFF AN DLOAD, PROCEED TO GEZINA, DROP OFF AND LOAD, PROCEED AND TURN LEFT INTO HVERWOERD 9TH AVENUE, DROP OFF AND LOAD, TURN RIGHT INTO DOCTOR SAVAGE ROAD, PROCEED TO HF VERWOERD HOSPITAL, DROP OFF AND LOAD, PROCEED AND TURN RIGHT INTO BLOED STREET, PROCEED TO PRINSLOO TAXI RANK, OFFLOAD, PROCEED TO MARABASTAD/BELLE OMBRE MAIN TAXI RANK, OFFLOAD AND LOAD,

RETURN ROUTE:

FROM MARABASTAD/BELLE OMBRE MAIN TAXI RANK, LOAD, TURN LEFT INTO BOOM STREET, TURN LEFT INTO VOORTEKKER ROAD, PROCEED AND TURN RIGHT INTO FREDERIKA STREET, OFFLOAD AND LOAD, TURN RIGHT INTO FRATES STRET, PROCEED AND TURN LEFT INTO MICHAEL BRINK STREET, OFFLOAD AND LOAD,...CONTINUE USING SAME ROUTE AS TAKEN WHEN COMING TO BELLE OMBRE, ALL THE WAY BACK TO DENNEBOOM STATIO MAIN TAXI RANK.

- 7.1.1.3. DENNEBOOM STATION MAIN TAXI RANK (Origin), BELLE OMBRE MAIN TAXI RANK (Destination) -GPTSH(MALLDTA)2001(1001MY1001R900056743)FROM DENNEBOOM STATION MAIN TAXI RANK, LOAD, TURN LEFT INTO TSAMAYA ROAD, PROCEED INTO STORMVOEL ROAD, PROCEED TO WATLOO STATION, OFFLOAD AND LOAD, PROCEED TO EERSTERUS STATION, OFFLOAD AND LOAD, PROCEED TO EASTLY SHOPPING CENTER, OFFLOAD AND LOAD, PROCEED AND TURN LEFT INTO C.R SWART AVENUE, PROCEED TO KILNER PARK SHOPPING CENTER, OFFLOAD AND LOAD, PROCEED AND TURN RIGHT INTO SOUTPANSBERG ROAD, OFFLOAD AND LOAD, PROCEED TO QUEENSWOOD SHOPPING CENTER, OFFLOAD AND LOAD, PROCEED TO RIETEN DALE OLD AGE HOSPITAL, OFFLOAD AND LOAD, PROCEED STRAIGHT INTO DOCTOR SAVAGE ROAD, TURN RIGHT INTO BLOED STREET, PROCEED TO BLOED STREET TAXI RANK, OFFLOAD, PROCEED AND TURN RIGHT INTO JERUSALEM STREET, OFFLOAD, TURN RIGHT INTO BOOM STREET, OFFLOAD, PROCEED TO MARABASTAD/BELLE OMBRE MAIN TAXI RANK, OFFLOAD AND LOAD, RETURN BACK USING THE SAME ROUTE.
- 7.1.1.4. DENNEBOOM STATION MAIN TAXI RANK (Origin), MAMELODI DENNEBOOM TAXI RANK (Destination) -GPTSH(MALLDTA)2003(1001MY1001KB00056749)FROM DENNEBOOM TAXI RANK LOAD AND PROCEED AND TURN RIGHT INTO TSAMAYA, PROCEED AND TURN RIGHT INTO BUFFERZONE SECTION, OFFLOAD AND LOAD,

PROCEED TO IKAGENG SECTION, OFFLOAD AND LOAD, PROCEED TO EXTENTION 6, OFFLOAD AND LOAD ALL THE WAY, PROCEED TO EXTENTION 5, OFFLOAD AND LOAD.

RETURN ROUTE, FROM EXTENTION 5 TO DENNEBOOOM, FROM EXTENTION FIVE LOAD, RETURN USING THE SAME ROUTE, LOADING AND OFFLOADNG ALL THE WAY.

7.1.1.5. DENNEBOOM STATION MAIN TAXI RANK (Origin), MAMELODI DENNEBOOM TAXI RANK (Destination) -GPTSH(MALLDTA)2004(1001MY1001KB00056750)FROM DENNEBOOM TAXI RANK, LOAD AND TURN RIGHT INTO TSAMAYA ROAD, OFFLOAD AND LOAD, PROCEED TO MAHUBE VALLEY, TURN RIGHT INTO BOKAMOSO ROAD, OFFLOAD AND LOAD, PROCEED AND TURN RIGHT INTO HECTOR PETERSON STREET, OFFLOAD AND LOAD, PROCEED AND TURN LEFT INTO TSAMAYA ROAD, OFFLOADN AND LOAD ALONG THE WAY ,AND TURN LEFT INTO DENNEBOOM TAXI RANK, OFFLOAD AND LOAD.

RETURN USING SAME ROUTE

- 7.1.1.6. DENNEBOOM STATION MAIN TAXI RANK (Origin), MAMELODI DENNEBOOM TAXI RANK (Destination) -GPTSH(MALLDTA)2005(1001MY1001KB00056751)FROM DENNEBOOM TAXI RANK TURN RIGHT INTO TSAMAYA ROAD, PROCEED AND TURN RIGHT INTO SHILOVANE STREET, PROCEED AND TURN LEFT INTO HANS STRYDOM STREET, PROCEED AND TURN RIGHT INTO HECTOR PETERSON, PROCEED AND PASS PHASE 5 SECTION, PROCEED TO SECTION 11, OFFLOAD AND LOAD, PROCEED TO SECTION EXTENTION 22, OFFLOAD AND LOAD AFTER TRAFFIC CIRCLE MAKE A U-TURN INTO HECTOR PETERSON AND RETURN USING THE SAME ROUTE.
- 7.1.1.7. DENNEBOOM STATION MAIN TAXI RANK (Origin), MACHIDING MAIN TAXI RANK* (Destination) -GPTSH(MALLDTA)2006.INP(1001MY10021Q00056755)FROM DENNEBOOM STATION MAIN TAXI RANK, LOAD, TURN RIGHT INTO TSAMAYA ROAD, TURN LEFT INTO HANS STRYDOM ROAD, PROCEED STRAIGHT INTO R573, PROCEED AND TURN RIGHT INTO MOLOTO ROAD, PROCEED AND PASS KWA MHLANGA, PROCEED AND TURN RIGHT INTO DENILTON TAXI RANK, OFFLOAD ONLY, PROCEED AND TURN RIGHT INTO MOLOTO ROAD, PROCEED AND TURN LEFT INTO MACHIDING ROAD, PROCEED AND TURN RIGHT INTO MACHIDING MAIN TAXI RANK, OFFLOAD AND LOAD.

RETURN BACK USING SAME ROUTE:

7.1.1.8. DENNEBOOM STATION MAIN TAXI RANK (Origin), KWANDEBELE – KWA MHLANGA MAIN TAXI RANK* (Destination) - GPTSH(MALLDTA)2007.INP(1001MY10021R00056758)FROM DENNEBOOM STATION MAIN TAXI RANK, LOAD, TURN RIGHT INTO TSAMAYA ROAD, PROCEED AND TURN LEFT INTO HANS STRYDOM ROAD, PROCEED STRAIGHT R573, PROCEED AND TURN RIGHT INTO MOLOTO ROAD, PROCEED AND TURN LEFT INTO KWA MHLANGA TAXI RANK, OFFLOAD AND LOAD.

RETURN BACK USING SAME ROUTE.

7.1.1.9. DENNEBOOM STATION MAIN TAXI RANK (Origin), FALBANK MAIN TAXI RANK* (Destination) -GPTSH(MALLDTA)2008.INP(1001MY10021S00056759)FROM DENNEBOOM STATION MAIN TAXI RANK, LOAD, TURN RIGHT INTO TSAMAYA ROAD, PROCEED AND TURN LEFT INTO HANS STRYDOM STREET, PROCEED STRAIGHT INTO R573, PROCEED AND TURN RIGHT INTO MOLOTO ROAD, PROCEED TO MOLOTO VILLAGE, OFFLOAD, PROCEED AND TURN INTO R568, PROCEED AND TURN LEFT INTO VALBANK ROAD, PROCEED AND TURN RIGHT INTO VALBANK MAIN TAXI RANK. OFFLOAD AND LOAD.

RETURN BACK USING SAME ROUTE

7.1.1.1 DENNEBOOM STATION MAIN TAXI RANK (Origin), BRONKHORSPRUIT MAIN TAXI RANK (Destination) -GPTSH(MALLDTA)2010.INP(1001MY10020800056761)FROM DENNEBOOM STATION MAIN TAXI RANK, LOAD, TURN LEFT INTO MASAKHANE ROAD, PROCEED STRAIGHT INTO WATLOO ROAD, TURN LEFT INTO CHURCH STREET, PROCEED SILVERTON, PROCEED INTO PRETORIA STREET, LOAD, PROCEED AND TURN LEFT INTO KRUGER STREET, PROCEED AND TURN RIGHT INTO BRONKHOSPRUIT MAIN TAXI RANK, OFFLAOD AND LOAD,

RETURN USING THE SAME ROUTE.

7.1.1.1 DENNEBOOM STATION MAIN TAXI RANK (Origin), Monsterloos (Greater Groblersdal Rural) (Destination) -GPTSH(MALLDTA)2011(1001MY520B5S10170127)FROM DENNEBOOM TAXI RANK VIA TSAMAYA ROAD, TURN LEFT AT HANS STRYDJOM ROAD, PROCEED AND JOIN R573 ROAD, TURN RIGHT AT MOLOTO ROAD, PROCEED STRAIGHT PAST

KWAMHLANGA, TURN RIGHT AT MOTETI ROAD PAST PHILADELPHIA HOSPITAL. TURN LEFT AT R25 ROAD, PROCEED RIGHT AT R33 ROAD AND PROCEED PAST GROBLERSOAL THROUGH JAN VAN RIEBECK STREET, TURN LEFT AT MOTETEMA ROAD, PROCEED PAST MOTETEMA, PROCEED PAST TAFELKOP, TURN RIGHT AT R759 ROAD PROCEED AND GET INTO MONSERLUS TAXI RANK, OFFLOAD AND LOAD RETURN BACK TO DENNEBOOM TAXI RANK USING THE SAME ROUTE.

7.1.1.1 MAMELODI DENNEBOOM TAXI RANK (Origin), Akasia (Northern Pretoria) (Destination) -GPTSH(MALLDTA)2012(1001KB1201GG00170129)MAMELODI TO WONDERPARK FROM MAMELODI EAST TAXI RANK(MAHUBE) TURN RIGHT INTO HANS STRYDJOM, TURN LEFT INTO BAVIAANSPOORT WEG, PROCEED INTO ZAMBESI DRIVE, PROCEED PASS KOLONADE SHOPPING COMPLEX OFFLOADING, PROCEED PASS SINOVILLE. OFFLOAD AND PROCEED PASS WONDERBOOM STATION, OFFLOAD AND TURN LEFT INTO GERITZ MARITZ STREET, PROCEED AND TURN LEFT INTO BRITS ROAD, PROCEED AND TURN RIGHT INTO WONDERPARK SHOPPING CENTRE. OFFLOAD AND LOAD, RETURN BACK TO MAMELODI EAST (MAHUBE) TAXI RANK USING THE SAME ROUTE.

7.1.1.1 MAMELODI DENNEBOOM TAXI RANK (Origin), Daveyton Square (Daveyton Square) (Destination) -GPTSH(MALLDTA) 2113(1001KB1000P610195630)From Mahube Maxcity Taxi Rank turn left into M8 proceed to Hans Strydom (Solomon Mahlangu) M10 road load and offload, pass Vista University load and offload proceed to Nellmaphius load and offload proceed to Trade Centre Six Fountains load and offload , proceed turn left into Graham road M6 (Onbekend), proceed pass Silverlakes offload and turn into R25 load and offload , proceed pass Wellbekend Police Station load and offload, turn left into R50 Delmas road proceed and turn right into Hollfontein road proceed into Ethwathwa proceed into Esselen street load and offload, proceed into the Circle turn left and proceed into SquareTaxi Rank load and offload using the same route back to Mamelodi Maxcity Taxi Rank. On return:From Square Mall Taxi Rank turn right into Esselen street straight to the Circle Jan Heald street proceed

straight to Kingsway road and turn right into Pretoria R51, proceed straight into M44 Bronkhorspruit road and turn left into Pamona M32, proceed straight into R24 and turn right, proceed into R21 to N1 North, proceed into N4 East ramp, proceed into Watermeyer off ramp North, proceed straight into Watloo road over Masakhane Bridge into Tsamaya turn right into Denneboom Taxi Rank load and offload, proceed into Tsamaya turn right and proceed to Mahube Maxcity Taxi Rank, turn back using the same route to Daveyton Square Taxi Rank.

From Square Mall Taxi Rank turn right into Esselen street straight to the Circle Jan Heald street proceed straight to Kingsway road and turn right straight to Springs road R51 turn right into M44 Bronkhorspruit road, turn left into M32 Pamona road, proceed into R23 and proceed into R21 to N1 North, proceed into Stormvoel offramp, proceed and turn right into Stormvoel road, proceed into baviaanspoort and turn left and proceed turn right into Eastlynn Satelite Taxi rank load and offload, proceed into Stormvoel road proceed load and offload pass Eersterust load and offload, proceed into Denlyn Satelite Taxi Rank load and offload, proceed into Tsamaya road turn right into Denneboom Taxi Rank load and offload, proceed to Mahube Maxcity Taxi Rank.

7.1.1.1 Eerste Fabrieke (Eerste Fabrieke Station) (Origin), NELLMAPIUS MAIN TAXI RANK (Destination) -GPTSH(MALLDTA)2116(1000PP1001Q900195635)EERSTE FABRIEKE TAXI RANK TO LUSAKA VIA NELLMAPUIS From Eerste Fabrieke Taxi rank proceed turn left into Alwyn Street load and offload proceed into Traffic circle load and offload turn left into Hanstrydom road load and offload proceed turn right into Hatherley road load and offload proceed into Hatherley Cemetry and surrounding sections (Areas) load and offload turn and return back to Hanstrydom turn right proceed load and offload proceed turn right into Mohwelere Street load and offload proceed turn right to Hanstrydom proceed load and offload into Mahube Valley Maxcity proceed to StoffelPark load and offload return using the same route to Eerste Fabrieke Station.

- 7.1.1.1 DENNEBOOM/MAMELODI EAST TAXI RANK (Origin), DENNEBOOM\MAMELODI MAIN TAXI RANK (Destination) -GPTSH(MALLDTA)2115(1001QA1001P900195634)Dennboom into Tsamaya road and turn left and proceed into Stormvoel road proceed and pass Eersterus load and offload and proceed straight to East Lynn load and offload and proceed into Traffic Circle turn right into Fry Street proceed and turn left into Benswart Street proceed into Cordonia street offload and load proceed into Waverley Mall load and offload turn left into Heritzog proceed into Frates road and turn left load and offload proceed into Benswart Street turn right load and offload proceed into Voortrekker road load and offload proceed into Lavender road pass Wonderboom Junction load and offload proceed into D. F. Malan Drive proceed into Mayville mall load and offload using Van Rensberg road turn right Mansfield Ave proceed into Fred Nicholson Street load and offload proceed pass Eugen Marais Hospital load and offload proceed cross Voortrekker road load and offload turn right into Hendrick Verwoed Drive proceed and turn left into Benswart road load and offload proceed and turn left into Stormvoel road load and offload proceed pass EastLynn load and offload pass Eersterus load and offload proceed into Denneboom.
- 7.1.1.1 MAHUBE VALLEY (MAMELODI EAST) (Origin), CENTURION CBD MAIN TAXI RANK (Destination) -GPTSH(MALLDTA)2114(1000PR1001U900195631)From Mahube Maxcity Taxi Rank turn left to Hans Strydjom Road proceed turn left into Hector Peterson Avenue proceed to Lusaka at Trafic Circle on Konyane Street offload and load and get back to Hector Peterson Road proceed into Hector Peterson Avenue proceed past Kgarara Avenue on the left proceed past Tepanyeko Avenue on the right proceed pick – up at corner at Tshukudu street next to Victory General Dealer proceed past Meetsee – A – Bophelo Primary School on the right proceed past Benjamin Seema street proceed past Maswanganye street proceed past Benjamin Seema street on the right proceed Shubane Street on the left past Napasadi Street on the right proceed past the clinic on the left past Ndwandwa Street on the right past Rev. Smith Street

on the right turn left into Hans Strydjom proceed past Shilovane Street proceed past Mohwelere street / Hintercand Avenue and Vista University Campus on the right proceed past Hartherland Landfill Road on the left proceed past Nellmapuis on the right proceed past Alwyn street on the right proceed past Pretoria road (104) proceed and turn right into the N4 Pretoria highway past Gateway industrial park on the right proceed to Simon Vermooten drive off- ramp on the left past Rousseau road off – ramp on the left past Watermeyer street off –ramp on the left proceed past CSIR on the left and turn left into the (N1) Johannesburg proceed past the King highway bridge proceed past Meiring Nause (M6) off – ramp on the laft proceed past Lynnwood road off- ramp on the left past Garsfontein road bridge (M10) proceed past Rigel Avenue off-ramp on the left proceed on (M18) Botha Avenue. From (N1) Johannesburg South proceed on (M18) Botha Avenue and turn right into Alexandra roads proceed past Jean Avenue proceed past the engine garage on the right offload and load proceed and turn left into john Vooster Drive (M17) proceed past Golf Estate on the left offload and load proceed past Golf Estate on the right offload and load proceed past Golf Estate on the right offload and load proceed past Golf Estate on the right offload and load proceed past Golf Estate on the right offload and load proceed past Golf Estate on the right offload and load proceed past Golf Estate on the right offload and load proceed past Golf Estate on the right offload and load proceed past Golf Estate on the right offload and load proceed past Golf Estate on the right offload and load proceed past Golf Estate on the right offload and load proceed past Golf Estate on the right offload and load proceed past Golf Estate on the right offload and load proceed past Golf Estate on the right offload and load proceed past Golf Estate on the right offload and load proceed past Golf Estate on the right offload and load proceed past Colf Estate on the right offload and

Pick- up from the CBD Taxi Rank in Centurion turn right into Lechen Avenue and turn right into South Street past Continental Tyres and Tiger Wheel and tyre and turn right into Heuwel Street proceed and turn left into John Vooster Drive 0(M17) proceed past the Centurion gate Mall and turn left into (N1) Polokwane Highway and proceed in the same route in reverse and drop – off Lusaka at the Traffic Circle on Kenyana street.

7.1.1.1 MAHUBE VALLEY (MAMELODI EAST) (Origin), Akasia (Northern Pretoria) (Destination) -

GPTSH(MALLDTA)2012A1(1000PR1201GG00195633)From Mamelodi East Taxi Rank (Mahube) turn left into Tsamaya Drive proceed at Balebogeng turn right into Cross Street proceed turn left into Ledwaba street proceed turn left into Sibande street proceed turn left into Tsomo Street proceed at the Traffic Circle turn left into Shabangu Street proceed at Maseko temporary allocated Taxi Rank load and turn right into Pitje Street proceed at Traffic Circle turn left into Sekhukhune Street proceed at Traffic Circle turn right into Kubone Street proceed at Traffic Circle turn left into Maphalla Street proceed at Traffic Circle load and turn left into Denneboom Drive proceed turn right at Stormvoel Road proceed turn right Jan Cotzee Street proceed at Spar Shopping Centre offload proceed at Baviaan Road turn right proceed turn left into Zambezi Drive using our original Road to Akasia and back.

7.1.1.1 DENNEBOOM STATION MAIN TAXI RANK (Origin), CENTURION CBD MAIN TAXI RANK (Destination) -GPTSH(MALLDTA)2117(1001MY1001U900195637)From DenneboomTaxi rank turn left into Tsamaya Road proceed at Masakhane Bridge ¡V turn left into Watloo road proceed and join Watermeyer road, turn right into N4 highway proceed and turn left into N1 Johannesburg highway ¡V proceed until John Vorster Drive offramp ¡V proceed until Lenchen Avenue North ¡V turn right and turn left into Centurion Taxi Rank and return (Back to Denneboom) turn into South street and turn left into Hendrick Verwoed (R25)street change into John Vorster drive Witbank and proceed / turn left into Watermeyer road ¡V change into Watloo road and turn left into Zasm road into Denneboom Taxi Rank. fæ ALTENATIVE ROAD FROM DENNEBOOM TO CENTURION TAXI RANK

From Denneboom Taxi rank turn left to Tsamaya road, proceed straight to Sternvoort Road _iV turn left into Petrolium road, proceed, turn right to Watloo Road, turn left into Pretoria Road proceed and turn right into Hans Strydjom road _iV proceed straight and join Delmas road join Littleton road _iV turn right into Centurion Taxi rank _iV offload and load turn right into Botha street, again go back to Denneboom Taxi Rank in Mamelodi using the same route. *fæ* ALTENATIVE ROAD FROM CENTURION TO DENNEBOOM TAXI RANK

Turn left into Botha Ave, proceed turn right into M10, left into Sunderland Ridge, proceed to M10 Garsfontein, proceed pass R21, proceed pass M29 proceed pass M57, proceed pass M50 Delmas Road, proceed pass M33 into Lynwood Ridge, proceed pass M30 into Menlyn proceed pass Gildah Street proceed pass S. T. Barnard Road proceed pass M11 Atterbury Road proceed pass M6 Onbekend Road, proceed pass Silverlake, proceed to Circle pass over N4 Witbank Highway turn into Pretoria Road, proceed turn left into Simon Vermoeten Road ¡V proceed into Watlooo Road and turn into right into Tsamaya Road into Denneboom Taxi Rank.

1) AOGPGP012759	4 2) LEAH YEMANI THABETHE	3) HESSEA STREET, DOORNPOORT, MAMELODI, 0186
7	6809230599084	Mamelodi Local Long Distance Taxi Association
not available	New OL	5) 1 x 15 (Seating)
6)		Gazette Number: GPGTSHW913 (16 Jul 2019)

7.1.) Proposed List of Routes

7.1.1.) Minibus taxi-type service

7.1.1.1. DENNEBOOM STATION MAIN TAXI RANK (Origin), CENTURION CBD MAIN TAXI RANK (Destination) -GPTSH(MALLDTA)2117(1001MY1001U900195637)From DenneboomTaxi rank turn left into Tsamaya Road proceed at Masakhane Bridge ¡V turn left into Watloo road proceed and join Watermeyer road, turn right into N4 highway proceed and turn left into N1 Johannesburg highway ¡V proceed until John Vorster Drive offramp ¡V proceed until Lenchen Avenue North ¡V turn right and turn left into Centurion Taxi Rank and return (Back to Denneboom) turn into South street and turn left into Hendrick Verwoed (R25)street change into John Vorster drive Witbank and proceed / turn left into Watermeyer road ¡V change into Watloo road and turn left into Zasm road into Denneboom Taxi Rank. fæ ALTENATIVE ROAD FROM DENNEBOOM TO CENTURION TAXI RANK

From Denneboom Taxi rank turn left to Tsamaya road, proceed straight to Sternvoort Road ¡V turn left into Petrolium road, proceed, turn right to Watloo Road, turn left into Pretoria Road proceed and turn right into Hans Strydjom road ¡V

proceed straight and join Delmas road join Littleton road ¡V turn right into Centurion Taxi rank ¡V offload and load turn right into Botha street, again go back to Denneboom Taxi Rank in Mamelodi using the same route.

fæ ALTENATIVE ROAD FROM CENTURION TO DENNEBOOM TAXI RANK

Turn left into Botha Ave, proceed turn right into M10, left into Sunderland Ridge, proceed to M10 Garsfontein, proceed pass R21, proceed pass M29 proceed pass M57, proceed pass M50 Delmas Road, proceed pass M33 into Lynwood Ridge, proceed pass M30 into Menlyn proceed pass Gildah Street proceed pass S. T. Barnard Road proceed pass M11 Atterbury Road proceed pass M6 Onbekend Road, proceed pass Silverlake, proceed to Circle pass over N4 Witbank Highway turn into Pretoria Road, proceed turn left into Simon Vermoeten Road ¡V proceed into Watlooo Road and turn into right into Tsamaya Road into Denneboom Taxi Rank.

7.1.1.2. MAMELODI DENNEBOOM TAXI RANK (Origin), Daveyton Square (Daveyton Square) (Destination) -

GPTSH(MALLDTA) 2113(1001KB1000P610195630)From Mahube Maxcity Taxi Rank turn left into M8 proceed to Hans Strydom (Solomon Mahlangu) M10 road load and offload, pass Vista University load and offload proceed to Nellmaphius load and offload proceed to Trade Centre Six Fountains load and offload , proceed turn left into Graham road M6 (Onbekend), proceed pass Silverlakes offload and turn into R25 load and offload , proceed pass Wellbekend Police Station load and offload, turn left into R50 Delmas road proceed and turn right into Hollfontein road proceed into Ethwathwa proceed into Esselen street load and offload, proceed into the Circle turn left and proceed into SquareTaxi Rank load and offload using the same route back to Mamelodi Maxcity Taxi Rank.

On return:From Square Mall Taxi Rank turn right into Esselen street straight to the Circle Jan Heald street proceed straight to Kingsway road and turn right into Pretoria R51, proceed straight into M44 Bronkhorspruit road and turn left into Pamona M32, proceed straight into R24 and turn right, proceed into R21 to N1 North, proceed into N4 East ramp, proceed into Watermeyer off ramp North, proceed straight into Watloo road over Masakhane Bridge into Tsamaya turn right into Denneboom Taxi Rank load and offload, proceed into Tsamaya turn right and proceed to Mahube Maxcity Taxi Rank, turn back using the same route to Daveyton Square Taxi Rank.

From Square Mall Taxi Rank turn right into Esselen street straight to the Circle Jan Heald street proceed straight to Kingsway road and turn right straight to Springs road R51 turn right into M44 Bronkhorspruit road, turn left into M32 Pamona road, proceed into R23 and proceed into R21 to N1 North, proceed into Stormvoel offramp, proceed and turn right into Stormvoel road, proceed into baviaanspoort and turn left and proceed turn right into Eastlynn Satelite Taxi rank load and offload, proceed into Stormvoel road proceed load and offload pass Eersterust load and offload, proceed into Denlyn Satelite Taxi Rank load and offload, proceed into Tsamaya road turn right into Denneboom Taxi Rank load and offload, proceed to Mahube Maxcity Taxi Rank.

7.1.1.3. MAHUBE VALLEY (MAMELODI EAST) (Origin), CENTURION CBD MAIN TAXI RANK (Destination) -

GPTSH(MALLDTA)2114(1000PR1001U900195631)From Mahube Maxcity Taxi Rank turn left to Hans Strydjom Road proceed turn left into Hector Peterson Avenue proceed to Lusaka at Trafic Circle on Konyane Street offload and load and get back to Hector Peterson Road proceed into Hector Peterson Avenue proceed past Kgarara Avenue on the left proceed past Tepanyeko Avenue on the right proceed pick - up at corner at Tshukudu street next to Victory General Dealer proceed past Meetsee - A - Bophelo Primary School on the right proceed past Benjamin Seema street proceed past Maswanganye street proceed past Benjamin Seema street on the right proceed Shubane Street on the left past Napasadi Street on the right proceed past the clinic on the left past Ndwandwa Street on the right past Rev. Smith Street on the right turn left into Hans Strydjom proceed past Shilovane Street proceed past Mohwelere street / Hintercand Avenue and Vista University Campus on the right proceed past Hartherland Landfill Road on the left proceed past Nellmapuis on the right proceed past Alwyn street on the right proceed past Pretoria road (104) proceed and turn right into the N4 Pretoria highway past Gateway industrial park on the right proceed to Simon Vermooten drive off- ramp on the left past Rousseau road off - ramp on the left past Watermeyer street off -ramp on the left proceed past CSIR on the left and turn left into the (N1) Johannesburg proceed past the King highway bridge proceed past Meiring Nause (M6) off - ramp on the laft proceed past Lynnwood road off- ramp on the left past Garsfontein road bridge (M10) proceed past Rigel Avenue off-ramp on the left proceed past OR Tambo International Airport (21) proceed at (M18) Botha Avenue. From (N1) Johannesburg South proceed on (M18) Botha Avenue and turn right into Alexandra roads proceed past Jean Avenue proceed past Agri company offices on the right offload and load proceed and turn left into john Vooster Drive (M17) proceed past the engine garage on the right proceed past the highveld Spar shopping centre on the right offload and load proceed past Golf Estate on the left offload and load proceed past Golf Estate on the left offload and load past Damelin College on the right on the right and proceed past Nellmapius Raod and turn right into South downs Mall drop off and load proceed and back with John Vooster Drive (M17) to the CBD Taxi Rank, Centurion Drop Off. **RETURN JOURNEY**

Pick- up from the CBD Taxi Rank in Centurion turn right into Lechen Avenue and turn right into South Street past Continental Tyres and Tiger Wheel and tyre and turn right into Heuwel Street proceed and turn left into John Vooster Drive 0(M17) proceed past the Centurion gate Mall and turn left into (N1) Polokwane Highway and proceed in the same route in reverse and drop – off Lusaka at the Traffic Circle on Kenyana street.

7.1.1.4. MAHUBE VALLEY (MAMELODI EAST) (Origin), Akasia (Northern Pretoria) (Destination) -

GPTSH(MALLDTA)2012A1(1000PR1201GG00195633)From Mamelodi East Taxi Rank (Mahube) turn left into Tsamaya Drive proceed at Balebogeng turn right into Cross Street proceed turn left into Ledwaba street proceed turn left into Sibande street proceed turn left into Tsomo Street proceed at the Traffic Circle turn left into Shabangu Street proceed at Maseko temporary allocated Taxi Rank load and turn right into Pitje Street proceed at Traffic Circle turn left into Sekhukhune Street proceed at Traffic Circle turn left into Maphalla Street proceed at Traffic Circle load and turn right into Denneboom Drive proceed turn right at Stormvoel Road proceed turn right Jan Cotzee Street proceed at Spar Shopping Centre offload proceed at Baviaan Road turn right proceed turn left into Zambezi Drive using our original Road to Akasia and back.

- 7.1.1.5. DENNEBOOM/MAMELODI EAST TAXI RANK (Origin), DENNEBOOM/MAMELODI MAIN TAXI RANK (Destination) -GPTSH(MALLDTA)2115(1001QA1001P900195634)Dennboom into Tsamaya road and turn left and proceed into Stormvoel road proceed and pass Eersterus load and offload and proceed straight to East Lynn load and offload and proceed into Traffic Circle turn right into Fry Street proceed and turn left into Benswart Street proceed into Cordonia street offload and load proceed into Waverley Mall load and offload turn left into Heritzog proceed into Frates road and turn left load and offload proceed into Benswart Street turn right load and offload proceed into D. F. Malan Drive proceed into Mayville mall load and offload using Van Rensberg road turn right Mansfield Ave proceed into Fred Nicholson Street load and offload proceed pass Eugen Marais Hospital load and offload proceed cross Voortrekker road load and offload turn right into Hendrick Verwoed Drive proceed and turn left into Benswart road load and offload proceed and turn left into Stormvoel road load and offload proceed pass EastLynn load and offload pass Eersterus load and offload proceed into Tree Into Denneboom.
- 7.1.1.6. Eerste Fabrieke (Eerste Fabrieke Station) (Origin), NELLMAPIUS MAIN TAXI RANK (Destination) -GPTSH(MALLDTA)2116(1000PP1001Q900195635)EERSTE FABRIEKE TAXI RANK TO LUSAKA VIA NELLMAPUIS From Eerste Fabrieke Taxi rank proceed turn left into Alwyn Street load and offload proceed into Traffic circle load and offload turn left into Hanstrydom road load and offload proceed turn right into Hatherley road load and offload proceed into Hatherley Cemetry and surrounding sections (Areas) load and offload turn and return back to Hanstrydom turn right proceed load and offload proceed turn right into Mohwelere Street load and offload proceed turn right to Hanstrydom proceed load and offload into Mahube Valley Maxcity proceed to StoffelPark load and offload return using the same route to Eerste Fabrieke Station.
- 7.1.1.7. MAMELODI DENNEBOOM TAXI RANK (Origin), Akasia (Northern Pretoria) (Destination) -GPTSH(MALLDTA)2012(1001KB1201GG00170129)MAMELODI TO WONDERPARK FROM MAMELODI EAST TAXI RANK(MAHUBE) TURN RIGHT INTO HANS STRYDJOM, TURN LEFT INTO BAVIAANSPOORT WEG, PROCEED INTO ZAMBESI DRIVE, PROCEED PASS KOLONADE SHOPPING COMPLEX OFFLOADING, PROCEED PASS SINOVILLE. OFFLOAD AND PROCEED PASS WONDERBOOM STATION, OFFLOAD AND TURN LEFT INTO GERITZ MARITZ STREET, PROCEED AND TURN LEFT INTO BRITS ROAD, PROCEED AND TURN RIGHT INTO WONDERPARK SHOPPING CENTRE. OFFLOAD AND LOAD, RETURN BACK TO MAMELODI EAST (MAHUBE) TAXI RANK USING THE SAME ROUTE.

7.1.1.8. DENNEBOOM STATION MAIN TAXI RANK (Origin), Monsterloos (Greater Groblersdal Rural) (Destination) -GPTSH(MALLDTA)2011(1001MY520B5S10170127)FROM DENNEBOOM TAXI RANK VIA TSAMAYA ROAD, TURN LEFT AT HANS STRYDJOM ROAD, PROCEED AND JOIN R573 ROAD, TURN RIGHT AT MOLOTO ROAD, PROCEED STRAIGHT PAST KWAMHLANGA, TURN RIGHT AT MOTETI ROAD PAST PHILADELPHIA HOSPITAL. TURN LEFT AT R25 ROAD, PROCEED RIGHT AT R33 ROAD AND PROCEED PAST GROBLERSOAL THROUGH JAN VAN RIEBECK STREET, TURN LEFT AT MOTETEMA ROAD, PROCEED PAST MOTETEMA, PROCEED PAST TAFELKOP, TURN RIGHT AT R759 ROAD PROCEED AND GET INTO MONSERLUS TAXI RANK, OFFLOAD AND LOAD RETURN BACK TO DENNEBOOM TAXI RANK USING THE SAME ROUTE.

7.1.1.9. DENNEBOOM STATION MAIN TAXI RANK (Origin), BRONKHORSPRUIT MAIN TAXI RANK (Destination) -GPTSH(MALLDTA)2010.INP(1001MY10020800056761)FROM DENNEBOOM STATION MAIN TAXI RANK, LOAD, TURN LEFT INTO MASAKHANE ROAD, PROCEED STRAIGHT INTO WATLOO ROAD, TURN LEFT INTO CHURCH STREET, PROCEED SILVERTON, PROCEED INTO PRETORIA STREET, LOAD, PROCEED AND TURN LEFT INTO KRUGER STREET, PROCEED AND TURN RIGHT INTO BRONKHOSPRUIT MAIN TAXI RANK, OFFLAOD AND LOAD,

RETURN USING THE SAME ROUTE.

7.1.1.1 DENNEBOOM STATION MAIN TAXI RANK (Origin), KWANDEBELE – KWA MHLANGA MAIN TAXI RANK* (Destination) - GPTSH(MALLDTA)2007.INP(1001MY10021R00056758)FROM DENNEBOOM STATION MAIN TAXI RANK, LOAD, TURN RIGHT INTO TSAMAYA ROAD, PROCEED AND TURN LEFT INTO HANS STRYDOM ROAD, PROCEED STRAIGHT R573, PROCEED AND TURN RIGHT INTO MOLOTO ROAD, PROCEED AND TURN LEFT INTO KWA MHLANGA TAXI RANK, OFFLOAD AND LOAD.

RETURN BACK USING SAME ROUTE.

7.1.1.1 DENNEBOOM STATION MAIN TAXI RANK (Origin), FALBANK MAIN TAXI RANK* (Destination) -GPTSH(MALLDTA)2008.INP(1001MY10021S00056759)FROM DENNEBOOM STATION MAIN TAXI RANK, LOAD, TURN RIGHT INTO TSAMAYA ROAD, PROCEED AND TURN LEFT INTO HANS STRYDOM STREET, PROCEED STRAIGHT INTO R573, PROCEED AND TURN RIGHT INTO MOLOTO ROAD, PROCEED TO MOLOTO VILLAGE, OFFLOAD, PROCEED AND TURN INTO R568, PROCEED AND TURN LEFT INTO VALBANK ROAD, PROCEED AND TURN RIGHT INTO VALBANK MAIN TAXI RANK. OFFLOAD AND LOAD.

RETURN BACK USING SAME ROUTE

7.1.1.1 DENNEBOOM STATION MAIN TAXI RANK (Origin), MACHIDING MAIN TAXI RANK* (Destination) -GPTSH(MALLDTA)2006.INP(1001MY10021Q00056755)FROM DENNEBOOM STATION MAIN TAXI RANK, LOAD, TURN RIGHT INTO TSAMAYA ROAD, TURN LEFT INTO HANS STRYDOM ROAD, PROCEED STRAIGHT INTO R573, PROCEED AND TURN RIGHT INTO MOLOTO ROAD, PROCEED AND PASS KWA MHLANGA, PROCEED AND TURN RIGHT INTO DENILTON TAXI RANK, OFFLOAD ONLY, PROCEED AND TURN RIGHT INTO MOLOTO ROAD, PROCEED AND TURN LEFT INTO MACHIDING ROAD, PROCEED AND TURN RIGHT INTO MOLOTO ROAD, RIGHT INTO DENILTON TAXI RANK, OFFLOAD ONLY, PROCEED AND TURN RIGHT INTO MACHIDING MAIN TAXI RANK, OFFLOAD AND LOAD.

RETURN BACK USING SAME ROUTE:

- 7.1.1.1 DENNEBOOM STATION MAIN TAXI RANK (Origin), MAMELODI DENNEBOOM TAXI RANK (Destination) -GPTSH(MALLDTA)2005(1001MY1001KB00056751)FROM DENNEBOOM TAXI RANK TURN RIGHT INTO TSAMAYA ROAD , PROCEED AND TURN RIGHT INTO SHILOVANE STREET , PROCEED AND TURN LEFT INTO HANS STRYDOM STREET , PROCEED AND TURN RIGHT INTO HECTOR PETERSON , PROCEED AND PASS PHASE 5 SECTION , PROCEED TO SECTION 11 ,OFFLOAD AND LOAD , PROCEED TO SECTION EXTENTION 22 , OFFLOAD AND LOAD AFTER TRAFFIC CIRCLE MAKE A U-TURN INTO HECTOR PETERSON AND RETURN USING THE SAME ROUTE.
- 7.1.1.1 DENNEBOOM STATION MAIN TAXI RANK (Origin), MAMELODI DENNEBOOM TAXI RANK (Destination) -GPTSH(MALLDTA)2004(1001MY1001KB00056750)FROM DENNEBOOM TAXI RANK, LOAD AND TURN RIGHT INTO TSAMAYA ROAD, OFFLOAD AND LOAD, PROCEED TO MAHUBE VALLEY, TURN RIGHT INTO BOKAMOSO ROAD, OFFLOAD AND LOAD, PROCEED AND TURN RIGHT INTO HECTOR PETERSON STREET, OFFLOAD AND LOAD, PROCEED AND TURN LEFT INTO TSAMAYA ROAD, OFFLOADN AND LOAD ALONG THE WAY, AND TURN LEFT INTO DENNEBOOM TAXI RANK, OFFLOAD AND LOAD.

RETURN USING SAME ROUTE

7.1.1.1 DENNEBOOM STATION MAIN TAXI RANK (Origin), MAMELODI DENNEBOOM TAXI RANK (Destination) -GPTSH(MALLDTA)2003(1001MY1001KB00056749)FROM DENNEBOOM TAXI RANK LOAD AND PROCEED AND TURN RIGHT INTO TSAMAYA, PROCEED AND TURN RIGHT INTO BUFFERZONE SECTION, OFFLOAD AND LOAD, PROCEED TO IKAGENG SECTION, OFFLOAD AND LOAD, PROCEED TO EXTENTION 6, OFFLOAD AND LOAD ALL THE WAY, PROCEED TO EXTENTION 5, OFFLOAD AND LOAD.

RETURN ROUTE, FROM EXTENTION 5 TO DENNEBOOOM, FROM EXTENTION FIVE LOAD, RETURN USING THE SAME ROUTE, LOADING AND OFFLOADNG ALL THE WAY.

- 7.1.1.1 DENNEBOOM STATION MAIN TAXI RANK (Origin), BELLE OMBRE MAIN TAXI RANK (Destination) -GPTSH(MALLDTA)2001(1001MY1001R900056743)FROM DENNEBOOM STATION MAIN TAXI RANK, LOAD, TURN LEFT INTO TSAMAYA ROAD, PROCEED INTO STORMVOEL ROAD, PROCEED TO WATLOO STATION, OFFLOAD AND LOAD, PROCEED TO EERSTERUS STATION, OFFLOAD AND LOAD, PROCEED TO EASTLY SHOPPING CENTER, OFFLOAD AND LOAD, PROCEED AND TURN LEFT INTO C.R SWART AVENUE, PROCEED TO KILNER PARK SHOPPING CENTER, OFFLOAD AND LOAD, PROCEED AND TURN RIGHT INTO SOUTPANSBERG ROAD, OFFLOAD AND LOAD, PROCEED TO QUEENSWOOD SHOPPING CENTER, OFFLOAD AND LOAD, PROCEED TO RIETEN DALE OLD AGE HOSPITAL, OFFLOAD AND LOAD, PROCEED STRAIGHT INTO DOCTOR SAVAGE ROAD, TURN RIGHT INTO BLOED STREET, PROCEED TO BLOED STREET TAXI RANK, OFFLOAD, PROCEED AND TURN RIGHT INTO JERUSALEM STREET, OFFLOAD, TURN RIGHT INTO BOOM STREET, OFFLOAD, PROCEED TO MARABASTAD/BELLE OMBRE MAIN TAXI RANK, OFFLOAD AND LOAD, RETURN BACK USING THE SAME ROUTE.
- 7.1.1.1 DENNEBOOM STATION MAIN TAXI RANK (Origin), BELLE OMBRE MAIN TAXI RANK (Destination) -GPTSH(MALLDTA)2001.A1(1001MY1001R900056746)FROM DENNEBOOM STATION MAIN TAXI RANK, LOAD, TURN LEFT INTO TSAMAYA ROAD, PROCEED INTO STORMVOEL ROAD, PROCEED TO WATLOO STATION, OFFLOAD AND LOAD, PROCEED TO EERSTERUS STATION, OFFLOAD AND LOAD, PROCEED TO EASTLY SHOPPING CENTER, OFFLOAD AND LOAD, PROCEED AND TURN LEFT INTO C.R SWART AVENUE, PROCEED INTO MICHEAL BRINK STREET, PROCEED TO VILLERIA, DROP OFF AN DLOAD, PROCEED TO GEZINA, DROP OFF AND LOAD, PROCEED AND TURN LEFT INTO HF VERWOERD 9TH AVENUE, DROP OFF AND LOAD, TURN RIGHT INTO DOCTOR SAVAGE ROAD, PROCEED TO HF VERWOERD HOSPITAL, DROP OFF AND LOAD, PROCEED AND TURN RIGHT INTO BLOED STREET, PROCEED TO PRINSLOO TAXI RANK, OFFLOA, PROCEED AND TURN RIGHT INTO JERUSALEM STREET, PROCEED AND TURN RIGHT INTO BOOM STREET, OFFLOAD, PROCEED TO MARABASTAD/BELLE OMBRE MAIN TAXI RANK, OFFLOAD AND LOAD,

RETURN ROUTE:

FROM MARABASTAD/BELLE OMBRE MAIN TAXI RANK, LOAD, TURN LEFT INTO BOOM STREET, TURN LEFT INTO VOORTEKKER ROAD, PROCEED AND TURN RIGHT INTO FREDERIKA STREET, OFFLOAD AND LOAD, TURN RIGHT INTO FRATES STRET, PROCEED AND TURN LEFT INTO MICHAEL BRINK STREET, OFFLOAD AND LOAD,...CONTINUE USING SAME ROUTE AS TAKEN WHEN COMING TO BELLE OMBRE, ALL THE WAY BACK TO DENNEBOOM STATIO MAIN TAXI RANK.

7.1.1.1 DENNEBOOM STATION MAIN TAXI RANK (Origin), Pretorius & Van Der Waldt (Pretorius & Van Der Waldt) (Destination) - GPTSH(MALLDTA)2002(1001MY1000L800056748)FROM DENNEBOOM STATION MAIN TAXI RANK, LOAD, TURN LEFT INTO MASAKHANE ROAD, PROCEED STRAIGHT INTO WATLOO ROAD, TURN RIGHT INTO PRETORIA STREET, PROCEED TO SILVERTON, OFFLOAD AND LOAD, PROCEED STRAIGHT INTO CHURCH STREET, OFFLOAD AND LOAD, PROCEED AND TURN RIGHT INTO VAN DER WALT STREET, OFFLOAD AND LOAD.

RETURN ROUTE: FROM PRETORIA VAN DER WALT STREET INFORMAL TAXI, LOAD, TURN RIGHT INTO BOOM STREET, TURN RIGHT INTO PRINSLOO STREET, PROCEED AND TURN LEFT INTO CHURCH STREET,...PROCEED USING THE SAME ROUTE BACK TO DENNEBOOM STATION MAIN TAXI RANK.

1) AOGPGP0127596 2) JM MASELELA 6607040456085	 19246 SECTION M, MAMELODI WEST, TSHWANE,
1	0122 Mamelodi Local Long Distance Taxi Association
4) not available New OL	5) 1 x 15 (Seating)
6)	Gazette Number: GPGTSHW913 (16 Jul 2019)
-)	

7.1.) Proposed List of Routes

- 7.1.1.) Minibus taxi-type service
- 7.1.1.1. DENNEBOOM STATION MAIN TAXI RANK (Origin), Pretorius & Van Der Waldt (Pretorius & Van Der Waldt) (Destination) - GPTSH(MALLDTA)2002(1001MY1000L800056748)FROM DENNEBOOM STATION MAIN TAXI RANK, LOAD, TURN LEFT INTO MASAKHANE ROAD, PROCEED STRAIGHT INTO WATLOO ROAD, TURN RIGHT INTO PRETORIA STREET, PROCEED TO SILVERTON, OFFLOAD AND LOAD, PROCEED STRAIGHT INTO CHURCH STREET, OFFLOAD AND LOAD, PROCEED AND TURN RIGHT INTO VAN DER WALT STREET, OFFLOAD AND LOAD.

RETURN ROUTE:

FROM PRETORIA VAN DER WALT STREET INFORMAL TAXI, LOAD, TURN RIGHT INTO BOOM STREET, TURN RIGHT INTO PRINSLOO STREET, PROCEED AND TURN LEFT INTO CHURCH STREET,...PROCEED USING THE SAME ROUTE BACK TO DENNEBOOM STATION MAIN TAXI RANK.

7.1.1.2. DENNEBOOM STATION MAIN TAXI RANK (Origin), MAMELODI DENNEBOOM TAXI RANK (Destination) -GPTSH(MALLDTA)2003(1001MY1001KB00056749)FROM DENNEBOOM TAXI RANK LOAD AND PROCEED AND TURN RIGHT INTO TSAMAYA, PROCEED AND TURN RIGHT INTO BUFFERZONE SECTION, OFFLOAD AND LOAD, PROCEED TO IKAGENG SECTION, OFFLOAD AND LOAD, PROCEED TO EXTENTION 6, OFFLOAD AND LOAD ALL THE WAY, PROCEED TO EXTENTION 5, OFFLOAD AND LOAD.

RETURN ROUTE, FROM EXTENTION 5 TO DENNEBOOOM, FROM EXTENTION FIVE LOAD, RETURN USING THE SAME ROUTE, LOADING AND OFFLOADNG ALL THE WAY.

7.1.1.3. DENNEBOOM STATION MAIN TAXI RANK (Origin), BELLE OMBRE MAIN TAXI RANK (Destination) -GPTSH(MALLDTA)2001.A1(1001MY1001R900056746)FROM DENNEBOOM STATION MAIN TAXI RANK, LOAD, TURN LEFT INTO TSAMAYA ROAD, PROCEED INTO STORMVOEL ROAD, PROCEED TO WATLOO STATION, OFFLOAD AND LOAD, PROCEED TO EERSTERUS STATION, OFFLOAD AND LOAD, PROCEED TO EASTLY SHOPPING CENTER, OFFLOAD AND LOAD, PROCEED AND TURN LEFT INTO C.R SWART AVENUE, PROCEED INTO MICHEAL BRINK STREET, PROCEED TO VILLERIA, DROP OFF AN DLOAD, PROCEED TO GEZINA, DROP OFF AND LOAD, PROCEED AND TURN LEFT INTO HF VERWOERD 9TH AVENUE, DROP OFF AND LOAD, TURN RIGHT INTO DOCTOR SAVAGE ROAD, PROCEED TO HF VERWOERD HOSPITAL, DROP OFF AND LOAD, PROCEED AND TURN RIGHT INTO BLOED STREET, PROCEED TO PRINSLOO TAXI RANK, OFFLOA, PROCEED AND TURN RIGHT INTO JERUSALEM STREET, PROCEED AND TURN RIGHT INTO BOOM STREET, OFFLOAD, PROCEED TO MARABASTAD/BELLE OMBRE MAIN TAXI RANK, OFFLOAD AND LOAD,

RETURN ROUTE:

FROM MARABASTAD/BELLE OMBRE MAIN TAXI RANK, LOAD, TURN LEFT INTO BOOM STREET, TURN LEFT INTO VOORTEKKER ROAD, PROCEED AND TURN RIGHT INTO FREDERIKA STREET, OFFLOAD AND LOAD, TURN RIGHT INTO FRATES STRET, PROCEED AND TURN LEFT INTO MICHAEL BRINK STREET, OFFLOAD AND LOAD,...CONTINUE USING SAME ROUTE AS TAKEN WHEN COMING TO BELLE OMBRE, ALL THE WAY BACK TO

DENNEBOOM STATIO MAIN TAXI RANK.

- 7.1.1.4. DENNEBOOM STATION MAIN TAXI RANK (Origin), BELLE OMBRE MAIN TAXI RANK (Destination) -GPTSH(MALLDTA)2001(1001MY1001R900056743)FROM DENNEBOOM STATION MAIN TAXI RANK, LOAD, TURN LEFT INTO TSAMAYA ROAD, PROCEED INTO STORMVOEL ROAD, PROCEED TO WATLOO STATION, OFFLOAD AND LOAD, PROCEED TO EERSTERUS STATION, OFFLOAD AND LOAD, PROCEED TO EASTLY SHOPPING CENTER, OFFLOAD AND LOAD, PROCEED AND TURN LEFT INTO C.R SWART AVENUE, PROCEED TO KILNER PARK SHOPPING CENTER, OFFLOAD AND LOAD, PROCEED AND TURN RIGHT INTO SOUTPANSBERG ROAD, OFFLOAD AND LOAD, PROCEED TO QUEENSWOOD SHOPPING CENTER, OFFLOAD AND LOAD, PROCEED TO RIETEN DALE OLD AGE HOSPITAL, OFFLOAD AND LOAD, PROCEED STRAIGHT INTO DOCTOR SAVAGE ROAD, TURN RIGHT INTO BLOED STREET, PROCEED TO BLOED STREET TAXI RANK, OFFLOAD, PROCEED AND TURN RIGHT INTO JERUSALEM STREET, OFFLOAD, TURN RIGHT INTO BOOM STREET, OFFLOAD, PROCEED TO MARABASTAD/BELLE OMBRE MAIN TAXI RANK, OFFLOAD AND LOAD, RETURN BACK USING THE SAME ROUTE.
- 7.1.1.5. DENNEBOOM STATION MAIN TAXI RANK (Origin), MAMELODI DENNEBOOM TAXI RANK (Destination) -GPTSH(MALLDTA)2004(1001MY1001KB00056750)FROM DENNEBOOM TAXI RANK , LOAD AND TURN RIGHT INTO TSAMAYA ROAD , OFFLOAD AND LOAD , PROCEED TO MAHUBE VALLEY , TURN RIGHT INTO BOKAMOSO ROAD , OFFLOAD AND LOAD , PROCEED AND TURN RIGHT INTO HECTOR PETERSON STREET , OFFLOAD AND LOAD , PROCEED AND TURN LEFT INTO TSAMAYA ROAD , OFFLOADN AND LOAD ALONG THE WAY ,AND TURN LEFT INTO DENNEBOOM TAXI RANK , OFFLOAD AND LOAD.

RETURN USING SAME ROUTE

- 7.1.1.6. DENNEBOOM STATION MAIN TAXI RANK (Origin), MAMELODI DENNEBOOM TAXI RANK (Destination) -GPTSH(MALLDTA)2005(1001MY1001KB00056751)FROM DENNEBOOM TAXI RANK TURN RIGHT INTO TSAMAYA ROAD, PROCEED AND TURN RIGHT INTO SHILOVANE STREET, PROCEED AND TURN LEFT INTO HANS STRYDOM STREET, PROCEED AND TURN RIGHT INTO HECTOR PETERSON, PROCEED AND PASS PHASE 5 SECTION, PROCEED TO SECTION 11, OFFLOAD AND LOAD, PROCEED TO SECTION EXTENTION 22, OFFLOAD AND LOAD AFTER TRAFFIC CIRCLE MAKE A U-TURN INTO HECTOR PETERSON AND RETURN USING THE SAME ROUTE.
- 7.1.1.7. DENNEBOOM STATION MAIN TAXI RANK (Origin), MACHIDING MAIN TAXI RANK* (Destination) -GPTSH(MALLDTA)2006.INP(1001MY10021Q00056755)FROM DENNEBOOM STATION MAIN TAXI RANK, LOAD, TURN RIGHT INTO TSAMAYA ROAD, TURN LEFT INTO HANS STRYDOM ROAD, PROCEED STRAIGHT INTO R573, PROCEED AND TURN RIGHT INTO MOLOTO ROAD, PROCEED AND PASS KWA MHLANGA, PROCEED AND TURN RIGHT INTO DENILTON TAXI RANK, OFFLOAD ONLY, PROCEED AND TURN RIGHT INTO MOLOTO ROAD, PROCEED AND TURN LEFT INTO MACHIDING ROAD, PROCEED AND TURN RIGHT INTO MOLOTO ROAD, RIGHT INTO DENILTON TAXI RANK, OFFLOAD ONLY, PROCEED AND TURN RIGHT INTO MACHIDING MAIN TAXI RANK, OFFLOAD AND LOAD.

RETURN BACK USING SAME ROUTE:

7.1.1.8. DENNEBOOM STATION MAIN TAXI RANK (Origin), KWANDEBELE – KWA MHLANGA MAIN TAXI RANK* (Destination) - GPTSH(MALLDTA)2007.INP(1001MY10021R00056758)FROM DENNEBOOM STATION MAIN TAXI RANK, LOAD, TURN RIGHT INTO TSAMAYA ROAD, PROCEED AND TURN LEFT INTO HANS STRYDOM ROAD, PROCEED STRAIGHT R573, PROCEED AND TURN RIGHT INTO MOLOTO ROAD, PROCEED AND TURN LEFT INTO KWA MHLANGA TAXI RANK, OFFLOAD AND LOAD.

RETURN BACK USING SAME ROUTE.

7.1.1.9. DENNEBOOM STATION MAIN TAXI RANK (Origin), FALBANK MAIN TAXI RANK* (Destination) -GPTSH(MALLDTA)2008.INP(1001MY10021S00056759)FROM DENNEBOOM STATION MAIN TAXI RANK, LOAD, TURN RIGHT INTO TSAMAYA ROAD, PROCEED AND TURN LEFT INTO HANS STRYDOM STREET, PROCEED STRAIGHT INTO R573, PROCEED AND TURN RIGHT INTO MOLOTO ROAD, PROCEED TO MOLOTO VILLAGE, OFFLOAD, PROCEED AND TURN INTO R568, PROCEED AND TURN LEFT INTO VALBANK ROAD, PROCEED AND TURN RIGHT INTO VALBANK MAIN TAXI RANK. OFFLOAD AND LOAD.

RETURN BACK USING SAME ROUTE

7.1.1.1 DENNEBOOM STATION MAIN TAXI RANK (Origin), BRONKHORSPRUIT MAIN TAXI RANK (Destination) -GPTSH(MALLDTA)2010.INP(1001MY10020800056761)FROM DENNEBOOM STATION MAIN TAXI RANK, LOAD, TURN LEFT INTO MASAKHANE ROAD, PROCEED STRAIGHT INTO WATLOO ROAD, TURN LEFT INTO CHURCH

STREET, PROCEED SILVERTON, PROCEED INTO PRETORIA STREET, LOAD, PROCEED AND TURN LEFT INTO KRUGER STREET, PROCEED AND TURN RIGHT INTO BRONKHOSPRUIT MAIN TAXI RANK, OFFLAOD AND LOAD,

RETURN USING THE SAME ROUTE.

- 7.1.1.1 DENNEBOOM STATION MAIN TAXI RANK (Origin), Monsterloos (Greater Groblersdal Rural) (Destination) -GPTSH(MALLDTA)2011(1001MY520B5S10170127)FROM DENNEBOOM TAXI RANK VIA TSAMAYA ROAD, TURN LEFT AT HANS STRYDJOM ROAD, PROCEED AND JOIN R573 ROAD, TURN RIGHT AT MOLOTO ROAD, PROCEED STRAIGHT PAST KWAMHLANGA, TURN RIGHT AT MOTETI ROAD PAST PHILADELPHIA HOSPITAL. TURN LEFT AT R25 ROAD, PROCEED RIGHT AT R33 ROAD AND PROCEED PAST GROBLERSOAL THROUGH JAN VAN RIEBECK STREET, TURN LEFT AT MOTETEMA ROAD, PROCEED PAST MOTETEMA, PROCEED PAST TAFELKOP, TURN RIGHT AT R759 ROAD PROCEED AND GET INTO MONSERLUS TAXI RANK, OFFLOAD AND LOAD RETURN BACK TO DENNEBOOM TAXI RANK USING THE SAME ROUTE.
- 7.1.1.1 MAMELODI DENNEBOOM TAXI RANK (Origin), Akasia (Northern Pretoria) (Destination) -GPTSH(MALLDTA)2012(1001KB1201GG00170129)MAMELODI TO WONDERPARK FROM MAMELODI EAST TAXI RANK(MAHUBE) TURN RIGHT INTO HANS STRYDJOM, TURN LEFT INTO BAVIAANSPOORT WEG, PROCEED INTO ZAMBESI DRIVE, PROCEED PASS KOLONADE SHOPPING COMPLEX OFFLOADING, PROCEED PASS SINOVILLE. OFFLOAD AND PROCEED PASS WONDERBOOM STATION, OFFLOAD AND TURN LEFT INTO GERITZ MARITZ STREET, PROCEED AND TURN LEFT INTO BRITS ROAD, PROCEED AND TURN RIGHT INTO WONDERPARK SHOPPING CENTRE. OFFLOAD AND LOAD, RETURN BACK TO MAMELODI EAST (MAHUBE) TAXI RANK USING THE SAME ROUTE.

7.1.1.1 MAMELODI DENNEBOOM TAXI RANK (Origin), Daveyton Square (Daveyton Square) (Destination) -GPTSH(MALLDTA) 2113(1001KB1000P610195630)From Mahube Maxcity Taxi Rank turn left into M8 proceed to Hans Strydom (Solomon Mahlangu) M10 road load and offload, pass Vista University load and offload proceed to Nellmaphius load and offload proceed to Trade Centre Six Fountains load and offload , proceed turn left into Graham road M6 (Onbekend), proceed pass Silverlakes offload and turn into R25 load and offload , proceed pass Wellbekend Police Station load and offload, turn left into R50 Delmas road proceed and turn right into Hollfontein road proceed into Ethwathwa proceed into Esselen street load and offload, proceed into the Circle turn left and proceed into SquareTaxi Rank load and offload using the same route back to Mamelodi Maxcity Taxi Rank.

On return:From Square Mall Taxi Rank turn right into Esselen street straight to the Circle Jan Heald street proceed straight to Kingsway road and turn right into Pretoria R51, proceed straight into M44 Bronkhorspruit road and turn left into Pamona M32, proceed straight into R24 and turn right, proceed into R21 to N1 North, proceed into N4 East ramp, proceed into Watermeyer off ramp North, proceed straight into Watloo road over Masakhane Bridge into Tsamaya turn right into Denneboom Taxi Rank load and offload, proceed into Tsamaya turn right and proceed to Mahube Maxcity Taxi Rank, turn back using the same route to Daveyton Square Taxi Rank.

From Square Mall Taxi Rank turn right into Esselen street straight to the Circle Jan Heald street proceed straight to Kingsway road and turn right straight to Springs road R51 turn right into M44 Bronkhorspruit road, turn left into M32 Pamona road, proceed into R23 and proceed into R21 to N1 North, proceed into Stormvoel offramp, proceed and turn right into Stormvoel road, proceed into baviaanspoort and turn left and proceed turn right into Eastlynn Satelite Taxi rank load and offload, proceed into Stormvoel road proceed into Tsamaya road turn right into Denneboom Taxi Rank load and offload, proceed into Tsamaya and turn right, proceed to Mahube Maxcity Taxi Rank.

7.1.1.1 DENNEBOOM/MAMELODI EAST TAXI RANK (Origin), DENNEBOOM/MAMELODI MAIN TAXI RANK (Destination) -GPTSH(MALLDTA)2115(1001QA1001P900195634)Dennboom into Tsamaya road and turn left and proceed into Stormvoel road proceed and pass Eersterus load and offload and proceed straight to East Lynn load and offload and proceed into Traffic Circle turn right into Fry Street proceed and turn left into Benswart Street proceed into Cordonia street offload and load proceed into Waverley Mall load and offload turn left into Heritzog proceed into Frates road and turn left load and offload proceed into Benswart Street turn right load and offload proceed into Voortrekker road load and offload proceed into Lavender road pass Wonderboom Junction load and offload proceed into Fred Nicholson Street load and offload proceed pass Eugen Marais Hospital load and offload proceed cross Voortrekker road load and offload turn right into Hendrick Verwoed Drive proceed and turn left into Benswart road load and offload proceed and turn left into Stormvoel road load and offload proceed pass EastLynn load and offload pass Eersterus load and offload proceed into Treed into Denneboom.

7.1.1.1 MAHUBE VALLEY (MAMELODI EAST) (Origin), Akasia (Northern Pretoria) (Destination) -

GPTSH(MALLDTA)2012A1(1000PR1201GG00195633)From Mamelodi East Taxi Rank (Mahube) turn left into Tsamaya Drive proceed at Balebogeng turn right into Cross Street proceed turn left into Ledwaba street proceed turn left into Sibande street proceed turn left into Tsomo Street proceed at the Traffic Circle turn left into Shabangu Street proceed at Maseko temporary allocated Taxi Rank load and turn right into Pitje Street proceed at Traffic Circle turn left into Sekhukhune Street proceed at Traffic Circle turn left into Maphalla Street proceed at Traffic Circle load and turn left into Denneboom Drive proceed turn right at Stormvoel Road proceed turn right Jan Cotzee Street proceed at Spar Shopping Centre offload proceed at Baviaan Road turn right proceed turn 165

7.1.) Proposed List of Routes

left into Zambezi Drive using our original Road to Akasia and back.

7.1.1.1 MAHUBE VALLEY (MAMELODI EAST) (Origin), CENTURION CBD MAIN TAXI RANK (Destination) -GPTSH(MALLDTA)2114(1000PR1001U900195631)From Mahube Maxcity Taxi Rank turn left to Hans Strydjom Road proceed turn left into Hector Peterson Avenue proceed to Lusaka at Trafic Circle on Konyane Street offload and load and get back to Hector Peterson Road proceed into Hector Peterson Avenue proceed past Kgarara Avenue on the left proceed past Tepanyeko Avenue on the right proceed pick - up at corner at Tshukudu street next to Victory General Dealer proceed past Meetsee – A – Bophelo Primary School on the right proceed past Benjamin Seema street proceed past Maswanganye street proceed past Benjamin Seema street on the right proceed Shubane Street on the left past Napasadi Street on the right proceed past the clinic on the left past Ndwandwa Street on the right past Rev. Smith Street on the right turn left into Hans Strydjom proceed past Shilovane Street proceed past Mohwelere street / Hintercand Avenue and Vista University Campus on the right proceed past Hartherland Landfill Road on the left proceed past Nellmapuis on the right proceed past Alwyn street on the right proceed past Pretoria road (104) proceed and turn right into the N4 Pretoria highway past Gateway industrial park on the right proceed to Simon Vermooten drive off- ramp on the left past Rousseau road off - ramp on the left past Watermeyer street off -ramp on the left proceed past CSIR on the left and turn left into the (N1) Johannesburg proceed past the King highway bridge proceed past Meiring Nause (M6) off - ramp on the laft proceed past Lynnwood road off- ramp on the left past Garsfontein road bridge (M10) proceed past Rigel Avenue off-ramp on the left proceed past OR Tambo International Airport (21) proceed at (M18) Botha Avenue. From (N1) Johannesburg South proceed on (M18) Botha Avenue and turn right into Alexandra roads proceed past Jean Avenue proceed past Agri company offices on the right offload and load proceed and turn left into john Vooster Drive (M17) proceed past the engine garage on the right proceed past the highveld Spar shopping centre on the right offload and load proceed past Golf Estate on the left offload and load proceed past Golf Estate on the left offload and load past Damelin College on the right on the right and proceed past Nellmapius Raod and turn right into South downs Mall drop off and load proceed and back with John Vooster Drive (M17) to the CBD Taxi Rank, Centurion Drop Off. RETURN JOURNEY

Pick- up from the CBD Taxi Rank in Centurion turn right into Lechen Avenue and turn right into South Street past Continental Tyres and Tiger Wheel and tyre and turn right into Heuwel Street proceed and turn left into John Vooster Drive 0(M17) proceed past the Centurion gate Mall and turn left into (N1) Polokwane Highway and proceed in the same route in reverse and drop – off Lusaka at the Traffic Circle on Kenyana street.

- 7.1.1.1 Eerste Fabrieke (Eerste Fabrieke Station) (Origin), NELLMAPIUS MAIN TAXI RANK (Destination) -GPTSH(MALLDTA)2116(1000PP1001Q900195635)EERSTE FABRIEKE TAXI RANK TO LUSAKA VIA NELLMAPUIS From Eerste Fabrieke Taxi rank proceed turn left into Alwyn Street load and offload proceed into Traffic circle load and offload turn left into Hanstrydom road load and offload proceed turn right into Hatherley road load and offload proceed into Hatherley Cemetry and surrounding sections (Areas) load and offload turn and return back to Hanstrydom turn right proceed load and offload proceed turn right into Mohwelere Street load and offload proceed turn right to Hanstrydom proceed load and offload into Mahube Valley Maxcity proceed to StoffelPark load and offload return using the same route to Eerste Fabrieke Station.
- 7.1.1.1 DENNEBOOM STATION MAIN TAXI RANK (Origin), CENTURION CBD MAIN TAXI RANK (Destination) -GPTSH(MALLDTA)2117(1001MY1001U900195637)From DenneboomTaxi rank turn left into Tsamaya Road proceed at Masakhane Bridge ¡V turn left into Watloo road proceed and join Watermeyer road, turn right into N4 highway proceed and turn left into N1 Johannesburg highway ¡V proceed until John Vorster Drive offramp ¡V proceed until Lenchen Avenue North ¡V turn right and turn left into Centurion Taxi Rank and return (Back to Denneboom) turn into South street and turn left into Hendrick Verwoed (R25)street change into John Vorster drive Witbank and proceed / turn left into Watermeyer road ¡V change into Watloo road and turn left into Zasm road into Denneboom Taxi Rank. fæ ALTENATIVE ROAD FROM DENNEBOOM TO CENTURION TAXI RANK

From Denneboom Taxi rank turn left to Tsamaya road, proceed straight to Sternvoort Road ¡V turn left into Petrolium road, proceed, turn right to Watloo Road, turn left into Pretoria Road proceed and turn right into Hans Strydjom road ¡V proceed straight and join Delmas road join Littleton road ¡V turn right into Centurion Taxi rank ¡V offload and load turn right into Botha street, again go back to Denneboom Taxi Rank in Mamelodi using the same route.

Turn left into Botha Ave, proceed turn right into M10, left into Sunderland Ridge, proceed to M10 Garsfontein, proceed pass R21, proceed pass M29 proceed pass M57, proceed pass M50 Delmas Road, proceed pass M33 into Lynwood Ridge, proceed pass M30 into Menlyn proceed pass Gildah Street proceed pass S. T. Barnard Road proceed pass M11 Atterbury Road proceed pass M6 Onbekend Road, proceed pass Silverlake, proceed to Circle pass over N4 Witbank Highway turn into Pretoria Road, proceed turn left into Simon Vermoeten Road ¡V proceed into Watlooo Road and turn into right into Tsamaya Road into Denneboom Taxi Rank.

1) AOGPGP0127596 2) MZ MAMOSADI 5901215597083 4	3) 3085 POELANO STR, EXT 4 NELLMAPIUS, PRETORIA, 0122 MAMELODI AMALGAMATED TAXI ASSOCIATION
4) not available New OL6)	5) 1 x 15 (Seating) Gazette Number: GPGTSHW913 (16 Jul 2019)

7.1.1.) Minibus taxi-type service

7.1.1.1. NELLMAPIUS MAIN TAXI RANK (Origin), BOSMAN STATION TAXI RANK (Destination) -

GPTSHMATA1906(1000PN10012)00052071)FROM NELLMAPIUS TAXI RANK, LOAD, PROCEED TO ALWYN STREET, TURN LEFT INTO LESEDI STREET, PROCEED TO OLD PRETORIA ROAD, TURN LEFT INTO SIMON VERMOTEN, PROCEED AND TURN RIGHT INTO N4, PROCEED TO PRETORIUS STREET, TURN LEFT INTO PAUL KRUGER STREET,TURN RIGHT INTO SCHIDING STREET,PROCEED TO BOSMAN STATION, OFFLOAD,

RETURN BY TURNING RIGHT INTO JACOB MAREE STREET, TURN RIGHT INTO SCHOEMAN STREET, BACK INTO N4 EAST, PROCEED TURN LEFT INTO SIMON VERMOTEN, PROCEED AND TURN RIGHT INTO OLD PRETORIA ROAD, PROCEED AND ENTER NELLMAPIUS TAXI RANK, OFFLOAD AND LOAD ALL THE WAY.

7.1.1.2. NELLMAPIUS MAIN TAXI RANK (Origin), PRETORIA BLOED STREET MAIN TAXI RANK (Destination) -GPTSHMATA1907(1000PN1001OL00052072)FROM NELLMIPIUS TAXI RANK, LOAD, PROCEED INTO ALWYN STREET, TURN RIGHT INTO OLD PRETORIA ROAD, PROCEED AND TURN LEFT INTO WATERMEYER ROAD, PROCEED AND TURN RIGHT INTO N4 WEST, PROCEED TO PRETORIA STREET, PROCEED AND TURN RIGHT INTO BEATRICE STREET, PROCEEDAND TURN LEFT INTO DR SALVAGE ROAD, PROCEED TO BLOED STREET, OFFLOAD AND LOAD ALL THE WAY.

RETURN ROUTE:

FROM BLOED STREET, LOAD, TURN RIGHT INTO BOOM STREET, PROCEED AND TURN RIGHT INTO PRINSLOO STREET, PROCEED AND TURN RIGHT INOT PRINSLOO STREET, PROCEED AND TURN LEFT INTO WATERMEYER ROAD, PROCEED AND TURN RIGHT INTO PRETORIA ROAD, PROCEED AND TURN LEFT INTO ALWYN STREET, PROCEED AND ENTER NELLMAPIUS TAXI RANK, OFFLOAD AND LOAD ALL THE WAY.

7.1.1.3. NELLMAPIUS TAXI RANK (Origin), MARABASTAD\JERUSELEM TAXI RANK (Destination) -GPTSHMATA1904(1000PO1001IF00052069)FROM NELLMAPIUS TOWNSHIP MAIN TAXI RANK, LOAD, PROCEED TO ALWYN STREET, TURN RIGHT INTO OLD PRETORIA STREET,TURN RIGHT INTO HANS STRYDOM, TURN RIGHT INTO N4 WEST,PROCEED TO PRETORIUS STREET, PROCEED AND TURN RIGHT INTO BOSMAN STREET,PROCEED TURN LEFT INTO BLOEDSTREET, PROCEED TURN RIGHT INTO JERUSALEM STREET, PROCEED AND ENTER JERUSALEM TAXI RANK, OFFLOAD AND LOAD.

RETURN ROUTE:

FROM JERUSALEM TAXI RANK, LOAD, PROCEED TO BOOM STREET, PROCEED AND TURN RIGHTY INTO ANDRIES STREET, PROCEED AND TUR NLEFT INTO SCHOEMAN STREET, PROCEED TO N2 EAST, PROCEED, TURN HANS STRYDOM STREET, PROCEED AND TURN LEFT INTO OLD PRETORIA ROAD, PROCEED AND TURN ALWYN STREET, PROCEED AND ENTER NELLMAPIUS TOWN, OFFLAOD AND LOAD ALL THE WAY.

7.1.1.4. NELLMAPIUS MAIN TAXI RANK (Origin), PRINSLOO TEMPORARY ALLOCATED TAXI RANK (Destination) -GPTSHMATA1905(1000PN1000LT00052070)FROM NELLMAPIUS MAIN TAXI RANK, LOAD, PROCEED TO ALWYN STREET, TURN RIGHT INTO OLD PRETORIA ROAD, PROCEED TO CHURCH STREET, PROCEED AND TUR NLEFT IJNTO PRINSLOO STREET, TURN RIGHT INTO PRETORIA STREET, PROCEED AND TURN RIGHT INTO VANDERWALT STREET, PROCEED TO BLOED TAXI RANK, OFFLOAD, PROCEED AND TURN RIGHT INTO BOOM STREET, PROCEED INTO PRINSLOO STREET, AND ENTER PRINSLOO STREET TEMPORARY RANK, OFFLOAD AND LOAD ALL THE WAY.

RETURN ROUTE:

FROM PRINSLOO STREET TEMPORARY TAXI RANK, LOAD, PROCEED AND TURN LEFT INTO CHURCH STREET, PROCEED TO OLD PRETORIA ROAD, PROCEED AND TURN LEFT INTO ALWYN STREET, AND ENTER NELLMAPIUS TAXI RANK, OFFLOAD AND LOAD ALL THE WAY.

7.1.1.5. DENNEBOOM/MAMELODI EAST TAXI RANK (Origin), MARABASTAD VIA GEZINA/SOUTPAN/CHAMBELIN (Destination) - GPTSHMATA1903A3(1001MY1001IF00052051)FROM MAMELODI EAST TAXI RANK, LOAD, TURN LEFT INTO TSAMAYA ROAD, TURN RIGHT INTO CROSS ROAD, PROCEED INTO LEDWABA STREET, PROCEED INTO SIBANDA STREET, TURN RIGHT INTO TSAMAYA ROAD, PASS DENNEBOOM TAXI RANK, PROCEED TO STORMVEOL ROAD, PROCEED TO MICHAEL BRINK STREET, TURN LEFT INTO D.F. MALAN, TURN RIGHT INTO H.F VERWOED DRIVE, PROCEED AND TURN RIGHT INTO DR SALVAGE ROAD, PROCEED TURN LEFT INTO BLOED STREET, PROCEED TURN RIGHT INTO JERUSALEM STREET, PROCEED AND ENTER JERUSALEM TAXI RANK, OFFLOAD AND LOAD ALL THE WAY.

RETURN ROUTE:

FROM JERUSALEM TAXI RANK, LOAD, PROCEED TO BOOM STREET, PROCEED AND TURN LEFT INTO DR SALVAGE STREET, PROCEED AND TURN LEFT INTO VOORTREKKER ROAD, PROCEED TURN RIGHT INTO FREDERIKA STREET, PROCEED AND TURN RIGHT INTO FRATES STREET, PROCEED AND TURN LEFT INTO MICHAEL BRINK, PROCEED TO STORMVOEL ROAD, PROCEED AND TURN RIGHT INTO MASAKHANE ROAD,

PROCEED INTO TSAMAYA ROAD, TURN LEFT INTO SIBANDA STREET, TURN RIGHT INTO LEDWABA STREET, PROCEED INTO CROSS ROAD, PROCEED AND TURN LEFT INTO TSAMAYA ROAD, PROCEED AND ENTER MAMELODI EAST TAXI RANK, OFFLOAD AND ALL THE WAY.

7.1.1.6. DENNEBOOM/MAMELODI EAST TAXI RANK (Origin), MARABASTAD VIA GEZINA/SOUTPAN/CHAMBELIN (Destination) - GPTSHMATA1903A4(1001MY1001IF00052052)FROM MAMELODI EAST TAXI RANK, LOAD, TURN LEFT INTO TSAMAYA ROAD, TURN RIGHT INTO CROSS ROAD, PROCEED INTO LEDWABA STREET, PROCEED INTO SIBANDA STREET, TURN RIGHT INTO TSAMAYA ROAD, PASS DENNEBOOM TAXI RANK, PROCEED TO STORMVEOL ROAD, TURN LEFT INTO SOUTPAN ROAD, PROCEED TO DR SALVAGE ROAD, PROCEED STRAIGHT INTO BLOED STREET, OFFLOAD AND LOAD, PROCEED AND TURN RIGHT INTO JERUSALEM STREET, PROCEED AND ENTER MARABASTAD MAIN TAXI RANK, OFFLOAD AND LOAD.

RETURN USING SAME ROUTE

7.1.1.7. DENNEBOOM STATION MAIN TAXI RANK (Origin), BOSMAN STATION TAXI RANK (Destination) -GPTSHMATA1902(1001MY1001K100052041)FROM DENNEBOOM STATION MAIN TAXI RANK, LOAD, PROCEED STRAIGHT INTO MASAKHANE ROAD, PROCEED STRAIGHT INTO WATLOO ROAD, PROCEED STRAIGHT INTO WATERMEYER ROAD, PROCEED AND TURN RIGHT INTO N4 WEST, PROCEED STRAIGHT INTO PRETORIUS STREET, PROCEED AND TURN LEFT INTO GORDON ROAD, LOAD AND OFFLOAD, PROCEED AND TURN RIGHT INTO DUNCAN STREET, OFFLOAD ONLY, PROCEED AND TURN RIGHT INTO LYNWOOD ROAD, LOAD AND OFFLOAD, PROCEED AND TURN RIGHT INTO PARK STREET, OFFLOAD, PROCEED AND PASS LOFTUS STADIUM, PROCEED AND TURN LEFT INTO ANDRIES STREET OFFLOAD PROCEED AND TURN RIGHT INTO BOSMAN STATION MAIN TAXI RANK, LOAD AND OFFLOAD.

RETURN USING SAME ROUTE:

7.1.1.8. DENNEBOOM/MAMELODI EAST TAXI RANK (Origin), MARABASTAD VIA GEZINA/SOUTPAN/CHAMBELIN (Destination) - GPTSHMATA1903(1001MY1001IF00052042)(A) FROM DENNEBOOM TAXI RANK, LOAD, TURN LEFT INTO TSAMAYA ROAD, PROCEED TO STORMVEOL ROAD, PROCEED TO MICHAEL BRINK STREET, TURN LEFT INTO D.F. MALAN, TURN RIGHT INTO H.F VERWOED DRIVE, PROCEED AND TURN RIGHT INTO DR SALVAGE ROAD, PROCEED TURN LEFT INTO BLOED STREET, PROCEED TURN RIGHT INTO JERUSALEM STREET, PROCEED AND ENTER JERUSALEM TAXI RANK, OFFLOAD AND LOAD ALL THE WAY.

RETURN ROUTE:

FROM JERUSALEM TAXI RANK, LOAD, PROCEED TO BOOM STREET, PROCEED AND TURN LEFT INTO DR SALVAGE STREET, PROCEED AND TURN LEFT INTO VOORTREKKER ROAD, PROCEED TURN RIGHT INTO FREDERIKA STREET, PROCEED AND STURN RIGHT INTO FRATES STREET, PROCED AND TURN LEFT INTO MICHAEL BRIK, PROCEED TO STORMVOEL ROAD, PROCEED AND TURN RIGHT INTO MASAKHANE ROAD, PROCEED AND TURN RIGHT INTO ZASM STREET, TURN RIGHT INTO MASAKHANE STREET, PROCEED AND ENTER DENNEBOOM TAXI RANK, OFFLOAD AND LOAD ALL THE WAY.

7.1.1.9. DENNEBOOM/MAMELODI EAST TAXI RANK (Origin), MARABASTAD VIA GEZINA/SOUTPAN/CHAMBELIN (Destination) - GPTSHMATA1903A1(1001MY1001IF00052044)FROM DENNEBOOM TAXI RANK, LOAD, TURN LEFT INTO TSAMAYA ROAD, PROCEED TO STORMVOEL, PROCEED AND TURN LEFT INTO SOUTPAN ROAD, PROCEED TO BLOED STREET, OFFLOAD ONLY, TURN RIGHT INTO JERUSALEM STREET, PROCEED AND ENTER JERUSALEM TAXI RANK, OFFLOAD AND LOAD ALL THE WAY.

RETURN ROUTE:

FROM JERUSALEM TAXI RANK, LOAD, TURN RIGHT INTO BOOM STREET, PROCEED TO DR SALVAGE, PROCEED TO SOUTPAN ROAD, PROCEED AND TURN LEFT INTO SOUTPAN, PROCEED INTO MICHAEL BRINK, PROCEED TO STORMVOEL, PROCEED TO MASAKHANE ROAD, PROCEED AND TURN RIGHT INTO ZASM STREET, TURN RIGHT INTO MASAKHANE STREET, PROCEED AND ENTER DENNEBOOM TAXI RANK, OFFLOAD AND LOAD ALL THE WAY.

7.1.1.1 DENNEBOOM/MAMELODI EAST TAXI RANK (Origin), MARABASTAD VIA GEZINA/SOUTPAN/CHAMBELIN (Destination) - GPTSHMATA1903A2(1001MY1001IF00052045)FROM DENNEBOOM TAXI RANK, TURN RIGHT INTO TSAMAYA ROAD, PROCEED TO STORMVOEL ROAD,PROCEED TO MICHAEL BRINK, TURN LEFT INTO CHAMBERLIAN ROAD, PROCEED TURN RIGHT INTO SOUTPAN ROAD,PROCEED TO BLOED STREET, OFFLOAD ONLY, TURN RIGHT INTO JERUSALEM STREET, PROCEED AND ENTER JERUSALEM TAXI RANK, OFFLOAD AND LOAD ALL THE WAY.

RETURN ROUTE:

FROM JERUSALEM TAXI RANK, LOAD, TURN RIGHT INTO BOOM STREET, PROCEED TO DR SALVAGE, PROCEED TO SOUTPAN ROAD, PROCEED AND TURN LEFT INTO SOUTPAN, PROCEED TO STORMVOEL, PROCEED TO MASAKHANE ROAD, PROCEED AND TURN RIGHT INTO ZASM STREET, TURN RIGHT INTO

MASAKHANE STREET, PROCEED AND ENTER DENNEBOOM TAXI RANK, OFFLOAD AND LOAD ALL THE WAY

7.1.1.1 DENNEBOOM STATION MAIN TAXI RANK (Origin), PRETORIA BLOED STREET MAIN TAXI RANK (Destination) -GPTSHMATA1901(1001MY1001OL00052037)FROM DENNEBOOM/MAMELODI EAST TAXI RANK, LOAD, TURN LEFT INTO TSAMAYA ROAD,PROCEED TO WATLOO ROAD, TURN RIGHT INTO OLD PRETORIA ROAD, PROCEED INTO CHURCH STREET, PROCEED AND TURN LEFT INTO PRINSLOO STREET,TURN RIGHT INTO PRETORIUS STREET, TURN RIGHT INTO VANDER WALT STREET, PROCEED AND TURN RIGHT INTO BLOED STREET TAXI RANK, OFFLOAD AND LOAD. OFFLOAD AND LOAD ALL THE WAY.

RETURN ROUTE:

FROM BLOED STREET MAIN TAXI RANK, LOAD, TURN RIGHT INTO PRINSLOO STREET, PROCEED AND TURN LEFT INTO VERMELEUN STREET, PROCEED INTO CHURCH STREET, PROCEED TO OLD PRETORIA ROAD, PROCEED AND TURN LEFT INTO WATLOO ROAD, TURN INTO ZASM STREET, TURN INTO MASAKHANE ROAD, PROCEED AND ENTER DENNEBOOM/ MAMELODI EAST TAXI RANK, OFFLOAD AND LOAD ALL THE WAY.

7.1.1.1 DENNEBOOM\MAMELODI MAIN TAXI RANK (Origin), PRETORIA CBD (Destination) -GPTSHMATA1901A1(1001MY1001OL00052038)ALTERNATIVE 1. FROM DENNEBOOM STATION MAIN TAXI RANK, PROCEED AND JOIN PRETORIUS STREET, COLBAYN, PROCEED AND TURN LEFT INTO HEMILTON ROAD, TURN RIGHT IN EASLYN STREET, PROCEED FOR SUNNYED FOR STATION STREET, PROCEED FOR THE STREET, PROCEED FOR STREET, PROCEED FOR

SUNNYSIDE, JOIN SKINNER STREET, TURN RIGHT VAN DER WALT STREET, PROCEED INTO BLOED STREET, PROCEED TO BLOED STREET MAIN TAXI RANK, OFFLOAD ONLY,

RETURN ROUTE:

FROM BLOED STREET MAIN TAXI RANK, TURN RIGHT INTO BOOM STREET, TURN RIGHT INTO PRINSLOO STREET, LOAD, PROCEED AND TURN LEFT INTO SCHOEMAN STREET, PROCEED STRAIGHT INTO N4 EAST, TURN LEFT INTO WATERMEYER STREET, PROCEED STRAIGHT INTO WATLOO ROAD, PROCEED AND TURN LEFT INTO ZASM STREET, PROCEED AND TURN RIGHT INTO MASAKHANE STREET, PROCEED AND ENTER DENNEBOOM STATION MAIN TAXI RANK. OFFLOAD AND LOAD.

7.1.1.1 DENNEBOOM STATION MAIN TAXI RANK (Origin), SHELL GARAGE\PHOMOLONG\EXT 6 TEMPORARY ALLOCATED TAXI RANK (Destination) - GPTSHMATA1909(1001MY1000GX00052075)FROM DENNEBOOM STATION MAIN TAXI RANK, LOAD, TURN RIGHT INTO TSAMAYA ROAD PROCEED AND TURN RIGHT INTO HINTER LAND DRIVE PROCEED AND PASS HANS STRYDOM ROAD, DROP OFF AND LOAD,PROCEED AND CHANGE INTO MOHWELERENG STREET PROCEED UP TO HANS STRYDOM ROAD DROP OFF AND LOAD.

RETURN1:

FROM MAHWELERENG TURN LEFT INTO HANS STRYDOM ROAD, PROCEED TURN RIGHT INTO HINTER LAND DRIVE, PROCEED TURN LEFT INTO TSAMAYA ROAD PROCEED TURN LEFT INTO DENNEBOOM MAIN TAXI RANK, DROP OFF AND LOAD.

- 7.1.1.1 DENNEBOOM STATION MAIN TAXI RANK (Origin), LION BRIDGE\MOTIMALENYORA\EXT 4 TEMPORARY ALLOCATED TAXI RANK (Destination) - GPTSHMATA1910(1001MY1001MY00052076)FROM DENNEBOOM STATION MAIN TAXI RANK .TURN RIGHT INTO TSAMAYA ROAD PROCEED AND TURN RIGHT INTO PHIRI STREET PROCEED TURN LEFT INTO HINTER LAND DRIVE PROCEED AND TURN LEFT INTO BROADWAY DRIVE ,PROCEED AND JOIN PHATUDI STREET,PROCEED TURN LEFT INTO TSAMAYA ROAD ,PROCEED NAD TURN LEFT INTO THE DENNEBOOM MAIN TAXI RANK.DROP OFF AND LOAD.
- 7.1.1.1 NELLMAPIUS MAIN TAXI RANK (Origin), PRETORIA BLOED STREET MAIN TAXI RANK (Destination) -GPTSHMATA1907A1(1000PN10010L00052073)FROM NELLMIPIUS TAXI RANK, LOAD, PROCEED ALWYN STREET, TURN RIGHT INTO OLD PRETORIA ROAD, PROCEED TRURN RIGHT INTO SILVERTON OAKLAND ROAD, PROCEED TO STORMVOEL ROAD, PROCEED TO MICHAEL BRINK ROAD, PROCEED AND TURN LEFT INTO H.F. VERWOED DRIVE, PROCEED AND TURN RIGHT INTO DOCTOR SAVAGE ROAD, PROCEDD TO BLOED STREET RANK OFFLOAD AND LOAD ALL THE WAY.

RETURN ROUTE:

FROM BLOED STREET TAXI RANK, TURN RIGHT INTO BOOM STREET, PROCEED TO DR SALVAGE ROAD, TURN LEFT INOT VOORTREKKER ROAD, PROCEED TURN RIGHT INTO FREDERIKA STREET, PROCEED AND TURN RIGHT INTO FRATES DRIVE, TURN LEFT INTO MICHAEL BRINK STREET, PROCEED TO STORMVOEL ROAD, PROCEED AND TURN RIGHT INTO SILVERTON AUCKLAND ROAD, PROCEED AND TURN RIGHT INTO PRETORIA ROAD, PROCEED AND TURN LEFT INTO ALWYN ROAD, PROCEED AND ENTER NELLMAPIUS TAXI RANK, OFFLOAD AND LOAD ALL THE WAY.

7.1.1.1 DENNEBOOM STATION MAIN TAXI RANK (Origin), BUFFERZONE/IKAGENG/PHOMOLONG/MAMELODI EXTENSION 6 TEMPORARY ALLOCATED TAXI RANK (Destination) -GPTSHMATA1908(1001MY1000GX00052074)FROM DENNEBOOM STATION MAIN TAXI RANK, LOAD, TURN RIGHT

INTO TSAMAYA ROAD PROCEED INTO SERAPENG STREET, PASS MAMELODI DAY HOSPITAL PROCEED ,TURN LEFT INTO MOTIMALENYORA STREET, DROP OFF AND LOAD,PROCEED AND TURN RIGHT INTO POLOMETSI STREET, DROP OFF AND LOAD,TURN RIGHT INTO MOLOKOLOKO STREET DROP OFF AND LOAD ,PROCEED TURN RIGHT INTO HINTER LAND DRIVE,PROCEED AND PASS HANS STRYDOM ROAD, DROP OFF AND LOAD,PROCEED AND CHANGE INTO MOHWELERENG STREET PROCEED UP TO HANS STRYDOM ROAD DROP OFF AND LOAD.

RETURN BACK USING THE SAME ROUTES LOAD.

7.1.1.1 DENNEBOOM\MAMELODI MAIN TAXI RANK (Origin), CENTURION TAXI RANK (Destination) -

GPTSH(MATA)1935(1001P91001KT00170561)ALTERNATIVE: From N1 turn left into Rigel Avenue, turn right into Rigel Avenue proceed straight and turn left into Nepture street proceed and turn left into Orion street and turn right into Muskejaad street proceed turn right into Cliff street proceed into Skilpal street proceed and turn left into Elephant street proceed and turn left into Cliff street.

Proceed and off rand into Delmas Road turn right into Hans strydom proceed and join M10 Sunderland Ridge turn left into Kruger Avenue turn right into Hofmeyer turn left into Botha Avenue proceed and turn right into M19 Cantonment Road.

Proceed and join Rabie proceed and turn left into Jean Avenue proceed and turn right into Hendrick Verwoed Avenue. Proceed and turn left into Embarkment road proceed and turn right into Gordon Hood and turn left into Heuwel Avenue proceed and turn right into Mike Crawford street proceed into Centurion taxi rank.

RETURN ROUTE FROM CENTURION TO MAMELODI

Nellmapius to John Voster.

From Centurion main taxi rank proceed and turn right into South street proceed and turn right into Heuwel street proceed and turn left into John Voster proceed and turn left into Nellmapius road proceed straight pass R21 proceed and turn left into Delmas Road proceed and turn right into N1 north proceed and join N4 proceed and turn left into Water Meyer proceed and join Watloo Road proceed and turn right into Tsamaya Road, proceed and turn right into Denneboom main taxi rank.

7.1.1.1 Silverton (Old Pretoria Rd) (Origin), EASTLYN PLAZA MAIN TAXI RANK (Destination) -

GPTSH(MATA)1936(1000PH1001TZ00170565)From Silverton station on Moreleta street proceed straight towards west turn right into Dykor street proceed straight, turn left into Stormvoel street proceed straight turn right into Malgas road and turn left into East Lynn taxi rank. Drop off and load all the way.

B. From Silverton station on Moreleta street towards west proceed straight turn right into Cresswell street proceed turn left into koedoespoort street proceed straight into Baviaanspoort road and turn left into Malgas street and turn left into East Lynn taxi tank. Drop off and load all the way.

7.1.1.1 DENNEBOOM STATION MAIN TAXI RANK (Origin), DENNILTON MAIN TAXI RANK* (Destination) -GPSTH(MATA)1933 (1001MY10020G00170533)FROM DENNEBOOM/ MAMELODI EAST TAXI RANK LOAD, TURN RIGHT INTO TSAMAYA ROAD, PROCEED AND TURN LEFT INTO BAVIAAN ROAD, PROCEED STRAIGHT AND JOIN MOLOTO, PROCEED AND PASS MOLOTO VILLAGE, PROCEED AND TURN LEFT INTO KWAMHLANGA TAXI RANK, OFF LOAD AND RETURN BACK TO MOLOTO ROAD, PROCEED AND TURN RIGHT INTO DENNILTON ROAD, PROCEED AND OFFF LOAD AT MOTHETSI SHOPPING CENTER, PHILADELPHIA HOSPITAL, TURN RIGHT INTO VERINA ROAD, TURN LEFT INTO DENNILTON TAXI RANK, OFFLOAD AND LOAD.

RETURN BACK SAME ROUTE TO DENNEBOOM /MAMELODI EAST TAXI RANK.

7.1.1.2 Silverton (Old Pretoria Rd) (Origin), Silverton (Old Pretoria Rd) (Destination) -

GPTSH(MATA)1937(1000PH1000PH00170570)FROM SILVERTON RAILWAY STATION TO AROUND SILVERTON AREA

From Silverton station on Moreleta street towards west proceed straight turn left into Cresswell street proceed turn right into Pretoria Road proceed straight turn left into Cussonia street proceed straight turn left into Onida street proceed join Fakkel street proceed straight turn left into Moreleta street to Silverton station load and off load. Drop off and load all the way.

B. From Silverton station on Moreleta street toward west into Dykor street proceed straight turn left into Pretoria street proceed and turn right into Fakkel street proceed and turn left into President street proceed straight turn left into Van wyk street proceed straight turn left into Jansmyn street proceed and turn right into Fountain street proceed turn left into Moreleta street. Proceed up to Silverton station informal taxi rank, drop off and load all the way.

7.1.1.2 DENNEBOOM\MAMELODI MAIN TAXI RANK (Origin), DE LA REY (Lyttleton Manor) (Destination) -

GPTSH(MATA)1938(1001P91372YD00170574)ALTERNATIVE

From Denneboom – Simon Ver Mooten turn left proceed – drop and load on corner Hans Strydom (M10) and R104 (Bronkhorstpruit) proceed straight drop and load into Mooiplaas A.H. proceed into Pienaarspoort A.H. area drop and load proceed and turn right on R515 (R25) Kempton park.

Proceed into Bapsfontein A.H. Road. Proceed drop & load in Donkerhoek A.H. area proceed drop/load in Boschkop A.H. area proceed drop/load in Kanana informal settlement area.

Proceed and turn left into R25 drop/load on Rietfontein A.H. area proceed drop/load in Dorstfontein A.H. area proceed drop/load in Vaalbank A.H. area. Proceed and turn left into Dela Ray street proceed turn right into Lamhan street informal taxi rank.

Return the same route drop off and load all the way.

RETURN ROUTE

From Onbekend informal taxi rank proceed straight on R25 Bronkhorstpruit Road proceed and pass corner M6 and R25 informal taxi rank proceed on R25 north and turn left into R515 (R25) proceed and turn left into R104 proceed and turn right into Hans Strydom proceed into Mamelodi East taxi rank drop off and load all the way.

7.1.1.2 DENNEBOOM STATION MAIN TAXI RANK (Origin), PHASE 5\RDP\LUSAKA\EXT1\EXT 5 TEMPORARY ALLOACTED TAXI RANK (Destination) - GPTSHMATA1911(1001MY1205RN00052079)FROM DENNEBOOM STATION MAIN TAXI RANK .TURN RIGHT INTO TSAMAYA ROAD PROCEED AND TURN RIGHT INTO SHILOBANE STREET DROP OFF AND LOAD,PROCEED TURN LEFT INTO HANS STRYDOM ROAD,PROCEED AND TURN RIGHT INTO HECTOR PIETERSON DRIVE DROP OFF AND LOAD.

RETURN BACK USING THE SAME ROUTES.

- 7.1.1.2 DENNEBOOM STATION MAIN TAXI RANK (Origin), MAHUBE\EXT10\EXT17 TEMPORARY ALLOCATED TAXI RANK (Destination) - GPTSHMATA1912(1001MY1000NP00052081)FROM DENNEBOOM STATION MAIN TAXI RANK .TURN RIGHT INTO TSAMAYA ROAD PROCEED AND TURN RIGHT INTO MALULEKE STREET, JOIN HANS STRYDOM,TURN LEFT IN TSAMAYA ROAD PROCEED AND TURN LEFT INTO DENNEBOOM STATION MAIN TAXI RANK.
- 7.1.1.2 DENNEBOOM STATION MAIN TAXI RANK (Origin), SANDS\MASEKO TEMPORARY ALLOCATED TAXI RANK (Destination) - GPTSHMATA1913(1001MY138EEQ00052086)FROM DENNEBOOM STATION MAIN TAXI RANK .TURN RIGHT INTO TSAMAYA ROAD PROCEED AND TURN LEFT INTO DR REBEIRO DRIVE, TURN RIGHT INTO SHABANGU STREET, AND PROCEED PASS MASEKO SHOPPING CENTRE, PROCEED AND JOIN TSOMO STREET, TURN LEFT INTO SIBANDA STREET, DROP OFF AND LOAD PROCEED TO WATERKLOOF STREET.THEN JOIN TSAMAYA ROAD, DROP OFF AND LOAD, THE PROCEED TO DENNEBOOM STATION MAIN TAXI RANK,

RETURN BACK USING THE SAME ROUTES.

7.1.1.2 DENNEBOOM STATION MAIN TAXI RANK (Origin), SANDS\KUBONE TEMPORARY ALLOCATED TAXI RANK (Destination) - GPTSHMATA1914(1001MY138AP600052094)FROM DENNEBOOM STATION MAIN TAXI RANK .TURN LEFT INTO TSAMAYA ROAD ,TURN RIGHT INTO MAKHUBELA STREET,DROP OFF AND LOAD ,JOIN KUBONE STREET,PROCEED INTO H.M PITJE STREET,TURN LEFT INTO TSOMO STREET DROP OFF AND LOAD,PROCEED TO BALEBOGENG CENTRE,DROP OFF AND LOAD.

RETURN BACK USING THE SAME ROUTES.

- 7.1.1.2 DENNEBOOM STATION MAIN TAXI RANK (Origin), Ga-Kgapane (Duiwelskloof) (Destination) -GPTSH(MATA)1939(1001MY1208Q810278267)DENNEBOOM /MAMELODI EAST TAXI RANK. GA-KGAPANE MAIN TAXI RANK FROM DENNEBOOM/MAMELODI EAST TAXI RANK, LOAD, TURN LEFT INTO TSAMAYA ROAD, PROCEED STRAIGHT AND JOIN STORMVOEL ROAD, TURN RIGHT INTO N1 NORTH, OFFRAMP INTO TZANEEN ROAD, PROCEED AND PASS PIETERSBURG, TURN RIGHT INTO SOLOMON DALE ROAD, PROCEED AND PASS MOEKETSI RAILWAY STATION, JOIN DUIWELKLOOF ROAD, TURN LEFT INTO MODJADJI DRIVE , TURN LEFT INTO GA-KGAPANE MAIN TAXI RANK. OFF-LOAD AND LOAD. RETURN BACK SAME ROUTE TO DENNEBOOM /MAMELODI EAST TAXI RANK.
- 7.1.1.2 DENNEBOOM/MAMELODI EAST TAXI RANK (Origin), SOSHANGUVE (SOSHANGUVE) (Destination) -GPTSH(MATA)1936A(1001QA1000MW00170899)From Denneboom Taxi Rank in Mamelodi via Stormvoel Road into N1 High way join to Bakwena Platinum Road- join Mabopane High Way (R80) – join Commissioner Street- proceed and turn right into Buitekant Street – proceed and turn left into Rietgat Taxi Rank and back to Mamelodi using the same route off loading only.

From Rietgat Taxi rank in Soshanguve- turn right into Buitekant Street- proceed into Commissioner Street – join Mabopane High Way (R80) join Bakwena Platinum Road join N1 High Way into Stormvoel Road turn right into Denneboom Taxi rank off loading only and return back to Soshanguve using the same route. ALTERNATIVE ROUTE

From Denneboom Taxi Rank in Mamelodi turn left into Stormvoel road, proceed with Stormvoel road, turn right into N1 Pietersburg High Way proceed and turn left into Walmanstal R163 road proceed and turn right into Hammanskraal R101 road, turn right into Rooival R101 road proceed and turn right into Soutpans M35 road, proceed and turn left into Soshanguve road and turn right into Commissioner road proceed and turn right into Buitekant Street proceed and turn left into Rietgat Taxi Rank in Soshanguve and return using the same route(back to denneboom taxi rank) in Mamelodi.

7.1.1.2 MAMELODI EAST TEMPORARY ALLOCATED TAXI RANK (Origin), ROSSLYN MAIN TAXI RANK (Destination) -GPTSH(MATA)1931A1(10024D1001Q600170903)From Mamelodi East informal Taxi Rank join Baviaan Road proceed and turn left into Zambezi/ cullinan Road proceed, drop and load at Baviaanspoort, kameeldrift, Zambezi Shopping mall, kolonade, Sinoville proceed and turn right into Lavender road, turn left into Onderstepoort, proceed and pass Akasia proceed and join Brits Road proceed and join Rosslyn road proceed and turn left into Rosslyn Shopping Centre proceed

and turn left into Rosslyn Taxi Rank drop and load all the way.

7.1.1.2 DENNEBOOM/MAMELODI EAST TAXI RANK (Origin), TEMBISA OAKMOOR TAXI RANK (Destination) -GPTSHMATA1932A1(1001MY1001MK10052127)FROM DENNEBOOM/MAMELODI EAST TAXI RANK LOAD, PROCEED AND JOIN MASAKHANE ROAD, PROCEED AND JOIN WATLOO ROAD, PROCEED AND JOIN WATER MEYER ROAD, TURN RIGHT INTO N4 WEST, PROCEED AND TURN LEFT INTO N1 SOUTH, PROCEED TURN LEFT INTO BOTHA AVENUE, DROP OFF AT IRENE STATION, PROCEED AND JOIN IRENE ROAD, PROCEED STRAIGHT UNTIL AT OLIFANTS FONTEIN ROAD DROP OFF, PROCEED AND PASS TEMBISA HOSPITAL DROP OFF, PROCEED AND JOIN BRIAN MAZIBUKO STREET, PROCEED STRAIGHT INTO TEMBISA OAKMOOR TAXI RANK DROP OFF AND LOAD.

RETURN BACK THE SAME ROUTE.

7.1.1.3 DENNEBOOM/MAMELODI EAST TAXI RANK (Origin), WONDERBOOM STATION/WONDERPARK/ROSSLYN (Destination) - GPTSHMATA1931A1(1001MY1000N900052125)FROM DENNEBOOM/MAMELODI EAST TAXI RANK LOAD, INTO TSAMAYA ROAD PROCEED AND JOIN STORMVOEL PROCEED TURN RIGHT INTO N1 TO PIETERSBURG PROCEED TURN LEFT INTO ZAMBESI DRIVE PROCEED PASS KOLONADE, SINOVILLE PROCEED AND TURN RIGHT INTO LAVENDER ROAD, TURN LEFT INTO ONDERSTEPOORT, PROCEED AND PASS AKASIA, PROCEED AND JOIN BRITS ROAD PROCEED AND JOIN ROSSELYN ROAD, PROCEED STRAIGHT INTO ROSSLYN TAXI RANK DROP OFF AND LOAD.

RETURN BACK THE SAME ROUTE. DROP OFF AND LOAD.

7.1.1.3 DENNEBOOM/MAMELODI EAST TAXI RANK (Origin), TEMBISA OAKMOOR TAXI RANK (Destination) -GPTSHMATA1932(1001MY1001MK10052126)FROM DENNEBOOM/MAMELODI EAST TAXI RANK LOAD, PROCEED AND JOIN MASAKHANE ROAD, PROCEED AND JOIN WATLOO ROAD, PROCEED AND JOIN WATER MEYER ROAD, TURN RIGHT INTO N4 WEST, PROCEED AND TURN LEFT INTO N1 SOUTH, PROCEED TURN LEFT INTO JAN SMUTS OFF RAMP (R21) PROCEED AND TURN LEFT INTO OLIFANTSFONTEIN OFF RAMP, TURN RIGHT OLD KEMPTON PARK ROAD DROP OFF, PROCEED STRAIGHT AND TURN LEFT INTO OLD KEMPTON PARK DROP OFF ROAD, TURN RIGHT INTO TEMBISA SOUTH ROAD DROP OFF, PROCEED AND TURN LEFT INTO BRIAN MAZIBUKO STREET DROP OFF, PROCEED STRAIGHT INTO TEMBISA OAKMOOR TAXI RANK DROP OFF AND LOAD.

RETURN BACK THE SAME ROUTE.

7.1.1.3 DENNEBOOM STATION MAIN TAXI RANK (Origin), NELLMAPIUS\EXT1,2,3,4 (Destination) -GPTSHMATA1916(1001MY1001PO00052312)FROM DENNEBOOM STATION MAIN TAXI RANK .TURN LEFT INTO MASAKHANE ROAD,JOIN SIMON VERMOOTEN ROAD,DROP OFF AND LOAD,TURN LEFT INTO PRETORIA ROAD,TURN LEFT INTO LOV DRIVE AVENUE INTO NELLMAPIUS. DROP OFF AND LOAD.

RETURN BACK THE SAME ROUTES.

7.1.1.3 DENNEBOOM STATION MAIN TAXI RANK (Origin), NEW ROAD\B3 TEMPORARY ALLOCATED TAXI RANK (Destination) - GPTSHMATA1915(1001MY13743Y00052095)FROM DENNEBOOM STATION MAIN TAXI RANK LOAD, TURN LEFT INTO TSAMAYA ROAD ,TURN RIGHT INTO MAKHUBELA STREET, DROP OFF AND LOAD,TURN LEFT INTO SHABANGU STREET, DROP OFF AND LOAD, TURN RIGHT INTO SIBANDA STREET, DROP OFF AND LOAD, PROCEED AND TURN RIGHT INTO MASEHLE STREET, DROP OFF AND LOAD, TURN RIGHT INTO KUBONE STREET, DROP OFF AND LOAD,

RETURN

FROM KUBONE STREET, PROCEED INTO MAKHUBELA STREET, DROP OFF AND LOAD, PROCEED AND TURN LEFT INTO TSAMAYA ROAD, DROP OFF AND LOAD, TURN RIGHT INTO DENNEBOOM STATION MAIN TAXI RANK.DROP OFF AND LOAD.

7.1.1.3 DENNEBOOM/MAMELODI EAST TAXI RANK (Origin), WATERKLOOF VIA HYPERAMA (INFORMALTAXI RANK) (Destination) - GPTSHMATA1917(1001MY1205O400052097)FROM DENNEBOOM/MAMELODI EAST TAXI RANK LOAD, PROCEED INTO MASAKHANE ROAD, DROP OFF AND LOAD PROCEED AND JOIN WATLOO ROAD, DROP OFF AND LOAD, PROCEED AND JOIN WATER MEYER STREET, DROP OFF AND LOAD, TURN LEFT INTO GLENWOOD ROAD, DROP OFF AND LOAD PROCEED AND TURN RIGHT INTO INGERSOL ROAD DROP OFF AND LOAD, PROCEED AND JOIN LOIS AVENUE DROP OFF AND LOAD, PROCEED STRAIGHT AND TURN RIGHT INTO HYPERAMA SHOPPING CENTRE DROP OFF AND LOAD.

RETURN BACK THE SAME ROUTE TO DENNEBOOM/ MAMELODI EAST TAXI RANK DROP OFF AND LOAD.

7.1.1.3 DENNEBOOM/MAMELODI EAST TAXI RANK (Origin), WATERKLOOF VIA LYNWOOD ROAD (BROOKLYN SHOPPING CENTRE) (Destination) - GPTSHMATA1918(1001MY1205O400052098)FROM DENNEBOOM/MAMELODI EAST TAXI RANK LOAD, PROCEED INTO MASAKHANE ROAD, PROCEED AND JOIN WATLOO ROAD, PROCEED AND JOIN WATER MEYER ROAD DROP OFF AND LOAD, PROCEED AND JOIN LYNBURG STREET DROP OFF AND LOAD. PROCEED AND TURN LEFT INTO GLENWOOD ROAD DROP OFF AND LOAD. TURN RIGHT INTO LYNWOOD ROAD DROP OFF AND LOAD, PROCEED STRAIGHT AND TURN LEFT INTO DUNCAN ROAD DROP OFF AND LOAD, TURN LEFT INTO CROWN STREET DROP OFF AND LOAD, PROCEED AND TURN RIGHT INTO BROOKLYN SHOPPING CENTRE DROP OFF AND LOAD.

RETURN BACK THE SAME ROUTE, DROP OFF AND LOAD.

7.1.1.3 DENNEBOOM/MAMELODI EAST TAXI RANK (Origin), ERASMUS KLOOF TAXI RANK (Destination) -GPTSHMATA1919(1001MY10011Q00052099)FROM DENNEBOOM/MAMELODI EAST TAXI RANK LOAD, PROCEED INTO MASAKHANE ROAD, TURN LEFT INTO SIMON VER MOOTEN ROAD DROP OFF AND LOAD, PROCEED STRAIGHT AND TURN LEFT INTO LYNWOOD ROAD DROP OFF AND LOAD, TURN RIGHT INTO HANS STRYDOM ROAD DROP OFF AND LOAD. PROCEED AND TURN LEFT INTO DELFY STREET DROP OFF AND LOAD. PROCEED AND TURN RIGHT INTO RUBEN STEIN ROAD DROP OFF AND LOAD, PROCEED STRAIGHT INTO ERASMUS KLOOF TAXI RANK DROP OFF AND LOAD.

RETURN BACK THE SAME ROUTE, AND DROPPING OFF AND LOAD.

7.1.1.3 DENNEBOOM/MAMELODI EAST TAXI RANK (Origin), SILVERLAKE TEMORARY ALLOCATED TAXI RANK (Destination) - GPTSHMATA1920(1001MY1000MM00052112)FROM DENNEBOOM/MAMELODI EAST TAXI RANK LOAD, PROCEED AND JOIN MASAKHANE ROAD, PROCEED AND JOIN SIMON VER MOOTEN ROAD DROP OFF AND LOAD, PROCEED AND TURN LEFT INTO LYNWOOD ROAD DROP OFF AND LOAD, PROCEED AND PASS HANSDRIJDOM ROAD, PROCEED STRAIGHT INTO SILVERLAKE TEMPORARY ALLOCATED TAXI RANK DROP OFF AND LOAD.

RFTURN

FROM SILVERLAKE TEMPORARY ALLOCATED TAXI RANK LOAD, PROCEED AND JOIN LYNWOOD ROAD. PROCEED STRAIGHT AND TURN RIGHT INTO SIMON VER MOOTEN ROAD DROP OFF AND LOAD. PROCEED AND JOIN ZASAM STREET DROP OFF AND LOAD, PROCEED AND TURN RIGHT INTO MASAKHANE ROAD, PROCEED INTO DENNEBOOM/MAMELODI EAST TAXI RANK.

7.1.1.3 DENNEBOOM/MAMELODI EAST TAXI RANK (Origin), SILVERLAKE TEMORARY ALLOCATED TAXI RANK (Destination) - GPTSHMATA1920A1(1001MY1000MM00052113)FROM DENNEBOOM/MAMELODI EAST TAXI RANK LOAD, PROCEED INTO MASAKHANE ROAD, PROCEED AND JOIN SIMON VER MOOTEN ROAD DROP OFF AND LOAD, PROCEED AND TURN LEFT INTO OLD PRETORIA ROAD DROP OFF AND LOAD, PROCEED AND TURN RIGHT INTO LIBERTAS ROAD DROP OFF AND LOAD, PROCEED AND TURN LEFT INTO STELLENBERG ROAD DROP OFF AND LOAD, PROCEED AND PASS HANSDRIJDOM ROAD, PROCEED INTO TRADE CENTRE DROP OFF AND LOAD

RETURN BACK THE SAME ROUTE, DROP OFF AND LOAD.

7.1.1.3 DENNEBOOM/MAMELODI EAST TAXI RANK (Origin), CONSTANTIA PARK TEMPORARY ALLOCATED TAXI RANK (Destination) - GPTSHMATA1921(1001MY1205OE00052114)FROM DENNEBOOM/MAMELODI EAST TAXI RANK LOAD, PROCEED AND JOIN MASAKHANE ROAD, PROCEED AND JOIN SIMON VER MOOTEN ROAD DROP OFF AND LOAD, PROCEED AND TURN RIGHT INTO LYNWOOD ROAD DROP OFF AND LOAD, PROCEED AND TURN LEFT INTO GENERAL LOUIS BOTHA AVENUE DROP OFF AND LOAD. PROCEED STRAIGHT AND TURN LEFT INTO ATTER BURY ROAD DROP OFF AND LOAD, PROCEED TURN RIGHT INTO WINDSOR DRIVE DROP OFF AND LOAD, PROCEED AND TURN RIGHT INTO JAQUELINE STREET DROP OFF AND LOAD, PROCEED TURN LEFT INTO SERENE STREET DROP OFF AND LOAD, PROCEED AND TURN LEFT INTO ISIE SMUTS STREET DROP OFF AND LOAD. PROCEED AND TURN LEFT INTO DUVERNOY STREET DROP OFF AND LOAD, PROCEED STRAIGHT INTO CONSTANTIA PARK TEMPORARY ALLOCATED TAXI RANK DROP OFF AND LOAD.

RETURN BACK THE SAME ROUTE, DROP OFF AND LOAD.

7.1.1.4 DENNEBOOM/MAMELODI EAST TAXI RANK (Origin), ELARDUSPARK VIA MORELETA PARK TEMPORARY ALLOCATED TAXI RANK (Destination) - GPTSHMATA1922(1001MY1205MT00052115)FROM DENNEBOOM/MAMELODI EAST TAXI RANK LOAD, PROCEED AND JOIN MASAKHANE ROAD, PROCEED AND JOIN WATLOO ROAD, PROCEED AND JOIN WATER MEYER STREET DROP OFF AND LOAD, PROCEED AND TURN RIGHT INTO CUSSONIA STREET DROP OFF AND LOAD, PROCEED AND TURN LEFT INTO MEIRING NAUDE STREET DROP OFF AND LOAD, PROCEED AND CROSS LYNWOOD ROAD, PROCEED STRAIGHT INTO 173

N1 SOUTH, PROCEED STRIAGHT AND TURN LEFT INTO DELMAS OFF RAMP, TURN RIGHT INTO ELARDUS PARK SHOPPING CENTRE DROP OFF AND LOAD.

RETURN BACK THE SAME ROUTE, DROP OFF AND LOAD.

7.1.1.4 DENNEBOOM/MAMELODI EAST TAXI RANK (Origin), WOODLOANDS/MORELETA EAST TEMPORARY ALLOCATED TAXI RANK (Destination) - GPTSHMATA1923(1001MY1205MW00052116)FROM DENNEBOOM/MAMELODI EAST TAXI RANK LOAD, PROCEED AND JOIN MASAKHANE ROAD, TURN LEFT INTO SIMON VER MOOTEN ROAD DROP OFF AND LOAD, PROCEED AND TURN LEFT INTO OLD PRETORIA ROAD DROP OFF AND LOAD, PROCEED TURN RIGHT INTO LIBERTAS ROAD DROP OFF AND LOAD, PROCEED TURN LEFT INTO STELLENBERG AVENUE DROP OFF AND LOAD, PROCEED AND TURN RIGHT INTO HANS STRYDOM ROAD DROP OFF AND LOAD, PROCEED AND TURN LEFT INTO OLYMPUS DRIVE DROP OFF AND LOAD, PROCEED AND JOIN DEVILLE BOIS MARVIL DRIVE DROP OFF AND LOAD, PROCEED AND PASS WOOD LANDS BOULEVARD AND GOLF COURT DROP OFF AND LOAD, PROCEED STRAIGHT UPTO OLIVEWOOD CENTRE DROP OFF AND LOAD, PROCEED STRAIGHT UPTO ELARDUS PARK SHOPPING CENTRE DROP OFF AND LOAD.

RETURN BACK THE SAME ROUTE, DROP OFF AND LOAD.

7.1.1.4 DENNEBOOM/MAMELODI EAST TAXI RANK (Origin), ONBEKEND/WELBEKEND TEMPORARY ALLOCATED TAXI RANK (Destination) - GPTSHMATA1924(1001MY1205UD00052118)FROM DENNEBOOM/MAMELODI EAST TAXI RANK LOAD, PROCEED AND JOIN MASAKHANE ROAD, PROCEED AND JOIN SIMON VER MOOTEN ROAD DROP OFF AND LOAD, PROCEED AND TURN LEFT INTO LYWOOD ROAD DROP OFF AND LOAD, PROCEED AND TURN RIGHT INTO HANS STRYDOM ROAD DROP OFF AND LOAD, PROCEED AND TURN LEFT INTO GARSFONTEIN ROAD DROP OFF AND LOAD, PROCEED AND PASS PRETORIA EAST HOSPITAL DROP OFF AND LOAD, PASS WOODLANDS BOULEVARD, MOOIKLOOF, RIETFONTIEN, GROOTFONTEIN, TIERPOORT, PROCEED AND TURN LEFT INTO R25 TO BRONKHORSPRUIT, PROCEED AND TURN LEFT INTO M6(LYNWOOD ROAD) DROP OFF AND LOAD.

RETURN BACK THE SAME ROUTE, DROP OFF AND LOAD.

7.1.1.4 DENNEBOOM/MAMELODI EAST TAXI RANK (Origin), BROOKLYN TAXI RANK (Destination) -GPTSHMATA1925(1001MY1000L300052119)FROM DENNEBOOM/MAMELODI EAST TAXI RANK LOAD, PROCEED AND JOIN MASAKHANE ROAD, PROCEED AND JOIN SIMON VER MOOTEN ROAD DROP OFF AND LOAD, PROCEED AND TURN RIGHT INTO N4, TO PRETORIA, PROCEED AND TURN LEFT INTO GORDON ROAD DROP OFF AND LOAD, PROCEED AND JOIN DUNCAN ROAD DROP OFF AND LOAD, PROCEED UPTO BROOKLYN SHOPPING CENTRE TAXI RANK DROP OFF AND LOAD.

RETURN ROUTE:

FROM BROOKLYN SHOPPING CENTRE TAXI RANK LOAD, PROCEED INTO DUNCAN STREET, PROCEED AND TURN RIGHT INTO LYNWOOD ROAD DROP OFF AND LOAD, PROCEED AND TURN LEFT INTO LYNBURN ROAD DROP OFF AND LOAD, PROCEED TURN RIGHT INTO WATER MEYER STREET DROP OFF AND LOAD, PROCEED AND JOIN WATLOO ROAD, TURN LEFT INTO ZASM ROAD, PROCEED STRAIGHT INTO DENNEBOOM/MAMELODI EAST TAXI RANK.

7.1.1.4 DENNEBOOM/MAMELODI EAST TAXI RANK (Origin), CENTURION TAXI RANK (Destination) -GPTSHMATA1926(1001MY1001KT00052120)FROM DENNEBOOM/MAMELODI EAST MAIN TAXI RANK, LOAD, PROCEED INTO MASAKHANE ROAD, PROCEED INTO WATLOO ROAD, PROCEED INTO WATERMEYER ROAD, PROCEED AND TURN RIGHT INTO N4 WEST, PROCEED ANDD TURN LEFT INTO N1 SOUTH, PROCEED AND OFFRAMP LEFT INTO JOHN VOSTER DRIVE, PROCEED AND TURN RIGHT INTO LENCHEN AVENUE, TURN LEFT INTO SOUTH STREET, TURN LEFT INTO CENTURION MAIN TAXI RANK, OFFLOAD AND LOAD.

RETURN TRIP.

FROM CENTURION MAIN TAXI RANK, LOAD, TURN RIGHT INTO SOUTH STREET, PROCEED AND TURN RIGHT INTO HEUEEL STREET, PROCEED AND TURN LEFT INTO JOHN VOSTER DRIVE, PROCEED AND TURN LEFT INTO N1 NORTH, PROCEED AND TURN LEFT INTO N4 EAST, PROCEED AND TURN LEFT INTO WATERMEYER ROAD, PROCEED AINTO WATLOO ROAD, TURN LEFT INTO ZASM STREET, PROCEED AND TURN RIGHT INTO MASAKHANE ROAD, PROCEED AND ENTER DENNEBOOM STATION MAIN TAXI RANK, OFFLOAD AND LOAD,

7.1.1.4 DENNEBOOM/MAMELODI EAST TAXI RANK (Origin), MIDRAND/ALEXANDRA/SANDTON CITY (Destination) -GPTSHMATA1927(1001MY1001KO10052121)FROM DENNEBOOM/MAMELODI EAST MAIN TAXI RANK, LOAD, PROCEED INTO MASAKHANE ROAD, PROCEED INTO WATLOO ROAD, PROCEED STRAIGHT INTO WATERMEYER ROAD, PROCEED AND TURN RIGHT INTO N4 WEST, PROCEED AND TURN LEFT N1 SOUTH, PROCEED AND PASS CENTURION, PROCEED TURN LEFT INTO OLD JOHANNESBURG ROAD, PROCEED AND TURN RIGHT INTO BRAKFONTEIN ROAD, PROCEED AND TURN LEFT INTO OLD JOHANNESBURG ROAD,

PROCEED AND TURN RIGHT INTO R562 WEST, TURN LEFT INTO NOORDWYK LEYER ROAD, PLROCEED AND TURN LEFT INTO VODACOM BOULEVARD, OFFLOAD ONLY, TURN BACK INTO BOULEVARD ROAD, PROCEED AND TURN LEFT INTO NOORDWYK LEYER ROAD, PROCEED AND TURN LEFT INTO NEW ROAD AVENUE, PROCEED AND TURN RIGHT INTO OLD PRETORIA MAIN ROAD, PROCEED AND TURN LEFT INTO SUID STREET, PROCEED INTO MIDRAND TAXI RANK, OFFLOAD ONLY, TURN RIGHT INTO SUID STREET, TURN LEFT INTO OLD PRETORIA MAIN ROAD, PROCEED AND TURN LEFT MI SOUTH, PROCEED AND OFFRAMP LEFT INTO WOODMEAD ROAD, PROCEED AND TURN LEFT MI SOUTH, PROCEED AND OFFRAMP LEFT INTO PRETORIA MAIN ROAD, PROCEED AND TURN LEFT INTO WOODMEAD DRIVE, PROCEED AND TURN RIGHT INTO PRETORIA MAIN ROAD, PROCEED AND TURN LEFT INTO WOODMEAD DRIVE, PROCEED AND TURN LEFT INTO WATT AVENUE, PROCEED AND TURN LEFT INTO THIRD AVENUE, PROCEED AND TURN LEFT INTO OLD PRETORIA MAIN ROAD, PROCEED AND TURN LEFT INTO OLD PRETORIA MAIN ROAD, PROCEED AND TURN LEFT INTO WOOTMEAD DRIVE, PROCEED AND TURN RIGHT INTO THIRD AVENUE, PROCEED AND TURN LEFT INTO OLD PRETORIA MAIN ROAD, PROCEED AND TURN LEFT INTO OLD PRETORIA MAIN ROAD, PROCEED AND TURN LEFT INTO OLD PRETORIA MAIN ROAD, PROCEED AND TURN LEFT INTO OLD PRETORIA MAIN ROAD, PROCEED AND TURN LEFT INTO OLD PRETORIA MAIN ROAD, PROCEED AND TURN LEFT INTO OLD PRETORIA MAIN ROAD, PROCEED AND TURN LEFT INTO MAIN TAXI RANK, OFFLOAD ONLY, PROCEED AND TURN RIGHT INTO THIRD AVENUE, PROCEED AND TURN LEFT INTO OLD PRETORIA MAIN ROAD, PROCEED AND TURN LEFT INTO OLD PRETORIA MAIN ROAD, PROCEED AND TURN LEFT INTO MAIN TAXI RANK, OFFLOAD ONLY, ROAD, PROCEED AND TURN LEFT INTO OLD PRETORIA MAIN ROAD, PROCEED AND TURN LEFT INTO OLD PRETORIA MAIN ROAD, PROCEED AND TURN LEFT INTO OLD PRETORIA MAIN ROAD, PROCEED AND TURN RIGHT INTO M85 (ARTRIGHT DRIVE), PROCEED AND TURN LEFT INTO KATHERINE AVENUE, TURN RIGHT SANDTON CITY MAIN TAXI RANK, OFFLOAD AND LOAD.

RETURN BACK USING SAME ROUTE.

7.1.1.4 DENNEBOOM/MAMELODI EAST TAXI RANK (Origin), HAMMANSKRAAL/KOPANONG MAIN TAXI RANK (Destination) - GPTSHMATA1928(1001MY1001N100052122)FROM DENNEBOOM STATION MAIN TAXI RANK, LOAD, TURN LEFT INTO TSAMAYA ROAD, PROCEED STRAIGHT INTO STORMVOEL STREET, PROCEED AND TURN RIGHT INTO N1 NORTH, PROCEED TURN LEFT AT WALLMANSTHAL OFF RAMP, TURN RIGHT INTO R101 NORTH, PROCEED AND CROSS DOUGLAS ROAD, PROCEED AND TURN LEFT INTO HAMMANSKRAAL/KOPANONG MAIN TAXI RANK.

FROM HAMMANSKRAAL KOPANONG MAIN TAXI RANK, LOAD, TURN RIGHT INTO HERMAN STREET, TURN RIGHT INTO R101, TURN LEFT TOWARDS WALLMANSTHAL ROAD, PROCEED AND TURN RIGHT INTO N1 SOUTH, PROCEED AND TURN LEFT INTO STORMVOEL/MAMELODI OFF RAMP, PROCEED AND TURN LEFT STORMVOEL ROAD, PROCEED AND TURN RIGHT INTO MASAKHANE ROAD, TURN RIGHT INTO ZASM STREET, PROCEE INTO DENNEBOOM MAIN TAXI RANK. OFFLOAD AND LOAD

7.1.1.4 DENNEBOOM STATION MAIN TAXI RANK (Origin), EKANGALA TEMPORARY ALLOCATED TAXI RANK (Destination) - GPTSHMATA1929(1001MY1201D410052123)FROM DENNEBOOM STATION LOAD, TURN RIGHT INTO TSAMAYA ROAD, PROCEED AND TURN LEFT INTO BAVIAAN ROAD,PROCEED AND RIGHT INTO CULLINAN ROAD, PROCEED AND PASS CULLINAN SHOPPING CENTRE, PROCEED AND TURN LEFT INTO BRONKORSPRUIT ROAD, PROCEED AND TURN RIGHT INTO EKANGALA TAXI RANK, OFFLOAD AND LOAD.

RETURN SAME ROUTE

7.1.1.4 DENNEBOOM/MAMELODI EAST TAXI RANK (Origin), WONDERBOOM STATION/WONDERPARK/ROSSLYN (Destination) - GPTSHMATA1931(1001MY1000N800052124)FROM DENNEBOOM/MAMELODI EAST TAXI RANK LOAD, INTO TSAMAYA ROAD PROCEED AND JOIN STORMVOEL PROCEED TURN RIGHT INTO N1 TO PIETERSBURG PROCEED TURN LEFT INTO ZAMBESI DRIVE PROCEED PASS KOLONADE, SINOVILLE PROCEED AND TURN RIGHT INTO LAVENDER ROAD, TURN LEFT INTO ONDERSTEPOORT ROAD TURN LEFT INTO M1 TO PRETORIA PROCEED UPTO WONDERBOOM STATION DROP OFF AND LOAD, TURN RIGHT INTO RACHEL DE BEER STREET PROCEED PASS THERESA PARK DROP OFF, PROCEED ON RACHEL DE BEER, PROCEED AND JOIN BRITS ROAD, CROSS OVER (R80) MABOPANE HIGHWAY TURN RIGHT INTO HEINRICH AVENUE TURN RIGHT INTO WONDERPARK SHOPPING CENTRE DROP OFF AND LOAD, FROM WONDERPARK SHOPPING CENTRE TURN LEFT INTO HEINRICH AVENUE TURN LEFT INTO BRITS ROAD PROCEED AND TURN LEFT INTO R80 MABOPANE HIGHWAY PROCEED UNTIL AT ROSSLYN OFF RAMP TURN LEFT INTO BRITS ROAD PROCEED AND JOIN ROSSLYN ROAD INTO ROSSLYN SHOPPING CENTRE DROP OFF AND LOAD,

RETURN BACK SAME ROUTE TO WONDERBOOM STATION, TURN RIGHT INTO ONDERSTEPOORT ROAD PROCEED AND TURN RIGHT INTO LAVENDER ROAD PROCEED AND TURN LEFT INTO ZAMBESI ROAD PROCEED, PASS SINOVILLE, PASS KOLONADE PROCEED AND TURN RIGHT INTO N1 SOUTH PROCEED AND TURN LEFT INTO STORNVOEL / MAMELODI OFF RAMP PROCEED AND TURN LEFT STORMVOEL ROAD TURN RIGHT INTO MASAKHANE ROAD TURN RIGHT INTO ZASM STREET, TURN RIGHT INTO DENNEBOOM STATION DROP OFF.

7.1.1.4 DENNEBOOM/MAMELODI EAST TAXI RANK (Origin), Cullinan (Oak Ave & R513) (Destination) -GPTSH(MATA)1930(1001QA1000Q210120460)FROM DENNEBOOM/ MAMELODI EAST TAXI RANK LOAD, TURN RIGHT INTO TSAMAYA ROAD, PROCEED AND TURN LEFT INTO BAVIAAN ROAD, PROCEED AND RIGHT INTO CULLINAN ROAD, PROCEED STRAIGHT INTO CULLINAN SHOPPING CENTRE DROP OFF AND LOAD, AND RETURN BACK SAME ROUTE TO DENNEBOOM /MAMELODI EAST TAXI RANK.

1) AOGPGP0127598 2) M MUSAREVA 7108125189088

3) 71XOPO PLACE, NELLMAPHIUS, PRETORIA, 0123

4		Mamelodi Local Long Distance Taxi Association
4) not available	New OL	5) 1 x 15 (Seating)
6)		Gazette Number: GPGTSHW913 (16 Jul 2019)

7.1.) Proposed List of Routes

7.1.1.) Minibus taxi-type service

- 7.1.1.1 DENNEBOOM STATION MAIN TAXI RANK (Origin), Monsterloos (Greater Groblersdal Rural) (Destination) -GPTSH(MALLDTA)2011(1001MY520B5S10170127)FROM DENNEBOOM TAXI RANK VIA TSAMAYA ROAD, TURN LEFT AT HANS STRYDJOM ROAD, PROCEED AND JOIN R573 ROAD, TURN RIGHT AT MOLOTO ROAD, PROCEED STRAIGHT PAST KWAMHLANGA, TURN RIGHT AT MOTETI ROAD PAST PHILADELPHIA HOSPITAL. TURN LEFT AT R25 ROAD, PROCEED RIGHT AT R33 ROAD AND PROCEED PAST GROBLERSOAL THROUGH JAN VAN RIEBECK STREET, TURN LEFT AT MOTETEMA ROAD, PROCEED PAST MOTETEMA, PROCEED PAST TAFELKOP, TURN RIGHT AT R759 ROAD PROCEED AND GET INTO MONSERLUS TAXI RANK, OFFLOAD AND LOAD RETURN BACK TO DENNEBOOM TAXI RANK USING THE SAME ROUTE.
- 7.1.1.2. MAMELODI DENNEBOOM TAXI RANK (Origin), Akasia (Northern Pretoria) (Destination) -GPTSH(MALLDTA)2012(1001KB1201GG00170129)MAMELODI TO WONDERPARK FROM MAMELODI EAST TAXI RANK(MAHUBE) TURN RIGHT INTO HANS STRYDJOM, TURN LEFT INTO BAVIAANSPOORT WEG, PROCEED INTO ZAMBESI DRIVE, PROCEED PASS KOLONADE SHOPPING COMPLEX OFFLOADING, PROCEED PASS SINOVILLE. OFFLOAD AND PROCEED PASS WONDERBOOM STATION, OFFLOAD AND TURN LEFT INTO GERITZ MARITZ STREET, PROCEED AND TURN LEFT INTO BRITS ROAD, PROCEED AND TURN RIGHT INTO WONDERPARK SHOPPING CENTRE. OFFLOAD AND LOAD, RETURN BACK TO MAMELODI EAST (MAHUBE) TAXI RANK USING THE SAME ROUTE.
- 7.1.1.3. DENNEBOOM STATION MAIN TAXI RANK (Origin), BELLE OMBRE MAIN TAXI RANK (Destination) -GPTSH(MALLDTA)2001(1001MY1001R900056743)FROM DENNEBOOM STATION MAIN TAXI RANK, LOAD, TURN LEFT INTO TSAMAYA ROAD, PROCEED INTO STORMVOEL ROAD, PROCEED TO WATLOO STATION, OFFLOAD AND LOAD, PROCEED TO EERSTERUS STATION, OFFLOAD AND LOAD, PROCEED TO EASTLY SHOPPING CENTER, OFFLOAD AND LOAD, PROCEED AND TURN LEFT INTO C.R SWART AVENUE, PROCEED TO KILNER PARK SHOPPING CENTER, OFFLOAD AND LOAD, PROCEED AND TURN RIGHT INTO SOUTPANSBERG ROAD, OFFLOAD AND LOAD, PROCEED TO QUEENSWOOD SHOPPING CENTER, OFFLOAD AND LOAD, PROCEED TO RIETEN DALE OLD AGE HOSPITAL, OFFLOAD AND LOAD, PROCEED STRAIGHT INTO DOCTOR SAVAGE ROAD, TURN RIGHT INTO BLOED STREET, PROCEED TO BLOED STREET TAXI RANK, OFFLOAD, PROCEED AND TURN RIGHT INTO JERUSALEM STREET, OFFLOAD, TURN RIGHT INTO BOOM STREET, OFFLOAD, PROCEED TO MARABASTAD/BELLE OMBRE MAIN TAXI RANK, OFFLOAD AND LOAD, RETURN BACK USING THE SAME ROUTE.
- 7.1.1.4. DENNEBOOM STATION MAIN TAXI RANK (Origin), BELLE OMBRE MAIN TAXI RANK (Destination) -GPTSH(MALLDTA)2001.A1(1001MY1001R900056746)FROM DENNEBOOM STATION MAIN TAXI RANK, LOAD, TURN LEFT INTO TSAMAYA ROAD, PROCEED INTO STORMVOEL ROAD, PROCEED TO WATLOO STATION, OFFLOAD AND LOAD, PROCEED TO EERSTERUS STATION, OFFLOAD AND LOAD, PROCEED TO EASTLY SHOPPING CENTER, OFFLOAD AND LOAD, PROCEED AND TURN LEFT INTO C.R SWART AVENUE, PROCEED INTO MICHEAL BRINK STREET, PROCEED TO VILLERIA, DROP OFF AN DLOAD, PROCEED TO GEZINA, DROP OFF AND LOAD, PROCEED AND TURN LEFT INTO HVERWOERD 9TH AVENUE, DROP OFF AND LOAD, TURN RIGHT INTO DOCTOR SAVAGE ROAD, PROCEED TO HF VERWOERD HOSPITAL, DROP OFF AND LOAD, PROCEED AND TURN RIGHT INTO BLOED STREET, PROCEED TO PRINSLOO TAXI RANK, OFFLOA, PROCEED AND TURN RIGHT INTO JERUSALEM STREET, PROCEED AND TURN RIGHT INTO BOOM STREET, OFFLOAD, PROCEED TO MARABASTAD/BELLE OMBRE MAIN TAXI RANK, OFFLOAD AND LOAD,

RETURN ROUTE:

FROM MARABASTAD/BELLE OMBRE MAIN TAXI RANK, LOAD, TURN LEFT INTO BOOM STREET, TURN LEFT INTO VOORTEKKER ROAD, PROCEED AND TURN RIGHT INTO FREDERIKA STREET, OFFLOAD AND LOAD, TURN RIGHT INTO FRATES STRET, PROCEED AND TURN LEFT INTO MICHAEL BRINK STREET, OFFLOAD AND LOAD,...CONTINUE USING SAME ROUTE AS TAKEN WHEN COMING TO BELLE OMBRE, ALL THE WAY BACK TO DENNEBOOM STATIO MAIN TAXI RANK.

7.1.1.5. DENNEBOOM STATION MAIN TAXI RANK (Origin), Pretorius & Van Der Waldt (Pretorius & Van Der Waldt) (Destination) - GPTSH(MALLDTA)2002(1001MY1000L800056748)FROM DENNEBOOM STATION MAIN TAXI RANK, LOAD, TURN LEFT INTO MASAKHANE ROAD, PROCEED STRAIGHT INTO WATLOO ROAD, TURN RIGHT INTO PRETORIA STREET, PROCEED TO SILVERTON, OFFLOAD AND LOAD, PROCEED STRAIGHT INTO CHURCH STREET, OFFLOAD AND LOAD, PROCEED AND TURN RIGHT INTO VAN DER WALT STREET, OFFLOAD AND LOAD.

RETURN ROUTE: FROM PRETORIA VAN DER WALT STREET INFORMAL TAXI, LOAD, TURN RIGHT INTO BOOM STREET, TURN

RIGHT INTO PRINSLOO STREET, PROCEED AND TURN LEFT INTO CHURCH STREET,...PROCEED USING THE SAME ROUTE BACK TO DENNEBOOM STATION MAIN TAXI RANK.

7.1.1.6. DENNEBOOM STATION MAIN TAXI RANK (Origin), MAMELODI DENNEBOOM TAXI RANK (Destination) -GPTSH(MALLDTA)2003(1001MY1001KB00056749)FROM DENNEBOOM TAXI RANK LOAD AND PROCEED AND TURN RIGHT INTO TSAMAYA, PROCEED AND TURN RIGHT INTO BUFFERZONE SECTION, OFFLOAD AND LOAD, PROCEED TO IKAGENG SECTION, OFFLOAD AND LOAD, PROCEED TO EXTENTION 6, OFFLOAD AND LOAD ALL THE WAY, PROCEED TO EXTENTION 5, OFFLOAD AND LOAD.

RETURN ROUTE, FROM EXTENTION 5 TO DENNEBOOOM, FROM EXTENTION FIVE LOAD, RETURN USING THE SAME ROUTE, LOADING AND OFFLOADNG ALL THE WAY.

7.1.1.7. DENNEBOOM STATION MAIN TAXI RANK (Origin), MAMELODI DENNEBOOM TAXI RANK (Destination) -GPTSH(MALLDTA)2004(1001MY1001KB00056750)FROM DENNEBOOM TAXI RANK, LOAD AND TURN RIGHT INTO TSAMAYA ROAD, OFFLOAD AND LOAD, PROCEED TO MAHUBE VALLEY, TURN RIGHT INTO BOKAMOSO ROAD, OFFLOAD AND LOAD, PROCEED AND TURN RIGHT INTO HECTOR PETERSON STREET, OFFLOAD AND LOAD, PROCEED AND TURN LEFT INTO TSAMAYA ROAD, OFFLOADN AND LOAD ALONG THE WAY, AND TURN LEFT INTO DENNEBOOM TAXI RANK, OFFLOAD AND LOAD.

RETURN USING SAME ROUTE

- 7.1.1.8. DENNEBOOM STATION MAIN TAXI RANK (Origin), MAMELODI DENNEBOOM TAXI RANK (Destination) -GPTSH(MALLDTA)2005(1001MY1001KB00056751)FROM DENNEBOOM TAXI RANK TURN RIGHT INTO TSAMAYA ROAD, PROCEED AND TURN RIGHT INTO SHILOVANE STREET, PROCEED AND TURN LEFT INTO HANS STRYDOM STREET, PROCEED AND TURN RIGHT INTO HECTOR PETERSON, PROCEED AND PASS PHASE 5 SECTION, PROCEED TO SECTION 11, OFFLOAD AND LOAD, PROCEED TO SECTION EXTENTION 22, OFFLOAD AND LOAD AFTER TRAFFIC CIRCLE MAKE A U-TURN INTO HECTOR PETERSON AND RETURN USING THE SAME ROUTE.
- 7.1.1.9. DENNEBOOM STATION MAIN TAXI RANK (Origin), MACHIDING MAIN TAXI RANK* (Destination) -GPTSH(MALLDTA)2006.INP(1001MY10021Q00056755)FROM DENNEBOOM STATION MAIN TAXI RANK, LOAD, TURN RIGHT INTO TSAMAYA ROAD, TURN LEFT INTO HANS STRYDOM ROAD, PROCEED STRAIGHT INTO R573, PROCEED AND TURN RIGHT INTO MOLOTO ROAD, PROCEED AND PASS KWA MHLANGA, PROCEED AND TURN RIGHT INTO DENILTON TAXI RANK, OFFLOAD ONLY, PROCEED AND TURN RIGHT INTO MOLOTO ROAD, PROCEED AND TURN LEFT INTO MACHIDING ROAD, PROCEED AND TURN RIGHT INTO MOLOTO ROAD, PROCEED AND TURN LEFT INTO MACHIDING ROAD, PROCEED AND TURN RIGHT INTO MACHIDING MAIN TAXI RANK, OFFLOAD AND LOAD.

RETURN BACK USING SAME ROUTE:

7.1.1.1 DENNEBOOM STATION MAIN TAXI RANK (Origin), KWANDEBELE – KWA MHLANGA MAIN TAXI RANK* (Destination) - GPTSH(MALLDTA)2007.INP(1001MY10021R00056758)FROM DENNEBOOM STATION MAIN TAXI RANK, LOAD, TURN RIGHT INTO TSAMAYA ROAD, PROCEED AND TURN LEFT INTO HANS STRYDOM ROAD, PROCEED STRAIGHT R573, PROCEED AND TURN RIGHT INTO MOLOTO ROAD, PROCEED AND TURN LEFT INTO KWA MHLANGA TAXI RANK, OFFLOAD AND LOAD.

RETURN BACK USING SAME ROUTE.

7.1.1.1 DENNEBOOM STATION MAIN TAXI RANK (Origin), FALBANK MAIN TAXI RANK* (Destination) -GPTSH(MALLDTA)2008.INP(1001MY10021S00056759)FROM DENNEBOOM STATION MAIN TAXI RANK, LOAD, TURN RIGHT INTO TSAMAYA ROAD, PROCEED AND TURN LEFT INTO HANS STRYDOM STREET, PROCEED STRAIGHT INTO R573, PROCEED AND TURN RIGHT INTO MOLOTO ROAD, PROCEED TO MOLOTO VILLAGE, OFFLOAD, PROCEED AND TURN INTO R568, PROCEED AND TURN LEFT INTO VALBANK ROAD, PROCEED AND TURN RIGHT INTO VALBANK MAIN TAXI RANK. OFFLOAD AND LOAD.

RETURN BACK USING SAME ROUTE

7.1.1.1 DENNEBOOM STATION MAIN TAXI RANK (Origin), BRONKHORSPRUIT MAIN TAXI RANK (Destination) -GPTSH(MALLDTA)2010.INP(1001MY10020800056761)FROM DENNEBOOM STATION MAIN TAXI RANK, LOAD, TURN LEFT INTO MASAKHANE ROAD, PROCEED STRAIGHT INTO WATLOO ROAD, TURN LEFT INTO CHURCH STREET, PROCEED SILVERTON, PROCEED INTO PRETORIA STREET, LOAD, PROCEED AND TURN LEFT INTO KRUGER STREET, PROCEED AND TURN RIGHT INTO BRONKHOSPRUIT MAIN TAXI RANK, OFFLAOD AND LOAD,

RETURN USING THE SAME ROUTE.

7.1.1.1 MAMELODI DENNEBOOM TAXI RANK (Origin), Daveyton Square (Daveyton Square) (Destination) -GPTSH(MALLDTA) 2113(1001KB1000P610195630)From Mahube Maxcity Taxi Rank turn left into M8 proceed to Hans Strydom (Solomon Mahlangu) M10 road load and offload, pass Vista University load and offload proceed to Nellmaphius load and offload proceed to Trade Centre Six Fountains load and offload , proceed turn left into Graham road M6 (Onbekend), proceed pass Silverlakes offload and turn into R25 load and offload , proceed pass Wellbekend Police Station load and offload, turn left into R50 Delmas road proceed and turn right into Hollfontein road proceed into Ethwathwa proceed into Esselen street load and offload, proceed into the Circle turn left and proceed into SquareTaxi Rank load and offload using the same route back to Mamelodi Maxcity Taxi Rank.

On return: From Square Mail Taxi Rank turn right into Esselen street straight to the Circle Jan Heald street proceed straight to Kingsway road and turn right into Pretoria R51, proceed straight into M44 Bronkhorspruit road and turn left into Pamona M32, proceed straight into R24 and turn right, proceed into R21 to N1 North, proceed into N4 East ramp, proceed into Watermeyer off ramp North, proceed straight into Watloo road over Masakhane Bridge into Tsamaya turn right into Denneboom Taxi Rank load and offload, proceed into Tsamaya turn right and proceed to Mahube Maxcity Taxi Rank, turn back using the same route to Daveyton Square Taxi Rank.

From Square Mall Taxi Rank turn right into Esselen street straight to the Circle Jan Heald street proceed straight to Kingsway road and turn right straight to Springs road R51 turn right into M44 Bronkhorspruit road, turn left into M32 Pamona road, proceed into R23 and proceed into R21 to N1 North, proceed into Stormvoel offramp, proceed and turn right into Stormvoel road, proceed into baviaanspoort and turn left and proceed turn right into Eastlynn Satelite Taxi rank load and offload, proceed into Stormvoel road proceed load and offload pass Eersterust load and offload, proceed into Denlyn Satelite Taxi Rank load and offload, proceed into Tsamaya road turn right into Denneboom Taxi Rank load and offload, proceed to Mahube Maxcity Taxi Rank.

7.1.1.1 MAHUBE VALLEY (MAMELODI EAST) (Origin), CENTURION CBD MAIN TAXI RANK (Destination) -

GPTSH(MALLDTA)2114(1000PR1001U900195631)From Mahube Maxcity Taxi Rank turn left to Hans Strydiom Road proceed turn left into Hector Peterson Avenue proceed to Lusaka at Trafic Circle on Konyane Street offload and load and get back to Hector Peterson Road proceed into Hector Peterson Avenue proceed past Kgarara Avenue on the left proceed past Tepanyeko Avenue on the right proceed pick - up at corner at Tshukudu street next to Victory General Dealer proceed past Meetsee - A - Bophelo Primary School on the right proceed past Benjamin Seema street proceed past Maswanganye street proceed past Benjamin Seema street on the right proceed Shubane Street on the left past Napasadi Street on the right proceed past the clinic on the left past Ndwandwa Street on the right past Rev. Smith Street on the right turn left into Hans Strydjom proceed past Shilovane Street proceed past Mohwelere street / Hintercand Avenue and Vista University Campus on the right proceed past Hartherland Landfill Road on the left proceed past Nellmapuis on the right proceed past Alwyn street on the right proceed past Pretoria road (104) proceed and turn right into the N4 Pretoria highway past Gateway industrial park on the right proceed to Simon Vermooten drive off- ramp on the left past Rousseau road off - ramp on the left past Watermeyer street off -ramp on the left proceed past CSIR on the left and turn left into the (N1) Johannesburg proceed past the King highway bridge proceed past Meiring Nause (M6) off - ramp on the laft proceed past Lynnwood road off- ramp on the left past Garsfontein road bridge (M10) proceed past Rigel Avenue off-ramp on the left proceed past OR Tambo International Airport (21) proceed at (M18) Botha Avenue. From (N1) Johannesburg South proceed on (M18) Botha Avenue and turn right into Alexandra roads proceed past Jean Avenue proceed past Agri company offices on the right offload and load proceed and turn left into john Vooster Drive (M17) proceed past the engine garage on the right proceed past the highveld Spar shopping centre on the right offload and load proceed past Golf Estate on the left offload and load proceed past Golf Estate on the left offload and load past Damelin College on the right on the right and proceed past Nellmapius Raod and turn right into South downs Mall drop off and load proceed and back with John Vooster Drive (M17) to the CBD Taxi Rank, Centurion Drop Off. **RETURN JOURNEY**

Pick- up from the CBD Taxi Rank in Centurion turn right into Lechen Avenue and turn right into South Street past Continental Tyres and Tiger Wheel and tyre and turn right into Heuwel Street proceed and turn left into John Vooster Drive 0(M17) proceed past the Centurion gate Mall and turn left into (N1) Polokwane Highway and proceed in the same route in reverse and drop – off Lusaka at the Traffic Circle on Kenyana street.

turn right Jan Cotzee Street proceed at Spar Shopping Centre offload proceed at Baviaan Road turn right proceed turn

7.1.1.1 MAHUBE VALLEY (MAMELODI EAST) (Origin), Akasia (Northern Pretoria) (Destination) -GPTSH(MALLDTA)2012A1(1000PR1201GG00195633)From Mamelodi East Taxi Rank (Mahube) turn left into Tsamaya Drive proceed at Balebogeng turn right into Cross Street proceed turn left into Ledwaba street proceed turn left into Sibande street proceed turn left into Tsomo Street proceed at the Traffic Circle turn left into Shabangu Street proceed at Maseko temporary allocated Taxi Rank load and turn right into Pitje Street proceed at Traffic Circle turn left into Sekhukhune Street proceed at Traffic Circle turn right into Kubone Street proceed at Traffic Circle turn left into Maphalla Street proceed at Traffic Circle load and turn left into Denneboom Drive proceed turn right at Stormvoel Road proceed

left into Zambezi Drive using our original Road to Akasia and back.

7.1.1.1 DENNEBOOM/MAMELODI EAST TAXI RANK (Origin), DENNEBOOM/MAMELODI MAIN TAXI RANK (Destination) -GPTSH(MALLDTA)2115(1001QA1001P900195634)Dennboom into Tsamaya road and turn left and proceed into Stormvoel road proceed and pass Eersterus load and offload and proceed straight to East Lynn load and offload and proceed into Traffic Circle turn right into Fry Street proceed and turn left into Benswart Street proceed into Cordonia street offload and load proceed into Waverley Mall load and offload turn left into Heritzog proceed into Frates road and turn left load and offload proceed into Benswart Street turn right load and offload proceed into Voortrekker road load and

offload proceed into Lavender road pass Wonderboom Junction load and offload proceed into D. F. Malan Drive proceed into Mayville mall load and offload using Van Rensberg road turn right Mansfield Ave proceed into Fred Nicholson Street load and offload proceed pass Eugen Marais Hospital load and offload proceed cross Voortrekker road load and offload turn right into Hendrick Verwoed Drive proceed and turn left into Benswart road load and offload proceed and turn left into Stormvoel road load and offload proceed pass EastLynn load and offload pass Eersterus load and offload proceed into Denneboom.

7.1.1.1 Eerste Fabrieke (Eerste Fabrieke Station) (Origin), NELLMAPIUS MAIN TAXI RANK (Destination) -GPTSH(MALLDTA)2116(1000PP1001Q900195635)EERSTE FABRIEKE TAXI RANK TO LUSAKA VIA NELLMAPUIS From Eerste Fabrieke Taxi rank proceed turn left into Alwyn Street load and offload proceed into Traffic circle load and offload turn left into Hanstrydom road load and offload proceed turn right into Hatherley road load and offload proceed into Hatherley Cemetry and surrounding sections (Areas) load and offload turn and return back to Hanstrydom turn right proceed load and offload proceed turn right into Mohwelere Street load and offload proceed turn right to Hanstrydom proceed load and offload into Mahube Valley Maxcity proceed to StoffelPark load and offload return using the same route to Eerste Fabrieke Station.

7.1.1.1 DENNEBOOM STATION MAIN TAXI RANK (Origin), CENTURION CBD MAIN TAXI RANK (Destination) -GPTSH(MALLDTA)2117(1001MY1001U900195637)From DenneboomTaxi rank turn left into Tsamaya Road proceed at Masakhane Bridge ¡V turn left into Watloo road proceed and join Watermeyer road, turn right into N4 highway proceed and turn left into N1 Johannesburg highway ¡V proceed until John Vorster Drive offramp ¡V proceed until Lenchen Avenue North ¡V turn right and turn left into Centurion Taxi Rank and return (Back to Denneboom) turn into South street and turn left into Hendrick Verwoed (R25)street change into John Vorster drive Witbank and proceed / turn left into Watermeyer road ¡V change into Watloo road and turn left into Zasm road into Denneboom Taxi Rank. fæ ALTENATIVE ROAD FROM DENNEBOOM TO CENTURION TAXI RANK

From Denneboom Taxi rank turn left to Tsamaya road, proceed straight to Sternvoort Road _iV turn left into Petrolium road, proceed, turn right to Watloo Road, turn left into Pretoria Road proceed and turn right into Hans Strydjom road _iV proceed straight and join Delmas road join Littleton road _iV turn right into Centurion Taxi rank _iV offload and load turn right into Botha street, again go back to Denneboom Taxi Rank in Mamelodi using the same route. fæ ALTENATIVE ROAD FROM CENTURION TO DENNEBOOM TAXI RANK

Turn left into Botha Ave, proceed turn right into M10, left into Sunderland Ridge, proceed to M10 Garsfontein, proceed pass R21, proceed pass M29 proceed pass M57, proceed pass M50 Delmas Road, proceed pass M33 into Lynwood Ridge, proceed pass M30 into Menlyn proceed pass Gildah Street proceed pass S. T. Barnard Road proceed pass M11 Atterbury Road proceed pass M6 Onbekend Road, proceed pass Silverlake, proceed to Circle pass over N4 Witbank Highway turn into Pretoria Road, proceed turn left into Simon Vermoeten Road ¡V proceed into Watlooo Road and turn into right into Tsamaya Road into Denneboom Taxi Rank.

1) AOGPGP0127598 2) BE MASHABELA 4812315522080 7	3) 970 SECTION C, MAMELODI WEST, PRETORIA, 0001 MAMELODI AMALGAMATED TAXI
	ASSOCIATION
4) not available New OL	5) 1 x 15 (Seating)
6)	Gazette Number: GPGTSHW913 (16 Jul 2019)

7.1.) Proposed List of Routes

7.1.1.) Minibus taxi-type service

7.1.1.1. DENNEBOOM STATION MAIN TAXI RANK (Origin), SHELL GARAGE\PHOMOLONG\EXT 6 TEMPORARY ALLOCATED TAXI RANK (Destination) - GPTSHMATA1909(1001MY1000GX00052075)FROM DENNEBOOM STATION MAIN TAXI RANK, LOAD, TURN RIGHT INTO TSAMAYA ROAD PROCEED AND TURN RIGHT INTO HINTER LAND DRIVE PROCEED AND PASS HANS STRYDOM ROAD, DROP OFF AND LOAD,PROCEED AND CHANGE INTO MOHWELERENG STREET PROCEED UP TO HANS STRYDOM ROAD DROP OFF AND LOAD.

RETURN1:

FROM MAHWELERENG TURN LEFT INTO HANS STRYDOM ROAD, PROCEED TURN RIGHT INTO HINTER LAND DRIVE, PROCEED TURN LEFT INTO TSAMAYA ROAD PROCEED TURN LEFT INTO DENNEBOOM MAIN TAXI RANK, DROP OFF AND LOAD.

7.1.1.2. NELLMAPIUS MAIN TAXI RANK (Origin), PRETORIA BLOED STREET MAIN TAXI RANK (Destination) -GPTSHMATA1907A1(1000PN10010L00052073)FROM NELLMIPIUS TAXI RANK, LOAD, PROCEED ALWYN STREET, TURN RIGHT INTO OLD PRETORIA ROAD, PROCEED TRURN RIGHT INTO SILVERTON OAKLAND ROAD, PROCEED TO STORMVOEL ROAD, PROCEED TO MICHAEL BRINK ROAD, PROCEED AND TURN LEFT INTO H.F. VERWOED DRIVE, PROCEED AND TURN RIGHT INTO DOCTOR SAVAGE ROAD, PROCEDD TO BLOED STREET RANK OFFLOAD AND LOAD ALL THE WAY.

RETURN ROUTE:

FROM BLOED STREET TAXI RANK, TURN RIGHT INTO BOOM STREET, PROCEED TO DR SALVAGE ROAD, TURN LEFT INOT VOORTREKKER ROAD, PROCEED TURN RIGHT INTO FREDERIKA STREET, PROCEED AND TURN

RIGHT INTO FRATES DRIVE, TURN LEFT INTO MICHAEL BRINK STREET, PROCEED TO STORMVOEL ROAD, PROCEED AND TURN RIGHT INTO SILVERTON AUCKLAND ROAD, PROCEED AND TURN RIGHT INTO PRETORIA ROAD, PROCEED AND TURN LEFT INTO ALWYN ROAD, PROCEED AND ENTER NELLMAPIUS TAXI RANK, OFFLOAD AND LOAD ALL THE WAY.

7.1.1.3. NELLMAPIUS MAIN TAXI RANK (Origin), PRETORIA BLOED STREET MAIN TAXI RANK (Destination) -GPTSHMATA1907(1000PN10010L00052072)FROM NELLMIPIUS TAXI RANK, LOAD, PROCEED INTO ALWYN STREET, TURN RIGHT INTO OLD PRETORIA ROAD, PROCEED AND TURN LEFT INTO WATERMEYER ROAD, PROCEED AND TURN RIGHT INTO N4 WEST, PROCEED TO PRETORIA STREET, PROCEED AND TURN RIGHT INTO BEATRICE STREET, PROCEEDAND TURN LEFT INTO DR SALVAGE ROAD, PROCEED TO BLOED STREET, OFFLOAD AND LOAD ALL THE WAY.

RETURN ROUTE:

FROM BLOED STREET, LOAD, TURN RIGHT INTO BOOM STREET, PROCEED AND TURN RIGHT INTO PRINSLOO STREET, PROCEED AND TURN RIGHT INOT PRINSLOO STREET, PROCEED AND TURN LEFT INTO WATERMEYER ROAD, PROCEED AND TURN RIGHT INTO PRETORIA ROAD, PROCEED AND TURN LEFT INTO ALWYN STREET, PROCEED AND ENTER NELLMAPIUS TAXI RANK, OFFLOAD AND LOAD ALL THE WAY.

7.1.1.4. DENNEBOOM STATION MAIN TAXI RANK (Origin), BUFFERZONE/IKAGENG/PHOMOLONG/MAMELODI EXTENSION 6 TEMPORARY ALLOCATED TAXI RANK (Destination) -GPTSHMATA1908(1001MY1000GX00052074)FROM DENNEBOOM STATION MAIN TAXI RANK, LOAD, TURN RIGHT INTO TSAMAYA ROAD PROCEED INTO SERAPENG STREET, PASS MAMELODI DAY HOSPITAL PROCEED ,TURN LEFT INTO MOTIMALENYORA STREET, DROP OFF AND LOAD,PROCEED AND TURN RIGHT INTO POLOMETSI STREET, DROP OFF AND LOAD,TURN RIGHT INTO MOLOKOLOKO STREET DROP OFF AND LOAD,PROCEED TURN RIGHT INTO HINTER LAND DRIVE,PROCEED AND PASS HANS STRYDOM ROAD, DROP OFF AND LOAD,PROCEED AND CHANGE INTO MOHWELERENG STREET PROCEED UP TO HANS STRYDOM ROAD DROP OFF AND LOAD.

RETURN BACK USING THE SAME ROUTES LOAD.

7.1.1.5. DENNEBOOM STATION MAIN TAXI RANK (Origin), PHASE 5\RDP\LUSAKA\EXT1\EXT 5 TEMPORARY ALLOACTED TAXI RANK (Destination) - GPTSHMATA1911(1001MY1205RN00052079)FROM DENNEBOOM STATION MAIN TAXI RANK .TURN RIGHT INTO TSAMAYA ROAD PROCEED AND TURN RIGHT INTO SHILOBANE STREET DROP OFF AND LOAD,PROCEED TURN LEFT INTO HANS STRYDOM ROAD,PROCEED AND TURN RIGHT INTO HECTOR PIETERSON DRIVE DROP OFF AND LOAD.

RETURN BACK USING THE SAME ROUTES.

7.1.1.6. DENNEBOOM/MAMELODI EAST TAXI RANK (Origin), SILVERLAKE TEMORARY ALLOCATED TAXI RANK (Destination) - GPTSHMATA1920(1001MY1000MM00052112)FROM DENNEBOOM/MAMELODI EAST TAXI RANK LOAD, PROCEED AND JOIN MASAKHANE ROAD, PROCEED AND JOIN SIMON VER MOOTEN ROAD DROP OFF AND LOAD, PROCEED AND TURN LEFT INTO LYNWOOD ROAD DROP OFF AND LOAD, PROCEED AND PASS HANSDRIJDOM ROAD, PROCEED STRAIGHT INTO SILVERLAKE TEMPORARY ALLOCATED TAXI RANK DROP OFF AND LOAD.

RETURN

FROM SILVERLAKE TEMPORARY ALLOCATED TAXI RANK LOAD, PROCEED AND JOIN LYNWOOD ROAD, PROCEED STRAIGHT AND TURN RIGHT INTO SIMON VER MOOTEN ROAD DROP OFF AND LOAD, PROCEED AND JOIN ZASAM STREET DROP OFF AND LOAD, PROCEED AND TURN RIGHT INTO MASAKHANE ROAD, PROCEED INTO DENNEBOOM/MAMELODI EAST TAXI RANK.

7.1.1.7. DENNEBOOM/MAMELODI EAST TAXI RANK (Origin), WATERKLOOF VIA LYNWOOD ROAD (BROOKLYN SHOPPING CENTRE) (Destination) - GPTSHMATA1918(1001MY1205O400052098)FROM DENNEBOOM/MAMELODI EAST TAXI RANK LOAD, PROCEED INTO MASAKHANE ROAD, PROCEED AND JOIN WATLOO ROAD, PROCEED AND JOIN WATER MEYER ROAD DROP OFF AND LOAD, PROCEED AND JOIN LYNBURG STREET DROP OFF AND LOAD, PROCEED AND TURN LEFT INTO GLENWOOD ROAD DROP OFF AND LOAD, TURN RIGHT INTO LYNWOOD ROAD DROP OFF AND LOAD, PROCEED STRAIGHT AND TURN LEFT INTO DUNCAN ROAD DROP OFF AND LOAD, TURN LEFT INTO CROWN STREET DROP OFF AND LOAD, PROCEED AND TURN RIGHT INTO BROOKLYN SHOPPING CENTRE DROP OFF AND LOAD.

RETURN BACK THE SAME ROUTE, DROP OFF AND LOAD.

7.1.1.8. DENNEBOOM STATION MAIN TAXI RANK (Origin), SANDS\KUBONE TEMPORARY ALLOCATED TAXI RANK (Destination) - GPTSHMATA1914(1001MY138AP600052094)FROM DENNEBOOM STATION MAIN TAXI RANK .TURN

LEFT INTO TSAMAYA ROAD ,TURN RIGHT INTO MAKHUBELA STREET,DROP OFF AND LOAD ,JOIN KUBONE STREET,PROCEED INTO H.M PITJE STREET,TURN LEFT INTO TSOMO STREET DROP OFF AND LOAD,PROCEED TO BALEBOGENG CENTRE,DROP OFF AND LOAD.

RETURN BACK USING THE SAME ROUTES.

7.1.1.9. DENNEBOOM/MAMELODI EAST TAXI RANK (Origin), WATERKLOOF VIA HYPERAMA (INFORMALTAXI RANK) (Destination) - GPTSHMATA1917(1001MY1205O400052097)FROM DENNEBOOM/MAMELODI EAST TAXI RANK LOAD, PROCEED INTO MASAKHANE ROAD, DROP OFF AND LOAD PROCEED AND JOIN WATLOO ROAD, DROP OFF AND LOAD, PROCEED AND JOIN WATER MEYER STREET, DROP OFF AND LOAD, TURN LEFT INTO GLENWOOD ROAD, DROP OFF AND LOAD PROCEED AND TURN RIGHT INTO INGERSOL ROAD DROP OFF AND LOAD, PROCEED AND JOIN LOIS AVENUE DROP OFF AND LOAD, PROCEED STRAIGHT AND TURN RIGHT INTO HYPERAMA SHOPPING CENTRE DROP OFF AND LOAD.

RETURN BACK THE SAME ROUTE TO DENNEBOOM/ MAMELODI EAST TAXI RANK DROP OFF AND LOAD.

7.1.1.1 DENNEBOOM STATION MAIN TAXI RANK (Origin), NEW ROAD\B3 TEMPORARY ALLOCATED TAXI RANK (Destination) - GPTSHMATA1915(1001MY13743Y00052095)FROM DENNEBOOM STATION MAIN TAXI RANK LOAD, TURN LEFT INTO TSAMAYA ROAD, TURN RIGHT INTO MAKHUBELA STREET, DROP OFF AND LOAD, TURN LEFT INTO SHABANGU STREET, DROP OFF AND LOAD, TURN RIGHT INTO SIBANDA STREET, DROP OFF AND LOAD, PROCEED AND TURN RIGHT INTO MASEHLE STREET, DROP OFF AND LOAD, TURN RIGHT INTO KUBONE STREET, DROP OFF AND LOAD,

RETURN

FROM KUBONE STREET, PROCEED INTO MAKHUBELA STREET, DROP OFF AND LOAD, PROCEED AND TURN LEFT INTO TSAMAYA ROAD, DROP OFF AND LOAD, TURN RIGHT INTO DENNEBOOM STATION MAIN TAXI RANK.DROP OFF AND LOAD.

7.1.1.1 DENNEBOOM STATION MAIN TAXI RANK (Origin), SANDS\MASEKO TEMPORARY ALLOCATED TAXI RANK (Destination) - GPTSHMATA1913(1001MY138EEQ00052086)FROM DENNEBOOM STATION MAIN TAXI RANK .TURN RIGHT INTO TSAMAYA ROAD PROCEED AND TURN LEFT INTO DR REBEIRO DRIVE, TURN RIGHT INTO SHABANGU STREET, AND PROCEED PASS MASEKO SHOPPING CENTRE, PROCEED AND JOIN TSOMO STREET, TURN LEFT INTO SIBANDA STREET, DROP OFF AND LOAD PROCEED TO WATERKLOOF STREET.THEN JOIN TSAMAYA ROAD, DROP OFF AND LOAD, THE PROCEED TO DENNEBOOM STATION MAIN TAXI RANK,

RETURN BACK USING THE SAME ROUTES.

- 7.1.1.1 DENNEBOOM STATION MAIN TAXI RANK (Origin), LION BRIDGE\MOTIMALENYORA\EXT 4 TEMPORARY ALLOCATED TAXI RANK (Destination) - GPTSHMATA1910(1001MY1001MY00052076)FROM DENNEBOOM STATION MAIN TAXI RANK .TURN RIGHT INTO TSAMAYA ROAD PROCEED AND TURN RIGHT INTO PHIRI STREET PROCEED TURN LEFT INTO HINTER LAND DRIVE PROCEED AND TURN LEFT INTO BROADWAY DRIVE ,PROCEED AND JOIN PHATUDI STREET,PROCEED TURN LEFT INTO TSAMAYA ROAD ,PROCEED NAD TURN LEFT INTO THE DENNEBOOM MAIN TAXI RANK.DROP OFF AND LOAD.
- 7.1.1.1 DENNEBOOM STATION MAIN TAXI RANK (Origin), MAHUBE\EXT10\EXT17 TEMPORARY ALLOCATED TAXI RANK (Destination) - GPTSHMATA1912(1001MY1000NP00052081)FROM DENNEBOOM STATION MAIN TAXI RANK .TURN RIGHT INTO TSAMAYA ROAD PROCEED AND TURN RIGHT INTO MALULEKE STREET, JOIN HANS STRYDOM,TURN LEFT IN TSAMAYA ROAD PROCEED AND TURN LEFT INTO DENNEBOOM STATION MAIN TAXI RANK.
- 7.1.1.1 DENNEBOOM/MAMELODI EAST TAXI RANK (Origin), ERASMUS KLOOF TAXI RANK (Destination) -GPTSHMATA1919(1001MY10011Q00052099)FROM DENNEBOOM/MAMELODI EAST TAXI RANK LOAD, PROCEED INTO MASAKHANE ROAD, TURN LEFT INTO SIMON VER MOOTEN ROAD DROP OFF AND LOAD, PROCEED STRAIGHT AND TURN LEFT INTO LYNWOOD ROAD DROP OFF AND LOAD, TURN RIGHT INTO HANS STRYDOM ROAD DROP OFF AND LOAD, PROCEED AND TURN LEFT INTO DELFY STREET DROP OFF AND LOAD, PROCEED AND TURN RIGHT INTO RUBEN STEIN ROAD DROP OFF AND LOAD, PROCEED STRAIGHT INTO ERASMUS KLOOF TAXI RANK DROP OFF AND LOAD.

RETURN BACK THE SAME ROUTE, AND DROPPING OFF AND LOAD.

7.1.1.1 DENNEBOOM STATION MAIN TAXI RANK (Origin), PRETORIA BLOED STREET MAIN TAXI RANK (Destination) - 181

GPTSHMATA1901(1001MY10010L00052037)FROM DENNEBOOM/MAMELODI EAST TAXI RANK, LOAD, TURN LEFT INTO TSAMAYA ROAD,PROCEED TO WATLOO ROAD, TURN RIGHT INTO OLD PRETORIA ROAD, PROCEED INTO CHURCH STREET, PROCEED AND TURN LEFT INTO PRINSLOO STREET,TURN RIGHT INTO PRETORIUS STREET, TURN RIGHT INTO VANDER WALT STREET, PROCEED AND TURN RIGHT INTO BLOED STREET TAXI RANK, OFFLOAD AND LOAD. OFFLOAD AND LOAD ALL THE WAY.

RETURN ROUTE:

FROM BLOED STREET MAIN TAXI RANK, LOAD, TURN RIGHT INTO PRINSLOO STREET, PROCEED AND TURN LEFT INTO VERMELEUN STREET, PROCEED INTO CHURCH STREET, PROCEED TO OLD PRETORIA ROAD, PROCEED AND TURN LEFT INTO WATLOO ROAD, TURN INTO ZASM STREET, TURN INTO MASAKHANE ROAD, PROCEED AND ENTER DENNEBOOM/ MAMELODI EAST TAXI RANK, OFFLOAD AND LOAD ALL THE WAY.

7.1.1.1 DENNEBOOM STATION MAIN TAXI RANK (Origin), BOSMAN STATION TAXI RANK (Destination) -GPTSHMATA1902(1001MY1001K100052041)FROM DENNEBOOM STATION MAIN TAXI RANK, LOAD, PROCEED STRAIGHT INTO MASAKHANE ROAD, PROCEED STRAIGHT INTO WATLOO ROAD, PROCEED STRAIGHT INTO WATERMEYER ROAD, PROCEED AND TURN RIGHT INTO N4 WEST, PROCEED STRAIGHT INTO PRETORIUS STREET, PROCEED AND TURN LEFT INTO GORDON ROAD, LOAD AND OFFLOAD, PROCEED AND TURN RIGHT INTO DUNCAN STREET, OFFLOAD ONLY, PROCEED AND TURN RIGHT INTO LYNWOOD ROAD, LOAD AND OFFLOAD, PROCEED AND TURN RIGHT INTO PARK STREET, OFFLOAD, PROCEED AND PASS LOFTUS STADIUM, PROCEED AND TURN LEFT INTO ANDRIES STREET OFFLOAD PROCEED AND TURN RIGHT INTO BOSMAN STATION MAIN TAXI RANK, LOAD AND OFFLOAD.

RETURN USING SAME ROUTE:

7.1.1.1 DENNEBOOM\MAMELODI MAIN TAXI RANK (Origin), PRETORIA CBD (Destination) -GPTSHMATA1901A1(1001MY1001OL00052038)ALTERNATIVE 1. FROM DENNEBOOM STATION MAIN TAXI RANK, PROCEED AND JOIN PRETORIUS STREET, COLBAYN, PROCEED AND TURN LEFT INTO HEMILTON ROAD, TURN RIGHT IN EASLYN STREET, PROCEED TO SUNNYSIDE, JOIN SKINNER STREET, TURN RIGHT VAN DER WALT STRET, PROCEED INTO BLOED STREET, PROCEED TO BLOED STREET MAIN TAXI RANK, OFFLOAD ONLY,

RETURN ROUTE:

FROM BLOED STREET MAIN TAXI RANK, TURN RIGHT INTO BOOM STREET, TURN RIGHT INTO PRINSLOO STREET, LOAD, PROCEED AND TURN LEFT INTO SCHOEMAN STREET, PROCEED STRAIGHT INTO N4 EAST, TURN LEFT INTO WATERMEYER STREET, PROCEED STRAIGHT INTO WATLOO ROAD, PROCEED AND TURN LEFT INTO ZASM STREET, PROCEED AND TURN RIGHT INTO MASAKHANE STREET, PROCEED AND ENTER DENNEBOOM STATION MAIN TAXI RANK. OFFLOAD AND LOAD.

7.1.1.1 DENNEBOOM/MAMELODI EAST TAXI RANK (Origin), MARABASTAD VIA GEZINA/SOUTPAN/CHAMBELIN (Destination) - GPTSHMATA1903A1(1001MY1001IF00052044)FROM DENNEBOOM TAXI RANK, LOAD, TURN LEFT INTO TSAMAYA ROAD, PROCEED TO STORMVOEL, PROCEED AND TURN LEFT INTO SOUTPAN ROAD, PROCEED TO BLOED STREET, OFFLOAD ONLY, TURN RIGHT INTO JERUSALEM STREET, PROCEED AND ENTER JERUSALEM TAXI RANK, OFFLOAD AND LOAD ALL THE WAY.

RETURN ROUTE:

FROM JERUSALEM TAXI RANK, LOAD, TURN RIGHT INTO BOOM STREET, PROCEED TO DR SALVAGE, PROCEED TO SOUTPAN ROAD, PROCEED AND TURN LEFT INTO SOUTPAN, PROCEED INTO MICHAEL BRINK, PROCEED TO STORMVOEL, PROCEED TO MASAKHANE ROAD, PROCEED AND TURN RIGHT INTO ZASM STREET, TURN RIGHT INTO MASAKHANE STREET, PROCEED AND ENTER DENNEBOOM TAXI RANK, OFFLOAD AND LOAD ALL THE WAY.

7.1.1.1 NELLMAPIUS TAXI RANK (Origin), MARABASTAD\JERUSELEM TAXI RANK (Destination) -GPTSHMATA1904(1000PO1001IF00052069)FROM NELLMAPIUS TOWNSHIP MAIN TAXI RANK, LOAD, PROCEED TO ALWYN STREET, TURN RIGHT INTO OLD PRETORIA STREET,TURN RIGHT INTO HANS STRYDOM, TURN RIGHT INTO N4 WEST,PROCEED TO PRETORIUS STREET, PROCEED AND TURN RIGHT INTO BOSMAN STREET,PROCEED TURN LEFT INTO BLOEDSTREET, PROCEED TURN RIGHT INTO JERUSALEM STREET, PROCEED AND ENTER JERUSALEM TAXI RANK, OFFLOAD AND LOAD.

RETURN ROUTE:

FROM JERUSALEM TAXI RANK, LOAD, PROCEED TO BOOM STREET, PROCEED AND TURN RIGHTY INTO ANDRIES STREET, PROCEED AND TUR NLEFT INTO SCHOEMAN STREET, PROCEED TO N2 EAST, PROCEED, TURN HANS STRYDOM STREET, PROCEED AN D TURN LEFT INTO OLD PRETORIA ROAD, PROCEED AND TURN ALWYN STREET, PROCEED AND ENTER NELLMAPIUS TOWN, OFFLAOD AND LOAD ALL THE WAY.

7.1.1.2 DENNEBOOM/MAMELODI EAST TAXI RANK (Origin), MARABASTAD VIA GEZINA/SOUTPAN/CHAMBELIN (Destination) - GPTSHMATA1903A3(1001MY1001IF00052051)FROM MAMELODI EAST TAXI RANK, LOAD, TURN LEFT INTO TSAMAYA ROAD, TURN RIGHT INTO CROSS ROAD, PROCEED INTO LEDWABA STREET, PROCEED

INTO SIBANDA STREET, TURN RIGHT INTO TSAMAYA ROAD, PASS DENNEBOOM TAXI RANK, PROCEED TO STORMVEOL ROAD, PROCEED TO MICHAEL BRINK STREET, TURN LEFT INTO D.F. MALAN, TURN RIGHT INTO H.F VERWOED DRIVE, PROCEED AND TURN RIGHT INTO DR SALVAGE ROAD, PROCEED TURN LEFT INTO BLOED STREET, PROCEED TURN RIGHT INTO JERUSALEM STREET, PROCEED AND ENTER JERUSALEM TAXI RANK, OFFLOAD AND LOAD ALL THE WAY.

RETURN ROUTE:

FROM JERUSALEM TAXI RANK, LOAD, PROCEED TO BOOM STREET, PROCEED AND TURN LEFT INTO DR SALVAGE STREET, PROCEED AND TURN LEFT INTO VOORTREKKER ROAD, PROCEED TURN RIGHT INTO FREDERIKA STREET, PROCEED AND TURN RIGHT INTO FRATES STREET, PROCEED AND TURN LEFT INTO MICHAEL BRINK, PROCEED TO STORMVOEL ROAD, PROCEED AND TURN RIGHT INTO MASAKHANE ROAD, PROCEED INTO TSAMAYA ROAD, TURN LEFT INTO SIBANDA STREET, TURN RIGHT INTO LEDWABA STREET, PROCEED INTO CROSS ROAD, PROCEED AND TURN LEFT INTO TSAMAYA ROAD, PROCEED AND ENTER MAMELODI EAST TAXI RANK, OFFLOAD AND ALL THE WAY.

7.1.1.2 DENNEBOOM/MAMELODI EAST TAXI RANK (Origin), MARABASTAD VIA GEZINA/SOUTPAN/CHAMBELIN (Destination) - GPTSHMATA1903(1001MY1001IF00052042)(A)

FROM DENNEBOOM TAXI RANK, LOAD, TURN LEFT INTO TSAMAYA ROAD, PROCEED TO STORMVEOL ROAD, PROCEED TO MICHAEL BRINK STREET, TURN LEFT INTO D.F. MALAN, TURN RIGHT INTO H.F VERWOED DRIVE, PROCEED AND TURN RIGHT INTO DR SALVAGE ROAD, PROCEED TURN LEFT INTO BLOED STREET, PROCEED TURN RIGHT INTO JERUSALEM STREET, PROCEED AND ENTER JERUSALEM TAXI RANK, OFFLOAD AND LOAD ALL THE WAY.

RETURN ROUTE:

FROM JERUSALEM TAXI RANK, LOAD, PROCEED TO BOOM STREET, PROCEED AND TURN LEFT INTO DR SALVAGE STREET, PROCEED AND TURN LEFT INTO VOORTREKKER ROAD, PROCEED TURN RIGHT INTO FREDERIKA STREET, PROCEED AND STURN RIGHT INTO FRATES STREET, PROCED AND TURN LEFT INTO MICHAEL BRIK, PROCEED TO STORMVOEL ROAD, PROCEED AND TURN RIGHT INTO MASAKHANE ROAD, PROCEED AND TURN RIGHT INTO ZASM STREET, TURN RIGHT INTO MASAKHANE STREET, PROCEED AND ENTER DENNEBOOM TAXI RANK, OFFLOAD AND LOAD ALL THE WAY.

7.1.1.2 DENNEBOOM/MAMELODI EAST TAXI RANK (Origin), MARABASTAD VIA GEZINA/SOUTPAN/CHAMBELIN (Destination) - GPTSHMATA1903A2(1001MY1001IF00052045)FROM DENNEBOOM TAXI RANK, TURN RIGHT INTO TSAMAYA ROAD, PROCEED TO STORMVOEL ROAD,PROCEED TO MICHAEL BRINK, TURN LEFT INTO CHAMBERLIAN ROAD, PROCEED TURN RIGHT INTO SOUTPAN ROAD,PROCEED TO BLOED STREET, OFFLOAD ONLY, TURN RIGHT INTO JERUSALEM STREET, PROCEED AND ENTER JERUSALEM TAXI RANK, OFFLOAD AND LOAD ALL THE WAY.

RETURN ROUTE:

FROM JERUSALEM TAXI RANK, LOAD, TURN RIGHT INTO BOOM STREET, PROCEED TO DR SALVAGE, PROCEED TO SOUTPAN ROAD, PROCEED AND TURN LEFT INTO SOUTPAN, PROCEED TO STORMVOEL, PROCEED TO MASAKHANE ROAD, PROCEED AND TURN RIGHT INTO ZASM STREET, TURN RIGHT INTO MASAKHANE STREET, PROCEED AND ENTER DENNEBOOM TAXI RANK, OFFLOAD AND LOAD ALL THE WAY

7.1.1.2 DENNEBOOM/MAMELODI EAST TAXI RANK (Origin), MARABASTAD VIA GEZINA/SOUTPAN/CHAMBELIN (Destination) - GPTSHMATA1903A4(1001MY1001IF00052052)FROM MAMELODI EAST TAXI RANK, LOAD, TURN LEFT INTO TSAMAYA ROAD, TURN RIGHT INTO CROSS ROAD, PROCEED INTO LEDWABA STREET, PROCEED INTO SIBANDA STREET, TURN RIGHT INTO TSAMAYA ROAD, PASS DENNEBOOM TAXI RANK, PROCEED TO STORMVEOL ROAD, TURN LEFT INTO SOUTPAN ROAD, PROCEED TO DR SALVAGE ROAD, PROCEED STRAIGHT INTO BLOED STREET, OFFLOAD AND LOAD, PROCEED AND TURN RIGHT INTO JERUSALEM STREET, PROCEED AND ENTER MARABASTAD MAIN TAXI RANK, OFFLOAD AND LOAD.

RETURN USING SAME ROUTE

7.1.1.2 NELLMAPIUS MAIN TAXI RANK (Origin), PRINSLOO TEMPORARY ALLOCATED TAXI RANK (Destination) -GPTSHMATA1905(1000PN1000LT00052070)FROM NELLMAPIUS MAIN TAXI RANK, LOAD, PROCEED TO ALWYN STREET, TURN RIGHT INTO OLD PRETORIA ROAD, PROCEED TO CHURCH STREET, PROCEED AND TUR NLEFT IJNTO PRINSLOO STREET, TURN RIGHT INTO PRETORIA STREET, PROCEED AND TURN RIGHT INTO VANDERWALT STREET, PROCEED TO BLOED TAXI RANK, OFFLOAD, PROCEED AND TURN RIGHT INTO BOOM STREET, PROCEED INTO PRINSLOO STREET, AND ENTER PRINSLOO STREET TEMPORARY RANK, OFFLOAD AND LOAD ALL THE WAY.

RETURN ROUTE:

FROM PRINSLOO STREET TEMPORARY TAXI RANK, LOAD, PROCEED AND TURN LEFT INTO CHURCH STREET, PROCEED TO OLD PRETORIA ROAD, PROCEED AND TURN LEFT INTO ALWYN STREET, AND ENTER

NELLMAPIUS TAXI RANK, OFFLOAD AND LOAD ALL THE WAY.

7.1.1.2 NELLMAPIUS MAIN TAXI RANK (Origin), BOSMAN STATION TAXI RANK (Destination) -GPTSHMATA1906(1000PN10012J00052071)FROM NELLMAPIUS TAXI RANK, LOAD, PROCEED TO ALWYN STREET, TURN LEFT INTO LESEDI STREET, PROCEED TO OLD PRETORIA ROAD, TURN LEFT INTO SIMON VERMOTEN, PROCEED AND TURN RIGHT INTO N4, PROCEED TO PRETORIUS STREET, TURN LEFT INTO PAUL KRUGER STREET,TURN RIGHT INTO SCHIDING STREET,PROCEED TO BOSMAN STATION, OFFLOAD,

RETURN BY TURNING RIGHT INTO JACOB MAREE STREET, TURN RIGHT INTO SCHOEMAN STREET, BACK INTO N4 EAST, PROCEED TURN LEFT INTO SIMON VERMOTEN, PROCEED AND TURN RIGHT INTO OLD PRETORIA ROAD, PROCEED AND ENTER NELLMAPIUS TAXI RANK, OFFLOAD AND LOAD ALL THE WAY.

7.1.1.2 DENNEBOOM STATION MAIN TAXI RANK (Origin), DENNILTON MAIN TAXI RANK* (Destination) -GPSTH(MATA)1933 (1001MY10020G00170533)FROM DENNEBOOM/ MAMELODI EAST TAXI RANK LOAD, TURN RIGHT INTO TSAMAYA ROAD, PROCEED AND TURN LEFT INTO BAVIAAN ROAD, PROCEED STRAIGHT AND JOIN MOLOTO, PROCEED AND PASS MOLOTO VILLAGE, PROCEED AND TURN LEFT INTO KWAMHLANGA TAXI RANK, OFF LOAD AND RETURN BACK TO MOLOTO ROAD, PROCEED AND TURN RIGHT INTO DENNILTON ROAD, PROCEED AND OFFF LOAD AT MOTHETSI SHOPPING CENTER, PHILADELPHIA HOSPITAL, TURN RIGHT INTO VERINA ROAD, TURN LEFT INTO DENNILTON TAXI RANK, OFFLOAD AND LOAD.

RETURN BACK SAME ROUTE TO DENNEBOOM /MAMELODI EAST TAXI RANK.

- 7.1.1.2 MAMELODI EAST TEMPORARY ALLOCATED TAXI RANK (Origin), ROSSLYN MAIN TAXI RANK (Destination) -GPTSH(MATA)1931A1(10024D1001Q600170903)From Mamelodi East informal Taxi Rank join Baviaan Road proceed and turn left into Zambezi/ cullinan Road proceed, drop and load at Baviaanspoort, kameeldrift, Zambezi Shopping mall, kolonade, Sinoville proceed and turn right into Lavender road, turn left into Onderstepoort, proceed and pass Akasia proceed and join Brits Road proceed and join Rosslyn road proceed and turn left into Rosslyn Shopping Centre proceed and turn left into Rosslyn Taxi Rank drop and load all the way.
- 7.1.1.2 DENNEBOOM/MAMELODI EAST TAXI RANK (Origin), SOSHANGUVE (SOSHANGUVE) (Destination) -GPTSH(MATA)1936A(1001QA1000MW00170899)From Denneboom Taxi Rank in Mamelodi via Stormvoel Road into N1 High way join to Bakwena Platinum Road- join Mabopane High Way (R80) – join Commissioner Street- proceed and turn right into Buitekant Street – proceed and turn left into Rietgat Taxi Rank and back to Mamelodi using the same route off loading only.

From Rietgat Taxi rank in Soshanguve- turn right into Buitekant Street- proceed into Commissioner Street – join Mabopane High Way (R80) join Bakwena Platinum Road join N1 High Way into Stormvoel Road turn right into Denneboom Taxi rank off loading only and return back to Soshanguve using the same route. ALTERNATIVE ROUTE

From Denneboom Taxi Rank in Mamelodi turn left into Stormvoel road, proceed with Stormvoel road, turn right into N1 Pietersburg High Way proceed and turn left into Walmanstal R163 road proceed and turn right into Hammanskraal R101 road, turn right into Rooival R101 road proceed and turn right into Soutpans M35 road, proceed and turn left into Soshanguve road and turn right into Commissioner road proceed and turn right into Buitekant Street proceed and turn left into Rietgat Taxi Rank in Soshanguve and return using the same route(back to denneboom taxi rank) in Mamelodi.

7.1.1.2 Silverton (Old Pretoria Rd) (Origin), Silverton (Old Pretoria Rd) (Destination) -

GPTSH(MATA)1937(1000PH1000PH00170570)FROM SILVERTON RAILWAY STATION TO AROUND SILVERTON AREA

From Silverton station on Moreleta street towards west proceed straight turn left into Cresswell street proceed turn right into Pretoria Road proceed straight turn left into Cussonia street proceed straight turn left into Onida street proceed join Fakkel street proceed straight turn left into Moreleta street to Silverton station load and off load. Drop off and load all the way.

B. From Silverton station on Moreleta street toward west into Dykor street proceed straight turn left into Pretoria street proceed and turn right into Fakkel street proceed and turn left into President street proceed straight turn left into Van wyk street proceed straight turn left into Jansmyn street proceed and turn right into Fountain street proceed turn left into Moreleta street. Proceed up to Silverton station informal taxi rank, drop off and load all the way.

- 7.1.1.3 Silverton (Old Pretoria Rd) (Origin), EASTLYN PLAZA MAIN TAXI RANK (Destination) -GPTSH(MATA)1936(1000PH1001TZ00170565)From Silverton station on Moreleta street proceed straight towards west turn right into Dykor street proceed straight, turn left into Stormvoel street proceed straight turn right into Malgas road and turn left into East Lynn taxi rank. Drop off and load all the way.
 B. From Silverton station on Moreleta street towards west proceed straight turn right into Cresswell street proceed turn left into koedoespoort street proceed straight into Baviaanspoort road and turn left into Malgas street and turn left into
- East Lynn taxi tank. Drop off and load all the way.
 7.1.1.3 DENNEBOOM\MAMELODI MAIN TAXI RANK (Origin), DE LA REY (Lyttleton Manor) (Destination) -GPTSH(MATA)1938(1001P91372YD00170574)ALTERNATIVE
 Erom Donneborn Simon Vor Monton turn loft proceed... drop and load on corner Hans Stardom (M10) and B104 (

From Denneboom – Simon Ver Mooten turn left proceed – drop and load on corner Hans Strydom (M10) and R104 (Bronkhorstpruit) proceed straight drop and load into Mooiplaas A.H. proceed into Pienaarspoort A.H. area drop and load 184 proceed and turn right on R515 (R25) Kempton park.

Proceed into Bapsfontein A.H. Road. Proceed drop & load in Donkerhoek A.H. area proceed drop/load in Boschkop A.H. area proceed drop/load in Kanana informal settlement area.

Proceed and turn left into R25 drop/load on Rietfontein A.H. area proceed drop/load in Dorstfontein A.H. area proceed drop/load in Vaalbank A.H. area. Proceed and turn left into Dela Ray street proceed turn right into Lamhan street informal taxi rank.

Return the same route drop off and load all the way.

RETURN ROUTE

From Onbekend informal taxi rank proceed straight on R25 Bronkhorstpruit Road proceed and pass corner M6 and R25 informal taxi rank proceed on R25 north and turn left into R515 (R25) proceed and turn left into R104 proceed and turn right into Hans Strydom proceed into Mamelodi East taxi rank drop off and load all the way.

7.1.1.3 DENNEBOOM\MAMELODI MAIN TAXI RANK (Origin), CENTURION TAXI RANK (Destination) -

GPTSH(MATA)1935(1001P91001KT00170561)ALTERNATIVE: From N1 turn left into Rigel Avenue, turn right into Rigel Avenue proceed straight and turn left into Nepture street proceed and turn left into Orion street and turn right into Muskejaad street proceed turn right into Cliff street proceed into Skilpal street proceed and turn left into Elephant street proceed and turn left into Cliff street.

Proceed and off rand into Delmas Road turn right into Hans strydom proceed and join M10 Sunderland Ridge turn left into Kruger Avenue turn right into Hofmeyer turn left into Botha Avenue proceed and turn right into M19 Cantonment Road.

Proceed and join Rabie proceed and turn left into Jean Avenue proceed and turn right into Hendrick Verwoed Avenue. Proceed and turn left into Embarkment road proceed and turn right into Gordon Hood and turn left into Heuwel Avenue proceed and turn right into Mike Crawford street proceed into Centurion taxi rank. RETURN ROUTE FROM CENTURION TO MAMELODI

Nellmapius to John Voster.

From Centurion main taxi rank proceed and turn right into South street proceed and turn right into Heuwel street proceed and turn left into John Voster proceed and turn left into Nellmapius road proceed straight pass R21 proceed and turn left into Delmas Road proceed and turn right into N1 north proceed and join N4 proceed and turn left into Water Meyer proceed and join Watloo Road proceed and turn right into Tsamaya Road, proceed and turn right into Denneboom main taxi rank.

7.1.1.3 DENNEBOOM STATION MAIN TAXI RANK (Origin), Ga-Kgapane (Duiwelskloof) (Destination) -

GPTSH(MATA)1939(1001MY1208Q810278267)DENNEBOOM /MAMELODI EAST TAXI RANK. GA-KGAPANE MAIN TAXI RANK FROM DENNEBOOM/MAMELODI EAST TAXI RANK, LOAD, TURN LEFT INTO TSAMAYA ROAD, PROCEED STRAIGHT AND JOIN STORMVOEL ROAD, TURN RIGHT INTO N1 NORTH, OFFRAMP INTO TZANEEN ROAD, PROCEED AND PASS PIETERSBURG, TURN RIGHT INTO SOLOMON DALE ROAD, PROCEED AND PASS MOEKETSI RAILWAY STATION, JOIN DUIWELKLOOF ROAD, TURN LEFT INTO MODJADJI DRIVE , TURN LEFT INTO GA-KGAPANE MAIN TAXI RANK. OFF-LOAD AND LOAD. RETURN BACK SAME ROUTE TO DENNEBOOM /MAMELODI EAST TAXI RANK.

7.1.1.3 DENNEBOOM/MAMELODI EAST TAXI RANK (Origin), SILVERLAKE TEMORARY ALLOCATED TAXI RANK (Destination) - GPTSHMATA1920A1(1001MY1000MM00052113)FROM DENNEBOOM/MAMELODI EAST TAXI RANK LOAD, PROCEED INTO MASAKHANE ROAD, PROCEED AND JOIN SIMON VER MOOTEN ROAD DROP OFF AND LOAD, PROCEED AND TURN LEFT INTO OLD PRETORIA ROAD DROP OFF AND LOAD, PROCEED AND TURN RIGHT INTO LIBERTAS ROAD DROP OFF AND LOAD, PROCEED AND TURN LEFT INTO STELLENBERG ROAD DROP OFF AND LOAD, PROCEED AND PASS HANSDRIJDOM ROAD, PROCEED INTO TRADE CENTRE DROP OFF AND LOAD.

RETURN BACK THE SAME ROUTE, DROP OFF AND LOAD.

7.1.1.3 DENNEBOOM/MAMELODI EAST TAXI RANK (Origin), CONSTANTIA PARK TEMPORARY ALLOCATED TAXI RANK (Destination) - GPTSHMATA1921(1001MY1205OE00052114)FROM DENNEBOOM/MAMELODI EAST TAXI RANK LOAD, PROCEED AND JOIN MASAKHANE ROAD, PROCEED AND JOIN SIMON VER MOOTEN ROAD DROP OFF AND LOAD, PROCEED AND TURN RIGHT INTO LYNWOOD ROAD DROP OFF AND LOAD, PROCEED AND TURN LEFT INTO GENERAL LOUIS BOTHA AVENUE DROP OFF AND LOAD, PROCEED STRAIGHT AND TURN LEFT INTO ATTER BURY ROAD DROP OFF AND LOAD, PROCEED TURN RIGHT INTO WINDSOR DRIVE DROP OFF AND LOAD, PROCEED AND TURN RIGHT INTO JAQUELINE STREET DROP OFF AND LOAD, PROCEED TURN LEFT INTO SERENE STREET DROP OFF AND LOAD, PROCEED AND TURN LEFT INTO SERENE STREET DROP OFF AND LOAD, PROCEED AND TURN LEFT INTO SILE SMUTS STREET DROP OFF AND LOAD, PROCEED AND TURN LEFT INTO DUVERNOY STREET DROP OFF AND LOAD, PROCEED STRAIGHT INTO CONSTANTIA PARK TEMPORARY ALLOCATED TAXI RANK DROP OFF AND LOAD.

RETURN BACK THE SAME ROUTE, DROP OFF AND LOAD.

7.1.1.3 DENNEBOOM/MAMELODI EAST TAXI RANK (Origin), WOODLOANDS/MORELETA EAST TEMPORARY ALLOCATED TAXI RANK (Destination) - GPTSHMATA1923(1001MY1205MW00052116)FROM DENNEBOOM/MAMELODI EAST TAXI RANK LOAD, PROCEED AND JOIN MASAKHANE ROAD, TURN LEFT INTO SIMON VER MOOTEN ROAD DROP OFF AND LOAD, PROCEED AND TURN LEFT INTO OLD PRETORIA ROAD DROP OFF AND LOAD, PROCEED TURN RIGHT INTO LIBERTAS ROAD DROP OFF AND LOAD, PROCEED TURN LEFT INTO

STELLENBERG AVENUE DROP OFF AND LOAD, PROCEED AND TURN RIGHT INTO HANS STRYDOM ROAD DROP OFF AND LOAD, PROCEED AND TURN LEFT INTO OLYMPUS DRIVE DROP OFF AND LOAD, PROCEED AND JOIN DEVILLE BOIS MARVIL DRIVE DROP OFF AND LOAD, PROCEED AND PASS WOOD LANDS BOULEVARD AND GOLF COURT DROP OFF AND LOAD, PROCEED STRAIGHT UPTO OLIVEWOOD CENTRE DROP OFF AND LOAD, PROCEED STRAIGHT UPTO ELARDUS PARK SHOPPING CENTRE DROP OFF AND LOAD.

RETURN BACK THE SAME ROUTE, DROP OFF AND LOAD.

7.1.1.3 DENNEBOOM/MAMELODI EAST TAXI RANK (Origin), MIDRAND/ALEXANDRA/SANDTON CITY (Destination) -GPTSHMATA1927(1001MY1001KO10052121)FROM DENNEBOOM/MAMELODI EAST MAIN TAXI RANK, LOAD, PROCEED INTO MASAKHANE ROAD, PROCEED INTO WATLOO ROAD, PROCEED STRAIGHT INTO WATERMEYER ROAD, PROCEED AND TURN RIGHT INTO N4 WEST, PROCEED AND TURN LEFT N1 SOUTH, PROCEED AND PASS CENTURION, PROCEED TURN LEFT INTO OLD JOHANNESBURG ROAD, PROCEED AND TURN RIGHT INTO BRAKFONTEIN ROAD, PROCEED AND TURN LEFT INTO OLD JOHANNESBURG ROAD, PROCEED AND TURN RIGHT INTO R562 WEST, TURN LEFT INTO NOORDWYK LEYER ROAD, PLROCEED AND TURN LEFT INTO VODACOM BOULEVARD, OFFLOAD ONLY, TURN BACK INTO BOULEVARD ROAD, PROCEED AND TURN LEFT INTO NOORDWYK LEYER ROAD, PROCEED AND TURN LEFT INTO NEW ROAD AVENUE PROCEED AND TURN RIGHT INTO OLD PRETORIA MAIN ROAD, PROCEED AND TURN LEFT INTO SUID STREET, PROCEED INTO MIDRAND TAXI RANK, OFFLOAD ONLY, TURN RIGHT INTO SUID STREET, TURN LEFT INTO OLD PRETORIA MAIN ROAD, PROCEED AND TURN RIGHT INTO ALLENDALE ROAD, TURN LEFT MI SOUTH, PROCEED AND OFFRAMP LEFT INTO WOODMEAD ROAD, PROCEED AND TURN LEFT INTO WOODMEAD DRIVE. PROCEED AND TURN RIGHT INTO PRETORIA MAIN ROAD, PROCEED AND TURN LEFT INTO WATT AVENUE, PROCEED AND TURN LEFT INTO THIRD AVENUE, PROCEED INTO ALEXANDER MAIN TAXI RANK, OFFLOAD ONLY, PROCEED AND TURN RIGHT INTO THIRD AVENUE, PROCEED AND TURN LEFT INTO OLD PRETORIA MAIN ROAD, PROCEED AND TURN RIGHT INTO M85 (ARTRIGHT DRIVE), PROCEED AND TURN LEFT INTO KATHERINE AVENUE, TURN RIGHT SANDTON CITY MAIN TAXI RANK, OFFLOAD AND LOAD.

RETURN BACK USING SAME ROUTE.

7.1.1.3 DENNEBOOM/MAMELODI EAST TAXI RANK (Origin), ELARDUSPARK VIA MORELETA PARK TEMPORARY ALLOCATED TAXI RANK (Destination) - GPTSHMATA1922(1001MY1205MT00052115)FROM DENNEBOOM/MAMELODI EAST TAXI RANK LOAD, PROCEED AND JOIN MASAKHANE ROAD, PROCEED AND JOIN WATLOO ROAD, PROCEED AND JOIN WATER MEYER STREET DROP OFF AND LOAD, PROCEED AND TURN RIGHT INTO CUSSONIA STREET DROP OFF AND LOAD, PROCEED AND TURN LEFT INTO MEIRING NAUDE STREET DROP OFF AND LOAD, PROCEED AND CROSS LYNWOOD ROAD, PROCEED STRAIGHT INTO N1 SOUTH, PROCEED STRIAGHT AND TURN LEFT INTO DELMAS OFF RAMP, TURN RIGHT INTO ELARDUS PARK SHOPPING CENTRE DROP OFF AND LOAD.

RETURN BACK THE SAME ROUTE, DROP OFF AND LOAD.

7.1.1.3 DENNEBOOM/MAMELODI EAST TAXI RANK (Origin), ONBEKEND/WELBEKEND TEMPORARY ALLOCATED TAXI RANK (Destination) - GPTSHMATA1924(1001MY1205UD00052118)FROM DENNEBOOM/MAMELODI EAST TAXI RANK LOAD, PROCEED AND JOIN MASAKHANE ROAD, PROCEED AND JOIN SIMON VER MOOTEN ROAD DROP OFF AND LOAD, PROCEED AND TURN LEFT INTO LYWOOD ROAD DROP OFF AND LOAD, PROCEED AND TURN RIGHT INTO HANS STRYDOM ROAD DROP OFF AND LOAD, PROCEED AND TURN LEFT INTO GARSFONTEIN ROAD DROP OFF AND LOAD, PROCEED AND PASS PRETORIA EAST HOSPITAL DROP OFF AND LOAD, PASS WOODLANDS BOULEVARD, MOOIKLOOF, RIETFONTIEN, GROOTFONTEIN, TIERPOORT, PROCEED AND TURN LEFT INTO R25 TO BRONKHORSPRUIT, PROCEED AND TURN LEFT INTO M6(LYNWOOD ROAD) DROP OFF AND LOAD.

RETURN BACK THE SAME ROUTE, DROP OFF AND LOAD.

7.1.1.4 DENNEBOOM/MAMELODI EAST TAXI RANK (Origin), BROOKLYN TAXI RANK (Destination) -GPTSHMATA1925(1001MY1000L300052119)FROM DENNEBOOM/MAMELODI EAST TAXI RANK LOAD, PROCEED AND JOIN MASAKHANE ROAD, PROCEED AND JOIN SIMON VER MOOTEN ROAD DROP OFF AND LOAD, PROCEED AND TURN RIGHT INTO N4, TO PRETORIA, PROCEED AND TURN LEFT INTO GORDON ROAD DROP OFF AND LOAD, PROCEED AND JOIN DUNCAN ROAD DROP OFF AND LOAD, PROCEED UPTO BROOKLYN SHOPPING CENTRE TAXI RANK DROP OFF AND LOAD.

RETURN ROUTE:

FROM BROOKLYN SHOPPING CENTRE TAXI RANK LOAD, PROCEED INTO DUNCAN STREET, PROCEED AND TURN RIGHT INTO LYNWOOD ROAD DROP OFF AND LOAD, PROCEED AND TURN LEFT INTO LYNBURN ROAD DROP OFF AND LOAD, PROCEED TURN RIGHT INTO WATER MEYER STREET DROP OFF AND LOAD, PROCEED AND JOIN WATLOO ROAD, TURN LEFT INTO ZASM ROAD, PROCEED STRAIGHT INTO DENNEBOOM/MAMELODI EAST TAXI RANK.

7.1.1.4 DENNEBOOM/MAMELODI EAST TAXI RANK (Origin), TEMBISA OAKMOOR TAXI RANK (Destination) -GPTSHMATA1932A1(1001MY1001MK10052127)FROM DENNEBOOM/MAMELODI EAST TAXI RANK LOAD, PROCEED AND JOIN MASAKHANE ROAD, PROCEED AND JOIN WATLOO ROAD, PROCEED AND JOIN WATER MEYER ROAD, TURN RIGHT INTO N4 WEST, PROCEED AND TURN LEFT INTO N1 SOUTH, PROCEED TURN LEFT INTO BOTHA AVENUE, DROP OFF AT IRENE STATION, PROCEED AND JOIN IRENE ROAD, PROCEED STRAIGHT UNTIL AT OLIFANTS FONTEIN ROAD DROP OFF, PROCEED AND PASS TEMBISA HOSPITAL DROP OFF, PROCEED AND JOIN BRIAN MAZIBUKO STREET, PROCEED STRAIGHT INTO TEMBISA OAKMOOR TAXI RANK DROP OFF AND LOAD.

RETURN BACK THE SAME ROUTE.

7.1.1.4 DENNEBOOM/MAMELODI EAST TAXI RANK (Origin), WONDERBOOM STATION/WONDERPARK/ROSSLYN (Destination) - GPTSHMATA1931(1001MY1000N800052124)FROM DENNEBOOM/MAMELODI EAST TAXI RANK LOAD, INTO TSAMAYA ROAD PROCEED AND JOIN STORMVOEL PROCEED TURN RIGHT INTO N1 TO PIETERSBURG PROCEED TURN LEFT INTO ZAMBESI DRIVE PROCEED PASS KOLONADE, SINOVILLE PROCEED AND TURN RIGHT INTO LAVENDER ROAD, TURN LEFT INTO ONDERSTEPOORT ROAD TURN LEFT INTO M1 TO PRETORIA PROCEED UPTO WONDERBOOM STATION DROP OFF AND LOAD, TURN RIGHT INTO RACHEL DE BEER STREET PROCEED PASS THERESA PARK DROP OFF, PROCEED ON RACHEL DE BEER, PROCEED AND JOIN BRITS ROAD, CROSS OVER (R80) MABOPANE HIGHWAY TURN RIGHT INTO HEINRICH AVENUE TURN RIGHT INTO WONDERPARK SHOPPING CENTRE DROP OFF AND LOAD, FROM WONDERPARK SHOPPING CENTRE TURN LEFT INTO HEINRICH AVENUE TURN LEFT INTO BRITS ROAD PROCEED AND TURN LEFT INTO R80 MABOPANE HIGHWAY PROCEED UNTIL AT ROSSLYN OFF RAMP TURN LEFT INTO BRITS ROAD PROCEED AND JOIN ROSSLYN ROAD INTO ROSSLYN SHOPPING CENTRE DROP OFF AND LOAD,

RETURN BACK SAME ROUTE TO WONDERBOOM STATION, TURN RIGHT INTO ONDERSTEPOORT ROAD PROCEED AND TURN RIGHT INTO LAVENDER ROAD PROCEED AND TURN LEFT INTO ZAMBESI ROAD PROCEED, PASS SINOVILLE, PASS KOLONADE PROCEED AND TURN RIGHT INTO N1 SOUTH PROCEED AND TURN LEFT INTO STORNVOEL / MAMELODI OFF RAMP PROCEED AND TURN LEFT STORMVOEL ROAD TURN RIGHT INTO MASAKHANE ROAD TURN RIGHT INTO ZASM STREET, TURN RIGHT INTO DENNEBOOM STATION DROP OFF.

7.1.1.4 DENNEBOOM/MAMELODI EAST TAXI RANK (Origin), TEMBISA OAKMOOR TAXI RANK (Destination) -GPTSHMATA1932(1001MY1001MK10052126)FROM DENNEBOOM/MAMELODI EAST TAXI RANK LOAD, PROCEED AND JOIN MASAKHANE ROAD, PROCEED AND JOIN WATLOO ROAD, PROCEED AND JOIN WATER MEYER ROAD, TURN RIGHT INTO N4 WEST, PROCEED AND TURN LEFT INTO N1 SOUTH, PROCEED TURN LEFT INTO JAN SMUTS OFF RAMP (R21) PROCEED AND TURN LEFT INTO OLIFANTSFONTEIN OFF RAMP, TURN RIGHT OLD KEMPTON PARK ROAD DROP OFF, PROCEED STRAIGHT AND TURN LEFT INTO OLD KEMPTON PARK DROP OFF ROAD, TURN RIGHT INTO TEMBISA SOUTH ROAD DROP OFF, PROCEED AND TURN LEFT INTO BRIAN MAZIBUKO STREET DROP OFF, PROCEED STRAIGHT INTO TEMBISA OAKMOOR TAXI RANK DROP OFF AND LOAD.

RETURN BACK THE SAME ROUTE.

7.1.1.4 DENNEBOOM/MAMELODI EAST TAXI RANK (Origin), WONDERBOOM STATION/WONDERPARK/ROSSLYN (Destination) - GPTSHMATA1931A1(1001MY1000N900052125)FROM DENNEBOOM/MAMELODI EAST TAXI RANK LOAD, INTO TSAMAYA ROAD PROCEED AND JOIN STORMVOEL PROCEED TURN RIGHT INTO N1 TO PIETERSBURG PROCEED TURN LEFT INTO ZAMBESI DRIVE PROCEED PASS KOLONADE, SINOVILLE PROCEED AND TURN RIGHT INTO LAVENDER ROAD, TURN LEFT INTO ONDERSTEPOORT, PROCEED AND PASS AKASIA, PROCEED AND JOIN BRITS ROAD PROCEED AND JOIN ROSSELYN ROAD, PROCEED STRAIGHT INTO ROSSLYN TAXI RANK DROP OFF AND LOAD.

RETURN BACK THE SAME ROUTE. DROP OFF AND LOAD.

7.1.1.4 DENNEBOOM STATION MAIN TAXI RANK (Origin), EKANGALA TEMPORARY ALLOCATED TAXI RANK (Destination) - GPTSHMATA1929(1001MY1201D410052123)FROM DENNEBOOM STATION LOAD, TURN RIGHT INTO TSAMAYA ROAD, PROCEED AND TURN LEFT INTO BAVIAAN ROAD,PROCEED AND RIGHT INTO CULLINAN ROAD, PROCEED AND PASS CULLINAN SHOPPING CENTRE, PROCEED AND TURN LEFT INTO BRONKORSPRUIT ROAD, PROCEED AND TURN RIGHT INTO EKANGALA TAXI RANK, OFFLOAD AND LOAD.

RETURN SAME ROUTE

7.1.1.4 DENNEBOOM/MAMELODI EAST TAXI RANK (Origin), CENTURION TAXI RANK (Destination) -GPTSHMATA1926(1001MY1001KT00052120)FROM DENNEBOOM/MAMELODI EAST MAIN TAXI RANK, LOAD, PROCEED INTO MASAKHANE ROAD, PROCEED INTO WATLOO ROAD, PROCEED INTO WATERMEYER ROAD,

PROCEED AND TURN RIGHT INTO N4 WEST, PROCEED ANDD TURN LEFT INTO N1 SOUTH, PROCEED AND OFFRAMP LEFT INTO JOHN VOSTER DRIVE, PROCEED AND TURN RIGHT INTO LENCHEN AVENUE, TURN LEFT INTO SOUTH STREET, TURN LEFT INTO CENTURION MAIN TAXI RANK, OFFLOAD AND LOAD.

RETURN TRIP.

FROM CENTURION MAIN TAXI RANK, LOAD, TURN RIGHT INTO SOUTH STREET, PROCEED AND TURN RIGHT INTO HEUEEL STREET, PROCEED AND TURN LEFT INTO JOHN VOSTER DRIVE, PROCEED AND TURN LEFT INTO N1 NORTH, PROCEED AND TURN LEFT INTO N4 EAST, PROCEED AND TURN LEFT INTO WATERMEYER ROAD, PROCEED AINTO WATLOO ROAD, TURN LEFT INTO ZASM STREET, PROCEED AND TURN RIGHT INTO MASAKHANE ROAD, PROCEED AND ENTER DENNEBOOM STATION MAIN TAXI RANK, OFFLOAD AND LOAD,

7.1.1.4 DENNEBOOM/MAMELODI EAST TAXI RANK (Origin), HAMMANSKRAAL/KOPANONG MAIN TAXI RANK (Destination) - GPTSHMATA1928(1001MY1001N100052122)FROM DENNEBOOM STATION MAIN TAXI RANK, LOAD, TURN LEFT INTO TSAMAYA ROAD, PROCEED STRAIGHT INTO STORMVOEL STREET, PROCEED AND TURN RIGHT INTO N1 NORTH, PROCEED TURN LEFT AT WALLMANSTHAL OFF RAMP, TURN RIGHT INTO R101 NORTH, PROCEED AND CROSS DOUGLAS ROAD, PROCEED AND TURN LEFT INTO HAMMANSKRAAL/KOPANONG MAIN TAXI RANK.

FROM HAMMANSKRAAL KOPANONG MAIN TAXI RANK, LOAD, TURN RIGHT INTO HERMAN STREET, TURN RIGHT INTO R101, TURN LEFT TOWARDS WALLMANSTHAL ROAD, PROCEED AND TURN RIGHT INTO N1 SOUTH, PROCEED AND TURN LEFT INTO STORMVOEL/MAMELODI OFF RAMP, PROCEED AND TURN LEFT STORMVOEL ROAD, PROCEED AND TURN RIGHT INTO MASAKHANE ROAD, TURN RIGHT INTO ZASM STREET, PROCEE INTO DENNEBOOM MAIN TAXI RANK. OFFLOAD AND LOAD

- 7.1.1.4 DENNEBOOM/MAMELODI EAST TAXI RANK (Origin), Cullinan (Oak Ave & R513) (Destination) -GPTSH(MATA)1930(1001QA1000Q210120460)FROM DENNEBOOM/ MAMELODI EAST TAXI RANK LOAD, TURN RIGHT INTO TSAMAYA ROAD, PROCEED AND TURN LEFT INTO BAVIAAN ROAD, PROCEED AND RIGHT INTO CULLINAN ROAD, PROCEED STRAIGHT INTO CULLINAN SHOPPING CENTRE DROP OFF AND LOAD, AND RETURN BACK SAME ROUTE TO DENNEBOOM /MAMELODI EAST TAXI RANK.
- 7.1.1.4 DENNEBOOM STATION MAIN TAXI RANK (Origin), NELLMAPIUS\EXT1,2,3,4 (Destination) -GPTSHMATA1916(1001MY1001PO00052312)FROM DENNEBOOM STATION MAIN TAXI RANK .TURN LEFT INTO MASAKHANE ROAD,JOIN SIMON VERMOOTEN ROAD,DROP OFF AND LOAD,TURN LEFT INTO PRETORIA ROAD,TURN LEFT INTO LOV DRIVE AVENUE INTO NELLMAPIUS. DROP OFF AND LOAD.

RETURN BACK THE SAME ROUTES.

1) AOGPGP0127601 2) WINNIE NONTOKOZO DIGOMO 3 9004180052089	3) 15945 BOIKGANTSHO ST, MAMELODI EAST, TSHWANE, 0122 MAMELODI AMALGAMATED TAXI ASSOCIATION
4) not available New OL6)	5) 1 x 15 (Seating) Gazette Number: GPGTSHW913 (16 Jul 2019)

7.1.) Proposed List of Routes

7.1.1.) Minibus taxi-type service

7.1.1.1. NELLMAPIUS MAIN TAXI RANK (Origin), BOSMAN STATION TAXI RANK (Destination) -GPTSHMATA1906(1000PN10012J00052071)FROM NELLMAPIUS TAXI RANK, LOAD, PROCEED TO ALWYN STREET, TURN LEFT INTO LESEDI STREET, PROCEED TO OLD PRETORIA ROAD, TURN LEFT INTO SIMON VERMOTEN, PROCEED AND TURN RIGHT INTO N4, PROCEED TO PRETORIUS STREET, TURN LEFT INTO PAUL KRUGER STREET,TURN RIGHT INTO SCHIDING STREET,PROCEED TO BOSMAN STATION, OFFLOAD,

RETURN BY TURNING RIGHT INTO JACOB MAREE STREET, TURN RIGHT INTO SCHOEMAN STREET, BACK INTO N4 EAST, PROCEED TURN LEFT INTO SIMON VERMOTEN, PROCEED AND TURN RIGHT INTO OLD PRETORIA ROAD, PROCEED AND ENTER NELLMAPIUS TAXI RANK, OFFLOAD AND LOAD ALL THE WAY.

7.1.1.2. NELLMAPIUS MAIN TAXI RANK (Origin), PRINSLOO TEMPORARY ALLOCATED TAXI RANK (Destination) -GPTSHMATA1905(1000PN1000LT00052070)FROM NELLMAPIUS MAIN TAXI RANK, LOAD, PROCEED TO ALWYN STREET, TURN RIGHT INTO OLD PRETORIA ROAD, PROCEED TO CHURCH STREET, PROCEED AND TUR NLEFT IJNTO PRINSLOO STREET, TURN RIGHT INTO PRETORIA STREET, PROCEED AND TURN RIGHT INTO VANDERWALT STREET, PROCEED TO BLOED TAXI RANK, OFFLOAD, PROCEED AND TURN RIGHT INTO BOOM

STREET, PROCEED INTO PRINSLOO STREET, AND ENTER PRINSLOO STREET TEMPORARY RANK, OFFLOAD AND LOAD ALL THE WAY.

RETURN ROUTE:

FROM PRINSLOO STREET TEMPORARY TAXI RANK, LOAD, PROCEED AND TURN LEFT INTO CHURCH STREET, PROCEED TO OLD PRETORIA ROAD, PROCEED AND TURN LEFT INTO ALWYN STREET, AND ENTER NELLMAPIUS TAXI RANK, OFFLOAD AND LOAD ALL THE WAY.

7.1.1.3. NELLMAPIUS TAXI RANK (Origin), MARABASTAD\JERUSELEM TAXI RANK (Destination) -GPTSHMATA1904(1000PO1001IF00052069)FROM NELLMAPIUS TOWNSHIP MAIN TAXI RANK, LOAD, PROCEED TO ALWYN STREET, TURN RIGHT INTO OLD PRETORIA STREET,TURN RIGHT INTO HANS STRYDOM, TURN RIGHT INTO N4 WEST,PROCEED TO PRETORIUS STREET, PROCEED AND TURN RIGHT INTO BOSMAN STREET,PROCEED TURN LEFT INTO BLOEDSTREET, PROCEED TURN RIGHT INTO JERUSALEM STREET, PROCEED AND ENTER JERUSALEM TAXI RANK, OFFLOAD AND LOAD.

RETURN ROUTE:

FROM JERUSALEM TAXI RANK, LOAD, PROCEED TO BOOM STREET, PROCEED AND TURN RIGHTY INTO ANDRIES STREET, PROCEED AND TUR NLEFT INTO SCHOEMAN STREET, PROCEED TO N2 EAST, PROCEED, TURN HANS STRYDOM STREET, PROCEED AND TURN LEFT INTO OLD PRETORIA ROAD, PROCEED AND TURN ALWYN STREET, PROCEED AND ENTER NELLMAPIUS TOWN, OFFLAOD AND LOAD ALL THE WAY.

7.1.1.4. DENNEBOOM/MAMELODI EAST TAXI RANK (Origin), MARABASTAD VIA GEZINA/SOUTPAN/CHAMBELIN (Destination) - GPTSHMATA1903A3(1001MY1001IF00052051)FROM MAMELODI EAST TAXI RANK, LOAD, TURN LEFT INTO TSAMAYA ROAD, TURN RIGHT INTO CROSS ROAD, PROCEED INTO LEDWABA STREET, PROCEED INTO SIBANDA STREET, TURN RIGHT INTO TSAMAYA ROAD, PASS DENNEBOOM TAXI RANK, PROCEED TO STORMVEOL ROAD, PROCEED TO MICHAEL BRINK STREET, TURN LEFT INTO D.F. MALAN, TURN RIGHT INTO H.F VERWOED DRIVE, PROCEED AND TURN RIGHT INTO DR SALVAGE ROAD, PROCEED TURN LEFT INTO BLOED STREET, PROCEED TURN RIGHT INTO JERUSALEM STREET, PROCEED AND ENTER JERUSALEM TAXI RANK, OFFLOAD AND LOAD ALL THE WAY.

RETURN ROUTE:

FROM JERUSALEM TAXI RANK, LOAD, PROCEED TO BOOM STREET, PROCEED AND TURN LEFT INTO DR SALVAGE STREET, PROCEED AND TURN LEFT INTO VOORTREKKER ROAD, PROCEED TURN RIGHT INTO FREDERIKA STREET, PROCEED AND TURN RIGHT INTO FRATES STREET, PROCEED AND TURN LEFT INTO MICHAEL BRINK, PROCEED TO STORMVOEL ROAD, PROCEED AND TURN RIGHT INTO MASAKHANE ROAD, PROCEED INTO TSAMAYA ROAD, TURN LEFT INTO SIBANDA STREET, TURN RIGHT INTO LEDWABA STREET, PROCEED INTO CROSS ROAD, PROCEED AND TURN LEFT INTO TSAMAYA ROAD, PROCEED AND ENTER MAMELODI EAST TAXI RANK, OFFLOAD AND ALL THE WAY.

7.1.1.5. DENNEBOOM/MAMELODI EAST TAXI RANK (Origin), MARABASTAD VIA GEZINA/SOUTPAN/CHAMBELIN (Destination) - GPTSHMATA1903A4(1001MY1001IF00052052)FROM MAMELODI EAST TAXI RANK, LOAD, TURN LEFT INTO TSAMAYA ROAD, TURN RIGHT INTO CROSS ROAD, PROCEED INTO LEDWABA STREET, PROCEED INTO SIBANDA STREET, TURN RIGHT INTO TSAMAYA ROAD, PASS DENNEBOOM TAXI RANK, PROCEED TO STORMVEOL ROAD, TURN LEFT INTO SOUTPAN ROAD, PROCEED TO DR SALVAGE ROAD, PROCEED STRAIGHT INTO BLOED STREET, OFFLOAD AND LOAD, PROCEED AND TURN RIGHT INTO JERUSALEM STREET, PROCEED AND ENTER MARABASTAD MAIN TAXI RANK, OFFLOAD AND LOAD.

RETURN USING SAME ROUTE

7.1.1.6. DENNEBOOM STATION MAIN TAXI RANK (Origin), BOSMAN STATION TAXI RANK (Destination) -GPTSHMATA1902(1001MY1001K100052041)FROM DENNEBOOM STATION MAIN TAXI RANK, LOAD, PROCEED STRAIGHT INTO MASAKHANE ROAD, PROCEED STRAIGHT INTO WATLOO ROAD, PROCEED STRAIGHT INTO WATERMEYER ROAD, PROCEED AND TURN RIGHT INTO N4 WEST, PROCEED STRAIGHT INTO PRETORIUS STREET, PROCEED AND TURN LEFT INTO GORDON ROAD, LOAD AND OFFLOAD, PROCEED AND TURN RIGHT INTO DUNCAN STREET, OFFLOAD ONLY, PROCEED AND TURN RIGHT INTO LYNWOOD ROAD, LOAD AND OFFLOAD, PROCEED AND TURN RIGHT INTO PARK STREET, OFFLOAD, PROCEED AND PASS LOFTUS STADIUM, PROCEED AND TURN LEFT INTO ANDRIES STREET OFFLOAD PROCEED AND TURN RIGHT INTO BOSMAN STATION MAIN TAXI RANK, LOAD AND OFFLOAD.

RETURN USING SAME ROUTE:

7.1.1.7. DENNEBOOM/MAMELODI EAST TAXI RANK (Origin), MARABASTAD VIA GEZINA/SOUTPAN/CHAMBELIN (Destination) - GPTSHMATA1903A2(1001MY1001IF00052045)FROM DENNEBOOM TAXI RANK, TURN RIGHT INTO TSAMAYA ROAD, PROCEED TO STORMVOEL ROAD,PROCEED TO MICHAEL BRINK, TURN LEFT INTO CHAMBERLIAN ROAD, PROCEED TURN RIGHT INTO SOUTPAN ROAD,PROCEED TO BLOED STREET, OFFLOAD

ONLY, TURN RIGHT INTO JERUSALEM STREET, PROCEED AND ENTER JERUSALEM TAXI RANK, OFFLOAD AND LOAD ALL THE WAY.

RETURN ROUTE:

FROM JERUSALEM TAXI RANK, LOAD, TURN RIGHT INTO BOOM STREET, PROCEED TO DR SALVAGE, PROCEED TO SOUTPAN ROAD, PROCEED AND TURN LEFT INTO SOUTPAN, PROCEED TO STORMVOEL, PROCEED TO MASAKHANE ROAD, PROCEED AND TURN RIGHT INTO ZASM STREET, TURN RIGHT INTO MASAKHANE STREET, PROCEED AND ENTER DENNEBOOM TAXI RANK, OFFLOAD AND LOAD ALL THE WAY

7.1.1.8. DENNEBOOM/MAMELODI EAST TAXI RANK (Origin), MARABASTAD VIA GEZINA/SOUTPAN/CHAMBELIN (Destination) - GPTSHMATA1903(1001MY1001IF00052042)(A) FROM DENNEBOOM TAXI RANK, LOAD, TURN LEFT INTO TSAMAYA ROAD, PROCEED TO STORMVEOL ROAD, PROCEED TO MICHAEL BRINK STREET, TURN LEFT INTO D.F. MALAN, TURN RIGHT INTO H.F VERWOED DRIVE, PROCEED AND TURN RIGHT INTO DR SALVAGE ROAD, PROCEED TURN LEFT INTO BLOED STREET, PROCEED TURN RIGHT INTO JERUSALEM STREET, PROCEED AND ENTER JERUSALEM TAXI RANK, OFFLOAD AND LOAD ALL THE WAY.

RETURN ROUTE:

FROM JERUSALEM TAXI RANK, LOAD, PROCEED TO BOOM STREET, PROCEED AND TURN LEFT INTO DR SALVAGE STREET, PROCEED AND TURN LEFT INTO VOORTREKKER ROAD, PROCEED TURN RIGHT INTO FREDERIKA STREET, PROCEED AND STURN RIGHT INTO FRATES STREET, PROCED AND TURN LEFT INTO MICHAEL BRIK, PROCEED TO STORMVOEL ROAD, PROCEED AND TURN RIGHT INTO MASAKHANE ROAD, PROCEED AND TURN RIGHT INTO ZASM STREET, TURN RIGHT INTO MASAKHANE STREET, PROCEED AND ENTER DENNEBOOM TAXI RANK, OFFLOAD AND LOAD ALL THE WAY.

7.1.1.9. DENNEBOOM/MAMELODI EAST TAXI RANK (Origin), MARABASTAD VIA GEZINA/SOUTPAN/CHAMBELIN (Destination) - GPTSHMATA1903A1(1001MY1001IF00052044)FROM DENNEBOOM TAXI RANK, LOAD, TURN LEFT INTO TSAMAYA ROAD, PROCEED TO STORMVOEL, PROCEED AND TURN LEFT INTO SOUTPAN ROAD, PROCEED TO BLOED STREET, OFFLOAD ONLY, TURN RIGHT INTO JERUSALEM STREET, PROCEED AND ENTER JERUSALEM TAXI RANK, OFFLOAD AND LOAD ALL THE WAY.

RETURN ROUTE:

FROM JERUSALEM TAXI RANK, LOAD, TURN RIGHT INTO BOOM STREET, PROCEED TO DR SALVAGE, PROCEED TO SOUTPAN ROAD, PROCEED AND TURN LEFT INTO SOUTPAN, PROCEED INTO MICHAEL BRINK, PROCEED TO STORMVOEL, PROCEED TO MASAKHANE ROAD, PROCEED AND TURN RIGHT INTO ZASM STREET, TURN RIGHT INTO MASAKHANE STREET, PROCEED AND ENTER DENNEBOOM TAXI RANK, OFFLOAD AND LOAD ALL THE WAY.

7.1.1.1 DENNEBOOM/MAMELODI MAIN TAXI RANK (Origin), PRETORIA CBD (Destination) -GPTSHMATA1901A1(1001MY1001OL00052038)ALTERNATIVE 1. FROM DENNEBOOM STATION MAIN TAXI RANK, PROCEED AND JOIN PRETORIUS STREET, COLBAYN, PROCEED AND TURN LEFT INTO HEMILTON ROAD, TURN RIGHT IN EASLYN STREET, PROCEED TO SUNNYSIDE, JOIN SKINNER STREET, TURN RIGHT VAN DER WALT STRET, PROCEED INTO BLOED STREET, PROCEED TO BLOED STREET MAIN TAXI RANK, OFFLOAD ONLY,

RETURN ROUTE:

FROM BLOED STREET MAIN TAXI RANK, TURN RIGHT INTO BOOM STREET, TURN RIGHT INTO PRINSLOO STREET, LOAD, PROCEED AND TURN LEFT INTO SCHOEMAN STREET, PROCEED STRAIGHT INTO N4 EAST, TURN LEFT INTO WATERMEYER STREET, PROCEED STRAIGHT INTO WATLOO ROAD, PROCEED AND TURN LEFT INTO ZASM STREET, PROCEED AND TURN RIGHT INTO MASAKHANE STREET, PROCEED AND ENTER DENNEBOOM STATION MAIN TAXI RANK. OFFLOAD AND LOAD.

7.1.1.1 DENNEBOOM STATION MAIN TAXI RANK (Origin), PRETORIA BLOED STREET MAIN TAXI RANK (Destination) -GPTSHMATA1901(1001MY1001OL00052037)FROM DENNEBOOM/MAMELODI EAST TAXI RANK, LOAD, TURN LEFT INTO TSAMAYA ROAD,PROCEED TO WATLOO ROAD, TURN RIGHT INTO OLD PRETORIA ROAD, PROCEED INTO CHURCH STREET, PROCEED AND TURN LEFT INTO PRINSLOO STREET,TURN RIGHT INTO PRETORIUS STREET, TURN RIGHT INTO VANDER WALT STREET, PROCEED AND TURN RIGHT INTO BLOED STREET TAXI RANK, OFFLOAD AND LOAD. OFFLOAD AND LOAD ALL THE WAY.

RETURN ROUTE:

FROM BLOED STREET MAIN TAXI RANK, LOAD, TURN RIGHT INTO PRINSLOO STREET, PROCEED AND TURN LEFT INTO VERMELEUN STREET, PROCEED INTO CHURCH STREET, PROCEED TO OLD PRETORIA ROAD, PROCEED AND TURN LEFT INTO WATLOO ROAD, TURN INTO ZASM STREET, TURN INTO MASAKHANE ROAD, PROCEED AND ENTER DENNEBOOM/ MAMELODI EAST TAXI RANK, OFFLOAD AND LOAD ALL THE WAY.

7.1.1.1 DENNEBOOM/MAMELODI EAST TAXI RANK (Origin), SILVERLAKE TEMORARY ALLOCATED TAXI RANK

(Destination) - GPTSHMATA1920A1(1001MY1000MM00052113)FROM DENNEBOOM/MAMELODI EAST TAXI RANK LOAD, PROCEED INTO MASAKHANE ROAD, PROCEED AND JOIN SIMON VER MOOTEN ROAD DROP OFF AND LOAD, PROCEED AND TURN LEFT INTO OLD PRETORIA ROAD DROP OFF AND LOAD, PROCEED AND TURN RIGHT INTO LIBERTAS ROAD DROP OFF AND LOAD, PROCEED AND TURN LEFT INTO STELLENBERG ROAD DROP OFF AND LOAD, PROCEED AND PASS HANSDRIJDOM ROAD, PROCEED INTO TRADE CENTRE DROP OFF AND LOAD.

RETURN BACK THE SAME ROUTE, DROP OFF AND LOAD.

7.1.1.1 DENNEBOOM/MAMELODI EAST TAXI RANK (Origin), SILVERLAKE TEMORARY ALLOCATED TAXI RANK (Destination) - GPTSHMATA1920(1001MY1000MM00052112)FROM DENNEBOOM/MAMELODI EAST TAXI RANK LOAD, PROCEED AND JOIN MASAKHANE ROAD, PROCEED AND JOIN SIMON VER MOOTEN ROAD DROP OFF AND LOAD, PROCEED AND TURN LEFT INTO LYNWOOD ROAD DROP OFF AND LOAD, PROCEED AND PASS HANSDRIJDOM ROAD, PROCEED STRAIGHT INTO SILVERLAKE TEMPORARY ALLOCATED TAXI RANK DROP OFF AND LOAD.

RETURN

FROM SILVERLAKE TEMPORARY ALLOCATED TAXI RANK LOAD, PROCEED AND JOIN LYNWOOD ROAD, PROCEED STRAIGHT AND TURN RIGHT INTO SIMON VER MOOTEN ROAD DROP OFF AND LOAD, PROCEED AND JOIN ZASAM STREET DROP OFF AND LOAD, PROCEED AND TURN RIGHT INTO MASAKHANE ROAD, PROCEED INTO DENNEBOOM/MAMELODI EAST TAXI RANK.

7.1.1.1 DENNEBOOM STATION MAIN TAXI RANK (Origin), SANDS\MASEKO TEMPORARY ALLOCATED TAXI RANK (Destination) - GPTSHMATA1913(1001MY138EEQ00052086)FROM DENNEBOOM STATION MAIN TAXI RANK .TURN RIGHT INTO TSAMAYA ROAD PROCEED AND TURN LEFT INTO DR REBEIRO DRIVE, TURN RIGHT INTO SHABANGU STREET, AND PROCEED PASS MASEKO SHOPPING CENTRE, PROCEED AND JOIN TSOMO STREET, TURN LEFT INTO SIBANDA STREET, DROP OFF AND LOAD PROCEED TO WATERKLOOF STREET.THEN JOIN TSAMAYA ROAD, DROP OFF AND LOAD, THE PROCEED TO DENNEBOOM STATION MAIN TAXI RANK,

RETURN BACK USING THE SAME ROUTES.

7.1.1.1 DENNEBOOM STATION MAIN TAXI RANK (Origin), SANDS\KUBONE TEMPORARY ALLOCATED TAXI RANK (Destination) - GPTSHMATA1914(1001MY138AP600052094)FROM DENNEBOOM STATION MAIN TAXI RANK .TURN LEFT INTO TSAMAYA ROAD ,TURN RIGHT INTO MAKHUBELA STREET,DROP OFF AND LOAD ,JOIN KUBONE STREET,PROCEED INTO H.M PITJE STREET,TURN LEFT INTO TSOMO STREET DROP OFF AND LOAD,PROCEED TO BALEBOGENG CENTRE,DROP OFF AND LOAD.

RETURN BACK USING THE SAME ROUTES.

7.1.1.1 DENNEBOOM STATION MAIN TAXI RANK (Origin), NEW ROAD\B3 TEMPORARY ALLOCATED TAXI RANK (Destination) - GPTSHMATA1915(1001MY13743Y00052095)FROM DENNEBOOM STATION MAIN TAXI RANK LOAD, TURN LEFT INTO TSAMAYA ROAD, TURN RIGHT INTO MAKHUBELA STREET, DROP OFF AND LOAD, TURN LEFT INTO SHABANGU STREET, DROP OFF AND LOAD, TURN RIGHT INTO SIBANDA STREET, DROP OFF AND LOAD, PROCEED AND TURN RIGHT INTO MASEHLE STREET, DROP OFF AND LOAD, TURN RIGHT INTO KUBONE STREET, DROP OFF AND LOAD,

RETURN

FROM KUBONE STREET, PROCEED INTO MAKHUBELA STREET, DROP OFF AND LOAD, PROCEED AND TURN LEFT INTO TSAMAYA ROAD, DROP OFF AND LOAD, TURN RIGHT INTO DENNEBOOM STATION MAIN TAXI RANK.DROP OFF AND LOAD.

7.1.1.1 DENNEBOOM/MAMELODI EAST TAXI RANK (Origin), WATERKLOOF VIA HYPERAMA (INFORMALTAXI RANK) (Destination) - GPTSHMATA1917(1001MY1205O400052097)FROM DENNEBOOM/MAMELODI EAST TAXI RANK LOAD, PROCEED INTO MASAKHANE ROAD, DROP OFF AND LOAD PROCEED AND JOIN WATLOO ROAD, DROP OFF AND LOAD, PROCEED AND JOIN WATER MEYER STREET, DROP OFF AND LOAD, TURN LEFT INTO GLENWOOD ROAD, DROP OFF AND LOAD PROCEED AND TURN RIGHT INTO INGERSOL ROAD DROP OFF AND LOAD, PROCEED AND JOIN LOIS AVENUE DROP OFF AND LOAD, PROCEED STRAIGHT AND TURN RIGHT INTO HYPERAMA SHOPPING CENTRE DROP OFF AND LOAD.

RETURN BACK THE SAME ROUTE TO DENNEBOOM/ MAMELODI EAST TAXI RANK DROP OFF AND LOAD.

7.1.1.1 DENNEBOOM/MAMELODI EAST TAXI RANK (Origin), WATERKLOOF VIA LYNWOOD ROAD (BROOKLYN

SHOPPING CENTRE) (Destination) - GPTSHMATA1918(1001MY1205O400052098)FROM DENNEBOOM/MAMELODI EAST TAXI RANK LOAD, PROCEED INTO MASAKHANE ROAD, PROCEED AND JOIN WATLOO ROAD, PROCEED AND JOIN WATER MEYER ROAD DROP OFF AND LOAD, PROCEED AND JOIN LYNBURG STREET DROP OFF AND LOAD, PROCEED AND TURN LEFT INTO GLENWOOD ROAD DROP OFF AND LOAD, TURN RIGHT INTO LYNWOOD ROAD DROP OFF AND LOAD, PROCEED STRAIGHT AND TURN LEFT INTO DUNCAN ROAD DROP OFF AND LOAD, TURN LEFT INTO CROWN STREET DROP OFF AND LOAD, PROCEED AND TURN RIGHT INTO BROOKLYN SHOPPING CENTRE DROP OFF AND LOAD.

RETURN BACK THE SAME ROUTE, DROP OFF AND LOAD.

7.1.1.1 DENNEBOOM/MAMELODI EAST TAXI RANK (Origin), ERASMUS KLOOF TAXI RANK (Destination) -GPTSHMATA1919(1001MY10011Q00052099)FROM DENNEBOOM/MAMELODI EAST TAXI RANK LOAD, PROCEED INTO MASAKHANE ROAD, TURN LEFT INTO SIMON VER MOOTEN ROAD DROP OFF AND LOAD, PROCEED STRAIGHT AND TURN LEFT INTO LYNWOOD ROAD DROP OFF AND LOAD, TURN RIGHT INTO HANS STRYDOM ROAD DROP OFF AND LOAD, PROCEED AND TURN LEFT INTO DELFY STREET DROP OFF AND LOAD, PROCEED AND TURN RIGHT INTO RUBEN STEIN ROAD DROP OFF AND LOAD, PROCEED STRAIGHT INTO ERASMUS KLOOF TAXI RANK DROP OFF AND LOAD.

RETURN BACK THE SAME ROUTE, AND DROPPING OFF AND LOAD.

7.1.1.2 DENNEBOOM STATION MAIN TAXI RANK (Origin), PHASE 5\RDP\LUSAKA\EXT1\EXT 5 TEMPORARY ALLOACTED TAXI RANK (Destination) - GPTSHMATA1911(1001MY1205RN00052079)FROM DENNEBOOM STATION MAIN TAXI RANK .TURN RIGHT INTO TSAMAYA ROAD PROCEED AND TURN RIGHT INTO SHILOBANE STREET DROP OFF AND LOAD,PROCEED TURN LEFT INTO HANS STRYDOM ROAD,PROCEED AND TURN RIGHT INTO HECTOR PIETERSON DRIVE DROP OFF AND LOAD.

RETURN BACK USING THE SAME ROUTES.

- 7.1.1.2 DENNEBOOM STATION MAIN TAXI RANK (Origin), MAHUBE\EXT10\EXT17 TEMPORARY ALLOCATED TAXI RANK (Destination) - GPTSHMATA1912(1001MY1000NP00052081)FROM DENNEBOOM STATION MAIN TAXI RANK .TURN RIGHT INTO TSAMAYA ROAD PROCEED AND TURN RIGHT INTO MALULEKE STREET, JOIN HANS STRYDOM,TURN LEFT IN TSAMAYA ROAD PROCEED AND TURN LEFT INTO DENNEBOOM STATION MAIN TAXI RANK.
- 7.1.1.2 DENNEBOOM STATION MAIN TAXI RANK (Origin), SHELL GARAGE\PHOMOLONG\EXT 6 TEMPORARY ALLOCATED TAXI RANK (Destination) - GPTSHMATA1909(1001MY1000GX00052075)FROM DENNEBOOM STATION MAIN TAXI RANK, LOAD, TURN RIGHT INTO TSAMAYA ROAD PROCEED AND TURN RIGHT INTO HINTER LAND DRIVE PROCEED AND PASS HANS STRYDOM ROAD, DROP OFF AND LOAD,PROCEED AND CHANGE INTO MOHWELERENG STREET PROCEED UP TO HANS STRYDOM ROAD DROP OFF AND LOAD.

RETURN1:

FROM MAHWELERENG TURN LEFT INTO HANS STRYDOM ROAD, PROCEED TURN RIGHT INTO HINTER LAND DRIVE, PROCEED TURN LEFT INTO TSAMAYA ROAD PROCEED TURN LEFT INTO DENNEBOOM MAIN TAXI RANK, DROP OFF AND LOAD.

- 7.1.1.2 DENNEBOOM STATION MAIN TAXI RANK (Origin), LION BRIDGE\MOTIMALENYORA\EXT 4 TEMPORARY ALLOCATED TAXI RANK (Destination) - GPTSHMATA1910(1001MY1001MY00052076)FROM DENNEBOOM STATION MAIN TAXI RANK .TURN RIGHT INTO TSAMAYA ROAD PROCEED AND TURN RIGHT INTO PHIRI STREET PROCEED TURN LEFT INTO HINTER LAND DRIVE PROCEED AND TURN LEFT INTO BROADWAY DRIVE ,PROCEED AND JOIN PHATUDI STREET,PROCEED TURN LEFT INTO TSAMAYA ROAD ,PROCEED NAD TURN LEFT INTO THE DENNEBOOM MAIN TAXI RANK.DROP OFF AND LOAD.
- 7.1.1.2 NELLMAPIUS MAIN TAXI RANK (Origin), PRETORIA BLOED STREET MAIN TAXI RANK (Destination) -GPTSHMATA1907(1000PN1001OL00052072)FROM NELLMIPIUS TAXI RANK, LOAD, PROCEED INTO ALWYN STREET, TURN RIGHT INTO OLD PRETORIA ROAD, PROCEED AND TURN LEFT INTO WATERMEYER ROAD, PROCEED AND TURN RIGHT INTO N4 WEST, PROCEED TO PRETORIA STREET, PROCEED AND TURN RIGHT INTO BEATRICE STREET, PROCEEDAND TURN LEFT INTO DR SALVAGE ROAD, PROCEED TO BLOED STREET, OFFLOAD AND LOAD ALL THE WAY.

RETURN ROUTE:

FROM BLOED STREET, LOAD, TURN RIGHT INTO BOOM STREET, PROCEED AND TURN RIGHT INTO PRINSLOO STREET, PROCEED AND TURN RIGHT INOT PRINSLOO STREET, PROCEED AND TURN LEFT INTO WATERMEYER ROAD, PROCEED AND TURN RIGHT INTO PRETORIA ROAD, PROCEED AND TURN LEFT INTO ALWYN STREET, PROCEED AND ENTER NELLMAPIUS TAXI RANK, OFFLOAD AND LOAD ALL THE WAY.

7.1.1.2 NELLMAPIUS MAIN TAXI RANK (Origin), PRETORIA BLOED STREET MAIN TAXI RANK (Destination) -GPTSHMATA1907A1(1000PN10010L00052073)FROM NELLMIPIUS TAXI RANK, LOAD, PROCEED ALWYN STREET, TURN RIGHT INTO OLD PRETORIA ROAD, PROCEED TRURN RIGHT INTO SILVERTON OAKLAND ROAD, PROCEED TO STORMVOEL ROAD, PROCEED TO MICHAEL BRINK ROAD, PROCEED AND TURN LEFT INTO H.F. VERWOED DRIVE, PROCEED AND TURN RIGHT INTO DOCTOR SAVAGE ROAD, PROCEDD TO BLOED STREET RANK OFFLOAD AND LOAD ALL THE WAY.

RETURN ROUTE:

FROM BLOED STREET TAXI RANK, TURN RIGHT INTO BOOM STREET, PROCEED TO DR SALVAGE ROAD, TURN LEFT INOT VOORTREKKER ROAD, PROCEED TURN RIGHT INTO FREDERIKA STREET, PROCEED AND TURN RIGHT INTO FRATES DRIVE, TURN LEFT INTO MICHAEL BRINK STREET, PROCEED TO STORMVOEL ROAD, PROCEED AND TURN RIGHT INTO SILVERTON AUCKLAND ROAD, PROCEED AND TURN RIGHT INTO PRETORIA ROAD, PROCEED AND TURN LEFT INTO ALWYN ROAD, PROCEED AND ENTER NELLMAPIUS TAXI RANK, OFFLOAD AND LOAD ALL THE WAY.

7.1.1.2 DENNEBOOM STATION MAIN TAXI RANK (Origin), BUFFERZONE/IKAGENG/PHOMOLONG/MAMELODI EXTENSION 6 TEMPORARY ALLOCATED TAXI RANK (Destination) -GPTSHMATA1908(1001MY1000GX00052074)FROM DENNEBOOM STATION MAIN TAXI RANK, LOAD, TURN RIGHT INTO TSAMAYA ROAD PROCEED INTO SERAPENG STREET, PASS MAMELODI DAY HOSPITAL PROCEED ,TURN LEFT INTO MOTIMALENYORA STREET, DROP OFF AND LOAD,PROCEED AND TURN RIGHT INTO POLOMETSI STREET, DROP OFF AND LOAD,TURN RIGHT INTO MOLOKOLOKO STREET DROP OFF AND LOAD ,PROCEED TURN RIGHT INTO HINTER LAND DRIVE,PROCEED AND PASS HANS STRYDOM ROAD, DROP OFF AND LOAD,PROCEED AND CHANGE INTO MOHWELERENG STREET PROCEED UP TO HANS STRYDOM ROAD DROP OFF AND LOAD.

RETURN BACK USING THE SAME ROUTES LOAD.

7.1.1.2 DENNEBOOM STATION MAIN TAXI RANK (Origin), NELLMAPIUS\EXT1,2,3,4 (Destination) -GPTSHMATA1916(1001MY1001PO00052312)FROM DENNEBOOM STATION MAIN TAXI RANK .TURN LEFT INTO MASAKHANE ROAD,JOIN SIMON VERMOOTEN ROAD,DROP OFF AND LOAD,TURN LEFT INTO PRETORIA ROAD,TURN LEFT INTO LOV DRIVE AVENUE INTO NELLMAPIUS. DROP OFF AND LOAD.

RETURN BACK THE SAME ROUTES.

- 7.1.1.2 DENNEBOOM/MAMELODI EAST TAXI RANK (Origin), Cullinan (Oak Ave & R513) (Destination) -GPTSH(MATA)1930(1001QA1000Q210120460)FROM DENNEBOOM/ MAMELODI EAST TAXI RANK LOAD, TURN RIGHT INTO TSAMAYA ROAD, PROCEED AND TURN LEFT INTO BAVIAAN ROAD, PROCEED AND RIGHT INTO CULLINAN ROAD, PROCEED STRAIGHT INTO CULLINAN SHOPPING CENTRE DROP OFF AND LOAD,AND RETURN BACK SAME ROUTE TO DENNEBOOM /MAMELODI EAST TAXI RANK.
- 7.1.1.2 DENNEBOOM/MAMELODI EAST TAXI RANK (Origin), HAMMANSKRAAL/KOPANONG MAIN TAXI RANK (Destination) - GPTSHMATA1928(1001MY1001N100052122)FROM DENNEBOOM STATION MAIN TAXI RANK, LOAD, TURN LEFT INTO TSAMAYA ROAD, PROCEED STRAIGHT INTO STORMVOEL STREET, PROCEED AND TURN RIGHT INTO N1 NORTH, PROCEED TURN LEFT AT WALLMANSTHAL OFF RAMP, TURN RIGHT INTO R101 NORTH, PROCEED AND CROSS DOUGLAS ROAD, PROCEED AND TURN LEFT INTO HAMMANSKRAAL/KOPANONG MAIN TAXI RANK.

FROM HAMMANSKRAAL KOPANONG MAIN TAXI RANK, LOAD, TURN RIGHT INTO HERMAN STREET, TURN RIGHT INTO R101, TURN LEFT TOWARDS WALLMANSTHAL ROAD, PROCEED AND TURN RIGHT INTO N1 SOUTH, PROCEED AND TURN LEFT INTO STORMVOEL/MAMELODI OFF RAMP, PROCEED AND TURN LEFT STORMVOEL ROAD, PROCEED AND TURN RIGHT INTO MASAKHANE ROAD, TURN RIGHT INTO ZASM STREET, PROCEE INTO DENNEBOOM MAIN TAXI RANK. OFFLOAD AND LOAD

7.1.1.3 DENNEBOOM/MAMELODI EAST TAXI RANK (Origin), CENTURION TAXI RANK (Destination) -GPTSHMATA1926(1001MY1001KT00052120)FROM DENNEBOOM/MAMELODI EAST MAIN TAXI RANK, LOAD, PROCEED INTO MASAKHANE ROAD, PROCEED INTO WATLOO ROAD, PROCEED INTO WATERMEYER ROAD, PROCEED AND TURN RIGHT INTO N4 WEST, PROCEED ANDD TURN LEFT INTO N1 SOUTH, PROCEED AND OFFRAMP LEFT INTO JOHN VOSTER DRIVE, PROCEED AND TURN RIGHT INTO LENCHEN AVENUE, TURN LEFT INTO SOUTH STREET, TURN LEFT INTO CENTURION MAIN TAXI RANK, OFFLOAD AND LOAD.

RETURN TRIP.

FROM CENTURION MAIN TAXI RANK, LOAD, TURN RIGHT INTO SOUTH STREET, PROCEED AND TURN RIGHT INTO HEUEEL STREET, PROCEED AND TURN LEFT INTO JOHN VOSTER DRIVE, PROCEED AND TURN LEFT

INTO N1 NORTH, PROCEED AND TURN LEFT INTO N4 EAST, PROCEED AND TURN LEFT INTO WATERMEYER ROAD, PROCEED AINTO WATLOO ROAD, TURN LEFT INTO ZASM STREET, PROCEED AND TURN RIGHT INTO MASAKHANE ROAD, PROCEED AND ENTER DENNEBOOM STATION MAIN TAXI RANK, OFFLOAD AND LOAD,

7.1.1.3 DENNEBOOM/MAMELODI EAST TAXI RANK (Origin), MIDRAND/ALEXANDRA/SANDTON CITY (Destination) -GPTSHMATA1927(1001MY1001KO10052121)FROM DENNEBOOM/MAMELODI EAST MAIN TAXI RANK, LOAD, PROCEED INTO MASAKHANE ROAD, PROCEED INTO WATLOO ROAD, PROCEED STRAIGHT INTO WATERMEYER ROAD, PROCEED AND TURN RIGHT INTO N4 WEST, PROCEED AND TURN LEFT N1 SOUTH, PROCEED AND PASS CENTURION, PROCEED TURN LEFT INTO OLD JOHANNESBURG ROAD, PROCEED AND TURN RIGHT INTO BRAKFONTEIN ROAD, PROCEED AND TURN LEFT INTO OLD JOHANNESBURG ROAD. PROCEED AND TURN RIGHT INTO R562 WEST, TURN LEFT INTO NOORDWYK LEYER ROAD, PLROCEED AND TURN LEFT INTO VODACOM BOULEVARD, OFFLOAD ONLY, TURN BACK INTO BOULEVARD ROAD, PROCEED AND TURN LEFT INTO NOORDWYK LEYER ROAD, PROCEED AND TURN LEFT INTO NEW ROAD AVENUE. PROCEED AND TURN RIGHT INTO OLD PRETORIA MAIN ROAD, PROCEED AND TURN LEFT INTO SUID STREET, PROCEED INTO MIDRAND TAXI RANK, OFFLOAD ONLY, TURN RIGHT INTO SUID STREET, TURN LEFT INTO OLD PRETORIA MAIN ROAD, PROCEED AND TURN RIGHT INTO ALLENDALE ROAD, TURN LEFT MI SOUTH. PROCEED AND OFFRAMP LEFT INTO WOODMEAD ROAD, PROCEED AND TURN LEFT INTO WOODMEAD DRIVE, PROCEED AND TURN RIGHT INTO PRETORIA MAIN ROAD, PROCEED AND TURN LEFT INTO WATT AVENUE, PROCEED AND TURN LEFT INTO THIRD AVENUE, PROCEED INTO ALEXANDER MAIN TAXI RANK, OFFLOAD ONLY, PROCEED AND TURN RIGHT INTO THIRD AVENUE, PROCEED AND TURN LEFT INTO OLD PRETORIA MAIN ROAD, PROCEED AND TURN RIGHT INTO M85 (ARTRIGHT DRIVE), PROCEED AND TURN LEFT INTO KATHERINE AVENUE, TURN RIGHT SANDTON CITY MAIN TAXI RANK, OFFLOAD AND LOAD.

RETURN BACK USING SAME ROUTE.

7.1.1.3 DENNEBOOM STATION MAIN TAXI RANK (Origin), EKANGALA TEMPORARY ALLOCATED TAXI RANK (Destination) - GPTSHMATA1929(1001MY1201D410052123)FROM DENNEBOOM STATION LOAD, TURN RIGHT INTO TSAMAYA ROAD, PROCEED AND TURN LEFT INTO BAVIAAN ROAD,PROCEED AND RIGHT INTO CULLINAN ROAD, PROCEED AND PASS CULLINAN SHOPPING CENTRE, PROCEED AND TURN LEFT INTO BRONKORSPRUIT ROAD, PROCEED AND TURN RIGHT INTO EKANGALA TAXI RANK, OFFLOAD AND LOAD.

RETURN SAME ROUTE

7.1.1.3 DENNEBOOM/MAMELODI EAST TAXI RANK (Origin), WONDERBOOM STATION/WONDERPARK/ROSSLYN (Destination) - GPTSHMATA1931(1001MY1000N800052124)FROM DENNEBOOM/MAMELODI EAST TAXI RANK LOAD, INTO TSAMAYA ROAD PROCEED AND JOIN STORMVOEL PROCEED TURN RIGHT INTO N1 TO PIETERSBURG PROCEED TURN LEFT INTO ZAMBESI DRIVE PROCEED PASS KOLONADE, SINOVILLE PROCEED AND TURN RIGHT INTO LAVENDER ROAD, TURN LEFT INTO ONDERSTEPOORT ROAD TURN LEFT INTO M1 TO PRETORIA PROCEED UPTO WONDERBOOM STATION DROP OFF AND LOAD, TURN RIGHT INTO RACHEL DE BEER STREET PROCEED PASS THERESA PARK DROP OFF, PROCEED ON RACHEL DE BEER, PROCEED AND JOIN BRITS ROAD, CROSS OVER (R80) MABOPANE HIGHWAY TURN RIGHT INTO HEINRICH AVENUE TURN RIGHT INTO WONDERPARK SHOPPING CENTRE DROP OFF AND LOAD, FROM WONDERPARK SHOPPING CENTRE TURN LEFT INTO HEINRICH AVENUE TURN LEFT INTO BRITS ROAD PROCEED AND TURN LEFT INTO R80 MABOPANE HIGHWAY PROCEED UNTIL AT ROSSLYN OFF RAMP TURN LEFT INTO BRITS ROAD PROCEED AND JOIN ROSSLYN ROAD INTO ROSSLYN SHOPPING CENTRE DROP OFF AND LOAD,

RETURN BACK SAME ROUTE TO WONDERBOOM STATION, TURN RIGHT INTO ONDERSTEPOORT ROAD PROCEED AND TURN RIGHT INTO LAVENDER ROAD PROCEED AND TURN LEFT INTO ZAMBESI ROAD PROCEED, PASS SINOVILLE, PASS KOLONADE PROCEED AND TURN RIGHT INTO N1 SOUTH PROCEED AND TURN LEFT INTO STORNVOEL / MAMELODI OFF RAMP PROCEED AND TURN LEFT STORMVOEL ROAD TURN RIGHT INTO MASAKHANE ROAD TURN RIGHT INTO ZASM STREET, TURN RIGHT INTO DENNEBOOM STATION DROP OFF.

7.1.1.3 DENNEBOOM/MAMELODI EAST TAXI RANK (Origin), WONDERBOOM STATION/WONDERPARK/ROSSLYN (Destination) - GPTSHMATA1931A1(1001MY1000N900052125)FROM DENNEBOOM/MAMELODI EAST TAXI RANK LOAD, INTO TSAMAYA ROAD PROCEED AND JOIN STORMVOEL PROCEED TURN RIGHT INTO N1 TO PIETERSBURG PROCEED TURN LEFT INTO ZAMBESI DRIVE PROCEED PASS KOLONADE, SINOVILLE PROCEED AND TURN RIGHT INTO LAVENDER ROAD, TURN LEFT INTO ONDERSTEPOORT, PROCEED AND PASS AKASIA, PROCEED AND JOIN BRITS ROAD PROCEED AND JOIN ROSSELYN ROAD, PROCEED STRAIGHT INTO ROSSLYN TAXI RANK DROP OFF AND LOAD.

RETURN BACK THE SAME ROUTE. DROP OFF AND LOAD.

7.1.1.3 DENNEBOOM/MAMELODI EAST TAXI RANK (Origin), TEMBISA OAKMOOR TAXI RANK (Destination) -GPTSHMATA1932(1001MY1001MK10052126)FROM DENNEBOOM/MAMELODI EAST TAXI RANK LOAD, PROCEED AND JOIN MASAKHANE ROAD, PROCEED AND JOIN WATLOO ROAD, PROCEED AND JOIN WATER MEYER ROAD, TURN RIGHT INTO N4 WEST, PROCEED AND TURN LEFT INTO N1 SOUTH, PROCEED TURN LEFT INTO JAN SMUTS OFF RAMP (R21) PROCEED AND TURN LEFT INTO OLIFANTSFONTEIN OFF RAMP, TURN RIGHT OLD KEMPTON PARK ROAD DROP OFF, PROCEED STRAIGHT AND TURN LEFT INTO OLD KEMPTON PARK DROP OFF ROAD, TURN RIGHT INTO TEMBISA SOUTH ROAD DROP OFF, PROCEED AND TURN LEFT INTO BRIAN MAZIBUKO STREET DROP OFF, PROCEED STRAIGHT INTO TEMBISA OAKMOOR TAXI RANK DROP OFF AND LOAD.

RETURN BACK THE SAME ROUTE.

7.1.1.3 DENNEBOOM/MAMELODI EAST TAXI RANK (Origin), TEMBISA OAKMOOR TAXI RANK (Destination) -GPTSHMATA1932A1(1001MY1001MK10052127)FROM DENNEBOOM/MAMELODI EAST TAXI RANK LOAD, PROCEED AND JOIN MASAKHANE ROAD, PROCEED AND JOIN WATLOO ROAD, PROCEED AND JOIN WATER MEYER ROAD, TURN RIGHT INTO N4 WEST, PROCEED AND TURN LEFT INTO N1 SOUTH, PROCEED TURN LEFT INTO BOTHA AVENUE, DROP OFF AT IRENE STATION, PROCEED AND JOIN IRENE ROAD, PROCEED STRAIGHT UNTIL AT OLIFANTS FONTEIN ROAD DROP OFF, PROCEED AND PASS TEMBISA HOSPITAL DROP OFF, PROCEED AND JOIN BRIAN MAZIBUKO STREET, PROCEED STRAIGHT INTO TEMBISA OAKMOOR TAXI RANK DROP OFF AND LOAD.

RETURN BACK THE SAME ROUTE.

7.1.1.3 DENNEBOOM/MAMELODI EAST TAXI RANK (Origin), WOODLOANDS/MORELETA EAST TEMPORARY ALLOCATED TAXI RANK (Destination) - GPTSHMATA1923(1001MY1205MW00052116)FROM DENNEBOOM/MAMELODI EAST TAXI RANK LOAD, PROCEED AND JOIN MASAKHANE ROAD, TURN LEFT INTO SIMON VER MOOTEN ROAD DROP OFF AND LOAD, PROCEED AND TURN LEFT INTO OLD PRETORIA ROAD DROP OFF AND LOAD, PROCEED TURN RIGHT INTO LIBERTAS ROAD DROP OFF AND LOAD, PROCEED TURN LEFT INTO STELLENBERG AVENUE DROP OFF AND LOAD, PROCEED AND TURN RIGHT INTO HANS STRYDOM ROAD DROP OFF AND LOAD, PROCEED AND TURN LEFT INTO OLYMPUS DRIVE DROP OFF AND LOAD, PROCEED AND JOIN DEVILLE BOIS MARVIL DRIVE DROP OFF AND LOAD, PROCEED AND PASS WOOD LANDS BOULEVARD AND GOLF COURT DROP OFF AND LOAD, PROCEED STRAIGHT UPTO OLIVEWOOD CENTRE DROP OFF AND LOAD, PROCEED STRAIGHT UPTO ELARDUS PARK SHOPPING CENTRE DROP OFF AND LOAD.

RETURN BACK THE SAME ROUTE, DROP OFF AND LOAD.

7.1.1.3 DENNEBOOM/MAMELODI EAST TAXI RANK (Origin), ONBEKEND/WELBEKEND TEMPORARY ALLOCATED TAXI RANK (Destination) - GPTSHMATA1924(1001MY1205UD00052118)FROM DENNEBOOM/MAMELODI EAST TAXI RANK LOAD, PROCEED AND JOIN MASAKHANE ROAD, PROCEED AND JOIN SIMON VER MOOTEN ROAD DROP OFF AND LOAD, PROCEED AND TURN LEFT INTO LYWOOD ROAD DROP OFF AND LOAD, PROCEED AND TURN RIGHT INTO HANS STRYDOM ROAD DROP OFF AND LOAD, PROCEED AND TURN LEFT INTO GARSFONTEIN ROAD DROP OFF AND LOAD, PROCEED AND PASS PRETORIA EAST HOSPITAL DROP OFF AND LOAD, PASS WOODLANDS BOULEVARD, MOOIKLOOF, RIETFONTIEN, GROOTFONTEIN, TIERPOORT, PROCEED AND TURN LEFT INTO R25 TO BRONKHORSPRUIT, PROCEED AND TURN LEFT INTO M6(LYNWOOD ROAD) DROP OFF AND LOAD.

RETURN BACK THE SAME ROUTE, DROP OFF AND LOAD.

7.1.1.3 DENNEBOOM/MAMELODI EAST TAXI RANK (Origin), BROOKLYN TAXI RANK (Destination) -GPTSHMATA1925(1001MY1000L300052119)FROM DENNEBOOM/MAMELODI EAST TAXI RANK LOAD, PROCEED AND JOIN MASAKHANE ROAD, PROCEED AND JOIN SIMON VER MOOTEN ROAD DROP OFF AND LOAD, PROCEED AND TURN RIGHT INTO N4, TO PRETORIA, PROCEED AND TURN LEFT INTO GORDON ROAD DROP OFF AND LOAD, PROCEED AND JOIN DUNCAN ROAD DROP OFF AND LOAD, PROCEED UPTO BROOKLYN SHOPPING CENTRE TAXI RANK DROP OFF AND LOAD.

RETURN ROUTE:

FROM BROOKLYN SHOPPING CENTRE TAXI RANK LOAD, PROCEED INTO DUNCAN STREET, PROCEED AND TURN RIGHT INTO LYNWOOD ROAD DROP OFF AND LOAD, PROCEED AND TURN LEFT INTO LYNBURN ROAD DROP OFF AND LOAD, PROCEED TURN RIGHT INTO WATER MEYER STREET DROP OFF AND LOAD, PROCEED AND JOIN WATLOO ROAD, TURN LEFT INTO ZASM ROAD, PROCEED STRAIGHT INTO DENNEBOOM/MAMELODI EAST TAXI RANK.

7.1.1.4 DENNEBOOM/MAMELODI EAST TAXI RANK (Origin), CONSTANTIA PARK TEMPORARY ALLOCATED TAXI RANK (Destination) - GPTSHMATA1921(1001MY1205OE00052114)FROM DENNEBOOM/MAMELODI EAST TAXI RANK LOAD, PROCEED AND JOIN MASAKHANE ROAD, PROCEED AND JOIN SIMON VER MOOTEN ROAD DROP OFF

AND LOAD, PROCEED AND TURN RIGHT INTO LYNWOOD ROAD DROP OFF AND LOAD, PROCEED AND TURN LEFT INTO GENERAL LOUIS BOTHA AVENUE DROP OFF AND LOAD, PROCEED STRAIGHT AND TURN LEFT INTO ATTER BURY ROAD DROP OFF AND LOAD, PROCEED TURN RIGHT INTO WINDSOR DRIVE DROP OFF AND LOAD, PROCEED AND TURN RIGHT INTO JAQUELINE STREET DROP OFF AND LOAD, PROCEED TURN LEFT INTO SERENE STREET DROP OFF AND LOAD, PROCEED AND TURN LEFT INTO ISIE SMUTS STREET DROP OFF AND LOAD, PROCEED AND TURN LEFT INTO DUVERNOY STREET DROP OFF AND LOAD, PROCEED STRAIGHT INTO CONSTANTIA PARK TEMPORARY ALLOCATED TAXI RANK DROP OFF AND LOAD.

RETURN BACK THE SAME ROUTE, DROP OFF AND LOAD.

7.1.1.4 DENNEBOOM/MAMELODI EAST TAXI RANK (Origin), ELARDUSPARK VIA MORELETA PARK TEMPORARY ALLOCATED TAXI RANK (Destination) - GPTSHMATA1922(1001MY1205MT00052115)FROM DENNEBOOM/MAMELODI EAST TAXI RANK LOAD, PROCEED AND JOIN MASAKHANE ROAD, PROCEED AND JOIN WATLOO ROAD, PROCEED AND JOIN WATER MEYER STREET DROP OFF AND LOAD, PROCEED AND TURN RIGHT INTO CUSSONIA STREET DROP OFF AND LOAD, PROCEED AND TURN LEFT INTO MEIRING NAUDE STREET DROP OFF AND LOAD, PROCEED AND CROSS LYNWOOD ROAD, PROCEED STRAIGHT INTO N1 SOUTH, PROCEED STRIAGHT AND TURN LEFT INTO DELMAS OFF RAMP, TURN RIGHT INTO ELARDUS PARK SHOPPING CENTRE DROP OFF AND LOAD.

RETURN BACK THE SAME ROUTE, DROP OFF AND LOAD.

- 7.1.1.4 DENNEBOOM STATION MAIN TAXI RANK (Origin), Ga-Kgapane (Duiwelskloof) (Destination) -GPTSH(MATA)1939(1001MY1208Q810278267)DENNEBOOM /MAMELODI EAST TAXI RANK. GA-KGAPANE MAIN TAXI RANK FROM DENNEBOOM/MAMELODI EAST TAXI RANK, LOAD, TURN LEFT INTO TSAMAYA ROAD, PROCEED STRAIGHT AND JOIN STORMVOEL ROAD, TURN RIGHT INTO N1 NORTH, OFFRAMP INTO TZANEEN ROAD, PROCEED AND PASS PIETERSBURG, TURN RIGHT INTO SOLOMON DALE ROAD, PROCEED AND PASS MOEKETSI RAILWAY STATION, JOIN DUIWELKLOOF ROAD, TURN LEFT INTO MODJADJI DRIVE , TURN LEFT INTO GA-KGAPANE MAIN TAXI RANK. OFF-LOAD AND LOAD. RETURN BACK SAME ROUTE TO DENNEBOOM /MAMELODI EAST TAXI RANK.
- 7.1.1.4 DENNEBOOM STATION MAIN TAXI RANK (Origin), DENNILTON MAIN TAXI RANK* (Destination) -GPSTH(MATA)1933 (1001MY10020G00170533)FROM DENNEBOOM/ MAMELODI EAST TAXI RANK LOAD, TURN RIGHT INTO TSAMAYA ROAD, PROCEED AND TURN LEFT INTO BAVIAAN ROAD, PROCEED STRAIGHT AND JOIN MOLOTO, PROCEED AND PASS MOLOTO VILLAGE, PROCEED AND TURN LEFT INTO KWAMHLANGA TAXI RANK, OFF LOAD AND RETURN BACK TO MOLOTO ROAD, PROCEED AND TURN RIGHT INTO DENNILTON ROAD, PROCEED AND OFFF LOAD AT MOTHETSI SHOPPING CENTER, PHILADELPHIA HOSPITAL, TURN RIGHT INTO VERINA ROAD, TURN LEFT INTO DENNILTON TAXI RANK, OFFLOAD AND LOAD.

RETURN BACK SAME ROUTE TO DENNEBOOM /MAMELODI EAST TAXI RANK.

7.1.1.4 DENNEBOOM/MAMELODI MAIN TAXI RANK (Origin), CENTURION TAXI RANK (Destination) -

GPTSH(MATA)1935(1001P91001KT00170561)ALTERNATIVE: From N1 turn left into Rigel Avenue, turn right into Rigel Avenue proceed straight and turn left into Nepture street proceed and turn left into Orion street and turn right into Muskejaad street proceed turn right into Cliff street proceed into Skilpal street proceed and turn left into Elephant street proceed and turn left into Cliff street.

Proceed and off rand into Delmas Road turn right into Hans strydom proceed and join M10 Sunderland Ridge turn left into Kruger Avenue turn right into Hofmeyer turn left into Botha Avenue proceed and turn right into M19 Cantonment Road.

Proceed and join Rabie proceed and turn left into Jean Avenue proceed and turn right into Hendrick Verwoed Avenue. Proceed and turn left into Embarkment road proceed and turn right into Gordon Hood and turn left into Heuwel Avenue proceed and turn right into Mike Crawford street proceed into Centurion taxi rank. RETURN ROUTE FROM CENTURION TO MAMELODI

Nellmapius to John Voster.

From Centurion main taxi rank proceed and turn right into South street proceed and turn right into Heuwel street proceed and turn left into John Voster proceed and turn left into Nellmapius road proceed straight pass R21 proceed and turn left into Delmas Road proceed and turn right into N1 north proceed and join N4 proceed and turn left into Water Meyer proceed and join Watloo Road proceed and turn right into Tsamaya Road, proceed and turn right into Denneboom main taxi rank.

7.1.1.4 Silverton (Old Pretoria Rd) (Origin), EASTLYN PLAZA MAIN TAXI RANK (Destination) -

GPTSH(MATA)1936(1000PH1001TZ00170565)From Silverton station on Moreleta street proceed straight towards west turn right into Dykor street proceed straight, turn left into Stormvoel street proceed straight turn right into Malgas road and turn left into East Lynn taxi rank. Drop off and load all the way.

B. From Silverton station on Moreleta street towards west proceed straight turn right into Cresswell street proceed turn left into koedoespoort street proceed straight into Baviaanspoort road and turn left into Malgas street and turn left into East Lynn taxi tank. Drop off and load all the way.

7.1.1.4 Silverton (Old Pretoria Rd) (Origin), Silverton (Old Pretoria Rd) (Destination) -

GPTSH(MATA)1937(1000PH1000PH00170570)FROM SILVERTON RAILWAY STATION TO AROUND SILVERTON AREA

From Silverton station on Moreleta street towards west proceed straight turn left into Cresswell street proceed turn right into Pretoria Road proceed straight turn left into Cussonia street proceed straight turn left into Onida street proceed join Fakkel street proceed straight turn left into Moreleta street to Silverton station load and off load. Drop off and load all the way.

B. From Silverton station on Moreleta street toward west into Dykor street proceed straight turn left into Pretoria street proceed and turn right into Fakkel street proceed and turn left into President street proceed straight turn left into Van wyk street proceed straight turn left into Jansmyn street proceed and turn right into Fountain street proceed turn left into Moreleta street. Proceed up to Silverton station informal taxi rank, drop off and load all the way.

7.1.1.4 DENNEBOOM\MAMELODI MAIN TAXI RANK (Origin), DE LA REY (Lyttleton Manor) (Destination) -

GPTSH(MATA)1938(1001P91372YD00170574)ALTERNATIVE

From Denneboom – Simon Ver Mooten turn left proceed – drop and load on corner Hans Strydom (M10) and R104 (Bronkhorstpruit) proceed straight drop and load into Mooiplaas A.H. proceed into Pienaarspoort A.H. area drop and load proceed and turn right on R515 (R25) Kempton park.

Proceed into Bapsfontein A.H. Road. Proceed drop & load in Donkerhoek A.H. area proceed drop/load in Boschkop A.H. area proceed drop/load in Kanana informal settlement area.

Proceed and turn left into R25 drop/load on Rietfontein A.H. area proceed drop/load in Dorstfontein A.H. area proceed drop/load in Vaalbank A.H. area. Proceed and turn left into Dela Ray street proceed turn right into Lamhan street informal taxi rank.

Return the same route drop off and load all the way.

RETURN ROUTE

From Onbekend informal taxi rank proceed straight on R25 Bronkhorstpruit Road proceed and pass corner M6 and R25 informal taxi rank proceed on R25 north and turn left into R515 (R25) proceed and turn left into R104 proceed and turn right into Hans Strydom proceed into Mamelodi East taxi rank drop off and load all the way.

7.1.1.4 DENNEBOOM/MAMELODI EAST TAXI RANK (Origin), SOSHANGUVE (SOSHANGUVE) (Destination) -

GPTSH(MATA)1936A(1001QA1000MW00170899)From Denneboom Taxi Rank in Mamelodi via Stormvoel Road into N1 High way join to Bakwena Platinum Road- join Mabopane High Way (R80) – join Commissioner Street- proceed and turn right into Buitekant Street – proceed and turn left into Rietgat Taxi Rank and back to Mamelodi using the same route off loading only.

From Rietgat Taxi rank in Soshanguve- turn right into Buitekant Street- proceed into Commissioner Street – join Mabopane High Way (R80) join Bakwena Platinum Road join N1 High Way into Stormvoel Road turn right into Denneboom Taxi rank off loading only and return back to Soshanguve using the same route. ALTERNATIVE ROUTE

From Denneboom Taxi Rank in Mamelodi turn left into Stormvoel road, proceed with Stormvoel road, turn right into N1 Pietersburg High Way proceed and turn left into Walmanstal R163 road proceed and turn right into Hammanskraal R101 road, turn right into Rooival R101 road proceed and turn right into Soutpans M35 road, proceed and turn left into Soshanguve road and turn right into Commissioner road proceed and turn right into Buitekant Street proceed and turn left into Rietgat Taxi Rank in Soshanguve and return using the same route(back to denneboom taxi rank) in Mamelodi.

7.1.1.4 MAMELODI EAST TEMPORARY ALLOCATED TAXI RANK (Origin), ROSSLYN MAIN TAXI RANK (Destination) -GPTSH(MATA)1931A1(10024D1001Q600170903)From Mamelodi East informal Taxi Rank join Baviaan Road proceed and turn left into Zambezi/ cullinan Road proceed, drop and load at Baviaanspoort, kameeldrift, Zambezi Shopping mall, kolonade, Sinoville proceed and turn right into Lavender road, turn left into Onderstepoort, proceed and pass Akasia proceed and join Brits Road proceed and join Rosslyn road proceed and turn left into Rosslyn Shopping Centre proceed and turn left into Rosslyn Taxi Rank drop and load all the way.

 AOGPGP0127601 2) WINNIE NONTOKOZO DIGOMO 8 9004180052089 not available New OL 6) 	 3) 15945 BOIKGANTSHO ST, MAMELODI EAST, TSHWANE, 0122 MAMELODI AMALGAMATED TAXI ASSOCIATION 5) 1 x 15 (Seating) Gazette Number: GPGTSHW913 (16 Jul 2019)
7.1.) Proposed List of Routes	

7.1.1.) Minibus taxi-type service

7.1.1.1. DENNEBOOM STATION MAIN TAXI RANK (Origin), BUFFERZONE/IKAGENG/PHOMOLONG/MAMELODI EXTENSION 6 TEMPORARY ALLOCATED TAXI RANK (Destination) -GPTSHMATA1908(1001MY1000GX00052074)FROM DENNEBOOM STATION MAIN TAXI RANK, LOAD, TURN RIGHT INTO TSAMAYA ROAD PROCEED INTO SERAPENG STREET, PASS MAMELODI DAY HOSPITAL PROCEED ,TURN LEFT INTO MOTIMALENYORA STREET, DROP OFF AND LOAD,PROCEED AND TURN RIGHT INTO POLOMETSI STREET, DROP OFF AND LOAD,TURN RIGHT INTO MOLOKOLOKO STREET DROP OFF AND LOAD,PROCEED TURN RIGHT INTO HINTER LAND DRIVE,PROCEED AND PASS HANS STRYDOM ROAD, DROP OFF AND LOAD,PROCEED AND CHANGE INTO MOHWELERENG STREET PROCEED UP TO HANS STRYDOM ROAD DROP OFF AND LOAD. RETURN BACK USING THE SAME ROUTES LOAD.

7.1.1.2. NELLMAPIUS MAIN TAXI RANK (Origin), PRETORIA BLOED STREET MAIN TAXI RANK (Destination) -GPTSHMATA1907A1(1000PN10010L00052073)FROM NELLMIPIUS TAXI RANK, LOAD, PROCEED ALWYN STREET, TURN RIGHT INTO OLD PRETORIA ROAD, PROCEED TRURN RIGHT INTO SILVERTON OAKLAND ROAD, PROCEED TO STORMVOEL ROAD, PROCEED TO MICHAEL BRINK ROAD, PROCEED AND TURN LEFT INTO H.F. VERWOED DRIVE, PROCEED AND TURN RIGHT INTO DOCTOR SAVAGE ROAD, PROCEDD TO BLOED STREET RANK OFFLOAD AND LOAD ALL THE WAY.

RETURN ROUTE:

FROM BLOED STREET TAXI RANK, TURN RIGHT INTO BOOM STREET, PROCEED TO DR SALVAGE ROAD, TURN LEFT INOT VOORTREKKER ROAD, PROCEED TURN RIGHT INTO FREDERIKA STREET, PROCEED AND TURN RIGHT INTO FRATES DRIVE, TURN LEFT INTO MICHAEL BRINK STREET, PROCEED TO STORMVOEL ROAD, PROCEED AND TURN RIGHT INTO SILVERTON AUCKLAND ROAD, PROCEED AND TURN RIGHT INTO PRETORIA ROAD, PROCEED AND TURN LEFT INTO ALWYN ROAD, PROCEED AND ENTER NELLMAPIUS TAXI RANK, OFFLOAD AND LOAD ALL THE WAY.

- 7.1.1.3. DENNEBOOM STATION MAIN TAXI RANK (Origin), LION BRIDGE\MOTIMALENYORA\EXT 4 TEMPORARY ALLOCATED TAXI RANK (Destination) - GPTSHMATA1910(1001MY1001MY00052076)FROM DENNEBOOM STATION MAIN TAXI RANK .TURN RIGHT INTO TSAMAYA ROAD PROCEED AND TURN RIGHT INTO PHIRI STREET PROCEED TURN LEFT INTO HINTER LAND DRIVE PROCEED AND TURN LEFT INTO BROADWAY DRIVE ,PROCEED AND JOIN PHATUDI STREET,PROCEED TURN LEFT INTO TSAMAYA ROAD ,PROCEED NAD TURN LEFT INTO THE DENNEBOOM MAIN TAXI RANK.DROP OFF AND LOAD.
- 7.1.1.4. DENNEBOOM STATION MAIN TAXI RANK (Origin), SHELL GARAGE\PHOMOLONG\EXT 6 TEMPORARY ALLOCATED TAXI RANK (Destination) - GPTSHMATA1909(1001MY1000GX00052075)FROM DENNEBOOM STATION MAIN TAXI RANK, LOAD, TURN RIGHT INTO TSAMAYA ROAD PROCEED AND TURN RIGHT INTO HINTER LAND DRIVE PROCEED AND PASS HANS STRYDOM ROAD, DROP OFF AND LOAD,PROCEED AND CHANGE INTO MOHWELERENG STREET PROCEED UP TO HANS STRYDOM ROAD DROP OFF AND LOAD.

RETURN1:

FROM MAHWELERENG TURN LEFT INTO HANS STRYDOM ROAD, PROCEED TURN RIGHT INTO HINTER LAND DRIVE, PROCEED TURN LEFT INTO TSAMAYA ROAD PROCEED TURN LEFT INTO DENNEBOOM MAIN TAXI RANK, DROP OFF AND LOAD.

7.1.1.5. DENNEBOOM STATION MAIN TAXI RANK (Origin), PHASE 5\RDP\LUSAKA\EXT1\EXT 5 TEMPORARY ALLOACTED TAXI RANK (Destination) - GPTSHMATA1911(1001MY1205RN00052079)FROM DENNEBOOM STATION MAIN TAXI RANK .TURN RIGHT INTO TSAMAYA ROAD PROCEED AND TURN RIGHT INTO SHILOBANE STREET DROP OFF AND LOAD,PROCEED TURN LEFT INTO HANS STRYDOM ROAD,PROCEED AND TURN RIGHT INTO HECTOR PIETERSON DRIVE DROP OFF AND LOAD.

RETURN BACK USING THE SAME ROUTES.

- 7.1.1.6. DENNEBOOM STATION MAIN TAXI RANK (Origin), MAHUBE\EXT10\EXT17 TEMPORARY ALLOCATED TAXI RANK (Destination) - GPTSHMATA1912(1001MY1000NP00052081)FROM DENNEBOOM STATION MAIN TAXI RANK .TURN RIGHT INTO TSAMAYA ROAD PROCEED AND TURN RIGHT INTO MALULEKE STREET, JOIN HANS STRYDOM,TURN LEFT IN TSAMAYA ROAD PROCEED AND TURN LEFT INTO DENNEBOOM STATION MAIN TAXI RANK.
- 7.1.1.7. DENNEBOOM/MAMELODI EAST TAXI RANK (Origin), WATERKLOOF VIA LYNWOOD ROAD (BROOKLYN SHOPPING CENTRE) (Destination) - GPTSHMATA1918(1001MY1205O400052098)FROM DENNEBOOM/MAMELODI EAST TAXI RANK LOAD, PROCEED INTO MASAKHANE ROAD, PROCEED AND JOIN WATLOO ROAD, PROCEED AND JOIN WATER MEYER ROAD DROP OFF AND LOAD, PROCEED AND JOIN LYNBURG STREET DROP OFF AND LOAD, PROCEED AND TURN LEFT INTO GLENWOOD ROAD DROP OFF AND LOAD, TURN RIGHT INTO LYNWOOD ROAD DROP OFF AND LOAD, PROCEED STRAIGHT AND TURN LEFT INTO DUNCAN ROAD DROP OFF AND LOAD, TURN LEFT INTO CROWN STREET DROP OFF AND LOAD, PROCEED AND TURN RIGHT INTO BROOKLYN SHOPPING CENTRE DROP OFF AND LOAD.

RETURN BACK THE SAME ROUTE, DROP OFF AND LOAD.

7.1.1.8. DENNEBOOM/MAMELODI EAST TAXI RANK (Origin), ERASMUS KLOOF TAXI RANK (Destination) -GPTSHMATA1919(1001MY10011Q00052099)FROM DENNEBOOM/MAMELODI EAST TAXI RANK LOAD, PROCEED INTO MASAKHANE ROAD, TURN LEFT INTO SIMON VER MOOTEN ROAD DROP OFF AND LOAD, PROCEED

STRAIGHT AND TURN LEFT INTO LYNWOOD ROAD DROP OFF AND LOAD, TURN RIGHT INTO HANS STRYDOM ROAD DROP OFF AND LOAD, PROCEED AND TURN LEFT INTO DELFY STREET DROP OFF AND LOAD, PROCEED AND TURN RIGHT INTO RUBEN STEIN ROAD DROP OFF AND LOAD, PROCEED STRAIGHT INTO ERASMUS KLOOF TAXI RANK DROP OFF AND LOAD.

RETURN BACK THE SAME ROUTE, AND DROPPING OFF AND LOAD.

7.1.1.9. DENNEBOOM STATION MAIN TAXI RANK (Origin), NEW ROAD\B3 TEMPORARY ALLOCATED TAXI RANK (Destination) - GPTSHMATA1915(1001MY13743Y00052095)FROM DENNEBOOM STATION MAIN TAXI RANK LOAD, TURN LEFT INTO TSAMAYA ROAD, TURN RIGHT INTO MAKHUBELA STREET, DROP OFF AND LOAD, TURN LEFT INTO SHABANGU STREET, DROP OFF AND LOAD, TURN RIGHT INTO SIBANDA STREET, DROP OFF AND LOAD, PROCEED AND TURN RIGHT INTO MASEHLE STREET, DROP OFF AND LOAD, TURN RIGHT INTO KUBONE STREET, DROP OFF AND LOAD,

RETURN

FROM KUBONE STREET, PROCEED INTO MAKHUBELA STREET, DROP OFF AND LOAD, PROCEED AND TURN LEFT INTO TSAMAYA ROAD, DROP OFF AND LOAD, TURN RIGHT INTO DENNEBOOM STATION MAIN TAXI RANK.DROP OFF AND LOAD.

7.1.1.1 DENNEBOOM/MAMELODI EAST TAXI RANK (Origin), WATERKLOOF VIA HYPERAMA (INFORMALTAXI RANK) (Destination) - GPTSHMATA1917(1001MY1205O400052097)FROM DENNEBOOM/MAMELODI EAST TAXI RANK LOAD, PROCEED INTO MASAKHANE ROAD, DROP OFF AND LOAD PROCEED AND JOIN WATLOO ROAD, DROP OFF AND LOAD, PROCEED AND JOIN WATER MEYER STREET, DROP OFF AND LOAD, TURN LEFT INTO GLENWOOD ROAD, DROP OFF AND LOAD PROCEED AND TURN RIGHT INTO INGERSOL ROAD DROP OFF AND LOAD, PROCEED AND JOIN LOIS AVENUE DROP OFF AND LOAD, PROCEED STRAIGHT AND TURN RIGHT INTO HYPERAMA SHOPPING CENTRE DROP OFF AND LOAD.

RETURN BACK THE SAME ROUTE TO DENNEBOOM/ MAMELODI EAST TAXI RANK DROP OFF AND LOAD.

7.1.1.1 DENNEBOOM STATION MAIN TAXI RANK (Origin), SANDS\MASEKO TEMPORARY ALLOCATED TAXI RANK (Destination) - GPTSHMATA1913(1001MY138EEQ00052086)FROM DENNEBOOM STATION MAIN TAXI RANK .TURN RIGHT INTO TSAMAYA ROAD PROCEED AND TURN LEFT INTO DR REBEIRO DRIVE, TURN RIGHT INTO SHABANGU STREET, AND PROCEED PASS MASEKO SHOPPING CENTRE, PROCEED AND JOIN TSOMO STREET, TURN LEFT INTO SIBANDA STREET, DROP OFF AND LOAD PROCEED TO WATERKLOOF STREET.THEN JOIN TSAMAYA ROAD, DROP OFF AND LOAD, THE PROCEED TO DENNEBOOM STATION MAIN TAXI RANK,

RETURN BACK USING THE SAME ROUTES.

7.1.1.1 DENNEBOOM STATION MAIN TAXI RANK (Origin), SANDS\KUBONE TEMPORARY ALLOCATED TAXI RANK (Destination) - GPTSHMATA1914(1001MY138AP600052094)FROM DENNEBOOM STATION MAIN TAXI RANK .TURN LEFT INTO TSAMAYA ROAD ,TURN RIGHT INTO MAKHUBELA STREET,DROP OFF AND LOAD ,JOIN KUBONE STREET,PROCEED INTO H.M PITJE STREET,TURN LEFT INTO TSOMO STREET DROP OFF AND LOAD,PROCEED TO BALEBOGENG CENTRE,DROP OFF AND LOAD.

RETURN BACK USING THE SAME ROUTES.

7.1.1.1 DENNEBOOM/MAMELODI EAST TAXI RANK (Origin), SILVERLAKE TEMORARY ALLOCATED TAXI RANK (Destination) - GPTSHMATA1920(1001MY1000MM00052112)FROM DENNEBOOM/MAMELODI EAST TAXI RANK LOAD, PROCEED AND JOIN MASAKHANE ROAD, PROCEED AND JOIN SIMON VER MOOTEN ROAD DROP OFF AND LOAD, PROCEED AND TURN LEFT INTO LYNWOOD ROAD DROP OFF AND LOAD, PROCEED AND PASS HANSDRIJDOM ROAD, PROCEED STRAIGHT INTO SILVERLAKE TEMPORARY ALLOCATED TAXI RANK DROP OFF AND LOAD.

RETURN

FROM SILVERLAKE TEMPORARY ALLOCATED TAXI RANK LOAD, PROCEED AND JOIN LYNWOOD ROAD, PROCEED STRAIGHT AND TURN RIGHT INTO SIMON VER MOOTEN ROAD DROP OFF AND LOAD, PROCEED AND JOIN ZASAM STREET DROP OFF AND LOAD, PROCEED AND TURN RIGHT INTO MASAKHANE ROAD, PROCEED INTO DENNEBOOM/MAMELODI EAST TAXI RANK.

7.1.1.1 DENNEBOOM/MAMELODI EAST TAXI RANK (Origin), SILVERLAKE TEMORARY ALLOCATED TAXI RANK (Destination) - GPTSHMATA1920A1(1001MY1000MM00052113)FROM DENNEBOOM/MAMELODI EAST TAXI RANK LOAD, PROCEED INTO MASAKHANE ROAD, PROCEED AND JOIN SIMON VER MOOTEN ROAD DROP OFF AND

LOAD, PROCEED AND TURN LEFT INTO OLD PRETORIA ROAD DROP OFF AND LOAD, PROCEED AND TURN RIGHT INTO LIBERTAS ROAD DROP OFF AND LOAD, PROCEED AND TURN LEFT INTO STELLENBERG ROAD DROP OFF AND LOAD, PROCEED AND PASS HANSDRIJDOM ROAD, PROCEED INTO TRADE CENTRE DROP OFF AND LOAD.

RETURN BACK THE SAME ROUTE, DROP OFF AND LOAD.

7.1.1.1 DENNEBOOM STATION MAIN TAXI RANK (Origin), PRETORIA BLOED STREET MAIN TAXI RANK (Destination) -GPTSHMATA1901(1001MY1001OL00052037)FROM DENNEBOOM/MAMELODI EAST TAXI RANK, LOAD, TURN LEFT INTO TSAMAYA ROAD,PROCEED TO WATLOO ROAD, TURN RIGHT INTO OLD PRETORIA ROAD, PROCEED INTO CHURCH STREET, PROCEED AND TURN LEFT INTO PRINSLOO STREET,TURN RIGHT INTO PRETORIUS STREET, TURN RIGHT INTO VANDER WALT STREET, PROCEED AND TURN RIGHT INTO BLOED STREET TAXI RANK, OFFLOAD AND LOAD. OFFLOAD AND LOAD ALL THE WAY.

RETURN ROUTE:

FROM BLOED STREET MAIN TAXI RANK, LOAD, TURN RIGHT INTO PRINSLOO STREET, PROCEED AND TURN LEFT INTO VERMELEUN STREET, PROCEED INTO CHURCH STREET, PROCEED TO OLD PRETORIA ROAD, PROCEED AND TURN LEFT INTO WATLOO ROAD, TURN INTO ZASM STREET, TURN INTO MASAKHANE ROAD, PROCEED AND ENTER DENNEBOOM/ MAMELODI EAST TAXI RANK, OFFLOAD AND LOAD ALL THE WAY.

7.1.1.1 DENNEBOOM\MAMELODI MAIN TAXI RANK (Origin), PRETORIA CBD (Destination) -GPTSHMATA1901A1(1001MY1001OL00052038)ALTERNATIVE 1. FROM DENNEBOOM STATION MAIN TAXI RANK, PROCEED AND JOIN PRETORIUS STREET, COLBAYN, PROCEED AND TURN LEFT INTO HEMILTON ROAD, TURN RIGHT IN EASLYN STREET, PROCEED TO SUNNYSIDE, JOIN SKINNER STREET, TURN RIGHT VAN DER WALT STRET, PROCEED INTO BLOED STREET, PROCEED TO BLOED STREET MAIN TAXI RANK, OFFLOAD ONLY,

RETURN ROUTE:

FROM BLOED STREET MAIN TAXI RANK, TURN RIGHT INTO BOOM STREET, TURN RIGHT INTO PRINSLOO STREET, LOAD, PROCEED AND TURN LEFT INTO SCHOEMAN STREET, PROCEED STRAIGHT INTO N4 EAST, TURN LEFT INTO WATERMEYER STREET, PROCEED STRAIGHT INTO WATLOO ROAD, PROCEED AND TURN LEFT INTO ZASM STREET, PROCEED AND TURN RIGHT INTO MASAKHANE STREET, PROCEED AND ENTER DENNEBOOM STATION MAIN TAXI RANK. OFFLOAD AND LOAD.

7.1.1.1 DENNEBOOM/MAMELODI EAST TAXI RANK (Origin), MARABASTAD VIA GEZINA/SOUTPAN/CHAMBELIN (Destination) - GPTSHMATA1903A1(1001MY1001IF00052044)FROM DENNEBOOM TAXI RANK, LOAD, TURN LEFT INTO TSAMAYA ROAD, PROCEED TO STORMVOEL, PROCEED AND TURN LEFT INTO SOUTPAN ROAD, PROCEED TO BLOED STREET, OFFLOAD ONLY, TURN RIGHT INTO JERUSALEM STREET, PROCEED AND ENTER JERUSALEM TAXI RANK, OFFLOAD AND LOAD ALL THE WAY.

RETURN ROUTE:

FROM JERUSALEM TAXI RANK, LOAD, TURN RIGHT INTO BOOM STREET, PROCEED TO DR SALVAGE, PROCEED TO SOUTPAN ROAD, PROCEED AND TURN LEFT INTO SOUTPAN, PROCEED INTO MICHAEL BRINK, PROCEED TO STORMVOEL, PROCEED TO MASAKHANE ROAD, PROCEED AND TURN RIGHT INTO ZASM STREET, TURN RIGHT INTO MASAKHANE STREET, PROCEED AND ENTER DENNEBOOM TAXI RANK, OFFLOAD AND LOAD ALL THE WAY.

7.1.1.1 DENNEBOOM/MAMELODI EAST TAXI RANK (Origin), MARABASTAD VIA GEZINA/SOUTPAN/CHAMBELIN (Destination) - GPTSHMATA1903A2(1001MY1001IF00052045)FROM DENNEBOOM TAXI RANK, TURN RIGHT INTO TSAMAYA ROAD, PROCEED TO STORMVOEL ROAD,PROCEED TO MICHAEL BRINK, TURN LEFT INTO CHAMBERLIAN ROAD, PROCEED TURN RIGHT INTO SOUTPAN ROAD,PROCEED TO BLOED STREET, OFFLOAD ONLY, TURN RIGHT INTO JERUSALEM STREET, PROCEED AND ENTER JERUSALEM TAXI RANK, OFFLOAD AND LOAD ALL THE WAY.

RETURN ROUTE:

FROM JERUSALEM TAXI RANK, LOAD, TURN RIGHT INTO BOOM STREET, PROCEED TO DR SALVAGE, PROCEED TO SOUTPAN ROAD, PROCEED AND TURN LEFT INTO SOUTPAN, PROCEED TO STORMVOEL, PROCEED TO MASAKHANE ROAD, PROCEED AND TURN RIGHT INTO ZASM STREET, TURN RIGHT INTO MASAKHANE STREET, PROCEED AND ENTER DENNEBOOM TAXI RANK, OFFLOAD AND LOAD ALL THE WAY

7.1.1.1 DENNEBOOM STATION MAIN TAXI RANK (Origin), BOSMAN STATION TAXI RANK (Destination) -GPTSHMATA1902(1001MY1001K100052041)FROM DENNEBOOM STATION MAIN TAXI RANK, LOAD, PROCEED STRAIGHT INTO MASAKHANE ROAD, PROCEED STRAIGHT INTO WATLOO ROAD, PROCEED STRAIGHT INTO WATERMEYER ROAD, PROCEED AND TURN RIGHT INTO N4 WEST, PROCEED STRAIGHT INTO PRETORIUS STREET, PROCEED AND TURN LEFT INTO GORDON ROAD, LOAD AND OFFLOAD, PROCEED AND TURN RIGHT INTO DUNCAN STREET, OFFLOAD ONLY, PROCEED AND TURN RIGHT INTO LYNWOOD ROAD, LOAD AND

OFFLOAD, PROCEED AND TURN RIGHT INTO PARK STREET, OFFLOAD, PROCEED AND PASS LOFTUS STADIUM, PROCEED AND TURN LEFT INTO ANDRIES STREET OFFLOAD PROCEED AND TURN RIGHT INTO BOSMAN STATION MAIN TAXI RANK, LOAD AND OFFLOAD.

RETURN USING SAME ROUTE:

7.1.1.2 DENNEBOOM/MAMELODI EAST TAXI RANK (Origin), MARABASTAD VIA GEZINA/SOUTPAN/CHAMBELIN (Destination) - GPTSHMATA1903(1001MY1001IF00052042)(A) FROM DENNEBOOM TAXI RANK, LOAD, TURN LEFT INTO TSAMAYA ROAD, PROCEED TO STORMVEOL ROAD, PROCEED TO MICHAEL BRINK STREET, TURN LEFT INTO D.F. MALAN, TURN RIGHT INTO H.F VERWOED DRIVE, PROCEED AND TURN RIGHT INTO DR SALVAGE ROAD, PROCEED TURN LEFT INTO BLOED STREET, PROCEED TURN RIGHT INTO JERUSALEM STREET, PROCEED AND ENTER JERUSALEM TAXI RANK, OFFLOAD AND LOAD ALL THE WAY.

RETURN ROUTE:

FROM JERUSALEM TAXI RANK, LOAD, PROCEED TO BOOM STREET, PROCEED AND TURN LEFT INTO DR SALVAGE STREET, PROCEED AND TURN LEFT INTO VOORTREKKER ROAD, PROCEED TURN RIGHT INTO FREDERIKA STREET, PROCEED AND STURN RIGHT INTO FRATES STREET, PROCED AND TURN LEFT INTO MICHAEL BRIK, PROCEED TO STORMVOEL ROAD, PROCEED AND TURN RIGHT INTO MASAKHANE ROAD, PROCEED AND TURN RIGHT INTO ZASM STREET, TURN RIGHT INTO MASAKHANE STREET, PROCEED AND ENTER DENNEBOOM TAXI RANK, OFFLOAD AND LOAD ALL THE WAY.

7.1.1.2 DENNEBOOM/MAMELODI EAST TAXI RANK (Origin), MARABASTAD VIA GEZINA/SOUTPAN/CHAMBELIN (Destination) - GPTSHMATA1903A4(1001MY1001IF00052052)FROM MAMELODI EAST TAXI RANK, LOAD, TURN LEFT INTO TSAMAYA ROAD, TURN RIGHT INTO CROSS ROAD, PROCEED INTO LEDWABA STREET, PROCEED INTO SIBANDA STREET, TURN RIGHT INTO TSAMAYA ROAD, PASS DENNEBOOM TAXI RANK, PROCEED TO STORMVEOL ROAD, TURN LEFT INTO SOUTPAN ROAD, PROCEED TO DR SALVAGE ROAD, PROCEED STRAIGHT INTO BLOED STREET, OFFLOAD AND LOAD, PROCEED AND TURN RIGHT INTO JERUSALEM STREET, PROCEED AND ENTER MARABASTAD MAIN TAXI RANK, OFFLOAD AND LOAD.

RETURN USING SAME ROUTE

7.1.1.2 DENNEBOOM/MAMELODI EAST TAXI RANK (Origin), MARABASTAD VIA GEZINA/SOUTPAN/CHAMBELIN (Destination) - GPTSHMATA1903A3(1001MY1001IF00052051)FROM MAMELODI EAST TAXI RANK, LOAD, TURN LEFT INTO TSAMAYA ROAD, TURN RIGHT INTO CROSS ROAD, PROCEED INTO LEDWABA STREET, PROCEED INTO SIBANDA STREET, TURN RIGHT INTO TSAMAYA ROAD, PASS DENNEBOOM TAXI RANK, PROCEED TO STORMVEOL ROAD, PROCEED TO MICHAEL BRINK STREET, TURN LEFT INTO D.F. MALAN, TURN RIGHT INTO H.F VERWOED DRIVE, PROCEED AND TURN RIGHT INTO DR SALVAGE ROAD, PROCEED TURN LEFT INTO BLOED STREET, PROCEED TURN RIGHT INTO JERUSALEM STREET, PROCEED AND ENTER JERUSALEM TAXI RANK, OFFLOAD AND LOAD ALL THE WAY.

RETURN ROUTE:

FROM JERUSALEM TAXI RANK, LOAD, PROCEED TO BOOM STREET, PROCEED AND TURN LEFT INTO DR SALVAGE STREET, PROCEED AND TURN LEFT INTO VOORTREKKER ROAD, PROCEED TURN RIGHT INTO FREDERIKA STREET, PROCEED AND TURN RIGHT INTO FRATES STREET, PROCEED AND TURN LEFT INTO MICHAEL BRINK, PROCEED TO STORMVOEL ROAD, PROCEED AND TURN RIGHT INTO MASAKHANE ROAD, PROCEED INTO TSAMAYA ROAD, TURN LEFT INTO SIBANDA STREET, TURN RIGHT INTO LEDWABA STREET, PROCEED INTO CROSS ROAD, PROCEED AND TURN LEFT INTO TSAMAYA ROAD, PROCEED AND ENTER MAMELODI EAST TAXI RANK, OFFLOAD AND ALL THE WAY.

7.1.1.2 NELLMAPIUS TAXI RANK (Origin), MARABASTAD\JERUSELEM TAXI RANK (Destination) -GPTSHMATA1904(1000PO1001IF00052069)FROM NELLMAPIUS TOWNSHIP MAIN TAXI RANK, LOAD, PROCEED TO ALWYN STREET, TURN RIGHT INTO OLD PRETORIA STREET,TURN RIGHT INTO HANS STRYDOM, TURN RIGHT INTO N4 WEST,PROCEED TO PRETORIUS STREET, PROCEED AND TURN RIGHT INTO BOSMAN STREET,PROCEED TURN LEFT INTO BLOEDSTREET, PROCEED TURN RIGHT INTO JERUSALEM STREET, PROCEED AND ENTER JERUSALEM TAXI RANK, OFFLOAD AND LOAD.

RETURN ROUTE:

FROM JERUSALEM TAXI RANK, LOAD, PROCEED TO BOOM STREET, PROCEED AND TURN RIGHTY INTO ANDRIES STREET, PROCEED AND TUR NLEFT INTO SCHOEMAN STREET, PROCEED TO N2 EAST, PROCEED, TURN HANS STRYDOM STREET, PROCEED AND TURN LEFT INTO OLD PRETORIA ROAD, PROCEED AND TURN ALWYN STREET, PROCEED AND ENTER NELLMAPIUS TOWN, OFFLAOD AND LOAD ALL THE WAY.

7.1.1.2 NELLMAPIUS MAIN TAXI RANK (Origin), PRINSLOO TEMPORARY ALLOCATED TAXI RANK (Destination) -GPTSHMATA1905(1000PN1000LT00052070)FROM NELLMAPIUS MAIN TAXI RANK, LOAD, PROCEED TO ALWYN

STREET, TURN RIGHT INTO OLD PRETORIA ROAD, PROCEED TO CHURCH STREET, PROCEED AND TUR NLEFT IJNTO PRINSLOO STREET, TURN RIGHT INTO PRETORIA STREET, PROCEED AND TURN RIGHT INTO VANDERWALT STREET, PROCEED TO BLOED TAXI RANK, OFFLOAD, PROCEED AND TURN RIGHT INTO BOOM STREET, PROCEED INTO PRINSLOO STREET, AND ENTER PRINSLOO STREET TEMPORARY RANK, OFFLOAD AND LOAD ALL THE WAY.

RETURN ROUTE:

FROM PRINSLOO STREET TEMPORARY TAXI RANK, LOAD, PROCEED AND TURN LEFT INTO CHURCH STREET, PROCEED TO OLD PRETORIA ROAD, PROCEED AND TURN LEFT INTO ALWYN STREET, AND ENTER NELLMAPIUS TAXI RANK, OFFLOAD AND LOAD ALL THE WAY.

7.1.1.2 NELLMAPIUS MAIN TAXI RANK (Origin), BOSMAN STATION TAXI RANK (Destination) -GPTSHMATA1906(1000PN10012J00052071)FROM NELLMAPIUS TAXI RANK, LOAD, PROCEED TO ALWYN STREET, TURN LEFT INTO LESEDI STREET, PROCEED TO OLD PRETORIA ROAD, TURN LEFT INTO SIMON VERMOTEN, PROCEED AND TURN RIGHT INTO N4, PROCEED TO PRETORIUS STREET, TURN LEFT INTO PAUL KRUGER STREET,TURN RIGHT INTO SCHIDING STREET,PROCEED TO BOSMAN STATION, OFFLOAD,

RETURN BY TURNING RIGHT INTO JACOB MAREE STREET, TURN RIGHT INTO SCHOEMAN STREET, BACK INTO N4 EAST, PROCEED TURN LEFT INTO SIMON VERMOTEN, PROCEED AND TURN RIGHT INTO OLD PRETORIA ROAD, PROCEED AND ENTER NELLMAPIUS TAXI RANK, OFFLOAD AND LOAD ALL THE WAY.

7.1.1.2 NELLMAPIUS MAIN TAXI RANK (Origin), PRETORIA BLOED STREET MAIN TAXI RANK (Destination) -GPTSHMATA1907(1000PN1001OL00052072)FROM NELLMIPIUS TAXI RANK, LOAD, PROCEED INTO ALWYN STREET, TURN RIGHT INTO OLD PRETORIA ROAD, PROCEED AND TURN LEFT INTO WATERMEYER ROAD, PROCEED AND TURN RIGHT INTO N4 WEST, PROCEED TO PRETORIA STREET, PROCEED AND TURN RIGHT INTO BEATRICE STREET, PROCEEDAND TURN LEFT INTO DR SALVAGE ROAD, PROCEED TO BLOED STREET, OFFLOAD AND LOAD ALL THE WAY.

RETURN ROUTE:

FROM BLOED STREET, LOAD, TURN RIGHT INTO BOOM STREET, PROCEED AND TURN RIGHT INTO PRINSLOO STREET, PROCEED AND TURN RIGHT INOT PRINSLOO STREET, PROCEED AND TURN LEFT INTO WATERMEYER ROAD, PROCEED AND TURN RIGHT INTO PRETORIA ROAD, PROCEED AND TURN LEFT INTO ALWYN STREET, PROCEED AND ENTER NELLMAPIUS TAXI RANK, OFFLOAD AND LOAD ALL THE WAY.

- 7.1.1.2 MAMELODI EAST TEMPORARY ALLOCATED TAXI RANK (Origin), ROSSLYN MAIN TAXI RANK (Destination) -GPTSH(MATA)1931A1(10024D1001Q600170903)From Mamelodi East informal Taxi Rank join Baviaan Road proceed and turn left into Zambezi/ cullinan Road proceed, drop and load at Baviaanspoort, kameeldrift, Zambezi Shopping mall, kolonade, Sinoville proceed and turn right into Lavender road, turn left into Onderstepoort, proceed and pass Akasia proceed and join Brits Road proceed and join Rosslyn road proceed and turn left into Rosslyn Shopping Centre proceed and turn left into Rosslyn Taxi Rank drop and load all the way.
- 7.1.1.2 DENNEBOOM/MAMELODI EAST TAXI RANK (Origin), SOSHANGUVE (SOSHANGUVE) (Destination) -GPTSH(MATA)1936A(1001QA1000MW00170899)From Denneboom Taxi Rank in Mamelodi via Stormvoel Road into N1 High way join to Bakwena Platinum Road- join Mabopane High Way (R80) – join Commissioner Street- proceed and turn right into Buitekant Street – proceed and turn left into Rietgat Taxi Rank and back to Mamelodi using the same route off loading only.

From Rietgat Taxi rank in Soshanguve- turn right into Buitekant Street- proceed into Commissioner Street – join Mabopane High Way (R80) join Bakwena Platinum Road join N1 High Way into Stormvoel Road turn right into Denneboom Taxi rank off loading only and return back to Soshanguve using the same route. ALTERNATIVE ROUTE

From Denneboom Taxi Rank in Mamelodi turn left into Stormvoel road, proceed with Stormvoel road, turn right into N1 Pietersburg High Way proceed and turn left into Walmanstal R163 road proceed and turn right into Hammanskraal R101 road, turn right into Rooival R101 road proceed and turn right into Soutpans M35 road, proceed and turn left into Soshanguve road and turn right into Commissioner road proceed and turn right into Buitekant Street proceed and turn left into Rietgat Taxi Rank in Soshanguve and return using the same route(back to denneboom taxi rank) in Mamelodi.

7.1.1.2 DENNEBOOM\MAMELODI MAIN TAXI RANK (Origin), DE LA REY (Lyttleton Manor) (Destination) -GPTSH(MATA)1938(1001P91372YD00170574)ALTERNATIVE

From Denneboom – Simon Ver Mooten turn left proceed – drop and load on corner Hans Strydom (M10) and R104 (Bronkhorstpruit) proceed straight drop and load into Mooiplaas A.H. proceed into Pienaarspoort A.H. area drop and load proceed and turn right on R515 (R25) Kempton park.

Proceed into Bapsfontein A.H. Road. Proceed drop & load in Donkerhoek A.H. area proceed drop/load in Boschkop A.H. area proceed drop/load in Kanana informal settlement area.

Proceed and turn left into R25 drop/load on Rietfontein A.H. area proceed drop/load in Dorstfontein A.H. area proceed drop/load in Vaalbank A.H. area. Proceed and turn left into Dela Ray street proceed turn right into Lamhan street informal taxi rank.

Return the same route drop off and load all the way.

RETURN ROUTE

From Onbekend informal taxi rank proceed straight on R25 Bronkhorstpruit Road proceed and pass corner M6 and R25 informal taxi rank proceed on R25 north and turn left into R515 (R25) proceed and turn left into R104 proceed and turn right into Hans Strydom proceed into Mamelodi East taxi rank drop off and load all the way.

7.1.1.3 Silverton (Old Pretoria Rd) (Origin), Silverton (Old Pretoria Rd) (Destination) -

GPTSH(MATA)1937(1000PH1000PH00170570)FROM SILVERTON RAILWAY STATION TO AROUND SILVERTON AREA

From Silverton station on Moreleta street towards west proceed straight turn left into Cresswell street proceed turn right into Pretoria Road proceed straight turn left into Cussonia street proceed straight turn left into Onida street proceed join Fakkel street proceed straight turn left into Moreleta street to Silverton station load and off load. Drop off and load all the way.

B. From Silverton station on Moreleta street toward west into Dykor street proceed straight turn left into Pretoria street proceed and turn right into Fakkel street proceed and turn left into President street proceed straight turn left into Van wyk street proceed straight turn left into Jansmyn street proceed and turn right into Fountain street proceed turn left into Moreleta street. Proceed up to Silverton station informal taxi rank, drop off and load all the way.

7.1.1.3 DENNEBOOM/MAMELODI MAIN TAXI RANK (Origin), CENTURION TAXI RANK (Destination) -

GPTSH(MATA)1935(1001P91001KT00170561)ALTERNATIVE: From N1 turn left into Rigel Avenue, turn right into Rigel Avenue proceed straight and turn left into Nepture street proceed and turn left into Orion street and turn right into Muskejaad street proceed turn right into Cliff street proceed into Skilpal street proceed and turn left into Elephant street proceed and turn left into Cliff street.

Proceed and off rand into Delmas Road turn right into Hans strydom proceed and join M10 Sunderland Ridge turn left into Kruger Avenue turn right into Hofmeyer turn left into Botha Avenue proceed and turn right into M19 Cantonment Road.

Proceed and join Rabie proceed and turn left into Jean Avenue proceed and turn right into Hendrick Verwoed Avenue. Proceed and turn left into Embarkment road proceed and turn right into Gordon Hood and turn left into Heuwel Avenue proceed and turn right into Mike Crawford street proceed into Centurion taxi rank. RETURN ROUTE FROM CENTURION TO MAMELODI

Nellmapius to John Voster.

From Centurion main taxi rank proceed and turn right into South street proceed and turn right into Heuwel street proceed and turn left into John Voster proceed and turn left into Nellmapius road proceed straight pass R21 proceed and turn left into Delmas Road proceed and turn right into N1 north proceed and join N4 proceed and turn left into Water Meyer proceed and join Watloo Road proceed and turn right into Tsamaya Road, proceed and turn right into Denneboom main taxi rank.

7.1.1.3 Silverton (Old Pretoria Rd) (Origin), EASTLYN PLAZA MAIN TAXI RANK (Destination) -GPTSH(MATA)1936(1000PH1001TZ00170565)From Silverton station on Moreleta street proceed straight towards west turn right into Dykor street proceed straight, turn left into Stormvoel street proceed straight turn right into Malgas road and turn left into East Lynn taxi rank. Drop off and load all the way.

B. From Silverton station on Moreleta street towards west proceed straight turn right into Cresswell street proceed turn left into koedoespoort street proceed straight into Baviaanspoort road and turn left into Malgas street and turn left into East Lynn taxi tank. Drop off and load all the way.

7.1.1.3 DENNEBOOM STATION MAIN TAXI RANK (Origin), DENNILTON MAIN TAXI RANK* (Destination) -GPSTH(MATA)1933 (1001MY10020G00170533)FROM DENNEBOOM/ MAMELODI EAST TAXI RANK LOAD, TURN RIGHT INTO TSAMAYA ROAD, PROCEED AND TURN LEFT INTO BAVIAAN ROAD, PROCEED STRAIGHT AND JOIN MOLOTO, PROCEED AND PASS MOLOTO VILLAGE, PROCEED AND TURN LEFT INTO KWAMHLANGA TAXI RANK, OFF LOAD AND RETURN BACK TO MOLOTO ROAD, PROCEED AND TURN RIGHT INTO DENNILTON ROAD, PROCEED AND OFFF LOAD AT MOTHETSI SHOPPING CENTER, PHILADELPHIA HOSPITAL, TURN RIGHT INTO VERINA ROAD, TURN LEFT INTO DENNILTON TAXI RANK, OFFLOAD AND LOAD.

RETURN BACK SAME ROUTE TO DENNEBOOM /MAMELODI EAST TAXI RANK.

- 7.1.1.3 DENNEBOOM STATION MAIN TAXI RANK (Origin), Ga-Kgapane (Duiwelskloof) (Destination) -GPTSH(MATA)1939(1001MY1208Q810278267)DENNEBOOM /MAMELODI EAST TAXI RANK. GA-KGAPANE MAIN TAXI RANK FROM DENNEBOOM/MAMELODI EAST TAXI RANK, LOAD, TURN LEFT INTO TSAMAYA ROAD, PROCEED STRAIGHT AND JOIN STORMVOEL ROAD, TURN RIGHT INTO N1 NORTH, OFFRAMP INTO TZANEEN ROAD, PROCEED AND PASS PIETERSBURG, TURN RIGHT INTO SOLOMON DALE ROAD, PROCEED AND PASS MOEKETSI RAILWAY STATION, JOIN DUIWELKLOOF ROAD, TURN LEFT INTO MODJADJI DRIVE , TURN LEFT INTO GA-KGAPANE MAIN TAXI RANK. OFF-LOAD AND LOAD. RETURN BACK SAME ROUTE TO DENNEBOOM /MAMELODI EAST TAXI RANK.
- 7.1.1.3 DENNEBOOM/MAMELODI EAST TAXI RANK (Origin), CONSTANTIA PARK TEMPORARY ALLOCATED TAXI RANK (Destination) - GPTSHMATA1921(1001MY1205OE00052114)FROM DENNEBOOM/MAMELODI EAST TAXI RANK LOAD, PROCEED AND JOIN MASAKHANE ROAD, PROCEED AND JOIN SIMON VER MOOTEN ROAD DROP OFF AND LOAD, PROCEED AND TURN RIGHT INTO LYNWOOD ROAD DROP OFF AND LOAD, PROCEED AND TURN LEFT INTO GENERAL LOUIS BOTHA AVENUE DROP OFF AND LOAD, PROCEED STRAIGHT AND TURN LEFT INTO ATTER BURY ROAD DROP OFF AND LOAD, PROCEED TURN RIGHT INTO WINDSOR DRIVE DROP OFF AND LOAD, PROCEED AND TURN RIGHT INTO JAQUELINE STREET DROP OFF AND LOAD, PROCEED TURN 203

LEFT INTO SERENE STREET DROP OFF AND LOAD. PROCEED AND TURN LEFT INTO ISIE SMUTS STREET DROP OFF AND LOAD, PROCEED AND TURN LEFT INTO DUVERNOY STREET DROP OFF AND LOAD, PROCEED STRAIGHT INTO CONSTANTIA PARK TEMPORARY ALLOCATED TAXI RANK DROP OFF AND LOAD.

RETURN BACK THE SAME ROUTE, DROP OFF AND LOAD.

7.1.1.3 DENNEBOOM/MAMELODI EAST TAXI RANK (Origin), ELARDUSPARK VIA MORELETA PARK TEMPORARY ALLOCATED TAXI RANK (Destination) - GPTSHMATA1922(1001MY1205MT00052115)FROM DENNEBOOM/MAMELODI EAST TAXI RANK LOAD, PROCEED AND JOIN MASAKHANE ROAD, PROCEED AND JOIN WATLOO ROAD, PROCEED AND JOIN WATER MEYER STREET DROP OFF AND LOAD, PROCEED AND TURN RIGHT INTO CUSSONIA STREET DROP OFF AND LOAD, PROCEED AND TURN LEFT INTO MEIRING NAUDE STREET DROP OFF AND LOAD, PROCEED AND CROSS LYNWOOD ROAD, PROCEED STRAIGHT INTO N1 SOUTH, PROCEED STRIAGHT AND TURN LEFT INTO DELMAS OFF RAMP, TURN RIGHT INTO ELARDUS PARK SHOPPING CENTRE DROP OFF AND LOAD.

RETURN BACK THE SAME ROUTE, DROP OFF AND LOAD.

7.1.1.3 DENNEBOOM/MAMELODI EAST TAXI RANK (Origin), BROOKLYN TAXI RANK (Destination) -GPTSHMATA1925(1001MY1000L300052119)FROM DENNEBOOM/MAMELODI EAST TAXI RANK LOAD, PROCEED AND JOIN MASAKHANE ROAD. PROCEED AND JOIN SIMON VER MOOTEN ROAD DROP OFF AND LOAD. PROCEED AND TURN RIGHT INTO N4, TO PRETORIA, PROCEED AND TURN LEFT INTO GORDON ROAD DROP OFF AND LOAD, PROCEED AND JOIN DUNCAN ROAD DROP OFF AND LOAD, PROCEED UPTO BROOKLYN SHOPPING CENTRE TAXI RANK DROP OFF AND LOAD.

RETURN ROUTE:

FROM BROOKLYN SHOPPING CENTRE TAXI RANK LOAD, PROCEED INTO DUNCAN STREET, PROCEED AND TURN RIGHT INTO LYNWOOD ROAD DROP OFF AND LOAD, PROCEED AND TURN LEFT INTO LYNBURN ROAD DROP OFF AND LOAD, PROCEED TURN RIGHT INTO WATER MEYER STREET DROP OFF AND LOAD, PROCEED AND JOIN WATLOO ROAD, TURN LEFT INTO ZASM ROAD, PROCEED STRAIGHT INTO DENNEBOOM/MAMELODI FAST TAXI RANK

7.1.1.3 DENNEBOOM/MAMELODI EAST TAXI RANK (Origin), CENTURION TAXI RANK (Destination) -GPTSHMATA1926(1001MY1001KT00052120)FROM DENNEBOOM/MAMELODI EAST MAIN TAXI RANK, LOAD, PROCEED INTO MASAKHANE ROAD, PROCEED INTO WATLOO ROAD, PROCEED INTO WATERMEYER ROAD, PROCEED AND TURN RIGHT INTO N4 WEST, PROCEED ANDD TURN LEFT INTO N1 SOUTH, PROCEED AND OFFRAMP LEFT INTO JOHN VOSTER DRIVE, PROCEED AND TURN RIGHT INTO LENCHEN AVENUE, TURN LEFT INTO SOUTH STREET, TURN LEFT INTO CENTURION MAIN TAXI RANK, OFFLOAD AND LOAD.

RFTURN TRIP

FROM CENTURION MAIN TAXI RANK, LOAD, TURN RIGHT INTO SOUTH STREET, PROCEED AND TURN RIGHT INTO HEUEEL STREET, PROCEED AND TURN LEFT INTO JOHN VOSTER DRIVE, PROCEED AND TURN LEFT INTO N1 NORTH, PROCEED AND TURN LEFT INTO N4 EAST, PROCEED AND TURN LEFT INTO WATERMEYER ROAD, PROCEED AINTO WATLOO ROAD, TURN LEFT INTO ZASM STREET, PROCEED AND TURN RIGHT INTO MASAKHANE ROAD. PROCEED AND ENTER DENNEBOOM STATION MAIN TAXI RANK. OFFLOAD AND LOAD.

7.1.1.3 DENNEBOOM/MAMELODI EAST TAXI RANK (Origin), WOODLOANDS/MORELETA EAST TEMPORARY ALLOCATED TAXI RANK (Destination) - GPTSHMATA1923(1001MY1205MW00052116)FROM DENNEBOOM/MAMELODI EAST TAXI RANK LOAD, PROCEED AND JOIN MASAKHANE ROAD, TURN LEFT INTO SIMON VER MOOTEN ROAD DROP OFF AND LOAD, PROCEED AND TURN LEFT INTO OLD PRETORIA ROAD DROP OFF AND LOAD, PROCEED TURN RIGHT INTO LIBERTAS ROAD DROP OFF AND LOAD, PROCEED TURN LEFT INTO STELLENBERG AVENUE DROP OFF AND LOAD, PROCEED AND TURN RIGHT INTO HANS STRYDOM ROAD DROP OFF AND LOAD, PROCEED AND TURN LEFT INTO OLYMPUS DRIVE DROP OFF AND LOAD, PROCEED AND JOIN DEVILLE BOIS MARVIL DRIVE DROP OFF AND LOAD, PROCEED AND PASS WOOD LANDS BOULEVARD AND GOLF COURT DROP OFF AND LOAD, PROCEED STRAIGHT UPTO OLIVEWOOD CENTRE DROP OFF AND LOAD, PROCEED STRAIGHT UPTO ELARDUS PARK SHOPPING CENTRE DROP OFF AND LOAD.

RETURN BACK THE SAME ROUTE, DROP OFF AND LOAD.

7.1.1.4 DENNEBOOM/MAMELODI EAST TAXI RANK (Origin), ONBEKEND/WELBEKEND TEMPORARY ALLOCATED TAXI RANK (Destination) - GPTSHMATA1924(1001MY1205UD00052118)FROM DENNEBOOM/MAMELODI EAST TAXI RANK LOAD, PROCEED AND JOIN MASAKHANE ROAD, PROCEED AND JOIN SIMON VER MOOTEN ROAD DROP OFF AND LOAD, PROCEED AND TURN LEFT INTO LYWOOD ROAD DROP OFF AND LOAD, PROCEED AND TURN RIGHT INTO HANS STRYDOM ROAD DROP OFF AND LOAD, PROCEED AND TURN LEFT INTO GARSFONTEIN

ROAD DROP OFF AND LOAD, PROCEED AND PASS PRETORIA EAST HOSPITAL DROP OFF AND LOAD, PASS WOODLANDS BOULEVARD, MOOIKLOOF, RIETFONTIEN, GROOTFONTEIN, TIERPOORT, PROCEED AND TURN LEFT INTO R25 TO BRONKHORSPRUIT, PROCEED AND TURN LEFT INTO M6(LYNWOOD ROAD) DROP OFF AND LOAD.

RETURN BACK THE SAME ROUTE, DROP OFF AND LOAD.

7.1.1.4 DENNEBOOM/MAMELODI EAST TAXI RANK (Origin), TEMBISA OAKMOOR TAXI RANK (Destination) -GPTSHMATA1932A1(1001MY1001MK10052127)FROM DENNEBOOM/MAMELODI EAST TAXI RANK LOAD, PROCEED AND JOIN MASAKHANE ROAD, PROCEED AND JOIN WATLOO ROAD, PROCEED AND JOIN WATER MEYER ROAD, TURN RIGHT INTO N4 WEST, PROCEED AND TURN LEFT INTO N1 SOUTH, PROCEED TURN LEFT INTO BOTHA AVENUE, DROP OFF AT IRENE STATION, PROCEED AND JOIN IRENE ROAD, PROCEED STRAIGHT UNTIL AT OLIFANTS FONTEIN ROAD DROP OFF, PROCEED AND PASS TEMBISA HOSPITAL DROP OFF, PROCEED AND JOIN BRIAN MAZIBUKO STREET, PROCEED STRAIGHT INTO TEMBISA OAKMOOR TAXI RANK DROP OFF AND LOAD.

RETURN BACK THE SAME ROUTE.

7.1.1.4 DENNEBOOM/MAMELODI EAST TAXI RANK (Origin), WONDERBOOM STATION/WONDERPARK/ROSSLYN (Destination) - GPTSHMATA1931A1(1001MY1000N900052125)FROM DENNEBOOM/MAMELODI EAST TAXI RANK LOAD, INTO TSAMAYA ROAD PROCEED AND JOIN STORMVOEL PROCEED TURN RIGHT INTO N1 TO PIETERSBURG PROCEED TURN LEFT INTO ZAMBESI DRIVE PROCEED PASS KOLONADE, SINOVILLE PROCEED AND TURN RIGHT INTO LAVENDER ROAD, TURN LEFT INTO ONDERSTEPOORT, PROCEED AND PASS AKASIA, PROCEED AND JOIN BRITS ROAD PROCEED AND JOIN ROSSELYN ROAD, PROCEED STRAIGHT INTO ROSSLYN TAXI RANK DROP OFF AND LOAD.

RETURN BACK THE SAME ROUTE. DROP OFF AND LOAD.

7.1.1.4 DENNEBOOM/MAMELODI EAST TAXI RANK (Origin), TEMBISA OAKMOOR TAXI RANK (Destination) -GPTSHMATA1932(1001MY1001MK10052126)FROM DENNEBOOM/MAMELODI EAST TAXI RANK LOAD, PROCEED AND JOIN MASAKHANE ROAD, PROCEED AND JOIN WATLOO ROAD, PROCEED AND JOIN WATER MEYER ROAD, TURN RIGHT INTO N4 WEST, PROCEED AND TURN LEFT INTO N1 SOUTH, PROCEED TURN LEFT INTO JAN SMUTS OFF RAMP (R21) PROCEED AND TURN LEFT INTO OLIFANTSFONTEIN OFF RAMP, TURN RIGHT OLD KEMPTON PARK ROAD DROP OFF, PROCEED STRAIGHT AND TURN LEFT INTO OLD KEMPTON PARK DROP OFF ROAD, TURN RIGHT INTO TEMBISA SOUTH ROAD DROP OFF, PROCEED AND TURN LEFT INTO BRIAN MAZIBUKO STREET DROP OFF, PROCEED STRAIGHT INTO TEMBISA OAKMOOR TAXI RANK DROP OFF AND LOAD.

RETURN BACK THE SAME ROUTE.

7.1.1.4 DENNEBOOM STATION MAIN TAXI RANK (Origin), EKANGALA TEMPORARY ALLOCATED TAXI RANK (Destination) - GPTSHMATA1929(1001MY1201D410052123)FROM DENNEBOOM STATION LOAD, TURN RIGHT INTO TSAMAYA ROAD, PROCEED AND TURN LEFT INTO BAVIAAN ROAD,PROCEED AND RIGHT INTO CULLINAN ROAD, PROCEED AND PASS CULLINAN SHOPPING CENTRE, PROCEED AND TURN LEFT INTO BRONKORSPRUIT ROAD, PROCEED AND TURN RIGHT INTO EKANGALA TAXI RANK, OFFLOAD AND LOAD.

RETURN SAME ROUTE

7.1.1.4 DENNEBOOM/MAMELODI EAST TAXI RANK (Origin), WONDERBOOM STATION/WONDERPARK/ROSSLYN (Destination) - GPTSHMATA1931(1001MY1000N800052124)FROM DENNEBOOM/MAMELODI EAST TAXI RANK LOAD, INTO TSAMAYA ROAD PROCEED AND JOIN STORMVOEL PROCEED TURN RIGHT INTO N1 TO PIETERSBURG PROCEED TURN LEFT INTO ZAMBESI DRIVE PROCEED PASS KOLONADE, SINOVILLE PROCEED AND TURN RIGHT INTO LAVENDER ROAD, TURN LEFT INTO ONDERSTEPOORT ROAD TURN LEFT INTO M1 TO PRETORIA PROCEED UPTO WONDERBOOM STATION DROP OFF AND LOAD, TURN RIGHT INTO RACHEL DE BEER STREET PROCEED PASS THERESA PARK DROP OFF, PROCEED ON RACHEL DE BEER, PROCEED AND JOIN BRITS ROAD, CROSS OVER (R80) MABOPANE HIGHWAY TURN RIGHT INTO HEINRICH AVENUE TURN RIGHT INTO WONDERPARK SHOPPING CENTRE DROP OFF AND LOAD, FROM WONDERPARK SHOPPING CENTRE TURN LEFT INTO HEINRICH AVENUE TURN LEFT INTO BRITS ROAD PROCEED AND TURN LEFT INTO R80 MABOPANE HIGHWAY PROCEED UNTIL AT ROSSLYN OFF RAMP TURN LEFT INTO BRITS ROAD PROCEED AND JOIN ROSSLYN ROAD INTO ROSSLYN SHOPPING CENTRE DROP OFF AND LOAD,

RETURN BACK SAME ROUTE TO WONDERBOOM STATION, TURN RIGHT INTO ONDERSTEPOORT ROAD PROCEED AND TURN RIGHT INTO LAVENDER ROAD PROCEED AND TURN LEFT INTO ZAMBESI ROAD PROCEED, PASS SINOVILLE, PASS KOLONADE PROCEED AND TURN RIGHT INTO N1 SOUTH PROCEED AND TURN LEFT INTO STORNVOEL / MAMELODI OFF RAMP PROCEED AND TURN LEFT STORMVOEL ROAD TURN 205 RIGHT INTO MASAKHANE ROAD TURN RIGHT INTO ZASM STREET, TURN RIGHT INTO DENNEBOOM STATION DROP OFF.

7.1.1.4 DENNEBOOM/MAMELODI EAST TAXI RANK (Origin), MIDRAND/ALEXANDRA/SANDTON CITY (Destination) -GPTSHMATA1927(1001MY1001KO10052121)FROM DENNEBOOM/MAMELODI EAST MAIN TAXI RANK, LOAD, PROCEED INTO MASAKHANE ROAD. PROCEED INTO WATLOO ROAD. PROCEED STRAIGHT INTO WATERMEYER ROAD, PROCEED AND TURN RIGHT INTO N4 WEST, PROCEED AND TURN LEFT N1 SOUTH, PROCEED AND PASS CENTURION, PROCEED TURN LEFT INTO OLD JOHANNESBURG ROAD, PROCEED AND TURN RIGHT INTO BRAKFONTEIN ROAD, PROCEED AND TURN LEFT INTO OLD JOHANNESBURG ROAD, PROCEED AND TURN RIGHT INTO R562 WEST, TURN LEFT INTO NOORDWYK LEYER ROAD, PLROCEED AND TURN LEFT INTO VODACOM BOULEVARD, OFFLOAD ONLY, TURN BACK INTO BOULEVARD ROAD, PROCEED AND TURN LEFT INTO NOORDWYK LEYER ROAD. PROCEED AND TURN LEFT INTO NEW ROAD AVENUE PROCEED AND TURN RIGHT INTO OLD PRETORIA MAIN ROAD, PROCEED AND TURN LEFT INTO SUID STREET, PROCEED INTO MIDRAND TAXI RANK, OFFLOAD ONLY, TURN RIGHT INTO SUID STREET, TURN LEFT INTO OLD PRETORIA MAIN ROAD, PROCEED AND TURN RIGHT INTO ALLENDALE ROAD, TURN LEFT MI SOUTH, PROCEED AND OFFRAMP LEFT INTO WOODMEAD ROAD, PROCEED AND TURN LEFT INTO WOODMEAD DRIVE, PROCEED AND TURN RIGHT INTO PRETORIA MAIN ROAD, PROCEED AND TURN LEFT INTO WATT AVENUE, PROCEED AND TURN LEFT INTO THIRD AVENUE, PROCEED INTO ALEXANDER MAIN TAXI RANK, OFFLOAD ONLY, PROCEED AND TURN RIGHT INTO THIRD AVENUE, PROCEED AND TURN LEFT INTO OLD PRETORIA MAIN ROAD, PROCEED AND TURN RIGHT INTO M85 (ARTRIGHT DRIVE), PROCEED AND TURN LEFT INTO KATHERINE AVENUE, TURN RIGHT SANDTON CITY MAIN TAXI RANK, OFFLOAD AND LOAD.

RETURN BACK USING SAME ROUTE.

7.1.1.4 DENNEBOOM/MAMELODI EAST TAXI RANK (Origin), HAMMANSKRAAL/KOPANONG MAIN TAXI RANK (Destination) - GPTSHMATA1928(1001MY1001N100052122)FROM DENNEBOOM STATION MAIN TAXI RANK, LOAD, TURN LEFT INTO TSAMAYA ROAD, PROCEED STRAIGHT INTO STORMVOEL STREET, PROCEED AND TURN RIGHT INTO N1 NORTH, PROCEED TURN LEFT AT WALLMANSTHAL OFF RAMP, TURN RIGHT INTO R101 NORTH, PROCEED AND CROSS DOUGLAS ROAD, PROCEED AND TURN LEFT INTO HAMMANSKRAAL/KOPANONG MAIN TAXI RANK.

FROM HAMMANSKRAAL KOPANONG MAIN TAXI RANK, LOAD, TURN RIGHT INTO HERMAN STREET, TURN RIGHT INTO R101, TURN LEFT TOWARDS WALLMANSTHAL ROAD, PROCEED AND TURN RIGHT INTO N1 SOUTH, PROCEED AND TURN LEFT INTO STORMVOEL/MAMELODI OFF RAMP, PROCEED AND TURN LEFT STORMVOEL ROAD, PROCEED AND TURN RIGHT INTO MASAKHANE ROAD, TURN RIGHT INTO ZASM STREET, PROCEE INTO DENNEBOOM MAIN TAXI RANK. OFFLOAD AND LOAD

- 7.1.1.4 DENNEBOOM/MAMELODI EAST TAXI RANK (Origin), Cullinan (Oak Ave & R513) (Destination) -GPTSH(MATA)1930(1001QA1000Q210120460)FROM DENNEBOOM/ MAMELODI EAST TAXI RANK LOAD, TURN RIGHT INTO TSAMAYA ROAD, PROCEED AND TURN LEFT INTO BAVIAAN ROAD, PROCEED AND RIGHT INTO CULLINAN ROAD, PROCEED STRAIGHT INTO CULLINAN SHOPPING CENTRE DROP OFF AND LOAD,AND RETURN BACK SAME ROUTE TO DENNEBOOM /MAMELODI EAST TAXI RANK.
- 7.1.1.4 DENNEBOOM STATION MAIN TAXI RANK (Origin), NELLMAPIUS\EXT1,2,3,4 (Destination) -GPTSHMATA1916(1001MY1001PO00052312)FROM DENNEBOOM STATION MAIN TAXI RANK .TURN LEFT INTO MASAKHANE ROAD,JOIN SIMON VERMOOTEN ROAD,DROP OFF AND LOAD,TURN LEFT INTO PRETORIA ROAD,TURN LEFT INTO LOV DRIVE AVENUE INTO NELLMAPIUS. DROP OFF AND LOAD.

RETURN BACK THE SAME ROUTES.

1) AOGPGP0127602 2) WINNIE NONTOKOZO DIGOMO	3) 15945 BOIKGANTSHO ST, MAMELODI EAST,
1 9004180052089	TSHWANE, 0122 MAMELODI AMALGAMATED TAXI
	ASSOCIATION
4) not available New OL	5) 1 x 15 (Seating)
6)	Gazette Number: GPGTSHW913 (16 Jul 2019)

7.1.) Proposed List of Routes

7.1.1.) Minibus taxi-type service

7.1.1.1. NELLMAPIUS MAIN TAXI RANK (Origin), BOSMAN STATION TAXI RANK (Destination) -GPTSHMATA1906(1000PN10012J00052071)FROM NELLMAPIUS TAXI RANK, LOAD, PROCEED TO ALWYN STREET, TURN LEFT INTO LESEDI STREET, PROCEED TO OLD PRETORIA ROAD, TURN LEFT INTO SIMON VERMOTEN, PROCEED AND TURN RIGHT INTO N4, PROCEED TO PRETORIUS STREET, TURN LEFT INTO PAUL

KRUGER STREET, TURN RIGHT INTO SCHIDING STREET, PROCEED TO BOSMAN STATION, OFFLOAD,

RETURN BY TURNING RIGHT INTO JACOB MAREE STREET, TURN RIGHT INTO SCHOEMAN STREET, BACK INTO N4 EAST, PROCEED TURN LEFT INTO SIMON VERMOTEN, PROCEED AND TURN RIGHT INTO OLD PRETORIA ROAD, PROCEED AND ENTER NELLMAPIUS TAXI RANK, OFFLOAD AND LOAD ALL THE WAY.

7.1.1.2. NELLMAPIUS MAIN TAXI RANK (Origin), PRINSLOO TEMPORARY ALLOCATED TAXI RANK (Destination) -GPTSHMATA1905(1000PN1000LT00052070)FROM NELLMAPIUS MAIN TAXI RANK, LOAD, PROCEED TO ALWYN STREET, TURN RIGHT INTO OLD PRETORIA ROAD, PROCEED TO CHURCH STREET, PROCEED AND TUR NLEFT IJNTO PRINSLOO STREET, TURN RIGHT INTO PRETORIA STREET, PROCEED AND TURN RIGHT INTO VANDERWALT STREET, PROCEED TO BLOED TAXI RANK, OFFLOAD, PROCEED AND TURN RIGHT INTO BOOM STREET, PROCEED INTO PRINSLOO STREET, AND ENTER PRINSLOO STREET TEMPORARY RANK, OFFLOAD AND LOAD ALL THE WAY.

RETURN ROUTE:

FROM PRINSLOO STREET TEMPORARY TAXI RANK, LOAD, PROCEED AND TURN LEFT INTO CHURCH STREET, PROCEED TO OLD PRETORIA ROAD, PROCEED AND TURN LEFT INTO ALWYN STREET, AND ENTER NELLMAPIUS TAXI RANK, OFFLOAD AND LOAD ALL THE WAY.

7.1.1.3. DENNEBOOM/MAMELODI EAST TAXI RANK (Origin), MARABASTAD VIA GEZINA/SOUTPAN/CHAMBELIN (Destination) - GPTSHMATA1903A3(1001MY1001IF00052051)FROM MAMELODI EAST TAXI RANK, LOAD, TURN LEFT INTO TSAMAYA ROAD, TURN RIGHT INTO CROSS ROAD, PROCEED INTO LEDWABA STREET, PROCEED INTO SIBANDA STREET, TURN RIGHT INTO TSAMAYA ROAD, PASS DENNEBOOM TAXI RANK, PROCEED TO STORMVEOL ROAD, PROCEED TO MICHAEL BRINK STREET, TURN LEFT INTO D.F. MALAN, TURN RIGHT INTO H.F VERWOED DRIVE, PROCEED AND TURN RIGHT INTO DR SALVAGE ROAD, PROCEED TURN LEFT INTO BLOED STREET, PROCEED TURN RIGHT INTO JERUSALEM STREET, PROCEED AND ENTER JERUSALEM TAXI RANK, OFFLOAD AND LOAD ALL THE WAY.

RETURN ROUTE:

FROM JERUSALEM TAXI RANK, LOAD, PROCEED TO BOOM STREET, PROCEED AND TURN LEFT INTO DR SALVAGE STREET, PROCEED AND TURN LEFT INTO VOORTREKKER ROAD, PROCEED TURN RIGHT INTO FREDERIKA STREET, PROCEED AND TURN RIGHT INTO FRATES STREET, PROCEED AND TURN LEFT INTO MICHAEL BRINK, PROCEED TO STORMVOEL ROAD, PROCEED AND TURN RIGHT INTO MASAKHANE ROAD, PROCEED INTO TSAMAYA ROAD, TURN LEFT INTO SIBANDA STREET, TURN RIGHT INTO LEDWABA STREET, PROCEED INTO CROSS ROAD, PROCEED AND TURN LEFT INTO TSAMAYA ROAD, PROCEED AND ENTER MAMELODI EAST TAXI RANK, OFFLOAD AND ALL THE WAY.

7.1.1.4. DENNEBOOM/MAMELODI EAST TAXI RANK (Origin), MARABASTAD VIA GEZINA/SOUTPAN/CHAMBELIN (Destination) - GPTSHMATA1903A4(1001MY1001IF00052052)FROM MAMELODI EAST TAXI RANK, LOAD, TURN LEFT INTO TSAMAYA ROAD, TURN RIGHT INTO CROSS ROAD, PROCEED INTO LEDWABA STREET, PROCEED INTO SIBANDA STREET, TURN RIGHT INTO TSAMAYA ROAD, PASS DENNEBOOM TAXI RANK, PROCEED TO STORMVEOL ROAD, TURN LEFT INTO SOUTPAN ROAD, PROCEED TO DR SALVAGE ROAD, PROCEED STRAIGHT INTO BLOED STREET, OFFLOAD AND LOAD, PROCEED AND TURN RIGHT INTO JERUSALEM STREET, PROCEED AND ENTER MARABASTAD MAIN TAXI RANK, OFFLOAD AND LOAD.

RETURN USING SAME ROUTE

7.1.1.5. NELLMAPIUS TAXI RANK (Origin), MARABASTAD\JERUSELEM TAXI RANK (Destination) -GPTSHMATA1904(1000PO1001IF00052069)FROM NELLMAPIUS TOWNSHIP MAIN TAXI RANK, LOAD, PROCEED TO ALWYN STREET, TURN RIGHT INTO OLD PRETORIA STREET,TURN RIGHT INTO HANS STRYDOM, TURN RIGHT INTO N4 WEST, PROCEED TO PRETORIUS STREET, PROCEED AND TURN RIGHT INTO BOSMAN STREET,PROCEED TURN LEFT INTO BLOEDSTREET, PROCEED TURN RIGHT INTO JERUSALEM STREET, PROCEED AND ENTER JERUSALEM TAXI RANK, OFFLOAD AND LOAD.

RETURN ROUTE:

FROM JERUSALEM TAXI RANK, LOAD, PROCEED TO BOOM STREET, PROCEED AND TURN RIGHTY INTO ANDRIES STREET, PROCEED AND TUR NLEFT INTO SCHOEMAN STREET, PROCEED TO N2 EAST, PROCEED, TURN HANS STRYDOM STREET, PROCEED AND TURN LEFT INTO OLD PRETORIA ROAD, PROCEED AND TURN ALWYN STREET, PROCEED AND ENTER NELLMAPIUS TOWN, OFFLAOD AND LOAD ALL THE WAY.

7.1.1.6. DENNEBOOM/MAMELODI EAST TAXI RANK (Origin), MARABASTAD VIA GEZINA/SOUTPAN/CHAMBELIN (Destination) - GPTSHMATA1903A1(1001MY1001IF00052044)FROM DENNEBOOM TAXI RANK, LOAD, TURN LEFT INTO TSAMAYA ROAD, PROCEED TO STORMVOEL, PROCEED AND TURN LEFT INTO SOUTPAN ROAD, PROCEED TO BLOED STREET, OFFLOAD ONLY, TURN RIGHT INTO JERUSALEM STREET, PROCEED AND

ENTER JERUSALEM TAXI RANK, OFFLOAD AND LOAD ALL THE WAY.

RETURN ROUTE:

FROM JERUSALEM TAXI RANK, LOAD, TURN RIGHT INTO BOOM STREET, PROCEED TO DR SALVAGE, PROCEED TO SOUTPAN ROAD, PROCEED AND TURN LEFT INTO SOUTPAN, PROCEED INTO MICHAEL BRINK, PROCEED TO STORMVOEL, PROCEED TO MASAKHANE ROAD, PROCEED AND TURN RIGHT INTO ZASM STREET, TURN RIGHT INTO MASAKHANE STREET, PROCEED AND ENTER DENNEBOOM TAXI RANK, OFFLOAD AND LOAD ALL THE WAY.

7.1.1.7. DENNEBOOM/MAMELODI EAST TAXI RANK (Origin), MARABASTAD VIA GEZINA/SOUTPAN/CHAMBELIN (Destination) - GPTSHMATA1903A2(1001MY1001IF00052045)FROM DENNEBOOM TAXI RANK, TURN RIGHT INTO TSAMAYA ROAD, PROCEED TO STORMVOEL ROAD,PROCEED TO MICHAEL BRINK, TURN LEFT INTO CHAMBERLIAN ROAD, PROCEED TURN RIGHT INTO SOUTPAN ROAD,PROCEED TO BLOED STREET, OFFLOAD ONLY, TURN RIGHT INTO JERUSALEM STREET, PROCEED AND ENTER JERUSALEM TAXI RANK, OFFLOAD AND LOAD ALL THE WAY.

RETURN ROUTE:

FROM JERUSALEM TAXI RANK, LOAD, TURN RIGHT INTO BOOM STREET, PROCEED TO DR SALVAGE, PROCEED TO SOUTPAN ROAD, PROCEED AND TURN LEFT INTO SOUTPAN, PROCEED TO STORMVOEL, PROCEED TO MASAKHANE ROAD, PROCEED AND TURN RIGHT INTO ZASM STREET, TURN RIGHT INTO MASAKHANE STREET, PROCEED AND ENTER DENNEBOOM TAXI RANK, OFFLOAD AND LOAD ALL THE WAY

7.1.1.8. DENNEBOOM/MAMELODI EAST TAXI RANK (Origin), MARABASTAD VIA GEZINA/SOUTPAN/CHAMBELIN (Destination) - GPTSHMATA1903(1001MY1001IF00052042)(A) FROM DENNEBOOM TAXI RANK, LOAD, TURN LEFT INTO TSAMAYA ROAD, PROCEED TO STORMVEOL ROAD, PROCEED TO MICHAEL BRINK STREET, TURN LEFT INTO D.F. MALAN, TURN RIGHT INTO H.F VERWOED DRIVE, PROCEED AND TURN RIGHT INTO DR SALVAGE ROAD, PROCEED TURN LEFT INTO BLOED STREET, PROCEED TURN RIGHT INTO JERUSALEM STREET, PROCEED AND ENTER JERUSALEM TAXI RANK, OFFLOAD AND LOAD ALL THE WAY.

RETURN ROUTE:

FROM JERUSALEM TAXI RANK, LOAD, PROCEED TO BOOM STREET, PROCEED AND TURN LEFT INTO DR SALVAGE STREET, PROCEED AND TURN LEFT INTO VOORTREKKER ROAD, PROCEED TURN RIGHT INTO FREDERIKA STREET, PROCEED AND STURN RIGHT INTO FRATES STREET, PROCED AND TURN LEFT INTO MICHAEL BRIK, PROCEED TO STORMVOEL ROAD, PROCEED AND TURN RIGHT INTO MASAKHANE ROAD, PROCEED AND TURN RIGHT INTO ZASM STREET, TURN RIGHT INTO MASAKHANE STREET, PROCEED AND ENTER DENNEBOOM TAXI RANK, OFFLOAD AND LOAD ALL THE WAY.

7.1.1.9. DENNEBOOM STATION MAIN TAXI RANK (Origin), PRETORIA BLOED STREET MAIN TAXI RANK (Destination) -GPTSHMATA1901(1001MY1001OL00052037)FROM DENNEBOOM/MAMELODI EAST TAXI RANK, LOAD, TURN LEFT INTO TSAMAYA ROAD,PROCEED TO WATLOO ROAD, TURN RIGHT INTO OLD PRETORIA ROAD, PROCEED INTO CHURCH STREET, PROCEED AND TURN LEFT INTO PRINSLOO STREET,TURN RIGHT INTO PRETORIUS STREET, TURN RIGHT INTO VANDER WALT STREET, PROCEED AND TURN RIGHT INTO BLOED STREET TAXI RANK, OFFLOAD AND LOAD. OFFLOAD AND LOAD ALL THE WAY.

RETURN ROUTE:

FROM BLOED STREET MAIN TAXI RANK, LOAD, TURN RIGHT INTO PRINSLOO STREET, PROCEED AND TURN LEFT INTO VERMELEUN STREET, PROCEED INTO CHURCH STREET, PROCEED TO OLD PRETORIA ROAD, PROCEED AND TURN LEFT INTO WATLOO ROAD, TURN INTO ZASM STREET, TURN INTO MASAKHANE ROAD, PROCEED AND ENTER DENNEBOOM/ MAMELODI EAST TAXI RANK, OFFLOAD AND LOAD ALL THE WAY.

7.1.1.1 DENNEBOOM\MAMELODI MAIN TAXI RANK (Origin), PRETORIA CBD (Destination) -GPTSHMATA1901A1(1001MY1001OL00052038)ALTERNATIVE 1. FROM DENNEBOOM STATION MAIN TAXI RANK, PROCEED AND JOIN PRETORIUS STREET, COLBAYN, PROCEED AND TURN LEFT INTO HEMILTON ROAD, TURN RIGHT IN EASLYN STREET, PROCEED TO SUNNYSIDE, JOIN SKINNER STREET, TURN RIGHT VAN DER WALT STRET, PROCEED INTO BLOED STREET, PROCEED TO BLOED STREET MAIN TAXI RANK, OFFLOAD ONLY,

RETURN ROUTE:

FROM BLOED STREET MAIN TAXI RANK, TURN RIGHT INTO BOOM STREET, TURN RIGHT INTO PRINSLOO STREET, LOAD, PROCEED AND TURN LEFT INTO SCHOEMAN STREET, PROCEED STRAIGHT INTO N4 EAST, TURN LEFT INTO WATERMEYER STREET, PROCEED STRAIGHT INTO WATLOO ROAD, PROCEED AND TURN LEFT INTO ZASM STREET, PROCEED AND TURN RIGHT INTO MASAKHANE STREET, PROCEED AND ENTER DENNEBOOM STATION MAIN TAXI RANK. OFFLOAD AND LOAD.

7.1.1.1 DENNEBOOM STATION MAIN TAXI RANK (Origin), BOSMAN STATION TAXI RANK (Destination) -

GPTSHMATA1902(1001MY1001K100052041)FROM DENNEBOOM STATION MAIN TAXI RANK, LOAD, PROCEED STRAIGHT INTO MASAKHANE ROAD, PROCEED STRAIGHT INTO WATLOO ROAD, PROCEED STRAIGHT INTO WATERMEYER ROAD, PROCEED AND TURN RIGHT INTO N4 WEST, PROCEED STRAIGHT INTO PRETORIUS STREET, PROCEED AND TURN LEFT INTO GORDON ROAD, LOAD AND OFFLOAD, PROCEED AND TURN RIGHT INTO DUNCAN STREET, OFFLOAD ONLY, PROCEED AND TURN RIGHT INTO LYNWOOD ROAD, LOAD AND OFFLOAD, PROCEED AND TURN RIGHT INTO PARK STREET, OFFLOAD, PROCEED AND TURN RIGHT INTO PARK STREET, OFFLOAD, PROCEED AND TURN RIGHT INTO STADIUM, PROCEED AND TURN LEFT INTO ANDRIES STREET OFFLOAD PROCEED AND TURN RIGHT INTO BOSMAN STATION MAIN TAXI RANK, LOAD AND OFFLOAD.

RETURN USING SAME ROUTE:

7.1.1.1 DENNEBOOM STATION MAIN TAXI RANK (Origin), SANDS\MASEKO TEMPORARY ALLOCATED TAXI RANK (Destination) - GPTSHMATA1913(1001MY138EEQ00052086)FROM DENNEBOOM STATION MAIN TAXI RANK .TURN RIGHT INTO TSAMAYA ROAD PROCEED AND TURN LEFT INTO DR REBEIRO DRIVE, TURN RIGHT INTO SHABANGU STREET, AND PROCEED PASS MASEKO SHOPPING CENTRE, PROCEED AND JOIN TSOMO STREET, TURN LEFT INTO SIBANDA STREET, DROP OFF AND LOAD PROCEED TO WATERKLOOF STREET.THEN JOIN TSAMAYA ROAD, DROP OFF AND LOAD, THE PROCEED TO DENNEBOOM STATION MAIN TAXI RANK,

RETURN BACK USING THE SAME ROUTES.

7.1.1.1 DENNEBOOM STATION MAIN TAXI RANK (Origin), SANDS\KUBONE TEMPORARY ALLOCATED TAXI RANK (Destination) - GPTSHMATA1914(1001MY138AP600052094)FROM DENNEBOOM STATION MAIN TAXI RANK .TURN LEFT INTO TSAMAYA ROAD ,TURN RIGHT INTO MAKHUBELA STREET,DROP OFF AND LOAD ,JOIN KUBONE STREET,PROCEED INTO H.M PITJE STREET,TURN LEFT INTO TSOMO STREET DROP OFF AND LOAD,PROCEED TO BALEBOGENG CENTRE,DROP OFF AND LOAD.

RETURN BACK USING THE SAME ROUTES.

7.1.1.1 DENNEBOOM STATION MAIN TAXI RANK (Origin), NEW ROAD\B3 TEMPORARY ALLOCATED TAXI RANK (Destination) - GPTSHMATA1915(1001MY13743Y00052095)FROM DENNEBOOM STATION MAIN TAXI RANK LOAD, TURN LEFT INTO TSAMAYA ROAD, TURN RIGHT INTO MAKHUBELA STREET, DROP OFF AND LOAD, TURN LEFT INTO SHABANGU STREET, DROP OFF AND LOAD, TURN RIGHT INTO SIBANDA STREET, DROP OFF AND LOAD, PROCEED AND TURN RIGHT INTO MASEHLE STREET, DROP OFF AND LOAD, TURN RIGHT INTO KUBONE STREET, DROP OFF AND LOAD,

RETURN

FROM KUBONE STREET, PROCEED INTO MAKHUBELA STREET, DROP OFF AND LOAD, PROCEED AND TURN LEFT INTO TSAMAYA ROAD, DROP OFF AND LOAD, TURN RIGHT INTO DENNEBOOM STATION MAIN TAXI RANK.DROP OFF AND LOAD.

7.1.1.1 DENNEBOOM/MAMELODI EAST TAXI RANK (Origin), ERASMUS KLOOF TAXI RANK (Destination) -GPTSHMATA1919(1001MY10011Q00052099)FROM DENNEBOOM/MAMELODI EAST TAXI RANK LOAD, PROCEED INTO MASAKHANE ROAD, TURN LEFT INTO SIMON VER MOOTEN ROAD DROP OFF AND LOAD, PROCEED STRAIGHT AND TURN LEFT INTO LYNWOOD ROAD DROP OFF AND LOAD, TURN RIGHT INTO HANS STRYDOM ROAD DROP OFF AND LOAD, PROCEED AND TURN LEFT INTO DELFY STREET DROP OFF AND LOAD, PROCEED AND TURN RIGHT INTO RUBEN STEIN ROAD DROP OFF AND LOAD, PROCEED STRAIGHT INTO ERASMUS KLOOF TAXI RANK DROP OFF AND LOAD.

RETURN BACK THE SAME ROUTE, AND DROPPING OFF AND LOAD.

7.1.1.1 DENNEBOOM/MAMELODI EAST TAXI RANK (Origin), SILVERLAKE TEMORARY ALLOCATED TAXI RANK (Destination) - GPTSHMATA1920(1001MY1000MM00052112)FROM DENNEBOOM/MAMELODI EAST TAXI RANK LOAD, PROCEED AND JOIN MASAKHANE ROAD, PROCEED AND JOIN SIMON VER MOOTEN ROAD DROP OFF AND LOAD, PROCEED AND TURN LEFT INTO LYNWOOD ROAD DROP OFF AND LOAD, PROCEED AND PASS HANSDRIJDOM ROAD, PROCEED STRAIGHT INTO SILVERLAKE TEMPORARY ALLOCATED TAXI RANK DROP OFF AND LOAD.

RETURN

FROM SILVERLAKE TEMPORARY ALLOCATED TAXI RANK LOAD, PROCEED AND JOIN LYNWOOD ROAD, PROCEED STRAIGHT AND TURN RIGHT INTO SIMON VER MOOTEN ROAD DROP OFF AND LOAD, PROCEED AND JOIN ZASAM STREET DROP OFF AND LOAD, PROCEED AND TURN RIGHT INTO MASAKHANE ROAD, PROCEED INTO DENNEBOOM/MAMELODI EAST TAXI RANK. 7.1.1.1 DENNEBOOM/MAMELODI EAST TAXI RANK (Origin), WATERKLOOF VIA HYPERAMA (INFORMALTAXI RANK) (Destination) - GPTSHMATA1917(1001MY1205O400052097)FROM DENNEBOOM/MAMELODI EAST TAXI RANK LOAD, PROCEED INTO MASAKHANE ROAD, DROP OFF AND LOAD PROCEED AND JOIN WATLOO ROAD, DROP OFF AND LOAD, PROCEED AND JOIN WATER MEYER STREET, DROP OFF AND LOAD, TURN LEFT INTO GLENWOOD ROAD, DROP OFF AND LOAD PROCEED AND TURN RIGHT INTO INGERSOL ROAD DROP OFF AND LOAD, PROCEED AND JOIN LOIS AVENUE DROP OFF AND LOAD, PROCEED STRAIGHT AND TURN RIGHT INTO HYPERAMA SHOPPING CENTRE DROP OFF AND LOAD.

RETURN BACK THE SAME ROUTE TO DENNEBOOM/ MAMELODI EAST TAXI RANK DROP OFF AND LOAD.

7.1.1.1 DENNEBOOM/MAMELODI EAST TAXI RANK (Origin), WATERKLOOF VIA LYNWOOD ROAD (BROOKLYN SHOPPING CENTRE) (Destination) - GPTSHMATA1918(1001MY1205O400052098)FROM DENNEBOOM/MAMELODI EAST TAXI RANK LOAD, PROCEED INTO MASAKHANE ROAD, PROCEED AND JOIN WATLOO ROAD, PROCEED AND JOIN WATLOO ROAD, PROCEED AND JOIN WATLOO ROAD, PROCEED AND JOIN WATER MEYER ROAD DROP OFF AND LOAD, PROCEED AND JOIN LYNBURG STREET DROP OFF AND LOAD, PROCEED AND LOAD, PROCEED AND LOAD, TURN RIGHT INTO LYNWOOD ROAD DROP OFF AND LOAD, PROCEED STRAIGHT AND TURN LEFT INTO DUNCAN ROAD DROP OFF AND LOAD, TURN LEFT INTO CROWN STREET DROP OFF AND LOAD, PROCEED AND TURN RIGHT INTO BROOKLYN SHOPPING CENTRE DROP OFF AND LOAD.

RETURN BACK THE SAME ROUTE, DROP OFF AND LOAD.

- 7.1.1.1 DENNEBOOM STATION MAIN TAXI RANK (Origin), MAHUBE\EXT10\EXT17 TEMPORARY ALLOCATED TAXI RANK (Destination) GPTSHMATA1912(1001MY1000NP00052081)FROM DENNEBOOM STATION MAIN TAXI RANK .TURN RIGHT INTO TSAMAYA ROAD PROCEED AND TURN RIGHT INTO MALULEKE STREET, JOIN HANS STRYDOM,TURN LEFT IN TSAMAYA ROAD PROCEED AND TURN LEFT INTO DENNEBOOM STATION MAIN TAXI RANK.
- 7.1.1.2 DENNEBOOM STATION MAIN TAXI RANK (Origin), PHASE 5\RDP\LUSAKA\EXT1\EXT 5 TEMPORARY ALLOACTED TAXI RANK (Destination) - GPTSHMATA1911(1001MY1205RN00052079)FROM DENNEBOOM STATION MAIN TAXI RANK .TURN RIGHT INTO TSAMAYA ROAD PROCEED AND TURN RIGHT INTO SHILOBANE STREET DROP OFF AND LOAD,PROCEED TURN LEFT INTO HANS STRYDOM ROAD,PROCEED AND TURN RIGHT INTO HECTOR PIETERSON DRIVE DROP OFF AND LOAD.

RETURN BACK USING THE SAME ROUTES.

- 7.1.1.2 DENNEBOOM STATION MAIN TAXI RANK (Origin), LION BRIDGE\MOTIMALENYORA\EXT 4 TEMPORARY ALLOCATED TAXI RANK (Destination) - GPTSHMATA1910(1001MY1001MY00052076)FROM DENNEBOOM STATION MAIN TAXI RANK .TURN RIGHT INTO TSAMAYA ROAD PROCEED AND TURN RIGHT INTO PHIRI STREET PROCEED TURN LEFT INTO HINTER LAND DRIVE PROCEED AND TURN LEFT INTO BROADWAY DRIVE ,PROCEED AND JOIN PHATUDI STREET,PROCEED TURN LEFT INTO TSAMAYA ROAD ,PROCEED NAD TURN LEFT INTO THE DENNEBOOM MAIN TAXI RANK.DROP OFF AND LOAD.
- 7.1.1.2 NELLMAPIUS MAIN TAXI RANK (Origin), PRETORIA BLOED STREET MAIN TAXI RANK (Destination) -GPTSHMATA1907(1000PN10010L00052072)FROM NELLMIPIUS TAXI RANK, LOAD, PROCEED INTO ALWYN STREET, TURN RIGHT INTO OLD PRETORIA ROAD, PROCEED AND TURN LEFT INTO WATERMEYER ROAD, PROCEED AND TURN RIGHT INTO N4 WEST, PROCEED TO PRETORIA STREET, PROCEED AND TURN RIGHT INTO BEATRICE STREET, PROCEEDAND TURN LEFT INTO DR SALVAGE ROAD, PROCEED TO BLOED STREET, OFFLOAD AND LOAD ALL THE WAY.

RETURN ROUTE:

FROM BLOED STREET, LOAD, TURN RIGHT INTO BOOM STREET, PROCEED AND TURN RIGHT INTO PRINSLOO STREET, PROCEED AND TURN RIGHT INOT PRINSLOO STREET, PROCEED AND TURN LEFT INTO WATERMEYER ROAD, PROCEED AND TURN RIGHT INTO PRETORIA ROAD, PROCEED AND TURN LEFT INTO ALWYN STREET, PROCEED AND ENTER NELLMAPIUS TAXI RANK, OFFLOAD AND LOAD ALL THE WAY.

7.1.1.2 NELLMAPIUS MAIN TAXI RANK (Origin), PRETORIA BLOED STREET MAIN TAXI RANK (Destination) -GPTSHMATA1907A1(1000PN10010L00052073)FROM NELLMIPIUS TAXI RANK, LOAD, PROCEED ALWYN STREET, TURN RIGHT INTO OLD PRETORIA ROAD, PROCEED TRURN RIGHT INTO SILVERTON OAKLAND ROAD, PROCEED TO STORMVOEL ROAD, PROCEED TO MICHAEL BRINK ROAD, PROCEED AND TURN LEFT INTO H.F. VERWOED DRIVE, PROCEED AND TURN RIGHT INTO DOCTOR SAVAGE ROAD, PROCEDD TO BLOED STREET RANK OFFLOAD AND LOAD ALL THE WAY.

RETURN ROUTE: FROM BLOED STREET TAXI RANK, TURN RIGHT INTO BOOM STREET, PROCEED TO DR SALVAGE ROAD, TURN

LEFT INOT VOORTREKKER ROAD, PROCEED TURN RIGHT INTO FREDERIKA STREET, PROCEED AND TURN RIGHT INTO FRATES DRIVE, TURN LEFT INTO MICHAEL BRINK STREET, PROCEED TO STORMVOEL ROAD, PROCEED AND TURN RIGHT INTO SILVERTON AUCKLAND ROAD, PROCEED AND TURN RIGHT INTO PRETORIA ROAD, PROCEED AND TURN LEFT INTO ALWYN ROAD, PROCEED AND ENTER NELLMAPIUS TAXI RANK, OFFLOAD AND LOAD ALL THE WAY.

7.1.1.2 DENNEBOOM STATION MAIN TAXI RANK (Origin), BUFFERZONE/IKAGENG/PHOMOLONG/MAMELODI EXTENSION 6 TEMPORARY ALLOCATED TAXI RANK (Destination) -GPTSHMATA1908(1001MY1000GX00052074)FROM DENNEBOOM STATION MAIN TAXI RANK, LOAD, TURN RIGHT INTO TSAMAYA ROAD PROCEED INTO SERAPENG STREET, PASS MAMELODI DAY HOSPITAL PROCEED ,TURN LEFT INTO MOTIMALENYORA STREET, DROP OFF AND LOAD,PROCEED AND TURN RIGHT INTO POLOMETSI STREET, DROP OFF AND LOAD,TURN RIGHT INTO MOLOKOLOKO STREET DROP OFF AND LOAD,PROCEED TURN RIGHT INTO HINTER LAND DRIVE,PROCEED AND PASS HANS STRYDOM ROAD, DROP OFF AND LOAD,PROCEED AND CHANGE INTO MOHWELERENG STREET PROCEED UP TO HANS STRYDOM ROAD DROP OFF AND LOAD.

RETURN BACK USING THE SAME ROUTES LOAD.

7.1.1.2 DENNEBOOM STATION MAIN TAXI RANK (Origin), SHELL GARAGE\PHOMOLONG\EXT 6 TEMPORARY ALLOCATED TAXI RANK (Destination) - GPTSHMATA1909(1001MY1000GX00052075)FROM DENNEBOOM STATION MAIN TAXI RANK, LOAD, TURN RIGHT INTO TSAMAYA ROAD PROCEED AND TURN RIGHT INTO HINTER LAND DRIVE PROCEED AND PASS HANS STRYDOM ROAD, DROP OFF AND LOAD,PROCEED AND CHANGE INTO MOHWELERENG STREET PROCEED UP TO HANS STRYDOM ROAD DROP OFF AND LOAD.

RETURN1:

FROM MAHWELERENG TURN LEFT INTO HANS STRYDOM ROAD, PROCEED TURN RIGHT INTO HINTER LAND DRIVE, PROCEED TURN LEFT INTO TSAMAYA ROAD PROCEED TURN LEFT INTO DENNEBOOM MAIN TAXI RANK, DROP OFF AND LOAD.

7.1.1.2 DENNEBOOM STATION MAIN TAXI RANK (Origin), NELLMAPIUS\EXT1,2,3,4 (Destination) -GPTSHMATA1916(1001MY1001PO00052312)FROM DENNEBOOM STATION MAIN TAXI RANK .TURN LEFT INTO MASAKHANE ROAD,JOIN SIMON VERMOOTEN ROAD,DROP OFF AND LOAD,TURN LEFT INTO PRETORIA ROAD,TURN LEFT INTO LOV DRIVE AVENUE INTO NELLMAPIUS. DROP OFF AND LOAD.

RETURN BACK THE SAME ROUTES.

- 7.1.1.2 DENNEBOOM/MAMELODI EAST TAXI RANK (Origin), Cullinan (Oak Ave & R513) (Destination) -GPTSH(MATA)1930(1001QA1000Q210120460)FROM DENNEBOOM/ MAMELODI EAST TAXI RANK LOAD, TURN RIGHT INTO TSAMAYA ROAD, PROCEED AND TURN LEFT INTO BAVIAAN ROAD, PROCEED AND RIGHT INTO CULLINAN ROAD, PROCEED STRAIGHT INTO CULLINAN SHOPPING CENTRE DROP OFF AND LOAD, AND RETURN BACK SAME ROUTE TO DENNEBOOM /MAMELODI EAST TAXI RANK.
- 7.1.1.2 DENNEBOOM/MAMELODI EAST TAXI RANK (Origin), CENTURION TAXI RANK (Destination) -GPTSHMATA1926(1001MY1001KT00052120)FROM DENNEBOOM/MAMELODI EAST MAIN TAXI RANK, LOAD, PROCEED INTO MASAKHANE ROAD, PROCEED INTO WATLOO ROAD, PROCEED INTO WATERMEYER ROAD, PROCEED AND TURN RIGHT INTO N4 WEST, PROCEED ANDD TURN LEFT INTO N1 SOUTH, PROCEED AND OFFRAMP LEFT INTO JOHN VOSTER DRIVE, PROCEED AND TURN RIGHT INTO LENCHEN AVENUE, TURN LEFT INTO SOUTH STREET, TURN LEFT INTO CENTURION MAIN TAXI RANK, OFFLOAD AND LOAD.

RETURN TRIP.

FROM CENTURION MAIN TAXI RANK, LOAD, TURN RIGHT INTO SOUTH STREET, PROCEED AND TURN RIGHT INTO HEUEEL STREET, PROCEED AND TURN LEFT INTO JOHN VOSTER DRIVE, PROCEED AND TURN LEFT INTO N1 NORTH, PROCEED AND TURN LEFT INTO N4 EAST, PROCEED AND TURN LEFT INTO WATERMEYER ROAD, PROCEED AINTO WATLOO ROAD, TURN LEFT INTO ZASM STREET, PROCEED AND TURN RIGHT INTO MASAKHANE ROAD, PROCEED AND ENTER DENNEBOOM STATION MAIN TAXI RANK, OFFLOAD AND LOAD,

7.1.1.2 DENNEBOOM/MAMELODI EAST TAXI RANK (Origin), HAMMANSKRAAL/KOPANONG MAIN TAXI RANK (Destination) - GPTSHMATA1928(1001MY1001N100052122)FROM DENNEBOOM STATION MAIN TAXI RANK, LOAD, TURN LEFT INTO TSAMAYA ROAD, PROCEED STRAIGHT INTO STORMVOEL STREET, PROCEED AND TURN RIGHT INTO N1 NORTH, PROCEED TURN LEFT AT WALLMANSTHAL OFF RAMP, TURN RIGHT INTO R101 NORTH, PROCEED AND CROSS DOUGLAS ROAD, PROCEED AND TURN LEFT INTO HAMMANSKRAAL/KOPANONG MAIN TAXI RANK. FROM HAMMANSKRAAL KOPANONG MAIN TAXI RANK, LOAD, TURN RIGHT INTO HERMAN STREET, TURN RIGHT INTO R101, TURN LEFT TOWARDS WALLMANSTHAL ROAD, PROCEED AND TURN RIGHT INTO N1 SOUTH, PROCEED AND TURN LEFT INTO STORMVOEL/MAMELODI OFF RAMP, PROCEED AND TURN LEFT STORMVOEL ROAD, PROCEED AND TURN RIGHT INTO MASAKHANE ROAD, TURN RIGHT INTO ZASM STREET, PROCEE INTO DENNEBOOM MAIN TAXI RANK. OFFLOAD AND LOAD

7.1.1.3 DENNEBOOM/MAMELODI EAST TAXI RANK (Origin), WONDERBOOM STATION/WONDERPARK/ROSSLYN (Destination) - GPTSHMATA1931(1001MY1000N800052124)FROM DENNEBOOM/MAMELODI EAST TAXI RANK LOAD, INTO TSAMAYA ROAD PROCEED AND JOIN STORMVOEL PROCEED TURN RIGHT INTO N1 TO PIETERSBURG PROCEED TURN LEFT INTO ZAMBESI DRIVE PROCEED PASS KOLONADE, SINOVILLE PROCEED AND TURN RIGHT INTO LAVENDER ROAD, TURN LEFT INTO ONDERSTEPOORT ROAD TURN LEFT INTO M1 TO PRETORIA PROCEED UPTO WONDERBOOM STATION DROP OFF AND LOAD, TURN RIGHT INTO RACHEL DE BEER STREET PROCEED PASS THERESA PARK DROP OFF, PROCEED ON RACHEL DE BEER, PROCEED AND JOIN BRITS ROAD, CROSS OVER (R80) MABOPANE HIGHWAY TURN RIGHT INTO HEINRICH AVENUE TURN RIGHT INTO WONDERPARK SHOPPING CENTRE DROP OFF AND LOAD, FROM WONDERPARK SHOPPING CENTRE TURN LEFT INTO HEINRICH AVENUE TURN LEFT INTO BRITS ROAD PROCEED AND TURN LEFT INTO R80 MABOPANE HIGHWAY PROCEED UNTIL AT ROSSLYN OFF RAMP TURN LEFT INTO BRITS ROAD PROCEED AND JOIN ROSSLYN ROAD INTO ROSSLYN SHOPPING CENTRE DROP OFF AND LOAD,

RETURN BACK SAME ROUTE TO WONDERBOOM STATION, TURN RIGHT INTO ONDERSTEPOORT ROAD PROCEED AND TURN RIGHT INTO LAVENDER ROAD PROCEED AND TURN LEFT INTO ZAMBESI ROAD PROCEED, PASS SINOVILLE, PASS KOLONADE PROCEED AND TURN RIGHT INTO N1 SOUTH PROCEED AND TURN LEFT INTO STORNVOEL / MAMELODI OFF RAMP PROCEED AND TURN LEFT STORMVOEL ROAD TURN RIGHT INTO MASAKHANE ROAD TURN RIGHT INTO ZASM STREET, TURN RIGHT INTO DENNEBOOM STATION DROP OFF.

7.1.1.3 DENNEBOOM STATION MAIN TAXI RANK (Origin), EKANGALA TEMPORARY ALLOCATED TAXI RANK (Destination) - GPTSHMATA1929(1001MY1201D410052123)FROM DENNEBOOM STATION LOAD, TURN RIGHT INTO TSAMAYA ROAD, PROCEED AND TURN LEFT INTO BAVIAAN ROAD,PROCEED AND RIGHT INTO CULLINAN ROAD, PROCEED AND PASS CULLINAN SHOPPING CENTRE, PROCEED AND TURN LEFT INTO BRONKORSPRUIT ROAD, PROCEED AND TURN RIGHT INTO EKANGALA TAXI RANK, OFFLOAD AND LOAD.

RETURN SAME ROUTE

7.1.1.3 DENNEBOOM/MAMELODI EAST TAXI RANK (Origin), TEMBISA OAKMOOR TAXI RANK (Destination) -GPTSHMATA1932(1001MY1001MK10052126)FROM DENNEBOOM/MAMELODI EAST TAXI RANK LOAD, PROCEED AND JOIN MASAKHANE ROAD, PROCEED AND JOIN WATLOO ROAD, PROCEED AND JOIN WATER MEYER ROAD, TURN RIGHT INTO N4 WEST, PROCEED AND TURN LEFT INTO N1 SOUTH, PROCEED TURN LEFT INTO JAN SMUTS OFF RAMP (R21) PROCEED AND TURN LEFT INTO OLIFANTSFONTEIN OFF RAMP, TURN RIGHT OLD KEMPTON PARK ROAD DROP OFF, PROCEED STRAIGHT AND TURN LEFT INTO OLD KEMPTON PARK DROP OFF ROAD, TURN RIGHT INTO TEMBISA SOUTH ROAD DROP OFF, PROCEED AND TURN LEFT INTO BRIAN MAZIBUKO STREET DROP OFF, PROCEED STRAIGHT INTO TEMBISA OAKMOOR TAXI RANK DROP OFF AND LOAD.

RETURN BACK THE SAME ROUTE.

7.1.1.3 DENNEBOOM/MAMELODI EAST TAXI RANK (Origin), WONDERBOOM STATION/WONDERPARK/ROSSLYN (Destination) - GPTSHMATA1931A1(1001MY1000N900052125)FROM DENNEBOOM/MAMELODI EAST TAXI RANK LOAD, INTO TSAMAYA ROAD PROCEED AND JOIN STORMVOEL PROCEED TURN RIGHT INTO N1 TO PIETERSBURG PROCEED TURN LEFT INTO ZAMBESI DRIVE PROCEED PASS KOLONADE, SINOVILLE PROCEED AND TURN RIGHT INTO LAVENDER ROAD, TURN LEFT INTO ONDERSTEPOORT, PROCEED AND PASS AKASIA, PROCEED AND JOIN BRITS ROAD PROCEED AND JOIN ROSSELYN ROAD, PROCEED STRAIGHT INTO ROSSLYN TAXI RANK DROP OFF AND LOAD.

RETURN BACK THE SAME ROUTE. DROP OFF AND LOAD.

7.1.1.3 DENNEBOOM/MAMELODI EAST TAXI RANK (Origin), TEMBISA OAKMOOR TAXI RANK (Destination) -GPTSHMATA1932A1(1001MY1001MK10052127)FROM DENNEBOOM/MAMELODI EAST TAXI RANK LOAD, PROCEED AND JOIN MASAKHANE ROAD, PROCEED AND JOIN WATLOO ROAD, PROCEED AND JOIN WATER MEYER ROAD, TURN RIGHT INTO N4 WEST, PROCEED AND TURN LEFT INTO N1 SOUTH, PROCEED TURN LEFT INTO BOTHA AVENUE, DROP OFF AT IRENE STATION, PROCEED AND JOIN IRENE ROAD, PROCEED STRAIGHT UNTIL AT OLIFANTS FONTEIN ROAD DROP OFF, PROCEED AND PASS TEMBISA HOSPITAL DROP OFF, PROCEED AND JOIN BRIAN MAZIBUKO STREET, PROCEED STRAIGHT INTO TEMBISA OAKMOOR TAXI RANK

DROP OFF AND LOAD.

RETURN BACK THE SAME ROUTE.

7.1.1.3 DENNEBOOM/MAMELODI EAST TAXI RANK (Origin), ONBEKEND/WELBEKEND TEMPORARY ALLOCATED TAXI RANK (Destination) - GPTSHMATA1924(1001MY1205UD00052118)FROM DENNEBOOM/MAMELODI EAST TAXI RANK LOAD, PROCEED AND JOIN MASAKHANE ROAD, PROCEED AND JOIN SIMON VER MOOTEN ROAD DROP OFF AND LOAD, PROCEED AND TURN LEFT INTO LYWOOD ROAD DROP OFF AND LOAD, PROCEED AND TURN RIGHT INTO HANS STRYDOM ROAD DROP OFF AND LOAD, PROCEED AND TURN LEFT INTO GARSFONTEIN ROAD DROP OFF AND LOAD, PROCEED AND PASS PRETORIA EAST HOSPITAL DROP OFF AND LOAD, PASS WOODLANDS BOULEVARD, MOOIKLOOF, RIETFONTIEN, GROOTFONTEIN, TIERPOORT, PROCEED AND TURN LEFT INTO R25 TO BRONKHORSPRUIT, PROCEED AND TURN LEFT INTO M6(LYNWOOD ROAD) DROP OFF AND LOAD.

RETURN BACK THE SAME ROUTE, DROP OFF AND LOAD.

7.1.1.3 DENNEBOOM/MAMELODI EAST TAXI RANK (Origin), BROOKLYN TAXI RANK (Destination) -GPTSHMATA1925(1001MY1000L300052119)FROM DENNEBOOM/MAMELODI EAST TAXI RANK LOAD, PROCEED AND JOIN MASAKHANE ROAD, PROCEED AND JOIN SIMON VER MOOTEN ROAD DROP OFF AND LOAD, PROCEED AND TURN RIGHT INTO N4, TO PRETORIA, PROCEED AND TURN LEFT INTO GORDON ROAD DROP OFF AND LOAD, PROCEED AND JOIN DUNCAN ROAD DROP OFF AND LOAD, PROCEED UPTO BROOKLYN SHOPPING CENTRE TAXI RANK DROP OFF AND LOAD.

RETURN ROUTE:

FROM BROOKLYN SHOPPING CENTRE TAXI RANK LOAD, PROCEED INTO DUNCAN STREET, PROCEED AND TURN RIGHT INTO LYNWOOD ROAD DROP OFF AND LOAD, PROCEED AND TURN LEFT INTO LYNBURN ROAD DROP OFF AND LOAD, PROCEED TURN RIGHT INTO WATER MEYER STREET DROP OFF AND LOAD, PROCEED AND JOIN WATLOO ROAD, TURN LEFT INTO ZASM ROAD, PROCEED STRAIGHT INTO DENNEBOOM/MAMELODI EAST TAXI RANK.

7.1.1.3 DENNEBOOM/MAMELODI EAST TAXI RANK (Origin), MIDRAND/ALEXANDRA/SANDTON CITY (Destination) -GPTSHMATA1927(1001MY1001KO10052121)FROM DENNEBOOM/MAMELODI EAST MAIN TAXI RANK, LOAD, PROCEED INTO MASAKHANE ROAD, PROCEED INTO WATLOO ROAD, PROCEED STRAIGHT INTO WATERMEYER ROAD, PROCEED AND TURN RIGHT INTO N4 WEST, PROCEED AND TURN LEFT N1 SOUTH, PROCEED AND PASS CENTURION, PROCEED TURN LEFT INTO OLD JOHANNESBURG ROAD, PROCEED AND TURN RIGHT INTO BRAKFONTEIN ROAD, PROCEED AND TURN LEFT INTO OLD JOHANNESBURG ROAD, PROCEED AND TURN RIGHT INTO R562 WEST, TURN LEFT INTO NOORDWYK LEYER ROAD, PLROCEED AND TURN LEFT INTO VODACOM BOULEVARD, OFFLOAD ONLY, TURN BACK INTO BOULEVARD ROAD, PROCEED AND TURN LEFT INTO NOORDWYK LEYER ROAD, PROCEED AND TURN LEFT INTO NEW ROAD AVENUE PROCEED AND TURN RIGHT INTO OLD PRETORIA MAIN ROAD, PROCEED AND TURN LEFT INTO SUID STREET, PROCEED INTO MIDRAND TAXI RANK, OFFLOAD ONLY, TURN RIGHT INTO SUID STREET, TURN LEFT INTO OLD PRETORIA MAIN ROAD, PROCEED AND TURN RIGHT INTO ALLENDALE ROAD, TURN LEFT MI SOUTH, PROCEED AND OFFRAMP LEFT INTO WOODMEAD ROAD, PROCEED AND TURN LEFT INTO WOODMEAD DRIVE, PROCEED AND TURN RIGHT INTO PRETORIA MAIN ROAD, PROCEED AND TURN LEFT INTO WATT AVENUE, PROCEED AND TURN LEFT INTO THIRD AVENUE, PROCEED INTO ALEXANDER MAIN TAXI RANK, OFFLOAD ONLY, PROCEED AND TURN RIGHT INTO THIRD AVENUE, PROCEED AND TURN LEFT INTO OLD PRETORIA MAIN ROAD, PROCEED AND TURN RIGHT INTO M85 (ARTRIGHT DRIVE), PROCEED AND TURN LEFT INTO KATHERINE AVENUE, TURN RIGHT SANDTON CITY MAIN TAXI RANK, OFFLOAD AND LOAD.

RETURN BACK USING SAME ROUTE.

7.1.1.3 DENNEBOOM/MAMELODI EAST TAXI RANK (Origin), ELARDUSPARK VIA MORELETA PARK TEMPORARY ALLOCATED TAXI RANK (Destination) - GPTSHMATA1922(1001MY1205MT00052115)FROM DENNEBOOM/MAMELODI EAST TAXI RANK LOAD, PROCEED AND JOIN MASAKHANE ROAD, PROCEED AND JOIN WATLOO ROAD, PROCEED AND JOIN WATER MEYER STREET DROP OFF AND LOAD, PROCEED AND TURN RIGHT INTO CUSSONIA STREET DROP OFF AND LOAD, PROCEED AND TURN LEFT INTO MEIRING NAUDE STREET DROP OFF AND LOAD, PROCEED AND CROSS LYNWOOD ROAD, PROCEED STRAIGHT INTO N1 SOUTH, PROCEED STRIAGHT AND TURN LEFT INTO DELMAS OFF RAMP, TURN RIGHT INTO ELARDUS PARK SHOPPING CENTRE DROP OFF AND LOAD.

RETURN BACK THE SAME ROUTE, DROP OFF AND LOAD.

7.1.1.3 DENNEBOOM/MAMELODI EAST TAXI RANK (Origin), WOODLOANDS/MORELETA EAST TEMPORARY ALLOCATED TAXI RANK (Destination) - GPTSHMATA1923(1001MY1205MW00052116)FROM DENNEBOOM/MAMELODI EAST TAXI RANK LOAD, PROCEED AND JOIN MASAKHANE ROAD, TURN LEFT INTO SIMON VER MOOTEN ROAD DROP OFF AND LOAD, PROCEED AND TURN LEFT INTO OLD PRETORIA ROAD DROP OFF AND LOAD,

PROCEED TURN RIGHT INTO LIBERTAS ROAD DROP OFF AND LOAD, PROCEED TURN LEFT INTO STELLENBERG AVENUE DROP OFF AND LOAD, PROCEED AND TURN RIGHT INTO HANS STRYDOM ROAD DROP OFF AND LOAD, PROCEED AND TURN LEFT INTO OLYMPUS DRIVE DROP OFF AND LOAD, PROCEED AND JOIN DEVILLE BOIS MARVIL DRIVE DROP OFF AND LOAD, PROCEED AND PASS WOOD LANDS BOULEVARD AND GOLF COURT DROP OFF AND LOAD, PROCEED STRAIGHT UPTO OLIVEWOOD CENTRE DROP OFF AND LOAD, PROCEED STRAIGHT UPTO ELARDUS PARK SHOPPING CENTRE DROP OFF AND LOAD.

RETURN BACK THE SAME ROUTE, DROP OFF AND LOAD.

7.1.1.4 DENNEBOOM/MAMELODI EAST TAXI RANK (Origin), CONSTANTIA PARK TEMPORARY ALLOCATED TAXI RANK (Destination) - GPTSHMATA1921(1001MY1205OE00052114)FROM DENNEBOOM/MAMELODI EAST TAXI RANK LOAD, PROCEED AND JOIN MASAKHANE ROAD, PROCEED AND JOIN SIMON VER MOOTEN ROAD DROP OFF AND LOAD, PROCEED AND TURN RIGHT INTO LYNWOOD ROAD DROP OFF AND LOAD, PROCEED AND TURN LEFT INTO GENERAL LOUIS BOTHA AVENUE DROP OFF AND LOAD, PROCEED STRAIGHT AND TURN LEFT INTO ATTER BURY ROAD DROP OFF AND LOAD, PROCEED TURN RIGHT INTO WINDSOR DRIVE DROP OFF AND LOAD, PROCEED AND TURN RIGHT INTO JAQUELINE STREET DROP OFF AND LOAD, PROCEED TURN LEFT INTO SERENE STREET DROP OFF AND LOAD, PROCEED AND TURN LEFT INTO SERENE STREET DROP OFF AND LOAD, PROCEED AND TURN LEFT INTO ISIE SMUTS STREET DROP OFF AND LOAD, PROCEED AND TURN LEFT INTO DUVERNOY STREET DROP OFF AND LOAD, PROCEED STRAIGHT INTO CONSTANTIA PARK TEMPORARY ALLOCATED TAXI RANK DROP OFF AND LOAD.

RETURN BACK THE SAME ROUTE, DROP OFF AND LOAD.

7.1.1.4 DENNEBOOM/MAMELODI EAST TAXI RANK (Origin), SILVERLAKE TEMORARY ALLOCATED TAXI RANK (Destination) - GPTSHMATA1920A1(1001MY1000MM00052113)FROM DENNEBOOM/MAMELODI EAST TAXI RANK LOAD, PROCEED INTO MASAKHANE ROAD, PROCEED AND JOIN SIMON VER MOOTEN ROAD DROP OFF AND LOAD, PROCEED AND TURN LEFT INTO OLD PRETORIA ROAD DROP OFF AND LOAD, PROCEED AND TURN RIGHT INTO LIBERTAS ROAD DROP OFF AND LOAD, PROCEED AND TURN LEFT INTO STELLENBERG ROAD DROP OFF AND LOAD, PROCEED AND PASS HANSDRIJDOM ROAD, PROCEED INTO TRADE CENTRE DROP OFF AND LOAD.

RETURN BACK THE SAME ROUTE, DROP OFF AND LOAD.

- 7.1.1.4 DENNEBOOM STATION MAIN TAXI RANK (Origin), Ga-Kgapane (Duiwelskloof) (Destination) -GPTSH(MATA)1939(1001MY1208Q810278267)DENNEBOOM /MAMELODI EAST TAXI RANK. GA-KGAPANE MAIN TAXI RANK FROM DENNEBOOM/MAMELODI EAST TAXI RANK, LOAD, TURN LEFT INTO TSAMAYA ROAD, PROCEED STRAIGHT AND JOIN STORMVOEL ROAD, TURN RIGHT INTO N1 NORTH, OFFRAMP INTO TZANEEN ROAD, PROCEED AND PASS PIETERSBURG, TURN RIGHT INTO SOLOMON DALE ROAD, PROCEED AND PASS MOEKETSI RAILWAY STATION, JOIN DUIWELKLOOF ROAD, TURN LEFT INTO MODJADJI DRIVE , TURN LEFT INTO GA-KGAPANE MAIN TAXI RANK. OFF-LOAD AND LOAD. RETURN BACK SAME ROUTE TO DENNEBOOM /MAMELODI EAST TAXI RANK.
- 7.1.1.4 DENNEBOOM STATION MAIN TAXI RANK (Origin), DENNILTON MAIN TAXI RANK* (Destination) -GPSTH(MATA)1933 (1001MY10020G00170533)FROM DENNEBOOM/ MAMELODI EAST TAXI RANK LOAD, TURN RIGHT INTO TSAMAYA ROAD, PROCEED AND TURN LEFT INTO BAVIAAN ROAD, PROCEED STRAIGHT AND JOIN MOLOTO, PROCEED AND PASS MOLOTO VILLAGE, PROCEED AND TURN LEFT INTO KWAMHLANGA TAXI RANK, OFF LOAD AND RETURN BACK TO MOLOTO ROAD, PROCEED AND TURN RIGHT INTO DENNILTON ROAD, PROCEED AND OFFF LOAD AT MOTHETSI SHOPPING CENTER, PHILADELPHIA HOSPITAL, TURN RIGHT INTO VERINA ROAD, TURN LEFT INTO DENNILTON TAXI RANK, OFFLOAD AND LOAD.

RETURN BACK SAME ROUTE TO DENNEBOOM /MAMELODI EAST TAXI RANK.

7.1.1.4 DENNEBOOM\MAMELODI MAIN TAXI RANK (Origin), CENTURION TAXI RANK (Destination) -GPTSH(MATA)1935(1001P91001KT00170561)ALTERNATIVE: From N1 turn left into Rigel Avenue, turn right into Rigel Avenue proceed straight and turn left into Nepture street proceed and turn left into Orion street and turn right into Muskejaad street proceed turn right into Cliff street proceed into Skilpal street proceed and turn left into Elephant street proceed and turn left into Cliff street.

Proceed and off rand into Delmas Road turn right into Hans strydom proceed and join M10 Sunderland Ridge turn left into Kruger Avenue turn right into Hofmeyer turn left into Botha Avenue proceed and turn right into M19 Cantonment Road.

Proceed and join Rabie proceed and turn left into Jean Avenue proceed and turn right into Hendrick Verwoed Avenue. Proceed and turn left into Embarkment road proceed and turn right into Gordon Hood and turn left into Heuwel Avenue proceed and turn right into Mike Crawford street proceed into Centurion taxi rank. RETURN ROUTE FROM CENTURION TO MAMELODI

Nellmapius to John Voster.

From Centurion main taxi rank proceed and turn right into South street proceed and turn right into Heuwel street proceed and turn left into John Voster proceed and turn left into Nellmapius road proceed straight pass R21 proceed and turn left into Delmas Road proceed and turn right into N1 north proceed and join N4 proceed and turn left into Water Meyer

proceed and join Watloo Road proceed and turn right into Tsamaya Road, proceed and turn right into Denneboom main taxi rank.

7.1.1.4 Silverton (Old Pretoria Rd) (Origin), EASTLYN PLAZA MAIN TAXI RANK (Destination) -GPTSH(MATA)1936(1000PH1001TZ00170565)From Silverton station on Moreleta street proceed straight towards west turn right into Dykor street proceed straight, turn left into Stormvoel street proceed straight turn right into Malgas road and turn left into East Lynn taxi rank. Drop off and load all the way. B. From Silverton station on Moreleta street towards west proceed straight turn right into Cresswell street proceed turn left into koedoespoort street proceed straight into Baviaanspoort road and turn left into Malgas street and turn left into East Lynn taxi tank. Drop off and load all the way. 7.1.1.4 Silverton (Old Pretoria Rd) (Origin), Silverton (Old Pretoria Rd) (Destination) -GPTSH(MATA)1937(1000PH1000PH00170570)FROM SILVERTON RAILWAY STATION TO AROUND SILVERTON AREA From Silverton station on Moreleta street towards west proceed straight turn left into Cresswell street proceed turn right into Pretoria Road proceed straight turn left into Cussonia street proceed straight turn left into Onida street proceed join Fakkel street proceed straight turn left into Moreleta street to Silverton station load and off load. Drop off and load all the way. B. From Silverton station on Moreleta street toward west into Dykor street proceed straight turn left into Pretoria street proceed and turn right into Fakkel street proceed and turn left into President street proceed straight turn left into Van wyk street proceed straight turn left into Jansmyn street proceed and turn right into Fountain street proceed turn left into Moreleta street. Proceed up to Silverton station informal taxi rank, drop off and load all the way. 7.1.1.4 DENNEBOOM\MAMELODI MAIN TAXI RANK (Origin), DE LA REY (Lyttleton Manor) (Destination) -GPTSH(MATA)1938(1001P91372YD00170574)ALTERNATIVE From Denneboom - Simon Ver Mooten turn left proceed - drop and load on corner Hans Strydom (M10) and R104 (Bronkhorstpruit) proceed straight drop and load into Mooiplaas A.H. proceed into Pienaarspoort A.H. area drop and load proceed and turn right on R515 (R25) Kempton park. Proceed into Bapsfontein A.H. Road. Proceed drop & load in Donkerhoek A.H. area proceed drop/load in Boschkop A.H. area proceed drop/load in Kanana informal settlement area. Proceed and turn left into R25 drop/load on Rietfontein A.H. area proceed drop/load in Dorstfontein A.H. area proceed drop/load in Vaalbank A.H. area. Proceed and turn left into Dela Ray street proceed turn right into Lamhan street informal taxi rank. Return the same route drop off and load all the way. RETURN ROUTE From Onbekend informal taxi rank proceed straight on R25 Bronkhorstpruit Road proceed and pass corner M6 and R25 informal taxi rank proceed on R25 north and turn left into R515 (R25) proceed and turn left into R104 proceed and turn right into Hans Strydom proceed into Mamelodi East taxi rank drop off and load all the way. 7.1.1.4 DENNEBOOM/MAMELODI EAST TAXI RANK (Origin), SOSHANGUVE (SOSHANGUVE) (Destination) -GPTSH(MATA)1936A(1001QA1000MW00170899)From Denneboom Taxi Rank in Mamelodi via Stormvoel Road into N1 High way join to Bakwena Platinum Road- join Mabopane High Way (R80) - join Commissioner Street- proceed and turn right into Buitekant Street - proceed and turn left into Rietgat Taxi Rank and back to Mamelodi using the same route off loading only. From Rietgat Taxi rank in Soshanguve- turn right into Buitekant Street- proceed into Commissioner Street - join Mabopane High Way (R80) join Bakwena Platinum Road join N1 High Way into Stormvoel Road turn right into Denneboom Taxi rank off loading only and return back to Soshanguve using the same route. ALTERNATIVE ROUTE From Denneboom Taxi Rank in Mamelodi turn left into Stormvoel road, proceed with Stormvoel road, turn right into N1 Pietersburg High Way proceed and turn left into Walmanstal R163 road proceed and turn right into Hammanskraal R101 road, turn right into Rooival R101 road proceed and turn right into Soutpans M35 road, proceed and turn left into Soshanguve road and turn right into Commissioner road proceed and turn right into Buitekant Street proceed and turn left into Rietgat Taxi Rank in Soshanguve and return using the same route(back to denneboom taxi rank) in Mamelodi. 7.1.1.4 MAMELODI EAST TEMPORARY ALLOCATED TAXI RANK (Origin), ROSSLYN MAIN TAXI RANK (Destination) -GPTSH(MATA)1931A1(10024D1001Q600170903)From Mamelodi East informal Taxi Rank join Baviaan Road proceed and turn left into Zambezi/ cullinan Road proceed, drop and load at Baviaanspoort, kameeldrift, Zambezi Shopping mall, kolonade, Sinoville proceed and turn right into Lavender road, turn left into Onderstepoort, proceed and pass Akasia proceed and join Brits Road proceed and join Rosslyn road proceed and turn left into Rosslyn Shopping Centre proceed and turn left into Rosslyn Taxi Rank drop and load all the way. 1) AOGPGP0127660 2) Kleinbooi Alfred Monyeki 5707255319088) 11810 Mamelodi East, PO Rethabile, Pretoria, 0122 MAMELODI AMALGAMATED TAXI ASSOCIATION 4) not available New OL

6)

5) 1 x 15 (Seating) Gazette Number: GPGTSHW913 (16 Jul 2019)

7.1.) Proposed List of Routes

7.1.1.) Minibus taxi-type service

7.1.1.1. Silverton (Old Pretoria Rd) (Origin), EASTLYN PLAZA MAIN TAXI RANK (Destination) -

GPTSH(MATA)1936(1000PH1001TZ00170565)From Silverton station on Moreleta street proceed straight towards west turn right into Dykor street proceed straight, turn left into Stormvoel street proceed straight turn right into Malgas road and turn left into East Lynn taxi rank. Drop off and load all the way.

B. From Silverton station on Moreleta street towards west proceed straight turn right into Cresswell street proceed turn left into koedoespoort street proceed straight into Baviaanspoort road and turn left into Malgas street and turn left into East Lynn taxi tank. Drop off and load all the way.

7.1.1.2. Silverton (Old Pretoria Rd) (Origin), Silverton (Old Pretoria Rd) (Destination) -

GPTSH(MATA)1937(1000PH1000PH00170570)FROM SILVERTON RAILWAY STATION TO AROUND SILVERTON AREA

From Silverton station on Moreleta street towards west proceed straight turn left into Cresswell street proceed turn right into Pretoria Road proceed straight turn left into Cussonia street proceed straight turn left into Onida street proceed join Fakkel street proceed straight turn left into Moreleta street to Silverton station load and off load. Drop off and load all the way.

B. From Silverton station on Moreleta street toward west into Dykor street proceed straight turn left into Pretoria street proceed and turn right into Fakkel street proceed and turn left into President street proceed straight turn left into Van wyk street proceed straight turn left into Jansmyn street proceed and turn right into Fountain street proceed turn left into Moreleta street. Proceed up to Silverton station informal taxi rank, drop off and load all the way.

7.1.1.3. DENNEBOOM\MAMELODI MAIN TAXI RANK (Origin), DE LA REY (Lyttleton Manor) (Destination) -

GPTSH(MATA)1938(1001P91372YD00170574)ALTERNATIVE

From Denneboom – Simon Ver Mooten turn left proceed – drop and load on corner Hans Strydom (M10) and R104 (Bronkhorstpruit) proceed straight drop and load into Mooiplaas A.H. proceed into Pienaarspoort A.H. area drop and load proceed and turn right on R515 (R25) Kempton park.

Proceed into Bapsfontein A.H. Road. Proceed drop & load in Donkerhoek A.H. area proceed drop/load in Boschkop A.H. area proceed drop/load in Kanana informal settlement area.

Proceed and turn left into R25 drop/load on Rietfontein A.H. area proceed drop/load in Dorstfontein A.H. area proceed drop/load in Vaalbank A.H. area. Proceed and turn left into Dela Ray street proceed turn right into Lamhan street informal taxi rank.

Return the same route drop off and load all the way.

RETURN ROUTE

From Onbekend informal taxi rank proceed straight on R25 Bronkhorstpruit Road proceed and pass corner M6 and R25 informal taxi rank proceed on R25 north and turn left into R515 (R25) proceed and turn left into R104 proceed and turn right into Hans Strydom proceed into Mamelodi East taxi rank drop off and load all the way.

7.1.1.4. DENNEBOOM/MAMELODI EAST TAXI RANK (Origin), SOSHANGUVE (SOSHANGUVE) (Destination) -GPTSH(MATA)1936A(1001QA1000MW00170899)From Denneboom Taxi Rank in Mamelodi via Stormvoel Road into N1 High way join to Bakwena Platinum Road- join Mabopane High Way (R80) – join Commissioner Street- proceed and turn right into Buitekant Street – proceed and turn left into Rietgat Taxi Rank and back to Mamelodi using the same route off

loading only. From Rietgat Taxi rank in Soshanguve- turn right into Buitekant Street- proceed into Commissioner Street – join Mabopane High Way (R80) join Bakwena Platinum Road join N1 High Way into Stormvoel Road turn right into Denneboom Taxi rank off loading only and return back to Soshanguve using the same route. ALTERNATIVE ROUTE

From Denneboom Taxi Rank in Mamelodi turn left into Stormvoel road, proceed with Stormvoel road, turn right into N1 Pietersburg High Way proceed and turn left into Walmanstal R163 road proceed and turn right into Hammanskraal R101 road, turn right into Rooival R101 road proceed and turn right into Soutpans M35 road, proceed and turn left into Soshanguve road and turn right into Commissioner road proceed and turn right into Buitekant Street proceed and turn left into Rietgat Taxi Rank in Soshanguve and return using the same route(back to denneboom taxi rank) in Mamelodi.

7.1.1.5. DENNEBOOM STATION MAIN TAXI RANK (Origin), DENNILTON MAIN TAXI RANK* (Destination) -GPSTH(MATA)1933 (1001MY10020G00170533)FROM DENNEBOOM/ MAMELODI EAST TAXI RANK LOAD, TURN RIGHT INTO TSAMAYA ROAD, PROCEED AND TURN LEFT INTO BAVIAAN ROAD, PROCEED STRAIGHT AND JOIN MOLOTO, PROCEED AND PASS MOLOTO VILLAGE, PROCEED AND TURN LEFT INTO KWAMHLANGA TAXI RANK, OFF LOAD AND RETURN BACK TO MOLOTO ROAD, PROCEED AND TURN RIGHT INTO DENNILTON ROAD, PROCEED AND OFFF LOAD AT MOTHETSI SHOPPING CENTER, PHILADELPHIA HOSPITAL, TURN RIGHT INTO VERINA ROAD, TURN LEFT INTO DENNILTON TAXI RANK, OFFLOAD AND LOAD.

RETURN BACK SAME ROUTE TO DENNEBOOM /MAMELODI EAST TAXI RANK.

7.1.1.6. DENNEBOOM\MAMELODI MAIN TAXI RANK (Origin), CENTURION TAXI RANK (Destination) -

GPTSH(MATA)1935(1001P91001KT00170561)ALTERNATIVE: From N1 turn left into Rigel Avenue, turn right into Rigel Avenue proceed straight and turn left into Nepture street proceed and turn left into Orion street and turn right into Muskejaad street proceed turn right into Cliff street proceed into Skilpal street proceed and turn left into Elephant street proceed and turn left into Cliff street.

Proceed and off rand into Delmas Road turn right into Hans strydom proceed and join M10 Sunderland Ridge turn left into Kruger Avenue turn right into Hofmeyer turn left into Botha Avenue proceed and turn right into M19 Cantonment

Road.

Proceed and join Rabie proceed and turn left into Jean Avenue proceed and turn right into Hendrick Verwoed Avenue. Proceed and turn left into Embarkment road proceed and turn right into Gordon Hood and turn left into Heuwel Avenue proceed and turn right into Mike Crawford street proceed into Centurion taxi rank. RETURN ROUTE FROM CENTURION TO MAMELODI

Nellmapius to John Voster.

From Centurion main taxi rank proceed and turn right into South street proceed and turn right into Heuwel street proceed and turn left into John Voster proceed and turn left into Nellmapius road proceed straight pass R21 proceed and turn left into Delmas Road proceed and turn right into N1 north proceed and join N4 proceed and turn left into Water Meyer proceed and join Watloo Road proceed and turn right into Tsamaya Road, proceed and turn right into Denneboom main taxi rank.

- 7.1.1.7. DENNEBOOM STATION MAIN TAXI RANK (Origin), Ga-Kgapane (Duiwelskloof) (Destination) -GPTSH(MATA)1939(1001MY1208Q810278267)DENNEBOOM /MAMELODI EAST TAXI RANK. GA-KGAPANE MAIN TAXI RANK FROM DENNEBOOM/MAMELODI EAST TAXI RANK, LOAD, TURN LEFT INTO TSAMAYA ROAD, PROCEED STRAIGHT AND JOIN STORMVOEL ROAD, TURN RIGHT INTO N1 NORTH, OFFRAMP INTO TZANEEN ROAD, PROCEED AND PASS PIETERSBURG, TURN RIGHT INTO SOLOMON DALE ROAD, PROCEED AND PASS MOEKETSI RAILWAY STATION, JOIN DUIWELKLOOF ROAD, TURN LEFT INTO MODJADJI DRIVE , TURN LEFT INTO GA-KGAPANE MAIN TAXI RANK. OFF-LOAD AND LOAD. RETURN BACK SAME ROUTE TO DENNEBOOM /MAMELODI EAST TAXI RANK.
- 7.1.1.8. MAMELODI EAST TEMPORARY ALLOCATED TAXI RANK (Origin), ROSSLYN MAIN TAXI RANK (Destination) -GPTSH(MATA)1931A1(10024D1001Q600170903)From Mamelodi East informal Taxi Rank join Baviaan Road proceed and turn left into Zambezi/ cullinan Road proceed, drop and load at Baviaanspoort, kameeldrift, Zambezi Shopping mall, kolonade, Sinoville proceed and turn right into Lavender road, turn left into Onderstepoort, proceed and pass Akasia proceed and join Brits Road proceed and join Rosslyn road proceed and turn left into Rosslyn Shopping Centre proceed and turn left into Rosslyn Taxi Rank drop and load all the way.
- 7.1.1.9. DENNEBOOM STATION MAIN TAXI RANK (Origin), SANDS\KUBONE TEMPORARY ALLOCATED TAXI RANK (Destination) - GPTSHMATA1914(1001MY138AP600052094)FROM DENNEBOOM STATION MAIN TAXI RANK .TURN LEFT INTO TSAMAYA ROAD ,TURN RIGHT INTO MAKHUBELA STREET,DROP OFF AND LOAD ,JOIN KUBONE STREET,PROCEED INTO H.M PITJE STREET,TURN LEFT INTO TSOMO STREET DROP OFF AND LOAD,PROCEED TO BALEBOGENG CENTRE,DROP OFF AND LOAD.

RETURN BACK USING THE SAME ROUTES.

7.1.1.1 DENNEBOOM STATION MAIN TAXI RANK (Origin), NEW ROAD\B3 TEMPORARY ALLOCATED TAXI RANK (Destination) - GPTSHMATA1915(1001MY13743Y00052095)FROM DENNEBOOM STATION MAIN TAXI RANK LOAD, TURN LEFT INTO TSAMAYA ROAD, TURN RIGHT INTO MAKHUBELA STREET, DROP OFF AND LOAD, TURN LEFT INTO SHABANGU STREET, DROP OFF AND LOAD, TURN RIGHT INTO SIBANDA STREET, DROP OFF AND LOAD, PROCEED AND TURN RIGHT INTO MASEHLE STREET, DROP OFF AND LOAD, TURN RIGHT INTO KUBONE STREET, DROP OFF AND LOAD,

RETURN

FROM KUBONE STREET, PROCEED INTO MAKHUBELA STREET, DROP OFF AND LOAD, PROCEED AND TURN LEFT INTO TSAMAYA ROAD, DROP OFF AND LOAD, TURN RIGHT INTO DENNEBOOM STATION MAIN TAXI RANK.DROP OFF AND LOAD.

- 7.1.1.1 DENNEBOOM STATION MAIN TAXI RANK (Origin), MAHUBE\EXT10\EXT17 TEMPORARY ALLOCATED TAXI RANK (Destination) - GPTSHMATA1912(1001MY1000NP00052081)FROM DENNEBOOM STATION MAIN TAXI RANK .TURN RIGHT INTO TSAMAYA ROAD PROCEED AND TURN RIGHT INTO MALULEKE STREET, JOIN HANS STRYDOM,TURN LEFT IN TSAMAYA ROAD PROCEED AND TURN LEFT INTO DENNEBOOM STATION MAIN TAXI RANK.
- 7.1.1.1 DENNEBOOM STATION MAIN TAXI RANK (Origin), SANDS\MASEKO TEMPORARY ALLOCATED TAXI RANK (Destination) - GPTSHMATA1913(1001MY138EEQ00052086)FROM DENNEBOOM STATION MAIN TAXI RANK .TURN RIGHT INTO TSAMAYA ROAD PROCEED AND TURN LEFT INTO DR REBEIRO DRIVE, TURN RIGHT INTO SHABANGU STREET, AND PROCEED PASS MASEKO SHOPPING CENTRE, PROCEED AND JOIN TSOMO STREET, TURN LEFT INTO SIBANDA STREET, DROP OFF AND LOAD PROCEED TO WATERKLOOF STREET.THEN JOIN TSAMAYA ROAD, DROP OFF AND LOAD, THE PROCEED TO DENNEBOOM STATION MAIN TAXI RANK,

RETURN BACK USING THE SAME ROUTES.

7.1.1.1 DENNEBOOM STATION MAIN TAXI RANK (Origin), PRETORIA BLOED STREET MAIN TAXI RANK (Destination) -

GPTSHMATA1901(1001MY1001OL00052037)FROM DENNEBOOM/MAMELODI EAST TAXI RANK, LOAD, TURN LEFT INTO TSAMAYA ROAD,PROCEED TO WATLOO ROAD, TURN RIGHT INTO OLD PRETORIA ROAD, PROCEED INTO CHURCH STREET, PROCEED AND TURN LEFT INTO PRINSLOO STREET,TURN RIGHT INTO PRETORIUS STREET, TURN RIGHT INTO VANDER WALT STREET, PROCEED AND TURN RIGHT INTO BLOED STREET TAXI RANK, OFFLOAD AND LOAD. OFFLOAD AND LOAD ALL THE WAY.

RETURN ROUTE:

FROM BLOED STREET MAIN TAXI RANK, LOAD, TURN RIGHT INTO PRINSLOO STREET, PROCEED AND TURN LEFT INTO VERMELEUN STREET, PROCEED INTO CHURCH STREET, PROCEED TO OLD PRETORIA ROAD, PROCEED AND TURN LEFT INTO WATLOO ROAD, TURN INTO ZASM STREET, TURN INTO MASAKHANE ROAD, PROCEED AND ENTER DENNEBOOM/ MAMELODI EAST TAXI RANK, OFFLOAD AND LOAD ALL THE WAY.

7.1.1.1 DENNEBOOM\MAMELODI MAIN TAXI RANK (Origin), PRETORIA CBD (Destination) -GPTSHMATA1901A1(1001MY1001OL00052038)ALTERNATIVE 1. FROM DENNEBOOM STATION MAIN TAXI RANK, PROCEED AND JOIN PRETORIUS STREET, COLBAYN, PROCEED AND TURN LEFT INTO HEMILTON ROAD, TURN RIGHT IN EASLYN STREET, PROCEED TO SUNNYSIDE, JOIN SKINNER STREET, TURN RIGHT VAN DER WALT STRET, PROCEED INTO BLOED STREET, PROCEED TO BLOED STREET MAIN TAXI RANK, OFFLOAD ONLY,

RETURN ROUTE:

FROM BLOED STREET MAIN TAXI RANK, TURN RIGHT INTO BOOM STREET, TURN RIGHT INTO PRINSLOO STREET, LOAD, PROCEED AND TURN LEFT INTO SCHOEMAN STREET, PROCEED STRAIGHT INTO N4 EAST, TURN LEFT INTO WATERMEYER STREET, PROCEED STRAIGHT INTO WATLOO ROAD, PROCEED AND TURN LEFT INTO ZASM STREET, PROCEED AND TURN RIGHT INTO MASAKHANE STREET, PROCEED AND ENTER DENNEBOOM STATION MAIN TAXI RANK. OFFLOAD AND LOAD.

7.1.1.1 DENNEBOOM STATION MAIN TAXI RANK (Origin), BOSMAN STATION TAXI RANK (Destination) -GPTSHMATA1902(1001MY1001K100052041)FROM DENNEBOOM STATION MAIN TAXI RANK, LOAD, PROCEED STRAIGHT INTO MASAKHANE ROAD, PROCEED STRAIGHT INTO WATLOO ROAD, PROCEED STRAIGHT INTO WATERMEYER ROAD, PROCEED AND TURN RIGHT INTO N4 WEST, PROCEED STRAIGHT INTO PRETORIUS STREET, PROCEED AND TURN LEFT INTO GORDON ROAD, LOAD AND OFFLOAD, PROCEED AND TURN RIGHT INTO DUNCAN STREET, OFFLOAD ONLY, PROCEED AND TURN RIGHT INTO LYNWOOD ROAD, LOAD AND OFFLOAD, PROCEED AND TURN RIGHT INTO PARK STREET, OFFLOAD, PROCEED AND TURN RIGHT INTO STADIUM, PROCEED AND TURN LEFT INTO ANDRIES STREET OFFLOAD PROCEED AND TURN RIGHT INTO BOSMAN STATION MAIN TAXI RANK, LOAD AND OFFLOAD.

RETURN USING SAME ROUTE:

7.1.1.1 DENNEBOOM/MAMELODI EAST TAXI RANK (Origin), MARABASTAD VIA GEZINA/SOUTPAN/CHAMBELIN (Destination) - GPTSHMATA1903(1001MY1001IF00052042)(A) FROM DENNEBOOM TAXI RANK, LOAD, TURN LEFT INTO TSAMAYA ROAD, PROCEED TO STORMVEOL ROAD, PROCEED TO MICHAEL BRINK STREET, TURN LEFT INTO D.F. MALAN, TURN RIGHT INTO H.F VERWOED DRIVE, PROCEED AND TURN RIGHT INTO DR SALVAGE ROAD, PROCEED TURN LEFT INTO BLOED STREET, PROCEED TURN RIGHT INTO JERUSALEM STREET, PROCEED AND ENTER JERUSALEM TAXI RANK, OFFLOAD AND LOAD ALL THE WAY.

RETURN ROUTE:

FROM JERUSALEM TAXI RANK, LOAD, PROCEED TO BOOM STREET, PROCEED AND TURN LEFT INTO DR SALVAGE STREET, PROCEED AND TURN LEFT INTO VOORTREKKER ROAD, PROCEED TURN RIGHT INTO FREDERIKA STREET, PROCEED AND STURN RIGHT INTO FRATES STREET, PROCED AND TURN LEFT INTO MICHAEL BRIK, PROCEED TO STORMVOEL ROAD, PROCEED AND TURN RIGHT INTO MASAKHANE ROAD, PROCEED AND TURN RIGHT INTO ZASM STREET, TURN RIGHT INTO MASAKHANE STREET, PROCEED AND ENTER DENNEBOOM TAXI RANK, OFFLOAD AND LOAD ALL THE WAY.

7.1.1.1 DENNEBOOM/MAMELODI EAST TAXI RANK (Origin), MARABASTAD VIA GEZINA/SOUTPAN/CHAMBELIN (Destination) - GPTSHMATA1903A1(1001MY1001IF00052044)FROM DENNEBOOM TAXI RANK, LOAD, TURN LEFT INTO TSAMAYA ROAD, PROCEED TO STORMVOEL, PROCEED AND TURN LEFT INTO SOUTPAN ROAD, PROCEED TO BLOED STREET, OFFLOAD ONLY, TURN RIGHT INTO JERUSALEM STREET, PROCEED AND ENTER JERUSALEM TAXI RANK, OFFLOAD AND LOAD ALL THE WAY.

RETURN ROUTE:

FROM JERUSALEM TAXI RANK, LOAD, TURN RIGHT INTO BOOM STREET, PROCEED TO DR SALVAGE, PROCEED TO SOUTPAN ROAD, PROCEED AND TURN LEFT INTO SOUTPAN, PROCEED INTO MICHAEL BRINK, PROCEED TO STORMVOEL, PROCEED TO MASAKHANE ROAD, PROCEED AND TURN RIGHT INTO ZASM STREET, TURN RIGHT INTO MASAKHANE STREET, PROCEED AND ENTER DENNEBOOM TAXI RANK, OFFLOAD AND LOAD ALL THE WAY. 7.1.1.1 DENNEBOOM/MAMELODI EAST TAXI RANK (Origin), MARABASTAD VIA GEZINA/SOUTPAN/CHAMBELIN (Destination) - GPTSHMATA1903A2(1001MY1001IF00052045)FROM DENNEBOOM TAXI RANK, TURN RIGHT INTO TSAMAYA ROAD, PROCEED TO STORMVOEL ROAD,PROCEED TO MICHAEL BRINK, TURN LEFT INTO CHAMBERLIAN ROAD, PROCEED TURN RIGHT INTO SOUTPAN ROAD,PROCEED TO BLOED STREET, OFFLOAD ONLY, TURN RIGHT INTO JERUSALEM STREET, PROCEED AND ENTER JERUSALEM TAXI RANK, OFFLOAD AND LOAD ALL THE WAY.

RETURN ROUTE:

FROM JERUSALEM TAXI RANK, LOAD, TURN RIGHT INTO BOOM STREET, PROCEED TO DR SALVAGE, PROCEED TO SOUTPAN ROAD, PROCEED AND TURN LEFT INTO SOUTPAN, PROCEED TO STORMVOEL, PROCEED TO MASAKHANE ROAD, PROCEED AND TURN RIGHT INTO ZASM STREET, TURN RIGHT INTO MASAKHANE STREET, PROCEED AND ENTER DENNEBOOM TAXI RANK, OFFLOAD AND LOAD ALL THE WAY

7.1.1.1 DENNEBOOM/MAMELODI EAST TAXI RANK (Origin), MARABASTAD VIA GEZINA/SOUTPAN/CHAMBELIN (Destination) - GPTSHMATA1903A3(1001MY1001IF00052051)FROM MAMELODI EAST TAXI RANK, LOAD, TURN LEFT INTO TSAMAYA ROAD, TURN RIGHT INTO CROSS ROAD, PROCEED INTO LEDWABA STREET, PROCEED INTO SIBANDA STREET, TURN RIGHT INTO TSAMAYA ROAD, PASS DENNEBOOM TAXI RANK, PROCEED TO STORMVEOL ROAD, PROCEED TO MICHAEL BRINK STREET, TURN LEFT INTO D.F. MALAN, TURN RIGHT INTO H.F VERWOED DRIVE, PROCEED AND TURN RIGHT INTO DR SALVAGE ROAD, PROCEED TURN LEFT INTO BLOED STREET, PROCEED TURN RIGHT INTO JERUSALEM STREET, PROCEED AND ENTER JERUSALEM TAXI RANK, OFFLOAD AND LOAD ALL THE WAY.

RETURN ROUTE:

FROM JERUSALEM TAXI RANK, LOAD, PROCEED TO BOOM STREET, PROCEED AND TURN LEFT INTO DR SALVAGE STREET, PROCEED AND TURN LEFT INTO VOORTREKKER ROAD, PROCEED TURN RIGHT INTO FREDERIKA STREET, PROCEED AND TURN RIGHT INTO FRATES STREET, PROCEED AND TURN LEFT INTO MICHAEL BRINK, PROCEED TO STORMVOEL ROAD, PROCEED AND TURN RIGHT INTO MASAKHANE ROAD, PROCEED INTO TSAMAYA ROAD, TURN LEFT INTO SIBANDA STREET, TURN RIGHT INTO LEDWABA STREET, PROCEED INTO CROSS ROAD, PROCEED AND TURN LEFT INTO TSAMAYA ROAD, PROCEED AND ENTER MAMELODI EAST TAXI RANK, OFFLOAD AND ALL THE WAY.

7.1.1.2 DENNEBOOM/MAMELODI EAST TAXI RANK (Origin), MARABASTAD VIA GEZINA/SOUTPAN/CHAMBELIN (Destination) - GPTSHMATA1903A4(1001MY1001IF00052052)FROM MAMELODI EAST TAXI RANK, LOAD, TURN LEFT INTO TSAMAYA ROAD, TURN RIGHT INTO CROSS ROAD, PROCEED INTO LEDWABA STREET, PROCEED INTO SIBANDA STREET, TURN RIGHT INTO TSAMAYA ROAD, PASS DENNEBOOM TAXI RANK, PROCEED TO STORMVEOL ROAD, TURN LEFT INTO SOUTPAN ROAD, PROCEED TO DR SALVAGE ROAD, PROCEED STRAIGHT INTO BLOED STREET, OFFLOAD AND LOAD, PROCEED AND TURN RIGHT INTO JERUSALEM STREET, PROCEED AND ENTER MARABASTAD MAIN TAXI RANK, OFFLOAD AND LOAD.

RETURN USING SAME ROUTE

7.1.1.2 NELLMAPIUS TAXI RANK (Origin), MARABASTAD\JERUSELEM TAXI RANK (Destination) -GPTSHMATA1904(1000PO1001IF00052069)FROM NELLMAPIUS TOWNSHIP MAIN TAXI RANK, LOAD, PROCEED TO ALWYN STREET, TURN RIGHT INTO OLD PRETORIA STREET,TURN RIGHT INTO HANS STRYDOM, TURN RIGHT INTO N4 WEST, PROCEED TO PRETORIUS STREET, PROCEED AND TURN RIGHT INTO BOSMAN STREET,PROCEED TURN LEFT INTO BLOEDSTREET, PROCEED TURN RIGHT INTO JERUSALEM STREET, PROCEED AND ENTER JERUSALEM TAXI RANK, OFFLOAD AND LOAD.

RETURN ROUTE:

FROM JERUSALEM TAXI RANK, LOAD, PROCEED TO BOOM STREET, PROCEED AND TURN RIGHTY INTO ANDRIES STREET, PROCEED AND TUR NLEFT INTO SCHOEMAN STREET, PROCEED TO N2 EAST, PROCEED, TURN HANS STRYDOM STREET, PROCEED AN D TURN LEFT INTO OLD PRETORIA ROAD, PROCEED AND TURN ALWYN STREET, PROCEED AND ENTER NELLMAPIUS TOWN, OFFLAOD AND LOAD ALL THE WAY.

7.1.1.2 NELLMAPIUS MAIN TAXI RANK (Origin), PRINSLOO TEMPORARY ALLOCATED TAXI RANK (Destination) -GPTSHMATA1905(1000PN1000LT00052070)FROM NELLMAPIUS MAIN TAXI RANK, LOAD, PROCEED TO ALWYN STREET, TURN RIGHT INTO OLD PRETORIA ROAD, PROCEED TO CHURCH STREET, PROCEED AND TUR NLEFT IJNTO PRINSLOO STREET, TURN RIGHT INTO PRETORIA STREET, PROCEED AND TURN RIGHT INTO VANDERWALT STREET, PROCEED TO BLOED TAXI RANK, OFFLOAD, PROCEED AND TURN RIGHT INTO BOOM STREET, PROCEED INTO PRINSLOO STREET, AND ENTER PRINSLOO STREET TEMPORARY RANK, OFFLOAD AND LOAD ALL THE WAY.

RETURN ROUTE:

FROM PRINSLOO STREET TEMPORARY TAXI RANK, LOAD, PROCEED AND TURN LEFT INTO CHURCH STREET, PROCEED TO OLD PRETORIA ROAD, PROCEED AND TURN LEFT INTO ALWYN STREET, AND ENTER

NELLMAPIUS TAXI RANK, OFFLOAD AND LOAD ALL THE WAY.

7.1.1.2 NELLMAPIUS MAIN TAXI RANK (Origin), BOSMAN STATION TAXI RANK (Destination) -GPTSHMATA1906(1000PN10012J00052071)FROM NELLMAPIUS TAXI RANK, LOAD, PROCEED TO ALWYN STREET, TURN LEFT INTO LESEDI STREET, PROCEED TO OLD PRETORIA ROAD, TURN LEFT INTO SIMON VERMOTEN, PROCEED AND TURN RIGHT INTO N4, PROCEED TO PRETORIUS STREET, TURN LEFT INTO PAUL KRUGER STREET,TURN RIGHT INTO SCHIDING STREET,PROCEED TO BOSMAN STATION, OFFLOAD,

RETURN BY TURNING RIGHT INTO JACOB MAREE STREET, TURN RIGHT INTO SCHOEMAN STREET, BACK INTO N4 EAST, PROCEED TURN LEFT INTO SIMON VERMOTEN, PROCEED AND TURN RIGHT INTO OLD PRETORIA ROAD, PROCEED AND ENTER NELLMAPIUS TAXI RANK, OFFLOAD AND LOAD ALL THE WAY.

7.1.1.2 NELLMAPIUS MAIN TAXI RANK (Origin), PRETORIA BLOED STREET MAIN TAXI RANK (Destination) -GPTSHMATA1907(1000PN10010L00052072)FROM NELLMIPIUS TAXI RANK, LOAD, PROCEED INTO ALWYN STREET, TURN RIGHT INTO OLD PRETORIA ROAD, PROCEED AND TURN LEFT INTO WATERMEYER ROAD, PROCEED AND TURN RIGHT INTO N4 WEST, PROCEED TO PRETORIA STREET, PROCEED AND TURN RIGHT INTO BEATRICE STREET, PROCEEDAND TURN LEFT INTO DR SALVAGE ROAD, PROCEED TO BLOED STREET, OFFLOAD AND LOAD ALL THE WAY.

RETURN ROUTE:

FROM BLOED STREET, LOAD, TURN RIGHT INTO BOOM STREET, PROCEED AND TURN RIGHT INTO PRINSLOO STREET, PROCEED AND TURN RIGHT INOT PRINSLOO STREET, PROCEED AND TURN LEFT INTO WATERMEYER ROAD, PROCEED AND TURN RIGHT INTO PRETORIA ROAD, PROCEED AND TURN LEFT INTO ALWYN STREET, PROCEED AND ENTER NELLMAPIUS TAXI RANK, OFFLOAD AND LOAD ALL THE WAY.

7.1.1.2 NELLMAPIUS MAIN TAXI RANK (Origin), PRETORIA BLOED STREET MAIN TAXI RANK (Destination) -GPTSHMATA1907A1(1000PN10010L00052073)FROM NELLMIPIUS TAXI RANK, LOAD, PROCEED ALWYN STREET, TURN RIGHT INTO OLD PRETORIA ROAD, PROCEED TRURN RIGHT INTO SILVERTON OAKLAND ROAD, PROCEED TO STORMVOEL ROAD, PROCEED TO MICHAEL BRINK ROAD, PROCEED AND TURN LEFT INTO H.F. VERWOED DRIVE, PROCEED AND TURN RIGHT INTO DOCTOR SAVAGE ROAD, PROCEDD TO BLOED STREET RANK OFFLOAD AND LOAD ALL THE WAY.

RETURN ROUTE:

FROM BLOED STREET TAXI RANK, TURN RIGHT INTO BOOM STREET, PROCEED TO DR SALVAGE ROAD, TURN LEFT INOT VOORTREKKER ROAD, PROCEED TURN RIGHT INTO FREDERIKA STREET, PROCEED AND TURN RIGHT INTO FRATES DRIVE, TURN LEFT INTO MICHAEL BRINK STREET, PROCEED TO STORMVOEL ROAD, PROCEED AND TURN RIGHT INTO SILVERTON AUCKLAND ROAD, PROCEED AND TURN RIGHT INTO PRETORIA ROAD, PROCEED AND TURN LEFT INTO ALWYN ROAD, PROCEED AND ENTER NELLMAPIUS TAXI RANK, OFFLOAD AND LOAD ALL THE WAY.

7.1.1.2 DENNEBOOM STATION MAIN TAXI RANK (Origin), BUFFERZONE/IKAGENG/PHOMOLONG/MAMELODI EXTENSION 6 TEMPORARY ALLOCATED TAXI RANK (Destination) -GPTSHMATA1908(1001MY1000GX00052074)FROM DENNEBOOM STATION MAIN TAXI RANK, LOAD, TURN RIGHT INTO TSAMAYA ROAD PROCEED INTO SERAPENG STREET, PASS MAMELODI DAY HOSPITAL PROCEED ,TURN LEFT INTO MOTIMALENYORA STREET, DROP OFF AND LOAD,PROCEED AND TURN RIGHT INTO POLOMETSI STREET, DROP OFF AND LOAD,TURN RIGHT INTO MOLOKOLOKO STREET DROP OFF AND LOAD ,PROCEED TURN RIGHT INTO HINTER LAND DRIVE,PROCEED AND PASS HANS STRYDOM ROAD, DROP OFF AND LOAD,PROCEED AND CHANGE INTO MOHWELERENG STREET PROCEED UP TO HANS STRYDOM ROAD DROP OFF AND LOAD.

RETURN BACK USING THE SAME ROUTES LOAD.

7.1.1.2 DENNEBOOM STATION MAIN TAXI RANK (Origin), SHELL GARAGE\PHOMOLONG\EXT 6 TEMPORARY ALLOCATED TAXI RANK (Destination) - GPTSHMATA1909(1001MY1000GX00052075)FROM DENNEBOOM STATION MAIN TAXI RANK, LOAD, TURN RIGHT INTO TSAMAYA ROAD PROCEED AND TURN RIGHT INTO HINTER LAND DRIVE PROCEED AND PASS HANS STRYDOM ROAD, DROP OFF AND LOAD,PROCEED AND CHANGE INTO MOHWELERENG STREET PROCEED UP TO HANS STRYDOM ROAD DROP OFF AND LOAD.

RETURN1:

FROM MAHWELERENG TURN LEFT INTO HANS STRYDOM ROAD, PROCEED TURN RIGHT INTO HINTER LAND DRIVE, PROCEED TURN LEFT INTO TSAMAYA ROAD PROCEED TURN LEFT INTO DENNEBOOM MAIN TAXI RANK, DROP OFF AND LOAD.

7.1.1.2 DENNEBOOM STATION MAIN TAXI RANK (Origin), LION BRIDGE\MOTIMALENYORA\EXT 4 TEMPORARY

ALLOCATED TAXI RANK (Destination) - GPTSHMATA1910(1001MY1001MY00052076)FROM DENNEBOOM STATION MAIN TAXI RANK .TURN RIGHT INTO TSAMAYA ROAD PROCEED AND TURN RIGHT INTO PHIRI STREET PROCEED TURN LEFT INTO HINTER LAND DRIVE PROCEED AND TURN LEFT INTO BROADWAY DRIVE ,PROCEED AND JOIN PHATUDI STREET,PROCEED TURN LEFT INTO TSAMAYA ROAD ,PROCEED NAD TURN LEFT INTO THE DENNEBOOM MAIN TAXI RANK.DROP OFF AND LOAD.

7.1.1.2 DENNEBOOM STATION MAIN TAXI RANK (Origin), PHASE 5\RDP\LUSAKA\EXT1\EXT 5 TEMPORARY ALLOACTED TAXI RANK (Destination) - GPTSHMATA1911(1001MY1205RN00052079)FROM DENNEBOOM STATION MAIN TAXI RANK .TURN RIGHT INTO TSAMAYA ROAD PROCEED AND TURN RIGHT INTO SHILOBANE STREET DROP OFF AND LOAD,PROCEED TURN LEFT INTO HANS STRYDOM ROAD,PROCEED AND TURN RIGHT INTO HECTOR PIETERSON DRIVE DROP OFF AND LOAD.

RETURN BACK USING THE SAME ROUTES.

7.1.1.3 DENNEBOOM STATION MAIN TAXI RANK (Origin), NELLMAPIUS\EXT1,2,3,4 (Destination) -GPTSHMATA1916(1001MY1001PO00052312)FROM DENNEBOOM STATION MAIN TAXI RANK .TURN LEFT INTO MASAKHANE ROAD,JOIN SIMON VERMOOTEN ROAD,DROP OFF AND LOAD,TURN LEFT INTO PRETORIA ROAD,TURN LEFT INTO LOV DRIVE AVENUE INTO NELLMAPIUS. DROP OFF AND LOAD.

RETURN BACK THE SAME ROUTES.

7.1.1.3 DENNEBOOM/MAMELODI EAST TAXI RANK (Origin), TEMBISA OAKMOOR TAXI RANK (Destination) -GPTSHMATA1932(1001MY1001MK10052126)FROM DENNEBOOM/MAMELODI EAST TAXI RANK LOAD, PROCEED AND JOIN MASAKHANE ROAD, PROCEED AND JOIN WATLOO ROAD, PROCEED AND JOIN WATER MEYER ROAD, TURN RIGHT INTO N4 WEST, PROCEED AND TURN LEFT INTO N1 SOUTH, PROCEED TURN LEFT INTO JAN SMUTS OFF RAMP (R21) PROCEED AND TURN LEFT INTO OLIFANTSFONTEIN OFF RAMP, TURN RIGHT OLD KEMPTON PARK ROAD DROP OFF, PROCEED STRAIGHT AND TURN LEFT INTO OLD KEMPTON PARK DROP OFF ROAD, TURN RIGHT INTO TEMBISA SOUTH ROAD DROP OFF, PROCEED AND TURN LEFT INTO BRIAN MAZIBUKO STREET DROP OFF, PROCEED STRAIGHT INTO TEMBISA OAKMOOR TAXI RANK DROP OFF AND LOAD.

RETURN BACK THE SAME ROUTE.

7.1.1.3 DENNEBOOM/MAMELODI EAST TAXI RANK (Origin), TEMBISA OAKMOOR TAXI RANK (Destination) -GPTSHMATA1932A1(1001MY1001MK10052127)FROM DENNEBOOM/MAMELODI EAST TAXI RANK LOAD, PROCEED AND JOIN MASAKHANE ROAD, PROCEED AND JOIN WATLOO ROAD, PROCEED AND JOIN WATER MEYER ROAD, TURN RIGHT INTO N4 WEST, PROCEED AND TURN LEFT INTO N1 SOUTH, PROCEED TURN LEFT INTO BOTHA AVENUE, DROP OFF AT IRENE STATION, PROCEED AND JOIN IRENE ROAD, PROCEED STRAIGHT UNTIL AT OLIFANTS FONTEIN ROAD DROP OFF, PROCEED AND PASS TEMBISA HOSPITAL DROP OFF, PROCEED AND JOIN BRIAN MAZIBUKO STREET, PROCEED STRAIGHT INTO TEMBISA OAKMOOR TAXI RANK DROP OFF AND LOAD.

RETURN BACK THE SAME ROUTE.

- 7.1.1.3 DENNEBOOM/MAMELODI EAST TAXI RANK (Origin), Cullinan (Oak Ave & R513) (Destination) -GPTSH(MATA)1930(1001QA1000Q210120460)FROM DENNEBOOM/ MAMELODI EAST TAXI RANK LOAD, TURN RIGHT INTO TSAMAYA ROAD, PROCEED AND TURN LEFT INTO BAVIAAN ROAD, PROCEED AND RIGHT INTO CULLINAN ROAD, PROCEED STRAIGHT INTO CULLINAN SHOPPING CENTRE DROP OFF AND LOAD, AND RETURN BACK SAME ROUTE TO DENNEBOOM /MAMELODI EAST TAXI RANK.
- 7.1.1.3 DENNEBOOM/MAMELODI EAST TAXI RANK (Origin), WONDERBOOM STATION/WONDERPARK/ROSSLYN (Destination) - GPTSHMATA1931(1001MY1000N800052124)FROM DENNEBOOM/MAMELODI EAST TAXI RANK LOAD, INTO TSAMAYA ROAD PROCEED AND JOIN STORMVOEL PROCEED TURN RIGHT INTO N1 TO PIETERSBURG PROCEED TURN LEFT INTO ZAMBESI DRIVE PROCEED PASS KOLONADE, SINOVILLE PROCEED AND TURN RIGHT INTO LAVENDER ROAD, TURN LEFT INTO ONDERSTEPOORT ROAD TURN LEFT INTO M1 TO PRETORIA PROCEED UPTO WONDERBOOM STATION DROP OFF AND LOAD, TURN RIGHT INTO RACHEL DE BEER STREET PROCEED PASS THERESA PARK DROP OFF, PROCEED ON RACHEL DE BEER, PROCEED AND JOIN BRITS ROAD, CROSS OVER (R80) MABOPANE HIGHWAY TURN RIGHT INTO HEINRICH AVENUE TURN RIGHT INTO WONDERPARK SHOPPING CENTRE DROP OFF AND LOAD, FROM WONDERPARK SHOPPING CENTRE TURN LEFT INTO HEINRICH AVENUE TURN LEFT INTO BRITS ROAD PROCEED AND TURN LEFT INTO R80 MABOPANE HIGHWAY PROCEED UNTIL AT ROSSLYN OFF RAMP TURN LEFT INTO BRITS ROAD PROCEED AND JOIN ROSSLYN ROAD INTO ROSSLYN SHOPPING CENTRE DROP OFF AND LOAD,

RETURN BACK SAME ROUTE TO WONDERBOOM STATION, TURN RIGHT INTO ONDERSTEPOORT ROAD PROCEED AND TURN RIGHT INTO LAVENDER ROAD PROCEED AND TURN LEFT INTO ZAMBESI ROAD PROCEED, PASS SINOVILLE, PASS KOLONADE PROCEED AND TURN RIGHT INTO N1 SOUTH PROCEED AND TURN LEFT INTO STORNVOEL / MAMELODI OFF RAMP PROCEED AND TURN LEFT STORMVOEL ROAD TURN RIGHT INTO MASAKHANE ROAD TURN RIGHT INTO ZASM STREET, TURN RIGHT INTO DENNEBOOM STATION DROP OFF.

7.1.1.3 DENNEBOOM/MAMELODI EAST TAXI RANK (Origin), WONDERBOOM STATION/WONDERPARK/ROSSLYN (Destination) - GPTSHMATA1931A1(1001MY1000N900052125)FROM DENNEBOOM/MAMELODI EAST TAXI RANK LOAD, INTO TSAMAYA ROAD PROCEED AND JOIN STORMVOEL PROCEED TURN RIGHT INTO N1 TO PIETERSBURG PROCEED TURN LEFT INTO ZAMBESI DRIVE PROCEED PASS KOLONADE, SINOVILLE PROCEED AND TURN RIGHT INTO LAVENDER ROAD, TURN LEFT INTO ONDERSTEPOORT, PROCEED AND PASS AKASIA, PROCEED AND JOIN BRITS ROAD PROCEED AND JOIN ROSSELYN ROAD, PROCEED STRAIGHT INTO ROSSLYN TAXI RANK DROP OFF AND LOAD.

RETURN BACK THE SAME ROUTE. DROP OFF AND LOAD.

7.1.1.3 DENNEBOOM/MAMELODI EAST TAXI RANK (Origin), HAMMANSKRAAL/KOPANONG MAIN TAXI RANK (Destination) - GPTSHMATA1928(1001MY1001N100052122)FROM DENNEBOOM STATION MAIN TAXI RANK, LOAD, TURN LEFT INTO TSAMAYA ROAD, PROCEED STRAIGHT INTO STORMVOEL STREET, PROCEED AND TURN RIGHT INTO N1 NORTH, PROCEED TURN LEFT AT WALLMANSTHAL OFF RAMP, TURN RIGHT INTO R101 NORTH, PROCEED AND CROSS DOUGLAS ROAD, PROCEED AND TURN LEFT INTO HAMMANSKRAAL/KOPANONG MAIN TAXI RANK.

FROM HAMMANSKRAAL KOPANONG MAIN TAXI RANK, LOAD, TURN RIGHT INTO HERMAN STREET, TURN RIGHT INTO R101, TURN LEFT TOWARDS WALLMANSTHAL ROAD, PROCEED AND TURN RIGHT INTO N1 SOUTH, PROCEED AND TURN LEFT INTO STORMVOEL/MAMELODI OFF RAMP, PROCEED AND TURN LEFT STORMVOEL ROAD, PROCEED AND TURN RIGHT INTO MASAKHANE ROAD, TURN RIGHT INTO ZASM STREET, PROCEE INTO DENNEBOOM MAIN TAXI RANK. OFFLOAD AND LOAD

7.1.1.3 DENNEBOOM STATION MAIN TAXI RANK (Origin), EKANGALA TEMPORARY ALLOCATED TAXI RANK (Destination) - GPTSHMATA1929(1001MY1201D410052123)FROM DENNEBOOM STATION LOAD, TURN RIGHT INTO TSAMAYA ROAD, PROCEED AND TURN LEFT INTO BAVIAAN ROAD,PROCEED AND RIGHT INTO CULLINAN ROAD, PROCEED AND PASS CULLINAN SHOPPING CENTRE, PROCEED AND TURN LEFT INTO BRONKORSPRUIT ROAD, PROCEED AND TURN RIGHT INTO EKANGALA TAXI RANK, OFFLOAD AND LOAD.

RETURN SAME ROUTE

7.1.1.3 DENNEBOOM/MAMELODI EAST TAXI RANK (Origin), CENTURION TAXI RANK (Destination) -GPTSHMATA1926(1001MY1001KT00052120)FROM DENNEBOOM/MAMELODI EAST MAIN TAXI RANK, LOAD, PROCEED INTO MASAKHANE ROAD, PROCEED INTO WATLOO ROAD, PROCEED INTO WATERMEYER ROAD, PROCEED AND TURN RIGHT INTO N4 WEST, PROCEED ANDD TURN LEFT INTO N1 SOUTH, PROCEED AND OFFRAMP LEFT INTO JOHN VOSTER DRIVE, PROCEED AND TURN RIGHT INTO LENCHEN AVENUE, TURN LEFT INTO SOUTH STREET, TURN LEFT INTO CENTURION MAIN TAXI RANK, OFFLOAD AND LOAD.

RETURN TRIP.

FROM CENTURION MAIN TAXI RANK, LOAD, TURN RIGHT INTO SOUTH STREET, PROCEED AND TURN RIGHT INTO HEUEEL STREET, PROCEED AND TURN LEFT INTO JOHN VOSTER DRIVE, PROCEED AND TURN LEFT INTO N1 NORTH, PROCEED AND TURN LEFT INTO N4 EAST, PROCEED AND TURN LEFT INTO WATERMEYER ROAD, PROCEED AINTO WATLOO ROAD, TURN LEFT INTO ZASM STREET, PROCEED AND TURN RIGHT INTO MASAKHANE ROAD, PROCEED AND ENTER DENNEBOOM STATION MAIN TAXI RANK, OFFLOAD AND LOAD,

7.1.1.3 DENNEBOOM/MAMELODI EAST TAXI RANK (Origin), MIDRAND/ALEXANDRA/SANDTON CITY (Destination) -GPTSHMATA1927(1001MY1001KO10052121)FROM DENNEBOOM/MAMELODI EAST MAIN TAXI RANK, LOAD, PROCEED INTO MASAKHANE ROAD, PROCEED INTO WATLOO ROAD, PROCEED STRAIGHT INTO WATERMEYER ROAD, PROCEED AND TURN RIGHT INTO N4 WEST, PROCEED AND TURN LEFT N1 SOUTH, PROCEED AND PASS CENTURION, PROCEED TURN LEFT INTO OLD JOHANNESBURG ROAD, PROCEED AND TURN RIGHT INTO BRAKFONTEIN ROAD, PROCEED AND TURN LEFT INTO OLD JOHANNESBURG ROAD, PROCEED AND TURN RIGHT INTO R562 WEST, TURN LEFT INTO NOORDWYK LEYER ROAD, PLROCEED AND TURN LEFT INTO VODACOM BOULEVARD, OFFLOAD ONLY, TURN BACK INTO BOULEVARD ROAD, PROCEED AND TURN LEFT INTO NOORDWYK LEYER ROAD, PROCEED AND TURN LEFT INTO NEW ROAD AVENUE, PROCEED AND TURN RIGHT INTO OLD PRETORIA MAIN ROAD, PROCEED AND TURN LEFT INTO SUID STREET, PROCEED INTO MIDRAND TAXI RANK, OFFLOAD ONLY, TURN RIGHT INTO SUID STREET, TURN LEFT INTO SUID STREET, TURN LEFT INTO MIDRAND TAXI RANK, OFFLOAD ONLY, TURN RIGHT INTO SUID STREET, TURN LEFT INTO NOORDWYK LEYER INTO OLD PRETORIA MAIN ROAD, PROCEED AND TURN LEFT INTO SUID STREET, PROCEED INTO MIDRAND TAXI RANK, OFFLOAD ONLY, TURN RIGHT INTO SUID STREET, TURN LEFT INTO OLD

PRETORIA MAIN ROAD, PROCEED AND TURN RIGHT INTO ALLENDALE ROAD, TURN LEFT MI SOUTH. PROCEED AND OFFRAMP LEFT INTO WOODMEAD ROAD, PROCEED AND TURN LEFT INTO WOODMEAD DRIVE, PROCEED AND TURN RIGHT INTO PRETORIA MAIN ROAD, PROCEED AND TURN LEFT INTO WATT AVENUE, PROCEED AND TURN LEFT INTO THIRD AVENUE, PROCEED INTO ALEXANDER MAIN TAXI RANK, OFFLOAD ONLY, PROCEED AND TURN RIGHT INTO THIRD AVENUE, PROCEED AND TURN LEFT INTO OLD PRETORIA MAIN ROAD, PROCEED AND TURN RIGHT INTO M85 (ARTRIGHT DRIVE), PROCEED AND TURN LEFT INTO KATHERINE AVENUE, TURN RIGHT SANDTON CITY MAIN TAXI RANK, OFFLOAD AND LOAD.

RETURN BACK USING SAME ROUTE.

7.1.1.4 DENNEBOOM/MAMELODI EAST TAXI RANK (Origin), ONBEKEND/WELBEKEND TEMPORARY ALLOCATED TAXI RANK (Destination) - GPTSHMATA1924(1001MY1205UD00052118)FROM DENNEBOOM/MAMELODI EAST TAXI RANK LOAD, PROCEED AND JOIN MASAKHANE ROAD, PROCEED AND JOIN SIMON VER MOOTEN ROAD DROP OFF AND LOAD, PROCEED AND TURN LEFT INTO LYWOOD ROAD DROP OFF AND LOAD, PROCEED AND TURN RIGHT INTO HANS STRYDOM ROAD DROP OFF AND LOAD, PROCEED AND TURN LEFT INTO GARSFONTEIN ROAD DROP OFF AND LOAD, PROCEED AND PASS PRETORIA EAST HOSPITAL DROP OFF AND LOAD, PASS WOODLANDS BOULEVARD, MOOIKLOOF, RIETFONTIEN, GROOTFONTEIN, TIERPOORT, PROCEED AND TURN LEFT INTO R25 TO BRONKHORSPRUIT, PROCEED AND TURN LEFT INTO M6(LYNWOOD ROAD) DROP OFF AND I OAD

RETURN BACK THE SAME ROUTE, DROP OFF AND LOAD.

7.1.1.4 DENNEBOOM/MAMELODI EAST TAXI RANK (Origin), BROOKLYN TAXI RANK (Destination) -GPTSHMATA1925(1001MY1000L300052119)FROM DENNEBOOM/MAMELODI EAST TAXI RANK LOAD, PROCEED AND JOIN MASAKHANE ROAD, PROCEED AND JOIN SIMON VER MOOTEN ROAD DROP OFF AND LOAD, PROCEED AND TURN RIGHT INTO N4, TO PRETORIA, PROCEED AND TURN LEFT INTO GORDON ROAD DROP OFF AND LOAD, PROCEED AND JOIN DUNCAN ROAD DROP OFF AND LOAD, PROCEED UPTO BROOKLYN SHOPPING CENTRE TAXI RANK DROP OFF AND LOAD.

RETURN ROUTE:

FROM BROOKLYN SHOPPING CENTRE TAXI RANK LOAD, PROCEED INTO DUNCAN STREET, PROCEED AND TURN RIGHT INTO LYNWOOD ROAD DROP OFF AND LOAD, PROCEED AND TURN LEFT INTO LYNBURN ROAD DROP OFF AND LOAD, PROCEED TURN RIGHT INTO WATER MEYER STREET DROP OFF AND LOAD, PROCEED AND JOIN WATLOO ROAD, TURN LEFT INTO ZASM ROAD, PROCEED STRAIGHT INTO DENNEBOOM/MAMELODI EAST TAXI RANK.

7.1.1.4 DENNEBOOM/MAMELODI EAST TAXI RANK (Origin), ELARDUSPARK VIA MORELETA PARK TEMPORARY ALLOCATED TAXI RANK (Destination) - GPTSHMATA1922(1001MY1205MT00052115)FROM DENNEBOOM/MAMELODI EAST TAXI RANK LOAD, PROCEED AND JOIN MASAKHANE ROAD, PROCEED AND JOIN WATLOO ROAD, PROCEED AND JOIN WATER MEYER STREET DROP OFF AND LOAD, PROCEED AND TURN RIGHT INTO CUSSONIA STREET DROP OFF AND LOAD. PROCEED AND TURN LEFT INTO MEIRING NAUDE STREET DROP OFF AND LOAD, PROCEED AND CROSS LYNWOOD ROAD, PROCEED STRAIGHT INTO N1 SOUTH, PROCEED STRIAGHT AND TURN LEFT INTO DELMAS OFF RAMP, TURN RIGHT INTO ELARDUS PARK SHOPPING CENTRE DROP OFF AND LOAD.

RETURN BACK THE SAME ROUTE, DROP OFF AND LOAD.

7.1.1.4 DENNEBOOM/MAMELODI EAST TAXI RANK (Origin), WOODLOANDS/MORELETA EAST TEMPORARY ALLOCATED TAXI RANK (Destination) - GPTSHMATA1923(1001MY1205MW00052116)FROM DENNEBOOM/MAMELODI EAST TAXI RANK LOAD, PROCEED AND JOIN MASAKHANE ROAD, TURN LEFT INTO SIMON VER MOOTEN ROAD DROP OFF AND LOAD, PROCEED AND TURN LEFT INTO OLD PRETORIA ROAD DROP OFF AND LOAD, PROCEED TURN RIGHT INTO LIBERTAS ROAD DROP OFF AND LOAD, PROCEED TURN LEFT INTO STELLENBERG AVENUE DROP OFF AND LOAD, PROCEED AND TURN RIGHT INTO HANS STRYDOM ROAD DROP OFF AND LOAD, PROCEED AND TURN LEFT INTO OLYMPUS DRIVE DROP OFF AND LOAD, PROCEED AND JOIN DEVILLE BOIS MARVIL DRIVE DROP OFF AND LOAD, PROCEED AND PASS WOOD LANDS BOULEVARD AND GOLF COURT DROP OFF AND LOAD, PROCEED STRAIGHT UPTO OLIVEWOOD CENTRE DROP OFF AND LOAD, PROCEED STRAIGHT UPTO ELARDUS PARK SHOPPING CENTRE DROP OFF AND LOAD.

RETURN BACK THE SAME ROUTE. DROP OFF AND LOAD.

7.1.1.4 DENNEBOOM/MAMELODI EAST TAXI RANK (Origin), SILVERLAKE TEMORARY ALLOCATED TAXI RANK (Destination) - GPTSHMATA1920A1(1001MY1000MM00052113)FROM DENNEBOOM/MAMELODI EAST TAXI RANK LOAD, PROCEED INTO MASAKHANE ROAD, PROCEED AND JOIN SIMON VER MOOTEN ROAD DROP OFF AND LOAD, PROCEED AND TURN LEFT INTO OLD PRETORIA ROAD DROP OFF AND LOAD, PROCEED AND TURN RIGHT INTO LIBERTAS ROAD DROP OFF AND LOAD, PROCEED AND TURN LEFT INTO STELLENBERG ROAD DROP OFF AND LOAD, PROCEED AND PASS HANSDRIJDOM ROAD, PROCEED INTO TRADE CENTRE DROP 223

OFF AND LOAD.

RETURN BACK THE SAME ROUTE, DROP OFF AND LOAD.

7.1.1.4 DENNEBOOM/MAMELODI EAST TAXI RANK (Origin), CONSTANTIA PARK TEMPORARY ALLOCATED TAXI RANK (Destination) - GPTSHMATA1921(1001MY1205OE00052114)FROM DENNEBOOM/MAMELODI EAST TAXI RANK LOAD, PROCEED AND JOIN MASAKHANE ROAD, PROCEED AND JOIN SIMON VER MOOTEN ROAD DROP OFF AND LOAD, PROCEED AND TURN RIGHT INTO LYNWOOD ROAD DROP OFF AND LOAD, PROCEED AND TURN LEFT INTO GENERAL LOUIS BOTHA AVENUE DROP OFF AND LOAD, PROCEED STRAIGHT AND TURN LEFT INTO ATTER BURY ROAD DROP OFF AND LOAD, PROCEED TURN RIGHT INTO WINDSOR DRIVE DROP OFF AND LOAD, PROCEED AND TURN RIGHT INTO JAQUELINE STREET DROP OFF AND LOAD, PROCEED TURN LEFT INTO SERENE STREET DROP OFF AND LOAD, PROCEED AND TURN LEFT INTO SERENE STREET DROP OFF AND LOAD, PROCEED AND TURN LEFT INTO ISIE SMUTS STREET DROP OFF AND LOAD, PROCEED AND TURN LEFT INTO DUVERNOY STREET DROP OFF AND LOAD, PROCEED STRAIGHT INTO CONSTANTIA PARK TEMPORARY ALLOCATED TAXI RANK DROP OFF AND LOAD.

RETURN BACK THE SAME ROUTE, DROP OFF AND LOAD.

7.1.1.4 DENNEBOOM/MAMELODI EAST TAXI RANK (Origin), ERASMUS KLOOF TAXI RANK (Destination) -GPTSHMATA1919(1001MY10011Q00052099)FROM DENNEBOOM/MAMELODI EAST TAXI RANK LOAD, PROCEED INTO MASAKHANE ROAD, TURN LEFT INTO SIMON VER MOOTEN ROAD DROP OFF AND LOAD, PROCEED STRAIGHT AND TURN LEFT INTO LYNWOOD ROAD DROP OFF AND LOAD, TURN RIGHT INTO HANS STRYDOM ROAD DROP OFF AND LOAD, PROCEED AND TURN LEFT INTO DELFY STREET DROP OFF AND LOAD, PROCEED AND TURN RIGHT INTO RUBEN STEIN ROAD DROP OFF AND LOAD, PROCEED STRAIGHT INTO ERASMUS KLOOF TAXI RANK DROP OFF AND LOAD.

RETURN BACK THE SAME ROUTE, AND DROPPING OFF AND LOAD.

7.1.1.4 DENNEBOOM/MAMELODI EAST TAXI RANK (Origin), SILVERLAKE TEMORARY ALLOCATED TAXI RANK (Destination) - GPTSHMATA1920(1001MY1000MM00052112)FROM DENNEBOOM/MAMELODI EAST TAXI RANK LOAD, PROCEED AND JOIN MASAKHANE ROAD, PROCEED AND JOIN SIMON VER MOOTEN ROAD DROP OFF AND LOAD, PROCEED AND TURN LEFT INTO LYNWOOD ROAD DROP OFF AND LOAD, PROCEED AND PASS HANSDRIJDOM ROAD, PROCEED STRAIGHT INTO SILVERLAKE TEMPORARY ALLOCATED TAXI RANK DROP OFF AND LOAD.

RETURN

FROM SILVERLAKE TEMPORARY ALLOCATED TAXI RANK LOAD, PROCEED AND JOIN LYNWOOD ROAD, PROCEED STRAIGHT AND TURN RIGHT INTO SIMON VER MOOTEN ROAD DROP OFF AND LOAD, PROCEED AND JOIN ZASAM STREET DROP OFF AND LOAD, PROCEED AND TURN RIGHT INTO MASAKHANE ROAD, PROCEED INTO DENNEBOOM/MAMELODI EAST TAXI RANK.

7.1.1.4 DENNEBOOM/MAMELODI EAST TAXI RANK (Origin), WATERKLOOF VIA HYPERAMA (INFORMALTAXI RANK) (Destination) - GPTSHMATA1917(1001MY1205O400052097)FROM DENNEBOOM/MAMELODI EAST TAXI RANK LOAD, PROCEED INTO MASAKHANE ROAD, DROP OFF AND LOAD PROCEED AND JOIN WATLOO ROAD, DROP OFF AND LOAD, PROCEED AND JOIN WATER MEYER STREET, DROP OFF AND LOAD, TURN LEFT INTO GLENWOOD ROAD, DROP OFF AND LOAD PROCEED AND TURN RIGHT INTO INGERSOL ROAD DROP OFF AND LOAD, PROCEED AND JOIN LOIS AVENUE DROP OFF AND LOAD, PROCEED STRAIGHT AND TURN RIGHT INTO HYPERAMA SHOPPING CENTRE DROP OFF AND LOAD.

RETURN BACK THE SAME ROUTE TO DENNEBOOM/ MAMELODI EAST TAXI RANK DROP OFF AND LOAD.

7.1.1.4 DENNEBOOM/MAMELODI EAST TAXI RANK (Origin), WATERKLOOF VIA LYNWOOD ROAD (BROOKLYN SHOPPING CENTRE) (Destination) - GPTSHMATA1918(1001MY1205O400052098)FROM DENNEBOOM/MAMELODI EAST TAXI RANK LOAD, PROCEED INTO MASAKHANE ROAD, PROCEED AND JOIN WATLOO ROAD, PROCEED AND JOIN WATER MEYER ROAD DROP OFF AND LOAD, PROCEED AND JOIN LYNBURG STREET DROP OFF AND LOAD, PROCEED AND TURN LEFT INTO GLENWOOD ROAD DROP OFF AND LOAD, TURN RIGHT INTO LYNWOOD ROAD DROP OFF AND LOAD, PROCEED STRAIGHT AND TURN LEFT INTO DUNCAN ROAD DROP OFF AND LOAD, TURN LEFT INTO CROWN STREET DROP OFF AND LOAD, PROCEED AND TURN RIGHT INTO BROOKLYN SHOPPING CENTRE DROP OFF AND LOAD.

RETURN BACK THE SAME ROUTE, DROP OFF AND LOAD.

JOHANNESBURG

Address to which representations must be submitted: The Secretary, Local Road Transportation Board, Private Bag X12, Johannesburg, 2000, and the respective applicant.

Adres waarheen vertoë gerig moet word: Die Sekretaris, Plaaslike Padvervoerraad, Privaat Sak X12, Johannesburg, 2000, en die betrokke applikant.

Full particulars in respect of each application are open to inspection at the Local Road Transportation Board's office.

Volle besonderhede ten opsigte van elke aansoek lê ter insae by die Plaaslike Padvervoerraad se kantoor.

GPGTSHW914

1) AOGPGP0126067 2) MD SHAKWANE 7204165340085

3) 694 BLOCK F, SOSHANGUVE, PRETORIA, 0152 SOSHANGUVE LOCAL & LONG DISTANCE TAXI ASSOCIATION
5) 1 x 21 (Seating)
Gazette Number: GPGTSHW914 (17 Jul 2019)

4) not available New OL

6)

- 7.1.) Proposed List of Routes
- 7.1.1.) Minibus taxi-type service
- 7.1.1.1. SOSHANGUVE RIETGAT MAIN TAXI RANK (Origin), SOSHANGUVE BLOCK F, G AND H. (TRANSFER) (Destination) -GPTSH(SOLLDTA)3501(1001OK10020W00056661)FROM RIETGAT MAIN TAXI RANK, LOAD, TURN RIGHT INTO BUITEKANT STREET, TURN LEFT INTO F WEST ROUTE, PROCEED STRAIGHT, TURN LEFT INTO OLD OFFICE ROAD, AT 3 WAY STOP TURN LEFT INTO TOTAL GARAGE ROAD BLOCK F, PROCEED STRAIGHT BETWEEN BLOCK F AND H, PROCEED STRAIGHT PASS FALALA UNTIL ENGEN GARAGE, BLOCK CC. RETURN BACK LOADING AND OFFLOADING, TURN LEFT INTO VILAKAZI ROAD, PROCEED STRAIGHT AND TURN RIGHT INTO COLLEGE ROAD PROCEED STRAIGHT UNTIL TRANSFER, DROP OFF AND LOAD ALONG THE ROUTE.

RETURN BACK THE SAME ROUTE TO RIETGAT MAIN TAXI RANK.

7.1.1.2. SOSHANGUVE RIETGAT MAIN TAXI RANK (Origin), SOSHANGUVE BLOCK F, G AND H. (TRANSFER) (Destination) - GPTSH(SOLLDTA)3501.A1(1001OK10020W00056663)ALTERNATIVE :A1

FROM RIETGAT MAIN TAXI RANK, LOAD, PROCEED STRAIGHT INTO CARAVAN ROAD, TURN RIGHT INTO BLOCK AA, DROP OFF AND LOAD, PROCEED INTO NYATHIKAZI ROAD. DROP OFF AND LOAD, PROCEED AND TURN LEFT INTO BUITEKANT STREET, DROP OFF AND LOAD, TURN LEFT INTO F WEST ROAD, DROP OFF AND LOAD, PROCEED STRAIGHT AND TURN LEFT INTO OLD OFFICE ROAD, AT 3 WAY STOP TURN LEFT INTO TOTAL GARAGE ROAD BLOCK F, PROCEED STRAIGHT BETWEEN BLOCK F AND H, PROCEED STRAIGHT PASS FALALA UNTIL ENGEN GARAGE, BLOCK CC. RETURN BACK LOADING AND OFFLOADING, TURN LEFT INTO VILAKAZI ROAD, PROCEED STRAIGHT AND TURN RIGHT INTO COLLEGE ROAD PROCEED STRAIGHT UNTIL TRANSFER, DROP OFF AND LOAD ALONG THE ROUTE.

7.1.1.3. RIET-GAT TAXI RANK (MABOPANE) (Origin), SOSHANGUVE BLOCK K, L AND M ENDING AT CIRCUIT OFFICE (Destination) - GPTSH(SOLLDTA)3501.A3(1001KJ10020X00056672)ALTERNATIVE:3 FROM RIETGAT MAIN TAXI RANK, LOAD, TURN RIGHT INTO BUITERKANT STREET, PROCEED AND TURN RIGHT INTO BLOCK K, DROP OFF AND LOAD, PROCEED STRAIGHT INTO BLOCK M, DROP OFF AND LOAD, PROCEED UNTIL SOSHANGUVE TSHWANE UNIVERSITY OF TECHNOLOGY, DROP OFF AND LOAD, TURN RIGHT INTO T.U.T ROAD, PROCEED UNTIL CIRCUIT OFFICE, DROP OFF AND LOAD.

RETURN:

FROM CIRUIT OFFICE, LOAD, PROCEED STRAIGHT UNTIL T.U.T MAIN GATE, DROP OFF AND LOAD, PROCEED AND TURN RIGHT INTO PHILLIP ROAD, TURN RIGHT INTO BLOCK V V, PROCEED WITHIN BLOCK V V, TURN RIGHT INTO PHILLIP ROAD, PROCEED UNTIL TRANSFER ROAD, DROP OFF AND LOAD, PROCEED STRAIGHT AND RETURN BACK TO RIERGAT MAIN TAXI RANK.

7.1.1.4. RIET-GAT TAXI RANK (MABOPANE) (Origin), SOSHANGUVE BLOCK K, L AND M ENDING AT CIRCUIT OFFICE (Destination) - GPTSH(SOLLDTA)3501.A4(1001KJ10020X00056674)ALTERNATIVE:A4 FROM RIETGAT MAIN TAXI RANK, LOAD, TURN RIGHT INTO BUITERKANT STREET, PROCEED AND TURN RIGHT UNTIL BLOCK K (POWER STATION) PROCEED WITHIN BLOCK K, PROCEED AND PASS MASHIGO FUNERAL UNDERTAKER, PROCEED TURN RIGHT AT KALALA SHOPPING CENTRE (HILTOP), PROCEED STRAIGHT UNTIL T.JUNCTION AND TURN LEFT INTO T.U.T ROAD, TURN RIGHT AND PROCEED TOWARDS T.U.T MAIN GATE, PROCEED AND TURN LEFT INTO PHILLIP ROAD, DROP OFF AND LOAD, TURN RIGHT INTO BLOCK V V, PROCEED WITHIN BLOCK V V, TURN RIGHT INTO PHILLIP ROAD, PROCEED UNTIL TRANSFER ROAD, DROP OFF AND LOAD,

PROCEED STRAIGHT AND RETURN BACK TO RIERGAT MAIN TAXI RANK.

7.1.1.5. RIET-GAT TAXI RANK (MABOPANE) (Origin), ROSSLYN MAIN TAXI RANK (Destination) -GPTSH(SOLLDTA)3502(1001KJ1001Q600056680)NO INFORMATION ON ARTA FORM FROM REITGAT MAIN TAXI RANK, LOAD, TURN RIGHT INTO BUITERKANT STREET, PROCEED AND PASS COMMISIONER STREET, TURN RIGHT INTO RUTH FIRST STREET, TURN LEFT INTO M17, TURN LEFT INTO M20 (HEBRON ROAD), PROCEED AND TURN RIGHT INTO M20 (ROSSLYN ROAD), TURN RIGHT INTO KITSHOFF STREET, DROP OFF ONLY, TURN LEFT INTO PIET RAUTERNBACH STREET, DROP OFF ONLY, TURN LEFT INTO R566, DROP OFF, TURN RIGHT INTO HARDIE MULLER STREET, DROP OFF, PROCEED AND TURN RIGHT INTO FRANCE DU TOIT STREET, DROP OFF, PROCEED UNTIL BMW FACTORY, DROP OFF, TURN RIGHT INTO COR DELFOS STREET, DROP OFF, TURN RIGHT INTO HENDRIC VAN ECK STREET, DROP OFF, PROCEED AND TURN RIGHT INTO ERNEST OPPENHEIMER STREET, DROP OFF, PROCEED AND TURN RIGHT INTO HILIUM STREET, DROP OFF, PROCEED AND TURN RIGHT INTO M20 (ROSSLYN ROAD), PROCEED AND TURN RIGHT INTO PIET PRETORIUS STREET, PROCEED AND TURN RIGHT INTO ROSSLYN MAIN TAXI RANK, DROP OFF AND LOAD. RETURN

FROM ROSSLYN MAIN TAXI RANK, TURN LEFT INTO PIET PRETORIUS STREET, TURN LEFT INTO M20 ROSSLYN ROAD, PROCEED AND TURN LEFT M20 (HEBRON ROAD), TURN RIGHT INTO M17, PROCEED AND TURN RIGHT INTO RUTH FIRST ROAD, TURN LEFT INTO BUITEKANT STREET, PROCEED STRAIGHT TO RIETGAT MAIN TAXI RANK DROP OFF AND LOAD.

7.1.1.6. RIET-GAT TAXI RANK (MABOPANE) (Origin), AKASIA STATION MAIN TAXI RANK (Destination) -GPTSH(SOLLDTA)3503(1001KJ10020Y00056685)FROM RIETGAT MAIN TAXI RANK, LOAD, TURN RIGHT INTO BUITEKANT STREET, PROCEED AND PASS COMMISIONER STREET, TURN RIGHT INTO RUTH FIRST STREET, TURN LEFT INTO M17, TURN LEFT INTO M20 (HEBRON ROAD), PROCEED AND TURN RIGHT INTO M20 (ROSSLYN ROAD), TURN RIGHT INTO PIET PRETORIUS STREET, PROCEED AND TURN LEFT INTO DE-WAAL STREET, TURN RIGHT INTO DOREEN LAAN STREEET, PROCEED AND TURN LEFT INTO FRED OTTO STREET, PROCEED AND ENTER AKASIA STATION MAIN TAXI RANK, DROP OFF AND LOAD.

RETURN USING SAME ROUTE

7.1.1.7. RIET-GAT TAXI RANK (MABOPANE) (Origin), PRETORIA BLOED STREET RETAIL PARK MAIN TAXI RANK (Destination) - GPTSH(SOLLDTA)3505(1001KJ1001MX00056687)FROM RIETGAT MAIN TAXI RANK, LOAD, TURN RIGHT INTO BUITERKANT STREET, PROCEED AND TURN LEFT INTO COMMISIONER STREET, PROCEED STRAIGHT INTO R80, PROCEED STRAIGHT AND TURN RIGHT INTO DF MALAN ROAD, TURN LEFT INTO BOOM STREET, OFFLOAD, TURN RIGH INTO SCHURBAT STREET, DROP OFF ONLY, TURN LEFT INTO VERMEULEN STREET, DROP OFF, TURN LEFT INTO VAN DER- WALT STREET, DROP OFF ONLY, TURN RIGHT INTO BOOM STREET, DROP OFF, TURN RIGHT INTO PRINSLO STREET, TURN RIGHT INTO BLOED STREET, PROCEED AND TURN RIGHT INTO BLOED STREET RETAIL PARK MAIN TAXI RANK. DROP OFF AND LOAD.

RETURN :

FROM BLOED MAIN TAXI RANK, LOAD, TURN RIGHT INTO BLOED STREET, TURN RIGHT INTO DF MALAN ROAD, TURN LEFT INTO R80, PROCEED STRAIGHT INTO COMMISSIONER STREET, PROCEED AND TURN RIGHT INTO BUITERKANT STREET, PROCEED AND TURN LEFT IINTO RIETGAT MAIN TAXI RANK. DROP OFF.

7.1.1.8. RIET-GAT TAXI RANK (MABOPANE) (Origin), PRETORIA BLOED STREET RETAIL PARK MAIN TAXI RANK (Destination) - GPTSH(SOLLDTA)3505.A1(1001KJ1001MX00056690)A1 ALTERNATIVE:A1 FROM RIETGAT MAIN TAXI RANK, LOAD, TURN RIGHT INTO BUITERKANT STREET, PROCEED AND TURN LEFT INTO COMMISIONER STREET, PROCEED STRAIGHT INTO R80, PROCEED STRAIGHT AND TURN RIGHT INTO DF MALAN ROAD, TURN LEFT INTO BOOM STREET, OFFLOAD, TURN RIGHT INTO SCHUBARD STREET, OFFLOAD, TURN LEFT INTO VERMEULEN STREET, OFFLOAD, TURN LEFT INTO DU TOIT STREET, OFFLOAD, PROCEED AND TURN LEFT INTO BLOED STREET, OFFLOAD, PROCEED AND TURN RIGHT INTO BLOED STREET RETAIL PARK MAIN TAXI RANK, DROP OFF AND LOAD.

RETURN :

FROM BLOED MAIN TAXI RANK, LOAD, TURN RIGHT INTO BLOED STREET, TURN RIGHT INTO DF MALAN ROAD, TURN LEFT INTO R80, PROCEED STRAIGHT INTO COMMISSIONER STREET, PROCEED AND TURN RIGHT INTO BUITERKANT STREET, PROCEED AND TURN LEFT IINTO RIETGAT MAIN TAXI RANK. DROP OFF.

7.1.1.9. RIET-GAT TAXI RANK (MABOPANE) (Origin), WONDERPARK SHOPPING COMPLEX TAXI RANK (Destination) -GPTSH(SOLLDTA)3504(1001KJ1001UM00056697)FROM RIETGAT MAIN TAXI RANK, LOAD, TURN RIGHT INTO BUITEKANT STREET, PROCEED AND PASS COMMISIONER STREET, TURN RIGHT INTO RUTH FIRST STREET, TURN LEFT INTO M17, TURN LEFT INTO M20 (HEBRON ROAD), PROCEED AND TURN RIGHT INTO M20 (ROSSLYN ROAD), TURN RIGHT INTO PIET PRETORIUS STREET, PROCEED AND TURN LEFT INTO DE-WAAL STREET, TURN RIGHT INTO DOREEN LAAN STREEET, TURN LEFT INTO FIRST AVENUE, TURN RIGHT INTO REGINALD LAAN STREET, TURN LEFT INTO DALE LAAN, DROP OFF AND LOAD, PROCEED TO AKASIA MUNICIPALITY OFFICES, OFFLOAD AND LOAD, TURN RIGHT INTO HENDRICK STREET, TURN LEFT INTO WONDERPARK SHOPPING COMPLEX, OFFLOAD AND LOAD.

RETURN BACK USING THE SAME ROUTE.

7.1.1.1 RIET-GAT TAXI RANK (MABOPANE) (Origin), PRETORIA BLOED STREET RETAIL PARK MAIN TAXI RANK (Destination) - GPTSH(SOLLDTA)3505.A4(1001KJ1001MX00056702)ALTERNATIVE:A4 FROM RIETGAT MAIN TAXI RANK, LOAD, TURN RIGHT INTO BUITERKANT STREET, PROCEED AND TURN LEFT INTO COMMISIONER STREET, PROCEED STRAIGHT INTO R80, PROCEED AND TURN RIGHT INTO DF MALAN ROAD, TURN LEFT INTO BOOM STREET, OFFLOAD, PROCEED AND TURN RIGHT INTO PAUL KRUGER, OFFOAD, TURNLEFT INTO VERMEULIN STREET, OFFLOAD, TURN LEFT INTO VANDER WALT STREET, OFFLOAD, TURN RIGHT INTO BOOM STREET, OFFLOAD, TURN RIGHT INTO PRINSLO STREET, PROCEED AND TURN RIGHT INTO BLOED STREET RATEIL PARK MAIN TAXI RANK.

RETURN :

FROM BLOED MAIN TAXI RANK, LOAD, TURN RIGHT INTO BLOED STREET, TURN RIGHT INTO DF MALAN ROAD, TURN LEFT INTO R80, PROCEED STRAIGHT INTO COMMISSIONER STREET, PROCEED AND TURN RIGHT INTO BUITERKANT STREET, PROCEED AND TURN LEFT IINTO RIETGAT MAIN TAXI RANK. DROP OFF.

7.1.1.1 RIET-GAT TAXI RANK (MABOPANE) (Origin), PRETORIA BLOED STREET RETAIL PARK MAIN TAXI RANK (Destination) - GPTSH(SOLLDTA)3505.A5(1001KJ1001MX00056709)ALTERNATIVE :A5 FROM RIETGAT MAIN TAXI RANK, LOAD, TURN RIGHT INTO BUITERKANT STREET, PROCEED AND TURN LEFT INTO COMMISIONER STREET, PROCEED STRAIGHT INTO R80, PROCEED AND OFF-RAMP LEFT INTO BREMMER STREET, OFFLOAD, PROCEED AND TURN LEFT INTO MOOT STREET, OFFLOAD, TURN RIGHT INTO DF MALAN ROAD, OFFLOAD, PROCEED AND TURN LEFT INTO BOOM STREET, OFFLOAD, PROCEED AND TURN RIGHT INTO PRINSLO STREET, OFFLOAD, TURN RIGHT INTO BLOED STREET, PROCEED AND TURN RIGHT INTO BLOED STREET MAIN TAXI RANK.

RETURN :

FROM BLOED MAIN TAXI RANK, LOAD, TURN RIGHT INTO BLOED STREET, TURN RIGHT INTO DF MALAN ROAD, TURN LEFT INTO R80, PROCEED STRAIGHT INTO COMMISSIONER STREET, PROCEED AND TURN RIGHT INTO BUITERKANT STREET, PROCEED AND TURN LEFT IINTO RIETGAT MAIN TAXI RANK. DROP OFF.

7.1.1.1 RIET-GAT TAXI RANK (MABOPANE) (Origin), SOSHANGUVE BLOCK HH (Destination) -GPTSH(SOLLDTA)3510(1001KJ10021100056710)FROM RIETGAT MAIN TAXI RANK, LOAD, TURN LEFT INTO BUITEKANT STREET, PROCEED TO BLOCK IA TO FF, DROP OFF AND LOAD, PROCEED TO BLOCK LL AND GG, OFFLOAD AND LOAD, PROCEED TO BLOCK JJ AND HH, DROP OFF AND LOAD, TURN RIGHT INTO BLOCK HH, DROP OFF AND LOAD,

RETURN:

FROM SOSHANGUVE BLOCK HH, LOAD, PROCEED AND TURN LEFT INTO LERATO BOTTLE STORE ROAD, OFFLOAD AND LOAD, TURN LEFT INTO BUITEKANT STREET, LOAD AND OFFLOAD, PROCEED AND TURN RIGHT INTO RIETGAT MAIN TAXI RANK.

7.1.1.1 SOSHANGUVE RIETGAT MAIN TAXI RANK (Origin), SOSHANGUVE BLOCK F, G AND H. (TRANSFER) (Destination) -GPTSH(SOLLDTA)3501.A2(10010K10020W00056711)ALTERNATIVE : FROM REITGAT MAIN TAXI RANK, LOAD, TURN RIGHT INTO BUITEKANT STREET, TURN LEFT AT GARDEN CENTRE, PROCEED STRAIGHT AND TURN LEFT INTO TOTAL GARAGE ROAD, PROCEED AND TURN RIGHT INTO HALALA ROAD, TURN RIGHT INTO COLLEGE ROAD. PROCEED STRAIGHT UNTIL TRANSFER, DROP OFF AND LOAD ALONG THE ROUTE.

RETURN BACK THE SAME ROUTE TO RIETGAT MAIN TAXI RANK.

7.1.1.1 RIET-GAT TAXI RANK (MABOPANE) (Origin), PRETORIA BLOED STREET RETAIL PARK MAIN TAXI RANK (Destination) - GPTSH(SOLLDTA)3505.A2(1001KJ1001MX00056712)ALTERNATIVE: FROM RIETGAT MAIN TAXI RANK, LOAD, TURN RIGHT INTO BUITERKANT STREET, PROCEED AND TURN LEFT INTO COMMISIONER STREET, PROCEED STRAIGHT INTO R80, PROCEED STRAIGHT AND TURN RIGHT INTO DF MALAN, TURN LEFT INTO BOOM STREET, DROP OFF, TURN RIGH INTO SCHURBAT STREET, DROP OFF ONLY, TURN LEFT INTO VERMEULEN STREET, DROP OFF, PROCEED STRAIGHT AND TURN LEFT INTO BEATRIX STREET, DROP OFF, TURN RIGHT INTO DR SAVAGE ROAD, DROP OFF, PROCEED AND TURN RIGHT INTO BLOED STREET, DROP OFF, PROCEED AND TURN RIGHT INTO BLOED STREET MAIN TAXI RANK, DROP OFF AND LOAD.

RETURN :

FROM BLOED MAIN TAXI RANK, LOAD, TURN RIGHT INTO BLOED STREET, TURN RIGHT INTO DF MALAN ROAD, TURN LEFT INTO R80, PROCEED STRAIGHT INTO COMMISSIONER STREET, PROCEED AND TURN RIGHT INTO BUITERKANT STREET, PROCEED AND TURN LEFT IINTO RIETGAT MAIN TAXI RANK. DROP OFF.

7.1.1.1 RIET-GAT TAXI RANK (MABOPANE) (Origin), PRETORIA BLOED STREET RETAIL PARK MAIN TAXI RANK (Destination) - GPTSH(SOLLDTA)3505.A3(1001KJ1001MX00056713)ALTERNATIVE : FROM RIETGAT MAIN TAXI RANK, LOAD, TURN RIGHT INTO BUITERKANT STREET, PROCEED AND TURN LEFT INTO COMMISIONER STREET, PROCEED UNTIL R80, PROCEED STRAIGHT AND TURN RIGHT INTO DF MALAN ROAD, TURN LEFT INTO BOOM STREET, OFFLOAD, TURN RIGHT INTO SCHURBAT STREET, DROP OFF ONLY, TURN LEFT INTO VERMEULEN STREET, OFFLOAD, PROCEED AND TURN LEFT INTO BEATRIX STREET, OFFLOAD, PROCEED AND TURN LEFT INTO PROES STREET, OFFLOAD, TURN RIGHT INTO DU TOIT STREET, OFFLOAD, PROCEED STRAIGHT AND JOIN BLOED STREET, TURN RIGHT INTO BLOED STREET MAIN TAXI

RANK. DROP OFF AND LOAD.

RETURN :

FROM BLOED MAIN TAXI RANK, LOAD, TURN RIGHT INTO BLOED STREET, TURN RIGHT INTO DF MALAN ROAD, TURN LEFT INTO R80, PROCEED STRAIGHT INTO COMMISSIONER STREET, PROCEED AND TURN RIGHT INTO BUITERKANT STREET, PROCEED AND TURN LEFT IINTO RIETGAT MAIN TAXI RANK. DROP OFF.

7.1.1.1 RIET-GAT TAXI RANK (MABOPANE) (Origin), PRETORIA BELLE OMBRE MAIN TAXI RANK (Destination) -GPTSH(SOLLDTA)3506(1001KJ1001R800056714)FROM RIETGAT MAIN TAXI RANK, LOAD, TURN RIGHT INTO BUITERKANT STREET, PROCEED AND TURN LEFT INTO COMMISIONER STREET, PROCEED STRAIGHT INTO R80, OFF RAMP AND TURN LEFT INTO BREMMER STREET, OFFLOAD, PROCEED AND TURN LEFT INTO MOOT STREET, OFFLOAD, TURN RIGHT INTO DF MALAN ROAD, OFFLOAD, PROCEED AND TURN LEFT INTO BOOM STREET, OFFLOAD, PROCEED AND TURN LEFT INTO PORTGITER STREET, OFFLOAD, PROCEED AND TURN RIGHT INTO BELLE OMBRE PLAZA MAIN TAXI RANK, DROP OFF AND LOAD.

RETURN :

FROM BELLE OMBRE PLAZA MAIN TAXI RANK, LOAD, PROCEED STRAIGHT INTO SCHUBARD STREET, TURN RIGHT INTO BLOED STREET, PROCEED AND TURN RIGHT INTO DF MALAN ROAD, PROCEED AND TURN LEFT INTO R80, PROCEED STRAIGHT INTO COMMISSIONER STREET, OFFLOAD, PROCEED AND TURN RIGHT INTO BUITERKANT STREET, OFFLOAD, PROCEED AND TURN LEFT INTO RIETGAT MAIN TAXI RANK.

7.1.1.1 RIET-GAT TAXI RANK (MABOPANE) (Origin), BELLE OMBRE STATION MAIN TAXI RANK (Destination) -GPTSH(SOLLDTA)3506.A1(1001KJ1001RA00056715)ALTERNATIVE: FROM RIETGAT MAIN TAXI RANK, LOAD, TURN RIGHT INTO BUITERKANT STREET, PROCEED AND TURN LEFT INTO COMMISIONER STREET, PROCEED STAIGHT INTO R80, OFF RAMP AND TURN LEFT INTO BREMMER STREET, OFFLOAD, PROCEED AND TURN LEFT INTO MOOT STREET, OFFLOAD, TURN RIGHT INTO DF MALAN ROAD, OFFLOAD, PROCEED AND TURN LEFT INTO BOOM STREET, OFFLOAD, PROCEED AND TURN LEFT INTO COWIE STREET, PROCEED AND TURN RIGHT INTO BELLE OMBRE STATION MAIN TAXI RANK, DROP OFF AND LOAD.

RETURN:

FROM BELLE OMBRE MAIN TAXI RANK, LOAD, TURN LEFT INTO COWIE STREET, TURN RIGHT INTO BLOED STREET, PROCEED AND TURN RIGHT INTO DF MALAN ROAD, TURN LEFT INTO MABOPANE HIGH-WAY (R80), PROCEED STAIGHT INTO COMMISIONER STREET, OFFLOAD, PROCEED AND TURN RIGHT INTO BUITERKANT STREET, OFFLOAD, PROCEED AND TURN LEFT INTO RIETGAT MAIN TAXI RANK, DROP OFF AND LOAD.

7.1.1.1 RIET-GAT TAXI RANK (MABOPANE) (Origin), PRETORIA BLOED STREET RETAIL PARK MAIN TAXI RANK (Destination) - GPTSH(SOLLDTA)3507(1001KJ1001MX00056716)FROM RIETGAT MAIN TAXI RANK, LOAD, TURN RIGHT INTO BUITERKANT STREET, PROCEEED AND TURN LEFT INTO COMMISIONER STREET, PROCEED STRAIGHT INTO R80, TURN LEFT INTO MOPANE ROAD, TURN RIGHT INTO SOUTPAN ROAD (M35), OFFLOAD, PROCEEED TO ONDERSTERPOORT HOSPITAL, OFFLOAD, TURN LEFT INTO R566, PROCEED AND TURN RIGHT INTO M1 SOUTH, PROCEED TO PRETORIA ROAD, DROP OFF AND LOAD, PROCEED AND TURN RIGHT INTO PAUL KRUGER STREET, OFFLOAD AND LOAD, TURN LEFT INTO BOOM STREET, OFFLOAD, TURN RIGHT INTO PRINSLOO STREET, OFFLOAD, TURN RIGHT INTO BLOED STREET, PROCEED AND TURN RIGHT INTO BLOED STREET MAIN TAXI RANK, DROP OFF AND LOAD.

RETURN:

FROM BLOED STREET MAIN TAXI RANK, LOAD, TURN RIGHT INTO BLOED STREET, TURN RIGHT INTO PAUL KRUGER STREET, PROCEED STRAIGHT INTO MANSFIELD ROAD OR PAULKRUGER STREET, OFFLOAD, PROCEED AND STRAIGHT INTO DF MALAN ROAD, TURN LEFT INTO R566, TURN RIGHT INTO M35 (SOUTPAN ROAD), OFFLOAD, TURN LEFT INTO MOPANE ROAD, OFFLOAD, TURN RIGHT INTO COMMISIONER STREET, OFFLOAD, PROCEED AND TURN RIGHT INTO BUITERKANT STREET, OFFLOAD, PROCEED AND TURN LEFT INTO RIETGAT MAIN TAXI RANK.

7.1.1.1 RIET-GAT TAXI RANK (MABOPANE) (Origin), PRETORIA BLOED STREET RETAIL PARK MAIN TAXI RANK (Destination) - GPTSH(SOLLDTA)3507.A1(1001KJ1001MX00056717)ALTERNATIVE: FROM RIETGAT MAIN TAXI RANK, LOAD, TURN RIGHT INTO BUITERKANT STREET, PROCEEED, TURN LEFT INTO COMMISIONER STREET, PROCEED STRAIGHT INTO R80, TURN LEFT INTO MOPANE ROAD, TURN RIGHT INTO SOUTPAN ROAD (M35), OFFLOAD, PROCEED TO ONDERSTERPOORT HOSPITAL, OFFLOAD, TURN LEFT INTO R556, PROCEED AND TURN RIGHT INTO M1, PROCEED AND PASS PRETORIA ROAD, DROP OFF AND LOAD, PROCEED AND TURN RIGHT INTO PAUL KRUGER STREET, DROP OFF AND LOAD, PROCEED AND TURN LEFT INTO VERMEULIN STREET, OFFLOAD, TURN LEFT INTO VAN DER WALT STREET, OFFLOAD, TURN RIGHT INTO BOOM STREET, OFFLOAD, TURN RIGHT INTO PRINSLOO STREET, OFFLOAD, PROCEED AND TURN RIGHT INTO BLOED STREET RETAIL PARK MAIN TAXI RANK, DROP OFF AND LOAD.

RETURN:

FROM BLOED STREET MAIN TAXI RANK, LOAD, TURN RIGHT INTO BLOED STREET, TURN RIGHT INTO PAUL KRUGER STREET, PROCEED STRAIGHT INTO MANSFIELD ROAD OR PAUL KRUGER STREET, PROCEED STRAIGHT INTO DF MALAN ROAD, TURN LEFT INTO R566, TURN RIGHT INTO M35 SOUTPAN ROAD, OFFLOAD, TURN LEFT INTO MOPANE ROAD, OFFLOAD, TURN RIGHT INTO COMMISIONER STREET, OFFLOAD, PROCEED AND TURN RIGHT INTO BUITERKANT STREET OFFLOAD, PROCEED AND TURN LEFT INTO RIETGAT MAIN TAXI RANK.

ALTERNATIVE RETURN:

FROM BLOED STREET MAIN TAXI RANK, LOAD, TURN RIGHT INTO BLOED STREET, TURN RIGHT INTO PAUL KRUGER STREET, PROCEED STRAIGHT INTO MANSFIELD ROAD OR PAULKRUGER STREET, PROCEED STRAIGHT INTO DF MALAN ROAD, TURN LEFT INTO R566, PROCEED STRAIGHT AND TURN LEFT INTO R80, PROCEED STRAIGHT INTO COMMISINER STREET, OFFLOAD, TURN RIGHT INTO BUITERKANT STREET, OFFLOAD, PROCEED AND TURN LEFT INTO RIETGAT MAIN TAXI RANK.

7.1.1.2 RIET-GAT TAXI RANK (MABOPANE) (Origin), PRETORIA BLOED STREET RETAIL PARK MAIN TAXI RANK (Destination) - GPTSH(SOLLDTA)3507.A3(1001KJ1001MX00056719)ALTERNATIVE: FROM RIETGAT MAIN TAXI RANK, LOAD, TURN RIGHT INTO BUITEKANT STREET, PROCEED AND TURN LEFT INTO RUTH FIRST ROAD, PROCEED TO BLOCK UU, WW, LKK, LOAD, PROCEED AND TURN LEFT INTO M20, LOAD, TURN RIGHT INTO BLOCK XX, LOAD, TURN RIGHT INTO THAPELO KHUNGWANA FUNERAL PARLOUR, LOAD, TURN RIGHT WITHIN BLOCK XX AND PROCEED TO WHITE HOUSE, LOAD, PROCEED TO BIG TIME CELL C, LOAD, TURN RIGHT INTO LETLAPENG PASSAGE, LOAD, TURN LEFT NEXT TO MASHIPISANE SHOP, LOAD, TURN RIGHT INTO UMPHOKO STREET, LAOD, TURN RIGHT INTO UMPHOKO STREET, LAOD, TURN RIGHT INTO MASHIPISANE SHOP, LOAD, TURN RIGHT INTO M20, DAD, PROCEED TO THANDABANTU TUCK SHOP, LOAD, TURN A PAULINE TACK SHOP, LOAD, TURN RIGHT INTO M20, TURN LEFT INTO RAD, TURN RIGHT INTO BLOED STREET, OFFLOAD, TURN RIGHT INTO PRINSLOO STREET, OFFLOAD, PROCEED AND TURN RIGHT INTO BLOED STREET MAIN TAXI RANK. OFFLOAD AND LOAD.

RETURN:

FROM BLOED STREET MAIN TAXI RANK, LOAD, TURN RIGHT INTO BLOED STREET, TURN RIGHT INTO DF MALAN ROAD, TURN LEFT INTO R80, PROCEED AND TURN LEFT INTO M20 (HEBRON ROAD), TURN LEFT INTO BLOCK XX, OFFLOAD, TURN RIGHT INTO THAPELO KHUNGWANA FUNERAL PARLOUR, OFFLOAD, TURN RIGHT AND PROCEED STRAIGHT TO WHITE HOUSE, OFFLOAD, PROCEED TO BIG TIME CELL C, OFFLOAD, TURN RIGHT AND TURN LEFT INTO LETLAPENG, OFFLOAD, TURN LEFT NEXT TO MASHIPISANE SHOP, OFFLOAD, TURN RIGHT INTO UMPHOKO STREET, OFFLOAD, TURN RIGHT INTO UMPHAFA STREET, OFFLOAD, TURN LEFT AND RIGHT INTO RETHUSASECHABA TUCK SHOP, OFFLOAD, PROCEED TO THANDABANTU TUCK SHOP OFFLOAD, MAKE A U-TURN TURN AT PAULINE TACK SHOP, TURN LEFT INTO M20, PROCEED AND TURN RIGHT INTO BLCKS UU AND WW, PROCEED STRAIGHT INTO BUITEKANT STREET, PROCEED AND CROSS COMMISSIONER STREET, PROCEED AND TURN LEFT INTO RIETGAT MAIN TAXI RANK. OFFLOAD AND LOAD.

7.1.1.2 SOSHANGUVE RIETGAT MAIN TAXI RANK (Origin), SOSHANGUVE BLOCK NN (Destination) -GPTSH(SOLLDTA)3508(10010K10020Z00056720)FROM SOSHANGUVE RIETGAT MAIN TAXI RANK, LOAD, TURN LEFT INTO BUITEKANT STREET, PROCEED AND TURN LEFT INTO MASHAMAITE ROAD, TURN RIGHT INTO BUS DEPOT ROAD, TURN LEFT INTO BLOCK NN, DROP OFF AND LOAD,

RETURN

FROM SOSHANGUVE BLOCK NN, LOAD, TURN RIGHT INTO LUCAS MANGOPE HIGH-WAY, DROP OFF AND LOAD, TURN RIGHT INTO BUITEKANT STREET, TURN RIGHT INTO SOSHANGUVE RIETGAT MAIN TAXI RANK.

7.1.1.2 SOSHANGUVE RIETGAT MAIN TAXI RANK (Origin), SOSHANGUVE APLA SECTION (Destination) -GPTSH(SOLLDTA)3509(10010K10021000056721)FROM RIETGAT MAIN TAXI RANK, LOAD, TURN LEFT INTO BUITEKANT STREET, PROCEED STRAIGHT TO BLOCK IA AND FF, DROP OFF AND LOAD, PROCEED TO BLOCK LL AND GG, DROP OFF AND LOAD, PROCEED TO BLOCK JJ AND HH, DROP OFF AND LOAD, TURN LEFT INTO BLOCK JJ, PROCEED STRAIGHT UNTIL SOSHANGUVE APLA SECTION, DROP OFF AND LOAD,

RETURN BACK USING THE SAME ROUTE

7.1.1.2 RIET-GAT TAXI RANK (MABOPANE) (Origin), SOSHANGUVE BLOCK F, G AND H. (TRANSFER) (Destination) -GPTSH(SOLLDTA)3511(1001KJ10020W00056722)3511 FROM REITGAT MAIN TAXI RANK, LOAD, TURN RIGHT INTO BUITERKANT STREET, DROP OFF AND LOAD, TURN LEFT INTO GARDEN CENTER ROAD, OFFLOAD AND LOAD, PROCEED BETWEEN BLOCK AA AND F, OFFLOAD AND LOAD, TURN LEFT INTO TOTAL GARAGE ROAD, OFFLOAD AND LOAD, TURN RIGHT INTO HALALA ROAD, DROP OFF AND LOAD, PROCEED AND TURN RIGHT INTO COLLEGE ROAD, PROCEED UNTIL TRANSFER, OFFLOAD AND LOAD.

RETURN BACK THE SAME ROUTE

7.1.1.2 RIET-GAT TAXI RANK (MABOPANE) (Origin), SOSHANGUVE BLOCK F, G AND H. (TRANSFER) (Destination) -GPTSH(SOLLDTA)3512(1001KJ10020W00056726)FROM SOSHANGUVE REITGAT MAIN TAXI RANK, LOAD, PROCEED STRAIGHT INTO CARAVAN ROAD, TURN LEFT INTO SOSHANGUVE BLOCK BB, PROCEED ACROSS FOURWAY STOP, PROCEED INTO BLOCK DD, OFFLOAD AND OFFLOAD, PROCEED AND MAKE A U-TURN AT CIRCLE, OFFLOAD AND LOAD.

RETURN USING SAME ROUTE:

3512.A1 ALTERNATIVE:A1

FROM SOSHANGUVE RIETGAT MAIN TAXI RANK, LOAD, PROCEED STRAIGHT INTO CARAVAN ROAD, OFFLOAD AND LOAD, TURN LEFT BETWEEN BLOCK BB AND DD, OFFLOAD AND LOAD, TURN RIGHT INTO BLOCK DD, OFFLOAD AND LOAD, PROCEED AND MAKE AU-TURN AT END OF ROAD CIRCLE, DROP OFF AND LOAD,

RETURN

FROM BLOCK DD END OF ROAD CIRCLE, PROCEED AND TURN RIGHT BETWEEN BLOCK DD AND BB, OFFLOAD AND LOAD, PROCEED AND TURN LEFT INTO MASHAMAITE GARAGE ROAD, OFFLOAD AND LOAD, PROCEED AND TURN LEFT INTO BUITERKANT STREET, PROCEED AND TURN RIGHT INTO RIETGAT MAIN TAXI RANK, OFFLOAD AND LOAD.

7.1.1.2 RIET-GAT TAXI RANK (MABOPANE) (Origin), SOSHANGUVE BLOCK P AND Y (Destination) -GPTSH(SOLLDTA)3513(1001KJ10021200056728)FROM SOSHANGUVE RETGAT MAIN TAXI RANK, LOAD, TURN LEFT INTO BUITEKANT STREET, PROCEED AND TURN RIGHT IN TO MASHAMAITE GARAGE ROAD, OFFLOAD AND LOAD, PROCEED AND TURN RIGHT INTO BLOCK SS, OFFLOAD AND LOAD, PROCEED STRAIGHT AND TURN LEFT INTO BLOCK P, OFFLOAD AND LOAD, PROCEED STRAIGHT INTO BLOCK Y, DROP OFF AND LOAD, TURN LEFT WITHIN BLOCK Y, OFFLOAD AND LOAD,

RETURN

FROM SOSHANGUVE BLOCK Y, LOAD, PROCEED INTO BLOCK P, TURN LEFT INTO MASHAMAITE ROAD, OFFLOAD AND LOAD, TURN LEFT INTO BUITERKANT STREET, OFFLOAD AND LOAD, PROCEED AND TURN RIGHT INTO RIETGAT MAIN TAXI RANK, DROP OFF AND LOAD.

7.1.1.2 RIET-GAT TAXI RANK (MABOPANE) (Origin), SOSHANGUVE BLOCK MM (Destination) -GPTSH(SOLLDTA)3514(1001KJ10021300056729)FROM SOSHANGUVE RETGAT MAIN TAXI RANK, LOAD, TURN LEFT INTO BUITEKANT STREET, PROCEED AND TURN RIGHT IN TO MASHAMAITE GARAGE ROAD, OFFLOAD AND LOAD, PROCEED AND TURN RIGHT INTO BLOCK SS, OFFLOAD AND LOAD, PROCEED STRAIGHT AND TURN LEFT INTO BLOCK P, OFFLOAD AND LOAD, PROCEED STRAIGHT INTO BLOCK Y, DROP OFF AND LOAD, TURN LEFT WITHIN BLOCK Y, OFFLOAD AND LOAD, PROCEED STRAIGHT AND TURN LEFT AT INTERSECTION, TURN LEFT INTO BLOCK MM, DROP OFF AND LOAD WITHIN BLOCK MM.

RETURN USING SAME ROUTE (OFFLOAD AND LOAD ALL THE WAY)

- 7.1.1.2 RIET-GAT TAXI RANK (MABOPANE) (Origin), SOSHANGUVE BLOCK KK, R, S, X AND P (Destination) -GPTSH(SOLLDTA)3515(1001KJ10021400056731)FROM RIETGAT MAIN TAXI RANK, LOAD, PROCEED AND TURN LEFT INTO BUITEKANT STREET, TURN RIGHT INTO MASHAMAITE ROAD, PROCEED TO BLOCK KK, OFFLOAD AND LOAD, TURN LEFT INTO BLOCK KK, TURN LEFT INTO SOUTPAN ROAD, PROCEED AND TURN RIGHT BETWEEEN BLOCK S AND R, OFFLOAD AND LOAD, PROCEED AND TURN RIGHT BETWEEEN BLOCK R AND X, OFFLOAD AND LOAD, PROCEED AND TURN RIGHT BETWEEEN BLOCK R AND P, OFFLOAD AND LOAD, PROCEED AND CROSS SOUTPAN ROAD, PROCEED STRAIGHT INTO MASHAMAITE ROAD, TURN LEFT INTO BUITEKANT STREET, OFFLOAD AND LOAD, PROCEED AND TURN RIGHT INTO RIETGAT MAIN TAXI RANK.
- 7.1.1.2 RIET-GAT TAXI RANK (MABOPANE) (Origin), SOSHANGUVE BLOCK X (Destination) -GPTSH(SOLLDTA)3516(1001KJ10021500056733)FROM RIETGAT MAIN TAXI RANK, LOAD, TURN LEFT INTO BUITEKANT STREET, TURN RIGHT INTO MASHAMAITE ROAD, OFFLOAD AND LOAD, PROCEED TO BLOCK KK, OFFLAOD AND LOAD, PROCEED AND TURN LEFT INTO M35, PROCEED AND TURN RIGHT BETWEEN BLOCK S AND R, PROCEED STRAIGHT AND ENTER SOSHANGUVE BLOLCK X, PROCEED AND CIRCULATE WITHIN BLOCK X, OFFLOAD AND LOAD.

RETURN WITH THE SAME ROUTE BACK TO RIETGAT TAXI RANK, OFFLOADING AND LOAD ALL THE WAY.

7.1.1.2 RIET-GAT TAXI RANK (MABOPANE) (Origin), SOSHANGUVE BLOCK S AND W (Destination) -GPTSH(SOLLDTA)3517(1001KJ10021600056734)FROM RIETGAT MAIN TAXI RANK, LOAD, PROCEED AND TURN LEFT INTO BUITEKANT STREET, TURN RIGHT INTO MASHAMAITE ROAD, PROCEED TO KK, OFFLOAD AND LOAD, PROCEED AND TURN LEFT INTO SOUTPAN ROAD (M35), OFFLOAD AND LOAD, TURN RIGHT AND PROCEED BETWEEN BLOCK S AND R, OFFLOAD AND LOAD, TURN LEFT BETWEEN BLOCK S AND W,

PROCEED AND TURN RIGHT INTO BLOCK W, OFFLOAD AND LOAD,

RETURN

FROM SOSHANGUVE BLOCK S AND W, LOAD, PROCEED AND TURN RIGHT BETWEEN S AND R, OFFLOAD AND LOAD, PROCEED AND TURN LEFT INTO SOUTPAN ROAD, OFFLOAD AND LOAD, TURN RIGHT INTO MASHAMAITE ROAD, OFFLOAD AND LOAD, TURN RIGHT INTO BUITEKANT ROAD, OFFLOAD AND LOAD, PROCEED AND TURN RIGHT INTO RIETGAT MAIN TAXI RANK, OFFLOAD AND LOAD

7.1.1.3 RIET-GAT TAXI RANK (MABOPANE) (Origin), SOSHANGUVE BLOCK FF, GG AND PP (Destination) -GPTSH(SOLLDTA)3518(1001KJ10021700056735)FROM RIETGAT MAIN TAXI RANK, LOAD, PROCEED AND TURN LEFT INTO BUITEKANT STREET, PROCEED AND TURN RIGHT INTO MASHAMAITE STREET, OFFLOAD AND LOAD, TURN LEFT INTO BLOCK FF, OFFLOAD AND LOAD, PROCEED AND TURN LEFT BETWEEN BLOCK FF AND GG, OFFLOAD AND LAOD, TURN RIGHT INTO BLOCK GG, OFFLOAD AND LOAD, PROCEED AND TURN RIGHT MANGOPE HIGHWAY, PROCEED AND TURN LEFT BETWEEN BLOCK HH AND CHRIS- HANI, OFFLOAD AND LOAD, PROCEED AND TURN RIGHT INTO BLOCK PP, OFFLOAD AND LOAD,

RETURN

FROM SOSHANGUVE CHRIS HANI (BLOCK PP), LOAD, PROCEED TO BLOCK HH, OFFLOAD AND LOAD, TURN LEFT BETWEEN BLOCK HH AND JJ, OFFLOAD AND LOAD, PROCEED STRAIGHT INTO BUITEKANT STREET, OFFLOAD AND LOAD, PROCEED AND TURN RIGHT INTO RIETGAT MAIN TAXI RANK, OFFLOAD AND LOAD.

7.1.1.3 RIET-GAT TAXI RANK (MABOPANE) (Origin), SOSHANGUVE BLOCK T AND V (Destination) -GPTSH(SOLLDTA)3519(1001KJ10021800056736)FROM RIETGAT MAIN TAXI RANK, LOAD, PROCEED AND TURN LEFT INTO BUITEKANT STREET, PROCEED AND TURN RIGHT INTO MASHAMAITE STREET, PROCEED AND TURN LEFT INTO SOUTPAN ROAD, PROCEED STRAIGHT UNTIL STOOTSKOOL, OFFLOAD AND LOAD, TURN RIGHT INTO HAMMANSKRAAL ROAD, TURN LEFT INTO BLOCK T, OFFLOAD AND LOAD, PROCEED AND TURN RIGHT INTO BLOCK V, OFFLOAD AND LOAD,

RETURN

FROM SOSHANGUVE BLOCK V, PROCEED AND TURN RIGHT INTO HAMMANSKRAAL ROAD, PROCEED AND TURN LEFT INTO BLOCKS W, R, X, Y, P, S, MM, OFFLOAD AND LOD, TURN RIGHT INTO SOUTPAN ROAD, TURN LEFT INTO MASHAMAITE ROAD, PROCEED STRAIGHT AND TURN RIGHT INTO RIETGAT MAIN TAXI RANK, OFFLOAD AND LOAD, ALL THE WAY.

7.1.1.3 RIET-GAT TAXI RANK (MABOPANE) (Origin), SOSHANGUVE BLOCK T AND V (Destination) -GPTSH(SOLLDTA)3520(1001KJ10021800056737)FROM RIETGAT MAIN TAXI RANK, LOAD, TURN LEFT INTO BUITEKANT STREET, PROCEED AND TURN RIGHT INTO MASHAMAITE ROAD, PROCEED STRAIGHT UNTIL BLOCK DD CROSSROAD, TURN LEFT INTO BLOCK FF OUTLINE, PROCEED AND TURN RIGHT INTO HAMMANSKRAL ROAD, PROCEED AND TURN LEFT INTO BLOCK T, OFFLOAD AND LOAD, PROCEED AND TURN RIGHT INTO BLOCK V, PROCEED AND TURN RIGHT INTO HAMMANSKRAAL ROAD,

RETURN

ROM SOSHANGUVE BLOCK V, PROCEED AND TURN RIGHT INTO HAMMANSKRAAL ROAD, PROCEED AND TURN LEFT INTO BLOCKS W, R, X, Y, P, S, MM, OFFLOAD AND LOD, TURN RIGHT INTO SOUTPAN ROAD, TURN LEFT INTO MASHAMAITE ROAD, PROCEED STRAIGHT AND TURN RIGHT INTO RIETGAT MAIN TAXI RANK, OFFLOAD AND LOAD, ALL THE WAY.

- 7.1.1.3 RIET-GAT TAXI RANK (MABOPANE) (Origin), SOUTPAN TEMPORARY ALLOCATED TAXI RANK (Destination) -GPTSH(SOLLDTA)3521(1001KJ10021900056738)FROM RIETGAT MAIN TAXI RANK, LOAD, PROCEED AND TURN LEFT INTO BUITEKANT STREET, PROCEED AND TURN RIGHT INTO MASHAMAITE ROAD, PROCEED STRAIGHT UNTIL BLOCK DD CROSSROAD, TURN LEFT INTO BLOCK FF OUTLINE, PROCEED AND TURN RIGHT INTO HAMMANSKRAL ROAD, TURN LEFT INTO M35, PROCEED STRAIGHT UNTIL SOUTPAN TRADING STORE, OFFLOAD AND LOAD, TURN RIGHT INTO SOSHANGUVE SOUTPAN SECTION, PROCEED TO SOUTPAN TEMPORARY ALLOCATED TAXI RANK, DROP OFF AND LOAD. RETURN USING SAME ROUTE:
- 7.1.1.3 RIET-GAT TAXI RANK (MABOPANE) (Origin), GA-RANKUWA MAIN TAXI RANK (Destination) -GPTSH(SOLLDTA)3522(1001KJ10021A00056739)FROM RIETGAT MAIN TAXI RANK, LOAD, TURN RIGHT INTO BUITERKANT STREET, PROCEED AND TURN RIGHT INTO COMMISIONER STREET, PROCEED UNTIL WALTER GARAGE, TURN LEFT BETWEEN BLOCK A AND B, DROP OFF ONLY, PROCEED INTO GARANKUWA ZONE 16, PROCEED TO RAMOGODU SECTION, OFFLOAD, TURN LEFT INTO TAILUS STATION, OFFLOAD, PROCEED AND TURN RIGHT INTO HOSPITAL ROAD, OFFLOAD, PROCEED AND TURN LEFT INTO GEORGE MOKHARI HOSPITAL MAIN TAXI RANK, DROP OFF AND LOAD.

RETURN BACK THE SAME ROUTE.

- 7.1.1.3 RIET-GAT TAXI RANK (MABOPANE) (Origin), GA-RANKUWA GEORGE MUKHARI HOSPITAL TAXI RANK (Destination) - GPTSH(SOLLDTA)3522.A1(1001KJ1001ON00056740)ALTERNATIVE: FROM RIETGAT MAIN TAXI RANK, LOAD, TURN RIGHT INTO BUITERKANT STREET, PROCEED AND TURN RIGHT INTO COMMISIONER STREET, PROCEED UNTIL WALTER GARAGE, TURN LEFT BETWEEN BLOCK A AND B, PROCEED UNTIL OLD BUS TERMINUS, TURN LEFT AND PROCEED AND PROCEED AND TURN RIGHT INTO LOVEDAY STREET AT TRAFFIC CIRCLE, TURN LEFT INTO MORULA SUN ROAD, PROCEED TO HEBRON ROAD, DROP OFF ONLY, PROCEED AND TURN LEFT INTO OK SHOPPING CENTRE, DROP OFF ONLY, PROCEED STRAIGHT AND JOIN GEORGE MOKHARI ROAD, PROCEED STRAIGHT AND TURN LEFT INTO GEORGE MOKHARI HOSPITAL MAIN TAXI RANK. DROP OFF AND LOAD, RETURN BACK USING SAME ROUTE.
- 7.1.1.3 RIET-GAT TAXI RANK (MABOPANE) (Origin), Ga-Rankuwa Hospital (Ga-Rankuwa) (Destination) -GPTSH(SOLLDTA)3522.A2(1001KJ1000MP00056741)ALTERNATIVE: FROM REITGAT MAIN TAXI RANK, LOAD, TURN RIGHT INTO BUITERKANT STREET, TURN RIGHT INTO RUTH FIRST ROAD, TURN LEFT INTO M17, PROCEED STRAIGHT AND TURN RIGHT INTO GEORGE MOKHARI ROAD, PROCEED AND TURN RIGHT INTO GEORGE MOKHARI MAIN TAXI RANK ENTER MAIN TAXI RANK, DROP OFF AND LOAD,

RETURN BACK USING THE SAME ROUTE.

7.1.1.3 RIET-GAT TAXI RANK (MABOPANE) (Origin), SOSHANGUVE EXTENSION 10 (Destination) -GPTSH(SOLLDTA)3523(1001KJ10021B00056742)FROM REITGAT MAIN TAXI RANK, LOAD, TURN RIGHT INTO BUITEKANT STREET, TURN RIGHT INTO RUTH FIRST ROAD, TURN LEFT INTO M17, TURN LEFT INTO BLOCK TT SHOPPING COMPLEX, PROCEED TO REFITLHILEPELE PRIMARY SCHOOL, OFFLOAD AND LOAD, TURN RIGHT INTO COLLEN TAVERN, OFFLOAD AND LOAD, TURN LEFT INTO MADIBA PRIMARY SCHOOL, OFFLOAD AND LOAD, PROCEED AND PASS DITAUNG SECTION NEXT TO ZCC CHURCH, TURN RIGHT INTO EXTENTION 3, OFFLOAD AND LOAD, PROCEED STRAIGHT UNTIL M20 CROSS ROAD, TURN RIGHT INTO KOPANONG RAILWAY STATION, DROP OFF AND LOAD, TURN RIGHT INTO SOSHANGUVE EXTENTION 4, DROP OFF AND LOAD, PROCEED TO PHOMOLONG STATION, OFFLOAD AND LOAD, TURN LEFT INTO M20, PROCEED UNTIL SOSHANGUVE EXTENTION 5, DROP OFF AND LOAD, TURN LEFT INTO SOSHANGUVE EXTENTION 9, DROP OFF AND LOAD, TURN RIGHT INTO EXTENTION 10, DROP OFF AND LOAD, PROCEED STRAIGHT AND PASS TUMISANG DAY CARE CENTRE, PROCEED TO BOIPELO DAY CARE CENTRE, DROP OFF AND LOAD, PROCEED TO KGETHEGO DAY CARE CENTRE, DROP OFF AND LOAD, PROCEED TO AYANDA PRIMARY SCHOOL OFFLOAD AND LOAD, PROCEED TO NEW SOUTH AFRICA HARDWARE, OFFLOAD AND LOAD, TURN LEFT INTO SOSHANGUVE EXTENTION 2, OFFLOAD AND LOAD, PROCEED AND TURN RIGHT INTO ITUMELENG PRIMARY SCHOOL ROAD, DROP OFF AND LOAD, TURN LEFT INTO SEKHIKHUNI STREET, PROCEED STRAIGHT AND JOIN M17, DROP OFF AND LOAD,

RETURN BACK THE SAME ROUTE

7.1.1.3 RIET-GAT TAXI RANK (MABOPANE) (Origin), SOSHANGUVE EXTENTION 10, 12 AND 13 (Destination) -GPTSH(SOLLDTA)3523.A1(1001KJ10021C00056744)ALTERNATIVE: FROM RIETGAT MAIN TAXI RANK, LOAD, TURN RIGHT INTO BUITERKANT STREET, TURN RIGHT INTO RUTH FIRST STREET, OFFLOAD AND LOAD, TURN LEFT INTO M17, OFFLOAD AND LOAD, PROCEED STRAIGHT BETWEEN BLOCK TT AND EXTENTION 1, OFFLOAD AND LOAD, PROCEED AND TURN LEFT IKNTO HEBRON ROAD, OFFLOAD AND LOAD, TURN LEFT INTO EXTENTION 13 AND 12, DROP OFF AND LOAD, PROCEED AND TURN LEFT INTO EXTENTION 10, DROP OFF AND LOAD, PROCEED AND TURN RIGHT INTO KGETHEGO DAY CARE CENTRE ROAD, OFFLOAD AND LOAD, PROCEED TO AYANDA DAY CARE CENTRE, OFFLOAD AND LOAD, RETURN BACK USING THE SAME ROUTE.

7.1.1.3 RIET-GAT TAXI RANK (MABOPANE) (Origin), SOSHANGUVE EXTENTION 1 (Destination) -GPTSH(SOLLDTA)3523.A2(1001KJ10021D00056745)ALTERNATIVE: FROM RIETGAT MAIN TAXI RANK, LOAD, TURN RIGHT INTO BUITERKANT STREET, TURN RIGHT INTO RUTH FIRST ROAD, TURN LEFT INTO M17, TURN RIGHT AT FOURWAY STOP, PROCEED AND ENTER EXTENTION 1, DROP OFF AND LOAD, RETURN: FROM SOSHANGUVE EXTENSION 1, LOAD, PROCEED STRAIGHT INTO HEBRON ROAD, OFFLOAD AND LOAD, PROCEED AND TURN LEFT INTO M17, PROCEED AND TURN RIGHT INTO RUTH FIRST ROAD, PROCEED AND TURN LEFT INTO BUITEKANT STREET, PROCEED AND TURN LEFT INTO RIETGAT MAIN TAXI RANK,

7.1.1.4 RIET-GAT TAXI RANK (MABOPANE) (Origin), WONDERBOOM STATION MAIN TAXI RANK (Destination) -GPTSH(SOLLDTA)3524(1001KJ1001U300056747)FROM RIETGAT MAIN TAXI RANK, LOAD, TURN RIGHT INTO BUITERKANT STREET, TURN LEFT INTO COMMISIONER STREET, OFF- RAMP INTO R566 (ROSSLYN ROAD), TURN RIGHT INTO WILLEM KRUYWAGEL ROAD, DROP OFF AND LOAD, PROCEED AND TURN LEFT INTO DAAN DEWAT NEL ROAD, OFFLOAD AND LOAD, PROCEED AND TURN LEFT INTO GERRIET MARITZ STREET,

OFFLOAD AND LOAD, PROCEED AND TO OK SHOPPING COMPLEX, OFFLOAD AND LOAD, PROCEED INTO GERITZ MARITZ STREET, OFFLOAD AND LOAD, TURN RIGHT INTO KOOS DELAREY STREET, OFFLAOD AND LOAD, TURN LEFT INTO RACHEL- DE BEER STREET, DROP OFF AND LOAD, PROCEED UNTIL WONDERBOOOM STATION MAIN TAXI RANK, DROP OFF AND LOAD.

RETURN:

FROM WONERBOOM MAIN TAXI RANK, LOAD, TURN RIGHT INTO RACHEL DE-BEER STREET, TURN LEFT INTO KOOS DELAREY ROAD, PROCEED AND TURN RIGHT INTO DAAN DE-WET NEL SREET, TURN LEFT INTO WILLEM KRYWAGEL ROAD, TURN RIGHT AND JOIN R566, PROCEED AND ON RAMP LEFT ONTO R80, PROCED INTO COMMISSIONER STREET, OFFLOAD, TURN RIGHT INTO BUITERKANT STREET, OFFLOAD, PROCEED AND TURN LEFT INTO RIETGAT MAIN TAXI RANK, OFFLOAD AND LAOD,

7.1.1.4 RIET-GAT TAXI RANK (MABOPANE) (Origin), SOSHANGUVE BLOCK NN (Destination) -GPTSH(SOLLDTA)3512.A1(1001KJ1002000057152)ALTERNATIVE:A1 FROM SOSHANGUVE RIETGAT MAIN TAXI RANK, LOAD, PROCEED STRAIGHT INTO CARAVAN ROAD, OFFLOAD AND LOAD, TURN LEFT BETWEEN BLOCK BB AND DD, OFFLOAD AND LOAD, TURN RIGHT INTO BLOCK DD, OFFLOAD AND LOAD, PROCEED AND MAKE A U-TURN AT END OF ROAD CIRCLE, DROP OFF AND LOAD,

RETURN

FROM BLOCK DD END OF ROAD CIRCLE, PROCEED AND TURN RIGHT BETWEEN BLOCK DD AND BB, OFFLOAD AND LOAD, PROCEED AND TURN LEFT INTO MASHAMAITE GARAGE ROAD, OFFLOAD AND LOAD, PROCEED AND TURN LEFT INTO BUITERKANT STREET, PROCEED AND TURN RIGHT INTO RIETGAT MAIN TAXI RANK, OFFLOAD AND LOAD.

- 7.1.1.4 SOSHANGUVE RIETGAT MAIN TAXI RANK (Origin), polokwane pick `n pay taxi rank (Pietersburg) (Destination) -GPTSH(SOLLDTA)3525.INP(10010K520AJX10119560)FROM RIETGAT TAXI RANK LOAD, TURN LEFT INTO BUITEKANT STREET, TURN RIGHT INTO MASHMAID STREET, PROCEED STRAIGHT AND TURN LEFT INTO OUTLINE ROAD, PROCEED AND TURN RIGHT INTO LUCAS MANGOPE ROAD, PROCEED STRAIGHT UNTIL HAMMANSKRAAL AND TURN RIGHT INTO SAPS COLLEGE ROAD AND TURN RIGHT INTO R101, TURN LEFT INTO SECOND ROBOTS, PROCEED STRAIGHT AND TURN LEFT INTO N1 NORTH, PROCEED STRAIGHT AND PASS MANZOLE, MANTSOLE, OFF RAMP INTO MOKGOPONG, ON R101, PROCEED STRAIGHT ON MOKOPANE ON THABO MBEKI ROAD, PROCEED STRAIGHT INTO R101 UNTIL POLOKWANE TURN LEFT INTO BOK STREET PROCEED STRAIGHT AND TURN RIGHT INTO RISSIK STREET,TURN RIGHT INTO PAUL KRUGER STREET UNTIL POLOKWANE PICK'N PAY TAXI RANK DROP OFF AND LOAD AND RETURN BACK SAME ROUTE TO RIETGAT TAXI RANK.
- 7.1.1.4 SOSHANGUVE RIETGAT MAIN TAXI RANK (Origin), polokwane pick 'n pay taxi rank (Pietersburg) (Destination) -GPTSH(SOLLDTA)3525.A1.INP(10010K520AJX10119561)FROM RIETGAT TAXI RANK LOAD, TURN LEFT INTO BUITEKANT STREET, TURN RIGHT INTO MASHMAID STREET, PROCEED STRAIGHT AND TURN LEFT INTO OUTLINE ROAD, PROCEED AND TURN RIGHT INTO LUCAS MANGOPE ROAD, PROCEED STRAIGHT UNTIL HAMMANSKRAAL, PROCEED STRAIGHT ON LUCAS MANGOPE TURN RIGHT INTO TEMBA SHOPPING COMPLEX AND TURN RIGHT AN DPROCEED STRAIGHT ON LUCAS MANGOPE TURN RIGHT INTO TEMBA SHOPPING COMPLEX AND TURN RIGHT AN DPROCEED STRAIGHT SND TURN LEFT INTO R101, PASS MOKOPONG, PROCEED STRAIGHT ON MOKOPANE ON THABO MBEKI ROAD, PROCEED STRAIGHT ON R101 UNTIL POLOKWANE TURN LEFT INTO BOK STREET PROCEED STRAIGHT AND TURN RIGHT INTO RISSIK STREET, TURN RIGHT INTO PAUL KRUGER STREET UNTIL POLOKWANE PICK'N PAY TAXI RANK DROP OFF AND LOAD AND RETURN BACK SAME ROUTE TO RIETGAT TAXI RANK.
- 7.1.1.4 SOSHANGUVE RIETGAT MAIN TAXI RANK (Origin), polokwane pick `n pay taxi rank (Pietersburg) (Destination) -GPTSH(SOLLDTA)3525.A2.INP(1001OK520AJX10119562)FROM RIETGAT TAXI RANK LOAD, TURN LEFT INTO BUITEKANT STREET, TURN LEFT INTO COMMISIONER STREET, TURN LEFT INTI MOPANE STREET TUTN LEFT INTO ROOIVAAL ROAD, TURN LEFT INTO BUILT ROAD, TURN LEFT INTO LESHOF ROAD, TURN LEFT INTO WARMBATH ROAD TURN LEFT INTO MARRY HILL ROAD, TURN LEFT INTO N1 NORTH, PROCEED STRAIGHT INTO POLOKWANE PICK'N PAY TAXI RANK AND RETURN BACK SAME ROUTE TO RIETGAT TAXI RANK.
- 7.1.1.4 SOSHANGUVE RIETGAT MAIN TAXI RANK (Origin), Giyani Taxi Rank (Destination) -GPTSH(SOLLDTA)3526.INP(1001OK520AJX10119563)FROM RIETGAT TAXI RANK LOAD, TURN TURN LEFT INTO BUITEKANT STREET, TURN RIGHT INTO MASHMAID STREET, PROCEED STRAIGHT AND TURN LEFT INTO OUTLINE ROAD, PROCEED AND TURN RIGHT INTO LUCAS MANGOPE ROAD, PROCEED STRAIGHT UNTIL HAMMANSKRAAL AND TURN RIGHT INTO SAPS COLLEGE ROAD AND TURN RIGHT INTO R101, TURN LEFT INTO SECOND ROBOTS, PROCEED STRAIGHT AND TURN LEFT INTO N1 NORTH, PROCEED STRAIGHT AND PASS MANZOLE, MANTSOLE, OFF RAMP INTO MOKGOPONG, ON R101, PROCEED STRAIGHT ON MOKOPANE ON THABO MBEKI ROAD,PROCEED STRAIGHT ON R101 UNTIL POLOKWANE, PROCEED STRIGHT IN GROBLER STREET, TURN LEFT INTO MOEKETSI ROAD, PROCEED STRIGHT INTO MAPALOLE AND PROCEED STRAIGHT INTO MAPAPATI VILLAGE, TURN RIGHT INTO GIYANE TAXI RANK LOFF LOAD AND LOAD AND RETURN BACK SAME ROUTE TO RIETGAT TAXI RANK.

7.1.1.4 SOSHANGUVE RIETGAT MAIN TAXI RANK (Origin), Kwamhlanga NU (Kwamahlanga) (Destination) -GPTSH(SOLLDTA)3527(10010K8201D510119564)3527 FROM RIETGAT TAXI RANK LOAD TURN RIGHT INTO BUITEKANT STREET TURN LEFT INTO COMMISIONER TURNLEFT INTO MOPANE ROAD, TURN RIGHT INTO M35 SOUTPAN ROAD, TRUN LEFT INTO ROOIVAAL ROAD, TURN LEFT INTI WARMBATH ROAD, TURN LEFT INTO VAALMASDAL ROAD AND PASS VAALMANSDAL MILITARY BASE, PROCEED STRAIGHT AND TURN RIGHT INTO 573 ROAD MOLOTO ROAD, PROCEED STRAIGHT AND PASS MOLOTO PROCEED AND TURN INTO KWAMHLANGA TAXI RANK FROP OFF AND LOAD AND RETURN BACK SAME ROUTE TO RIETGAT TAXI RANK.

1) AOGPGP0126067 1	2) MD SHAKWANE 7204165340085	SOSHANGUVE	SOSHANGUVE, PRETORIA, 0152 LOCAL & LONG DISTANCE TAXI
4) not available	New OL	ASSOCIATION 5) 1 x 15 (Seating)	
6)		Gazette Number:	GPGTSHW914 (17 Jul 2019)

7.1.) Proposed List of Routes

7.1.1.) Minibus taxi-type service

7.1.1.1. SOSHANGUVE RIETGAT MAIN TAXI RANK (Origin), SOSHANGUVE BLOCK F, G AND H. (TRANSFER) (Destination) -GPTSH(SOLLDTA)3501(1001OK10020W00056661)FROM RIETGAT MAIN TAXI RANK, LOAD, TURN RIGHT INTO BUITEKANT STREET, TURN LEFT INTO F WEST ROUTE, PROCEED STRAIGHT, TURN LEFT INTO OLD OFFICE ROAD, AT 3 WAY STOP TURN LEFT INTO TOTAL GARAGE ROAD BLOCK F, PROCEED STRAIGHT BETWEEN BLOCK F AND H, PROCEED STRAIGHT PASS FALALA UNTIL ENGEN GARAGE, BLOCK CC. RETURN BACK LOADING AND OFFLOADING, TURN LEFT INTO VILAKAZI ROAD, PROCEED STRAIGHT AND TURN RIGHT INTO COLLEGE ROAD PROCEED STRAIGHT UNTIL TRANSFER, DROP OFF AND LOAD ALONG THE ROUTE.

RETURN BACK THE SAME ROUTE TO RIETGAT MAIN TAXI RANK.

7.1.1.2. SOSHANGUVE RIETGAT MAIN TAXI RANK (Origin), SOSHANGUVE BLOCK F, G AND H. (TRANSFER) (Destination) - GPTSH(SOLLDTA)3501.A1(1001OK10020W00056663)ALTERNATIVE :A1

FROM RIETGAT MAIN TAXI RANK, LOAD, PROCEED STRAIGHT INTO CARAVAN ROAD, TURN RIGHT INTO BLOCK AA, DROP OFF AND LOAD, PROCEED INTO NYATHIKAZI ROAD. DROP OFF AND LOAD, PROCEED AND TURN LEFT INTO BUITEKANT STREET, DROP OFF AND LOAD, TURN LEFT INTO F WEST ROAD, DROP OFF AND LOAD, PROCEED STRAIGHT AND TURN LEFT INTO OLD OFFICE ROAD, AT 3 WAY STOP TURN LEFT INTO TOTAL GARAGE ROAD BLOCK F, PROCEED STRAIGHT BETWEEN BLOCK F AND H, PROCEED STRAIGHT PASS FALALA UNTIL ENGEN GARAGE, BLOCK CC. RETURN BACK LOADING AND OFFLOADING, TURN LEFT INTO VILAKAZI ROAD, PROCEED STRAIGHT AND TURN RIGHT INTO COLLEGE ROAD PROCEED STRAIGHT UNTIL TRANSFER, DROP OFF AND LOAD ALONG THE ROUTE.

7.1.1.3. RIET-GAT TAXI RANK (MABOPANE) (Origin), SOSHANGUVE BLOCK K, L AND M ENDING AT CIRCUIT OFFICE (Destination) - GPTSH(SOLLDTA)3501.A3(1001KJ10020X00056672)ALTERNATIVE:3 FROM RIETGAT MAIN TAXI RANK, LOAD, TURN RIGHT INTO BUITERKANT STREET, PROCEED AND TURN RIGHT INTO BLOCK K, DROP OFF AND LOAD, PROCEED STRAIGHT INTO BLOCK M, DROP OFF AND LOAD, PROCEED UNTIL SOSHANGUVE TSHWANE UNIVERSITY OF TECHNOLOGY, DROP OFF AND LOAD, TURN RIGHT INTO T.U.T ROAD, PROCEED UNTIL CIRCUIT OFFICE, DROP OFF AND LOAD.

RETURN:

FROM CIRUIT OFFICE, LOAD, PROCEED STRAIGHT UNTIL T.U.T MAIN GATE, DROP OFF AND LOAD, PROCEED AND TURN RIGHT INTO PHILLIP ROAD, TURN RIGHT INTO BLOCK V V, PROCEED WITHIN BLOCK V V, TURN RIGHT INTO PHILLIP ROAD, PROCEED UNTIL TRANSFER ROAD, DROP OFF AND LOAD, PROCEED STRAIGHT AND RETURN BACK TO RIERGAT MAIN TAXI RANK.

7.1.1.4. RIET-GAT TAXI RANK (MABOPANE) (Origin), SOSHANGUVE BLOCK K, L AND M ENDING AT CIRCUIT OFFICE (Destination) - GPTSH(SOLLDTA)3501.A4(1001KJ10020X00056674)ALTERNATIVE:A4 FROM RIETGAT MAIN TAXI RANK, LOAD, TURN RIGHT INTO BUITERKANT STREET, PROCEED AND TURN RIGHT UNTIL BLOCK K (POWER STATION) PROCEED WITHIN BLOCK K, PROCEED AND PASS MASHIGO FUNERAL UNDERTAKER, PROCEED TURN RIGHT AT KALALA SHOPPING CENTRE (HILTOP), PROCEED STRAIGHT UNTIL T.JUNCTION AND TURN LEFT INTO T.U.T ROAD, TURN RIGHT AND PROCEED TOWARDS T.U.T MAIN GATE, PROCEED AND TURN LEFT INTO PHILLIP ROAD, DROP OFF AND LOAD, TURN RIGHT INTO BLOCK V V, PROCEED WITHIN BLOCK V V, TURN RIGHT INTO PHILLIP ROAD, PROCEED UNTIL TRANSFER ROAD, DROP OFF AND LOAD,

PROCEED STRAIGHT AND RETURN BACK TO RIERGAT MAIN TAXI RANK.

- 7.1.1.5. RIET-GAT TAXI RANK (MABOPANE) (Origin), ROSSLYN MAIN TAXI RANK (Destination) -
 - GPTSH(SOLLDTA)3502(1001KJ1001Q600056680)NO INFORMATION ON ARTA FORM

FROM REITGAT MAIN TAXI RANK, LOAD, TURN RIGHT INTO BUITERKANT STREET, PROCEED AND PASS COMMISIONER STREET, TURN RIGHT INTO RUTH FIRST STREET, TURN LEFT INTO M17, TURN LEFT INTO M20 (HEBRON ROAD), PROCEED AND TURN RIGHT INTO M20 (ROSSLYN ROAD), TURN RIGHT INTO KITSHOFF STREET, DROP OFF ONLY, TURN LEFT INTO PIET RAUTERNBACH STREET, DROP OFF ONLY, TURN LEFT INTO R566, DROP OFF, TURN RIGHT INTO HARDIE MULLER STREET, DROP OFF, PROCEED AND TURN RIGHT INTO FRANCE DU TOIT STREET, DROP OFF, PROCEED UNTIL BMW FACTORY, DROP OFF, TURN RIGHT INTO COR DELFOS STREET, DROP OFF, TURN RIGHT INTO HENDRIC VAN ECK STREET, DROP OFF, PROCEED AND TURN RIGHT INTO ERNEST OPPENHEIMER STREET, DROP OFF, PROCEED AND TURN RIGHT INTO FRANCE DU TOIT STREET, DROP OFF, TURN RIGHT INTO HENDRIC VAN ECK STREET, DROP OFF, PROCEED AND TURN RIGHT INTO ERNEST OPPENHEIMER STREET, DROP OFF, PROCEED AND TURN RIGHT INTO PIET PRETORIUS STREET, PROCEED AND TURN RIGHT INTO M20 (ROSSLYN ROAD), PROCEED AND TURN RIGHT INTO PIET PRETORIUS STREET, PROCEED AND TURN RIGHT INTO ROSSLYN MAIN TAXI RANK, DROP OFF AND LOAD. RETURN

FROM ROSSLYN MAIN TAXI RANK, TURN LEFT INTO PIET PRETORIUS STREET, TURN LEFT INTO M20 ROSSLYN ROAD, PROCEED AND TURN LEFT M20 (HEBRON ROAD), TURN RIGHT INTO M17, PROCEED AND TURN RIGHT INTO RUTH FIRST ROAD, TURN LEFT INTO BUITEKANT STREET, PROCEED STRAIGHT TO RIETGAT MAIN TAXI RANK DROP OFF AND LOAD.

7.1.1.6. RIET-GAT TAXI RANK (MABOPANE) (Origin), AKASIA STATION MAIN TAXI RANK (Destination) -GPTSH(SOLLDTA)3503(1001KJ10020Y00056685)FROM RIETGAT MAIN TAXI RANK, LOAD, TURN RIGHT INTO BUITEKANT STREET, PROCEED AND PASS COMMISIONER STREET, TURN RIGHT INTO RUTH FIRST STREET, TURN LEFT INTO M17, TURN LEFT INTO M20 (HEBRON ROAD), PROCEED AND TURN RIGHT INTO M20 (ROSSLYN ROAD), TURN RIGHT INTO PIET PRETORIUS STREET, PROCEED AND TURN LEFT INTO DE-WAAL STREET, TURN RIGHT INTO DOREEN LAAN STREEET, PROCEED AND TURN LEFT INTO FRED OTTO STREET, PROCEED AND ENTER AKASIA STATION MAIN TAXI RANK, DROP OFF AND LOAD.

RETURN USING SAME ROUTE

7.1.1.7. RIET-GAT TAXI RANK (MABOPANE) (Origin), PRETORIA BLOED STREET RETAIL PARK MAIN TAXI RANK (Destination) - GPTSH(SOLLDTA)3505(1001KJ1001MX00056687)FROM RIETGAT MAIN TAXI RANK, LOAD, TURN RIGHT INTO BUITERKANT STREET, PROCEED AND TURN LEFT INTO COMMISIONER STREET, PROCEED STRAIGHT INTO R80, PROCEED STRAIGHT AND TURN RIGHT INTO DF MALAN ROAD, TURN LEFT INTO BOOM STREET, OFFLOAD, TURN RIGH INTO SCHURBAT STREET, DROP OFF ONLY, TURN LEFT INTO VERMEULEN STREET, DROP OFF, TURN LEFT INTO VAN DER- WALT STREET, DROP OFF ONLY, TURN RIGHT INTO BOOM STREET, DROP OFF, TURN RIGHT INTO PRINSLO STREET, TURN RIGHT INTO BLOED STREET, PROCEED AND TURN RIGHT INTO BLOED STREET RETAIL PARK MAIN TAXI RANK. DROP OFF AND LOAD.

RETURN :

FROM BLOED MAIN TAXI RANK, LOAD, TURN RIGHT INTO BLOED STREET, TURN RIGHT INTO DF MALAN ROAD, TURN LEFT INTO R80, PROCEED STRAIGHT INTO COMMISSIONER STREET, PROCEED AND TURN RIGHT INTO BUITERKANT STREET, PROCEED AND TURN LEFT IINTO RIETGAT MAIN TAXI RANK. DROP OFF.

7.1.1.8. RIET-GAT TAXI RANK (MABOPANE) (Origin), PRETORIA BLOED STREET RETAIL PARK MAIN TAXI RANK (Destination) - GPTSH(SOLLDTA)3505.A1(1001KJ1001MX00056690)A1 ALTERNATIVE:A1 FROM RIETGAT MAIN TAXI RANK, LOAD, TURN RIGHT INTO BUITERKANT STREET, PROCEED AND TURN LEFT INTO COMMISIONER STREET, PROCEED STRAIGHT INTO R80, PROCEED STRAIGHT AND TURN RIGHT INTO DF MALAN ROAD, TURN LEFT INTO BOOM STREET, OFFLOAD, TURN RIGHT INTO SCHUBARD STREET, OFFLOAD, TURN LEFT INTO VERMEULEN STREET, OFFLOAD, TURN LEFT INTO DU TOIT STREET, OFFLOAD, PROCEED AND TURN LEFT INTO BLOED STREET, OFFLOAD, PROCEED AND TURN RIGHT INTO BLOED STREET RETAIL PARK MAIN TAXI RANK, DROP OFF AND LOAD.

RETURN :

FROM BLOED MAIN TAXI RANK, LOAD, TURN RIGHT INTO BLOED STREET, TURN RIGHT INTO DF MALAN ROAD, TURN LEFT INTO R80, PROCEED STRAIGHT INTO COMMISSIONER STREET, PROCEED AND TURN RIGHT INTO BUITERKANT STREET, PROCEED AND TURN LEFT IINTO RIETGAT MAIN TAXI RANK. DROP OFF.

7.1.1.9. RIET-GAT TAXI RANK (MABOPANE) (Origin), WONDERPARK SHOPPING COMPLEX TAXI RANK (Destination) -GPTSH(SOLLDTA)3504(1001KJ1001UM00056697)FROM RIETGAT MAIN TAXI RANK, LOAD, TURN RIGHT INTO BUITEKANT STREET, PROCEED AND PASS COMMISIONER STREET, TURN RIGHT INTO RUTH FIRST STREET, TURN LEFT INTO M17, TURN LEFT INTO M20 (HEBRON ROAD), PROCEED AND TURN RIGHT INTO M20 (ROSSLYN ROAD), TURN RIGHT INTO PIET PRETORIUS STREET, PROCEED AND TURN LEFT INTO DE-WAAL STREET, TURN RIGHT INTO DOREEN LAAN STREEET, TURN LEFT INTO FIRST AVENUE, TURN RIGHT INTO REGINALD LAAN STREET, TURN LEFT INTO DALE LAAN, DROP OFF AND LOAD, PROCEED TO AKASIA MUNICIPALITY OFFICES, OFFLOAD AND LOAD, TURN RIGHT INTO HENDRICK STREET, TURN LEFT INTO WONDERPARK SHOPPING COMPLEX, OFFLOAD AND LOAD. RETURN BACK USING THE SAME ROUTE.

7.1.1.1 RIET-GAT TAXI RANK (MABOPANE) (Origin), PRETORIA BLOED STREET RETAIL PARK MAIN TAXI RANK (Destination) - GPTSH(SOLLDTA)3505.A4(1001KJ1001MX00056702)ALTERNATIVE:A4 FROM RIETGAT MAIN TAXI RANK, LOAD, TURN RIGHT INTO BUITERKANT STREET, PROCEED AND TURN LEFT INTO COMMISIONER STREET, PROCEED STRAIGHT INTO R80, PROCEED AND TURN RIGHT INTO DF MALAN ROAD, TURN LEFT INTO BOOM STREET, OFFLOAD, PROCEED AND TURN RIGHT INTO PAUL KRUGER, OFFOAD, TURNLEFT INTO VERMEULIN STREET, OFFLOAD, TURN LEFT INTO VANDER WALT STREET, OFFLOAD, TURN RIGHT INTO BOOM STREET, OFFLOAD, TURN RIGHT INTO PRINSLO STREET, PROCEED AND TURN RIGHT INTO BLOED STREET RATEIL PARK MAIN TAXI RANK.

RETURN :

FROM BLOED MAIN TAXI RANK, LOAD, TURN RIGHT INTO BLOED STREET, TURN RIGHT INTO DF MALAN ROAD, TURN LEFT INTO R80, PROCEED STRAIGHT INTO COMMISSIONER STREET, PROCEED AND TURN RIGHT INTO BUITERKANT STREET, PROCEED AND TURN LEFT IINTO RIETGAT MAIN TAXI RANK. DROP OFF.

7.1.1.1 RIET-GAT TAXI RANK (MABOPANE) (Origin), PRETORIA BLOED STREET RETAIL PARK MAIN TAXI RANK (Destination) - GPTSH(SOLLDTA)3505.A5(1001KJ1001MX00056709)ALTERNATIVE :A5 FROM RIETGAT MAIN TAXI RANK, LOAD, TURN RIGHT INTO BUITERKANT STREET, PROCEED AND TURN LEFT INTO COMMISIONER STREET, PROCEED STRAIGHT INTO R80, PROCEED AND OFF-RAMP LEFT INTO BREMMER STREET, OFFLOAD, PROCEED AND TURN LEFT INTO MOOT STREET, OFFLOAD, TURN RIGHT INTO DF MALAN ROAD, OFFLOAD, PROCEED AND TURN LEFT INTO BOOM STREET, OFFLOAD, PROCEED AND TURN RIGHT INTO PRINSLO STREET, OFFLOAD, TURN RIGHT INTO BLOED STREET, PROCEED AND TURN RIGHT INTO BLOED STREET MAIN TAXI RANK.

RETURN :

FROM BLOED MAIN TAXI RANK, LOAD, TURN RIGHT INTO BLOED STREET, TURN RIGHT INTO DF MALAN ROAD, TURN LEFT INTO R80, PROCEED STRAIGHT INTO COMMISSIONER STREET, PROCEED AND TURN RIGHT INTO BUITERKANT STREET, PROCEED AND TURN LEFT IINTO RIETGAT MAIN TAXI RANK. DROP OFF.

7.1.1.1 RIET-GAT TAXI RANK (MABOPANE) (Origin), SOSHANGUVE BLOCK HH (Destination) -GPTSH(SOLLDTA)3510(1001KJ10021100056710)FROM RIETGAT MAIN TAXI RANK, LOAD, TURN LEFT INTO BUITEKANT STREET, PROCEED TO BLOCK IA TO FF, DROP OFF AND LOAD, PROCEED TO BLOCK LL AND GG, OFFLOAD AND LOAD, PROCEED TO BLOCK JJ AND HH, DROP OFF AND LOAD, TURN RIGHT INTO BLOCK HH, DROP OFF AND LOAD,

RETURN:

FROM SOSHANGUVE BLOCK HH, LOAD, PROCEED AND TURN LEFT INTO LERATO BOTTLE STORE ROAD, OFFLOAD AND LOAD, TURN LEFT INTO BUITEKANT STREET, LOAD AND OFFLOAD, PROCEED AND TURN RIGHT INTO RIETGAT MAIN TAXI RANK.

7.1.1.1 SOSHANGUVE RIETGAT MAIN TAXI RANK (Origin), SOSHANGUVE BLOCK F, G AND H. (TRANSFER) (Destination) -GPTSH(SOLLDTA)3501.A2(10010K10020W00056711)ALTERNATIVE : FROM REITGAT MAIN TAXI RANK, LOAD, TURN RIGHT INTO BUITEKANT STREET, TURN LEFT AT GARDEN CENTRE, PROCEED STRAIGHT AND TURN LEFT INTO TOTAL GARAGE ROAD, PROCEED AND TURN RIGHT INTO HALALA ROAD, TURN RIGHT INTO COLLEGE ROAD. PROCEED STRAIGHT UNTIL TRANSFER, DROP OFF AND LOAD ALONG THE ROUTE.

RETURN BACK THE SAME ROUTE TO RIETGAT MAIN TAXI RANK.

7.1.1.1 RIET-GAT TAXI RANK (MABOPANE) (Origin), PRETORIA BLOED STREET RETAIL PARK MAIN TAXI RANK (Destination) - GPTSH(SOLLDTA)3505.A2(1001KJ1001MX00056712)ALTERNATIVE: FROM RIETGAT MAIN TAXI RANK, LOAD, TURN RIGHT INTO BUITERKANT STREET, PROCEED AND TURN LEFT INTO COMMISIONER STREET, PROCEED STRAIGHT INTO R80, PROCEED STRAIGHT AND TURN RIGHT INTO DF MALAN, TURN LEFT INTO BOOM STREET, DROP OFF, TURN RIGH INTO SCHURBAT STREET, DROP OFF ONLY, TURN LEFT INTO VERMEULEN STREET, DROP OFF, PROCEED STRAIGHT AND TURN LEFT INTO BEATRIX STREET, DROP OFF, TURN RIGHT INTO DR SAVAGE ROAD, DROP OFF, PROCEED AND TURN RIGHT INTO BLOED STREET, DROP OFF, PROCEED AND TURN RIGHT INTO BLOED STREET MAIN TAXI RANK, DROP OFF AND LOAD.

RETURN :

FROM BLOED MAIN TAXI RANK, LOAD, TURN RIGHT INTO BLOED STREET, TURN RIGHT INTO DF MALAN ROAD, TURN LEFT INTO R80, PROCEED STRAIGHT INTO COMMISSIONER STREET, PROCEED AND TURN RIGHT INTO

BUITERKANT STREET, PROCEED AND TURN LEFT IINTO RIETGAT MAIN TAXI RANK. DROP OFF.

7.1.1.1 RIET-GAT TAXI RANK (MABOPANE) (Origin), PRETORIA BLOED STREET RETAIL PARK MAIN TAXI RANK (Destination) - GPTSH(SOLLDTA)3505.A3(1001KJ1001MX00056713)ALTERNATIVE : FROM RIETGAT MAIN TAXI RANK, LOAD, TURN RIGHT INTO BUITERKANT STREET, PROCEED AND TURN LEFT INTO COMMISIONER STREET, PROCEED UNTIL R80, PROCEED STRAIGHT AND TURN RIGHT INTO DF MALAN ROAD, TURN LEFT INTO BOOM STREET, OFFLOAD, TURN RIGHT INTO SCHURBAT STREET, DROP OFF ONLY, TURN LEFT INTO VERMEULEN STREET, OFFLOAD, PROCEED AND TURN LEFT INTO BEATRIX STREET, OFFLOAD, PROCEED AND TURN LEFT INTO PROES STREET, OFFLOAD, TURN RIGHT INTO DU TOIT STREET, OFFLOAD, PROCEED STRAIGHT AND JOIN BLOED STREET, TURN RIGHT INTO BLOED STREET MAIN TAXI RANK. DROP OFF AND LOAD.

RETURN :

FROM BLOED MAIN TAXI RANK, LOAD, TURN RIGHT INTO BLOED STREET, TURN RIGHT INTO DF MALAN ROAD, TURN LEFT INTO R80, PROCEED STRAIGHT INTO COMMISSIONER STREET, PROCEED AND TURN RIGHT INTO BUITERKANT STREET, PROCEED AND TURN LEFT IINTO RIETGAT MAIN TAXI RANK. DROP OFF.

7.1.1.1 RIET-GAT TAXI RANK (MABOPANE) (Origin), PRETORIA BELLE OMBRE MAIN TAXI RANK (Destination) -GPTSH(SOLLDTA)3506(1001KJ1001R800056714)FROM RIETGAT MAIN TAXI RANK, LOAD, TURN RIGHT INTO BUITERKANT STREET, PROCEED AND TURN LEFT INTO COMMISIONER STREET, PROCEED STRAIGHT INTO R80, OFF RAMP AND TURN LEFT INTO BREMMER STREET, OFFLOAD, PROCEED AND TURN LEFT INTO MOOT STREET, OFFLOAD, TURN RIGHT INTO DF MALAN ROAD, OFFLOAD, PROCEED AND TURN LEFT INTO BOOM STREET, OFFLOAD, PROCEED AND TURN LEFT INTO PORTGITER STREET, OFFLOAD, PROCEED AND TURN RIGHT INTO BELLE OMBRE PLAZA MAIN TAXI RANK, DROP OFF AND LOAD.

RETURN :

FROM BELLE OMBRE PLAZA MAIN TAXI RANK, LOAD, PROCEED STRAIGHT INTO SCHUBARD STREET, TURN RIGHT INTO BLOED STREET, PROCEED AND TURN RIGHT INTO DF MALAN ROAD, PROCEED AND TURN LEFT INTO R80, PROCEED STRAIGHT INTO COMMISSIONER STREET, OFFLOAD, PROCEED AND TURN RIGHT INTO BUITERKANT STREET, OFFLOAD, PROCEED AND TURN LEFT INTO RIETGAT MAIN TAXI RANK.

7.1.1.1 RIET-GAT TAXI RANK (MABOPANE) (Origin), BELLE OMBRE STATION MAIN TAXI RANK (Destination) -GPTSH(SOLLDTA)3506.A1(1001KJ1001RA00056715)ALTERNATIVE: FROM RIETGAT MAIN TAXI RANK, LOAD, TURN RIGHT INTO BUITERKANT STREET, PROCEED AND TURN LEFT INTO COMMISIONER STREET, PROCEED STAIGHT INTO R80, OFF RAMP AND TURN LEFT INTO BREMMER STREET, OFFLOAD, PROCEED AND TURN LEFT INTO MOOT STREET, OFFLOAD, TURN RIGHT INTO DF MALAN ROAD, OFFLOAD, PROCEED AND TURN LEFT INTO BOOM STREET, OFFLOAD, PROCEED AND TURN LEFT INTO COWIE STREET, PROCEED AND TURN RIGHT INTO BELLE OMBRE STATION MAIN TAXI RANK, DROP OFF AND LOAD.

RETURN:

FROM BELLE OMBRE MAIN TAXI RANK, LOAD, TURN LEFT INTO COWIE STREET, TURN RIGHT INTO BLOED STREET, PROCEED AND TURN RIGHT INTO DF MALAN ROAD, TURN LEFT INTO MABOPANE HIGH-WAY (R80), PROCEED STAIGHT INTO COMMISIONER STREET, OFFLOAD, PROCEED AND TURN RIGHT INTO BUITERKANT STREET, OFFLOAD, PROCEED AND TURN LEFT INTO RIETGAT MAIN TAXI RANK, DROP OFF AND LOAD.

7.1.1.1 RIET-GAT TAXI RANK (MABOPANE) (Origin), PRETORIA BLOED STREET RETAIL PARK MAIN TAXI RANK (Destination) - GPTSH(SOLLDTA)3507(1001KJ1001MX00056716)FROM RIETGAT MAIN TAXI RANK, LOAD, TURN RIGHT INTO BUITERKANT STREET, PROCEEED AND TURN LEFT INTO COMMISIONER STREET, PROCEED STRAIGHT INTO R80, TURN LEFT INTO MOPANE ROAD, TURN RIGHT INTO SOUTPAN ROAD (M35), OFFLOAD, PROCEEED TO ONDERSTERPOORT HOSPITAL, OFFLOAD, TURN LEFT INTO R566, PROCEED AND TURN RIGHT INTO M1 SOUTH, PROCEED TO PRETORIA ROAD, DROP OFF AND LOAD, PROCEED AND TURN RIGHT INTO PAUL KRUGER STREET, OFFLOAD AND LOAD, TURN LEFT INTO BOOM STREET, OFFLOAD, TURN RIGHT INTO PRINSLOO STREET, OFFLOAD, TURN RIGHT INTO BLOED STREET, PROCEED AND TURN RIGHT INTO STREET MAIN TAXI RANK, DROP OFF AND LOAD.

RETURN:

FROM BLOED STREET MAIN TAXI RANK, LOAD, TURN RIGHT INTO BLOED STREET, TURN RIGHT INTO PAUL KRUGER STREET, PROCEED STRAIGHT INTO MANSFIELD ROAD OR PAULKRUGER STREET, OFFLOAD, PROCEED AND STRAIGHT INTO DF MALAN ROAD, TURN LEFT INTO R566, TURN RIGHT INTO M35 (SOUTPAN ROAD), OFFLOAD, TURN LEFT INTO MOPANE ROAD, OFFLOAD, TURN RIGHT INTO COMMISIONER STREET, OFFLOAD, PROCEED AND TURN RIGHT INTO BUITERKANT STREET, OFFLOAD, PROCEED AND TURN LEFT INTO RIETGAT MAIN TAXI RANK.

7.1.1.1 RIET-GAT TAXI RANK (MABOPANE) (Origin), PRETORIA BLOED STREET RETAIL PARK MAIN TAXI RANK

(Destination) - GPTSH(SOLLDTA)3507.A1(1001KJ1001MX00056717)ALTERNATIVE:

FROM RIETGAT MAIN TAXI RANK, LOAD, TURN RIGHT INTO BUITERKANT STREET, PROCEEED, TURN LEFT INTO COMMISIONER STREET, PROCEED STRAIGHT INTO R80, TURN LEFT INTO MOPANE ROAD, TURN RIGHT INTO SOUTPAN ROAD (M35), OFFLOAD, PROCEEED TO ONDERSTERPOORT HOSPITAL, OFFLOAD, TURN LEFT INTO R556, PROCEED AND TURN RIGHT INTO M1, PROCEED AND PASS PRETORIA ROAD, DROP OFF AND LOAD, PROCEED AND TURN RIGHT INTO PAUL KRUGER STREET, DROP OFF AND LOAD, PROCEED AND TURN LEFT INTO VERMEULIN STREET, OFFLOAD, TURN LEFT INTO VAN DER WALT STREET, OFFLOAD, TURN RIGHT INTO BOOM STREET, OFFLOAD, TURN RIGHT INTO PRINSLOO STREET, OFFLOAD, PROCEED AND TURN RIGHT INTO BLOED STREET RETAIL PARK MAIN TAXI RANK, DROP OFF AND LOAD.

RETURN:

FROM BLOED STREET MAIN TAXI RANK, LOAD, TURN RIGHT INTO BLOED STREET, TURN RIGHT INTO PAUL KRUGER STREET, PROCEED STRAIGHT INTO MANSFIELD ROAD OR PAUL KRUGER STREET, PROCEED STRAIGHT INTO DF MALAN ROAD, TURN LEFT INTO R566, TURN RIGHT INTO M35 SOUTPAN ROAD, OFFLOAD, TURN LEFT INTO MOPANE ROAD, OFFLOAD, TURN RIGHT INTO COMMISIONER STREET, OFFLOAD, PROCEED AND TURN RIGHT INTO BUITERKANT STREET OFFLOAD, PROCEED AND TURN LEFT INTO RIETGAT MAIN TAXI RANK.

ALTERNATIVE RETURN:

FROM BLOED STREET MAIN TAXI RANK, LOAD, TURN RIGHT INTO BLOED STREET, TURN RIGHT INTO PAUL KRUGER STREET, PROCEED STRAIGHT INTO MANSFIELD ROAD OR PAULKRUGER STREET, PROCEED STRAIGHT INTO DF MALAN ROAD, TURN LEFT INTO R566, PROCEED STRAIGHT AND TURN LEFT INTO R80, PROCEED STRAIGHT INTO COMMISINER STREET, OFFLOAD, TURN RIGHT INTO BUITERKANT STREET, OFFLOAD, PROCEED AND TURN LEFT INTO RIETGAT MAIN TAXI RANK.

7.1.1.2 RIET-GAT TAXI RANK (MABOPANE) (Origin), PRETORIA BLOED STREET RETAIL PARK MAIN TAXI RANK (Destination) - GPTSH(SOLLDTA)3507.A3(1001KJ1001MX00056719)ALTERNATIVE: FROM RIETGAT MAIN TAXI RANK, LOAD, TURN RIGHT INTO BUITEKANT STREET, PROCEED AND TURN LEFT INTO RUTH FIRST ROAD, PROCEED TO BLOCK UU, WW, LKK, LOAD, PROCEED AND TURN LEFT INTO RUTH FIRST ROAD, PROCEED TO BLOCK UU, WW, LKK, LOAD, PROCEED AND TURN LEFT INTO MALAD, TURN RIGHT INTO BLOCK XX, LOAD, TURN RIGHT INTO THAPELO KHUNGWANA FUNERAL PARLOUR, LOAD, TURN RIGHT WITHIN BLOCK XX AND PROCEED TO WHITE HOUSE, LOAD, PROCEED TO BIG TIME CELL C, LOAD, TURN RIGHT INTO LETLAPENG PASSAGE, LOAD, TURN LEFT NEXT TO MASHIPISANE SHOP, LOAD, TURN RIGHT INTO UMPHOKO STREET, LAOD, TURN RIGHT INTO UMPHAFA STREET, LAOD, TURN RIGHT INTO RETHUSASECHABA TUCK SHOP, LOAD, PROCEED TO THANDABANTU TUCK SHOP, LOAD, TURN AT PAULINE TACK SHOP, LOAD, TURN RIGHT INTO M20, TURN RIGHT INTO BOOM STREET, OFFLOAD, TURN RIGHT INTO PRINSLOO STREET, OFFLOAD, TURN RIGHT INTO BLOED STREET, OFFLOAD, TURN RIGHT INTO BLOED STREET MAIN TAXI RANK. OFFLOAD AND LOAD.

RETURN:

FROM BLOED STREET MAIN TAXI RANK, LOAD, TURN RIGHT INTO BLOED STREET, TURN RIGHT INTO DF MALAN ROAD, TURN LEFT INTO R80, PROCEED AND TURN LEFT INTO M20 (HEBRON ROAD), TURN LEFT INTO BLOCK XX, OFFLOAD, TURN RIGHT INTO THAPELO KHUNGWANA FUNERAL PARLOUR, OFFLOAD, TURN RIGHT AND PROCEED STRAIGHT TO WHITE HOUSE, OFFLOAD, PROCEED TO BIG TIME CELL C, OFFLOAD, TURN RIGHT AND TURN LEFT INTO LETLAPENG, OFFLOAD, TURN LEFT NEXT TO MASHIPISANE SHOP, OFFLOAD, TURN RIGHT INTO UMPHOKO STREET, OFFLOAD, TURN RIGHT INTO UMPHAFA STREET, OFFLOAD, TURN LEFT AND RIGHT INTO RETHUSASECHABA TUCK SHOP, OFFLOAD, PROCEED TO THANDABANTU TUCK SHOP OFFLOAD, MAKE A U-TURN TURN AT PAULINE TACK SHOP, TURN LEFT INTO M20, PROCEED AND TURN RIGHT INTO BLCKS UU AND WW, PROCEED STRAIGHT INTO BUITEKANT STREET, PROCEED AND CROSS COMMISSIONER STREET, PROCEED AND TURN LEFT INTO RIETGAT MAIN TAXI RANK. OFFLOAD AND LOAD.

7.1.1.2 SOSHANGUVE RIETGAT MAIN TAXI RANK (Origin), SOSHANGUVE BLOCK NN (Destination) -GPTSH(SOLLDTA)3508(1001OK10020Z00056720)FROM SOSHANGUVE RIETGAT MAIN TAXI RANK, LOAD, TURN LEFT INTO BUITEKANT STREET, PROCEED AND TURN LEFT INTO MASHAMAITE ROAD, TURN RIGHT INTO BUS DEPOT ROAD, TURN LEFT INTO BLOCK NN, DROP OFF AND LOAD,


RETURN

FROM SOSHANGUVE BLOCK NN, LOAD, TURN RIGHT INTO LUCAS MANGOPE HIGH-WAY, DROP OFF AND LOAD, TURN RIGHT INTO BUITEKANT STREET, TURN RIGHT INTO SOSHANGUVE RIETGAT MAIN TAXI RANK.

7.1.1.2 SOSHANGUVE RIETGAT MAIN TAXI RANK (Origin), SOSHANGUVE APLA SECTION (Destination) -GPTSH(SOLLDTA)3509(10010K10021000056721)FROM RIETGAT MAIN TAXI RANK, LOAD, TURN LEFT INTO BUITEKANT STREET, PROCEED STRAIGHT TO BLOCK IA AND FF, DROP OFF AND LOAD, PROCEED TO BLOCK LL AND GG, DROP OFF AND LOAD, PROCEED TO BLOCK JJ AND HH, DROP OFF AND LOAD, TURN LEFT INTO BLOCK JJ, PROCEED STRAIGHT UNTIL SOSHANGUVE APLA SECTION, DROP OFF AND LOAD,

CONTINUES ON PAGE 514 - PART 5

This gazette is also available free online at www.gpwonline.co.za



RETURN BACK USING THE SAME ROUTE

7.1.1.2 RIET-GAT TAXI RANK (MABOPANE) (Origin), SOSHANGUVE BLOCK F, G AND H. (TRANSFER) (Destination) -GPTSH(SOLLDTA)3511(1001KJ10020W00056722)3511 FROM REITGAT MAIN TAXI RANK, LOAD, TURN RIGHT INTO BUITERKANT STREET, DROP OFF AND LOAD, TURN LEFT INTO GARDEN CENTER ROAD, OFFLOAD AND LOAD, PROCEED BETWEEN BLOCK AA AND F, OFFLOAD AND LOAD, TURN LEFT INTO TOTAL GARAGE ROAD, OFFLOAD AND LOAD, TURN RIGHT INTO HALALA ROAD, DROP OFF AND LOAD, PROCEED AND TURN RIGHT INTO COLLEGE ROAD, PROCEED UNTIL TRANSFER, OFFLOAD AND LOAD.

RETURN BACK THE SAME ROUTE

7.1.1.2 RIET-GAT TAXI RANK (MABOPANE) (Origin), SOSHANGUVE BLOCK F, G AND H. (TRANSFER) (Destination) -GPTSH(SOLLDTA)3512(1001KJ10020W00056726)FROM SOSHANGUVE REITGAT MAIN TAXI RANK, LOAD, PROCEED STRAIGHT INTO CARAVAN ROAD, TURN LEFT INTO SOSHANGUVE BLOCK BB, PROCEED ACROSS FOURWAY STOP, PROCEED INTO BLOCK DD, OFFLOAD AND OFFLOAD, PROCEED AND MAKE A U-TURN AT CIRCLE, OFFLOAD AND LOAD.

RETURN USING SAME ROUTE:

3512.A1 ALTERNATIVE:A1

FROM SOSHANGUVE RIETGAT MAIN TAXI RANK, LOAD, PROCEED STRAIGHT INTO CARAVAN ROAD, OFFLOAD AND LOAD, TURN LEFT BETWEEN BLOCK BB AND DD, OFFLOAD AND LOAD, TURN RIGHT INTO BLOCK DD, OFFLOAD AND LOAD, PROCEED AND MAKE AU-TURN AT END OF ROAD CIRCLE, DROP OFF AND LOAD,

RETURN

FROM BLOCK DD END OF ROAD CIRCLE, PROCEED AND TURN RIGHT BETWEEN BLOCK DD AND BB, OFFLOAD AND LOAD, PROCEED AND TURN LEFT INTO MASHAMAITE GARAGE ROAD, OFFLOAD AND LOAD, PROCEED AND TURN LEFT INTO BUITERKANT STREET, PROCEED AND TURN RIGHT INTO RIETGAT MAIN TAXI RANK, OFFLOAD AND LOAD.

7.1.1.2 RIET-GAT TAXI RANK (MABOPANE) (Origin), SOSHANGUVE BLOCK P AND Y (Destination) -

GPTSH(SOLLDTA)3513(1001KJ10021200056728)FROM SOSHANGUVE RETGAT MAIN TAXI RANK, LOAD, TURN LEFT INTO BUITEKANT STREET, PROCEED AND TURN RIGHT IN TO MASHAMAITE GARAGE ROAD, OFFLOAD AND LOAD, PROCEED AND TURN RIGHT INTO BLOCK SS, OFFLOAD AND LOAD, PROCEED STRAIGHT AND TURN LEFT INTO BLOCK P, OFFLOAD AND LOAD, PROCEED STRAIGHT INTO BLOCK Y, DROP OFF AND LOAD, TURN LEFT WITHIN BLOCK Y, OFFLOAD AND LOAD,

RETURN

FROM SOSHANGUVE BLOCK Y, LOAD, PROCEED INTO BLOCK P, TURN LEFT INTO MASHAMAITE ROAD, OFFLOAD AND LOAD, TURN LEFT INTO BUITERKANT STREET, OFFLOAD AND LOAD, PROCEED AND TURN RIGHT INTO RIETGAT MAIN TAXI RANK, DROP OFF AND LOAD.

7.1.1.2 RIET-GAT TAXI RANK (MABOPANE) (Origin), SOSHANGUVE BLOCK MM (Destination) -

GPTSH(SOLLDTA)3514(1001KJ10021300056729)FROM SOSHANGUVE RETGAT MAIN TAXI RANK, LOAD, TURN LEFT INTO BUITEKANT STREET, PROCEED AND TURN RIGHT IN TO MASHAMAITE GARAGE ROAD, OFFLOAD AND LOAD, PROCEED AND TURN RIGHT INTO BLOCK SS, OFFLOAD AND LOAD, PROCEED STRAIGHT AND TURN LEFT INTO BLOCK P, OFFLOAD AND LOAD, PROCEED STRAIGHT INTO BLOCK Y, DROP OFF AND LOAD, TURN LEFT WITHIN BLOCK Y, OFFLOAD AND LOAD, PROCEED STRAIGHT AND TURN LEFT AT INTERSECTION, TURN LEFT INTO BLOCK MM, DROP OFF AND LOAD WITHIN BLOCK MM.

RETURN USING SAME ROUTE (OFFLOAD AND LOAD ALL THE WAY)

- 7.1.1.2 RIET-GAT TAXI RANK (MABOPANE) (Origin), SOSHANGUVE BLOCK KK, R, S, X AND P (Destination) -GPTSH(SOLLDTA)3515(1001KJ10021400056731)FROM RIETGAT MAIN TAXI RANK, LOAD, PROCEED AND TURN LEFT INTO BUITEKANT STREET, TURN RIGHT INTO MASHAMAITE ROAD, PROCEED TO BLOCK KK, OFFLOAD AND LOAD, TURN LEFT INTO BLOCK KK, TURN LEFT INTO SOUTPAN ROAD, PROCEED AND TURN RIGHT BETWEEEN BLOCK S AND R, OFFLOAD AND LOAD, PROCEED AND TURN RIGHT BETWEEEN BLOCK R AND X, OFFLOAD AND LOAD, PROCEED AND TURN RIGHT BETWEEEN BLOCK R AND P, OFFLOAD AND LOAD, PROCEED AND CROSS SOUTPAN ROAD, PROCEED STRAIGHT INTO MASHAMAITE ROAD, TURN LEFT INTO BUITEKANT STREET, OFFLOAD AND LOAD, PROCEED AND TURN RIGHT INTO RIETGAT MAIN TAXI RANK.
- 7.1.1.2 RIET-GAT TAXI RANK (MABOPANE) (Origin), SOSHANGUVE BLOCK X (Destination) -GPTSH(SOLLDTA)3516(1001KJ10021500056733)FROM RIETGAT MAIN TAXI RANK, LOAD, TURN LEFT INTO BUITEKANT STREET, TURN RIGHT INTO MASHAMAITE ROAD, OFFLOAD AND LOAD, PROCEED TO BLOCK KK, OFFLAOD AND LOAD, PROCEED AND TURN LEFT INTO M35, PROCEED AND TURN RIGHT BETWEEN BLOCK S

AND R, PROCEED STRAIGHT AND ENTER SOSHANGUVE BLOLCK X, PROCEED AND CIRCULATE WITHIN BLOCK X, OFFLOAD AND LOAD,

RETURN WITH THE SAME ROUTE BACK TO RIETGAT TAXI RANK, OFFLOADING AND LOAD ALL THE WAY.

7.1.1.2 RIET-GAT TAXI RANK (MABOPANE) (Origin), SOSHANGUVE BLOCK S AND W (Destination) -GPTSH(SOLLDTA)3517(1001KJ10021600056734)FROM RIETGAT MAIN TAXI RANK, LOAD, PROCEED AND TURN LEFT INTO BUITEKANT STREET, TURN RIGHT INTO MASHAMAITE ROAD, PROCEED TO KK, OFFLOAD AND LOAD, PROCEED AND TURN LEFT INTO SOUTPAN ROAD (M35), OFFLOAD AND LOAD, TURN RIGHT AND PROCEED BETWEEN BLOCK S AND R, OFFLOAD AND LOAD, TURN LEFT BETWEEN BLOCK S AND W, PROCEED AND TURN RIGHT INTO BLOCK W, OFFLOAD AND LOAD,

RETURN

FROM SOSHANGUVE BLOCK S AND W, LOAD, PROCEED AND TURN RIGHT BETWEEN S AND R, OFFLOAD AND LOAD, PROCEED AND TURN LEFT INTO SOUTPAN ROAD, OFFLOAD AND LOAD, TURN RIGHT INTO MASHAMAITE ROAD, OFFLOAD AND LOAD, TURN RIGHT INTO BUITEKANT ROAD, OFFLOAD AND LOAD, PROCEED AND TURN RIGHT INTO RIETGAT MAIN TAXI RANK, OFFLOAD AND LOAD

7.1.1.3 RIET-GAT TAXI RANK (MABOPANE) (Origin), SOSHANGUVE BLOCK FF, GG AND PP (Destination) -GPTSH(SOLLDTA)3518(1001KJ10021700056735)FROM RIETGAT MAIN TAXI RANK, LOAD, PROCEED AND TURN LEFT INTO BUITEKANT STREET, PROCEED AND TURN RIGHT INTO MASHAMAITE STREET, OFFLOAD AND LOAD, TURN LEFT INTO BLOCK FF, OFFLOAD AND LOAD, PROCEED AND TURN LEFT BETWEEN BLOCK FF AND GG, OFFLOAD AND LAOD, TURN RIGHT INTO BLOCK GG, OFFLOAD AND LOAD, PROCEED AND TURN RIGHT MANGOPE HIGHWAY, PROCEED AND TURN LEFT BETWEEN BLOCK HH AND CHRIS- HANI, OFFLOAD AND LOAD, PROCEED AND TURN RIGHT INTO BLOCK PP, OFFLOAD AND LOAD,

RETURN

FROM SOSHANGUVE CHRIS HANI (BLOCK PP), LOAD, PROCEED TO BLOCK HH, OFFLOAD AND LOAD, TURN LEFT BETWEEN BLOCK HH AND JJ, OFFLOAD AND LOAD, PROCEED STRAIGHT INTO BUITEKANT STREET, OFFLOAD AND LOAD, PROCEED AND TURN RIGHT INTO RIETGAT MAIN TAXI RANK, OFFLOAD AND LOAD.

7.1.1.3 RIET-GAT TAXI RANK (MABOPANE) (Origin), SOSHANGUVE BLOCK T AND V (Destination) -GPTSH(SOLLDTA)3519(1001KJ10021800056736)FROM RIETGAT MAIN TAXI RANK, LOAD, PROCEED AND TURN LEFT INTO BUITEKANT STREET, PROCEED AND TURN RIGHT INTO MASHAMAITE STREET, PROCEED AND TURN LEFT INTO SOUTPAN ROAD, PROCEED STRAIGHT UNTIL STOOTSKOOL, OFFLOAD AND LOAD, TURN RIGHT INTO HAMMANSKRAAL ROAD, TURN LEFT INTO BLOCK T, OFFLOAD AND LOAD, PROCEED AND TURN RIGHT INTO BLOCK V, OFFLOAD AND LOAD,

RETURN

FROM SOSHANGUVE BLOCK V, PROCEED AND TURN RIGHT INTO HAMMANSKRAAL ROAD, PROCEED AND TURN LEFT INTO BLOCKS W, R, X, Y, P, S, MM, OFFLOAD AND LOD, TURN RIGHT INTO SOUTPAN ROAD, TURN LEFT INTO MASHAMAITE ROAD, PROCEED STRAIGHT AND TURN RIGHT INTO RIETGAT MAIN TAXI RANK, OFFLOAD AND LOAD, ALL THE WAY.

7.1.1.3 RIET-GAT TAXI RANK (MABOPANE) (Origin), SOSHANGUVE BLOCK T AND V (Destination) -GPTSH(SOLLDTA)3520(1001KJ10021800056737)FROM RIETGAT MAIN TAXI RANK, LOAD, TURN LEFT INTO BUITEKANT STREET, PROCEED AND TURN RIGHT INTO MASHAMAITE ROAD, PROCEED STRAIGHT UNTIL BLOCK DD CROSSROAD, TURN LEFT INTO BLOCK FF OUTLINE, PROCEED AND TURN RIGHT INTO HAMMANSKRAL ROAD, PROCEED AND TURN LEFT INTO BLOCK T, OFFLOAD AND LOAD, PROCEED AND TURN RIGHT INTO BLOCK V, PROCEED AND TURN RIGHT INTO HAMMANSKRAAL ROAD,

RETURN

ROM SOSHANGUVE BLOCK V, PROCEED AND TURN RIGHT INTO HAMMANSKRAAL ROAD, PROCEED AND TURN LEFT INTO BLOCKS W, R, X, Y, P, S, MM, OFFLOAD AND LOD, TURN RIGHT INTO SOUTPAN ROAD, TURN LEFT INTO MASHAMAITE ROAD, PROCEED STRAIGHT AND TURN RIGHT INTO RIETGAT MAIN TAXI RANK, OFFLOAD AND LOAD, ALL THE WAY.

7.1.1.3 RIET-GAT TAXI RANK (MABOPANE) (Origin), SOUTPAN TEMPORARY ALLOCATED TAXI RANK (Destination) -GPTSH(SOLLDTA)3521(1001KJ10021900056738)FROM RIETGAT MAIN TAXI RANK, LOAD, PROCEED AND TURN LEFT INTO BUITEKANT STREET, PROCEED AND TURN RIGHT INTO MASHAMAITE ROAD, PROCEED STRAIGHT UNTIL BLOCK DD CROSSROAD, TURN LEFT INTO BLOCK FF OUTLINE, PROCEED AND TURN RIGHT INTO HAMMANSKRAL ROAD, TURN LEFT INTO M35, PROCEED STRAIGHT UNTIL SOUTPAN TRADING STORE, OFFLOAD AND LOAD, TURN RIGHT INTO SOSHANGUVE SOUTPAN SECTION, PROCEED TO SOUTPAN TEMPORARY ALLOCATED TAXI RANK, DROP OFF AND LOAD. RETURN USING SAME ROUTE:

7.1.1.3 RIET-GAT TAXI RANK (MABOPANE) (Origin), GA-RANKUWA MAIN TAXI RANK (Destination) -GPTSH(SOLLDTA)3522(1001KJ10021A00056739)FROM RIETGAT MAIN TAXI RANK, LOAD, TURN RIGHT INTO BUITERKANT STREET, PROCEED AND TURN RIGHT INTO COMMISIONER STREET, PROCEED UNTIL WALTER GARAGE, TURN LEFT BETWEEN BLOCK A AND B, DROP OFF ONLY, PROCEED INTO GARANKUWA ZONE 16, PROCEED TO RAMOGODU SECTION, OFFLOAD, TURN LEFT INTO TAILUS STATION, OFFLOAD, PROCEED AND TURN RIGHT INTO HOSPITAL ROAD, OFFLOAD, PROCEED AND TURN LEFT INTO GEORGE MOKHARI HOSPITAL MAIN TAXI RANK, DROP OFF AND LOAD.

RETURN BACK THE SAME ROUTE.

- 7.1.1.3 RIET-GAT TAXI RANK (MABOPANE) (Origin), GA-RANKUWA GEORGE MUKHARI HOSPITAL TAXI RANK (Destination) - GPTSH(SOLLDTA)3522.A1(1001KJ1001ON00056740)ALTERNATIVE: FROM RIETGAT MAIN TAXI RANK, LOAD, TURN RIGHT INTO BUITERKANT STREET, PROCEED AND TURN RIGHT INTO COMMISIONER STREET, PROCEED UNTIL WALTER GARAGE, TURN LEFT BETWEEN BLOCK A AND B, PROCEED UNTIL OLD BUS TERMINUS, TURN LEFT AND PROCEED AND PROCEED AND TURN RIGHT INTO LOVEDAY STREET AT TRAFFIC CIRCLE, TURN LEFT INTO MORULA SUN ROAD, PROCEED TO HEBRON ROAD, DROP OFF ONLY, PROCEED AND TURN LEFT INTO OK SHOPPING CENTRE, DROP OFF ONLY, PROCEED STRAIGHT AND JOIN GEORGE MOKHARI ROAD, PROCEED STRAIGHT AND TURN LEFT INTO GEORGE MOKHARI HOSPITAL MAIN TAXI RANK. DROP OFF AND LOAD, RETURN BACK USING SAME ROUTE.
- 7.1.1.3 RIET-GAT TAXI RANK (MABOPANE) (Origin), Ga-Rankuwa Hospital (Ga-Rankuwa) (Destination) -GPTSH(SOLLDTA)3522.A2(1001KJ1000MP00056741)ALTERNATIVE: FROM REITGAT MAIN TAXI RANK, LOAD, TURN RIGHT INTO BUITERKANT STREET, TURN RIGHT INTO RUTH FIRST ROAD, TURN LEFT INTO M17, PROCEED STRAIGHT AND TURN RIGHT INTO GEORGE MOKHARI ROAD, PROCEED AND TURN RIGHT INTO GEORGE MOKHARI MAIN TAXI RANK ENTER MAIN TAXI RANK, DROP OFF AND LOAD,

RETURN BACK USING THE SAME ROUTE.

7.1.1.3 RIET-GAT TAXI RANK (MABOPANE) (Origin), SOSHANGUVE EXTENSION 10 (Destination) -GPTSH(SOLLDTA)3523(1001KJ10021B00056742)FROM REITGAT MAIN TAXI RANK, LOAD, TURN RIGHT INTO BUITEKANT STREET, TURN RIGHT INTO RUTH FIRST ROAD, TURN LEFT INTO M17, TURN LEFT INTO BLOCK TT SHOPPING COMPLEX, PROCEED TO REFITLHILEPELE PRIMARY SCHOOL, OFFLOAD AND LOAD, TURN RIGHT INTO COLLEN TAVERN, OFFLOAD AND LOAD, TURN LEFT INTO MADIBA PRIMARY SCHOOL, OFFLOAD AND LOAD, PROCEED AND PASS DITAUNG SECTION NEXT TO ZCC CHURCH, TURN RIGHT INTO EXTENTION 3, OFFLOAD AND LOAD, PROCEED STRAIGHT UNTIL M20 CROSS ROAD, TURN RIGHT INTO KOPANONG RAILWAY STATION, DROP OFF AND LOAD, TURN RIGHT INTO SOSHANGUVE EXTENTION 4, DROP OFF AND LOAD, PROCEED TO PHOMOLONG STATION, OFFLOAD AND LOAD, TURN LEFT INTO M20, PROCEED UNTIL SOSHANGUVE EXTENTION 5, DROP OFF AND LOAD, TURN LEFT INTO SOSHANGUVE EXTENTION 9, DROP OFF AND LOAD, TURN RIGHT INTO EXTENTION 10, DROP OFF AND LOAD, PROCEED STRAIGHT AND PASS TUMISANG DAY CARE CENTRE, PROCEED TO BOIPELO DAY CARE CENTRE, DROP OFF AND LOAD, PROCEED TO KGETHEGO DAY CARE CENTRE, DROP OFF AND LOAD, PROCEED TO AYANDA PRIMARY SCHOOL. OFFLOAD AND LOAD, PROCEED TO NEW SOUTH AFRICA HARDWARE, OFFLOAD AND LOAD, TURN LEFT INTO SOSHANGUVE EXTENTION 2, OFFLOAD AND LOAD, PROCEED AND TURN RIGHT INTO ITUMELENG PRIMARY SCHOOL ROAD, DROP OFF AND LOAD, TURN LEFT INTO SEKHIKHUNI STREET, PROCEED STRAIGHT AND JOIN M17, DROP OFF AND LOAD,

RETURN BACK THE SAME ROUTE

- 7.1.1.3 RIET-GAT TAXI RANK (MABOPANE) (Origin), SOSHANGUVE EXTENTION 10, 12 AND 13 (Destination) -GPTSH(SOLLDTA)3523.A1(1001KJ10021C00056744)ALTERNATIVE: FROM RIETGAT MAIN TAXI RANK, LOAD, TURN RIGHT INTO BUITERKANT STREET, TURN RIGHT INTO RUTH FIRST STREET, OFFLOAD AND LOAD, TURN LEFT INTO M17, OFFLOAD AND LOAD, PROCEED STRAIGHT BETWEEN BLOCK TT AND EXTENTION 1, OFFLOAD AND LOAD, PROCEED AND TURN LEFT IKNTO HEBRON ROAD, OFFLOAD AND LOAD, TURN LEFT INTO EXTENTION 13 AND 12, DROP OFF AND LOAD, PROCEED AND TURN LEFT INTO EXTENTION 10, DROP OFF AND LOAD, PROCEED AND TURN RIGHT INTO KGETHEGO DAY CARE CENTRE ROAD, OFFLOAD AND LOAD, PROCEED TO AYANDA DAY CARE CENTRE, OFFLOAD AND LOAD, RETURN BACK USING THE SAME ROUTE.
- 7.1.1.3 RIET-GAT TAXI RANK (MABOPANE) (Origin), SOSHANGUVE EXTENTION 1 (Destination) -GPTSH(SOLLDTA)3523.A2(1001KJ10021D00056745)ALTERNATIVE: FROM RIETGAT MAIN TAXI RANK, LOAD, TURN RIGHT INTO BUITERKANT STREET, TURN RIGHT INTO RUTH FIRST ROAD, TURN LEFT INTO M17, TURN RIGHT AT FOURWAY STOP, PROCEED AND ENTER EXTENTION 1, DROP OFF AND LOAD,

RETURN:

FROM SOSHANGUVE EXTENSION 1, LOAD, PROCEED STRAIGHT INTO HEBRON ROAD, OFFLOAD AND LOAD, PROCEED AND TURN LEFT INTO M17, PROCEED AND TURN RIGHT INTO RUTH FIRST ROAD, PROCEED AND TURN LEFT INTO BUITEKANT STREET, PROCEED AND TURN LEFT INTO RIETGAT MAIN TAXI RANK,

7.1.1.4 RIET-GAT TAXI RANK (MABOPANE) (Origin), WONDERBOOM STATION MAIN TAXI RANK (Destination) -GPTSH(SOLLDTA)3524(1001KJ1001U300056747)FROM RIETGAT MAIN TAXI RANK, LOAD, TURN RIGHT INTO BUITERKANT STREET, TURN LEFT INTO COMMISIONER STREET, OFF- RAMP INTO R566 (ROSSLYN ROAD), TURN RIGHT INTO WILLEM KRUYWAGEL ROAD, DROP OFF AND LOAD, PROCEED AND TURN LEFT INTO DAAN DEWAT NEL ROAD, OFFLOAD AND LOAD, PROCEED AND TURN LEFT INTO GERRIET MARITZ STREET, OFFLOAD AND LOAD, PROCEED AND TO OK SHOPPING COMPLEX, OFFLOAD AND LOAD, PROCEED INTO GERITZ MARITZ STREET, OFFLOAD AND LOAD, TURN RIGHT INTO KOOS DELAREY STREET, OFFLAOD AND LOAD, TURN LEFT INTO RACHEL- DE BEER STREET, DROP OFF AND LOAD, PROCEED UNTIL WONDERBOOOM STATION MAIN TAXI RANK, DROP OFF AND LOAD.

RETURN:

FROM WONERBOOM MAIN TAXI RANK, LOAD, TURN RIGHT INTO RACHEL DE-BEER STREET, TURN LEFT INTO KOOS DELAREY ROAD, PROCEED AND TURN RIGHT INTO DAAN DE-WET NEL SREET, TURN LEFT INTO WILLEM KRYWAGEL ROAD, TURN RIGHT AND JOIN R566, PROCEED AND ON RAMP LEFT ONTO R80, PROCED INTO COMMISSIONER STREET, OFFLOAD, TURN RIGHT INTO BUITERKANT STREET, OFFLOAD, PROCEED AND TURN LEFT INTO RIETGAT MAIN TAXI RANK, OFFLOAD AND LAOD,

7.1.1.4 RIET-GAT TAXI RANK (MABOPANE) (Origin), SOSHANGUVE BLOCK NN (Destination) -GPTSH(SOLLDTA)3512.A1(1001KJ10020200057152)ALTERNATIVE:A1 FROM SOSHANGUVE RIETGAT MAIN TAXI RANK, LOAD, PROCEED STRAIGHT INTO CARAVAN ROAD, OFFLOAD AND LOAD, TURN LEFT BETWEEN BLOCK BB AND DD, OFFLOAD AND LOAD, TURN RIGHT INTO BLOCK DD, OFFLOAD AND LOAD, PROCEED AND MAKE A U-TURN AT END OF ROAD CIRCLE, DROP OFF AND LOAD,

RETURN

FROM BLOCK DD END OF ROAD CIRCLE, PROCEED AND TURN RIGHT BETWEEN BLOCK DD AND BB, OFFLOAD AND LOAD, PROCEED AND TURN LEFT INTO MASHAMAITE GARAGE ROAD, OFFLOAD AND LOAD, PROCEED AND TURN LEFT INTO BUITERKANT STREET, PROCEED AND TURN RIGHT INTO RIETGAT MAIN TAXI RANK, OFFLOAD AND LOAD.

- 7.1.1.4 SOSHANGUVE RIETGAT MAIN TAXI RANK (Origin), polokwane pick `n pay taxi rank (Pietersburg) (Destination) -GPTSH(SOLLDTA)3525.INP(10010K520AJX10119560)FROM RIETGAT TAXI RANK LOAD, TURN LEFT INTO BUITEKANT STREET, TURN RIGHT INTO MASHMAID STREET, PROCEED STRAIGHT AND TURN LEFT INTO OUTLINE ROAD, PROCEED AND TURN RIGHT INTO LUCAS MANGOPE ROAD, PROCEED STRAIGHT UNTIL HAMMANSKRAAL AND TURN RIGHT INTO SAPS COLLEGE ROAD AND TURN RIGHT INTO R101, TURN LEFT INTO SECOND ROBOTS, PROCEED STRAIGHT AND TURN LEFT INTO N1 NORTH, PROCEED STRAIGHT AND PASS MANZOLE, MANTSOLE, OFF RAMP INTO MOKGOPONG, ON R101, PROCEED STRAIGHT ON MOKOPANE ON THABO MBEKI ROAD, PROCEED STRAIGHT ON R101 UNTIL POLOKWANE TURN LEFT INTO BOK STREET PROCEED STRAIGHT AND TURN RIGHT INTO RISSIK STREET,TURN RIGHT INTO PAUL KRUGER STREET UNTIL POLOKWANE PICK'N PAY TAXI RANK DROP OFF AND LOAD AND RETURN BACK SAME ROUTE TO RIETGAT TAXI RANK.
- 7.1.1.4 SOSHANGUVE RIETGAT MAIN TAXI RANK (Origin), polokwane pick 'n pay taxi rank (Pietersburg) (Destination) -GPTSH(SOLLDTA)3525.A1.INP(1001OK520AJX10119561)FROM RIETGAT TAXI RANK LOAD, TURN LEFT INTO BUITEKANT STREET, TURN RIGHT INTO MASHMAID STREET, PROCEED STRAIGHT AND TURN LEFT INTO OUTLINE ROAD, PROCEED AND TURN RIGHT INTO LUCAS MANGOPE ROAD, PROCEED STRAIGHT UNTIL HAMMANSKRAAL, PROCEED STRAIGHT ON LUCAS MANGOPE TURN RIGHT INTO TEMBA SHOPPING COMPLEX AND TURN RIGHT AN DPROCEED STRAIGHT SND TURN LEFT INTO R101, PASS MOKOPONG, PROCEED STRAIGHT ON MOKOPANE ON THABO MBEKI ROAD, PROCEED STRAIGHT ON R101 UNTIL POLOKWANE TURN LEFT INTO BOK STREET PROCEED STRAIGHT AND TURN RIGHT INTO RISSIK STREET, TURN RIGHT INTO PAUL KRUGER STREET UNTIL POLOKWANE PICK'N PAY TAXI RANK DROP OFF AND LOAD AND RETURN BACK SAME ROUTE TO RIETGAT TAXI RANK.
- 7.1.1.4 SOSHANGUVE RIETGAT MAIN TAXI RANK (Origin), polokwane pick 'n pay taxi rank (Pietersburg) (Destination) -GPTSH(SOLLDTA)3525.A2.INP(1001OK520AJX10119562)FROM RIETGAT TAXI RANK LOAD, TURN LEFT INTO BUITEKANT STREET, TURN LEFT INTO COMMISIONER STREET, TURN LEFT INTI MOPANE STREET TUTN LEFT INTO ROOIVAAL ROAD, TURN LEFT INTO BUILT ROAD, TURN LEFT INTO LESHOF ROAD, TURN LEFT INTO WARMBATH ROAD TURN LEFT INTO MARRY HILL ROAD, TURN LEFT INTO N1 NORTH, PROCEED STRAIGHT INTO POLOKWANE PICK'N PAY TAXI RANK AND RETURN BACK SAME ROUTE TO RIETGAT TAXI RANK.
- 7.1.1.4 SOSHANGUVE RIETGAT MAIN TAXI RANK (Origin), Giyani Taxi Rank (Destination) -

GPTSH(SOLLDTA)3526.INP(10010K520AJX10119563)FROM RIETGAT TAXI RANK LOAD, TURN TURN LEFT INTO BUITEKANT STREET, TURN RIGHT INTO MASHMAID STREET, PROCEED STRAIGHT AND TURN LEFT INTO OUTLINE ROAD, PROCEED AND TURN RIGHT INTO LUCAS MANGOPE ROAD, PROCEED STRAIGHT UNTIL HAMMANSKRAAL AND TURN RIGHT INTO SAPS COLLEGE ROAD AND TURN RIGHT INTO R101, TURN LEFT INTO SECOND ROBOTS, PROCEED STRAIGHT AND TURN LEFT INTO N1 NORTH, PROCEED STRAIGHT AND PASS MANZOLE, MANTSOLE, OFF RAMP INTO MOKGOPONG, ON R101, PROCEED STRAIGHT ON MOKOPANE ON THABO MBEKI ROAD,PROCEED STRAIGHT ON R101 UNTIL POLOKWANE, PROCEED STRIGHT IN GROBLER STREET, TURN LEFT INTO MOEKETSI ROAD, PROCEED STRIGHT INTO MAPALOLE AND PROCEED STRAIGHT INTO MAPAPATI VILLAGE, TURN RIGHT INTO GIYANE TAXI RANK LOFF LOAD AND LOAD AND RETURN BACK SAME ROUTE TO RIETGAT TAXI RANK.

7.1.1.4 SOSHANGUVE RIETGAT MAIN TAXI RANK (Origin), Kwamhlanga NU (Kwamahlanga) (Destination) -GPTSH(SOLLDTA)3527(10010K8201D510119564)3527 FROM RIETGAT TAXI RANK LOAD TURN RIGHT INTO BUITEKANT STREET TURN LEFT INTO COMMISIONER TURNLEFT INTO MOPANE ROAD, TURN RIGHT INTO M35 SOUTPAN ROAD, TRUN LEFT INTO ROOIVAAL ROAD, TURN LEFT INTI WARMBATH ROAD, TURN LEFT INTO VAALMASDAL ROAD AND PASS VAALMANSDAL MILITARY BASE, PROCEED STRAIGHT AND TURN RIGHT INTO 573 ROAD MOLOTO ROAD, PROCEED STRAIGHT AND PASS MOLOTO PROCEED AND TURN INTO KWAMHLANGA TAXI RANK FROP OFF AND LOAD AND RETURN BACK SAME ROUTE TO RIETGAT TAXI RANK.

1) AOGPGP0126318 2) LJ SKOSANA 6003045536081	 10128 MAMELODI EAST, MAMELODI, TSHWANE,
6	0122 Mamelodi Local Long Distance Taxi Association
4) not available New OL6)	5) 1 x 15 (Seating) Gazette Number: GPGTSHW914 (17 Jul 2019)

7.1.) Proposed List of Routes

7.1.1.) Minibus taxi-type service

7.1.1.1. DENNEBOOM STATION MAIN TAXI RANK (Origin), BRONKHORSPRUIT MAIN TAXI RANK (Destination) -GPTSH(MALLDTA)2010.INP(1001MY10020800056761)FROM DENNEBOOM STATION MAIN TAXI RANK, LOAD, TURN LEFT INTO MASAKHANE ROAD, PROCEED STRAIGHT INTO WATLOO ROAD, TURN LEFT INTO CHURCH STREET, PROCEED SILVERTON, PROCEED INTO PRETORIA STREET, LOAD, PROCEED AND TURN LEFT INTO KRUGER STREET, PROCEED AND TURN RIGHT INTO BRONKHOSPRUIT MAIN TAXI RANK, OFFLAOD AND LOAD,

RETURN USING THE SAME ROUTE.

7.1.1.2. DENNEBOOM STATION MAIN TAXI RANK (Origin), BELLE OMBRE MAIN TAXI RANK (Destination) -GPTSH(MALLDTA)2001.A1(1001MY1001R900056746)FROM DENNEBOOM STATION MAIN TAXI RANK, LOAD, TURN LEFT INTO TSAMAYA ROAD, PROCEED INTO STORMVOEL ROAD, PROCEED TO WATLOO STATION, OFFLOAD AND LOAD, PROCEED TO EERSTERUS STATION, OFFLOAD AND LOAD, PROCEED TO EASTLY SHOPPING CENTER, OFFLOAD AND LOAD, PROCEED AND TURN LEFT INTO C.R SWART AVENUE, PROCEED INTO MICHEAL BRINK STREET, PROCEED TO VILLERIA, DROP OFF AN DLOAD, PROCEED TO GEZINA, DROP OFF AND LOAD, PROCEED AND TURN LEFT INTO HVERWOERD 9TH AVENUE, DROP OFF AND LOAD, TURN RIGHT INTO DOCTOR SAVAGE ROAD, PROCEED TO HF VERWOERD HOSPITAL, DROP OFF AND LOAD, PROCEED AND TURN RIGHT INTO BLOED STREET, PROCEED TO PRINSLOO TAXI RANK, OFFLOA, PROCEED AND TURN RIGHT INTO JERUSALEM STREET, PROCEED AND TURN RIGHT INTO BOOM STREET, OFFLOAD, PROCEED TO MARABASTAD/BELLE OMBRE MAIN TAXI RANK, OFFLOAD AND LOAD,

RETURN ROUTE:

FROM MARABASTAD/BELLE OMBRE MAIN TAXI RANK, LOAD, TURN LEFT INTO BOOM STREET, TURN LEFT INTO VOORTEKKER ROAD, PROCEED AND TURN RIGHT INTO FREDERIKA STREET, OFFLOAD AND LOAD, TURN RIGHT INTO FRATES STRET, PROCEED AND TURN LEFT INTO MICHAEL BRINK STREET, OFFLOAD AND LOAD,...CONTINUE USING SAME ROUTE AS TAKEN WHEN COMING TO BELLE OMBRE, ALL THE WAY BACK TO DENNEBOOM STATIO MAIN TAXI RANK.

- 7.1.1.3. MAMELODI DENNEBOOM TAXI RANK (Origin), Akasia (Northern Pretoria) (Destination) -GPTSH(MALLDTA)2012(1001KB1201GG00170129)MAMELODI TO WONDERPARK FROM MAMELODI EAST TAXI RANK(MAHUBE) TURN RIGHT INTO HANS STRYDJOM, TURN LEFT INTO BAVIAANSPOORT WEG, PROCEED INTO ZAMBESI DRIVE, PROCEED PASS KOLONADE SHOPPING COMPLEX OFFLOADING, PROCEED PASS SINOVILLE. OFFLOAD AND PROCEED PASS WONDERBOOM STATION, OFFLOAD AND TURN LEFT INTO GERITZ MARITZ STREET, PROCEED AND TURN LEFT INTO BRITS ROAD, PROCEED AND TURN RIGHT INTO WONDERPARK SHOPPING CENTRE. OFFLOAD AND LOAD, RETURN BACK TO MAMELODI EAST (MAHUBE) TAXI RANK USING THE SAME ROUTE.
- 7.1.1.4. DENNEBOOM STATION MAIN TAXI RANK (Origin), Pretorius & Van Der Waldt (Pretorius & Van Der Waldt)

(Destination) - GPTSH(MALLDTA)2002(1001MY1000L800056748)FROM DENNEBOOM STATION MAIN TAXI RANK, LOAD, TURN LEFT INTO MASAKHANE ROAD, PROCEED STRAIGHT INTO WATLOO ROAD, TURN RIGHT INTO PRETORIA STREET, PROCEED TO SILVERTON, OFFLOAD AND LOAD, PROCEED STRAIGHT INTO CHURCH STREET, OFFLOAD AND LOAD, PROCEED AND TURN RIGHT INTO VAN DER WALT STREET, OFFLOAD AND LOAD.

RETURN ROUTE:

FROM PRETORIA VAN DER WALT STREET INFORMAL TAXI, LOAD, TURN RIGHT INTO BOOM STREET, TURN RIGHT INTO PRINSLOO STREET, PROCEED AND TURN LEFT INTO CHURCH STREET,...PROCEED USING THE SAME ROUTE BACK TO DENNEBOOM STATION MAIN TAXI RANK.

7.1.1.5. DENNEBOOM STATION MAIN TAXI RANK (Origin), MAMELODI DENNEBOOM TAXI RANK (Destination) -GPTSH(MALLDTA)2003(1001MY1001KB00056749)FROM DENNEBOOM TAXI RANK LOAD AND PROCEED AND TURN RIGHT INTO TSAMAYA, PROCEED AND TURN RIGHT INTO BUFFERZONE SECTION, OFFLOAD AND LOAD, PROCEED TO IKAGENG SECTION, OFFLOAD AND LOAD, PROCEED TO EXTENTION 6, OFFLOAD AND LOAD ALL THE WAY, PROCEED TO EXTENTION 5, OFFLOAD AND LOAD.

RETURN ROUTE, FROM EXTENTION 5 TO DENNEBOOOM, FROM EXTENTION FIVE LOAD, RETURN USING THE SAME ROUTE, LOADING AND OFFLOADNG ALL THE WAY.

7.1.1.6. DENNEBOOM STATION MAIN TAXI RANK (Origin), MAMELODI DENNEBOOM TAXI RANK (Destination) -GPTSH(MALLDTA)2004(1001MY1001KB00056750)FROM DENNEBOOM TAXI RANK, LOAD AND TURN RIGHT INTO TSAMAYA ROAD, OFFLOAD AND LOAD, PROCEED TO MAHUBE VALLEY, TURN RIGHT INTO BOKAMOSO ROAD, OFFLOAD AND LOAD, PROCEED AND TURN RIGHT INTO HECTOR PETERSON STREET, OFFLOAD AND LOAD, PROCEED AND TURN LEFT INTO TSAMAYA ROAD, OFFLOADN AND LOAD ALONG THE WAY ,AND TURN LEFT INTO DENNEBOOM TAXI RANK, OFFLOAD AND LOAD.

RETURN USING SAME ROUTE

- 7.1.1.7. DENNEBOOM STATION MAIN TAXI RANK (Origin), MAMELODI DENNEBOOM TAXI RANK (Destination) -GPTSH(MALLDTA)2005(1001MY1001KB00056751)FROM DENNEBOOM TAXI RANK TURN RIGHT INTO TSAMAYA ROAD, PROCEED AND TURN RIGHT INTO SHILOVANE STREET, PROCEED AND TURN LEFT INTO HANS STRYDOM STREET, PROCEED AND TURN RIGHT INTO HECTOR PETERSON, PROCEED AND PASS PHASE 5 SECTION, PROCEED TO SECTION 11, OFFLOAD AND LOAD, PROCEED TO SECTION EXTENTION 22, OFFLOAD AND LOAD AFTER TRAFFIC CIRCLE MAKE A U-TURN INTO HECTOR PETERSON AND RETURN USING THE SAME ROUTE.
- 7.1.1.8. DENNEBOOM STATION MAIN TAXI RANK (Origin), MACHIDING MAIN TAXI RANK* (Destination) -GPTSH(MALLDTA)2006.INP(1001MY10021Q00056755)FROM DENNEBOOM STATION MAIN TAXI RANK, LOAD, TURN RIGHT INTO TSAMAYA ROAD, TURN LEFT INTO HANS STRYDOM ROAD, PROCEED STRAIGHT INTO R573, PROCEED AND TURN RIGHT INTO MOLOTO ROAD, PROCEED AND PASS KWA MHLANGA, PROCEED AND TURN RIGHT INTO DENILTON TAXI RANK, OFFLOAD ONLY, PROCEED AND TURN RIGHT INTO MOLOTO ROAD, PROCEED AND TURN LEFT INTO MACHIDING ROAD, PROCEED AND TURN RIGHT INTO MACHIDING MAIN TAXI RANK, OFFLOAD AND LOAD.

RETURN BACK USING SAME ROUTE:

7.1.1.9. DENNEBOOM STATION MAIN TAXI RANK (Origin), KWANDEBELE – KWA MHLANGA MAIN TAXI RANK* (Destination) - GPTSH(MALLDTA)2007.INP(1001MY10021R00056758)FROM DENNEBOOM STATION MAIN TAXI RANK, LOAD, TURN RIGHT INTO TSAMAYA ROAD, PROCEED AND TURN LEFT INTO HANS STRYDOM ROAD, PROCEED STRAIGHT R573, PROCEED AND TURN RIGHT INTO MOLOTO ROAD, PROCEED AND TURN LEFT INTO KWA MHLANGA TAXI RANK, OFFLOAD AND LOAD.

RETURN BACK USING SAME ROUTE.

7.1.1.1 DENNEBOOM STATION MAIN TAXI RANK (Origin), FALBANK MAIN TAXI RANK* (Destination) -GPTSH(MALLDTA)2008.INP(1001MY10021S00056759)FROM DENNEBOOM STATION MAIN TAXI RANK, LOAD, TURN RIGHT INTO TSAMAYA ROAD, PROCEED AND TURN LEFT INTO HANS STRYDOM STREET, PROCEED STRAIGHT INTO R573, PROCEED AND TURN RIGHT INTO MOLOTO ROAD, PROCEED TO MOLOTO VILLAGE, OFFLOAD, PROCEED AND TURN INTO R568, PROCEED AND TURN LEFT INTO VALBANK ROAD, PROCEED AND TURN RIGHT INTO VALBANK MAIN TAXI RANK. OFFLOAD AND LOAD.

RETURN BACK USING SAME ROUTE

7.1.1.1 DENNEBOOM STATION MAIN TAXI RANK (Origin), BELLE OMBRE MAIN TAXI RANK (Destination) -GPTSH(MALLDTA)2001(1001MY1001R900056743)FROM DENNEBOOM STATION MAIN TAXI RANK, LOAD, TURN LEFT INTO TSAMAYA ROAD, PROCEED INTO STORMVOEL ROAD, PROCEED TO WATLOO STATION, OFFLOAD AND LOAD, PROCEED TO EERSTERUS STATION, OFFLOAD AND LOAD, PROCEED TO EASTLY SHOPPING CENTER, OFFLOAD AND LOAD, PROCEED AND TURN LEFT INTO C.R SWART AVENUE, PROCEED TO KILNER PARK SHOPPING CENTER, OFFLOAD AND LOAD, PROCEED AND TURN RIGHT INTO SOUTPANSBERG ROAD, OFFLOAD AND LOAD, PROCEED TO QUEENSWOOD SHOPPING CENTER, OFFLOAD AND LOAD, PROCEED TO RIETEN DALE OLD AGE HOSPITAL, OFFLOAD AND LOAD, PROCEED STRAIGHT INTO DOCTOR SAVAGE ROAD, TURN RIGHT INTO BLOED STREET, PROCEED TO BLOED STREET TAXI RANK, OFFLOAD, PROCEED AND TURN RIGHT INTO JERUSALEM STREET, OFFLOAD, TURN RIGHT INTO BOOM STREET, OFFLOAD, PROCEED TO MARABASTAD/BELLE OMBRE MAIN TAXI RANK, OFFLOAD AND LOAD, RETURN BACK USING THE SAME ROUTE.

7.1.1.1 DENNEBOOM STATION MAIN TAXI RANK (Origin), CENTURION CBD MAIN TAXI RANK (Destination) -GPTSH(MALLDTA)2117(1001MY1001U900195637)From DenneboomTaxi rank turn left into Tsamaya Road proceed at Masakhane Bridge ¡V turn left into Watloo road proceed and join Watermeyer road, turn right into N4 highway proceed and turn left into N1 Johannesburg highway ¡V proceed until John Vorster Drive offramp ¡V proceed until Lenchen Avenue North ¡V turn right and turn left into Centurion Taxi Rank and return (Back to Denneboom) turn into South street and turn left into Hendrick Verwoed (R25)street change into John Vorster drive Witbank and proceed / turn left into Watermeyer road ¡V change into Watloo road and turn left into Zasm road into Denneboom Taxi Rank. fæ ALTENATIVE ROAD FROM DENNEBOOM TO CENTURION TAXI RANK

From Denneboom Taxi rank turn left to Tsamaya road, proceed straight to Sternvoort Road _iV turn left into Petrolium road, proceed, turn right to Watloo Road, turn left into Pretoria Road proceed and turn right into Hans Strydjom road _iV proceed straight and join Delmas road join Littleton road _iV turn right into Centurion Taxi rank _iV offload and load turn right into Botha street, again go back to Denneboom Taxi Rank in Mamelodi using the same route. fæ ALTENATIVE ROAD FROM CENTURION TO DENNEBOOM TAXI RANK

Turn left into Botha Ave, proceed turn right into M10, left into Sunderland Ridge, proceed to M10 Garsfontein, proceed pass R21, proceed pass M29 proceed pass M57, proceed pass M50 Delmas Road, proceed pass M33 into Lynwood Ridge, proceed pass M30 into Menlyn proceed pass Gildah Street proceed pass S. T. Barnard Road proceed pass M11 Atterbury Road proceed pass M6 Onbekend Road, proceed pass Silverlake, proceed to Circle pass over N4 Witbank Highway turn into Pretoria Road, proceed turn left into Simon Vermoeten Road ¡V proceed into Watlooo Road and turn into right into Tsamaya Road into Denneboom Taxi Rank.

7.1.1.1 DENNEBOOM STATION MAIN TAXI RANK (Origin), Monsterloos (Greater Groblersdal Rural) (Destination) -GPTSH(MALLDTA)2011(1001MY520B5S10170127)FROM DENNEBOOM TAXI RANK VIA TSAMAYA ROAD, TURN LEFT AT HANS STRYDJOM ROAD, PROCEED AND JOIN R573 ROAD, TURN RIGHT AT MOLOTO ROAD, PROCEED STRAIGHT PAST KWAMHLANGA, TURN RIGHT AT MOTETI ROAD PAST PHILADELPHIA HOSPITAL. TURN LEFT AT R25 ROAD, PROCEED RIGHT AT R33 ROAD AND PROCEED PAST GROBLERSOAL THROUGH JAN VAN RIEBECK STREET, TURN LEFT AT MOTETEMA ROAD, PROCEED PAST MOTETEMA, PROCEED PAST TAFELKOP, TURN RIGHT AT R759 ROAD PROCEED AND GET INTO MONSERLUS TAXI RANK, OFFLOAD AND LOAD RETURN BACK TO DENNEBOOM TAXI RANK USING THE SAME ROUTE.

7.1.1.1 MAMELODI DENNEBOOM TAXI RANK (Origin), Daveyton Square (Daveyton Square) (Destination) -GPTSH(MALLDTA) 2113(1001KB1000P610195630)From Mahube Maxcity Taxi Rank turn left into M8 proceed to Hans Strydom (Solomon Mahlangu) M10 road load and offload, pass Vista University load and offload proceed to Nellmaphius load and offload proceed to Trade Centre Six Fountains load and offload , proceed turn left into Graham road M6 (Onbekend), proceed pass Silverlakes offload and turn into R25 load and offload , proceed pass Wellbekend Police Station load and offload, turn left into R50 Delmas road proceed and turn right into Hollfontein road proceed into Ethwathwa proceed into Esselen street load and offload, proceed into the Circle turn left and proceed into SquareTaxi Rank load and offload using the same route back to Mamelodi Maxcity Taxi Rank.

On return:From Square Mall Taxi Rank turn right into Esselen street straight to the Circle Jan Heald street proceed straight to Kingsway road and turn right into Pretoria R51, proceed straight into M44 Bronkhorspruit road and turn left into Pamona M32, proceed straight into R24 and turn right, proceed into R21 to N1 North, proceed into N4 East ramp, proceed into Watermeyer off ramp North, proceed straight into Watloo road over Masakhane Bridge into Tsamaya turn right into Denneboom Taxi Rank load and offload, proceed into Tsamaya turn right and proceed to Mahube Maxcity Taxi Rank, turn back using the same route to Daveyton Square Taxi Rank.

From Square Mall Taxi Rank turn right into Esselen street straight to the Circle Jan Heald street proceed straight to Kingsway road and turn right straight to Springs road R51 turn right into M44 Bronkhorspruit road, turn left into M32 Pamona road, proceed into R23 and proceed into R21 to N1 North, proceed into Stormvoel offramp, proceed and turn right into Stormvoel road, proceed into baviaanspoort and turn left and proceed turn right into Eastlynn Satelite Taxi rank load and offload, proceed into Stormvoel road proceed load and offload pass Eersterust load and offload, proceed into Denlyn Satelite Taxi Rank load and offload, proceed into Tsamaya road turn right into Denneboom Taxi Rank load and offload, proceed to Mahube Maxcity Taxi Rank.

7.1.1.1 MAHUBE VALLEY (MAMELODI EAST) (Origin), CENTURION CBD MAIN TAXI RANK (Destination) -

GPTSH(MALLDTA)2114(1000PR1001U900195631)From Mahube Maxcity Taxi Rank turn left to Hans Strydjom Road proceed turn left into Hector Peterson Avenue proceed to Lusaka at Trafic Circle on Konyane Street offload and load and get back to Hector Peterson Road proceed into Hector Peterson Avenue proceed past Kgarara Avenue on the left proceed past Tepanyeko Avenue on the right proceed pick - up at corner at Tshukudu street next to Victory General Dealer proceed past Meetsee – A – Bophelo Primary School on the right proceed past Benjamin Seema street proceed past Maswanganye street proceed past Benjamin Seema street on the right proceed Shubane Street on the left past Napasadi Street on the right proceed past the clinic on the left past Ndwandwa Street on the right past Rev. Smith Street on the right turn left into Hans Strydjom proceed past Shilovane Street proceed past Mohwelere street / Hintercand Avenue and Vista University Campus on the right proceed past Hartherland Landfill Road on the left proceed past Nellmapuis on the right proceed past Alwyn street on the right proceed past Pretoria road (104) proceed and turn right into the N4 Pretoria highway past Gateway industrial park on the right proceed to Simon Vermooten drive off- ramp on the left past Rousseau road off - ramp on the left past Watermeyer street off -ramp on the left proceed past CSIR on the left and turn left into the (N1) Johannesburg proceed past the King highway bridge proceed past Meiring Nause (M6) off - ramp on the laft proceed past Lynnwood road off- ramp on the left past Garsfontein road bridge (M10) proceed past Rigel Avenue off-ramp on the left proceed past OR Tambo International Airport (21) proceed at (M18) Botha Avenue. From (N1) Johannesburg South proceed on (M18) Botha Avenue and turn right into Alexandra roads proceed past Jean Avenue proceed past Agri company offices on the right offload and load proceed and turn left into john Vooster Drive (M17) proceed past the engine garage on the right proceed past the highveld Spar shopping centre on the right offload and load proceed past Golf Estate on the left offload and load proceed past Golf Estate on the left offload and load past Damelin College on the right on the right and proceed past Nellmapius Raod and turn right into South downs Mall drop off and load proceed and back with John Vooster Drive (M17) to the CBD Taxi Rank, Centurion Drop Off. RETURN JOURNEY

Pick- up from the CBD Taxi Rank in Centurion turn right into Lechen Avenue and turn right into South Street past Continental Tyres and Tiger Wheel and tyre and turn right into Heuwel Street proceed and turn left into John Vooster Drive 0(M17) proceed past the Centurion gate Mall and turn left into (N1) Polokwane Highway and proceed in the same route in reverse and drop – off Lusaka at the Traffic Circle on Kenyana street.

7.1.1.1 MAHUBE VALLEY (MAMELODI EAST) (Origin), Akasia (Northern Pretoria) (Destination) -

GPTSH(MALLDTA)2012A1(1000PR1201GG00195633)From Mamelodi East Taxi Rank (Mahube) turn left into Tsamaya Drive proceed at Balebogeng turn right into Cross Street proceed turn left into Ledwaba street proceed turn left into Sibande street proceed turn left into Tsomo Street proceed at the Traffic Circle turn left into Shabangu Street proceed at Maseko temporary allocated Taxi Rank load and turn right into Pitje Street proceed at Traffic Circle turn left into Sekhukhune Street proceed at Traffic Circle turn right into Kubone Street proceed at Traffic Circle turn left into Maphalla Street proceed at Traffic Circle load and turn left into Denneboom Drive proceed turn right at Stormvoel Road proceed turn right Jan Cotzee Street proceed at Spar Shopping Centre offload proceed at Baviaan Road turn right proceed turn left into Zambezi Drive using our original Road to Akasia and back.

- 7.1.1.1 DENNEBOOM/MAMELODI EAST TAXI RANK (Origin), DENNEBOOM/MAMELODI MAIN TAXI RANK (Destination) -GPTSH(MALLDTA)2115(1001QA1001P900195634)Dennboom into Tsamaya road and turn left and proceed into Stormvoel road proceed and pass Eersterus load and offload and proceed straight to East Lynn load and offload and proceed into Traffic Circle turn right into Fry Street proceed and turn left into Benswart Street proceed into Cordonia street offload and load proceed into Waverley Mall load and offload turn left into Heritzog proceed into Frates road and turn left load and offload proceed into Benswart Street turn right load and offload proceed into D. F. Malan Drive proceed into Mayville mall load and offload using Van Rensberg road turn right Mansfield Ave proceed into Fred Nicholson Street load and offload proceed pass Eugen Marais Hospital load and offload proceed cross Voortrekker road load and offload turn right into Hendrick Verwoed Drive proceed and turn left into Benswart road load and offload proceed and turn left into Stormvoel road load and offload proceed pass EastLynn load and offload pass Eersterus load and offload proceed into Treed into Denneboom.
- 7.1.1.1 Eerste Fabrieke (Eerste Fabrieke Station) (Origin), NELLMAPIUS MAIN TAXI RANK (Destination) -GPTSH(MALLDTA)2116(1000PP1001Q900195635)EERSTE FABRIEKE TAXI RANK TO LUSAKA VIA NELLMAPUIS From Eerste Fabrieke Taxi rank proceed turn left into Alwyn Street load and offload proceed into Traffic circle load and offload turn left into Hanstrydom road load and offload proceed turn right into Hatherley road load and offload proceed into Hatherley Cemetry and surrounding sections (Areas) load and offload turn and return back to Hanstrydom turn right proceed load and offload proceed turn right into Mohwelere Street load and offload proceed turn right to Hanstrydom proceed load and offload into Mahube Valley Maxcity proceed to StoffelPark load and offload return using the same route to Eerste Fabrieke Station.

1) AOGPGP0126318 2) LJ SKOSANA 6003045536081 9

4) not available New OL

6)

7.1.) Proposed List of Routes

7.1.1.) Minibus taxi-type service

3) 10128 MAMELODI EAST, MAMELODI, TSHWANE, 0122 Mamelodi Local Long Distance Taxi Association
5) 1 x 15 (Seating)
Gazette Number: GPGTSHW914 (17 Jul 2019)

- 7.1.1.1. DENNEBOOM/MAMELODI EAST TAXI RANK (Origin), DENNEBOOM/MAMELODI MAIN TAXI RANK (Destination) -GPTSH(MALLDTA)2115(1001QA1001P900195634)Dennboom into Tsamaya road and turn left and proceed into Stormvoel road proceed and pass Eersterus load and offload and proceed straight to East Lynn load and offload and proceed into Traffic Circle turn right into Fry Street proceed and turn left into Benswart Street proceed into Cordonia street offload and load proceed into Waverley Mall load and offload turn left into Heritzog proceed into Frates road and turn left load and offload proceed into Benswart Street turn right load and offload proceed into Voortrekker road load and offload proceed into Lavender road pass Wonderboom Junction load and offload proceed into Fred Nicholson Street load and offload proceed pass Eugen Marais Hospital load and offload proceed cross Voortrekker road load and offload turn right into Hendrick Verwoed Drive proceed and turn left into Benswart road load and offload proceed and turn left into Stormvoel road load and offload proceed pass Eugen Marais Hospital load and offload pass Eersterus load and offload proceed into Into Stormvoel road load and offload proceed pass Eugen Marais Hospital load and offload proceed cross Voortrekker road load and turn left into Benswart road load and offload proceed and turn left into Benswart road load and offload proceed into Denneboom.
- 7.1.1.2. Eerste Fabrieke (Eerste Fabrieke Station) (Origin), NELLMAPIUS MAIN TAXI RANK (Destination) -GPTSH(MALLDTA)2116(1000PP1001Q900195635)EERSTE FABRIEKE TAXI RANK TO LUSAKA VIA NELLMAPUIS From Eerste Fabrieke Taxi rank proceed turn left into Alwyn Street load and offload proceed into Traffic circle load and offload turn left into Hanstrydom road load and offload proceed turn right into Hatherley road load and offload proceed into Hatherley Cemetry and surrounding sections (Areas) load and offload turn and return back to Hanstrydom turn right proceed load and offload proceed turn right into Mohwelere Street load and offload proceed turn right to Hanstrydom proceed load and offload into Mahube Valley Maxcity proceed to StoffelPark load and offload return using the same route to Eerste Fabrieke Station.
- 7.1.1.3. MAHUBE VALLEY (MAMELODI EAST) (Origin), CENTURION CBD MAIN TAXI RANK (Destination) -GPTSH(MALLDTA)2114(1000PR1001U900195631)From Mahube Maxcity Taxi Rank turn left to Hans Strydjom Road proceed turn left into Hector Peterson Avenue proceed to Lusaka at Trafic Circle on Konyane Street offload and load and get back to Hector Peterson Road proceed into Hector Peterson Avenue proceed past Kgarara Avenue on the left proceed past Tepanyeko Avenue on the right proceed pick - up at corner at Tshukudu street next to Victory General Dealer proceed past Meetsee – A – Bophelo Primary School on the right proceed past Benjamin Seema street proceed past Maswanganye street proceed past Benjamin Seema street on the right proceed Shubane Street on the left past Napasadi Street on the right proceed past the clinic on the left past Ndwandwa Street on the right past Rev. Smith Street on the right turn left into Hans Strydjom proceed past Shilovane Street proceed past Mohwelere street / Hintercand Avenue and Vista University Campus on the right proceed past Hartherland Landfill Road on the left proceed past Nellmapuis on the right proceed past Alwyn street on the right proceed past Pretoria road (104) proceed and turn right into the N4 Pretoria highway past Gateway industrial park on the right proceed to Simon Vermooten drive off- ramp on the left past Rousseau road off - ramp on the left past Watermeyer street off -ramp on the left proceed past CSIR on the left and turn left into the (N1) Johannesburg proceed past the King highway bridge proceed past Meiring Nause (M6) off - ramp on the laft proceed past Lynnwood road off- ramp on the left past Garsfontein road bridge (M10) proceed past Rigel Avenue off-ramp on the left proceed past OR Tambo International Airport (21) proceed at (M18) Botha Avenue. From (N1) Johannesburg South proceed on (M18) Botha Avenue and turn right into Alexandra roads proceed past Jean Avenue proceed past Agri company offices on the right offload and load proceed and turn left into john Vooster Drive (M17) proceed past the engine garage on the right proceed past the highveld Spar shopping centre on the right offload and load proceed past Golf Estate on the left offload and load proceed past Golf Estate on the left offload and load past Damelin College on the right on the right and proceed past Nellmapius Raod and turn right into South downs Mall drop off and load proceed and back with John Vooster Drive (M17) to the CBD Taxi Rank, Centurion Drop Off. **RETURN JOURNEY**

Pick- up from the CBD Taxi Rank in Centurion turn right into Lechen Avenue and turn right into South Street past Continental Tyres and Tiger Wheel and tyre and turn right into Heuwel Street proceed and turn left into John Vooster Drive 0(M17) proceed past the Centurion gate Mall and turn left into (N1) Polokwane Highway and proceed in the same route in reverse and drop – off Lusaka at the Traffic Circle on Kenyana street.

7.1.1.4. MAHUBE VALLEY (MAMELODI EAST) (Origin), Akasia (Northern Pretoria) (Destination) -

GPTSH(MALLDTA)2012A1(1000PR1201GG00195633)From Mamelodi East Taxi Rank (Mahube) turn left into Tsamaya Drive proceed at Balebogeng turn right into Cross Street proceed turn left into Ledwaba street proceed turn left into Sibande street proceed turn left into Tsomo Street proceed at the Traffic Circle turn left into Shabangu Street proceed at Maseko temporary allocated Taxi Rank load and turn right into Pitje Street proceed at Traffic Circle turn left into Sekhukhune Street proceed at Traffic Circle turn right into Kubone Street proceed at Traffic Circle turn left into Maphalla Street proceed at Traffic Circle load and turn left into Denneboom Drive proceed turn right at Stormvoel Road proceed turn right Jan Cotzee Street proceed at Spar Shopping Centre offload proceed at Baviaan Road turn right proceed turn left into Zambezi Drive using our original Road to Akasia and back.

7.1.1.5. DENNEBOOM STATION MAIN TAXI RANK (Origin), CENTURION CBD MAIN TAXI RANK (Destination) -GPTSH(MALLDTA)2117(1001MY1001U900195637)From DenneboomTaxi rank turn left into Tsamaya Road proceed at Masakhane Bridge ¡V turn left into Watloo road proceed and join Watermeyer road, turn right into N4 highway proceed and turn left into N1 Johannesburg highway ¡V proceed until John Vorster Drive offramp ¡V proceed until Lenchen Avenue North ¡V turn right and turn left into Centurion Taxi Rank and return (Back to Denneboom) turn into South street and turn left into Hendrick Verwoed (R25)street change into John Vorster drive Witbank and proceed / turn left into Watermeyer road ¡V change into Watloo road and turn left into Zasm road into Denneboom Taxi Rank. fæ ALTENATIVE ROAD FROM DENNEBOOM TO CENTURION TAXI RANK

From Denneboom Taxi rank turn left to Tsamaya road, proceed straight to Sternvoort Road ¡V turn left into Petrolium

road, proceed, turn right to Watloo Road, turn left into Pretoria Road proceed and turn right into Hans Strydjom road $_iV$ proceed straight and join Delmas road join Littleton road $_iV$ turn right into Centurion Taxi rank $_iV$ offload and load turn right into Botha street, again go back to Denneboom Taxi Rank in Mamelodi using the same route. fæ ALTENATIVE ROAD FROM CENTURION TO DENNEBOOM TAXI RANK

Turn left into Botha Ave, proceed turn right into M10, left into Sunderland Ridge, proceed to M10 Garsfontein, proceed pass R21, proceed pass M29 proceed pass M57, proceed pass M50 Delmas Road, proceed pass M33 into Lynwood Ridge, proceed pass M30 into Menlyn proceed pass Gildah Street proceed pass S. T. Barnard Road proceed pass M11 Atterbury Road proceed pass M6 Onbekend Road, proceed pass Silverlake, proceed to Circle pass over N4 Witbank Highway turn into Pretoria Road, proceed turn left into Simon Vermoeten Road ¡V proceed into Watlooo Road and turn into right into Tsamaya Road into Denneboom Taxi Rank.

7.1.1.6. MAMELODI DENNEBOOM TAXI RANK (Origin), Daveyton Square (Daveyton Square) (Destination) -

GPTSH(MALLDTA) 2113(1001KB1000P610195630)From Mahube Maxcity Taxi Rank turn left into M8 proceed to Hans Strydom (Solomon Mahlangu) M10 road load and offload, pass Vista University load and offload proceed to Nellmaphius load and offload proceed to Trade Centre Six Fountains load and offload , proceed turn left into Graham road M6 (Onbekend), proceed pass Silverlakes offload and turn into R25 load and offload , proceed pass Wellbekend Police Station load and offload, turn left into R50 Delmas road proceed and turn right into Hollfontein road proceed into Ethwathwa proceed into Esselen street load and offload, proceed into the Circle turn left and proceed into SquareTaxi Rank load and offload using the same route back to Mamelodi Maxcity Taxi Rank.

On return:From Square Mail Taxi Rank turn right into Esselen street straight to the Circle Jan Heald street proceed straight to Kingsway road and turn right into Pretoria R51, proceed straight into M44 Bronkhorspruit road and turn left into Pamona M32, proceed straight into R24 and turn right, proceed into R21 to N1 North, proceed into N4 East ramp, proceed into Watermeyer off ramp North, proceed straight into Watloo road over Masakhane Bridge into Tsamaya turn right into Denneboom Taxi Rank load and offload, proceed into Tsamaya turn right and proceed to Mahube Maxcity Taxi Rank, turn back using the same route to Daveyton Square Taxi Rank.

From Square Mall Taxi Rank turn right into Esselen street straight to the Circle Jan Heald street proceed straight to Kingsway road and turn right straight to Springs road R51 turn right into M44 Bronkhorspruit road, turn left into M32 Pamona road, proceed into R23 and proceed into R21 to N1 North, proceed into Stormvoel offramp, proceed and turn right into Stormvoel road, proceed into baviaanspoort and turn left and proceed turn right into Eastlynn Satelite Taxi rank load and offload, proceed into Stormvoel road proceed into Tsamaya road turn right into Denneboom Taxi Rank load and offload, proceed into Tsamaya and turn right, proceed to Mahube Maxcity Taxi Rank.

7.1.1.7. DENNEBOOM STATION MAIN TAXI RANK (Origin), BELLE OMBRE MAIN TAXI RANK (Destination) -GPTSH(MALLDTA)2001.A1(1001MY1001R900056746)FROM DENNEBOOM STATION MAIN TAXI RANK, LOAD, TURN LEFT INTO TSAMAYA ROAD, PROCEED INTO STORMVOEL ROAD, PROCEED TO WATLOO STATION, OFFLOAD AND LOAD, PROCEED TO EERSTERUS STATION, OFFLOAD AND LOAD, PROCEED TO EASTLY SHOPPING CENTER, OFFLOAD AND LOAD, PROCEED AND TURN LEFT INTO C.R SWART AVENUE, PROCEED INTO MICHEAL BRINK STREET, PROCEED TO VILLERIA, DROP OFF AN DLOAD, PROCEED TO GEZINA, DROP OFF AND LOAD, PROCEED AND TURN LEFT INTO HF VERWOERD 9TH AVENUE, DROP OFF AND LOAD, TURN RIGHT INTO DOCTOR SAVAGE ROAD, PROCEED TO HF VERWOERD HOSPITAL, DROP OFF AND LOAD, PROCEED AND TURN RIGHT INTO BLOED STREET, PROCEED TO PRINSLOO TAXI RANK, OFFLOA, PROCEED AND TURN RIGHT INTO JERUSALEM STREET, PROCEED AND TURN RIGHT INTO BOOM STREET, OFFLOAD, PROCEED TO MARABASTAD/BELLE OMBRE MAIN TAXI RANK, OFFLOAD AND LOAD,

RETURN ROUTE:

FROM MARABASTAD/BELLE OMBRE MAIN TAXI RANK, LOAD, TURN LEFT INTO BOOM STREET, TURN LEFT INTO VOORTEKKER ROAD, PROCEED AND TURN RIGHT INTO FREDERIKA STREET, OFFLOAD AND LOAD, TURN RIGHT INTO FRATES STRET, PROCEED AND TURN LEFT INTO MICHAEL BRINK STREET, OFFLOAD AND LOAD,...CONTINUE USING SAME ROUTE AS TAKEN WHEN COMING TO BELLE OMBRE, ALL THE WAY BACK TO DENNEBOOM STATIO MAIN TAXI RANK.

- 7.1.1.8. DENNEBOOM STATION MAIN TAXI RANK (Origin), BELLE OMBRE MAIN TAXI RANK (Destination) -GPTSH(MALLDTA)2001(1001MY1001R900056743)FROM DENNEBOOM STATION MAIN TAXI RANK, LOAD, TURN LEFT INTO TSAMAYA ROAD, PROCEED INTO STORMVOEL ROAD, PROCEED TO WATLOO STATION, OFFLOAD AND LOAD, PROCEED TO EERSTERUS STATION, OFFLOAD AND LOAD, PROCEED TO EASTLY SHOPPING CENTER, OFFLOAD AND LOAD, PROCEED AND TURN LEFT INTO C.R SWART AVENUE, PROCEED TO KILNER PARK SHOPPING CENTER, OFFLOAD AND LOAD, PROCEED AND TURN RIGHT INTO SOUTPANSBERG ROAD, OFFLOAD AND LOAD, PROCEED TO QUEENSWOOD SHOPPING CENTER, OFFLOAD AND LOAD, PROCEED TO RIETEN DALE OLD AGE HOSPITAL, OFFLOAD AND LOAD, PROCEED STRAIGHT INTO DOCTOR SAVAGE ROAD, TURN RIGHT INTO BLOED STREET, PROCEED TO BLOED STREET TAXI RANK, OFFLOAD, PROCEED AND TURN RIGHT INTO JERUSALEM STREET, OFFLOAD, TURN RIGHT INTO BOOM STREET, OFFLOAD, PROCEED TO MARABASTAD/BELLE OMBRE MAIN TAXI RANK, OFFLOAD AND LOAD, RETURN BACK USING THE SAME ROUTE.
- 7.1.1.9. DENNEBOOM STATION MAIN TAXI RANK (Origin), KWANDEBELE KWA MHLANGA MAIN TAXI RANK* (Destination) - GPTSH(MALLDTA)2007.INP(1001MY10021R00056758)FROM DENNEBOOM STATION MAIN TAXI

RANK, LOAD, TURN RIGHT INTO TSAMAYA ROAD, PROCEED AND TURN LEFT INTO HANS STRYDOM ROAD, PROCEED STRAIGHT R573, PROCEED AND TURN RIGHT INTO MOLOTO ROAD, PROCEED AND TURN LEFT INTO KWA MHLANGA TAXI RANK, OFFLOAD AND LOAD.

RETURN BACK USING SAME ROUTE.

7.1.1.1 DENNEBOOM STATION MAIN TAXI RANK (Origin), FALBANK MAIN TAXI RANK* (Destination) -GPTSH(MALLDTA)2008.INP(1001MY10021S00056759)FROM DENNEBOOM STATION MAIN TAXI RANK, LOAD, TURN RIGHT INTO TSAMAYA ROAD, PROCEED AND TURN LEFT INTO HANS STRYDOM STREET, PROCEED STRAIGHT INTO R573, PROCEED AND TURN RIGHT INTO MOLOTO ROAD, PROCEED TO MOLOTO VILLAGE, OFFLOAD, PROCEED AND TURN INTO R568, PROCEED AND TURN LEFT INTO VALBANK ROAD, PROCEED AND TURN RIGHT INTO VALBANK MAIN TAXI RANK. OFFLOAD AND LOAD.

RETURN BACK USING SAME ROUTE

- 7.1.1.1 DENNEBOOM STATION MAIN TAXI RANK (Origin), MAMELODI DENNEBOOM TAXI RANK (Destination) -GPTSH(MALLDTA)2005(1001MY1001KB00056751)FROM DENNEBOOM TAXI RANK TURN RIGHT INTO TSAMAYA ROAD, PROCEED AND TURN RIGHT INTO SHILOVANE STREET, PROCEED AND TURN LEFT INTO HANS STRYDOM STREET, PROCEED AND TURN RIGHT INTO HECTOR PETERSON, PROCEED AND PASS PHASE 5 SECTION, PROCEED TO SECTION 11, OFFLOAD AND LOAD, PROCEED TO SECTION EXTENTION 22, OFFLOAD AND LOAD AFTER TRAFFIC CIRCLE MAKE A U-TURN INTO HECTOR PETERSON AND RETURN USING THE SAME ROUTE.
- 7.1.1.1 DENNEBOOM STATION MAIN TAXI RANK (Origin), MACHIDING MAIN TAXI RANK* (Destination) -GPTSH(MALLDTA)2006.INP(1001MY10021Q00056755)FROM DENNEBOOM STATION MAIN TAXI RANK, LOAD, TURN RIGHT INTO TSAMAYA ROAD, TURN LEFT INTO HANS STRYDOM ROAD, PROCEED STRAIGHT INTO R573, PROCEED AND TURN RIGHT INTO MOLOTO ROAD, PROCEED AND PASS KWA MHLANGA, PROCEED AND TURN RIGHT INTO DENILTON TAXI RANK, OFFLOAD ONLY, PROCEED AND TURN RIGHT INTO MOLOTO ROAD, PROCEED AND TURN LEFT INTO MACHIDING ROAD, PROCEED AND TURN RIGHT INTO MOLOTO ROAD, PROCEED AND TURN LEFT INTO MACHIDING ROAD, PROCEED AND TURN RIGHT INTO MACHIDING MAIN TAXI RANK, OFFLOAD AND LOAD.

RETURN BACK USING SAME ROUTE:

7.1.1.1 DENNEBOOM STATION MAIN TAXI RANK (Origin), MAMELODI DENNEBOOM TAXI RANK (Destination) -GPTSH(MALLDTA)2003(1001MY1001KB00056749)FROM DENNEBOOM TAXI RANK LOAD AND PROCEED AND TURN RIGHT INTO TSAMAYA, PROCEED AND TURN RIGHT INTO BUFFERZONE SECTION, OFFLOAD AND LOAD, PROCEED TO IKAGENG SECTION, OFFLOAD AND LOAD, PROCEED TO EXTENTION 6, OFFLOAD AND LOAD ALL THE WAY, PROCEED TO EXTENTION 5, OFFLOAD AND LOAD.

RETURN ROUTE, FROM EXTENTION 5 TO DENNEBOOOM, FROM EXTENTION FIVE LOAD, RETURN USING THE SAME ROUTE, LOADING AND OFFLOADNG ALL THE WAY.

7.1.1.1 DENNEBOOM STATION MAIN TAXI RANK (Origin), MAMELODI DENNEBOOM TAXI RANK (Destination) -GPTSH(MALLDTA)2004(1001MY1001KB00056750)FROM DENNEBOOM TAXI RANK, LOAD AND TURN RIGHT INTO TSAMAYA ROAD, OFFLOAD AND LOAD, PROCEED TO MAHUBE VALLEY, TURN RIGHT INTO BOKAMOSO ROAD, OFFLOAD AND LOAD, PROCEED AND TURN RIGHT INTO HECTOR PETERSON STREET, OFFLOAD AND LOAD, PROCEED AND TURN LEFT INTO TSAMAYA ROAD, OFFLOADN AND LOAD ALONG THE WAY, AND TURN LEFT INTO DENNEBOOM TAXI RANK, OFFLOAD AND LOAD.

RETURN USING SAME ROUTE

7.1.1.1 DENNEBOOM STATION MAIN TAXI RANK (Origin), Pretorius & Van Der Waldt (Pretorius & Van Der Waldt) (Destination) - GPTSH(MALLDTA)2002(1001MY1000L800056748)FROM DENNEBOOM STATION MAIN TAXI RANK, LOAD, TURN LEFT INTO MASAKHANE ROAD, PROCEED STRAIGHT INTO WATLOO ROAD, TURN RIGHT INTO PRETORIA STREET, PROCEED TO SILVERTON, OFFLOAD AND LOAD, PROCEED STRAIGHT INTO CHURCH STREET, OFFLOAD AND LOAD, PROCEED AND TURN RIGHT INTO VAN DER WALT STREET, OFFLOAD AND LOAD.

RETURN ROUTE:

FROM PRETORIA VAN DER WALT STREET INFORMAL TAXI, LOAD, TURN RIGHT INTO BOOM STREET, TURN RIGHT INTO PRINSLOO STREET, PROCEED AND TURN LEFT INTO CHURCH STREET,...PROCEED USING THE SAME ROUTE BACK TO DENNEBOOM STATION MAIN TAXI RANK.

- 7.1.1.1 MAMELODI DENNEBOOM TAXI RANK (Origin), Akasia (Northern Pretoria) (Destination) -GPTSH(MALLDTA)2012(1001KB1201GG00170129)MAMELODI TO WONDERPARK FROM MAMELODI EAST TAXI RANK(MAHUBE) TURN RIGHT INTO HANS STRYDJOM, TURN LEFT INTO BAVIAANSPOORT WEG, PROCEED INTO ZAMBESI DRIVE, PROCEED PASS KOLONADE SHOPPING COMPLEX OFFLOADING, PROCEED PASS SINOVILLE. OFFLOAD AND PROCEED PASS WONDERBOOM STATION, OFFLOAD AND TURN LEFT INTO GERITZ MARITZ STREET, PROCEED AND TURN LEFT INTO BRITS ROAD, PROCEED AND TURN RIGHT INTO WONDERPARK SHOPPING CENTRE. OFFLOAD AND LOAD, RETURN BACK TO MAMELODI EAST (MAHUBE) TAXI RANK USING THE SAME ROUTE.
- 7.1.1.1 DENNEBOOM STATION MAIN TAXI RANK (Origin), Monsterloos (Greater Groblersdal Rural) (Destination) -GPTSH(MALLDTA)2011(1001MY520B5S10170127)FROM DENNEBOOM TAXI RANK VIA TSAMAYA ROAD, TURN LEFT AT HANS STRYDJOM ROAD, PROCEED AND JOIN R573 ROAD, TURN RIGHT AT MOLOTO ROAD, PROCEED STRAIGHT PAST KWAMHLANGA, TURN RIGHT AT MOTETI ROAD PAST PHILADELPHIA HOSPITAL. TURN LEFT AT R25 ROAD, PROCEED RIGHT AT R33 ROAD AND PROCEED PAST GROBLERSOAL THROUGH JAN VAN RIEBECK STREET, TURN LEFT AT MOTETEMA ROAD, PROCEED PAST MOTETEMA, PROCEED PAST TAFELKOP, TURN RIGHT AT R759 ROAD PROCEED AND GET INTO MONSERLUS TAXI RANK, OFFLOAD AND LOAD RETURN BACK TO DENNEBOOM TAXI RANK USING THE SAME ROUTE.
- 7.1.1.1 DENNEBOOM STATION MAIN TAXI RANK (Origin), BRONKHORSPRUIT MAIN TAXI RANK (Destination) -GPTSH(MALLDTA)2010.INP(1001MY10020800056761)FROM DENNEBOOM STATION MAIN TAXI RANK, LOAD, TURN LEFT INTO MASAKHANE ROAD, PROCEED STRAIGHT INTO WATLOO ROAD, TURN LEFT INTO CHURCH STREET, PROCEED SILVERTON, PROCEED INTO PRETORIA STREET, LOAD, PROCEED AND TURN LEFT INTO KRUGER STREET, PROCEED AND TURN RIGHT INTO BRONKHOSPRUIT MAIN TAXI RANK, OFFLAOD AND LOAD,

RETURN USING THE SAME ROUTE.

1) AOGPGP0126373 2) ISABEL LUMKILE TSHABALALA 2 6610140333089	 STAND NO 37892, NO 29 Konyane Street, NO 29 Konyane Street, 0122 Mamelodi Local Long Distance Taxi Association
 4) not available New OL 6) 	5) 1 x 15 (Seating) Gazette Number: GPGTSHW914 (17 Jul 2019)

- 7.1.) Proposed List of Routes
- 7.1.1.) Minibus taxi-type service
- 7.1.1.1. DENNEBOOM STATION MAIN TAXI RANK (Origin), Pretorius & Van Der Waldt (Pretorius & Van Der Waldt) (Destination) - GPTSH(MALLDTA)2002(1001MY1000L800056748)FROM DENNEBOOM STATION MAIN TAXI RANK, LOAD, TURN LEFT INTO MASAKHANE ROAD, PROCEED STRAIGHT INTO WATLOO ROAD, TURN RIGHT INTO PRETORIA STREET, PROCEED TO SILVERTON, OFFLOAD AND LOAD, PROCEED STRAIGHT INTO CHURCH STREET, OFFLOAD AND LOAD, PROCEED AND TURN RIGHT INTO VAN DER WALT STREET, OFFLOAD AND LOAD.

RETURN ROUTE: FROM PRETORIA VAN DER WALT STREET INFORMAL TAXI, LOAD, TURN RIGHT INTO BOOM STREET, TURN RIGHT INTO PRINSLOO STREET, PROCEED AND TURN LEFT INTO CHURCH STREET,...PROCEED USING THE SAME ROUTE BACK TO DENNEBOOM STATION MAIN TAXI RANK.

7.1.1.2. DENNEBOOM STATION MAIN TAXI RANK (Origin), MAMELODI DENNEBOOM TAXI RANK (Destination) -GPTSH(MALLDTA)2003(1001MY1001KB00056749)FROM DENNEBOOM TAXI RANK LOAD AND PROCEED AND TURN RIGHT INTO TSAMAYA, PROCEED AND TURN RIGHT INTO BUFFERZONE SECTION, OFFLOAD AND LOAD, PROCEED TO IKAGENG SECTION, OFFLOAD AND LOAD, PROCEED TO EXTENTION 6, OFFLOAD AND LOAD ALL THE WAY, PROCEED TO EXTENTION 5, OFFLOAD AND LOAD.

RETURN ROUTE, FROM EXTENTION 5 TO DENNEBOOOM, FROM EXTENTION FIVE LOAD, RETURN USING THE SAME ROUTE, LOADING AND OFFLOADNG ALL THE WAY.

7.1.1.3. DENNEBOOM STATION MAIN TAXI RANK (Origin), MAMELODI DENNEBOOM TAXI RANK (Destination) -GPTSH(MALLDTA)2004(1001MY1001KB00056750)FROM DENNEBOOM TAXI RANK , LOAD AND TURN RIGHT INTO TSAMAYA ROAD , OFFLOAD AND LOAD , PROCEED TO MAHUBE VALLEY , TURN RIGHT INTO BOKAMOSO ROAD , OFFLOAD AND LOAD , PROCEED AND TURN RIGHT INTO HECTOR PETERSON STREET , OFFLOAD AND LOAD , PROCEED AND TURN LEFT INTO TSAMAYA ROAD , OFFLOADN AND LOAD ALONG THE WAY ,AND TURN LEFT INTO DENNEBOOM TAXI RANK , OFFLOAD AND LOAD. RETURN USING SAME ROUTE

- 7.1.1.4. DENNEBOOM STATION MAIN TAXI RANK (Origin), MAMELODI DENNEBOOM TAXI RANK (Destination) -GPTSH(MALLDTA)2005(1001MY1001KB00056751)FROM DENNEBOOM TAXI RANK TURN RIGHT INTO TSAMAYA ROAD, PROCEED AND TURN RIGHT INTO SHILOVANE STREET, PROCEED AND TURN LEFT INTO HANS STRYDOM STREET, PROCEED AND TURN RIGHT INTO HECTOR PETERSON, PROCEED AND PASS PHASE 5 SECTION, PROCEED TO SECTION 11, OFFLOAD AND LOAD, PROCEED TO SECTION EXTENTION 22, OFFLOAD AND LOAD AFTER TRAFFIC CIRCLE MAKE A U-TURN INTO HECTOR PETERSON AND RETURN USING THE SAME ROUTE.
- 7.1.1.5. DENNEBOOM STATION MAIN TAXI RANK (Origin), MACHIDING MAIN TAXI RANK* (Destination) -GPTSH(MALLDTA)2006.INP(1001MY10021Q00056755)FROM DENNEBOOM STATION MAIN TAXI RANK, LOAD, TURN RIGHT INTO TSAMAYA ROAD, TURN LEFT INTO HANS STRYDOM ROAD, PROCEED STRAIGHT INTO R573, PROCEED AND TURN RIGHT INTO MOLOTO ROAD, PROCEED AND PASS KWA MHLANGA, PROCEED AND TURN RIGHT INTO DENILTON TAXI RANK, OFFLOAD ONLY, PROCEED AND TURN RIGHT INTO MOLOTO ROAD, PROCEED AND TURN LEFT INTO MACHIDING ROAD, PROCEED AND TURN RIGHT INTO MOLOTO ROAD, RIGHT INTO DENILTON TAXI RANK, OFFLOAD ONLY, PROCEED AND TURN RIGHT INTO MACHIDING MAIN TAXI RANK, OFFLOAD AND LOAD.

RETURN BACK USING SAME ROUTE:

7.1.1.6. DENNEBOOM STATION MAIN TAXI RANK (Origin), KWANDEBELE – KWA MHLANGA MAIN TAXI RANK* (Destination) - GPTSH(MALLDTA)2007.INP(1001MY10021R00056758)FROM DENNEBOOM STATION MAIN TAXI RANK, LOAD, TURN RIGHT INTO TSAMAYA ROAD, PROCEED AND TURN LEFT INTO HANS STRYDOM ROAD, PROCEED STRAIGHT R573, PROCEED AND TURN RIGHT INTO MOLOTO ROAD, PROCEED AND TURN LEFT INTO KWA MHLANGA TAXI RANK, OFFLOAD AND LOAD.

RETURN BACK USING SAME ROUTE.

7.1.1.7. DENNEBOOM STATION MAIN TAXI RANK (Origin), FALBANK MAIN TAXI RANK* (Destination) -GPTSH(MALLDTA)2008.INP(1001MY10021S00056759)FROM DENNEBOOM STATION MAIN TAXI RANK, LOAD, TURN RIGHT INTO TSAMAYA ROAD, PROCEED AND TURN LEFT INTO HANS STRYDOM STREET, PROCEED STRAIGHT INTO R573, PROCEED AND TURN RIGHT INTO MOLOTO ROAD, PROCEED TO MOLOTO VILLAGE, OFFLOAD, PROCEED AND TURN INTO R568, PROCEED AND TURN LEFT INTO VALBANK ROAD, PROCEED AND TURN RIGHT INTO VALBANK MAIN TAXI RANK. OFFLOAD AND LOAD.

RETURN BACK USING SAME ROUTE

7.1.1.8. DENNEBOOM STATION MAIN TAXI RANK (Origin), BELLE OMBRE MAIN TAXI RANK (Destination) -GPTSH(MALLDTA)2001.A1(1001MY1001R900056746)FROM DENNEBOOM STATION MAIN TAXI RANK, LOAD, TURN LEFT INTO TSAMAYA ROAD, PROCEED INTO STORMVOEL ROAD, PROCEED TO WATLOO STATION, OFFLOAD AND LOAD, PROCEED TO EERSTERUS STATION, OFFLOAD AND LOAD, PROCEED TO EASTLY SHOPPING CENTER, OFFLOAD AND LOAD, PROCEED AND TURN LEFT INTO C.R SWART AVENUE, PROCEED INTO MICHEAL BRINK STREET, PROCEED TO VILLERIA, DROP OFF AN DLOAD, PROCEED TO GEZINA, DROP OFF AND LOAD, PROCEED AND TURN LEFT INTO HF VERWOERD 9TH AVENUE, DROP OFF AND LOAD, TURN RIGHT INTO DOCTOR SAVAGE ROAD, PROCEED TO HF VERWOERD HOSPITAL, DROP OFF AND LOAD, PROCEED AND TURN RIGHT INTO BLOED STREET, PROCEED TO PRINSLOO TAXI RANK, OFFLOA, PROCEED AND TURN RIGHT INTO JERUSALEM STREET, PROCEED AND TURN RIGHT INTO BOOM STREET, OFFLOAD, PROCEED TO MARABASTAD/BELLE OMBRE MAIN TAXI RANK, OFFLOAD AND LOAD,

RETURN ROUTE:

FROM MARABASTAD/BELLE OMBRE MAIN TAXI RANK, LOAD, TURN LEFT INTO BOOM STREET, TURN LEFT INTO VOORTEKKER ROAD, PROCEED AND TURN RIGHT INTO FREDERIKA STREET, OFFLOAD AND LOAD, TURN RIGHT INTO FRATES STRET, PROCEED AND TURN LEFT INTO MICHAEL BRINK STREET, OFFLOAD AND LOAD,...CONTINUE USING SAME ROUTE AS TAKEN WHEN COMING TO BELLE OMBRE, ALL THE WAY BACK TO DENNEBOOM STATIO MAIN TAXI RANK.

7.1.1.9. DENNEBOOM STATION MAIN TAXI RANK (Origin), BELLE OMBRE MAIN TAXI RANK (Destination) -GPTSH(MALLDTA)2001(1001MY1001R900056743)FROM DENNEBOOM STATION MAIN TAXI RANK, LOAD, TURN LEFT INTO TSAMAYA ROAD, PROCEED INTO STORMVOEL ROAD, PROCEED TO WATLOO STATION, OFFLOAD AND LOAD, PROCEED TO EERSTERUS STATION, OFFLOAD AND LOAD, PROCEED TO EASTLY SHOPPING CENTER, OFFLOAD AND LOAD, PROCEED AND TURN LEFT INTO C.R SWART AVENUE, PROCEED TO KILNER PARK SHOPPING CENTER, OFFLOAD AND LOAD, PROCEED AND TURN RIGHT INTO SOUTPANSBERG ROAD, OFFLOAD AND LOAD, PROCEED TO QUEENSWOOD SHOPPING CENTER, OFFLOAD AND LOAD, PROCEED TO RIETEN DALE OLD AGE HOSPITAL, OFFLOAD AND LOAD, PROCEED STRAIGHT INTO DOCTOR SAVAGE ROAD, TURN RIGHT INTO BLOED STREET, PROCEED TO BLOED STREET TAXI RANK, OFFLOAD, PROCEED AND TURN RIGHT INTO JERUSALEM STREET, OFFLOAD, TURN RIGHT INTO BOOM STREET, OFFLOAD, PROCEED TO MARABASTAD/BELLE OMBRE MAIN TAXI RANK, OFFLOAD AND LOAD, RETURN BACK USING THE SAME ROUTE.

- 7.1.1.1 MAHUBE VALLEY (MAMELODI EAST) (Origin), Akasia (Northern Pretoria) (Destination) -GPTSH(MALLDTA)2012A1(1000PR1201GG00195633)From Mamelodi East Taxi Rank (Mahube) turn left into Tsamaya Drive proceed at Balebogeng turn right into Cross Street proceed turn left into Ledwaba street proceed turn left into Sibande street proceed turn left into Tsomo Street proceed at the Traffic Circle turn left into Shabangu Street proceed at Maseko temporary allocated Taxi Rank load and turn right into Pitje Street proceed at Traffic Circle turn left into Sekhukhune Street proceed at Traffic Circle turn right into Kubone Street proceed at Traffic Circle turn left into Maphalla Street proceed at Traffic Circle load and turn left into Denneboom Drive proceed turn right at Stormvoel Road proceed turn right Jan Cotzee Street proceed at Spar Shopping Centre offload proceed at Baviaan Road turn right proceed turn left into Zambezi Drive using our original Road to Akasia and back.
- 7.1.1.1 DENNEBOOM/MAMELODI EAST TAXI RANK (Origin), DENNEBOOM/MAMELODI MAIN TAXI RANK (Destination) -GPTSH(MALLDTA)2115(1001QA1001P900195634)Dennboom into Tsamaya road and turn left and proceed into Stormvoel road proceed and pass Eersterus load and offload and proceed straight to East Lynn load and offload and proceed into Traffic Circle turn right into Fry Street proceed and turn left into Benswart Street proceed into Cordonia street offload and load proceed into Waverley Mall load and offload turn left into Heritzog proceed into Frates road and turn left load and offload proceed into Benswart Street turn right load and offload proceed into Voortrekker road load and offload proceed into Lavender road pass Wonderboom Junction load and offload proceed into D. F. Malan Drive proceed into Mayville mall load and offload using Van Rensberg road turn right Mansfield Ave proceed into Fred Nicholson Street load and offload proceed pass Eugen Marais Hospital load and offload proceed cross Voortrekker road load and offload turn right into Hendrick Verwoed Drive proceed and turn left into Benswart road load and offload proceed and turn left into Stormvoel road load and offload proceed pass EastLynn load and offload pass Eersterus load and offload proceed into Denneboom.

7.1.1.1 MAMELODI DENNEBOOM TAXI RANK (Origin), Daveyton Square (Daveyton Square) (Destination) -GPTSH(MALLDTA) 2113(1001KB1000P610195630)From Mahube Maxcity Taxi Rank turn left into M8 proceed to Hans Strydom (Solomon Mahlangu) M10 road load and offload, pass Vista University load and offload proceed to Nellmaphius load and offload proceed to Trade Centre Six Fountains load and offload , proceed turn left into Graham road M6 (Onbekend), proceed pass Silverlakes offload and turn into R25 load and offload , proceed pass Wellbekend Police Station load and offload, turn left into R50 Delmas road proceed and turn right into Hollfontein road proceed into Ethwathwa proceed into Esselen street load and offload, proceed into the Circle turn left and proceed into SquareTaxi Rank load and offload using the same route back to Mamelodi Maxcity Taxi Rank.

On return:From Square Mall Taxi Rank turn right into Esselen street straight to the Circle Jan Heald street proceed straight to Kingsway road and turn right into Pretoria R51, proceed straight into M44 Bronkhorspruit road and turn left into Pamona M32, proceed straight into R24 and turn right, proceed into R21 to N1 North, proceed into N4 East ramp, proceed into Watermeyer off ramp North, proceed straight into Watloo road over Masakhane Bridge into Tsamaya turn right into Denneboom Taxi Rank load and offload, proceed into Tsamaya turn right and proceed to Mahube Maxcity Taxi Rank, turn back using the same route to Daveyton Square Taxi Rank.

From Square Mall Taxi Rank turn right into Esselen street straight to the Circle Jan Heald street proceed straight to Kingsway road and turn right straight to Springs road R51 turn right into M44 Bronkhorspruit road, turn left into M32 Pamona road, proceed into R23 and proceed into R21 to N1 North, proceed into Stormvoel offramp, proceed and turn right into Stormvoel road, proceed into baviaanspoort and turn left and proceed turn right into Eastlynn Satelite Taxi rank load and offload, proceed into Stormvoel road proceed into Tsamaya road turn right into Denneboom Taxi Rank load and offload, proceed into Tsamaya and turn right, proceed to Mahube Maxcity Taxi Rank.

7.1.1.1 MAHUBE VALLEY (MAMELODI EAST) (Origin), CENTURION CBD MAIN TAXI RANK (Destination) -GPTSH(MALLDTA)2114(1000PR1001U900195631)From Mahube Maxcity Taxi Rank turn left to Hans Strydjom Road proceed turn left into Hector Peterson Avenue proceed to Lusaka at Trafic Circle on Konyane Street offload and load and get back to Hector Peterson Road proceed into Hector Peterson Avenue proceed past Kgarara Avenue on the left proceed past Tepanyeko Avenue on the right proceed pick – up at corner at Tshukudu street next to Victory General Dealer proceed past Meetsee – A – Bophelo Primary School on the right proceed past Benjamin Seema street proceed past Maswanganye street proceed past Benjamin Seema street on the right proceed Shubane Street on the left past Napasadi Street on the right proceed past the clinic on the left past Ndwandwa Street on the right past Rev. Smith Street on the right turn left into Hans Strydjom proceed past Shilovane Street proceed past Mohwelere street / Hintercand Avenue and Vista University Campus on the right proceed past Hartherland Landfill Road on the left proceed past Nellmapuis on the right proceed past Alwyn street on the right proceed past Pretoria road (104) proceed and turn right into the N4 Pretoria highway past Gateway industrial park on the right proceed to Simon Vermooten drive off- ramp on the left past Rousseau road off – ramp on the left past Watermeyer street off –ramp on the left proceed past CSIR on the left and turn left into the (N1) Johannesburg proceed past the King highway bridge proceed past Meiring Nause (M6) off – ramp on the laft proceed past Lynnwood road off- ramp on the left past Garsfontein road bridge (M10) proceed past Rigel Avenue off-ramp on the left proceed past OR Tambo International Airport (21) proceed at (M18) Botha Avenue. From (N1) Johannesburg South proceed on (M18) Botha Avenue and turn right into Alexandra roads proceed past Jean Avenue proceed past Agri company offices on the right offload and load proceed and turn left into john Vooster Drive (M17) proceed past the engine garage on the right proceed past the highveld Spar shopping centre on the right offload and load proceed past Golf Estate on the left offload and load proceed past Golf Estate on the left offload and load proceed past Golf Estate on the right and proceed past Nellmapius Raod and turn right into South downs Mall drop off and load proceed and back with John Vooster Drive (M17) to the CBD Taxi Rank, Centurion Drop Off. RETURN JOURNEY

Pick- up from the CBD Taxi Rank in Centurion turn right into Lechen Avenue and turn right into South Street past Continental Tyres and Tiger Wheel and tyre and turn right into Heuwel Street proceed and turn left into John Vooster Drive 0(M17) proceed past the Centurion gate Mall and turn left into (N1) Polokwane Highway and proceed in the same route in reverse and drop – off Lusaka at the Traffic Circle on Kenyana street.

7.1.1.1 DENNEBOOM STATION MAIN TAXI RANK (Origin), Monsterloos (Greater Groblersdal Rural) (Destination) -GPTSH(MALLDTA)2011(1001MY520B5S10170127)FROM DENNEBOOM TAXI RANK VIA TSAMAYA ROAD, TURN LEFT AT HANS STRYDJOM ROAD, PROCEED AND JOIN R573 ROAD, TURN RIGHT AT MOLOTO ROAD, PROCEED STRAIGHT PAST KWAMHLANGA, TURN RIGHT AT MOTETI ROAD PAST PHILADELPHIA HOSPITAL. TURN LEFT AT R25 ROAD, PROCEED RIGHT AT R33 ROAD AND PROCEED PAST GROBLERSOAL THROUGH JAN VAN RIEBECK STREET, TURN LEFT AT MOTETEMA ROAD, PROCEED PAST MOTETEMA, PROCEED PAST TAFELKOP, TURN RIGHT AT R759 ROAD PROCEED AND GET INTO MONSERLUS TAXI RANK, OFFLOAD AND LOAD RETURN BACK TO DENNEBOOM TAXI RANK USING THE SAME ROUTE.

- 7.1.1.1 MAMELODI DENNEBOOM TAXI RANK (Origin), Akasia (Northern Pretoria) (Destination) -GPTSH(MALLDTA)2012(1001KB1201GG00170129)MAMELODI TO WONDERPARK FROM MAMELODI EAST TAXI RANK(MAHUBE) TURN RIGHT INTO HANS STRYDJOM, TURN LEFT INTO BAVIAANSPOORT WEG, PROCEED INTO ZAMBESI DRIVE, PROCEED PASS KOLONADE SHOPPING COMPLEX OFFLOADING, PROCEED PASS SINOVILLE. OFFLOAD AND PROCEED PASS WONDERBOOM STATION, OFFLOAD AND TURN LEFT INTO GERITZ MARITZ STREET, PROCEED AND TURN LEFT INTO BRITS ROAD, PROCEED AND TURN RIGHT INTO WONDERPARK SHOPPING CENTRE. OFFLOAD AND LOAD, RETURN BACK TO MAMELODI EAST (MAHUBE) TAXI RANK USING THE SAME ROUTE.
- 7.1.1.1 Eerste Fabrieke (Eerste Fabrieke Station) (Origin), NELLMAPIUS MAIN TAXI RANK (Destination) -GPTSH(MALLDTA)2116(1000PP1001Q900195635)EERSTE FABRIEKE TAXI RANK TO LUSAKA VIA NELLMAPUIS From Eerste Fabrieke Taxi rank proceed turn left into Alwyn Street load and offload proceed into Traffic circle load and offload turn left into Hanstrydom road load and offload proceed turn right into Hatherley road load and offload proceed into Hatherley Cemetry and surrounding sections (Areas) load and offload turn and return back to Hanstrydom turn right proceed load and offload proceed turn right into Mohwelere Street load and offload proceed turn right to Hanstrydom proceed load and offload into Mahube Valley Maxcity proceed to StoffelPark load and offload return using the same route to Eerste Fabrieke Station.

7.1.1.1 DENNEBOOM STATION MAIN TAXI RANK (Origin), CENTURION CBD MAIN TAXI RANK (Destination) -GPTSH(MALLDTA)2117(1001MY1001U900195637)From DenneboomTaxi rank turn left into Tsamaya Road proceed at Masakhane Bridge ¡V turn left into Watloo road proceed and join Watermeyer road, turn right into N4 highway proceed and turn left into N1 Johannesburg highway ¡V proceed until John Vorster Drive offramp ¡V proceed until Lenchen Avenue North ¡V turn right and turn left into Centurion Taxi Rank and return (Back to Denneboom) turn into South street and turn left into Hendrick Verwoed (R25)street change into John Vorster drive Witbank and proceed / turn left into Watermeyer road ¡V change into Watloo road and turn left into Zasm road into Denneboom Taxi Rank. fæ ALTENATIVE ROAD FROM DENNEBOOM TO CENTURION TAXI RANK

From Denneboom Taxi rank turn left to Tsamaya road, proceed straight to Sternvoort Road ¡V turn left into Petrolium road, proceed, turn right to Watloo Road, turn left into Pretoria Road proceed and turn right into Hans Strydjom road ¡V proceed straight and join Delmas road join Littleton road ¡V turn right into Centurion Taxi rank ¡V offload and load turn right into Botha street, again go back to Denneboom Taxi Rank in Mamelodi using the same route.

Turn left into Botha Ave, proceed turn right into M10, left into Sunderland Ridge, proceed to M10 Garsfontein, proceed pass R21, proceed pass M29 proceed pass M57, proceed pass M50 Delmas Road, proceed pass M33 into Lynwood Ridge, proceed pass M30 into Menlyn proceed pass Gildah Street proceed pass S. T. Barnard Road proceed pass M11 Atterbury Road proceed pass M6 Onbekend Road, proceed pass Silverlake, proceed to Circle pass over N4 Witbank Highway turn into Pretoria Road, proceed turn left into Simon Vermoeten Road ¡V proceed into Watlooo Road and turn into right into Tsamaya Road into Denneboom Taxi Rank.

1) AOGPGP0126794 2) LL MAKHAFOLA 7601065318089 8	3) 1024 MAMELODI GARDENS, MAMELODI EAST, PRETORIA, 0122 MAMELODI AMALGAMATED TAX ASSOCIATION	
4) not available New OL6)	5) 1 x 15 (Seating) Gazette Number: GPGTSHW914 (17 Jul 2019)	

- 7.1.) Proposed List of Routes
- 7.1.1.) Minibus taxi-type service
- 7.1.1.1. DENNEBOOM STATION MAIN TAXI RANK (Origin), Ga-Kgapane (Duiwelskloof) (Destination) -GPTSH(MATA)1939(1001MY1208Q810278267)DENNEBOOM /MAMELODI EAST TAXI RANK. GA-KGAPANE MAIN TAXI RANK FROM DENNEBOOM/MAMELODI EAST TAXI RANK, LOAD, TURN LEFT INTO TSAMAYA ROAD, PROCEED STRAIGHT AND JOIN STORMVOEL ROAD, TURN RIGHT INTO N1 NORTH, OFFRAMP INTO TZANEEN ROAD, PROCEED AND PASS PIETERSBURG, TURN RIGHT INTO SOLOMON DALE ROAD, PROCEED AND PASS MOEKETSI RAILWAY STATION, JOIN DUIWELKLOOF ROAD, TURN LEFT INTO MODJADJI DRIVE, TURN LEFT INTO GA-KGAPANE MAIN TAXI RANK. OFF-LOAD AND LOAD. RETURN BACK SAME ROUTE TO DENNEBOOM /MAMELODI EAST TAXI RANK.
- 7.1.1.2. DENNEBOOM/MAMELODI EAST TAXI RANK (Origin), Cullinan (Oak Ave & R513) (Destination) -GPTSH(MATA)1930(1001QA1000Q210120460)FROM DENNEBOOM/ MAMELODI EAST TAXI RANK LOAD, TURN RIGHT INTO TSAMAYA ROAD, PROCEED AND TURN LEFT INTO BAVIAAN ROAD, PROCEED AND RIGHT INTO CULLINAN ROAD, PROCEED STRAIGHT INTO CULLINAN SHOPPING CENTRE DROP OFF AND LOAD,AND RETURN BACK SAME ROUTE TO DENNEBOOM /MAMELODI EAST TAXI RANK.
- 7.1.1.3. DENNEBOOM STATION MAIN TAXI RANK (Origin), DENNILTON MAIN TAXI RANK* (Destination) -GPSTH(MATA)1933 (1001MY10020G00170533)FROM DENNEBOOM/ MAMELODI EAST TAXI RANK LOAD, TURN RIGHT INTO TSAMAYA ROAD, PROCEED AND TURN LEFT INTO BAVIAAN ROAD, PROCEED STRAIGHT AND JOIN MOLOTO, PROCEED AND PASS MOLOTO VILLAGE, PROCEED AND TURN LEFT INTO KWAMHLANGA TAXI RANK, OFF LOAD AND RETURN BACK TO MOLOTO ROAD, PROCEED AND TURN RIGHT INTO DENNILTON ROAD, PROCEED AND OFFF LOAD AT MOTHETSI SHOPPING CENTER, PHILADELPHIA HOSPITAL, TURN RIGHT INTO VERINA ROAD, TURN LEFT INTO DENNILTON TAXI RANK, OFFLOAD AND LOAD.

RETURN BACK SAME ROUTE TO DENNEBOOM /MAMELODI EAST TAXI RANK.

7.1.1.4. DENNEBOOM\MAMELODI MAIN TAXI RANK (Origin), CENTURION TAXI RANK (Destination) -

GPTSH(MATA)1935(1001P91001KT00170561)ALTERNATIVE: From N1 turn left into Rigel Avenue, turn right into Rigel Avenue proceed straight and turn left into Nepture street proceed and turn left into Orion street and turn right into Muskejaad street proceed turn right into Cliff street proceed into Skilpal street proceed and turn left into Elephant street proceed and turn left into Cliff street.

Proceed and off rand into Delmas Road turn right into Hans strydom proceed and join M10 Sunderland Ridge turn left into Kruger Avenue turn right into Hofmeyer turn left into Botha Avenue proceed and turn right into M19 Cantonment Road.

Proceed and join Rabie proceed and turn left into Jean Avenue proceed and turn right into Hendrick Verwoed Avenue. Proceed and turn left into Embarkment road proceed and turn right into Gordon Hood and turn left into Heuwel Avenue proceed and turn right into Mike Crawford street proceed into Centurion taxi rank.

RETURN ROUTE FROM CENTURION TO MAMELODI

Nellmapius to John Voster.

From Centurion main taxi rank proceed and turn right into South street proceed and turn right into Heuwel street proceed and turn left into John Voster proceed and turn left into Nellmapius road proceed straight pass R21 proceed and turn left into Delmas Road proceed and turn right into N1 north proceed and join N4 proceed and turn left into Water Meyer proceed and join Watloo Road proceed and turn right into Tsamaya Road, proceed and turn right into Denneboom main taxi rank.

7.1.1.5. Silverton (Old Pretoria Rd) (Origin), EASTLYN PLAZA MAIN TAXI RANK (Destination) -

GPTSH(MATA)1936(1000PH1001TZ00170565)From Silverton station on Moreleta street proceed straight towards west turn right into Dykor street proceed straight, turn left into Stormvoel street proceed straight turn right into Malgas road and turn left into East Lynn taxi rank. Drop off and load all the way.

B. From Silverton station on Moreleta street towards west proceed straight turn right into Cresswell street proceed turn left into koedoespoort street proceed straight into Baviaanspoort road and turn left into Malgas street and turn left into East Lynn taxi tank. Drop off and load all the way.

7.1.1.6. Silverton (Old Pretoria Rd) (Origin), Silverton (Old Pretoria Rd) (Destination) -

GPTSH(MATA)1937(1000PH1000PH00170570)FROM SILVERTON RAILWAY STATION TO AROUND SILVERTON AREA

From Silverton station on Moreleta street towards west proceed straight turn left into Cresswell street proceed turn right into Pretoria Road proceed straight turn left into Cussonia street proceed straight turn left into Onida street proceed join Fakkel street proceed straight turn left into Moreleta street to Silverton station load and off load. Drop off and load all the way.

B. From Silverton station on Moreleta street toward west into Dykor street proceed straight turn left into Pretoria street proceed and turn right into Fakkel street proceed and turn left into President street proceed straight turn left into Van wyk street proceed straight turn left into Jansmyn street proceed and turn right into Fountain street proceed turn left into Moreleta street. Proceed up to Silverton station informal taxi rank, drop off and load all the way.

7.1.1.7. DENNEBOOM\MAMELODI MAIN TAXI RANK (Origin), DE LA REY (Lyttleton Manor) (Destination) -GPTSH(MATA)1938(1001P91372YD00170574)ALTERNATIVE

From Denneboom – Simon Ver Mooten turn left proceed – drop and load on corner Hans Strydom (M10) and R104 (Bronkhorstpruit) proceed straight drop and load into Mooiplaas A.H. proceed into Pienaarspoort A.H. area drop and load proceed and turn right on R515 (R25) Kempton park.

Proceed into Bapsfontein A.H. Road. Proceed drop & load in Donkerhoek A.H. area proceed drop/load in Boschkop A.H. area proceed drop/load in Kanana informal settlement area.

Proceed and turn left into R25 drop/load on Rietfontein A.H. area proceed drop/load in Dorstfontein A.H. area proceed drop/load in Vaalbank A.H. area. Proceed and turn left into Dela Ray street proceed turn right into Lamhan street informal taxi rank.

Return the same route drop off and load all the way.

RETURN ROUTE

From Onbekend informal taxi rank proceed straight on R25 Bronkhorstpruit Road proceed and pass corner M6 and R25 informal taxi rank proceed on R25 north and turn left into R515 (R25) proceed and turn left into R104 proceed and turn right into Hans Strydom proceed into Mamelodi East taxi rank drop off and load all the way.

7.1.1.8. DENNEBOOM/MAMELODI EAST TAXI RANK (Origin), SOSHANGUVE (SOSHANGUVE) (Destination) -

GPTSH(MATA)1936A(1001QA1000MW00170899)From Denneboom Taxi Rank in Mamelodi via Stormvoel Road into N1 High way join to Bakwena Platinum Road- join Mabopane High Way (R80) – join Commissioner Street- proceed and turn right into Buitekant Street – proceed and turn left into Rietgat Taxi Rank and back to Mamelodi using the same route off loading only.

From Rietgat Taxi rank in Soshanguve- turn right into Buitekant Street- proceed into Commissioner Street – join Mabopane High Way (R80) join Bakwena Platinum Road join N1 High Way into Stormvoel Road turn right into Denneboom Taxi rank off loading only and return back to Soshanguve using the same route. ALTERNATIVE ROUTE

From Denneboom Taxi Rank in Mamelodi turn left into Stormvoel road, proceed with Stormvoel road, turn right into N1 Pietersburg High Way proceed and turn left into Walmanstal R163 road proceed and turn right into Hammanskraal R101 road, turn right into Rooival R101 road proceed and turn right into Soutpans M35 road, proceed and turn left into Soshanguve road and turn right into Commissioner road proceed and turn right into Buitekant Street proceed and turn left into Rietgat Taxi Rank in Soshanguve and return using the same route(back to denneboom taxi rank) in Mamelodi.

- 7.1.1.9. MAMELODI EAST TEMPORARY ALLOCATED TAXI RANK (Origin), ROSSLYN MAIN TAXI RANK (Destination) -GPTSH(MATA)1931A1(10024D1001Q600170903)From Mamelodi East informal Taxi Rank join Baviaan Road proceed and turn left into Zambezi/ cullinan Road proceed, drop and load at Baviaanspoort, kameeldrift, Zambezi Shopping mall, kolonade, Sinoville proceed and turn right into Lavender road, turn left into Onderstepoort, proceed and pass Akasia proceed and join Brits Road proceed and join Rosslyn road proceed and turn left into Rosslyn Shopping Centre proceed and turn left into Rosslyn Taxi Rank drop and load all the way.
- 7.1.1.1 DENNEBOOM STATION MAIN TAXI RANK (Origin), PRETORIA BLOED STREET MAIN TAXI RANK (Destination) -GPTSHMATA1901(1001MY1001OL00052037)FROM DENNEBOOM/MAMELODI EAST TAXI RANK, LOAD, TURN LEFT INTO TSAMAYA ROAD,PROCEED TO WATLOO ROAD, TURN RIGHT INTO OLD PRETORIA ROAD, PROCEED INTO CHURCH STREET, PROCEED AND TURN LEFT INTO PRINSLOO STREET,TURN RIGHT INTO PRETORIUS STREET, TURN RIGHT INTO VANDER WALT STREET, PROCEED AND TURN RIGHT INTO BLOED STREET TAXI RANK, OFFLOAD AND LOAD. OFFLOAD AND LOAD ALL THE WAY.

RETURN ROUTE:

FROM BLOED STREET MAIN TAXI RANK, LOAD, TURN RIGHT INTO PRINSLOO STREET, PROCEED AND TURN LEFT INTO VERMELEUN STREET, PROCEED INTO CHURCH STREET, PROCEED TO OLD PRETORIA ROAD, PROCEED AND TURN LEFT INTO WATLOO ROAD, TURN INTO ZASM STREET, TURN INTO MASAKHANE ROAD, PROCEED AND ENTER DENNEBOOM/ MAMELODI EAST TAXI RANK, OFFLOAD AND LOAD ALL THE WAY.

7.1.1.1 DENNEBOOM\MAMELODI MAIN TAXI RANK (Origin), PRETORIA CBD (Destination) -GPTSHMATA1901A1(1001MY1001OL00052038)ALTERNATIVE 1. FROM DENNEBOOM STATION MAIN TAXI RANK, PROCEED AND JOIN PRETORIUS STREET, COLBAYN, PROCEED AND TURN LEFT INTO HEMILTON ROAD, TURN RIGHT IN EASLYN STREET, PROCEED TO SUNNYSIDE, JOIN SKINNER STREET, TURN RIGHT VAN DER WALT STRET, PROCEED INTO BLOED STREET, PROCEED TO BLOED STREET MAIN TAXI RANK, OFFLOAD ONLY,

RETURN ROUTE:

FROM BLOED STREET MAIN TAXI RANK, TURN RIGHT INTO BOOM STREET, TURN RIGHT INTO PRINSLOO STREET, LOAD, PROCEED AND TURN LEFT INTO SCHOEMAN STREET, PROCEED STRAIGHT INTO N4 EAST, TURN LEFT INTO WATERMEYER STREET, PROCEED STRAIGHT INTO WATLOO ROAD, PROCEED AND TURN LEFT INTO ZASM STREET, PROCEED AND TURN RIGHT INTO MASAKHANE STREET, PROCEED AND ENTER DENNEBOOM STATION MAIN TAXI RANK. OFFLOAD AND LOAD.

7.1.1.1 DENNEBOOM STATION MAIN TAXI RANK (Origin), BOSMAN STATION TAXI RANK (Destination) -GPTSHMATA1902(1001MY1001K100052041)FROM DENNEBOOM STATION MAIN TAXI RANK, LOAD, PROCEED STRAIGHT INTO MASAKHANE ROAD, PROCEED STRAIGHT INTO WATLOO ROAD, PROCEED STRAIGHT INTO WATERMEYER ROAD, PROCEED AND TURN RIGHT INTO N4 WEST, PROCEED STRAIGHT INTO PRETORIUS STREET, PROCEED AND TURN LEFT INTO GORDON ROAD, LOAD AND OFFLOAD, PROCEED AND TURN RIGHT INTO DUNCAN STREET, OFFLOAD ONLY, PROCEED AND TURN RIGHT INTO LYNWOOD ROAD, LOAD AND

OFFLOAD, PROCEED AND TURN RIGHT INTO PARK STREET, OFFLOAD, PROCEED AND PASS LOFTUS STADIUM, PROCEED AND TURN LEFT INTO ANDRIES STREET OFFLOAD PROCEED AND TURN RIGHT INTO BOSMAN STATION MAIN TAXI RANK, LOAD AND OFFLOAD.

RETURN USING SAME ROUTE:

7.1.1.1 DENNEBOOM/MAMELODI EAST TAXI RANK (Origin), MARABASTAD VIA GEZINA/SOUTPAN/CHAMBELIN (Destination) - GPTSHMATA1903(1001MY1001IF00052042)(A)

FROM DENNEBOOM TAXI RANK, LOAD, TURN LEFT INTO TSAMAYA ROAD, PROCEED TO STORMVEOL ROAD, PROCEED TO MICHAEL BRINK STREET, TURN LEFT INTO D.F. MALAN, TURN RIGHT INTO H.F VERWOED DRIVE, PROCEED AND TURN RIGHT INTO DR SALVAGE ROAD, PROCEED TURN LEFT INTO BLOED STREET, PROCEED TURN RIGHT INTO JERUSALEM STREET, PROCEED AND ENTER JERUSALEM TAXI RANK, OFFLOAD AND LOAD ALL THE WAY.

RETURN ROUTE:

FROM JERUSALEM TAXI RANK, LOAD, PROCEED TO BOOM STREET, PROCEED AND TURN LEFT INTO DR SALVAGE STREET, PROCEED AND TURN LEFT INTO VOORTREKKER ROAD, PROCEED TURN RIGHT INTO FREDERIKA STREET, PROCEED AND STURN RIGHT INTO FRATES STREET, PROCED AND TURN LEFT INTO MICHAEL BRIK, PROCEED TO STORMVOEL ROAD, PROCEED AND TURN RIGHT INTO MASAKHANE ROAD, PROCEED AND TURN RIGHT INTO ZASM STREET, TURN RIGHT INTO MASAKHANE STREET, PROCEED AND ENTER DENNEBOOM TAXI RANK, OFFLOAD AND LOAD ALL THE WAY.

7.1.1.1 DENNEBOOM/MAMELODI EAST TAXI RANK (Origin), MARABASTAD VIA GEZINA/SOUTPAN/CHAMBELIN (Destination) - GPTSHMATA1903A1(1001MY1001IF00052044)FROM DENNEBOOM TAXI RANK, LOAD, TURN LEFT INTO TSAMAYA ROAD, PROCEED TO STORMVOEL, PROCEED AND TURN LEFT INTO SOUTPAN ROAD, PROCEED TO BLOED STREET, OFFLOAD ONLY, TURN RIGHT INTO JERUSALEM STREET, PROCEED AND ENTER JERUSALEM TAXI RANK, OFFLOAD AND LOAD ALL THE WAY.

RETURN ROUTE:

FROM JERUSALEM TAXI RANK, LOAD, TURN RIGHT INTO BOOM STREET, PROCEED TO DR SALVAGE, PROCEED TO SOUTPAN ROAD, PROCEED AND TURN LEFT INTO SOUTPAN, PROCEED INTO MICHAEL BRINK, PROCEED TO STORMVOEL, PROCEED TO MASAKHANE ROAD, PROCEED AND TURN RIGHT INTO ZASM STREET, TURN RIGHT INTO MASAKHANE STREET, PROCEED AND ENTER DENNEBOOM TAXI RANK, OFFLOAD AND LOAD ALL THE WAY.

7.1.1.1 DENNEBOOM/MAMELODI EAST TAXI RANK (Origin), MARABASTAD VIA GEZINA/SOUTPAN/CHAMBELIN (Destination) - GPTSHMATA1903A2(1001MY1001IF00052045)FROM DENNEBOOM TAXI RANK, TURN RIGHT INTO TSAMAYA ROAD, PROCEED TO STORMVOEL ROAD,PROCEED TO MICHAEL BRINK, TURN LEFT INTO CHAMBERLIAN ROAD, PROCEED TURN RIGHT INTO SOUTPAN ROAD,PROCEED TO BLOED STREET, OFFLOAD ONLY, TURN RIGHT INTO JERUSALEM STREET, PROCEED AND ENTER JERUSALEM TAXI RANK, OFFLOAD AND LOAD ALL THE WAY.

RETURN ROUTE:

FROM JERUSALEM TAXI RANK, LOAD, TURN RIGHT INTO BOOM STREET, PROCEED TO DR SALVAGE, PROCEED TO SOUTPAN ROAD, PROCEED AND TURN LEFT INTO SOUTPAN, PROCEED TO STORMVOEL, PROCEED TO MASAKHANE ROAD, PROCEED AND TURN RIGHT INTO ZASM STREET, TURN RIGHT INTO MASAKHANE STREET, PROCEED AND ENTER DENNEBOOM TAXI RANK, OFFLOAD AND LOAD ALL THE WAY

7.1.1.1 DENNEBOOM/MAMELODI EAST TAXI RANK (Origin), MARABASTAD VIA GEZINA/SOUTPAN/CHAMBELIN (Destination) - GPTSHMATA1903A3(1001MY1001IF00052051)FROM MAMELODI EAST TAXI RANK, LOAD, TURN LEFT INTO TSAMAYA ROAD, TURN RIGHT INTO CROSS ROAD, PROCEED INTO LEDWABA STREET, PROCEED INTO SIBANDA STREET, TURN RIGHT INTO TSAMAYA ROAD, PASS DENNEBOOM TAXI RANK, PROCEED TO STORMVEOL ROAD, PROCEED TO MICHAEL BRINK STREET, TURN LEFT INTO D.F. MALAN, TURN RIGHT INTO H.F VERWOED DRIVE, PROCEED AND TURN RIGHT INTO DR SALVAGE ROAD, PROCEED TURN LEFT INTO BLOED STREET, PROCEED TURN RIGHT INTO JERUSALEM STREET, PROCEED AND ENTER JERUSALEM TAXI RANK, OFFLOAD AND LOAD ALL THE WAY.

RETURN ROUTE:

FROM JERUSALEM TAXI RANK, LOAD, PROCEED TO BOOM STREET, PROCEED AND TURN LEFT INTO DR SALVAGE STREET, PROCEED AND TURN LEFT INTO VOORTREKKER ROAD, PROCEED TURN RIGHT INTO FREDERIKA STREET, PROCEED AND TURN RIGHT INTO FRATES STREET, PROCEED AND TURN LEFT INTO MICHAEL BRINK, PROCEED TO STORMVOEL ROAD, PROCEED AND TURN RIGHT INTO MASAKHANE ROAD, PROCEED INTO TSAMAYA ROAD, TURN LEFT INTO SIBANDA STREET, TURN RIGHT INTO LEDWABA STREET, PROCEED INTO CROSS ROAD, PROCEED AND TURN LEFT INTO TSAMAYA ROAD, PROCEED AND ENTER MAMELODI EAST TAXI RANK, OFFLOAD AND ALL THE WAY. 7.1.1.1 DENNEBOOM/MAMELODI EAST TAXI RANK (Origin), MARABASTAD VIA GEZINA/SOUTPAN/CHAMBELIN (Destination) - GPTSHMATA1903A4(1001MY1001IF00052052)FROM MAMELODI EAST TAXI RANK, LOAD, TURN LEFT INTO TSAMAYA ROAD, TURN RIGHT INTO CROSS ROAD, PROCEED INTO LEDWABA STREET, PROCEED INTO SIBANDA STREET, TURN RIGHT INTO TSAMAYA ROAD, PASS DENNEBOOM TAXI RANK, PROCEED TO STORMVEOL ROAD, TURN LEFT INTO SOUTPAN ROAD, PROCEED TO DR SALVAGE ROAD, PROCEED STRAIGHT INTO BLOED STREET, OFFLOAD AND LOAD, PROCEED AND TURN RIGHT INTO JERUSALEM STREET, PROCEED AND ENTER MARABASTAD MAIN TAXI RANK, OFFLOAD AND LOAD.

RETURN USING SAME ROUTE

7.1.1.1 NELLMAPIUS TAXI RANK (Origin), MARABASTAD\JERUSELEM TAXI RANK (Destination) -GPTSHMATA1904(1000PO1001IF00052069)FROM NELLMAPIUS TOWNSHIP MAIN TAXI RANK, LOAD, PROCEED TO ALWYN STREET, TURN RIGHT INTO OLD PRETORIA STREET,TURN RIGHT INTO HANS STRYDOM, TURN RIGHT INTO N4 WEST,PROCEED TO PRETORIUS STREET, PROCEED AND TURN RIGHT INTO BOSMAN STREET,PROCEED TURN LEFT INTO BLOEDSTREET, PROCEED TURN RIGHT INTO JERUSALEM STREET, PROCEED AND ENTER JERUSALEM TAXI RANK, OFFLOAD AND LOAD.

RETURN ROUTE:

FROM JERUSALEM TAXI RANK, LOAD, PROCEED TO BOOM STREET, PROCEED AND TURN RIGHTY INTO ANDRIES STREET, PROCEED AND TUR NLEFT INTO SCHOEMAN STREET, PROCEED TO N2 EAST, PROCEED, TURN HANS STRYDOM STREET, PROCEED AND TURN LEFT INTO OLD PRETORIA ROAD, PROCEED AND TURN ALWYN STREET, PROCEED AND ENTER NELLMAPIUS TOWN, OFFLAOD AND LOAD ALL THE WAY.

7.1.1.1 NELLMAPIUS MAIN TAXI RANK (Origin), PRINSLOO TEMPORARY ALLOCATED TAXI RANK (Destination) -GPTSHMATA1905(1000PN1000LT00052070)FROM NELLMAPIUS MAIN TAXI RANK, LOAD, PROCEED TO ALWYN STREET, TURN RIGHT INTO OLD PRETORIA ROAD, PROCEED TO CHURCH STREET, PROCEED AND TUR NLEFT IJNTO PRINSLOO STREET, TURN RIGHT INTO PRETORIA STREET, PROCEED AND TURN RIGHT INTO VANDERWALT STREET, PROCEED TO BLOED TAXI RANK, OFFLOAD, PROCEED AND TURN RIGHT INTO BOOM STREET, PROCEED INTO PRINSLOO STREET, AND ENTER PRINSLOO STREET TEMPORARY RANK, OFFLOAD AND LOAD ALL THE WAY.

RETURN ROUTE:

FROM PRINSLOO STREET TEMPORARY TAXI RANK, LOAD, PROCEED AND TURN LEFT INTO CHURCH STREET, PROCEED TO OLD PRETORIA ROAD, PROCEED AND TURN LEFT INTO ALWYN STREET, AND ENTER NELLMAPIUS TAXI RANK, OFFLOAD AND LOAD ALL THE WAY.

7.1.1.2 NELLMAPIUS MAIN TAXI RANK (Origin), BOSMAN STATION TAXI RANK (Destination) -GPTSHMATA1906(1000PN10012J00052071)FROM NELLMAPIUS TAXI RANK, LOAD, PROCEED TO ALWYN STREET, TURN LEFT INTO LESEDI STREET, PROCEED TO OLD PRETORIA ROAD, TURN LEFT INTO SIMON VERMOTEN, PROCEED AND TURN RIGHT INTO N4, PROCEED TO PRETORIUS STREET, TURN LEFT INTO PAUL KRUGER STREET,TURN RIGHT INTO SCHIDING STREET,PROCEED TO BOSMAN STATION, OFFLOAD,

RETURN BY TURNING RIGHT INTO JACOB MAREE STREET, TURN RIGHT INTO SCHOEMAN STREET, BACK INTO N4 EAST, PROCEED TURN LEFT INTO SIMON VERMOTEN, PROCEED AND TURN RIGHT INTO OLD PRETORIA ROAD, PROCEED AND ENTER NELLMAPIUS TAXI RANK, OFFLOAD AND LOAD ALL THE WAY.

7.1.1.2 NELLMAPIUS MAIN TAXI RANK (Origin), PRETORIA BLOED STREET MAIN TAXI RANK (Destination) -GPTSHMATA1907(1000PN1001OL00052072)FROM NELLMIPIUS TAXI RANK, LOAD, PROCEED INTO ALWYN STREET, TURN RIGHT INTO OLD PRETORIA ROAD, PROCEED AND TURN LEFT INTO WATERMEYER ROAD, PROCEED AND TURN RIGHT INTO N4 WEST, PROCEED TO PRETORIA STREET, PROCEED AND TURN RIGHT INTO BEATRICE STREET, PROCEEDAND TURN LEFT INTO DR SALVAGE ROAD, PROCEED TO BLOED STREET, OFFLOAD AND LOAD ALL THE WAY.

RETURN ROUTE:

FROM BLOED STREET, LOAD, TURN RIGHT INTO BOOM STREET, PROCEED AND TURN RIGHT INTO PRINSLOO STREET, PROCEED AND TURN RIGHT INOT PRINSLOO STREET, PROCEED AND TURN LEFT INTO WATERMEYER ROAD, PROCEED AND TURN RIGHT INTO PRETORIA ROAD, PROCEED AND TURN LEFT INTO ALWYN STREET, PROCEED AND ENTER NELLMAPIUS TAXI RANK, OFFLOAD AND LOAD ALL THE WAY.

7.1.1.2 NELLMAPIUS MAIN TAXI RANK (Origin), PRETORIA BLOED STREET MAIN TAXI RANK (Destination) -GPTSHMATA1907A1(1000PN10010L00052073)FROM NELLMIPIUS TAXI RANK, LOAD, PROCEED ALWYN STREET, TURN RIGHT INTO OLD PRETORIA ROAD, PROCEED TRURN RIGHT INTO SILVERTON OAKLAND ROAD, PROCEED TO STORMVOEL ROAD, PROCEED TO MICHAEL BRINK ROAD, PROCEED AND TURN LEFT INTO H.F. VERWOED DRIVE, PROCEED AND TURN RIGHT INTO DOCTOR SAVAGE ROAD, PROCEDD TO BLOED STREET

RANK OFFLOAD AND LOAD ALL THE WAY.

RETURN ROUTE:

FROM BLOED STREET TAXI RANK, TURN RIGHT INTO BOOM STREET, PROCEED TO DR SALVAGE ROAD, TURN LEFT INOT VOORTREKKER ROAD, PROCEED TURN RIGHT INTO FREDERIKA STREET, PROCEED AND TURN RIGHT INTO FRATES DRIVE, TURN LEFT INTO MICHAEL BRINK STREET, PROCEED TO STORMVOEL ROAD, PROCEED AND TURN RIGHT INTO SILVERTON AUCKLAND ROAD, PROCEED AND TURN RIGHT INTO PRETORIA ROAD, PROCEED AND TURN LEFT INTO ALWYN ROAD, PROCEED AND ENTER NELLMAPIUS TAXI RANK, OFFLOAD AND LOAD ALL THE WAY.

7.1.1.2 DENNEBOOM STATION MAIN TAXI RANK (Origin), BUFFERZONE/IKAGENG/PHOMOLONG/MAMELODI EXTENSION 6 TEMPORARY ALLOCATED TAXI RANK (Destination) -GPTSHMATA1908(1001MY1000GX00052074)FROM DENNEBOOM STATION MAIN TAXI RANK, LOAD, TURN RIGHT INTO TSAMAYA ROAD PROCEED INTO SERAPENG STREET, PASS MAMELODI DAY HOSPITAL PROCEED ,TURN LEFT INTO MOTIMALENYORA STREET, DROP OFF AND LOAD,PROCEED AND TURN RIGHT INTO POLOMETSI STREET, DROP OFF AND LOAD,TURN RIGHT INTO MOLOKOLOKO STREET DROP OFF AND LOAD ,PROCEED TURN RIGHT INTO HINTER LAND DRIVE,PROCEED AND PASS HANS STRYDOM ROAD, DROP OFF AND LOAD,PROCEED AND CHANGE INTO MOHWELERENG STREET PROCEED UP TO HANS STRYDOM ROAD DROP OFF AND LOAD.

RETURN BACK USING THE SAME ROUTES LOAD.

7.1.1.2 DENNEBOOM STATION MAIN TAXI RANK (Origin), SHELL GARAGE\PHOMOLONG\EXT 6 TEMPORARY ALLOCATED TAXI RANK (Destination) - GPTSHMATA1909(1001MY1000GX00052075)FROM DENNEBOOM STATION MAIN TAXI RANK, LOAD, TURN RIGHT INTO TSAMAYA ROAD PROCEED AND TURN RIGHT INTO HINTER LAND DRIVE PROCEED AND PASS HANS STRYDOM ROAD, DROP OFF AND LOAD,PROCEED AND CHANGE INTO MOHWELERENG STREET PROCEED UP TO HANS STRYDOM ROAD DROP OFF AND LOAD.

RETURN1:

FROM MAHWELERENG TURN LEFT INTO HANS STRYDOM ROAD, PROCEED TURN RIGHT INTO HINTER LAND DRIVE, PROCEED TURN LEFT INTO TSAMAYA ROAD PROCEED TURN LEFT INTO DENNEBOOM MAIN TAXI RANK, DROP OFF AND LOAD.

- 7.1.1.2 DENNEBOOM STATION MAIN TAXI RANK (Origin), LION BRIDGE\MOTIMALENYORA\EXT 4 TEMPORARY ALLOCATED TAXI RANK (Destination) - GPTSHMATA1910(1001MY1001MY00052076)FROM DENNEBOOM STATION MAIN TAXI RANK .TURN RIGHT INTO TSAMAYA ROAD PROCEED AND TURN RIGHT INTO PHIRI STREET PROCEED TURN LEFT INTO HINTER LAND DRIVE PROCEED AND TURN LEFT INTO BROADWAY DRIVE ,PROCEED AND JOIN PHATUDI STREET,PROCEED TURN LEFT INTO TSAMAYA ROAD ,PROCEED NAD TURN LEFT INTO THE DENNEBOOM MAIN TAXI RANK.DROP OFF AND LOAD.
- 7.1.1.2 DENNEBOOM STATION MAIN TAXI RANK (Origin), PHASE 5\RDP\LUSAKA\EXT1\EXT 5 TEMPORARY ALLOACTED TAXI RANK (Destination) - GPTSHMATA1911(1001MY1205RN00052079)FROM DENNEBOOM STATION MAIN TAXI RANK .TURN RIGHT INTO TSAMAYA ROAD PROCEED AND TURN RIGHT INTO SHILOBANE STREET DROP OFF AND LOAD,PROCEED TURN LEFT INTO HANS STRYDOM ROAD,PROCEED AND TURN RIGHT INTO HECTOR PIETERSON DRIVE DROP OFF AND LOAD.

RETURN BACK USING THE SAME ROUTES.

- 7.1.1.2 DENNEBOOM STATION MAIN TAXI RANK (Origin), MAHUBE\EXT10\EXT17 TEMPORARY ALLOCATED TAXI RANK (Destination) - GPTSHMATA1912(1001MY1000NP00052081)FROM DENNEBOOM STATION MAIN TAXI RANK .TURN RIGHT INTO TSAMAYA ROAD PROCEED AND TURN RIGHT INTO MALULEKE STREET, JOIN HANS STRYDOM,TURN LEFT IN TSAMAYA ROAD PROCEED AND TURN LEFT INTO DENNEBOOM STATION MAIN TAXI RANK.
- 7.1.1.2 DENNEBOOM STATION MAIN TAXI RANK (Origin), SANDS\MASEKO TEMPORARY ALLOCATED TAXI RANK (Destination) - GPTSHMATA1913(1001MY138EEQ00052086)FROM DENNEBOOM STATION MAIN TAXI RANK .TURN RIGHT INTO TSAMAYA ROAD PROCEED AND TURN LEFT INTO DR REBEIRO DRIVE, TURN RIGHT INTO SHABANGU STREET, AND PROCEED PASS MASEKO SHOPPING CENTRE, PROCEED AND JOIN TSOMO STREET, TURN LEFT INTO SIBANDA STREET, DROP OFF AND LOAD PROCEED TO WATERKLOOF STREET.THEN JOIN TSAMAYA ROAD, DROP OFF AND LOAD, THE PROCEED TO DENNEBOOM STATION MAIN TAXI RANK,

RETURN BACK USING THE SAME ROUTES.

7.1.1.2 DENNEBOOM STATION MAIN TAXI RANK (Origin), SANDS\KUBONE TEMPORARY ALLOCATED TAXI RANK (Destination) - GPTSHMATA1914(1001MY138AP600052094)FROM DENNEBOOM STATION MAIN TAXI RANK .TURN LEFT INTO TSAMAYA ROAD ,TURN RIGHT INTO MAKHUBELA STREET,DROP OFF AND LOAD ,JOIN KUBONE STREET,PROCEED INTO H.M PITJE STREET,TURN LEFT INTO TSOMO STREET DROP OFF AND LOAD,PROCEED TO BALEBOGENG CENTRE,DROP OFF AND LOAD.

RETURN BACK USING THE SAME ROUTES.

7.1.1.3 DENNEBOOM STATION MAIN TAXI RANK (Origin), NEW ROAD\B3 TEMPORARY ALLOCATED TAXI RANK (Destination) - GPTSHMATA1915(1001MY13743Y00052095)FROM DENNEBOOM STATION MAIN TAXI RANK LOAD, TURN LEFT INTO TSAMAYA ROAD ,TURN RIGHT INTO MAKHUBELA STREET, DROP OFF AND LOAD,TURN LEFT INTO SHABANGU STREET, DROP OFF AND LOAD, TURN RIGHT INTO SIBANDA STREET, DROP OFF AND LOAD, PROCEED AND TURN RIGHT INTO MASEHLE STREET, DROP OFF AND LOAD, TURN RIGHT INTO KUBONE STREET, DROP OFF AND LOAD,

RETURN

FROM KUBONE STREET, PROCEED INTO MAKHUBELA STREET, DROP OFF AND LOAD, PROCEED AND TURN LEFT INTO TSAMAYA ROAD, DROP OFF AND LOAD, TURN RIGHT INTO DENNEBOOM STATION MAIN TAXI RANK.DROP OFF AND LOAD.

7.1.1.3 DENNEBOOM/MAMELODI EAST TAXI RANK (Origin), WATERKLOOF VIA HYPERAMA (INFORMALTAXI RANK) (Destination) - GPTSHMATA1917(1001MY1205O400052097)FROM DENNEBOOM/MAMELODI EAST TAXI RANK LOAD, PROCEED INTO MASAKHANE ROAD, DROP OFF AND LOAD PROCEED AND JOIN WATLOO ROAD, DROP OFF AND LOAD, PROCEED AND JOIN WATER MEYER STREET, DROP OFF AND LOAD, TURN LEFT INTO GLENWOOD ROAD, DROP OFF AND LOAD PROCEED AND TURN RIGHT INTO INGERSOL ROAD DROP OFF AND LOAD, PROCEED AND JOIN LOIS AVENUE DROP OFF AND LOAD, PROCEED STRAIGHT AND TURN RIGHT INTO HYPERAMA SHOPPING CENTRE DROP OFF AND LOAD.

RETURN BACK THE SAME ROUTE TO DENNEBOOM/ MAMELODI EAST TAXI RANK DROP OFF AND LOAD.

7.1.1.3 DENNEBOOM/MAMELODI EAST TAXI RANK (Origin), WATERKLOOF VIA LYNWOOD ROAD (BROOKLYN SHOPPING CENTRE) (Destination) - GPTSHMATA1918(1001MY1205O400052098)FROM DENNEBOOM/MAMELODI EAST TAXI RANK LOAD, PROCEED INTO MASAKHANE ROAD, PROCEED AND JOIN WATLOO ROAD, PROCEED AND JOIN WATER MEYER ROAD DROP OFF AND LOAD, PROCEED AND JOIN LYNBURG STREET DROP OFF AND LOAD, PROCEED AND TURN LEFT INTO GLENWOOD ROAD DROP OFF AND LOAD, TURN RIGHT INTO LYNWOOD ROAD DROP OFF AND LOAD, PROCEED STRAIGHT AND TURN LEFT INTO DUNCAN ROAD DROP OFF AND LOAD, TURN LEFT INTO CROWN STREET DROP OFF AND LOAD, PROCEED AND TURN RIGHT INTO BROOKLYN SHOPPING CENTRE DROP OFF AND LOAD.

RETURN BACK THE SAME ROUTE, DROP OFF AND LOAD.

7.1.1.3 DENNEBOOM/MAMELODI EAST TAXI RANK (Origin), ERASMUS KLOOF TAXI RANK (Destination) -GPTSHMATA1919(1001MY10011Q00052099)FROM DENNEBOOM/MAMELODI EAST TAXI RANK LOAD, PROCEED INTO MASAKHANE ROAD, TURN LEFT INTO SIMON VER MOOTEN ROAD DROP OFF AND LOAD, PROCEED STRAIGHT AND TURN LEFT INTO LYNWOOD ROAD DROP OFF AND LOAD, TURN RIGHT INTO HANS STRYDOM ROAD DROP OFF AND LOAD, PROCEED AND TURN LEFT INTO DELFY STREET DROP OFF AND LOAD, PROCEED AND TURN RIGHT INTO RUBEN STEIN ROAD DROP OFF AND LOAD, PROCEED STRAIGHT INTO ERASMUS KLOOF TAXI RANK DROP OFF AND LOAD.

RETURN BACK THE SAME ROUTE, AND DROPPING OFF AND LOAD.

7.1.1.3 DENNEBOOM/MAMELODI EAST TAXI RANK (Origin), SILVERLAKE TEMORARY ALLOCATED TAXI RANK (Destination) - GPTSHMATA1920(1001MY1000MM00052112)FROM DENNEBOOM/MAMELODI EAST TAXI RANK LOAD, PROCEED AND JOIN MASAKHANE ROAD, PROCEED AND JOIN SIMON VER MOOTEN ROAD DROP OFF AND LOAD, PROCEED AND TURN LEFT INTO LYNWOOD ROAD DROP OFF AND LOAD, PROCEED AND PASS HANSDRIJDOM ROAD, PROCEED STRAIGHT INTO SILVERLAKE TEMPORARY ALLOCATED TAXI RANK DROP OFF AND LOAD.

RETURN

FROM SILVERLAKE TEMPORARY ALLOCATED TAXI RANK LOAD, PROCEED AND JOIN LYNWOOD ROAD, PROCEED STRAIGHT AND TURN RIGHT INTO SIMON VER MOOTEN ROAD DROP OFF AND LOAD, PROCEED AND JOIN ZASAM STREET DROP OFF AND LOAD, PROCEED AND TURN RIGHT INTO MASAKHANE ROAD, PROCEED INTO DENNEBOOM/MAMELODI EAST TAXI RANK.

7.1.1.3 DENNEBOOM/MAMELODI EAST TAXI RANK (Origin), SILVERLAKE TEMORARY ALLOCATED TAXI RANK (Destination) - GPTSHMATA1920A1(1001MY1000MM00052113)FROM DENNEBOOM/MAMELODI EAST TAXI RANK LOAD, PROCEED INTO MASAKHANE ROAD, PROCEED AND JOIN SIMON VER MOOTEN ROAD DROP OFF AND LOAD, PROCEED AND TURN LEFT INTO OLD PRETORIA ROAD DROP OFF AND LOAD, PROCEED AND TURN RIGHT INTO LIBERTAS ROAD DROP OFF AND LOAD, PROCEED AND TURN LEFT INTO STELLENBERG ROAD DROP OFF AND LOAD, PROCEED AND PASS HANSDRIJDOM ROAD, PROCEED INTO TRADE CENTRE DROP OFF AND LOAD.

RETURN BACK THE SAME ROUTE, DROP OFF AND LOAD.

7.1.1.3 DENNEBOOM/MAMELODI EAST TAXI RANK (Origin), CONSTANTIA PARK TEMPORARY ALLOCATED TAXI RANK (Destination) - GPTSHMATA1921(1001MY1205OE00052114)FROM DENNEBOOM/MAMELODI EAST TAXI RANK LOAD, PROCEED AND JOIN MASAKHANE ROAD, PROCEED AND JOIN SIMON VER MOOTEN ROAD DROP OFF AND LOAD, PROCEED AND TURN RIGHT INTO LYNWOOD ROAD DROP OFF AND LOAD, PROCEED AND TURN LEFT INTO GENERAL LOUIS BOTHA AVENUE DROP OFF AND LOAD, PROCEED STRAIGHT AND TURN LEFT INTO ATTER BURY ROAD DROP OFF AND LOAD, PROCEED TURN RIGHT INTO WINDSOR DRIVE DROP OFF AND LOAD, PROCEED AND TURN RIGHT INTO JAQUELINE STREET DROP OFF AND LOAD, PROCEED TURN LEFT INTO SERENE STREET DROP OFF AND LOAD, PROCEED AND TURN LEFT INTO SERENE STREET DROP OFF AND LOAD, PROCEED AND TURN LEFT INTO SILE SMUTS STREET DROP OFF AND LOAD, PROCEED AND TURN LEFT INTO DUVERNOY STREET DROP OFF AND LOAD, PROCEED STRAIGHT INTO CONSTANTIA PARK TEMPORARY ALLOCATED TAXI RANK DROP OFF AND LOAD.

RETURN BACK THE SAME ROUTE, DROP OFF AND LOAD.

7.1.1.3 DENNEBOOM/MAMELODI EAST TAXI RANK (Origin), ELARDUSPARK VIA MORELETA PARK TEMPORARY ALLOCATED TAXI RANK (Destination) - GPTSHMATA1922(1001MY1205MT00052115)FROM DENNEBOOM/MAMELODI EAST TAXI RANK LOAD, PROCEED AND JOIN MASAKHANE ROAD, PROCEED AND JOIN WATLOO ROAD, PROCEED AND JOIN WATER MEYER STREET DROP OFF AND LOAD, PROCEED AND TURN RIGHT INTO CUSSONIA STREET DROP OFF AND LOAD, PROCEED AND TURN LEFT INTO MEIRING NAUDE STREET DROP OFF AND LOAD, PROCEED AND CROSS LYNWOOD ROAD, PROCEED STRAIGHT INTO N1 SOUTH, PROCEED STRIAGHT AND TURN LEFT INTO DELMAS OFF RAMP, TURN RIGHT INTO ELARDUS PARK SHOPPING CENTRE DROP OFF AND LOAD.

RETURN BACK THE SAME ROUTE, DROP OFF AND LOAD.

7.1.1.3 DENNEBOOM/MAMELODI EAST TAXI RANK (Origin), WOODLOANDS/MORELETA EAST TEMPORARY ALLOCATED TAXI RANK (Destination) - GPTSHMATA1923(1001MY1205MW00052116)FROM DENNEBOOM/MAMELODI EAST TAXI RANK LOAD, PROCEED AND JOIN MASAKHANE ROAD, TURN LEFT INTO SIMON VER MOOTEN ROAD DROP OFF AND LOAD, PROCEED AND TURN LEFT INTO OLD PRETORIA ROAD DROP OFF AND LOAD, PROCEED TURN RIGHT INTO LIBERTAS ROAD DROP OFF AND LOAD, PROCEED TURN LEFT INTO STELLENBERG AVENUE DROP OFF AND LOAD, PROCEED AND TURN RIGHT INTO HANS STRYDOM ROAD DROP OFF AND LOAD, PROCEED AND TURN LEFT INTO OLYMPUS DRIVE DROP OFF AND LOAD, PROCEED AND JOIN DEVILLE BOIS MARVIL DRIVE DROP OFF AND LOAD, PROCEED AND PASS WOOD LANDS BOULEVARD AND GOLF COURT DROP OFF AND LOAD, PROCEED STRAIGHT UPTO OLIVEWOOD CENTRE DROP OFF AND LOAD, PROCEED STRAIGHT UPTO ELARDUS PARK SHOPPING CENTRE DROP OFF AND LOAD.

RETURN BACK THE SAME ROUTE, DROP OFF AND LOAD.

7.1.1.3 DENNEBOOM/MAMELODI EAST TAXI RANK (Origin), ONBEKEND/WELBEKEND TEMPORARY ALLOCATED TAXI RANK (Destination) - GPTSHMATA1924(1001MY1205UD00052118)FROM DENNEBOOM/MAMELODI EAST TAXI RANK LOAD, PROCEED AND JOIN MASAKHANE ROAD, PROCEED AND JOIN SIMON VER MOOTEN ROAD DROP OFF AND LOAD, PROCEED AND TURN LEFT INTO LYWOOD ROAD DROP OFF AND LOAD, PROCEED AND TURN RIGHT INTO HANS STRYDOM ROAD DROP OFF AND LOAD, PROCEED AND TURN LEFT INTO GARSFONTEIN ROAD DROP OFF AND LOAD, PROCEED AND PASS PRETORIA EAST HOSPITAL DROP OFF AND LOAD, PASS WOODLANDS BOULEVARD, MOOIKLOOF, RIETFONTIEN, GROOTFONTEIN, TIERPOORT, PROCEED AND TURN LEFT INTO R25 TO BRONKHORSPRUIT, PROCEED AND TURN LEFT INTO M6(LYNWOOD ROAD) DROP OFF AND LOAD.

RETURN BACK THE SAME ROUTE, DROP OFF AND LOAD.

7.1.1.4 DENNEBOOM/MAMELODI EAST TAXI RANK (Origin), BROOKLYN TAXI RANK (Destination) -GPTSHMATA1925(1001MY1000L300052119)FROM DENNEBOOM/MAMELODI EAST TAXI RANK LOAD, PROCEED AND JOIN MASAKHANE ROAD, PROCEED AND JOIN SIMON VER MOOTEN ROAD DROP OFF AND LOAD, PROCEED AND TURN RIGHT INTO N4, TO PRETORIA, PROCEED AND TURN LEFT INTO GORDON ROAD DROP OFF AND LOAD, PROCEED AND JOIN DUNCAN ROAD DROP OFF AND LOAD, PROCEED UPTO BROOKLYN

SHOPPING CENTRE TAXI RANK DROP OFF AND LOAD.

RETURN ROUTE:

FROM BROOKLYN SHOPPING CENTRE TAXI RANK LOAD, PROCEED INTO DUNCAN STREET, PROCEED AND TURN RIGHT INTO LYNWOOD ROAD DROP OFF AND LOAD, PROCEED AND TURN LEFT INTO LYNBURN ROAD DROP OFF AND LOAD, PROCEED TURN RIGHT INTO WATER MEYER STREET DROP OFF AND LOAD, PROCEED AND JOIN WATLOO ROAD, TURN LEFT INTO ZASM ROAD, PROCEED STRAIGHT INTO DENNEBOOM/MAMELODI EAST TAXI RANK.

7.1.1.4 DENNEBOOM/MAMELODI EAST TAXI RANK (Origin), CENTURION TAXI RANK (Destination) -GPTSHMATA1926(1001MY1001KT00052120)FROM DENNEBOOM/MAMELODI EAST MAIN TAXI RANK, LOAD, PROCEED INTO MASAKHANE ROAD, PROCEED INTO WATLOO ROAD, PROCEED INTO WATERMEYER ROAD, PROCEED AND TURN RIGHT INTO N4 WEST, PROCEED ANDD TURN LEFT INTO N1 SOUTH, PROCEED AND OFFRAMP LEFT INTO JOHN VOSTER DRIVE, PROCEED AND TURN RIGHT INTO LENCHEN AVENUE, TURN LEFT INTO SOUTH STREET, TURN LEFT INTO CENTURION MAIN TAXI RANK, OFFLOAD AND LOAD.

RETURN TRIP.

FROM CENTURION MAIN TAXI RANK, LOAD, TURN RIGHT INTO SOUTH STREET, PROCEED AND TURN RIGHT INTO HEUEEL STREET, PROCEED AND TURN LEFT INTO JOHN VOSTER DRIVE, PROCEED AND TURN LEFT INTO N1 NORTH, PROCEED AND TURN LEFT INTO N4 EAST, PROCEED AND TURN LEFT INTO WATERMEYER ROAD, PROCEED AINTO WATLOO ROAD, TURN LEFT INTO ZASM STREET, PROCEED AND TURN RIGHT INTO MASAKHANE ROAD, PROCEED AND ENTER DENNEBOOM STATION MAIN TAXI RANK, OFFLOAD AND LOAD,

7.1.1.4 DENNEBOOM/MAMELODI EAST TAXI RANK (Origin), MIDRAND/ALEXANDRA/SANDTON CITY (Destination) -GPTSHMATA1927(1001MY1001KO10052121)FROM DENNEBOOM/MAMELODI EAST MAIN TAXI RANK, LOAD, PROCEED INTO MASAKHANE ROAD, PROCEED INTO WATLOO ROAD, PROCEED STRAIGHT INTO WATERMEYER ROAD, PROCEED AND TURN RIGHT INTO N4 WEST, PROCEED AND TURN LEFT N1 SOUTH, PROCEED AND PASS CENTURION, PROCEED TURN LEFT INTO OLD JOHANNESBURG ROAD, PROCEED AND TURN RIGHT INTO BRAKFONTEIN ROAD, PROCEED AND TURN LEFT INTO OLD JOHANNESBURG ROAD. PROCEED AND TURN RIGHT INTO R562 WEST, TURN LEFT INTO NOORDWYK LEYER ROAD, PLROCEED AND TURN LEFT INTO VODACOM BOULEVARD, OFFLOAD ONLY, TURN BACK INTO BOULEVARD ROAD, PROCEED AND TURN LEFT INTO NOORDWYK LEYER ROAD, PROCEED AND TURN LEFT INTO NEW ROAD AVENUE PROCEED AND TURN RIGHT INTO OLD PRETORIA MAIN ROAD, PROCEED AND TURN LEFT INTO SUID STREET, PROCEED INTO MIDRAND TAXI RANK, OFFLOAD ONLY, TURN RIGHT INTO SUID STREET, TURN LEFT INTO OLD PRETORIA MAIN ROAD, PROCEED AND TURN RIGHT INTO ALLENDALE ROAD, TURN LEFT MI SOUTH, PROCEED AND OFFRAMP LEFT INTO WOODMEAD ROAD, PROCEED AND TURN LEFT INTO WOODMEAD DRIVE, PROCEED AND TURN RIGHT INTO PRETORIA MAIN ROAD. PROCEED AND TURN LEFT INTO WATT AVENUE. PROCEED AND TURN LEFT INTO THIRD AVENUE, PROCEED INTO ALEXANDER MAIN TAXI RANK, OFFLOAD ONLY, PROCEED AND TURN RIGHT INTO THIRD AVENUE, PROCEED AND TURN LEFT INTO OLD PRETORIA MAIN ROAD, PROCEED AND TURN RIGHT INTO M85 (ARTRIGHT DRIVE), PROCEED AND TURN LEFT INTO KATHERINE AVENUE, TURN RIGHT SANDTON CITY MAIN TAXI RANK, OFFLOAD AND LOAD.

RETURN BACK USING SAME ROUTE.

7.1.1.4 DENNEBOOM/MAMELODI EAST TAXI RANK (Origin), HAMMANSKRAAL/KOPANONG MAIN TAXI RANK (Destination) - GPTSHMATA1928(1001MY1001N100052122)FROM DENNEBOOM STATION MAIN TAXI RANK, LOAD, TURN LEFT INTO TSAMAYA ROAD, PROCEED STRAIGHT INTO STORMVOEL STREET, PROCEED AND TURN RIGHT INTO N1 NORTH, PROCEED TURN LEFT AT WALLMANSTHAL OFF RAMP, TURN RIGHT INTO R101 NORTH, PROCEED AND CROSS DOUGLAS ROAD, PROCEED AND TURN LEFT INTO HAMMANSKRAAL/KOPANONG MAIN TAXI RANK.

FROM HAMMANSKRAAL KOPANONG MAIN TAXI RANK, LOAD, TURN RIGHT INTO HERMAN STREET, TURN RIGHT INTO R101, TURN LEFT TOWARDS WALLMANSTHAL ROAD, PROCEED AND TURN RIGHT INTO N1 SOUTH, PROCEED AND TURN LEFT INTO STORMVOEL/MAMELODI OFF RAMP, PROCEED AND TURN LEFT STORMVOEL ROAD, PROCEED AND TURN RIGHT INTO MASAKHANE ROAD, TURN RIGHT INTO ZASM STREET, PROCEE INTO DENNEBOOM MAIN TAXI RANK. OFFLOAD AND LOAD

7.1.1.4 DENNEBOOM STATION MAIN TAXI RANK (Origin), EKANGALA TEMPORARY ALLOCATED TAXI RANK (Destination) - GPTSHMATA1929(1001MY1201D410052123)FROM DENNEBOOM STATION LOAD, TURN RIGHT INTO TSAMAYA ROAD, PROCEED AND TURN LEFT INTO BAVIAAN ROAD,PROCEED AND RIGHT INTO CULLINAN ROAD, PROCEED AND PASS CULLINAN SHOPPING CENTRE, PROCEED AND TURN LEFT INTO BRONKORSPRUIT ROAD, PROCEED AND TURN RIGHT INTO EKANGALA TAXI RANK, OFFLOAD AND LOAD.

RETURN SAME ROUTE

7.1.1.4 DENNEBOOM/MAMELODI EAST TAXI RANK (Origin), WONDERBOOM STATION/WONDERPARK/ROSSLYN (Destination) - GPTSHMATA1931(1001MY1000N800052124)FROM DENNEBOOM/MAMELODI EAST TAXI RANK LOAD, INTO TSAMAYA ROAD PROCEED AND JOIN STORMVOEL PROCEED TURN RIGHT INTO N1 TO PIETERSBURG PROCEED TURN LEFT INTO ZAMBESI DRIVE PROCEED PASS KOLONADE, SINOVILLE PROCEED AND TURN RIGHT INTO LAVENDER ROAD, TURN LEFT INTO ONDERSTEPOORT ROAD TURN LEFT INTO M1 TO PRETORIA PROCEED UPTO WONDERBOOM STATION DROP OFF AND LOAD, TURN RIGHT INTO RACHEL DE BEER STREET PROCEED PASS THERESA PARK DROP OFF, PROCEED ON RACHEL DE BEER, PROCEED AND JOIN BRITS ROAD, CROSS OVER (R80) MABOPANE HIGHWAY TURN RIGHT INTO HEINRICH AVENUE TURN RIGHT INTO WONDERPARK SHOPPING CENTRE DROP OFF AND LOAD, FROM WONDERPARK SHOPPING CENTRE TURN LEFT INTO HEINRICH AVENUE TURN LEFT INTO BRITS ROAD PROCEED AND TURN LEFT INTO R80 MABOPANE HIGHWAY PROCEED UNTIL AT ROSSLYN OFF RAMP TURN LEFT INTO BRITS ROAD PROCEED AND JOIN ROSSLYN ROAD INTO ROSSLYN SHOPPING CENTRE DROP OFF AND LOAD,

RETURN BACK SAME ROUTE TO WONDERBOOM STATION, TURN RIGHT INTO ONDERSTEPOORT ROAD PROCEED AND TURN RIGHT INTO LAVENDER ROAD PROCEED AND TURN LEFT INTO ZAMBESI ROAD PROCEED, PASS SINOVILLE, PASS KOLONADE PROCEED AND TURN RIGHT INTO N1 SOUTH PROCEED AND TURN LEFT INTO STORNVOEL / MAMELODI OFF RAMP PROCEED AND TURN LEFT STORMVOEL ROAD TURN RIGHT INTO MASAKHANE ROAD TURN RIGHT INTO ZASM STREET, TURN RIGHT INTO DENNEBOOM STATION DROP OFF.

7.1.1.4 DENNEBOOM/MAMELODI EAST TAXI RANK (Origin), WONDERBOOM STATION/WONDERPARK/ROSSLYN (Destination) - GPTSHMATA1931A1(1001MY1000N900052125)FROM DENNEBOOM/MAMELODI EAST TAXI RANK LOAD, INTO TSAMAYA ROAD PROCEED AND JOIN STORMVOEL PROCEED TURN RIGHT INTO N1 TO PIETERSBURG PROCEED TURN LEFT INTO ZAMBESI DRIVE PROCEED PASS KOLONADE, SINOVILLE PROCEED AND TURN RIGHT INTO LAVENDER ROAD, TURN LEFT INTO ONDERSTEPOORT, PROCEED AND PASS AKASIA, PROCEED AND JOIN BRITS ROAD PROCEED AND JOIN ROSSELYN ROAD, PROCEED STRAIGHT INTO ROSSLYN TAXI RANK DROP OFF AND LOAD.

RETURN BACK THE SAME ROUTE. DROP OFF AND LOAD.

7.1.1.4 DENNEBOOM/MAMELODI EAST TAXI RANK (Origin), TEMBISA OAKMOOR TAXI RANK (Destination) -GPTSHMATA1932(1001MY1001MK10052126)FROM DENNEBOOM/MAMELODI EAST TAXI RANK LOAD, PROCEED AND JOIN MASAKHANE ROAD, PROCEED AND JOIN WATLOO ROAD, PROCEED AND JOIN WATER MEYER ROAD, TURN RIGHT INTO N4 WEST, PROCEED AND TURN LEFT INTO N1 SOUTH, PROCEED TURN LEFT INTO JAN SMUTS OFF RAMP (R21) PROCEED AND TURN LEFT INTO OLIFANTSFONTEIN OFF RAMP, TURN RIGHT OLD KEMPTON PARK ROAD DROP OFF, PROCEED STRAIGHT AND TURN LEFT INTO OLD KEMPTON PARK DROP OFF ROAD, TURN RIGHT INTO TEMBISA SOUTH ROAD DROP OFF, PROCEED AND TURN LEFT INTO BRIAN MAZIBUKO STREET DROP OFF, PROCEED STRAIGHT INTO TEMBISA OAKMOOR TAXI RANK DROP OFF AND LOAD.

RETURN BACK THE SAME ROUTE.

7.1.1.4 DENNEBOOM/MAMELODI EAST TAXI RANK (Origin), TEMBISA OAKMOOR TAXI RANK (Destination) -GPTSHMATA1932A1(1001MY1001MK10052127)FROM DENNEBOOM/MAMELODI EAST TAXI RANK LOAD, PROCEED AND JOIN MASAKHANE ROAD, PROCEED AND JOIN WATLOO ROAD, PROCEED AND JOIN WATER MEYER ROAD, TURN RIGHT INTO N4 WEST, PROCEED AND TURN LEFT INTO N1 SOUTH, PROCEED TURN LEFT INTO BOTHA AVENUE, DROP OFF AT IRENE STATION, PROCEED AND JOIN IRENE ROAD, PROCEED STRAIGHT UNTIL AT OLIFANTS FONTEIN ROAD DROP OFF, PROCEED AND PASS TEMBISA HOSPITAL DROP OFF, PROCEED AND JOIN BRIAN MAZIBUKO STREET, PROCEED STRAIGHT INTO TEMBISA OAKMOOR TAXI RANK DROP OFF AND LOAD.

RETURN BACK THE SAME ROUTE.

7.1.1.4 DENNEBOOM STATION MAIN TAXI RANK (Origin), NELLMAPIUS\EXT1,2,3,4 (Destination) -GPTSHMATA1916(1001MY1001PO00052312)FROM DENNEBOOM STATION MAIN TAXI RANK .TURN LEFT INTO MASAKHANE ROAD,JOIN SIMON VERMOOTEN ROAD,DROP OFF AND LOAD,TURN LEFT INTO PRETORIA ROAD,TURN LEFT INTO LOV DRIVE AVENUE INTO NELLMAPIUS. DROP OFF AND LOAD.

RETURN BACK THE SAME ROUTES.

- 1) AOGPGP0126794 2) LL MAKHAFOLA 7601065318089 9
- 3) 1024 MAMELODI GARDENS, MAMELODI EAST, PRETORIA, 0122 MAMELODI AMALGAMATED TAXI ASSOCIATION

- 4) not available New OL
- 6)

- 5) 1 x 15 (Seating)
- Gazette Number: GPGTSHW914 (17 Jul 2019)

7.1.) Proposed List of Routes

7.1.1.) Minibus taxi-type service

7.1.1.1. DENNEBOOM STATION MAIN TAXI RANK (Origin), DENNILTON MAIN TAXI RANK* (Destination) -GPSTH(MATA)1933 (1001MY10020G00170533)FROM DENNEBOOM/ MAMELODI EAST TAXI RANK LOAD, TURN RIGHT INTO TSAMAYA ROAD, PROCEED AND TURN LEFT INTO BAVIAAN ROAD, PROCEED STRAIGHT AND JOIN MOLOTO, PROCEED AND PASS MOLOTO VILLAGE, PROCEED AND TURN LEFT INTO KWAMHLANGA TAXI RANK, OFF LOAD AND RETURN BACK TO MOLOTO ROAD, PROCEED AND TURN RIGHT INTO DENNILTON ROAD, PROCEED AND OFFF LOAD AT MOTHETSI SHOPPING CENTER, PHILADELPHIA HOSPITAL, TURN RIGHT INTO VERINA ROAD, TURN LEFT INTO DENNILTON TAXI RANK, OFFLOAD AND LOAD.

RETURN BACK SAME ROUTE TO DENNEBOOM /MAMELODI EAST TAXI RANK.

7.1.1.2. DENNEBOOM/MAMELODI MAIN TAXI RANK (Origin), CENTURION TAXI RANK (Destination) -

GPTSH(MATA)1935(1001P91001KT00170561)ALTERNATIVE: From N1 turn left into Rigel Avenue, turn right into Rigel Avenue proceed straight and turn left into Nepture street proceed and turn left into Orion street and turn right into Muskejaad street proceed turn right into Cliff street proceed into Skilpal street proceed and turn left into Elephant street proceed and turn left into Cliff street.

Proceed and off rand into Delmas Road turn right into Hans strydom proceed and join M10 Sunderland Ridge turn left into Kruger Avenue turn right into Hofmeyer turn left into Botha Avenue proceed and turn right into M19 Cantonment Road.

Proceed and join Rabie proceed and turn left into Jean Avenue proceed and turn right into Hendrick Verwoed Avenue. Proceed and turn left into Embarkment road proceed and turn right into Gordon Hood and turn left into Heuwel Avenue proceed and turn right into Mike Crawford street proceed into Centurion taxi rank. RETURN ROUTE FROM CENTURION TO MAMELODI

Nellmapius to John Voster.

From Centurion main taxi rank proceed and turn right into South street proceed and turn right into Heuwel street proceed and turn left into John Voster proceed and turn left into Nellmapius road proceed straight pass R21 proceed and turn left into Delmas Road proceed and turn right into N1 north proceed and join N4 proceed and turn left into Water Meyer proceed and join Watloo Road proceed and turn right into Tsamaya Road, proceed and turn right into Denneboom main taxi rank.

7.1.1.3. Silverton (Old Pretoria Rd) (Origin), EASTLYN PLAZA MAIN TAXI RANK (Destination) -

GPTSH(MATA)1936(1000PH1001TZ00170565)From Silverton station on Moreleta street proceed straight towards west turn right into Dykor street proceed straight, turn left into Stormvoel street proceed straight turn right into Malgas road and turn left into East Lynn taxi rank. Drop off and load all the way.

B. From Silverton station on Moreleta street towards west proceed straight turn right into Cresswell street proceed turn left into koedoespoort street proceed straight into Baviaanspoort road and turn left into Malgas street and turn left into East Lynn taxi tank. Drop off and load all the way.

7.1.1.4. Silverton (Old Pretoria Rd) (Origin), Silverton (Old Pretoria Rd) (Destination) -

GPTSH(MATA)1937(1000PH1000PH00170570)FROM SILVERTON RAILWAY STATION TO AROUND SILVERTON AREA

From Silverton station on Moreleta street towards west proceed straight turn left into Cresswell street proceed turn right into Pretoria Road proceed straight turn left into Cussonia street proceed straight turn left into Onida street proceed join Fakkel street proceed straight turn left into Moreleta street to Silverton station load and off load. Drop off and load all the way.

B. From Silverton station on Moreleta street toward west into Dykor street proceed straight turn left into Pretoria street proceed and turn right into Fakkel street proceed and turn left into President street proceed straight turn left into Van wyk street proceed straight turn left into Jansmyn street proceed and turn right into Fountain street proceed turn left into Moreleta street. Proceed up to Silverton station informal taxi rank, drop off and load all the way.

7.1.1.5. DENNEBOOM\MAMELODI MAIN TAXI RANK (Origin), DE LA REY (Lyttleton Manor) (Destination) -

GPTSH(MATA)1938(1001P91372YD00170574)ALTERNATIVE

From Denneboom – Simon Ver Mooten turn left proceed – drop and load on corner Hans Strydom (M10) and R104 (Bronkhorstpruit) proceed straight drop and load into Mooiplaas A.H. proceed into Pienaarspoort A.H. area drop and load proceed and turn right on R515 (R25) Kempton park.

Proceed into Bapsfontein A.H. Road. Proceed drop & load in Donkerhoek A.H. area proceed drop/load in Boschkop A.H. area proceed drop/load in Kanana informal settlement area.

Proceed and turn left into R25 drop/load on Rietfontein A.H. area proceed drop/load in Dorstfontein A.H. area proceed drop/load in Vaalbank A.H. area. Proceed and turn left into Dela Ray street proceed turn right into Lamhan street informal taxi rank.

Return the same route drop off and load all the way. RETURN ROUTE From Onbekend informal taxi rank proceed straight on R25 Bronkhorstpruit Road proceed and pass corner M6 and R25 informal taxi rank proceed on R25 north and turn left into R515 (R25) proceed and turn left into R104 proceed and turn right into Hans Strydom proceed into Mamelodi East taxi rank drop off and load all the way.

7.1.1.6. DENNEBOOM/MAMELODI EAST TAXI RANK (Origin), SOSHANGUVE (SOSHANGUVE) (Destination) -GPTSH(MATA)1936A(1001QA1000MW00170899)From Denneboom Taxi Rank in Mamelodi via Stormvoel Road into N1 High way join to Bakwena Platinum Road- join Mabopane High Way (R80) – join Commissioner Street- proceed and turn right into Buitekant Street – proceed and turn left into Rietgat Taxi Rank and back to Mamelodi using the same route off loading only.

From Rietgat Taxi rank in Soshanguve- turn right into Buitekant Street- proceed into Commissioner Street – join Mabopane High Way (R80) join Bakwena Platinum Road join N1 High Way into Stormvoel Road turn right into Denneboom Taxi rank off loading only and return back to Soshanguve using the same route. ALTERNATIVE ROUTE

From Denneboom Taxi Rank in Mamelodi turn left into Stormvoel road, proceed with Stormvoel road, turn right into N1 Pietersburg High Way proceed and turn left into Walmanstal R163 road proceed and turn right into Hammanskraal R101 road, turn right into Rooival R101 road proceed and turn right into Soutpans M35 road, proceed and turn left into Soshanguve road and turn right into Commissioner road proceed and turn right into Buitekant Street proceed and turn left into Rietgat Taxi Rank in Soshanguve and return using the same route(back to denneboom taxi rank) in Mamelodi.

- 7.1.1.7. MAMELODI EAST TEMPORARY ALLOCATED TAXI RANK (Origin), ROSSLYN MAIN TAXI RANK (Destination) -GPTSH(MATA)1931A1(10024D1001Q600170903)From Mamelodi East informal Taxi Rank join Baviaan Road proceed and turn left into Zambezi/ cullinan Road proceed, drop and load at Baviaanspoort, kameeldrift, Zambezi Shopping mall, kolonade, Sinoville proceed and turn right into Lavender road, turn left into Onderstepoort, proceed and pass Akasia proceed and join Brits Road proceed and join Rosslyn road proceed and turn left into Rosslyn Shopping Centre proceed and turn left into Rosslyn Taxi Rank drop and load all the way.
- 7.1.1.8. DENNEBOOM STATION MAIN TAXI RANK (Origin), Ga-Kgapane (Duiwelskloof) (Destination) -GPTSH(MATA)1939(1001MY1208Q810278267)DENNEBOOM /MAMELODI EAST TAXI RANK. GA-KGAPANE MAIN TAXI RANK FROM DENNEBOOM/MAMELODI EAST TAXI RANK, LOAD, TURN LEFT INTO TSAMAYA ROAD, PROCEED STRAIGHT AND JOIN STORMVOEL ROAD, TURN RIGHT INTO N1 NORTH, OFFRAMP INTO TZANEEN ROAD, PROCEED AND PASS PIETERSBURG, TURN RIGHT INTO SOLOMON DALE ROAD, PROCEED AND PASS MOEKETSI RAILWAY STATION, JOIN DUIWELKLOOF ROAD, TURN LEFT INTO MODJADJI DRIVE, TURN LEFT INTO GA-KGAPANE MAIN TAXI RANK. OFF-LOAD AND LOAD. RETURN BACK SAME ROUTE TO DENNEBOOM /MAMELODI EAST TAXI RANK.
- 7.1.1.9. DENNEBOOM STATION MAIN TAXI RANK (Origin), PRETORIA BLOED STREET MAIN TAXI RANK (Destination) -GPTSHMATA1901(1001MY1001OL00052037)FROM DENNEBOOM/MAMELODI EAST TAXI RANK, LOAD, TURN LEFT INTO TSAMAYA ROAD,PROCEED TO WATLOO ROAD, TURN RIGHT INTO OLD PRETORIA ROAD, PROCEED INTO CHURCH STREET, PROCEED AND TURN LEFT INTO PRINSLOO STREET,TURN RIGHT INTO PRETORIUS STREET, TURN RIGHT INTO VANDER WALT STREET, PROCEED AND TURN RIGHT INTO BLOED STREET TAXI RANK, OFFLOAD AND LOAD. OFFLOAD AND LOAD ALL THE WAY.

RETURN ROUTE:

FROM BLOED STREET MAIN TAXI RANK, LOAD, TURN RIGHT INTO PRINSLOO STREET, PROCEED AND TURN LEFT INTO VERMELEUN STREET, PROCEED INTO CHURCH STREET, PROCEED TO OLD PRETORIA ROAD, PROCEED AND TURN LEFT INTO WATLOO ROAD, TURN INTO ZASM STREET, TURN INTO MASAKHANE ROAD, PROCEED AND ENTER DENNEBOOM/ MAMELODI EAST TAXI RANK, OFFLOAD AND LOAD ALL THE WAY.

7.1.1.1 DENNEBOOM\MAMELODI MAIN TAXI RANK (Origin), PRETORIA CBD (Destination) -GPTSHMATA1901A1(1001MY1001OL00052038)ALTERNATIVE 1. FROM DENNEBOOM STATION MAIN TAXI RANK, PROCEED AND JOIN PRETORIUS STREET, COLBAYN, PROCEED AND TURN LEFT INTO HEMILTON ROAD, TURN RIGHT IN EASLYN STREET, PROCEED TO SUNNYSIDE, JOIN SKINNER STREET, TURN RIGHT VAN DER WALT STRET, PROCEED INTO BLOED STREET, PROCEED TO BLOED STREET MAIN TAXI RANK, OFFLOAD ONLY,

RETURN ROUTE:

FROM BLOED STREET MAIN TAXI RANK, TURN RIGHT INTO BOOM STREET, TURN RIGHT INTO PRINSLOO STREET, LOAD, PROCEED AND TURN LEFT INTO SCHOEMAN STREET, PROCEED STRAIGHT INTO N4 EAST, TURN LEFT INTO WATERMEYER STREET, PROCEED STRAIGHT INTO WATLOO ROAD, PROCEED AND TURN LEFT INTO ZASM STREET, PROCEED AND TURN RIGHT INTO MASAKHANE STREET, PROCEED AND ENTER DENNEBOOM STATION MAIN TAXI RANK. OFFLOAD AND LOAD.

7.1.1.1 DENNEBOOM STATION MAIN TAXI RANK (Origin), BOSMAN STATION TAXI RANK (Destination) -GPTSHMATA1902(1001MY1001K100052041)FROM DENNEBOOM STATION MAIN TAXI RANK, LOAD, PROCEED STRAIGHT INTO MASAKHANE ROAD, PROCEED STRAIGHT INTO WATLOO ROAD, PROCEED STRAIGHT INTO WATERMEYER ROAD, PROCEED AND TURN RIGHT INTO N4 WEST, PROCEED STRAIGHT INTO PRETORIUS STREET, PROCEED AND TURN LEFT INTO GORDON ROAD, LOAD AND OFFLOAD, PROCEED AND TURN RIGHT INTO DUNCAN STREET, OFFLOAD ONLY, PROCEED AND TURN RIGHT INTO LYNWOOD ROAD, LOAD AND OFFLOAD, PROCEED AND TURN RIGHT INTO PARK STREET, OFFLOAD, PROCEED AND PASS LOFTUS

STADIUM, PROCEED AND TURN LEFT INTO ANDRIES STREET OFFLOAD PROCEED AND TURN RIGHT INTO BOSMAN STATION MAIN TAXI RANK, LOAD AND OFFLOAD.

RETURN USING SAME ROUTE:

7.1.1.1 DENNEBOOM/MAMELODI EAST TAXI RANK (Origin), MARABASTAD VIA GEZINA/SOUTPAN/CHAMBELIN (Destination) - GPTSHMATA1903(1001MY1001IF00052042)(A) FROM DENNEBOOM TAXI RANK, LOAD, TURN LEFT INTO TSAMAYA ROAD, PROCEED TO STORMVEOL ROAD, PROCEED TO MICHAEL BRINK STREET, TURN LEFT INTO D.F. MALAN, TURN RIGHT INTO H.F VERWOED DRIVE, PROCEED AND TURN RIGHT INTO DR SALVAGE ROAD, PROCEED TURN LEFT INTO BLOED STREET, PROCEED TURN RIGHT INTO JERUSALEM STREET, PROCEED AND ENTER JERUSALEM TAXI RANK, OFFLOAD AND LOAD ALL THE WAY.

RETURN ROUTE:

FROM JERUSALEM TAXI RANK, LOAD, PROCEED TO BOOM STREET, PROCEED AND TURN LEFT INTO DR SALVAGE STREET, PROCEED AND TURN LEFT INTO VOORTREKKER ROAD, PROCEED TURN RIGHT INTO FREDERIKA STREET, PROCEED AND STURN RIGHT INTO FRATES STREET, PROCED AND TURN LEFT INTO MICHAEL BRIK, PROCEED TO STORMVOEL ROAD, PROCEED AND TURN RIGHT INTO MASAKHANE ROAD, PROCEED AND TURN RIGHT INTO ZASM STREET, TURN RIGHT INTO MASAKHANE STREET, PROCEED AND ENTER DENNEBOOM TAXI RANK, OFFLOAD AND LOAD ALL THE WAY.

7.1.1.1 DENNEBOOM/MAMELODI EAST TAXI RANK (Origin), MARABASTAD VIA GEZINA/SOUTPAN/CHAMBELIN (Destination) - GPTSHMATA1903A1(1001MY1001IF00052044)FROM DENNEBOOM TAXI RANK, LOAD, TURN LEFT INTO TSAMAYA ROAD, PROCEED TO STORMVOEL, PROCEED AND TURN LEFT INTO SOUTPAN ROAD, PROCEED TO BLOED STREET, OFFLOAD ONLY, TURN RIGHT INTO JERUSALEM STREET, PROCEED AND ENTER JERUSALEM TAXI RANK, OFFLOAD AND LOAD ALL THE WAY.

RETURN ROUTE:

FROM JERUSALEM TAXI RANK, LOAD, TURN RIGHT INTO BOOM STREET, PROCEED TO DR SALVAGE, PROCEED TO SOUTPAN ROAD, PROCEED AND TURN LEFT INTO SOUTPAN, PROCEED INTO MICHAEL BRINK, PROCEED TO STORMVOEL, PROCEED TO MASAKHANE ROAD, PROCEED AND TURN RIGHT INTO ZASM STREET, TURN RIGHT INTO MASAKHANE STREET, PROCEED AND ENTER DENNEBOOM TAXI RANK, OFFLOAD AND LOAD ALL THE WAY.

7.1.1.1 DENNEBOOM/MAMELODI EAST TAXI RANK (Origin), MARABASTAD VIA GEZINA/SOUTPAN/CHAMBELIN (Destination) - GPTSHMATA1903A2(1001MY1001IF00052045)FROM DENNEBOOM TAXI RANK, TURN RIGHT INTO TSAMAYA ROAD, PROCEED TO STORMVOEL ROAD,PROCEED TO MICHAEL BRINK, TURN LEFT INTO CHAMBERLIAN ROAD, PROCEED TURN RIGHT INTO SOUTPAN ROAD,PROCEED TO BLOED STREET, OFFLOAD ONLY, TURN RIGHT INTO JERUSALEM STREET, PROCEED AND ENTER JERUSALEM TAXI RANK, OFFLOAD AND LOAD ALL THE WAY.

RETURN ROUTE:

FROM JERUSALEM TAXI RANK, LOAD, TURN RIGHT INTO BOOM STREET, PROCEED TO DR SALVAGE, PROCEED TO SOUTPAN ROAD, PROCEED AND TURN LEFT INTO SOUTPAN, PROCEED TO STORMVOEL, PROCEED TO MASAKHANE ROAD, PROCEED AND TURN RIGHT INTO ZASM STREET, TURN RIGHT INTO MASAKHANE STREET, PROCEED AND ENTER DENNEBOOM TAXI RANK, OFFLOAD AND LOAD ALL THE WAY

7.1.1.1 DENNEBOOM/MAMELODI EAST TAXI RANK (Origin), MARABASTAD VIA GEZINA/SOUTPAN/CHAMBELIN (Destination) - GPTSHMATA1903A3(1001MY1001IF00052051)FROM MAMELODI EAST TAXI RANK, LOAD, TURN LEFT INTO TSAMAYA ROAD, TURN RIGHT INTO CROSS ROAD, PROCEED INTO LEDWABA STREET, PROCEED INTO SIBANDA STREET, TURN RIGHT INTO TSAMAYA ROAD, PASS DENNEBOOM TAXI RANK, PROCEED TO STORMVEOL ROAD, PROCEED TO MICHAEL BRINK STREET, TURN LEFT INTO D.F. MALAN, TURN RIGHT INTO H.F VERWOED DRIVE, PROCEED AND TURN RIGHT INTO DR SALVAGE ROAD, PROCEED TURN LEFT INTO BLOED STREET, PROCEED TURN RIGHT INTO JERUSALEM STREET, PROCEED AND ENTER JERUSALEM TAXI RANK, OFFLOAD AND LOAD ALL THE WAY.

RETURN ROUTE:

FROM JERUSALEM TAXI RANK, LOAD, PROCEED TO BOOM STREET, PROCEED AND TURN LEFT INTO DR SALVAGE STREET, PROCEED AND TURN LEFT INTO VOORTREKKER ROAD, PROCEED TURN RIGHT INTO FREDERIKA STREET, PROCEED AND TURN RIGHT INTO FRATES STREET, PROCEED AND TURN LEFT INTO MICHAEL BRINK, PROCEED TO STORMVOEL ROAD, PROCEED AND TURN RIGHT INTO MASAKHANE ROAD, PROCEED INTO TSAMAYA ROAD, TURN LEFT INTO SIBANDA STREET, TURN RIGHT INTO LEDWABA STREET, PROCEED INTO CROSS ROAD, PROCEED AND TURN LEFT INTO TSAMAYA ROAD, PROCEED AND ENTER MAMELODI EAST TAXI RANK, OFFLOAD AND ALL THE WAY. 7.1.1.1 DENNEBOOM/MAMELODI EAST TAXI RANK (Origin), MARABASTAD VIA GEZINA/SOUTPAN/CHAMBELIN (Destination) - GPTSHMATA1903A4(1001MY1001IF00052052)FROM MAMELODI EAST TAXI RANK, LOAD, TURN LEFT INTO TSAMAYA ROAD, TURN RIGHT INTO CROSS ROAD, PROCEED INTO LEDWABA STREET, PROCEED INTO SIBANDA STREET, TURN RIGHT INTO TSAMAYA ROAD, PASS DENNEBOOM TAXI RANK, PROCEED TO STORMVEOL ROAD, TURN LEFT INTO SOUTPAN ROAD, PROCEED TO DR SALVAGE ROAD, PROCEED STRAIGHT INTO BLOED STREET, OFFLOAD AND LOAD, PROCEED AND TURN RIGHT INTO JERUSALEM STREET, PROCEED AND ENTER MARABASTAD MAIN TAXI RANK, OFFLOAD AND LOAD.

RETURN USING SAME ROUTE

7.1.1.1 NELLMAPIUS TAXI RANK (Origin), MARABASTAD\JERUSELEM TAXI RANK (Destination) -GPTSHMATA1904(1000PO1001IF00052069)FROM NELLMAPIUS TOWNSHIP MAIN TAXI RANK, LOAD, PROCEED TO ALWYN STREET, TURN RIGHT INTO OLD PRETORIA STREET,TURN RIGHT INTO HANS STRYDOM, TURN RIGHT INTO N4 WEST,PROCEED TO PRETORIUS STREET, PROCEED AND TURN RIGHT INTO BOSMAN STREET,PROCEED TURN LEFT INTO BLOEDSTREET, PROCEED TURN RIGHT INTO JERUSALEM STREET, PROCEED AND ENTER JERUSALEM TAXI RANK, OFFLOAD AND LOAD.

RETURN ROUTE:

FROM JERUSALEM TAXI RANK, LOAD, PROCEED TO BOOM STREET, PROCEED AND TURN RIGHTY INTO ANDRIES STREET, PROCEED AND TUR NLEFT INTO SCHOEMAN STREET, PROCEED TO N2 EAST, PROCEED, TURN HANS STRYDOM STREET, PROCEED AND TURN LEFT INTO OLD PRETORIA ROAD, PROCEED AND TURN ALWYN STREET, PROCEED AND ENTER NELLMAPIUS TOWN, OFFLAOD AND LOAD ALL THE WAY.

7.1.1.1 NELLMAPIUS MAIN TAXI RANK (Origin), PRINSLOO TEMPORARY ALLOCATED TAXI RANK (Destination) -GPTSHMATA1905(1000PN1000LT00052070)FROM NELLMAPIUS MAIN TAXI RANK, LOAD, PROCEED TO ALWYN STREET, TURN RIGHT INTO OLD PRETORIA ROAD, PROCEED TO CHURCH STREET, PROCEED AND TUR NLEFT IJNTO PRINSLOO STREET, TURN RIGHT INTO PRETORIA STREET, PROCEED AND TURN RIGHT INTO VANDERWALT STREET, PROCEED TO BLOED TAXI RANK, OFFLOAD, PROCEED AND TURN RIGHT INTO BOOM STREET, PROCEED INTO PRINSLOO STREET, AND ENTER PRINSLOO STREET TEMPORARY RANK, OFFLOAD AND LOAD ALL THE WAY.

RETURN ROUTE:

FROM PRINSLOO STREET TEMPORARY TAXI RANK, LOAD, PROCEED AND TURN LEFT INTO CHURCH STREET, PROCEED TO OLD PRETORIA ROAD, PROCEED AND TURN LEFT INTO ALWYN STREET, AND ENTER NELLMAPIUS TAXI RANK, OFFLOAD AND LOAD ALL THE WAY.

7.1.1.1 NELLMAPIUS MAIN TAXI RANK (Origin), BOSMAN STATION TAXI RANK (Destination) -GPTSHMATA1906(1000PN10012J00052071)FROM NELLMAPIUS TAXI RANK, LOAD, PROCEED TO ALWYN STREET, TURN LEFT INTO LESEDI STREET, PROCEED TO OLD PRETORIA ROAD, TURN LEFT INTO SIMON VERMOTEN, PROCEED AND TURN RIGHT INTO N4, PROCEED TO PRETORIUS STREET, TURN LEFT INTO PAUL KRUGER STREET,TURN RIGHT INTO SCHIDING STREET,PROCEED TO BOSMAN STATION, OFFLOAD,

RETURN BY TURNING RIGHT INTO JACOB MAREE STREET, TURN RIGHT INTO SCHOEMAN STREET, BACK INTO N4 EAST, PROCEED TURN LEFT INTO SIMON VERMOTEN, PROCEED AND TURN RIGHT INTO OLD PRETORIA ROAD, PROCEED AND ENTER NELLMAPIUS TAXI RANK, OFFLOAD AND LOAD ALL THE WAY.

7.1.1.2 NELLMAPIUS MAIN TAXI RANK (Origin), PRETORIA BLOED STREET MAIN TAXI RANK (Destination) -GPTSHMATA1907(1000PN1001OL00052072)FROM NELLMIPIUS TAXI RANK, LOAD, PROCEED INTO ALWYN STREET, TURN RIGHT INTO OLD PRETORIA ROAD, PROCEED AND TURN LEFT INTO WATERMEYER ROAD, PROCEED AND TURN RIGHT INTO N4 WEST, PROCEED TO PRETORIA STREET, PROCEED AND TURN RIGHT INTO BEATRICE STREET, PROCEEDAND TURN LEFT INTO DR SALVAGE ROAD, PROCEED TO BLOED STREET, OFFLOAD AND LOAD ALL THE WAY.

RETURN ROUTE:

FROM BLOED STREET, LOAD, TURN RIGHT INTO BOOM STREET, PROCEED AND TURN RIGHT INTO PRINSLOO STREET, PROCEED AND TURN RIGHT INOT PRINSLOO STREET, PROCEED AND TURN LEFT INTO WATERMEYER ROAD, PROCEED AND TURN RIGHT INTO PRETORIA ROAD, PROCEED AND TURN LEFT INTO ALWYN STREET, PROCEED AND ENTER NELLMAPIUS TAXI RANK, OFFLOAD AND LOAD ALL THE WAY.

7.1.1.2 NELLMAPIUS MAIN TAXI RANK (Origin), PRETORIA BLOED STREET MAIN TAXI RANK (Destination) -GPTSHMATA1907A1(1000PN10010L00052073)FROM NELLMIPIUS TAXI RANK, LOAD, PROCEED ALWYN STREET, TURN RIGHT INTO OLD PRETORIA ROAD, PROCEED TRURN RIGHT INTO SILVERTON OAKLAND ROAD, PROCEED TO STORMVOEL ROAD, PROCEED TO MICHAEL BRINK ROAD, PROCEED AND TURN LEFT INTO H.F. VERWOED DRIVE, PROCEED AND TURN RIGHT INTO DOCTOR SAVAGE ROAD, PROCEDD TO BLOED STREET RANK OFFLOAD AND LOAD ALL THE WAY. **RETURN ROUTE:**

FROM BLOED STREET TAXI RANK, TURN RIGHT INTO BOOM STREET, PROCEED TO DR SALVAGE ROAD, TURN LEFT INOT VOORTREKKER ROAD, PROCEED TURN RIGHT INTO FREDERIKA STREET, PROCEED AND TURN RIGHT INTO FRATES DRIVE, TURN LEFT INTO MICHAEL BRINK STREET, PROCEED TO STORMVOEL ROAD, PROCEED AND TURN RIGHT INTO SILVERTON AUCKLAND ROAD, PROCEED AND TURN RIGHT INTO PRETORIA ROAD, PROCEED AND TURN LEFT INTO ALWYN ROAD, PROCEED AND ENTER NELLMAPIUS TAXI RANK, OFFLOAD AND LOAD ALL THE WAY.

7.1.1.2 DENNEBOOM STATION MAIN TAXI RANK (Origin), BUFFERZONE/IKAGENG/PHOMOLONG/MAMELODI EXTENSION 6 TEMPORARY ALLOCATED TAXI RANK (Destination) -GPTSHMATA1908(1001MY1000GX00052074)FROM DENNEBOOM STATION MAIN TAXI RANK, LOAD, TURN RIGHT INTO TSAMAYA ROAD PROCEED INTO SERAPENG STREET, PASS MAMELODI DAY HOSPITAL PROCEED ,TURN LEFT INTO MOTIMALENYORA STREET, DROP OFF AND LOAD,PROCEED AND TURN RIGHT INTO POLOMETSI STREET, DROP OFF AND LOAD,TURN RIGHT INTO MOLOKOLOKO STREET DROP OFF AND LOAD,PROCEED TURN RIGHT INTO HINTER LAND DRIVE,PROCEED AND PASS HANS STRYDOM ROAD, DROP OFF AND LOAD,PROCEED AND CHANGE INTO MOHWELERENG STREET PROCEED UP TO HANS STRYDOM ROAD DROP OFF AND LOAD.

RETURN BACK USING THE SAME ROUTES LOAD.

7.1.1.2 DENNEBOOM STATION MAIN TAXI RANK (Origin), SHELL GARAGE\PHOMOLONG\EXT 6 TEMPORARY ALLOCATED TAXI RANK (Destination) - GPTSHMATA1909(1001MY1000GX00052075)FROM DENNEBOOM STATION MAIN TAXI RANK, LOAD, TURN RIGHT INTO TSAMAYA ROAD PROCEED AND TURN RIGHT INTO HINTER LAND DRIVE PROCEED AND PASS HANS STRYDOM ROAD, DROP OFF AND LOAD,PROCEED AND CHANGE INTO MOHWELERENG STREET PROCEED UP TO HANS STRYDOM ROAD DROP OFF AND LOAD.

RETURN1:

FROM MAHWELERENG TURN LEFT INTO HANS STRYDOM ROAD, PROCEED TURN RIGHT INTO HINTER LAND DRIVE, PROCEED TURN LEFT INTO TSAMAYA ROAD PROCEED TURN LEFT INTO DENNEBOOM MAIN TAXI RANK, DROP OFF AND LOAD.

- 7.1.1.2 DENNEBOOM STATION MAIN TAXI RANK (Origin), LION BRIDGE\MOTIMALENYORA\EXT 4 TEMPORARY ALLOCATED TAXI RANK (Destination) - GPTSHMATA1910(1001MY1001MY00052076)FROM DENNEBOOM STATION MAIN TAXI RANK .TURN RIGHT INTO TSAMAYA ROAD PROCEED AND TURN RIGHT INTO PHIRI STREET PROCEED TURN LEFT INTO HINTER LAND DRIVE PROCEED AND TURN LEFT INTO BROADWAY DRIVE ,PROCEED AND JOIN PHATUDI STREET,PROCEED TURN LEFT INTO TSAMAYA ROAD ,PROCEED NAD TURN LEFT INTO THE DENNEBOOM MAIN TAXI RANK.DROP OFF AND LOAD.
- 7.1.1.2 DENNEBOOM STATION MAIN TAXI RANK (Origin), PHASE 5\RDP\LUSAKA\EXT1\EXT 5 TEMPORARY ALLOACTED TAXI RANK (Destination) - GPTSHMATA1911(1001MY1205RN00052079)FROM DENNEBOOM STATION MAIN TAXI RANK .TURN RIGHT INTO TSAMAYA ROAD PROCEED AND TURN RIGHT INTO SHILOBANE STREET DROP OFF AND LOAD,PROCEED TURN LEFT INTO HANS STRYDOM ROAD,PROCEED AND TURN RIGHT INTO HECTOR PIETERSON DRIVE DROP OFF AND LOAD.

RETURN BACK USING THE SAME ROUTES.

- 7.1.1.2 DENNEBOOM STATION MAIN TAXI RANK (Origin), MAHUBE\EXT10\EXT17 TEMPORARY ALLOCATED TAXI RANK (Destination) - GPTSHMATA1912(1001MY1000NP00052081)FROM DENNEBOOM STATION MAIN TAXI RANK .TURN RIGHT INTO TSAMAYA ROAD PROCEED AND TURN RIGHT INTO MALULEKE STREET, JOIN HANS STRYDOM,TURN LEFT IN TSAMAYA ROAD PROCEED AND TURN LEFT INTO DENNEBOOM STATION MAIN TAXI RANK.
- 7.1.1.2 DENNEBOOM STATION MAIN TAXI RANK (Origin), SANDS\MASEKO TEMPORARY ALLOCATED TAXI RANK (Destination) - GPTSHMATA1913(1001MY138EEQ00052086)FROM DENNEBOOM STATION MAIN TAXI RANK .TURN RIGHT INTO TSAMAYA ROAD PROCEED AND TURN LEFT INTO DR REBEIRO DRIVE, TURN RIGHT INTO SHABANGU STREET, AND PROCEED PASS MASEKO SHOPPING CENTRE, PROCEED AND JOIN TSOMO STREET, TURN LEFT INTO SIBANDA STREET, DROP OFF AND LOAD PROCEED TO WATERKLOOF STREET.THEN JOIN TSAMAYA ROAD, DROP OFF AND LOAD, THE PROCEED TO DENNEBOOM STATION MAIN TAXI RANK,

RETURN BACK USING THE SAME ROUTES.

7.1.1.2 DENNEBOOM STATION MAIN TAXI RANK (Origin), SANDS\KUBONE TEMPORARY ALLOCATED TAXI RANK (Destination) - GPTSHMATA1914(1001MY138AP600052094)FROM DENNEBOOM STATION MAIN TAXI RANK .TURN LEFT INTO TSAMAYA ROAD ,TURN RIGHT INTO MAKHUBELA STREET,DROP OFF AND LOAD ,JOIN KUBONE STREET,PROCEED INTO H.M PITJE STREET,TURN LEFT INTO TSOMO STREET DROP OFF AND LOAD,PROCEED TO BALEBOGENG CENTRE,DROP OFF AND LOAD.

RETURN BACK USING THE SAME ROUTES.

7.1.1.2 DENNEBOOM STATION MAIN TAXI RANK (Origin), NEW ROAD\B3 TEMPORARY ALLOCATED TAXI RANK (Destination) - GPTSHMATA1915(1001MY13743Y00052095)FROM DENNEBOOM STATION MAIN TAXI RANK LOAD, TURN LEFT INTO TSAMAYA ROAD, TURN RIGHT INTO MAKHUBELA STREET, DROP OFF AND LOAD, TURN LEFT INTO SHABANGU STREET, DROP OFF AND LOAD, TURN RIGHT INTO SIBANDA STREET, DROP OFF AND LOAD, PROCEED AND TURN RIGHT INTO MASEHLE STREET, DROP OFF AND LOAD, TURN RIGHT INTO KUBONE STREET, DROP OFF AND LOAD,

RETURN

FROM KUBONE STREET, PROCEED INTO MAKHUBELA STREET, DROP OFF AND LOAD, PROCEED AND TURN LEFT INTO TSAMAYA ROAD, DROP OFF AND LOAD, TURN RIGHT INTO DENNEBOOM STATION MAIN TAXI RANK.DROP OFF AND LOAD.

7.1.1.3 DENNEBOOM/MAMELODI EAST TAXI RANK (Origin), WATERKLOOF VIA HYPERAMA (INFORMALTAXI RANK) (Destination) - GPTSHMATA1917(1001MY1205O400052097)FROM DENNEBOOM/MAMELODI EAST TAXI RANK LOAD, PROCEED INTO MASAKHANE ROAD, DROP OFF AND LOAD PROCEED AND JOIN WATLOO ROAD, DROP OFF AND LOAD, PROCEED AND JOIN WATER MEYER STREET, DROP OFF AND LOAD, TURN LEFT INTO GLENWOOD ROAD, DROP OFF AND LOAD PROCEED AND TURN RIGHT INTO INGERSOL ROAD DROP OFF AND LOAD, PROCEED AND JOIN LOIS AVENUE DROP OFF AND LOAD, PROCEED STRAIGHT AND TURN RIGHT INTO HYPERAMA SHOPPING CENTRE DROP OFF AND LOAD.

RETURN BACK THE SAME ROUTE TO DENNEBOOM/ MAMELODI EAST TAXI RANK DROP OFF AND LOAD.

7.1.1.3 DENNEBOOM/MAMELODI EAST TAXI RANK (Origin), WATERKLOOF VIA LYNWOOD ROAD (BROOKLYN SHOPPING CENTRE) (Destination) - GPTSHMATA1918(1001MY1205O400052098)FROM DENNEBOOM/MAMELODI EAST TAXI RANK LOAD, PROCEED INTO MASAKHANE ROAD, PROCEED AND JOIN WATLOO ROAD, PROCEED AND JOIN WATER MEYER ROAD DROP OFF AND LOAD, PROCEED AND JOIN LYNBURG STREET DROP OFF AND LOAD, PROCEED AND TURN LEFT INTO GLENWOOD ROAD DROP OFF AND LOAD, TURN RIGHT INTO LYNWOOD ROAD DROP OFF AND LOAD, PROCEED STRAIGHT AND TURN LEFT INTO DUNCAN ROAD DROP OFF AND LOAD, TURN LEFT INTO CROWN STREET DROP OFF AND LOAD, PROCEED AND TURN RIGHT INTO BROOKLYN SHOPPING CENTRE DROP OFF AND LOAD.

RETURN BACK THE SAME ROUTE, DROP OFF AND LOAD.

7.1.1.3 DENNEBOOM/MAMELODI EAST TAXI RANK (Origin), ERASMUS KLOOF TAXI RANK (Destination) -GPTSHMATA1919(1001MY10011Q00052099)FROM DENNEBOOM/MAMELODI EAST TAXI RANK LOAD, PROCEED INTO MASAKHANE ROAD, TURN LEFT INTO SIMON VER MOOTEN ROAD DROP OFF AND LOAD, PROCEED STRAIGHT AND TURN LEFT INTO LYNWOOD ROAD DROP OFF AND LOAD, TURN RIGHT INTO HANS STRYDOM ROAD DROP OFF AND LOAD, PROCEED AND TURN LEFT INTO DELFY STREET DROP OFF AND LOAD, PROCEED AND TURN RIGHT INTO RUBEN STEIN ROAD DROP OFF AND LOAD, PROCEED STRAIGHT INTO ERASMUS KLOOF TAXI RANK DROP OFF AND LOAD.

RETURN BACK THE SAME ROUTE, AND DROPPING OFF AND LOAD.

7.1.1.3 DENNEBOOM/MAMELODI EAST TAXI RANK (Origin), SILVERLAKE TEMORARY ALLOCATED TAXI RANK (Destination) - GPTSHMATA1920(1001MY1000MM00052112)FROM DENNEBOOM/MAMELODI EAST TAXI RANK LOAD, PROCEED AND JOIN MASAKHANE ROAD, PROCEED AND JOIN SIMON VER MOOTEN ROAD DROP OFF AND LOAD, PROCEED AND TURN LEFT INTO LYNWOOD ROAD DROP OFF AND LOAD, PROCEED AND PASS HANSDRIJDOM ROAD, PROCEED STRAIGHT INTO SILVERLAKE TEMPORARY ALLOCATED TAXI RANK DROP OFF AND LOAD.

RETURN

FROM SILVERLAKE TEMPORARY ALLOCATED TAXI RANK LOAD, PROCEED AND JOIN LYNWOOD ROAD, PROCEED STRAIGHT AND TURN RIGHT INTO SIMON VER MOOTEN ROAD DROP OFF AND LOAD, PROCEED AND JOIN ZASAM STREET DROP OFF AND LOAD, PROCEED AND TURN RIGHT INTO MASAKHANE ROAD, PROCEED INTO DENNEBOOM/MAMELODI EAST TAXI RANK. 7.1.1.3 DENNEBOOM/MAMELODI EAST TAXI RANK (Origin), SILVERLAKE TEMORARY ALLOCATED TAXI RANK (Destination) - GPTSHMATA1920A1(1001MY1000MM00052113)FROM DENNEBOOM/MAMELODI EAST TAXI RANK LOAD, PROCEED INTO MASAKHANE ROAD, PROCEED AND JOIN SIMON VER MOOTEN ROAD DROP OFF AND LOAD, PROCEED AND TURN LEFT INTO OLD PRETORIA ROAD DROP OFF AND LOAD, PROCEED AND TURN RIGHT INTO LIBERTAS ROAD DROP OFF AND LOAD, PROCEED AND TURN LEFT INTO STELLENBERG ROAD DROP OFF AND LOAD, PROCEED AND PASS HANSDRIJDOM ROAD, PROCEED INTO TRADE CENTRE DROP OFF AND LOAD.

RETURN BACK THE SAME ROUTE, DROP OFF AND LOAD.

7.1.1.3 DENNEBOOM/MAMELODI EAST TAXI RANK (Origin), CONSTANTIA PARK TEMPORARY ALLOCATED TAXI RANK (Destination) - GPTSHMATA1921(1001MY1205OE00052114)FROM DENNEBOOM/MAMELODI EAST TAXI RANK LOAD, PROCEED AND JOIN MASAKHANE ROAD, PROCEED AND JOIN SIMON VER MOOTEN ROAD DROP OFF AND LOAD, PROCEED AND TURN RIGHT INTO LYNWOOD ROAD DROP OFF AND LOAD, PROCEED AND TURN LEFT INTO GENERAL LOUIS BOTHA AVENUE DROP OFF AND LOAD, PROCEED STRAIGHT AND TURN LEFT INTO ATTER BURY ROAD DROP OFF AND LOAD, PROCEED TURN RIGHT INTO WINDSOR DRIVE DROP OFF AND LOAD, PROCEED AND TURN RIGHT INTO JAQUELINE STREET DROP OFF AND LOAD, PROCEED TURN LEFT INTO SERENE STREET DROP OFF AND LOAD, PROCEED AND TURN LEFT INTO SERENE STREET DROP OFF AND LOAD, PROCEED AND TURN LEFT INTO SERENE STREET DROP OFF AND LOAD, PROCEED AND TURN LEFT INTO DUVERNOY STREET DROP OFF AND LOAD, PROCEED STRAIGHT INTO CONSTANTIA PARK TEMPORARY ALLOCATED TAXI RANK DROP OFF AND LOAD.

RETURN BACK THE SAME ROUTE, DROP OFF AND LOAD.

7.1.1.3 DENNEBOOM/MAMELODI EAST TAXI RANK (Origin), ELARDUSPARK VIA MORELETA PARK TEMPORARY ALLOCATED TAXI RANK (Destination) - GPTSHMATA1922(1001MY1205MT00052115)FROM DENNEBOOM/MAMELODI EAST TAXI RANK LOAD, PROCEED AND JOIN MASAKHANE ROAD, PROCEED AND JOIN WATLOO ROAD, PROCEED AND JOIN WATER MEYER STREET DROP OFF AND LOAD, PROCEED AND TURN RIGHT INTO CUSSONIA STREET DROP OFF AND LOAD, PROCEED AND TURN LEFT INTO MEIRING NAUDE STREET DROP OFF AND LOAD, PROCEED AND CROSS LYNWOOD ROAD, PROCEED STRAIGHT INTO N1 SOUTH, PROCEED STRIAGHT AND TURN LEFT INTO DELMAS OFF RAMP, TURN RIGHT INTO ELARDUS PARK SHOPPING CENTRE DROP OFF AND LOAD.

RETURN BACK THE SAME ROUTE, DROP OFF AND LOAD.

7.1.1.3 DENNEBOOM/MAMELODI EAST TAXI RANK (Origin), WOODLOANDS/MORELETA EAST TEMPORARY ALLOCATED TAXI RANK (Destination) - GPTSHMATA1923(1001MY1205MW00052116)FROM DENNEBOOM/MAMELODI EAST TAXI RANK LOAD, PROCEED AND JOIN MASAKHANE ROAD, TURN LEFT INTO SIMON VER MOOTEN ROAD DROP OFF AND LOAD, PROCEED AND TURN LEFT INTO OLD PRETORIA ROAD DROP OFF AND LOAD, PROCEED TURN RIGHT INTO LIBERTAS ROAD DROP OFF AND LOAD, PROCEED TURN RIGHT INTO LIBERTAS ROAD DROP OFF AND LOAD, PROCEED TURN RIGHT INTO LIBERTAS ROAD DROP OFF AND LOAD, PROCEED TURN RIGHT INTO STELLENBERG AVENUE DROP OFF AND LOAD, PROCEED AND TURN RIGHT INTO HANS STRYDOM ROAD DROP OFF AND LOAD, PROCEED AND TURN LEFT INTO OLYMPUS DRIVE DROP OFF AND LOAD, PROCEED AND JOIN DEVILLE BOIS MARVIL DRIVE DROP OFF AND LOAD, PROCEED AND PROCEED AND PROCEED AND SOULEVARD AND GOLF COURT DROP OFF AND LOAD, PROCEED STRAIGHT UPTO OLIVEWOOD CENTRE DROP OFF AND LOAD, PROCEED STRAIGHT UPTO ELARDUS PARK SHOPPING CENTRE DROP OFF AND LOAD.

RETURN BACK THE SAME ROUTE, DROP OFF AND LOAD.

7.1.1.3 DENNEBOOM/MAMELODI EAST TAXI RANK (Origin), ONBEKEND/WELBEKEND TEMPORARY ALLOCATED TAXI RANK (Destination) - GPTSHMATA1924(1001MY1205UD00052118)FROM DENNEBOOM/MAMELODI EAST TAXI RANK LOAD, PROCEED AND JOIN MASAKHANE ROAD, PROCEED AND JOIN SIMON VER MOOTEN ROAD DROP OFF AND LOAD, PROCEED AND TURN LEFT INTO LYWOOD ROAD DROP OFF AND LOAD, PROCEED AND TURN RIGHT INTO HANS STRYDOM ROAD DROP OFF AND LOAD, PROCEED AND TURN LEFT INTO GARSFONTEIN ROAD DROP OFF AND LOAD, PROCEED AND PASS PRETORIA EAST HOSPITAL DROP OFF AND LOAD, PASS WOODLANDS BOULEVARD, MOOIKLOOF, RIETFONTIEN, GROOTFONTEIN, TIERPOORT, PROCEED AND TURN LEFT INTO R25 TO BRONKHORSPRUIT, PROCEED AND TURN LEFT INTO M6(LYNWOOD ROAD) DROP OFF AND LOAD.

RETURN BACK THE SAME ROUTE, DROP OFF AND LOAD.

7.1.1.3 DENNEBOOM/MAMELODI EAST TAXI RANK (Origin), BROOKLYN TAXI RANK (Destination) -GPTSHMATA1925(1001MY1000L300052119)FROM DENNEBOOM/MAMELODI EAST TAXI RANK LOAD, PROCEED AND JOIN MASAKHANE ROAD, PROCEED AND JOIN SIMON VER MOOTEN ROAD DROP OFF AND LOAD, PROCEED AND TURN RIGHT INTO N4, TO PRETORIA, PROCEED AND TURN LEFT INTO GORDON ROAD DROP OFF AND LOAD, PROCEED AND JOIN DUNCAN ROAD DROP OFF AND LOAD, PROCEED UPTO BROOKLYN SHOPPING CENTRE TAXI RANK DROP OFF AND LOAD.

RETURN ROUTE:

FROM BROOKLYN SHOPPING CENTRE TAXI RANK LOAD, PROCEED INTO DUNCAN STREET, PROCEED AND TURN RIGHT INTO LYNWOOD ROAD DROP OFF AND LOAD, PROCEED AND TURN LEFT INTO LYNBURN ROAD DROP OFF AND LOAD, PROCEED TURN RIGHT INTO WATER MEYER STREET DROP OFF AND LOAD, PROCEED AND JOIN WATLOO ROAD, TURN LEFT INTO ZASM ROAD, PROCEED STRAIGHT INTO DENNEBOOM/MAMELODI EAST TAXI RANK.

7.1.1.4 DENNEBOOM/MAMELODI EAST TAXI RANK (Origin), CENTURION TAXI RANK (Destination) -GPTSHMATA1926(1001MY1001KT00052120)FROM DENNEBOOM/MAMELODI EAST MAIN TAXI RANK, LOAD, PROCEED INTO MASAKHANE ROAD, PROCEED INTO WATLOO ROAD, PROCEED INTO WATERMEYER ROAD, PROCEED AND TURN RIGHT INTO N4 WEST, PROCEED ANDD TURN LEFT INTO N1 SOUTH, PROCEED AND OFFRAMP LEFT INTO JOHN VOSTER DRIVE, PROCEED AND TURN RIGHT INTO LENCHEN AVENUE, TURN LEFT INTO SOUTH STREET, TURN LEFT INTO CENTURION MAIN TAXI RANK, OFFLOAD AND LOAD.

RETURN TRIP.

FROM CENTURION MAIN TAXI RANK, LOAD, TURN RIGHT INTO SOUTH STREET, PROCEED AND TURN RIGHT INTO HEUEEL STREET, PROCEED AND TURN LEFT INTO JOHN VOSTER DRIVE, PROCEED AND TURN LEFT INTO N1 NORTH, PROCEED AND TURN LEFT INTO N4 EAST, PROCEED AND TURN LEFT INTO WATERMEYER ROAD, PROCEED AINTO WATLOO ROAD, TURN LEFT INTO ZASM STREET, PROCEED AND TURN RIGHT INTO MASAKHANE ROAD, PROCEED AND ENTER DENNEBOOM STATION MAIN TAXI RANK, OFFLOAD AND LOAD,

7.1.1.4 DENNEBOOM/MAMELODI EAST TAXI RANK (Origin), MIDRAND/ALEXANDRA/SANDTON CITY (Destination) -GPTSHMATA1927(1001MY1001KO10052121)FROM DENNEBOOM/MAMELODI EAST MAIN TAXI RANK, LOAD, PROCEED INTO MASAKHANE ROAD, PROCEED INTO WATLOO ROAD, PROCEED STRAIGHT INTO WATERMEYER ROAD, PROCEED AND TURN RIGHT INTO N4 WEST, PROCEED AND TURN LEFT N1 SOUTH, PROCEED AND PASS CENTURION, PROCEED TURN LEFT INTO OLD JOHANNESBURG ROAD, PROCEED AND TURN RIGHT INTO BRAKFONTEIN ROAD, PROCEED AND TURN LEFT INTO OLD JOHANNESBURG ROAD, PROCEED AND TURN RIGHT INTO R562 WEST, TURN LEFT INTO NOORDWYK LEYER ROAD, PLROCEED AND TURN LEFT INTO VODACOM BOULEVARD, OFFLOAD ONLY, TURN BACK INTO BOULEVARD ROAD, PROCEED AND TURN LEFT INTO NOORDWYK LEYER ROAD, PROCEED AND TURN LEFT INTO NEW ROAD AVENUE PROCEED AND TURN RIGHT INTO OLD PRETORIA MAIN ROAD, PROCEED AND TURN LEFT INTO SUID STREET, PROCEED INTO MIDRAND TAXI RANK, OFFLOAD ONLY, TURN RIGHT INTO SUID STREET, TURN LEFT INTO OLD PRETORIA MAIN ROAD, PROCEED AND TURN RIGHT INTO ALLENDALE ROAD, TURN LEFT MI SOUTH, PROCEED AND OFFRAMP LEFT INTO WOODMEAD ROAD, PROCEED AND TURN LEFT INTO WOODMEAD DRIVE, PROCEED AND TURN RIGHT INTO PRETORIA MAIN ROAD, PROCEED AND TURN LEFT INTO WATT AVENUE, PROCEED AND TURN LEFT INTO THIRD AVENUE, PROCEED INTO ALEXANDER MAIN TAXI RANK, OFFLOAD ONLY, PROCEED AND TURN RIGHT INTO THIRD AVENUE, PROCEED AND TURN LEFT INTO OLD PRETORIA MAIN ROAD, PROCEED AND TURN RIGHT INTO M85 (ARTRIGHT DRIVE), PROCEED AND TURN LEFT INTO KATHERINE AVENUE, TURN RIGHT SANDTON CITY MAIN TAXI RANK, OFFLOAD AND LOAD.

RETURN BACK USING SAME ROUTE.

7.1.1.4 DENNEBOOM/MAMELODI EAST TAXI RANK (Origin), HAMMANSKRAAL/KOPANONG MAIN TAXI RANK (Destination) - GPTSHMATA1928(1001MY1001N100052122)FROM DENNEBOOM STATION MAIN TAXI RANK, LOAD, TURN LEFT INTO TSAMAYA ROAD, PROCEED STRAIGHT INTO STORMVOEL STREET, PROCEED AND TURN RIGHT INTO N1 NORTH, PROCEED TURN LEFT AT WALLMANSTHAL OFF RAMP, TURN RIGHT INTO R101 NORTH, PROCEED AND CROSS DOUGLAS ROAD, PROCEED AND TURN LEFT INTO HAMMANSKRAAL/KOPANONG MAIN TAXI RANK.

FROM HAMMANSKRAAL KOPANONG MAIN TAXI RANK, LOAD, TURN RIGHT INTO HERMAN STREET, TURN RIGHT INTO R101, TURN LEFT TOWARDS WALLMANSTHAL ROAD, PROCEED AND TURN RIGHT INTO N1 SOUTH, PROCEED AND TURN LEFT INTO STORMVOEL/MAMELODI OFF RAMP, PROCEED AND TURN LEFT STORMVOEL ROAD, PROCEED AND TURN RIGHT INTO MASAKHANE ROAD, TURN RIGHT INTO ZASM STREET, PROCEE INTO DENNEBOOM MAIN TAXI RANK. OFFLOAD AND LOAD

7.1.1.4 DENNEBOOM STATION MAIN TAXI RANK (Origin), EKANGALA TEMPORARY ALLOCATED TAXI RANK (Destination) - GPTSHMATA1929(1001MY1201D410052123)FROM DENNEBOOM STATION LOAD, TURN RIGHT INTO TSAMAYA ROAD, PROCEED AND TURN LEFT INTO BAVIAAN ROAD,PROCEED AND RIGHT INTO CULLINAN ROAD, PROCEED AND PASS CULLINAN SHOPPING CENTRE, PROCEED AND TURN LEFT INTO BRONKORSPRUIT ROAD, PROCEED AND TURN RIGHT INTO EKANGALA TAXI RANK, OFFLOAD AND LOAD.

RETURN SAME ROUTE

7.1.1.4 DENNEBOOM/MAMELODI EAST TAXI RANK (Origin), WONDERBOOM STATION/WONDERPARK/ROSSLYN (Destination) - GPTSHMATA1931(1001MY1000N800052124)FROM DENNEBOOM/MAMELODI EAST TAXI RANK LOAD, INTO TSAMAYA ROAD PROCEED AND JOIN STORMVOEL PROCEED TURN RIGHT INTO N1 TO PIETERSBURG PROCEED TURN LEFT INTO ZAMBESI DRIVE PROCEED PASS KOLONADE, SINOVILLE PROCEED AND TURN RIGHT INTO LAVENDER ROAD, TURN LEFT INTO ONDERSTEPOORT ROAD TURN LEFT INTO M1 TO PRETORIA PROCEED UPTO WONDERBOOM STATION DROP OFF AND LOAD, TURN RIGHT INTO RACHEL DE BEER STREET PROCEED PASS THERESA PARK DROP OFF, PROCEED ON RACHEL DE BEER, PROCEED AND JOIN BRITS ROAD, CROSS OVER (R80) MABOPANE HIGHWAY TURN RIGHT INTO HEINRICH AVENUE TURN RIGHT INTO WONDERPARK SHOPPING CENTRE DROP OFF AND LOAD, FROM WONDERPARK SHOPPING CENTRE TURN LEFT INTO HEINRICH AVENUE TURN LEFT INTO BRITS ROAD PROCEED AND TURN LEFT INTO R80 MABOPANE HIGHWAY PROCEED UNTIL AT ROSSLYN OFF RAMP TURN LEFT INTO BRITS ROAD PROCEED AND JOIN ROSSLYN ROAD INTO ROSSLYN SHOPPING CENTRE DROP OFF AND LOAD,

RETURN BACK SAME ROUTE TO WONDERBOOM STATION, TURN RIGHT INTO ONDERSTEPOORT ROAD PROCEED AND TURN RIGHT INTO LAVENDER ROAD PROCEED AND TURN LEFT INTO ZAMBESI ROAD PROCEED, PASS SINOVILLE, PASS KOLONADE PROCEED AND TURN RIGHT INTO N1 SOUTH PROCEED AND TURN LEFT INTO STORNVOEL / MAMELODI OFF RAMP PROCEED AND TURN LEFT STORMVOEL ROAD TURN RIGHT INTO MASAKHANE ROAD TURN RIGHT INTO ZASM STREET, TURN RIGHT INTO DENNEBOOM STATION DROP OFF.

7.1.1.4 DENNEBOOM/MAMELODI EAST TAXI RANK (Origin), WONDERBOOM STATION/WONDERPARK/ROSSLYN (Destination) - GPTSHMATA1931A1(1001MY1000N900052125)FROM DENNEBOOM/MAMELODI EAST TAXI RANK LOAD, INTO TSAMAYA ROAD PROCEED AND JOIN STORMVOEL PROCEED TURN RIGHT INTO N1 TO PIETERSBURG PROCEED TURN LEFT INTO ZAMBESI DRIVE PROCEED PASS KOLONADE, SINOVILLE PROCEED AND TURN RIGHT INTO LAVENDER ROAD, TURN LEFT INTO ONDERSTEPOORT, PROCEED AND PASS AKASIA, PROCEED AND JOIN BRITS ROAD PROCEED AND JOIN ROSSELYN ROAD, PROCEED STRAIGHT INTO ROSSLYN TAXI RANK DROP OFF AND LOAD.

RETURN BACK THE SAME ROUTE. DROP OFF AND LOAD.

7.1.1.4 DENNEBOOM/MAMELODI EAST TAXI RANK (Origin), TEMBISA OAKMOOR TAXI RANK (Destination) -GPTSHMATA1932(1001MY1001MK10052126)FROM DENNEBOOM/MAMELODI EAST TAXI RANK LOAD, PROCEED AND JOIN MASAKHANE ROAD, PROCEED AND JOIN WATLOO ROAD, PROCEED AND JOIN WATER MEYER ROAD, TURN RIGHT INTO N4 WEST, PROCEED AND TURN LEFT INTO N1 SOUTH, PROCEED TURN LEFT INTO JAN SMUTS OFF RAMP (R21) PROCEED AND TURN LEFT INTO OLIFANTSFONTEIN OFF RAMP, TURN RIGHT OLD KEMPTON PARK ROAD DROP OFF, PROCEED STRAIGHT AND TURN LEFT INTO OLD KEMPTON PARK DROP OFF ROAD, TURN RIGHT INTO TEMBISA SOUTH ROAD DROP OFF, PROCEED AND TURN LEFT INTO BRIAN MAZIBUKO STREET DROP OFF, PROCEED STRAIGHT INTO TEMBISA OAKMOOR TAXI RANK DROP OFF AND LOAD.

RETURN BACK THE SAME ROUTE.

7.1.1.4 DENNEBOOM/MAMELODI EAST TAXI RANK (Origin), TEMBISA OAKMOOR TAXI RANK (Destination) -GPTSHMATA1932A1(1001MY1001MK10052127)FROM DENNEBOOM/MAMELODI EAST TAXI RANK LOAD, PROCEED AND JOIN MASAKHANE ROAD, PROCEED AND JOIN WATLOO ROAD, PROCEED AND JOIN WATER MEYER ROAD, TURN RIGHT INTO N4 WEST, PROCEED AND TURN LEFT INTO N1 SOUTH, PROCEED TURN LEFT INTO BOTHA AVENUE, DROP OFF AT IRENE STATION, PROCEED AND JOIN IRENE ROAD, PROCEED STRAIGHT UNTIL AT OLIFANTS FONTEIN ROAD DROP OFF, PROCEED AND PASS TEMBISA HOSPITAL DROP OFF, PROCEED AND JOIN BRIAN MAZIBUKO STREET, PROCEED STRAIGHT INTO TEMBISA OAKMOOR TAXI RANK DROP OFF AND LOAD.

RETURN BACK THE SAME ROUTE.

7.1.1.4 DENNEBOOM STATION MAIN TAXI RANK (Origin), NELLMAPIUS\EXT1,2,3,4 (Destination) -GPTSHMATA1916(1001MY1001PO00052312)FROM DENNEBOOM STATION MAIN TAXI RANK .TURN LEFT INTO MASAKHANE ROAD,JOIN SIMON VERMOOTEN ROAD,DROP OFF AND LOAD,TURN LEFT INTO PRETORIA ROAD,TURN LEFT INTO LOV DRIVE AVENUE INTO NELLMAPIUS. DROP OFF AND LOAD.

RETURN BACK THE SAME ROUTES.

7.1.1.4 DENNEBOOM/MAMELODI EAST TAXI RANK (Origin), Cullinan (Oak Ave & R513) (Destination) -GPTSH(MATA)1930(1001QA1000Q210120460)FROM DENNEBOOM/ MAMELODI EAST TAXI RANK LOAD, TURN RIGHT INTO TSAMAYA ROAD, PROCEED AND TURN LEFT INTO BAVIAAN ROAD, PROCEED AND RIGHT INTO

CULLINAN ROAD, PROCEED STRAIGHT INTO CULLINAN SHOPPING CENTRE DROP OFF AND LOAD, AND RETURN BACK SAME ROUTE TO DENNEBOOM /MAMELODI EAST TAXI RANK.

1) AOGPGP0126795 2 9	2) MAVIS SATSHANE 6510150429084	, , , , , , , , , , , , , , , , , , , ,	SOSHANGUVE, TSHWANE, 0152 LOCAL & LONG DISTANCE TAXI
4) not available6)		5) 1 x 15 (Seating) Gazette Number:	GPGTSHW914 (17 Jul 2019)

7.1.) Proposed List of Routes

7.1.1.) Minibus taxi-type service

7.1.1.1. SOSHANGUVE RIETGAT MAIN TAXI RANK (Origin), Giyani Taxi Rank (Destination) -

GPTSH(SOLLDTA)3526.INP(10010K520AJX10119563)FROM RIETGAT TAXI RANK LOAD, TURN TURN LEFT INTO BUITEKANT STREET, TURN RIGHT INTO MASHMAID STREET, PROCEED STRAIGHT AND TURN LEFT INTO OUTLINE ROAD, PROCEED AND TURN RIGHT INTO LUCAS MANGOPE ROAD, PROCEED STRAIGHT UNTIL HAMMANSKRAAL AND TURN RIGHT INTO SAPS COLLEGE ROAD AND TURN RIGHT INTO R101, TURN LEFT INTO SECOND ROBOTS, PROCEED STRAIGHT AND TURN LEFT INTO N1 NORTH, PROCEED STRAIGHT AND PASS MANZOLE, MANTSOLE, OFF RAMP INTO MOKGOPONG, ON R101, PROCEED STRAIGHT ON MOKOPANE ON THABO MBEKI ROAD,PROCEED STRAIGHT ON R101 UNTIL POLOKWANE, PROCEED STRAIGHT IN GROBLER STREET, TURN LEFT INTO MOEKETSI ROAD, PROCEED STRAIGHT INTO MAPALOLE AND PROCEED STRAIGHT INTO MAPAPATI VILLAGE, TURN RIGHT INTO GIYANE TAXI RANK LOFF LOAD AND LOAD AND RETURN BACK SAME ROUTE TO RIETGAT TAXI RANK.

- 7.1.1.2. SOSHANGUVE RIETGAT MAIN TAXI RANK (Origin), Kwamhlanga NU (Kwamahlanga) (Destination) -GPTSH(SOLLDTA)3527(10010K8201D510119564)3527 FROM RIETGAT TAXI RANK LOAD TURN RIGHT INTO BUITEKANT STREET TURN LEFT INTO COMMISIONER TURNLEFT INTO MOPANE ROAD, TURN RIGHT INTO M35 SOUTPAN ROAD, TRUN LEFT INTO ROOIVAAL ROAD, TURN LEFT INTI WARMBATH ROAD, TURN LEFT INTO VAALMASDAL ROAD AND PASS VAALMANSDAL MILITARY BASE, PROCEED STRAIGHT AND TURN RIGHT INTO 573 ROAD MOLOTO ROAD, PROCEED STRAIGHT AND PASS MOLOTO PROCEED AND TURN INTO KWAMHLANGA TAXI RANK FROP OFF AND LOAD AND RETURN BACK SAME ROUTE TO RIETGAT TAXI RANK.
- 7.1.1.3. RIET-GAT TAXI RANK (MABOPANE) (Origin), SOSHANGUVE BLOCK NN (Destination) -GPTSH(SOLLDTA)3512.A1(1001KJ10020200057152)ALTERNATIVE:A1 FROM SOSHANGUVE RIETGAT MAIN TAXI RANK, LOAD, PROCEED STRAIGHT INTO CARAVAN ROAD, OFFLOAD AND LOAD, TURN LEFT BETWEEN BLOCK BB AND DD, OFFLOAD AND LOAD, TURN RIGHT INTO BLOCK DD, OFFLOAD AND LOAD, PROCEED AND MAKE A U-TURN AT END OF ROAD CIRCLE, DROP OFF AND LOAD,

RETURN

FROM BLOCK DD END OF ROAD CIRCLE, PROCEED AND TURN RIGHT BETWEEN BLOCK DD AND BB, OFFLOAD AND LOAD, PROCEED AND TURN LEFT INTO MASHAMAITE GARAGE ROAD, OFFLOAD AND LOAD, PROCEED AND TURN LEFT INTO BUITERKANT STREET, PROCEED AND TURN RIGHT INTO RIETGAT MAIN TAXI RANK, OFFLOAD AND LOAD.

- 7.1.1.4. SOSHANGUVE RIETGAT MAIN TAXI RANK (Origin), polokwane pick `n pay taxi rank (Pietersburg) (Destination) -GPTSH(SOLLDTA)3525.INP(1001OK520AJX10119560)FROM RIETGAT TAXI RANK LOAD, TURN LEFT INTO BUITEKANT STREET, TURN RIGHT INTO MASHMAID STREET, PROCEED STRAIGHT AND TURN LEFT INTO OUTLINE ROAD, PROCEED AND TURN RIGHT INTO LUCAS MANGOPE ROAD, PROCEED STRAIGHT UNTIL HAMMANSKRAAL AND TURN RIGHT INTO SAPS COLLEGE ROAD AND TURN RIGHT INTO R101, TURN LEFT INTO SECOND ROBOTS, PROCEED STRAIGHT AND TURN LEFT INTO N1 NORTH, PROCEED STRAIGHT AND PASS MANZOLE, MANTSOLE, OFF RAMP INTO MOKGOPONG, ON R101, PROCEED STRAIGHT ON MOKOPANE ON THABO MBEKI ROAD, PROCEED STRAIGHT INTO RISSIK STREET,TURN RIGHT INTO PAUL KRUGER STREET UNTIL POLOKWANE PICK'N PAY TAXI RANK DROP OFF AND LOAD AND RETURN BACK SAME ROUTE TO RIETGAT TAXI RANK.
- 7.1.1.5. SOSHANGUVE RIETGAT MAIN TAXI RANK (Origin), polokwane pick `n pay taxi rank (Pietersburg) (Destination) -GPTSH(SOLLDTA)3525.A1.INP(10010K520AJX10119561)FROM RIETGAT TAXI RANK LOAD, TURN LEFT INTO BUITEKANT STREET, TURN RIGHT INTO MASHMAID STREET, PROCEED STRAIGHT AND TURN LEFT INTO OUTLINE ROAD, PROCEED AND TURN RIGHT INTO LUCAS MANGOPE ROAD, PROCEED STRAIGHT UNTIL HAMMANSKRAAL, PROCEED STRAIGHT ON LUCAS MANGOPE TURN RIGHT INTO TEMBA SHOPPING COMPLEX AND TURN RIGHT AN DPROCEED STRAIGHT SND TURN LEFT INTO R101, PASS MOKOPONG, PROCEED STRAIGHT ON MOKOPANE ON THABO MBEKI ROAD, PROCEED STRAIGHT ON R101 UNTIL POLOKWANE TURN LEFT INTO BOK STREET PROCEED STRAIGHT AND TURN RIGHT INTO RISSIK STREET, TURN RIGHT INTO PAUL KRUGER STREET UNTIL POLOKWANE PICK'N PAY TAXI RANK DROP OFF AND LOAD AND RETURN BACK

SAME ROUTE TO RIETGAT TAXI RANK.

- 7.1.1.6. SOSHANGUVE RIETGAT MAIN TAXI RANK (Origin), polokwane pick `n pay taxi rank (Pietersburg) (Destination) -GPTSH(SOLLDTA)3525.A2.INP(1001OK520AJX10119562)FROM RIETGAT TAXI RANK LOAD, TURN LEFT INTO BUITEKANT STREET, TURN LEFT INTO COMMISIONER STREET, TURN LEFT INTI MOPANE STREET TUTN LEFT INTO ROOIVAAL ROAD, TURN LEFT INTO BUILT ROAD, TURN LEFT INTO LESHOF ROAD, TURN LEFT INTO WARMBATH ROAD TURN LEFT INTO MARRY HILL ROAD, TURN LEFT INTO N1 NORTH, PROCEED STRAIGHT INTO POLOKWANE PICK'N PAY TAXI RANK AND RETURN BACK SAME ROUTE TO RIETGAT TAXI RANK.
- 7.1.1.7. RIET-GAT TAXI RANK (MABOPANE) (Origin), SOSHANGUVE EXTENTION 10, 12 AND 13 (Destination) -GPTSH(SOLLDTA)3523.A1(1001KJ10021C00056744)ALTERNATIVE: FROM RIETGAT MAIN TAXI RANK, LOAD, TURN RIGHT INTO BUITERKANT STREET, TURN RIGHT INTO RUTH FIRST STREET, OFFLOAD AND LOAD, TURN LEFT INTO M17, OFFLOAD AND LOAD, PROCEED STRAIGHT BETWEEN BLOCK TT AND EXTENTION 1, OFFLOAD AND LOAD, PROCEED AND TURN LEFT IKNTO HEBRON ROAD, OFFLOAD AND LOAD, TURN LEFT INTO EXTENTION 13 AND 12, DROP OFF AND LOAD, PROCEED AND TURN LEFT INTO EXTENTION 10, DROP OFF AND LOAD, PROCEED AND TURN RIGHT INTO KGETHEGO DAY CARE CENTRE ROAD, OFFLOAD AND LOAD, PROCEED TO AYANDA DAY CARE CENTRE, OFFLOAD AND LOAD, RETURN BACK USING THE SAME ROUTE.
- 7.1.1.8. RIET-GAT TAXI RANK (MABOPANE) (Origin), SOSHANGUVE EXTENTION 1 (Destination) -GPTSH(SOLLDTA)3523.A2(1001KJ10021D00056745)ALTERNATIVE: FROM RIETGAT MAIN TAXI RANK, LOAD, TURN RIGHT INTO BUITERKANT STREET, TURN RIGHT INTO RUTH FIRST ROAD, TURN LEFT INTO M17, TURN RIGHT AT FOURWAY STOP, PROCEED AND ENTER EXTENTION 1, DROP OFF AND LOAD, RETURN: FROM SOSHANGUVE EXTENSION 1, LOAD, PROCEED STRAIGHT INTO HEBRON ROAD, OFFLOAD AND LOAD, PROCEED AND TURN LEFT INTO M17, PROCEED AND TURN RIGHT INTO RUTH FIRST ROAD, PROCEED AND TURN LEFT INTO BUITEKANT STREET, PROCEED AND TURN LEFT INTO RIETGAT MAIN TAXI RANK,
- 7.1.1.9. RIET-GAT TAXI RANK (MABOPANE) (Origin), WONDERBOOM STATION MAIN TAXI RANK (Destination) -GPTSH(SOLLDTA)3524(1001KJ1001U300056747)FROM RIETGAT MAIN TAXI RANK, LOAD, TURN RIGHT INTO BUITERKANT STREET, TURN LEFT INTO COMMISIONER STREET, OFF- RAMP INTO R566 (ROSSLYN ROAD), TURN RIGHT INTO WILLEM KRUYWAGEL ROAD, DROP OFF AND LOAD, PROCEED AND TURN LEFT INTO DAAN DEWAT NEL ROAD, OFFLOAD AND LOAD, PROCEED AND TURN LEFT INTO GERRIET MARITZ STREET, OFFLOAD AND LOAD, PROCEED AND TO OK SHOPPING COMPLEX, OFFLOAD AND LOAD, PROCEED INTO GERITZ MARITZ STREET, OFFLOAD AND LOAD, TURN RIGHT INTO KOOS DELAREY STREET, OFFLAOD AND LOAD, TURN LEFT INTO RACHEL- DE BEER STREET, DROP OFF AND LOAD, PROCEED UNTIL WONDERBOOOM STATION MAIN TAXI RANK, DROP OFF AND LOAD.

RETURN:

FROM WONERBOOM MAIN TAXI RANK, LOAD, TURN RIGHT INTO RACHEL DE-BEER STREET, TURN LEFT INTO KOOS DELAREY ROAD, PROCEED AND TURN RIGHT INTO DAAN DE-WET NEL SREET, TURN LEFT INTO WILLEM KRYWAGEL ROAD, TURN RIGHT AND JOIN R566, PROCEED AND ON RAMP LEFT ONTO R80, PROCED INTO COMMISSIONER STREET, OFFLOAD, TURN RIGHT INTO BUITERKANT STREET, OFFLOAD, PROCEED AND TURN LEFT INTO RIETGAT MAIN TAXI RANK, OFFLOAD AND LAOD,

7.1.1.1 SOSHANGUVE RIETGAT MAIN TAXI RANK (Origin), SOSHANGUVE BLOCK F, G AND H. (TRANSFER) (Destination) - GPTSH(SOLLDTA)3501.A1(1001OK10020W00056663)ALTERNATIVE :A1

FROM RIETGAT MAIN TAXI RANK, LOAD, PROCEED STRAIGHT INTO CARAVAN ROAD, TURN RIGHT INTO BLOCK AA, DROP OFF AND LOAD, PROCEED INTO NYATHIKAZI ROAD. DROP OFF AND LOAD, PROCEED AND TURN LEFT INTO BUITEKANT STREET, DROP OFF AND LOAD, TURN LEFT INTO F WEST ROAD, DROP OFF AND LOAD, PROCEED STRAIGHT AND TURN LEFT INTO OLD OFFICE ROAD, AT 3 WAY STOP TURN LEFT INTO TOTAL GARAGE ROAD BLOCK F, PROCEED STRAIGHT BETWEEN BLOCK F AND H, PROCEED STRAIGHT PASS FALALA UNTIL ENGEN GARAGE, BLOCK CC. RETURN BACK LOADING AND OFFLOADING, TURN LEFT INTO VILAKAZI ROAD, PROCEED STRAIGHT AND TURN RIGHT INTO COLLEGE ROAD PROCEED STRAIGHT UNTIL TRANSFER, DROP OFF AND LOAD ALONG THE ROUTE.

7.1.1.1 RIET-GAT TAXI RANK (MABOPANE) (Origin), SOSHANGUVE BLOCK K, L AND M ENDING AT CIRCUIT OFFICE (Destination) - GPTSH(SOLLDTA)3501.A3(1001KJ10020X00056672)ALTERNATIVE:3 FROM RIETGAT MAIN TAXI RANK, LOAD, TURN RIGHT INTO BUITERKANT STREET, PROCEED AND TURN RIGHT INTO BLOCK K, DROP OFF AND LOAD, PROCEED STRAIGHT INTO BLOCK M, DROP OFF AND LOAD, PROCEED UNTIL SOSHANGUVE TSHWANE UNIVERSITY OF TECHNOLOGY, DROP OFF AND LOAD, TURN RIGHT INTO T.U.T ROAD, PROCEED UNTIL CIRCUIT OFFICE, DROP OFF AND LOAD.

RETURN:

FROM CIRUIT OFFICE, LOAD, PROCEED STRAIGHT UNTIL T.U.T MAIN GATE, DROP OFF AND LOAD, PROCEED AND TURN RIGHT INTO PHILLIP ROAD, TURN RIGHT INTO BLOCK V V, PROCEED WITHIN BLOCK V V, TURN RIGHT INTO PHILLIP ROAD, PROCEED UNTIL TRANSFER ROAD, DROP OFF AND LOAD, PROCEED STRAIGHT AND RETURN BACK TO RIERGAT MAIN TAXI RANK.

7.1.1.1 RIET-GAT TAXI RANK (MABOPANE) (Origin), SOSHANGUVE BLOCK K, L AND M ENDING AT CIRCUIT OFFICE (Destination) - GPTSH(SOLLDTA)3501.A4(1001KJ10020X00056674)ALTERNATIVE:A4 FROM RIETGAT MAIN TAXI RANK, LOAD, TURN RIGHT INTO BUITERKANT STREET, PROCEED AND TURN RIGHT UNTIL BLOCK K (POWER STATION) PROCEED WITHIN BLOCK K, PROCEED AND PASS MASHIGO FUNERAL UNDERTAKER, PROCEED TURN RIGHT AT KALALA SHOPPING CENTRE (HILTOP), PROCEED STRAIGHT UNTIL T.JUNCTION AND TURN LEFT INTO T.U.T ROAD, TURN RIGHT AND PROCEED TOWARDS T.U.T MAIN GATE, PROCEED AND TURN LEFT INTO PHILLIP ROAD, DROP OFF AND LOAD, TURN RIGHT INTO BLOCK V V, PROCEED WITHIN BLOCK V V, TURN RIGHT INTO PHILLIP ROAD, PROCEED UNTIL TRANSFER ROAD, DROP OFF AND LOAD,

PROCEED STRAIGHT AND RETURN BACK TO RIERGAT MAIN TAXI RANK.

7.1.1.1 RIET-GAT TAXI RANK (MABOPANE) (Origin), ROSSLYN MAIN TAXI RANK (Destination) -GPTSH(SOLLDTA)3502(1001KJ1001Q600056680)NO INFORMATION ON ARTA FORM FROM REITGAT MAIN TAXI RANK, LOAD, TURN RIGHT INTO BUITERKANT STREET, PROCEED AND PASS COMMISIONER STREET, TURN RIGHT INTO RUTH FIRST STREET, TURN LEFT INTO M17, TURN LEFT INTO M20 (HEBRON ROAD), PROCEED AND TURN RIGHT INTO M20 (ROSSLYN ROAD), TURN RIGHT INTO KITSHOFF STREET, DROP OFF ONLY, TURN LEFT INTO PIET RAUTERNBACH STREET, DROP OFF ONLY, TURN LEFT INTO R566, DROP OFF, TURN RIGHT INTO HARDIE MULLER STREET, DROP OFF, PROCEED AND TURN RIGHT INTO FRANCE DU TOIT STREET, DROP OFF, PROCEED UNTIL BMW FACTORY, DROP OFF, TURN RIGHT INTO COR DELFOS STREET, DROP OFF, TURN RIGHT INTO HENDRIC VAN ECK STREET, DROP OFF, PROCEED AND TURN RIGHT INTO ERNEST OPPENHEIMER STREET, DROP OFF, PROCEED AND TURN RIGHT INTO COR DROP OFF, PROCEED AND TURN RIGHT INTO M20 (ROSSLYN ROAD), PROCEED AND TURN RIGHT INTO PIET PRETORIUS STREET, DROP OFF, TURN RIGHT INTO M20 (ROSSLYN ROAD), PROCEED AND TURN RIGHT INTO PIET PRETORIUS STREET, PROCEED AND TURN RIGHT INTO ROSSLYN MAIN TAXI RANK, DROP OFF AND LOAD. RETURN FROM ROSSLYN MAIN TAXI RANK, TURN LEFT INTO PIET PRETORIUS STREET, TURN LEFT INTO M20

FROM ROSSLYN MAIN TAXI RANK, TURN LEFT INTO PIET PRETORIUS STREET, TURN LEFT INTO M20 ROSSLYN ROAD, PROCEED AND TURN LEFT M20 (HEBRON ROAD), TURN RIGHT INTO M17, PROCEED AND TURN RIGHT INTO RUTH FIRST ROAD, TURN LEFT INTO BUITEKANT STREET, PROCEED STRAIGHT TO RIETGAT MAIN TAXI RANK DROP OFF AND LOAD.

7.1.1.1 RIET-GAT TAXI RANK (MABOPANE) (Origin), AKASIA STATION MAIN TAXI RANK (Destination) -GPTSH(SOLLDTA)3503(1001KJ10020Y00056685)FROM RIETGAT MAIN TAXI RANK, LOAD, TURN RIGHT INTO BUITEKANT STREET, PROCEED AND PASS COMMISIONER STREET, TURN RIGHT INTO RUTH FIRST STREET, TURN LEFT INTO M17, TURN LEFT INTO M20 (HEBRON ROAD), PROCEED AND TURN RIGHT INTO M20 (ROSSLYN ROAD), TURN RIGHT INTO PIET PRETORIUS STREET, PROCEED AND TURN LEFT INTO DE-WAAL STREET, TURN RIGHT INTO DOREEN LAAN STREET, PROCEED AND TURN LEFT INTO FRED OTTO STREET, PROCEED AND ENTER AKASIA STATION MAIN TAXI RANK, DROP OFF AND LOAD.

RETURN USING SAME ROUTE

7.1.1.1 RIET-GAT TAXI RANK (MABOPANE) (Origin), PRETORIA BLOED STREET RETAIL PARK MAIN TAXI RANK (Destination) - GPTSH(SOLLDTA)3505(1001KJ1001MX00056687)FROM RIETGAT MAIN TAXI RANK, LOAD, TURN RIGHT INTO BUITERKANT STREET, PROCEED AND TURN LEFT INTO COMMISIONER STREET, PROCEED STRAIGHT INTO R80, PROCEED STRAIGHT AND TURN RIGHT INTO DF MALAN ROAD, TURN LEFT INTO BOOM STREET, OFFLOAD, TURN RIGH INTO SCHURBAT STREET, DROP OFF ONLY, TURN LEFT INTO VERMEULEN STREET, DROP OFF, TURN LEFT INTO VAN DER- WALT STREET, DROP OFF ONLY, TURN RIGHT INTO BOOM STREET, DROP OFF, TURN RIGHT INTO PRINSLO STREET, TURN RIGHT INTO BLOED STREET, PROCEED AND TURN RIGHT INTO BLOED STREET RETAIL PARK MAIN TAXI RANK. DROP OFF AND LOAD.

RETURN :

FROM BLOED MAIN TAXI RANK, LOAD, TURN RIGHT INTO BLOED STREET, TURN RIGHT INTO DF MALAN ROAD, TURN LEFT INTO R80, PROCEED STRAIGHT INTO COMMISSIONER STREET, PROCEED AND TURN RIGHT INTO BUITERKANT STREET, PROCEED AND TURN LEFT IINTO RIETGAT MAIN TAXI RANK. DROP OFF.

7.1.1.1 RIET-GAT TAXI RANK (MABOPANE) (Origin), PRETORIA BLOED STREET RETAIL PARK MAIN TAXI RANK (Destination) - GPTSH(SOLLDTA)3505.A1(1001KJ1001MX00056690)A1 ALTERNATIVE:A1 FROM RIETGAT MAIN TAXI RANK, LOAD, TURN RIGHT INTO BUITERKANT STREET, PROCEED AND TURN LEFT INTO COMMISIONER STREET, PROCEED STRAIGHT INTO R80, PROCEED STRAIGHT AND TURN RIGHT INTO DF

MALAN ROAD, TURN LEFT INTO BOOM STREET, OFFLOAD, TURN RIGHT INTO SCHUBARD STREET, OFFLOAD, TURN LEFT INTO VERMEULEN STREET, OFFLOAD, TURN LEFT INTO DU TOIT STREET, OFFLOAD, PROCEED AND TURN LEFT INTO BLOED STREET, OFFLOAD, PROCEED AND TURN RIGHT INTO BLOED STREET RETAIL PARK MAIN TAXI RANK, DROP OFF AND LOAD.

RETURN :

FROM BLOED MAIN TAXI RANK, LOAD, TURN RIGHT INTO BLOED STREET, TURN RIGHT INTO DF MALAN ROAD, TURN LEFT INTO R80, PROCEED STRAIGHT INTO COMMISSIONER STREET, PROCEED AND TURN RIGHT INTO BUITERKANT STREET, PROCEED AND TURN LEFT IINTO RIETGAT MAIN TAXI RANK. DROP OFF.

7.1.1.1 RIET-GAT TAXI RANK (MABOPANE) (Origin), WONDERPARK SHOPPING COMPLEX TAXI RANK (Destination) -GPTSH(SOLLDTA)3504(1001KJ1001UM00056697)FROM RIETGAT MAIN TAXI RANK, LOAD, TURN RIGHT INTO BUITEKANT STREET, PROCEED AND PASS COMMISIONER STREET, TURN RIGHT INTO RUTH FIRST STREET, TURN LEFT INTO M17, TURN LEFT INTO M20 (HEBRON ROAD), PROCEED AND TURN RIGHT INTO M20 (ROSSLYN ROAD), TURN RIGHT INTO PIET PRETORIUS STREET, PROCEED AND TURN LEFT INTO DE-WAAL STREET, TURN RIGHT INTO DOREEN LAAN STREEET, TURN LEFT INTO FIRST AVENUE, TURN RIGHT INTO REGINALD LAAN STREET, TURN LEFT INTO DALE LAAN, DROP OFF AND LOAD, PROCEED TO AKASIA MUNICIPALITY OFFICES, OFFLOAD AND LOAD, TURN RIGHT INTO HENDRICK STREET, TURN LEFT INTO WONDERPARK SHOPPING COMPLEX, OFFLOAD AND LOAD.

RETURN BACK USING THE SAME ROUTE.

7.1.1.1 RIET-GAT TAXI RANK (MABOPANE) (Origin), PRETORIA BLOED STREET RETAIL PARK MAIN TAXI RANK (Destination) - GPTSH(SOLLDTA)3505.A4(1001KJ1001MX00056702)ALTERNATIVE:A4 FROM RIETGAT MAIN TAXI RANK, LOAD, TURN RIGHT INTO BUITERKANT STREET, PROCEED AND TURN LEFT INTO COMMISIONER STREET, PROCEED STRAIGHT INTO R80, PROCEED AND TURN RIGHT INTO DF MALAN ROAD, TURN LEFT INTO BOOM STREET, OFFLOAD, PROCEED AND TURN RIGHT INTO PAUL KRUGER, OFFOAD, TURNLEFT INTO VERMEULIN STREET, OFFLOAD, TURN LEFT INTO VANDER WALT STREET, OFFLOAD, TURN RIGHT INTO BOOM STREET, OFFLOAD, TURN RIGHT INTO PRINSLO STREET, PROCEED AND TURN RIGHT INTO BLOED STREET RATEIL PARK MAIN TAXI RANK.

RETURN :

FROM BLOED MAIN TAXI RANK, LOAD, TURN RIGHT INTO BLOED STREET, TURN RIGHT INTO DF MALAN ROAD, TURN LEFT INTO R80, PROCEED STRAIGHT INTO COMMISSIONER STREET, PROCEED AND TURN RIGHT INTO BUITERKANT STREET, PROCEED AND TURN LEFT IINTO RIETGAT MAIN TAXI RANK. DROP OFF.

7.1.1.1 RIET-GAT TAXI RANK (MABOPANE) (Origin), PRETORIA BLOED STREET RETAIL PARK MAIN TAXI RANK (Destination) - GPTSH(SOLLDTA)3505.A5(1001KJ1001MX00056709)ALTERNATIVE :A5 FROM RIETGAT MAIN TAXI RANK, LOAD, TURN RIGHT INTO BUITERKANT STREET, PROCEED AND TURN LEFT INTO COMMISIONER STREET, PROCEED STRAIGHT INTO R80, PROCEED AND OFF-RAMP LEFT INTO BREMMER STREET, OFFLOAD, PROCEED AND TURN LEFT INTO MOOT STREET, OFFLOAD, TURN RIGHT INTO DF MALAN ROAD, OFFLOAD, PROCEED AND TURN LEFT INTO BOOM STREET, OFFLOAD, PROCEED AND TURN RIGHT INTO PRINSLO STREET, OFFLOAD, TURN RIGHT INTO BLOED STREET, PROCEED AND TURN RIGHT INTO BLOED STREET MAIN TAXI RANK.

RETURN :

FROM BLOED MAIN TAXI RANK, LOAD, TURN RIGHT INTO BLOED STREET, TURN RIGHT INTO DF MALAN ROAD, TURN LEFT INTO R80, PROCEED STRAIGHT INTO COMMISSIONER STREET, PROCEED AND TURN RIGHT INTO BUITERKANT STREET, PROCEED AND TURN LEFT IINTO RIETGAT MAIN TAXI RANK. DROP OFF.

7.1.1.2 RIET-GAT TAXI RANK (MABOPANE) (Origin), SOSHANGUVE BLOCK HH (Destination) -GPTSH(SOLLDTA)3510(1001KJ10021100056710)FROM RIETGAT MAIN TAXI RANK, LOAD, TURN LEFT INTO BUITEKANT STREET, PROCEED TO BLOCK IA TO FF, DROP OFF AND LOAD, PROCEED TO BLOCK LL AND GG, OFFLOAD AND LOAD, PROCEED TO BLOCK JJ AND HH, DROP OFF AND LOAD, TURN RIGHT INTO BLOCK HH, DROP OFF AND LOAD,

RETURN:

FROM SOSHANGUVE BLOCK HH, LOAD, PROCEED AND TURN LEFT INTO LERATO BOTTLE STORE ROAD, OFFLOAD AND LOAD, TURN LEFT INTO BUITEKANT STREET, LOAD AND OFFLOAD, PROCEED AND TURN RIGHT INTO RIETGAT MAIN TAXI RANK.

7.1.1.2 SOSHANGUVE RIETGAT MAIN TAXI RANK (Origin), SOSHANGUVE BLOCK F, G AND H. (TRANSFER) (Destination) - GPTSH(SOLLDTA)3501.A2(1001OK10020W00056711)ALTERNATIVE :

FROM REITGAT MAIN TAXI RANK, LOAD, TURN RIGHT INTO BUITEKANT STREET, TURN LEFT AT GARDEN CENTRE, PROCEED STRAIGHT AND TURN LEFT INTO TOTAL GARAGE ROAD, PROCEED AND TURN RIGHT INTO HALALA ROAD, TURN RIGHT INTO COLLEGE ROAD. PROCEED STRAIGHT UNTIL TRANSFER, DROP OFF AND LOAD ALONG THE ROUTE.

RETURN BACK THE SAME ROUTE TO RIETGAT MAIN TAXI RANK.

7.1.1.2 RIET-GAT TAXI RANK (MABOPANE) (Origin), PRETORIA BLOED STREET RETAIL PARK MAIN TAXI RANK (Destination) - GPTSH(SOLLDTA)3505.A2(1001KJ1001MX00056712)ALTERNATIVE: FROM RIETGAT MAIN TAXI RANK, LOAD, TURN RIGHT INTO BUITERKANT STREET, PROCEED AND TURN LEFT INTO COMMISIONER STREET, PROCEED STRAIGHT INTO R80, PROCEED STRAIGHT AND TURN RIGHT INTO DF MALAN, TURN LEFT INTO BOOM STREET, DROP OFF, TURN RIGH INTO SCHURBAT STREET, DROP OFF ONLY, TURN LEFT INTO VERMEULEN STREET, DROP OFF, PROCEED STRAIGHT AND TURN LEFT INTO BEATRIX STREET, DROP OFF, TURN RIGHT INTO DR SAVAGE ROAD, DROP OFF, PROCEED AND TURN RIGHT INTO BLOED STREET, DROP OFF, PROCEED AND TURN RIGHT INTO BLOED STREET MAIN TAXI RANK, DROP OFF AND LOAD.

RETURN :

FROM BLOED MAIN TAXI RANK, LOAD, TURN RIGHT INTO BLOED STREET, TURN RIGHT INTO DF MALAN ROAD, TURN LEFT INTO R80, PROCEED STRAIGHT INTO COMMISSIONER STREET, PROCEED AND TURN RIGHT INTO BUITERKANT STREET, PROCEED AND TURN LEFT IINTO RIETGAT MAIN TAXI RANK. DROP OFF.

7.1.1.2 RIET-GAT TAXI RANK (MABOPANE) (Origin), PRETORIA BLOED STREET RETAIL PARK MAIN TAXI RANK (Destination) - GPTSH(SOLLDTA)3505.A3(1001KJ1001MX00056713)ALTERNATIVE : FROM RIETGAT MAIN TAXI RANK, LOAD, TURN RIGHT INTO BUITERKANT STREET, PROCEED AND TURN LEFT INTO COMMISIONER STREET, PROCEED UNTIL R80, PROCEED STRAIGHT AND TURN RIGHT INTO DF MALAN ROAD, TURN LEFT INTO BOOM STREET, OFFLOAD, TURN RIGHT INTO SCHURBAT STREET, DROP OFF ONLY, TURN LEFT INTO VERMEULEN STREET, OFFLOAD, PROCEED AND TURN LEFT INTO BEATRIX STREET, OFFLOAD, PROCEED AND TURN LEFT INTO PROES STREET, OFFLOAD, TURN RIGHT INTO DU TOIT STREET, OFFLOAD, PROCEED STRAIGHT AND JOIN BLOED STREET, TURN RIGHT INTO BLOED STREET MAIN TAXI RANK. DROP OFF AND LOAD.

RETURN :

FROM BLOED MAIN TAXI RANK, LOAD, TURN RIGHT INTO BLOED STREET, TURN RIGHT INTO DF MALAN ROAD, TURN LEFT INTO R80, PROCEED STRAIGHT INTO COMMISSIONER STREET, PROCEED AND TURN RIGHT INTO BUITERKANT STREET, PROCEED AND TURN LEFT IINTO RIETGAT MAIN TAXI RANK. DROP OFF.

7.1.1.2 RIET-GAT TAXI RANK (MABOPANE) (Origin), PRETORIA BELLE OMBRE MAIN TAXI RANK (Destination) -GPTSH(SOLLDTA)3506(1001KJ1001R800056714)FROM RIETGAT MAIN TAXI RANK, LOAD, TURN RIGHT INTO BUITERKANT STREET, PROCEED AND TURN LEFT INTO COMMISIONER STREET, PROCEED STRAIGHT INTO R80, OFF RAMP AND TURN LEFT INTO BREMMER STREET, OFFLOAD, PROCEED AND TURN LEFT INTO MOOT STREET, OFFLOAD, TURN RIGHT INTO DF MALAN ROAD, OFFLOAD, PROCEED AND TURN LEFT INTO BOOM STREET, OFFLOAD, PROCEED AND TURN LEFT INTO PORTGITER STREET, OFFLOAD, PROCEED AND TURN RIGHT INTO BELLE OMBRE PLAZA MAIN TAXI RANK, DROP OFF AND LOAD.

RETURN :

FROM BELLE OMBRE PLAZA MAIN TAXI RANK, LOAD, PROCEED STRAIGHT INTO SCHUBARD STREET, TURN RIGHT INTO BLOED STREET, PROCEED AND TURN RIGHT INTO DF MALAN ROAD, PROCEED AND TURN LEFT INTO R80, PROCEED STRAIGHT INTO COMMISSIONER STREET, OFFLOAD, PROCEED AND TURN RIGHT INTO BUITERKANT STREET, OFFLOAD, PROCEED AND TURN LEFT INTO RIETGAT MAIN TAXI RANK.

7.1.1.2 RIET-GAT TAXI RANK (MABOPANE) (Origin), BELLE OMBRE STATION MAIN TAXI RANK (Destination) -GPTSH(SOLLDTA)3506.A1(1001KJ1001RA00056715)ALTERNATIVE: FROM RIETGAT MAIN TAXI RANK, LOAD, TURN RIGHT INTO BUITERKANT STREET, PROCEED AND TURN LEFT INTO COMMISIONER STREET, PROCEED STAIGHT INTO R80, OFF RAMP AND TURN LEFT INTO BREMMER STREET, OFFLOAD, PROCEED AND TURN LEFT INTO MOOT STREET, OFFLOAD, TURN RIGHT INTO DF MALAN ROAD, OFFLOAD, PROCEED AND TURN LEFT INTO BOOM STREET, OFFLOAD, PROCEED AND TURN LEFT INTO COWIE STREET, PROCEED AND TURN RIGHT INTO BELLE OMBRE STATION MAIN TAXI RANK, DROP OFF AND LOAD.

RETURN:

FROM BELLE OMBRE MAIN TAXI RANK, LOAD, TURN LEFT INTO COWIE STREET, TURN RIGHT INTO BLOED STREET, PROCEED AND TURN RIGHT INTO DF MALAN ROAD, TURN LEFT INTO MABOPANE HIGH-WAY (R80), PROCEED STAIGHT INTO COMMISIONER STREET, OFFLOAD, PROCEED AND TURN RIGHT INTO BUITERKANT STREET, OFFLOAD, PROCEED AND TURN LEFT INTO RIETGAT MAIN TAXI RANK, DROP OFF AND LOAD.

7.1.1.2 RIET-GAT TAXI RANK (MABOPANE) (Origin), PRETORIA BLOED STREET RETAIL PARK MAIN TAXI RANK (Destination) - GPTSH(SOLLDTA)3507(1001KJ1001MX00056716)FROM RIETGAT MAIN TAXI RANK, LOAD, TURN RIGHT INTO BUITERKANT STREET, PROCEEED AND TURN LEFT INTO COMMISIONER STREET, PROCEED STRAIGHT INTO R80, TURN LEFT INTO MOPANE ROAD, TURN RIGHT INTO SOUTPAN ROAD (M35), OFFLOAD, PROCEEED TO ONDERSTERPOORT HOSPITAL, OFFLOAD, TURN LEFT INTO R566, PROCEED AND TURN RIGHT INTO M1 SOUTH, PROCEED TO PRETORIA ROAD, DROP OFF AND LOAD, PROCEED AND TURN RIGHT INTO PAUL KRUGER STREET, OFFLOAD AND LOAD, TURN LEFT INTO BOOM STREET, OFFLOAD, TURN RIGHT INTO PRINSLOO STREET, OFFLOAD, TURN RIGHT INTO BLOED STREET, PROCEED AND TURN RIGHT INTO BLOED STREET MAIN TAXI RANK, DROP OFF AND LOAD.

RETURN:

FROM BLOED STREET MAIN TAXI RANK, LOAD, TURN RIGHT INTO BLOED STREET, TURN RIGHT INTO PAUL KRUGER STREET, PROCEED STRAIGHT INTO MANSFIELD ROAD OR PAULKRUGER STREET, OFFLOAD, PROCEED AND STRAIGHT INTO DF MALAN ROAD, TURN LEFT INTO R566, TURN RIGHT INTO M35 (SOUTPAN ROAD), OFFLOAD, TURN LEFT INTO MOPANE ROAD, OFFLOAD, TURN RIGHT INTO COMMISIONER STREET, OFFLOAD, PROCEED AND TURN RIGHT INTO BUITERKANT STREET, OFFLOAD, PROCEED AND TURN LEFT INTO RIETGAT MAIN TAXI RANK.

7.1.1.2 RIET-GAT TAXI RANK (MABOPANE) (Origin), PRETORIA BLOED STREET RETAIL PARK MAIN TAXI RANK (Destination) - GPTSH(SOLLDTA)3507.A1(1001KJ1001MX00056717)ALTERNATIVE: FROM RIETGAT MAIN TAXI RANK, LOAD, TURN RIGHT INTO BUITERKANT STREET, PROCEEED, TURN LEFT INTO COMMISIONER STREET, PROCEED STRAIGHT INTO R80, TURN LEFT INTO MOPANE ROAD, TURN RIGHT INTO SOUTPAN ROAD (M35), OFFLOAD, PROCEEED TO ONDERSTERPOORT HOSPITAL, OFFLOAD, TURN LEFT INTO R556, PROCEED AND TURN RIGHT INTO M1, PROCEED AND PASS PRETORIA ROAD, DROP OFF AND LOAD, PROCEED AND TURN RIGHT INTO PAUL KRUGER STREET, DROP OFF AND LOAD, PROCEED AND TURN LEFT INTO VERMEULIN STREET, OFFLOAD, TURN LEFT INTO VAN DER WALT STREET, OFFLOAD, TURN RIGHT INTO BOOM STREET, OFFLOAD, TURN RIGHT INTO PRINSLOO STREET, OFFLOAD, PROCEED AND TURN RIGHT INTO BLOED STREET RETAIL PARK MAIN TAXI RANK, DROP OFF AND LOAD.

RETURN:

FROM BLOED STREET MAIN TAXI RANK, LOAD, TURN RIGHT INTO BLOED STREET, TURN RIGHT INTO PAUL KRUGER STREET, PROCEED STRAIGHT INTO MANSFIELD ROAD OR PAUL KRUGER STREET, PROCEED STRAIGHT INTO DF MALAN ROAD, TURN LEFT INTO R566, TURN RIGHT INTO M35 SOUTPAN ROAD, OFFLOAD, TURN LEFT INTO MOPANE ROAD, OFFLOAD, TURN RIGHT INTO COMMISIONER STREET, OFFLOAD, PROCEED AND TURN RIGHT INTO BUITERKANT STREET OFFLOAD, PROCEED AND TURN LEFT INTO RIETGAT MAIN TAXI RANK.

ALTERNATIVE RETURN:

FROM BLOED STREET MAIN TAXI RANK, LOAD, TURN RIGHT INTO BLOED STREET, TURN RIGHT INTO PAUL KRUGER STREET, PROCEED STRAIGHT INTO MANSFIELD ROAD OR PAULKRUGER STREET, PROCEED STRAIGHT INTO DF MALAN ROAD, TURN LEFT INTO R566, PROCEED STRAIGHT AND TURN LEFT INTO R80, PROCEED STRAIGHT INTO COMMISINER STREET, OFFLOAD, TURN RIGHT INTO BUITERKANT STREET, OFFLOAD, PROCEED AND TURN LEFT INTO RIETGAT MAIN TAXI RANK.

7.1.1.2 RIET-GAT TAXI RANK (MABOPANE) (Origin), PRETORIA BLOED STREET RETAIL PARK MAIN TAXI RANK (Destination) - GPTSH(SOLLDTA)3507.A3(1001KJ1001MX00056719)ALTERNATIVE:

FROM RIETGAT MAIN TAXI RANK, LOAD, TURN RIGHT INTO BUITEKANT STREET, PROCEED AND TURN LEFT INTO RUTH FIRST ROAD, PROCEED TO BLOCK UU, WW, LKK, LOAD, PROCEED AND TURN LEFT INTO M20, LOAD, TURN RIGHT INTO BLOCK XX, LOAD, TURN RIGHT INTO THAPELO KHUNGWANA FUNERAL PARLOUR, LOAD, TURN RIGHT WITHIN BLOCK XX AND PROCEED TO WHITE HOUSE, LOAD, PROCEED TO BIG TIME CELL C, LOAD, TURN RIGHT INTO LETLAPENG PASSAGE, LOAD, TURN LEFT NEXT TO MASHIPISANE SHOP, LOAD, TURN RIGHT INTO UMPHOKO STREET, LAOD, TURN RIGHT INTO UMPHAFA STREET, LAOD, TURN LEFT INTO RETHUSASECHABA TUCK SHOP, LOAD, PROCEED TO THANDABANTU TUCK SHOP, LOAD, TURN AT PAULINE TACK SHOP, LOAD, TURN RIGHT INTO M20, TURN LEFT INTO R80, PROCEED AND TURN RIGHT INTO DF MALAN ROAD, TURN LEFT INTO BOOM STREET, OFFLOAD, TURN RIGHT INTO PRINSLOO STREET, OFFLOAD, TURN RIGHT INTO BLOED STREET, OFFLOAD, PROCEED AND TURN RIGHT INTO BLOED STREET MAIN TAXI RANK. OFFLOAD AND LOAD.

RETURN:

FROM BLOED STREET MAIN TAXI RANK, LOAD, TURN RIGHT INTO BLOED STREET, TURN RIGHT INTO DF MALAN ROAD, TURN LEFT INTO R80, PROCEED AND TURN LEFT INTO M20 (HEBRON ROAD), TURN LEFT INTO BLOCK XX, OFFLOAD, TURN RIGHT INTO THAPELO KHUNGWANA FUNERAL PARLOUR, OFFLOAD, TURN RIGHT AND PROCEED STRAIGHT TO WHITE HOUSE, OFFLOAD, PROCEED TO BIG TIME CELL C, OFFLOAD, TURN RIGHT AND TURN LEFT INTO LETLAPENG, OFFLOAD, TURN LEFT NEXT TO MASHIPISANE SHOP, OFFLOAD, TURN RIGHT INTO UMPHOKO STREET, OFFLOAD, TURN RIGHT INTO UMPHAFA STREET, OFFLOAD, TURN LEFT AND RIGHT INTO RETHUSASECHABA TUCK SHOP, OFFLOAD, PROCEED TO THANDABANTU TUCK SHOP OFFLOAD, MAKE A U-TURN TURN AT PAULINE TACK SHOP, TURN LEFT INTO M20, PROCEED AND TURN RIGHT

INTO BLCKS UU AND WW, PROCEED STRAIGHT INTO BUITEKANT STREET, PROCEED AND CROSS COMMISSIONER STREET, PROCEED AND TURN LEFT INTO RIETGAT MAIN TAXI RANK. OFFLOAD AND LOAD.

7.1.1.2 SOSHANGUVE RIETGAT MAIN TAXI RANK (Origin), SOSHANGUVE BLOCK NN (Destination) -GPTSH(SOLLDTA)3508(1001OK10020Z00056720)FROM SOSHANGUVE RIETGAT MAIN TAXI RANK, LOAD, TURN LEFT INTO BUITEKANT STREET, PROCEED AND TURN LEFT INTO MASHAMAITE ROAD, TURN RIGHT INTO BUS DEPOT ROAD, TURN LEFT INTO BLOCK NN, DROP OFF AND LOAD,

RETURN

FROM SOSHANGUVE BLOCK NN, LOAD, TURN RIGHT INTO LUCAS MANGOPE HIGH-WAY, DROP OFF AND LOAD, TURN RIGHT INTO BUITEKANT STREET, TURN RIGHT INTO SOSHANGUVE RIETGAT MAIN TAXI RANK.

7.1.1.3 SOSHANGUVE RIETGAT MAIN TAXI RANK (Origin), SOSHANGUVE APLA SECTION (Destination) -GPTSH(SOLLDTA)3509(10010K10021000056721)FROM RIETGAT MAIN TAXI RANK, LOAD, TURN LEFT INTO BUITEKANT STREET, PROCEED STRAIGHT TO BLOCK IA AND FF, DROP OFF AND LOAD, PROCEED TO BLOCK LL AND GG, DROP OFF AND LOAD, PROCEED TO BLOCK JJ AND HH, DROP OFF AND LOAD, TURN LEFT INTO BLOCK JJ, PROCEED STRAIGHT UNTIL SOSHANGUVE APLA SECTION, DROP OFF AND LOAD,

RETURN BACK USING THE SAME ROUTE

7.1.1.3 RIET-GAT TAXI RANK (MABOPANE) (Origin), SOSHANGUVE BLOCK F, G AND H. (TRANSFER) (Destination) -GPTSH(SOLLDTA)3511(1001KJ10020W00056722)3511 FROM REITGAT MAIN TAXI RANK, LOAD, TURN RIGHT INTO BUITERKANT STREET, DROP OFF AND LOAD, TURN LEFT INTO GARDEN CENTER ROAD, OFFLOAD AND LOAD, PROCEED BETWEEN BLOCK AA AND F, OFFLOAD AND LOAD, TURN LEFT INTO TOTAL GARAGE ROAD, OFFLOAD AND LOAD, TURN RIGHT INTO HALALA ROAD, DROP OFF AND LOAD, PROCEED AND TURN RIGHT INTO COLLEGE ROAD, PROCEED UNTIL TRANSFER, OFFLOAD AND LOAD.

RETURN BACK THE SAME ROUTE

7.1.1.3 RIET-GAT TAXI RANK (MABOPANE) (Origin), SOSHANGUVE BLOCK F, G AND H. (TRANSFER) (Destination) -GPTSH(SOLLDTA)3512(1001KJ10020W00056726)FROM SOSHANGUVE REITGAT MAIN TAXI RANK, LOAD, PROCEED STRAIGHT INTO CARAVAN ROAD, TURN LEFT INTO SOSHANGUVE BLOCK BB, PROCEED ACROSS FOURWAY STOP, PROCEED INTO BLOCK DD, OFFLOAD AND OFFLOAD, PROCEED AND MAKE A U-TURN AT CIRCLE, OFFLOAD AND LOAD.

RETURN USING SAME ROUTE:

3512.A1 ALTERNATIVE:A1

FROM SOSHANGUVE RIETGAT MAIN TAXI RANK, LOAD, PROCEED STRAIGHT INTO CARAVAN ROAD, OFFLOAD AND LOAD, TURN LEFT BETWEEN BLOCK BB AND DD, OFFLOAD AND LOAD, TURN RIGHT INTO BLOCK DD, OFFLOAD AND LOAD, PROCEED AND MAKE AU-TURN AT END OF ROAD CIRCLE, DROP OFF AND LOAD,

RETURN

FROM BLOCK DD END OF ROAD CIRCLE, PROCEED AND TURN RIGHT BETWEEN BLOCK DD AND BB, OFFLOAD AND LOAD, PROCEED AND TURN LEFT INTO MASHAMAITE GARAGE ROAD, OFFLOAD AND LOAD, PROCEED AND TURN LEFT INTO BUITERKANT STREET, PROCEED AND TURN RIGHT INTO RIETGAT MAIN TAXI RANK, OFFLOAD AND LOAD.

7.1.1.3 RIET-GAT TAXI RANK (MABOPANE) (Origin), SOSHANGUVE BLOCK P AND Y (Destination) -GPTSH(SOLLDTA)3513(1001KJ10021200056728)FROM SOSHANGUVE RETGAT MAIN TAXI RANK, LOAD, TURN LEFT INTO BUITEKANT STREET, PROCEED AND TURN RIGHT IN TO MASHAMAITE GARAGE ROAD, OFFLOAD AND LOAD, PROCEED AND TURN RIGHT INTO BLOCK SS, OFFLOAD AND LOAD, PROCEED STRAIGHT AND TURN LEFT INTO BLOCK P, OFFLOAD AND LOAD, PROCEED STRAIGHT INTO BLOCK Y, DROP OFF AND LOAD, TURN LEFT WITHIN BLOCK Y, OFFLOAD AND LOAD,

RETURN

FROM SOSHANGUVE BLOCK Y, LOAD, PROCEED INTO BLOCK P, TURN LEFT INTO MASHAMAITE ROAD, OFFLOAD AND LOAD, TURN LEFT INTO BUITERKANT STREET, OFFLOAD AND LOAD, PROCEED AND TURN RIGHT INTO RIETGAT MAIN TAXI RANK, DROP OFF AND LOAD.

7.1.1.3 RIET-GAT TAXI RANK (MABOPANE) (Origin), SOSHANGUVE BLOCK MM (Destination) -GPTSH(SOLLDTA)3514(1001KJ10021300056729)FROM SOSHANGUVE RETGAT MAIN TAXI RANK, LOAD, TURN LEFT INTO BUITEKANT STREET, PROCEED AND TURN RIGHT IN TO MASHAMAITE GARAGE ROAD, OFFLOAD AND LOAD, PROCEED AND TURN RIGHT INTO BLOCK SS, OFFLOAD AND LOAD, PROCEED STRAIGHT AND TURN LEFT INTO BLOCK P, OFFLOAD AND LOAD, PROCEED STRAIGHT INTO BLOCK Y, DROP OFF AND LOAD,

TURN LEFT WITHIN BLOCK Y, OFFLOAD AND LOAD, PROCEED STRAIGHT AND TURN LEFT AT INTERSECTION, TURN LEFT INTO BLOCK MM, DROP OFF AND LOAD WITHIN BLOCK MM.

RETURN USING SAME ROUTE (OFFLOAD AND LOAD ALL THE WAY)

- 7.1.1.3 RIET-GAT TAXI RANK (MABOPANE) (Origin), SOSHANGUVE BLOCK KK, R, S, X AND P (Destination) -GPTSH(SOLLDTA)3515(1001KJ10021400056731)FROM RIETGAT MAIN TAXI RANK, LOAD, PROCEED AND TURN LEFT INTO BUITEKANT STREET, TURN RIGHT INTO MASHAMAITE ROAD, PROCEED TO BLOCK KK, OFFLOAD AND LOAD, TURN LEFT INTO BLOCK KK, TURN LEFT INTO SOUTPAN ROAD, PROCEED AND TURN RIGHT BETWEEEN BLOCK S AND R, OFFLOAD AND LOAD, PROCEED AND TURN RIGHT BETWEEEN BLOCK R AND X, OFFLOAD AND LOAD, PROCEED AND TURN RIGHT BETWEEEN BLOCK R AND LOAD, PROCEED AND CROSS SOUTPAN ROAD, PROCEED STRAIGHT INTO MASHAMAITE ROAD, TURN LEFT INTO BUITEKANT STREET, OFFLOAD AND LOAD, PROCEED AND TURN RIGHT INTO MASHAMAITE ROAD, TURN LEFT INTO BUITEKANT STREET, OFFLOAD AND LOAD, PROCEED AND TURN RIGHT INTO RIETGAT MAIN TAXI RANK.
- 7.1.1.3 RIET-GAT TAXI RANK (MABOPANE) (Origin), SOSHANGUVE BLOCK X (Destination) -GPTSH(SOLLDTA)3516(1001KJ10021500056733)FROM RIETGAT MAIN TAXI RANK, LOAD, TURN LEFT INTO BUITEKANT STREET, TURN RIGHT INTO MASHAMAITE ROAD, OFFLOAD AND LOAD, PROCEED TO BLOCK KK, OFFLAOD AND LOAD, PROCEED AND TURN LEFT INTO M35, PROCEED AND TURN RIGHT BETWEEN BLOCK S AND R, PROCEED STRAIGHT AND ENTER SOSHANGUVE BLOLCK X, PROCEED AND CIRCULATE WITHIN BLOCK X, OFFLOAD AND LOAD,

RETURN WITH THE SAME ROUTE BACK TO RIETGAT TAXI RANK, OFFLOADING AND LOAD ALL THE WAY.

7.1.1.3 RIET-GAT TAXI RANK (MABOPANE) (Origin), SOSHANGUVE BLOCK S AND W (Destination) -GPTSH(SOLLDTA)3517(1001KJ10021600056734)FROM RIETGAT MAIN TAXI RANK, LOAD, PROCEED AND TURN LEFT INTO BUITEKANT STREET, TURN RIGHT INTO MASHAMAITE ROAD, PROCEED TO KK, OFFLOAD AND LOAD, PROCEED AND TURN LEFT INTO SOUTPAN ROAD (M35), OFFLOAD AND LOAD, TURN RIGHT AND PROCEED BETWEEN BLOCK S AND R, OFFLOAD AND LOAD, TURN LEFT BETWEEN BLOCK S AND W, PROCEED AND TURN RIGHT INTO BLOCK W, OFFLOAD AND LOAD,

RETURN

FROM SOSHANGUVE BLOCK S AND W, LOAD, PROCEED AND TURN RIGHT BETWEEN S AND R, OFFLOAD AND LOAD, PROCEED AND TURN LEFT INTO SOUTPAN ROAD, OFFLOAD AND LOAD, TURN RIGHT INTO MASHAMAITE ROAD, OFFLOAD AND LOAD, TURN RIGHT INTO BUITEKANT ROAD, OFFLOAD AND LOAD, PROCEED AND TURN RIGHT INTO RIETGAT MAIN TAXI RANK, OFFLOAD AND LOAD

7.1.1.3 RIET-GAT TAXI RANK (MABOPANE) (Origin), SOSHANGUVE BLOCK FF, GG AND PP (Destination) -GPTSH(SOLLDTA)3518(1001KJ10021700056735)FROM RIETGAT MAIN TAXI RANK, LOAD, PROCEED AND TURN LEFT INTO BUITEKANT STREET, PROCEED AND TURN RIGHT INTO MASHAMAITE STREET, OFFLOAD AND LOAD, TURN LEFT INTO BLOCK FF, OFFLOAD AND LOAD, PROCEED AND TURN LEFT BETWEEN BLOCK FF AND GG, OFFLOAD AND LAOD, TURN RIGHT INTO BLOCK GG, OFFLOAD AND LOAD, PROCEED AND TURN RIGHT MANGOPE HIGHWAY, PROCEED AND TURN LEFT BETWEEN BLOCK HH AND CHRIS- HANI, OFFLOAD AND LOAD, PROCEED AND TURN RIGHT INTO BLOCK PP, OFFLOAD AND LOAD,

RETURN

FROM SOSHANGUVE CHRIS HANI (BLOCK PP), LOAD, PROCEED TO BLOCK HH, OFFLOAD AND LOAD, TURN LEFT BETWEEN BLOCK HH AND JJ, OFFLOAD AND LOAD, PROCEED STRAIGHT INTO BUITEKANT STREET, OFFLOAD AND LOAD, PROCEED AND TURN RIGHT INTO RIETGAT MAIN TAXI RANK, OFFLOAD AND LOAD.

7.1.1.3 RIET-GAT TAXI RANK (MABOPANE) (Origin), SOSHANGUVE BLOCK T AND V (Destination) -GPTSH(SOLLDTA)3519(1001KJ10021800056736)FROM RIETGAT MAIN TAXI RANK, LOAD, PROCEED AND TURN LEFT INTO BUITEKANT STREET, PROCEED AND TURN RIGHT INTO MASHAMAITE STREET, PROCEED AND TURN LEFT INTO SOUTPAN ROAD, PROCEED STRAIGHT UNTIL STOOTSKOOL, OFFLOAD AND LOAD, TURN RIGHT INTO HAMMANSKRAAL ROAD, TURN LEFT INTO BLOCK T, OFFLOAD AND LOAD, PROCEED AND TURN RIGHT INTO BLOCK V, OFFLOAD AND LOAD,

RETURN

FROM SOSHANGUVE BLOCK V, PROCEED AND TURN RIGHT INTO HAMMANSKRAAL ROAD, PROCEED AND TURN LEFT INTO BLOCKS W, R, X, Y, P, S, MM, OFFLOAD AND LOD, TURN RIGHT INTO SOUTPAN ROAD, TURN LEFT INTO MASHAMAITE ROAD, PROCEED STRAIGHT AND TURN RIGHT INTO RIETGAT MAIN TAXI RANK, OFFLOAD AND LOAD, ALL THE WAY.

7.1.1.4 RIET-GAT TAXI RANK (MABOPANE) (Origin), SOSHANGUVE BLOCK T AND V (Destination) -GPTSH(SOLLDTA)3520(1001KJ10021800056737)FROM RIETGAT MAIN TAXI RANK, LOAD, TURN LEFT INTO

BUITEKANT STREET, PROCEED AND TURN RIGHT INTO MASHAMAITE ROAD, PROCEED STRAIGHT UNTIL BLOCK DD CROSSROAD, TURN LEFT INTO BLOCK FF OUTLINE, PROCEED AND TURN RIGHT INTO HAMMANSKRAL ROAD, PROCEED AND TURN LEFT INTO BLOCK T, OFFLOAD AND LOAD, PROCEED AND TURN RIGHT INTO BLOCK V, PROCEED AND TURN RIGHT INTO HAMMANSKRAAL ROAD,

RETURN

ROM SOSHANGUVE BLOCK V, PROCEED AND TURN RIGHT INTO HAMMANSKRAAL ROAD, PROCEED AND TURN LEFT INTO BLOCKS W, R, X, Y, P, S , MM, OFFLOAD AND LOD, TURN RIGHT INTO SOUTPAN ROAD, TURN LEFT INTO MASHAMAITE ROAD, PROCEED STRAIGHT AND TURN RIGHT INTO RIETGAT MAIN TAXI RANK, OFFLOAD AND LOAD, ALL THE WAY.

- 7.1.1.4 RIET-GAT TAXI RANK (MABOPANE) (Origin), SOUTPAN TEMPORARY ALLOCATED TAXI RANK (Destination) -GPTSH(SOLLDTA)3521(1001KJ10021900056738)FROM RIETGAT MAIN TAXI RANK, LOAD, PROCEED AND TURN LEFT INTO BUITEKANT STREET, PROCEED AND TURN RIGHT INTO MASHAMAITE ROAD, PROCEED STRAIGHT UNTIL BLOCK DD CROSSROAD, TURN LEFT INTO BLOCK FF OUTLINE, PROCEED AND TURN RIGHT INTO HAMMANSKRAL ROAD, TURN LEFT INTO M35, PROCEED STRAIGHT UNTIL SOUTPAN TRADING STORE, OFFLOAD AND LOAD, TURN RIGHT INTO SOSHANGUVE SOUTPAN SECTION, PROCEED TO SOUTPAN TEMPORARY ALLOCATED TAXI RANK, DROP OFF AND LOAD. RETURN USING SAME ROUTE:
- 7.1.1.4 RIET-GAT TAXI RANK (MABOPANE) (Origin), GA-RANKUWA MAIN TAXI RANK (Destination) -GPTSH(SOLLDTA)3522(1001KJ10021A00056739)FROM RIETGAT MAIN TAXI RANK, LOAD, TURN RIGHT INTO BUITERKANT STREET, PROCEED AND TURN RIGHT INTO COMMISIONER STREET, PROCEED UNTIL WALTER GARAGE, TURN LEFT BETWEEN BLOCK A AND B, DROP OFF ONLY, PROCEED INTO GARANKUWA ZONE 16, PROCEED TO RAMOGODU SECTION, OFFLOAD, TURN LEFT INTO TAILUS STATION, OFFLOAD, PROCEED AND TURN RIGHT INTO HOSPITAL ROAD, OFFLOAD, PROCEED AND TURN LEFT INTO GEORGE MOKHARI HOSPITAL MAIN TAXI RANK, DROP OFF AND LOAD.

RETURN BACK THE SAME ROUTE.

- 7.1.1.4 RIET-GAT TAXI RANK (MABOPANE) (Origin), GA-RANKUWA GEORGE MUKHARI HOSPITAL TAXI RANK (Destination) - GPTSH(SOLLDTA)3522.A1(1001KJ1001ON00056740)ALTERNATIVE: FROM RIETGAT MAIN TAXI RANK, LOAD, TURN RIGHT INTO BUITERKANT STREET, PROCEED AND TURN RIGHT INTO COMMISIONER STREET, PROCEED UNTIL WALTER GARAGE, TURN LEFT BETWEEN BLOCK A AND B, PROCEED UNTIL OLD BUS TERMINUS, TURN LEFT AND PROCEED AND PROCEED AND TURN RIGHT INTO LOVEDAY STREET AT TRAFFIC CIRCLE, TURN LEFT INTO MORULA SUN ROAD, PROCEED TO HEBRON ROAD, DROP OFF ONLY, PROCEED AND TURN LEFT INTO OK SHOPPING CENTRE, DROP OFF ONLY, PROCEED STRAIGHT AND JOIN GEORGE MOKHARI ROAD, PROCEED STRAIGHT AND TURN LEFT INTO GEORGE MOKHARI HOSPITAL MAIN TAXI RANK. DROP OFF AND LOAD, RETURN BACK USING SAME ROUTE.
- 7.1.1.4 RIET-GAT TAXI RANK (MABOPANE) (Origin), Ga-Rankuwa Hospital (Ga-Rankuwa) (Destination) -GPTSH(SOLLDTA)3522.A2(1001KJ1000MP00056741)ALTERNATIVE: FROM REITGAT MAIN TAXI RANK, LOAD, TURN RIGHT INTO BUITERKANT STREET, TURN RIGHT INTO RUTH FIRST ROAD, TURN LEFT INTO M17, PROCEED STRAIGHT AND TURN RIGHT INTO GEORGE MOKHARI ROAD, PROCEED AND TURN RIGHT INTO GEORGE MOKHARI MAIN TAXI RANK ENTER MAIN TAXI RANK, DROP OFF AND LOAD,

RETURN BACK USING THE SAME ROUTE.

7.1.1.4 RIET-GAT TAXI RANK (MABOPANE) (Origin), SOSHANGUVE EXTENSION 10 (Destination) -GPTSH(SOLLDTA)3523(1001KJ10021B00056742)FROM REITGAT MAIN TAXI RANK, LOAD, TURN RIGHT INTO BUITEKANT STREET, TURN RIGHT INTO RUTH FIRST ROAD, TURN LEFT INTO M17, TURN LEFT INTO BLOCK TT SHOPPING COMPLEX, PROCEED TO REFITLHILEPELE PRIMARY SCHOOL, OFFLOAD AND LOAD, TURN RIGHT INTO COLLEN TAVERN, OFFLOAD AND LOAD, TURN LEFT INTO MADIBA PRIMARY SCHOOL, OFFLOAD AND LOAD, PROCEED AND PASS DITAUNG SECTION NEXT TO ZCC CHURCH, TURN RIGHT INTO EXTENTION 3, OFFLOAD AND LOAD, PROCEED STRAIGHT UNTIL M20 CROSS ROAD, TURN RIGHT INTO KOPANONG RAILWAY STATION, DROP OFF AND LOAD, TURN RIGHT INTO SOSHANGUVE EXTENTION 4, DROP OFF AND LOAD, PROCEED TO PHOMOLONG STATION, OFFLOAD AND LOAD, TURN LEFT INTO M20, PROCEED UNTIL SOSHANGUVE EXTENTION 5, DROP OFF AND LOAD, TURN LEFT INTO SOSHANGUVE EXTENTION 9, DROP OFF AND LOAD, TURN RIGHT INTO EXTENTION 10, DROP OFF AND LOAD, PROCEED STRAIGHT AND PASS TUMISANG DAY CARE CENTRE, PROCEED TO BOIPELO DAY CARE CENTRE, DROP OFF AND LOAD, PROCEED TO KGETHEGO DAY CARE CENTRE, DROP OFF AND LOAD, PROCEED TO AYANDA PRIMARY SCHOOL OFFLOAD AND LOAD, PROCEED TO NEW SOUTH AFRICA HARDWARE, OFFLOAD AND LOAD, TURN LEFT INTO SOSHANGUVE EXTENTION 2. OFFLOAD AND LOAD. PROCEED AND TURN RIGHT INTO ITUMELENG PRIMARY SCHOOL ROAD, DROP OFF AND LOAD, TURN LEFT INTO SEKHIKHUNI STREET, PROCEED STRAIGHT AND JOIN M17, DROP OFF AND LOAD,

RETURN BACK THE SAME ROUTE

7.1.1.4 SOSHANGUVE RIETGAT MAIN TAXI RANK (Origin), SOSHANGUVE BLOCK F, G AND H. (TRANSFER) (Destination) -GPTSH(SOLLDTA)3501(1001OK10020W00056661)FROM RIETGAT MAIN TAXI RANK, LOAD, TURN RIGHT INTO BUITEKANT STREET, TURN LEFT INTO F WEST ROUTE, PROCEED STRAIGHT, TURN LEFT INTO OLD OFFICE ROAD, AT 3 WAY STOP TURN LEFT INTO TOTAL GARAGE ROAD BLOCK F, PROCEED STRAIGHT BETWEEN BLOCK F AND H, PROCEED STRAIGHT PASS FALALA UNTIL ENGEN GARAGE, BLOCK CC. RETURN BACK LOADING AND OFFLOADING, TURN LEFT INTO VILAKAZI ROAD, PROCEED STRAIGHT AND TURN RIGHT INTO COLLEGE ROAD PROCEED STRAIGHT UNTIL TRANSFER, DROP OFF AND LOAD ALONG THE ROUTE.

RETURN BACK THE SAME ROUTE TO RIETGAT MAIN TAXI RANK.

1) AOGPGP0127155 2) PM NKWE 7308165717083 4	3) 533 HARRY GWALA AVE, BLOCK A MANDELA VILLAGE, HAMMANSKRAAL, 0001 KENTUCKY UNITED TAXI ASSOCIATION
4) not available New OL6)	5) 1 x 15 (Seating) Gazette Number: GPGTSHW914 (17 Jul 2019)

- 7.1.) Proposed List of Routes
- 7.1.1.) Minibus taxi-type service
- 7.1.1.1. DIEPSLOOT MAIN TAXI RANK (Origin), HAMMANSKRAAL/KOPANONG MAIN TAXI RANK (Destination) -GPCOJ(KUTA)7602(1001RE1001Q010120782)FROM DIEPSLOOT TAXI RANK LOAD, TURN RIGHT INTO R511 PROCEED AND JOIN WILLIAM NICOL DRIVE, TURN RIGHT INTO JAN SMUTS AVENUE, TURN RIGHT INTO RANDBURG MALL TAXI RANK LOAD, TURN LEFT INTO JAN SMUTS AVENUE, TURN LEFT INTO WILLIAHM NICOL DRIVE PROCEED AND JOIN R511, TURN RIGHT INTO R28 KRUGERSDORP HIGHWAY PROCEED STRAIGHT AND JOIN N1 NORTH PROCEED AND TURN LEFT INTO DOUGLAS RENDS STREET ALONG THE ROUTE DROP OFF, PROCEED STRAIGHT INTO HAMMANSKRAAL KOPANG TAXI RANK DROP OFF AND LOAD, RETURN BACK THE SAME ROUTE TO DIEPSLOOT TAXI RANK.
- 7.1.1.2. JOHANNESBURG PARK CITY MAIN TAXI RANK (Origin), HAMMANSKRAAL/KOPANONG MAIN TAXI RANK (Destination) GPCOJ(KUTA)7601(1001S01001Q010120783)FROM JOHANNESBURG PARK CITY TAXI RANK LOAD, TURN RIGHT INTO WANDERERS, TURN RIGHT INTO DE VILLIERS STREET, TURN RIGHT INTO RISSIK STREET, PROCEED AND TURN RIGHT INTO SMITH STREET, TURN LEFT INTO KLEIN STREET, PROCEED AND JOIN CLAREDON STREET, TURN LEFT INTO JOE SLOVO DRIVE, PROCEED AND JOIN BEN SCHOEMAN M1 PROCEED TURN RIGHT INTO CORLETT DRIVE, TURN LEFT INTO LOUIS BOTH AVENUE, TURN RIGHT INTO WATT STREET, PROCEED STRAIGHT INTO ALEXANDRA PAN AFRICA TAXI RANK LOAD, TURN LEFT INTO 1ST AVENUE, TURN RIGHT INTO OLD PRETORIA ROAD PROCEED STRAIGHT AND TURN LEFT INTO MALBORO DRIVE, TURN RIGHT INTO BEN SCHOEMAN M1 NORTH, PROCEED AND TURN RIGHT INTO MALBORO DRIVE, TURN RIGHT INTO BEN SCHOEMAN M1 NORTH, PROCEED AND TURN RIGHT INTO ALLANDALE ROAD PROCEED AND TURN LEFT INTO BOULDESS TAXI RANK LOAD, RETURN BACK TO MARKET STREET, TURN RIGHT INTO BOULDESS TAXI RANK LOAD, RETURN BACK TO MARKET STREET, TURN RIGHT INTO DOUGLAS RENDS STREET ALONG THE ROUTE DROP OFF, PROCEED STRAIGHT AND TURN LEFT INTO HAMMANSKRAAL KOPANONG TAXI RANK DROP OFF AND LOAD, RETURN BACK THE SAME ROUTE TO JOHANNESBURG PARK CITY TAXI RANK.
- 7.1.1.3. JOHANNESBURG PARK CITY MAIN TAXI RANK (Origin), HAMMANSKRAAL/KOPANONG MAIN TAXI RANK (Destination) - GPCOJ(KUTA)7601.A1(1001S01001Q010120784)FROM JOHNNESBURG PARK CITY TAXI RAN LOAD, TURN RIGHT INTO WANDERERS, TURN RIGHT INTO DE VILLIERS STREET, TURN RIGHT INTO RISSIK STREET, PROCEED AND TURN RIGHT INTO SMITH STREET, PROCEED AND JOIN SARATOGA AVENUE, PROCEED AND JOIN CHARLETON TERRACE AVENUE, PROCEED AND JOIN BETRAM ROAD, PROCEED AND TURN LEFT INTO BEZUIDENHOUT STREET, TURN LEFT INTO KICHENER ROAD, PROCEED AND JOIN BROADWAY AVENUE, PROCEED AND JOIN R22, PROCEED AND JOIN R24, PROCEED AND JOIN R21 PROCEED STRAIGHT AND TURN LEFT INTO OLIFANTSFONTEIN ROAD, TURN LEFT INTO PRETORIA TURN RIGHT INTO OAKMOOR EAST TAXI RANK LOAD, RETURN BACK TO R21 PROCEED STRAIGHT AND TURN RIGHT INTO N1 PROCEED STRAIGHT AND TURN LEFT INTO DOUGLAS RENDS STREET ALONG THE ROUTE DROP OFF, PROCEED STRAIGHT INTO HAMMANSKRAAL KOPANONG TAXI RANK DROP OFF AND LOAD, RETURN BACK THE SAME ROUTE TO JOHANNESBURG PARK CITY TAXI RANK.

1) AOGPGP0127175 2) KHELINAH VIRGINIA TIBANE

3) UNIT 7690 EXT 3, SOSHANGUVE, TSHWANE, 0152

5	8012121397084	SOSHANGUVE LOCAL & LONG DISTANCE TAXI ASSOCIATION
not available	New OL	5) 1 x 15 (Seating)
6)		Gazette Number: GPGTSHW914 (17 Jul 2019)

7.1.) Proposed List of Routes

- 7.1.1.) Minibus taxi-type service
- 7.1.1.1. RIET-GAT TAXI RANK (MABOPANE) (Origin), SOSHANGUVE EXTENSION 10 (Destination) -
- GPTSH(SOLLDTA)3523(1001KJ10021B00056742)FROM REITGAT MAIN TAXI RANK, LOAD, TURN RIGHT INTO BUITEKANT STREET, TURN RIGHT INTO RUTH FIRST ROAD, TURN LEFT INTO M17, TURN LEFT INTO BLOCK TT SHOPPING COMPLEX, PROCEED TO REFITLHILEPELE PRIMARY SCHOOL, OFFLOAD AND LOAD, TURN RIGHT INTO COLLEN TAVERN, OFFLOAD AND LOAD, TURN LEFT INTO MADIBA PRIMARY SCHOOL, OFFLOAD AND LOAD, PROCEED AND PASS DITAUNG SECTION NEXT TO ZCC CHURCH, TURN RIGHT INTO EXTENTION 3, OFFLOAD AND LOAD, PROCEED STRAIGHT UNTIL M20 CROSS ROAD, TURN RIGHT INTO KOPANONG RAILWAY STATION, DROP OFF AND LOAD, TURN RIGHT INTO SOSHANGUVE EXTENTION 4, DROP OFF AND LOAD, PROCEED TO PHOMOLONG STATION, OFFLOAD AND LOAD, TURN LEFT INTO M20, PROCEED UNTIL SOSHANGUVE EXTENTION 5, DROP OFF AND LOAD, TURN LEFT INTO SOSHANGUVE EXTENTION 9, DROP OFF AND LOAD, TURN RIGHT INTO EXTENTION 10, DROP OFF AND LOAD, PROCEED STRAIGHT AND PASS TUMISANG DAY CARE CENTRE, PROCEED TO BOIPELO DAY CARE CENTRE, DROP OFF AND LOAD, PROCEED TO KGETHEGO DAY CARE CENTRE, DROP OFF AND LOAD, PROCEED TO AYANDA PRIMARY SCHOOL, OFFLOAD AND LOAD. PROCEED TO NEW SOUTH AFRICA HARDWARE. OFFLOAD AND LOAD. TURN LEFT INTO SOSHANGUVE EXTENTION 2, OFFLOAD AND LOAD, PROCEED AND TURN RIGHT INTO ITUMELENG PRIMARY SCHOOL ROAD, DROP OFF AND LOAD, TURN LEFT INTO SEKHIKHUNI STREET, PROCEED STRAIGHT AND JOIN M17, DROP OFF AND LOAD,

RETURN BACK THE SAME ROUTE

7.1.1.2. SOSHANGUVE RIETGAT MAIN TAXI RANK (Origin), SOSHANGUVE BLOCK F, G AND H. (TRANSFER) (Destination) -GPTSH(SOLLDTA)3501(1001OK10020W00056661)FROM RIETGAT MAIN TAXI RANK, LOAD, TURN RIGHT INTO BUITEKANT STREET, TURN LEFT INTO F WEST ROUTE, PROCEED STRAIGHT, TURN LEFT INTO OLD OFFICE ROAD, AT 3 WAY STOP TURN LEFT INTO TOTAL GARAGE ROAD BLOCK F, PROCEED STRAIGHT BETWEEN BLOCK F AND H, PROCEED STRAIGHT PASS FALALA UNTIL ENGEN GARAGE, BLOCK CC. RETURN BACK LOADING AND OFFLOADING, TURN LEFT INTO VILAKAZI ROAD, PROCEED STRAIGHT AND TURN RIGHT INTO COLLEGE ROAD PROCEED STRAIGHT UNTIL TRANSFER, DROP OFF AND LOAD ALONG THE ROUTE.

RETURN BACK THE SAME ROUTE TO RIETGAT MAIN TAXI RANK.

7.1.1.3. SOSHANGUVE RIETGAT MAIN TAXI RANK (Origin), SOSHANGUVE BLOCK F, G AND H. (TRANSFER) (Destination) -GPTSH(SOLLDTA)3501.A1(1001OK10020W00056663)ALTERNATIVE :A1

FROM RIETGAT MAIN TAXI RANK, LOAD, PROCEED STRAIGHT INTO CARAVAN ROAD, TURN RIGHT INTO BLOCK AA, DROP OFF AND LOAD, PROCEED INTO NYATHIKAZI ROAD. DROP OFF AND LOAD, PROCEED AND TURN LEFT INTO BUITEKANT STREET, DROP OFF AND LOAD, TURN LEFT INTO F WEST ROAD, DROP OFF AND LOAD. PROCEED STRAIGHT AND TURN LEFT INTO OLD OFFICE ROAD, AT 3 WAY STOP TURN LEFT INTO TOTAL GARAGE ROAD BLOCK F, PROCEED STRAIGHT BETWEEN BLOCK F AND H, PROCEED STRAIGHT PASS FALALA UNTIL ENGEN GARAGE, BLOCK CC. RETURN BACK LOADING AND OFFLOADING, TURN LEFT INTO VILAKAZI ROAD, PROCEED STRAIGHT AND TURN RIGHT INTO COLLEGE ROAD PROCEED STRAIGHT UNTIL TRANSFER, DROP OFF AND LOAD ALONG THE ROUTE.

7.1.1.4. RIET-GAT TAXI RANK (MABOPANE) (Origin), GA-RANKUWA GEORGE MUKHARI HOSPITAL TAXI RANK (Destination) - GPTSH(SOLLDTA)3522.A1(1001KJ1001ON00056740)ALTERNATIVE: FROM RIETGAT MAIN TAXI RANK, LOAD, TURN RIGHT INTO BUITERKANT STREET, PROCEED AND TURN RIGHT INTO COMMISIONER STREET, PROCEED UNTIL WALTER GARAGE, TURN LEFT BETWEEN BLOCK A AND B, PROCEED UNTIL OLD BUS TERMINUS, TURN LEFT AND PROCEED AND PROCEED AND TURN RIGHT INTO LOVEDAY STREET AT TRAFFIC CIRCLE, TURN LEFT INTO MORULA SUN ROAD, PROCEED TO HEBRON ROAD, DROP OFF ONLY, PROCEED AND TURN LEFT INTO OK SHOPPING CENTRE, DROP OFF ONLY, PROCEED STRAIGHT AND JOIN GEORGE MOKHARI ROAD, PROCEED STRAIGHT AND TURN LEFT INTO GEORGE MOKHARI HOSPITAL MAIN TAXI RANK. DROP OFF AND LOAD. RETURN BACK USING SAME ROUTE.

7.1.1.5. RIET-GAT TAXI RANK (MABOPANE) (Origin), Ga-Rankuwa Hospital (Ga-Rankuwa) (Destination) -GPTSH(SOLLDTA)3522.A2(1001KJ1000MP00056741)ALTERNATIVE: FROM REITGAT MAIN TAXI RANK, LOAD, TURN RIGHT INTO BUITERKANT STREET, TURN RIGHT INTO RUTH FIRST ROAD. TURN LEFT INTO M17. PROCEED STRAIGHT AND TURN RIGHT INTO GEORGE MOKHARI ROAD. PROCEED AND TURN RIGHT INTO GEORGE MOKHARI MAIN TAXI RANK ENTER MAIN TAXI RANK, DROP OFF AND LOAD.

RETURN BACK USING THE SAME ROUTE.

- 7.1.1.6. RIET-GAT TAXI RANK (MABOPANE) (Origin), SOUTPAN TEMPORARY ALLOCATED TAXI RANK (Destination) -GPTSH(SOLLDTA)3521(1001KJ10021900056738)FROM RIETGAT MAIN TAXI RANK, LOAD, PROCEED AND TURN LEFT INTO BUITEKANT STREET, PROCEED AND TURN RIGHT INTO MASHAMAITE ROAD, PROCEED STRAIGHT UNTIL BLOCK DD CROSSROAD, TURN LEFT INTO BLOCK FF OUTLINE, PROCEED AND TURN RIGHT INTO HAMMANSKRAL ROAD, TURN LEFT INTO M35, PROCEED STRAIGHT UNTIL SOUTPAN TRADING STORE, OFFLOAD AND LOAD, TURN RIGHT INTO SOSHANGUVE SOUTPAN SECTION, PROCEED TO SOUTPAN TEMPORARY ALLOCATED TAXI RANK, DROP OFF AND LOAD. RETURN USING SAME ROUTE:
- 7.1.1.7. RIET-GAT TAXI RANK (MABOPANE) (Origin), GA-RANKUWA MAIN TAXI RANK (Destination) -GPTSH(SOLLDTA)3522(1001KJ10021A00056739)FROM RIETGAT MAIN TAXI RANK, LOAD, TURN RIGHT INTO BUITERKANT STREET, PROCEED AND TURN RIGHT INTO COMMISIONER STREET, PROCEED UNTIL WALTER GARAGE, TURN LEFT BETWEEN BLOCK A AND B, DROP OFF ONLY, PROCEED INTO GARANKUWA ZONE 16, PROCEED TO RAMOGODU SECTION, OFFLOAD, TURN LEFT INTO TAILUS STATION, OFFLOAD, PROCEED AND TURN RIGHT INTO HOSPITAL ROAD, OFFLOAD, PROCEED AND TURN LEFT INTO GEORGE MOKHARI HOSPITAL MAIN TAXI RANK, DROP OFF AND LOAD.

RETURN BACK THE SAME ROUTE.

7.1.1.8. RIET-GAT TAXI RANK (MABOPANE) (Origin), SOSHANGUVE BLOCK T AND V (Destination) -GPTSH(SOLLDTA)3519(1001KJ10021800056736)FROM RIETGAT MAIN TAXI RANK, LOAD, PROCEED AND TURN LEFT INTO BUITEKANT STREET, PROCEED AND TURN RIGHT INTO MASHAMAITE STREET, PROCEED AND TURN LEFT INTO SOUTPAN ROAD, PROCEED STRAIGHT UNTIL STOOTSKOOL, OFFLOAD AND LOAD, TURN RIGHT INTO HAMMANSKRAAL ROAD, TURN LEFT INTO BLOCK T, OFFLOAD AND LOAD, PROCEED AND TURN RIGHT INTO BLOCK V, OFFLOAD AND LOAD,

RETURN

FROM SOSHANGUVE BLOCK V, PROCEED AND TURN RIGHT INTO HAMMANSKRAAL ROAD, PROCEED AND TURN LEFT INTO BLOCKS W, R, X, Y, P, S, MM, OFFLOAD AND LOD, TURN RIGHT INTO SOUTPAN ROAD, TURN LEFT INTO MASHAMAITE ROAD, PROCEED STRAIGHT AND TURN RIGHT INTO RIETGAT MAIN TAXI RANK, OFFLOAD AND LOAD, ALL THE WAY.

7.1.1.9. RIET-GAT TAXI RANK (MABOPANE) (Origin), SOSHANGUVE BLOCK T AND V (Destination) -GPTSH(SOLLDTA)3520(1001KJ10021800056737)FROM RIETGAT MAIN TAXI RANK, LOAD, TURN LEFT INTO BUITEKANT STREET, PROCEED AND TURN RIGHT INTO MASHAMAITE ROAD, PROCEED STRAIGHT UNTIL BLOCK DD CROSSROAD, TURN LEFT INTO BLOCK FF OUTLINE, PROCEED AND TURN RIGHT INTO HAMMANSKRAL ROAD, PROCEED AND TURN LEFT INTO BLOCK T, OFFLOAD AND LOAD, PROCEED AND TURN RIGHT INTO BLOCK V, PROCEED AND TURN RIGHT INTO HAMMANSKRAAL ROAD,

RETURN

ROM SOSHANGUVE BLOCK V, PROCEED AND TURN RIGHT INTO HAMMANSKRAAL ROAD, PROCEED AND TURN LEFT INTO BLOCKS W, R, X, Y, P, S, MM, OFFLOAD AND LOD, TURN RIGHT INTO SOUTPAN ROAD, TURN LEFT INTO MASHAMAITE ROAD, PROCEED STRAIGHT AND TURN RIGHT INTO RIETGAT MAIN TAXI RANK, OFFLOAD AND LOAD, ALL THE WAY.

7.1.1.1 RIET-GAT TAXI RANK (MABOPANE) (Origin), SOSHANGUVE BLOCK S AND W (Destination) -GPTSH(SOLLDTA)3517(1001KJ10021600056734)FROM RIETGAT MAIN TAXI RANK, LOAD, PROCEED AND TURN LEFT INTO BUITEKANT STREET, TURN RIGHT INTO MASHAMAITE ROAD, PROCEED TO KK, OFFLOAD AND LOAD, PROCEED AND TURN LEFT INTO SOUTPAN ROAD (M35), OFFLOAD AND LOAD, TURN RIGHT AND PROCEED BETWEEN BLOCK S AND R, OFFLOAD AND LOAD, TURN LEFT BETWEEN BLOCK S AND W, PROCEED AND TURN RIGHT INTO BLOCK W, OFFLOAD AND LOAD,

RETURN

FROM SOSHANGUVE BLOCK S AND W, LOAD, PROCEED AND TURN RIGHT BETWEEN S AND R, OFFLOAD AND LOAD, PROCEED AND TURN LEFT INTO SOUTPAN ROAD, OFFLOAD AND LOAD, TURN RIGHT INTO MASHAMAITE ROAD, OFFLOAD AND LOAD, TURN RIGHT INTO BUITEKANT ROAD, OFFLOAD AND LOAD, PROCEED AND TURN RIGHT INTO RIETGAT MAIN TAXI RANK, OFFLOAD AND LOAD

7.1.1.1 RIET-GAT TAXI RANK (MABOPANE) (Origin), SOSHANGUVE BLOCK FF, GG AND PP (Destination) -GPTSH(SOLLDTA)3518(1001KJ10021700056735)FROM RIETGAT MAIN TAXI RANK, LOAD, PROCEED AND TURN LEFT INTO BUITEKANT STREET, PROCEED AND TURN RIGHT INTO MASHAMAITE STREET, OFFLOAD AND LOAD, TURN LEFT INTO BLOCK FF, OFFLOAD AND LOAD, PROCEED AND TURN LEFT BETWEEN BLOCK FF AND

GG, OFFLOAD AND LAOD, TURN RIGHT INTO BLOCK GG, OFFLOAD AND LOAD, PROCEED AND TURN RIGHT MANGOPE HIGHWAY, PROCEED AND TURN LEFT BETWEEN BLOCK HH AND CHRIS- HANI, OFFLOAD AND LOAD, PROCEED AND TURN RIGHT INTO BLOCK PP, OFFLOAD AND LOAD,

RETURN

FROM SOSHANGUVE CHRIS HANI (BLOCK PP), LOAD, PROCEED TO BLOCK HH, OFFLOAD AND LOAD, TURN LEFT BETWEEN BLOCK HH AND JJ, OFFLOAD AND LOAD, PROCEED STRAIGHT INTO BUITEKANT STREET, OFFLOAD AND LOAD, PROCEED AND TURN RIGHT INTO RIETGAT MAIN TAXI RANK, OFFLOAD AND LOAD.

- 7.1.1.1 RIET-GAT TAXI RANK (MABOPANE) (Origin), SOSHANGUVE BLOCK KK, R, S, X AND P (Destination) -GPTSH(SOLLDTA)3515(1001KJ10021400056731)FROM RIETGAT MAIN TAXI RANK, LOAD, PROCEED AND TURN LEFT INTO BUITEKANT STREET, TURN RIGHT INTO MASHAMAITE ROAD, PROCEED TO BLOCK KK, OFFLOAD AND LOAD, TURN LEFT INTO BLOCK KK, TURN LEFT INTO SOUTPAN ROAD, PROCEED AND TURN RIGHT BETWEEEN BLOCK S AND R, OFFLOAD AND LOAD, PROCEED AND TURN RIGHT BETWEEEN BLOCK R AND X, OFFLOAD AND LOAD, PROCEED AND TURN RIGHT BETWEEEN BLOCK R AND LOAD, PROCEED AND CROSS SOUTPAN ROAD, PROCEED STRAIGHT INTO MASHAMAITE ROAD, TURN LEFT INTO BUITEKANT STREET, OFFLOAD AND LOAD, PROCEED AND TURN RIGHT INTO MASHAMAITE ROAD, TURN LEFT INTO BUITEKANT STREET, OFFLOAD AND LOAD, PROCEED AND TURN RIGHT INTO RIETGAT MAIN TAXI RANK.
- 7.1.1.1 RIET-GAT TAXI RANK (MABOPANE) (Origin), SOSHANGUVE BLOCK X (Destination) -GPTSH(SOLLDTA)3516(1001KJ10021500056733)FROM RIETGAT MAIN TAXI RANK, LOAD, TURN LEFT INTO BUITEKANT STREET, TURN RIGHT INTO MASHAMAITE ROAD, OFFLOAD AND LOAD, PROCEED TO BLOCK KK, OFFLAOD AND LOAD, PROCEED AND TURN LEFT INTO M35, PROCEED AND TURN RIGHT BETWEEN BLOCK S AND R, PROCEED STRAIGHT AND ENTER SOSHANGUVE BLOLCK X, PROCEED AND CIRCULATE WITHIN BLOCK X, OFFLOAD AND LOAD,

RETURN WITH THE SAME ROUTE BACK TO RIETGAT TAXI RANK, OFFLOADING AND LOAD ALL THE WAY.

7.1.1.1 RIET-GAT TAXI RANK (MABOPANE) (Origin), SOSHANGUVE BLOCK P AND Y (Destination) -GPTSH(SOLLDTA)3513(1001KJ10021200056728)FROM SOSHANGUVE RETGAT MAIN TAXI RANK, LOAD, TURN LEFT INTO BUITEKANT STREET, PROCEED AND TURN RIGHT IN TO MASHAMAITE GARAGE ROAD, OFFLOAD AND LOAD, PROCEED AND TURN RIGHT INTO BLOCK SS, OFFLOAD AND LOAD, PROCEED STRAIGHT AND TURN LEFT INTO BLOCK P, OFFLOAD AND LOAD, PROCEED STRAIGHT INTO BLOCK Y, DROP OFF AND LOAD, TURN LEFT WITHIN BLOCK Y, OFFLOAD AND LOAD,

RETURN

FROM SOSHANGUVE BLOCK Y, LOAD, PROCEED INTO BLOCK P, TURN LEFT INTO MASHAMAITE ROAD, OFFLOAD AND LOAD, TURN LEFT INTO BUITERKANT STREET, OFFLOAD AND LOAD, PROCEED AND TURN RIGHT INTO RIETGAT MAIN TAXI RANK, DROP OFF AND LOAD.

7.1.1.1 RIET-GAT TAXI RANK (MABOPANE) (Origin), SOSHANGUVE BLOCK MM (Destination) -GPTSH(SOLLDTA)3514(1001KJ10021300056729)FROM SOSHANGUVE RETGAT MAIN TAXI RANK, LOAD, TURN LEFT INTO BUITEKANT STREET, PROCEED AND TURN RIGHT IN TO MASHAMAITE GARAGE ROAD, OFFLOAD AND LOAD, PROCEED AND TURN RIGHT INTO BLOCK SS, OFFLOAD AND LOAD, PROCEED STRAIGHT AND TURN LEFT INTO BLOCK P, OFFLOAD AND LOAD, PROCEED STRAIGHT INTO BLOCK Y, DROP OFF AND LOAD, TURN LEFT WITHIN BLOCK Y, OFFLOAD AND LOAD, PROCEED STRAIGHT AND TURN LEFT AT INTERSECTION, TURN LEFT INTO BLOCK MM, DROP OFF AND LOAD WITHIN BLOCK MM.

RETURN USING SAME ROUTE (OFFLOAD AND LOAD ALL THE WAY)

7.1.1.1 RIET-GAT TAXI RANK (MABOPANE) (Origin), SOSHANGUVE BLOCK F, G AND H. (TRANSFER) (Destination) -GPTSH(SOLLDTA)3511(1001KJ10020W00056722)3511 FROM REITGAT MAIN TAXI RANK, LOAD, TURN RIGHT INTO BUITERKANT STREET, DROP OFF AND LOAD, TURN LEFT INTO GARDEN CENTER ROAD, OFFLOAD AND LOAD, PROCEED BETWEEN BLOCK AA AND F, OFFLOAD AND LOAD, TURN LEFT INTO TOTAL GARAGE ROAD, OFFLOAD AND LOAD, TURN RIGHT INTO HALALA ROAD, DROP OFF AND LOAD, PROCEED AND TURN RIGHT INTO COLLEGE ROAD, PROCEED UNTIL TRANSFER, OFFLOAD AND LOAD.

RETURN BACK THE SAME ROUTE

7.1.1.1 RIET-GAT TAXI RANK (MABOPANE) (Origin), SOSHANGUVE BLOCK F, G AND H. (TRANSFER) (Destination) -GPTSH(SOLLDTA)3512(1001KJ10020W00056726)FROM SOSHANGUVE REITGAT MAIN TAXI RANK, LOAD, PROCEED STRAIGHT INTO CARAVAN ROAD, TURN LEFT INTO SOSHANGUVE BLOCK BB, PROCEED ACROSS FOURWAY STOP, PROCEED INTO BLOCK DD, OFFLOAD AND OFFLOAD, PROCEED AND MAKE A U-TURN AT CIRCLE, OFFLOAD AND LOAD.

RETURN USING SAME ROUTE:

3512.A1 ALTERNATIVE:A1

FROM SOSHANGUVE RIETGAT MAIN TAXI RANK, LOAD, PROCEED STRAIGHT INTO CARAVAN ROAD, OFFLOAD AND LOAD, TURN LEFT BETWEEN BLOCK BB AND DD, OFFLOAD AND LOAD, TURN RIGHT INTO BLOCK DD, OFFLOAD AND LOAD, PROCEED AND MAKE AU-TURN AT END OF ROAD CIRCLE, DROP OFF AND LOAD,

RETURN

FROM BLOCK DD END OF ROAD CIRCLE, PROCEED AND TURN RIGHT BETWEEN BLOCK DD AND BB, OFFLOAD AND LOAD, PROCEED AND TURN LEFT INTO MASHAMAITE GARAGE ROAD, OFFLOAD AND LOAD, PROCEED AND TURN LEFT INTO BUITERKANT STREET, PROCEED AND TURN RIGHT INTO RIETGAT MAIN TAXI RANK, OFFLOAD AND LOAD.

7.1.1.1 SOSHANGUVE RIETGAT MAIN TAXI RANK (Origin), SOSHANGUVE BLOCK NN (Destination) -GPTSH(SOLLDTA)3508(10010K10020Z00056720)FROM SOSHANGUVE RIETGAT MAIN TAXI RANK, LOAD, TURN LEFT INTO BUITEKANT STREET, PROCEED AND TURN LEFT INTO MASHAMAITE ROAD, TURN RIGHT INTO BUS DEPOT ROAD, TURN LEFT INTO BLOCK NN, DROP OFF AND LOAD,

RETURN

FROM SOSHANGUVE BLOCK NN, LOAD, TURN RIGHT INTO LUCAS MANGOPE HIGH-WAY, DROP OFF AND LOAD, TURN RIGHT INTO BUITEKANT STREET, TURN RIGHT INTO SOSHANGUVE RIETGAT MAIN TAXI RANK.

7.1.1.1 SOSHANGUVE RIETGAT MAIN TAXI RANK (Origin), SOSHANGUVE APLA SECTION (Destination) -GPTSH(SOLLDTA)3509(10010K10021000056721)FROM RIETGAT MAIN TAXI RANK, LOAD, TURN LEFT INTO BUITEKANT STREET, PROCEED STRAIGHT TO BLOCK IA AND FF, DROP OFF AND LOAD, PROCEED TO BLOCK LL AND GG, DROP OFF AND LOAD, PROCEED TO BLOCK JJ AND HH, DROP OFF AND LOAD, TURN LEFT INTO BLOCK JJ, PROCEED STRAIGHT UNTIL SOSHANGUVE APLA SECTION, DROP OFF AND LOAD,

RETURN BACK USING THE SAME ROUTE

7.1.1.2 RIET-GAT TAXI RANK (MABOPANE) (Origin), PRETORIA BLOED STREET RETAIL PARK MAIN TAXI RANK (Destination) - GPTSH(SOLLDTA)3507.A1(1001KJ1001MX00056717)ALTERNATIVE: FROM RIETGAT MAIN TAXI RANK, LOAD, TURN RIGHT INTO BUITERKANT STREET, PROCEEED, TURN LEFT INTO COMMISIONER STREET, PROCEED STRAIGHT INTO R80, TURN LEFT INTO MOPANE ROAD, TURN RIGHT INTO SOUTPAN ROAD (M35), OFFLOAD, PROCEED TO ONDERSTERPOORT HOSPITAL, OFFLOAD, TURN LEFT INTO R556, PROCEED AND TURN RIGHT INTO M1, PROCEED AND PASS PRETORIA ROAD, DROP OFF AND LOAD, PROCEED AND TURN RIGHT INTO PAUL KRUGER STREET, DROP OFF AND LOAD, PROCEED AND TURN LEFT INTO VERMEULIN STREET, OFFLOAD, TURN LEFT INTO VAN DER WALT STREET, OFFLOAD, TURN RIGHT INTO BOOM STREET, OFFLOAD, TURN RIGHT INTO PRINSLOO STREET, OFFLOAD, PROCEED AND TURN RIGHT INTO BLOED STREET RETAIL PARK MAIN TAXI RANK, DROP OFF AND LOAD.

RETURN:

FROM BLOED STREET MAIN TAXI RANK, LOAD, TURN RIGHT INTO BLOED STREET, TURN RIGHT INTO PAUL KRUGER STREET, PROCEED STRAIGHT INTO MANSFIELD ROAD OR PAUL KRUGER STREET, PROCEED STRAIGHT INTO DF MALAN ROAD, TURN LEFT INTO R566, TURN RIGHT INTO M35 SOUTPAN ROAD, OFFLOAD, TURN LEFT INTO MOPANE ROAD, OFFLOAD, TURN RIGHT INTO COMMISIONER STREET, OFFLOAD, PROCEED AND TURN RIGHT INTO BUITERKANT STREET OFFLOAD, PROCEED AND TURN LEFT INTO RIETGAT MAIN TAXI RANK.

ALTERNATIVE RETURN:

FROM BLOED STREET MAIN TAXI RANK, LOAD, TURN RIGHT INTO BLOED STREET, TURN RIGHT INTO PAUL KRUGER STREET, PROCEED STRAIGHT INTO MANSFIELD ROAD OR PAULKRUGER STREET, PROCEED STRAIGHT INTO DF MALAN ROAD, TURN LEFT INTO R566, PROCEED STRAIGHT AND TURN LEFT INTO R80, PROCEED STRAIGHT INTO COMMISINER STREET, OFFLOAD, TURN RIGHT INTO BUITERKANT STREET, OFFLOAD, PROCEED AND TURN LEFT INTO RIETGAT MAIN TAXI RANK.

7.1.1.2 RIET-GAT TAXI RANK (MABOPANE) (Origin), PRETORIA BLOED STREET RETAIL PARK MAIN TAXI RANK (Destination) - GPTSH(SOLLDTA)3507.A3(1001KJ1001MX00056719)ALTERNATIVE:

FROM RIETGAT MAIN TAXI RANK, LOAD, TURN RIGHT INTO BUITEKANT STREET, PROCEED AND TURN LEFT INTO RUTH FIRST ROAD, PROCEED TO BLOCK UU, WW, LKK, LOAD, PROCEED AND TURN LEFT INTO M20, LOAD, TURN RIGHT INTO BLOCK XX, LOAD, TURN RIGHT INTO THAPELO KHUNGWANA FUNERAL PARLOUR, LOAD, TURN RIGHT WITHIN BLOCK XX AND PROCEED TO WHITE HOUSE, LOAD, PROCEED TO BIG TIME CELL C, LOAD, TURN RIGHT INTO LETLAPENG PASSAGE, LOAD, TURN LEFT NEXT TO MASHIPISANE SHOP, LOAD, TURN RIGHT INTO UMPHOKO STREET, LAOD, TURN RIGHT INTO UMPHAFA STREET, LAOD, TURN LEFT INTO RETHUSASECHABA TUCK SHOP, LOAD, PROCEED TO THANDABANTU TUCK SHOP, LOAD, TURN AT PAULINE TACK SHOP, LOAD, TURN RIGHT INTO M20, TURN LEFT INTO R80, PROCEED AND TURN RIGHT INTO DF

MALAN ROAD, TURN LEFT INTO BOOM STREET, OFFLOAD, TURN RIGHT INTO PRINSLOO STREET, OFFLOAD, TURN RIGHT INTO BLOED STREET, OFFLOAD, PROCEED AND TURN RIGHT INTO BLOED STREET MAIN TAXI RANK. OFFLOAD AND LOAD.

RETURN:

FROM BLOED STREET MAIN TAXI RANK, LOAD, TURN RIGHT INTO BLOED STREET, TURN RIGHT INTO DF MALAN ROAD, TURN LEFT INTO R80, PROCEED AND TURN LEFT INTO M20 (HEBRON ROAD), TURN LEFT INTO BLOCK XX, OFFLOAD, TURN RIGHT INTO THAPELO KHUNGWANA FUNERAL PARLOUR, OFFLOAD, TURN RIGHT AND PROCEED STRAIGHT TO WHITE HOUSE, OFFLOAD, PROCEED TO BIG TIME CELL C, OFFLOAD, TURN RIGHT AND TURN LEFT INTO LETLAPENG, OFFLOAD, TURN LEFT NEXT TO MASHIPISANE SHOP, OFFLOAD, TURN RIGHT INTO UMPHOKO STREET, OFFLOAD, TURN RIGHT INTO UMPHAFA STREET, OFFLOAD, TURN LEFT AND RIGHT INTO RETHUSASECHABA TUCK SHOP, OFFLOAD, PROCEED TO THANDABANTU TUCK SHOP OFFLOAD, MAKE A U-TURN TURN AT PAULINE TACK SHOP, TURN LEFT INTO M20, PROCEED AND TURN RIGHT INTO BLCKS UU AND WW, PROCEED STRAIGHT INTO BUITEKANT STREET, PROCEED AND CROSS COMMISSIONER STREET, PROCEED AND TURN LEFT INTO RIETGAT MAIN TAXI RANK. OFFLOAD AND LOAD.

7.1.1.2 RIET-GAT TAXI RANK (MABOPANE) (Origin), BELLE OMBRE STATION MAIN TAXI RANK (Destination) -GPTSH(SOLLDTA)3506.A1(1001KJ1001RA00056715)ALTERNATIVE:

FROM RIETGAT MAIN TAXI RANK, LOAD, TURN RIGHT INTO BUITERKANT STREET, PROCEED AND TURN LEFT INTO COMMISIONER STREET, PROCEED STAIGHT INTO R80, OFF RAMP AND TURN LEFT INTO BREMMER STREET, OFFLOAD, PROCEED AND TURN LEFT INTO MOOT STREET, OFFLOAD, TURN RIGHT INTO DF MALAN ROAD, OFFLOAD, PROCEED AND TURN LEFT INTO BOOM STREET, OFFLOAD, PROCEED AND TURN LEFT INTO COWIE STREET, PROCEED AND TURN RIGHT INTO BELLE OMBRE STATION MAIN TAXI RANK, DROP OFF AND LOAD.

RETURN:

FROM BELLE OMBRE MAIN TAXI RANK, LOAD, TURN LEFT INTO COWIE STREET, TURN RIGHT INTO BLOED STREET, PROCEED AND TURN RIGHT INTO DF MALAN ROAD, TURN LEFT INTO MABOPANE HIGH-WAY (R80), PROCEED STAIGHT INTO COMMISIONER STREET, OFFLOAD, PROCEED AND TURN RIGHT INTO BUITERKANT STREET, OFFLOAD, PROCEED AND TURN LEFT INTO RIETGAT MAIN TAXI RANK, DROP OFF AND LOAD.

7.1.1.2 RIET-GAT TAXI RANK (MABOPANE) (Origin), PRETORIA BLOED STREET RETAIL PARK MAIN TAXI RANK (Destination) - GPTSH(SOLLDTA)3507(1001KJ1001MX00056716)FROM RIETGAT MAIN TAXI RANK, LOAD, TURN RIGHT INTO BUITERKANT STREET, PROCEEED AND TURN LEFT INTO COMMISIONER STREET, PROCEED STRAIGHT INTO R80, TURN LEFT INTO MOPANE ROAD, TURN RIGHT INTO SOUTPAN ROAD (M35), OFFLOAD, PROCEEED TO ONDERSTERPOORT HOSPITAL, OFFLOAD, TURN LEFT INTO R566, PROCEED AND TURN RIGHT INTO M1 SOUTH, PROCEED TO PRETORIA ROAD, DROP OFF AND LOAD, PROCEED AND TURN RIGHT INTO PAUL KRUGER STREET, OFFLOAD AND LOAD, TURN LEFT INTO BOOM STREET, OFFLOAD, TURN RIGHT INTO PRINSLOO STREET, OFFLOAD, TURN RIGHT INTO BLOED STREET, PROCEED AND TURN RIGHT INTO BLOED STREET MAIN TAXI RANK, DROP OFF AND LOAD.

RETURN:

FROM BLOED STREET MAIN TAXI RANK, LOAD, TURN RIGHT INTO BLOED STREET, TURN RIGHT INTO PAUL KRUGER STREET, PROCEED STRAIGHT INTO MANSFIELD ROAD OR PAULKRUGER STREET, OFFLOAD, PROCEED AND STRAIGHT INTO DF MALAN ROAD, TURN LEFT INTO R566, TURN RIGHT INTO M35 (SOUTPAN ROAD), OFFLOAD, TURN LEFT INTO MOPANE ROAD, OFFLOAD, TURN RIGHT INTO COMMISIONER STREET, OFFLOAD, PROCEED AND TURN RIGHT INTO BUITERKANT STREET, OFFLOAD, PROCEED AND TURN LEFT INTO RIETGAT MAIN TAXI RANK.

7.1.1.2 RIET-GAT TAXI RANK (MABOPANE) (Origin), PRETORIA BLOED STREET RETAIL PARK MAIN TAXI RANK (Destination) - GPTSH(SOLLDTA)3505.A3(1001KJ1001MX00056713)ALTERNATIVE : FROM RIETGAT MAIN TAXI RANK, LOAD, TURN RIGHT INTO BUITERKANT STREET, PROCEED AND TURN LEFT INTO COMMISIONER STREET, PROCEED UNTIL R80, PROCEED STRAIGHT AND TURN RIGHT INTO DF MALAN ROAD, TURN LEFT INTO BOOM STREET, OFFLOAD, TURN RIGHT INTO SCHURBAT STREET, DROP OFF ONLY, TURN LEFT INTO VERMEULEN STREET, OFFLOAD, PROCEED AND TURN LEFT INTO BEATRIX STREET, OFFLOAD, PROCEED AND TURN LEFT INTO PROES STREET, OFFLOAD, TURN RIGHT INTO DU TOIT STREET, OFFLOAD, PROCEED STRAIGHT AND JOIN BLOED STREET, TURN RIGHT INTO BLOED STREET MAIN TAXI RANK. DROP OFF AND LOAD.

RETURN :

FROM BLOED MAIN TAXI RANK, LOAD, TURN RIGHT INTO BLOED STREET, TURN RIGHT INTO DF MALAN ROAD, TURN LEFT INTO R80, PROCEED STRAIGHT INTO COMMISSIONER STREET, PROCEED AND TURN RIGHT INTO BUITERKANT STREET, PROCEED AND TURN LEFT IINTO RIETGAT MAIN TAXI RANK. DROP OFF.

7.1.1.2 RIET-GAT TAXI RANK (MABOPANE) (Origin), PRETORIA BELLE OMBRE MAIN TAXI RANK (Destination) -GPTSH(SOLLDTA)3506(1001KJ1001R800056714)FROM RIETGAT MAIN TAXI RANK, LOAD, TURN RIGHT INTO

BUITERKANT STREET, PROCEED AND TURN LEFT INTO COMMISIONER STREET, PROCEED STRAIGHT INTO R80, OFF RAMP AND TURN LEFT INTO BREMMER STREET, OFFLOAD, PROCEED AND TURN LEFT INTO MOOT STREET, OFFLOAD, TURN RIGHT INTO DF MALAN ROAD, OFFLOAD, PROCEED AND TURN LEFT INTO BOOM STREET, OFFLOAD, PROCEED AND TURN LEFT INTO PORTGITER STREET, OFFLOAD, PROCEED AND TURN RIGHT INTO BELLE OMBRE PLAZA MAIN TAXI RANK, DROP OFF AND LOAD.

RETURN :

FROM BELLE OMBRE PLAZA MAIN TAXI RANK, LOAD, PROCEED STRAIGHT INTO SCHUBARD STREET, TURN RIGHT INTO BLOED STREET, PROCEED AND TURN RIGHT INTO DF MALAN ROAD, PROCEED AND TURN LEFT INTO R80, PROCEED STRAIGHT INTO COMMISSIONER STREET, OFFLOAD, PROCEED AND TURN RIGHT INTO BUITERKANT STREET, OFFLOAD, PROCEED AND TURN LEFT INTO RIETGAT MAIN TAXI RANK.

7.1.1.2 SOSHANGUVE RIETGAT MAIN TAXI RANK (Origin), SOSHANGUVE BLOCK F, G AND H. (TRANSFER) (Destination) -GPTSH(SOLLDTA)3501.A2(10010K10020W00056711)ALTERNATIVE : FROM REITGAT MAIN TAXI RANK, LOAD, TURN RIGHT INTO BUITEKANT STREET, TURN LEFT AT GARDEN CENTRE, PROCEED STRAIGHT AND TURN LEFT INTO TOTAL GARAGE ROAD, PROCEED AND TURN RIGHT INTO HALALA ROAD, TURN RIGHT INTO COLLEGE ROAD. PROCEED STRAIGHT UNTIL TRANSFER, DROP OFF AND LOAD ALONG THE ROUTE.

RETURN BACK THE SAME ROUTE TO RIETGAT MAIN TAXI RANK.

7.1.1.2 RIET-GAT TAXI RANK (MABOPANE) (Origin), PRETORIA BLOED STREET RETAIL PARK MAIN TAXI RANK (Destination) - GPTSH(SOLLDTA)3505.A2(1001KJ1001MX00056712)ALTERNATIVE: FROM RIETGAT MAIN TAXI RANK, LOAD, TURN RIGHT INTO BUITERKANT STREET, PROCEED AND TURN LEFT INTO COMMISIONER STREET, PROCEED STRAIGHT INTO R80, PROCEED STRAIGHT AND TURN RIGHT INTO DF MALAN, TURN LEFT INTO BOOM STREET, DROP OFF, TURN RIGH INTO SCHURBAT STREET, DROP OFF ONLY, TURN LEFT INTO VERMEULEN STREET, DROP OFF, PROCEED STRAIGHT AND TURN LEFT INTO BEATRIX STREET, DROP OFF, TURN RIGHT INTO DR SAVAGE ROAD, DROP OFF, PROCEED AND TURN RIGHT INTO BLOED STREET, DROP OFF, PROCEED AND TURN RIGHT INTO BLOED STREET MAIN TAXI RANK, DROP OFF AND LOAD.

RETURN :

FROM BLOED MAIN TAXI RANK, LOAD, TURN RIGHT INTO BLOED STREET, TURN RIGHT INTO DF MALAN ROAD, TURN LEFT INTO R80, PROCEED STRAIGHT INTO COMMISSIONER STREET, PROCEED AND TURN RIGHT INTO BUITERKANT STREET, PROCEED AND TURN LEFT IINTO RIETGAT MAIN TAXI RANK. DROP OFF.

7.1.1.2 RIET-GAT TAXI RANK (MABOPANE) (Origin), PRETORIA BLOED STREET RETAIL PARK MAIN TAXI RANK (Destination) - GPTSH(SOLLDTA)3505.A5(1001KJ1001MX00056709)ALTERNATIVE :A5 FROM RIETGAT MAIN TAXI RANK, LOAD, TURN RIGHT INTO BUITERKANT STREET, PROCEED AND TURN LEFT INTO COMMISIONER STREET, PROCEED STRAIGHT INTO R80, PROCEED AND OFF-RAMP LEFT INTO BREMMER STREET, OFFLOAD, PROCEED AND TURN LEFT INTO MOOT STREET, OFFLOAD, TURN RIGHT INTO DF MALAN ROAD, OFFLOAD, PROCEED AND TURN LEFT INTO BOOM STREET, OFFLOAD, PROCEED AND TURN RIGHT INTO PRINSLO STREET, OFFLOAD, TURN RIGHT INTO BLOED STREET, PROCEED AND TURN RIGHT INTO BLOED STREET MAIN TAXI RANK.

RETURN :

FROM BLOED MAIN TAXI RANK, LOAD, TURN RIGHT INTO BLOED STREET, TURN RIGHT INTO DF MALAN ROAD, TURN LEFT INTO R80, PROCEED STRAIGHT INTO COMMISSIONER STREET, PROCEED AND TURN RIGHT INTO BUITERKANT STREET, PROCEED AND TURN LEFT IINTO RIETGAT MAIN TAXI RANK. DROP OFF.

7.1.1.2 RIET-GAT TAXI RANK (MABOPANE) (Origin), SOSHANGUVE BLOCK HH (Destination) -GPTSH(SOLLDTA)3510(1001KJ10021100056710)FROM RIETGAT MAIN TAXI RANK, LOAD, TURN LEFT INTO BUITEKANT STREET, PROCEED TO BLOCK IA TO FF, DROP OFF AND LOAD, PROCEED TO BLOCK LL AND GG, OFFLOAD AND LOAD, PROCEED TO BLOCK JJ AND HH, DROP OFF AND LOAD, TURN RIGHT INTO BLOCK HH, DROP OFF AND LOAD,

RETURN:

FROM SOSHANGUVE BLOCK HH, LOAD, PROCEED AND TURN LEFT INTO LERATO BOTTLE STORE ROAD, OFFLOAD AND LOAD, TURN LEFT INTO BUITEKANT STREET, LOAD AND OFFLOAD, PROCEED AND TURN RIGHT INTO RIETGAT MAIN TAXI RANK.

7.1.1.3 RIET-GAT TAXI RANK (MABOPANE) (Origin), WONDERPARK SHOPPING COMPLEX TAXI RANK (Destination) -GPTSH(SOLLDTA)3504(1001KJ1001UM00056697)FROM RIETGAT MAIN TAXI RANK, LOAD, TURN RIGHT INTO BUITEKANT STREET, PROCEED AND PASS COMMISIONER STREET, TURN RIGHT INTO RUTH FIRST STREET, TURN LEFT INTO M17, TURN LEFT INTO M20 (HEBRON ROAD), PROCEED AND TURN RIGHT INTO M20 (ROSSLYN ROAD), TURN RIGHT INTO PIET PRETORIUS STREET, PROCEED AND TURN LEFT INTO DE-WAAL

STREET, TURN RIGHT INTO DOREEN LAAN STREEET, TURN LEFT INTO FIRST AVENUE, TURN RIGHT INTO REGINALD LAAN STREET, TURN LEFT INTO DALE LAAN, DROP OFF AND LOAD, PROCEED TO AKASIA MUNICIPALITY OFFICES, OFFLOAD AND LOAD, TURN RIGHT INTO HENDRICK STREET, TURN LEFT INTO WONDERPARK SHOPPING COMPLEX, OFFLOAD AND LOAD.

RETURN BACK USING THE SAME ROUTE.

7.1.1.3 RIET-GAT TAXI RANK (MABOPANE) (Origin), PRETORIA BLOED STREET RETAIL PARK MAIN TAXI RANK (Destination) - GPTSH(SOLLDTA)3505.A4(1001KJ1001MX00056702)ALTERNATIVE:A4 FROM RIETGAT MAIN TAXI RANK, LOAD, TURN RIGHT INTO BUITERKANT STREET, PROCEED AND TURN LEFT INTO COMMISIONER STREET, PROCEED STRAIGHT INTO R80, PROCEED AND TURN RIGHT INTO DF MALAN ROAD, TURN LEFT INTO BOOM STREET, OFFLOAD, PROCEED AND TURN RIGHT INTO PAUL KRUGER, OFFOAD, TURNLEFT INTO VERMEULIN STREET, OFFLOAD, TURN LEFT INTO VANDER WALT STREET, OFFLOAD, TURN RIGHT INTO BOOM STREET, OFFLOAD, TURN RIGHT INTO PRINSLO STREET, PROCEED AND TURN RIGHT INTO BLOED STREET RATEIL PARK MAIN TAXI RANK.

RETURN :

FROM BLOED MAIN TAXI RANK, LOAD, TURN RIGHT INTO BLOED STREET, TURN RIGHT INTO DF MALAN ROAD, TURN LEFT INTO R80, PROCEED STRAIGHT INTO COMMISSIONER STREET, PROCEED AND TURN RIGHT INTO BUITERKANT STREET, PROCEED AND TURN LEFT IINTO RIETGAT MAIN TAXI RANK. DROP OFF.

7.1.1.3 RIET-GAT TAXI RANK (MABOPANE) (Origin), PRETORIA BLOED STREET RETAIL PARK MAIN TAXI RANK (Destination) - GPTSH(SOLLDTA)3505(1001KJ1001MX00056687)FROM RIETGAT MAIN TAXI RANK, LOAD, TURN RIGHT INTO BUITERKANT STREET, PROCEED AND TURN LEFT INTO COMMISIONER STREET, PROCEED STRAIGHT INTO R80, PROCEED STRAIGHT AND TURN RIGHT INTO DF MALAN ROAD, TURN LEFT INTO BOOM STREET, OFFLOAD, TURN RIGH INTO SCHURBAT STREET, DROP OFF ONLY, TURN LEFT INTO VERMEULEN STREET, DROP OFF, TURN LEFT INTO VAN DER- WALT STREET, DROP OFF ONLY, TURN RIGHT INTO BOOM STREET, DROP OFF, TURN RIGHT INTO PRINSLO STREET, TURN RIGHT INTO BLOED STREET, PROCEED AND TURN RIGHT INTO BLOED STREET RETAIL PARK MAIN TAXI RANK. DROP OFF AND LOAD.

RETURN :

FROM BLOED MAIN TAXI RANK, LOAD, TURN RIGHT INTO BLOED STREET, TURN RIGHT INTO DF MALAN ROAD, TURN LEFT INTO R80, PROCEED STRAIGHT INTO COMMISSIONER STREET, PROCEED AND TURN RIGHT INTO BUITERKANT STREET, PROCEED AND TURN LEFT IINTO RIETGAT MAIN TAXI RANK. DROP OFF.

7.1.1.3 RIET-GAT TAXI RANK (MABOPANE) (Origin), PRETORIA BLOED STREET RETAIL PARK MAIN TAXI RANK (Destination) - GPTSH(SOLLDTA)3505.A1(1001KJ1001MX00056690)A1 ALTERNATIVE:A1 FROM RIETGAT MAIN TAXI RANK, LOAD, TURN RIGHT INTO BUITERKANT STREET, PROCEED AND TURN LEFT INTO COMMISIONER STREET, PROCEED STRAIGHT INTO R80, PROCEED STRAIGHT AND TURN RIGHT INTO DF MALAN ROAD, TURN LEFT INTO BOOM STREET, OFFLOAD, TURN RIGHT INTO SCHUBARD STREET, OFFLOAD, TURN LEFT INTO VERMEULEN STREET, OFFLOAD, TURN LEFT INTO DU TOIT STREET, OFFLOAD, PROCEED AND TURN LEFT INTO BLOED STREET, OFFLOAD, PROCEED AND TURN RIGHT INTO BLOED STREET RETAIL PARK MAIN TAXI RANK, DROP OFF AND LOAD.

RETURN :

FROM BLOED MAIN TAXI RANK, LOAD, TURN RIGHT INTO BLOED STREET, TURN RIGHT INTO DF MALAN ROAD, TURN LEFT INTO R80, PROCEED STRAIGHT INTO COMMISSIONER STREET, PROCEED AND TURN RIGHT INTO BUITERKANT STREET, PROCEED AND TURN LEFT IINTO RIETGAT MAIN TAXI RANK. DROP OFF.

7.1.1.3 RIET-GAT TAXI RANK (MABOPANE) (Origin), ROSSLYN MAIN TAXI RANK (Destination) -GPTSH(SOLLDTA)3502(1001KJ1001Q600056680)NO INFORMATION ON ARTA FORM FROM REITGAT MAIN TAXI RANK, LOAD, TURN RIGHT INTO BUITERKANT STREET, PROCEED AND PASS COMMISIONER STREET, TURN RIGHT INTO RUTH FIRST STREET, TURN LEFT INTO M17, TURN LEFT INTO M20 (HEBRON ROAD), PROCEED AND TURN RIGHT INTO M20 (ROSSLYN ROAD), TURN RIGHT INTO KITSHOFF STREET, DROP OFF ONLY, TURN LEFT INTO PIET RAUTERNBACH STREET, DROP OFF ONLY, TURN LEFT INTO R566, DROP OFF, TURN RIGHT INTO HARDIE MULLER STREET, DROP OFF, PROCEED AND TURN RIGHT INTO FRANCE DU TOIT STREET, DROP OFF, PROCEED UNTIL BMW FACTORY, DROP OFF, TURN RIGHT INTO COR DELFOS STREET, DROP OFF, TURN RIGHT INTO HENDRIC VAN ECK STREET, DROP OFF, PROCEED AND TURN RIGHT INTO ERNEST OPPENHEIMER STREET, DROP OFF, PROCEED AND TURN RIGHT INTO HILIUM STREET, DROP OFF, TURN RIGHT INTO M20 (ROSSLYN ROAD), PROCEED AND TURN RIGHT INTO PIET PRETORIUS STREET, PROCEED AND TURN RIGHT INTO M20 (ROSSLYN ROAD), PROCEED AND TURN RIGHT INTO PIET PRETORIUS STREET, PROCEED AND TURN RIGHT INTO ROSSLYN MAIN TAXI RANK, DROP OFF AND LOAD. RETURN

FROM ROSSLYN MAIN TAXI RANK, TURN LEFT INTO PIET PRETORIUS STREET, TURN LEFT INTO M20

ROSSLYN ROAD, PROCEED AND TURN LEFT M20 (HEBRON ROAD), TURN RIGHT INTO M17, PROCEED AND TURN RIGHT INTO RUTH FIRST ROAD, TURN LEFT INTO BUITEKANT STREET, PROCEED STRAIGHT TO RIETGAT MAIN TAXI RANK DROP OFF AND LOAD.

7.1.1.3 RIET-GAT TAXI RANK (MABOPANE) (Origin), AKASIA STATION MAIN TAXI RANK (Destination) -GPTSH(SOLLDTA)3503(1001KJ10020Y00056685)FROM RIETGAT MAIN TAXI RANK, LOAD, TURN RIGHT INTO BUITEKANT STREET, PROCEED AND PASS COMMISIONER STREET, TURN RIGHT INTO RUTH FIRST STREET, TURN LEFT INTO M17, TURN LEFT INTO M20 (HEBRON ROAD), PROCEED AND TURN RIGHT INTO M20 (ROSSLYN ROAD), TURN RIGHT INTO PIET PRETORIUS STREET, PROCEED AND TURN LEFT INTO DE-WAAL STREET, TURN RIGHT INTO DOREEN LAAN STREEET, PROCEED AND TURN LEFT INTO FRED OTTO STREET, PROCEED AND ENTER AKASIA STATION MAIN TAXI RANK, DROP OFF AND LOAD.

RETURN USING SAME ROUTE

7.1.1.3 RIET-GAT TAXI RANK (MABOPANE) (Origin), SOSHANGUVE BLOCK K, L AND M ENDING AT CIRCUIT OFFICE (Destination) - GPTSH(SOLLDTA)3501.A3(1001KJ10020X00056672)ALTERNATIVE:3 FROM RIETGAT MAIN TAXI RANK, LOAD, TURN RIGHT INTO BUITERKANT STREET, PROCEED AND TURN RIGHT INTO BLOCK K, DROP OFF AND LOAD, PROCEED STRAIGHT INTO BLOCK M, DROP OFF AND LOAD, PROCEED UNTIL SOSHANGUVE TSHWANE UNIVERSITY OF TECHNOLOGY, DROP OFF AND LOAD, TURN RIGHT INTO T.U.T ROAD, PROCEED UNTIL CIRCUIT OFFICE, DROP OFF AND LOAD.

RETURN:

FROM CIRUIT OFFICE, LOAD, PROCEED STRAIGHT UNTIL T.U.T MAIN GATE, DROP OFF AND LOAD, PROCEED AND TURN RIGHT INTO PHILLIP ROAD, TURN RIGHT INTO BLOCK V V, PROCEED WITHIN BLOCK V V, TURN RIGHT INTO PHILLIP ROAD, PROCEED UNTIL TRANSFER ROAD, DROP OFF AND LOAD, PROCEED STRAIGHT AND RETURN BACK TO RIERGAT MAIN TAXI RANK.

7.1.1.3 RIET-GAT TAXI RANK (MABOPANE) (Origin), SOSHANGUVE BLOCK K, L AND M ENDING AT CIRCUIT OFFICE (Destination) - GPTSH(SOLLDTA)3501.A4(1001KJ10020X00056674)ALTERNATIVE:A4 FROM RIETGAT MAIN TAXI RANK, LOAD, TURN RIGHT INTO BUITERKANT STREET, PROCEED AND TURN RIGHT UNTIL BLOCK K (POWER STATION) PROCEED WITHIN BLOCK K, PROCEED AND PASS MASHIGO FUNERAL UNDERTAKER, PROCEED TURN RIGHT AT KALALA SHOPPING CENTRE (HILTOP), PROCEED STRAIGHT UNTIL T.JUNCTION AND TURN LEFT INTO T.U.T ROAD, TURN RIGHT AND PROCEED TOWARDS T.U.T MAIN GATE, PROCEED AND TURN LEFT INTO PHILLIP ROAD, DROP OFF AND LOAD, TURN RIGHT INTO BLOCK V V, PROCEED WITHIN BLOCK V V, TURN RIGHT INTO PHILLIP ROAD, PROCEED UNTIL TRANSFER ROAD, DROP OFF AND LOAD,

PROCEED STRAIGHT AND RETURN BACK TO RIERGAT MAIN TAXI RANK.

7.1.1.3 RIET-GAT TAXI RANK (MABOPANE) (Origin), WONDERBOOM STATION MAIN TAXI RANK (Destination) -GPTSH(SOLLDTA)3524(1001KJ1001U300056747)FROM RIETGAT MAIN TAXI RANK, LOAD, TURN RIGHT INTO BUITERKANT STREET, TURN LEFT INTO COMMISIONER STREET, OFF- RAMP INTO R566 (ROSSLYN ROAD), TURN RIGHT INTO WILLEM KRUYWAGEL ROAD, DROP OFF AND LOAD, PROCEED AND TURN LEFT INTO DAAN DEWAT NEL ROAD, OFFLOAD AND LOAD, PROCEED AND TURN LEFT INTO GERRIET MARITZ STREET, OFFLOAD AND LOAD, PROCEED AND TO OK SHOPPING COMPLEX, OFFLOAD AND LOAD, PROCEED INTO GERITZ MARITZ STREET, OFFLOAD AND LOAD, TURN RIGHT INTO KOOS DELAREY STREET, OFFLAOD AND LOAD, TURN LEFT INTO RACHEL- DE BEER STREET, DROP OFF AND LOAD, PROCEED UNTIL WONDERBOOOM STATION MAIN TAXI RANK, DROP OFF AND LOAD.

RETURN:

FROM WONERBOOM MAIN TAXI RANK, LOAD, TURN RIGHT INTO RACHEL DE-BEER STREET, TURN LEFT INTO KOOS DELAREY ROAD, PROCEED AND TURN RIGHT INTO DAAN DE-WET NEL SREET, TURN LEFT INTO WILLEM KRYWAGEL ROAD, TURN RIGHT AND JOIN R566, PROCEED AND ON RAMP LEFT ONTO R80, PROCED INTO COMMISSIONER STREET, OFFLOAD, TURN RIGHT INTO BUITERKANT STREET, OFFLOAD, PROCEED AND TURN LEFT INTO RIETGAT MAIN TAXI RANK, OFFLOAD AND LAOD,

7.1.1.3 RIET-GAT TAXI RANK (MABOPANE) (Origin), SOSHANGUVE EXTENTION 1 (Destination) -

GPTSH(SOLLDTA)3523.A2(1001KJ10021D00056745)ALTERNATIVE:

FROM RIETGAT MAIN TAXI RANK, LOAD, TURN RIGHT INTO BUITERKANT STREET, TURN RIGHT INTO RUTH FIRST ROAD, TURN LEFT INTO M17, TURN RIGHT AT FOURWAY STOP, PROCEED AND ENTER EXTENTION 1, DROP OFF AND LOAD,

RETURN:

FROM SOSHANGUVE EXTENSION 1, LOAD, PROCEED STRAIGHT INTO HEBRON ROAD, OFFLOAD AND LOAD, PROCEED AND TURN LEFT INTO M17, PROCEED AND TURN RIGHT INTO RUTH FIRST ROAD, PROCEED AND TURN LEFT INTO BUITEKANT STREET, PROCEED AND TURN LEFT INTO RIETGAT MAIN TAXI RANK,

- 7.1.1.4 RIET-GAT TAXI RANK (MABOPANE) (Origin), SOSHANGUVE EXTENTION 10, 12 AND 13 (Destination) -GPTSH(SOLLDTA)3523.A1(1001KJ10021C00056744)ALTERNATIVE: FROM RIETGAT MAIN TAXI RANK, LOAD, TURN RIGHT INTO BUITERKANT STREET, TURN RIGHT INTO RUTH FIRST STREET, OFFLOAD AND LOAD, TURN LEFT INTO M17, OFFLOAD AND LOAD, PROCEED STRAIGHT BETWEEN BLOCK TT AND EXTENTION 1, OFFLOAD AND LOAD, PROCEED AND TURN LEFT IKNTO HEBRON ROAD, OFFLOAD AND LOAD, TURN LEFT INTO EXTENTION 13 AND 12, DROP OFF AND LOAD, PROCEED AND TURN LEFT INTO EXTENTION 10, DROP OFF AND LOAD, PROCEED AND TURN RIGHT INTO KGETHEGO DAY CARE CENTRE ROAD, OFFLOAD AND LOAD, PROCEED TO AYANDA DAY CARE CENTRE, OFFLOAD AND LOAD, RETURN BACK USING THE SAME ROUTE.
- 7.1.1.4 SOSHANGUVE RIETGAT MAIN TAXI RANK (Origin), polokwane pick `n pay taxi rank (Pietersburg) (Destination) -GPTSH(SOLLDTA)3525.A2.INP(1001OK520AJX10119562)FROM RIETGAT TAXI RANK LOAD, TURN LEFT INTO BUITEKANT STREET, TURN LEFT INTO COMMISIONER STREET, TURN LEFT INTI MOPANE STREET TUTN LEFT INTO ROOIVAAL ROAD, TURN LEFT INTO BUILT ROAD, TURN LEFT INTO LESHOF ROAD, TURN LEFT INTO WARMBATH ROAD TURN LEFT INTO MARRY HILL ROAD, TURN LEFT INTO N1 NORTH, PROCEED STRAIGHT INTO POLOKWANE PICK'N PAY TAXI RANK AND RETURN BACK SAME ROUTE TO RIETGAT TAXI RANK.
- 7.1.1.4 SOSHANGUVE RIETGAT MAIN TAXI RANK (Origin), Giyani Taxi Rank (Destination) -GPTSH(SOLLDTA)3526.INP(1001OK520AJX10119563)FROM RIETGAT TAXI RANK LOAD, TURN TURN LEFT INTO BUITEKANT STREET, TURN RIGHT INTO MASHMAID STREET, PROCEED STRAIGHT AND TURN LEFT INTO OUTLINE ROAD, PROCEED AND TURN RIGHT INTO LUCAS MANGOPE ROAD, PROCEED STRAIGHT UNTIL HAMMANSKRAAL AND TURN RIGHT INTO SAPS COLLEGE ROAD AND TURN RIGHT INTO R101, TURN LEFT INTO SECOND ROBOTS, PROCEED STRAIGHT AND TURN LEFT INTO N1 NORTH, PROCEED STRAIGHT AND PASS MANZOLE, MANTSOLE, OFF RAMP INTO MOKGOPONG, ON R101, PROCEED STRAIGHT ON MOKOPANE ON THABO MBEKI ROAD,PROCEED STRAIGHT ON R101 UNTIL POLOKWANE, PROCEED STRIGHT IN GROBLER STREET, TURN LEFT INTO MOEKETSI ROAD, PROCEED STRIGHT INTO MAPALOLE AND PROCEED STRIGHT INTO MAPAPATI VILLAGE, TURN RIGHT INTO GIYANE TAXI RANK LOFF LOAD AND LOAD AND RETURN BACK SAME ROUTE TO RIETGAT TAXI RANK.
- 7.1.1.4 SOSHANGUVE RIETGAT MAIN TAXI RANK (Origin), polokwane pick `n pay taxi rank (Pietersburg) (Destination) -GPTSH(SOLLDTA)3525.INP(10010K520AJX10119560)FROM RIETGAT TAXI RANK LOAD, TURN LEFT INTO BUITEKANT STREET, TURN RIGHT INTO MASHMAID STREET, PROCEED STRAIGHT AND TURN LEFT INTO OUTLINE ROAD, PROCEED AND TURN RIGHT INTO LUCAS MANGOPE ROAD, PROCEED STRAIGHT UNTIL HAMMANSKRAAL AND TURN RIGHT INTO SAPS COLLEGE ROAD AND TURN RIGHT INTO R101, TURN LEFT INTO SECOND ROBOTS, PROCEED STRAIGHT AND TURN LEFT INTO N1 NORTH, PROCEED STRAIGHT AND PASS MANZOLE, MANTSOLE, OFF RAMP INTO MOKGOPONG, ON R101, PROCEED STRAIGHT ON MOKOPANE ON THABO MBEKI ROAD, PROCEED STRAIGHT INTO R101 UNTIL POLOKWANE TURN LEFT INTO BOK STREET PROCEED STRAIGHT AND TURN RIGHT INTO RISSIK STREET,TURN RIGHT INTO PAUL KRUGER STREET UNTIL POLOKWANE PICK'N PAY TAXI RANK DROP OFF AND LOAD AND RETURN BACK SAME ROUTE TO RIETGAT TAXI RANK.
- 7.1.1.4 SOSHANGUVE RIETGAT MAIN TAXI RANK (Origin), polokwane pick `n pay taxi rank (Pietersburg) (Destination) -GPTSH(SOLLDTA)3525.A1.INP(1001OK520AJX10119561)FROM RIETGAT TAXI RANK LOAD, TURN LEFT INTO BUITEKANT STREET, TURN RIGHT INTO MASHMAID STREET, PROCEED STRAIGHT AND TURN LEFT INTO OUTLINE ROAD, PROCEED AND TURN RIGHT INTO LUCAS MANGOPE ROAD, PROCEED STRAIGHT UNTIL HAMMANSKRAAL, PROCEED STRAIGHT ON LUCAS MANGOPE TURN RIGHT INTO TEMBA SHOPPING COMPLEX AND TURN RIGHT AN DPROCEED STRAIGHT SND TURN LEFT INTO R101, PASS MOKOPONG, PROCEED STRAIGHT ON MOKOPANE ON THABO MBEKI ROAD, PROCEED STRAIGHT ON R101 UNTIL POLOKWANE TURN LEFT INTO BOK STREET PROCEED STRAIGHT AND TURN RIGHT INTO RISSIK STREET, TURN RIGHT INTO PAUL KRUGER STREET UNTIL POLOKWANE PICK'N PAY TAXI RANK DROP OFF AND LOAD AND RETURN BACK SAME ROUTE TO RIETGAT TAXI RANK.
- 7.1.1.4 SOSHANGUVE RIETGAT MAIN TAXI RANK (Origin), Kwamhlanga NU (Kwamahlanga) (Destination) -GPTSH(SOLLDTA)3527(1001OK8201D510119564)3527 FROM RIETGAT TAXI RANK LOAD TURN RIGHT INTO BUITEKANT STREET TURN LEFT INTO COMMISIONER TURNLEFT INTO MOPANE ROAD, TURN RIGHT INTO M35 SOUTPAN ROAD, TRUN LEFT INTO ROOIVAAL ROAD, TURN LEFT INTI WARMBATH ROAD, TURN LEFT INTO VAALMASDAL ROAD AND PASS VAALMANSDAL MILITARY BASE, PROCEED STRAIGHT AND TURN RIGHT INTO 573 ROAD MOLOTO ROAD, PROCEED STRAIGHT AND PASS MOLOTO PROCEED AND TURN INTO KWAMHLANGA TAXI RANK FROP OFF AND LOAD AND RETURN BACK SAME ROUTE TO RIETGAT TAXI RANK.
- 7.1.1.4 RIET-GAT TAXI RANK (MABOPANE) (Origin), SOSHANGUVE BLOCK NN (Destination) -GPTSH(SOLLDTA)3512.A1(1001KJ10020200057152)ALTERNATIVE:A1 FROM SOSHANGUVE RIETGAT MAIN TAXI RANK, LOAD, PROCEED STRAIGHT INTO CARAVAN ROAD, OFFLOAD AND LOAD, TURN LEFT BETWEEN BLOCK BB AND DD, OFFLOAD AND LOAD, TURN RIGHT INTO BLOCK DD, OFFLOAD AND LOAD, PROCEED AND MAKE A U-TURN AT END OF ROAD CIRCLE, DROP OFF AND LOAD,

RETURN

FROM BLOCK DD END OF ROAD CIRCLE, PROCEED AND TURN RIGHT BETWEEN BLOCK DD AND BB, OFFLOAD AND LOAD, PROCEED AND TURN LEFT INTO MASHAMAITE GARAGE ROAD, OFFLOAD AND LOAD, PROCEED AND TURN LEFT INTO BUITERKANT STREET, PROCEED AND TURN RIGHT INTO RIETGAT MAIN TAXI RANK, OFFLOAD AND LOAD.

1) AOGPGP0127375 2) A MOEKETSI 68072055910	3) 56 SUNNYVIEW, MMAMETLHAKE, TSHWANE, 0432		
8	SIMUNYE TAXI ASSOCIATION		
 4) not available New OL 6) 	5) 1 x 15 (Seating) Gazette Number: GPGTSHW914 (17 Jul 2019)		

7.1.) Proposed List of Routes

7.1.1.) Minibus taxi-type service

7.1.1.1. BELLE OMBRE MAIN TAXI RANK (Origin), Burgersfort Taxi Rank (Destination) -

GPTSH(SITA)3401(1001R95000ZA10120851)FROM BELLE OMBRE RANK LOAD, TURN RIGHT INTO SHUBART STREET, TURN LEFT INTO SCHOEMAN STREET AND JOIN N4, PROCEED STRAIGHTAND OFF RAMP IN MIDDLEBURG R35, TURN RIGHT INTO ROSENEKAL OFF LOAD, PROCEED STRAIGHT ON R555, TO STEEL POORT OFF LOAD, TURN RIGHT INTO R37, PROCEED STRAIGHT AND TURN LEFT INTO BURGERSFORT TAXI RANK DROP OFF AND LOAD AND RETURN BACK SAME ROUTE STRAIGHT INTO PRETORUIS STREET TURN LEFT INTO MANDELA STREET AND TURN RIGHT INTO SKINNER STREET, AND TURN RIGHT INTO ANDRIES STREET, TURN RIGHT INTO SCHEIDING STREET,AND TURN RIGHT INTO BOSMAN STREET, OFF LOAD AND TURN LEFT INTO PRETORIUS STREET, TURN RIGHT INTO POTGIETER STREET AND PROCEED STRAIGHT INTO POTGIETER STREET AND PROCEED STRAIGHT INTO BELLE OMBRE TAXI RANK

7.1.1.2. BELLE OMBRE MAIN TAXI RANK (Origin), Giyani Taxi Rank (Destination) -

GPTSH(SITA)3402(1001R95001EP10120852)FROM GIYANE TAXI RANK LOAD, TURN RIGHT INTO SHIRBART STREET, TURN LEFT INTO SCHOEMAN STREET, JOIN N1 NORTH, PROCEED STRAIGHT INTO BAKWENA PLAZA TOLL GATE, PROCEED STRAIGHT INTO CAROUSEL PLAZA, TURN LEFT INTO R101 IN VAN RENSBURG, PROCEED STRAIGHT INTO PHIPHIRUST, PROCEED ON N1 THROUGH PIETERSBURG, OFF RAMP INTO GROBLERS STREET TURN LEFT INTO MARKET STEET, JOIN N1 STREET TO MATOKS, OFF LOAD AT MASUBELELE TAXI RANK PROCEED STRAIGHT INTO RAMOKGOPA ROAD, OFF RAMP INTO MOEKETSI ROAD, JOIN R81, PROCEED STRAIGHT INTO GIYANE SHELL GARAGE AND PROCEED STRAIGHT INTO GIYANE TAXI RANK OFF LOAD AND LOAD AND RETURN BACK SAME ROUTE UNTIL N1, JOIN N2 NORTH PRETORIA STREET AND TURN LEFT INTO NELSON MANDELA DRIVE, TURN RIGHT INTO SKINNER STREET, TURN LEFT INTO ANDRIES STREET, TURN RIGHT INTO SCHEIDING STREET, TURN RIGH INTO BOSMAN STREET OFF LOAD, TURN LEFT INTO PRETIORIUS STREET, TURN RIGHT INTO POTGIETER STREET, OFF LOAD AT BELLE OMBRE TAXI RANK.

- 7.1.1.3. PRETORIA BLOED STREET MAIN TAXI RANK (Origin), Marapyane (Dr J S Moroka Rural) (Destination) -GPTSH(SITA)3403(10010L8201M610120853)FROM PRETORIA BLOED WEST TAXI RANK LOAD, TURN LEFT INTO VAN DER WALT AND TURN RIGHT INTO BOOM STREET, TURN LEFT INTO DR SALVAGE, PROCEED STRAIGHT INTO SOUTPAN ROAD, TURN LEFT INTO C.R. SWART AVENUE, TURN RIGHT INTO STORMVOEL, TURN LEFT INTO N1 NORTH, OFF RAMP INTO PIENAARS RIVER TURN RIGHT INTO RUST DER VENTER, TURN LEFT INTO PANKOP VILLAGE, OFF LOAD, PROCEED STRAIGHT UNTIL PHAKE VILLAGE, OFF LOAD PROCEED STRAIGHT UNTIL MAMEHLAKE VILLAGE, OFF LOAD PROCEED STRAIGHT UNTIL NOKANENG VILLAGE OFF LOAD, PROCEED UNTIL SIABE VILLAGE OFF LOAD PROCEED STRAIGHT AND TURN RIGHT INTO MARAPIYANE TAXI RANK, OFF LOAD AND LAOD AND RETURN BACK THE SAME ROUT UNTIL PRINSLOO STREET. TURN RIGHT INTO BLOED STREET TURN RIGHT INTO RIET STREET, TURN RIGHTI INTO WALKER STREET TURN RIGHT INTO BLOED STREET AND PROCEED STRAIGHT INTO BOSMAN STREET OFF LOAD AND TURN LEFT INTO BLOED STREET PROCEED STRAIGHT AND TURN RIGHT INTO BLOED AND TURN LEFT INTO BLOED STREET TURN LEFT INTO POTGIETER STREET, PROCEED INTO BELL OMBRE STREET OFF LOAD AND RETURN LEFT INTO POTGIETER STREET, PROCEED INTO BELL OMBRE STREET OFF LOAD AND RETURN TO BOOM STREET TURN RIGHT INTO BLOED WEST TAXI RANK.
- 7.1.1.4. HAMMANSKRAAL/KOPANONG MAIN TAXI RANK (Origin), Marapyane (Dr J S Moroka Rural) (Destination) -GPTSH(SITA)3304(1001Q08201M610195969)FROM HAMMANSKRAAL TAXI RANK TURN LEFT INTO MAMAKARA ROAD. TURN LEFT INTO RUSTE IWTER ROAD, TURN RIGHT INTO PANKOP ROAD, OFFLOAD AND PROCEED AND OFFLOAD IN PHAKE, PROCEED TO MAMETHLAKE AND OFFLOAD, PROCEED TO NOKENG AND OFFLOAD, TURN LEFT TOWARDS GA-SEABE AND OFFLOAD, TURN RIGHT TOWARDS GREENSIDE OFFLOAD AND PROCEED TO MARAPYANE, TURN RIGHT INTO MARAPYANE TAXI RANK OOFLOAD AND LOAD. RETURN THE SAME WAY BACK TO HAMMANSKRAAL TAXI RANK.
- 7.1.1.5. BELLE OMBRE MAIN TAXI RANK (Origin), Giyani Taxi Rank (Destination) -

GPTSH(SITA)3305(1001R95001EP10195971)FROM BELLE OMBRE TAXI RANK LOAD, TURN RIGHT INTO SCHUBART STREET, TURN LEFT INTO SCHOEMAN STREET, PROCEED STRAIGHT AND JOIN N1 NORTH, PROCEED STRAIGHT INTO BAKWENA PLAZA TOLL GATE, PROCEED STAIGHT INTO CAROUSEL PLAZA, TURNLEFT INMTO R101, IN VAN RENSBURG, PROCEED STRAIGHT INTO PHIPHIRUST, PROCEED STRAIGHT ON N1 THROUGH PIETERSBURG, OFF RAMP INTO GROBLERS STREET, TURTNNLEFT INTO MARKET STREET, PROCEED STAIGHT AND JOIN N1, TO MATOKS DROP OFF, AT MASUBELELE TAXI RANK, PROCEED STRAIGHT WITH RAMPOKGOPA ROAD.OFF RAMP INTO MOEKETSI ROAD PROCEED STRAIGHT AND JOIN R81, PROCEED STRAIGHT INTO GIYANE SHELL GARAGE DROP OFF, PROCEED STRAIGHT INTO GIYANE TAXI RANK DROP OFF AND LOAD.

RETURN ROUTE: RETURN BACK SAME ROUTE UNTIL N1, PROCEED STRAIGHT AND JOIN N1, PROCEED STRAIGHT AND JOIN TO BELLE NM2 NORTH, NORTH PRETORIA STREET, TURN LEFT INTYO NELSON MANDELA DRIVE, TURN RIGHT INTO SKINNERT STREET, TURN LEFT INTO ANDRIES STREET, TURN RIGHT INTO SCHEIDING STREET, TURN RIGHT INTO BOSMAN STREET, DROP OFF, TURN LEFT INTO PRETOIUS STREET, TURN RIGHT INTO POT GIETER STREET, DROP OFF AT BELLE OMBRE TAXI RANK.

- 7.1.1.6. BELLE OMBRE MAIN TAXI RANK (Origin), Hoedspruit (Drakensberg Rural) (Destination) -GPTSH(SITA)3302(1001R95209C510195973)FROM BELLE OMBRE TAXI RANK LOAD, TURN LEFT INTO BOOM STREET, PROCEED AND JOIN EDMOND STREET, TURN RIGHT INTO MANDELA DRIVE, TURN LEFT INTO SCHOEMAN STREET AD JOIN N14 HIGH WAY TOWARDS WITBANK AND TURN LEFT INTO BELLFAST AND RIHGT INTO DULLSTROOM ROAD AND PROCEED LYDENBURG, PROCEED TO OHRIGSTAD, PROCEED AND PASS THROUGH JG STRYDOM TUNNEL AND LEFT INTO TZANEEN ROAD, TURN LEFT INTO THE OAKS TAXI RANK FOOLOAD AND LOAD, RETURN THE SAME ROUTE UNTIL N4 AND JOIN PRETORIA STREET, TURN LEFT INTO PRISLOO STREET, TURN RIHGT NITO READ STREET, TURN RIGHT INTO WALKER STREET STREET THEN PROCEED INTO AND RIGHT INTO SCHEDING STREET, PROCEED INTO BOSMAN STREET, OFFLOAD AND TURN LEFT INTOBLOED STREET AND RIGHT INTO JERUSALEM STREET, OFFLOAD AND TURN RIGHT INTO BOOM STREET, TURN LEFT INTO POTGIETER STREET AND STRAIGHT INTO BELLE OMBRE TAXI RANK OFFLOAD AND LOAD.
- 7.1.1.7. HAMMANSKRAAL/KOPANONG MAIN TAXI RANK (Origin), Marapyane (Dr J S Moroka Rural) (Destination) -GPTSH(SITA)3304A(1001Q08201M610196053)FROM HAMMANSKRAAL TAXI RANK TURN LEFT INTO MAMAKARA ROAD. TURN RIGHT INTO R101, PROCEED STRAIGHT AND JOIN PIENAARS, TURN RIGHT INTO RUST DE WINTER ROAD, TURN LEFT INTO PANKOP ROAD, PROCEED STRAIGHT OFF LOADING AND LOAD ALL THE WAY UNTIL MARAPYANE TAXI RANK OFF-LOAD AND LOAD AND BACK THE SAME ROUTE.
- 7.1.1.8. BLOED STREET TAXI RANK (Origin), NATALSPRUIT HOSPITAL TAXI RANK (Destination) -GTSH(SITA)3306(10010510024510197754)FROM BLOED MALL TAXI RANK TURN RIGHT INTO BLOED STR, AND TURN LEFT INTO THABO SEHUME (ANDRIES) STR. PROCEED INTO NELSON MANDELA DRIVE, JOIN M3, JOIN N14 AT THE TRAFFIC LIGHTS TURN RIGHT, IMMEDIATELY TURN LEFT INTO N14. PROCEED INTO N1(JHB) PROCEED ALONG N1 (JHB) INTO N3, TURN LEFT INTO OLD HEIDELBURG RD, AND TURN RIGHT INTO BLACK REEF RD. TURN RIGHT, PROCEED WITH BLACK REEF RD. JOIN KGOTSO STR, PROCEED INTO NATALSPRUIT TAXI RANK DROP –OFF AND LOAD. RETURN THE SAME ROUTE.

ALTERNATIVE ROUTE: FROM BLOED MALL TAXI RANK TURN RIGHT INTO BLOED STR, AND LEFT INTO THABO SEHUME (ANDRIES) STR. PROCEED INTO NELSON MANDELA DRIVE, JOIN R21. PROCEED AND JOIN R24 (JHB) JOIN N3. TURN LEFT INTO OLD HEIDELBURG RD, AND TURN RIGHT INTO BLACK REEF RD, TURN RIGHT . PROCEED WITH BLACK REEF RD. JOIN KGOTSO STR, PROCEED INTO NATALSPRUIT TAXI RANK DROP-OFF AND LOAD.

7.1.1.9. BLOED STREET TAXI RANK (Origin), Esangweni (Esangweni) (Destination) -GTSH(SITA)3307(1001051000JB10197755)FROM BLOED MALL TAXI RANK TURN RIGHT INTO BLOED STR, AND TURN LEFT INTO SCHUBART STR. PROCEED TO CORRECTIONAL SERVICES. PROCEED WITH BEN SCHOEMAN HIGHWAY. JOIN N14, PROCEED INTO N1(JHB) OFF –RAMP INTO ALLAN ROAD. PROCEED INTO MODDERFONTEIN RD. PROCEED AND TURN LEFT INTO E.T MDAKA AVENUE, TURN LEFT INTO MADUNA DRIVE. TURN LEFT INTO NYATHI STR. TURN LEFT INTO ANDREW MAPHETO DRIVE. TURN RIGHT INTO BENDI STR. TURN LEFT INTO THITENG / ESANGWENI TAXI RANK. DROP-OFF AND LOAD.RETURN THE SAME ROUTE.

FROM BLOED TAXI RANK TURN RIGHT INTO BLOED STR, TURN LEFT INTO ANDRIES STR. PROCEED AND TURN RIGHT INTO NELSON MANDELA DRIVE. PROCEED INTO M18 (CENTURION). TURN RIGHT INTO EUFEES RD (M7) IMMEDIATELY TURN LEFT INTO M14. PROCEED INTO N1 (JHB) OFF-RAMP INTO ERASMUS (OLD JHB RD). PROCEED AND TURN RIGHT INTO BRAKFONTEIN RD. (R562). PROCEED AND TURN RIGHT INTO MODDERFONTEIN RD. PROCEED AND TURN LEFT INTO E.T MDAKA AVENUE. TURN LEFT INTO MADUNA DRIVE . TURN LEFT INTO NYATHI STR. TURN LEFT INTO ANDREW MAPHETO DRIVE . TURN RIGHT INTO BENDI STR. TURN LEFT INTO THITENG / ESANGWENI TAXI RANK DROP –OFF AND LOAD.

ALTERNATIVE ROUTE: FROM BLOED MALL TAXI RANK TURN RIGHT INTO BLOED STR, TURN LEFT INTO THABO SEHUME (ANDRIES) STR. PROCEED TO M18 (OLIFANTSFONTEIN RD) TURN RIGHT INTO R562 (MIDRAND).

PROCEED AND TURN LEFT INTO INDUSTRIAL RD. PROCEED INTO RTJ NAMANE DR. PROCEED AND RIGHT INTO ANDREW MAPHETO DR. PROCEED AND TURN LEFT INTO BENJAMIN STR. PROCEED AND TURN LEFT INTO THITENG TAXI RANK DROP-OFF AND LOAD.

1)	AOGPGP0127376	2) ANTHONY KABELO BABILI	3) PO BOX 385, DE	NNEBOOM, TSHWANE, 0160
	9	8408045281083	Mamelodi Local L	ong Distance Taxi Association
4)	not available	New OL	5) 1 x 15 (Seating)	
6)			Gazette Number:	GPGTSHW914 (17 Jul 2019)

7.1.) Proposed List of Routes

7.1.1.) Minibus taxi-type service

7.1.1.1. MAHUBE VALLEY (MAMELODI EAST) (Origin), CENTURION CBD MAIN TAXI RANK (Destination) -GPTSH(MALLDTA)2114(1000PR1001U900195631)From Mahube Maxcity Taxi Rank turn left to Hans Strydjom Road proceed turn left into Hector Peterson Avenue proceed to Lusaka at Trafic Circle on Konyane Street offload and load and get back to Hector Peterson Road proceed into Hector Peterson Avenue proceed past Kgarara Avenue on the left proceed past Tepanyeko Avenue on the right proceed pick - up at corner at Tshukudu street next to Victory General Dealer proceed past Meetsee - A - Bophelo Primary School on the right proceed past Benjamin Seema street proceed past Maswanganye street proceed past Benjamin Seema street on the right proceed Shubane Street on the left past Napasadi Street on the right proceed past the clinic on the left past Ndwandwa Street on the right past Rev. Smith Street on the right turn left into Hans Strydjom proceed past Shilovane Street proceed past Mohwelere street / Hintercand Avenue and Vista University Campus on the right proceed past Hartherland Landfill Road on the left proceed past Nellmapuis on the right proceed past Alwyn street on the right proceed past Pretoria road (104) proceed and turn right into the N4 Pretoria highway past Gateway industrial park on the right proceed to Simon Vermooten drive off- ramp on the left past Rousseau road off - ramp on the left past Watermeyer street off -ramp on the left proceed past CSIR on the left and turn left into the (N1) Johannesburg proceed past the King highway bridge proceed past Meiring Nause (M6) off - ramp on the laft proceed past Lynnwood road off- ramp on the left past Garsfontein road bridge (M10) proceed past Rigel Avenue off-ramp on the left proceed past OR Tambo International Airport (21) proceed at (M18) Botha Avenue. From (N1) Johannesburg South proceed on (M18) Botha Avenue and turn right into Alexandra roads proceed past Jean Avenue proceed past Agri company offices on the right offload and load proceed and turn left into john Vooster Drive (M17) proceed past the engine garage on the right proceed past the highveld Spar shopping centre on the right offload and load proceed past Golf Estate on the left offload and load proceed past Golf Estate on the left offload and load past Damelin College on the right on the right and proceed past Nellmapius Raod and turn right into South downs Mall drop off and load proceed and back with John Vooster Drive (M17) to the CBD Taxi Rank, Centurion Drop Off. RETURN JOURNEY

Pick- up from the CBD Taxi Rank in Centurion turn right into Lechen Avenue and turn right into South Street past Continental Tyres and Tiger Wheel and tyre and turn right into Heuwel Street proceed and turn left into John Vooster Drive 0(M17) proceed past the Centurion gate Mall and turn left into (N1) Polokwane Highway and proceed in the same route in reverse and drop – off Lusaka at the Traffic Circle on Kenyana street.

7.1.1.2. MAHUBE VALLEY (MAMELODI EAST) (Origin), Akasia (Northern Pretoria) (Destination) -

GPTSH(MALLDTA)2012A1(1000PR1201GG00195633)From Mamelodi East Taxi Rank (Mahube) turn left into Tsamaya Drive proceed at Balebogeng turn right into Cross Street proceed turn left into Ledwaba street proceed turn left into Sibande street proceed turn left into Tsomo Street proceed at the Traffic Circle turn left into Shabangu Street proceed at Maseko temporary allocated Taxi Rank load and turn right into Pitje Street proceed at Traffic Circle turn left into Sekhukhune Street proceed at Traffic Circle turn right into Kubone Street proceed at Traffic Circle turn left into Maphalla Street proceed at Traffic Circle load and turn left into Denneboom Drive proceed turn right at Stormvoel Road proceed turn right Jan Cotzee Street proceed at Spar Shopping Centre offload proceed at Baviaan Road turn right proceed turn left into Zambezi Drive using our original Road to Akasia and back.

- 7.1.1.3. DENNEBOOM/MAMELODI EAST TAXI RANK (Origin), DENNEBOOM/MAMELODI MAIN TAXI RANK (Destination) -GPTSH(MALLDTA)2115(1001QA1001P900195634)Dennboom into Tsamaya road and turn left and proceed into Stormvoel road proceed and pass Eersterus load and offload and proceed straight to East Lynn load and offload and proceed into Traffic Circle turn right into Fry Street proceed and turn left into Benswart Street proceed into Cordonia street offload and load proceed into Waverley Mall load and offload turn left into Heritzog proceed into Frates road and turn left load and offload proceed into Benswart Street turn right load and offload proceed into D. F. Malan Drive proceed into Mayville mall load and offload using Van Rensberg road turn right Mansfield Ave proceed into Fred Nicholson Street load and offload proceed pass Eugen Marais Hospital load and offload proceed cross Voortrekker road load and offload turn right into Hendrick Verwoed Drive proceed and turn left into Benswart road load and offload proceed into Ired not fload proceed into Ired pass Eugen Marais Hospital load and offload proceed cross Voortrekker road load and turn left into Stormvoel road load and offload proceed pass EastLynn load and offload proceed into Gload proceed into Ired not fload turn right into Hendrick Verwoed Drive proceed and turn left into Benswart road load and offload proceed into Denneboom.
- 7.1.1.4. Eerste Fabrieke (Eerste Fabrieke Station) (Origin), NELLMAPIUS MAIN TAXI RANK (Destination) -GPTSH(MALLDTA)2116(1000PP1001Q900195635)EERSTE FABRIEKE TAXI RANK TO LUSAKA VIA NELLMAPUIS From Eerste Fabrieke Taxi rank proceed turn left into Alwyn Street load and offload proceed into Traffic circle load and offload turn left into Hanstrydom road load and offload proceed turn right into Hatherley road load and offload proceed into Hatherley Cemetry and surrounding sections (Areas) load and offload turn and return back to Hanstrydom turn right

proceed load and offload proceed turn right into Mohwelere Street load and offload proceed turn right to Hanstrydom proceed load and offload into Mahube Valley Maxcity proceed to StoffelPark load and offload return using the same route to Eerste Fabrieke Station.

7.1.1.5. DENNEBOOM STATION MAIN TAXI RANK (Origin), CENTURION CBD MAIN TAXI RANK (Destination) -GPTSH(MALLDTA)2117(1001MY1001U900195637)From DenneboomTaxi rank turn left into Tsamaya Road proceed at Masakhane Bridge ¡V turn left into Watloo road proceed and join Watermeyer road, turn right into N4 highway proceed and turn left into N1 Johannesburg highway ¡V proceed until John Vorster Drive offramp ¡V proceed until Lenchen Avenue North ¡V turn right and turn left into Centurion Taxi Rank and return (Back to Denneboom) turn into South street and turn left into Hendrick Verwoed (R25)street change into John Vorster drive Witbank and proceed / turn left into Watermeyer road ¡V change into Watloo road and turn left into Zasm road into Denneboom Taxi Rank. fæ ALTENATIVE ROAD FROM DENNEBOOM TO CENTURION TAXI RANK

From Denneboom Taxi rank turn left to Tsamaya road, proceed straight to Sternvoort Road _iV turn left into Petrolium road, proceed, turn right to Watloo Road, turn left into Pretoria Road proceed and turn right into Hans Strydjom road _iV proceed straight and join Delmas road join Littleton road _iV turn right into Centurion Taxi rank _iV offload and load turn right into Botha street, again go back to Denneboom Taxi Rank in Mamelodi using the same route. fæ ALTENATIVE ROAD FROM CENTURION TO DENNEBOOM TAXI RANK

Turn left into Botha Ave, proceed turn right into M10, left into Sunderland Ridge, proceed to M10 Garsfontein, proceed pass R21, proceed pass M29 proceed pass M57, proceed pass M50 Delmas Road, proceed pass M33 into Lynwood Ridge, proceed pass M30 into Menlyn proceed pass Gildah Street proceed pass S. T. Barnard Road proceed pass M11 Atterbury Road proceed pass M6 Onbekend Road, proceed pass Silverlake, proceed to Circle pass over N4 Witbank Highway turn into Pretoria Road, proceed turn left into Simon Vermoeten Road ¡V proceed into Watlooo Road and turn into right into Tsamaya Road into Denneboom Taxi Rank.

- 7.1.1.6. DENNEBOOM STATION MAIN TAXI RANK (Origin), Monsterloos (Greater Groblersdal Rural) (Destination) -GPTSH(MALLDTA)2011(1001MY520B5S10170127)FROM DENNEBOOM TAXI RANK VIA TSAMAYA ROAD, TURN LEFT AT HANS STRYDJOM ROAD, PROCEED AND JOIN R573 ROAD, TURN RIGHT AT MOLOTO ROAD, PROCEED STRAIGHT PAST KWAMHLANGA, TURN RIGHT AT MOTETI ROAD PAST PHILADELPHIA HOSPITAL. TURN LEFT AT R25 ROAD, PROCEED RIGHT AT R33 ROAD AND PROCEED PAST GROBLERSOAL THROUGH JAN VAN RIEBECK STREET, TURN LEFT AT MOTETEMA ROAD, PROCEED PAST MOTETEMA, PROCEED PAST TAFELKOP, TURN RIGHT AT R759 ROAD PROCEED AND GET INTO MONSERLUS TAXI RANK, OFFLOAD AND LOAD RETURN BACK TO DENNEBOOM TAXI RANK USING THE SAME ROUTE.
- 7.1.1.7. MAMELODI DENNEBOOM TAXI RANK (Origin), Daveyton Square (Daveyton Square) (Destination) -GPTSH(MALLDTA) 2113(1001KB1000P610195630)From Mahube Maxcity Taxi Rank turn left into M8 proceed to Hans Strydom (Solomon Mahlangu) M10 road load and offload, pass Vista University load and offload proceed to Nellmaphius load and offload proceed to Trade Centre Six Fountains load and offload , proceed turn left into Graham road M6 (Onbekend), proceed pass Silverlakes offload and turn into R25 load and offload , proceed pass Wellbekend Police Station load and offload, turn left into R50 Delmas road proceed and turn right into Hollfontein road proceed into Ethwathwa proceed into Esselen street load and offload, proceed into the Circle turn left and proceed into SquareTaxi Rank load and offload using the same route back to Mamelodi Maxcity Taxi Rank. On return:From Square Mall Taxi Rank turn right into Esselen street straight to the Circle Jan Heald street proceed straight to Kingsway road and turn right into Pretoria R51, proceed straight into M44 Bronkhorspruit road and turn left into

Pamona M32, proceed straight into R24 and turn right no recond rcs1, proceed into R21 to N1 North, proceed into N4 East ramp, proceed into Watermeyer off ramp North, proceed straight into Watloo road over Masakhane Bridge into Tsamaya turn right into Denneboom Taxi Rank load and offload, proceed into Tsamaya turn right and proceed to Mahube Maxcity Taxi Rank, turn back using the same route to Daveyton Square Taxi Rank.

Alternative Route

From Square Mall Taxi Rank turn right into Esselen street straight to the Circle Jan Heald street proceed straight to Kingsway road and turn right straight to Springs road R51 turn right into M44 Bronkhorspruit road, turn left into M32 Pamona road, proceed into R23 and proceed into R21 to N1 North, proceed into Stormvoel offramp, proceed and turn right into Stormvoel road, proceed into baviaanspoort and turn left and proceed turn right into Eastlynn Satelite Taxi rank load and offload, proceed into Stormvoel road proceed into Tsamaya road turn right into Denneboom Taxi Rank load and offload, proceed to Mahube Maxcity Taxi Rank.

- 7.1.1.8. MAMELODI DENNEBOOM TAXI RANK (Origin), Akasia (Northern Pretoria) (Destination) -GPTSH(MALLDTA)2012(1001KB1201GG00170129)MAMELODI TO WONDERPARK FROM MAMELODI EAST TAXI RANK(MAHUBE) TURN RIGHT INTO HANS STRYDJOM, TURN LEFT INTO BAVIAANSPOORT WEG, PROCEED INTO ZAMBESI DRIVE, PROCEED PASS KOLONADE SHOPPING COMPLEX OFFLOADING, PROCEED PASS SINOVILLE. OFFLOAD AND PROCEED PASS WONDERBOOM STATION, OFFLOAD AND TURN LEFT INTO GERITZ MARITZ STREET, PROCEED AND TURN LEFT INTO BRITS ROAD, PROCEED AND TURN RIGHT INTO WONDERPARK SHOPPING CENTRE. OFFLOAD AND LOAD, RETURN BACK TO MAMELODI EAST (MAHUBE) TAXI RANK USING THE SAME ROUTE.
- 7.1.1.9. DENNEBOOM STATION MAIN TAXI RANK (Origin), BRONKHORSPRUIT MAIN TAXI RANK (Destination) -GPTSH(MALLDTA)2010.INP(1001MY10020800056761)FROM DENNEBOOM STATION MAIN TAXI RANK, LOAD,

TURN LEFT INTO MASAKHANE ROAD, PROCEED STRAIGHT INTO WATLOO ROAD, TURN LEFT INTO CHURCH STREET, PROCEED SILVERTON, PROCEED INTO PRETORIA STREET, LOAD, PROCEED AND TURN LEFT INTO KRUGER STREET, PROCEED AND TURN RIGHT INTO BRONKHOSPRUIT MAIN TAXI RANK, OFFLAOD AND LOAD,

RETURN USING THE SAME ROUTE.

7.1.1.1 DENNEBOOM STATION MAIN TAXI RANK (Origin), KWANDEBELE – KWA MHLANGA MAIN TAXI RANK* (Destination) - GPTSH(MALLDTA)2007.INP(1001MY10021R00056758)FROM DENNEBOOM STATION MAIN TAXI RANK, LOAD, TURN RIGHT INTO TSAMAYA ROAD, PROCEED AND TURN LEFT INTO HANS STRYDOM ROAD, PROCEED STRAIGHT R573, PROCEED AND TURN RIGHT INTO MOLOTO ROAD, PROCEED AND TURN LEFT INTO KWA MHLANGA TAXI RANK, OFFLOAD AND LOAD.

RETURN BACK USING SAME ROUTE.

7.1.1.1 DENNEBOOM STATION MAIN TAXI RANK (Origin), FALBANK MAIN TAXI RANK* (Destination) -GPTSH(MALLDTA)2008.INP(1001MY10021S00056759)FROM DENNEBOOM STATION MAIN TAXI RANK, LOAD, TURN RIGHT INTO TSAMAYA ROAD, PROCEED AND TURN LEFT INTO HANS STRYDOM STREET, PROCEED STRAIGHT INTO R573, PROCEED AND TURN RIGHT INTO MOLOTO ROAD, PROCEED TO MOLOTO VILLAGE, OFFLOAD, PROCEED AND TURN INTO R568, PROCEED AND TURN LEFT INTO VALBANK ROAD, PROCEED AND TURN RIGHT INTO VALBANK MAIN TAXI RANK. OFFLOAD AND LOAD.

RETURN BACK USING SAME ROUTE

7.1.1.1 DENNEBOOM STATION MAIN TAXI RANK (Origin), BELLE OMBRE MAIN TAXI RANK (Destination) -GPTSH(MALLDTA)2001.A1(1001MY1001R900056746)FROM DENNEBOOM STATION MAIN TAXI RANK, LOAD, TURN LEFT INTO TSAMAYA ROAD, PROCEED INTO STORMVOEL ROAD, PROCEED TO WATLOO STATION, OFFLOAD AND LOAD, PROCEED TO EERSTERUS STATION, OFFLOAD AND LOAD, PROCEED TO EASTLY SHOPPING CENTER, OFFLOAD AND LOAD, PROCEED AND TURN LEFT INTO C.R SWART AVENUE, PROCEED INTO MICHEAL BRINK STREET, PROCEED TO VILLERIA, DROP OFF AN DLOAD, PROCEED TO GEZINA, DROP OFF AND LOAD, PROCEED AND TURN LEFT INTO HVERWOERD 9TH AVENUE, DROP OFF AND LOAD, TURN RIGHT INTO DOCTOR SAVAGE ROAD, PROCEED TO HF VERWOERD HOSPITAL, DROP OFF AND LOAD, PROCEED AND TURN RIGHT INTO BLOED STREET, PROCEED TO PRINSLOO TAXI RANK, OFFLOA, PROCEED AND TURN RIGHT INTO JERUSALEM STREET, PROCEED AND TURN RIGHT INTO BOOM STREET, OFFLOAD, PROCEED TO MARABASTAD/BELLE OMBRE MAIN TAXI RANK, OFFLOAD AND LOAD,

RETURN ROUTE:

FROM MARABASTAD/BELLE OMBRE MAIN TAXI RANK, LOAD, TURN LEFT INTO BOOM STREET, TURN LEFT INTO VOORTEKKER ROAD, PROCEED AND TURN RIGHT INTO FREDERIKA STREET, OFFLOAD AND LOAD, TURN RIGHT INTO FRATES STRET, PROCEED AND TURN LEFT INTO MICHAEL BRINK STREET, OFFLOAD AND LOAD,...CONTINUE USING SAME ROUTE AS TAKEN WHEN COMING TO BELLE OMBRE, ALL THE WAY BACK TO DENNEBOOM STATIO MAIN TAXI RANK.

7.1.1.1 DENNEBOOM STATION MAIN TAXI RANK (Origin), Pretorius & Van Der Waldt (Pretorius & Van Der Waldt) (Destination) - GPTSH(MALLDTA)2002(1001MY1000L800056748)FROM DENNEBOOM STATION MAIN TAXI RANK, LOAD, TURN LEFT INTO MASAKHANE ROAD, PROCEED STRAIGHT INTO WATLOO ROAD, TURN RIGHT INTO PRETORIA STREET, PROCEED TO SILVERTON, OFFLOAD AND LOAD, PROCEED STRAIGHT INTO CHURCH STREET, OFFLOAD AND LOAD, PROCEED AND TURN RIGHT INTO VAN DER WALT STREET, OFFLOAD AND LOAD.

RETURN ROUTE: FROM PRETORIA VAN DER WALT STREET INFORMAL TAXI, LOAD, TURN RIGHT INTO BOOM STREET, TURN RIGHT INTO PRINSLOO STREET, PROCEED AND TURN LEFT INTO CHURCH STREET,...PROCEED USING THE SAME ROUTE BACK TO DENNEBOOM STATION MAIN TAXI RANK.

7.1.1.1 DENNEBOOM STATION MAIN TAXI RANK (Origin), MAMELODI DENNEBOOM TAXI RANK (Destination) -GPTSH(MALLDTA)2003(1001MY1001KB00056749)FROM DENNEBOOM TAXI RANK LOAD AND PROCEED AND TURN RIGHT INTO TSAMAYA, PROCEED AND TURN RIGHT INTO BUFFERZONE SECTION, OFFLOAD AND LOAD, PROCEED TO IKAGENG SECTION, OFFLOAD AND LOAD, PROCEED TO EXTENTION 6, OFFLOAD AND LOAD ALL THE WAY, PROCEED TO EXTENTION 5, OFFLOAD AND LOAD.

RETURN ROUTE, FROM EXTENTION 5 TO DENNEBOOOM, FROM EXTENTION FIVE LOAD, RETURN USING THE SAME ROUTE, LOADING AND OFFLOADNG ALL THE WAY.

7.1.1.1 DENNEBOOM STATION MAIN TAXI RANK (Origin), MAMELODI DENNEBOOM TAXI RANK (Destination) -

GPTSH(MALLDTA)2004(1001MY1001KB00056750)FROM DENNEBOOM TAXI RANK, LOAD AND TURN RIGHT INTO TSAMAYA ROAD, OFFLOAD AND LOAD, PROCEED TO MAHUBE VALLEY, TURN RIGHT INTO BOKAMOSO ROAD, OFFLOAD AND LOAD, PROCEED AND TURN RIGHT INTO HECTOR PETERSON STREET, OFFLOAD AND LOAD, PROCEED AND TURN LEFT INTO TSAMAYA ROAD, OFFLOADN AND LOAD ALONG THE WAY, AND TURN LEFT INTO DENNEBOOM TAXI RANK, OFFLOAD AND LOAD.

RETURN USING SAME ROUTE

- 7.1.1.1 DENNEBOOM STATION MAIN TAXI RANK (Origin), MAMELODI DENNEBOOM TAXI RANK (Destination) -GPTSH(MALLDTA)2005(1001MY1001KB00056751)FROM DENNEBOOM TAXI RANK TURN RIGHT INTO TSAMAYA ROAD, PROCEED AND TURN RIGHT INTO SHILOVANE STREET, PROCEED AND TURN LEFT INTO HANS STRYDOM STREET, PROCEED AND TURN RIGHT INTO HECTOR PETERSON, PROCEED AND PASS PHASE 5 SECTION, PROCEED TO SECTION 11, OFFLOAD AND LOAD, PROCEED TO SECTION EXTENTION 22, OFFLOAD AND LOAD AFTER TRAFFIC CIRCLE MAKE A U-TURN INTO HECTOR PETERSON AND RETURN USING THE SAME ROUTE.
- 7.1.1.1 DENNEBOOM STATION MAIN TAXI RANK (Origin), MACHIDING MAIN TAXI RANK* (Destination) -GPTSH(MALLDTA)2006.INP(1001MY10021Q00056755)FROM DENNEBOOM STATION MAIN TAXI RANK, LOAD, TURN RIGHT INTO TSAMAYA ROAD, TURN LEFT INTO HANS STRYDOM ROAD, PROCEED STRAIGHT INTO R573, PROCEED AND TURN RIGHT INTO MOLOTO ROAD, PROCEED AND PASS KWA MHLANGA, PROCEED AND TURN RIGHT INTO DENILTON TAXI RANK, OFFLOAD ONLY, PROCEED AND TURN RIGHT INTO MOLOTO ROAD, PROCEED AND TURN LEFT INTO MACHIDING ROAD, PROCEED AND TURN RIGHT INTO MOLOTO ROAD, RIGHT INTO DENILTON TAXI RANK, OFFLOAD ONLY, PROCEED AND TURN RIGHT INTO MACHIDING MAIN TAXI RANK, OFFLOAD AND LOAD.

RETURN BACK USING SAME ROUTE:

7.1.1.1 DENNEBOOM STATION MAIN TAXI RANK (Origin), BELLE OMBRE MAIN TAXI RANK (Destination) -GPTSH(MALLDTA)2001(1001MY1001R900056743)FROM DENNEBOOM STATION MAIN TAXI RANK, LOAD, TURN LEFT INTO TSAMAYA ROAD, PROCEED INTO STORMVOEL ROAD, PROCEED TO WATLOO STATION, OFFLOAD AND LOAD, PROCEED TO EERSTERUS STATION, OFFLOAD AND LOAD, PROCEED TO EASTLY SHOPPING CENTER, OFFLOAD AND LOAD, PROCEED AND TURN LEFT INTO C.R SWART AVENUE, PROCEED TO KILNER PARK SHOPPING CENTER, OFFLOAD AND LOAD, PROCEED AND TURN RIGHT INTO SOUTPANSBERG ROAD, OFFLOAD AND LOAD, PROCEED TO QUEENSWOOD SHOPPING CENTER, OFFLOAD AND LOAD, PROCEED TO RIETEN DALE OLD AGE HOSPITAL, OFFLOAD AND LOAD, PROCEED STRAIGHT INTO DOCTOR SAVAGE ROAD, TURN RIGHT INTO BLOED STREET, PROCEED TO BLOED STREET TAXI RANK, OFFLOAD, PROCEED AND TURN RIGHT INTO JERUSALEM STREET, OFFLOAD, TURN RIGHT INTO BOOM STREET, OFFLOAD, PROCEED TO MARABASTAD/BELLE OMBRE MAIN TAXI RANK, OFFLOAD AND LOAD, RETURN BACK USING THE SAME ROUTE.

1) AOGPGP0127377 2) S PHOSHOKO 7605285331087	 3) 19 LETSATSI STREET, SAULSVILLE, TSHWANE,
5	0125 Atteridgeville Saulsville Taxi Owners Association
4) not available New OL6)	5) 1 x 15 (Seating) Gazette Number: GPGTSHW914 (17 Jul 2019)

7.1.) Proposed List of Routes

7.1.1.) Minibus taxi-type service

7.1.1.1. MPHALANE MAIN TAXI RANK (Origin), BLOED STREET RETAIL PARK MAIN TAXI RANK (Destination) -GPTSHASTOA0201(1000K01001Q500052573)FROM MPHALANE MAIN TAXI RANK,LOAD,TURN INTO RIGHT INTO MAUNDE STREET,TURN LEFT INTO HLAHLA STREET,TURN RIGHT INTO MAREKA STREET,JOIN SEISO STREET,TURN RIGHT INTO R104, PROCEED ,DROP OFF AND LOAD,TURN LEFT INTO BOOM STREET,TURN LEFT INTO ANDRIES STREET,TURN RIGHT INTO VERMEULIN STREET,TURN LEFT INTO DU-TOIT STREET, ENTER BLOED STREET RETAIL PARK MAIN TAXI RANK.

RETURN:

FROM PRETORIA RETAIL PARK MAIN TAXI RANK,LOAD,TURN LEFT INTO BLOED STREET,TURN LEFT INTO DF MALAN ROAD,TURN RIGHT INTO R104, DROP OFF AND LOAD,PROCEED STRAIGHT,TURN LEFT INTO SEISO STREET,JOIN MAREKA STREET,TURN LEFT INTO HLAHLA STREET, TURN RIGHT MAUNDE STREET,DROP OFF AND LOAD ,PROCEED INTO EXTENTION 6,7,17 DROP OFF ONLY,RETURN BACK TO MPHALANE MAIN TAXI RANK.

7.1.1.2. MPHALANE MAIN TAXI RANK (Origin), BLOED STREET RETAIL PARK MAIN TAXI RANK (Destination) -GPTSHASTOA0201A1(1000K01001Q500052574)ALTERNATIVE:A1

FROM MPHALANE MAIN TAXI RANK,LOAD,TURN RIGHT INTO R104,TURN LEFT INTO PAND ROAD,DROP OFF AND LOAD,PROCEED TO LUITUS TURN RIGHT INTO ARCADIAN,OFFRAMP INTO N4 TO KWAGAA PLAZA,JOIN VOM HAGEN STREET,TURN RIGHT DF MALN ,TURN LEFT INTO STRUBEN STREET,TURN RIGHT INTO SHURBAT STREET,TURN LEFT INTO VERMEULIN STREET,TURN LEFT INTO DU-TOIT STREET,ENTER BLOED STREET RETAIL PARK MAIN TAXI RANK.

RETURN:

FROM PRETORIA RETAIL PARK MAIN TAXI RANK,LOAD,TURN LEFT INTO BLOED STREET,TURN LEFT INTO DF MALAN ROAD,TURN LEFT INTO VOM-HAGEN STREET,JOIN N4,OFF-RAMP JOIN ARCADIAN STREET,PROCEED TURN LEFT INTO LAUTUS STREET,PASS LUITUS SECTION JOIN R104,DROP OFF,TURN LEFT INTO MASUPA STREET,ENTRE MPHALANE MAIN TAXI RANK.

7.1.1.3. MPHALANE MAIN TAXI RANK (Origin), VANDERWALT STREET TAXI RANK (Destination) -

GPTSHASTOA0202(1000K01000LC00052575)FROM MPHALANE MAIN TAXI RANK,LOAD,TURN RIGHT INTO MAUNDE STREET,TURN LEFT INTO KWAGGA ROAD,TURN RIGHT INTO SOUTER STREET,DROP OFF AND LOAD,JOIN SCHUMAN STREET,DROP OFF ONLY,PROCEED ,TURN LEFT INTO DU-TOIT STREET,DROP OFF,TURN LEFT INTO PRETORIUS STREET,TURN RIGHT INTO WANDER-WALT STREET, WANDER WALT TAXI RANK.

RETURN:

FROM WANDER- WALT MAIN TAXI RANK,LOAD,TURN LEFT INTO PROES STREET,TURN LEFT INTO SCHURBAT STREET,TURN RIGHT INTO SKINNNER STREET, JOIN MICHEL STREET,DROP OFF AND LOAD,TURN LEFT INTO KWAGGA ROAD,DROP OFF AND LOAD,TURN RIHGT INTO MAUNDE STREET,ENTER MPHALANE MAIN TAXI RANK.

ALTERNATIVE RETURN:

FROM WANDER- WALT MAIN TAXI RANK,LOAD,TURN LEFT INTO PROES STREET,RIGHT INTO DF MALAN ROAD TURN LEFT INTO VOM-HAGEN STREET,JOIN N4 PROCEED INTO KWAGGA PLAZAAR,OFF-RAMP AND JOIN ACADIAN STREET,PROCEED INTO KALAFONG HOSPITAL ,DROP OFF ONLY,TURN RIGHT INTO MORWE STREET,TURN LEFT INTO KOMANE STREET,TURN RIGHT INTO RAMUSHU STREET,DROP OFF ONLY,TURN LEFT INTO SEKHU STREET,TURN RIGHT INTO RAMOKGOPA STREET,ENTER MPHALANE MAIN TAXI RANK.

7.1.1.4. ATTERIDGEVILLE MPHALANE MAIN TAXI RANK (Origin), LAUDIUM MAIN TAXI RANK (Destination) -GPTSHASTOA0203(1000JT1001QF00052576)FROM MPHALANE MAIN TAXI RANK,LOAD,TURN RIGHT INTO MAUNDE STREET,PROCEED STRAIGHT INTO ISCOR TAXI RANK DROP ONLY,ALONG THE ROUTE OF DROP OFF AND LOAD,TURN LEFT INTO KWAGA ROAD,TURN RIGHT INTO TRANSORANGE STREET,DROP OFF AND LOAD,TURN LEFT INTO KWAGA ROAD,TURN RIGHT INTO JEWEL STREET,TURN RIGHT INTO TANGERINE STREET,PROCEED STRAIGHT TO 9TH STREET,ENTER LAUDIUM MAIN TAXI RANK.

RETURN:

FROM LAUDIUM MAIN TAXI RANK,LOAD,TURN LEFT INTO JEWEL STREET,PROCEED AND TURN LEFT INTO KWAGA ROAD,TURN LEFT INTO ISCOR TAXI RANK DROP OFF AND LOAD,TURN RIGHT INTO MAUNDE STREET,DROP OFF ONLY,PROCEED AND DROP OFF INTO BRAZAVILLE,EXTENTION 6,DROP OFF ONLY,EXTERNTION 17, PHOMOLONG DROP OFF ONLY,JOIN MAUNDE STREET, ENTER MPHALANE MAIN TAXI RANK.

- 7.1.1.5. MPHALANE MAIN TAXI RANK (Origin), ISCOR MAIN TAXI RANK (Destination) -GPTSHASTOA0204(1000K01000K900052581)FROM MPHALANE MAIN TAXI RANK,TURN RIGHT INTO MAUNDE STREET,PROCEED STRAIGHT TURN LEFT INTO SEKHU STREET,TURN RIGHT INTO MORWE STREET,TURN LEFT INTO TLOU STREET,TURN RIGHT INTO R104,TURN LEFT INTO CITRON STREET,TURN LEFT INTO MAKHOSONKE STREET,TURN LEFT INTO RUTH FIRST,JOIN CITRON STREET,TURN LEFT INTO TLOU STREET,TURN RIGHT INTO MORWE STREET,TURN LEFT INTO SEKHU STREET,TURN LEFT INTO MAUNDE STREET,PROCEED STRAIGHT INTO ISCOR MAIN TAXI RANK, RETURN SAME ROUTE
- 7.1.1.6. ATTERIDGEVILLE MPHALANE MAIN TAXI RANK (Origin), SAUSVILLE STATION MAIN TAXI RANK (Destination) -GPTSHASTOA0205(1000JT1000K100052583)FROM ATTRIDGEVILLE MAIN TAXI RANK,LOAD,TURN LEFT INTO MAUNDE STREET,TURN RIGHT INTO MASUPA STREET,PROCEED STRAIGHT,PASS SAULSVILLE STATION,DROP OFF AND LOAD,TURN RIGHT INTO SEKHU STREET,DROP OFF AND LOAD,TURN RIGHT INTO MAUNDE STREET,ENTRE MPHALANE MAIN TAXI RANK.RETURN BACK USING THE SAME ROUTE
- 7.1.1.7. ATTERIDGEVILLE MPHALANE MAIN TAXI RANK (Origin), SAUSVILLE STATION MAIN TAXI RANK (Destination) -GPSHASTOA0205A1(1000JS1000K100052586)ALTERNATIVE:A1 FROM MPHALANE MAIN TAXI RANK ,LOAD,TURN LEFT INTO MAUNDE STREET,PROCEED STRAIGHT INTO PHOMOLONG SECTION,DROP OFF AND LOAD ,BRAZAVILLE, DROP OFF AND LOAD MABUNDA SECTION,DROP OFF AND LOAD,EXTENTION 17,DROP OFF AND LOAD,SUPERMAKET DROP OFF AND LOAD,TURN LEFT INTO MOJAJI STREET,TURN LEFT INTO TLHAKOLE STREET,TURN RIGHT INTO CHAUKE STREET, PROCEED TURN

LEFT INTO MASUPA STREET.PROCEED STRAIGHT INTO SAUSVILLE STATION.RETUN BACK SAME ROUTE. BACK TO MPHALANE MAIN TAXI RANK.

- 7.1.1.8. MPHALANE MAIN TAXI RANK (Origin), KALAFONG HOSPITAL TAXI RANK (Destination) -GPTSHASTOA0206(1000K01000K300052588)FROM MPHALANE MAIN TAXI RANK, ,TURN LEFT INTO MAUNDE STREET, TURN LEFT INTO KHOZA STREET, DROP OFF AND LOAD, PROCEED STRAIGHT TO TECHNICAL, DROP OFF AND LOAD, TURN RIGHT INTO KALAFONG MAIN TAXI RANK, RETURN BACK SAME ROUTE TO MPHALANE MAIN TAXI RANK
- 7.1.1.9. MPHALANE MAIN TAXI RANK (Origin), KALAFONG HOSPITAL TAXI RANK (Destination) -GPTSHASTOA0206A1(1000K01000K300052589)ALTERNATIVE A1: FROM MPHALANE MAIN TAXI RANK, LOAD, TURN RIGHT INTO MAUNDE STREET, DROP OFF AND LOAD, TURN LEFT INTO HLAHLA STREET, TURN RIGHT INTO MAREKA STREET, JOIN SEEISO STREET, DFROP OFF AND LOAD, TURN RIGHT INTO KALAFONG HOSPITAL, DROP OFF AND LOAD, RETURN BACK SAME ROUTE TO MPHALANE MAIN TAXI RANK
- 7.1.1.1 MPHALANE MAIN TAXI RANK (Origin), LAUDIUM MAIN TAXI RANK (Destination) -GPTSHASTOA0207(1000K01001QF00052590)FROM MPHALANE MAIN TAXI RANK,LOAD,TURN INTO RIGHT INTO MAUNDE STREET, DROP OFF AND LOAD, TURN RIGHT INTO KWAGA ROAD, TURN RIGHT INTO SCHURINEBERG STREET, ENTRE LADIUM MAIN TAXI RANK

RETURN:

FROM LAUDIUM MAIN TAXI RANK, LOAD, TURN RIGHT INTO SCHURINEBERG STREET, TURN LEFT INTO KWAGA ROAD, TURN LEFT INTO MAUNDE STREET, DROP OFF AND LOAD, PROCEED INTO EXTENTION 6,7,17, DROP OFF AND LOAD, RETURN BACK TO MPHALANE MAIN TAXI RANK.

- 7.1.1.1 MPHALANE MAIN TAXI RANK (Origin), ATTERIDGEVILLE STATION TAXI RANK (Destination) -GPTSHASTOA0208(1000K01000JT00052592)FROM MPHALANE MAIN TAXI RANK, TURN RIGHT INTO MAUNDE STREET, TURN RIGHT INTO HLAHLA STREER, PROCEED STRAIGHT TURN LEFT INTO LETSWALO STREET, TURN LEFT INTO MADIBA STREET, DROP OFF AND LOAD, TURN RIGHT INTO MAGOMBANE STREET, TURN LEFT INTO MAUNDE STREET, TURN RIGHT INTO HLAHLA STREET, PROCEED STRIAGHT INTO MORWE STREET, TURN RIGHT ENTER ATTRIDGEVILLE STATION, DROP OFF AND LOAD, RETURN BACK SAME ROUTE BACK TO MPHALANE MAIN TAXI RANK.
- 7.1.1.1 MPHALANE MAIN TAXI RANK (Origin), EXTENSION 6,7&17;RAZAVILLE;PHOMOLONG (Destination) -GPTSHASTOA0209(1000K01000GX00052593) FROM MPHALANE MAIN TAXI RANK, TURN LEFT INTO MAUNDE STREET, PROCEED, PASS PHOMOLONG SECTION, DROP OFF AND LOAD, BRAZAVILLE, SUPERMARKET DROP OFF AND LOAD, TURN LEFT INTO MASUPA STREET, TURN RIGHT INTO RAMOKGOPA STREET DROP OFF AND LOAD, TURN LEFT INTO KOMANE STREET, TURN RIGHT INTO MORWE STREET, RETURN BACK SAME ROUTE TO MPHALANE MAIN TAXI RANK.
- 7.1.1.1 MPHALANE MAIN TAXI RANK (Origin), PRETORIA RETAIL PARK MAIN TAXI RANK (Destination) -GPTSHASTOA0210(1000K01001MX00052594)FROM MPHALANE MAIN TAXI RANK, TURN LEFT INTO MASUPA STREET, TURN RIGHT INTO CHURCH STREET (R104), TURN LEFT INTO DF MALAN ROAD, TURN RIGHT INTO BOOM STREET, TURN LEFT INTO MARABASTARD MAIN TAXI RANK, DROP OFF ONLY, TURN RIGHT INTO ANDRIES STREET, TURN LEFT INTO VERMEULIN STREET, TURN LEFT INTO VANDER-WALT MAIN TAXI RANK.

RETURN:

FROM WANDER- WALT MAIN TAXI RANK, LOAD, TURN LEFT INTO PROED STREET, RIGHT INTO DF MALAN ROAD, OFF-RAMP INTO T.U.T, TURN LEFT INTO VAN-DEMBERG STREET, TURN RIGHT INTO STAATSARTILLERIE STREET, TURN LEFT INTO DUPLESSI STREET, TURN LEFT INTO ALBERTINO STREET, TURN RIGHT INTO MOKEL STREET, TURN LEFT INTO SECHARACHANG STREET, TURN RIGHT INTO N4.0FFRAMP INTO ARCADIAN STREET, TURN LEFT INTO LAUTUS STREET, PROCEED TO LAUTUAS EXTENTION, TURN RIGHT JOIN R104, TURN LEFT INTO MASUPA STREET, TURN RIGHT INTO MAUNDE STREET, JOIN R511, TURN LEFT INTO R512, TURN LEFT INTO R104, PROCEED INTO BROEDERSTROOM TAXI RANK, DROP OFF AND LOAD, PROCEED AND TURN RIGHT INTO MPHALANE MAIN TAXI RANK.

- 6)
- 7.1.) Proposed List of Routes

3) 1 SEPENG STREET, SAULSVILLE, PRETORIA, 0125 Zwanani Marabastad Taxi Association 5) 1 x 15 (Seating) Gazette Number: GPGTSHW914 (17 Jul 2019)

¹⁾ AOGPGP0127377 2) CL NTULI 7004285368085 New OL

⁸ 4) not available

7.1.1.) Minibus taxi-type service

7.1.1.1. OLIVENHOUTBOSCH TAXI RANK (Origin), PRETORIA(MARABASTAD/BELLE OMBRE) MAIN TAXI RANK (Destination) - GPTSHZMTA3801(1000JQ1001N400052233)FROM OLIVENHOUTBOSCH TEMPORARY TAXI RANK,LOAD, PROCEED TO BOHLALE STREET, TURN RIGHT INTO NALEDI STREET, TURN LEFT INTO LEGONG STREET, TURN RIGHT INTO NALEDI, TURN LEFT INTO BOHLALE STREET, PROCEED BACK TO OLIVENHOUTBOSCH TEMPORARY TAXI RANK, TURN RIGHT INTO R55, OFFLOAD AND LOAD, PROCEED STRAIGHT AND TURN LEFT INTO LOGNER STREET, TURN RIGHT INTO JOHAN, AVENUE, TURN RIGHT INTO MIMOSA STREET, LOAD AND OFF LOAD, PROCEED AND TURN RIGHT INTO R55, OFFLOAD AND LOAD, PROCEED STRAIGHT AND PASS LADIUM, TURN RIGHT INTO M2 EAST, TURN LEFT INTO BUITEKANT STREET, RIGHT INTO SOUTER STREET,PROCEED STRAIGHT INTO SCHOEMAN STREET, OFFLOAD AND LOAD, TURN LEFT INTO VANDERWALT STREET, TURN LEFT INTO BLOED STREET, OFFLOAD AND LOAD, TURN RIGHT INTO JERUSALEM STREET, OFF LOAD AND LOAD, TURN RIGHT INTO BOOM STREET, TURN LEFT INTO POTGOITER AND PRCOCEED INTO BELLE OMBRE/MARABASTAD TAXI RANK, OFF LOAD AND LOAD.

RETURN TRIP:

FROM BELLE OMBRE/MAARABATAD TAXI RANK, LOAD, PROCEED STRAIGH INTO SCHURBERT STREET, TURN RIGHT INTO M2 WEST, PROCEED AND TURN LEFT INTO MITCHELL STREET, OFFLOAD AND LOAD, PROCEED AND TURN LEFT INTO R55, PROCEED AND TURN RIGHT INTO MIMOSA STREET, TURN LEFT JOHAN AVENUE, OFF LOAD AND LOAD, TURN LEFT INTO LOCHNER STREET, OFFLOAD AND LOAD, AND TURN RIGHT INTO R55, OFFLOAD AND LOAD, PROCEED AND TURN RIGHT INTO SAAMRAND STREET, PROCEED AND ENTER OLIVENHOUTBOSCH TEMPORARY TAXI RANK.

7.1.1.2. PRETORIA(MARABASTAD/BELLE OMBRE) MAIN TAXI RANK (Origin), WIERDAPARK MAIN TAXI RANK (Destination) - GPTSHZMTA3802(1001N41000JZ00052234)FROM BELLE OMBRE /MARABASTAD TAXI RANK, LOAD, PROCEED INTO SCHUBERT STREET, PROCED AND TURN LEFT INTO R101, OFFLOAD AND LOAD, PROCEED AND TURN RIGHT INTO R114, LOAD AND OFF LOAD, TURN LEFT INTO WILLEM BOTHA STREET, TURN INTO RUIMTE STREET, OFF LOAD ONLY, TURN LEFT INTO CHRIS HOUGAARD STREET, TRUN RIGHT SUSAN STREET, TURN LEFT INTO THUINS VAN NIEKERK STREET, PROCEED STRAIGHT LOAD AND OFF LOAD, TURN RIGHT INTO ROOIHUISKRAAL ROAD, OFF LOAD AND LOAD, TURN LEFT INTO REDDENBURG STREET, OFF LOAD AND LOAD, PROCEED STRAIGHT INTO LENCHEN STREET, TURN LEFT INTO ROOIHUISKRAAL ROAD, TURN RIGHT INTO RUIMTE STREET, PROCEED STRAIGHT AND ENTER WIEDAPARK MAIN TAXI RANK, OFF LOAD AND LOAD.

RETURN TRIP:

FROM WIERDAPARK MAIN TAXI RANK, LOAD, TURN RIGHT INTO RUIMTE STREET, LEFT INTO WILLEM BOTHA STREET, TURN RIGHT INTO R114, TURN LEFT R101, OFFLOAD AND LOAD, PROCEED STRAIGHTAND TURN LEFT INTO GULFOSS STREET, RIGHT INTO WIENDELA STREET, LEFT INTO BERENITIA STREET, TURN RIGHT INTO F. JORD STREET, PROCEED AND TURN RIGHT INTO M24, PROCEED AND TURN LEFT INTO R101, PROCEED INTO POTGITER STREET, TURN RIGHT INTO JACOB MAER STREET, TURN LEFT INTO WANDERWALT STREET, OFF LOAD ONLY, TURN LEFT INTO BLOED STREET, PROCEED STRAIGHT AND TURN RIGHT INTO JERUSALEM STREET, TURN RIGHT INTO BOOM STREET, TURN LEFT INTO POTGIETER STREET, PROCEED AND ENTER BELLE OMBRE/MARABASTAD TAXI RANK, OFF LOAD AND LOAD.

7.1.1.3. PRETORIA(MARABASTAD/BELLE OMBRE) MAIN TAXI RANK (Origin), ROOIHUISKRAAL TEMPORARY RANK (Destination) - GPTSHZMTA3803(1001N41205MA00052235)FROM BELLE OMBRE TAXI RANK, LOAD, PROCEED AND ENTER INTO SCHUBERT STREET, PROCEED AND TURN RIGHT INTO N14, PROCEED STRAIGHT AND TURN RIGHT INTO LITTLETEN ROAD,LOAD AND OFF LOAD, TURN LEFT INTO R101, PROCEED LOAD AND OFF LOAD, TURN RIGHT INTO UITSIG STREET, TURN LEFT INTO MARABOE STREET, TURN RIGHT INTO HOFSANGER STREET, TURN RIGHT INTO KOOIHUISKRAAL ROAD, TURN RIGHT INTO KROHL INTO KROHL INTO KROAL ROAD, TURN RIGHT INTO KROHL INTO KROHL INTO KROHL KATA ROAD, TURN RIGHT INTO CROSSLEY STREET, TURN LEFT INTO SEDRICK STREET, TURN RIGHT INTO BECKER STREET, TURN RIGHT INTO BEDFORD STREET, LEFT INTO PORTER STREET, TURN RIGHT INTO BECKER STREET, TURN RIGHT BACK TO ROOIHUISKRAAL TEMPORAY RANK OFF LOAD AND OFF LOAD , PROCEED STRAIGHT BACK TO ROOIHUISKRAAL TEMPORAY RANK OFF LOAD AND LOAD.

RETURN TRIP:

FROM ROOIHUISKRAALTEMPORAY RANK, TURN RIGHT INTO KESTREL STREET, TURN LEFT INTO HOFSANGER STREET, TURN LEFT INTO MARABOE STREET, TURN RIGHT INTO UITSIG STREET, TURN LEFT INTO R101, LOAD AND OFF LOAD, PROCEED STRAIGHTAND TURN RIGHT INTO LITTLETEN ROAD, TURN LEFT INTO N14, PROCEED INTO POTGIETER STREET, PROCEED AND TURGHT RIGHT INTO STRUBEN STREET, TURN LEFT INTO VANDERWLT STREET, OFF LOAD AND LOAD, TURN LEFT INTO BLOED STREET, TURN RIGHT INTO JERUSALEM STREET, TURN RIGHT INTO BOOM STREET, TURN LEFT INO POTGIETER STREET, PROCEED AND ENTER BELLE OMBRE/ MARABASTAD TAXI RANK OFF LOAD AND LOAD.

7.1.1.4. OLIVENHOUTBOSCH TAXI RANK (Origin), CENTURION MAIN TAXI RANK (Destination) -GPTSHZMTA3804(1000JQ1001PY00052236)FROM OLIVENHOUTBOSCH TEMPORARY TAXI RANK, LOAD, TURN RIGHT INTO R55, TURN RIGHT INTO N14, PROCEED STRAIGHT AND TURN LEFT INTO JOHN VORSTER DRIVE OFF LOAD AND LOAD, TURN RIGHT INTO LENCHEN STREET, TURN LEFT INTO SOUTH STREET, PROCEED AND ENTER CENTURION TAXI RANK, OFF LOAD AND LOAD.

RETURN TRIP:

FROM CENTURION TAXI RANK, LOAD AND TURN RIGHT INTO SOUTH STREET, TURN RIGHT INTO AKERBOOM STREET, TURN LEFT INTO JOHN VOSTER STREET, TURN RIGHT INTO KRUGERSDORP HIGHWAY, PROCEED AND TURN LEFT INTO R55, TURN LEFT INTO SAAMRAAND STREET, PROCEED AND ENTER OLIVENHOUTBOSCH TEMPORAY TAXI RANK, OFF LOAD AND LOAD.

7.1.1.5. OLIVENHOUTBOSCH TAXI RANK (Origin), CENTURION MAIN TAXI RANK (Destination) -GPTSHZMTA3804A1(1000JQ1001PY00052237)ALTERNATIVE ROUTE: FROM OLIVENHOUTBOSCH TEMPORARY TAXI RANK, LOAD, TURN RIGHT INTO R55, TURN RIGHT INTO LOCHNER STREET, TURN RIGHT INTO BARD STREET, LEFT R114, RIGHT INTO CHRIS HOGAARD STREET, LEFT INTO RUIMTE STREET, LOAD AND OFF LOAD, TURN RIGHT INTO WILLEM BOTHA STREET, TURN LEFT INTO HENDRIEK VERWOED STREET, PROCEED AND TURN RIGHT INTO JOHN VOSTER DRIVE, TURN LESFT INTO LENCHEN STREET, TURN LEFT INTO SOUTH STREET AND ENTER THE CENTURION TAXI RANK, LOAD AND OFF

RETURN ROUTE:

FROM CENTURION MAIN TAXI RANK, LOAD, TURN LEFT INTO LANCHEN STREET, TURN LEFT INTO SOUTH STREET, TURN LEFT INTO HENDRIEK VERWOERD STREET, OFFLOAD AND LOAD, TURN RIGTH INTO WILLEM BOTHA STREET, OFFLOAD AND LOAD, TURN LEFT INTO RUIMTE STREET, OFFLOAD AND LOAD, TURN RIGHT INTO CHRIS HOUGARD STREET, TURN LEFT INTO R114, OFFLOAD AND LOAD, TURN LEFT INTO R55, OFFLOAD AND LOAD, TURN LET INTO SAAMRAND STREET, PROCEED AND TURN LEFT INTO OLIVENHOUTSBOSCH MAIN TAXI RANK.

- 7.1.1.6. PRETORIA(MARABASTAD/BELLE OMBRE) MAIN TAXI RANK (Origin), KNOEPIESLANGTE K52 TEMPORARY RANK (Destination) - GPTSHZMTA3805(1001N41001PA00052238)FROM BELLE OMBRE TAXI RANK, LOAD, PROCEED AND ENTER INTO SCHUBERT STREET, PROCEED AND ENTER R101, PROCEED AND TURN RIGHT INTO M10, TURN LEFT INTO R55, TURN RIGHT INTO MIMOSA, PROCEED STRAIGHT AND TURN RIGHT INTO K52, OFF LOAD AND LOAD, RETURN USING THE SAME ROUTE
- 7.1.1.7. PRETORIA(MARABASTAD/BELLE OMBRE) MAIN TAXI RANK (Origin), VOORTREKKERHOOGTE TEMPORARY TAXI RANK (Destination) - GPTSHZMTA3806(1001N41000K800052239)FROM BELLE OMBRE TAXI RANK, LOAD, TURN LEFT INTO BOOM STREET, TURN RIGHT INTO PRINSLOO STREET, TURN RIGHT INTO PRETORIUS STREET, LOAD AND OFF LOAD, TURN LEFT INTO SCHUBERT STREET, PROCEED INTO R101, TURN RIGHT INTO ROGER DYASON STREET, PROCEED INTO VOORTREKKER ROAD, TURN RIGHT INTO HENDRICK POTGITIER STREET, TURN LEFT INTO ALBERT STREET, TURN RIGHT INTO TOBIAS STREET, TURN LEFT INTO JAN WOLMARANS STREET, TURN RIGHT INTO TOBIAS STREET, TURN RIGHT INTO ALBERT STREET, TURN LEFT INTO ANDRIES PIETORIOUS STREET, TURN RIGHT INTO VOORTREKKER ROAD, OFFLOAD AND LOAD. TURN LEFT INTO M24, PROCEED STRAIGHT AND ENTER VOORTREKKERHOOGTE TEMPORARY TAXI RANK, OFF LOAD AND LOAD. RETURN USING THE SAME ROUTE.
- 7.1.1.8. PRETORIA(MARABASTAD/BELLE OMBRE) MAIN TAXI RANK (Origin), THE REEDS INFORMAL TAXI RANK (Destination) - GPTSHZMTA3807(1001N41001KL00052240)FROM BELLE OMBER MAIN TAXI RANK, LOAD, PROCEED AND TURN RIGHT INTO MOGAL STREET, TURN LEFT INTO COWIE STREET, TURN LEFT INTO STREUBEN STREET, TURN RIGHT INTO SCHUBART STREET, PROCEED INTO R101, OFFLOAD AND LOAD, TURN RIGHT INTO M10, OFFLOAD AND LOAD, TURN LEFT INTO WILLEM BOTHA STREET, OFFLOAD AND LOAD, TURN RIGHT INTO R114, OFFLOAD AND LOAD, TURN LEFT INTO ROOIHUISKRAAL ROAD, PROCEED STRAIGHT AND TURN LEFT INTO HENDRIEK VERWOERD STREET, TURN RIGHT INTO THEUNS VAN NIEKERK, OFFLOAD AND LOAD, TURN RIGHT INTO ESCOURT STREET, OFFLOAD AND LOAD, TURN RIGHT INTO R101. OFFLOAD AND LOAD, TURN RIGHT INTO PANORAMA STREET, OFFLOAD AND LOAD, TURN LEFT INTO ROOIHUIKRAAL ROAD, OFFLOAD AND LOAD, TURN RIGHT INTO UITSIG STREET, PROCEED STRAIGHT INTO NAIL STREET, TURN RIGHT INTO JAN ELLIS STREET, OFFLOAD AND LOAD, TURN LEFT INTO YELANDA STREET, OFFLOAD AND LOAD, TURN LEFT INTO BRAAKFONTEIN STREET, PROCEED AND TURN LEFT INTO PANORAMA STREET, PROCEED TO THE REEDS INFORMAL TAXI RANK, OFFLOAD AND LOAD.

RETURN ROUTE:

PROCEED WITH THE SAME ROUTE ON RETURN UNTIL R101, FROM THERE PROCEED STRAIGHT INTO POTGIETER STREET, PROCEED STRAIGHT AND ENTER BELLE OMBRE MAIN TAXI RANK, OFFLOAD AND LOAD.

1) AOGPGP0127381 2) MOKHURI PHILEMON SELEMA

3) PO BOX 35016, ANNLIN, TSHWANE, 0122 Mamelodi 76

7109025753080

4) not available New OL

6)

7

Local Long Distance Taxi Association 5) 1 x 15 (Seating) Gazette Number: GPGTSHW914 (17 Jul 2019)

7.1.) Proposed List of Routes

7.1.1.) Minibus taxi-type service

- 7.1.1.1. DENNEBOOM STATION MAIN TAXI RANK (Origin), Monsterloos (Greater Groblersdal Rural) (Destination) -GPTSH(MALLDTA)2011(1001MY520B5S10170127)FROM DENNEBOOM TAXI RANK VIA TSAMAYA ROAD, TURN LEFT AT HANS STRYDJOM ROAD, PROCEED AND JOIN R573 ROAD, TURN RIGHT AT MOLOTO ROAD, PROCEED STRAIGHT PAST KWAMHLANGA, TURN RIGHT AT MOTETI ROAD PAST PHILADELPHIA HOSPITAL. TURN LEFT AT R25 ROAD, PROCEED RIGHT AT R33 ROAD AND PROCEED PAST GROBLERSOAL THROUGH JAN VAN RIEBECK STREET, TURN LEFT AT MOTETEMA ROAD, PROCEED PAST MOTETEMA, PROCEED PAST TAFELKOP, TURN RIGHT AT R759 ROAD PROCEED AND GET INTO MONSERLUS TAXI RANK, OFFLOAD AND LOAD RETURN BACK TO DENNEBOOM TAXI RANK USING THE SAME ROUTE.
- 7.1.1.2. MAMELODI DENNEBOOM TAXI RANK (Origin), Akasia (Northern Pretoria) (Destination) -GPTSH(MALLDTA)2012(1001KB1201GG00170129)MAMELODI TO WONDERPARK FROM MAMELODI EAST TAXI RANK(MAHUBE) TURN RIGHT INTO HANS STRYDJOM, TURN LEFT INTO BAVIAANSPOORT WEG, PROCEED INTO ZAMBESI DRIVE, PROCEED PASS KOLONADE SHOPPING COMPLEX OFFLOADING, PROCEED PASS SINOVILLE. OFFLOAD AND PROCEED PASS WONDERBOOM STATION, OFFLOAD AND TURN LEFT INTO GERITZ MARITZ STREET, PROCEED AND TURN LEFT INTO BRITS ROAD, PROCEED AND TURN RIGHT INTO WONDERPARK SHOPPING CENTRE. OFFLOAD AND LOAD, RETURN BACK TO MAMELODI EAST (MAHUBE) TAXI RANK USING THE SAME ROUTE.
- 7.1.1.3. MAMELODI DENNEBOOM TAXI RANK (Origin), Daveyton Square (Daveyton Square) (Destination) -GPTSH(MALLDTA) 2113(1001KB1000P610195630)From Mahube Maxcity Taxi Rank turn left into M8 proceed to Hans Strydom (Solomon Mahlangu) M10 road load and offload, pass Vista University load and offload proceed to Nellmaphius load and offload proceed to Trade Centre Six Fountains load and offload , proceed turn left into Graham road M6 (Onbekend), proceed pass Silverlakes offload and turn into R25 load and offload , proceed pass Wellbekend Police Station load and offload, turn left into R50 Delmas road proceed and turn right into Hollfontein road proceed into Ethwathwa proceed into Esselen street load and offload, proceed into the Circle turn left and proceed into SquareTaxi Rank load and offload using the same route back to Mamelodi Maxcity Taxi Rank. On return:From Square Mall Taxi Rank turn right into Esselen street straight into M44 Bronkhorspruit road and turn left into Pamona M32, proceed straight into R24 and turn right, proceed into R21 to N1 North, proceed into N4 East ramp, proceed into Watermeyer off ramp North, proceed straight into Watloo road over Masakhane Bridge into Tsamaya turn right into Denneboom Taxi Rank load and offload, proceed into Tsamaya turn right and proceed to Mahube Maxcity Taxi Rank, turn back using the same route to Daveyton Square Taxi Rank. Alternative Route

From Square Mall Taxi Rank turn right into Esselen street straight to the Circle Jan Heald street proceed straight to Kingsway road and turn right straight to Springs road R51 turn right into M44 Bronkhorspruit road, turn left into M32 Pamona road, proceed into R23 and proceed into R21 to N1 North, proceed into Stormvoel offramp, proceed and turn right into Stormvoel road, proceed into baviaanspoort and turn left and proceed turn right into Eastlynn Satelite Taxi rank load and offload, proceed into Stormvoel road proceed load and offload pass Eersterust load and offload, proceed into Denlyn Satelite Taxi Rank load and offload, proceed into Tsamaya road turn right into Denneboom Taxi Rank load and offload, proceed into Tsamaya and turn right, proceed to Mahube Maxcity Taxi Rank.

- 7.1.1.4. MAHUBE VALLEY (MAMELODI EAST) (Origin), CENTURION CBD MAIN TAXI RANK (Destination) -
 - GPTSH(MALLDTA)2114(1000PR1001U900195631)From Mahube Maxcity Taxi Rank turn left to Hans Strydjom Road proceed turn left into Hector Peterson Avenue proceed to Lusaka at Trafic Circle on Konyane Street offload and load and get back to Hector Peterson Road proceed into Hector Peterson Avenue proceed past Kgarara Avenue on the left proceed past Tepanyeko Avenue on the right proceed pick - up at corner at Tshukudu street next to Victory General Dealer proceed past Meetsee – A – Bophelo Primary School on the right proceed past Benjamin Seema street proceed past Maswanganye street proceed past Benjamin Seema street on the right proceed Shubane Street on the left past Napasadi Street on the right proceed past the clinic on the left past Ndwandwa Street on the right past Rev. Smith Street on the right turn left into Hans Strydjom proceed past Shilovane Street proceed past Mohwelere street / Hintercand Avenue and Vista University Campus on the right proceed past Hartherland Landfill Road on the left proceed past Nellmapuis on the right proceed past Alwyn street on the right proceed past Pretoria road (104) proceed and turn right into the N4 Pretoria highway past Gateway industrial park on the right proceed to Simon Vermooten drive off- ramp on the left past Rousseau road off - ramp on the left past Watermeyer street off -ramp on the left proceed past CSIR on the left and turn left into the (N1) Johannesburg proceed past the King highway bridge proceed past Meiring Nause (M6) off - ramp on the laft proceed past Lynnwood road off- ramp on the left past Garsfontein road bridge (M10) proceed past Rigel Avenue off-ramp on the left proceed past OR Tambo International Airport (21) proceed at (M18) Botha Avenue. From (N1) Johannesburg South proceed on (M18) Botha Avenue and turn right into Alexandra roads proceed past Jean Avenue proceed past Agri company offices on the right offload and load proceed and turn left into john Vooster Drive (M17) proceed past the engine garage on the right proceed past the highveld Spar shopping centre on the right offload and load proceed past Golf Estate on the left offload and load proceed past Golf Estate on the left offload and load past 77

This gazette is also available free online at www.gpwonline.co.za

Damelin College on the right on the right and proceed past Nellmapius Raod and turn right into South downs Mall drop off and load proceed and back with John Vooster Drive (M17) to the CBD Taxi Rank, Centurion Drop Off. RETURN JOURNEY

Pick- up from the CBD Taxi Rank in Centurion turn right into Lechen Avenue and turn right into South Street past Continental Tyres and Tiger Wheel and tyre and turn right into Heuwel Street proceed and turn left into John Vooster Drive 0(M17) proceed past the Centurion gate Mall and turn left into (N1) Polokwane Highway and proceed in the same route in reverse and drop – off Lusaka at the Traffic Circle on Kenyana street.

7.1.1.5. MAHUBE VALLEY (MAMELODI EAST) (Origin), Akasia (Northern Pretoria) (Destination) -GPTSH(MALLDTA)2012A1(1000PR1201GG00195633)From Mamelodi East Taxi Rank (Mahube) turn left into Tsamaya Drive proceed at Balebogeng turn right into Cross Street proceed turn left into Ledwaba street proceed turn left into Sibande street proceed turn left into Tsomo Street proceed at the Traffic Circle turn left into Shabangu Street proceed at Maseko temporary allocated Taxi Rank load and turn right into Pitje Street proceed at Traffic Circle turn left into Sekhukhune Street proceed at Traffic Circle turn right into Kubone Street proceed at Traffic Circle turn left into Maphalla Street proceed at Traffic Circle load and turn left into Denneboom Drive proceed turn right at Stormvoel Road proceed turn right Jan Cotzee Street proceed at Spar Shopping Centre offload proceed at Baviaan Road turn right proceed turn left into Zambezi Drive using our original Road to Akasia and back.

- 7.1.1.6. DENNEBOOM/MAMELODI EAST TAXI RANK (Origin), DENNEBOOM/MAMELODI MAIN TAXI RANK (Destination) -GPTSH(MALLDTA)2115(1001QA1001P900195634)Dennboom into Tsamaya road and turn left and proceed into Stormvoel road proceed and pass Eersterus load and offload and proceed straight to East Lynn load and offload and proceed into Traffic Circle turn right into Fry Street proceed and turn left into Benswart Street proceed into Cordonia street offload and load proceed into Waverley Mall load and offload turn left into Heritzog proceed into Frates road and turn left load and offload proceed into Benswart Street turn right load and offload proceed into Voortrekker road load and offload proceed into Lavender road pass Wonderboom Junction load and offload proceed into D. F. Malan Drive proceed into Mayville mall load and offload using Van Rensberg road turn right Mansfield Ave proceed into Fred Nicholson Street load and offload proceed pass Eugen Marais Hospital load and offload proceed cross Voortrekker road load and offload turn right into Hendrick Verwoed Drive proceed and turn left into Benswart road load and offload proceed and turn left into Stormvoel road load and offload proceed pass EastLynn load and offload pass Eersterus load and offload proceed into Denneboom.
- 7.1.1.7. Eerste Fabrieke (Eerste Fabrieke Station) (Origin), NELLMAPIUS MAIN TAXI RANK (Destination) -GPTSH(MALLDTA)2116(1000PP1001Q900195635)EERSTE FABRIEKE TAXI RANK TO LUSAKA VIA NELLMAPUIS From Eerste Fabrieke Taxi rank proceed turn left into Alwyn Street load and offload proceed into Traffic circle load and offload turn left into Hanstrydom road load and offload proceed turn right into Hatherley road load and offload proceed into Hatherley Cemetry and surrounding sections (Areas) load and offload turn and return back to Hanstrydom turn right proceed load and offload proceed turn right into Mohwelere Street load and offload proceed turn right to Hanstrydom proceed load and offload into Mahube Valley Maxcity proceed to StoffelPark load and offload return using the same route to Eerste Fabrieke Station.

7.1.1.8. DENNEBOOM STATION MAIN TAXI RANK (Origin), CENTURION CBD MAIN TAXI RANK (Destination) -GPTSH(MALLDTA)2117(1001MY1001U900195637)From DenneboomTaxi rank turn left into Tsamaya Road proceed at Masakhane Bridge ¡V turn left into Watloo road proceed and join Watermeyer road, turn right into N4 highway proceed and turn left into N1 Johannesburg highway ¡V proceed until John Vorster Drive offramp ¡V proceed until Lenchen Avenue North ¡V turn right and turn left into Centurion Taxi Rank and return (Back to Denneboom) turn into South street and turn left into Hendrick Verwoed (R25)street change into John Vorster drive Witbank and proceed / turn left into Watermeyer road ¡V change into Watloo road and turn left into Zasm road into Denneboom Taxi Rank. fæ ALTENATIVE ROAD FROM DENNEBOOM TO CENTURION TAXI RANK

From Denneboom Taxi rank turn left to Tsamaya road, proceed straight to Sternvoort Road _iV turn left into Petrolium road, proceed, turn right to Watloo Road, turn left into Pretoria Road proceed and turn right into Hans Strydjom road _iV proceed straight and join Delmas road join Littleton road _iV turn right into Centurion Taxi rank _iV offload and load turn right into Botha street, again go back to Denneboom Taxi Rank in Mamelodi using the same route. fæ ALTENATIVE ROAD FROM CENTURION TO DENNEBOOM TAXI RANK

Turn left into Botha Ave, proceed turn right into M10, left into Sunderland Ridge, proceed to M10 Garsfontein, proceed pass R21, proceed pass M29 proceed pass M57, proceed pass M50 Delmas Road, proceed pass M33 into Lynwood Ridge, proceed pass M30 into Menlyn proceed pass Gildah Street proceed pass S. T. Barnard Road proceed pass M11 Atterbury Road proceed pass M6 Onbekend Road, proceed pass Silverlake, proceed to Circle pass over N4 Witbank Highway turn into Pretoria Road, proceed turn left into Simon Vermoeten Road ¡V proceed into Watlooo Road and turn into right into Tsamaya Road into Denneboom Taxi Rank.

7.1.1.9. DENNEBOOM STATION MAIN TAXI RANK (Origin), BELLE OMBRE MAIN TAXI RANK (Destination) -GPTSH(MALLDTA)2001(1001MY1001R900056743)FROM DENNEBOOM STATION MAIN TAXI RANK, LOAD, TURN LEFT INTO TSAMAYA ROAD, PROCEED INTO STORMVOEL ROAD, PROCEED TO WATLOO STATION, OFFLOAD AND LOAD, PROCEED TO EERSTERUS STATION, OFFLOAD AND LOAD, PROCEED TO EASTLY SHOPPING CENTER, OFFLOAD AND LOAD, PROCEED AND TURN LEFT INTO C.R SWART AVENUE, PROCEED TO KILNER PARK SHOPPING CENTER, OFFLOAD AND LOAD, PROCEED AND TURN RIGHT INTO SOUTPANSBERG ROAD, OFFLOAD AND LOAD, PROCEED TO QUEENSWOOD SHOPPING CENTER, OFFLOAD AND LOAD, PROCEED TO RIETEN DALE OLD AGE HOSPITAL, OFFLOAD AND LOAD, PROCEED STRAIGHT INTO DOCTOR SAVAGE ROAD, TURN RIGHT INTO BLOED STREET, PROCEED TO BLOED STREET TAXI RANK, OFFLOAD, PROCEED AND TURN

RIGHT INTO JERUSALEM STREET, OFFLOAD, TURN RIGHT INTO BOOM STREET, OFFLOAD, PROCEED TO MARABASTAD/BELLE OMBRE MAIN TAXI RANK, OFFLOAD AND LOAD, RETURN BACK USING THE SAME ROUTE.

7.1.1.1 DENNEBOOM STATION MAIN TAXI RANK (Origin), BELLE OMBRE MAIN TAXI RANK (Destination) -GPTSH(MALLDTA)2001.A1(1001MY1001R900056746)FROM DENNEBOOM STATION MAIN TAXI RANK, LOAD, TURN LEFT INTO TSAMAYA ROAD, PROCEED INTO STORMVOEL ROAD, PROCEED TO WATLOO STATION, OFFLOAD AND LOAD, PROCEED TO EERSTERUS STATION, OFFLOAD AND LOAD, PROCEED TO EASTLY SHOPPING CENTER, OFFLOAD AND LOAD, PROCEED AND TURN LEFT INTO C.R SWART AVENUE, PROCEED INTO MICHEAL BRINK STREET, PROCEED TO VILLERIA, DROP OFF AN DLOAD, PROCEED TO GEZINA, DROP OFF AND LOAD, PROCEED AND TURN LEFT INTO HF VERWOERD 9TH AVENUE, DROP OFF AND LOAD, TURN RIGHT INTO DOCTOR SAVAGE ROAD, PROCEED TO HF VERWOERD HOSPITAL, DROP OFF AND LOAD, PROCEED AND TURN RIGHT INTO BLOED STREET, PROCEED TO PRINSLOO TAXI RANK, OFFLOA, PROCEED AND TURN RIGHT INTO JERUSALEM STREET, PROCEED AND TURN RIGHT INTO BOOM STREET, OFFLOAD, PROCEED TO MARABASTAD/BELLE OMBRE MAIN TAXI RANK, OFFLOAD AND LOAD,

RETURN ROUTE:

FROM MARABASTAD/BELLE OMBRE MAIN TAXI RANK, LOAD, TURN LEFT INTO BOOM STREET, TURN LEFT INTO VOORTEKKER ROAD, PROCEED AND TURN RIGHT INTO FREDERIKA STREET, OFFLOAD AND LOAD, TURN RIGHT INTO FRATES STRET, PROCEED AND TURN LEFT INTO MICHAEL BRINK STREET, OFFLOAD AND LOAD,...CONTINUE USING SAME ROUTE AS TAKEN WHEN COMING TO BELLE OMBRE, ALL THE WAY BACK TO DENNEBOOM STATIO MAIN TAXI RANK.

7.1.1.1 DENNEBOOM STATION MAIN TAXI RANK (Origin), Pretorius & Van Der Waldt (Pretorius & Van Der Waldt) (Destination) - GPTSH(MALLDTA)2002(1001MY1000L800056748)FROM DENNEBOOM STATION MAIN TAXI RANK, LOAD, TURN LEFT INTO MASAKHANE ROAD, PROCEED STRAIGHT INTO WATLOO ROAD, TURN RIGHT INTO PRETORIA STREET, PROCEED TO SILVERTON, OFFLOAD AND LOAD, PROCEED STRAIGHT INTO CHURCH STREET, OFFLOAD AND LOAD, PROCEED AND TURN RIGHT INTO VAN DER WALT STREET, OFFLOAD AND LOAD.

RETURN ROUTE:

FROM PRETORIA VAN DER WALT STREET INFORMAL TAXI, LOAD, TURN RIGHT INTO BOOM STREET, TURN RIGHT INTO PRINSLOO STREET, PROCEED AND TURN LEFT INTO CHURCH STREET,...PROCEED USING THE SAME ROUTE BACK TO DENNEBOOM STATION MAIN TAXI RANK.

7.1.1.1 DENNEBOOM STATION MAIN TAXI RANK (Origin), MAMELODI DENNEBOOM TAXI RANK (Destination) -GPTSH(MALLDTA)2003(1001MY1001KB00056749)FROM DENNEBOOM TAXI RANK LOAD AND PROCEED AND TURN RIGHT INTO TSAMAYA, PROCEED AND TURN RIGHT INTO BUFFERZONE SECTION, OFFLOAD AND LOAD, PROCEED TO IKAGENG SECTION, OFFLOAD AND LOAD, PROCEED TO EXTENTION 6, OFFLOAD AND LOAD ALL THE WAY, PROCEED TO EXTENTION 5, OFFLOAD AND LOAD.

RETURN ROUTE, FROM EXTENTION 5 TO DENNEBOOOM, FROM EXTENTION FIVE LOAD, RETURN USING THE SAME ROUTE, LOADING AND OFFLOADNG ALL THE WAY.

7.1.1.1 DENNEBOOM STATION MAIN TAXI RANK (Origin), MAMELODI DENNEBOOM TAXI RANK (Destination) -GPTSH(MALLDTA)2004(1001MY1001KB00056750)FROM DENNEBOOM TAXI RANK , LOAD AND TURN RIGHT INTO TSAMAYA ROAD , OFFLOAD AND LOAD , PROCEED TO MAHUBE VALLEY , TURN RIGHT INTO BOKAMOSO ROAD , OFFLOAD AND LOAD , PROCEED AND TURN RIGHT INTO HECTOR PETERSON STREET , OFFLOAD AND LOAD , PROCEED AND TURN LEFT INTO TSAMAYA ROAD , OFFLOADN AND LOAD ALONG THE WAY ,AND TURN LEFT INTO DENNEBOOM TAXI RANK , OFFLOAD AND LOAD.

RETURN USING SAME ROUTE

- 7.1.1.1 DENNEBOOM STATION MAIN TAXI RANK (Origin), MAMELODI DENNEBOOM TAXI RANK (Destination) -GPTSH(MALLDTA)2005(1001MY1001KB00056751)FROM DENNEBOOM TAXI RANK TURN RIGHT INTO TSAMAYA ROAD, PROCEED AND TURN RIGHT INTO SHILOVANE STREET, PROCEED AND TURN LEFT INTO HANS STRYDOM STREET, PROCEED AND TURN RIGHT INTO HECTOR PETERSON, PROCEED AND PASS PHASE 5 SECTION, PROCEED TO SECTION 11, OFFLOAD AND LOAD, PROCEED TO SECTION EXTENTION 22, OFFLOAD AND LOAD AFTER TRAFFIC CIRCLE MAKE A U-TURN INTO HECTOR PETERSON AND RETURN USING THE SAME ROUTE.
- 7.1.1.1 DENNEBOOM STATION MAIN TAXI RANK (Origin), MACHIDING MAIN TAXI RANK* (Destination) -GPTSH(MALLDTA)2006.INP(1001MY10021Q00056755)FROM DENNEBOOM STATION MAIN TAXI RANK, LOAD,

TURN RIGHT INTO TSAMAYA ROAD, TURN LEFT INTO HANS STRYDOM ROAD, PROCEED STRAIGHT INTO R573, PROCEED AND TURN RIGHT INTO MOLOTO ROAD, PROCEED AND PASS KWA MHLANGA, PROCEED AND TURN RIGHT INTO DENILTON TAXI RANK, OFFLOAD ONLY, PROCEED AND TURN RIGHT INTO MOLOTO ROAD, PROCEED AND TURN LEFT INTO MACHIDING ROAD, PROCEED AND TURN RIGHT INTO MACHIDING MAIN TAXI RANK, OFFLOAD AND LOAD.

RETURN BACK USING SAME ROUTE:

7.1.1.1 DENNEBOOM STATION MAIN TAXI RANK (Origin), KWANDEBELE – KWA MHLANGA MAIN TAXI RANK* (Destination) - GPTSH(MALLDTA)2007.INP(1001MY10021R00056758)FROM DENNEBOOM STATION MAIN TAXI RANK, LOAD, TURN RIGHT INTO TSAMAYA ROAD, PROCEED AND TURN LEFT INTO HANS STRYDOM ROAD, PROCEED STRAIGHT R573, PROCEED AND TURN RIGHT INTO MOLOTO ROAD, PROCEED AND TURN LEFT INTO KWA MHLANGA TAXI RANK, OFFLOAD AND LOAD.

RETURN BACK USING SAME ROUTE.

7.1.1.1 DENNEBOOM STATION MAIN TAXI RANK (Origin), FALBANK MAIN TAXI RANK* (Destination) -GPTSH(MALLDTA)2008.INP(1001MY10021S00056759)FROM DENNEBOOM STATION MAIN TAXI RANK, LOAD, TURN RIGHT INTO TSAMAYA ROAD, PROCEED AND TURN LEFT INTO HANS STRYDOM STREET, PROCEED STRAIGHT INTO R573, PROCEED AND TURN RIGHT INTO MOLOTO ROAD, PROCEED TO MOLOTO VILLAGE, OFFLOAD, PROCEED AND TURN INTO R568, PROCEED AND TURN LEFT INTO VALBANK ROAD, PROCEED AND TURN RIGHT INTO VALBANK MAIN TAXI RANK. OFFLOAD AND LOAD.

RETURN BACK USING SAME ROUTE

7.1.1.1 DENNEBOOM STATION MAIN TAXI RANK (Origin), BRONKHORSPRUIT MAIN TAXI RANK (Destination) -GPTSH(MALLDTA)2010.INP(1001MY10020800056761)FROM DENNEBOOM STATION MAIN TAXI RANK, LOAD, TURN LEFT INTO MASAKHANE ROAD, PROCEED STRAIGHT INTO WATLOO ROAD, TURN LEFT INTO CHURCH STREET, PROCEED SILVERTON, PROCEED INTO PRETORIA STREET, LOAD, PROCEED AND TURN LEFT INTO KRUGER STREET, PROCEED AND TURN RIGHT INTO BRONKHOSPRUIT MAIN TAXI RANK, OFFLAOD AND LOAD,

RETURN USING THE SAME ROUTE.

1) AOGPGP0127384 2) SEPEKE ISAAC MABC	DE 54101857690866) 146 TAYLOR STREET, EXT 11, THE ORCHARDS,
5	TSHWANE, 0201 SOSHANGUVE LOCAL & LONG
	DISTANCE TAXI ASSOCIATION
4) not available New OL	5) 1 x 15 (Seating)
6)	Gazette Number: GPGTSHW914 (17 Jul 2019)

7.1.) Proposed List of Routes

7.1.1.) Minibus taxi-type service

7.1.1.1. RIET-GAT TAXI RANK (MABOPANE) (Origin), SOSHANGUVE BLOCK NN (Destination) -GPTSH(SOLLDTA)3512.A1(1001KJ10020Z00057152)ALTERNATIVE:A1 FROM SOSHANGUVE RIETGAT MAIN TAXI RANK, LOAD, PROCEED STRAIGHT INTO CARAVAN ROAD, OFFLOAD AND LOAD, TURN LEFT BETWEEN BLOCK BB AND DD, OFFLOAD AND LOAD, TURN RIGHT INTO BLOCK DD, OFFLOAD AND LOAD, PROCEED AND MAKE A U-TURN AT END OF ROAD CIRCLE, DROP OFF AND LOAD,

RETURN

FROM BLOCK DD END OF ROAD CIRCLE, PROCEED AND TURN RIGHT BETWEEN BLOCK DD AND BB, OFFLOAD AND LOAD, PROCEED AND TURN LEFT INTO MASHAMAITE GARAGE ROAD, OFFLOAD AND LOAD, PROCEED AND TURN LEFT INTO BUITERKANT STREET, PROCEED AND TURN RIGHT INTO RIETGAT MAIN TAXI RANK, OFFLOAD AND LOAD.

7.1.1.2. SOSHANGUVE RIETGAT MAIN TAXI RANK (Origin), polokwane pick `n pay taxi rank (Pietersburg) (Destination) -GPTSH(SOLLDTA)3525.INP(1001OK520AJX10119560)FROM RIETGAT TAXI RANK LOAD, TURN LEFT INTO BUITEKANT STREET, TURN RIGHT INTO MASHMAID STREET, PROCEED STRAIGHT AND TURN LEFT INTO OUTLINE ROAD, PROCEED AND TURN RIGHT INTO LUCAS MANGOPE ROAD, PROCEED STRAIGHT UNTIL HAMMANSKRAAL AND TURN RIGHT INTO SAPS COLLEGE ROAD AND TURN RIGHT INTO R101, TURN LEFT INTO SECOND ROBOTS, PROCEED STRAIGHT AND TURN LEFT INTO N1 NORTH, PROCEED STRAIGHT AND PASS MANZOLE, MANTSOLE, OFF RAMP INTO MOKGOPONG, ON R101, PROCEED STRAIGHT ON MOKOPANE ON THABO MBEKI ROAD, PROCEED STRAIGHT INTO RISSIK STREET,TURN RIGHT INTO PAUL KRUGER STREET UNTIL

POLOKWANE PICK'N PAY TAXI RANK DROP OFF AND LOAD AND RETURN BACK SAME ROUTE TO RIETGAT TAXI RANK.

- 7.1.1.3. SOSHANGUVE RIETGAT MAIN TAXI RANK (Origin), polokwane pick 'n pay taxi rank (Pietersburg) (Destination) -GPTSH(SOLLDTA)3525.A1.INP(10010K520AJX10119561)FROM RIETGAT TAXI RANK LOAD, TURN LEFT INTO BUITEKANT STREET, TURN RIGHT INTO MASHMAID STREET, PROCEED STRAIGHT AND TURN LEFT INTO OUTLINE ROAD, PROCEED AND TURN RIGHT INTO LUCAS MANGOPE ROAD, PROCEED STRAIGHT UNTIL HAMMANSKRAAL, PROCEED STRAIGHT ON LUCAS MANGOPE TURN RIGHT INTO TEMBA SHOPPING COMPLEX AND TURN RIGHT AN DPROCEED STRAIGHT ON LUCAS MANGOPE TURN RIGHT INTO TEMBA SHOPPING COMPLEX AND TURN RIGHT AN DPROCEED STRAIGHT SND TURN LEFT INTO R101, PASS MOKOPONG, PROCEED STRAIGHT ON MOKOPANE ON THABO MBEKI ROAD, PROCEED STRAIGHT ON R101 UNTIL POLOKWANE TURN LEFT INTO BOK STREET PROCEED STRAIGHT AND TURN RIGHT INTO RISSIK STREET, TURN RIGHT INTO PAUL KRUGER STREET UNTIL POLOKWANE PICK'N PAY TAXI RANK DROP OFF AND LOAD AND RETURN BACK SAME ROUTE TO RIETGAT TAXI RANK.
- 7.1.1.4. SOSHANGUVE RIETGAT MAIN TAXI RANK (Origin), polokwane pick 'n pay taxi rank (Pietersburg) (Destination) -GPTSH(SOLLDTA)3525.A2.INP(1001OK520AJX10119562)FROM RIETGAT TAXI RANK LOAD, TURN LEFT INTO BUITEKANT STREET, TURN LEFT INTO COMMISIONER STREET, TURN LEFT INTI MOPANE STREET TUTN LEFT INTO ROOIVAAL ROAD, TURN LEFT INTO BUILT ROAD, TURN LEFT INTO LESHOF ROAD, TURN LEFT INTO WARMBATH ROAD TURN LEFT INTO MARRY HILL ROAD, TURN LEFT INTO N1 NORTH, PROCEED STRAIGHT INTO POLOKWANE PICK'N PAY TAXI RANK AND RETURN BACK SAME ROUTE TO RIETGAT TAXI RANK.
- 7.1.1.5. SOSHANGUVE RIETGAT MAIN TAXI RANK (Origin), Giyani Taxi Rank (Destination) -GPTSH(SOLLDTA)3526.INP(1001OK520AJX10119563)FROM RIETGAT TAXI RANK LOAD, TURN TURN LEFT INTO BUITEKANT STREET, TURN RIGHT INTO MASHMAID STREET, PROCEED STRAIGHT AND TURN LEFT INTO OUTLINE ROAD, PROCEED AND TURN RIGHT INTO LUCAS MANGOPE ROAD, PROCEED STRAIGHT UNTIL HAMMANSKRAAL AND TURN RIGHT INTO SAPS COLLEGE ROAD AND TURN RIGHT INTO R101, TURN LEFT INTO SECOND ROBOTS, PROCEED STRAIGHT AND TURN LEFT INTO N1 NORTH, PROCEED STRAIGHT AND PASS MANZOLE, MANTSOLE, OFF RAMP INTO MOKGOPONG, ON R101, PROCEED STRAIGHT ON MOKOPANE ON THABO MBEKI ROAD,PROCEED STRAIGHT ON R101 UNTIL POLOKWANE, PROCEED STRIGHT IN GROBLER STREET, TURN LEFT INTO MOEKETSI ROAD, PROCEED STRIGHT INTO MAPALOLE AND PROCEED STRAIGHT INTO MAPAPATI VILLAGE, TURN RIGHT INTO GIYANE TAXI RANK LOFF LOAD AND LOAD AND RETURN BACK SAME ROUTE TO RIETGAT TAXI RANK.
- 7.1.1.6. SOSHANGUVE RIETGAT MAIN TAXI RANK (Origin), Kwamhlanga NU (Kwamahlanga) (Destination) -GPTSH(SOLLDTA)3527(10010K8201D510119564)3527 FROM RIETGAT TAXI RANK LOAD TURN RIGHT INTO BUITEKANT STREET TURN LEFT INTO COMMISIONER TURNLEFT INTO MOPANE ROAD, TURN RIGHT INTO M35 SOUTPAN ROAD, TRUN LEFT INTO ROOIVAAL ROAD, TURN LEFT INTI WARMBATH ROAD, TURN LEFT INTO VAALMASDAL ROAD AND PASS VAALMANSDAL MILITARY BASE, PROCEED STRAIGHT AND TURN RIGHT INTO 573 ROAD MOLOTO ROAD, PROCEED STRAIGHT AND PASS MOLOTO PROCEED AND TURN INTO KWAMHLANGA TAXI RANK FROP OFF AND LOAD AND RETURN BACK SAME ROUTE TO RIETGAT TAXI RANK.
- 7.1.1.7. RIET-GAT TAXI RANK (MABOPANE) (Origin), WONDERBOOM STATION MAIN TAXI RANK (Destination) -GPTSH(SOLLDTA)3524(1001KJ1001U300056747)FROM RIETGAT MAIN TAXI RANK, LOAD, TURN RIGHT INTO BUITERKANT STREET, TURN LEFT INTO COMMISIONER STREET, OFF- RAMP INTO R566 (ROSSLYN ROAD), TURN RIGHT INTO WILLEM KRUYWAGEL ROAD, DROP OFF AND LOAD, PROCEED AND TURN LEFT INTO DAAN DEWAT NEL ROAD, OFFLOAD AND LOAD, PROCEED AND TURN LEFT INTO GERRIET MARITZ STREET, OFFLOAD AND LOAD, PROCEED AND TO OK SHOPPING COMPLEX, OFFLOAD AND LOAD, PROCEED INTO GERITZ MARITZ STREET, OFFLOAD AND LOAD, TURN RIGHT INTO KOOS DELAREY STREET, OFFLAOD AND LOAD, TURN LEFT INTO RACHEL- DE BEER STREET, DROP OFF AND LOAD, PROCEED UNTIL WONDERBOOOM STATION MAIN TAXI RANK, DROP OFF AND LOAD.

RETURN:

FROM WONERBOOM MAIN TAXI RANK, LOAD, TURN RIGHT INTO RACHEL DE-BEER STREET, TURN LEFT INTO KOOS DELAREY ROAD, PROCEED AND TURN RIGHT INTO DAAN DE-WET NEL SREET, TURN LEFT INTO WILLEM KRYWAGEL ROAD, TURN RIGHT AND JOIN R566, PROCEED AND ON RAMP LEFT ONTO R80, PROCED INTO COMMISSIONER STREET, OFFLOAD, TURN RIGHT INTO BUITERKANT STREET, OFFLOAD, PROCEED AND TURN LEFT INTO RIETGAT MAIN TAXI RANK, OFFLOAD AND LAOD,

7.1.1.8. RIET-GAT TAXI RANK (MABOPANE) (Origin), SOSHANGUVE EXTENTION 10, 12 AND 13 (Destination) -GPTSH(SOLLDTA)3523.A1(1001KJ10021C00056744)ALTERNATIVE: FROM RIETGAT MAIN TAXI RANK, LOAD, TURN RIGHT INTO BUITERKANT STREET, TURN RIGHT INTO RUTH FIRST STREET, OFFLOAD AND LOAD, TURN LEFT INTO M17, OFFLOAD AND LOAD, PROCEED STRAIGHT BETWEEN BLOCK TT AND EXTENTION 1, OFFLOAD AND LOAD, PROCEED AND TURN LEFT IKNTO HEBRON ROAD, OFFLOAD AND LOAD, TURN LEFT INTO EXTENTION 13 AND 12, DROP OFF AND LOAD, PROCEED AND TURN LEFT INTO EXTENTION 10, DROP OFF AND LOAD, PROCEED AND TURN RIGHT INTO KGETHEGO DAY CARE CENTRE ROAD, OFFLOAD AND LOAD, PROCEED TO AYANDA DAY CARE CENTRE, OFFLOAD AND LOAD,

RETURN BACK USING THE SAME ROUTE.

7.1.1.9. RIET-GAT TAXI RANK (MABOPANE) (Origin), SOSHANGUVE EXTENTION 1 (Destination) -

GPTSH(SOLLDTA)3523.A2(1001KJ10021D00056745)ALTERNATIVE: FROM RIETGAT MAIN TAXI RANK, LOAD, TURN RIGHT INTO BUITERKANT STREET, TURN RIGHT INTO RUTH FIRST ROAD, TURN LEFT INTO M17, TURN RIGHT AT FOURWAY STOP, PROCEED AND ENTER EXTENTION 1, DROP OFF AND LOAD, RETURN:

FROM SOSHANGUVE EXTENSION 1, LOAD, PROCEED STRAIGHT INTO HEBRON ROAD, OFFLOAD AND LOAD, PROCEED AND TURN LEFT INTO M17, PROCEED AND TURN RIGHT INTO RUTH FIRST ROAD, PROCEED AND TURN LEFT INTO BUITEKANT STREET, PROCEED AND TURN LEFT INTO RIETGAT MAIN TAXI RANK,

7.1.1.1 SOSHANGUVE RIETGAT MAIN TAXI RANK (Origin), SOSHANGUVE APLA SECTION (Destination) -GPTSH(SOLLDTA)3509(10010K10021000056721)FROM RIETGAT MAIN TAXI RANK, LOAD, TURN LEFT INTO BUITEKANT STREET, PROCEED STRAIGHT TO BLOCK IA AND FF, DROP OFF AND LOAD, PROCEED TO BLOCK LL AND GG, DROP OFF AND LOAD, PROCEED TO BLOCK JJ AND HH, DROP OFF AND LOAD, TURN LEFT INTO BLOCK JJ, PROCEED STRAIGHT UNTIL SOSHANGUVE APLA SECTION, DROP OFF AND LOAD,

RETURN BACK USING THE SAME ROUTE

7.1.1.1 RIET-GAT TAXI RANK (MABOPANE) (Origin), SOSHANGUVE BLOCK F, G AND H. (TRANSFER) (Destination) -GPTSH(SOLLDTA)3511(1001KJ10020W00056722)3511 FROM REITGAT MAIN TAXI RANK, LOAD, TURN RIGHT INTO BUITERKANT STREET, DROP OFF AND LOAD, TURN LEFT INTO GARDEN CENTER ROAD, OFFLOAD AND LOAD, PROCEED BETWEEN BLOCK AA AND F, OFFLOAD AND LOAD, TURN LEFT INTO TOTAL GARAGE ROAD, OFFLOAD AND LOAD, TURN RIGHT INTO HALALA ROAD, DROP OFF AND LOAD, PROCEED AND TURN RIGHT INTO COLLEGE ROAD, PROCEED UNTIL TRANSFER, OFFLOAD AND LOAD.

RETURN BACK THE SAME ROUTE

7.1.1.1 RIET-GAT TAXI RANK (MABOPANE) (Origin), SOSHANGUVE BLOCK F, G AND H. (TRANSFER) (Destination) -GPTSH(SOLLDTA)3512(1001KJ10020W00056726)FROM SOSHANGUVE REITGAT MAIN TAXI RANK, LOAD, PROCEED STRAIGHT INTO CARAVAN ROAD, TURN LEFT INTO SOSHANGUVE BLOCK BB, PROCEED ACROSS FOURWAY STOP, PROCEED INTO BLOCK DD, OFFLOAD AND OFFLOAD, PROCEED AND MAKE A U-TURN AT CIRCLE, OFFLOAD AND LOAD.

RETURN USING SAME ROUTE:

3512.A1 ALTERNATIVE:A1

FROM SOSHANGUVE RIETGAT MAIN TAXI RANK, LOAD, PROCEED STRAIGHT INTO CARAVAN ROAD, OFFLOAD AND LOAD, TURN LEFT BETWEEN BLOCK BB AND DD, OFFLOAD AND LOAD, TURN RIGHT INTO BLOCK DD, OFFLOAD AND LOAD, PROCEED AND MAKE AU-TURN AT END OF ROAD CIRCLE, DROP OFF AND LOAD,

RETURN

FROM BLOCK DD END OF ROAD CIRCLE, PROCEED AND TURN RIGHT BETWEEN BLOCK DD AND BB, OFFLOAD AND LOAD, PROCEED AND TURN LEFT INTO MASHAMAITE GARAGE ROAD, OFFLOAD AND LOAD, PROCEED AND TURN LEFT INTO BUITERKANT STREET, PROCEED AND TURN RIGHT INTO RIETGAT MAIN TAXI RANK, OFFLOAD AND LOAD.

7.1.1.1 RIET-GAT TAXI RANK (MABOPANE) (Origin), SOSHANGUVE BLOCK P AND Y (Destination) -GPTSH(SOLLDTA)3513(1001KJ10021200056728)FROM SOSHANGUVE RETGAT MAIN TAXI RANK, LOAD, TURN LEFT INTO BUITEKANT STREET, PROCEED AND TURN RIGHT IN TO MASHAMAITE GARAGE ROAD, OFFLOAD AND LOAD, PROCEED AND TURN RIGHT INTO BLOCK SS, OFFLOAD AND LOAD, PROCEED STRAIGHT AND TURN LEFT INTO BLOCK P, OFFLOAD AND LOAD, PROCEED STRAIGHT INTO BLOCK Y, DROP OFF AND LOAD, TURN LEFT WITHIN BLOCK Y, OFFLOAD AND LOAD,

RETURN

FROM SOSHANGUVE BLOCK Y, LOAD, PROCEED INTO BLOCK P, TURN LEFT INTO MASHAMAITE ROAD, OFFLOAD AND LOAD, TURN LEFT INTO BUITERKANT STREET, OFFLOAD AND LOAD, PROCEED AND TURN RIGHT INTO RIETGAT MAIN TAXI RANK, DROP OFF AND LOAD.

7.1.1.1 RIET-GAT TAXI RANK (MABOPANE) (Origin), SOSHANGUVE BLOCK MM (Destination) -GPTSH(SOLLDTA)3514(1001KJ10021300056729)FROM SOSHANGUVE RETGAT MAIN TAXI RANK, LOAD, TURN LEFT INTO BUITEKANT STREET, PROCEED AND TURN RIGHT IN TO MASHAMAITE GARAGE ROAD, OFFLOAD AND LOAD, PROCEED AND TURN RIGHT INTO BLOCK SS, OFFLOAD AND LOAD, PROCEED STRAIGHT AND TURN LEFT INTO BLOCK P, OFFLOAD AND LOAD, PROCEED STRAIGHT INTO BLOCK Y, DROP OFF AND LOAD,

TURN LEFT WITHIN BLOCK Y, OFFLOAD AND LOAD, PROCEED STRAIGHT AND TURN LEFT AT INTERSECTION, TURN LEFT INTO BLOCK MM, DROP OFF AND LOAD WITHIN BLOCK MM.

RETURN USING SAME ROUTE (OFFLOAD AND LOAD ALL THE WAY)

- 7.1.1.1 RIET-GAT TAXI RANK (MABOPANE) (Origin), SOSHANGUVE BLOCK KK, R, S, X AND P (Destination) -GPTSH(SOLLDTA)3515(1001KJ10021400056731)FROM RIETGAT MAIN TAXI RANK, LOAD, PROCEED AND TURN LEFT INTO BUITEKANT STREET, TURN RIGHT INTO MASHAMAITE ROAD, PROCEED TO BLOCK KK, OFFLOAD AND LOAD, TURN LEFT INTO BLOCK KK, TURN LEFT INTO SOUTPAN ROAD, PROCEED AND TURN RIGHT BETWEEEN BLOCK S AND R, OFFLOAD AND LOAD, PROCEED AND TURN RIGHT BETWEEEN BLOCK R AND X, OFFLOAD AND LOAD, PROCEED AND TURN RIGHT BETWEEEN BLOCK R AND LOAD, PROCEED AND CROSS SOUTPAN ROAD, PROCEED STRAIGHT INTO MASHAMAITE ROAD, TURN LEFT INTO BUITEKANT STREET, OFFLOAD AND LOAD, PROCEED AND TURN RIGHT INTO RIETGAT MAIN TAXI RANK.
- 7.1.1.1 RIET-GAT TAXI RANK (MABOPANE) (Origin), SOSHANGUVE BLOCK X (Destination) -GPTSH(SOLLDTA)3516(1001KJ10021500056733)FROM RIETGAT MAIN TAXI RANK, LOAD, TURN LEFT INTO BUITEKANT STREET, TURN RIGHT INTO MASHAMAITE ROAD, OFFLOAD AND LOAD, PROCEED TO BLOCK KK, OFFLAOD AND LOAD, PROCEED AND TURN LEFT INTO M35, PROCEED AND TURN RIGHT BETWEEN BLOCK S AND R, PROCEED STRAIGHT AND ENTER SOSHANGUVE BLOLCK X, PROCEED AND CIRCULATE WITHIN BLOCK X, OFFLOAD AND LOAD,

RETURN WITH THE SAME ROUTE BACK TO RIETGAT TAXI RANK, OFFLOADING AND LOAD ALL THE WAY.

7.1.1.1 RIET-GAT TAXI RANK (MABOPANE) (Origin), SOSHANGUVE BLOCK S AND W (Destination) -GPTSH(SOLLDTA)3517(1001KJ10021600056734)FROM RIETGAT MAIN TAXI RANK, LOAD, PROCEED AND TURN LEFT INTO BUITEKANT STREET, TURN RIGHT INTO MASHAMAITE ROAD, PROCEED TO KK, OFFLOAD AND LOAD, PROCEED AND TURN LEFT INTO SOUTPAN ROAD (M35), OFFLOAD AND LOAD, TURN RIGHT AND PROCEED BETWEEN BLOCK S AND R, OFFLOAD AND LOAD, TURN LEFT BETWEEN BLOCK S AND W, PROCEED AND TURN RIGHT INTO BLOCK W, OFFLOAD AND LOAD,

RETURN

FROM SOSHANGUVE BLOCK S AND W, LOAD, PROCEED AND TURN RIGHT BETWEEN S AND R, OFFLOAD AND LOAD, PROCEED AND TURN LEFT INTO SOUTPAN ROAD, OFFLOAD AND LOAD, TURN RIGHT INTO MASHAMAITE ROAD, OFFLOAD AND LOAD, TURN RIGHT INTO BUITEKANT ROAD, OFFLOAD AND LOAD, PROCEED AND TURN RIGHT INTO RIETGAT MAIN TAXI RANK, OFFLOAD AND LOAD

7.1.1.1 RIET-GAT TAXI RANK (MABOPANE) (Origin), SOSHANGUVE BLOCK FF, GG AND PP (Destination) -GPTSH(SOLLDTA)3518(1001KJ10021700056735)FROM RIETGAT MAIN TAXI RANK, LOAD, PROCEED AND TURN LEFT INTO BUITEKANT STREET, PROCEED AND TURN RIGHT INTO MASHAMAITE STREET, OFFLOAD AND LOAD, TURN LEFT INTO BLOCK FF, OFFLOAD AND LOAD, PROCEED AND TURN LEFT BETWEEN BLOCK FF AND GG, OFFLOAD AND LAOD, TURN RIGHT INTO BLOCK GG, OFFLOAD AND LOAD, PROCEED AND TURN RIGHT MANGOPE HIGHWAY, PROCEED AND TURN LEFT BETWEEN BLOCK HH AND CHRIS- HANI, OFFLOAD AND LOAD, PROCEED AND TURN RIGHT INTO BLOCK PP, OFFLOAD AND LOAD,

RETURN

FROM SOSHANGUVE CHRIS HANI (BLOCK PP), LOAD, PROCEED TO BLOCK HH, OFFLOAD AND LOAD, TURN LEFT BETWEEN BLOCK HH AND JJ, OFFLOAD AND LOAD, PROCEED STRAIGHT INTO BUITEKANT STREET, OFFLOAD AND LOAD, PROCEED AND TURN RIGHT INTO RIETGAT MAIN TAXI RANK, OFFLOAD AND LOAD.

7.1.1.1 RIET-GAT TAXI RANK (MABOPANE) (Origin), SOSHANGUVE BLOCK T AND V (Destination) -GPTSH(SOLLDTA)3519(1001KJ10021800056736)FROM RIETGAT MAIN TAXI RANK, LOAD, PROCEED AND TURN LEFT INTO BUITEKANT STREET, PROCEED AND TURN RIGHT INTO MASHAMAITE STREET, PROCEED AND TURN LEFT INTO SOUTPAN ROAD, PROCEED STRAIGHT UNTIL STOOTSKOOL, OFFLOAD AND LOAD, TURN RIGHT INTO HAMMANSKRAAL ROAD, TURN LEFT INTO BLOCK T, OFFLOAD AND LOAD, PROCEED AND TURN RIGHT INTO BLOCK V, OFFLOAD AND LOAD,

RETURN

FROM SOSHANGUVE BLOCK V, PROCEED AND TURN RIGHT INTO HAMMANSKRAAL ROAD, PROCEED AND TURN LEFT INTO BLOCKS W, R, X, Y, P, S, MM, OFFLOAD AND LOD, TURN RIGHT INTO SOUTPAN ROAD, TURN LEFT INTO MASHAMAITE ROAD, PROCEED STRAIGHT AND TURN RIGHT INTO RIETGAT MAIN TAXI RANK, OFFLOAD AND LOAD, ALL THE WAY.

7.1.1.2 RIET-GAT TAXI RANK (MABOPANE) (Origin), SOSHANGUVE BLOCK T AND V (Destination) -GPTSH(SOLLDTA)3520(1001KJ10021800056737)FROM RIETGAT MAIN TAXI RANK, LOAD, TURN LEFT INTO

BUITEKANT STREET, PROCEED AND TURN RIGHT INTO MASHAMAITE ROAD, PROCEED STRAIGHT UNTIL BLOCK DD CROSSROAD, TURN LEFT INTO BLOCK FF OUTLINE, PROCEED AND TURN RIGHT INTO HAMMANSKRAL ROAD, PROCEED AND TURN LEFT INTO BLOCK T, OFFLOAD AND LOAD, PROCEED AND TURN RIGHT INTO BLOCK V, PROCEED AND TURN RIGHT INTO HAMMANSKRAAL ROAD,

RETURN

ROM SOSHANGUVE BLOCK V, PROCEED AND TURN RIGHT INTO HAMMANSKRAAL ROAD, PROCEED AND TURN LEFT INTO BLOCKS W, R, X, Y, P, S, MM, OFFLOAD AND LOD, TURN RIGHT INTO SOUTPAN ROAD, TURN LEFT INTO MASHAMAITE ROAD, PROCEED STRAIGHT AND TURN RIGHT INTO RIETGAT MAIN TAXI RANK, OFFLOAD AND LOAD, ALL THE WAY.

- 7.1.1.2 RIET-GAT TAXI RANK (MABOPANE) (Origin), SOUTPAN TEMPORARY ALLOCATED TAXI RANK (Destination) -GPTSH(SOLLDTA)3521(1001KJ10021900056738)FROM RIETGAT MAIN TAXI RANK, LOAD, PROCEED AND TURN LEFT INTO BUITEKANT STREET, PROCEED AND TURN RIGHT INTO MASHAMAITE ROAD, PROCEED STRAIGHT UNTIL BLOCK DD CROSSROAD, TURN LEFT INTO BLOCK FF OUTLINE, PROCEED AND TURN RIGHT INTO HAMMANSKRAL ROAD, TURN LEFT INTO M35, PROCEED STRAIGHT UNTIL SOUTPAN TRADING STORE, OFFLOAD AND LOAD, TURN RIGHT INTO SOSHANGUVE SOUTPAN SECTION, PROCEED TO SOUTPAN TEMPORARY ALLOCATED TAXI RANK, DROP OFF AND LOAD. RETURN USING SAME ROUTE:
- 7.1.1.2 RIET-GAT TAXI RANK (MABOPANE) (Origin), GA-RANKUWA MAIN TAXI RANK (Destination) -GPTSH(SOLLDTA)3522(1001KJ10021A00056739)FROM RIETGAT MAIN TAXI RANK, LOAD, TURN RIGHT INTO BUITERKANT STREET, PROCEED AND TURN RIGHT INTO COMMISIONER STREET, PROCEED UNTIL WALTER GARAGE, TURN LEFT BETWEEN BLOCK A AND B, DROP OFF ONLY, PROCEED INTO GARANKUWA ZONE 16, PROCEED TO RAMOGODU SECTION, OFFLOAD, TURN LEFT INTO TAILUS STATION, OFFLOAD, PROCEED AND TURN RIGHT INTO HOSPITAL ROAD, OFFLOAD, PROCEED AND TURN LEFT INTO GEORGE MOKHARI HOSPITAL MAIN TAXI RANK, DROP OFF AND LOAD.

RETURN BACK THE SAME ROUTE.

- 7.1.1.2 RIET-GAT TAXI RANK (MABOPANE) (Origin), GA-RANKUWA GEORGE MUKHARI HOSPITAL TAXI RANK (Destination) - GPTSH(SOLLDTA)3522.A1(1001KJ1001ON00056740)ALTERNATIVE: FROM RIETGAT MAIN TAXI RANK, LOAD, TURN RIGHT INTO BUITERKANT STREET, PROCEED AND TURN RIGHT INTO COMMISIONER STREET, PROCEED UNTIL WALTER GARAGE, TURN LEFT BETWEEN BLOCK A AND B, PROCEED UNTIL OLD BUS TERMINUS, TURN LEFT AND PROCEED AND PROCEED AND TURN RIGHT INTO LOVEDAY STREET AT TRAFFIC CIRCLE, TURN LEFT INTO MORULA SUN ROAD, PROCEED TO HEBRON ROAD, DROP OFF ONLY, PROCEED AND TURN LEFT INTO OK SHOPPING CENTRE, DROP OFF ONLY, PROCEED STRAIGHT AND JOIN GEORGE MOKHARI ROAD, PROCEED STRAIGHT AND TURN LEFT INTO GEORGE MOKHARI HOSPITAL MAIN TAXI RANK. DROP OFF AND LOAD, RETURN BACK USING SAME ROUTE.
- 7.1.1.2 SOSHANGUVE RIETGAT MAIN TAXI RANK (Origin), SOSHANGUVE BLOCK F, G AND H. (TRANSFER) (Destination) -GPTSH(SOLLDTA)3501(1001OK10020W00056661)FROM RIETGAT MAIN TAXI RANK, LOAD, TURN RIGHT INTO BUITEKANT STREET, TURN LEFT INTO F WEST ROUTE, PROCEED STRAIGHT, TURN LEFT INTO OLD OFFICE ROAD, AT 3 WAY STOP TURN LEFT INTO TOTAL GARAGE ROAD BLOCK F, PROCEED STRAIGHT BETWEEN BLOCK F AND H, PROCEED STRAIGHT PASS FALALA UNTIL ENGEN GARAGE, BLOCK CC. RETURN BACK LOADING AND OFFLOADING, TURN LEFT INTO VILAKAZI ROAD, PROCEED STRAIGHT AND TURN RIGHT INTO COLLEGE ROAD PROCEED STRAIGHT UNTIL TRANSFER, DROP OFF AND LOAD ALONG THE ROUTE.

RETURN BACK THE SAME ROUTE TO RIETGAT MAIN TAXI RANK.

7.1.1.2 RIET-GAT TAXI RANK (MABOPANE) (Origin), Ga-Rankuwa Hospital (Ga-Rankuwa) (Destination) -GPTSH(SOLLDTA)3522.A2(1001KJ1000MP00056741)ALTERNATIVE: FROM REITGAT MAIN TAXI RANK, LOAD, TURN RIGHT INTO BUITERKANT STREET, TURN RIGHT INTO RUTH FIRST ROAD, TURN LEFT INTO M17, PROCEED STRAIGHT AND TURN RIGHT INTO GEORGE MOKHARI ROAD, PROCEED AND TURN RIGHT INTO GEORGE MOKHARI MAIN TAXI RANK ENTER MAIN TAXI RANK, DROP OFF AND LOAD,

RETURN BACK USING THE SAME ROUTE.

7.1.1.2 RIET-GAT TAXI RANK (MABOPANE) (Origin), SOSHANGUVE EXTENSION 10 (Destination) -GPTSH(SOLLDTA)3523(1001KJ10021B00056742)FROM REITGAT MAIN TAXI RANK, LOAD, TURN RIGHT INTO BUITEKANT STREET, TURN RIGHT INTO RUTH FIRST ROAD, TURN LEFT INTO M17, TURN LEFT INTO BLOCK TT SHOPPING COMPLEX, PROCEED TO REFITLHILEPELE PRIMARY SCHOOL, OFFLOAD AND LOAD, TURN RIGHT INTO COLLEN TAVERN, OFFLOAD AND LOAD, TURN LEFT INTO MADIBA PRIMARY SCHOOL, OFFLOAD AND LOAD, PROCEED AND PASS DITAUNG SECTION NEXT TO ZCC CHURCH, TURN RIGHT INTO EXTENTION 3,

OFFLOAD AND LOAD, PROCEED STRAIGHT UNTIL M20 CROSS ROAD, TURN RIGHT INTO KOPANONG RAILWAY STATION, DROP OFF AND LOAD, TURN RIGHT INTO SOSHANGUVE EXTENTION 4, DROP OFF AND LOAD, PROCEED TO PHOMOLONG STATION, OFFLOAD AND LOAD, TURN LEFT INTO M20, PROCEED UNTIL SOSHANGUVE EXTENTION 5, DROP OFF AND LOAD, TURN LEFT INTO SOSHANGUVE EXTENTION 9, DROP OFF AND LOAD, TURN RIGHT INTO EXTENTION 10, DROP OFF AND LOAD, PROCEED STRAIGHT AND PASS TUMISANG DAY CARE CENTRE, PROCEED TO BOIPELO DAY CARE CENTRE, DROP OFF AND LOAD, PROCEED TO AVANDA PRIMARY SCHOOL, OFFLOAD AND LOAD, PROCEED TO NEW SOUTH AFRICA HARDWARE, OFFLOAD AND LOAD, TURN LEFT INTO SOSHANGUVE EXTENTION 2, OFFLOAD AND LOAD, PROCEED AND TURN RIGHT INTO IND RIGHT INTO SCHOOL ROAD, DROP OFF AND LOAD, TURN LEFT INTO SEKHIKHUNI STREET, PROCEED STRAIGHT AND JOIN M17, DROP OFF AND LOAD,

RETURN BACK THE SAME ROUTE

7.1.1.2 SOSHANGUVE RIETGAT MAIN TAXI RANK (Origin), SOSHANGUVE BLOCK F, G AND H. (TRANSFER) (Destination) - GPTSH(SOLLDTA)3501.A1(1001OK10020W00056663)ALTERNATIVE :A1

FROM RIETGAT MAIN TAXI RANK, LOAD, PROCEED STRAIGHT INTO CARAVAN ROAD, TURN RIGHT INTO BLOCK AA, DROP OFF AND LOAD, PROCEED INTO NYATHIKAZI ROAD. DROP OFF AND LOAD, PROCEED AND TURN LEFT INTO BUITEKANT STREET, DROP OFF AND LOAD, TURN LEFT INTO F WEST ROAD, DROP OFF AND LOAD, PROCEED STRAIGHT AND TURN LEFT INTO OLD OFFICE ROAD, AT 3 WAY STOP TURN LEFT INTO TOTAL GARAGE ROAD BLOCK F, PROCEED STRAIGHT BETWEEN BLOCK F AND H, PROCEED STRAIGHT PASS FALALA UNTIL ENGEN GARAGE, BLOCK CC. RETURN BACK LOADING AND OFFLOADING, TURN LEFT INTO VILAKAZI ROAD, PROCEED STRAIGHT AND TURN RIGHT INTO COLLEGE ROAD PROCEED STRAIGHT UNTIL TRANSFER, DROP OFF AND LOAD ALONG THE ROUTE.

7.1.1.2 RIET-GAT TAXI RANK (MABOPANE) (Origin), SOSHANGUVE BLOCK K, L AND M ENDING AT CIRCUIT OFFICE (Destination) - GPTSH(SOLLDTA)3501.A3(1001KJ10020X00056672)ALTERNATIVE:3 FROM RIETGAT MAIN TAXI RANK, LOAD, TURN RIGHT INTO BUITERKANT STREET, PROCEED AND TURN RIGHT INTO BLOCK K, DROP OFF AND LOAD, PROCEED STRAIGHT INTO BLOCK M, DROP OFF AND LOAD, PROCEED UNTIL SOSHANGUVE TSHWANE UNIVERSITY OF TECHNOLOGY, DROP OFF AND LOAD, TURN RIGHT INTO T.U.T ROAD, PROCEED UNTIL CIRCUIT OFFICE, DROP OFF AND LOAD.

RETURN:

FROM CIRUIT OFFICE, LOAD, PROCEED STRAIGHT UNTIL T.U.T MAIN GATE, DROP OFF AND LOAD, PROCEED AND TURN RIGHT INTO PHILLIP ROAD, TURN RIGHT INTO BLOCK V V, PROCEED WITHIN BLOCK V V, TURN RIGHT INTO PHILLIP ROAD, PROCEED UNTIL TRANSFER ROAD, DROP OFF AND LOAD, PROCEED STRAIGHT AND RETURN BACK TO RIERGAT MAIN TAXI RANK.

7.1.1.2 RIET-GAT TAXI RANK (MABOPANE) (Origin), SOSHANGUVE BLOCK K, L AND M ENDING AT CIRCUIT OFFICE (Destination) - GPTSH(SOLLDTA)3501.A4(1001KJ10020X00056674)ALTERNATIVE:A4 FROM RIETGAT MAIN TAXI RANK, LOAD, TURN RIGHT INTO BUITERKANT STREET, PROCEED AND TURN RIGHT UNTIL BLOCK K (POWER STATION) PROCEED WITHIN BLOCK K, PROCEED AND PASS MASHIGO FUNERAL UNDERTAKER, PROCEED TURN RIGHT AT KALALA SHOPPING CENTRE (HILTOP), PROCEED STRAIGHT UNTIL T.JUNCTION AND TURN LEFT INTO T.U.T ROAD, TURN RIGHT AND PROCEED TOWARDS T.U.T MAIN GATE, PROCEED AND TURN LEFT INTO PHILLIP ROAD, DROP OFF AND LOAD, TURN RIGHT INTO BLOCK V V, PROCEED WITHIN BLOCK V V, TURN RIGHT INTO PHILLIP ROAD, PROCEED UNTIL TRANSFER ROAD, DROP OFF AND LOAD,

PROCEED STRAIGHT AND RETURN BACK TO RIERGAT MAIN TAXI RANK.

7.1.1.3 RIET-GAT TAXI RANK (MABOPANE) (Origin), ROSSLYN MAIN TAXI RANK (Destination) -GPTSH(SOLLDTA)3502(1001KJ1001Q600056680)NO INFORMATION ON ARTA FORM FROM REITGAT MAIN TAXI RANK, LOAD, TURN RIGHT INTO BUITERKANT STREET, PROCEED AND PASS COMMISIONER STREET, TURN RIGHT INTO RUTH FIRST STREET, TURN LEFT INTO M17, TURN LEFT INTO M20 (HEBRON ROAD), PROCEED AND TURN RIGHT INTO M20 (ROSSLYN ROAD), TURN RIGHT INTO KITSHOFF STREET, DROP OFF ONLY, TURN LEFT INTO PIET RAUTERNBACH STREET, DROP OFF ONLY, TURN LEFT INTO R566, DROP OFF, TURN RIGHT INTO HARDIE MULLER STREET, DROP OFF, PROCEED AND TURN RIGHT INTO FRANCE DU TOIT STREET, DROP OFF, PROCEED UNTIL BMW FACTORY, DROP OFF, TURN RIGHT INTO COR DELFOS STREET, DROP OFF, TURN RIGHT INTO HENDRIC VAN ECK STREET, DROP OFF, PROCEED AND TURN RIGHT INTO ERNEST OPPENHEIMER STREET, DROP OFF, PROCEED AND TURN RIGHT INTO HILIUM STREET, DROP OFF, PROCEED AND TURN RIGHT INTO M20 (ROSSLYN ROAD), PROCEED AND TURN RIGHT INTO PIET PRETORIUS STREET, PROCEED AND TURN RIGHT INTO M20 (ROSSLYN ROAD), PROCEED AND TURN RIGHT INTO PIET PRETORIUS STREET, PROCEED AND TURN RIGHT INTO M20 (ROSSLYN ROAD), PROCEED AND TURN RIGHT INTO PIET PRETORIUS STREET, PROCEED AND TURN RIGHT INTO ROSSLYN MAIN TAXI RANK, DROP OFF AND LOAD. RETURN

FROM ROSSLYN MAIN TAXI RANK, TURN LEFT INTO PIET PRETORIUS STREET, TURN LEFT INTO M20 ROSSLYN ROAD, PROCEED AND TURN LEFT M20 (HEBRON ROAD), TURN RIGHT INTO M17, PROCEED AND TURN RIGHT INTO RUTH FIRST ROAD, TURN LEFT INTO BUITEKANT STREET, PROCEED STRAIGHT TO

RIETGAT MAIN TAXI RANK DROP OFF AND LOAD.

7.1.1.3 RIET-GAT TAXI RANK (MABOPANE) (Origin), AKASIA STATION MAIN TAXI RANK (Destination) -GPTSH(SOLLDTA)3503(1001KJ10020Y00056685)FROM RIETGAT MAIN TAXI RANK, LOAD, TURN RIGHT INTO BUITEKANT STREET, PROCEED AND PASS COMMISIONER STREET, TURN RIGHT INTO RUTH FIRST STREET, TURN LEFT INTO M17, TURN LEFT INTO M20 (HEBRON ROAD), PROCEED AND TURN RIGHT INTO M20 (ROSSLYN ROAD), TURN RIGHT INTO PIET PRETORIUS STREET, PROCEED AND TURN LEFT INTO DE-WAAL STREET, TURN RIGHT INTO DOREEN LAAN STREEET, PROCEED AND TURN LEFT INTO FRED OTTO STREET, PROCEED AND ENTER AKASIA STATION MAIN TAXI RANK, DROP OFF AND LOAD.

RETURN USING SAME ROUTE

7.1.1.3 RIET-GAT TAXI RANK (MABOPANE) (Origin), PRETORIA BLOED STREET RETAIL PARK MAIN TAXI RANK (Destination) - GPTSH(SOLLDTA)3505(1001KJ1001MX00056687)FROM RIETGAT MAIN TAXI RANK, LOAD, TURN RIGHT INTO BUITERKANT STREET, PROCEED AND TURN LEFT INTO COMMISIONER STREET, PROCEED STRAIGHT INTO R80, PROCEED STRAIGHT AND TURN RIGHT INTO DF MALAN ROAD, TURN LEFT INTO BOOM STREET, OFFLOAD, TURN RIGH INTO SCHURBAT STREET, DROP OFF ONLY, TURN LEFT INTO VERMEULEN STREET, DROP OFF, TURN LEFT INTO VAN DER- WALT STREET, DROP OFF ONLY, TURN RIGHT INTO BOOM STREET, DROP OFF, TURN RIGHT INTO PRINSLO STREET, TURN RIGHT INTO BLOED STREET, PROCEED AND TURN RIGHT INTO BLOED STREET RETAIL PARK MAIN TAXI RANK. DROP OFF AND LOAD.

RETURN :

FROM BLOED MAIN TAXI RANK, LOAD, TURN RIGHT INTO BLOED STREET, TURN RIGHT INTO DF MALAN ROAD, TURN LEFT INTO R80, PROCEED STRAIGHT INTO COMMISSIONER STREET, PROCEED AND TURN RIGHT INTO BUITERKANT STREET, PROCEED AND TURN LEFT IINTO RIETGAT MAIN TAXI RANK. DROP OFF.

7.1.1.3 RIET-GAT TAXI RANK (MABOPANE) (Origin), PRETORIA BLOED STREET RETAIL PARK MAIN TAXI RANK (Destination) - GPTSH(SOLLDTA)3505.A1(1001KJ1001MX00056690)A1 ALTERNATIVE:A1 FROM RIETGAT MAIN TAXI RANK, LOAD, TURN RIGHT INTO BUITERKANT STREET, PROCEED AND TURN LEFT INTO COMMISIONER STREET, PROCEED STRAIGHT INTO R80, PROCEED STRAIGHT AND TURN RIGHT INTO DF MALAN ROAD, TURN LEFT INTO BOOM STREET, OFFLOAD, TURN RIGHT INTO SCHUBARD STREET, OFFLOAD, TURN LEFT INTO VERMEULEN STREET, OFFLOAD, TURN LEFT INTO DU TOIT STREET, OFFLOAD, PROCEED AND TURN LEFT INTO BLOED STREET, OFFLOAD, PROCEED AND TURN RIGHT INTO BLOED STREET RETAIL PARK MAIN TAXI RANK, DROP OFF AND LOAD.

RETURN :

FROM BLOED MAIN TAXI RANK, LOAD, TURN RIGHT INTO BLOED STREET, TURN RIGHT INTO DF MALAN ROAD, TURN LEFT INTO R80, PROCEED STRAIGHT INTO COMMISSIONER STREET, PROCEED AND TURN RIGHT INTO BUITERKANT STREET, PROCEED AND TURN LEFT IINTO RIETGAT MAIN TAXI RANK. DROP OFF.

7.1.1.3 RIET-GAT TAXI RANK (MABOPANE) (Origin), WONDERPARK SHOPPING COMPLEX TAXI RANK (Destination) -GPTSH(SOLLDTA)3504(1001KJ1001UM00056697)FROM RIETGAT MAIN TAXI RANK, LOAD, TURN RIGHT INTO BUITEKANT STREET, PROCEED AND PASS COMMISIONER STREET, TURN RIGHT INTO RUTH FIRST STREET, TURN LEFT INTO M17, TURN LEFT INTO M20 (HEBRON ROAD), PROCEED AND TURN RIGHT INTO M20 (ROSSLYN ROAD), TURN RIGHT INTO PIET PRETORIUS STREET, PROCEED AND TURN LEFT INTO DE-WAAL STREET, TURN RIGHT INTO DOREEN LAAN STREEET, TURN LEFT INTO FIRST AVENUE, TURN RIGHT INTO REGINALD LAAN STREET, TURN LEFT INTO DALE LAAN, DROP OFF AND LOAD, PROCEED TO AKASIA MUNICIPALITY OFFICES, OFFLOAD AND LOAD, TURN RIGHT INTO HENDRICK STREET, TURN LEFT INTO WONDERPARK SHOPPING COMPLEX, OFFLOAD AND LOAD.

RETURN BACK USING THE SAME ROUTE.

7.1.1.3 RIET-GAT TAXI RANK (MABOPANE) (Origin), PRETORIA BLOED STREET RETAIL PARK MAIN TAXI RANK (Destination) - GPTSH(SOLLDTA)3505.A4(1001KJ1001MX00056702)ALTERNATIVE:A4 FROM RIETGAT MAIN TAXI RANK, LOAD, TURN RIGHT INTO BUITERKANT STREET, PROCEED AND TURN LEFT INTO COMMISIONER STREET, PROCEED STRAIGHT INTO R80, PROCEED AND TURN RIGHT INTO DF MALAN ROAD, TURN LEFT INTO BOOM STREET, OFFLOAD, PROCEED AND TURN RIGHT INTO PAUL KRUGER, OFFOAD, TURNLEFT INTO VERMEULIN STREET, OFFLOAD, TURN LEFT INTO VANDER WALT STREET, OFFLOAD, TURN RIGHT INTO BOOM STREET, OFFLOAD, TURN RIGHT INTO PRINSLO STREET, PROCEED AND TURN RIGHT INTO BLOED STREET RATEIL PARK MAIN TAXI RANK.

RETURN :

FROM BLOED MAIN TAXI RANK, LOAD, TURN RIGHT INTO BLOED STREET, TURN RIGHT INTO DF MALAN ROAD, TURN LEFT INTO R80, PROCEED STRAIGHT INTO COMMISSIONER STREET, PROCEED AND TURN RIGHT INTO

BUITERKANT STREET, PROCEED AND TURN LEFT IINTO RIETGAT MAIN TAXI RANK. DROP OFF.

7.1.1.3 RIET-GAT TAXI RANK (MABOPANE) (Origin), PRETORIA BLOED STREET RETAIL PARK MAIN TAXI RANK (Destination) - GPTSH(SOLLDTA)3505.A5(1001KJ1001MX00056709)ALTERNATIVE :A5 FROM RIETGAT MAIN TAXI RANK, LOAD, TURN RIGHT INTO BUITERKANT STREET, PROCEED AND TURN LEFT INTO COMMISIONER STREET, PROCEED STRAIGHT INTO R80, PROCEED AND OFF-RAMP LEFT INTO BREMMER STREET, OFFLOAD, PROCEED AND TURN LEFT INTO MOOT STREET, OFFLOAD, TURN RIGHT INTO DF MALAN ROAD, OFFLOAD, PROCEED AND TURN LEFT INTO BOOM STREET, OFFLOAD, PROCEED AND TURN RIGHT INTO PRINSLO STREET, OFFLOAD, TURN RIGHT INTO BLOED STREET, PROCEED AND TURN RIGHT INTO BLOED STREET MAIN TAXI RANK.

RETURN:

FROM BLOED MAIN TAXI RANK, LOAD, TURN RIGHT INTO BLOED STREET, TURN RIGHT INTO DF MALAN ROAD, TURN LEFT INTO R80, PROCEED STRAIGHT INTO COMMISSIONER STREET, PROCEED AND TURN RIGHT INTO BUITERKANT STREET, PROCEED AND TURN LEFT IINTO RIETGAT MAIN TAXI RANK. DROP OFF.

7.1.1.3 RIET-GAT TAXI RANK (MABOPANE) (Origin), SOSHANGUVE BLOCK HH (Destination) -GPTSH(SOLLDTA)3510(1001KJ10021100056710)FROM RIETGAT MAIN TAXI RANK, LOAD, TURN LEFT INTO BUITEKANT STREET, PROCEED TO BLOCK IA TO FF, DROP OFF AND LOAD, PROCEED TO BLOCK LL AND GG, OFFLOAD AND LOAD, PROCEED TO BLOCK JJ AND HH, DROP OFF AND LOAD, TURN RIGHT INTO BLOCK HH, DROP OFF AND LOAD,

RETURN:

FROM SOSHANGUVE BLOCK HH, LOAD, PROCEED AND TURN LEFT INTO LERATO BOTTLE STORE ROAD, OFFLOAD AND LOAD, TURN LEFT INTO BUITEKANT STREET, LOAD AND OFFLOAD, PROCEED AND TURN RIGHT INTO RIETGAT MAIN TAXI RANK.

7.1.1.3 SOSHANGUVE RIETGAT MAIN TAXI RANK (Origin), SOSHANGUVE BLOCK F, G AND H. (TRANSFER) (Destination) -GPTSH(SOLLDTA)3501.A2(10010K10020W00056711)ALTERNATIVE : FROM REITGAT MAIN TAXI RANK, LOAD, TURN RIGHT INTO BUITEKANT STREET, TURN LEFT AT GARDEN CENTRE, PROCEED STRAIGHT AND TURN LEFT INTO TOTAL GARAGE ROAD, PROCEED AND TURN RIGHT INTO HALALA ROAD, TURN RIGHT INTO COLLEGE ROAD. PROCEED STRAIGHT UNTIL TRANSFER, DROP OFF AND LOAD ALONG THE ROUTE.

RETURN BACK THE SAME ROUTE TO RIETGAT MAIN TAXI RANK.

7.1.1.3 RIET-GAT TAXI RANK (MABOPANE) (Origin), PRETORIA BLOED STREET RETAIL PARK MAIN TAXI RANK (Destination) - GPTSH(SOLLDTA)3505.A2(1001KJ1001MX00056712)ALTERNATIVE: FROM RIETGAT MAIN TAXI RANK, LOAD, TURN RIGHT INTO BUITERKANT STREET, PROCEED AND TURN LEFT INTO COMMISIONER STREET, PROCEED STRAIGHT INTO R80, PROCEED STRAIGHT AND TURN RIGHT INTO DF MALAN, TURN LEFT INTO BOOM STREET, DROP OFF, TURN RIGH INTO SCHURBAT STREET, DROP OFF ONLY, TURN LEFT INTO VERMEULEN STREET, DROP OFF, PROCEED STRAIGHT AND TURN LEFT INTO BEATRIX STREET, DROP OFF, TURN RIGHT INTO DR SAVAGE ROAD, DROP OFF, PROCEED AND TURN RIGHT INTO BLOED STREET, DROP OFF, PROCEED AND TURN RIGHT INTO BLOED STREET MAIN TAXI RANK, DROP OFF AND LOAD.

RETURN :

FROM BLOED MAIN TAXI RANK, LOAD, TURN RIGHT INTO BLOED STREET, TURN RIGHT INTO DF MALAN ROAD, TURN LEFT INTO R80, PROCEED STRAIGHT INTO COMMISSIONER STREET, PROCEED AND TURN RIGHT INTO BUITERKANT STREET, PROCEED AND TURN LEFT IINTO RIETGAT MAIN TAXI RANK. DROP OFF.

7.1.1.4 RIET-GAT TAXI RANK (MABOPANE) (Origin), PRETORIA BLOED STREET RETAIL PARK MAIN TAXI RANK (Destination) - GPTSH(SOLLDTA)3505.A3(1001KJ1001MX00056713)ALTERNATIVE : FROM RIETGAT MAIN TAXI RANK, LOAD, TURN RIGHT INTO BUITERKANT STREET, PROCEED AND TURN LEFT INTO COMMISIONER STREET, PROCEED UNTIL R80, PROCEED STRAIGHT AND TURN RIGHT INTO DF MALAN ROAD, TURN LEFT INTO BOOM STREET, OFFLOAD, TURN RIGHT INTO SCHURBAT STREET, DROP OFF ONLY, TURN LEFT INTO VERMEULEN STREET, OFFLOAD, PROCEED AND TURN LEFT INTO BEATRIX STREET, OFFLOAD, PROCEED AND TURN LEFT INTO PROES STREET, OFFLOAD, TURN RIGHT INTO DU TOIT STREET, OFFLOAD, PROCEED STRAIGHT AND JOIN BLOED STREET, TURN RIGHT INTO BLOED STREET MAIN TAXI RANK. DROP OFF AND LOAD.

RETURN :

FROM BLOED MAIN TAXI RANK, LOAD, TURN RIGHT INTO BLOED STREET, TURN RIGHT INTO DF MALAN ROAD, TURN LEFT INTO R80, PROCEED STRAIGHT INTO COMMISSIONER STREET, PROCEED AND TURN RIGHT INTO

BUITERKANT STREET, PROCEED AND TURN LEFT IINTO RIETGAT MAIN TAXI RANK. DROP OFF.

7.1.1.4 RIET-GAT TAXI RANK (MABOPANE) (Origin), PRETORIA BELLE OMBRE MAIN TAXI RANK (Destination) -GPTSH(SOLLDTA)3506(1001KJ1001R800056714)FROM RIETGAT MAIN TAXI RANK, LOAD, TURN RIGHT INTO BUITERKANT STREET, PROCEED AND TURN LEFT INTO COMMISIONER STREET, PROCEED STRAIGHT INTO R80, OFF RAMP AND TURN LEFT INTO BREMMER STREET, OFFLOAD, PROCEED AND TURN LEFT INTO MOOT STREET, OFFLOAD, TURN RIGHT INTO DF MALAN ROAD, OFFLOAD, PROCEED AND TURN LEFT INTO BOOM STREET, OFFLOAD, PROCEED AND TURN LEFT INTO PORTGITER STREET, OFFLOAD, PROCEED AND TURN RIGHT INTO BELLE OMBRE PLAZA MAIN TAXI RANK, DROP OFF AND LOAD.

RETURN :

FROM BELLE OMBRE PLAZA MAIN TAXI RANK, LOAD, PROCEED STRAIGHT INTO SCHUBARD STREET, TURN RIGHT INTO BLOED STREET, PROCEED AND TURN RIGHT INTO DF MALAN ROAD, PROCEED AND TURN LEFT INTO R80, PROCEED STRAIGHT INTO COMMISSIONER STREET, OFFLOAD, PROCEED AND TURN RIGHT INTO BUITERKANT STREET, OFFLOAD, PROCEED AND TURN LEFT INTO RIETGAT MAIN TAXI RANK.

7.1.1.4 RIET-GAT TAXI RANK (MABOPANE) (Origin), BELLE OMBRE STATION MAIN TAXI RANK (Destination) -GPTSH(SOLLDTA)3506.A1(1001KJ1001RA00056715)ALTERNATIVE: FROM RIETGAT MAIN TAXI RANK, LOAD, TURN RIGHT INTO BUITERKANT STREET, PROCEED AND TURN LEFT INTO COMMISIONER STREET, PROCEED STAIGHT INTO R80, OFF RAMP AND TURN LEFT INTO BREMMER STREET, OFFLOAD, PROCEED AND TURN LEFT INTO MOOT STREET, OFFLOAD, TURN RIGHT INTO DF MALAN ROAD, OFFLOAD, PROCEED AND TURN LEFT INTO BOOM STREET, OFFLOAD, PROCEED AND TURN LEFT INTO COWIE STREET, PROCEED AND TURN RIGHT INTO BELLE OMBRE STATION MAIN TAXI RANK, DROP OFF AND LOAD.

RETURN:

FROM BELLE OMBRE MAIN TAXI RANK, LOAD, TURN LEFT INTO COWIE STREET, TURN RIGHT INTO BLOED STREET, PROCEED AND TURN RIGHT INTO DF MALAN ROAD, TURN LEFT INTO MABOPANE HIGH-WAY (R80), PROCEED STAIGHT INTO COMMISIONER STREET, OFFLOAD, PROCEED AND TURN RIGHT INTO BUITERKANT STREET, OFFLOAD, PROCEED AND TURN LEFT INTO RIETGAT MAIN TAXI RANK, DROP OFF AND LOAD.

7.1.1.4 RIET-GAT TAXI RANK (MABOPANE) (Origin), PRETORIA BLOED STREET RETAIL PARK MAIN TAXI RANK (Destination) - GPTSH(SOLLDTA)3507(1001KJ1001MX00056716)FROM RIETGAT MAIN TAXI RANK, LOAD, TURN RIGHT INTO BUITERKANT STREET, PROCEEED AND TURN LEFT INTO COMMISIONER STREET, PROCEED STRAIGHT INTO R80, TURN LEFT INTO MOPANE ROAD, TURN RIGHT INTO SOUTPAN ROAD (M35), OFFLOAD, PROCEEED TO ONDERSTERPOORT HOSPITAL, OFFLOAD, TURN LEFT INTO R566, PROCEED AND TURN RIGHT INTO M1 SOUTH, PROCEED TO PRETORIA ROAD, DROP OFF AND LOAD, PROCEED AND TURN RIGHT INTO PAUL KRUGER STREET, OFFLOAD AND LOAD, TURN LEFT INTO BOOM STREET, OFFLOAD, TURN RIGHT INTO PRINSLOO STREET, OFFLOAD, TURN RIGHT INTO BLOED STREET, PROCEED AND TURN RIGHT INTO BLOED STREET MAIN TAXI RANK, DROP OFF AND LOAD.

RETURN:

FROM BLOED STREET MAIN TAXI RANK, LOAD, TURN RIGHT INTO BLOED STREET, TURN RIGHT INTO PAUL KRUGER STREET, PROCEED STRAIGHT INTO MANSFIELD ROAD OR PAULKRUGER STREET, OFFLOAD, PROCEED AND STRAIGHT INTO DF MALAN ROAD, TURN LEFT INTO R566, TURN RIGHT INTO M35 (SOUTPAN ROAD), OFFLOAD, TURN LEFT INTO MOPANE ROAD, OFFLOAD, TURN RIGHT INTO COMMISIONER STREET, OFFLOAD, PROCEED AND TURN RIGHT INTO BUITERKANT STREET, OFFLOAD, PROCEED AND TURN LEFT INTO RIETGAT MAIN TAXI RANK.

7.1.1.4 RIET-GAT TAXI RANK (MABOPANE) (Origin), PRETORIA BLOED STREET RETAIL PARK MAIN TAXI RANK (Destination) - GPTSH(SOLLDTA)3507.A1(1001KJ1001MX00056717)ALTERNATIVE: FROM RIETGAT MAIN TAXI RANK, LOAD, TURN RIGHT INTO BUITERKANT STREET, PROCEEED, TURN LEFT INTO COMMISIONER STREET, PROCEED STRAIGHT INTO R80, TURN LEFT INTO MOPANE ROAD, TURN RIGHT INTO SOUTPAN ROAD (M35), OFFLOAD, PROCEED TO ONDERSTERPOORT HOSPITAL, OFFLOAD, TURN LEFT INTO R556, PROCEED AND TURN RIGHT INTO M1, PROCEED AND PASS PRETORIA ROAD, DROP OFF AND LOAD, PROCEED AND TURN RIGHT INTO PAUL KRUGER STREET, DROP OFF AND LOAD, PROCEED AND TURN LEFT INTO VERMEULIN STREET, OFFLOAD, TURN LEFT INTO VAN DER WALT STREET, OFFLOAD, TURN RIGHT INTO BOOM STREET, OFFLOAD, TURN RIGHT INTO PRINSLOO STREET, OFFLOAD, PROCEED AND TURN RIGHT INTO BLOED STREET RETAIL PARK MAIN TAXI RANK, DROP OFF AND LOAD.

RETURN:

FROM BLOED STREET MAIN TAXI RANK, LOAD, TURN RIGHT INTO BLOED STREET, TURN RIGHT INTO PAUL KRUGER STREET, PROCEED STRAIGHT INTO MANSFIELD ROAD OR PAUL KRUGER STREET, PROCEED STRAIGHT INTO DF MALAN ROAD, TURN LEFT INTO R566, TURN RIGHT INTO M35 SOUTPAN ROAD, OFFLOAD, TURN LEFT INTO MOPANE ROAD, OFFLOAD, TURN RIGHT INTO COMMISIONER STREET, OFFLOAD, PROCEED AND TURN RIGHT INTO BUITERKANT STREET OFFLOAD, PROCEED AND TURN LEFT INTO RIETGAT MAIN TAXI

RANK.

ALTERNATIVE RETURN:

FROM BLOED STREET MAIN TAXI RANK, LOAD, TURN RIGHT INTO BLOED STREET, TURN RIGHT INTO PAUL KRUGER STREET, PROCEED STRAIGHT INTO MANSFIELD ROAD OR PAULKRUGER STREET, PROCEED STRAIGHT INTO DF MALAN ROAD, TURN LEFT INTO R566, PROCEED STRAIGHT AND TURN LEFT INTO R80, PROCEED STRAIGHT INTO COMMISINER STREET, OFFLOAD, TURN RIGHT INTO BUITERKANT STREET, OFFLOAD, PROCEED AND TURN LEFT INTO RIETGAT MAIN TAXI RANK.

7.1.1.4 RIET-GAT TAXI RANK (MABOPANE) (Origin), PRETORIA BLOED STREET RETAIL PARK MAIN TAXI RANK (Destination) - GPTSH(SOLLDTA)3507.A3(1001KJ1001MX00056719)ALTERNATIVE: FROM RIETGAT MAIN TAXI RANK, LOAD, TURN RIGHT INTO BUITEKANT STREET, PROCEED AND TURN LEFT INTO RUTH FIRST ROAD, PROCEED TO BLOCK UU, WW, LKK, LOAD, PROCEED AND TURN LEFT INTO M20, LOAD, TURN RIGHT INTO BLOCK XX, LOAD, TURN RIGHT INTO THAPELO KHUNGWANA FUNERAL PARLOUR, LOAD, TURN RIGHT WITHIN BLOCK XX AND PROCEED TO WHITE HOUSE, LOAD, PROCEED TO BIG TIME CELL C, LOAD, TURN RIGHT INTO LETLAPENG PASSAGE, LOAD, TURN LEFT NEXT TO MASHIPISANE SHOP, LOAD, TURN RIGHT INTO UMPHOKO STREET, LAOD, TURN RIGHT INTO UMPHOKO STREET, LAOD, TURN RIGHT INTO UMPHAFA STREET, LAOD, TURN LEFT INTO RETHUSASECHABA TUCK SHOP, LOAD, PROCEED TO THANDABANTU TUCK SHOP, LOAD, TURN AT PAULINE TACK SHOP, LOAD, TURN RIGHT INTO BLOED STREET, OFFLOAD, TURN RIGHT INTO BLOED STREET, OFFLOAD, TURN RIGHT INTO BLOED STREET MAIN TAXI RANK. OFFLOAD AND LOAD.

RETURN:

FROM BLOED STREET MAIN TAXI RANK, LOAD, TURN RIGHT INTO BLOED STREET, TURN RIGHT INTO DF MALAN ROAD, TURN LEFT INTO R80, PROCEED AND TURN LEFT INTO M20 (HEBRON ROAD), TURN LEFT INTO BLOCK XX, OFFLOAD, TURN RIGHT INTO THAPELO KHUNGWANA FUNERAL PARLOUR, OFFLOAD, TURN RIGHT AND PROCEED STRAIGHT TO WHITE HOUSE, OFFLOAD, PROCEED TO BIG TIME CELL C, OFFLOAD, TURN RIGHT AND TURN LEFT INTO LETLAPENG, OFFLOAD, TURN LEFT NEXT TO MASHIPISANE SHOP, OFFLOAD, TURN RIGHT INTO UMPHOKO STREET, OFFLOAD, TURN RIGHT INTO UMPHAFA STREET, OFFLOAD, TURN LEFT AND RIGHT INTO RETHUSASECHABA TUCK SHOP, OFFLOAD, PROCEED TO THANDABANTU TUCK SHOP OFFLOAD, MAKE A U-TURN TURN AT PAULINE TACK SHOP, TURN LEFT INTO M20, PROCEED AND TURN RIGHT INTO BLCKS UU AND WW, PROCEED STRAIGHT INTO BUITEKANT STREET, PROCEED AND CROSS COMMISSIONER STREET, PROCEED AND TURN LEFT INTO RETGAT MAIN TAXI RANK. OFFLOAD AND LOAD.

7.1.1.4 SOSHANGUVE RIETGAT MAIN TAXI RANK (Origin), SOSHANGUVE BLOCK NN (Destination) -GPTSH(SOLLDTA)3508(1001OK10020Z00056720)FROM SOSHANGUVE RIETGAT MAIN TAXI RANK, LOAD, TURN LEFT INTO BUITEKANT STREET, PROCEED AND TURN LEFT INTO MASHAMAITE ROAD, TURN RIGHT INTO BUS DEPOT ROAD, TURN LEFT INTO BLOCK NN, DROP OFF AND LOAD,

RETURN

FROM SOSHANGUVE BLOCK NN, LOAD, TURN RIGHT INTO LUCAS MANGOPE HIGH-WAY, DROP OFF AND LOAD, TURN RIGHT INTO BUITEKANT STREET, TURN RIGHT INTO SOSHANGUVE RIETGAT MAIN TAXI RANK.

1) AOGPGP0127385 2) THULISILE BENNET MATHIBELA	3) HOUSE NO 766, KWA MHLANGA, MPUMALANGA,
8 8608135472084	1022 Mamelodi Local Long Distance Taxi Association
4) not available New OL	5) 1 x 15 (Seating)
6)	Gazette Number: GPGTSHW914 (17 Jul 2019)

- 7.1.) Proposed List of Routes
- 7.1.1.) Minibus taxi-type service
- 7.1.1.1. DENNEBOOM STATION MAIN TAXI RANK (Origin), BELLE OMBRE MAIN TAXI RANK (Destination) -GPTSH(MALLDTA)2001.A1(1001MY1001R900056746)FROM DENNEBOOM STATION MAIN TAXI RANK, LOAD, TURN LEFT INTO TSAMAYA ROAD, PROCEED INTO STORMVOEL ROAD, PROCEED TO WATLOO STATION, OFFLOAD AND LOAD, PROCEED TO EERSTERUS STATION, OFFLOAD AND LOAD, PROCEED TO EASTLY SHOPPING CENTER, OFFLOAD AND LOAD, PROCEED AND TURN LEFT INTO C.R SWART AVENUE, PROCEED INTO MICHEAL BRINK STREET, PROCEED TO VILLERIA, DROP OFF AN DLOAD, PROCEED TO GEZINA, DROP OFF AND LOAD, PROCEED AND TURN LEFT INTO HF VERWOERD 9TH AVENUE, DROP OFF AND LOAD, TURN RIGHT INTO DOCTOR SAVAGE ROAD, PROCEED TO HF VERWOERD HOSPITAL, DROP OFF AND LOAD, PROCEED AND TURN RIGHT INTO BLOED STREET, PROCEED TO PRINSLOO TAXI RANK, OFFLOA, PROCEED AND TURN RIGHT INTO JERUSALEM STREET, PROCEED AND TURN RIGHT INTO BOOM STREET, OFFLOAD, PROCEED TO MARABASTAD/BELLE OMBRE MAIN TAXI RANK, OFFLOAD AND LOAD,

RETURN ROUTE:

FROM MARABASTAD/BELLE OMBRE MAIN TAXI RANK, LOAD, TURN LEFT INTO BOOM STREET, TURN LEFT INTO VOORTEKKER ROAD, PROCEED AND TURN RIGHT INTO FREDERIKA STREET, OFFLOAD AND LOAD, TURN RIGHT INTO FRATES STRET, PROCEED AND TURN LEFT INTO MICHAEL BRINK STREET, OFFLOAD AND LOAD,...CONTINUE USING SAME ROUTE AS TAKEN WHEN COMING TO BELLE OMBRE, ALL THE WAY BACK TO DENNEBOOM STATIO MAIN TAXI RANK.

- 7.1.1.2. DENNEBOOM STATION MAIN TAXI RANK (Origin), BELLE OMBRE MAIN TAXI RANK (Destination) -GPTSH(MALLDTA)2001(1001MY1001R900056743)FROM DENNEBOOM STATION MAIN TAXI RANK, LOAD, TURN LEFT INTO TSAMAYA ROAD, PROCEED INTO STORMVOEL ROAD, PROCEED TO WATLOO STATION, OFFLOAD AND LOAD, PROCEED TO EERSTERUS STATION, OFFLOAD AND LOAD, PROCEED TO EASTLY SHOPPING CENTER, OFFLOAD AND LOAD, PROCEED AND TURN LEFT INTO C.R SWART AVENUE, PROCEED TO KILNER PARK SHOPPING CENTER, OFFLOAD AND LOAD, PROCEED AND TURN RIGHT INTO SOUTPANSBERG ROAD, OFFLOAD AND LOAD, PROCEED TO QUEENSWOOD SHOPPING CENTER, OFFLOAD AND LOAD, PROCEED TO RIETEN DALE OLD AGE HOSPITAL, OFFLOAD AND LOAD, PROCEED STRAIGHT INTO DOCTOR SAVAGE ROAD, TURN RIGHT INTO BLOED STREET, PROCEED TO BLOED STREET TAXI RANK, OFFLOAD, PROCEED AND TURN RIGHT INTO JERUSALEM STREET, OFFLOAD, TURN RIGHT INTO BOOM STREET, OFFLOAD, PROCEED TO MARABASTAD/BELLE OMBRE MAIN TAXI RANK, OFFLOAD AND LOAD, RETURN BACK USING THE SAME ROUTE.
- 7.1.1.3. DENNEBOOM STATION MAIN TAXI RANK (Origin), Pretorius & Van Der Waldt (Pretorius & Van Der Waldt) (Destination) - GPTSH(MALLDTA)2002(1001MY1000L800056748)FROM DENNEBOOM STATION MAIN TAXI RANK, LOAD, TURN LEFT INTO MASAKHANE ROAD, PROCEED STRAIGHT INTO WATLOO ROAD, TURN RIGHT INTO PRETORIA STREET, PROCEED TO SILVERTON, OFFLOAD AND LOAD, PROCEED STRAIGHT INTO CHURCH STREET, OFFLOAD AND LOAD, PROCEED AND TURN RIGHT INTO VAN DER WALT STREET, OFFLOAD AND LOAD.

RETURN ROUTE:

FROM PRETORIA VAN DER WALT STREET INFORMAL TAXI, LOAD, TURN RIGHT INTO BOOM STREET, TURN RIGHT INTO PRINSLOO STREET, PROCEED AND TURN LEFT INTO CHURCH STREET,...PROCEED USING THE SAME ROUTE BACK TO DENNEBOOM STATION MAIN TAXI RANK.

7.1.1.4. DENNEBOOM STATION MAIN TAXI RANK (Origin), CENTURION CBD MAIN TAXI RANK (Destination) -GPTSH(MALLDTA)2117(1001MY1001U900195637)From DenneboomTaxi rank turn left into Tsamaya Road proceed at Masakhane Bridge ¡V turn left into Watloo road proceed and join Watermeyer road, turn right into N4 highway proceed and turn left into N1 Johannesburg highway ¡V proceed until John Vorster Drive offramp ¡V proceed until Lenchen Avenue North ¡V turn right and turn left into Centurion Taxi Rank and return (Back to Denneboom) turn into South street and turn left into Hendrick Verwoed (R25)street change into John Vorster drive Witbank and proceed / turn left into Watermeyer road ¡V change into Watloo road and turn left into Zasm road into Denneboom Taxi Rank. fæ ALTENATIVE ROAD FROM DENNEBOOM TO CENTURION TAXI RANK

From Denneboom Taxi rank turn left to Tsamaya road, proceed straight to Sternvoort Road ¡V turn left into Petrolium road, proceed, turn right to Watloo Road, turn left into Pretoria Road proceed and turn right into Hans Strydjom road ¡V proceed straight and join Delmas road join Littleton road ¡V turn right into Centurion Taxi rank ¡V offload and load turn right into Botha street, again go back to Denneboom Taxi Rank in Mamelodi using the same route. fæ ALTENATIVE ROAD FROM CENTURION TO DENNEBOOM TAXI RANK

Turn left into Botha Ave, proceed turn right into M10, left into Sunderland Ridge, proceed to M10 Garsfontein, proceed pass R21, proceed pass M29 proceed pass M57, proceed pass M50 Delmas Road, proceed pass M33 into Lynwood Ridge, proceed pass M30 into Menlyn proceed pass Gildah Street proceed pass S. T. Barnard Road proceed pass M11 Atterbury Road proceed pass M6 Onbekend Road, proceed pass Silverlake, proceed to Circle pass over N4 Witbank Highway turn into Pretoria Road, proceed turn left into Simon Vermoeten Road ¡V proceed into Watlooo Road and turn into right into Tsamaya Road into Denneboom Taxi Rank.

- 7.1.1.5. Eerste Fabrieke (Eerste Fabrieke Station) (Origin), NELLMAPIUS MAIN TAXI RANK (Destination) -GPTSH(MALLDTA)2116(1000PP1001Q900195635)EERSTE FABRIEKE TAXI RANK TO LUSAKA VIA NELLMAPUIS From Eerste Fabrieke Taxi rank proceed turn left into Alwyn Street load and offload proceed into Traffic circle load and offload turn left into Hanstrydom road load and offload proceed turn right into Hatherley road load and offload proceed into Hatherley Cemetry and surrounding sections (Areas) load and offload turn and return back to Hanstrydom turn right proceed load and offload proceed turn right into Mohwelere Street load and offload proceed turn right to Hanstrydom proceed load and offload into Mahube Valley Maxcity proceed to StoffelPark load and offload return using the same route to Eerste Fabrieke Station.
- 7.1.1.6. DENNEBOOM/MAMELODI EAST TAXI RANK (Origin), DENNEBOOM/MAMELODI MAIN TAXI RANK (Destination) -GPTSH(MALLDTA)2115(1001QA1001P900195634)Dennboom into Tsamaya road and turn left and proceed into Stormvoel road proceed and pass Eersterus load and offload and proceed straight to East Lynn load and offload and proceed into Traffic Circle turn right into Fry Street proceed and turn left into Benswart Street proceed into Cordonia street offload and load proceed into Waverley Mall load and offload turn left into Heritzog proceed into Frates road and

turn left load and offload proceed into Benswart Street turn right load and offload proceed into Voortrekker road load and offload proceed into Lavender road pass Wonderboom Junction load and offload proceed into D. F. Malan Drive proceed into Mayville mall load and offload using Van Rensberg road turn right Mansfield Ave proceed into Fred Nicholson Street load and offload proceed pass Eugen Marais Hospital load and offload proceed cross Voortrekker road load and offload turn right into Hendrick Verwoed Drive proceed and turn left into Benswart road load and offload proceed and turn left into Stormvoel road load and offload proceed pass EastLynn load and offload pass Eersterus load and offload proceed into Denneboom.

7.1.1.7. MAHUBE VALLEY (MAMELODI EAST) (Origin), Akasia (Northern Pretoria) (Destination) -

GPTSH(MALLDTA)2012A1(1000PR1201GG00195633)From Mamelodi East Taxi Rank (Mahube) turn left into Tsamaya Drive proceed at Balebogeng turn right into Cross Street proceed turn left into Ledwaba street proceed turn left into Sibande street proceed turn left into Tsomo Street proceed at the Traffic Circle turn left into Shabangu Street proceed at Maseko temporary allocated Taxi Rank load and turn right into Pitje Street proceed at Traffic Circle turn left into Sekhukhune Street proceed at Traffic Circle turn left into Maphalla Street proceed at Traffic Circle load and turn left into Denneboom Drive proceed turn right at Stormvoel Road proceed turn right Jan Cotzee Street proceed at Spar Shopping Centre offload proceed at Baviaan Road turn right proceed turn left into Zambezi Drive using our original Road to Akasia and back.

7.1.1.8. MAHUBE VALLEY (MAMELODI EAST) (Origin), CENTURION CBD MAIN TAXI RANK (Destination) -

GPTSH(MALLDTA)2114(1000PR1001U900195631)From Mahube Maxcity Taxi Rank turn left to Hans Strydjom Road proceed turn left into Hector Peterson Avenue proceed to Lusaka at Trafic Circle on Konyane Street offload and load and get back to Hector Peterson Road proceed into Hector Peterson Avenue proceed past Kgarara Avenue on the left proceed past Tepanyeko Avenue on the right proceed pick - up at corner at Tshukudu street next to Victory General Dealer proceed past Meetsee - A - Bophelo Primary School on the right proceed past Benjamin Seema street proceed past Maswanganye street proceed past Benjamin Seema street on the right proceed Shubane Street on the left past Napasadi Street on the right proceed past the clinic on the left past Ndwandwa Street on the right past Rev. Smith Street on the right turn left into Hans Strydjom proceed past Shilovane Street proceed past Mohwelere street / Hintercand Avenue and Vista University Campus on the right proceed past Hartherland Landfill Road on the left proceed past Nellmapuis on the right proceed past Alwyn street on the right proceed past Pretoria road (104) proceed and turn right into the N4 Pretoria highway past Gateway industrial park on the right proceed to Simon Vermooten drive off- ramp on the left past Rousseau road off - ramp on the left past Watermeyer street off -ramp on the left proceed past CSIR on the left and turn left into the (N1) Johannesburg proceed past the King highway bridge proceed past Meiring Nause (M6) off - ramp on the laft proceed past Lynnwood road off- ramp on the left past Garsfontein road bridge (M10) proceed past Rigel Avenue off-ramp on the left proceed past OR Tambo International Airport (21) proceed at (M18) Botha Avenue. From (N1) Johannesburg South proceed on (M18) Botha Avenue and turn right into Alexandra roads proceed past Jean Avenue proceed past Agri company offices on the right offload and load proceed and turn left into john Vooster Drive (M17) proceed past the engine garage on the right proceed past the highveld Spar shopping centre on the right offload and load proceed past Golf Estate on the left offload and load proceed past Golf Estate on the left offload and load past Damelin College on the right on the right and proceed past Nellmapius Raod and turn right into South downs Mall drop off and load proceed and back with John Vooster Drive (M17) to the CBD Taxi Rank, Centurion Drop Off. RETURN JOURNEY

Pick- up from the CBD Taxi Rank in Centurion turn right into Lechen Avenue and turn right into South Street past Continental Tyres and Tiger Wheel and tyre and turn right into Heuwel Street proceed and turn left into John Vooster Drive 0(M17) proceed past the Centurion gate Mall and turn left into (N1) Polokwane Highway and proceed in the same route in reverse and drop – off Lusaka at the Traffic Circle on Kenyana street.

7.1.1.9. MAMELODI DENNEBOOM TAXI RANK (Origin), Daveyton Square (Daveyton Square) (Destination) -

GPTSH(MALLDTA) 2113(1001KB1000P610195630)From Mahube Maxcity Taxi Rank turn left into M8 proceed to Hans Strydom (Solomon Mahlangu) M10 road load and offload, pass Vista University load and offload proceed to Nellmaphius load and offload proceed to Trade Centre Six Fountains load and offload , proceed turn left into Graham road M6 (Onbekend), proceed pass Silverlakes offload and turn into R25 load and offload , proceed pass Wellbekend Police Station load and offload, turn left into R50 Delmas road proceed and turn right into Hollfontein road proceed into Ethwathwa proceed into Esselen street load and offload, proceed into the Circle turn left and proceed into SquareTaxi Rank load and offload using the same route back to Mamelodi Maxcity Taxi Rank.

On return: From Square Mall Taxi Rank turn right into Esselen street straight to the Circle Jan Heald street proceed straight to Kingsway road and turn right into Pretoria R51, proceed straight into M44 Bronkhorspruit road and turn left into Pamona M32, proceed straight into R24 and turn right, proceed into R21 to N1 North, proceed into N4 East ramp, proceed into Watermeyer off ramp North, proceed straight into Watloo road over Masakhane Bridge into Tsamaya turn right into Denneboom Taxi Rank load and offload, proceed into Tsamaya turn right and proceed to Mahube Maxcity Taxi Rank, turn back using the same route to Daveyton Square Taxi Rank.

From Square Mall Taxi Rank turn right into Esselen street straight to the Circle Jan Heald street proceed straight to Kingsway road and turn right straight to Springs road R51 turn right into M44 Bronkhorspruit road, turn left into M32 Pamona road, proceed into R23 and proceed into R21 to N1 North, proceed into Stormvoel offramp, proceed and turn right into Stormvoel road, proceed into baviaanspoort and turn left and proceed turn right into Eastlynn Satelite Taxi rank load and offload, proceed into Stormvoel road proceed load and offload pass Eersterust load and offload, proceed into Denlyn Satelite Taxi Rank load and offload, proceed into Tsamaya road turn right into Denneboom Taxi Rank load and offload, proceed to Mahube Maxcity Taxi Rank.

7.1.1.1 MAMELODI DENNEBOOM TAXI RANK (Origin), Akasia (Northern Pretoria) (Destination) -

GPTSH(MALLDTA)2012(1001KB1201GG00170129)MAMELODI TO WONDERPARK FROM MAMELODI EAST TAXI RANK(MAHUBE) TURN RIGHT INTO HANS STRYDJOM, TURN LEFT INTO BAVIAANSPOORT WEG, PROCEED INTO ZAMBESI DRIVE, PROCEED PASS KOLONADE SHOPPING COMPLEX OFFLOADING, PROCEED PASS SINOVILLE. OFFLOAD AND PROCEED PASS WONDERBOOM STATION, OFFLOAD AND TURN LEFT INTO GERITZ MARITZ STREET, PROCEED AND TURN LEFT INTO BRITS ROAD, PROCEED AND TURN RIGHT INTO WONDERPARK SHOPPING CENTRE. OFFLOAD AND LOAD, RETURN BACK TO MAMELODI EAST (MAHUBE) TAXI RANK USING THE SAME ROUTE.

- 7.1.1.1 DENNEBOOM STATION MAIN TAXI RANK (Origin), Monsterloos (Greater Groblersdal Rural) (Destination) -GPTSH(MALLDTA)2011(1001MY520B5S10170127)FROM DENNEBOOM TAXI RANK VIA TSAMAYA ROAD, TURN LEFT AT HANS STRYDJOM ROAD, PROCEED AND JOIN R573 ROAD, TURN RIGHT AT MOLOTO ROAD, PROCEED STRAIGHT PAST KWAMHLANGA, TURN RIGHT AT MOTETI ROAD PAST PHILADELPHIA HOSPITAL. TURN LEFT AT R25 ROAD, PROCEED RIGHT AT R33 ROAD AND PROCEED PAST GROBLERSOAL THROUGH JAN VAN RIEBECK STREET, TURN LEFT AT MOTETEMA ROAD, PROCEED PAST MOTETEMA, PROCEED PAST TAFELKOP, TURN RIGHT AT R759 ROAD PROCEED AND GET INTO MONSERLUS TAXI RANK, OFFLOAD AND LOAD RETURN BACK TO DENNEBOOM TAXI RANK USING THE SAME ROUTE.
- 7.1.1.1 DENNEBOOM STATION MAIN TAXI RANK (Origin), BRONKHORSPRUIT MAIN TAXI RANK (Destination) -GPTSH(MALLDTA)2010.INP(1001MY10020800056761)FROM DENNEBOOM STATION MAIN TAXI RANK, LOAD, TURN LEFT INTO MASAKHANE ROAD, PROCEED STRAIGHT INTO WATLOO ROAD, TURN LEFT INTO CHURCH STREET, PROCEED SILVERTON, PROCEED INTO PRETORIA STREET, LOAD, PROCEED AND TURN LEFT INTO KRUGER STREET, PROCEED AND TURN RIGHT INTO BRONKHOSPRUIT MAIN TAXI RANK, OFFLAOD AND LOAD,

RETURN USING THE SAME ROUTE.

7.1.1.1 DENNEBOOM STATION MAIN TAXI RANK (Origin), KWANDEBELE – KWA MHLANGA MAIN TAXI RANK* (Destination) - GPTSH(MALLDTA)2007.INP(1001MY10021R00056758)FROM DENNEBOOM STATION MAIN TAXI RANK, LOAD, TURN RIGHT INTO TSAMAYA ROAD, PROCEED AND TURN LEFT INTO HANS STRYDOM ROAD, PROCEED STRAIGHT R573, PROCEED AND TURN RIGHT INTO MOLOTO ROAD, PROCEED AND TURN LEFT INTO KWA MHLANGA TAXI RANK, OFFLOAD AND LOAD.

RETURN BACK USING SAME ROUTE.

7.1.1.1 DENNEBOOM STATION MAIN TAXI RANK (Origin), FALBANK MAIN TAXI RANK* (Destination) -GPTSH(MALLDTA)2008.INP(1001MY10021S00056759)FROM DENNEBOOM STATION MAIN TAXI RANK, LOAD, TURN RIGHT INTO TSAMAYA ROAD, PROCEED AND TURN LEFT INTO HANS STRYDOM STREET, PROCEED STRAIGHT INTO R573, PROCEED AND TURN RIGHT INTO MOLOTO ROAD, PROCEED TO MOLOTO VILLAGE, OFFLOAD, PROCEED AND TURN INTO R568, PROCEED AND TURN LEFT INTO VALBANK ROAD, PROCEED AND TURN RIGHT INTO VALBANK MAIN TAXI RANK. OFFLOAD AND LOAD.

RETURN BACK USING SAME ROUTE

- 7.1.1.1 DENNEBOOM STATION MAIN TAXI RANK (Origin), MAMELODI DENNEBOOM TAXI RANK (Destination) -GPTSH(MALLDTA)2005(1001MY1001KB00056751)FROM DENNEBOOM TAXI RANK TURN RIGHT INTO TSAMAYA ROAD, PROCEED AND TURN RIGHT INTO SHILOVANE STREET, PROCEED AND TURN LEFT INTO HANS STRYDOM STREET, PROCEED AND TURN RIGHT INTO HECTOR PETERSON, PROCEED AND PASS PHASE 5 SECTION, PROCEED TO SECTION 11, OFFLOAD AND LOAD, PROCEED TO SECTION EXTENTION 22, OFFLOAD AND LOAD AFTER TRAFFIC CIRCLE MAKE A U-TURN INTO HECTOR PETERSON AND RETURN USING THE SAME ROUTE.
- 7.1.1.1 DENNEBOOM STATION MAIN TAXI RANK (Origin), MACHIDING MAIN TAXI RANK* (Destination) -GPTSH(MALLDTA)2006.INP(1001MY10021Q00056755)FROM DENNEBOOM STATION MAIN TAXI RANK, LOAD, TURN RIGHT INTO TSAMAYA ROAD, TURN LEFT INTO HANS STRYDOM ROAD, PROCEED STRAIGHT INTO R573, PROCEED AND TURN RIGHT INTO MOLOTO ROAD, PROCEED AND PASS KWA MHLANGA, PROCEED AND TURN RIGHT INTO DENILTON TAXI RANK, OFFLOAD ONLY, PROCEED AND TURN RIGHT INTO MOLOTO ROAD, PROCEED AND TURN LEFT INTO MACHIDING ROAD, PROCEED AND TURN RIGHT INTO MOLOTO ROAD, PROCEED AND TURN LEFT INTO MACHIDING ROAD, PROCEED AND TURN RIGHT INTO MACHIDING MAIN TAXI RANK, OFFLOAD AND LOAD.

RETURN BACK USING SAME ROUTE:

7.1.1.1 DENNEBOOM STATION MAIN TAXI RANK (Origin), MAMELODI DENNEBOOM TAXI RANK (Destination) -

GPTSH(MALLDTA)2003(1001MY1001KB00056749)FROM DENNEBOOM TAXI RANK LOAD AND PROCEED AND TURN RIGHT INTO TSAMAYA, PROCEED AND TURN RIGHT INTO BUFFERZONE SECTION, OFFLOAD AND LOAD, PROCEED TO IKAGENG SECTION, OFFLOAD AND LOAD, PROCEED TO EXTENTION 6, OFFLOAD AND LOAD ALL THE WAY, PROCEED TO EXTENTION 5, OFFLOAD AND LOAD.

RETURN ROUTE, FROM EXTENTION 5 TO DENNEBOOOM, FROM EXTENTION FIVE LOAD, RETURN USING THE SAME ROUTE, LOADING AND OFFLOADNG ALL THE WAY.

7.1.1.1 DENNEBOOM STATION MAIN TAXI RANK (Origin), MAMELODI DENNEBOOM TAXI RANK (Destination) -GPTSH(MALLDTA)2004(1001MY1001KB00056750)FROM DENNEBOOM TAXI RANK, LOAD AND TURN RIGHT INTO TSAMAYA ROAD, OFFLOAD AND LOAD, PROCEED TO MAHUBE VALLEY, TURN RIGHT INTO BOKAMOSO ROAD, OFFLOAD AND LOAD, PROCEED AND TURN RIGHT INTO HECTOR PETERSON STREET, OFFLOAD AND LOAD, PROCEED AND TURN LEFT INTO TSAMAYA ROAD, OFFLOADN AND LOAD ALONG THE WAY, AND TURN LEFT INTO DENNEBOOM TAXI RANK, OFFLOAD AND LOAD.

RETURN USING SAME ROUTE

1) AOGPGP01273	86 2) THULISILE BENNET MATHIBELA	3) HOUSE NO 766, KWA MHLANGA, MPUMALANGA,
0	8608135472084	1022 Mamelodi Local Long Distance Taxi Association
not available	New OL	5) 1 x 15 (Seating)
6)		Gazette Number: GPGTSHW914 (17 Jul 2019)

7.1.) Proposed List of Routes

- 7.1.1.) Minibus taxi-type service
- 7.1.1.1. DENNEBOOM STATION MAIN TAXI RANK (Origin), MAMELODI DENNEBOOM TAXI RANK (Destination) -GPTSH(MALLDTA)2003(1001MY1001KB00056749)FROM DENNEBOOM TAXI RANK LOAD AND PROCEED AND TURN RIGHT INTO TSAMAYA, PROCEED AND TURN RIGHT INTO BUFFERZONE SECTION, OFFLOAD AND LOAD, PROCEED TO IKAGENG SECTION, OFFLOAD AND LOAD, PROCEED TO EXTENTION 6, OFFLOAD AND LOAD ALL THE WAY, PROCEED TO EXTENTION 5, OFFLOAD AND LOAD.

RETURN ROUTE, FROM EXTENTION 5 TO DENNEBOOOM, FROM EXTENTION FIVE LOAD, RETURN USING THE SAME ROUTE, LOADING AND OFFLOADNG ALL THE WAY.

7.1.1.2. DENNEBOOM STATION MAIN TAXI RANK (Origin), MAMELODI DENNEBOOM TAXI RANK (Destination) -GPTSH(MALLDTA)2005(1001MY1001KB00056751)FROM DENNEBOOM TAXI RANK TURN RIGHT INTO TSAMAYA ROAD, PROCEED AND TURN RIGHT INTO SHILOVANE STREET, PROCEED AND TURN LEFT INTO HANS STRYDOM STREET, PROCEED AND TURN RIGHT INTO HECTOR PETERSON, PROCEED AND PASS PHASE 5 SECTION, PROCEED TO SECTION 11, OFFLOAD AND LOAD, PROCEED TO SECTION EXTENTION 22, OFFLOAD AND LOAD AFTER TRAFFIC CIRCLE MAKE A U-TURN INTO HECTOR PETERSON AND RETURN USING THE SAME ROUTE.

7.1.1.3. DENNEBOOM STATION MAIN TAXI RANK (Origin), MAMELODI DENNEBOOM TAXI RANK (Destination) -GPTSH(MALLDTA)2004(1001MY1001KB00056750)FROM DENNEBOOM TAXI RANK , LOAD AND TURN RIGHT INTO TSAMAYA ROAD , OFFLOAD AND LOAD , PROCEED TO MAHUBE VALLEY , TURN RIGHT INTO BOKAMOSO ROAD , OFFLOAD AND LOAD , PROCEED AND TURN RIGHT INTO HECTOR PETERSON STREET , OFFLOAD AND LOAD , PROCEED AND TURN LEFT INTO TSAMAYA ROAD , OFFLOADN AND LOAD ALONG THE WAY ,AND TURN LEFT INTO DENNEBOOM TAXI RANK , OFFLOAD AND LOAD.

RETURN USING SAME ROUTE

7.1.1.4. DENNEBOOM STATION MAIN TAXI RANK (Origin), MACHIDING MAIN TAXI RANK* (Destination) -GPTSH(MALLDTA)2006.INP(1001MY10021Q00056755)FROM DENNEBOOM STATION MAIN TAXI RANK, LOAD, TURN RIGHT INTO TSAMAYA ROAD, TURN LEFT INTO HANS STRYDOM ROAD, PROCEED STRAIGHT INTO R573, PROCEED AND TURN RIGHT INTO MOLOTO ROAD, PROCEED AND PASS KWA MHLANGA, PROCEED AND TURN RIGHT INTO DENILTON TAXI RANK, OFFLOAD ONLY, PROCEED AND TURN RIGHT INTO MOLOTO ROAD, PROCEED AND TURN LEFT INTO MACHIDING ROAD, PROCEED AND TURN RIGHT INTO MOLOTO ROAD, RIGHT INTO DENILTON TAXI RANK, OFFLOAD ONLY, PROCEED AND TURN RIGHT INTO MACHIDING MAIN TAXI RANK, OFFLOAD AND LOAD.

RETURN BACK USING SAME ROUTE:

7.1.1.5. DENNEBOOM STATION MAIN TAXI RANK (Origin), KWANDEBELE – KWA MHLANGA MAIN TAXI RANK*

(Destination) - GPTSH(MALLDTA)2007.INP(1001MY10021R00056758)FROM DENNEBOOM STATION MAIN TAXI RANK, LOAD, TURN RIGHT INTO TSAMAYA ROAD, PROCEED AND TURN LEFT INTO HANS STRYDOM ROAD, PROCEED STRAIGHT R573, PROCEED AND TURN RIGHT INTO MOLOTO ROAD, PROCEED AND TURN LEFT INTO KWA MHLANGA TAXI RANK, OFFLOAD AND LOAD.

RETURN BACK USING SAME ROUTE.

7.1.1.6. DENNEBOOM STATION MAIN TAXI RANK (Origin), FALBANK MAIN TAXI RANK* (Destination) -GPTSH(MALLDTA)2008.INP(1001MY10021S00056759)FROM DENNEBOOM STATION MAIN TAXI RANK, LOAD, TURN RIGHT INTO TSAMAYA ROAD, PROCEED AND TURN LEFT INTO HANS STRYDOM STREET, PROCEED STRAIGHT INTO R573, PROCEED AND TURN RIGHT INTO MOLOTO ROAD, PROCEED TO MOLOTO VILLAGE, OFFLOAD, PROCEED AND TURN INTO R568, PROCEED AND TURN LEFT INTO VALBANK ROAD, PROCEED AND TURN RIGHT INTO VALBANK MAIN TAXI RANK. OFFLOAD AND LOAD.

RETURN BACK USING SAME ROUTE

7.1.1.7. DENNEBOOM STATION MAIN TAXI RANK (Origin), BRONKHORSPRUIT MAIN TAXI RANK (Destination) -GPTSH(MALLDTA)2010.INP(1001MY10020800056761)FROM DENNEBOOM STATION MAIN TAXI RANK, LOAD, TURN LEFT INTO MASAKHANE ROAD, PROCEED STRAIGHT INTO WATLOO ROAD, TURN LEFT INTO CHURCH STREET, PROCEED SILVERTON, PROCEED INTO PRETORIA STREET, LOAD, PROCEED AND TURN LEFT INTO KRUGER STREET, PROCEED AND TURN RIGHT INTO BRONKHOSPRUIT MAIN TAXI RANK, OFFLAOD AND LOAD,

RETURN USING THE SAME ROUTE.

- 7.1.1.8. MAMELODI DENNEBOOM TAXI RANK (Origin), Akasia (Northern Pretoria) (Destination) -GPTSH(MALLDTA)2012(1001KB1201GG00170129)MAMELODI TO WONDERPARK FROM MAMELODI EAST TAXI RANK(MAHUBE) TURN RIGHT INTO HANS STRYDJOM, TURN LEFT INTO BAVIAANSPOORT WEG, PROCEED INTO ZAMBESI DRIVE, PROCEED PASS KOLONADE SHOPPING COMPLEX OFFLOADING, PROCEED PASS SINOVILLE. OFFLOAD AND PROCEED PASS WONDERBOOM STATION, OFFLOAD AND TURN LEFT INTO GERITZ MARITZ STREET, PROCEED AND TURN LEFT INTO BRITS ROAD, PROCEED AND TURN RIGHT INTO WONDERPARK SHOPPING CENTRE. OFFLOAD AND LOAD, RETURN BACK TO MAMELODI EAST (MAHUBE) TAXI RANK USING THE SAME ROUTE.
- 7.1.1.9. DENNEBOOM STATION MAIN TAXI RANK (Origin), Monsterloos (Greater Groblersdal Rural) (Destination) -GPTSH(MALLDTA)2011(1001MY520B5S10170127)FROM DENNEBOOM TAXI RANK VIA TSAMAYA ROAD, TURN LEFT AT HANS STRYDJOM ROAD, PROCEED AND JOIN R573 ROAD, TURN RIGHT AT MOLOTO ROAD, PROCEED STRAIGHT PAST KWAMHLANGA, TURN RIGHT AT MOTETI ROAD PAST PHILADELPHIA HOSPITAL. TURN LEFT AT R25 ROAD, PROCEED RIGHT AT R33 ROAD AND PROCEED PAST GROBLERSOAL THROUGH JAN VAN RIEBECK STREET, TURN LEFT AT MOTETEMA ROAD, PROCEED PAST MOTETEMA, PROCEED PAST TAFELKOP, TURN RIGHT AT R759 ROAD PROCEED AND GET INTO MONSERLUS TAXI RANK, OFFLOAD AND LOAD RETURN BACK TO DENNEBOOM TAXI RANK USING THE SAME ROUTE.
- 7.1.1.1 MAHUBE VALLEY (MAMELODI EAST) (Origin), CENTURION CBD MAIN TAXI RANK (Destination) -GPTSH(MALLDTA)2114(1000PR1001U900195631)From Mahube Maxcity Taxi Rank turn left to Hans Strydjom Road proceed turn left into Hector Peterson Avenue proceed to Lusaka at Trafic Circle on Konyane Street offload and load and get back to Hector Peterson Road proceed into Hector Peterson Avenue proceed past Kgarara Avenue on the left proceed past Tepanyeko Avenue on the right proceed pick - up at corner at Tshukudu street next to Victory General Dealer proceed past Meetsee – A – Bophelo Primary School on the right proceed past Benjamin Seema street proceed past Maswanganye street proceed past Benjamin Seema street on the right proceed Shubane Street on the left past Napasadi Street on the right proceed past the clinic on the left past Ndwandwa Street on the right past Rev. Smith Street on the right turn left into Hans Strydjom proceed past Shilovane Street proceed past Mohwelere street / Hintercand Avenue and Vista University Campus on the right proceed past Hartherland Landfill Road on the left proceed past Nellmapuis on the right proceed past Alwyn street on the right proceed past Pretoria road (104) proceed and turn right into the N4 Pretoria highway past Gateway industrial park on the right proceed to Simon Vermooten drive off- ramp on the left past Rousseau road off - ramp on the left past Watermeyer street off -ramp on the left proceed past CSIR on the left and turn left into the (N1) Johannesburg proceed past the King highway bridge proceed past Meiring Nause (M6) off - ramp on the laft proceed past Lynnwood road off- ramp on the left past Garsfontein road bridge (M10) proceed past Rigel Avenue off-ramp on the left proceed past OR Tambo International Airport (21) proceed at (M18) Botha Avenue. From (N1) Johannesburg South proceed on (M18) Botha Avenue and turn right into Alexandra roads proceed past Jean Avenue proceed past Agri company offices on the right offload and load proceed and turn left into john Vooster Drive (M17) proceed past the engine garage on the right proceed past the highveld Spar shopping centre on the right offload and load proceed past Golf Estate on the left offload and load proceed past Golf Estate on the left offload and load past Damelin College on the right on the right and proceed past Nellmapius Raod and turn right into South downs Mall drop off and load proceed and back with John Vooster Drive (M17) to the CBD Taxi Rank, Centurion Drop Off. **RETURN JOURNEY**

594 No. 42580

Pick- up from the CBD Taxi Rank in Centurion turn right into Lechen Avenue and turn right into South Street past Continental Tyres and Tiger Wheel and tyre and turn right into Heuwel Street proceed and turn left into John Vooster Drive 0(M17) proceed past the Centurion gate Mall and turn left into (N1) Polokwane Highway and proceed in the same route in reverse and drop - off Lusaka at the Traffic Circle on Kenyana street.

7.1.1.1 MAHUBE VALLEY (MAMELODI EAST) (Origin), Akasia (Northern Pretoria) (Destination) -

GPTSH(MALLDTA)2012A1(1000PR1201GG00195633)From Mamelodi East Taxi Rank (Mahube) turn left into Tsamaya Drive proceed at Balebogeng turn right into Cross Street proceed turn left into Ledwaba street proceed turn left into Sibande street proceed turn left into Tsomo Street proceed at the Traffic Circle turn left into Shabangu Street proceed at Maseko temporary allocated Taxi Rank load and turn right into Pitje Street proceed at Traffic Circle turn left into Sekhukhune Street proceed at Traffic Circle turn right into Kubone Street proceed at Traffic Circle turn left into Maphalla Street proceed at Traffic Circle load and turn left into Denneboom Drive proceed turn right at Stormvoel Road proceed turn right Jan Cotzee Street proceed at Spar Shopping Centre offload proceed at Baviaan Road turn right proceed turn left into Zambezi Drive using our original Road to Akasia and back.

7.1.1.1

MAMELODI DENNEBOOM TAXI RANK (Origin), Daveyton Square (Daveyton Square) (Destination) -GPTSH(MALLDTA) 2113(1001KB1000P610195630)From Mahube Maxcity Taxi Rank turn left into M8 proceed to Hans Strydom (Solomon Mahlangu) M10 road load and offload, pass Vista University load and offload proceed to Nellmaphius load and offload proceed to Trade Centre Six Fountains load and offload , proceed turn left into Graham road M6 (Onbekend), proceed pass Silverlakes offload and turn into R25 load and offload , proceed pass Wellbekend Police Station load and offload, turn left into R50 Delmas road proceed and turn right into Hollfontein road proceed into Ethwathwa proceed into Esselen street load and offload, proceed into the Circle turn left and proceed into SquareTaxi Rank load and offload using the same route back to Mamelodi Maxcity Taxi Rank.

On return: From Square Mail Taxi Rank turn right into Esselen street straight to the Circle Jan Heald street proceed straight to Kingsway road and turn right into Pretoria R51, proceed straight into M44 Bronkhorspruit road and turn left into Pamona M32, proceed straight into R24 and turn right, proceed into R21 to N1 North, proceed into N4 East ramp, proceed into Watermeyer off ramp North, proceed straight into Watloo road over Masakhane Bridge into Tsamaya turn right into Denneboom Taxi Rank load and offload, proceed into Tsamaya turn right and proceed to Mahube Maxcity Taxi Rank, turn back using the same route to Daveyton Square Taxi Rank. Alternative Route

From Square Mall Taxi Rank turn right into Esselen street straight to the Circle Jan Heald street proceed straight to Kingsway road and turn right straight to Springs road R51 turn right into M44 Bronkhorspruit road, turn left into M32 Pamona road, proceed into R23 and proceed into R21 to N1 North, proceed into Stormvoel offramp, proceed and turn right into Stormvoel road, proceed into baviaanspoort and turn left and proceed turn right into Eastlynn Satelite Taxi rank load and offload, proceed into Stormvoel road proceed load and offload pass Eersterust load and offload, proceed into Denlyn Satelite Taxi Rank load and offload, proceed into Tsamaya road turn right into Denneboom Taxi Rank load and offload, proceed into Tsamaya and turn right, proceed to Mahube Maxcity Taxi Rank.

7.1.1.1 DENNEBOOM/MAMELODI EAST TAXI RANK (Origin), DENNEBOOM/MAMELODI MAIN TAXI RANK (Destination) -GPTSH(MALLDTA)2115(1001QA1001P900195634)Dennboom into Tsamaya road and turn left and proceed into Stormvoel road proceed and pass Eersterus load and offload and proceed straight to East Lynn load and offload and proceed into Traffic Circle turn right into Fry Street proceed and turn left into Benswart Street proceed into Cordonia street offload and load proceed into Waverley Mall load and offload turn left into Heritzog proceed into Frates road and turn left load and offload proceed into Benswart Street turn right load and offload proceed into Voortrekker road load and offload proceed into Lavender road pass Wonderboom Junction load and offload proceed into D. F. Malan Drive proceed into Mayville mall load and offload using Van Rensberg road turn right Mansfield Ave proceed into Fred Nicholson Street load and offload proceed pass Eugen Marais Hospital load and offload proceed cross Voortrekker road load and offload turn right into Hendrick Verwoed Drive proceed and turn left into Benswart road load and offload proceed and turn left into Stormvoel road load and offload proceed pass EastLynn load and offload pass Eersterus load and offload proceed into Denneboom.

7.1.1.1 Eerste Fabrieke (Eerste Fabrieke Station) (Origin), NELLMAPIUS MAIN TAXI RANK (Destination) -GPTSH(MALLDTA)2116(1000PP1001Q900195635)EERSTE FABRIEKE TAXI RANK TO LUSAKA VIA NELLMAPUIS From Eerste Fabrieke Taxi rank proceed turn left into Alwyn Street load and offload proceed into Traffic circle load and offload turn left into Hanstrydom road load and offload proceed turn right into Hatherley road load and offload proceed into Hatherley Cemetry and surrounding sections (Areas) load and offload turn and return back to Hanstrydom turn right proceed load and offload proceed turn right into Mohwelere Street load and offload proceed turn right to Hanstrydom proceed load and offload into Mahube Valley Maxcity proceed to StoffelPark load and offload return using the same route to Eerste Fabrieke Station.

7.1.1.1 DENNEBOOM STATION MAIN TAXI RANK (Origin), CENTURION CBD MAIN TAXI RANK (Destination) -GPTSH(MALLDTA)2117(1001MY1001U900195637)From DenneboomTaxi rank turn left into Tsamaya Road proceed at Masakhane Bridge ¡V turn left into Watloo road proceed and join Watermeyer road, turn right into N4 highway proceed and turn left into N1 Johannesburg highway iV proceed until John Vorster Drive offramp iV proceed until Lenchen Avenue North ¡V turn right and turn left into Centurion Taxi Rank and return (Back to Denneboom) turn into South street and turn left into Hendrick Verwoed (R25)street change into John Vorster drive Witbank and proceed / turn left into Watermever road iV change into Watloo road and turn left into Zasm road into Denneboom Taxi Rank. ALTENATIVE ROAD FROM DENNEBOOM TO CENTURION TAXI RANK fæ From Denneboom Taxi rank turn left to Tsamaya road, proceed straight to Sternvoort Road ¡V turn left into Petrolium

road, proceed, turn right to Watloo Road, turn left into Pretoria Road proceed and turn right into Hans Strydjom road $_iV$ proceed straight and join Delmas road join Littleton road $_iV$ turn right into Centurion Taxi rank $_iV$ offload and load turn right into Botha street, again go back to Denneboom Taxi Rank in Mamelodi using the same route. fæ ALTENATIVE ROAD FROM CENTURION TO DENNEBOOM TAXI RANK

Turn left into Botha Ave, proceed turn right into M10, left into Sunderland Ridge, proceed to M10 Garsfontein, proceed pass R21, proceed pass M29 proceed pass M57, proceed pass M50 Delmas Road, proceed pass M33 into Lynwood Ridge, proceed pass M30 into Menlyn proceed pass Gildah Street proceed pass S. T. Barnard Road proceed pass M11 Atterbury Road proceed pass M6 Onbekend Road, proceed pass Silverlake, proceed to Circle pass over N4 Witbank Highway turn into Pretoria Road, proceed turn left into Simon Vermoeten Road ¡V proceed into Watlooo Road and turn into right into Tsamaya Road into Denneboom Taxi Rank.

7.1.1.1 DENNEBOOM STATION MAIN TAXI RANK (Origin), Pretorius & Van Der Waldt (Pretorius & Van Der Waldt) (Destination) - GPTSH(MALLDTA)2002(1001MY1000L800056748)FROM DENNEBOOM STATION MAIN TAXI RANK, LOAD, TURN LEFT INTO MASAKHANE ROAD, PROCEED STRAIGHT INTO WATLOO ROAD, TURN RIGHT INTO PRETORIA STREET, PROCEED TO SILVERTON, OFFLOAD AND LOAD, PROCEED STRAIGHT INTO CHURCH STREET, OFFLOAD AND LOAD, PROCEED AND TURN RIGHT INTO VAN DER WALT STREET, OFFLOAD AND LOAD.

RETURN ROUTE:

FROM PRETORIA VAN DER WALT STREET INFORMAL TAXI, LOAD, TURN RIGHT INTO BOOM STREET, TURN RIGHT INTO PRINSLOO STREET, PROCEED AND TURN LEFT INTO CHURCH STREET,...PROCEED USING THE SAME ROUTE BACK TO DENNEBOOM STATION MAIN TAXI RANK.

- 7.1.1.1 DENNEBOOM STATION MAIN TAXI RANK (Origin), BELLE OMBRE MAIN TAXI RANK (Destination) -GPTSH(MALLDTA)2001(1001MY1001R900056743)FROM DENNEBOOM STATION MAIN TAXI RANK, LOAD, TURN LEFT INTO TSAMAYA ROAD, PROCEED INTO STORMVOEL ROAD, PROCEED TO WATLOO STATION, OFFLOAD AND LOAD, PROCEED TO EERSTERUS STATION, OFFLOAD AND LOAD, PROCEED TO EASTLY SHOPPING CENTER, OFFLOAD AND LOAD, PROCEED AND TURN LEFT INTO C.R SWART AVENUE, PROCEED TO KILNER PARK SHOPPING CENTER, OFFLOAD AND LOAD, PROCEED AND TURN RIGHT INTO SOUTPANSBERG ROAD, OFFLOAD AND LOAD, PROCEED TO QUEENSWOOD SHOPPING CENTER, OFFLOAD AND LOAD, PROCEED TO RIETEN DALE OLD AGE HOSPITAL, OFFLOAD AND LOAD, PROCEED STRAIGHT INTO DOCTOR SAVAGE ROAD, TURN RIGHT INTO BLOED STREET, PROCEED TO BLOED STREET TAXI RANK, OFFLOAD, PROCEED AND TURN RIGHT INTO JERUSALEM STREET, OFFLOAD, TURN RIGHT INTO BOOM STREET, OFFLOAD, PROCEED TO MARABASTAD/BELLE OMBRE MAIN TAXI RANK, OFFLOAD AND LOAD, RETURN BACK USING THE SAME ROUTE.
- 7.1.1.1 DENNEBOOM STATION MAIN TAXI RANK (Origin), BELLE OMBRE MAIN TAXI RANK (Destination) -GPTSH(MALLDTA)2001.A1(1001MY1001R900056746)FROM DENNEBOOM STATION MAIN TAXI RANK, LOAD, TURN LEFT INTO TSAMAYA ROAD, PROCEED INTO STORMVOEL ROAD, PROCEED TO WATLOO STATION, OFFLOAD AND LOAD, PROCEED TO EERSTERUS STATION, OFFLOAD AND LOAD, PROCEED TO EASTLY SHOPPING CENTER, OFFLOAD AND LOAD, PROCEED AND TURN LEFT INTO C.R SWART AVENUE, PROCEED INTO MICHEAL BRINK STREET, PROCEED TO VILLERIA, DROP OFF AN DLOAD, PROCEED TO GEZINA, DROP OFF AND LOAD, PROCEED AND TURN LEFT INTO H VERWOERD 9TH AVENUE, DROP OFF AND LOAD, TURN RIGHT INTO DOCTOR SAVAGE ROAD, PROCEED TO HF VERWOERD HOSPITAL, DROP OFF AND LOAD, PROCEED AND TURN RIGHT INTO BLOED STREET, PROCEED TO PRINSLOO TAXI RANK, OFFLOA, PROCEED AND TURN RIGHT INTO JERUSALEM STREET, PROCEED AND TURN RIGHT INTO BOOM STREET, OFFLOAD, PROCEED TO MARABASTAD/BELLE OMBRE MAIN TAXI RANK, OFFLOAD AND LOAD,

RETURN ROUTE:

FROM MARABASTAD/BELLE OMBRE MAIN TAXI RANK, LOAD, TURN LEFT INTO BOOM STREET, TURN LEFT INTO VOORTEKKER ROAD, PROCEED AND TURN RIGHT INTO FREDERIKA STREET, OFFLOAD AND LOAD, TURN RIGHT INTO FRATES STRET, PROCEED AND TURN LEFT INTO MICHAEL BRINK STREET, OFFLOAD AND LOAD,...CONTINUE USING SAME ROUTE AS TAKEN WHEN COMING TO BELLE OMBRE, ALL THE WAY BACK TO DENNEBOOM STATIO MAIN TAXI RANK.

1) AOGPGP0127388 2) PUSELETSO NELSON KOMANA 6 9503195011089	3) PO BOX 1394, BRONKHORSPRUIT, TSHWANE, 1020 GREATER BRONKHORSTSPRUIT TAXI ASSOCIATION	
4) not available New OL6)	5) 1 x 15 (Seating) Gazette Number: GPGTSHW914 (17 Jul 2019)	
7.1.) Proposed List of Routes7.1.1.) Minibus taxi-type service		

7.1.1.1. BRONKHORSPRUIT MAIN TAXI RANK (Origin), DELMAS MAIN TAXI RANK* (Destination) -

GPTSH(GBTA)0108(10020810020B00056570)FROM BRONKHORSPRUIT MAIN TAXI RANK LOAD TURN LEFT INTO CHURCH STREET,TURN RIGHT INTO R25 ,TURN LEFT INTO R42,TURN LEFT INTO VANDER-WALT STREET,TURN LEFT INTO FIRST AVENUE STREET,TURN RIGHT INTO SAREL SELAS STREET,TURN RIGHT INTO DELAMS MAIN TAXI RANK, DROP OFF AND LOAD,

RETURN BACK THE SAME ROUTE.

7.1.1.2. BRONKHORSPRUIT MAIN TAXI RANK (Origin), DENNILTON MAIN TAXI RANK* (Destination) -GPTSH(GBTA)0109(10020810020G00056576)FROM BRONKHORSPRUIT MAIN TAXI RANK, LOAD, TURN LEFT INTO CHURCH STREET, TURN LEFT INTO R25, PROCEED TO SOKHULUMI DROP OFF AND LOAD, PROCEED STRAIGHT INTO VERINA TAXI RANK, DROP OFF ONLY, TURN RIGHT AND ENTER DENNILTON, LOAD AND OFFLOAD.

RETURN BACK THE SAME ROUTE.

7.1.1.3. BRONKHORSPRUIT MAIN TAXI RANK (Origin), Benoni Taxi Rank (Destination) -GPTSH(GBTA)0101(1002081000XP10056562)FROM BRONKHORSPRUIT MAIN TAXI RANK, LOAD, TURN LEFT INTO CHURCH STREET, TURN RIGHT INTO R25, PROCEED STRAIGHT INTO R51, PROCEED INTO SNAKE ROAD, TURN RIGHT INTO VOORTREKKER ROAD, TURN LEFT INTO HARPER STREET, TURN LEFT INTO LIVEPOOL STREET, TURN RIGHT INTO LOTON STREET, TURN RIGHT INTO BENONI STATION ALONG THE ROUTE DROP OFF,

RETURN BACK USING THE SAME ROUTE.

7.1.1.4. BRONKHORSPRUIT MAIN TAXI RANK (Origin), KWAMHLANGA MAIN TAXI RANK* (Destination) -GPTSH(GBTA)0110(10020810020H00056577)FROM BRONKHORSPRUITT MAIN TAXI RANK,LOAD TUN LEFT INTO R513,PROCEED STRAIGHT AND TURN RIGHT INTO R568 PROCEED STRAIGHT INTO KWAMHLANGA MAIN TAXI RANK DROP OFF AND LOAD

RETURN BACK USING THE SAME ROUTE.

7.1.1.5. BRONKHORSPRUIT MAIN TAXI RANK (Origin), WITBANK MAIN TAXI RANK* (Destination) -GPTSH(GBTA)0111(10020810020100056578)FROM BRONKHORSPRUIT MAIN TAXI RANK, LOAD, TURN LEFT INTO CHURCH STREET, TURN RIGHT INTO R25, TURN LEFT JOIN N4 PROCEED STRAIGHT, TURN LEFT INTO EDDIE STREET, TURN RIGHT ENTER WITBANK MAIN TAXI RANK, DROP OFF AND LOAD

RETURN BACK THE SAME ROUTE

- 7.1.1.6. BRONKHORSPRUIT MAIN TAXI RANK (Origin), KAALFONTEIN MAIN TAXI RANK (Destination) -GPTSH(GBTA)0102(10020810020700056563)FROM BRONKHORSPRUIT MAIN TAXI RANK, LOAD, TURN LEFT INTO CHURCH STREET,TURN RIGHT INTO R25,PROCEED STRAIGHT TOBABSFONTEIN FOR-WAY STOP,TURN RIGHT INTO R50,TURN LEFT INTO R25,PROCEED STRAIGHT INTO OLD PRETORIA ROAD,TURN RIGHT INTO KAALKFONTEIN STATION,DROP OFF AND LOAD. RETURN BACK USING THE SAME ROUTE.
- 7.1.1.7. RETHABISENG MAIN TAXI RANK (Origin), BRONKHORSPRUIT MAIN TAXI RANK (Destination) -GPTSH(GBTA)0103(10020910020800056564)FROM RETHABISENG MAIN TAXI RANK, LOAD, TURN LEFT JOIN R568 DROP OFF AND LOAD,PROCEED STRAIGHT,TURN LEFT JOIN R104,DROP OFF AND LOAD,PROCEED STRAIGHT INTO CATHY STREET,DROP OFF AND LOAD TURN LEFT INTO DELAREY STREET,DROP OFF AND LOAD,TURN LEFT INTO LANHAM STREET,DROP OFF AND LOAD,TURN LEFT INTO SHORT STREET,TURN RIGHT ENTER BRONKHORSPRUIT MAIN TAXI RANK.

RETURN:

FROMBRONKHORSPRUIT MAIN TAXI RANK, LOAD, TURN LEFT JOIN LANHAM STREET, PROCEED STRAIGHT JOIN R513, TURN RIGHT JOIN R568, DROP OFF AND LOAD, PROCEED STRAIGHT AND TURN RIGHT INTO RETHABISENG STREE, PROCEED AND ENTER RETHABISENG MAIN TAXI RANK, DROP OFF AND LOAD.

7.1.1.8. ZITHOBENI MAIN TAXI RANK (Origin), BRONKHORSPRUIT MAIN TAXI RANK (Destination) -GPTSH(GBTA)0104(10020A10020800056566)FROM ZITHOBENI MAIN TAXI RANK, LOAD, TURN LEFT INTO NDALA STREET, TURN RIGHT INTO R2442 TURN RIGHT INTOR513,PROCEED TO LANHAM STREET,DROP OFF AND LOAD, TURN RIGHT INTO CHARLES STREET,TURN LEFT INTO GRUGER STREET DROP OFF AND LOAD,TURN LEFT INTO BOTHA STREET, TURN RIGHT INTO LANHAM DROP OFF AND LOAD, TURN RIGHT INTO DELAREY STREET, DROP OFF AND LOAD, TURN RIGHT INTO CATHY STREET,DROP OFF AND LOAD,TURN LEFT INTO GENERAL LOUISE BOTHA STREET, TURN RIGHT INTO CHURCH STREET, TURN LEFT INTO STORM STREET,

DROP OFF AND LOAD, TURN RIGHT INTO OVBRO STREET, DROP OFF AND LOAD, TURN LEFT INTO CHURCH STREET, TURN LEFT INTO KRUGER STREET, TURN RIGHT INTO SHORT STREET, TURN LEFT ENTER BRONKHORSPRUIT MAIN TAXI RANK, DROP OFF AND LOAD,

RETURN:

FROM BRONKHORSPRUIT MAIN TAXI RANK, LOAD, TURN LEFT INTO LANHAM STREET, PROCEED STRAIGHT TURN LEFT INTO R2442, TURN RIGHT INTO MOTHIBE STREET, DROP OFF AND LOAD, RETURN BACK INTO MOTHIBE STREET, TURN RIGHT INTO MBONGANI STREET, TURN LEFT INTO MOLOTO STREET, DROP OFF AND LOAD, TURN LEFT INTO MOTHIBE DRIVE, DROP OFF AND LOAD, TURN RIGHT INTO NDALA STREET, DROP OFF AND LOAD, TURN LEFT INTO ZITHOBENI MAIN TAXI RANK.

7.1.1.9. BRONKHORSPRUIT MAIN TAXI RANK (Origin), CULLINAN MAIN TAXI RANK* (Destination) -GPTSH(GBTA)0105(10020810020F00056567)FROM BRONHORSPRUIT MAIN TAXI RANK, LOAD, TURN RIGHT INTO CHURCH STREET, TURN RIGHT INTO R25, TURN RIGHT INTO R50 DROP OFF AND LOAD, TURN LEFT INTO R25, TURN LEFT INTO OLD PRETORIA ROAD, TURN RIGHT INTO KAALFONTEIN STATION,DROP OFF AND LOAD,

RETURN BACK USING THE SAME ROUTE

7.1.1.1 BRONKHORSPRUIT MAIN TAXI RANK (Origin), PRETORIA MAIN TAXI (Destination) -GPTSH(GBTA)0106(10020810020E00056568)FROM BRONKHORSPRUIT MAIN TAXI RANK, LOAD, TURN RIGHT INTO CHURCH STREET, TURN LEFT INTO KRUGE STREET, TURN RIGHT INTO CHURCH STREETTURN RIGHT INTO BETRIX STREET, TURN LEFT INTO SOUTPAN ROAD, TURN RIGHT INTO PRETORIA DOCTOR SAVAGE MAIN TAXI RANK, DROP OFF AND LOAD.

RETURN:

FROM PRETORIA DOCTOR SAVAGE MAIN TAXI RANK, LOAD, TURN LEFT INTO BLOED STREET, TURN RIGHT INTO NELSON MANDELA DRIVE, TURN LEFT INTO CHURCH STREET, TURN LEFT INTO KRUGER STREET, AND TURN RIGHT INTO SHORT STREET, TURN LEFT ENTER BRONKHORSPRUIT MAIN TAXI TANK.

7.1.1.1 BRONKHORSPRUIT (Origin), GROBLERSDAL TAXI RANK* (Destination) -GPTSH(GBTA)0107(10020C10020D00056569)FROM BRONKHORSPRUIT MAIN TAXI RANK, LOAD, TURN LEFT INTO CHURCH STREET, TURN LEFT INTO R25 PROCEED STRAIGHT, TURN RIGHT INTO R54, JOIN VOORTREKKER STREET, TURN RIGHT INTO KLIP STREET, TURN RIGHT AND ENTER GROBLERSDAL MAIN TAXI RANK, DROP OFF AND LOAD, RETURN

BACK USING THE SAME ROUTE.

1) AOGPGP012738	9 2) JOSEPH KALABAO NKOANA	3) BLOCK AZ 63-SIYAHLALA, ATTERIDGEVILLE,
6	7405025542089	TSHWANE, 0008 Atteridgeville Saulsville Taxi Owners
		Association
not available	New OL	5) 1 x 15 (Seating)
6)		Gazette Number: GPGTSHW914 (17 Jul 2019)

7.1.) Proposed List of Routes

7.1.1.) Minibus taxi-type service

7.1.1.1. MPHALANE MAIN TAXI RANK (Origin), BLOED STREET RETAIL PARK MAIN TAXI RANK (Destination) -GPTSHASTOA0201A1(1000K01001Q500052574)ALTERNATIVE:A1 FROM MPHALANE MAIN TAXI RANK,LOAD,TURN RIGHT INTO R104,TURN LEFT INTO PAND ROAD,DROP OFF

AND LOAD, PROCEED TO LUITUS TURN RIGHT INTO ARCADIAN, OFFRAMP INTO NA TO KWAGAA PLAZA, JOIN VOM HAGEN STREET, TURN RIGHT DF MALN, TURN LEFT INTO STRUBEN STREET, TURN RIGHT INTO SHURBAT STREET, TURN LEFT INTO VERMEULIN STREET, TURN LEFT INTO DU-TOIT STREET, ENTER BLOED STREET RETAIL PARK MAIN TAXI RANK.

RETURN:

FROM PRETORIA RETAIL PARK MAIN TAXI RANK,LOAD,TURN LEFT INTO BLOED STREET,TURN LEFT INTO DF MALAN ROAD,TURN LEFT INTO VOM-HAGEN STREET,JOIN N4,OFF-RAMP JOIN ARCADIAN STREET,PROCEED TURN LEFT INTO LAUTUS STREET,PASS LUITUS SECTION JOIN R104,DROP OFF,TURN LEFT INTO MASUPA STREET,ENTRE MPHALANE MAIN TAXI RANK.

7.1.1.2. MPHALANE MAIN TAXI RANK (Origin), BLOED STREET RETAIL PARK MAIN TAXI RANK (Destination) -GPTSHASTOA0201(1000K01001Q500052573)FROM MPHALANE MAIN TAXI RANK,LOAD,TURN INTO RIGHT INTO MAUNDE STREET,TURN LEFT INTO HLAHLA STREET,TURN RIGHT INTO MAREKA STREET,JOIN SEISO

STREET, TURN RIGHT INTO R104, PROCEED , DROP OFF AND LOAD, TURN LEFT INTO BOOM STREET, TURN LEFT INTO ANDRIES STREET, TURN RIGHT INTO VERMEULIN STREET, TURN LEFT INTO DU-TOIT STREET, ENTER BLOED STREET RETAIL PARK MAIN TAXI RANK.

RETURN:

FROM PRETORIA RETAIL PARK MAIN TAXI RANK,LOAD,TURN LEFT INTO BLOED STREET,TURN LEFT INTO DF MALAN ROAD,TURN RIGHT INTO R104, DROP OFF AND LOAD,PROCEED STRAIGHT,TURN LEFT INTO SEISO STREET,JOIN MAREKA STREET,TURN LEFT INTO HLAHLA STREET, TURN RIGHT MAUNDE STREET,DROP OFF AND LOAD,PROCEED INTO EXTENTION 6,7,17 DROP OFF ONLY,RETURN BACK TO MPHALANE MAIN TAXI RANK.

- 7.1.1.3. MPHALANE MAIN TAXI RANK (Origin), EXTENSION 6,7&17;RAZAVILLE;PHOMOLONG (Destination) -GPTSHASTOA0209(1000K01000GX00052593)FROM MPHALANE MAIN TAXI RANK,TURN LEFT INTO MAUNDE STREET,PROCEED,PASS PHOMOLONG SECTION,DROP OFF AND LOAD,BRAZAVILLE,SUPERMARKET DROP OFF AND LOAD,TURN LEFT INTO MASUPA STREET,TURN RIGHT INTO RAMOKGOPA STREET DROP OFF AND LOAD,TURN LEFT INTO KOMANE STREET,TURN RIGHT INTO MORWE STREET,RETURN BACK SAME ROUTE TO MPHALANE MAIN TAXI RANK.
- 7.1.1.4. MPHALANE MAIN TAXI RANK (Origin), PRETORIA RETAIL PARK MAIN TAXI RANK (Destination) -GPTSHASTOA0210(1000K01001MX00052594)FROM MPHALANE MAIN TAXI RANK,TURN LEFT INTO MASUPA STREET,TURN RIGHT INTO CHURCH STREET (R104),TURN LEFT INTO DF MALAN ROAD,TURN RIGHT INTO BOOM STREET,TURN LEFT INTO MARABASTARD MAIN TAXI RANK,DROP OFF ONLY,TURN RIGHT INTO ANDRIES STREET,TURN LEFT INTO VERMEULIN STREET,TURN LEFT INTO VANDER-WALT MAIN TAXI RANK.

RETURN:

FROM WANDER- WALT MAIN TAXI RANK,LOAD,TURN LEFT INTO PROED STREET,RIGHT INTO DF MALAN ROAD,OFF-RAMP INTO T.U.T,TURN LEFT INTO VAN-DEMBERG STREET,TURN RIGHT INTO STAATSARTILLERIE STREET,TURN LEFT INTO DUPLESSI STREET,TURN LEFT INTO ALBERTINO STREET,TURN RIGHT INTO MOKEL STREET,TURN LEFT INTO SECHARACHANG STREET,TURN RIGHT INTO N4,OFFRAMP INTO ARCADIAN STREET,TURN LEFT INTO LAUTUS STREET,PROCEED TO LAUTUAS EXTENTION,TURN RIGHT JOIN R104,TURN LEFT INTO MASUPA STREET,TURN RIGHT INTO MAUNDE STREET,JOIN R511,TURN LEFT INTO R512,TURN LEFT INTO R104, PROCEED INTO BROEDERSTROOM TAXI RANK,DROP OFF AND LOAD,PROCEED AND TURN RIGHT INTO MPHALANE MAIN TAXI RANK.

7.1.1.5. MPHALANE MAIN TAXI RANK (Origin), VANDERWALT STREET TAXI RANK (Destination) -GPTSHASTOA0202(1000K01000LC00052575)FROM MPHALANE MAIN TAXI RANK,LOAD,TURN RIGHT INTO MAUNDE STREET,TURN LEFT INTO KWAGGA ROAD,TURN RIGHT INTO SOUTER STREET,DROP OFF AND LOAD,JOIN SCHUMAN STREET,DROP OFF ONLY,PROCEED ,TURN LEFT INTO DU-TOIT STREET,DROP OFF,TURN LEFT INTO PRETORIUS STREET,TURN RIGHT INTO WANDER-WALT STREET, WANDER WALT TAXI RANK.

RETURN:

FROM WANDER- WALT MAIN TAXI RANK,LOAD,TURN LEFT INTO PROES STREET,TURN LEFT INTO SCHURBAT STREET,TURN RIGHT INTO SKINNNER STREET, JOIN MICHEL STREET,DROP OFF AND LOAD,TURN LEFT INTO KWAGGA ROAD,DROP OFF AND LOAD,TURN RIHGT INTO MAUNDE STREET,ENTER MPHALANE MAIN TAXI RANK.

ALTERNATIVE RETURN:

FROM WANDER- WALT MAIN TAXI RANK,LOAD,TURN LEFT INTO PROES STREET,RIGHT INTO DF MALAN ROAD TURN LEFT INTO VOM-HAGEN STREET,JOIN N4 PROCEED INTO KWAGGA PLAZAAR,OFF-RAMP AND JOIN ACADIAN STREET,PROCEED INTO KALAFONG HOSPITAL ,DROP OFF ONLY,TURN RIGHT INTO MORWE STREET,TURN LEFT INTO KOMANE STREET,TURN RIGHT INTO RAMUSHU STREET,DROP OFF ONLY,TURN LEFT INTO SEKHU STREET,TURN RIGHT INTO RAMOKGOPA STREET,ENTER MPHALANE MAIN TAXI RANK.

7.1.1.6. ATTERIDGEVILLE MPHALANE MAIN TAXI RANK (Origin), LAUDIUM MAIN TAXI RANK (Destination) -GPTSHASTOA0203(1000JT1001QF00052576)FROM MPHALANE MAIN TAXI RANK,LOAD,TURN RIGHT INTO MAUNDE STREET,PROCEED STRAIGHT INTO ISCOR TAXI RANK DROP ONLY,ALONG THE ROUTE OF DROP OFF AND LOAD,TURN LEFT INTO KWAGA ROAD,TURN RIGHT INTO TRANSORANGE STREET,DROP OFF AND LOAD,TURN LEFT INTO KWAGA ROAD,TURN RIGHT INTO JEWEL STREET,TURN RIGHT INTO TANGERINE STREET,PROCEED STRAIGHT TO 9TH STREET,ENTER LAUDIUM MAIN TAXI RANK.

RETURN:

FROM LAUDIUM MAIN TAXI RANK,LOAD,TURN LEFT INTO JEWEL STREET,PROCEED AND TURN LEFT INTO KWAGA ROAD,TURN LEFT INTO ISCOR TAXI RANK DROP OFF AND LOAD,TURN RIGHT INTO MAUNDE STREET,DROP OFF ONLY,PROCEED AND DROP OFF INTO BRAZAVILLE,EXTENTION 6,DROP OFF ONLY,EXTERNTION 17, PHOMOLONG DROP OFF ONLY,JOIN MAUNDE STREET, ENTER MPHALANE MAIN TAXI RANK.

- 7.1.1.7. MPHALANE MAIN TAXI RANK (Origin), ISCOR MAIN TAXI RANK (Destination) -GPTSHASTOA0204(1000K01000K900052581)FROM MPHALANE MAIN TAXI RANK,TURN RIGHT INTO MAUNDE STREET,PROCEED STRAIGHT TURN LEFT INTO SEKHU STREET,TURN RIGHT INTO MORWE STREET,TURN LEFT INTO TLOU STREET,TURN RIGHT INTO R104,TURN LEFT INTO CITRON STREET,TURN LEFT INTO MAKHOSONKE STREET,TURN LEFT INTO RUTH FIRST,JOIN CITRON STREET,TURN LEFT INTO TLOU STREET,TURN RIGHT INTO MORWE STREET,TURN LEFT INTO SEKHU STREET,TURN LEFT INTO MAUNDE STREET,TURN RIGHT INTO MORWE STREET,TURN LEFT INTO SEKHU STREET,TURN LEFT INTO MAUNDE STREET,PROCEED STRAIGHT INTO ISCOR MAIN TAXI RANK, RETURN SAME ROUTE
- 7.1.1.8. ATTERIDGEVILLE MPHALANE MAIN TAXI RANK (Origin), SAUSVILLE STATION MAIN TAXI RANK (Destination) -GPTSHASTOA0205(1000JT1000K100052583)FROM ATTRIDGEVILLE MAIN TAXI RANK,LOAD,TURN LEFT INTO MAUNDE STREET,TURN RIGHT INTO MASUPA STREET,PROCEED STRAIGHT,PASS SAULSVILLE STATION,DROP OFF AND LOAD,TURN RIGHT INTO SEKHU STREET,DROP OFF AND LOAD,TURN RIGHT INTO MAUNDE STREET,ENTRE MPHALANE MAIN TAXI RANK.RETURN BACK USING THE SAME ROUTE
- 7.1.1.9. ATTERIDGEVILLE MPHALANE MAIN TAXI RANK (Origin), SAUSVILLE STATION MAIN TAXI RANK (Destination) -GPSHASTOA0205A1(1000JS1000K100052586)ALTERNATIVE:A1 FROM MPHALANE MAIN TAXI RANK ,LOAD,TURN LEFT INTO MAUNDE STREET,PROCEED STRAIGHT INTO PHOMOLONG SECTION,DROP OFF AND LOAD ,BRAZAVILLE, DROP OFF AND LOAD MABUNDA SECTION,DROP OFF AND LOAD,EXTENTION 17,DROP OFF AND LOAD,SUPERMAKET DROP OFF AND LOAD,TURN LEFT INTO MOJAJI STREET,TURN LEFT INTO TLHAKOLE STREET,TURN RIGHT INTO CHAUKE STREET, PROCEED TURN LEFT INTO MASUPA STREET,PROCEED STRAIGHT INTO SAUSVILLE STATION.RETUN BACK SAME ROUTE. BACK TO MPHALANE MAIN TAXI RANK.
- 7.1.1.1 MPHALANE MAIN TAXI RANK (Origin), KALAFONG HOSPITAL TAXI RANK (Destination) -GPTSHASTOA0206(1000K01000K300052588)FROM MPHALANE MAIN TAXI RANK, ,TURN LEFT INTO MAUNDE STREET,TURN LEFT INTO KHOZA STREET,DROP OFF AND LOAD,PROCEED STRAIGHT TO TECHNICAL,DROP OFF AND LOAD,TURN RIGHT INTO KALAFONG MAIN TAXI RANK,RETURN BACK SAME ROUTE TO MPHALANE MAIN TAXI RANK
- 7.1.1.1 MPHALANE MAIN TAXI RANK (Origin), KALAFONG HOSPITAL TAXI RANK (Destination) -GPTSHASTOA0206A1(1000K01000K300052589)ALTERNATIVE A1: FROM MPHALANE MAIN TAXI RANK,LOAD,TURN RIGHT INTO MAUNDE STREET,DROP OFF AND LOAD,TURN LEFT INTO HLAHLA STREET,TURN RIGHT INTO MAREKA STREET,JOIN SEEISO STREET,DFROP OFF AND LOAD,TURN RIGHT INTO KALAFONG HOSPITAL,DROP OFF AND LOAD,RETURN BACK SAME ROUTE TO MPHALANE MAIN TAXI RANK
- 7.1.1.1 MPHALANE MAIN TAXI RANK (Origin), LAUDIUM MAIN TAXI RANK (Destination) -GPTSHASTOA0207(1000K01001QF00052590)FROM MPHALANE MAIN TAXI RANK,LOAD,TURN INTO RIGHT INTO MAUNDE STREET,DROP OFF AND LOAD,TURN RIGHT INTO KWAGA ROAD,TURN RIGHT INTO SCHURINEBERG STREET,ENTRE LADIUM MAIN TAXI RANK

RETURN:

FROM LAUDIUM MAIN TAXI RANK,LOAD,TURN RIGHT INTO SCHURINEBERG STREET,TURN LEFT INTO KWAGA ROAD,TURN LEFT INTO MAUNDE STREET,DROP OFF AND LOAD,PROCEED INTO EXTENTION 6,7,17,DROP OFF AND LOAD,RETURN BACK TO MPHALANE MAIN TAXI RANK.

7.1.1.1 MPHALANE MAIN TAXI RANK (Origin), ATTERIDGEVILLE STATION TAXI RANK (Destination) -GPTSHASTOA0208(1000K01000JT00052592)FROM MPHALANE MAIN TAXI RANK,TURN RIGHT INTO MAUNDE STREET,TURN RIGHT INTO HLAHLA STREER,PROCEED STRAIGHT TURN LEFT INTO LETSWALO STREET,TURN LEFT INTO MADIBA STREET,DROP OFF AND LOAD,TURN RIGHT INTO MAGOMBANE STREET,TURN LEFT INTO MAUNDE STREET,TURN RIGHT INTO HLAHLA STREET,PROCEED STRIAGHT INTO MORWE STREET,TURN LEFT INTO RIGHT ENTER ATTRIDGEVILLE STATION,DROP OFF AND LOAD,RETURN BACK SAME ROUTE BACK TO MPHALANE MAIN TAXI RANK.

1) AOGPGP0127391 2) NA KOLOFANE 7710255685080 9	 33058 MOKHELE STREET EXT 7, MAMELODI EAST, PRETORIA, 0122 Mamelodi Local Long Distance Taxi Association
4) not available New OL	5) 1 x 15 (Seating)
 Mamelodi Local Long Distance Taxi Association tbc, tbc, tbc, 0000 	Gazette Number: GPGTSHW914 (17 Jul 2019)

7.1.) Proposed List of Routes

7.1.1.) Minibus taxi-type service

7.1.1.1. MAMELODI DENNEBOOM TAXI RANK (Origin), Daveyton Square (Daveyton Square) (Destination) -

GPTSH(MALLDTA) 2113(1001KB1000P610195630)From Mahube Maxcity Taxi Rank turn left into M8 proceed to Hans Strydom (Solomon Mahlangu) M10 road load and offload, pass Vista University load and offload proceed to Nellmaphius load and offload proceed to Trade Centre Six Fountains load and offload, proceed turn left into Graham road M6 (Onbekend), proceed pass Silverlakes offload and turn into R25 load and offload, proceed pass Wellbekend Police Station load and offload, turn left into R50 Delmas road proceed and turn right into Hollfontein road proceed into Ethwathwa proceed into Esselen street load and offload, proceed into the Circle turn left and proceed into SquareTaxi Rank load and offload using the same route back to Mamelodi Maxcity Taxi Rank.

On return:From Square Mall Taxi Rank turn right into Esselen street straight to the Circle Jan Heald street proceed straight to Kingsway road and turn right into Pretoria R51, proceed straight into M44 Bronkhorspruit road and turn left into Pamona M32, proceed straight into R24 and turn right, proceed into R21 to N1 North, proceed into N4 East ramp, proceed into Watermeyer off ramp North, proceed straight into Watloo road over Masakhane Bridge into Tsamaya turn right into Denneboom Taxi Rank load and offload, proceed into Tsamaya turn right and proceed to Mahube Maxcity Taxi Rank, turn back using the same route to Daveyton Square Taxi Rank.

From Square Mall Taxi Rank turn right into Esselen street straight to the Circle Jan Heald street proceed straight to Kingsway road and turn right straight to Springs road R51 turn right into M44 Bronkhorspruit road, turn left into M32 Pamona road, proceed into R23 and proceed into R21 to N1 North, proceed into Stormvoel offramp, proceed and turn right into Stormvoel road, proceed into baviaanspoort and turn left and proceed turn right into Eastlynn Satelite Taxi rank load and offload, proceed into Stormvoel road proceed load and offload pass Eersterust load and offload, proceed into Denlyn Satelite Taxi Rank load and offload, proceed into Tsamaya road turn right into Denneboom Taxi Rank load and offload, proceed to Mahube Maxcity Taxi Rank.

7.1.1.2. DENNEBOOM STATION MAIN TAXI RANK (Origin), Monsterloos (Greater Groblersdal Rural) (Destination) -GPTSH(MALLDTA)2011(1001MY520B5S10170127)FROM DENNEBOOM TAXI RANK VIA TSAMAYA ROAD, TURN LEFT AT HANS STRYDJOM ROAD, PROCEED AND JOIN R573 ROAD, TURN RIGHT AT MOLOTO ROAD, PROCEED STRAIGHT PAST KWAMHLANGA, TURN RIGHT AT MOTETI ROAD PAST PHILADELPHIA HOSPITAL. TURN LEFT AT R25 ROAD, PROCEED RIGHT AT R33 ROAD AND PROCEED PAST GROBLERSOAL THROUGH JAN VAN RIEBECK STREET, TURN LEFT AT MOTETEMA ROAD, PROCEED PAST MOTETEMA, PROCEED PAST TAFELKOP, TURN RIGHT AT R759 ROAD PROCEED AND GET INTO MONSERLUS TAXI RANK, OFFLOAD AND LOAD RETURN BACK TO DENNEBOOM TAXI RANK USING THE SAME ROUTE.

7.1.1.3. MAMELODI DENNEBOOM TAXI RANK (Origin), Akasia (Northern Pretoria) (Destination) -GPTSH(MALLDTA)2012(1001KB1201GG00170129)MAMELODI TO WONDERPARK FROM MAMELODI EAST TAXI RANK(MAHUBE) TURN RIGHT INTO HANS STRYDJOM, TURN LEFT INTO BAVIAANSPOORT WEG, PROCEED INTO ZAMBESI DRIVE, PROCEED PASS KOLONADE SHOPPING COMPLEX OFFLOADING, PROCEED PASS SINOVILLE. OFFLOAD AND PROCEED PASS WONDERBOOM STATION, OFFLOAD AND TURN LEFT INTO GERITZ MARITZ STREET, PROCEED AND TURN LEFT INTO BRITS ROAD, PROCEED AND TURN RIGHT INTO WONDERPARK SHOPPING CENTRE. OFFLOAD AND LOAD, RETURN BACK TO MAMELODI EAST (MAHUBE) TAXI RANK USING THE SAME ROUTE.

7.1.1.4. DENNEBOOM STATION MAIN TAXI RANK (Origin), CENTURION CBD MAIN TAXI RANK (Destination) -GPTSH(MALLDTA)2117(1001MY1001U900195637)From DenneboomTaxi rank turn left into Tsamaya Road proceed at Masakhane Bridge ¡V turn left into Watloo road proceed and join Watermeyer road, turn right into N4 highway proceed and turn left into N1 Johannesburg highway ¡V proceed until John Vorster Drive offramp ¡V proceed until Lenchen Avenue North ¡V turn right and turn left into Centurion Taxi Rank and return (Back to Denneboom) turn into South street and turn left into Hendrick Verwoed (R25)street change into John Vorster drive Witbank and proceed / turn left into Watermeyer road ¡V change into Watloo road and turn left into Zasm road into Denneboom Taxi Rank. fæ ALTENATIVE ROAD FROM DENNEBOOM TO CENTURION TAXI RANK

From Denneboom Taxi rank turn left to Tsamaya road, proceed straight to Sternvoort Road ¡V turn left into Petrolium road, proceed, turn right to Watloo Road, turn left into Pretoria Road proceed and turn right into Hans Strydjom road ¡V proceed straight and join Delmas road join Littleton road ¡V turn right into Centurion Taxi rank ¡V offload and load turn right into Botha street, again go back to Denneboom Taxi Rank in Mamelodi using the same route.

 f_{ac} ALTENATIVE ROAD FROM CENTURION TO DENNEBOOM TAXI RANK Turn left into Botha Ave, proceed turn right into M10, left into Sunderland Ridge, proceed to M10 Garsfontein, proceed pass R21, proceed pass M29 proceed pass M57, proceed pass M50 Delmas Road, proceed pass M33 into Lynwood Ridge, proceed pass M30 into Menlyn proceed pass Gildah Street proceed pass S. T. Barnard Road proceed pass M11 Atterbury Road proceed pass M6 Onbekend Road, proceed pass Silverlake, proceed to Circle pass over N4 Witbank Highway turn into Pretoria Road, proceed turn left into Simon Vermoeten Road _iV proceed into Watlooo Road and turn into right into Tsamaya Road into Denneboom Taxi Rank.

7.1.1.5. Eerste Fabrieke (Eerste Fabrieke Station) (Origin), NELLMAPIUS MAIN TAXI RANK (Destination) -GPTSH(MALLDTA)2116(1000PP1001Q900195635)EERSTE FABRIEKE TAXI RANK TO LUSAKA VIA NELLMAPUIS From Eerste Fabrieke Taxi rank proceed turn left into Alwyn Street load and offload proceed into Traffic circle load and

offload turn left into Hanstrydom road load and offload proceed turn right into Hatherley road load and offload proceed into Hatherley Cemetry and surrounding sections (Areas) load and offload turn and return back to Hanstrydom turn right

proceed load and offload proceed turn right into Mohwelere Street load and offload proceed turn right to Hanstrydom proceed load and offload into Mahube Valley Maxcity proceed to StoffelPark load and offload return using the same route to Eerste Fabrieke Station.

7.1.1.6. MAHUBE VALLEY (MAMELODI EAST) (Origin), CENTURION CBD MAIN TAXI RANK (Destination) -GPTSH(MALLDTA)2114(1000PR1001U900195631)From Mahube Maxcity Taxi Rank turn left to Hans Strydjom Road proceed turn left into Hector Peterson Avenue proceed to Lusaka at Trafic Circle on Konyane Street offload and load and get back to Hector Peterson Road proceed into Hector Peterson Avenue proceed past Kgarara Avenue on the left proceed past Tepanyeko Avenue on the right proceed pick - up at corner at Tshukudu street next to Victory General Dealer proceed past Meetsee - A - Bophelo Primary School on the right proceed past Benjamin Seema street proceed past Maswanganye street proceed past Benjamin Seema street on the right proceed Shubane Street on the left past Napasadi Street on the right proceed past the clinic on the left past Ndwandwa Street on the right past Rev. Smith Street on the right turn left into Hans Strydjom proceed past Shilovane Street proceed past Mohwelere street / Hintercand Avenue and Vista University Campus on the right proceed past Hartherland Landfill Road on the left proceed past Nellmapuis on the right proceed past Alwyn street on the right proceed past Pretoria road (104) proceed and turn right into the N4 Pretoria highway past Gateway industrial park on the right proceed to Simon Vermooten drive off- ramp on the left past Rousseau road off - ramp on the left past Watermeyer street off -ramp on the left proceed past CSIR on the left and turn left into the (N1) Johannesburg proceed past the King highway bridge proceed past Meiring Nause (M6) off – ramp on the laft proceed past Lynnwood road off- ramp on the left past Garsfontein road bridge (M10) proceed past Rigel Avenue off-ramp on the left proceed past OR Tambo International Airport (21) proceed at (M18) Botha Avenue. From (N1) Johannesburg South proceed on (M18) Botha Avenue and turn right into Alexandra roads proceed past Jean Avenue proceed past Agri company offices on the right offload and load proceed and turn left into john Vooster Drive (M17) proceed past the engine garage on the right proceed past the highveld Spar shopping centre on the right offload and load proceed past Golf Estate on the left offload and load proceed past Golf Estate on the left offload and load past Damelin College on the right on the right and proceed past Nellmapius Raod and turn right into South downs Mall drop off and load proceed and back with John Vooster Drive (M17) to the CBD Taxi Rank, Centurion Drop Off. RETURN JOURNEY

Pick- up from the CBD Taxi Rank in Centurion turn right into Lechen Avenue and turn right into South Street past Continental Tyres and Tiger Wheel and tyre and turn right into Heuwel Street proceed and turn left into John Vooster Drive 0(M17) proceed past the Centurion gate Mall and turn left into (N1) Polokwane Highway and proceed in the same route in reverse and drop – off Lusaka at the Traffic Circle on Kenyana street.

7.1.1.7. MAHUBE VALLEY (MAMELODI EAST) (Origin), Akasia (Northern Pretoria) (Destination) -

GPTSH(MALLDTA)2012A1(1000PR1201GG00195633)From Mamelodi East Taxi Rank (Mahube) turn left into Tsamaya Drive proceed at Balebogeng turn right into Cross Street proceed turn left into Ledwaba street proceed turn left into Sibande street proceed turn left into Tsomo Street proceed at the Traffic Circle turn left into Shabangu Street proceed at Maseko temporary allocated Taxi Rank load and turn right into Pitje Street proceed at Traffic Circle turn left into Sekhukhune Street proceed at Traffic Circle turn right into Kubone Street proceed at Traffic Circle turn left into Maphalla Street proceed at Traffic Circle load and turn left into Denneboom Drive proceed turn right at Stormvoel Road proceed turn right Jan Cotzee Street proceed at Spar Shopping Centre offload proceed at Baviaan Road turn right proceed turn left into Zambezi Drive using our original Road to Akasia and back.

- 7.1.1.8. DENNEBOOM/MAMELODI EAST TAXI RANK (Origin), DENNEBOOM/MAMELODI MAIN TAXI RANK (Destination) -GPTSH(MALLDTA)2115(1001QA1001P900195634)Dennboom into Tsamaya road and turn left and proceed into Stormvoel road proceed and pass Eersterus load and offload and proceed straight to East Lynn load and offload and proceed into Traffic Circle turn right into Fry Street proceed and turn left into Benswart Street proceed into Cordonia street offload and load proceed into Waverley Mall load and offload turn left into Heritzog proceed into Frates road and turn left load and offload proceed into Benswart Street turn right load and offload proceed into Voortrekker road load and offload proceed into Lavender road pass Wonderboom Junction load and offload proceed into D. F. Malan Drive proceed into Mayville mall load and offload using Van Rensberg road turn right Mansfield Ave proceed into Fred Nicholson Street load and offload proceed pass Eugen Marais Hospital load and offload proceed cross Voortrekker road load and offload turn right into Hendrick Verwoed Drive proceed and turn left into Benswart road load and offload proceed and turn left into Stormvoel road load and offload proceed pass EastLynn load and offload pass Eersterus load and offload proceed into Denneboom.
- 7.1.1.9. DENNEBOOM STATION MAIN TAXI RANK (Origin), BELLE OMBRE MAIN TAXI RANK (Destination) -GPTSH(MALLDTA)2001(1001MY1001R900056743)FROM DENNEBOOM STATION MAIN TAXI RANK, LOAD, TURN LEFT INTO TSAMAYA ROAD, PROCEED INTO STORMVOEL ROAD, PROCEED TO WATLOO STATION, OFFLOAD AND LOAD, PROCEED TO EERSTERUS STATION, OFFLOAD AND LOAD, PROCEED TO EASTLY SHOPPING CENTER, OFFLOAD AND LOAD, PROCEED AND TURN LEFT INTO C.R SWART AVENUE, PROCEED TO KILNER PARK SHOPPING CENTER, OFFLOAD AND LOAD, PROCEED AND TURN RIGHT INTO SOUTPANSBERG ROAD, OFFLOAD AND LOAD, PROCEED TO QUEENSWOOD SHOPPING CENTER, OFFLOAD AND LOAD, PROCEED TO RIETEN DALE OLD AGE HOSPITAL, OFFLOAD AND LOAD, PROCEED STRAIGHT INTO DOCTOR SAVAGE ROAD, TURN RIGHT INTO BLOED STREET, PROCEED TO BLOED STREET TAXI RANK, OFFLOAD, PROCEED AND TURN RIGHT INTO JERUSALEM STREET, OFFLOAD, TURN RIGHT INTO BOOM STREET, OFFLOAD, PROCEED TO MARABASTAD/BELLE OMBRE MAIN TAXI RANK, OFFLOAD AND LOAD, RETURN BACK USING THE SAME ROUTE.

7.1.1.1 DENNEBOOM STATION MAIN TAXI RANK (Origin), MACHIDING MAIN TAXI RANK* (Destination) -GPTSH(MALLDTA)2006.INP(1001MY10021Q00056755)FROM DENNEBOOM STATION MAIN TAXI RANK, LOAD, TURN RIGHT INTO TSAMAYA ROAD, TURN LEFT INTO HANS STRYDOM ROAD, PROCEED STRAIGHT INTO R573, PROCEED AND TURN RIGHT INTO MOLOTO ROAD, PROCEED AND PASS KWA MHLANGA, PROCEED AND TURN RIGHT INTO DENILTON TAXI RANK, OFFLOAD ONLY, PROCEED AND TURN RIGHT INTO MOLOTO ROAD, PROCEED AND TURN LEFT INTO MACHIDING ROAD, PROCEED AND TURN RIGHT INTO MOLOTO ROAD, RIGHT INTO DENILTON TAXI RANK, OFFLOAD ONLY, PROCEED AND TURN RIGHT INTO MACHIDING MAIN TAXI RANK, OFFLOAD AND LOAD.

RETURN BACK USING SAME ROUTE:

7.1.1.1 DENNEBOOM STATION MAIN TAXI RANK (Origin), MAMELODI DENNEBOOM TAXI RANK (Destination) -GPTSH(MALLDTA)2003(1001MY1001KB00056749)FROM DENNEBOOM TAXI RANK LOAD AND PROCEED AND TURN RIGHT INTO TSAMAYA, PROCEED AND TURN RIGHT INTO BUFFERZONE SECTION, OFFLOAD AND LOAD, PROCEED TO IKAGENG SECTION, OFFLOAD AND LOAD, PROCEED TO EXTENTION 6, OFFLOAD AND LOAD ALL THE WAY, PROCEED TO EXTENTION 5, OFFLOAD AND LOAD.

RETURN ROUTE, FROM EXTENTION 5 TO DENNEBOOOM, FROM EXTENTION FIVE LOAD, RETURN USING THE SAME ROUTE, LOADING AND OFFLOADNG ALL THE WAY.

- 7.1.1.1 DENNEBOOM STATION MAIN TAXI RANK (Origin), MAMELODI DENNEBOOM TAXI RANK (Destination) -GPTSH(MALLDTA)2005(1001MY1001KB00056751)FROM DENNEBOOM TAXI RANK TURN RIGHT INTO TSAMAYA ROAD, PROCEED AND TURN RIGHT INTO SHILOVANE STREET, PROCEED AND TURN LEFT INTO HANS STRYDOM STREET, PROCEED AND TURN RIGHT INTO HECTOR PETERSON, PROCEED AND PASS PHASE 5 SECTION, PROCEED TO SECTION 11, OFFLOAD AND LOAD, PROCEED TO SECTION EXTENTION 22, OFFLOAD AND LOAD AFTER TRAFFIC CIRCLE MAKE A U-TURN INTO HECTOR PETERSON AND RETURN USING THE SAME ROUTE.
- 7.1.1.1 DENNEBOOM STATION MAIN TAXI RANK (Origin), MAMELODI DENNEBOOM TAXI RANK (Destination) -GPTSH(MALLDTA)2004(1001MY1001KB00056750)FROM DENNEBOOM TAXI RANK , LOAD AND TURN RIGHT INTO TSAMAYA ROAD , OFFLOAD AND LOAD , PROCEED TO MAHUBE VALLEY , TURN RIGHT INTO BOKAMOSO ROAD , OFFLOAD AND LOAD , PROCEED AND TURN RIGHT INTO HECTOR PETERSON STREET , OFFLOAD AND LOAD , PROCEED AND TURN LEFT INTO TSAMAYA ROAD , OFFLOADN AND LOAD ALONG THE WAY ,AND TURN LEFT INTO DENNEBOOM TAXI RANK , OFFLOAD AND LOAD.

RETURN USING SAME ROUTE

7.1.1.1 DENNEBOOM STATION MAIN TAXI RANK (Origin), Pretorius & Van Der Waldt (Pretorius & Van Der Waldt) (Destination) - GPTSH(MALLDTA)2002(1001MY1000L800056748)FROM DENNEBOOM STATION MAIN TAXI RANK, LOAD, TURN LEFT INTO MASAKHANE ROAD, PROCEED STRAIGHT INTO WATLOO ROAD, TURN RIGHT INTO PRETORIA STREET, PROCEED TO SILVERTON, OFFLOAD AND LOAD, PROCEED STRAIGHT INTO CHURCH STREET, OFFLOAD AND LOAD, PROCEED AND TURN RIGHT INTO VAN DER WALT STREET, OFFLOAD AND LOAD.

RETURN ROUTE:

FROM PRETORIA VAN DER WALT STREET INFORMAL TAXI, LOAD, TURN RIGHT INTO BOOM STREET, TURN RIGHT INTO PRINSLOO STREET, PROCEED AND TURN LEFT INTO CHURCH STREET,...PROCEED USING THE SAME ROUTE BACK TO DENNEBOOM STATION MAIN TAXI RANK.

7.1.1.1 DENNEBOOM STATION MAIN TAXI RANK (Origin), BELLE OMBRE MAIN TAXI RANK (Destination) -GPTSH(MALLDTA)2001.A1(1001MY1001R900056746)FROM DENNEBOOM STATION MAIN TAXI RANK, LOAD, TURN LEFT INTO TSAMAYA ROAD, PROCEED INTO STORMVOEL ROAD, PROCEED TO WATLOO STATION, OFFLOAD AND LOAD, PROCEED TO EERSTERUS STATION, OFFLOAD AND LOAD, PROCEED TO EASTLY SHOPPING CENTER, OFFLOAD AND LOAD, PROCEED AND TURN LEFT INTO C.R SWART AVENUE, PROCEED INTO MICHEAL BRINK STREET, PROCEED TO VILLERIA, DROP OFF AN DLOAD, PROCEED TO GEZINA, DROP OFF AND LOAD, PROCEED AND TURN LEFT INTO HF VERWOERD 9TH AVENUE, DROP OFF AND LOAD, TURN RIGHT INTO DOCTOR SAVAGE ROAD, PROCEED TO HF VERWOERD HOSPITAL, DROP OFF AND LOAD, PROCEED AND TURN RIGHT INTO BLOED STREET, PROCEED TO PRINSLOO TAXI RANK, OFFLOA, PROCEED AND TURN RIGHT INTO JERUSALEM STREET, PROCEED AND TURN RIGHT INTO BOOM STREET, OFFLOAD, PROCEED TO MARABASTAD/BELLE OMBRE MAIN TAXI RANK, OFFLOAD AND LOAD,

RETURN ROUTE:

FROM MARABASTAD/BELLE OMBRE MAIN TAXI RANK, LOAD, TURN LEFT INTO BOOM STREET, TURN LEFT INTO VOORTEKKER ROAD, PROCEED AND TURN RIGHT INTO FREDERIKA STREET, OFFLOAD AND LOAD, TURN RIGHT INTO FRATES STRET, PROCEED AND TURN LEFT INTO MICHAEL BRINK STREET, OFFLOAD AND

LOAD,...CONTINUE USING SAME ROUTE AS TAKEN WHEN COMING TO BELLE OMBRE, ALL THE WAY BACK TO DENNEBOOM STATIO MAIN TAXI RANK.

7.1.1.1 DENNEBOOM STATION MAIN TAXI RANK (Origin), FALBANK MAIN TAXI RANK* (Destination) -GPTSH(MALLDTA)2008.INP(1001MY10021S00056759)FROM DENNEBOOM STATION MAIN TAXI RANK, LOAD, TURN RIGHT INTO TSAMAYA ROAD, PROCEED AND TURN LEFT INTO HANS STRYDOM STREET, PROCEED STRAIGHT INTO R573, PROCEED AND TURN RIGHT INTO MOLOTO ROAD, PROCEED TO MOLOTO VILLAGE, OFFLOAD, PROCEED AND TURN INTO R568, PROCEED AND TURN LEFT INTO VALBANK ROAD, PROCEED AND TURN RIGHT INTO VALBANK MAIN TAXI RANK. OFFLOAD AND LOAD.

RETURN BACK USING SAME ROUTE

7.1.1.1 DENNEBOOM STATION MAIN TAXI RANK (Origin), KWANDEBELE – KWA MHLANGA MAIN TAXI RANK* (Destination) - GPTSH(MALLDTA)2007.INP(1001MY10021R00056758)FROM DENNEBOOM STATION MAIN TAXI RANK, LOAD, TURN RIGHT INTO TSAMAYA ROAD, PROCEED AND TURN LEFT INTO HANS STRYDOM ROAD, PROCEED STRAIGHT R573, PROCEED AND TURN RIGHT INTO MOLOTO ROAD, PROCEED AND TURN LEFT INTO KWA MHLANGA TAXI RANK, OFFLOAD AND LOAD.

RETURN BACK USING SAME ROUTE.

7.1.1.1 DENNEBOOM STATION MAIN TAXI RANK (Origin), BRONKHORSPRUIT MAIN TAXI RANK (Destination) -GPTSH(MALLDTA)2010.INP(1001MY10020800056761)FROM DENNEBOOM STATION MAIN TAXI RANK, LOAD, TURN LEFT INTO MASAKHANE ROAD, PROCEED STRAIGHT INTO WATLOO ROAD, TURN LEFT INTO CHURCH STREET, PROCEED SILVERTON, PROCEED INTO PRETORIA STREET, LOAD, PROCEED AND TURN LEFT INTO KRUGER STREET, PROCEED AND TURN RIGHT INTO BRONKHOSPRUIT MAIN TAXI RANK, OFFLAOD AND LOAD,

RETURN USING THE SAME ROUTE.

1) AOGPGP012739	3 2) MORAKANENG ERNEST MOGOANE	3) 3736 MAHUBE VALLEY EXT 03, MAMELODI EAST,
9	7701135680086	TSHWANE, 0122 Mamelodi Local Long Distance Taxi
		Association
not available	New OL	5) 1 x 15 (Seating)
6)		Gazette Number: GPGTSHW914 (17 Jul 2019)

- 7.1.) Proposed List of Routes
- 7.1.1.) Minibus taxi-type service
- 7.1.1.1. DENNEBOOM STATION MAIN TAXI RANK (Origin), FALBANK MAIN TAXI RANK* (Destination) -GPTSH(MALLDTA)2008.INP(1001MY10021S00056759)FROM DENNEBOOM STATION MAIN TAXI RANK, LOAD, TURN RIGHT INTO TSAMAYA ROAD, PROCEED AND TURN LEFT INTO HANS STRYDOM STREET, PROCEED STRAIGHT INTO R573, PROCEED AND TURN RIGHT INTO MOLOTO ROAD, PROCEED TO MOLOTO VILLAGE, OFFLOAD, PROCEED AND TURN INTO R568, PROCEED AND TURN LEFT INTO VALBANK ROAD, PROCEED AND TURN RIGHT INTO VALBANK MAIN TAXI RANK. OFFLOAD AND LOAD.

RETURN BACK USING SAME ROUTE

7.1.1.2. DENNEBOOM STATION MAIN TAXI RANK (Origin), BRONKHORSPRUIT MAIN TAXI RANK (Destination) -GPTSH(MALLDTA)2010.INP(1001MY10020800056761)FROM DENNEBOOM STATION MAIN TAXI RANK, LOAD, TURN LEFT INTO MASAKHANE ROAD, PROCEED STRAIGHT INTO WATLOO ROAD, TURN LEFT INTO CHURCH STREET, PROCEED SILVERTON, PROCEED INTO PRETORIA STREET, LOAD, PROCEED AND TURN LEFT INTO KRUGER STREET, PROCEED AND TURN RIGHT INTO BRONKHOSPRUIT MAIN TAXI RANK, OFFLAOD AND LOAD,

RETURN USING THE SAME ROUTE.

7.1.1.3. DENNEBOOM STATION MAIN TAXI RANK (Origin), MACHIDING MAIN TAXI RANK* (Destination) -GPTSH(MALLDTA)2006.INP(1001MY10021Q00056755)FROM DENNEBOOM STATION MAIN TAXI RANK, LOAD, TURN RIGHT INTO TSAMAYA ROAD, TURN LEFT INTO HANS STRYDOM ROAD, PROCEED STRAIGHT INTO R573, PROCEED AND TURN RIGHT INTO MOLOTO ROAD, PROCEED AND PASS KWA MHLANGA, PROCEED AND TURN RIGHT INTO DENILTON TAXI RANK, OFFLOAD ONLY, PROCEED AND TURN RIGHT INTO MOLOTO ROAD, PROCEED AND TURN LEFT INTO MACHIDING ROAD, PROCEED AND TURN RIGHT INTO MOLOTO ROAD, RIGHT INTO DENILTON TAXI RANK, OFFLOAD ONLY, PROCEED AND TURN RIGHT INTO MACHIDING MAIN TAXI RANK, OFFLOAD AND LOAD. RETURN BACK USING SAME ROUTE:

7.1.1.4. DENNEBOOM STATION MAIN TAXI RANK (Origin), KWANDEBELE – KWA MHLANGA MAIN TAXI RANK* (Destination) - GPTSH(MALLDTA)2007.INP(1001MY10021R00056758)FROM DENNEBOOM STATION MAIN TAXI RANK, LOAD, TURN RIGHT INTO TSAMAYA ROAD, PROCEED AND TURN LEFT INTO HANS STRYDOM ROAD, PROCEED STRAIGHT R573, PROCEED AND TURN RIGHT INTO MOLOTO ROAD, PROCEED AND TURN LEFT INTO KWA MHLANGA TAXI RANK, OFFLOAD AND LOAD.

RETURN BACK USING SAME ROUTE.

7.1.1.5. DENNEBOOM STATION MAIN TAXI RANK (Origin), Pretorius & Van Der Waldt (Pretorius & Van Der Waldt) (Destination) - GPTSH(MALLDTA)2002(1001MY1000L800056748)FROM DENNEBOOM STATION MAIN TAXI RANK, LOAD, TURN LEFT INTO MASAKHANE ROAD, PROCEED STRAIGHT INTO WATLOO ROAD, TURN RIGHT INTO PRETORIA STREET, PROCEED TO SILVERTON, OFFLOAD AND LOAD, PROCEED STRAIGHT INTO CHURCH STREET, OFFLOAD AND LOAD, PROCEED AND TURN RIGHT INTO VAN DER WALT STREET, OFFLOAD AND LOAD.

RETURN ROUTE:

FROM PRETORIA VAN DER WALT STREET INFORMAL TAXI, LOAD, TURN RIGHT INTO BOOM STREET, TURN RIGHT INTO PRINSLOO STREET, PROCEED AND TURN LEFT INTO CHURCH STREET,...PROCEED USING THE SAME ROUTE BACK TO DENNEBOOM STATION MAIN TAXI RANK.

7.1.1.6. DENNEBOOM STATION MAIN TAXI RANK (Origin), BELLE OMBRE MAIN TAXI RANK (Destination) -GPTSH(MALLDTA)2001.A1(1001MY1001R900056746)FROM DENNEBOOM STATION MAIN TAXI RANK, LOAD, TURN LEFT INTO TSAMAYA ROAD, PROCEED INTO STORMVOEL ROAD, PROCEED TO WATLOO STATION, OFFLOAD AND LOAD, PROCEED TO EERSTERUS STATION, OFFLOAD AND LOAD, PROCEED TO EASTLY SHOPPING CENTER, OFFLOAD AND LOAD, PROCEED AND TURN LEFT INTO C.R SWART AVENUE, PROCEED INTO MICHEAL BRINK STREET, PROCEED TO VILLERIA, DROP OFF AN DLOAD, PROCEED TO GEZINA, DROP OFF AND LOAD, PROCEED AND TURN LEFT INTO HF VERWOERD 9TH AVENUE, DROP OFF AND LOAD, TURN RIGHT INTO DOCTOR SAVAGE ROAD, PROCEED TO HF VERWOERD HOSPITAL, DROP OFF AND LOAD, PROCEED AND TURN RIGHT INTO BLOED STREET, PROCEED TO PRINSLOO TAXI RANK, OFFLOA, PROCEED AND TURN RIGHT INTO JERUSALEM STREET, PROCEED AND TURN RIGHT INTO BOOM STREET, OFFLOAD, PROCEED TO MARABASTAD/BELLE OMBRE MAIN TAXI RANK, OFFLOAD AND LOAD,

RETURN ROUTE:

FROM MARABASTAD/BELLE OMBRE MAIN TAXI RANK, LOAD, TURN LEFT INTO BOOM STREET, TURN LEFT INTO VOORTEKKER ROAD, PROCEED AND TURN RIGHT INTO FREDERIKA STREET, OFFLOAD AND LOAD, TURN RIGHT INTO FRATES STRET, PROCEED AND TURN LEFT INTO MICHAEL BRINK STREET, OFFLOAD AND LOAD,...CONTINUE USING SAME ROUTE AS TAKEN WHEN COMING TO BELLE OMBRE, ALL THE WAY BACK TO DENNEBOOM STATIO MAIN TAXI RANK.

7.1.1.7. DENNEBOOM STATION MAIN TAXI RANK (Origin), MAMELODI DENNEBOOM TAXI RANK (Destination) -GPTSH(MALLDTA)2003(1001MY1001KB00056749)FROM DENNEBOOM TAXI RANK LOAD AND PROCEED AND TURN RIGHT INTO TSAMAYA, PROCEED AND TURN RIGHT INTO BUFFERZONE SECTION, OFFLOAD AND LOAD, PROCEED TO IKAGENG SECTION, OFFLOAD AND LOAD, PROCEED TO EXTENTION 6, OFFLOAD AND LOAD ALL THE WAY, PROCEED TO EXTENTION 5, OFFLOAD AND LOAD.

RETURN ROUTE, FROM EXTENTION 5 TO DENNEBOOOM, FROM EXTENTION FIVE LOAD, RETURN USING THE SAME ROUTE, LOADING AND OFFLOADNG ALL THE WAY.

7.1.1.8. DENNEBOOM STATION MAIN TAXI RANK (Origin), MAMELODI DENNEBOOM TAXI RANK (Destination) -GPTSH(MALLDTA)2004(1001MY1001KB00056750)FROM DENNEBOOM TAXI RANK, LOAD AND TURN RIGHT INTO TSAMAYA ROAD, OFFLOAD AND LOAD, PROCEED TO MAHUBE VALLEY, TURN RIGHT INTO BOKAMOSO ROAD, OFFLOAD AND LOAD, PROCEED AND TURN RIGHT INTO HECTOR PETERSON STREET, OFFLOAD AND LOAD, PROCEED AND TURN LEFT INTO TSAMAYA ROAD, OFFLOADN AND LOAD ALONG THE WAY, AND TURN LEFT INTO DENNEBOOM TAXI RANK, OFFLOAD AND LOAD.

RETURN USING SAME ROUTE

7.1.1.9. DENNEBOOM STATION MAIN TAXI RANK (Origin), MAMELODI DENNEBOOM TAXI RANK (Destination) -GPTSH(MALLDTA)2005(1001MY1001KB00056751)FROM DENNEBOOM TAXI RANK TURN RIGHT INTO TSAMAYA ROAD, PROCEED AND TURN RIGHT INTO SHILOVANE STREET, PROCEED AND TURN LEFT INTO HANS STRYDOM STREET, PROCEED AND TURN RIGHT INTO HECTOR PETERSON, PROCEED AND PASS PHASE 5 SECTION, PROCEED TO SECTION 11, OFFLOAD AND LOAD, PROCEED TO SECTION EXTENTION 22, OFFLOAD AND LOAD AFTER TRAFFIC CIRCLE

MAKE A U-TURN INTO HECTOR PETERSON AND RETURN USING THE SAME ROUTE.

- 7.1.1.1 DENNEBOOM STATION MAIN TAXI RANK (Origin), BELLE OMBRE MAIN TAXI RANK (Destination) -GPTSH(MALLDTA)2001(1001MY1001R900056743)FROM DENNEBOOM STATION MAIN TAXI RANK, LOAD, TURN LEFT INTO TSAMAYA ROAD, PROCEED INTO STORMVOEL ROAD, PROCEED TO WATLOO STATION, OFFLOAD AND LOAD, PROCEED TO EERSTERUS STATION, OFFLOAD AND LOAD, PROCEED TO EASTLY SHOPPING CENTER, OFFLOAD AND LOAD, PROCEED AND TURN LEFT INTO C.R SWART AVENUE, PROCEED TO KILNER PARK SHOPPING CENTER, OFFLOAD AND LOAD, PROCEED AND TURN RIGHT INTO SOUTPANSBERG ROAD, OFFLOAD AND LOAD, PROCEED TO QUEENSWOOD SHOPPING CENTER, OFFLOAD AND LOAD, PROCEED TO RIETEN DALE OLD AGE HOSPITAL, OFFLOAD AND LOAD, PROCEED STRAIGHT INTO DOCTOR SAVAGE ROAD, TURN RIGHT INTO BLOED STREET, PROCEED TO BLOED STREET TAXI RANK, OFFLOAD, PROCEED AND TURN RIGHT INTO JERUSALEM STREET, OFFLOAD, TURN RIGHT INTO BOOM STREET, OFFLOAD, PROCEED TO MARABASTAD/BELLE OMBRE MAIN TAXI RANK, OFFLOAD AND LOAD, RETURN BACK USING THE SAME ROUTE.
- 7.1.1.1 DENNEBOOM/MAMELODI EAST TAXI RANK (Origin), DENNEBOOM/MAMELODI MAIN TAXI RANK (Destination) -GPTSH(MALLDTA)2115(1001QA1001P900195634)Dennboom into Tsamaya road and turn left and proceed into Stormvoel road proceed and pass Eersterus load and offload and proceed straight to East Lynn load and offload and proceed into Traffic Circle turn right into Fry Street proceed and turn left into Benswart Street proceed into Cordonia street offload and load proceed into Waverley Mall load and offload turn left into Heritzog proceed into Frates road and turn left load and offload proceed into Benswart Street turn right load and offload proceed into D. F. Malan Drive proceed into Mayville mall load and offload using Van Rensberg road turn right Mansfield Ave proceed into Fred Nicholson Street load and offload proceed pass Eugen Marais Hospital load and offload proceed cross Voortrekker road load and offload turn right into Hendrick Verwoed Drive proceed and turn left into Benswart road load and offload proceed and turn left into Stormvoel road load and offload proceed pass EastLynn load and offload pass Eersterus load and offload proceed into Treed into Denneboom.
- 7.1.1.1 MAHUBE VALLEY (MAMELODI EAST) (Origin), CENTURION CBD MAIN TAXI RANK (Destination) -GPTSH(MALLDTA)2114(1000PR1001U900195631)From Mahube Maxcity Taxi Rank turn left to Hans Strydjom Road proceed turn left into Hector Peterson Avenue proceed to Lusaka at Trafic Circle on Konyane Street offload and load and get back to Hector Peterson Road proceed into Hector Peterson Avenue proceed past Kgarara Avenue on the left proceed past Tepanyeko Avenue on the right proceed pick - up at corner at Tshukudu street next to Victory General Dealer proceed past Meetsee - A - Bophelo Primary School on the right proceed past Benjamin Seema street proceed past Maswanganye street proceed past Benjamin Seema street on the right proceed Shubane Street on the left past Napasadi Street on the right proceed past the clinic on the left past Ndwandwa Street on the right past Rev. Smith Street on the right turn left into Hans Strydjom proceed past Shilovane Street proceed past Mohwelere street / Hintercand Avenue and Vista University Campus on the right proceed past Hartherland Landfill Road on the left proceed past Nellmapuis on the right proceed past Alwyn street on the right proceed past Pretoria road (104) proceed and turn right into the N4 Pretoria highway past Gateway industrial park on the right proceed to Simon Vermooten drive off- ramp on the left past Rousseau road off - ramp on the left past Watermeyer street off -ramp on the left proceed past CSIR on the left and turn left into the (N1) Johannesburg proceed past the King highway bridge proceed past Meiring Nause (M6) off - ramp on the laft proceed past Lynnwood road off- ramp on the left past Garsfontein road bridge (M10) proceed past Rigel Avenue off-ramp on the left proceed past OR Tambo International Airport (21) proceed at (M18) Botha Avenue. From (N1) Johannesburg South proceed on (M18) Botha Avenue and turn right into Alexandra roads proceed past Jean Avenue proceed past Agri company offices on the right offload and load proceed and turn left into john Vooster Drive (M17) proceed past the engine garage on the right proceed past the highveld Spar shopping centre on the right offload and load proceed past Golf Estate on the left offload and load proceed past Golf Estate on the left offload and load past Damelin College on the right on the right and proceed past Nellmapius Raod and turn right into South downs Mall drop off and load proceed and back with John Vooster Drive (M17) to the CBD Taxi Rank, Centurion Drop Off. **RETURN JOURNEY**

Pick- up from the CBD Taxi Rank in Centurion turn right into Lechen Avenue and turn right into South Street past Continental Tyres and Tiger Wheel and tyre and turn right into Heuwel Street proceed and turn left into John Vooster Drive 0(M17) proceed past the Centurion gate Mall and turn left into (N1) Polokwane Highway and proceed in the same route in reverse and drop – off Lusaka at the Traffic Circle on Kenyana street.

7.1.1.1 Eerste Fabrieke (Eerste Fabrieke Station) (Origin), NELLMAPIUS MAIN TAXI RANK (Destination) -

GPTSH(MALLDTA)2116(1000PP1001Q900195635)EERSTE FABRIEKE TAXI RANK TO LUSAKA VIA NELLMAPUIS From Eerste Fabrieke Taxi rank proceed turn left into Alwyn Street load and offload proceed into Traffic circle load and offload turn left into Hanstrydom road load and offload proceed turn right into Hatherley road load and offload proceed into Hatherley Cemetry and surrounding sections (Areas) load and offload turn and return back to Hanstrydom turn right proceed load and offload proceed turn right into Mohwelere Street load and offload proceed turn right to Hanstrydom proceed load and offload into Mahube Valley Maxcity proceed to StoffelPark load and offload return using the same route to Eerste Fabrieke Station. 7.1.1.1 DENNEBOOM STATION MAIN TAXI RANK (Origin). CENTURION CBD MAIN TAXI RANK (Destination) -GPTSH(MALLDTA)2117(1001MY1001U900195637)From DenneboomTaxi rank turn left into Tsamaya Road proceed at Masakhane Bridge ¡V turn left into Watloo road proceed and join Watermeyer road, turn right into N4 highway proceed and turn left into N1 Johannesburg highway ¡V proceed until John Vorster Drive offramp ¡V proceed until Lenchen Avenue North ¡V turn right and turn left into Centurion Taxi Rank and return (Back to Denneboom) turn into South street and turn left into Hendrick Verwoed (R25)street change into John Vorster drive Witbank and proceed / turn left into Watermeyer road iV change into Watloo road and turn left into Zasm road into Denneboom Taxi Rank. ALTENATIVE ROAD FROM DENNEBOOM TO CENTURION TAXI RANK fæ From Denneboom Taxi rank turn left to Tsamaya road, proceed straight to Sternvoort Road iV turn left into Petrolium road, proceed, turn right to Watloo Road, turn left into Pretoria Road proceed and turn right into Hans Strydjom road iV proceed straight and join Delmas road join Littleton road ¡V turn right into Centurion Taxi rank ¡V offload and load turn right into Botha street, again go back to Denneboom Taxi Rank in Mamelodi using the same route. fæ ALTENATIVE ROAD FROM CENTURION TO DENNEBOOM TAXI RANK Turn left into Botha Ave, proceed turn right into M10, left into Sunderland Ridge, proceed to M10 Garsfontein, proceed

pass R21, proceed pass M29 proceed pass M57, proceed pass M50 Delmas Road, proceed pass M33 into Lynwood Ridge, proceed pass M30 into Menlyn proceed pass Gildah Street proceed pass S. T. Barnard Road proceed pass M11 Atterbury Road proceed pass M6 Onbekend Road, proceed pass Silverlake, proceed to Circle pass over N4 Witbank Highway turn into Pretoria Road, proceed turn left into Simon Vermoeten Road ¡V proceed into Watlooo Road and turn into right into Tsamaya Road into Denneboom Taxi Rank.

7.1.1.1 MAHUBE VALLEY (MAMELODI EAST) (Origin), Akasia (Northern Pretoria) (Destination) -

GPTSH(MALLDTA)2012A1(1000PR1201GG00195633)From Mamelodi East Taxi Rank (Mahube) turn left into Tsamaya Drive proceed at Balebogeng turn right into Cross Street proceed turn left into Ledwaba street proceed turn left into Sibande street proceed turn left into Tsomo Street proceed at the Traffic Circle turn left into Shabangu Street proceed at Maseko temporary allocated Taxi Rank load and turn right into Pitje Street proceed at Traffic Circle turn left into Sekhukhune Street proceed at Traffic Circle turn right into Kubone Street proceed at Traffic Circle turn left into Maphalla Street proceed at Traffic Circle load and turn left into Denneboom Drive proceed turn right at Stormvoel Road proceed turn right Jan Cotzee Street proceed at Spar Shopping Centre offload proceed at Baviaan Road turn right proceed turn left into Zambezi Drive using our original Road to Akasia and back.

7.1.1.1 MAMELODI DENNEBOOM TAXI RANK (Origin), Akasia (Northern Pretoria) (Destination) -GPTSH(MALLDTA)2012(1001KB1201GG00170129)MAMELODI TO WONDERPARK FROM MAMELODI EAST TAXI RANK(MAHUBE) TURN RIGHT INTO HANS STRYDJOM, TURN LEFT INTO BAVIAANSPOORT WEG, PROCEED INTO ZAMBESI DRIVE, PROCEED PASS KOLONADE SHOPPING COMPLEX OFFLOADING, PROCEED PASS SINOVILLE. OFFLOAD AND PROCEED PASS WONDERBOOM STATION, OFFLOAD AND TURN LEFT INTO GERITZ MARITZ STREET, PROCEED AND TURN LEFT INTO BRITS ROAD, PROCEED AND TURN RIGHT INTO WONDERPARK SHOPPING CENTRE. OFFLOAD AND LOAD, RETURN BACK TO MAMELODI EAST (MAHUBE) TAXI RANK USING THE SAME ROUTE.

7.1.1.1 MAMELODI DENNEBOOM TAXI RANK (Origin), Daveyton Square (Daveyton Square) (Destination) -GPTSH(MALLDTA) 2113(1001KB1000P610195630)From Mahube Maxcity Taxi Rank turn left into M8 proceed to Hans Strydom (Solomon Mahlangu) M10 road load and offload, pass Vista University load and offload proceed to Nellmaphius load and offload proceed to Trade Centre Six Fountains load and offload , proceed turn left into Graham road M6 (Onbekend), proceed pass Silverlakes offload and turn into R25 load and offload , proceed pass Wellbekend Police Station load and offload, turn left into R50 Delmas road proceed and turn right into Hollfontein road proceed into Ethwathwa proceed into Esselen street load and offload, proceed into the Circle turn left and proceed into SquareTaxi Rank load and offload using the same route back to Mamelodi Maxcity Taxi Rank.

On return:From Square Mall Taxi Rank turn right into Esselen street straight to the Circle Jan Heald street proceed straight to Kingsway road and turn right into Pretoria R51, proceed straight into M44 Bronkhorspruit road and turn left into Pamona M32, proceed straight into R24 and turn right, proceed into R21 to N1 North, proceed into N4 East ramp, proceed into Watermeyer off ramp North, proceed straight into Watloo road over Masakhane Bridge into Tsamaya turn right into Denneboom Taxi Rank load and offload, proceed into Tsamaya turn right and proceed to Mahube Maxcity Taxi Rank, turn back using the same route to Daveyton Square Taxi Rank.

From Square Mall Taxi Rank turn right into Esselen street straight to the Circle Jan Heald street proceed straight to Kingsway road and turn right straight to Springs road R51 turn right into M44 Bronkhorspruit road, turn left into M32 Pamona road, proceed into R23 and proceed into R21 to N1 North, proceed into Stormvoel offramp, proceed and turn right into Stormvoel road, proceed into baviaanspoort and turn left and proceed turn right into Eastlynn Satelite Taxi rank load and offload, proceed into Stormvoel road proceed load and offload pass Eersterust load and offload, proceed into Denlyn Satelite Taxi Rank load and offload, proceed into Tsamaya road turn right into Denneboom Taxi Rank load and offload, proceed to Mahube Maxcity Taxi Rank.

7.1.1.1 DENNEBOOM STATION MAIN TAXI RANK (Origin), Monsterloos (Greater Groblersdal Rural) (Destination) -GPTSH(MALLDTA)2011(1001MY520B5S10170127)FROM DENNEBOOM TAXI RANK VIA TSAMAYA ROAD, TURN LEFT AT HANS STRYDJOM ROAD,

PROCEED AND JOIN R573 ROAD, TURN RIGHT AT MOLOTO ROAD, PROCEED STRAIGHT PAST KWAMHLANGA, TURN RIGHT AT MOTETI ROAD PAST PHILADELPHIA HOSPITAL. TURN LEFT AT R25 ROAD, PROCEED RIGHT AT R33 ROAD AND PROCEED PAST GROBLERSOAL THROUGH JAN VAN RIEBECK STREET, TURN LEFT AT MOTETEMA ROAD, PROCEED PAST MOTETEMA, PROCEED PAST

TAFELKOP, TURN RIGHT AT R759 ROAD PROCEED AND GET INTO MONSERLUS TAXI RANK, OFFLOAD AND LOAD RETURN BACK TO DENNEBOOM TAXI RANK USING THE SAME ROUTE.

1) A C		7 2) MORAKANENG ERNEST MOGOANE 7701135680086	 3736 MAHUBE VALLEY EXT 03, MAMELODI EAST, TSHWANE, 0122 Mamelodi Local Long Distance Taxi Association
4) n 6)	ot available	New OL	5) 1 x 15 (Seating) Gazette Number: GPGTSHW914 (17 Jul 2019)
) Proposed List 1.) Minibus taxi		
7.1.	GPTSH(M, LEFT AT H PROCEED KWAMHLA PROCEED RIEBECK TAFELKOI	ALLDTA)2011(1001MY520B5S10170127)FR IANS STRYDJOM ROAD, 0 AND JOIN R573 ROAD, TURN RIGHT AT I ANGA, TURN RIGHT AT MOTETI ROAD PAS 0 RIGHT AT R33 ROAD AND PROCEED PAS STREET, TURN LEFT AT MOTETEMA ROA P, TURN RIGHT AT R759 ROAD PROCEED	onsterloos (Greater Groblersdal Rural) (Destination) - OM DENNEBOOM TAXI RANK VIA TSAMAYA ROAD, TURN MOLOTO ROAD, PROCEED STRAIGHT PAST ST PHILADELPHIA HOSPITAL. TURN LEFT AT R25 ROAD, ST GROBLERSOAL THROUGH JAN VAN D, PROCEED PAST MOTETEMA, PROCEED PAST AND GET INTO MONSERLUS TAXI RANK, OM TAXI RANK USING THE SAME ROUTE.
7.1.	GPTSH(M, FROM MA INTO BAV SHOPPING WONDERI LEFT INTO	IAANSPOORT WEG, PROCEED INTÓ ZAM G COMPLEX OFFLOADING, PROCEED PA BOOM STATION, OFFLOAD AND TURN LE D BRITS ROAD, PROCEED AND TURN RIG OFFLOAD AND LOAD, RETURN BACK TO	AMELODI TO WONDERPARK N RIGHT INTO HANS STRYDJOM, TURN LEFT BESI DRIVE, PROCEED PASS KOLONADE SS SINOVILLE. OFFLOAD AND PROCEED PASS FT INTO GERITZ MARITZ STREET, PROCEED AND TURN
7.1.	GPTSH(M, Strydom (S load and o (Onbekend Station loa Ethwathwa Rank load On return:f straight to Pamona M proceed in right into D	ALLDTA) 2113(1001KB1000P610195630)Fro Solomon Mahlangu) M10 road load and offloa ffload proceed to Trade Centre Six Fountains 1), proceed pass Silverlakes offload and turn d and offload, turn left into R50 Delmas road a proceed into Esselen street load and offload and offload using the same route back to Ma From Square Mall Taxi Rank turn right into Es Kingsway road and turn right into Pretoria R5 32, proceed straight into R24 and turn right, to Watermeyer off ramp North, proceed straig enneboom Taxi Rank load and offload, proce back using the same route to Daveyton Squa	sselen street straight to the Circle Jan Heald street proceed 1, proceed straight into M44 Bronkhorspruit road and turn left into proceed into R21 to N1 North, proceed into N4 East ramp, ght into Watloo road over Masakhane Bridge into Tsamaya turn turn bed into Tsamaya turn right and proceed to Mahube Maxcity Taxi
	From Squa Kingsway r Pamona ro right into S load and o Denlyn Sat	are Mall Taxi Rank turn right into Esselen stre road and turn right straight to Springs road R bad, proceed into R23 and proceed into R21 t tormvoel road, proceed into baviaanspoort a ffload, proceed into Stormvoel road proceed	et straight to the Circle Jan Heald street proceed straight to 51 turn right into M44 Bronkhorspruit road, turn left into M32 o N1 North, proceed into Stormvoel offramp, proceed and turn nd turn left and proceed turn right into Eastlynn Satelite Taxi rank oad and offload pass Eersterust load and offload, proceed into o Tsamaya road turn right into Denneboom Taxi Rank load and o Mahube Maxcity Taxi Rank.
7.1.	GPTSH(M, proceed tu get back to proceed pa Dealer pro past Masw Napasadi S on the righ Avenue an Nellmapuis into the N4	ALLDTA)2114(1000PR1001Ú900195631)Frc rn left into Hector Peterson Avenue proceed b Hector Peterson Road proceed into Hector I ast Tepanyeko Avenue on the right proceed p ceed past Meetsee – A – Bophelo Primary Sc anganye street proceed past Benjamin Seem Street on the right proceed past the clinic on t t turn left into Hans Strydjom proceed past SI d Vista University Campus on the right proce s on the right proceed past Alwyn street on th Pretoria highway past Gateway industrial pa	URION CBD MAIN TAXI RANK (Destination) - Im Mahube Maxcity Taxi Rank turn left to Hans Strydjom Road to Lusaka at Trafic Circle on Konyane Street offload and load and Peterson Avenue proceed past Kgarara Avenue on the left ick – up at corner at Tshukudu street next to Victory General chool on the right proceed past Benjamin Seema street proceed ha street on the right proceed Shubane Street on the left past he left past Ndwandwa Street on the right past Rev. Smith Street hilovane Street proceed past Mohwelere street / Hintercand ed past Hartherland Landfill Road on the left proceed past e right proceed past Pretoria road (104) proceed and turn right rk on the right proceed to Simon Vermooten drive off- ramp on Vatermeyer street off –ramp on the left proceed past CSIR on the

left and turn left into the (N1) Johannesburg proceed past the King highway bridge proceed past Meiring Nause (M6) off – ramp on the laft proceed past Lynnwood road off- ramp on the left past Garsfontein road bridge (M10) proceed past Rigel Avenue off-ramp on the left proceed past OR Tambo International Airport (21) proceed at (M18) Botha Avenue. From (N1) Johannesburg South proceed on (M18) Botha Avenue and turn right into Alexandra roads proceed past Jean Avenue proceed past Agri company offices on the right offload and load proceed and turn left into john Vooster Drive (M17) proceed past Golf Estate on the left offload and load proceed past Golf Estate on the left offload and load proceed past Golf Estate on the right and proceed past Nellmapius Raod and turn right into South downs Mall drop off and load proceed and back with John Vooster Drive (M17) to the CBD Taxi Rank, Centurion Drop Off. RETURN JOURNEY

Pick- up from the CBD Taxi Rank in Centurion turn right into Lechen Avenue and turn right into South Street past Continental Tyres and Tiger Wheel and tyre and turn right into Heuwel Street proceed and turn left into John Vooster Drive 0(M17) proceed past the Centurion gate Mall and turn left into (N1) Polokwane Highway and proceed in the same route in reverse and drop – off Lusaka at the Traffic Circle on Kenyana street.

7.1.1.5. MAHUBE VALLEY (MAMELODI EAST) (Origin), Akasia (Northern Pretoria) (Destination) -

GPTSH(MALLDTA)2012A1(1000PR1201GG00195633)From Mamelodi East Taxi Rank (Mahube) turn left into Tsamaya Drive proceed at Balebogeng turn right into Cross Street proceed turn left into Ledwaba street proceed turn left into Sibande street proceed turn left into Tsomo Street proceed at the Traffic Circle turn left into Shabangu Street proceed at Maseko temporary allocated Taxi Rank load and turn right into Pitje Street proceed at Traffic Circle turn left into Sekhukhune Street proceed at Traffic Circle turn right into Kubone Street proceed at Traffic Circle turn left into Maphalla Street proceed at Traffic Circle load and turn left into Denneboom Drive proceed turn right at Stormvoel Road proceed turn right Jan Cotzee Street proceed at Spar Shopping Centre offload proceed at Baviaan Road turn right proceed turn left into Zambezi Drive using our original Road to Akasia and back.

- 7.1.1.6. DENNEBOOM STATION MAIN TAXI RANK (Origin), BELLE OMBRE MAIN TAXI RANK (Destination) -GPTSH(MALLDTA)2001(1001MY1001R900056743)FROM DENNEBOOM STATION MAIN TAXI RANK, LOAD, TURN LEFT INTO TSAMAYA ROAD, PROCEED INTO STORMVOEL ROAD, PROCEED TO WATLOO STATION, OFFLOAD AND LOAD, PROCEED TO EERSTERUS STATION, OFFLOAD AND LOAD, PROCEED TO EASTLY SHOPPING CENTER, OFFLOAD AND LOAD, PROCEED AND TURN LEFT INTO C.R SWART AVENUE, PROCEED TO KILNER PARK SHOPPING CENTER, OFFLOAD AND LOAD, PROCEED AND TURN RIGHT INTO SOUTPANSBERG ROAD, OFFLOAD AND LOAD, PROCEED TO QUEENSWOOD SHOPPING CENTER, OFFLOAD AND LOAD, PROCEED TO RIETEN DALE OLD AGE HOSPITAL, OFFLOAD AND LOAD, PROCEED STRAIGHT INTO DOCTOR SAVAGE ROAD, TURN RIGHT INTO BLOED STREET, PROCEED TO BLOED STREET TAXI RANK, OFFLOAD, PROCEED AND TURN RIGHT INTO JERUSALEM STREET, OFFLOAD, TURN RIGHT INTO BOOM STREET, OFFLOAD, PROCEED TO MARABASTAD/BELLE OMBRE MAIN TAXI RANK, OFFLOAD AND LOAD, RETURN BACK USING THE SAME ROUTE.
- 7.1.1.7. DENNEBOOM STATION MAIN TAXI RANK (Origin), MAMELODI DENNEBOOM TAXI RANK (Destination) -GPTSH(MALLDTA)2004(1001MY1001KB00056750)FROM DENNEBOOM TAXI RANK , LOAD AND TURN RIGHT INTO TSAMAYA ROAD , OFFLOAD AND LOAD , PROCEED TO MAHUBE VALLEY , TURN RIGHT INTO BOKAMOSO ROAD , OFFLOAD AND LOAD , PROCEED AND TURN RIGHT INTO HECTOR PETERSON STREET , OFFLOAD AND LOAD , PROCEED AND TURN LEFT INTO TSAMAYA ROAD , OFFLOADN AND LOAD ALONG THE WAY ,AND TURN LEFT INTO DENNEBOOM TAXI RANK , OFFLOAD AND LOAD.

RETURN USING SAME ROUTE

- 7.1.1.8. DENNEBOOM STATION MAIN TAXI RANK (Origin), MAMELODI DENNEBOOM TAXI RANK (Destination) -GPTSH(MALLDTA)2005(1001MY1001KB00056751)FROM DENNEBOOM TAXI RANK TURN RIGHT INTO TSAMAYA ROAD, PROCEED AND TURN RIGHT INTO SHILOVANE STREET, PROCEED AND TURN LEFT INTO HANS STRYDOM STREET, PROCEED AND TURN RIGHT INTO HECTOR PETERSON, PROCEED AND PASS PHASE 5 SECTION, PROCEED TO SECTION 11, OFFLOAD AND LOAD, PROCEED TO SECTION EXTENTION 22, OFFLOAD AND LOAD AFTER TRAFFIC CIRCLE MAKE A U-TURN INTO HECTOR PETERSON AND RETURN USING THE SAME ROUTE.
- 7.1.1.9. DENNEBOOM STATION MAIN TAXI RANK (Origin), BELLE OMBRE MAIN TAXI RANK (Destination) -GPTSH(MALLDTA)2001.A1(1001MY1001R900056746)FROM DENNEBOOM STATION MAIN TAXI RANK, LOAD, TURN LEFT INTO TSAMAYA ROAD, PROCEED INTO STORMVOEL ROAD, PROCEED TO WATLOO STATION, OFFLOAD AND LOAD, PROCEED TO EERSTERUS STATION, OFFLOAD AND LOAD, PROCEED TO EASTLY SHOPPING CENTER, OFFLOAD AND LOAD, PROCEED AND TURN LEFT INTO C.R SWART AVENUE, PROCEED INTO MICHEAL BRINK STREET, PROCEED TO VILLERIA, DROP OFF AN DLOAD, PROCEED TO GEZINA, DROP OFF AND LOAD, PROCEED AND TURN LEFT INTO HF VERWOERD 9TH AVENUE, DROP OFF AND LOAD, TURN RIGHT INTO DOCTOR SAVAGE ROAD, PROCEED TO HF VERWOERD HOSPITAL, DROP OFF AND LOAD, PROCEED AND TURN RIGHT INTO BLOED STREET, PROCEED TO PRINSLOO TAXI RANK, OFFLOA, PROCEED AND TURN RIGHT INTO JERUSALEM STREET, PROCEED AND TURN RIGHT INTO BOOM STREET, OFFLOAD, PROCEED TO MARABASTAD/BELLE OMBRE MAIN TAXI RANK, OFFLOAD AND LOAD,

RETURN ROUTE:

FROM MARABASTAD/BELLE OMBRE MAIN TAXI RANK, LOAD, TURN LEFT INTO BOOM STREET, TURN LEFT INTO VOORTEKKER ROAD, PROCEED AND TURN RIGHT INTO FREDERIKA STREET, OFFLOAD AND LOAD, TURN RIGHT INTO FRATES STRET, PROCEED AND TURN LEFT INTO MICHAEL BRINK STREET, OFFLOAD AND LOAD,...CONTINUE USING SAME ROUTE AS TAKEN WHEN COMING TO BELLE OMBRE, ALL THE WAY BACK TO DENNEBOOM STATIO MAIN TAXI RANK.

7.1.1.1 DENNEBOOM STATION MAIN TAXI RANK (Origin), Pretorius & Van Der Waldt (Pretorius & Van Der Waldt) (Destination) - GPTSH(MALLDTA)2002(1001MY1000L800056748)FROM DENNEBOOM STATION MAIN TAXI RANK, LOAD, TURN LEFT INTO MASAKHANE ROAD, PROCEED STRAIGHT INTO WATLOO ROAD, TURN RIGHT INTO PRETORIA STREET, PROCEED TO SILVERTON, OFFLOAD AND LOAD, PROCEED STRAIGHT INTO CHURCH STREET, OFFLOAD AND LOAD, PROCEED AND TURN RIGHT INTO VAN DER WALT STREET, OFFLOAD AND LOAD.

RETURN ROUTE:

FROM PRETORIA VAN DER WALT STREET INFORMAL TAXI, LOAD, TURN RIGHT INTO BOOM STREET, TURN RIGHT INTO PRINSLOO STREET, PROCEED AND TURN LEFT INTO CHURCH STREET,...PROCEED USING THE SAME ROUTE BACK TO DENNEBOOM STATION MAIN TAXI RANK.

7.1.1.1 DENNEBOOM STATION MAIN TAXI RANK (Origin), MAMELODI DENNEBOOM TAXI RANK (Destination) -GPTSH(MALLDTA)2003(1001MY1001KB00056749)FROM DENNEBOOM TAXI RANK LOAD AND PROCEED AND TURN RIGHT INTO TSAMAYA, PROCEED AND TURN RIGHT INTO BUFFERZONE SECTION, OFFLOAD AND LOAD, PROCEED TO IKAGENG SECTION, OFFLOAD AND LOAD, PROCEED TO EXTENTION 6, OFFLOAD AND LOAD ALL THE WAY, PROCEED TO EXTENTION 5, OFFLOAD AND LOAD.

RETURN ROUTE, FROM EXTENTION 5 TO DENNEBOOOM, FROM EXTENTION FIVE LOAD, RETURN USING THE SAME ROUTE, LOADING AND OFFLOADNG ALL THE WAY.

7.1.1.1 DENNEBOOM STATION MAIN TAXI RANK (Origin), MACHIDING MAIN TAXI RANK* (Destination) -GPTSH(MALLDTA)2006.INP(1001MY10021Q00056755)FROM DENNEBOOM STATION MAIN TAXI RANK, LOAD, TURN RIGHT INTO TSAMAYA ROAD, TURN LEFT INTO HANS STRYDOM ROAD, PROCEED STRAIGHT INTO R573, PROCEED AND TURN RIGHT INTO MOLOTO ROAD, PROCEED AND PASS KWA MHLANGA, PROCEED AND TURN RIGHT INTO DENILTON TAXI RANK, OFFLOAD ONLY, PROCEED AND TURN RIGHT INTO MOLOTO ROAD, PROCEED AND TURN LEFT INTO MACHIDING ROAD, PROCEED AND TURN RIGHT INTO MOLOTO ROAD, PROCEED AND TURN LEFT INTO MACHIDING ROAD, PROCEED AND TURN RIGHT INTO MACHIDING MAIN TAXI RANK, OFFLOAD AND LOAD.

RETURN BACK USING SAME ROUTE:

7.1.1.1 DENNEBOOM STATION MAIN TAXI RANK (Origin), KWANDEBELE – KWA MHLANGA MAIN TAXI RANK* (Destination) - GPTSH(MALLDTA)2007.INP(1001MY10021R00056758)FROM DENNEBOOM STATION MAIN TAXI RANK, LOAD, TURN RIGHT INTO TSAMAYA ROAD, PROCEED AND TURN LEFT INTO HANS STRYDOM ROAD, PROCEED STRAIGHT R573, PROCEED AND TURN RIGHT INTO MOLOTO ROAD, PROCEED AND TURN LEFT INTO KWA MHLANGA TAXI RANK, OFFLOAD AND LOAD.

RETURN BACK USING SAME ROUTE.

7.1.1.1 DENNEBOOM STATION MAIN TAXI RANK (Origin), FALBANK MAIN TAXI RANK* (Destination) -GPTSH(MALLDTA)2008.INP(1001MY10021S00056759)FROM DENNEBOOM STATION MAIN TAXI RANK, LOAD, TURN RIGHT INTO TSAMAYA ROAD, PROCEED AND TURN LEFT INTO HANS STRYDOM STREET, PROCEED STRAIGHT INTO R573, PROCEED AND TURN RIGHT INTO MOLOTO ROAD, PROCEED TO MOLOTO VILLAGE, OFFLOAD, PROCEED AND TURN INTO R568, PROCEED AND TURN LEFT INTO VALBANK ROAD, PROCEED AND TURN RIGHT INTO VALBANK MAIN TAXI RANK. OFFLOAD AND LOAD.

RETURN BACK USING SAME ROUTE

7.1.1.1 DENNEBOOM STATION MAIN TAXI RANK (Origin), BRONKHORSPRUIT MAIN TAXI RANK (Destination) -GPTSH(MALLDTA)2010.INP(1001MY10020800056761)FROM DENNEBOOM STATION MAIN TAXI RANK, LOAD, TURN LEFT INTO MASAKHANE ROAD, PROCEED STRAIGHT INTO WATLOO ROAD, TURN LEFT INTO CHURCH STREET, PROCEED SILVERTON, PROCEED INTO PRETORIA STREET, LOAD, PROCEED AND TURN LEFT INTO KRUGER STREET, PROCEED AND TURN RIGHT INTO BRONKHOSPRUIT MAIN TAXI RANK, OFFLAOD AND LOAD,

RETURN USING THE SAME ROUTE.

7.1.1.1 DENNEBOOM STATION MAIN TAXI RANK (Origin), CENTURION CBD MAIN TAXI RANK (Destination) -GPTSH(MALLDTA)2117(1001MY1001U900195637)From DenneboomTaxi rank turn left into Tsamaya Road proceed at Masakhane Bridge ¡V turn left into Watloo road proceed and join Watermeyer road, turn right into N4 highway proceed and turn left into N1 Johannesburg highway ¡V proceed until John Vorster Drive offramp ¡V proceed until Lenchen Avenue North ¡V turn right and turn left into Centurion Taxi Rank and return (Back to Denneboom) turn into South street and turn left into Hendrick Verwoed (R25)street change into John Vorster drive Witbank and proceed / turn left into Watermeyer road ¡V change into Watloo road and turn left into Zasm road into Denneboom Taxi Rank. fæ ALTENATIVE ROAD FROM DENNEBOOM TO CENTURION TAXI RANK

From Denneboom Taxi rank turn left to Tsamaya road, proceed straight to Sternvoort Road ¡V turn left into Petrolium road, proceed, turn right to Watloo Road, turn left into Pretoria Road proceed and turn right into Hans Strydjom road ¡V proceed straight and join Delmas road join Littleton road ¡V turn right into Centurion Taxi rank ¡V offload and load turn right into Botha street, again go back to Denneboom Taxi Rank in Mamelodi using the same route.

Turn left into Botha Ave, proceed turn right into M10, left into Sunderland Ridge, proceed to M10 Garsfontein, proceed pass R21, proceed pass M29 proceed pass M57, proceed pass M50 Delmas Road, proceed pass M33 into Lynwood Ridge, proceed pass M30 into Menlyn proceed pass Gildah Street proceed pass S. T. Barnard Road proceed pass M11 Atterbury Road proceed pass M6 Onbekend Road, proceed pass Silverlake, proceed to Circle pass over N4 Witbank Highway turn into Pretoria Road, proceed turn left into Simon Vermoeten Road ¡V proceed into Watlooo Road and turn into right into Tsamaya Road into Denneboom Taxi Rank.

7.1.1.1 Eerste Fabrieke (Eerste Fabrieke Station) (Origin), NELLMAPIUS MAIN TAXI RANK (Destination) -GPTSH(MALLDTA)2116(1000PP1001Q900195635)EERSTE FABRIEKE TAXI RANK TO LUSAKA VIA NELLMAPUIS From Eerste Fabrieke Taxi rank proceed turn left into Alwyn Street load and offload proceed into Traffic circle load and offload turn left into Hanstrydom road load and offload proceed turn right into Hatherley road load and offload proceed into Hatherley Cemetry and surrounding sections (Areas) load and offload turn and return back to Hanstrydom turn right proceed load and offload proceed turn right into Mohwelere Street load and offload proceed turn right to Hanstrydom proceed load and offload into Mahube Valley Maxcity proceed to StoffelPark load and offload return using the same route to Eerste Fabrieke Station.

7.1.1.1 DENNEBOOM/MAMELODI EAST TAXI RANK (Origin), DENNEBOOM/MAMELODI MAIN TAXI RANK (Destination) -GPTSH(MALLDTA)2115(1001QA1001P900195634)Dennboom into Tsamaya road and turn left and proceed into Stormvoel road proceed and pass Eersterus load and offload and proceed straight to East Lynn load and offload and proceed into Traffic Circle turn right into Fry Street proceed and turn left into Benswart Street proceed into Cordonia street offload and load proceed into Waverley Mall load and offload turn left into Heritzog proceed into Frates road and turn left load and offload proceed into Benswart Street turn right load and offload proceed into Voortrekker road load and offload proceed into Lavender road pass Wonderboom Junction load and offload proceed into Fred Nicholson Street load and offload proceed pass Eugen Marais Hospital load and offload proceed cross Voortrekker road load and offload turn right into Hendrick Verwoed Drive proceed and turn left into Benswart road load and offload and offload turn right into Hendrick Verwoed Drive proceed and turn left into Benswart road load and offload proceed into June Into Hendrick Verwoed Drive proceed and turn left into Benswart road load and offload proceed into June Into Hendrick Verwoed Drive proceed and turn left into Benswart road load and offload proceed into Into Hendrick Verwoed Drive proceed and turn left into Benswart road load and offload proceed into June Internet Into Stormvoel road load and offload proceed pass EastLynn load and offload pass Eersterus load and offload proceed into Denneboom.

3) 10515 RETHABILE, MAMELODI EAST, PRETORIA,

Gazette Number: GPGTSHW914 (17 Jul 2019)

0122 Mamelodi Local Long Distance Taxi Association

1) AOGPGP0127397 2) KK MSIZA 6906245507084

- 4) not available New OL
- 6)

1

7.1.) Proposed List of Routes

7.1.1.) Minibus taxi-type service

7.1.1.1. DENNEBOOM STATION MAIN TAXI RANK (Origin), BRONKHORSPRUIT MAIN TAXI RANK (Destination) -GPTSH(MALLDTA)2010.INP(1001MY10020800056761)FROM DENNEBOOM STATION MAIN TAXI RANK, LOAD, TURN LEFT INTO MASAKHANE ROAD, PROCEED STRAIGHT INTO WATLOO ROAD, TURN LEFT INTO CHURCH STREET, PROCEED SILVERTON, PROCEED INTO PRETORIA STREET, LOAD, PROCEED AND TURN LEFT INTO KRUGER STREET, PROCEED AND TURN RIGHT INTO BRONKHOSPRUIT MAIN TAXI RANK, OFFLAOD AND LOAD,

5) 1 x 15 (Seating)

RETURN USING THE SAME ROUTE.

7.1.1.2. DENNEBOOM STATION MAIN TAXI RANK (Origin), KWANDEBELE – KWA MHLANGA MAIN TAXI RANK* (Destination) - GPTSH(MALLDTA)2007.INP(1001MY10021R00056758)FROM DENNEBOOM STATION MAIN TAXI RANK, LOAD, TURN RIGHT INTO TSAMAYA ROAD, PROCEED AND TURN LEFT INTO HANS STRYDOM ROAD, PROCEED STRAIGHT R573, PROCEED AND TURN RIGHT INTO MOLOTO ROAD, PROCEED AND TURN LEFT INTO KWA MHLANGA TAXI RANK, OFFLOAD AND LOAD.

RETURN BACK USING SAME ROUTE.

7.1.1.3. DENNEBOOM STATION MAIN TAXI RANK (Origin), FALBANK MAIN TAXI RANK* (Destination) -GPTSH(MALLDTA)2008.INP(1001MY10021S00056759)FROM DENNEBOOM STATION MAIN TAXI RANK, LOAD, TURN RIGHT INTO TSAMAYA ROAD, PROCEED AND TURN LEFT INTO HANS STRYDOM STREET, PROCEED STRAIGHT INTO R573, PROCEED AND TURN RIGHT INTO MOLOTO ROAD, PROCEED TO MOLOTO VILLAGE, OFFLOAD, PROCEED AND TURN INTO R568, PROCEED AND TURN LEFT INTO VALBANK ROAD, PROCEED AND TURN RIGHT INTO VALBANK MAIN TAXI RANK. OFFLOAD AND LOAD.

RETURN BACK USING SAME ROUTE

7.1.1.4. DENNEBOOM STATION MAIN TAXI RANK (Origin), Pretorius & Van Der Waldt (Pretorius & Van Der Waldt) (Destination) - GPTSH(MALLDTA)2002(1001MY1000L800056748)FROM DENNEBOOM STATION MAIN TAXI RANK, LOAD, TURN LEFT INTO MASAKHANE ROAD, PROCEED STRAIGHT INTO WATLOO ROAD, TURN RIGHT INTO PRETORIA STREET, PROCEED TO SILVERTON, OFFLOAD AND LOAD, PROCEED STRAIGHT INTO CHURCH STREET, OFFLOAD AND LOAD, PROCEED AND TURN RIGHT INTO VAN DER WALT STREET, OFFLOAD AND LOAD.

RETURN ROUTE:

FROM PRETORIA VAN DER WALT STREET INFORMAL TAXI, LOAD, TURN RIGHT INTO BOOM STREET, TURN RIGHT INTO PRINSLOO STREET, PROCEED AND TURN LEFT INTO CHURCH STREET,...PROCEED USING THE SAME ROUTE BACK TO DENNEBOOM STATION MAIN TAXI RANK.

7.1.1.5. DENNEBOOM STATION MAIN TAXI RANK (Origin), BELLE OMBRE MAIN TAXI RANK (Destination) -GPTSH(MALLDTA)2001.A1(1001MY1001R900056746)FROM DENNEBOOM STATION MAIN TAXI RANK, LOAD, TURN LEFT INTO TSAMAYA ROAD, PROCEED INTO STORMVOEL ROAD, PROCEED TO WATLOO STATION, OFFLOAD AND LOAD, PROCEED TO EERSTERUS STATION, OFFLOAD AND LOAD, PROCEED TO EASTLY SHOPPING CENTER, OFFLOAD AND LOAD, PROCEED AND TURN LEFT INTO C.R SWART AVENUE, PROCEED INTO MICHEAL BRINK STREET, PROCEED TO VILLERIA, DROP OFF AN DLOAD, PROCEED TO GEZINA, DROP OFF AND LOAD, PROCEED AND TURN LEFT INTO HF VERWOERD 9TH AVENUE, DROP OFF AND LOAD, TURN RIGHT INTO DOCTOR SAVAGE ROAD, PROCEED TO HF VERWOERD HOSPITAL, DROP OFF AND LOAD, PROCEED AND TURN RIGHT INTO BLOED STREET, PROCEED TO PRINSLOO TAXI RANK, OFFLOA, PROCEED AND TURN RIGHT INTO JERUSALEM STREET, PROCEED AND TURN RIGHT INTO BOOM STREET, OFFLOAD, PROCEED TO MARABASTAD/BELLE OMBRE MAIN TAXI RANK, OFFLOAD AND LOAD,

RETURN ROUTE:

FROM MARABASTAD/BELLE OMBRE MAIN TAXI RANK, LOAD, TURN LEFT INTO BOOM STREET, TURN LEFT INTO VOORTEKKER ROAD, PROCEED AND TURN RIGHT INTO FREDERIKA STREET, OFFLOAD AND LOAD, TURN RIGHT INTO FRATES STRET, PROCEED AND TURN LEFT INTO MICHAEL BRINK STREET, OFFLOAD AND LOAD,...CONTINUE USING SAME ROUTE AS TAKEN WHEN COMING TO BELLE OMBRE, ALL THE WAY BACK TO DENNEBOOM STATIO MAIN TAXI RANK.

7.1.1.6. DENNEBOOM STATION MAIN TAXI RANK (Origin), MAMELODI DENNEBOOM TAXI RANK (Destination) -GPTSH(MALLDTA)2003(1001MY1001KB00056749)FROM DENNEBOOM TAXI RANK LOAD AND PROCEED AND TURN RIGHT INTO TSAMAYA, PROCEED AND TURN RIGHT INTO BUFFERZONE SECTION, OFFLOAD AND LOAD, PROCEED TO IKAGENG SECTION, OFFLOAD AND LOAD, PROCEED TO EXTENTION 6, OFFLOAD AND LOAD ALL THE WAY, PROCEED TO EXTENTION 5, OFFLOAD AND LOAD.

RETURN ROUTE, FROM EXTENTION 5 TO DENNEBOOOM, FROM EXTENTION FIVE LOAD, RETURN USING THE SAME ROUTE, LOADING AND OFFLOADNG ALL THE WAY.

7.1.1.7. DENNEBOOM STATION MAIN TAXI RANK (Origin), MAMELODI DENNEBOOM TAXI RANK (Destination) -GPTSH(MALLDTA)2004(1001MY1001KB00056750)FROM DENNEBOOM TAXI RANK, LOAD AND TURN RIGHT INTO TSAMAYA ROAD, OFFLOAD AND LOAD, PROCEED TO MAHUBE VALLEY, TURN RIGHT INTO BOKAMOSO ROAD, OFFLOAD AND LOAD, PROCEED AND TURN RIGHT INTO HECTOR PETERSON STREET, OFFLOAD AND LOAD, PROCEED AND TURN LEFT INTO TSAMAYA ROAD, OFFLOADN AND LOAD ALONG THE WAY, AND TURN LEFT INTO DENNEBOOM TAXI RANK, OFFLOAD AND LOAD.

RETURN USING SAME ROUTE

7.1.1.8. DENNEBOOM STATION MAIN TAXI RANK (Origin), MAMELODI DENNEBOOM TAXI RANK (Destination) -GPTSH(MALLDTA)2005(1001MY1001KB00056751)FROM DENNEBOOM TAXI RANK TURN RIGHT INTO TSAMAYA ROAD, PROCEED AND TURN RIGHT INTO SHILOVANE STREET, PROCEED AND TURN LEFT INTO HANS STRYDOM STREET, PROCEED AND TURN RIGHT INTO HECTOR PETERSON, PROCEED AND PASS PHASE 5 SECTION, PROCEED TO SECTION 11, OFFLOAD AND LOAD, PROCEED TO SECTION EXTENTION 22, OFFLOAD AND LOAD AFTER TRAFFIC CIRCLE

MAKE A U-TURN INTO HECTOR PETERSON AND RETURN USING THE SAME ROUTE.

7.1.1.9. DENNEBOOM STATION MAIN TAXI RANK (Origin), MACHIDING MAIN TAXI RANK* (Destination) -GPTSH(MALLDTA)2006.INP(1001MY10021Q00056755)FROM DENNEBOOM STATION MAIN TAXI RANK, LOAD, TURN RIGHT INTO TSAMAYA ROAD, TURN LEFT INTO HANS STRYDOM ROAD, PROCEED STRAIGHT INTO R573, PROCEED AND TURN RIGHT INTO MOLOTO ROAD, PROCEED AND PASS KWA MHLANGA, PROCEED AND TURN RIGHT INTO DENILTON TAXI RANK, OFFLOAD ONLY, PROCEED AND TURN RIGHT INTO MOLOTO ROAD, PROCEED AND TURN LEFT INTO MACHIDING ROAD, PROCEED AND TURN RIGHT INTO MOLOTO ROAD, RIGHT INTO DENILTON TAXI RANK, OFFLOAD ONLY, PROCEED AND TURN RIGHT INTO MACHIDING MAIN TAXI RANK, OFFLOAD AND LOAD.

RETURN BACK USING SAME ROUTE:

- 7.1.1.1 DENNEBOOM STATION MAIN TAXI RANK (Origin), BELLE OMBRE MAIN TAXI RANK (Destination) -GPTSH(MALLDTA)2001(1001MY1001R900056743)FROM DENNEBOOM STATION MAIN TAXI RANK, LOAD, TURN LEFT INTO TSAMAYA ROAD, PROCEED INTO STORMVOEL ROAD, PROCEED TO WATLOO STATION, OFFLOAD AND LOAD, PROCEED TO EERSTERUS STATION, OFFLOAD AND LOAD, PROCEED TO EASTLY SHOPPING CENTER, OFFLOAD AND LOAD, PROCEED AND TURN LEFT INTO C.R SWART AVENUE, PROCEED TO KILNER PARK SHOPPING CENTER, OFFLOAD AND LOAD, PROCEED AND TURN RIGHT INTO SOUTPANSBERG ROAD, OFFLOAD AND LOAD, PROCEED TO QUEENSWOOD SHOPPING CENTER, OFFLOAD AND LOAD, PROCEED TO RIETEN DALE OLD AGE HOSPITAL, OFFLOAD AND LOAD, PROCEED STRAIGHT INTO DOCTOR SAVAGE ROAD, TURN RIGHT INTO BLOED STREET, OFFLOAD, TURN RIGHT INTO DOCTOR SAVAGE ROAD, RIGHT INTO JERUSALEM STREET, OFFLOAD, TURN RIGHT INTO BOOM STREET, OFFLOAD, PROCEED TO MARABASTAD/BELLE OMBRE MAIN TAXI RANK, OFFLOAD AND LOAD, RETURN BACK USING THE SAME ROUTE.
- 7.1.1.1 MAHUBE VALLEY (MAMELODI EAST) (Origin), Akasia (Northern Pretoria) (Destination) -GPTSH(MALLDTA)2012A1(1000PR1201GG00195633)From Mamelodi East Taxi Rank (Mahube) turn left into Tsamaya Drive proceed at Balebogeng turn right into Cross Street proceed turn left into Ledwaba street proceed turn left into Sibande street proceed turn left into Tsomo Street proceed at the Traffic Circle turn left into Shabangu Street proceed at Maseko temporary allocated Taxi Rank load and turn right into Pitje Street proceed at Traffic Circle turn left into Sekhukhune Street proceed at Traffic Circle turn right into Kubone Street proceed at Traffic Circle turn left into Maphalla Street proceed at Traffic Circle load and turn left into Denneboom Drive proceed turn right at Stormvoel Road proceed turn right Jan Cotzee Street proceed at Spar Shopping Centre offload proceed at Baviaan Road turn right proceed turn left into Zambezi Drive using our original Road to Akasia and back.
- 7.1.1.1 DENNEBOOM/MAMELODI EAST TAXI RANK (Origin), DENNEBOOM\MAMELODI MAIN TAXI RANK (Destination) -GPTSH(MALLDTA)2115(1001QA1001P900195634)Dennboom into Tsamaya road and turn left and proceed into Stormvoel road proceed and pass Eersterus load and offload and proceed straight to East Lynn load and offload and proceed into Traffic Circle turn right into Fry Street proceed and turn left into Benswart Street proceed into Cordonia street offload and load proceed into Waverley Mall load and offload turn left into Heritzog proceed into Frates road and turn left load and offload proceed into Benswart Street turn right load and offload proceed into Voortrekker road load and offload proceed into Lavender road pass Wonderboom Junction load and offload proceed into D. F. Malan Drive proceed into Mayville mall load and offload using Van Rensberg road turn right Mansfield Ave proceed into Fred Nicholson Street load and offload proceed pass Eugen Marais Hospital load and offload proceed cross Voortrekker road load and offload turn right into Hendrick Verwoed Drive proceed and turn left into Benswart road load and offload proceed and turn left into Stormvoel road load and offload proceed pass EastLynn load and offload pass Eersterus load and offload proceed into Denneboom.
- 7.1.1.1 Eerste Fabrieke (Eerste Fabrieke Station) (Origin), NELLMAPIUS MAIN TAXI RANK (Destination) -GPTSH(MALLDTA)2116(1000PP1001Q900195635)EERSTE FABRIEKE TAXI RANK TO LUSAKA VIA NELLMAPUIS From Eerste Fabrieke Taxi rank proceed turn left into Alwyn Street load and offload proceed into Traffic circle load and offload turn left into Hanstrydom road load and offload proceed turn right into Hatherley road load and offload proceed into Hatherley Cemetry and surrounding sections (Areas) load and offload turn and return back to Hanstrydom turn right proceed load and offload proceed turn right into Mohwelere Street load and offload proceed turn right to Hanstrydom proceed load and offload into Mahube Valley Maxcity proceed to StoffelPark load and offload return using the same route to Eerste Fabrieke Station.
- 7.1.1.1 DENNEBOOM STATION MAIN TAXI RANK (Origin), CENTURION CBD MAIN TAXI RANK (Destination) -GPTSH(MALLDTA)2117(1001MY1001U900195637)From DenneboomTaxi rank turn left into Tsamaya Road proceed at Masakhane Bridge ¡V turn left into Watloo road proceed and join Watermeyer road, turn right into N4 highway proceed and turn left into N1 Johannesburg highway ¡V proceed until John Vorster Drive offramp ¡V proceed until Lenchen Avenue North ¡V turn right and turn left into Centurion Taxi Rank and return (Back to Denneboom) turn into South street and turn left into Hendrick Verwoed (R25)street change into John Vorster drive Witbank and proceed / turn left into Watermeyer road ¡V change into Watloo road and turn left into Zasm road into Denneboom Taxi Rank.

fæ ALTENATIVE ROAD FROM DENNEBOOM TO CENTURION TAXI RANK

From Denneboom Taxi rank turn left to Tsamaya road, proceed straight to Sternvoort Road _iV turn left into Petrolium road, proceed, turn right to Watloo Road, turn left into Pretoria Road proceed and turn right into Hans Strydjom road _iV proceed straight and join Delmas road join Littleton road _iV turn right into Centurion Taxi rank _iV offload and load turn right into Botha street, again go back to Denneboom Taxi Rank in Mamelodi using the same route. fæ ALTENATIVE ROAD FROM CENTURION TO DENNEBOOM TAXI RANK

fæ ALTENATIVE ROAD FROM CENTURION TO DENNEBOOM TAXI RANK Turn left into Botha Ave, proceed turn right into M10, left into Sunderland Ridge, proceed to M10 Garsfontein, proceed pass R21, proceed pass M29 proceed pass M57, proceed pass M50 Delmas Road, proceed pass M33 into Lynwood Ridge, proceed pass M30 into Menlyn proceed pass Gildah Street proceed pass S. T. Barnard Road proceed pass M11 Atterbury Road proceed pass M6 Onbekend Road, proceed pass Silverlake, proceed to Circle pass over N4 Witbank Highway turn into Pretoria Road, proceed turn left into Simon Vermoeten Road ¡V proceed into Watlooo Road and turn into right into Tsamaya Road into Denneboom Taxi Rank.

- 7.1.1.1 DENNEBOOM STATION MAIN TAXI RANK (Origin), Monsterloos (Greater Groblersdal Rural) (Destination) -GPTSH(MALLDTA)2011(1001MY520B5S10170127)FROM DENNEBOOM TAXI RANK VIA TSAMAYA ROAD, TURN LEFT AT HANS STRYDJOM ROAD,
 PROCEED AND JOIN R573 ROAD, TURN RIGHT AT MOLOTO ROAD, PROCEED STRAIGHT PAST KWAMHLANGA, TURN RIGHT AT MOTETI ROAD PAST PHILADELPHIA HOSPITAL. TURN LEFT AT R25 ROAD, PROCEED RIGHT AT R33 ROAD AND PROCEED PAST GROBLERSOAL THROUGH JAN VAN RIEBECK STREET, TURN LEFT AT MOTETEMA ROAD, PROCEED PAST MOTETEMA, PROCEED PAST TAFELKOP, TURN RIGHT AT R759 ROAD PROCEED AND GET INTO MONSERLUS TAXI RANK, OFFLOAD AND LOAD RETURN BACK TO DENNEBOOM TAXI RANK USING THE SAME ROUTE.
- 7.1.1.1 MAMELODI DENNEBOOM TAXI RANK (Origin), Akasia (Northern Pretoria) (Destination) -GPTSH(MALLDTA)2012(1001KB1201GG00170129)MAMELODI TO WONDERPARK FROM MAMELODI EAST TAXI RANK(MAHUBE) TURN RIGHT INTO HANS STRYDJOM, TURN LEFT INTO BAVIAANSPOORT WEG, PROCEED INTO ZAMBESI DRIVE, PROCEED PASS KOLONADE SHOPPING COMPLEX OFFLOADING, PROCEED PASS SINOVILLE. OFFLOAD AND PROCEED PASS WONDERBOOM STATION, OFFLOAD AND TURN LEFT INTO GERITZ MARITZ STREET, PROCEED AND TURN LEFT INTO BRITS ROAD, PROCEED AND TURN RIGHT INTO WONDERPARK SHOPPING CENTRE. OFFLOAD AND LOAD, RETURN BACK TO MAMELODI EAST (MAHUBE) TAXI RANK USING THE SAME ROUTE.

7.1.1.1 MAMELODI DENNEBOOM TAXI RANK (Origin), Daveyton Square (Daveyton Square) (Destination) -GPTSH(MALLDTA) 2113(1001KB1000P610195630)From Mahube Maxcity Taxi Rank turn left into M8 proceed to Hans Strydom (Solomon Mahlangu) M10 road load and offload, pass Vista University load and offload proceed to Nellmaphius load and offload proceed to Trade Centre Six Fountains load and offload , proceed turn left into Graham road M6 (Onbekend), proceed pass Silverlakes offload and turn into R25 load and offload , proceed pass Wellbekend Police Station load and offload, turn left into R50 Delmas road proceed and turn right into Hollfontein road proceed into Ethwathwa proceed into Esselen street load and offload, proceed into the Circle turn left and proceed into SquareTaxi Rank load and offload using the same route back to Mamelodi Maxcity Taxi Rank. On return:From Square Mall Taxi Rank turn right into Esselen street straight to the Circle Jan Heald street proceed straight to Kingsway road and turn right into Pretoria R51, proceed straight into M44 Bronkhorspruit road and turn left into

straight to Kingsway road and turn right into Pretoria R51, proceed straight into M44 Bronkhorspruit road and turn left into Pamona M32, proceed straight into R24 and turn right, proceed into R21 to N1 North, proceed into N4 East ramp, proceed into Watermeyer off ramp North, proceed straight into Watloo road over Masakhane Bridge into Tsamaya turn right into Denneboom Taxi Rank load and offload, proceed into Tsamaya turn right and proceed to Mahube Maxcity Taxi Rank, turn back using the same route to Daveyton Square Taxi Rank.

From Square Mall Taxi Rank turn right into Esselen street straight to the Circle Jan Heald street proceed straight to Kingsway road and turn right straight to Springs road R51 turn right into M44 Bronkhorspruit road, turn left into M32 Pamona road, proceed into R23 and proceed into R21 to N1 North, proceed into Stormvoel offramp, proceed and turn right into Stormvoel road, proceed into baviaanspoort and turn left and proceed turn right into Eastlynn Satelite Taxi rank load and offload, proceed into Stormvoel road proceed load and offload pass Eersterust load and offload, proceed into Denlyn Satelite Taxi Rank load and offload, proceed into Tsamaya road turn right into Denneboom Taxi Rank load and offload, proceed to Mahube Maxcity Taxi Rank.

7.1.1.1 MAHUBE VALLEY (MAMELODI EAST) (Origin), CENTURION CBD MAIN TAXI RANK (Destination) -GPTSH(MALLDTA)2114(1000PR1001U900195631)From Mahube Maxcity Taxi Rank turn left to Hans Strydjom Road proceed turn left into Hector Peterson Avenue proceed to Lusaka at Trafic Circle on Konyane Street offload and load and get back to Hector Peterson Road proceed into Hector Peterson Avenue proceed past Kgarara Avenue on the left proceed past Tepanyeko Avenue on the right proceed pick – up at corner at Tshukudu street next to Victory General Dealer proceed past Meetsee – A – Bophelo Primary School on the right proceed past Benjamin Seema street proceed past Maswanganye street proceed past Benjamin Seema street on the right proceed Shubane Street on the left past Napasadi Street on the right proceed past the clinic on the left past Ndwandwa Street on the right past Rev. Smith Street on the right turn left into Hans Strydjom proceed past Shilovane Street proceed past Mohwelere street / Hintercand Avenue and Vista University Campus on the right proceed past Hartherland Landfill Road on the left proceed past Nellmapuis on the right proceed past Alwyn street on the right proceed to Simon Vermooten drive off- ramp on the left past Rousseau road off – ramp on the left past Watermeyer street off –ramp on the left proceed past CSIR on the left and turn left into the (N1) Johannesburg proceed past the King highway bridge proceed past Meiring Nause (M6) off 114 – ramp on the laft proceed past Lynnwood road off- ramp on the left past Garsfontein road bridge (M10) proceed past Rigel Avenue off-ramp on the left proceed past OR Tambo International Airport (21) proceed at (M18) Botha Avenue. From (N1) Johannesburg South proceed on (M18) Botha Avenue and turn right into Alexandra roads proceed past Jean Avenue proceed past Agri company offices on the right offload and load proceed and turn left into john Vooster Drive (M17) proceed past the engine garage on the right proceed past the highveld Spar shopping centre on the right offload and load proceed past Golf Estate on the left offload and load proceed past Golf Estate on the left offload and load past Damelin College on the right on the right and proceed past Nellmapius Raod and turn right into South downs Mall drop off and load proceed and back with John Vooster Drive (M17) to the CBD Taxi Rank, Centurion Drop Off. RETURN JOURNEY

Pick- up from the CBD Taxi Rank in Centurion turn right into Lechen Avenue and turn right into South Street past Continental Tyres and Tiger Wheel and tyre and turn right into Heuwel Street proceed and turn left into John Vooster Drive 0(M17) proceed past the Centurion gate Mall and turn left into (N1) Polokwane Highway and proceed in the same route in reverse and drop – off Lusaka at the Traffic Circle on Kenyana street.

1) AOGPGP0127397 8	2) TEISHI DERRICK MAKUWA 8912215657089	3) 3420 X3, ZITHOBENI MOTHIBE DRIVE, TSHWANE, 1021 GREATER BRONKHORSTSPRUIT TAXI
		ASSOCIATION
not available	New OL	5) 1 x 15 (Seating)
6)		Gazette Number: GPGTSHW914 (17 Jul 2019)

7.1.) Proposed List of Routes

7.1.1.) Minibus taxi-type service

7.1.1.1. RETHABISENG MAIN TAXI RANK (Origin), BRONKHORSPRUIT MAIN TAXI RANK (Destination) -GPTSH(GBTA)0103(10020910020800056564)FROM RETHABISENG MAIN TAXI RANK, LOAD, TURN LEFT JOIN R568 DROP OFF AND LOAD,PROCEED STRAIGHT,TURN LEFT JOIN R104,DROP OFF AND LOAD,PROCEED STRAIGHT INTO CATHY STREET,DROP OFF AND LOAD TURN LEFT INTO DELAREY STREET,DROP OFF AND LOAD,TURN LEFT INTO LANHAM STREET,DROP OFF AND LOAD,TURN LEFT INTO SHORT STREET,TURN RIGHT ENTER BRONKHORSPRUIT MAIN TAXI RANK.

RETURN:

FROMBRONKHORSPRUIT MAIN TAXI RANK, LOAD, TURN LEFT JOIN LANHAM STREET, PROCEED STRAIGHT JOIN R513, TURN RIGHT JOIN R568, DROP OFF AND LOAD, PROCEED STRAIGHT AND TURN RIGHT INTO RETHABISENG STREE, PROCEED AND ENTER RETHABISENG MAIN TAXI RANK, DROP OFF AND LOAD.

7.1.1.2. ZITHOBENI MAIN TAXI RANK (Origin), BRONKHORSPRUIT MAIN TAXI RANK (Destination) -GPTSH(GBTA)0104(10020A10020800056566)FROM ZITHOBENI MAIN TAXI RANK, LOAD, TURN LEFT INTO NDALA STREET, TURN RIGHT INTO R2442 TURN RIGHT INTOR513,PROCEED TO LANHAM STREET,DROP OFF AND LOAD, TURN RIGHT INTO CHARLES STREET,TURN LEFT INTO GRUGER STREET DROP OFF AND LOAD,TURN LEFT INTO BOTHA STREET, TURN RIGHT INTO LANHAM DROP OFF AND LOAD, TURN RIGHT INTO DELAREY STREET, DROP OFF AND LOAD, TURN RIGHT INTO CATHY STREET,DROP OFF AND LOAD,TURN LEFT INTO GENERAL LOUISE BOTHA STREET, TURN RIGHT INTO CHURCH STREET, TURN LEFT INTO STORM STREET, DROP OFF AND LOAD, TURN RIGHT INTO OVBRO STREET, DROP OFF AND LOAD, TURN LEFT INTO CHURCH STREET, TURN LEFT INTO KRUGER STREET,TURN RIGHT INTO SHORT STREET, TURN LEFT ENTER BRONKHORSPRUIT MAIN TAXI RANK, DROP OFF AND LOAD,

RETURN:

FROM BRONKHORSPRUIT MAIN TAXI RANK, LOAD, TURN LEFT INTO LANHAM STREET, PROCEED STRAIGHT TURN LEFT INTO R2442, TURN RIGHT INTO MOTHIBE STREET, DROP OFF AND LOAD, RETURN BACK INTO MOTHIBE STREET, TURN RIGHT INTO MBONGANI STREET, TURN LEFT INTO MOLOTO STREET, DROP OFF AND LOAD, TURN LEFT INTO MOTHIBE DRIVE, DROP OFF AND LOAD, TURN RIGHT INTO NDALA STREET, DROP OFF AND LOAD, TURN LEFT INTO ZITHOBENI MAIN TAXI RANK.

7.1.1.3. BRONKHORSPRUIT (Origin), GROBLERSDAL TAXI RANK* (Destination) -GPTSH(GBTA)0107(10020C10020D00056569)FROM BRONKHORSPRUIT MAIN TAXI RANK, LOAD, TURN LEFT INTO CHURCH STREET, TURN LEFT INTO R25 PROCEED STRAIGHT, TURN RIGHT INTO R54, JOIN VOORTREKKER STREET, TURN RIGHT INTO KLIP STREET, TURN RIGHT AND ENTER GROBLERSDAL MAIN TAXI RANK, DROP OFF AND LOAD, RETURN

BACK USING THE SAME ROUTE.

7.1.1.4. BRONKHORSPRUIT MAIN TAXI RANK (Origin), DELMAS MAIN TAXI RANK* (Destination) -GPTSH(GBTA)0108(10020810020B00056570)FROM BRONKHORSPRUIT MAIN TAXI RANK LOAD TURN LEFT INTO CHURCH STREET,TURN RIGHT INTO R25,TURN LEFT INTO R42,TURN LEFT INTO VANDER-WALT STREET,TURN LEFT INTO FIRST AVENUE STREET,TURN RIGHT INTO SAREL SELAS STREET,TURN RIGHT INTO

DELAMS MAIN TAXI RANK, DROP OFF AND LOAD,

RETURN BACK THE SAME ROUTE.

7.1.1.5. BRONKHORSPRUIT MAIN TAXI RANK (Origin), CULLINAN MAIN TAXI RANK* (Destination) -GPTSH(GBTA)0105(10020810020F00056567)FROM BRONHORSPRUIT MAIN TAXI RANK, LOAD, TURN RIGHT INTO CHURCH STREET, TURN RIGHT INTO R25, TURN RIGHT INTO R50 DROP OFF AND LOAD, TURN LEFT INTO R25, TURN LEFT INTO OLD PRETORIA ROAD, TURN RIGHT INTO KAALFONTEIN STATION,DROP OFF AND LOAD,

RETURN BACK USING THE SAME ROUTE

7.1.1.6. BRONKHORSPRUIT MAIN TAXI RANK (Origin), PRETORIA MAIN TAXI (Destination) -GPTSH(GBTA)0106(10020810020E00056568)FROM BRONKHORSPRUIT MAIN TAXI RANK, LOAD, TURN RIGHT INTO CHURCH STREET, TURN LEFT INTO KRUGE STREET, TURN RIGHT INTO CHURCH STREETTURN RIGHT INTO BETRIX STREET, TURN LEFT INTO SOUTPAN ROAD, TURN RIGHT INTO PRETORIA DOCTOR SAVAGE MAIN TAXI RANK, DROP OFF AND LOAD.

RETURN:

FROM PRETORIA DOCTOR SAVAGE MAIN TAXI RANK, LOAD, TURN LEFT INTO BLOED STREET, TURN RIGHT INTO NELSON MANDELA DRIVE, TURN LEFT INTO CHURCH STREET, TURN LEFT INTO KRUGER STREET, AND TURN RIGHT INTO SHORT STREET, TURN LEFT ENTER BRONKHORSPRUIT MAIN TAXI TANK.

7.1.1.7. BRONKHORSPRUIT MAIN TAXI RANK (Origin), WITBANK MAIN TAXI RANK* (Destination) -GPTSH(GBTA)0111(10020810020100056578)FROM BRONKHORSPRUIT MAIN TAXI RANK, LOAD, TURN LEFT INTO CHURCH STREET, TURN RIGHT INTO R25, TURN LEFT JOIN N4 PROCEED STRAIGHT, TURN LEFT INTO EDDIE STREET, TURN RIGHT ENTER WITBANK MAIN TAXI RANK, DROP OFF AND LOAD

RETURN BACK THE SAME ROUTE

7.1.1.8. BRONKHORSPRUIT MAIN TAXI RANK (Origin), Benoni Taxi Rank (Destination) -GPTSH(GBTA)0101(1002081000XP10056562)FROM BRONKHORSPRUIT MAIN TAXI RANK, LOAD, TURN LEFT INTO CHURCH STREET, TURN RIGHT INTO R25, PROCEED STRAIGHT INTO R51, PROCEED INTO SNAKE ROAD, TURN RIGHT INTO VOORTREKKER ROAD, TURN LEFT INTO HARPER STREET, TURN LEFT INTO LIVEPOOL STREET, TURN RIGHT INTO LOTON STREET, TURN RIGHT INTO BENONI STATION ALONG THE ROUTE DROP OFF,

RETURN BACK USING THE SAME ROUTE.

- 7.1.1.9. BRONKHORSPRUIT MAIN TAXI RANK (Origin), KAALFONTEIN MAIN TAXI RANK (Destination) -GPTSH(GBTA)0102(10020810020700056563)FROM BRONKHORSPRUIT MAIN TAXI RANK, LOAD, TURN LEFT INTO CHURCH STREET,TURN RIGHT INTO R25,PROCEED STRAIGHT TOBABSFONTEIN FOR-WAY STOP,TURN RIGHT INTO R50,TURN LEFT INTO R25,PROCEED STRAIGHT INTO OLD PRETORIA ROAD,TURN RIGHT INTO KAALKFONTEIN STATION,DROP OFF AND LOAD. RETURN BACK USING THE SAME ROUTE.
- 7.1.1.1 BRONKHORSPRUIT MAIN TAXI RANK (Origin), DENNILTON MAIN TAXI RANK* (Destination) -GPTSH(GBTA)0109(10020810020G00056576)FROM BRONKHORSPRUIT MAIN TAXI RANK, LOAD, TURN LEFT INTO CHURCH STREET, TURN LEFT INTO R25, PROCEED TO SOKHULUMI DROP OFF AND LOAD, PROCEED STRAIGHT INTO VERINA TAXI RANK, DROP OFF ONLY, TURN RIGHT AND ENTER DENNILTON, LOAD AND OFFLOAD.

RETURN BACK THE SAME ROUTE.

7.1.1.1 BRONKHORSPRUIT MAIN TAXI RANK (Origin), KWAMHLANGA MAIN TAXI RANK* (Destination) -GPTSH(GBTA)0110(10020810020H00056577)FROM BRONKHORSPRUITT MAIN TAXI RANK,LOAD TUN LEFT INTO R513,PROCEED STRAIGHT AND TURN RIGHT INTO R568 PROCEED STRAIGHT INTO KWAMHLANGA MAIN TAXI RANK DROP OFF AND LOAD

RETURN BACK USING THE SAME ROUTE.

5) 1 x 15 (Seating)

3) 597 ZONE 1, GARANKUWA, PRETORIA, 0208 Ga-Rankuwa United Taxi Association

Gazette Number: GPGTSHW914 (17 Jul 2019)

- 1) AOGPGP0127421 2) D.J MOKWENA 7010085518084
- 3

4) not available New OL

- 6)
- 7.1.) Proposed List of Routes
- 7.1.1.) Minibus taxi-type service
- 7.1.1.1. GA-RANKUWA MAIN TAXI RANK (Origin), Bloed Street Taxi Rank(Pretoria) (Destination) -GPTSH(GUTA)4013(10021A10010O00202146)From Ga-rankuwa taxi rank to Pretoria Bloed Street Taxi rank via Rosslyn, Orchards,Chantelle,WonderPark,Tereza Park,PTA North, Wonderboom, Park town, DF Malan,Capital Park, Paul Kruger St, Andries St, Vermeulen St, Du Toit St, Bloed Street Taxi Rank and Back.
- 7.1.1.2. Ga-Rankuwa Taxi Rank(Ga-Rankuwa) (Origin), Van Der Waldt & Bloed (Van Der Waldt & Bloed) (Destination) -GPTSH(GUTA)4014(1000ZJ1000LF00202147)From Ga-Rankuwa taxi Rank to Pretoria Taxi Rank (Van der Walt Street) via Rosslyn, Orchards, WonderPark via R80, VanderHoff St, Marabastad to Pretoria Taxi Rank-Van Der Walt Street and return.ALTERNATIVE 1. From Ga-Rankuwa taxi Rank through Klersroord, Wonderboom, D.F. Malan drive, Boom Street, Schubart street, Paul Kruger, Andries street, into Vermeulen Street, Beatrix Street, Du Toit street into Bloed Street to Bloede Street Taxi Rank and Back.
- 7.1.1.3. Ga-Rankuwa Zone1 (Ga Rankuwa) (Origin), Soshanguve (Northern Pretoria) (Destination) -GPTSH(GUTA)4006(12062012055T00202094)GARANKUWA TAXI RANK TO SOSHANGUVE:FROM GARANKUWA TAXI RANK AND GEORGE MUKHARI HOSPITAL LOAD AND TURN LEFT PASS MEDUNSA AND MEDUNSA STATION.PROCEED AND TURN LEFT INTO (M17) DROP OFF/LOAD.PROCEED INTO EXTENSION 10 AND 11 DROP OFF/LOAD. PROCEED INTO T.T EXTENSION DROP OFF/LOAD. PROCEED INTO SOSHANGUVE EXT UU AND WW DROP OFF/LOAD. PROCEED TURN LEFT INTO BUITEKANT ROAD (LEBALENG) DROP OFF/LOAD PROCEED, TURN LEFT INTO SOSHANGUVE BLUE MAIN TAXI RANK DROP OFF/LOAD TURN BACK SAME ROUTE TO GARANKUWA TAXI RANK AND GEORGE MUKHARI HOSPITAL.
- 7.1.1.4. Ga-Rankuwa NU (Brits Rural) (Origin), Mahikeng Taxi Rank (Destination) -GPTSH(GUTA)4001(1201FP6000YX10152885)FROM GA-RANKUWA TAXI RANK TURN LEFT INTO PILANE STREET. PROCEED STRAIHGT AND TURN LEFT INTO KGWARE ROAD (M21), TURN RIGHT INTO (OLD N4) ROAD, PROCEED TO SPOORWEG R566,TURN RIGHT HERWOED(R511),TURN LEFT PIENAAR STREET,TURN LEFT DEWITS STREET INTO BRITS TAXI RANK OFFLOAD/LOAD BACK INTO RUGTER STREET, TURN RIGHT INTO(N4) PROCEEDTHROUGH SHELL ULTRA CITY MARIKANA TOLL PLAZA OFF RAMP(R30), NELSON MANDELA DRIVE,TURN RIGHT BOSCH STREET,PROCEED TURN LEFT.PRESS MBEKI STREET STRAIGHT INTO RUSTERNBURG TAXI RANK OFFLOAD /LOAD AND BACK INTO WATSONIA STREET, BACK INTO RUSTERNBURG KLOOF(N4), PROCEED STRAIGHT MOGWASE (R566)HIGHWAY LOST CITY (R566) PROCEED STRAIGHT INTO SWARTRUGENS (N4), TURN INTO (R509) PROCEED STRAIGHT TO TAXI RANK OFFLOAD, PROCEED STRAIGHT INTO (N4) HIGHWAY MAIN STREET TO MAFIKENG TURN LEFT GERRIT MARITS , TURN LEFT TO SHIPPART STREET (R49) TURN RIGHT INTO RISSIK STREET INTO MAFIKENG TAXI RANK AND RETURN THE SAME THE SAME ROUTE.
- 7.1.1.5. Ga-Rankuwa NU (Brits Rural) (Origin), Mahikeng Taxi Rank (Destination) -GPTSH(GUTA)4001A1(1201FP6000YX10152886)FROM GARANKUWA TAXI RANK THROUGH PILANE STREET TURN LEFT KGWARE ROAD ,JUMP OLD (N4) HIGHWAY ,DE WILD (R566) ROAD PROCEED STRAIGHT BRITS (R512) ROAD PROCEED STRAIGHT MARIKANA TOLL PLAZA ,PROCEED STRAIGHT RUSTERNBURG (R513) TURN LEFT KOSTER ROAD (R52) PROCEED STRAIGHT LICHTENBURG(R503) TURN RIGHT RISSIK STREET TURN RIGHT GERRIT MARITS(R18) DRIVE PROCEED STRAIGHT TURN LEFT ROOIGROUND (ITSOSENG)DRIVE TURN RIGHT BAKERVILLE (505) ROAD TURN RIGHT INTO SHIPPORT (R49) TURN LEFT INTO SLURRY ROAD INTO MAFIKENG TAXI RANK OFFLOAD/LOAD BACK INTO MOFOLO STREET LEFT INTO VALLEY STRAIGHT PROCEED TO MMABATHO TAXI RANK OFFLOAD/LOAD RETURN THE SAME ROUTE.
- 7.1.1.6. Ga-Rankuwa NU (Brits Rural) (Origin), Rustenburg Taxi Rank(Rustenburg) (Destination) -GPTSH(GUTA)4002(1201FP6000YJ10152887)FROM GARANKUWA TAXI RANK TURN LEFT INTO PILANE STREET TURN LEFT INTO KGWARI ROAD (M21),TURN RIGHT INTO DE WILD (R566) ROAD PROCEED STRAIGHT BOKFONTEIN STREET TURN LEFT(R30) ROAD TURN RIGHT INTO (N4) FREEWAY NEXT TO SHELL GARAGE POROCEED STRAIGHT MOOI NOOI TOLL PLAZA,PROCEED INTO (N4) HIGHWAY INTO (R30) ROAD TURN LEFT ENGINE GARAGE ,LEFT INTO NELSON MANDELA DRIVE, STRAIGHT BETWEEN TWO BP GARAGE TURN LEFT,INTO MALAN STREET LEFT INTO RUSTERNBURG TAXI RANK OFFLOAD/LOAD AND RETURN THE SAME ROUTE.
- 7.1.1.7. Ga-Rankuwa NU (Brits Rural) (Origin), Rustenburg Taxi Rank(Rustenburg) (Destination) -GPTSH(GUTA)4002A1(1201FP6000YJ10152888)FROM GARANKUWA TAXI RANK MOLOTLE STREET TURN LEFT PILANE STREET,TURN LEFT INTO KWARI ROAD(M21) PROCEED UP TO SKIETFONTEIN BUTCHERY TURN RIGHT INTO SILKAATSNEK STREET TURN LEFT XANADU ROAD(R512) PELINDABA TOLL PLAZA BROEDESTROOM ROAD(R512) TURN LEFT INTO (R512) TUNNEL PROCEED STRAIGHT NEXT TO IFAFA MALL TURN LEFT ECO-PARK STREET TURN RIGHT WESTLAKE STREET PROCEED STRAIGHT INTO RIETFONTEIN(CHARLES STREET) TURN RIGHT INTO BYEKOS STREET (R514) BEETHOVEN STREET (R511)

TURN LEFT RUSTERNBURG ROAD THEN INTO SCOTT STREET HAKUNA MATATA TUNNEL NEXT TO ENGINE GARAGE PROCEED STRAIGHT(R512) ROAD TYHEN INTO MOOI NOOI ROAD(R104), BUFFELSFONTEIN STREET INTO MAJAKANENI STREET STRAIGHT INTO ELANDSDRIF ROAD (R104) AND PROCEED ALONG (R104) INTO (N4) FREEWAY OFFRAMP.TURN INTO VALENCIA STREET(R24) TURN RIGHT WATERVAL ROAD (R30) TURN LEFT MOLEM STREET INTO NELSON MANDELA DRIVE TURN RIGHT MALAN STREET LEFT INTO RUSTERNBURG TAXI RANK OFFLOAD/LOAD RETURN THE SAME ROUTE.

- 7.1.1.8. Ga-Rankuwa NU (Brits Rural) (Origin), Brits Taxi Rank (Destination) -
 - GPTSH(GUTA)4004(1201FP1000Z800152889)FROM GOERGE MUKHARI HOSPITAL TAXI RANK LOAD TURN RIGHT INTO PILANE STREET AND LEFT PROCEED STRAIGHT AND TURN LEFT INTO KGWARE ROAD PROCEED AND TURN RIGHT INTO (R566) PROCEED STRAIGHT INTO INDUSTRIAL SITE TURN RIGHT INTO KROKODIL DRIFT AVENUE PROCEED AND TURN RIGHT INTO PIET-PRETORIUS STREET PROCEED AND TURN LEFT INTO TARF STREET PROCEED AND TURN LEFT INTO MARTHINUS RUS STREET DROP OFF PROCEED TURN RIGHT INTO BRITS HENDRICK VERWOED AVENUE PROCEED STRAIGHT AND TURN RIGHT INTO BRITS MAIN TAXI RANK DROP OFF GO BACK AND JOIN CROCODILE, TURN RIGHT PROCEED, TURN LEFT INTO PIENAAR STREET BRITS C.B.D DROP OFF PROCEED AND TURN LEFT INTO BEHRENSSTREET PROCEED TURN RRIGHT INTO BEHRENS GARAGE , TAXI RANK DROP OFF/LOAD TURN RIGHT INTO BEHRENS STREET TURN LEFT INTO RAILWAY STREET PROCEED AND TURN RIGHT INTO RAILWAY LINE, TURN LEFT INTO TOM STREET PROCEED STOP SIGN TURN INTO CAREL STREET PROCEED AND TURN LEFT INTO CROCODILE STREET PROCEED, ROBOT TURN RIGHT INTO HENDRIK VERWOED AVENUE GO BACK TO GARANKUWA USING THE SAME ROUTE.
- 7.1.1.9. Ga-Rankuwa NU (Brits Rural) (Origin), Mabopane railway Station Taxi Rank(Brits) (Destination) -GPTSH(GUTA)4005(1201FP1000ZC00152890)FROM GARANKUWA TAXI RANK, LOAD, TURN LEFT INTO MOLOTLEGI STREET, TURN RIGHT INTO GARANKUWA SHOPPING COMPLEX. DROPOFF/LOAD, TURN INTO Various ZONES (1,2,3,4,5,6,7,8,15RDP,16 & 20) TURN BACK INTO MOLOTLEGI STREET PROCEED AND TURN RIGHT INTO LUCAS MANGOPE DRIVE (M21) DROP OFF/LOAD PROCEED THROUGH TSUNAMI VILLAGE.DROP OFF/LOAD PROCEED INTO UNIT 17 DROP OFF/LOAD PROCEED INTO GARANKUWA INDUSTRIAL SITE DOP OFF/LOAD.PROCEED INTO HEBRON DROP OFF/LOAD PROCEED INTO ODI HOSPITAL DROP OFF/LOAD. PROCEED STRAIGHT WITH ODINBURG ROAD, PROCEED TO KLIPGAT TAXI RAK OFFLOAD, BACK TO ODINBURG ROAD TURN LEFT TO ODI PRESON STREET, TURN BACK INTO LUCAS MANGOPE DRIVE PROCEED INTO MORULA SUN DROP OFF/LOAD, PROCEED INTO MABOPANE TOWNSHIP DROP OFF/LOAD PROCEED TURN LEFT INTO LUCAS MANGOPE ROAD DROP OFF/LOAD PROCEED TO LEBANON STREET. TURN RIGHT INTO NGAKA MASEKO HIGH SCHOOL, DROP OFF/LOAD PROCEED TURN RIGHT MATHLENG STREET ,DROP OFF/LOAD PROCEED INTO SIAMISANG PRIMARY SCHOOL DROP OFF/LOAD. PROCEED AND TURN RIGHT AND LEFT DROP OFF/LOAD PROCEED INTO MABOPANE SHOPPING COMPLEX DROP OFF. PROCEED AND TURN RIGHT INTO MABOPANE STATION TAXI RANK.DROP OFF/LOAD TURN BACK THE SAME ROUTE TO GARANKUWA.
- 7.1.1.1 Ga-Rankuwa NU (Brits Rural) (Origin), BLOED STREET TAXI RANK (Destination) -GPTSH(GUTA)4007(1201FP10010510152891)FROM GARANKUWA HOSPITAL TAXI RANK INTO PILANE PILANE STREET, TURN RIGHT INTO MOLOTLEGI, TURN RIGHT INTO(R566) ROSSLYN ROAD PROCEED STRAIGHT, TURN RIGHT INTO DOREEN ROAD(M20) SPAR COMPLEX TURN LEFT TO DAAN DE WET NEL DRIVE INTO FIRST STREET TO PRETORIA NORTH INTO GERRIT MARITZ, TURN RIGHT KOOS DE LANEY DROP OFF/LOAD TURN LEFT PRESIDENT STEYN, TURN RIGHT TO RACHEL DE BEER STREET DROP OFF/LOAD, PAUL KRUGER TO WONDERBOOM DROP OFF/LOAD, DF MALAN(M1) DRIVE.TURN LEFT TO LAVENDER DRIVE, MAKRO TO LOUIS TRIECHARTT STREET, TO FRED NICHOLSON STREET, FRANCINAHSTREET, VOORTREKKER STREET, Y-JUNCTION,HF VERWOED STREET TO VOORTREKKER STREET(M5), DR SAVAGE STREET,SOUTPANSBERG STREET, BOOM STREET DROP OFF/LOAD AND TURN RIGHT INTO PRINSLOO STREET, TURN LEFT TO VAN DER WALDT STREET AND TO BLOED STREET TAXI RANK.
- 7.1.1.1 Ga-Rankuwa NU (Brits Rural) (Origin), Mothutlung Taxi Rank(Brits) (Destination) -GPTSH(GUTA)4003(1201FP10010C00152892)FROM GARANKUWA OK TAXI RANK,LOAD,TURN RIGHT AND LEFT INTO KGWARE ROAD PROCEED STRAIGHT INTO ZONE 16, JEALOUS DOWN TURN RIGHT PROCEED-STRAIGHT INTO MMAKAU DROP OFF AND LOAD, PROCEED STRAIGHT TO MOUMONG DROP OFF/LOAD TURN RIGHT INTO MOTHUTLUNG DROPOFF/LOAD, PROCEED TO ENGEN GARAGE TURN LEFT DROP OFF/LOAD. PROCEED STRAIGHT AND TURN RIGHT DROP OFF/ LOAD, PROCEED STRAIGHT TO STOP SIGN, TURN RIGHT DROP OFF/LOAD.PROCEED STRAIGHT BACK TO GARANKUWA SAME ROUTE.

1) AOGPGP0127427 2) EJ MASILELA 7105015917081 6 4) not available 5) 1 x 15 (Seating) New OL 6)

7.1.) Proposed List of Routes

7.1.1.) Minibus taxi-type service

3) ROOM 1EASTSIDE PLACE, BAVIAANSPOORT, TSHWANE, 0001 Pretoria Plaza Taxi Association Gazette Number: GPGTSHW914 (17 Jul 2019)

7.1.1.1. EASTLYN PLAZA MAIN TAXI RANK (Origin), WONDERBOOM STATION MAIN TAXI RANK (Destination) -GPTSH(PPTA)2801(1001TZ1001U300054792)FROM EASTLYN PLAZA MAIN TAXI RANK, LOAD, TURN RIGHT INTO MALGAS STREET, TURN LEFT INTO BABIANSPOORT ROAD, PROCEED AND TURN LEFT INTO MOLOTO ROAD,PROCEED AND JOIN ZAMBEZI ROAD, TURN LEFT INTO LAVENDER ROAD, PROCEED AND TURN RIGHT INTO PAUL KRUGER, PROCEED TO WONDERBOOM MAIN TAXI RANK. DROP OFF AND LOAD.

DROP OFF AND LOAD ALL ALONG THE ROUTE: RETURN BACK USING SAME ROUTE.

- 7.1.1.2. EASTLYN PLAZA MAIN TAXI RANK (Origin), EASTLYN PLAZA MAIN TAXI RANK (Destination) -GPTSH(PPTA)2801.A1(1001TZ1001TZ00054793)FROM EASTLYN PLAZA MAIN TAXI RANK, LOAD, TURN RIGHT INTO DARLING STREET, TURN LEFT INTO BABIANSPOORT ROAD, PROCEED AND TURN RIGHT INTO ZAMBEZI ROAD, PROCEED TO BABIANSPOORT PRISON, DROP OFF AND LOAD, TURN RIGHT INTO KAMEELFONTEIN ROAD, PROCEED AND TURN LEFT INTO MOLOTO ROAD, PROCEED AND PASS ZAMBEZI, PROCEED INTO BABIANSPOORT ROAD, PROCEED STRAIGHT AND ENTER EASTLYN PLAZA MAIN TAXI RANK. DROP OFF AND LOAD (*ROUND ROUTE)
- 7.1.1.3. EASTLYN PLAZA MAIN TAXI RANK (Origin), KAMEELDRIFT WALMAN CROSS TEMPORARY ALLOCATED TAXI RANK (Destination) - GPTSH(PPTA)2802(1001TZ1001U000054794)FROM EASTLYN PLAZA MAIN TAXI RANK, LOAD, TURN RIGHT INTO DARLING STREET, TURN LEFT INTO BABIANSPOORT ROAD, PROCEED PASS ZAMBEZI ROAD, PROCEED INTO MOLOTO ROAD, PROCEED TO ROODE PLAT DAM, PROCEED TO WALMAN CROSS TEMPORARY ALLOCATED TAXI RANK (INFORMAL), DROP OFF AND LOAD. RETURN USING SAME ROUTE
- 7.1.1.4. WONDERBOOM STATION MAIN TAXI RANK (Origin), WAVERLY 18 AVENUE INFORMAL TAXI RANK (Destination) -GPTSH(PPTA)2803(1001U31001U100054795)FROM WONDERBOOM STATION TAXI RANK, LOAD, TURN RIGHT INTO PAUL KRUGER STREET, OFFLOAD, TURN LEFT INTO LOUS TRIDCHARD STREET,OFFLOAD, PROCEED AND TURN LEFT INTO VOORTREKKER ROAD, OFFLOAD, TURN RIGHT INTO MEYER STREET, OFFLOAD, PROCEED AND TURN RIGHT INTO 18 AVENUE, OFFLOAD, DROP OFF AND LOAD.

RETURN BACK USING SAME ROUTE

7.1.1.5. EASTLYN PLAZA MAIN TAXI RANK (Origin), DOORMPORT MAIN TAXI RANK (Destination) -GPTSH(PPTA)2804(1001TZ1001U200054796)FROM EASTLYN PLAZA MAIN TAXI RANK, LOAD, TURN RIGHT INTO DARLING STREET, TURN LEFT INTO BABIANSPOORT ROAD, PROCEED AND TURN LEFT INTO ZAMBEZI ROAD, TURN LEFT INTO LAVENDER ROAD, TURN RIGHT INTO R101 ROAD, TURN RIGHT INTO AIRPORT ROAD, PROCEED AND TURN RIGHT INTO DORMPOORT MAIN TAXI RANK, DROP OFF AND LOAD,

RETURN ROUTE:

FROM DOORMPORT MAIN TAXI RANK, LOAD, TURN RIGHT INTO AIRPORT ROAD, TURN RIGHT INTO DOCTOR SWANNEPOEL, TURN LEFT INTO AMANDER STREET, PROCEED AND TURN LEFT INTO TSAMA STREET, TURN RIGHT INTO VISVANGER STREET, TURN LEFT INTO AMBEZI STREET, TURN RIGHT INTO BABIANSPOORT ROAD, TURN RIGHT INTO DARLING STREET, PROCEED AND TURN RIGHT INTO EASTLYN PLAZA MAIN TAXI RANK. DROP OFF AND LOAD.

- 7.1.1.6. EASTLYN PLAZA MAIN TAXI RANK (Origin), WONDERBOOM STATION MAIN TAXI RANK (Destination) -GPTSH(PPTA)2805(1001TZ1001U300054797)FROM EASTLYN PLAZA MAIN TAXI RANK, LOAD, TURN RIGHT INTO DARLING STREET, TURN LEFT INTO BABIANSPOORT ROAD, TURN LEFT INTO ZAMBEZI STREET, TURN LEFT INTO VIS VANGER STREET, TURN RIGHT INTO BESEM BESIE STREET, TURN RIGHT INTO BRAAM PRETORIUS STREET, TURN LEFT INTO LAVENDER STREET, TURN RIGHT INTO PAUL KRUGER STREET, PROCEED AND TURN RIGHT INTO WONDERBOOM STATION MAIN TAXI RANK, DROP OFF AND LOAD.RETURN USING THE SAME ROUTE.
- 7.1.1.7. EASTLYN PLAZA MAIN TAXI RANK (Origin), Koedoespoort (Cresswell & Moreleta) (Destination) -GPTSH(PPTA)2806(1001TZ1000MJ00054798)FROM EASTLYN PLAZA MAIN TAXI RANK, LOAD, TURN RIGHT INTO DARLING STREET, PROCEED PASS STORMVOEL ROAD AND ENTER KOEDUSPOORT ROAD, PROCEED STRAIGHT INTO KOEDUSPOORT STATION TAXI RANK. DROP OFF AND LOAD.

RETURN USING SAME ROUTE

7.1.1.8. EASTLYN PLAZA MAIN TAXI RANK (Origin), Monsterloos (Greater Groblersdal Rural) (Destination) -GPTSH(PPTA)2807.INP(1001TZ520B5S10181626)FROM EASTLYN PLAZA MAIN TAXI RANK, LOAD, TURN RIGHT

INTO MALGAS STREET, TURN LEFT INTO BAVIANS ROAD, PROCEED STRAIGHT INTO MOLOTO ROAD (R573), PROCEED AND DROP OFF KWA-MHLANGA, PROCEED AND DROP OFF KWAGAFONTEIN, PROCEED AND TURN RIGHT INTO PHILADELPHIA HOSPITAL ROAD, PROCEED AND DROP OFF DENILTON, PROCEED AND TURN LEFT INTO R25, PROCEED AND TURN RIGHT INTO R33, TURN RIGHT INTO VAN RIEBEK STREET, TURN RIGHT INTO R11, TURN LEFT KLIP STREET, PROCEED AND TURN LEFT GLOBLERSDAL TAXI RANK, OFFLOAD ONLY, PROCEED AND TURN RIGHT INTO KLIP STREET, TURN RIGHT AND JOIN R33, PROCEED AND TURN LEFT INTO R579, PROCEED AND TURN RIGHT INTO MONSTERLOOS TAXI RANK DROP OFF, PROCEED AND JOIN STRAIHGT TO JANE FURSE DROP OFF, RETURN BACK THE SAME ROUTE. ALNATIVELY

FROM EAST LYNNE TAXI RANK TO WALLMANSDAL PROCESSED MOLOTO ROAD, TURN LEFT BUFFOL DRIF ROAD PROCESSED STRAIGHT TO WALLMANSDAL TAXI RANK DROP OFF AND LOAD FROM WALLMANSDAL TAXI RANK TO HAMMASKRAAL TAXI RANK DROP OFF AND LOAD FROM WALLMANSDAL TO KWAMHLANGA DROP OFF AND LOAD FROM DOORNPORT TAXI RANK LOAD TO TOWN PROCEED PAUL KRUGER STREET, TURN LEFT VERMELEEN STREET, DROP OFF AND LOAD PROCEED STRAIGHT TURN LEFT TO DU TOIT STREET DROP OFF AND LOAD, TURN LEFT TO PROES STREET PROCEED STRAIGHT, TURN RIGHT AT PAUL KRUGER BACK TO SORNOVILLE

- 7.1.1.9. EASTLYN PLAZA MAIN TAXI RANK (Origin), Polokwane Indian Centre Taxi rank (Destination) -GPTSH(PPTA)2811.INP(1001TZ50023G10181627)FROM EASTLYN PLAZA MAIN TAXI RANK, LOAD, TURN RIGHT INTO MALGAS STREET, TURN RIHGT TO KODOSPROORT TURN RIHGT INTO STORMVOEL TURN RIGHT INTO BAVIAANSPOORT, JOIN N1 NORTH, PROCEED STRAGHT TO NABOOMSPRUIT OFFLOAD AND PROCEED STRAIGHT WITH R101 OR BACK TO N1 AND PROCEED TO MOKOPANE OFFLOAD, PROCEED TO GROBLERSDAL OFFLOD, PROCEED TO PEITERSBURG PICK AND PAY TAXI RANK OFFLOAD AND LOAD, RETURN BACK THE SAME ROUTE.
- 7.1.1.1 EASTLYN PLAZA MAIN TAXI RANK (Origin), HAMMANSKRAAL/KOPANONG SHOPPING COMPLEX MAIN TAXI RANK (Destination) - GPTSH(PPTA)2812.INPFROM(1001TZ1001O400181628)EASTLYN PLAZA MAIN TAXI RANK, LOAD, TURN RIGHT INTO MALGAS STREET, TURN LEFT INTO BAVIANWEG R513, PROCEED AND TURN LEFT INTO ZAMBEZI ROAD,, TURN RIGHT INTO LAVENDER ROAD, PROCEED INTO R101, PROCEED TO BON ACCORD OFFLOAD AND LOAD, PROCEED TO PYAMID OFFLOAD AND LOAD, PROCEED TO VASFONTEIN OFFLOAD AND LOAD, TURN RIGHT INTO RENBRO SHOPPING COMPLEX HAMMANSKRAAL. RETURN BACK THE SAME ROUTE. JOIN VENTURE WITH HATO.
- 7.1.1.1 EASTLYN PLAZA MAIN TAXI RANK (Origin), Nell Mapius (Pretoria) (Destination) -GPTSH(PPTA)2810.INP(1001TZ1205RM00181630)FROM EASTLYN PLAZA MAIN TAXI RANK, LOAD, TURN RIGHT INTO MALGAS STREET, TURN RIHGT TO KODOSPROORT TURN LEFT INTO CHURCH STREET AND PROCEED STRAIHGT TO NELLMAPHIUS, RETURN ROUTE: JOIN KOLLONADE ZAMBEZI ROAD, TURN LEFT INTO JAN COETZIE STREET, TURN LEFT INTO STOROMVOEL STREET, TURN RIHGT INTO DAKOR STREET, PROCEED STAIHGT INTO CHURCH STREET, PROCEED TO EAST LYNN TAXI RANK OFF-LOAD AND LOAD
- 7.1.1.1 EASTLYN PLAZA MAIN TAXI RANK (Origin), MAHUBE\EXT10\EXT17 TEMPORARY ALLOCATED TAXI RANK (Destination) - GPTSH(PPTA)2809.INP(1001TZ1001PK00181631)FROM EASTLYN PLAZA MAIN TAXI RANK, LOAD, TURN RIGHT INTO MALGAS STREET, TURN LEFT INTO BAVIANS ROAD, PROCEED STRAIGHT TO MAHUBE TAXI RANK
- 7.1.1.1 EASTLYN PLAZA MAIN TAXI RANK (Origin), Matshiding (Dr J S Moroka Rural) (Destination) -GPTSH(PPTA)2808.INP(1001TZ8200UO10181632)FROM EASTLY PLAZA MAIN TAXI RANK, LOAD, TURN RIGHT INTO MALGAS STREET, TURN LEFT INTO BAVIANS ROAD, PROCEED STRAIGHT INTO MOLOTO ROAD (R573), PROCEED AND PASS KWA-MHLANGA, PROCEED AND PASS KWAGAFONTEIN, PROCEED AND TURN LEFT INTO KLIPLAATDRIFT ROAD, PROCEED AND TURN RIGHT MATSHIDING MAIN TAXI RANK. OFFLOAD AND LOAD.

RETURN ROUTE:

FROM MATSHIDING AMIN TAXI RANK, LOAD, TURN LEFT INTO KLIPLAATDRIFT ROAD, PROCEED AND TURN RIGHT INTO R573 (MOLOTO ROAD), PROCEED AND TURN LEFT INTO CULLINAN ROAD, PROCEED AND TURN RIGHT INTO HANS STRYDOM ROAD, PROCEED AND TURN RIGHT INTO TSAMAYA ROAD, PROCEED TO DENNEBOOM STATION MAIN TAXI RANK, OFFLOAD ONLY, PROCEED STRAIGHT INTO STORMVOEL ROAD, PROCEED AND TURN LEFT INTO C.R SWART ROAD (M22), TURN RIGHT INTO SOUTPANSBERG ROAD, PROCEED STRAIGHT INTO DOCTOR SAVAGE ROAD, TURN RIGHT INTO BLOED STREET, PROCEED AND TURN RIGHT TO JERUSALEM STREET INFORMAL TAXI RANK, OFFLOAD ONLY, PROCEED AND TURN RIGHT INTO BOOM STREET, PROCEED AND TURN LEFT INTO DOCTOR SAVAGE, PROCEED AND TURN RIGHT INTO SOUTPANSBERG ROAD, PROCEED AND TURN LEFT INTO C.R SWART ROAD, PROCEED AND TURN RIGHT INTO STORMVOEL ROAD, PROCEED AND TURN LEFT INTO BAVIANS ROAD, PROCEED AND TURN RIGHT INTO STORMVOEL ROAD, PROCEED AND TURN LEFT INTO BAVIANS ROAD, PROCEED AND TURN MALGAS STREET, PROCEED AND TURN LEFT INTO EASTLYN MAIN TAXI RANK, OFFLOAD AND LOAD.

1) AOGPGP0127428 2) MM MANYAKO 6611045591086 9

3) 30A ESSENHOUT STREET, CHANTELLE, TSHWANE, 0201 LENGANENG TAXI ASSOCIATION

5) 1 x 21 (Seating)

4) not available New OL

6)

Gazette Number: GPGTSHW914 (17 Jul 2019)

- 7.1.) Proposed List of Routes
- 7.1.1.) Minibus taxi-type service
- 7.1.1.1. Johannesburg Taxi Rank (Origin), Lephalale Shoprite (Lephalale Rural) (Destination) GPGJMC (LETA)1804A1(1000Z3520AOK10140013)FROM JOHANNESBURG KING GEORGE TEMPORARY TAXI RANK LOAD, TURN RIHGT INTO SMITH STREET, PROCEED STRAIGHT AND JOIN CHARLTON STREET, PROCEED AND JOIN BETH-RAMS STREET. TURN LEFT AND JOIN BEZUIDENHOUT, PROCEED AND JOIN KITCHENER STREET, PROCEED TO BROADWAY ROAD, PROCEED AND JOIN R24 TO OR TAMBO AIRPORT, PROCEED AND JOIN R21 TO PRETORIA, OFF RAMP TO M87, TURN RIGHT INTO TEMBISA SOUTH, TURN RIGHT TO M57 TO OAKMOOR, TURN LEFT TO M18, TURN LEFT INTO IMBISA STREET TO AOKMOOR TAXI RANK OFFLOAD AND LOAD, BACK TO M18, TURN LEFT INTO R57, TURN RIGHT INTO R562 TO TURN LE TO R21 TO PRETORIA, OFF RAMP AND PROCEED TO JOIN N1 NORTH ,PROCEED TO R33 ROADS OFFLOAD , PROCEED INTO MABATLANE TOWN OFFLOAD, PROCEED AND TURN RIGHT INTO R517 TURN RIGHT INTO R510, TURN LEFT INTO PIKA STREET IN LEPHALALE, TURN RIGHT INTO HENDRICK STREET, TURN LEFT INTO SHOPRITE TAXI RANK OFFLOAD AND BACK TO R510, TURN RIGHT TO R572, TURN LEFT TO N11 PROCEED TO GROBLESBRIDGE TAXI RANK LOAD AND OFFLOAD..

BACK THE SAME ROOUTE TO JOHANNESBURG

- 7.1.1.2. Johannesburg Taxi Rank (Origin), Lephalale Shoprite (Lephalale Rural) (Destination) -GPGJMC(LETA)1804(1000Z3520AOK10140205)FROM JOHANNESBURG KING GEORGE TEMPORARY TAXI RANK LOAD, TURN RIHGT INTO WOLMARANS STREET, ON RAMP INTO M1 NORTH, PROCEEED STRAIHGT INTO POTGIETER STREET, TURN LEFT INTO FISSAGE STREET, TURN RIHGT INTO DF MALAN, PROCEED INTO M1 NORTH, TURN INTO VAN DER HOFF ROAD, THROUGH HERCULES R514 ROAD, PROCEED TO R511 ROAD TO HENDRICK VERWOED AVE, IN BRITZ PROCEED TO R511 AND TURN RIHGT INTO R510 TO THABA ZIMBI OFF LOAD AND BACK TO R510 TO LEPHALALE AND TURN LEFT INTO PIKA STREET, TURN RIHGT INTO HENDRICK STREET, TURN LEFT INTO SHORPRITE TAXI RANK OFFLOAD, BACK TO R510 TURN RIGHT INTO NELSON MANDELA STREET,, TURN LEFT TO STEENBOKPAN, PROCEED AND RIHGT INTO STEENBOKPAN TAXI RANK OFFLOAD AND LOAD, PROCEED TO STOKPOORT OFFLOAD AND LOAD AND RETURN BACK THE SAME ROUTE AND OFFLOAD AT BRITZ TAXI RANK, PROCEED STRAIHGT AND OFFLOAD AT BOSMAN DAIRY TAXI RANK, TURN LEFT INTO JACOB MARE, TURN LEFT TO M1 SOUTH TO JOHANNESBURG KING GEORGE TEMPORARY ALLOCATED TAXI RANK OFFLOAD AND LOAD.
- 7.1.1.3. BOSMAN STREET/ DAIRY MALL TAXI RANK (Origin), LEPHALALE SHOPRITE TAXI RANK* (Destination) -GPTSH(LETA)1801(1001XR1001XS00056286)FROM BOSMAN STREET/ DAIRY MALL TAXI RANK, LOAD, TURN RIGHT INTO JACOB MARE STREET, LEFT INTO BOSMAN STREET, TURN RIGHT INTO SCHOEMAN /SKINNER STREET, PROCEED AND ON RAMP INTO N1 NORTH, PROCEED OFF RAMP AT R33 ROAD, OFF LOAD ONLY, PROCEED INTO MABATLANE TOWN, OFF LOAD ONLY, PROCEED AND TURN RIGHT INTO R517 ROAD, TURN RIGHT INTO R510 ROAD, TURN LEFT INTO PIKA STREET,TURN RIGHT INTO HENDRICK STREET, TURN LEFT INTO LEPHALALE TAXI RANK. OFF LOAD AND LOAD.

RETURN TRIP

FROM LEPHALALE MAIN TAXI RANK,LOADTURN RIGHT INTO HENDRICK STREET, TURN LEFT INTO PIKA STREET, TURN RIGHT INTO R510,TURN LEFT INTO R517,TURN LEFT INTO R33 ROADS, PROCEED INTO MABATLANE TOWN OFF LOAD AND LOAD, PROCEED AND ON RAMP INTO N1 SOUTH, PROCEED AND OFF RAMP INTO PRETORIUS STREET,TURN RIGHT INTO DU TOIT STREET,TURN LEFT INTO BLOED STREET,OFF LOAD,TURN LEFT INTO ANDRIES STREET,TURN RIGHT INTO SCHEIDING STREET, TURN RIGHT INTO BOSMAN STREET, TURN RIGHT INTO BOSMAN STREET/DAIRY MALL TAXI RANK, OFF LOAD AND LOAD.

7.1.1.4. BOSMAN STREET/ DAIRY MALL TAXI RANK (Origin), LEPHALALE SHOPRITE TAXI RANK* (Destination) -GPTSH(LETA)1801.A1(1001XR1001XS00056287)FROM BOSMAN STREET/DAIRY MALL TAXI RANK TURN RIGHT INTO JACOB MARE STREET, TURN LEFT INTO BOSMAN STREET, TURN RIGHT INTO BOOM STREET, TURN LEFT INTO PAUL KRUGER STREET TURN RIGHT INTO R101 ROAD,PASS HAMMANSKRAAL,PROCEED STRAIGHT AND PASS BELA BELA,PROCEED STRAIGHT INTO THABO MBEKI STREET IN MODIMOLLE,OFF LOAD AT MODIMOLLE TAXI RANK TURN LEFT I NTO R33 ROAD,PASS MABATLANE,OFF LOAD,TURN RIGHT INTO MELKREVIER ROAD, LEFT INTO R518 TO MARKIEN, RIGHT INTO MARKIEN TAXI RANK OFFLOAD AND LOAD, BACK TO R518 TO SHONGOANE VILLAGE OFFLOAD PROCEED TO LEPHALALE, TURN LEFT INTO R510, RIGHT INTO FOX ORDINDAAL STREET AND TURN LEFT INTO HENDRICK STREET, RIGHT INTO SHOPRITE TAXI RANK OFFLOAD AND LOAD OR PROCEED STRAIGHT AND TURN RIGHT INTO R517,TURN RIGHT INTO SS10, TURN LEFT INTO PIKA STREET IN LEPHALALE,TURN RIGHT INTO HENDRICK STREET,TURN LEFT INTO SHOPRITE (LEPHALALE) TAXI RANK OFF LOAD AND LOAD, AND RETURN BACK SAME ROUTE UNTIL HAMMANSKRAAL, OFF LOAD AT HAMMANSKRAAL TAXI RANK,PROCEED STRAIGHT INTO PAUL KRUGER TURN LEFT INTO BOOM STREET AND TURN RIGHT INTO ANDRIES STREET AND TURN RIGHT INTO SCHEIDIENG STREET,AND TURN RIGHT INTO BOSMAN STREET AND TURN LEFT INTO THE BOSMAN DAIRY MALL TAXI RANK.

- 1) AOGPGP0127429 2) MM MANYAKO 6611045591086
- 2
- 4) not available New OL
- 6)

- 3) 30A ESSENHOUT STREET, CHANTELLE, TSHWANE, 0201 LENGANENG TAXI ASSOCIATION
 5) 1 x 15 (Seating)
-)L
- Gazette Number: GPGTSHW914 (17 Jul 2019)

- ,
- 7.1.) Proposed List of Routes7.1.1.) Minibus taxi-type service
- 7.1.1.1. Johannesburg Taxi Rank (Origin), Lephalale Shoprite (Lephalale Rural) (Destination) GPGJMC (LETA)1804A1(1000Z3520AOK10140013)FROM JOHANNESBURG KING GEORGE TEMPORARY TAXI RANK LOAD, TURN RIHGT INTO SMITH STREET, PROCEED STRAIGHT AND JOIN CHARLTON STREET, PROCEED AND JOIN BETH-RAMS STREET. TURN LEFT AND JOIN BEZUIDENHOUT, PROCEED AND JOIN KITCHENER STREET, PROCEED TO BROADWAY ROAD, PROCEED AND JOIN R24 TO OR TAMBO AIRPORT, PROCEED AND JOIN R21 TO PRETORIA, OFF RAMP TO M87, TURN RIGHT INTO TEMBISA SOUTH, TURN RIGHT TO M57 TO OAKMOOR, TURN LEFT TO M18, TURN LEFT INTO IMBISA STREET TO AOKMOOR TAXI RANK OFFLOAD AND LOAD, BACK TO M18, TURN LEFT INTO R57, TURN RIGHT INTO R562 TO TURN LE TO R21 TO PRETORIA, OFF RAMP AND PROCEED TO JOIN N1 NORTH, PROCEED TO R33 ROADS OFFLOAD, PROCEED INTO MABATLANE TOWN OFFLOAD, PROCEED AND TURN RIGHT INTO R517 TURN RIGHT INTO R510, TURN LEFT INTO PIKA STREET IN LEPHALALE, TURN RIGHT INTO HENDRICK STREET, TURN LEFT INTO SHOPRITE TAXI RANK OFFLOAD AND BACK TO R510, TURN RIGHT TO R572, TURN LEFT TO N11 PROCEED TO GROBLESBRIDGE TAXI RANK LOAD AND OFFLOAD..

BACK THE SAME ROOUTE TO JOHANNESBURG

- 7.1.1.2. Johannesburg Taxi Rank (Origin), Lephalale Shoprite (Lephalale Rural) (Destination) -
 - GPGJMC(LETA)1804(1000Z3520AOK10140205)FROM JOHANNESBURG KING GEORGE TEMPORARY TAXI RANK LOAD, TURN RIHGT INTO WOLMARANS STREET, ON RAMP INTO M1 NORTH, PROCEEED STRAIHGT INTO POTGIETER STREET, TURN LEFT INTO FISSAGE STREET, TURN RIHGT INTO DF MALAN, PROCEED INTO M1 NORTH, TURN INTO VAN DER HOFF ROAD, THROUGH HERCULES R514 ROAD, PROCEED TO R511 ROAD TO HENDRICK VERWOED AVE, IN BRITZ PROCEED TO R511 AND TURN RIHGT INTO R510 TO THABA ZIMBI OFF LOAD AND BACK TO R510 TO LEPHALALE AND TURN LEFT INTO PIKA STREET, TURN RIHGT INTO HENDRICK STREET, TURN LEFT INTO SHORPRITE TAXI RANK OFFLOAD, BACK TO R510 TURN RIGHT INTO NELSON MANDELA STREET,, TURN LEFT TO STEENBOKPAN, PROCEED AND RIHGT INTO STEENBOKPAN TAXI RANK OFFLOAD AND LOAD, PROCEED TO STOKPOORT OFFLOAD AND LOAD AND RETURN BACK THE SAME ROUTE AND OFFLOAD AT BRITZ TAXI RANK, PROCEED STRAIHGT AND OFFLOAD AT BOSMAN DAIRY TAXI RANK, TURN LEFT INTO JACOB MARE, TURN LEFT TO M1 SOUTH TO JOHANNESBURG KING GEORGE TEMPORARY ALLOCATED TAXI RANK OFFLOAD.
- 7.1.1.3. BOSMAN STREET/ DAIRY MALL TAXI RANK (Origin), LEPHALALE SHOPRITE TAXI RANK* (Destination) -GPTSH(LETA)1801(1001XR1001XS00056286)FROM BOSMAN STREET/ DAIRY MALL TAXI RANK, LOAD, TURN RIGHT INTO JACOB MARE STREET, LEFT INTO BOSMAN STREET, TURN RIGHT INTO SCHOEMAN /SKINNER STREET, PROCEED AND ON RAMP INTO N1 NORTH, PROCEED OFF RAMP AT R33 ROAD, OFF LOAD ONLY, PROCEED INTO MABATLANE TOWN, OFF LOAD ONLY, PROCEED AND TURN RIGHT INTO R517 ROAD, TURN RIGHT INTO R510 ROAD, TURN LEFT INTO PIKA STREET,TURN RIGHT INTO HENDRICK STREET, TURN LEFT INTO LEPHALALE TAXI RANK. OFF LOAD AND LOAD.

RETURN TRIP

FROM LEPHALALE MAIN TAXI RANK,LOADTURN RIGHT INTO HENDRICK STREET, TURN LEFT INTO PIKA STREET, TURN RIGHT INTO R510,TURN LEFT INTO R517,TURN LEFT INTO R33 ROADS, PROCEED INTO MABATLANE TOWN OFF LOAD AND LOAD, PROCEED AND ON RAMP INTO N1 SOUTH, PROCEED AND OFF RAMP INTO PRETORIUS STREET,TURN RIGHT INTO DU TOIT STREET,TURN LEFT INTO BLOED STREET,OFF LOAD,TURN LEFT INTO ANDRIES STREET,TURN RIGHT INTO SCHEIDING STREET, TURN RIGHT INTO BOSMAN STREET, TURN RIGHT INTO BOSMAN STREET/DAIRY MALL TAXI RANK, OFF LOAD AND LOAD.

7.1.1.4. BOSMAN STREET/ DAIRY MALL TAXI RANK (Origin), LEPHALALE SHOPRITE TAXI RANK* (Destination) -GPTSH(LETA)1801.A1(1001XR1001XS00056287)FROM BOSMAN STREET/DAIRY MALL TAXI RANK TURN RIGHT INTO JACOB MARE STREET, TURN LEFT INTO BOSMAN STREET, TURN RIGHT INTO BOOM STREET, TURN LEFT INTO PAUL KRUGER STREET TURN RIGHT INTO R101 ROAD,PASS HAMMANSKRAAL,PROCEED STRAIGHT AND PASS BELA BELA,PROCEED STRAIGHT INTO THABO MBEKI STREET IN MODIMOLLE,OFF LOAD AT MODIMOLLE TAXI RANK TURN LEFT I NTO R33 ROAD,PASS MABATLANE,OFF LOAD,TURN RIGHT INTO MELKREVIER ROAD, LEFT INTO R518 TO MARKIEN, RIGHT INTO MARKIEN TAXI RANK OFFLOAD AND LOAD, BACK TO R518 TO SHONGOANE VILLAGE OFFLOAD PROCEED TO LEPHALALE, TURN LEFT INTO R510, RIGHT INTO FOX ORDINDAAL STREET AND TURN LEFT INTO HENDRICK STREET, RIGHT INTO SHOPRITE TAXI RANK OFFLOAD AND LOAD OR PROCEED STRAIGHT AND TURN RIGHT INTO R517,TURN RIGHT INTO S10, TURN LEFT INTO PIKA STREET IN LEPHALALE,TURN RIGHT INTO HENDRICK STREET,TURN LEFT INTO SHOPRITE (LEPHALALE) TAXI RANK OFF LOAD AND LOAD, AND RETURN BACK SAME ROUTE UNTIL HAMMANSKRAAL, OFF LOAD AT HAMMANSKRAAL TAXI RANK,PROCEED STRAIGHT INTO PAUL KRUGER TURN LEFT INTO BOOM STREET AND TURN RIGHT INTO ANDRIES STREET AND TURN RIGHT INTO SCHEIDIENG STREET,AND TURN RIGHT INTO BOSMAN STREET AND TURN LEFT INTO THE BOSMAN DAIRY MALL TAXI RANK.

1) AOGPGP0127429 2) A FAKUDE 8406045772085 5	 254 TALL ROAD, LODIUM, TSHWANE, 1852 Mamelodi Local Long Distance Taxi Association
4) not available New OL	5) 1 x 15 (Seating)
6)	Gazette Number: GPGTSHW914 (17 Jul 2019)

7.1.) Proposed List of Routes

- 7.1.1.) Minibus taxi-type service
- 7.1.1.1. DENNEBOOM STATION MAIN TAXI RANK (Origin), CENTURION CBD MAIN TAXI RANK (Destination) -GPTSH(MALLDTA)2117(1001MY1001U900195637)From DenneboomTaxi rank turn left into Tsamaya Road proceed at Masakhane Bridge ¡V turn left into Watloo road proceed and join Watermeyer road, turn right into N4 highway proceed and turn left into N1 Johannesburg highway ¡V proceed until John Vorster Drive offramp ¡V proceed until Lenchen Avenue North ¡V turn right and turn left into Centurion Taxi Rank and return (Back to Denneboom) turn into South street and turn left into Hendrick Verwoed (R25)street change into John Vorster drive Witbank and proceed / turn left into Watermeyer road ¡V change into Watloo road and turn left into Zasm road into Denneboom Taxi Rank. fæ ALTENATIVE ROAD FROM DENNEBOOM TO CENTURION TAXI RANK

From Denneboom Taxi rank turn left to Tsamaya road, proceed straight to Sternvoort Road iV turn left into Petrolium road, proceed, turn right to Watloo Road, turn left into Pretoria Road proceed and turn right into Hans Strydjom road iV proceed straight and join Delmas road join Littleton road iV turn right into Centurion Taxi rank iV offload and load turn right into Botha street, again go back to Denneboom Taxi Rank in Mamelodi using the same route. fæ ALTENATIVE ROAD FROM CENTURION TO DENNEBOOM TAXI RANK

Turn left into Botha Ave, proceed turn right into M10, left into Sunderland Ridge, proceed to M10 Garsfontein, proceed pass R21, proceed pass M29 proceed pass M57, proceed pass M50 Delmas Road, proceed pass M33 into Lynwood Ridge, proceed pass M30 into Menlyn proceed pass Gildah Street proceed pass S. T. Barnard Road proceed pass M11 Atterbury Road proceed pass M6 Onbekend Road, proceed pass Silverlake, proceed to Circle pass over N4 Witbank Highway turn into Pretoria Road, proceed turn left into Simon Vermoeten Road ¡V proceed into Watlooo Road and turn into right into Tsamaya Road into Denneboom Taxi Rank.

- 7.1.1.2. Eerste Fabrieke (Eerste Fabrieke Station) (Origin), NELLMAPIUS MAIN TAXI RANK (Destination) -GPTSH(MALLDTA)2116(1000PP1001Q900195635)EERSTE FABRIEKE TAXI RANK TO LUSAKA VIA NELLMAPUIS From Eerste Fabrieke Taxi rank proceed turn left into Alwyn Street load and offload proceed into Traffic circle load and offload turn left into Hanstrydom road load and offload proceed turn right into Hatherley road load and offload proceed into Hatherley Cemetry and surrounding sections (Areas) load and offload turn and return back to Hanstrydom turn right proceed load and offload proceed turn right into Mohwelere Street load and offload proceed turn right to Hanstrydom proceed load and offload into Mahube Valley Maxcity proceed to StoffelPark load and offload return using the same route to Eerste Fabrieke Station.
- 7.1.1.3. DENNEBOOM/MAMELODI EAST TAXI RANK (Origin), DENNEBOOM\MAMELODI MAIN TAXI RANK (Destination) -GPTSH(MALLDTA)2115(1001QA1001P900195634)Dennboom into Tsamaya road and turn left and proceed into Stormvoel road proceed and pass Eersterus load and offload and proceed straight to East Lynn load and offload and proceed into Traffic Circle turn right into Fry Street proceed and turn left into Benswart Street proceed into Cordonia street offload and load proceed into Waverley Mall load and offload turn left into Heritzog proceed into Frates road and turn left load and offload proceed into Benswart Street turn right load and offload proceed into Voortrekker road load and offload proceed into Lavender road pass Wonderboom Junction load and offload proceed into Fred Nicholson Street load and offload proceed pass Eugen Marais Hospital load and offload proceed cross Voortrekker road load and offload turn right into Hendrick Verwoed Drive proceed and turn left into Benswart road load and offload proceed into Ired Nicholson Street stormvoel road load and offload proceed pass EastLynn load and offload pass Eersterus load and offload proceed into Denneboom.

7.1.1.4. MAMELODI DENNEBOOM TAXI RANK (Origin), Daveyton Square (Daveyton Square) (Destination) -GPTSH(MALLDTA) 2113(1001KB1000P610195630)From Mahube Maxcity Taxi Rank turn left into M8 proceed to Hans Strydom (Solomon Mahlangu) M10 road load and offload, pass Vista University load and offload proceed to Nellmaphius load and offload proceed to Trade Centre Six Fountains load and offload , proceed turn left into Graham road M6 (Onbekend), proceed pass Silverlakes offload and turn into R25 load and offload , proceed pass Wellbekend Police Station load and offload, turn left into R50 Delmas road proceed and turn right into Hollfontein road proceed into Ethwathwa proceed into Esselen street load and offload, proceed into the Circle turn left and proceed into SquareTaxi Rank load and offload using the same route back to Mamelodi Maxcity Taxi Rank.

On return:From Square Mall Taxi Rank turn right into Esselen street straight to the Circle Jan Heald street proceed straight to Kingsway road and turn right into Pretoria R51, proceed straight into M44 Bronkhorspruit road and turn left into Pamona M32, proceed straight into R24 and turn right, proceed into R21 to N1 North, proceed into N4 East ramp, proceed into Watermeyer off ramp North, proceed straight into Watloo road over Masakhane Bridge into Tsamaya turn right into Denneboom Taxi Rank load and offload, proceed into Tsamaya turn right and proceed to Mahube Maxcity Taxi Rank, turn back using the same route to Daveyton Square Taxi Rank.

From Square Mall Taxi Rank turn right into Esselen street straight to the Circle Jan Heald street proceed straight to Kingsway road and turn right straight to Springs road R51 turn right into M44 Bronkhorspruit road, turn left into M32

Pamona road, proceed into R23 and proceed into R21 to N1 North, proceed into Stormvoel offramp, proceed and turn right into Stormvoel road, proceed into baviaanspoort and turn left and proceed turn right into Eastlynn Satelite Taxi rank load and offload, proceed into Stormvoel road proceed load and offload pass Eersterust load and offload, proceed into Denlyn Satelite Taxi Rank load and offload, proceed into Tsamaya road turn right into Denneboom Taxi Rank load and offload, proceed to Mahube Maxcity Taxi Rank.

7.1.1.5. MAHUBE VALLEY (MAMELODI EAST) (Origin), Akasia (Northern Pretoria) (Destination) -

GPTSH(MALLDTA)2012A1(1000PR1201GG00195633)From Mamelodi East Taxi Rank (Mahube) turn left into Tsamaya Drive proceed at Balebogeng turn right into Cross Street proceed turn left into Ledwaba street proceed turn left into Sibande street proceed turn left into Tsomo Street proceed at the Traffic Circle turn left into Shabangu Street proceed at Maseko temporary allocated Taxi Rank load and turn right into Pitje Street proceed at Traffic Circle turn left into Sekhukhune Street proceed at Traffic Circle turn right into Kubone Street proceed at Traffic Circle turn left into Maphalla Street proceed at Traffic Circle load and turn left into Denneboom Drive proceed turn right at Stormvoel Road proceed turn right Jan Cotzee Street proceed at Spar Shopping Centre offload proceed at Baviaan Road turn right proceed turn left into Zambezi Drive using our original Road to Akasia and back.

7.1.1.6. MAHUBE VALLEY (MAMELODI EAST) (Origin), CENTURION CBD MAIN TAXI RANK (Destination) -

GPTSH(MALLDTA)2114(1000PR1001U900195631)From Mahube Maxcity Taxi Rank turn left to Hans Strydjom Road proceed turn left into Hector Peterson Avenue proceed to Lusaka at Trafic Circle on Konyane Street offload and load and get back to Hector Peterson Road proceed into Hector Peterson Avenue proceed past Kgarara Avenue on the left proceed past Tepanyeko Avenue on the right proceed pick - up at corner at Tshukudu street next to Victory General Dealer proceed past Meetsee - A - Bophelo Primary School on the right proceed past Benjamin Seema street proceed past Maswanganye street proceed past Benjamin Seema street on the right proceed Shubane Street on the left past Napasadi Street on the right proceed past the clinic on the left past Ndwandwa Street on the right past Rev. Smith Street on the right turn left into Hans Strydjom proceed past Shilovane Street proceed past Mohwelere street / Hintercand Avenue and Vista University Campus on the right proceed past Hartherland Landfill Road on the left proceed past Nellmapuis on the right proceed past Alwyn street on the right proceed past Pretoria road (104) proceed and turn right into the N4 Pretoria highway past Gateway industrial park on the right proceed to Simon Vermooten drive off- ramp on the left past Rousseau road off - ramp on the left past Watermeyer street off -ramp on the left proceed past CSIR on the left and turn left into the (N1) Johannesburg proceed past the King highway bridge proceed past Meiring Nause (M6) off - ramp on the laft proceed past Lynnwood road off- ramp on the left past Garsfontein road bridge (M10) proceed past Rigel Avenue off-ramp on the left proceed past OR Tambo International Airport (21) proceed at (M18) Botha Avenue. From (N1) Johannesburg South proceed on (M18) Botha Avenue and turn right into Alexandra roads proceed past Jean Avenue proceed past Agri company offices on the right offload and load proceed and turn left into john Vooster Drive (M17) proceed past the engine garage on the right proceed past the highveld Spar shopping centre on the right offload and load proceed past Golf Estate on the left offload and load proceed past Golf Estate on the left offload and load past Damelin College on the right on the right and proceed past Nellmapius Raod and turn right into South downs Mall drop off and load proceed and back with John Vooster Drive (M17) to the CBD Taxi Rank, Centurion Drop Off. RETURN JOURNEY

Pick- up from the CBD Taxi Rank in Centurion turn right into Lechen Avenue and turn right into South Street past Continental Tyres and Tiger Wheel and tyre and turn right into Heuwel Street proceed and turn left into John Vooster Drive 0(M17) proceed past the Centurion gate Mall and turn left into (N1) Polokwane Highway and proceed in the same route in reverse and drop – off Lusaka at the Traffic Circle on Kenyana street.

7.1.1.7. MAMELODI DENNEBOOM TAXI RANK (Origin), Akasia (Northern Pretoria) (Destination) -GPTSH(MALLDTA)2012(1001KB1201GG00170129)MAMELODI TO WONDERPARK FROM MAMELODI EAST TAXI RANK(MAHUBE) TURN RIGHT INTO HANS STRYDJOM, TURN LEFT INTO BAVIAANSPOORT WEG, PROCEED INTO ZAMBESI DRIVE, PROCEED PASS KOLONADE SHOPPING COMPLEX OFFLOADING, PROCEED PASS SINOVILLE. OFFLOAD AND PROCEED PASS WONDERBOOM STATION, OFFLOAD AND TURN LEFT INTO GERITZ MARITZ STREET, PROCEED AND TURN LEFT INTO BRITS ROAD, PROCEED AND TURN RIGHT INTO WONDERPARK SHOPPING CENTRE. OFFLOAD AND LOAD, RETURN BACK TO MAMELODI EAST (MAHUBE) TAXI RANK USING THE SAME ROUTE.

7.1.1.8. DENNEBOOM STATION MAIN TAXI RANK (Origin), Monsterloos (Greater Groblersdal Rural) (Destination) -GPTSH(MALLDTA)2011(1001MY520B5S10170127)FROM DENNEBOOM TAXI RANK VIA TSAMAYA ROAD, TURN LEFT AT HANS STRYDJOM ROAD, PROCEED AND JOIN R573 ROAD, TURN RIGHT AT MOLOTO ROAD, PROCEED STRAIGHT PAST KWAMHLANGA, TURN RIGHT AT MOTETI ROAD PAST PHILADELPHIA HOSPITAL. TURN LEFT AT R25 ROAD, PROCEED RIGHT AT R33 ROAD AND PROCEED PAST GROBLERSOAL THROUGH JAN VAN RIEBECK STREET, TURN LEFT AT MOTETEMA ROAD, PROCEED PAST MOTETEMA, PROCEED PAST TAFELKOP, TURN RIGHT AT R759 ROAD PROCEED AND GET INTO MONSERLUS TAXI RANK, OFFLOAD AND LOAD RETURN BACK TO DENNEBOOM TAXI RANK USING THE SAME ROUTE.

7.1.1.9. DENNEBOOM STATION MAIN TAXI RANK (Origin), BELLE OMBRE MAIN TAXI RANK (Destination) -GPTSH(MALLDTA)2001.A1(1001MY1001R900056746)FROM DENNEBOOM STATION MAIN TAXI RANK, LOAD, TURN LEFT INTO TSAMAYA ROAD, PROCEED INTO STORMVOEL ROAD, PROCEED TO WATLOO STATION, OFFLOAD AND LOAD, PROCEED TO EERSTERUS STATION, OFFLOAD AND LOAD, PROCEED TO EASTLY SHOPPING CENTER, OFFLOAD AND LOAD, PROCEED AND TURN LEFT INTO C.R SWART AVENUE, PROCEED INTO MICHEAL BRINK STREET, PROCEED TO VILLERIA, DROP OFF AN DLOAD, PROCEED TO GEZINA, DROP OFF AND LOAD, PROCEED AND TURN LEFT INTO HF VERWOERD 9TH AVENUE, DROP OFF AND LOAD, TURN RIGHT INTO DOCTOR SAVAGE ROAD, PROCEED TO HF VERWOERD HOSPITAL, DROP OFF AND LOAD, PROCEED AND TURN RIGHT INTO BLOED STREET, PROCEED TO PRINSLOO TAXI RANK, OFFLOA, PROCEED AND TURN RIGHT INTO JERUSALEM STREET, PROCEED AND TURN RIGHT INTO BOOM STREET, OFFLOAD, PROCEED TO MARABASTAD/BELLE OMBRE MAIN TAXI RANK, OFFLOAD AND LOAD,

RETURN ROUTE:

FROM MARABASTAD/BELLE OMBRE MAIN TAXI RANK, LOAD, TURN LEFT INTO BOOM STREET, TURN LEFT INTO VOORTEKKER ROAD, PROCEED AND TURN RIGHT INTO FREDERIKA STREET, OFFLOAD AND LOAD, TURN RIGHT INTO FRATES STRET, PROCEED AND TURN LEFT INTO MICHAEL BRINK STREET, OFFLOAD AND LOAD,...CONTINUE USING SAME ROUTE AS TAKEN WHEN COMING TO BELLE OMBRE, ALL THE WAY BACK TO DENNEBOOM STATIO MAIN TAXI RANK.

- 7.1.1.1 DENNEBOOM STATION MAIN TAXI RANK (Origin), BELLE OMBRE MAIN TAXI RANK (Destination) -GPTSH(MALLDTA)2001(1001MY1001R900056743)FROM DENNEBOOM STATION MAIN TAXI RANK, LOAD, TURN LEFT INTO TSAMAYA ROAD, PROCEED INTO STORMVOEL ROAD, PROCEED TO WATLOO STATION, OFFLOAD AND LOAD, PROCEED TO EERSTERUS STATION, OFFLOAD AND LOAD, PROCEED TO EASTLY SHOPPING CENTER, OFFLOAD AND LOAD, PROCEED AND TURN LEFT INTO C.R SWART AVENUE, PROCEED TO KILNER PARK SHOPPING CENTER, OFFLOAD AND LOAD, PROCEED AND TURN RIGHT INTO SOUTPANSBERG ROAD, OFFLOAD AND LOAD, PROCEED TO QUEENSWOOD SHOPPING CENTER, OFFLOAD AND LOAD, PROCEED TO RIETEN DALE OLD AGE HOSPITAL, OFFLOAD AND LOAD, PROCEED STRAIGHT INTO DOCTOR SAVAGE ROAD, TURN RIGHT INTO BLOED STREET, PROCEED TO BLOED STREET TAXI RANK, OFFLOAD, PROCEED AND TURN RIGHT INTO JERUSALEM STREET, OFFLOAD, TURN RIGHT INTO BOOM STREET, OFFLOAD, PROCEED TO MARABASTAD/BELLE OMBRE MAIN TAXI RANK, OFFLOAD AND LOAD, RETURN BACK USING THE SAME ROUTE.
- 7.1.1.1 DENNEBOOM STATION MAIN TAXI RANK (Origin), Pretorius & Van Der Waldt (Pretorius & Van Der Waldt) (Destination) - GPTSH(MALLDTA)2002(1001MY1000L800056748)FROM DENNEBOOM STATION MAIN TAXI RANK, LOAD, TURN LEFT INTO MASAKHANE ROAD, PROCEED STRAIGHT INTO WATLOO ROAD, TURN RIGHT INTO PRETORIA STREET, PROCEED TO SILVERTON, OFFLOAD AND LOAD, PROCEED STRAIGHT INTO CHURCH STREET, OFFLOAD AND LOAD, PROCEED AND TURN RIGHT INTO VAN DER WALT STREET, OFFLOAD AND LOAD.

RETURN ROUTE:

FROM PRETORIA VAN DER WALT STREET INFORMAL TAXI, LOAD, TURN RIGHT INTO BOOM STREET, TURN RIGHT INTO PRINSLOO STREET, PROCEED AND TURN LEFT INTO CHURCH STREET,...PROCEED USING THE SAME ROUTE BACK TO DENNEBOOM STATION MAIN TAXI RANK.

7.1.1.1 DENNEBOOM STATION MAIN TAXI RANK (Origin), BRONKHORSPRUIT MAIN TAXI RANK (Destination) -GPTSH(MALLDTA)2010.INP(1001MY10020800056761)FROM DENNEBOOM STATION MAIN TAXI RANK, LOAD, TURN LEFT INTO MASAKHANE ROAD, PROCEED STRAIGHT INTO WATLOO ROAD, TURN LEFT INTO CHURCH STREET, PROCEED SILVERTON, PROCEED INTO PRETORIA STREET, LOAD, PROCEED AND TURN LEFT INTO KRUGER STREET, PROCEED AND TURN RIGHT INTO BRONKHOSPRUIT MAIN TAXI RANK, OFFLAOD AND LOAD,

RETURN USING THE SAME ROUTE.

7.1.1.1 DENNEBOOM STATION MAIN TAXI RANK (Origin), FALBANK MAIN TAXI RANK* (Destination) -GPTSH(MALLDTA)2008.INP(1001MY10021S00056759)FROM DENNEBOOM STATION MAIN TAXI RANK, LOAD, TURN RIGHT INTO TSAMAYA ROAD, PROCEED AND TURN LEFT INTO HANS STRYDOM STREET, PROCEED STRAIGHT INTO R573, PROCEED AND TURN RIGHT INTO MOLOTO ROAD, PROCEED TO MOLOTO VILLAGE, OFFLOAD, PROCEED AND TURN INTO R568, PROCEED AND TURN LEFT INTO VALBANK ROAD, PROCEED AND TURN RIGHT INTO VALBANK MAIN TAXI RANK. OFFLOAD AND LOAD.

RETURN BACK USING SAME ROUTE

7.1.1.1 DENNEBOOM STATION MAIN TAXI RANK (Origin), KWANDEBELE – KWA MHLANGA MAIN TAXI RANK* (Destination) - GPTSH(MALLDTA)2007.INP(1001MY10021R00056758)FROM DENNEBOOM STATION MAIN TAXI RANK, LOAD, TURN RIGHT INTO TSAMAYA ROAD, PROCEED AND TURN LEFT INTO HANS STRYDOM ROAD, PROCEED STRAIGHT R573, PROCEED AND TURN RIGHT INTO MOLOTO ROAD, PROCEED AND TURN LEFT INTO KWA MHLANGA TAXI RANK, OFFLOAD AND LOAD.

RETURN BACK USING SAME ROUTE.

7.1.1.1 DENNEBOOM STATION MAIN TAXI RANK (Origin), MACHIDING MAIN TAXI RANK* (Destination) -

GPTSH(MALLDTA)2006.INP(1001MY10021Q00056755)FROM DENNEBOOM STATION MAIN TAXI RANK, LOAD, TURN RIGHT INTO TSAMAYA ROAD, TURN LEFT INTO HANS STRYDOM ROAD, PROCEED STRAIGHT INTO R573, PROCEED AND TURN RIGHT INTO MOLOTO ROAD, PROCEED AND PASS KWA MHLANGA, PROCEED AND TURN RIGHT INTO DENILTON TAXI RANK, OFFLOAD ONLY, PROCEED AND TURN RIGHT INTO MOLOTO ROAD, PROCEED AND TURN LEFT INTO MACHIDING ROAD, PROCEED AND TURN RIGHT INTO MACHIDING MAIN TAXI RANK, OFFLOAD AND LOAD.

RETURN BACK USING SAME ROUTE:

7.1.1.1 DENNEBOOM STATION MAIN TAXI RANK (Origin), MAMELODI DENNEBOOM TAXI RANK (Destination) -GPTSH(MALLDTA)2005(1001MY1001KB00056751)FROM DENNEBOOM TAXI RANK TURN RIGHT INTO TSAMAYA ROAD, PROCEED AND TURN RIGHT INTO SHILOVANE STREET, PROCEED AND TURN LEFT INTO HANS STRYDOM STREET, PROCEED AND TURN RIGHT INTO HECTOR PETERSON, PROCEED AND PASS PHASE 5 SECTION, PROCEED TO SECTION 11, OFFLOAD AND LOAD, PROCEED TO SECTION EXTENTION 22, OFFLOAD AND LOAD AFTER TRAFFIC CIRCLE MAKE A U-TURN INTO HECTOR PETERSON AND RETURN USING THE SAME ROUTE.

7.1.1.1 DENNEBOOM STATION MAIN TAXI RANK (Origin), MAMELODI DENNEBOOM TAXI RANK (Destination) -GPTSH(MALLDTA)2003(1001MY1001KB00056749)FROM DENNEBOOM TAXI RANK LOAD AND PROCEED AND TURN RIGHT INTO TSAMAYA, PROCEED AND TURN RIGHT INTO BUFFERZONE SECTION, OFFLOAD AND LOAD, PROCEED TO IKAGENG SECTION, OFFLOAD AND LOAD, PROCEED TO EXTENTION 6, OFFLOAD AND LOAD ALL THE WAY, PROCEED TO EXTENTION 5, OFFLOAD AND LOAD.

RETURN ROUTE, FROM EXTENTION 5 TO DENNEBOOOM, FROM EXTENTION FIVE LOAD, RETURN USING THE SAME ROUTE, LOADING AND OFFLOADNG ALL THE WAY.

7.1.1.1 DENNEBOOM STATION MAIN TAXI RANK (Origin), MAMELODI DENNEBOOM TAXI RANK (Destination) -GPTSH(MALLDTA)2004(1001MY1001KB00056750)FROM DENNEBOOM TAXI RANK, LOAD AND TURN RIGHT INTO TSAMAYA ROAD, OFFLOAD AND LOAD, PROCEED TO MAHUBE VALLEY, TURN RIGHT INTO BOKAMOSO ROAD, OFFLOAD AND LOAD, PROCEED AND TURN RIGHT INTO HECTOR PETERSON STREET, OFFLOAD AND LOAD, PROCEED AND TURN LEFT INTO TSAMAYA ROAD, OFFLOADN AND LOAD ALONG THE WAY, AND TURN LEFT INTO DENNEBOOM TAXI RANK, OFFLOAD AND LOAD.

RETURN USING SAME ROUTE

1) AOGPGP01274	30 2) PHILEMON BUSHANG SEROKA	3) PP 6010, MAMELODI EAST, TSHWANE, 0122
1	8012205720086	Mamelodi Local Long Distance Taxi Association
not available	New OL	5) 1 x 15 (Seating)
6)		Gazette Number: GPGTSHW914 (17 Jul 2019)
6)		Gazette Number: GPG1SHW914 (17 Jul 2019)

7.1.) Proposed List of Routes

7.1.1.) Minibus taxi-type service

7.1.1.1. DENNEBOOM STATION MAIN TAXI RANK (Origin), BELLE OMBRE MAIN TAXI RANK (Destination) -GPTSH(MALLDTA)2001(1001MY1001R900056743)FROM DENNEBOOM STATION MAIN TAXI RANK, LOAD, TURN LEFT INTO TSAMAYA ROAD, PROCEED INTO STORMVOEL ROAD, PROCEED TO WATLOO STATION, OFFLOAD AND LOAD, PROCEED TO EERSTERUS STATION, OFFLOAD AND LOAD, PROCEED TO EASTLY SHOPPING CENTER, OFFLOAD AND LOAD, PROCEED AND TURN LEFT INTO C.R SWART AVENUE, PROCEED TO KILNER PARK SHOPPING CENTER, OFFLOAD AND LOAD, PROCEED AND TURN RIGHT INTO SOUTPANSBERG ROAD, OFFLOAD AND LOAD, PROCEED TO QUEENSWOOD SHOPPING CENTER, OFFLOAD AND LOAD, PROCEED TO RIETEN DALE OLD AGE HOSPITAL, OFFLOAD AND LOAD, PROCEED STRAIGHT INTO DOCTOR SAVAGE ROAD, TURN RIGHT INTO BLOED STREET, PROCEED TO BLOED STREET TAXI RANK, OFFLOAD, PROCEED AND TURN RIGHT INTO JERUSALEM STREET, OFFLOAD, TURN RIGHT INTO BOOM STREET, OFFLOAD, PROCEED TO MARABASTAD/BELLE OMBRE MAIN TAXI RANK, OFFLOAD AND LOAD, RETURN BACK USING THE SAME ROUTE.

7.1.1.2. DENNEBOOM STATION MAIN TAXI RANK (Origin), Monsterloos (Greater Groblersdal Rural) (Destination) -GPTSH(MALLDTA)2011(1001MY520B5S10170127)FROM DENNEBOOM TAXI RANK VIA TSAMAYA ROAD, TURN LEFT AT HANS STRYDJOM ROAD, PROCEED AND JOIN R573 ROAD, TURN RIGHT AT MOLOTO ROAD, PROCEED STRAIGHT PAST KWAMHLANGA, TURN RIGHT AT MOTETI ROAD PAST PHILADELPHIA HOSPITAL. TURN LEFT AT R25 ROAD, PROCEED RIGHT AT R33 ROAD AND PROCEED PAST GROBLERSOAL THROUGH JAN VAN

RIEBECK STREET, TURN LEFT AT MOTETEMA ROAD, PROCEED PAST MOTETEMA, PROCEED PAST TAFELKOP, TURN RIGHT AT R759 ROAD PROCEED AND GET INTO MONSERLUS TAXI RANK, OFFLOAD AND LOAD RETURN BACK TO DENNEBOOM TAXI RANK USING THE SAME ROUTE.

- 7.1.1.3. MAMELODI DENNEBOOM TAXI RANK (Origin), Akasia (Northern Pretoria) (Destination) -GPTSH(MALLDTA)2012(1001KB1201GG00170129)MAMELODI TO WONDERPARK FROM MAMELODI EAST TAXI RANK(MAHUBE) TURN RIGHT INTO HANS STRYDJOM, TURN LEFT INTO BAVIAANSPOORT WEG, PROCEED INTO ZAMBESI DRIVE, PROCEED PASS KOLONADE SHOPPING COMPLEX OFFLOADING, PROCEED PASS SINOVILLE. OFFLOAD AND PROCEED PASS WONDERBOOM STATION, OFFLOAD AND TURN LEFT INTO GERITZ MARITZ STREET, PROCEED AND TURN LEFT INTO BRITS ROAD, PROCEED AND TURN RIGHT INTO WONDERPARK SHOPPING CENTRE. OFFLOAD AND LOAD, RETURN BACK TO MAMELODI EAST (MAHUBE) TAXI RANK USING THE SAME ROUTE.
- 7.1.1.4. DENNEBOOM STATION MAIN TAXI RANK (Origin), MACHIDING MAIN TAXI RANK* (Destination) -GPTSH(MALLDTA)2006.INP(1001MY10021Q00056755)FROM DENNEBOOM STATION MAIN TAXI RANK, LOAD, TURN RIGHT INTO TSAMAYA ROAD, TURN LEFT INTO HANS STRYDOM ROAD, PROCEED STRAIGHT INTO R573, PROCEED AND TURN RIGHT INTO MOLOTO ROAD, PROCEED AND PASS KWA MHLANGA, PROCEED AND TURN RIGHT INTO DENILTON TAXI RANK, OFFLOAD ONLY, PROCEED AND TURN RIGHT INTO MOLOTO ROAD, PROCEED AND TURN LEFT INTO MACHIDING ROAD, PROCEED AND TURN RIGHT INTO MOLOTO ROAD, RIGHT INTO DENILTON TAXI RANK, OFFLOAD ONLY, PROCEED AND TURN RIGHT INTO MACHIDING MAIN TAXI RANK, OFFLOAD AND LOAD.

RETURN BACK USING SAME ROUTE:

7.1.1.5. DENNEBOOM STATION MAIN TAXI RANK (Origin), KWANDEBELE – KWA MHLANGA MAIN TAXI RANK* (Destination) - GPTSH(MALLDTA)2007.INP(1001MY10021R00056758)FROM DENNEBOOM STATION MAIN TAXI RANK, LOAD, TURN RIGHT INTO TSAMAYA ROAD, PROCEED AND TURN LEFT INTO HANS STRYDOM ROAD, PROCEED STRAIGHT R573, PROCEED AND TURN RIGHT INTO MOLOTO ROAD, PROCEED AND TURN LEFT INTO KWA MHLANGA TAXI RANK, OFFLOAD AND LOAD.

RETURN BACK USING SAME ROUTE.

7.1.1.6. DENNEBOOM STATION MAIN TAXI RANK (Origin), FALBANK MAIN TAXI RANK* (Destination) -GPTSH(MALLDTA)2008.INP(1001MY10021S00056759)FROM DENNEBOOM STATION MAIN TAXI RANK, LOAD, TURN RIGHT INTO TSAMAYA ROAD, PROCEED AND TURN LEFT INTO HANS STRYDOM STREET, PROCEED STRAIGHT INTO R573, PROCEED AND TURN RIGHT INTO MOLOTO ROAD, PROCEED TO MOLOTO VILLAGE, OFFLOAD, PROCEED AND TURN INTO R568, PROCEED AND TURN LEFT INTO VALBANK ROAD, PROCEED AND TURN RIGHT INTO VALBANK MAIN TAXI RANK. OFFLOAD AND LOAD.

RETURN BACK USING SAME ROUTE

7.1.1.7. DENNEBOOM STATION MAIN TAXI RANK (Origin), BRONKHORSPRUIT MAIN TAXI RANK (Destination) -GPTSH(MALLDTA)2010.INP(1001MY10020800056761)FROM DENNEBOOM STATION MAIN TAXI RANK, LOAD, TURN LEFT INTO MASAKHANE ROAD, PROCEED STRAIGHT INTO WATLOO ROAD, TURN LEFT INTO CHURCH STREET, PROCEED SILVERTON, PROCEED INTO PRETORIA STREET, LOAD, PROCEED AND TURN LEFT INTO KRUGER STREET, PROCEED AND TURN RIGHT INTO BRONKHOSPRUIT MAIN TAXI RANK, OFFLAOD AND LOAD,

RETURN USING THE SAME ROUTE.

7.1.1.8. MAMELODI DENNEBOOM TAXI RANK (Origin), Daveyton Square (Daveyton Square) (Destination) -GPTSH(MALLDTA) 2113(1001KB1000P610195630)From Mahube Maxcity Taxi Rank turn left into M8 proceed to Hans Strydom (Solomon Mahlangu) M10 road load and offload, pass Vista University load and offload proceed to Nellmaphius load and offload proceed to Trade Centre Six Fountains load and offload , proceed turn left into Graham road M6 (Onbekend), proceed pass Silverlakes offload and turn into R25 load and offload , proceed pass Wellbekend Police Station load and offload, turn left into R50 Delmas road proceed and turn right into Hollfontein road proceed into Ethwathwa proceed into Esselen street load and offload, proceed into the Circle turn left and proceed into SquareTaxi Rank load and offload using the same route back to Mamelodi Maxcity Taxi Rank.

On return:From Square Mall Taxi Rank turn right into Esselen street straight to the Circle Jan Heald street proceed straight to Kingsway road and turn right into Pretoria R51, proceed straight into M44 Bronkhorspruit road and turn left into Pamona M32, proceed straight into R24 and turn right, proceed into R21 to N1 North, proceed into N4 East ramp, proceed into Watermeyer off ramp North, proceed straight into Watloo road over Masakhane Bridge into Tsamaya turn right into Denneboom Taxi Rank load and offload, proceed into Tsamaya turn right and proceed to Mahube Maxcity Taxi Rank, turn back using the same route to Daveyton Square Taxi Rank.

From Square Mall Taxi Rank turn right into Esselen street straight to the Circle Jan Heald street proceed straight to Kingsway road and turn right straight to Springs road R51 turn right into M44 Bronkhorspruit road, turn left into M32

Pamona road, proceed into R23 and proceed into R21 to N1 North, proceed into Stormvoel offramp, proceed and turn right into Stormvoel road, proceed into baviaanspoort and turn left and proceed turn right into Eastlynn Satelite Taxi rank load and offload, proceed into Stormvoel road proceed load and offload pass Eersterust load and offload, proceed into Denlyn Satelite Taxi Rank load and offload, proceed into Tsamaya road turn right into Denneboom Taxi Rank load and offload, proceed to Mahube Maxcity Taxi Rank.

7.1.1.9. MAHUBE VALLEY (MAMELODI EAST) (Origin), CENTURION CBD MAIN TAXI RANK (Destination) -

GPTSH(MALLDTA)2114(1000PR1001U900195631)From Mahube Maxcity Taxi Rank turn left to Hans Strydjom Road proceed turn left into Hector Peterson Avenue proceed to Lusaka at Trafic Circle on Konyane Street offload and load and get back to Hector Peterson Road proceed into Hector Peterson Avenue proceed past Kgarara Avenue on the left proceed past Tepanyeko Avenue on the right proceed pick - up at corner at Tshukudu street next to Victory General Dealer proceed past Meetsee – A – Bophelo Primary School on the right proceed past Benjamin Seema street proceed past Maswanganye street proceed past Benjamin Seema street on the right proceed Shubane Street on the left past Napasadi Street on the right proceed past the clinic on the left past Ndwandwa Street on the right past Rev. Smith Street on the right turn left into Hans Strydjom proceed past Shilovane Street proceed past Mohwelere street / Hintercand Avenue and Vista University Campus on the right proceed past Hartherland Landfill Road on the left proceed past Nellmapuis on the right proceed past Alwyn street on the right proceed past Pretoria road (104) proceed and turn right into the N4 Pretoria highway past Gateway industrial park on the right proceed to Simon Vermooten drive off- ramp on the left past Rousseau road off - ramp on the left past Watermeyer street off -ramp on the left proceed past CSIR on the left and turn left into the (N1) Johannesburg proceed past the King highway bridge proceed past Meiring Nause (M6) off - ramp on the laft proceed past Lynnwood road off- ramp on the left past Garsfontein road bridge (M10) proceed past Rigel Avenue off-ramp on the left proceed past OR Tambo International Airport (21) proceed at (M18) Botha Avenue. From (N1) Johannesburg South proceed on (M18) Botha Avenue and turn right into Alexandra roads proceed past Jean Avenue proceed past Agri company offices on the right offload and load proceed and turn left into john Vooster Drive (M17) proceed past the engine garage on the right proceed past the highveld Spar shopping centre on the right offload and load proceed past Golf Estate on the left offload and load proceed past Golf Estate on the left offload and load past Damelin College on the right on the right and proceed past Nellmapius Raod and turn right into South downs Mall drop off and load proceed and back with John Vooster Drive (M17) to the CBD Taxi Rank, Centurion Drop Off. RETURN JOURNEY

Pick- up from the CBD Taxi Rank in Centurion turn right into Lechen Avenue and turn right into South Street past Continental Tyres and Tiger Wheel and tyre and turn right into Heuwel Street proceed and turn left into John Vooster Drive 0(M17) proceed past the Centurion gate Mall and turn left into (N1) Polokwane Highway and proceed in the same route in reverse and drop – off Lusaka at the Traffic Circle on Kenyana street.

7.1.1.1 MAHUBE VALLEY (MAMELODI EAST) (Origin), Akasia (Northern Pretoria) (Destination) -

GPTSH(MALLDTA)2012A1(1000PR1201GG00195633)From Mamelodi East Taxi Rank (Mahube) turn left into Tsamaya Drive proceed at Balebogeng turn right into Cross Street proceed turn left into Ledwaba street proceed turn left into Sibande street proceed turn left into Tsomo Street proceed at the Traffic Circle turn left into Shabangu Street proceed at Maseko temporary allocated Taxi Rank load and turn right into Pitje Street proceed at Traffic Circle turn left into Sekhukhune Street proceed at Traffic Circle turn left into Maphalla Street proceed at Traffic Circle load and turn right into Denneboom Drive proceed turn right at Stormvoel Road proceed turn right Jan Cotzee Street proceed at Spar Shopping Centre offload proceed at Baviaan Road turn right proceed turn left into Zambezi Drive using our original Road to Akasia and back.

- 7.1.1.1 DENNEBOOM/MAMELODI EAST TAXI RANK (Origin), DENNEBOOM/MAMELODI MAIN TAXI RANK (Destination) -GPTSH(MALLDTA)2115(1001QA1001P900195634)Dennboom into Tsamaya road and turn left and proceed into Stormvoel road proceed and pass Eersterus load and offload and proceed straight to East Lynn load and offload and proceed into Traffic Circle turn right into Fry Street proceed and turn left into Benswart Street proceed into Cordonia street offload and load proceed into Waverley Mall load and offload turn left into Heritzog proceed into Frates road and turn left load and offload proceed into Benswart Street turn right load and offload proceed into D. F. Malan Drive proceed into Mayville mall load and offload using Van Rensberg road turn right Mansfield Ave proceed into Fred Nicholson Street load and offload proceed pass Eugen Marais Hospital load and offload proceed cross Voortrekker road load and offload turn right into Hendrick Verwoed Drive proceed and turn left into Benswart road load and offload proceed and turn left into Stormvoel road load and offload proceed pass EastLynn load and offload pass Eersterus load and offload proceed into Treed into Denneboom.
- 7.1.1.1 Eerste Fabrieke (Eerste Fabrieke Station) (Origin), NELLMAPIUS MAIN TAXI RANK (Destination) -GPTSH(MALLDTA)2116(1000PP1001Q900195635)EERSTE FABRIEKE TAXI RANK TO LUSAKA VIA NELLMAPUIS From Eerste Fabrieke Taxi rank proceed turn left into Alwyn Street load and offload proceed into Traffic circle load and offload turn left into Hanstrydom road load and offload proceed turn right into Hatherley road load and offload proceed into Hatherley Cemetry and surrounding sections (Areas) load and offload turn and return back to Hanstrydom turn right proceed load and offload proceed turn right into Mohwelere Street load and offload proceed turn right to Hanstrydom proceed load and offload into Mahube Valley Maxcity proceed to StoffelPark load and offload return using the same route to Eerste Fabrieke Station.
- 7.1.1.1 DENNEBOOM STATION MAIN TAXI RANK (Origin), CENTURION CBD MAIN TAXI RANK (Destination) -GPTSH(MALLDTA)2117(1001MY1001U900195637)From DenneboomTaxi rank turn left into Tsamaya Road proceed at Masakhane Bridge ¡V turn left into Watloo road proceed and join Watermeyer road, turn right into N4 highway proceed

and turn left into N1 Johannesburg highway iV proceed until John Vorster Drive offramp iV proceed until Lenchen Avenue North iV turn right and turn left into Centurion Taxi Rank and return (Back to Denneboom) turn into South street and turn left into Hendrick Verwoed (R25)street change into John Vorster drive Witbank and proceed / turn left into Watermeyer road iV change into Watloo road and turn left into Zasm road into Denneboom Taxi Rank. fæ ALTENATIVE ROAD FROM DENNEBOOM TO CENTURION TAXI RANK

From Denneboom Taxi rank turn left to Tsamaya road, proceed straight to Sternvoort Road _iV turn left into Petrolium road, proceed, turn right to Watloo Road, turn left into Pretoria Road proceed and turn right into Hans Strydjom road _iV proceed straight and join Delmas road join Littleton road _iV turn right into Centurion Taxi rank _iV offload and load turn right into Botha street, again go back to Denneboom Taxi Rank in Mamelodi using the same route. fæ ALTENATIVE ROAD FROM CENTURION TO DENNEBOOM TAXI RANK

Turn left into Botha Ave, proceed turn right into M10, left into Sunderland Ridge, proceed to M10 Garsfontein, proceed pass R21, proceed pass M29 proceed pass M57, proceed pass M50 Delmas Road, proceed pass M33 into Lynwood Ridge, proceed pass M30 into Menlyn proceed pass Gildah Street proceed pass S. T. Barnard Road proceed pass M11 Atterbury Road proceed pass M6 Onbekend Road, proceed pass Silverlake, proceed to Circle pass over N4 Witbank Highway turn into Pretoria Road, proceed turn left into Simon Vermoeten Road ¡V proceed into Watlooo Road and turn into right into Tsamaya Road into Denneboom Taxi Rank.

7.1.1.1 DENNEBOOM STATION MAIN TAXI RANK (Origin), BELLE OMBRE MAIN TAXI RANK (Destination) -

GPTSH(MALLDTA)2001.A1(1001MY1001R900056746)FROM DENNEBOOM STATION MAIN TAXI RANK, LOAD, TURN LEFT INTO TSAMAYA ROAD, PROCEED INTO STORMVOEL ROAD, PROCEED TO WATLOO STATION, OFFLOAD AND LOAD, PROCEED TO EERSTERUS STATION, OFFLOAD AND LOAD, PROCEED TO EASTLY SHOPPING CENTER, OFFLOAD AND LOAD, PROCEED AND TURN LEFT INTO C.R SWART AVENUE, PROCEED INTO MICHEAL BRINK STREET, PROCEED TO VILLERIA, DROP OFF AN DLOAD, PROCEED TO GEZINA, DROP OFF AND LOAD, PROCEED AND TURN LEFT INTO HF VERWOERD 9TH AVENUE, DROP OFF AND LOAD, TURN RIGHT INTO DOCTOR SAVAGE ROAD, PROCEED TO HF VERWOERD HOSPITAL, DROP OFF AND LOAD, PROCEED AND TURN RIGHT INTO BLOED STREET, PROCEED TO PRINSLOO TAXI RANK, OFFLOA, PROCEED AND TURN RIGHT INTO JERUSALEM STREET, PROCEED AND TURN RIGHT INTO BOOM STREET, OFFLOAD, PROCEED TO MARABASTAD/BELLE OMBRE MAIN TAXI RANK, OFFLOAD AND LOAD,

RETURN ROUTE:

FROM MARABASTAD/BELLE OMBRE MAIN TAXI RANK, LOAD, TURN LEFT INTO BOOM STREET, TURN LEFT INTO VOORTEKKER ROAD, PROCEED AND TURN RIGHT INTO FREDERIKA STREET, OFFLOAD AND LOAD, TURN RIGHT INTO FRATES STRET, PROCEED AND TURN LEFT INTO MICHAEL BRINK STREET, OFFLOAD AND LOAD,...CONTINUE USING SAME ROUTE AS TAKEN WHEN COMING TO BELLE OMBRE, ALL THE WAY BACK TO DENNEBOOM STATIO MAIN TAXI RANK.

7.1.1.1 DENNEBOOM STATION MAIN TAXI RANK (Origin), Pretorius & Van Der Waldt (Pretorius & Van Der Waldt) (Destination) - GPTSH(MALLDTA)2002(1001MY1000L800056748)FROM DENNEBOOM STATION MAIN TAXI RANK, LOAD, TURN LEFT INTO MASAKHANE ROAD, PROCEED STRAIGHT INTO WATLOO ROAD, TURN RIGHT INTO PRETORIA STREET, PROCEED TO SILVERTON, OFFLOAD AND LOAD, PROCEED STRAIGHT INTO CHURCH STREET, OFFLOAD AND LOAD, PROCEED AND TURN RIGHT INTO VAN DER WALT STREET, OFFLOAD AND LOAD.

RETURN ROUTE:

FROM PRETORIA VAN DER WALT STREET INFORMAL TAXI, LOAD, TURN RIGHT INTO BOOM STREET, TURN RIGHT INTO PRINSLOO STREET, PROCEED AND TURN LEFT INTO CHURCH STREET,...PROCEED USING THE SAME ROUTE BACK TO DENNEBOOM STATION MAIN TAXI RANK.

7.1.1.1 DENNEBOOM STATION MAIN TAXI RANK (Origin), MAMELODI DENNEBOOM TAXI RANK (Destination) -GPTSH(MALLDTA)2003(1001MY1001KB00056749)FROM DENNEBOOM TAXI RANK LOAD AND PROCEED AND TURN RIGHT INTO TSAMAYA, PROCEED AND TURN RIGHT INTO BUFFERZONE SECTION, OFFLOAD AND LOAD, PROCEED TO IKAGENG SECTION, OFFLOAD AND LOAD, PROCEED TO EXTENTION 6, OFFLOAD AND LOAD ALL THE WAY, PROCEED TO EXTENTION 5, OFFLOAD AND LOAD.

RETURN ROUTE, FROM EXTENTION 5 TO DENNEBOOOM, FROM EXTENTION FIVE LOAD, RETURN USING THE SAME ROUTE, LOADING AND OFFLOADNG ALL THE WAY.

7.1.1.1 DENNEBOOM STATION MAIN TAXI RANK (Origin), MAMELODI DENNEBOOM TAXI RANK (Destination) -GPTSH(MALLDTA)2004(1001MY1001KB00056750)FROM DENNEBOOM TAXI RANK, LOAD AND TURN RIGHT INTO TSAMAYA ROAD, OFFLOAD AND LOAD, PROCEED TO MAHUBE VALLEY, TURN RIGHT INTO BOKAMOSO ROAD, OFFLOAD AND LOAD, PROCEED AND TURN RIGHT INTO HECTOR PETERSON STREET, OFFLOAD AND LOAD, PROCEED AND TURN LEFT INTO TSAMAYA ROAD, OFFLOADN AND LOAD ALONG THE WAY, AND TURN LEFT INTO DENNEBOOM TAXI RANK, OFFLOAD AND LOAD.

RETURN USING SAME ROUTE

7.1.1.1 DENNEBOOM STATION MAIN TAXI RANK (Origin), MAMELODI DENNEBOOM TAXI RANK (Destination) -

GPTSH(MALLDTA)2005(1001MY1001KB00056751)FROM DENNEBOOM TAXI RANK TURN RIGHT INTO TSAMAYA ROAD, PROCEED AND TURN RIGHT INTO SHILOVANE STREET, PROCEED AND TURN LEFT INTO HANS STRYDOM STREET, PROCEED AND TURN RIGHT INTO HECTOR PETERSON, PROCEED AND PASS PHASE 5 SECTION, PROCEED TO SECTION 11, OFFLOAD AND LOAD, PROCEED TO SECTION EXTENTION 22, OFFLOAD AND LOAD AFTER TRAFFIC CIRCLE MAKE A U-TURN INTO HECTOR PETERSON AND RETURN USING THE SAME ROUTE.

1) AOGPGP0127431	2) ESTHER MATHIBELA 6305270567081	31 3) BLOCK 1748, SOSHANGUVE, TSHWANE, 015	52
3		Menlyn Taxi Association	
not available	New OL	5) 1 x 15 (Seating)	
6)		Gazette Number: GPGTSHW914 (17 Jul 2019)	

7.1.) Proposed List of Routes

7.1.1.) Minibus taxi-type service

7.1.1.1. BELLE OMBRE STATION MAIN TAXI RANK (Origin), GASFONTEIN MAIN TAXI RANK (Destination) -GPTSHMEPTA2302(1001RA1001UI00055451)FROM BELLE-OMBRE STATION MAIN TAXI RANK, LOAD, PROCEED INTO SCHUBART STREET, TURN LEFT INTO STRUBEN STREET, PROCEED AND TURN RIGHT INTO PRINSLOO STREET SUB-RANK, PROCEED WITH PRINSLOO STREET AND TURN LEFT INTO SCHOEMAN STREET, JOIN PARK STREET, LOAD AND OFF-LOAD, TURN RIGHT INTO KIRKNNESS STREET, LOAD AND OFF-LOAD, TURN LEFT INTO LYNWOOD ROAD, LOAD AND OFF-LOAD, PROCEED WITH LYNWOOD ROAD AND TURN RIGHT INTO GLENWOOD, ROAD LOAD AND OFF-LOAD, JOIN JACQUELINE ROAD AND PROCEED TO GARSFONTEIN EXTENSION 10 TAXI RANK, DROP OFF AND LOAD.

RETURN USING SAME ROUTE.

- 7.1.1.2. BELLE OMBRE STATION MAIN TAXI RANK (Origin), MORELETA PARK TAXI RANK (Destination) -GPTSHMEPTA2305(1001RA1001UL00055456)FROM BELLE-OMBRE STATION MAIN TAXI RANK, LOAD, JOIN SCHUBART STREET, TURN LEFT INTO STRUBEN STREET, PROCEED AND TURN RIGHT INTO TO PRINSLOO STREET SUB-RANK, PROCEED AND TURN LEFT INTO RISSIK STREET, LOAD AND OFF-LOAD PROCEED TO WALKER STREET, LOAD AND OFF-LOAD, PROCEED TO CHARLES STREET, LOAD AND OFF-LOAD, TURN RIGHT INTO ATTERBURY ROAD, LOAD AND OFF-LOAD AT MENLYN CENTRE, TURN RIGHT INTO LOIS STREET, TURN LEFT INTO GARSFONTEIN ROAD, LOAD AND OFF-LOAD, TURN RIGHT INTO RUBENSTEIN ROAD, LOAD AND OFF-LOAD, TURN LEFT INTO WEKKER STREET, LOAD AND OFF-LOAD, TURN RIGHT INTO JACQUES STREET, TURN LEFT INTO RUBENSTEIN ROAD, LOAD AND OFF-LOAD, TURN LEFT INTO HANS STRYDOM STREET, TURN LEFT INTO GEN. LOUIS BOTHA AVENUE, LOAD AND OFF-LOAD, TURN LEFT INTO GARSFONTEIN ROAD, TURN RIGHT INTO LOIS STREET, PROCEED INTO GARSFONTEIN ROAD AND OFF-LOAD.
- 7.1.1.3. LYNWOODRIDGE SHOPPING CENTRE TAXI RANK (TEMPORARY ALLOCATED RANK) (Origin), BOSCHKOP TEMPORARY ALLOCATED TAXI RANK (Destination) - GPTSHBOTA0602(1000MH1000MI00052438)FROM LYNWOOD TEMPORARY ALLOCATED TAXI RANK, LOAD, TURN LEFT TO FREESIE STREET, TURN LEFT INTO JACKOBSON DRIVE, TURN LEFT INTO M6 (LYNNWOOD ROAD), PROCEED STRAIGHT TO ZWAVESPORT, OFFLOAD AND LOAD ALONG THE WAY, PROCEED STRAIGHT TO TIEGERPOORT PLOTS, OFFLOAD AND LOAD, PROCEED AND TURN RIGHT INTO R25, TURN LEFT INTO GTA SHOPPING CENTRE, OFFLOAD AND LOAD,

RETURN ROUTE. FROM BOSCHKOP TEMPORARY ALLOCATED TAXI RANK, LOAD, PROCEED INTO R25, TURN LEFT TO R515, PROCEED AND TURN LEFT INTO R631, OFFLOAD AND LOAD, PROCEED TO TIERGERPOORT PLOTS, OFFLOAD AND LOAD, PROCEED STRAIGHT TO ZWAVESPORT, OFFLOAD AND LOAD, PROCEED STRAIGHT TO BOSCHKOP POLICE STATION, OFFLOAD AND LOAD, PROCEED STRAIGHT TO MOOIPLAAS, OFFLOAD AND LOAD, PROCEED STRAIGHT TO M6 WAPADRAND, OFFLOAD AND LOAD, PROCEED STRAIGHT TO LYNNWOOD SHOPPING CENTRE, OFFLOAD AND LOAD.

7.1.1.4. LYNNWOOD TEMPORARY ALLOCATED RANK (Origin), MOOIKLOOF TEMPORARY ALLOCATED TAXI RANK (Destination) - GPTSHBOTA0603(1000MH1001MC00052439)FROM LYNNWOOD TEMPORARY ALLOCATED TAXI RANK, LOAD, TURN LEFT INTO FRASIEER STREET, TURN LEFT INTO JACKOBSON DRIVE, TURN LEFT INTO M6 LYNNWOOD ROAD, OFFLOAD AND LOAD, TURN RIGHT INTO M10 (HANS STRYDOM ROAD), OFFLOAD AND LOAD, PROCEED AND TURN LEFT INTO M11, OFFLOAD AND LOAD, PROCEED TO MOOIKLOOF, OFFLOAD AND LOAD.

RETURN ROUTE

FROM MOOIKLOOF JOIN M11, PRECEDE STRAIGHT INTO M6 (LYNNWOOD ROAD), OFFLOAD AND ROAD, PROCEED AND TURN RIGHT INTO LYNNWOOD SHOPPING CENTRE.

- 7.1.1.5. BELLE OMBRE STATION MAIN TAXI RANK (Origin), FARIE GLEN MAIN TAXI RANK (Destination) -GPTSHMEPTA2303(1001RA1001UJ00055453)FROM BELLE-OMBRE STATION MAIN TAXI RANK, LOAD, PROCEED INTO SCHUBART STREET, TURN LEFT INTO STRUBEN STREET, PROCEED AND TURN RIGHT INTO PRINSLOO STREET SUB-RANK, PROCEED WITH PRINSLOO STREET AND TURN LEFT INTO SCHOEMAN STREET, JOIN PARK STREET, LOAD AND OFF-LOAD, TURN RIGHT INTO KIRKNNESS STREET, LOAD AND OFF-LOAD, TURN LEFT INTO LYNWOOD ROAD, LOAD AND OFF-LOAD, PROCEED WITH LYNWOOD ROAD AND TURN RIGHT INTO ATTERBURY ROAD, OFFLOAD AND LOAD, TURN LEFT INTO CLIFFENDALE ROAD, PROCEED TO OLD FARM ROAD, TURN RIGHT INTO OBERON STREET, LOAD AND OFF-LOAD, TURN LEFT INTO ATTERBURY ROAD, LOAD AND OFF-LOAD, TURN RIGHT INTO HANS STRYDOM DRIVE. PROCEED AND TURN RIGHT INTO ATTEBURY ROAD. SAME ROUTE OPPOSITE TO BELLE-OMBRE USING THE SAME ROUTE UP TO SKINNER STREET. PROCEED WITH SKINNER STREET AND TURN RIGHT INTO VAN DER WALT STREET. PROCEED AND TURN LEFT INTO BLOED STREET. PROCEED AND TURN RIGHT INTO JERUSALEM STREET. PROCEED AND TURN RIGHT INTO BLOED STREET. PROCEED AND TURN LEFT INTO BELLE-OMBRE STATION MAIN TAXI RANK.
- 7.1.1.6. BELLE OMBRE STATION MAIN TAXI RANK (Origin), CONSTANTIA PARK TAXI RANK (Destination) -GPTSHMEPTA2304(1001RA1001UK00055454)FROM BELLE-OMBRE STATION MAIN TAXI RANK, LOAD, PROCEED INTO SCHUBART STREET, TURN LEFT INTO STRUBEN STREET, PROCEED AND TURN RIGHT INTO TO PRINSLOO STREET SUB-RANK, PROCEED WITH PRINSLOO STREET, TURN LEFT INTO RISSIK STREET, LOAD AND OFF-LOAD, PROCEED WITH RISSIK STREET INTO WALKER STREET, LOAD AND OFF-LOAD, PROCEED TO CHARLES STREET, TURN RIGHT INTO FERHESEN STREET, LOAD AND OFF-LOAD AT BROOKLYN SQUARE, JOIN WATERKLOOF ROAD AND TURN LEFT INTO ALBERT STREET, TURN RIGHT INTO DELY ROAD, LOAD AND OFF-LOAD, PROCEED TO LOIS STREET AND TURN LEFT INTO ROSSLYN STREET, LOAD AND OFF-LOAD, TURN RIGHT AT GEN-LOUIS BOTHA DRIVE, TURN LEFT INTO ISSISMUTS STREET, LOAD AND OFF-LOAD, TURN LEFT INTO GARSFONTEIN ROAD, PROCEED TO DELY ROAD, ENTER CONSTANTIA PARK TAXI RANK, OFFLOAD AND LOAD,

FOLLOW THE SAME ROUTE BACK TO BELLE-OMBRE VIA VAN DER WALT STREET, TURN LEFT INTO BLOED STREET, PROCEED AND JOIN JERUSALEM STREET. PROCEED AND TURN RIGHT INTO BOOM STREET. TURN LEFT INTO POTGIETER STREET, PROCEED INTO BELLE OMBRE STATION MAIN TAXI RANK.

7.1.1.7. LYNWOODRIDGE SHOPPING CENTRE TAXI RANK (TEMPORARY ALLOCATED RANK) (Origin), BELLE OMBRE MAIN TAXI RANK (Destination) - GPTSHBOTA0601(1000MH1001KK00052437)FROM LYNWOODRIDGE SHOPPING CENTRE MAIN TAXI RANK, LOAD, TURN LEFT INTO KERKNESS STREET, PROCEED AND TURN LEFT INTO FRESIA STREET, TURN LEFT INTO JACOSON DRIVE, TURN RIGHT INTO LYNWOOD ROAD, PROCEED STRAIGHT, OFFLOAD AND LOAD UNTIL EASTWOOD STREET, TURN RIGHT AND LEFT INTO PARK STREET, OFFLOAD AND LOAD, PROCEED AND TURN LEFT INTO NELSON MANDELA DRIVE, PROCEED UNTIL WALKER STREET, TURN RIGHT INTO VANDER WALT STREET,(EXCHANGE PASSENGERS), PROCEED STRAIGHT UNTIL BLOED STREET, OFFLOAD AND LOAD, OTHER PROCEED LEFT WITH VISAGIE STREET, AND TURN RIGHT INTO POTGIETER STREET, TURN LEFT INTO BLOED STREET, TUR NRIGHT INTO JERUSALEM STREET, OFFLOAD AND LOAD, TURN RIGHT INTO BOOM STREET, PROCEED STRAIGHT AND TURN LEFT INTO POTGIETER STREET, PROCEED AND ENTER BELLE OMBRE TAXI RANK,OFFLOAD AND LOAD.

RETURN ROUTE:

FROM BELLE OMBRE MAIN TAXI RANK, LOAD, TURN LEFT INTO BOOM STREET, PROCEED INTO SCHUBAART STREET, LEFT INTO STREUBEN STREET, LOAD, TURN RIGHT INTO DU TOIT STREET, TURN RIGHT INTO NELSON MANDELA DRIVE, PROCEED AND TURN LEFT INTO SCHOEMAN STREET, TURN RIGHT INTO PARK STREET, OFFLOAD AND LOAD, TURN RIGHT INTO BENNET STREET, OFFLOAD AND LOAD, PROCEED AND TURN RIGHT INTO DUNKELD STREET, OFFLOAD AND LOAD, TURN RIGHT INTO DUNKELD STREET, OFFLOAD AND LOAD, TURN RIGHT INTO DUNKELD STREET, OFFLOAD AND LOAD, PROCEED AND TURN RIGHT INTO DUNKELD STREET, OFFLOAD AND LOAD, PROCEED AND TURN RIGHT INTO DUNKELD STREET, OFFLOAD ROAD, OFFLOAD AND LOAD, PROCEED AND TURN RIGHT INTO M11, TURN LEFT INTO LYNWOOD ROAD, OFFLOAD AND LOAD, PROCEED AND TURN RIGHT INTO M11, TURN LEFT INTO M10, TURN LEFT INTO M6 LYNWOOD ROAD, OFFLOAD AND LOAD, TURN RIGHT INTO JACOBSON DRIVE, TURN RIGHT INTO FRESSIA AND ENTER LYNWOOD SHOPPING CENTRE MAIN TAXI RANK. DROP OFF AND LOAD.

7.1.1.8. LYNWOODRIDGE SHOPPING CENTRE TAXI RANK (TEMPORARY ALLOCATED RANK) (Origin), SILVERLAKE TEMPORARY ALLOCATED TAXI RANK (Destination) - GPTSHBOTA0604(1000MH1001PS00052440)FROM LYNNWOOD SHOPPING CENTER TEMPORARY ALLOCATED TAXI RANK, LOAD, TURN LEFT INTO FRASIEER STREET, TURN LEFT INTO JACOBSON DRIVE, TURN LEFT INTO M6, OFFLOAD ONLY, TURN LEFT INTO SIMON VERMOOTEN, OFFLOAD AND LOAD, PROCEED AND TURN RIGHT INTO FURROW WEG, OFFLOAD AND LOAD, TURN LEFT VERGELEGEN, TURN RIGHT INTO STELLBURG WEG, OFFLOAD AND LAOD, TURN LEFT INTO HANS STRIJDOM, TURN RIGHT INTO VON BACKSTROM PROCEED AND ENTER SILVER LAKES SHOPPING CENTRE, OFFLOAD AND LOAD.

RETURN ROUTE

FROM SILVERLAKES TURN LEFT INTO M10 (HANS STRYDOM), TURN RIGHT INTO STELLEBURG WEG, TURN LEFT INTO VERGELEGEN, TURN RIGHT INTO FURROW WEG, TURN LEFT INTO SIMON VERMOTEN, TURN RIGHT INTO M6 LYNNWOOD ROAD, OFF-LOAD AND LOAD, PROCEED AND TURN RIGHT INTO JACOBSON ROAD, TURN RIGHT INTO FRASIEER STREET, PROCEED INTO LYNNWOOD SHOPPING CENTRE TEMPORARY ALLOCATED TAXI RANK, OFFLOAD AND LOAD.

7.1.1.9. BELLE OMBRE MAIN TAXI RANK (Origin), WILLOWS SHOPPING COMPLEX INFORMAL TAXI RANK (Destination) -GPTSH(MEPTA)2301(1001R91001R300058565)FROM BELLE OMBRE STATION MAINTAXI RANK, LOAD; PROCEED INTO PRINSLOO STREET SUB-RANK, PROCEED WITH PRINSLOO STREET, TURN LEFT INTO SCHOEMAN STREET, JOIN PARK STREET, LOAD AND OFF-LOAD, PROCEED WITH PARK STREET INTO BURNETT STREET OR TURN RIGHT INTO KIRKNESS STREET, LOAD AND OFF-LOAD, TURN LEFT INTO LYNWOOD STREET, LOAD AND OFF-LOAD, PROCEED WITH LYNWOOD ROAD, TURN RIGHT INTO SIMON VERMOOTEN STREET, TURN RIGHT INTO ROSSOUW STREET OR PROCEED STRAIGHT WITH LYNWOOD ROAD TO WAPADRAND.

THE SAME ROUTE BACK TO BELLE-OMBRE. USING SKINNER STREET, TURN RIGHT INTO VAN DER WALT STREET. PROCEED AND TURN LEFT INTO BLOED STREET. PROCEED INTO JERUSALEM STREET. TURN RIGHT INTO BOOM STREET AND TURN LEFT INTO POTGIETER STREET; PROCEED INTO BELLE-OMBRE STATION MAIN TAXI RANK.

1) AOGPGP0127431 2) ESTHER MATHIBELA 63052705670	081 3) BLOCK 1748, SOSHANGUVE, TSHWANE, 0152
4	Menlyn Taxi Association
4) not available New OL	5) 1 x 15 (Seating)
6)	Gazette Number: GPGTSHW914 (17 Jul 2019)

7.1.) Proposed List of Routes

7.1.1.) Minibus taxi-type service

7.1.1.1. LYNWOODRIDGE SHOPPING CENTRE TAXI RANK (TEMPORARY ALLOCATED RANK) (Origin), BELLE OMBRE MAIN TAXI RANK (Destination) - GPTSHBOTA0601(1000MH1001KK00052437)FROM LYNWOODRIDGE SHOPPING CENTRE MAIN TAXI RANK, LOAD, TURN LEFT INTO KERKNESS STREET, PROCEED AND TURN LEFT INTO FRESIA STREET, TURN LEFT INTO JACOSON DRIVE, TURN RIGHT INTO LYNWOOD ROAD, PROCEED STRAIGHT, OFFLOAD AND LOAD UNTIL EASTWOOD STREET, TURN RIGHT AND LEFT INTO PARK STREET, OFFLOAD AND LOAD, PROCEED AND TURN LEFT INTO NELSON MANDELA DRIVE, PROCEED UNTIL WALKER STREET, TURN RIGHT INTO VANDER WALT STREET,(EXCHANGE PASSENGERS), PROCEED STRAIGHT UNTIL BLOED STREET, OFFLOAD AND LOAD, OTHER PROCEED LEFT WITH VISAGIE STREET, AND TURN RIGHT INTO POTGIETER STREET, TURN LEFT INTO BLOED STREET, TUR NRIGHT INTO JERUSALEM STREET, OFFLOAD AND LOAD, TURN RIGHT INTO BOOM STREET, PROCEED STRAIGHT AND TURN LEFT INTO POTGIETER STREET, PROCEED AND ENTER BELLE OMBRE TAXI RANK,OFFLOAD AND LOAD.

RETURN ROUTE:

FROM BELLE OMBRE MAIN TAXI RANK, LOAD, TURN LEFT INTO BOOM STREET, PROCEED INTO SCHUBAART STREET, LEFT INTO STREUBEN STREET, LOAD, TURN RIGHT INTO DU TOIT STREET, TURN RIGHT INTO NELSON MANDELA DRIVE, PROCEED AND TURN LEFT INTO SCHOEMAN STREET, TURN RIGHT INTO PARK STREET, OFFLOAD AND LOAD, TURN RIGHT INTO BENNET STREET, OFFLOAD AND LOAD, PROCEED AND TURN RIGHT INTO DUNKELD STREET, OFFLOAD AND LOAD, TURN RIGHT INTO DUNKELD STREET, OFFLOAD AND LOAD, TURN RIGHT INTO DUNKELD STREET, OFFLOAD AND LOAD, PROCEED AND TURN LEFT INTO LYNWOOD ROAD, OFFLOAD AND LOAD, PROCEED AND TURN RIGHT INTO M11, TURN LEFT INTO M10, TURN LEFT INTO M6 LYNWOOD ROAD, OFFLOAD AND LOAD, TURN RIGHT INTO JACOBSON DRIVE, TURN RIGHT INTO FRESSIA AND ENTER LYNWOOD SHOPPING CENTRE MAIN TAXI RANK. DROP OFF AND LOAD.

7.1.1.2. LYNWOODRIDGE SHOPPING CENTRE TAXI RANK (TEMPORARY ALLOCATED RANK) (Origin), BOSCHKOP TEMPORARY ALLOCATED TAXI RANK (Destination) - GPTSHBOTA0602(1000MH1000MI00052438)FROM LYNWOOD TEMPORARY ALLOCATED TAXI RANK, LOAD, TURN LEFT TO FREESIE STREET, TURN LEFT INTO JACKOBSON DRIVE, TURN LEFT INTO M6 (LYNNWOOD ROAD), PROCEED STRAIGHT TO ZWAVESPORT, OFFLOAD AND LOAD ALONG THE WAY, PROCEED STRAIGHT TO TIEGERPOORT PLOTS, OFFLOAD AND LOAD, PROCEED AND TURN RIGHT INTO R25, TURN LEFT INTO GTA SHOPPING CENTRE, OFFLOAD AND LOAD,

RETURN ROUTE.

FROM BOSCHKOP TEMPORARY ALLOCATED TAXI RANK, LOAD, PROCEED INTO R25, TURN LEFT TO R515, PROCEED AND TURN LEFT INTO R631, OFFLOAD AND LOAD, PROCEED TO TIERGERPOORT PLOTS, OFFLOAD AND LOAD, PROCEED STRAIGHT TO ZWAVESPORT, OFFLOAD AND LOAD, PROCEED STRAIGHT TO

BOSCHKOP POLICE STATION, OFFLOAD AND LOAD, PROCEED STRAIGHT TO MOOIPLAAS, OFFLOAD AND LOAD, PROCEED STRAIGHT TO M6 WAPADRAND, OFFLOAD AND LOAD, PROCEED STRAIGHT TO LYNNWOOD SHOPPING CENTRE, OFFLOAD AND LOAD.

7.1.1.3. BELLE OMBRE STATION MAIN TAXI RANK (Origin), CONSTANTIA PARK TAXI RANK (Destination) -GPTSHMEPTA2304(1001RA1001UK00055454)FROM BELLE-OMBRE STATION MAIN TAXI RANK, LOAD, PROCEED INTO SCHUBART STREET, TURN LEFT INTO STRUBEN STREET, PROCEED AND TURN RIGHT INTO TO PRINSLOO STREET SUB-RANK, PROCEED WITH PRINSLOO STREET, TURN LEFT INTO RISSIK STREET, LOAD AND OFF-LOAD, PROCEED WITH RISSIK STREET INTO WALKER STREET, LOAD AND OFF-LOAD, PROCEED TO CHARLES STREET, TURN RIGHT INTO FERHESEN STREET, LOAD AND OFF-LOAD AT BROOKLYN SQUARE, JOIN WATERKLOOF ROAD AND TURN LEFT INTO ALBERT STREET, TURN RIGHT INTO DELY ROAD, LOAD AND OFF-LOAD, PROCEED TO LOIS STREET AND TURN LEFT INTO ROSSLYN STREET, LOAD AND OFF-LOAD, TURN RIGHT AT GEN-LOUIS BOTHA DRIVE, TURN LEFT INTO ISSISMUTS STREET, LOAD AND OFF-LOAD, TURN LEFT INTO GARSFONTEIN ROAD, PROCEED TO DELY ROAD, ENTER CONSTANTIA PARK TAXI RANK, OFFLOAD AND LOAD,

FOLLOW THE SAME ROUTE BACK TO BELLE-OMBRE VIA VAN DER WALT STREET, TURN LEFT INTO BLOED STREET, PROCEED AND JOIN JERUSALEM STREET. PROCEED AND TURN RIGHT INTO BOOM STREET. TURN LEFT INTO POTGIETER STREET, PROCEED INTO BELLE OMBRE STATION MAIN TAXI RANK.

- 7.1.1.4. BELLE OMBRE STATION MAIN TAXI RANK (Origin), MORELETA PARK TAXI RANK (Destination) -GPTSHMEPTA2305(1001RA1001UL00055456)FROM BELLE-OMBRE STATION MAIN TAXI RANK, LOAD, JOIN SCHUBART STREET, TURN LEFT INTO STRUBEN STREET, PROCEED AND TURN RIGHT INTO TO PRINSLOO STREET SUB-RANK, PROCEED AND TURN LEFT INTO RISSIK STREET, LOAD AND OFF-LOAD PROCEED TO WALKER STREET, LOAD AND OFF-LOAD, PROCEED TO CHARLES STREET, LOAD AND OFF-LOAD, TURN RIGHT INTO ATTERBURY ROAD, LOAD AND OFF-LOAD AT MENLYN CENTRE, TURN RIGHT INTO LOIS STREET, TURN LEFT INTO GARSFONTEIN ROAD, LOAD AND OFF-LOAD, TURN RIGHT INTO RUBENSTEIN ROAD, LOAD AND OFF-LOAD, TURN LEFT INTO WEKKER STREET, LOAD AND OFF-LOAD, TURN RIGHT INTO JACQUES STREET, TURN LEFT INTO RUBENSTEIN ROAD, LOAD AND OFF-LOAD, TURN LEFT INTO HANS STRYDOM STREET, TURN LEFT INTO GEN. LOUIS BOTHA AVENUE, LOAD AND OFF-LOAD, TURN LEFT INTO GARSFONTEIN ROAD, TURN RIGHT INTO LOIS STREET, PROCEED INTO GARSFONTEIN ROAD TO MOOIKLOOF RIDGE, LOAD AND OFF-LOAD.
- 7.1.1.5. LYNNWOOD TEMPORARY ALLOCATED RANK (Origin), MOOIKLOOF TEMPORARY ALLOCATED TAXI RANK (Destination) - GPTSHBOTA0603(1000MH1001MC00052439)FROM LYNNWOOD TEMPORARY ALLOCATED TAXI RANK, LOAD, TURN LEFT INTO FRASIEER STREET, TURN LEFT INTO JACKOBSON DRIVE, TURN LEFT INTO M6 LYNNWOOD ROAD, OFFLOAD AND LOAD, TURN RIGHT INTO M10 (HANS STRYDOM ROAD), OFFLOAD AND LOAD, PROCEED AND TURN LEFT INTO M11, OFFLOAD AND LOAD, PROCEED TO MOOIKLOOF, OFFLOAD AND LOAD. RETURN ROUTE

FROM MOOIKLOOF JOIN M11, PRECEDE STRAIGHT INTO M6 (LYNNWOOD ROAD), OFFLOAD AND ROAD, PROCEED AND TURN RIGHT INTO LYNNWOOD SHOPPING CENTRE.

7.1.1.6. LYNWOODRIDGE SHOPPING CENTRE TAXI RANK (TEMPORARY ALLOCATED RANK) (Origin), SILVERLAKE TEMPORARY ALLOCATED TAXI RANK (Destination) - GPTSHBOTA0604(1000MH1001PS00052440)FROM LYNNWOOD SHOPPING CENTER TEMPORARY ALLOCATED TAXI RANK, LOAD, TURN LEFT INTO FRASIEER STREET, TURN LEFT INTO JACOBSON DRIVE, TURN LEFT INTO M6, OFFLOAD ONLY, TURN LEFT INTO SIMON VERMOOTEN, OFFLOAD AND LOAD, PROCEED AND TURN RIGHT INTO FURROW WEG, OFFLOAD AND LOAD, TURN LEFT VERGELEGEN, TURN RIGHT INTO STELLBURG WEG, OFFLOAD AND LAOD, TURN LEFT INTO HANS STRIJDOM, TURN RIGHT INTO VON BACKSTROM PROCEED AND ENTER SILVER LAKES SHOPPING CENTRE, OFFLOAD AND LOAD.

RETURN ROUTE

FROM SILVERLAKES TURN LEFT INTO M10 (HANS STRYDOM), TURN RIGHT INTO STELLEBURG WEG, TURN LEFT INTO VERGELEGEN, TURN RIGHT INTO FURROW WEG, TURN LEFT INTO SIMON VERMOTEN, TURN RIGHT INTO M6 LYNNWOOD ROAD, OFF-LOAD AND LOAD, PROCEED AND TURN RIGHT INTO JACOBSON ROAD, TURN RIGHT INTO FRASIEER STREET, PROCEED INTO LYNNWOOD SHOPPING CENTRE TEMPORARY ALLOCATED TAXI RANK, OFFLOAD AND LOAD.

7.1.1.7. BELLE OMBRE STATION MAIN TAXI RANK (Origin), GASFONTEIN MAIN TAXI RANK (Destination) -GPTSHMEPTA2302(1001RA1001UI00055451)FROM BELLE-OMBRE STATION MAIN TAXI RANK, LOAD, PROCEED INTO SCHUBART STREET, TURN LEFT INTO STRUBEN STREET, PROCEED AND TURN RIGHT INTO PRINSLOO STREET SUB-RANK, PROCEED WITH PRINSLOO STREET AND TURN LEFT INTO SCHOEMAN STREET, JOIN 133

This gazette is also available free online at www.gpwonline.co.za

PARK STREET, LOAD AND OFF-LOAD, TURN RIGHT INTO KIRKNNESS STREET, LOAD AND OFF-LOAD, TURN LEFT INTO LYNWOOD ROAD, LOAD AND OFF-LOAD, PROCEED WITH LYNWOOD ROAD AND TURN RIGHT INTO GLENWOOD, ROAD LOAD AND OFF-LOAD, JOIN JACQUELINE ROAD AND PROCEED TO GARSFONTEIN EXTENSION 10 TAXI RANK, DROP OFF AND LOAD.

RETURN USING SAME ROUTE.

7.1.1.8. BELLE OMBRE STATION MAIN TAXI RANK (Origin), FARIE GLEN MAIN TAXI RANK (Destination) -GPTSHMEPTA2303(1001RA1001UJ00055453)FROM BELLE-OMBRE STATION MAIN TAXI RANK, LOAD, PROCEED INTO SCHUBART STREET, TURN LEFT INTO STRUBEN STREET, PROCEED AND TURN RIGHT INTO PRINSLOO STREET SUB-RANK, PROCEED WITH PRINSLOO STREET AND TURN LEFT INTO SCHOEMAN STREET, JOIN PARK STREET, LOAD AND OFF-LOAD, TURN RIGHT INTO KIRKNNESS STREET, LOAD AND OFF-LOAD, TURN LEFT INTO LYNWOOD ROAD, LOAD AND OFF-LOAD, PROCEED WITH LYNWOOD ROAD AND TURN RIGHT INTO ATTERBURY ROAD, OFFLOAD AND LOAD, TURN LEFT INTO CLIFFENDALE ROAD, PROCEED TO OLD FARM ROAD, TURN RIGHT INTO OBERON STREET, LOAD AND OFF-LOAD, TURN LEFT INTO ATTERBURY ROAD, LOAD AND OFF-LOAD, TURN RIGHT INTO HANS STRYDOM DRIVE. PROCEED AND TURN RIGHT INTO ATTEBURY ROAD. SAME ROUTE OPPOSITE TO BELLE-OMBRE USING THE SAME ROUTE UP TO SKINNER STREET. PROCEED WITH SKINNER STREET AND TURN RIGHT INTO

VAN DER WALT STREET. PROCEED AND TURN LEFT INTO BLOED STREET. PROCEED AND TURN RIGHT INTO JERUSALEM STREET. PROCEED AND TURN RIGHT INTO BOOM STREET. PROCEED AND TURN LEFT INTO BELLE-OMBRE STATION MAIN TAXI RANK.

7.1.1.9. BELLE OMBRE MAIN TAXI RANK (Origin), WILLOWS SHOPPING COMPLEX INFORMAL TAXI RANK (Destination) -GPTSH(MEPTA)2301(1001R91001R300058565)FROM BELLE OMBRE STATION MAINTAXI RANK, LOAD; PROCEED INTO PRINSLOO STREET SUB-RANK, PROCEED WITH PRINSLOO STREET, TURN LEFT INTO SCHOEMAN STREET, JOIN PARK STREET, LOAD AND OFF-LOAD, PROCEED WITH PARK STREET INTO BURNETT STREET OR TURN RIGHT INTO KIRKNESS STREET, LOAD AND OFF-LOAD, TURN LEFT INTO LYNWOOD STREET, LOAD AND OFF-LOAD, PROCEED WITH LYNWOOD ROAD, TURN RIGHT INTO SIMON VERMOOTEN STREET, TURN RIGHT INTO ROSSOUW STREET OR PROCEED STRAIGHT WITH LYNWOOD ROAD TO WAPADRAND.

THE SAME ROUTE BACK TO BELLE-OMBRE. USING SKINNER STREET, TURN RIGHT INTO VAN DER WALT STREET. PROCEED AND TURN LEFT INTO BLOED STREET. PROCEED INTO JERUSALEM STREET. TURN RIGHT INTO BOOM STREET AND TURN LEFT INTO POTGIETER STREET; PROCEED INTO BELLE-OMBRE STATION MAIN TAXI RANK.

TAXI ASSOCIATION

5) 1 x 15 (Seating)

3) 130 MBOKANE STREET, BRONKHORSTSPRUIT.

Gazette Number: GPGTSHW914 (17 Jul 2019)

TSHWANE, 1026 GREATER BRONKHORSTSPRUIT

1) AOGPGP0127431 2) LUNGELO YVETTE DUBE 7 9307051089084

4) not available New OL

6)

7.1.) Proposed List of Routes

7.1.1.) Minibus taxi-type service

7.1.1.1. BRONKHORSPRUIT MAIN TAXI RANK (Origin), Benoni Taxi Rank (Destination) -GPTSH(GBTA)0101(1002081000XP10056562)FROM BRONKHORSPRUIT MAIN TAXI RANK, LOAD, TURN LEFT INTO CHURCH STREET, TURN RIGHT INTO R25, PROCEED STRAIGHT INTO R51, PROCEED INTO SNAKE ROAD, TURN RIGHT INTO VOORTREKKER ROAD, TURN LEFT INTO HARPER STREET, TURN LEFT INTO LIVEPOOL STREET, TURN RIGHT INTO LOTON STREET, TURN RIGHT INTO BENONI STATION ALONG THE ROUTE DROP OFF,

RETURN BACK USING THE SAME ROUTE.

- 7.1.1.2. BRONKHORSPRUIT MAIN TAXI RANK (Origin), KAALFONTEIN MAIN TAXI RANK (Destination) -GPTSH(GBTA)0102(10020810020700056563)FROM BRONKHORSPRUIT MAIN TAXI RANK, LOAD, TURN LEFT INTO CHURCH STREET,TURN RIGHT INTO R25,PROCEED STRAIGHT TOBABSFONTEIN FOR-WAY STOP,TURN RIGHT INTO R50,TURN LEFT INTO R25,PROCEED STRAIGHT INTO OLD PRETORIA ROAD,TURN RIGHT INTO KAALKFONTEIN STATION,DROP OFF AND LOAD. RETURN BACK USING THE SAME ROUTE.
- 7.1.1.3. RETHABISENG MAIN TAXI RANK (Origin), BRONKHORSPRUIT MAIN TAXI RANK (Destination) -GPTSH(GBTA)0103(10020910020800056564)FROM RETHABISENG MAIN TAXI RANK, LOAD, TURN LEFT JOIN

R568 DROP OFF AND LOAD, PROCEED STRAIGHT, TURN LEFT JOIN R104, DROP OFF AND LOAD, PROCEED STRAIGHT INTO CATHY STREET, DROP OFF AND LOAD TURN LEFT INTO DELAREY STREET, DROP OFF AND LOAD, TURN LEFT INTO LANHAM STREET, DROP OFF AND LOAD, TURN LEFT INTO SHORT STREET, TURN RIGHT ENTER BRONKHORSPRUIT MAIN TAXI RANK.

RETURN:

FROMBRONKHORSPRUIT MAIN TAXI RANK, LOAD, TURN LEFT JOIN LANHAM STREET, PROCEED STRAIGHT JOIN R513, TURN RIGHT JOIN R568, DROP OFF AND LOAD, PROCEED STRAIGHT AND TURN RIGHT INTO RETHABISENG STREE, PROCEED AND ENTER RETHABISENG MAIN TAXI RANK, DROP OFF AND LOAD.

7.1.1.4. ZITHOBENI MAIN TAXI RANK (Origin), BRONKHORSPRUIT MAIN TAXI RANK (Destination) -

GPTSH(GBTA)0104(10020A10020800056566)FROM ZITHOBENI MAIN TAXI RÀNK, LOAD, TURN LEFT INTO NDALA STREET, TURN RIGHT INTO R2442 TURN RIGHT INTOR513,PROCEED TO LANHAM STREET,DROP OFF AND LOAD, TURN RIGHT INTO CHARLES STREET,TURN LEFT INTO GRUGER STREET DROP OFF AND LOAD,TURN LEFT INTO BOTHA STREET, TURN RIGHT INTO LANHAM DROP OFF AND LOAD, TURN RIGHT INTO DELAREY STREET, DROP OFF AND LOAD, TURN RIGHT INTO CATHY STREET,DROP OFF AND LOAD,TURN LEFT INTO GENERAL LOUISE BOTHA STREET, TURN RIGHT INTO CHURCH STREET, TURN LEFT INTO STORM STREET, DROP OFF AND LOAD, TURN RIGHT INTO OVBRO STREET, DROP OFF AND LOAD, TURN LEFT INTO CHURCH STREET, TURN LEFT INTO KRUGER STREET,TURN RIGHT INTO SHORT STREET, TURN LEFT ENTER BRONKHORSPRUIT MAIN TAXI RANK, DROP OFF AND LOAD,

RETURN:

FROM BRONKHORSPRUIT MAIN TAXI RANK, LOAD, TURN LEFT INTO LANHAM STREET, PROCEED STRAIGHT TURN LEFT INTO R2442, TURN RIGHT INTO MOTHIBE STREET, DROP OFF AND LOAD, RETURN BACK INTO MOTHIBE STREET, TURN RIGHT INTO MBONGANI STREET, TURN LEFT INTO MOLOTO STREET, DROP OFF AND LOAD, TURN LEFT INTO MOTHIBE DRIVE, DROP OFF AND LOAD, TURN RIGHT INTO NDALA STREET, DROP OFF AND LOAD, TURN LEFT INTO ZITHOBENI MAIN TAXI RANK.

7.1.1.5. BRONKHORSPRUIT MAIN TAXI RANK (Origin), CULLINAN MAIN TAXI RANK* (Destination) -GPTSH(GBTA)0105(10020810020F00056567)FROM BRONHORSPRUIT MAIN TAXI RANK, LOAD, TURN RIGHT INTO CHURCH STREET, TURN RIGHT INTO R25, TURN RIGHT INTO R50 DROP OFF AND LOAD, TURN LEFT INTO R25, TURN LEFT INTO OLD PRETORIA ROAD, TURN RIGHT INTO KAALFONTEIN STATION,DROP OFF AND LOAD,

RETURN BACK USING THE SAME ROUTE

7.1.1.6. BRONKHORSPRUIT MAIN TAXI RANK (Origin), PRETORIA MAIN TAXI (Destination) -GPTSH(GBTA)0106(10020810020E00056568)FROM BRONKHORSPRUIT MAIN TAXI RANK, LOAD, TURN RIGHT INTO CHURCH STREET, TURN LEFT INTO KRUGE STREET, TURN RIGHT INTO CHURCH STREETTURN RIGHT INTO BETRIX STREET, TURN LEFT INTO SOUTPAN ROAD, TURN RIGHT INTO PRETORIA DOCTOR SAVAGE MAIN TAXI RANK, DROP OFF AND LOAD.

RETURN:

FROM PRETORIA DOCTOR SAVAGE MAIN TAXI RANK, LOAD, TURN LEFT INTO BLOED STREET, TURN RIGHT INTO NELSON MANDELA DRIVE, TURN LEFT INTO CHURCH STREET, TURN LEFT INTO KRUGER STREET, AND TURN RIGHT INTO SHORT STREET, TURN LEFT ENTER BRONKHORSPRUIT MAIN TAXI TANK.

7.1.1.7. BRONKHORSPRUIT (Origin), GROBLERSDAL TAXI RANK* (Destination) -GPTSH(GBTA)0107(10020C10020D00056569)FROM BRONKHORSPRUIT MAIN TAXI RANK, LOAD, TURN LEFT INTO CHURCH STREET, TURN LEFT INTO R25 PROCEED STRAIGHT, TURN RIGHT INTO R54, JOIN VOORTREKKER STREET, TURN RIGHT INTO KLIP STREET, TURN RIGHT AND ENTER GROBLERSDAL MAIN TAXI RANK, DROP OFF AND LOAD, RETURN

BACK USING THE SAME ROUTE.

7.1.1.8. BRONKHORSPRUIT MAIN TAXI RANK (Origin), DELMAS MAIN TAXI RANK* (Destination) -GPTSH(GBTA)0108(10020810020B00056570)FROM BRONKHORSPRUIT MAIN TAXI RANK LOAD TURN LEFT INTO CHURCH STREET,TURN RIGHT INTO R25,TURN LEFT INTO R42,TURN LEFT INTO VANDER-WALT STREET,TURN LEFT INTO FIRST AVENUE STREET,TURN RIGHT INTO SAREL SELAS STREET,TURN RIGHT INTO DELAMS MAIN TAXI RANK, DROP OFF AND LOAD,

RETURN BACK THE SAME ROUTE.

7.1.1.9. BRONKHORSPRUIT MAIN TAXI RANK (Origin), DENNILTON MAIN TAXI RANK* (Destination) -

GPTSH(GBTA)0109(10020810020G00056576)FROM BRONKHORSPRUIT MAIN TAXI RANK, LOAD, TURN LEFT INTO CHURCH STREET, TURN LEFT INTO R25, PROCEED TO SOKHULUMI DROP OFF AND LOAD, PROCEED STRAIGHT INTO VERINA TAXI RANK, DROP OFF ONLY, TURN RIGHT AND ENTER DENNILTON, LOAD AND OFFLOAD.

RETURN BACK THE SAME ROUTE.

7.1.1.1 BRONKHORSPRUIT MAIN TAXI RANK (Origin), KWAMHLANGA MAIN TAXI RANK* (Destination) -GPTSH(GBTA)0110(10020810020H00056577)FROM BRONKHORSPRUITT MAIN TAXI RANK,LOAD TUN LEFT INTO R513,PROCEED STRAIGHT AND TURN RIGHT INTO R568 PROCEED STRAIGHT INTO KWAMHLANGA MAIN TAXI RANK DROP OFF AND LOAD

RETURN BACK USING THE SAME ROUTE.

7.1.1.1 BRONKHORSPRUIT MAIN TAXI RANK (Origin), WITBANK MAIN TAXI RANK* (Destination) -GPTSH(GBTA)0111(10020810020100056578)FROM BRONKHORSPRUIT MAIN TAXI RANK, LOAD, TURN LEFT INTO CHURCH STREET, TURN RIGHT INTO R25, TURN LEFT JOIN N4 PROCEED STRAIGHT, TURN LEFT INTO EDDIE STREET, TURN RIGHT ENTER WITBANK MAIN TAXI RANK, DROP OFF AND LOAD

RETURN BACK THE SAME ROUTE

1) AOGPGP0127477 2) NICOLUS MAESELA KEKANA	 123 CHIEFS, NELLMAPIUS, TSHWANE, 0122
7 8405225890089	Mamelodi Local Long Distance Taxi Association
4) not available New OL6)	5) 1 x 15 (Seating) Gazette Number: GPGTSHW914 (17 Jul 2019)

7.1.) Proposed List of Routes

- 7.1.1.) Minibus taxi-type service
- 7.1.1.1. DENNEBOOM STATION MAIN TAXI RANK (Origin), MAMELODI DENNEBOOM TAXI RANK (Destination) -GPTSH(MALLDTA)2003(1001MY1001KB00056749)FROM DENNEBOOM TAXI RANK LOAD AND PROCEED AND TURN RIGHT INTO TSAMAYA, PROCEED AND TURN RIGHT INTO BUFFERZONE SECTION, OFFLOAD AND LOAD, PROCEED TO IKAGENG SECTION, OFFLOAD AND LOAD, PROCEED TO EXTENTION 6, OFFLOAD AND LOAD ALL THE WAY, PROCEED TO EXTENTION 5, OFFLOAD AND LOAD.

RETURN ROUTE, FROM EXTENTION 5 TO DENNEBOOOM, FROM EXTENTION FIVE LOAD, RETURN USING THE SAME ROUTE, LOADING AND OFFLOADNG ALL THE WAY.

7.1.1.2. DENNEBOOM STATION MAIN TAXI RANK (Origin), MAMELODI DENNEBOOM TAXI RANK (Destination) -GPTSH(MALLDTA)2004(1001MY1001KB00056750)FROM DENNEBOOM TAXI RANK , LOAD AND TURN RIGHT INTO TSAMAYA ROAD , OFFLOAD AND LOAD , PROCEED TO MAHUBE VALLEY , TURN RIGHT INTO BOKAMOSO ROAD , OFFLOAD AND LOAD , PROCEED AND TURN RIGHT INTO HECTOR PETERSON STREET , OFFLOAD AND LOAD , PROCEED AND TURN LEFT INTO TSAMAYA ROAD , OFFLOADN AND LOAD ALONG THE WAY ,AND TURN LEFT INTO DENNEBOOM TAXI RANK , OFFLOAD AND LOAD.

RETURN USING SAME ROUTE

- 7.1.1.3. DENNEBOOM STATION MAIN TAXI RANK (Origin), MAMELODI DENNEBOOM TAXI RANK (Destination) -GPTSH(MALLDTA)2005(1001MY1001KB00056751)FROM DENNEBOOM TAXI RANK TURN RIGHT INTO TSAMAYA ROAD, PROCEED AND TURN RIGHT INTO SHILOVANE STREET, PROCEED AND TURN LEFT INTO HANS STRYDOM STREET, PROCEED AND TURN RIGHT INTO HECTOR PETERSON, PROCEED AND PASS PHASE 5 SECTION, PROCEED TO SECTION 11, OFFLOAD AND LOAD, PROCEED TO SECTION EXTENTION 22, OFFLOAD AND LOAD AFTER TRAFFIC CIRCLE MAKE A U-TURN INTO HECTOR PETERSON AND RETURN USING THE SAME ROUTE.
- 7.1.1.4. DENNEBOOM STATION MAIN TAXI RANK (Origin), MACHIDING MAIN TAXI RANK* (Destination) -GPTSH(MALLDTA)2006.INP(1001MY10021Q00056755)FROM DENNEBOOM STATION MAIN TAXI RANK, LOAD, TURN RIGHT INTO TSAMAYA ROAD, TURN LEFT INTO HANS STRYDOM ROAD, PROCEED STRAIGHT INTO R573, PROCEED AND TURN RIGHT INTO MOLOTO ROAD, PROCEED AND PASS KWA MHLANGA, PROCEED AND TURN RIGHT INTO DENILTON TAXI RANK, OFFLOAD ONLY, PROCEED AND TURN RIGHT INTO MOLOTO ROAD, PROCEED AND TURN LEFT INTO MACHIDING ROAD, PROCEED AND TURN RIGHT INTO MOLOTO ROAD,

RANK, OFFLOAD AND LOAD.

RETURN BACK USING SAME ROUTE:

7.1.1.5. DENNEBOOM STATION MAIN TAXI RANK (Origin), KWANDEBELE – KWA MHLANGA MAIN TAXI RANK* (Destination) - GPTSH(MALLDTA)2007.INP(1001MY10021R00056758)FROM DENNEBOOM STATION MAIN TAXI RANK, LOAD, TURN RIGHT INTO TSAMAYA ROAD, PROCEED AND TURN LEFT INTO HANS STRYDOM ROAD, PROCEED STRAIGHT R573, PROCEED AND TURN RIGHT INTO MOLOTO ROAD, PROCEED AND TURN LEFT INTO KWA MHLANGA TAXI RANK, OFFLOAD AND LOAD.

RETURN BACK USING SAME ROUTE.

7.1.1.6. DENNEBOOM STATION MAIN TAXI RANK (Origin), FALBANK MAIN TAXI RANK* (Destination) -GPTSH(MALLDTA)2008.INP(1001MY10021S00056759)FROM DENNEBOOM STATION MAIN TAXI RANK, LOAD, TURN RIGHT INTO TSAMAYA ROAD, PROCEED AND TURN LEFT INTO HANS STRYDOM STREET, PROCEED STRAIGHT INTO R573, PROCEED AND TURN RIGHT INTO MOLOTO ROAD, PROCEED TO MOLOTO VILLAGE, OFFLOAD, PROCEED AND TURN INTO R568, PROCEED AND TURN LEFT INTO VALBANK ROAD, PROCEED AND TURN RIGHT INTO VALBANK MAIN TAXI RANK. OFFLOAD AND LOAD.

RETURN BACK USING SAME ROUTE

7.1.1.7. DENNEBOOM STATION MAIN TAXI RANK (Origin), BRONKHORSPRUIT MAIN TAXI RANK (Destination) -GPTSH(MALLDTA)2010.INP(1001MY10020800056761)FROM DENNEBOOM STATION MAIN TAXI RANK, LOAD, TURN LEFT INTO MASAKHANE ROAD, PROCEED STRAIGHT INTO WATLOO ROAD, TURN LEFT INTO CHURCH STREET, PROCEED SILVERTON, PROCEED INTO PRETORIA STREET, LOAD, PROCEED AND TURN LEFT INTO KRUGER STREET, PROCEED AND TURN RIGHT INTO BRONKHOSPRUIT MAIN TAXI RANK, OFFLAOD AND LOAD,

RETURN USING THE SAME ROUTE.

7.1.1.8. DENNEBOOM STATION MAIN TAXI RANK (Origin), BELLE OMBRE MAIN TAXI RANK (Destination) -GPTSH(MALLDTA)2001.A1(1001MY1001R900056746)FROM DENNEBOOM STATION MAIN TAXI RANK, LOAD, TURN LEFT INTO TSAMAYA ROAD, PROCEED INTO STORMVOEL ROAD, PROCEED TO WATLOO STATION, OFFLOAD AND LOAD, PROCEED TO EERSTERUS STATION, OFFLOAD AND LOAD, PROCEED TO EASTLY SHOPPING CENTER, OFFLOAD AND LOAD, PROCEED AND TURN LEFT INTO C.R SWART AVENUE, PROCEED INTO MICHEAL BRINK STREET, PROCEED TO VILLERIA, DROP OFF AN DLOAD, PROCEED TO GEZINA, DROP OFF AND LOAD, PROCEED AND TURN LEFT INTO HF VERWOERD 9TH AVENUE, DROP OFF AND LOAD, TURN RIGHT INTO DOCTOR SAVAGE ROAD, PROCEED TO HF VERWOERD HOSPITAL, DROP OFF AND LOAD, PROCEED AND TURN RIGHT INTO BLOED STREET, PROCEED TO PRINSLOO TAXI RANK, OFFLOA, PROCEED AND TURN RIGHT INTO JERUSALEM STREET, PROCEED AND TURN RIGHT INTO BOOM STREET, OFFLOAD, PROCEED TO MARABASTAD/BELLE OMBRE MAIN TAXI RANK, OFFLOAD AND LOAD,

RETURN ROUTE:

FROM MARABASTAD/BELLE OMBRE MAIN TAXI RANK, LOAD, TURN LEFT INTO BOOM STREET, TURN LEFT INTO VOORTEKKER ROAD, PROCEED AND TURN RIGHT INTO FREDERIKA STREET, OFFLOAD AND LOAD, TURN RIGHT INTO FRATES STRET, PROCEED AND TURN LEFT INTO MICHAEL BRINK STREET, OFFLOAD AND LOAD,...CONTINUE USING SAME ROUTE AS TAKEN WHEN COMING TO BELLE OMBRE, ALL THE WAY BACK TO DENNEBOOM STATIO MAIN TAXI RANK.

7.1.1.9. DENNEBOOM STATION MAIN TAXI RANK (Origin), Pretorius & Van Der Waldt (Pretorius & Van Der Waldt) (Destination) - GPTSH(MALLDTA)2002(1001MY1000L800056748)FROM DENNEBOOM STATION MAIN TAXI RANK, LOAD, TURN LEFT INTO MASAKHANE ROAD, PROCEED STRAIGHT INTO WATLOO ROAD, TURN RIGHT INTO PRETORIA STREET, PROCEED TO SILVERTON, OFFLOAD AND LOAD, PROCEED STRAIGHT INTO CHURCH STREET, OFFLOAD AND LOAD, PROCEED AND TURN RIGHT INTO VAN DER WALT STREET, OFFLOAD AND LOAD.

RETURN ROUTE:

FROM PRETORIA VAN DER WALT STREET INFORMAL TAXI, LOAD, TURN RIGHT INTO BOOM STREET, TURN RIGHT INTO PRINSLOO STREET, PROCEED AND TURN LEFT INTO CHURCH STREET,...PROCEED USING THE SAME ROUTE BACK TO DENNEBOOM STATION MAIN TAXI RANK.

7.1.1.1 DENNEBOOM STATION MAIN TAXI RANK (Origin), BELLE OMBRE MAIN TAXI RANK (Destination) -GPTSH(MALLDTA)2001(1001MY1001R900056743)FROM DENNEBOOM STATION MAIN TAXI RANK, LOAD, TURN LEFT INTO TSAMAYA ROAD, PROCEED INTO STORMVOEL ROAD, PROCEED TO WATLOO STATION, OFFLOAD AND LOAD, PROCEED TO EERSTERUS STATION, OFFLOAD AND LOAD, PROCEED TO EASTLY SHOPPING

CENTER, OFFLOAD AND LOAD, PROCEED AND TURN LEFT INTO C.R SWART AVENUE, PROCEED TO KILNER PARK SHOPPING CENTER, OFFLOAD AND LOAD, PROCEED AND TURN RIGHT INTO SOUTPANSBERG ROAD, OFFLOAD AND LOAD, PROCEED TO QUEENSWOOD SHOPPING CENTER, OFFLOAD AND LOAD, PROCEED TO RIETEN DALE OLD AGE HOSPITAL, OFFLOAD AND LOAD, PROCEED STRAIGHT INTO DOCTOR SAVAGE ROAD, TURN RIGHT INTO BLOED STREET, PROCEED TO BLOED STREET TAXI RANK, OFFLOAD, PROCEED AND TURN RIGHT INTO JERUSALEM STREET, OFFLOAD, TURN RIGHT INTO BOOM STREET, OFFLOAD, PROCEED TO MARABASTAD/BELLE OMBRE MAIN TAXI RANK, OFFLOAD AND LOAD, RETURN BACK USING THE SAME ROUTE.

- 7.1.1.1 DENNEBOOM STATION MAIN TAXI RANK (Origin), Monsterloos (Greater Groblersdal Rural) (Destination) -GPTSH(MALLDTA)2011(1001MY520B5S10170127)FROM DENNEBOOM TAXI RANK VIA TSAMAYA ROAD, TURN LEFT AT HANS STRYDJOM ROAD, PROCEED AND JOIN R573 ROAD, TURN RIGHT AT MOLOTO ROAD, PROCEED STRAIGHT PAST KWAMHLANGA, TURN RIGHT AT MOTETI ROAD PAST PHILADELPHIA HOSPITAL. TURN LEFT AT R25 ROAD, PROCEED RIGHT AT R33 ROAD AND PROCEED PAST GROBLERSOAL THROUGH JAN VAN RIEBECK STREET, TURN LEFT AT MOTETEMA ROAD, PROCEED PAST MOTETEMA, PROCEED PAST TAFELKOP, TURN RIGHT AT R759 ROAD PROCEED AND GET INTO MONSERLUS TAXI RANK, OFFLOAD AND LOAD RETURN BACK TO DENNEBOOM TAXI RANK USING THE SAME ROUTE.
- 7.1.1.1 MAHUBE VALLEY (MAMELODI EAST) (Origin), CENTURION CBD MAIN TAXI RANK (Destination) -GPTSH(MALLDTA)2114(1000PR1001U900195631)From Mahube Maxcity Taxi Rank turn left to Hans Strydjom Road proceed turn left into Hector Peterson Avenue proceed to Lusaka at Trafic Circle on Konyane Street offload and load and get back to Hector Peterson Road proceed into Hector Peterson Avenue proceed past Kgarara Avenue on the left proceed past Tepanyeko Avenue on the right proceed pick - up at corner at Tshukudu street next to Victory General Dealer proceed past Meetsee – A – Bophelo Primary School on the right proceed past Benjamin Seema street proceed past Maswanganye street proceed past Benjamin Seema street on the right proceed Shubane Street on the left past Napasadi Street on the right proceed past the clinic on the left past Ndwandwa Street on the right past Rev. Smith Street on the right turn left into Hans Strydjom proceed past Shilovane Street proceed past Mohwelere street / Hintercand Avenue and Vista University Campus on the right proceed past Hartherland Landfill Road on the left proceed past Nellmapuis on the right proceed past Alwyn street on the right proceed past Pretoria road (104) proceed and turn right into the N4 Pretoria highway past Gateway industrial park on the right proceed to Simon Vermooten drive off- ramp on the left past Rousseau road off - ramp on the left past Watermeyer street off -ramp on the left proceed past CSIR on the left and turn left into the (N1) Johannesburg proceed past the King highway bridge proceed past Meiring Nause (M6) off - ramp on the laft proceed past Lynnwood road off- ramp on the left past Garsfontein road bridge (M10) proceed past Rigel Avenue off-ramp on the left proceed past OR Tambo International Airport (21) proceed at (M18) Botha Avenue. From (N1) Johannesburg South proceed on (M18) Botha Avenue and turn right into Alexandra roads proceed past Jean Avenue proceed past Agri company offices on the right offload and load proceed and turn left into john Vooster Drive (M17) proceed past the engine garage on the right proceed past the highveld Spar shopping centre on the right offload and load proceed past Golf Estate on the left offload and load proceed past Golf Estate on the left offload and load past Damelin College on the right on the right and proceed past Nellmapius Raod and turn right into South downs Mall drop off and load proceed and back with John Vooster Drive (M17) to the CBD Taxi Rank, Centurion Drop Off. RETURN JOURNEY

Pick- up from the CBD Taxi Rank in Centurion turn right into Lechen Avenue and turn right into South Street past Continental Tyres and Tiger Wheel and tyre and turn right into Heuwel Street proceed and turn left into John Vooster Drive 0(M17) proceed past the Centurion gate Mall and turn left into (N1) Polokwane Highway and proceed in the same route in reverse and drop – off Lusaka at the Traffic Circle on Kenyana street.

7.1.1.1 MAHUBE VALLEY (MAMELODI EAST) (Origin), Akasia (Northern Pretoria) (Destination) -

GPTSH(MALLDTA)2012A1(1000PR1201GG00195633)From Mamelodi East Taxi Rank (Mahube) turn left into Tsamaya Drive proceed at Balebogeng turn right into Cross Street proceed turn left into Ledwaba street proceed turn left into Sibande street proceed turn left into Tsomo Street proceed at the Traffic Circle turn left into Shabangu Street proceed at Maseko temporary allocated Taxi Rank load and turn right into Pitje Street proceed at Traffic Circle turn left into Sekhukhune Street proceed at Traffic Circle turn left into Maphalla Street proceed at Traffic Circle load and turn left into Denneboom Drive proceed turn right at Stormvoel Road proceed turn right Jan Cotzee Street proceed at Spar Shopping Centre offload proceed at Baviaan Road turn right proceed turn left into Zambezi Drive using our original Road to Akasia and back.

7.1.1.1 MAMELODI DENNEBOOM TAXI RANK (Origin), Daveyton Square (Daveyton Square) (Destination) -GPTSH(MALLDTA) 2113(1001KB1000P610195630)From Mahube Maxcity Taxi Rank turn left into M8 proceed to Hans Strydom (Solomon Mahlangu) M10 road load and offload, pass Vista University load and offload proceed to Nellmaphius load and offload proceed to Trade Centre Six Fountains load and offload , proceed turn left into Graham road M6 (Onbekend), proceed pass Silverlakes offload and turn into R25 load and offload , proceed pass Wellbekend Police Station load and offload, turn left into R50 Delmas road proceed and turn right into Holfontein road proceed into Ethwathwa proceed into Esselen street load and offload, proceed into the Circle turn left and proceed into SquareTaxi Rank load and offload using the same route back to Mamelodi Maxcity Taxi Rank. On return:From Square Mall Taxi Rank turn right into Esselen street straight into M44 Bronkhorspruit road and turn left into Pamona M32, proceed straight into R24 and turn right, proceed into R21 to N1 North, proceed into Tsamaya turn 138 right into Denneboom Taxi Rank load and offload, proceed into Tsamaya turn right and proceed to Mahube Maxcity Taxi Rank, turn back using the same route to Daveyton Square Taxi Rank. Alternative Route

From Square Mall Taxi Rank turn right into Esselen street straight to the Circle Jan Heald street proceed straight to Kingsway road and turn right straight to Springs road R51 turn right into M44 Bronkhorspruit road, turn left into M32 Pamona road, proceed into R23 and proceed into R21 to N1 North, proceed into Stormvoel offramp, proceed and turn right into Stormvoel road, proceed into baviaanspoort and turn left and proceed turn right into Eastlynn Satelite Taxi rank load and offload, proceed into Stormvoel road proceed load and offload pass Eersterust load and offload, proceed into Denlyn Satelite Taxi Rank load and offload, proceed into Tsamaya road turn right into Denneboom Taxi Rank load and offload, proceed to Mahube Maxcity Taxi Rank.

7.1.1.1 MAMELODI DENNEBOOM TAXI RANK (Origin), Akasia (Northern Pretoria) (Destination) -GPTSH(MALLDTA)2012(1001KB1201GG00170129)MAMELODI TO WONDERPARK FROM MAMELODI EAST TAXI RANK(MAHUBE) TURN RIGHT INTO HANS STRYDJOM, TURN LEFT INTO BAVIAANSPOORT WEG, PROCEED INTO ZAMBESI DRIVE, PROCEED PASS KOLONADE SHOPPING COMPLEX OFFLOADING, PROCEED PASS SINOVILLE. OFFLOAD AND PROCEED PASS WONDERBOOM STATION, OFFLOAD AND TURN LEFT INTO GERITZ MARITZ STREET, PROCEED AND TURN LEFT INTO BRITS ROAD, PROCEED AND TURN RIGHT INTO WONDERPARK SHOPPING CENTRE. OFFLOAD AND LOAD, RETURN BACK TO MAMELODI EAST (MAHUBE) TAXI RANK USING THE SAME ROUTE.

- 7.1.1.1 Eerste Fabrieke (Eerste Fabrieke Station) (Origin), NELLMAPIUS MAIN TAXI RANK (Destination) -GPTSH(MALLDTA)2116(1000PP1001Q900195635)EERSTE FABRIEKE TAXI RANK TO LUSAKA VIA NELLMAPUIS From Eerste Fabrieke Taxi rank proceed turn left into Alwyn Street load and offload proceed into Traffic circle load and offload turn left into Hanstrydom road load and offload proceed turn right into Hatherley road load and offload proceed into Hatherley Cemetry and surrounding sections (Areas) load and offload turn and return back to Hanstrydom turn right proceed load and offload proceed turn right into Mohwelere Street load and offload proceed turn right to Hanstrydom proceed load and offload into Mahube Valley Maxcity proceed to StoffelPark load and offload return using the same route to Eerste Fabrieke Station.
- 7.1.1.1 DENNEBOOM/MAMELODI EAST TAXI RANK (Origin), DENNEBOOM/MAMELODI MAIN TAXI RANK (Destination) -GPTSH(MALLDTA)2115(1001QA1001P900195634)Dennboom into Tsamaya road and turn left and proceed into Stormvoel road proceed and pass Eersterus load and offload and proceed straight to East Lynn load and offload and proceed into Traffic Circle turn right into Fry Street proceed and turn left into Benswart Street proceed into Cordonia street offload and load proceed into Waverley Mall load and offload turn left into Heritzog proceed into Frates road and turn left load and offload proceed into Benswart Street turn right load and offload proceed into Voortrekker road load and offload proceed into Lavender road pass Wonderboom Junction load and offload proceed into Fred Nicholson Street load and offload proceed pass Eugen Marais Hospital load and offload proceed cross Voortrekker road load and offload turn right into Hendrick Verwoed Drive proceed and turn left into Benswart road load and offload proceed into Traffic and offload turn right into Hendrick Verwoed Drive proceed and turn left into Benswart road load and offload proceed into Fred Nicholson Street boad and offload proceed pass Eugen Marais Hospital load and offload proceed cross Voortrekker road load and offload turn right into Hendrick Verwoed Drive proceed and turn left into Benswart road load and offload proceed into Stormvoel road load and offload proceed pass EastLynn load and offload pass Eersterus load and offload proceed into Denneboom.

7.1.1.1 DENNEBOOM STATION MAIN TAXI RANK (Origin), CENTURION CBD MAIN TAXI RANK (Destination) -GPTSH(MALLDTA)2117(1001MY1001U900195637)From DenneboomTaxi rank turn left into Tsamaya Road proceed at Masakhane Bridge ¡V turn left into Watloo road proceed and join Watermeyer road, turn right into N4 highway proceed and turn left into N1 Johannesburg highway ¡V proceed until John Vorster Drive offramp ¡V proceed until Lenchen Avenue North ¡V turn right and turn left into Centurion Taxi Rank and return (Back to Denneboom) turn into South street and turn left into Hendrick Verwoed (R25)street change into John Vorster drive Witbank and proceed / turn left into Watermeyer road ¡V change into Watloo road and turn left into Zasm road into Denneboom Taxi Rank. fæ ALTENATIVE ROAD FROM DENNEBOOM TO CENTURION TAXI RANK

From Denneboom Taxi rank turn left to Tsamaya road, proceed straight to Sternvoort Road ¡V turn left into Petrolium road, proceed, turn right to Watloo Road, turn left into Pretoria Road proceed and turn right into Hans Strydjom road ¡V proceed straight and join Delmas road join Littleton road ¡V turn right into Centurion Taxi rank ¡V offload and load turn right into Botha street, again go back to Denneboom Taxi Rank in Mamelodi using the same route. fæ ALTENATIVE ROAD FROM CENTURION TO DENNEBOOM TAXI RANK

Turn left into Botha Ave, proceed turn right into M10, left into Sunderland Ridge, proceed to M10 Garsfontein, proceed pass R21, proceed pass M29 proceed pass M57, proceed pass M50 Delmas Road, proceed pass M33 into Lynwood Ridge, proceed pass M30 into Menlyn proceed pass Gildah Street proceed pass S. T. Barnard Road proceed pass M11 Atterbury Road proceed pass M6 Onbekend Road, proceed pass Silverlake, proceed to Circle pass over N4 Witbank Highway turn into Pretoria Road, proceed turn left into Simon Vermoeten Road ¡V proceed into Watlooo Road and turn into right into Tsamaya Road into Denneboom Taxi Rank.

1) AOGPGP01274	79 2) MBONGISENI SIYAB	ONYA NDEBELE 3) S.701 CHANGING -SPOT, SOSHANGUVE SOUTH,
8	8111255244086	TSHWANE, 0152 SIMUNYE TAXI ASSOCIATION
4) not available	New OL	5) 1 x 15 (Seating)
6)		Gazette Number GPGTSHW914 (17 Jul 2019)

7.1.) Proposed List of Routes

7.1.1.) Minibus taxi-type service

- 7.1.1.1. HAMMANSKRAAL/KOPANONG MAIN TAXI RANK (Origin), Marapyane (Dr J S Moroka Rural) (Destination) -GPTSH(SITA)3304(1001Q08201M610195969)FROM HAMMANSKRAAL TAXI RANK TURN LEFT INTO MAMAKARA ROAD. TURN LEFT INTO RUSTE IWTER ROAD, TURN RIGHT INTO PANKOP ROAD, OFFLOAD AND PROCEED AND OFFLOAD IN PHAKE, PROCEED TO MAMETHLAKE AND OFFLOAD, PROCEED TO NOKENG AND OFFLOAD, TURN LEFT TOWARDS GA-SEABE AND OFFLOAD, TURN RIGHT TOWARDS GREENSIDE OFFLOAD AND PROCEED TO MARAPYANE, TURN RIGHT INTO MARAPYANE TAXI RANK OOFLOAD AND LOAD. RETURN THE SAME WAY BACK TO HAMMANSKRAAL TAXI RANK.
- 7.1.1.2. BELLE OMBRE MAIN TAXI RANK (Origin), Giyani Taxi Rank (Destination) -GPTSH(SITA)3305(1001R95001EP10195971)FROM BELLE OMBRE TAXI RANK LOAD, TURN RIGHT INTO SCHUBART STREET, TURN LEFT INTO SCHOEMAN STREET, PROCEED STRAIGHT AND JOIN N1 NORTH, PROCEED STRAIGHT INTO BAKWENA PLAZA TOLL GATE, PROCEED STAIGHT INTO CAROUSEL PLAZA, TURNLEFT INMTO R101, IN VAN RENSBURG, PROCEED STRAIGHT INTO PHIPHIRUST, PROCEED STRAIGHT ON N1 THROUGH PIETERSBURG, OFF RAMP INTO GROBLERS STREET, TURTNNLEFT INTO MARKET STREET, PROCEED STAIGHT AND JOIN N1, TO MATOKS DROP OFF, AT MASUBELELE TAXI RANK, PROCEED STRAIGHT WITH RAMPOKGOPA ROAD.OFF RAMP INTO MOEKETSI ROAD PROCEED STRAIGHT AND JOIN R81, PROCEED STRAIGHT INTO GIYANE SHELL GARAGE DROP OFF, PROCEED STRAIGHT INTO GIYANE TAXI RANK DROP OFF AND LOAD. RETURN ROUTE: RETURN BACK SAME ROUTE UNTIL N1, PROCEED STRAIGHT AND JOIN N1, PROCEED STRAIGHT AND JOIN TO BELLE NM2 NORTH, NORTH PRETORIA STREET, TURN LEFT INTYO NELSON MANDELA

STRAIGHT AND JOIN TO BELLE NM2 NORTH, NORTH PRETORIA STREET, TURN LEFT INTYO NELSON MANDELA DRIVE, TURN RIGHT INTO SKINNERT STREET, TURN LEFT INTO ANDRIES STREET, TURN RIGHT INTO SCHEIDING STREET, TURN RIGHT INTO BOSMAN STREET, DROP OFF, TURN LEFT INTO PRETOIUS STREET, TURN RIGHT INTO POT GIETER STREET, DROP OFF AT BELLE OMBRE TAXI RANK.


- 7.1.1.3. BELLE OMBRE MAIN TAXI RANK (Origin), Hoedspruit (Drakensberg Rural) (Destination) -GPTSH(SITA)3302(1001R95209C510195973)FROM BELLE OMBRE TAXI RANK LOAD,TURN LEFT INTO BOOM STREET, PROCEED AND JOIN EDMOND STREET, TURN RIGHT INTO MANDELA DRIVE, TURN LEFT INTO SCHOEMAN STREET AD JOIN N14 HIGH WAY TOWARDS WITBANK AND TURN LEFT INTO BELLFAST AND RIHGT INTO DULLSTROOM ROAD AND PROCEED LYDENBURG, PROCEED TO OHRIGSTAD, PROCEED AND PASS THROUGH JG STRYDOM TUNNEL AND LEFT INTO TZANEEN ROAD, TURN LEFT INTO THE OAKS TAXI RANK FOOLOAD AND LOAD, RETURN THE SAME ROUTE UNTIL N4 AND JOIN PRETORIA STREET, TURN LEFT INTO PRISLOO STREET, TURN RIHGT NITO READ STREET, TURN RIGHT INTO WALKER STREET STREET THEN PROCEED INTO AND RIGHT INTO SCHEDING STREET, PROCEED INTO BOSMAN STREET, OFFLOAD AND TURN LEFT INTOBLOED STREET AND RIGHT INTO JERUSALEM STREET, OFFLOAD AND TURN RIGHT INTO BOOM STREET, TURN LEFT INTO POTGIETER STREET AND STRAIGHT INTO BELLE OMBRE TAXI RANK OFFLOAD AND LOAD.
- 7.1.1.4. HAMMANSKRAAL/KOPANONG MAIN TAXI RANK (Origin), Marapyane (Dr J S Moroka Rural) (Destination) -GPTSH(SITA)3304A(1001Q08201M610196053)FROM HAMMANSKRAAL TAXI RANK TURN LEFT INTO MAMAKARA ROAD. TURN RIGHT INTO R101, PROCEED STRAIGHT AND JOIN PIENAARS, TURN RIGHT INTO RUST DE WINTER ROAD, TURN LEFT INTO PANKOP ROAD, PROCEED STRAIGHT OFF LOADING AND LOAD ALL THE WAY UNTIL MARAPYANE TAXI RANK OFF-LOAD AND LOAD AND BACK THE SAME ROUTE.
- 7.1.1.5. BLOED STREET TAXI RANK (Origin), NATALSPRUIT HOSPITAL TAXI RANK (Destination) -GTSH(SITA)3306(10010510024510197754)FROM BLOED MALL TAXI RANK TURN RIGHT INTO BLOED STR, AND TURN LEFT INTO THABO SEHUME (ANDRIES) STR. PROCEED INTO NELSON MANDELA DRIVE, JOIN M3, JOIN N14 AT THE TRAFFIC LIGHTS TURN RIGHT, IMMEDIATELY TURN LEFT INTO N14. PROCEED INTO N1(JHB) PROCEED ALONG N1 (JHB) INTO N3, TURN LEFT INTO OLD HEIDELBURG RD, AND TURN RIGHT INTO BLACK REEF RD. TURN RIGHT, PROCEED WITH BLACK REEF RD. JOIN KGOTSO STR, PROCEED INTO NATALSPRUIT TAXI RANK DROP –OFF AND LOAD. RETURN THE SAME ROUTE.

ALTERNATIVE ROUTE: FROM BLOED MALL TAXI RANK TURN RIGHT INTO BLOED STR, AND LEFT INTO THABO SEHUME (ANDRIES) STR. PROCEED INTO NELSON MANDELA DRIVE, JOIN R21. PROCEED AND JOIN R24 (JHB) JOIN N3. TURN LEFT INTO OLD HEIDELBURG RD, AND TURN RIGHT INTO BLACK REEF RD, TURN RIGHT . PROCEED WITH BLACK REEF RD. JOIN KGOTSO STR, PROCEED INTO NATALSPRUIT TAXI RANK DROP-OFF AND LOAD.

7.1.1.6. BLOED STREET TAXI RANK (Origin), Esangweni (Esangweni) (Destination) -GTSH(SITA)3307(1001051000JB10197755)FROM BLOED MALL TAXI RANK TURN RIGHT INTO BLOED STR, AND TURN LEFT INTO SCHUBART STR. PROCEED TO CORRECTIONAL SERVICES. PROCEED WITH BEN SCHOEMAN HIGHWAY. JOIN N14, PROCEED INTO N1(JHB) OFF -RAMP INTO ALLAN ROAD. PROCEED INTO MODDERFONTEIN RD. PROCEED AND TURN LEFT INTO E.T MDAKA AVENUE, TURN LEFT INTO MADUNA DRIVE. TURN LEFT INTO NYATHI STR. TURN LEFT INTO ANDREW MAPHETO DRIVE. TURN RIGHT INTO BENDI STR. TURN LEFT INTO THITENG / ESANGWENI TAXI RANK. DROP-OFF AND LOAD.RETURN THE SAME 140

CONTINUES ON PAGE 642 - PART 6

This gazette is also available free online at www.gpwonline.co.za



ROUTE.

FROM BLOED TAXI RANK TURN RIGHT INTO BLOED STR, TURN LEFT INTO ANDRIES STR. PROCEED AND TURN RIGHT INTO NELSON MANDELA DRIVE. PROCEED INTO M18 (CENTURION). TURN RIGHT INTO EUFEES RD (M7) IMMEDIATELY TURN LEFT INTO M14. PROCEED INTO N1 (JHB) OFF-RAMP INTO ERASMUS (OLD JHB RD). PROCEED AND TURN RIGHT INTO BRAKFONTEIN RD. (R562). PROCEED AND TURN RIGHT INTO MODDERFONTEIN RD. PROCEED AND TURN LEFT INTO E.T MDAKA AVENUE. TURN LEFT INTO MADUNA DRIVE . TURN LEFT INTO NYATHI STR. TURN LEFT INTO ANDREW MAPHETO DRIVE . TURN RIGHT INTO BENDI STR. TURN LEFT INTO THITENG / ESANGWENI TAXI RANK DROP –OFF AND LOAD.

ALTERNATIVE ROUTE: FROM BLOED MALL TAXI RANK TURN RIGHT INTO BLOED STR, TURN LEFT INTO THABO SEHUME (ANDRIES) STR. PROCEED TO M18 (OLIFANTSFONTEIN RD) TURN RIGHT INTO R562 (MIDRAND). PROCEED AND TURN LEFT INTO INDUSTRIAL RD. PROCEED INTO RTJ NAMANE DR. PROCEED AND RIGHT INTO ANDREW MAPHETO DR. PROCEED AND TURN LEFT INTO BENJAMIN STR. PROCEED AND TURN LEFT INTO THITENG TAXI RANK DROP-OFF AND LOAD.

7.1.1.7. BELLE OMBRE MAIN TAXI RANK (Origin), Burgersfort Taxi Rank (Destination) -

GPTSH(SITA)3401(1001R95000ZA10120851)FROM BELLE OMBRE RANK LÓAD, TURN RIGHT INTO SHUBART STREET, TURN LEFT INTO SCHOEMAN STREET AND JOIN N4, PROCEED STRAIGHTAND OFF RAMP IN MIDDLEBURG R35, TURN RIGHT INTO ROSENEKAL OFF LOAD, PROCEED STRAIGHT ON R555, TO STEEL POORT OFF LOAD, TURN RIGHT INTO R37, PROCEED STRAIGHT AND TURN LEFT INTO BURGERSFORT TAXI RANK DROP OFF AND LOAD AND RETURN BACK SAME ROUTE STRAIGHT INTO PRETORUIS STREET TURN LEFT INTO MANDELA STREET AND TURN RIGHT INTO SKINNER STREET, AND TURN RIGHT INTO ANDRIES STREET, TURN RIGHT INTO SCHEIDING STREET,AND TURN RIGHT INTO BOSMAN STREET, OFF LOAD AND TURN LEFT INTO PRETORIUS STREET, TURN RIGHT INTO POTGIETER STREET AND PROCEED STRAIGHT INTO POTGIETER STREET AND PROCEED STRAIGHT INTO BELLE OMBRE TAXI RANK

7.1.1.8. BELLE OMBRE MAIN TAXI RANK (Origin), Giyani Taxi Rank (Destination) -

GPTSH(SITA)3402(1001R95001EP10120852)FROM GIYANE TAXI RANK LOAD, TURN RIGHT INTO SHIRBART STREET, TURN LEFT INTO SCHOEMAN STREET, JOIN N1 NORTH, PROCEED STRAIGHT INTO BAKWENA PLAZA TOLL GATE, PROCEED STRAIGHT INTO CAROUSEL PLAZA, TURN LEFT INTO R101 IN VAN RENSBURG, PROCEED STRAIGHT INTO PHIPHIRUST, PROCEED ON N1 THROUGH PIETERSBURG, OFF RAMP INTO GROBLERS STREET TURN LEFT INTO MARKET STEET, JOIN N1 STREET TO MATOKS, OFF LOAD AT MASUBELELE TAXI RANK PROCEED STRAIGHT INTO RAMOKGOPA ROAD, OFF RAMP INTO MOEKETSI ROAD, JOIN R81, PROCEED STRAIGHT INTO GIYANE SHELL GARAGE AND PROCEED STRAIGHT INTO GIYANE TAXI RANK OFF LOAD AND LOAD AND RETURN BACK SAME ROUTE UNTIL N1, JOIN N2 NORTH PRETORIA STREET AND TURN LEFT INTO NELSON MANDELA DRIVE, TURN RIGHT INTO SKINNER STREET, TURN LEFT INTO ANDRIES STREET, TURN RIGHT INTO SCHEIDING STREET, TURN RIGH INTO BOSMAN STREET OFF LOAD, TURN LEFT INTO PRETIORIUS STREET, TURN RIGHT INTO POTGIETER STREET, OFF LOAD AT BELLE OMBRE TAXI RANK.

7.1.1.9. PRETORIA BLOED STREET MAIN TAXI RANK (Origin), Marapyane (Dr J S Moroka Rural) (Destination) -GPTSH(SITA)3403(10010L8201M610120853)FROM PRETORIA BLOED WEST TAXI RANK LOAD, TURN LEFT INTO VAN DER WALT AND TURN RIGHT INTO BOOM STREET, TURN LEFT INTO DR SALVAGE, PROCEED STRAIGHT INTO SOUTPAN ROAD, TURN LEFT INTO C.R. SWART AVENUE, TURN RIGHT INTO STORMVOEL, TURN LEFT INTO N1 NORTH, OFF RAMP INTO PIENAARS RIVER TURN RIGHT INTO RUST DER VENTER, TURN LEFT INTO PANKOP VILLAGE, OFF LOAD, PROCEED STRAIGHT UNTIL PHAKE VILLAGE, OFF LOAD PROCEED STRAIGHT UNTIL MAMEHLAKE VILLAGE, OFF LOAD PROCEED STRAIGHT UNTIL NOKANENG VILLAGE OFF LOAD, PROCEED UNTIL SIABE VILLAGE OFF LOAD PROCEED STRAIGHT AND TURN RIGHT INTO MARAPIYANE TAXI RANK, OFF LOAD AND LAOD AND RETURN BACK THE SAME ROUT UNTIL PRINSLOO STREET. TURN RIGHT INTO BLOED STREET TURN RIGHT INTO RIET STREET, TURN RIGHT INTO WALKER STREET TURN INTO SCHEIDING STREET AND PROCEED STRAIGHT INTO BOSMAN STREET OFF LOAD AND TURN LEFT INTO BLOED STREET PROCEED STRAIGHT AND TURN RIGHT INTO JERUSALEM STREET OFF LOAD AND TURN RIGHT INTO BOOM STRRET TURN LEFT INTO POTGIETER STREET, PROCEED INTO BELL OMBRE STREET OFF LOAD AND RETURN TO BOOM STREET TURN RIGHT INTO BLOEDWEST TAXI RANK.

1) AOGPGP0127499 2) TOM MENZELWA MATHIBELA
3 69041057890823) STAND 20922, MAMELODI EAST, TSHWANE, 0122
Mamelodi Local Long Distance Taxi Association4) not availableNew OL5) 1 x 15 (Seating)
Gazette Number:6)GPGTSHW914 (17 Jul 2019)

7.1.) Proposed List of Routes

7.1.1.) Minibus taxi-type service

7.1.1.1. DENNEBOOM STATION MAIN TAXI RANK (Origin), FALBANK MAIN TAXI RANK* (Destination) -GPTSH(MALLDTA)2008.INP(1001MY10021S00056759)FROM DENNEBOOM STATION MAIN TAXI RANK, LOAD, TURN RIGHT INTO TSAMAYA ROAD, PROCEED AND TURN LEFT INTO HANS STRYDOM STREET, PROCEED STRAIGHT INTO R573, PROCEED AND TURN RIGHT INTO MOLOTO ROAD, PROCEED TO MOLOTO VILLAGE, OFFLOAD, PROCEED AND TURN INTO R568, PROCEED AND TURN LEFT INTO VALBANK ROAD, PROCEED AND TURN RIGHT INTO VALBANK MAIN TAXI RANK. OFFLOAD AND LOAD.

RETURN BACK USING SAME ROUTE

7.1.1.2. DENNEBOOM STATION MAIN TAXI RANK (Origin), BRONKHORSPRUIT MAIN TAXI RANK (Destination) -GPTSH(MALLDTA)2010.INP(1001MY10020800056761)FROM DENNEBOOM STATION MAIN TAXI RANK, LOAD, TURN LEFT INTO MASAKHANE ROAD, PROCEED STRAIGHT INTO WATLOO ROAD, TURN LEFT INTO CHURCH STREET, PROCEED SILVERTON, PROCEED INTO PRETORIA STREET, LOAD, PROCEED AND TURN LEFT INTO KRUGER STREET, PROCEED AND TURN RIGHT INTO BRONKHOSPRUIT MAIN TAXI RANK, OFFLAOD AND LOAD,

RETURN USING THE SAME ROUTE.

7.1.1.3. DENNEBOOM STATION MAIN TAXI RANK (Origin), MACHIDING MAIN TAXI RANK* (Destination) -GPTSH(MALLDTA)2006.INP(1001MY10021Q00056755)FROM DENNEBOOM STATION MAIN TAXI RANK, LOAD, TURN RIGHT INTO TSAMAYA ROAD, TURN LEFT INTO HANS STRYDOM ROAD, PROCEED STRAIGHT INTO R573, PROCEED AND TURN RIGHT INTO MOLOTO ROAD, PROCEED AND PASS KWA MHLANGA, PROCEED AND TURN RIGHT INTO DENILTON TAXI RANK, OFFLOAD ONLY, PROCEED AND TURN RIGHT INTO MOLOTO ROAD, PROCEED AND TURN LEFT INTO MACHIDING ROAD, PROCEED AND TURN RIGHT INTO MOLOTO ROAD, RIGHT INTO DENILTON TAXI RANK, OFFLOAD ONLY, PROCEED AND TURN RIGHT INTO MACHIDING MAIN TAXI RANK, OFFLOAD AND LOAD.

RETURN BACK USING SAME ROUTE:

7.1.1.4. DENNEBOOM STATION MAIN TAXI RANK (Origin), KWANDEBELE – KWA MHLANGA MAIN TAXI RANK* (Destination) - GPTSH(MALLDTA)2007.INP(1001MY10021R00056758)FROM DENNEBOOM STATION MAIN TAXI RANK, LOAD, TURN RIGHT INTO TSAMAYA ROAD, PROCEED AND TURN LEFT INTO HANS STRYDOM ROAD, PROCEED STRAIGHT R573, PROCEED AND TURN RIGHT INTO MOLOTO ROAD, PROCEED AND TURN LEFT INTO KWA MHLANGA TAXI RANK, OFFLOAD AND LOAD.

RETURN BACK USING SAME ROUTE.

7.1.1.5. DENNEBOOM STATION MAIN TAXI RANK (Origin), MAMELODI DENNEBOOM TAXI RANK (Destination) -GPTSH(MALLDTA)2004(1001MY1001KB00056750)FROM DENNEBOOM TAXI RANK , LOAD AND TURN RIGHT INTO TSAMAYA ROAD , OFFLOAD AND LOAD , PROCEED TO MAHUBE VALLEY , TURN RIGHT INTO BOKAMOSO ROAD , OFFLOAD AND LOAD , PROCEED AND TURN RIGHT INTO HECTOR PETERSON STREET , OFFLOAD AND LOAD , PROCEED AND TURN LEFT INTO TSAMAYA ROAD , OFFLOADN AND LOAD ALONG THE WAY ,AND TURN LEFT INTO DENNEBOOM TAXI RANK , OFFLOAD AND LOAD.

RETURN USING SAME ROUTE

- 7.1.1.6. DENNEBOOM STATION MAIN TAXI RANK (Origin), MAMELODI DENNEBOOM TAXI RANK (Destination) -GPTSH(MALLDTA)2005(1001MY1001KB00056751)FROM DENNEBOOM TAXI RANK TURN RIGHT INTO TSAMAYA ROAD, PROCEED AND TURN RIGHT INTO SHILOVANE STREET, PROCEED AND TURN LEFT INTO HANS STRYDOM STREET, PROCEED AND TURN RIGHT INTO HECTOR PETERSON, PROCEED AND PASS PHASE 5 SECTION, PROCEED TO SECTION 11, OFFLOAD AND LOAD, PROCEED TO SECTION EXTENTION 22, OFFLOAD AND LOAD AFTER TRAFFIC CIRCLE MAKE A U-TURN INTO HECTOR PETERSON AND RETURN USING THE SAME ROUTE.
- 7.1.1.7. DENNEBOOM STATION MAIN TAXI RANK (Origin), MAMELODI DENNEBOOM TAXI RANK (Destination) -GPTSH(MALLDTA)2003(1001MY1001KB00056749)FROM DENNEBOOM TAXI RANK LOAD AND PROCEED AND TURN RIGHT INTO TSAMAYA, PROCEED AND TURN RIGHT INTO BUFFERZONE SECTION, OFFLOAD AND LOAD, PROCEED TO IKAGENG SECTION, OFFLOAD AND LOAD, PROCEED TO EXTENTION 6, OFFLOAD AND LOAD ALL THE WAY, PROCEED TO EXTENTION 5, OFFLOAD AND LOAD.

RETURN ROUTE, FROM EXTENTION 5 TO DENNEBOOOM, FROM EXTENTION FIVE LOAD, RETURN USING THE SAME ROUTE, LOADING AND OFFLOADNG ALL THE WAY.

7.1.1.8. Eerste Fabrieke (Eerste Fabrieke Station) (Origin), NELLMAPIUS MAIN TAXI RANK (Destination) -

GPTSH(MALLDTA)2116(1000PP1001Q900195635)EERSTE FABRIEKE TAXI RANK TO LUSAKA VIA NELLMAPUIS From Eerste Fabrieke Taxi rank proceed turn left into Alwyn Street load and offload proceed into Traffic circle load and offload turn left into Hanstrydom road load and offload proceed turn right into Hatherley road load and offload proceed into Hatherley Cemetry and surrounding sections (Areas) load and offload turn and return back to Hanstrydom turn right proceed load and offload proceed turn right into Mohwelere Street load and offload proceed turn right to Hanstrydom proceed load and offload into Mahube Valley Maxcity proceed to StoffelPark load and offload return using the same route to Eerste Fabrieke Station.

- 7.1.1.9. DENNEBOOM/MAMELODI EAST TAXI RANK (Origin), DENNEBOOM/MAMELODI MAIN TAXI RANK (Destination) -GPTSH(MALLDTA)2115(1001QA1001P900195634)Dennboom into Tsamaya road and turn left and proceed into Stormvoel road proceed and pass Eersterus load and offload and proceed straight to East Lynn load and offload and proceed into Traffic Circle turn right into Fry Street proceed and turn left into Benswart Street proceed into Cordonia street offload and load proceed into Waverley Mall load and offload turn left into Heritzog proceed into Frates road and turn left load and offload proceed into Benswart Street turn right load and offload proceed into D. F. Malan Drive proceed into Mayville mall load and offload using Van Rensberg road turn right Mansfield Ave proceed into Fred Nicholson Street load and offload proceed pass Eugen Marais Hospital load and offload proceed cross Voortrekker road load and folfload turn right into Hendrick Verwoed Drive proceed and turn left into Benswart road load and offload proceed into turn left into Stormvoel road load and offload proceed pass EastLynn load and offload pass Eersterus load and offload proceed into Treed into Denneboom.
- 7.1.1.1 MAHUBE VALLEY (MAMELODI EAST) (Origin), Akasia (Northern Pretoria) (Destination) -GPTSH(MALLDTA)2012A1(1000PR1201GG00195633)From Mamelodi East Taxi Rank (Mahube) turn left into Tsamaya Drive proceed at Balebogeng turn right into Cross Street proceed turn left into Ledwaba street proceed turn left into Sibande street proceed turn left into Tsomo Street proceed at the Traffic Circle turn left into Shabangu Street proceed at Maseko temporary allocated Taxi Rank load and turn right into Pitje Street proceed at Traffic Circle turn left into Sekhukhune Street proceed at Traffic Circle turn right into Kubone Street proceed at Traffic Circle turn left into Maphalla Street proceed at Traffic Circle load and turn left into Denneboom Drive proceed turn right at Stormvoel Road proceed turn right Jan Cotzee Street proceed at Spar Shopping Centre offload proceed at Baviaan Road turn right proceed turn left into Zambezi Drive using our original Road to Akasia and back.

7.1.1.1 DENNEBOOM STATION MAIN TAXI RANK (Origin), CENTURION CBD MAIN TAXI RANK (Destination) -GPTSH(MALLDTA)2117(1001MY1001U900195637)From DenneboomTaxi rank turn left into Tsamaya Road proceed at Masakhane Bridge ¡V turn left into Watloo road proceed and join Watermeyer road, turn right into N4 highway proceed and turn left into N1 Johannesburg highway ¡V proceed until John Vorster Drive offramp ¡V proceed until Lenchen Avenue North ¡V turn right and turn left into Centurion Taxi Rank and return (Back to Denneboom) turn into South street and turn left into Hendrick Verwoed (R25)street change into John Vorster drive Witbank and proceed / turn left into Watermeyer road ¡V change into Watloo road and turn left into Zasm road into Denneboom Taxi Rank. fæ ALTENATIVE ROAD FROM DENNEBOOM TO CENTURION TAXI RANK

From Denneboom Taxi rank turn left to Tsamaya road, proceed straight to Sternvoort Road ¡V turn left into Petrolium road, proceed, turn right to Watloo Road, turn left into Pretoria Road proceed and turn right into Hans Strydjom road ¡V proceed straight and join Delmas road join Littleton road ¡V turn right into Centurion Taxi rank ¡V offload and load turn right into Botha street, again go back to Denneboom Taxi Rank in Mamelodi using the same route. fæ ALTENATIVE ROAD FROM CENTURION TO DENNEBOOM TAXI RANK

Turn left into Botha Ave, proceed turn right into M10, left into Sunderland Ridge, proceed to M10 Garsfontein, proceed pass R21, proceed pass M29 proceed pass M57, proceed pass M50 Delmas Road, proceed pass M33 into Lynwood Ridge, proceed pass M30 into Menlyn proceed pass Gildah Street proceed pass S. T. Barnard Road proceed pass M11 Atterbury Road proceed pass M6 Onbekend Road, proceed pass Silverlake, proceed to Circle pass over N4 Witbank Highway turn into Pretoria Road, proceed turn left into Simon Vermoeten Road ¡V proceed into Watlooo Road and turn into right into Tsamaya Road into Denneboom Taxi Rank.

7.1.1.1 MAMELODI DENNEBOOM TAXI RANK (Origin), Daveyton Square (Daveyton Square) (Destination) -GPTSH(MALLDTA) 2113(1001KB1000P610195630)From Mahube Maxcity Taxi Rank turn left into M8 proceed to Hans Strydom (Solomon Mahlangu) M10 road load and offload, pass Vista University load and offload proceed to Nellmaphius load and offload proceed to Trade Centre Six Fountains load and offload , proceed turn left into Graham road M6 (Onbekend), proceed pass Silverlakes offload and turn into R25 load and offload , proceed pass Wellbekend Police Station load and offload, turn left into R50 Delmas road proceed and turn right into Hollfontein road proceed into Ethwathwa proceed into Esselen street load and offload, proceed into the Circle turn left and proceed into SquareTaxi Rank load and offload using the same route back to Mamelodi Maxcity Taxi Rank.

On return: From Square Mail Taxi Rank turn right into Esselen street straight to the Circle Jan Heald street proceed straight to Kingsway road and turn right into Pretoria R51, proceed straight into M44 Bronkhorspruit road and turn left into Pamona M32, proceed straight into R24 and turn right, proceed into R21 to N1 North, proceed into N4 East ramp, proceed into Watermeyer off ramp North, proceed straight into Watloo road over Masakhane Bridge into Tsamaya turn right into Denneboom Taxi Rank load and offload, proceed into Tsamaya turn right and proceed to Mahube Maxcity Taxi Rank, turn back using the same route to Daveyton Square Taxi Rank.

From Square Mall Taxi Rank turn right into Esselen street straight to the Circle Jan Heald street proceed straight to Kingsway road and turn right straight to Springs road R51 turn right into M44 Bronkhorspruit road, turn left into M32 Pamona road, proceed into R23 and proceed into R21 to N1 North, proceed into Stormvoel offramp, proceed and turn

right into Stormvoel road, proceed into baviaanspoort and turn left and proceed turn right into Eastlynn Satelite Taxi rank load and offload, proceed into Stormvoel road proceed load and offload pass Eersterust load and offload, proceed into Denlyn Satelite Taxi Rank load and offload, proceed into Tsamaya road turn right into Denneboom Taxi Rank load and offload, proceed to Mahube Maxcity Taxi Rank.

7.1.1.1 MAHUBE VALLEY (MAMELODI EAST) (Origin), CENTURION CBD MAIN TAXI RANK (Destination) -

GPTSH(MALLDTA)2114(1000PR1001U900195631)From Mahube Maxcity Taxi Rank turn left to Hans Strydjom Road proceed turn left into Hector Peterson Avenue proceed to Lusaka at Trafic Circle on Konyane Street offload and load and get back to Hector Peterson Road proceed into Hector Peterson Avenue proceed past Kgarara Avenue on the left proceed past Tepanyeko Avenue on the right proceed pick - up at corner at Tshukudu street next to Victory General Dealer proceed past Meetsee - A - Bophelo Primary School on the right proceed past Benjamin Seema street proceed past Maswanganye street proceed past Benjamin Seema street on the right proceed Shubane Street on the left past Napasadi Street on the right proceed past the clinic on the left past Ndwandwa Street on the right past Rev. Smith Street on the right turn left into Hans Strydjom proceed past Shilovane Street proceed past Mohwelere street / Hintercand Avenue and Vista University Campus on the right proceed past Hartherland Landfill Road on the left proceed past Nellmapuis on the right proceed past Alwyn street on the right proceed past Pretoria road (104) proceed and turn right into the N4 Pretoria highway past Gateway industrial park on the right proceed to Simon Vermooten drive off- ramp on the left past Rousseau road off - ramp on the left past Watermeyer street off -ramp on the left proceed past CSIR on the left and turn left into the (N1) Johannesburg proceed past the King highway bridge proceed past Meiring Nause (M6) off – ramp on the laft proceed past Lynnwood road off- ramp on the left past Garsfontein road bridge (M10) proceed past Rigel Avenue off-ramp on the left proceed past OR Tambo International Airport (21) proceed at (M18) Botha Avenue. From (N1) Johannesburg South proceed on (M18) Botha Avenue and turn right into Alexandra roads proceed past Jean Avenue proceed past Agri company offices on the right offload and load proceed and turn left into john Vooster Drive (M17) proceed past the engine garage on the right proceed past the highveld Spar shopping centre on the right offload and load proceed past Golf Estate on the left offload and load proceed past Golf Estate on the left offload and load past Damelin College on the right on the right and proceed past Nellmapius Raod and turn right into South downs Mall drop off and load proceed and back with John Vooster Drive (M17) to the CBD Taxi Rank, Centurion Drop Off. RETURN JOURNEY

Pick- up from the CBD Taxi Rank in Centurion turn right into Lechen Avenue and turn right into South Street past Continental Tyres and Tiger Wheel and tyre and turn right into Heuwel Street proceed and turn left into John Vooster Drive 0(M17) proceed past the Centurion gate Mall and turn left into (N1) Polokwane Highway and proceed in the same route in reverse and drop – off Lusaka at the Traffic Circle on Kenyana street.

- 7.1.1.1 DENNEBOOM STATION MAIN TAXI RANK (Origin), Monsterloos (Greater Groblersdal Rural) (Destination) -GPTSH(MALLDTA)2011(1001MY520B5S10170127)FROM DENNEBOOM TAXI RANK VIA TSAMAYA ROAD, TURN LEFT AT HANS STRYDJOM ROAD, PROCEED AND JOIN R573 ROAD, TURN RIGHT AT MOLOTO ROAD, PROCEED STRAIGHT PAST KWAMHLANGA, TURN RIGHT AT MOTETI ROAD PAST PHILADELPHIA HOSPITAL. TURN LEFT AT R25 ROAD, PROCEED RIGHT AT R33 ROAD AND PROCEED PAST GROBLERSOAL THROUGH JAN VAN RIEBECK STREET, TURN LEFT AT MOTETEMA ROAD, PROCEED PAST MOTETEMA, PROCEED PAST TAFELKOP, TURN RIGHT AT R759 ROAD PROCEED AND GET INTO MONSERLUS TAXI RANK, OFFLOAD AND LOAD RETURN BACK TO DENNEBOOM TAXI RANK USING THE SAME ROUTE.
- 7.1.1.1 MAMELODI DENNEBOOM TAXI RANK (Origin), Akasia (Northern Pretoria) (Destination) -GPTSH(MALLDTA)2012(1001KB1201GG00170129)MAMELODI TO WONDERPARK FROM MAMELODI EAST TAXI RANK(MAHUBE) TURN RIGHT INTO HANS STRYDJOM, TURN LEFT INTO BAVIAANSPOORT WEG, PROCEED INTO ZAMBESI DRIVE, PROCEED PASS KOLONADE SHOPPING COMPLEX OFFLOADING, PROCEED PASS SINOVILLE. OFFLOAD AND PROCEED PASS WONDERBOOM STATION, OFFLOAD AND TURN LEFT INTO GERITZ MARITZ STREET, PROCEED AND TURN LEFT INTO BRITS ROAD, PROCEED AND TURN RIGHT INTO WONDERPARK SHOPPING CENTRE. OFFLOAD AND LOAD, RETURN BACK TO MAMELODI EAST (MAHUBE) TAXI RANK USING THE SAME ROUTE.
- 7.1.1.1 DENNEBOOM STATION MAIN TAXI RANK (Origin), BELLE OMBRE MAIN TAXI RANK (Destination) -GPTSH(MALLDTA)2001(1001MY1001R900056743)FROM DENNEBOOM STATION MAIN TAXI RANK, LOAD, TURN LEFT INTO TSAMAYA ROAD, PROCEED INTO STORMVOEL ROAD, PROCEED TO WATLOO STATION, OFFLOAD AND LOAD, PROCEED TO EERSTERUS STATION, OFFLOAD AND LOAD, PROCEED TO EASTLY SHOPPING CENTER, OFFLOAD AND LOAD, PROCEED AND TURN LEFT INTO C.R SWART AVENUE, PROCEED TO KILNER PARK SHOPPING CENTER, OFFLOAD AND LOAD, PROCEED AND TURN RIGHT INTO SOUTPANSBERG ROAD, OFFLOAD AND LOAD, PROCEED TO QUEENSWOOD SHOPPING CENTER, OFFLOAD AND LOAD, PROCEED TO RIETEN DALE OLD AGE HOSPITAL, OFFLOAD AND LOAD, PROCEED STRAIGHT INTO DOCTOR SAVAGE ROAD, TURN RIGHT INTO BLOED STREET, PROCEED TO BLOED STREET TAXI RANK, OFFLOAD, PROCEED AND TURN RIGHT INTO JERUSALEM STREET, OFFLOAD, TURN RIGHT INTO BOOM STREET, OFFLOAD, PROCEED TO MARABASTAD/BELLE OMBRE MAIN TAXI RANK, OFFLOAD AND LOAD, RETURN BACK USING THE SAME ROUTE.
- 7.1.1.1 DENNEBOOM STATION MAIN TAXI RANK (Origin), Pretorius & Van Der Waldt (Pretorius & Van Der Waldt) (Destination) - GPTSH(MALLDTA)2002(1001MY1000L800056748)FROM DENNEBOOM STATION MAIN TAXI RANK, LOAD, TURN LEFT INTO MASAKHANE ROAD, PROCEED STRAIGHT INTO WATLOO ROAD, TURN RIGHT INTO

PRETORIA STREET, PROCEED TO SILVERTON, OFFLOAD AND LOAD, PROCEED STRAIGHT INTO CHURCH STREET, OFFLOAD AND LOAD, PROCEED AND TURN RIGHT INTO VAN DER WALT STREET, OFFLOAD AND LOAD.

RETURN ROUTE:

FROM PRETORIA VAN DER WALT STREET INFORMAL TAXI, LOAD, TURN RIGHT INTO BOOM STREET, TURN RIGHT INTO PRINSLOO STREET, PROCEED AND TURN LEFT INTO CHURCH STREET,...PROCEED USING THE SAME ROUTE BACK TO DENNEBOOM STATION MAIN TAXI RANK.

7.1.1.1 DENNEBOOM STATION MAIN TAXI RANK (Origin), BELLE OMBRE MAIN TAXI RANK (Destination) -GPTSH(MALLDTA)2001.A1(1001MY1001R900056746)FROM DENNEBOOM STATION MAIN TAXI RANK, LOAD, TURN LEFT INTO TSAMAYA ROAD, PROCEED INTO STORMVOEL ROAD, PROCEED TO WATLOO STATION, OFFLOAD AND LOAD, PROCEED TO EERSTERUS STATION, OFFLOAD AND LOAD, PROCEED TO EASTLY SHOPPING CENTER, OFFLOAD AND LOAD, PROCEED AND TURN LEFT INTO C.R SWART AVENUE, PROCEED INTO MICHEAL BRINK STREET, PROCEED TO VILLERIA, DROP OFF AN DLOAD, PROCEED TO GEZINA, DROP OFF AND LOAD, PROCEED AND TURN LEFT INTO HOUSD TAND LOAD, TURN RIGHT INTO DOCTOR SAVAGE ROAD, PROCEED TO HF VERWOERD 9TH AVENUE, DROP OFF AND LOAD, PROCEED AND TURN RIGHT INTO BLOED STREET, PROCEED TO PRINSLOO TAXI RANK, OFFLOAD, AND TURN RIGHT INTO JERUSALEM STREET, PROCEED AND TURN RIGHT INTO BOOM STREET, OFFLOAD, PROCEED TO MARABASTAD/BELLE OMBRE MAIN TAXI RANK, OFFLOAD AND LOAD,

RETURN ROUTE:

FROM MARABASTAD/BELLE OMBRE MAIN TAXI RANK, LOAD, TURN LEFT INTO BOOM STREET, TURN LEFT INTO VOORTEKKER ROAD, PROCEED AND TURN RIGHT INTO FREDERIKA STREET, OFFLOAD AND LOAD, TURN RIGHT INTO FRATES STRET, PROCEED AND TURN LEFT INTO MICHAEL BRINK STREET, OFFLOAD AND LOAD,...CONTINUE USING SAME ROUTE AS TAKEN WHEN COMING TO BELLE OMBRE, ALL THE WAY BACK TO DENNEBOOM STATIO MAIN TAXI RANK.

1) AOGPGP0127506 2) VICTOR LESHABA 7510095593084 1	 STAND 1433 EKANGALA-D, BRONKHORSPRUIT, TSHWANE, 1021 Mamelodi Local Long Distance Taxi Association
4) not available New OL6)	5) 1 x 15 (Seating) Gazette Number: GPGTSHW914 (17 Jul 2019)

- 7.1.) Proposed List of Routes
- 7.1.1.) Minibus taxi-type service
- 7.1.1.1 DENNEBOOM STATION MAIN TAXI RANK (Origin), BELLE OMBRE MAIN TAXI RANK (Destination) -GPTSH(MALLDTA)2001.A1(1001MY1001R900056746)FROM DENNEBOOM STATION MAIN TAXI RANK, LOAD, TURN LEFT INTO TSAMAYA ROAD, PROCEED INTO STORMVOEL ROAD, PROCEED TO WATLOO STATION, OFFLOAD AND LOAD, PROCEED TO EERSTERUS STATION, OFFLOAD AND LOAD, PROCEED TO EASTLY SHOPPING CENTER, OFFLOAD AND LOAD, PROCEED AND TURN LEFT INTO C.R SWART AVENUE, PROCEED INTO MICHEAL BRINK STREET, PROCEED TO VILLERIA, DROP OFF AN DLOAD, PROCEED TO GEZINA, DROP OFF AND LOAD, PROCEED AND TURN LEFT INTO HF VERWOERD 9TH AVENUE, DROP OFF AND LOAD, TURN RIGHT INTO DOCTOR SAVAGE ROAD, PROCEED TO HF VERWOERD HOSPITAL, DROP OFF AND LOAD, PROCEED AND TURN RIGHT INTO BLOED STREET, PROCEED TO PRINSLOO TAXI RANK, OFFLOA, PROCEED AND TURN RIGHT INTO JERUSALEM STREET, PROCEED AND TURN RIGHT INTO BOOM STREET, OFFLOAD, PROCEED TO MARABASTAD/BELLE OMBRE MAIN TAXI RANK, OFFLOAD AND LOAD,

RETURN ROUTE:

FROM MARABASTAD/BELLE OMBRE MAIN TAXI RANK, LOAD, TURN LEFT INTO BOOM STREET, TURN LEFT INTO VOORTEKKER ROAD, PROCEED AND TURN RIGHT INTO FREDERIKA STREET, OFFLOAD AND LOAD, TURN RIGHT INTO FRATES STRET, PROCEED AND TURN LEFT INTO MICHAEL BRINK STREET, OFFLOAD AND LOAD,...CONTINUE USING SAME ROUTE AS TAKEN WHEN COMING TO BELLE OMBRE, ALL THE WAY BACK TO DENNEBOOM STATIO MAIN TAXI RANK.

7.1.1.2. DENNEBOOM STATION MAIN TAXI RANK (Origin), Pretorius & Van Der Waldt (Pretorius & Van Der Waldt) (Destination) - GPTSH(MALLDTA)2002(1001MY1000L800056748)FROM DENNEBOOM STATION MAIN TAXI RANK, LOAD, TURN LEFT INTO MASAKHANE ROAD, PROCEED STRAIGHT INTO WATLOO ROAD, TURN RIGHT INTO PRETORIA STREET, PROCEED TO SILVERTON, OFFLOAD AND LOAD, PROCEED STRAIGHT INTO CHURCH STREET, OFFLOAD AND LOAD, PROCEED AND TURN RIGHT INTO VAN DER WALT STREET, OFFLOAD AND LOAD.

RETURN ROUTE: FROM PRETORIA VAN DER WALT STREET INFORMAL TAXI, LOAD, TURN RIGHT INTO BOOM STREET, TURN

RIGHT INTO PRINSLOO STREET, PROCEED AND TURN LEFT INTO CHURCH STREET,...PROCEED USING THE SAME ROUTE BACK TO DENNEBOOM STATION MAIN TAXI RANK.

- 7.1.1.3. DENNEBOOM STATION MAIN TAXI RANK (Origin), BELLE OMBRE MAIN TAXI RANK (Destination) -GPTSH(MALLDTA)2001(1001MY1001R900056743)FROM DENNEBOOM STATION MAIN TAXI RANK, LOAD, TURN LEFT INTO TSAMAYA ROAD, PROCEED INTO STORMVOEL ROAD, PROCEED TO WATLOO STATION, OFFLOAD AND LOAD, PROCEED TO EERSTERUS STATION, OFFLOAD AND LOAD, PROCEED TO EASTLY SHOPPING CENTER, OFFLOAD AND LOAD, PROCEED AND TURN LEFT INTO C.R SWART AVENUE, PROCEED TO KILNER PARK SHOPPING CENTER, OFFLOAD AND LOAD, PROCEED AND TURN RIGHT INTO SOUTPANSBERG ROAD, OFFLOAD AND LOAD, PROCEED TO QUEENSWOOD SHOPPING CENTER, OFFLOAD AND LOAD, PROCEED TO RIETEN DALE OLD AGE HOSPITAL, OFFLOAD AND LOAD, PROCEED STRAIGHT INTO DOCTOR SAVAGE ROAD, TURN RIGHT INTO BLOED STREET, PROCEED TO BLOED STREET TAXI RANK, OFFLOAD, PROCEED AND TURN RIGHT INTO JERUSALEM STREET, OFFLOAD, TURN RIGHT INTO BOOM STREET, OFFLOAD, PROCEED TO MARABASTAD/BELLE OMBRE MAIN TAXI RANK, OFFLOAD AND LOAD, RETURN BACK USING THE SAME ROUTE.
- 7.1.1.4. MAMELODI DENNEBOOM TAXI RANK (Origin), Akasia (Northern Pretoria) (Destination) -GPTSH(MALLDTA)2012(1001KB1201GG00170129)MAMELODI TO WONDERPARK FROM MAMELODI EAST TAXI RANK(MAHUBE) TURN RIGHT INTO HANS STRYDJOM, TURN LEFT INTO BAVIAANSPOORT WEG, PROCEED INTO ZAMBESI DRIVE, PROCEED PASS KOLONADE SHOPPING COMPLEX OFFLOADING, PROCEED PASS SINOVILLE. OFFLOAD AND PROCEED PASS WONDERBOOM STATION, OFFLOAD AND TURN LEFT INTO GERITZ MARITZ STREET, PROCEED AND TURN LEFT INTO BRITS ROAD, PROCEED AND TURN RIGHT INTO WONDERPARK SHOPPING CENTRE. OFFLOAD AND LOAD, RETURN BACK TO MAMELODI EAST (MAHUBE) TAXI RANK USING THE SAME ROUTE.
- 7.1.1.5. DENNEBOOM STATION MAIN TAXI RANK (Origin), Monsterloos (Greater Groblersdal Rural) (Destination) -GPTSH(MALLDTA)2011(1001MY520B5S10170127)FROM DENNEBOOM TAXI RANK VIA TSAMAYA ROAD, TURN LEFT AT HANS STRYDJOM ROAD, PROCEED AND JOIN R573 ROAD, TURN RIGHT AT MOLOTO ROAD, PROCEED STRAIGHT PAST KWAMHLANGA, TURN RIGHT AT MOTETI ROAD PAST PHILADELPHIA HOSPITAL. TURN LEFT AT R25 ROAD, PROCEED RIGHT AT R33 ROAD AND PROCEED PAST GROBLERSOAL THROUGH JAN VAN RIEBECK STREET, TURN LEFT AT MOTETEMA ROAD, PROCEED PAST MOTETEMA, PROCEED PAST TAFELKOP, TURN RIGHT AT R759 ROAD PROCEED AND GET INTO MONSERLUS TAXI RANK, OFFLOAD AND LOAD RETURN BACK TO DENNEBOOM TAXI RANK USING THE SAME ROUTE.
- 7.1.1.6. MAHUBE VALLEY (MAMELODI EAST) (Origin), CENTURION CBD MAIN TAXI RANK (Destination) -GPTSH(MALLDTA)2114(1000PR1001U900195631)From Mahube Maxcity Taxi Rank turn left to Hans Strydjom Road proceed turn left into Hector Peterson Avenue proceed to Lusaka at Trafic Circle on Konyane Street offload and load and get back to Hector Peterson Road proceed into Hector Peterson Avenue proceed past Kgarara Avenue on the left proceed past Tepanyeko Avenue on the right proceed pick – up at corner at Tshukudu street next to Victory General Dealer proceed past Meetsee – A – Bophelo Primary School on the right proceed past Benjamin Seema street proceed past Maswanganye street proceed past Benjamin Seema street on the right proceed Shubane Street on the left past Napasadi Street on the right proceed past the clinic on the left past Ndwandwa Street on the right past Rev. Smith Street on the right turn left into Hans Strydjom proceed past Shilovane Street proceed past Mohwelere street / Hintercand Avenue and Vista University Campus on the right proceed past Hartherland Landfill Road on the left proceed past Nellmapuis on the right proceed past Alwyn street on the right proceed past Pretoria road (104) proceed and turn right into the N4 Pretoria highway past Gateway industrial park on the right proceed to Simon Vermooten drive off- ramp on the left past Rousseau road off - ramp on the left past Watermeyer street off -ramp on the left proceed past CSIR on the left and turn left into the (N1) Johannesburg proceed past the King highway bridge proceed past Meiring Nause (M6) off - ramp on the laft proceed past Lynnwood road off- ramp on the left past Garsfontein road bridge (M10) proceed past Rigel Avenue off-ramp on the left proceed past OR Tambo International Airport (21) proceed at (M18) Botha Avenue. From (N1) Johannesburg South proceed on (M18) Botha Avenue and turn right into Alexandra roads proceed past Jean Avenue proceed past Agri company offices on the right offload and load proceed and turn left into john Vooster Drive (M17) proceed past the engine garage on the right proceed past the highveld Spar shopping centre on the right offload and load proceed past Golf Estate on the left offload and load proceed past Golf Estate on the left offload and load past Damelin College on the right on the right and proceed past Nellmapius Raod and turn right into South downs Mall drop off and load proceed and back with John Vooster Drive (M17) to the CBD Taxi Rank, Centurion Drop Off. RETURN JOURNEY

Pick- up from the CBD Taxi Rank in Centurion turn right into Lechen Avenue and turn right into South Street past Continental Tyres and Tiger Wheel and tyre and turn right into Heuwel Street proceed and turn left into John Vooster Drive 0(M17) proceed past the Centurion gate Mall and turn left into (N1) Polokwane Highway and proceed in the same route in reverse and drop – off Lusaka at the Traffic Circle on Kenyana street.

7.1.1.7. MAHUBE VALLEY (MAMELODI EAST) (Origin), Akasia (Northern Pretoria) (Destination) -GPTSH(MALLDTA)2012A1(1000PR1201GG00195633)From Mamelodi East Taxi Rank (Mahube) turn left into Tsamaya Drive proceed at Balebogeng turn right into Cross Street proceed turn left into Ledwaba street proceed turn left into Sibande street proceed turn left into Tsomo Street proceed at the Traffic Circle turn left into Shabangu Street proceed at

Maseko temporary allocated Taxi Rank load and turn right into Pitje Street proceed at Traffic Circle turn left into Sekhukhune Street proceed at Traffic Circle turn right into Kubone Street proceed at Traffic Circle turn left into Maphalla Street proceed at Traffic Circle load and turn left into Denneboom Drive proceed turn right at Stormvoel Road proceed turn right Jan Cotzee Street proceed at Spar Shopping Centre offload proceed at Baviaan Road turn right proceed turn left into Zambezi Drive using our original Road to Akasia and back.

7.1.1.8. MAMELODI DENNEBOOM TAXI RANK (Origin), Daveyton Square (Daveyton Square) (Destination) -GPTSH(MALLDTA) 2113(1001KB1000P610195630)From Mahube Maxcity Taxi Rank turn left into M8 proceed to Hans Strydom (Solomon Mahlangu) M10 road load and offload, pass Vista University load and offload proceed to Nellmaphius load and offload proceed to Trade Centre Six Fountains load and offload , proceed turn left into Graham road M6 (Onbekend), proceed pass Silverlakes offload and turn into R25 load and offload , proceed pass Wellbekend Police Station load and offload, turn left into R50 Delmas road proceed and turn right into Hollfontein road proceed into Ethwathwa proceed into Esselen street load and offload, proceed into the Circle turn left and proceed into SquareTaxi Rank load and offload using the same route back to Mamelodi Maxcity Taxi Rank.

On return: From Square Mail Taxi Rank turn right into Esselen street straight to the Circle Jan Heald street proceed straight to Kingsway road and turn right into Pretoria R51, proceed straight into M44 Bronkhorspruit road and turn left into Pamona M32, proceed straight into R24 and turn right, proceed into R21 to N1 North, proceed into N4 East ramp, proceed into Watermeyer off ramp North, proceed straight into Watloo road over Masakhane Bridge into Tsamaya turn right into Denneboom Taxi Rank load and offload, proceed into Tsamaya turn right and proceed to Mahube Maxcity Taxi Rank, turn back using the same route to Daveyton Square Taxi Rank.

From Square Mall Taxi Rank turn right into Esselen street straight to the Circle Jan Heald street proceed straight to Kingsway road and turn right straight to Springs road R51 turn right into M44 Bronkhorspruit road, turn left into M32 Pamona road, proceed into R23 and proceed into R21 to N1 North, proceed into Stormvoel offramp, proceed and turn right into Stormvoel road, proceed into baviaanspoort and turn left and proceed turn right into Eastlynn Satelite Taxi rank load and offload, proceed into Stormvoel road proceed load and offload pass Eersterust load and offload, proceed into Denlyn Satelite Taxi Rank load and offload, proceed into Tsamaya road turn right into Denneboom Taxi Rank load and offload, proceed to Mahube Maxcity Taxi Rank.

7.1.1.9. DENNEBOOM STATION MAIN TAXI RANK (Origin), CENTURION CBD MAIN TAXI RANK (Destination) -

GPTSH(MALLDTA)2117(1001MY1001U900195637)From DenneboomTaxi rank turn left into Tsamaya Road proceed at Masakhane Bridge ¡V turn left into Watloo road proceed and join Watermeyer road, turn right into N4 highway proceed and turn left into N1 Johannesburg highway ¡V proceed until John Vorster Drive offramp ¡V proceed until Lenchen Avenue North ¡V turn right and turn left into Centurion Taxi Rank and return (Back to Denneboom) turn into South street and turn left into Hendrick Verwoed (R25)street change into John Vorster drive Witbank and proceed / turn left into Watermeyer road ¡V change into Watloo road and turn left into Zasm road into Denneboom Taxi Rank. *fæ* ALTENATIVE ROAD FROM DENNEBOOM TO CENTURION TAXI RANK

From Denneboom Taxi rank turn left to Tsamaya road, proceed straight to Sternvoort Road iV turn left into Petrolium road, proceed, turn right to Watloo Road, turn left into Pretoria Road proceed and turn right into Hans Strydjom road iV proceed straight and join Delmas road join Littleton road iV turn right into Centurion Taxi rank iV offload and load turn right into Botha street, again go back to Denneboom Taxi Rank in Mamelodi using the same route.

Turn left into Botha Ave, proceed turn right into M10, left into Sunderland Ridge, proceed to M10 Garsfontein, proceed pass R21, proceed pass M29 proceed pass M57, proceed pass M50 Delmas Road, proceed pass M33 into Lynwood Ridge, proceed pass M30 into Menlyn proceed pass Gildah Street proceed pass S. T. Barnard Road proceed pass M11 Atterbury Road proceed pass M6 Onbekend Road, proceed pass Silverlake, proceed to Circle pass over N4 Witbank Highway turn into Pretoria Road, proceed turn left into Simon Vermoeten Road ¡V proceed into Watlooo Road and turn into right into Tsamaya Road into Denneboom Taxi Rank.

- 7.1.1.1 DENNEBOOM/MAMELODI EAST TAXI RANK (Origin), DENNEBOOM\MAMELODI MAIN TAXI RANK (Destination) -GPTSH(MALLDTA)2115(1001QA1001P900195634)Dennboom into Tsamaya road and turn left and proceed into Stormvoel road proceed and pass Eersterus load and offload and proceed straight to East Lynn load and offload and proceed into Traffic Circle turn right into Fry Street proceed and turn left into Benswart Street proceed into Cordonia street offload and load proceed into Waverley Mall load and offload turn left into Heritzog proceed into Frates road and turn left load and offload proceed into Benswart Street turn right load and offload proceed into Voortrekker road load and offload proceed into Lavender road pass Wonderboom Junction load and offload proceed into Fred Nicholson Street load and offload proceed pass Eugen Marais Hospital load and offload proceed cross Voortrekker road load and offload turn right into Hendrick Verwoed Drive proceed and turn left into Benswart road load and offload proceed and turn left into Stormvoel road load and offload proceed pass EastLynn load and offload pass Eersterus load and offload proceed into Treed into Denneboom.
- 7.1.1.1 Eerste Fabrieke (Eerste Fabrieke Station) (Origin), NELLMAPIUS MAIN TAXI RANK (Destination) -GPTSH(MALLDTA)2116(1000PP1001Q900195635)EERSTE FABRIEKE TAXI RANK TO LUSAKA VIA NELLMAPUIS From Eerste Fabrieke Taxi rank proceed turn left into Alwyn Street load and offload proceed into Traffic circle load and offload turn left into Hanstrydom road load and offload proceed turn right into Hatherley road load and offload proceed into Hatherley Cemetry and surrounding sections (Areas) load and offload turn and return back to Hanstrydom turn right proceed load and offload proceed turn right into Mohwelere Street load and offload proceed turn right to Hanstrydom proceed load and offload into Mahube Valley Maxcity proceed to StoffelPark load and offload return using the same route to Eerste Fabrieke Station.

7.1.1.1 DENNEBOOM STATION MAIN TAXI RANK (Origin), MAMELODI DENNEBOOM TAXI RANK (Destination) -GPTSH(MALLDTA)2003(1001MY1001KB00056749)FROM DENNEBOOM TAXI RANK LOAD AND PROCEED AND TURN RIGHT INTO TSAMAYA, PROCEED AND TURN RIGHT INTO BUFFERZONE SECTION, OFFLOAD AND LOAD, PROCEED TO IKAGENG SECTION, OFFLOAD AND LOAD, PROCEED TO EXTENTION 6, OFFLOAD AND LOAD ALL THE WAY, PROCEED TO EXTENTION 5, OFFLOAD AND LOAD.

RETURN ROUTE, FROM EXTENTION 5 TO DENNEBOOOM, FROM EXTENTION FIVE LOAD, RETURN USING THE SAME ROUTE, LOADING AND OFFLOADNG ALL THE WAY.

7.1.1.1 DENNEBOOM STATION MAIN TAXI RANK (Origin), MAMELODI DENNEBOOM TAXI RANK (Destination) -GPTSH(MALLDTA)2004(1001MY1001KB00056750)FROM DENNEBOOM TAXI RANK, LOAD AND TURN RIGHT INTO TSAMAYA ROAD, OFFLOAD AND LOAD, PROCEED TO MAHUBE VALLEY, TURN RIGHT INTO BOKAMOSO ROAD, OFFLOAD AND LOAD, PROCEED AND TURN RIGHT INTO HECTOR PETERSON STREET, OFFLOAD AND LOAD, PROCEED AND TURN LEFT INTO TSAMAYA ROAD, OFFLOADN AND LOAD ALONG THE WAY, AND TURN LEFT INTO DENNEBOOM TAXI RANK, OFFLOAD AND LOAD.

RETURN USING SAME ROUTE

7.1.1.1 DENNEBOOM STATION MAIN TAXI RANK (Origin), MACHIDING MAIN TAXI RANK* (Destination) -GPTSH(MALLDTA)2006.INP(1001MY10021Q00056755)FROM DENNEBOOM STATION MAIN TAXI RANK, LOAD, TURN RIGHT INTO TSAMAYA ROAD, TURN LEFT INTO HANS STRYDOM ROAD, PROCEED STRAIGHT INTO R573, PROCEED AND TURN RIGHT INTO MOLOTO ROAD, PROCEED AND PASS KWA MHLANGA, PROCEED AND TURN RIGHT INTO DENILTON TAXI RANK, OFFLOAD ONLY, PROCEED AND TURN RIGHT INTO MOLOTO ROAD, PROCEED AND TURN LEFT INTO MACHIDING ROAD, PROCEED AND TURN RIGHT INTO MOLOTO ROAD, RIGHT INTO DENILTON TAXI RANK, OFFLOAD ONLY, PROCEED AND TURN RIGHT INTO MACHIDING MAIN TAXI RANK, OFFLOAD AND LOAD.

RETURN BACK USING SAME ROUTE:

- 7.1.1.1 DENNEBOOM STATION MAIN TAXI RANK (Origin), MAMELODI DENNEBOOM TAXI RANK (Destination) -GPTSH(MALLDTA)2005(1001MY1001KB00056751)FROM DENNEBOOM TAXI RANK TURN RIGHT INTO TSAMAYA ROAD, PROCEED AND TURN RIGHT INTO SHILOVANE STREET, PROCEED AND TURN LEFT INTO HANS STRYDOM STREET, PROCEED AND TURN RIGHT INTO HECTOR PETERSON, PROCEED AND PASS PHASE 5 SECTION, PROCEED TO SECTION 11, OFFLOAD AND LOAD, PROCEED TO SECTION EXTENTION 22, OFFLOAD AND LOAD AFTER TRAFFIC CIRCLE MAKE A U-TURN INTO HECTOR PETERSON AND RETURN USING THE SAME ROUTE.
- 7.1.1.1 DENNEBOOM STATION MAIN TAXI RANK (Origin), BRONKHORSPRUIT MAIN TAXI RANK (Destination) -GPTSH(MALLDTA)2010.INP(1001MY10020800056761)FROM DENNEBOOM STATION MAIN TAXI RANK, LOAD, TURN LEFT INTO MASAKHANE ROAD, PROCEED STRAIGHT INTO WATLOO ROAD, TURN LEFT INTO CHURCH STREET, PROCEED SILVERTON, PROCEED INTO PRETORIA STREET, LOAD, PROCEED AND TURN LEFT INTO KRUGER STREET, PROCEED AND TURN RIGHT INTO BRONKHOSPRUIT MAIN TAXI RANK, OFFLAOD AND LOAD,

RETURN USING THE SAME ROUTE.

7.1.1.1 DENNEBOOM STATION MAIN TAXI RANK (Origin), FALBANK MAIN TAXI RANK* (Destination) -GPTSH(MALLDTA)2008.INP(1001MY10021S00056759)FROM DENNEBOOM STATION MAIN TAXI RANK, LOAD, TURN RIGHT INTO TSAMAYA ROAD, PROCEED AND TURN LEFT INTO HANS STRYDOM STREET, PROCEED STRAIGHT INTO R573, PROCEED AND TURN RIGHT INTO MOLOTO ROAD, PROCEED TO MOLOTO VILLAGE, OFFLOAD, PROCEED AND TURN INTO R568, PROCEED AND TURN LEFT INTO VALBANK ROAD, PROCEED AND TURN RIGHT INTO VALBANK MAIN TAXI RANK. OFFLOAD AND LOAD.

RETURN BACK USING SAME ROUTE

7.1.1.1 DENNEBOOM STATION MAIN TAXI RANK (Origin), KWANDEBELE – KWA MHLANGA MAIN TAXI RANK* (Destination) - GPTSH(MALLDTA)2007.INP(1001MY10021R00056758)FROM DENNEBOOM STATION MAIN TAXI RANK, LOAD, TURN RIGHT INTO TSAMAYA ROAD, PROCEED AND TURN LEFT INTO HANS STRYDOM ROAD, PROCEED STRAIGHT R573, PROCEED AND TURN RIGHT INTO MOLOTO ROAD, PROCEED AND TURN LEFT INTO KWA MHLANGA TAXI RANK, OFFLOAD AND LOAD.

RETURN BACK USING SAME ROUTE.

1) AOGPGP0127517 2) AMOS MOSES MAHLANGU 3) 151 JAN ELLIS STREET, DANVILLE, TSHWANE, 0018 5 8003175407085 ERASMUS AKASIA TAXI ASSOCIATION 5) 1 x 15 (Seating) 4) not available New OL 6) Gazette Number: GPGTSHW914 (17 Jul 2019) 7.1.) Proposed List of Routes 7.1.1.) Minibus taxi-type service 7.1.1.1. ROSSLYN MAIN TAXI RANK (Origin), ERASMUS MAIN TAXI RANK (Destination) -GPTSHEATA1101(1001Q610011Q00052225)FROM ROSSLYN TAXI RANK, LOAD TURN LEFT INTO PIET PRETORIUS STREET, PROCEED AND TURN LEFT INTO M20, PROCEED AND CROSS M17, PROCEED AND TURN LEFT INTO ERUSMUS TAXI RANK. DROP OFF AND LOAD PICK UP AND DROP OFF ALONG THE ROUTE. RETURN ROUTE: FROM ERASMUS TAXI RANK, LOAD, TIRN RIGHT INTO M20, PROCEED AND CROSS M17, PROCEED AND TURN

RIGHT INTO KITSHOF STREET, TURN LEFT INTO PIET RAUTEMBACH STREET, TURN LEFT INTO R566, TURN RIGHT INTO HAARDE MULLER STREET, TURN RIGHT INTO WILLIAM HOY STREET, TURN LEFT INTO HENDRIEK VAN DER BIJL STREET, TURN LEFT INTO HENDRIEK VAN ECK STREET, TURN RIGHT INTO HAARDE MULLER STREET, MAKE A U-TURN AT ROSSLYN STATION, BACK ONTO HAARDE MULLER STREET, TURN LEFT INTO HENDRIEK VAN ECK STREET, PROCEED STRAIGHT AND TURN RIGHT INTO ERNEST OPPENHEIMER STREET, TURN RIGHT INTO R566, PROCEED AND TURN LEFT INTO M20, TURN RIGHT INTO FRED OTTO STREET, MAKE A U-TURN AT AKASIA STATION AND REJOIN FRED OTTO STREET, TURN LEFT INTO DEVAAL STREET, PROCEED UNTIL YOU ENTER ROSSLYN TAXI RANK. DROP OFF AND LOAD PICK UP AND DROP OFF ALONG THE ROUTE

7.1.1.2. ERASMUS MAIN TAXI RANK (Origin), ROSSLYN MAIN TAXI RANK (Destination) -

GPTSHEATA1103(10011Q1001Q600052226)FROM ERASMUS TAXI RANK, LOAD, TURN RIGHT INTO M20, PROCEED AND CROSS M17, PROCEED AND TURN RIGHT INTO KITSHOF STREET, TURN LEFT INTO PIET RAUTEMBACH STREET, TURN LEFT INTO R566, TURN RIGHT INTO HAARDE MULLER STREET, TURN RIGHT INTO WILLIAM HOY STREET, TURN LEFT INTO HENDRIEK VAN DER BIJL STREET, TURN LEFT INTO HENDRIEK VAN ECK STREET, TURN RIGHT INTO HAARDE MULLER STREET, MAKE A U-TURN AT ROSSLYN STATION, BACK ONTO HAARDE MULLER STREET, TURN LEFT INTO HENDRIEK VAN ECK STREET, PROCEED STRAIGHT AND TURN RIGHT INTO ERNEST OPPENHEIMER STREET, TURN RIGHT INTO R566, PROCEED AND TURN LEFT INTO M20, TURN RIGHT INTO FRED OTTO STREET, MAKE A U-TURN AT AKASIA STATION AND REJOIN FRED OTTO STREET, TURN LEFT INTO DEVAAL STREET, PROCEED UNTIL YOU ENTER ROSSLYN TAXI RANK. DROP OFF AND LOAD

PICK UP AND DROP OFF ALONG THE ROUTE

RETURN ROUTE:

FROM ROSSLYN TAXI RANK, LOAD, TURN LEFT INTO PIET PRETORIUS STREET, PROCEED AND TURN LEFT INTO M20, PROCEED AND CROSS M17, PROCEED AND TURN LEFT INTO ERUSMUS MAIN TAXI RANK. PICK UP AND DROP OFF PICK UP AND DROP OFF ALONG THE ROUTE

7.1.1.3. ERASMUS MAIN TAXI RANK (Origin), PRETORIA MARABASTAD STATION MAIN TAXI RANK (Destination) -GPTSH(EATA)1102(1001QJ1001QC00168184)FROM ERASMUS MAIN TAXI RANK, LOAD, TURN RIGHT INTO M20, TURN LEFT INTO SEKOKO ROAD, PROCEED AND TURN LEFT INTO M17, TURN LEFT INTO BLOCK TT, PROCEED THROUGH EXTENTIONS 2,3 & 4, TURN LEFT INTO M20. PROCEED STRAIGHT AND CROSS R566 INTERSECTION, PROCEED AND INTO DOREEN AVENUE, TURN LEFT INTO DAN DE WET NEL ROAD, TURN LEFT INTO GERT MARITZ STREET, PROCEED AND TURN RIGHT KOOS DE LA REY STREET, TURN LEFT INTO RACHEL DE BEER STREET, TURN RIGHT INTO PAUL KRUGER STREET, PROCEED AND TURN RIGHT INTO DF MALAN ROAD, TURN LEFT INOT BOOM STREET, TURN LEFT INTO POTGITER STREET, PROCEED AND ENTER PRETORIA MARABASTAD MAIN TAXI RANK.DROP OFF AND LOAD. PASSENGERS TO BE LOADED AND OFFLOADED ALONG THE ROUTE.

RETURN ROUTE:

FROM PRETORIA MARABASTAD MAIN TAXI RANK, LOAD, TURN LEFT INTO BOOM STREET, TURN LEFT INTO PAUL KRUGER STREET, PROCEED AND TURN LEFT INTO RACHEL DE BEER STREET, TURN LEFT INTO BRITS ROAD, TURN RIGHT INTO DOREEN AVENUE, PROCEED STRAIGHT INTO M20, PROCEED AND CROSS M35, PROCEED INTO EXTENTIONS 2 AND 4, PROCEED INTO BLOCK TT, TURN LEFT INTO M17, TURN RIGHT INTO M20, PROCEED AND TURN LEFT INTO ERASMUS MAIN TAXI RANK. DROP OFF AND LOAD PASSENGERS WILL BE PICKED UP ALONG THE ROUTE:

ALTERNATIVE A1

FROM ERASMUS MAIN TAXI RANK, LOAD, TURN RIGHT INTO M20, PROCEED TO ROSSLYN, TURN LEFT INTO R566, TURN RIGHT INTO PAUL KRUGER STREET, TURN LEFT INTO VERMOELEN STREET, TURN LEFT INTO BETRIX STREET, TURN LEFT INTO SOUTPANSBERG STREET, TURN LEFT INTO DOCTOR SAVAGE STREET, TURN RIGHT INTO BLOED STREET, PROCEED AND TURN RIGHT INTO POTGITER, PROCEED AND ENTER INTO PRETORIA MARABASTAD MAIN TAXI RANK. DROP OFF AND LOAD PASSENGERS WILL BE PICKED UP AND DROPPED OFF ALONG THE ROUTE.

RETURN ROUTE:

7.1.1.4. ERASMUS MAIN TAXI RANK (Origin), PRETORIA BLOED STREET MAIN TAXI RANK (Destination) -GPTSH(EATA)1104(1001QJ10010L00168185)

FROM ERASMUS MAIN TAXI RANK, LOAD, TURN RIGHT INTO M20, PROCEED AND CROSS M17 INTERSECTION, TURN RIGHT INTO AYANDA SCHOOL ROAD, PROCEED INTO EXTENTIONS 8, 9 AND 10, PROCEED AND TURN RIGHT INTO M20, TURN LEFT INTO R566, TURN LEFT INTO R80, PROCEED AND TURN LEFT INTO R55, TURN LEFT INTO WILLEM STREET, TURN LEFT INTO CLEREMONT STREET, TURN LEFT INTO MOOT STREET, TURN RIGHT INTO DF MALAN ROAD, TURN LEFT INTO BOOM STREET, TURN RIGHT INTO SCHUBBAT STREET TURN LEFT INTO VERMOELEN STREET, TURN LEFT INTO DU TOIT STREET, TURN LEFT INTO BLOED STREET, PROCEED AND TURN RIGHT INTO PRETORIA BLOED STREET MAIN TAXI RANK. DROP OFF AND LOAD

PASSENGERS WILL BE PICKED UP AND DROPPED OFF ALONG THIS ROUTE EXCEPT ON R80 AND R55 ROADS.

RETURN ROUTE:

FROM PRETORIA BLOED STREET MAIN TAXI RANK, LOAD, TURN RIGHT INTO BLOED STREET, TURN RIGHT INTO PAUL KRUGER STREET, TURN LEFT INTO R566, TURN RIGHT INTO M20, TURN LEFT INTO AYANDA SCHOOL ROAD, TURN LEFT INTO M20, PROCEED AND TURN LEFT INTO ERASMUS MAIN TAXI RANK.

PASSENGERS WILL BE PICKED UP AND DROPPED OFF ALONG THIS ROUTE EXCEPT ON R80 AND R55 ROADS.

ALTERNATIVE RETURN ROUTE:A1

FROM PRETORIA BLOED STREET MAIN TAXI RANK, LOAD, TURN RIGHT INTO BLOED STREET, PROCEED AND TURN RIGHT INTO DF MALAN, TURN LEFT INTO R80, TURN LEFT INTO HEBRON ROAD, PROCEED AND TURN LEFT INTO ERASMUS MAIN TAXI RANK. DROP OFF AND LOAD.

PASSENGERS WILL BE PICKED UP AND DROPPED OFF ALONG THIS ROUTE EXCEPT ON R80 AND R55 ROADS.

- 7.1.1.5. ERASMUS MAIN TAXI RANK (Origin), WONDERBOOM STATION MAIN TAXI RANK (Destination) -GPTSH(EATA)1109(1001QJ1001U300168187)FROM ERASMUS TAXI RANK TURN LEFT INTO M20, PROCEED AND JOIN DOREEN AVENUE IN ROSSLYN AND TURN LEFT INTO R566, TURN RIGHT INTO PAUL KRUGER STREET, TURN LEFT INTO LAVENDER ROAD, PROCEED AND TURN LEFT INTO WONDERBOOM JUNCTION MALL. ALTERNATIVE1: FROM ERASMUS TAXI RANK TURN LEFT INTO M20, PROCEED AND JOIN DOREEN AVENUE, TURN LEFT INTO R566, TURN LEFT INTO LAVENDER ROAD, PROCEED AND TURN RIGHT INTO WONDERBOOM JUNCTION MALL. RETURN ROUTE: FROM WONDERBOOM JUNCTION TURN RIGHT INTO LAVENDER ROAD, TURN RIGHT INTO PAUL KRUGER STREET, PROCEED STRAIGHT AND TURN LEFT INTO R566, TURN RIGHT INTO DOREEN AVENUE, PROCEED STRAIGHT AND TURN LEFT INTO R566, TURN RIGHT INTO DOREEN AVENUE, PROCEED STRAIGHT INTO LAVENDER ROAD AND LEFT INTO R566, TURN LEFT INTO DOREEN AVENUE, PROCEED STRAIGHT AND TURN LEFT INTO M20 AND LEFT INTO R566, TURN LEFT INTO DOREEN AVENUE, PROCEED STRAIGHT AND TURN LEFT INTO M20 AND LEFT INTO R566, TURN LEFT INTO
- 7.1.1.6. ERASMUS MAIN TAXI RANK (Origin), PRETORIA NORTH SHOPPING CENTRE MAIN TAXI RANK (Destination) -GPTSH(EATA)1108(1001QJ1001Q700168188)FROM ERASMUS TAXI RANK TURN LEFT INTO M20, TURN RIGHT INTO DOREEN AVENUE, TURN RIGHT INTO DAN DE WET NEL ROAD, PROCEED AND JOIN ORCHARDS STREET, TURN RIGHT INTO MISPEL AVENUE, PROCEED AND JOIN RAILWAY AVENUE THROUGH EXTENTION 21,22,23,42,43,46,47 AND 48 INTO LONGMORE STREET, TURN LEFT INTO HULTON STREET, TURN RIGHT INTO DOREEN ROAD, TURN LEFT INTO FIRST AVENUERIGHT INTO HEINRICK AVENUE, LEFT INTO R513, PROCEED TO RACHEL DE BEER THROUGH TO KAREN PARK, THERESA PARK TO FLORAUNA INTO PRETORIA NORTH, TURN LEFT INTO KOOS DE LA REY STREET AND LEFT INTO GERRIT MARITZ STREET, PROCEED INTO DAN DE WET NEL ROAD AND RIGHT INTO DOREEN AVENUE, PROCEED INTO M20 AND TURN LEFT INTO ERASMUS TAXI RANK
- 7.1.1.7. ERASMUS MAIN TAXI RANK (Origin), STEVE BIKO HOSPITAL TAXI RANK (Destination) -GPTSH(EATA)1107(1001QJ10024B00168191)FROM ERASMUS TAXI RANK TURN LEFT INTO M20, PROCEED AND TURN LEFT INTO M17, PROCEED STRAIGHT AND TURN LEFT INTO GA-RANKUWA ROAD, PROCEED STRAIGHT AND TURN RIGHT INTO R566, PROCEED AND TURN LEFT INTO M17, TURN LEFT VAN DER HOFF STREET, TURN RIGHT INTO DF MALAN DRIVE, TURN LEFT INTO BOOM STREET, TURN LEFT INTO DR. SAVAGE DRIVE, TURN LEFT INTO VOORTREKKER ROAD, PROCEED INTO STEVE BIKO ACADEMIC HOSPITAL, RETURN BACK THE SAME ROUTE.

ALTERNATIVE1: FROM ERASMUS TAXI RANK TURN LEFT INTO M20, PROCEED AND TURN LEFT INTO R556, TURN RIGHT INTO PAUL KRUGER STREET, TURN LEFT INTO LOUIS TRICHARDT STREET, TURN RIGHT INTO VOORTREKKER STREET AND PROCEED STRAIGHT AND TURN RIGHT INTO STEVE BIKO ACADEMIC HOSPITAL. RETURN ROUTE: FROM STEVE BIKO LOAD, TURN LEFT INTO VOORTREKKER STREET, TURN LEFT INTO LOUIS TRICHARDT STREET, TURN RIGHT INTO PAUL KRUGER, TURN RIGHT INTO R566, TURN RIGHT INTO DOREEN AVENUE AND LEFT INTO M20, LEFT INTO ERASMUS TAXI RANK

- 7.1.1.8. ERASMUS MAIN TAXI RANK (Origin), Central City(ok) (Central City(ok)) (Destination) -GPTSH(EATA)1106(1001QJ1000N000168192)FROM ERASMUS TAXI RANK TURN LEFT INTO M20, PROCEED AND TURN LEFT INTO M17, PROCEED STRAIGHT AND TURN LEFT INTO CENTRAL CITY TAXI RANK, ALTERNATIVELY PROCEED FROM M20 TO MANGOPE HIGH-WAY, PROCEED STRAIGHT AND TURN RIGHT AT IPELENG TRAFFIC DEPARTMENT, TURN RIGHT INTO M17, TURN RIGHT INTO CENTRAL CITY TAXI RANK, RETURN BACK THE SAME ROUTE.
- 7.1.1.9. ERASMUS MAIN TAXI RANK (Origin), Brits Taxi Rank (Destination) -GPTSH(EATA)1105(1001QJ6000Z810169663)FROM ERASMUS TAXI RANK TURN LEFT INTO M20, PROCEED AND TURN RIGHT INTO M17, TURN RIGHT INTO R566, PROCEED AND TURN LEFT INTO BEHRENS AVENUE, PROCEED STRAIGHT AND TURN LEFT INTO BEHRENS TAXI RANK BRITS

ALTERNATIVE RETURN ROUTE:A1

FROM ERASMUS TAXI RANK TURN LEFT INTO M20, PROCEED STRAIGHT TO MANGOPE, HEBRON, KGABALATSANE, RABOKALA, OSKRAAL, CENTREVILLE TO LETLHABILE, TURN LEFT INTO LETLHABILE NEW ROAD, TURN RIGHT INTO R566, RIGHT INTO R511 AND LEFT INTO PIENAAR STREET, TURN LEFT INTO BEHRENS AVENUE TO BEHRENS TAXI RANK, RETURN BACK THE SAME ROUTE.

1) AOGPGP0127524 2) KHENSANI JOHANNAH MANGANYI		3) 2118 MATHIBESTAD DITAUNG SECTION,
5	8411170546080	HAMMANSKRAAL, TSHWANE, 0400 GAMOKONE
		STINKWATER HAMMANSKRAAL TAXI
		ASSOCIATION.
4) not available	New OL	5) 1 x 15 (Seating)
6)		Gazette Number: GPGTSHW914 (17 Jul 2019)

7.1.) Proposed List of Routes

7.1.1.) Minibus taxi-type service

7.1.1.1. BAZAAR MAIN TAXI RANK (Origin), MAKAPANSTAD MAIN TAXI RANK (Destination) -GPTSH(GSHTA)1202(1001TA1001T400054323)FROM BAZAAR TAXI RANK,LOAD, PROCEED TO SEVENTH STREET,PROCEED AND TURN LEFT INTO BOOM STREET,PROCEED AND TURN LEFT INTO PAUL KRUGER STREET, PROCEED TO WONDERBOOM, OFFLOAD AND LOAD, PROCEED AND TURN LEFT INTO ROSSLYN ROAD, TURN RIGHT INTO SOUTPAN ROAD,OFFLOAD AND LOAD, PROCEED TO BLOCK R,OFFLOAD AND LOAD,PROCEED TO BLOCK V,OFFLOAD AND LOAD, PROCEED TO MOTLE, OFFLOAD AND LOAD, PROCEED TO SWARTDAM, OFFLOAD AND LOAD, PROCEED TO MAKAPANSTAD TAXI RANK, OFFLOAD AND LOAD.

RETURN BACK THE SAME ROUTE TO BAZAAR.

- 7.1.1.2. KOPANONG TAXI RANK (Origin), MABOPANE STATION MAIN TAXI RANK (Destination) -GPTSH(GSHTA)1205(1001T81001T900054324)FROM KOPANONG TAXI RANK, LOAD, PROCEED AND TURN LEFT INTO R101, TURN LEFT INTO KUDUBE ROAD, PROCEED TO KANAKA, OFFLOAD AND LOAD, PROCEED TO SEKAMPANENG, DROP OFF AND LOAD, PROCEED TO SUURMAN, DROP OFF AND LOAD, PROCEED TO DILOPYE DROP OFF AND LOAD, PROCEED TO STINKWATER, DROP OFF AND LOAD, PROCEED TO EESTERUS DROP OFF AND LOAD, PROCEED TO F4 DROP OFF AND LOAD PROCEED TO MABOPANE TAXI RANK DROP OFF AND LOAD RETURN BACK THE SAME ROUTE
- 7.1.1.3. MARABASTAD MAIN TAXI RANK (Origin), HAMMANSKRAAL/(TEMBA CITY) MAIN TAXI RANK (Destination) -GPTSHGSHTA1201(1001IF1001MW00052375)FROM MARABASTAD TAXI RANK, LOAD, PROCEED TO SEVENTH STREET, TURN RIGHT INTO BLOED STREET, TURN RIGHTI INTO D.F. MALAN STREET, PROCEED AND TURN LEFT INTO PAULKRUGER STREET TURN RIGHT INTO (ROSSLYN ROAD) R101, PROCEED AND TURN LEFT TO HAMMANSKRAAL ROAD, OFFLOAD, , , PROCEED AND TURN LEFT INTO KUDUBE ROAD, PROCEED AND TURN RIGHT INTO JUBILEE ROAD, OFFLOAD, PROCEED TO TEMBA CITY SHOPPING CENTRE TEMPORARY ALLOCATED RANK, OFFLOAD, RETURN BACK TO JUBILEE ROAD AND TURN LEFT INTO KUDUBE ROAD, PROCEED AND TURN RIGHT INTO R101, PASS HAMMANSKRAAL TAXI RANK, PROCEED WITH R101 UNTIL ROSSLYN ROAD, OFFLOAD AND LOAD, PROCEED AND TURN LEFT INTO PAUL KRUGER STREET, OFFLOAD AND LOAD, PROCEED TO WONDERBOOM OFFLOAD AND LOAD, PROCEED AND TURN RIGHT INTO D.F MALAN STREET, OFFLOAD AND LAOD, TURN LEFT INTO BOOM STREET, OFFLOAD, PROCEED AND TURN RIGHT INTO

SCHURBART STREET, OFFLAOD, PROCEED AND TURN LEFT INTO VERMULEN STREET, OFFLOAD, PROCEED AND TURN LEFT INTO BEATRIX STREET, OFFLOAD, TURN LEFT INTO PROES STREET, PROCEED AND TURN RIGHT INTO DU TOIT STREET, PROCEED AND TURN LEFT INTO BLOED STREET, PROCEED AND TURN RIGHT INTO VADERWALDT STREET, PROCEED AND ENTER BLOED STREET TAXI RANK, OFFLOAD AND LOAD. NO LOADING OF PASSENGERS ON RETURN TRIP AT HAMMANSKRAAL TAXI RANK AND ON THE ROUTE IN HAMMANSKRAAL.

7.1.1.4. SOUTPAN MAIN TAXI RANK (Origin), TEMBA MAGISTRATE COURT TAXI RANK (Destination) -GPTSH(GSHTA)1204(1001T71001T600054325)FROM SOUTPAN TAXI RANK,LOAD, PROCEED TO SOUTPAN ROAD, PROCEED STRAIGHT TO MOTLE,OFFLOAD AND LOAD, PROCEED TO MOGOGELE,OFFLOAD AND LOAD, PROCEEDAND TURN LEFT INTO STINKWATER,OFFLOAD AND LAOD, PROCEED TO DILOPYE,OFFLOAD AND LAOD, PROCEED TO SUURMAN,OFFLOAD AND LOAD, PROCEED TO SEKAMPANENG,OFFLOAD AND LOAD, PROCEED TO TEMBA MAGISTRATE COURT, OFFLOAD AND LOAD.

RETURN THE SAME ROUTE.

7.1.1.5. BLOED STREET TAXI RANK (Origin), STINKWATER (Destination) -GPTSHGSHTA1203(1001051001T500054683)FROM BLOED STREET MAIN TAXI RANK,LOAD, PROCEED AND TURN RIGHT INTO PAUL KRUGER STREET, OFFLOAD AND LOAD, PROCEED TO WONDERBOOM, OFFLOAD AND LOAD, PROCEED INTO ONDERSTEPOORT, INTO LEFT INTO ROSSLYN ROAD, TURN RIGHT INTO ROSSLYN ROAD ,OFFLOAD AND LOAD, TURN RIGHT INTO SOUTPAN ROAD,PROCEED TO BLOCK R, OFFLOAD AND LOAD, TURN RIGHT INTO KUDUBE ROAD, OFFLOAD AND LOAD, PROCEED TO BLOCK T, OFFLOAD AND LOAD, PROCEED TO F4, PROCEED TO EERSTERUS, OFFLOAD AND LOAD, PROCEED TO MOGOGELO, OFFLOAD AND LOAD, PROCEED TO STINKWATER, OFFLOAD AND LOAD, PROCEED TO REFENTSE RDP SETLEMENT, OFFLOAD AND LOAD, PROCEED TO DILOPYE SUURMAN SKAMPANENG, OFF LOAD AND LOAD, PROCEED TO KANANA OFFLAOD AND LAOD.

RETURN BACK THE SAME WAY TO BLOED STREET MAIN TAXI I RANK.

7.1.1.6. MARABASTAD MAIN TAXI RANK (Origin), Newcastle Taxi Rank (Destination) -

GPTSH(GSHTA)1206-INP(1001IF20018Z10175862)FROM MARABASTAD BAZAAR TAXI RANK LOAD, TURN LEFT TO SEVENTH STREET, TURN LEFT INTO BOOM STREET, TURN RIGHT TO SCHUBART STREET, TURN LEFT TO SKINNER STREET, TURN RIGHT TO PAUL KRUGER STREET, TURN RIGHT TO SCHUBART STREET, TURN LEFT TO SKINNER STREET, TURN LEFT TO JACOB MARIE LOAD AT BOSMAN STATION TAXI RANK, PROCEED ON JACOB MARIE AND TURN LEFT TO N1, PROCEED TO M1 SOUTH AND PROCEED TO N1, , TURN LEFT INTO M2 EAST, TURN LEFT INTO N3, PROCEED AND TURN LEFT INTO R26 IN VILLIERS, TURN RIGHT INTO R103, PROCEED AND TURN LEFT INTO R543, TURN RIGHT INTO NEWCASTLE ROAD, PROCEED AND TURN RIGHT INTO VOLKRUST ROAD, TURN RIGHT INTO MURCHISON STREET, TURN RIGHT INTO VOORTREKKER ROAD, PROCEED AND ENTER NEWCASTLE MAIN TAXI RANK, DROP OFF AND LOAD, RETURN BACK USING THE SAME ROUTE

7.1.1.7. MARABASTAD MAIN TAXI RANK (Origin), Umtata Main Rank (Destination) -

GPTSH(GSHTA)1207-INP(1001IF30014B10175863)FROM MARABASTAD BAZAAR TAXI RANK LOAD, TURN LEFT TO SEVENTH STREET, TURN LEFT INTO BOOM STREET, TURN RIGHT TO SCHUBART STREET, TURN LEFT TO SKINNER STREET, TURN RIGHT TO PAUL KRUGER STREET, TURN RIGHT TO SCHUBART STREET, TURN LEFT TO SKINNER STREET, TURN RIGHT TO PAUL KRUGER STREET, TURN RIGHT TO SCHEIDING STREET, PROCEED TO BOSMAN STREET, TURN LEFT TO JACOB MARIE LOAD AT BOSMAN STATION TAXI RANK, PROCEED ON JACOB MARIE AND TURN LEFT TO N1, PROCEED TO M1 SOUTH AND PROCEED TO JOIN N1. TOWARDS JOHANNESBURG, TAKE THE EXIT TOWARDS EASTERN BYPASS/N3, KEEP LEFT TOWARDS N3 EAST AND JOIN N3 EAST TOWARDS HEIDELBURG/DURBAN/ N17 SPRINGS, PROCEED STRAIGHT AND PASS HEIDELBERG, VILLIERS, WARDEN, HARRISMITH, ESCOURT, MOOI RIVER, HOWICK, PROCEED STRAIGHT AND TURN RIGHT INTO CITY STREET AT PETERMARITZBURG, PROCEED AND TURN LEFT INTO CHURCH STREET, PROCEED AND TURN RIGHT INTO R56, PROCEED STRAIGHT PASS RICHMOND, IXOPO,UMZIMKHULU DROP OFF AND PROCEED STRAIGHT TO KOKSATAD DROP OFF, PROCEED TO MATATIELE DROP OFF AND RETURN TO KOKSTAD PROCEED AND JOIN N2 TOWARDS MT AYLIFF DROP OFF, MT FRERE DROP OFF, QUMBU DROP OFF, TSOLO DROP OFF PROCEED STRAIGHT INTO MADEIRA STREET, TURN LEFT INTO EAGLE STREET TEMPORALY ALLOCATED TAXI RANK, LOAD AND RETURN THE SAME ROUTE.

7.1.1.8. HAMMANSKRAAL MAIN TAXI RANK (Origin), Thabazimbi (Thabazimbi) (Destination) -GPTSH(GSHTA)1208-INP(1001N15201JO10175864)FROM HAMMANSKRAAL TAXI RANK TO R101, PROCEED TURN LEFT AT BONACORD, PROCEED TURN RIGHT TO N4 ROAD PROCEED, TURN LEFT TO ROSLYN R566, TURN LEFT AGAIN, PROCEED ROSLYN, PROCEED STRAIGHT TO DE WILDT SETTLEMENT LOAD AND OFF LOAD, PROCEED TO BRITS AND TURN RIGHT AT R512, HENDRICVERVOED AVENUE, TURN RIGHT AT CROCODILE STREET TO BRITS TAXI RANK, LOAD AND OFF LOAD, RETURN SAME ROAD TO R566 PROCEED, TURN LEFT TO N4 ROAD PROCEED ,OFF RAMP AT SUN CITY ROAD, PROCEED, TURN RIGHT TO MAJAKANENG ROAD, PROCEED AND TURN RIGHT AT FOUR WAY STOP, JOIN NORTHEM ROAD, PROCEED TILL NORTHEM TAXI RANK, LOAD AND OFF LOAD, RETURN SAME ROADS LOAD AND OFF LOAD, PROCEED TO THABAZIMBI TAXI RANK, LOAD AND OFF LOAD. RETURN SAME ROADS LOAD AND OFF LOAD.

654 No. 42580

7.1.1.9. MARABASTAD MAIN TAXI RANK (Origin), Umtata Main Rank (Destination) -

GPTSH(GSHTA)1207A(1001IF30014B10178613)FROM MARABASTAD BAZAAR TAXI RANK LOAD, TURN LEFT TO SEVENTH STREET, TURN LEFT INTO BOOM STREET, TURN RIGHT TO SCHUBART STREET, TURN LEFT TO SKINNER STREET, TURN RIGHT TO PAUL KRUGER STREET, TURN RIGHT TO SCHEIDING STREET, PROCEED TO BOSMAN STREET, TURN LEFT TO JACOB MARIE LOAD AT BOSMAN STATION TAXI RANK, PROCEED ON JACOB MARIE AND TURN LEFT TO N1, PROCEED TO M1 SOUTH AND PROCEED TO JOIN N1. PROCEED AND PASS KROONSTAD, VENTERSBURG, WELKOM, PROCCED TO WYNBURG, PROCEED TO BLOEMFONTEIN, OFFRAMP AND JOIN N6, PROCEED TO RIEDERSBURG DROP OFF, PROCEED AND PASS SMITHFIELD, ROUXVILLE, ALIWAL NORTH DROP OFF ALL THE WAY, PROCEED AND TURN LEFT INTO R56, PROCEED TO LADYGREY, BARKLEY EAST PROCEED TO ELLIOT OFF RAMP ALL THE WAY, PROCEED TO ENGCOBO, TURN LEFT INTO R61, TURN RIGHT INTO MADEIRA STREET, TURN LEFT INTO EAGLE STREET TEMPORARY ALLOCATED TAXI RANK, OFFLOAD AND LOAD. RETURN BACK THE SAME ROUTE.

7.1.1.1 MARABASTAD MAIN TAXI RANK (Origin), Moria City (Polokwane Rural) (Destination) -GPTSH(GSHTA)1208A(1001IF520Al810178617)FROM MARABASTAD TAXI RANK LOAD, PROCEED AND TURN LEFT INTO SENTH STREET, TURN LEFT TO BOOM STREET, PROCEED AND TURN LEFT INTO PAUL KRUGER STREET, TURN RIGHT INTO ROSSLYN ROAD, TURN LEFT INTO R101, PROCEED AND TURN LEFT INTO HAMMANSKRAAL TAXI RANK, LOAD AND OFFLOAD, PROCEED TO JOIN N1 NORTH, PROCEED TO MOKOPANE TAXI RANK OFFLOAD, PROCEED AND JOIN N1 AGAIN TO POLOKWANE, OFFRAMP INTO GROBLER STREET, PROCEED STRAIGHT TO MORIA CITY AND RETURN BACK THE SAME ROUTE

7.1.1.1 MARABASTAD MAIN TAXI RANK (Origin), Postmasburg Taxi Rank (Destination) -GPTSH(GSHTA)1289INP(1001IF9001DM10181013)FROM MARABASTAD TAXI RANK, LOAD, PROCEED TO SEVENTH STREET, TURN RIGHT INTO BLOED
STREET, TURN RIGHTI INTO N1, TURN LEFT INTO N14 PROCEED STRAIGHT AND TURN RIGHT INTO KRUGERSDORP TO VENTERSDORP (N.WEST)PROCEED WITH N14 TO OLIFANTSHOEK, PROCEED STRAGHT TO POSTMASBURG TAXI RANK.
ALTINATIVE ROUTE: FROM N1 TURN LEFT INTO N12, PROCEED AND OFFRAMP INTO R54, PROCEED TO BLOEMHOFF, PROCEED STRAIGHT TO WARRENTON, PROCEED AND TURN RIGHT INTO R374 TO BAKLY WEST, TURN RIGHT INTO R31 TO KURUMAN, PROCEED TO POSTMASBURG TAXI RANK OFF-LOAD AND LOAD, RETURN BACK THE SAME ROUTE.
No. Route Description Route Name National Route Code Board Route Code Route Nodes Printed

1) AOGPGP0127524 2) KHENSANI JOHANNAH MANGANYI		2118 MATHIBESTAD DITAUNG SECTION,	
6	8411170546080	HAMMANSKRAAL, TSHWANE, 0400 GAMOKONE	
		STINKWATER HAMMANSKRAAL TAXI	
		ASSOCIATION.	
not available	New OL	5) 1 x 15 (Seating)	
6)		Gazette Number: GPGTSHW914 (17 Jul 2019)	
,			

7.1.) Proposed List of Routes

7.1.1.) Minibus taxi-type service

7.1.1.1. MARABASTAD MAIN TAXI RANK (Origin), Umtata Main Rank (Destination) -GPTSH(GSHTA)1207A(1001IF30014B10178613)FROM MARABASTAD BAZAAR TAXI RANK LOAD, TURN LEFT TO SEVENTH STREET, TURN LEFT INTO BOOM STREET, TURN RIGHT TO SCHUBART STREET, TURN LEFT TO SKINNER STREET, TURN RIGHT TO PAUL KRUGER STREET, TURN RIGHT TO SCHEIDING STREET, PROCEED TO BOSMAN STREET, TURN LEFT TO JACOB MARIE LOAD AT BOSMAN STATION TAXI RANK, PROCEED ON JACOB MARIE AND TURN LEFT TO N1, PROCEED TO M1 SOUTH AND PROCEED TO JOIN N1. PROCEED AND PASS KROONSTAD, VENTERSBURG, WELKOM, PROCCED TO WYNBURG, PROCEED TO BLOEMFONTEIN, OFFRAMP AND JOIN N6, PROCEED TO RIEDERSBURG DROP OFF, PROCEED AND PASS SMITHFIELD, ROUXVILLE, ALIWAL NORTH DROP OFF ALL THE WAY, PROCEED AND TURN LEFT INTO R56, PROCEED TO LADYGREY, BARKLEY EAST PROCEED TO ELLIOT OFF RAMP ALL THE WAY, PROCEED TO ENGCOBO, TURN LEFT INTO R61, TURN RIGHT INTO MADEIRA STREET, TURN LEFT INTO EAGLE STREET TEMPORARY ALLOCATED TAXI RANK, OFFLOAD AND LOAD. RETURN BACK THE SAME ROUTE.

7.1.1.2. MARABASTAD MAIN TAXI RANK (Origin), Newcastle Taxi Rank (Destination) -GPTSH(GSHTA)1206-INP(1001IF20018Z10175862)FROM MARABASTAD BAZAAR TAXI RANK LOAD, TURN LEFT TO SEVENTH STREET, TURN LEFT INTO BOOM STREET, TURN RIGHT TO SCHUBART STREET, TURN LEFT TO SKINNER STREET, TURN RIGHT TO PAUL KRUGER STREET, TURN RIGHT TO SCHEIDING STREET, PROCEED TO BOSMAN STREET, TURN LEFT TO JACOB MARIE LOAD AT BOSMAN STATION TAXI RANK, PROCEED ON JACOB MARIE AND TURN LEFT TO N1, PROCEED TO M1 SOUTH AND PROCEED TO N1, ,TURN LEFT INTO M2 EAST,TURN LEFT INTO N3,PROCEED AND TURN LEFT INTO R26 IN VILLIERS,TURN RIGHT INTO R103,PROCEED AND TURN LEFT INTO R543,TURN RIGHT INTO NEWCASTLE ROAD,PROCEED AND TURN RIGHT INTO VOLKRUST ROAD,TURN RIGHT INTO MURCHISON STREET,TURN RIGHT INTO VOORTREKKER ROAD, PROCEED AND ENTER NEWCASTLE MAIN TAXI RANK,DROP OFF AND LOAD, RETURN BACK USING

THE SAME ROUTE

- 7.1.1.3. MARABASTAD MAIN TAXI RANK (Origin), Umtata Main Rank (Destination) -
- GPTSH(GSHTA)1207-INP(1001IF30014B10175863)FROM MARABASTAD BAZAAR TAXI RANK LOAD, TURN LEFT TO SEVENTH STREET, TURN LEFT INTO BOOM STREET, TURN RIGHT TO SCHUBART STREET, TURN LEFT TO SKINNER STREET, TURN RIGHT TO PAUL KRUGER STREET, TURN RIGHT TO SCHUBART STREET, PROCEED TO BOSMAN STREET, TURN LEFT TO JACOB MARIE LOAD AT BOSMAN STATION TAXI RANK, PROCEED ON JACOB MARIE AND TURN LEFT TO N1, PROCEED TO M1 SOUTH AND PROCEED TO JOIN N1. TOWARDS JOHANNESBURG, TAKE THE EXIT TOWARDS EASTERN BYPASS/N3, KEEP LEFT TOWARDS N3 EAST AND JOIN N3 EAST TOWARDS HEIDELBURG/DURBAN/ N17 SPRINGS, PROCEED STRAIGHT AND PASS HEIDELBERG, VILLIERS, WARDEN, HARRISMITH, ESCOURT, MOOI RIVER, HOWICK, PROCEED STRAIGHT AND TURN RIGHT INTO CITY STREET AT PETERMARITZBURG, PROCEED AND TURN LEFT INTO CHURCH STREET, PROCEED AND TURN RIGHT INTO R56, PROCEED STRAIGHT PASS RICHMOND, IXOPO,UMZIMKHULU DROP OFF AND PROCEED STRAIGHT TO KOKSATAD DROP OFF, PROCEED TO MATATIELE DROP OFF, AND RETURN TO KOKSTAD PROCEED AND JOIN N2 TOWARDS MT AYLIFF DROP OFF, MT FRERE DROP OFF, QUMBU DROP OFF, TSOLO DROP OFF PROCEED STRAIGHT INTO MADEIRA STREET, TURN LEFT INTO EAGLE STREET TEMPORALY ALLOCATED TAXI RANK, LOAD AND RETURN THE SAME ROUTE.
- 7.1.1.4. HAMMANSKRAAL MAIN TAXI RANK (Origin), Thabazimbi (Thabazimbi) (Destination) -
 - GPTSH(GSHTA)1208-INP(1001N15201J010175864)FROM HAMMANSKRAAL TAXI RANK TO R101, PROCEED TURN LEFT AT BONACORD, PROCEED TURN RIGHT TO N4 ROAD PROCEED, TURN LEFT TO ROSLYN R566, TURN LEFT AGAIN, PROCEED ROSLYN, PROCEED STRAIGHT TO DE WILDT SETTLEMENT LOAD AND OFF LOAD, PROCEED TO BRITS AND TURN RIGHT AT R512, HENDRICVERVOED AVENUE, TURN RIGHT AT CROCODILE STREET TO BRITS TAXI RANK, LOAD AND OFF LOAD, RETURN SAME ROAD TO R566 PROCEED, TURN LEFT TO N4 ROAD PROCEED, OFF RAMP AT SUN CITY ROAD, PROCEED, TURN RIGHT TO MAJAKANENG ROAD, PROCEED AND TURN RIGHT AT FOUR WAY STOP, JOIN NORTHEM ROAD, PROCEED TILL NORTHEM TAXI RANK, LOAD AND OFF LOAD, RETURN SAME ROADS LOAD AND OFF LOAD, PROCEED TO THABAZIMBI TAXI RANK, LOAD AND OFF LOAD. RETURN SAME ROADS LOAD AND OFF LOAD.
- 7.1.1.5. BLOED STREET TAXI RANK (Origin), STINKWATER (Destination) -GPTSHGSHTA1203(1001051001T500054683)FROM BLOED STREET MAIN TAXI RANK,LOAD, PROCEED AND TURN RIGHT INTO PAUL KRUGER STREET, OFFLOAD AND LOAD, PROCEED TO WONDERBOOM, OFFLOAD AND LOAD, PROCEED INTO ONDERSTEPOORT, INTO LEFT INTO ROSSLYN ROAD, TURN RIGHT INTO ROSSLYN ROAD ,OFFLOAD AND LOAD, TURN RIGHT INTO SOUTPAN ROAD,PROCEED TO BLOCK R, OFFLOAD AND LOAD, TURN RIGHT INTO KUDUBE ROAD, OFFLOAD AND LOAD, PROCEED TO BLOCK T, OFFLOAD AND LOAD, PROCEED TO F4, PROCEED TO EERSTERUS, OFFLOAD AND LOAD, PROCEED TO MOGOGELO, OFFLOAD AND LOAD, PROCEED TO STINKWATER, OFFLOAD AND LOAD, PROCEED TO REFENTSE RDP SETLEMENT, OFFLOAD AND LOAD, PROCEED TO DILOPYE SUURMAN SKAMPANENG, OFF LOAD AND LOAD, PROCEED TO KANANA OFFLAOD AND LAOD.

RETURN BACK THE SAME WAY TO BLOED STREET MAIN TAXI I RANK.

7.1.1.6. BAZAAR MAIN TAXI RANK (Origin), MAKAPANSTAD MAIN TAXI RANK (Destination) -GPTSH(GSHTA)1202(1001TA1001T400054323)FROM BAZAAR TAXI RANK,LOAD, PROCEED TO SEVENTH STREET,PROCEED AND TURN LEFT INTO BOOM STREET,PROCEED AND TURN LEFT INTO PAUL KRUGER STREET, PROCEED TO WONDERBOOM, OFFLOAD AND LOAD, PROCEED AND TURN LEFT INTO ROSSLYN ROAD, TURN RIGHT INTO SOUTPAN ROAD,OFFLOAD AND LOAD, PROCEED TO BLOCK R,OFFLOAD AND LOAD,PROCEED TO BLOCK V,OFFLOAD AND LOAD, PROCEED TO MOTLE, OFFLOAD AND LOAD, PROCEED TO SWARTDAM, OFFLOAD AND LOAD, PROCEED TO MAKAPANSTAD TAXI RANK, OFFLOAD AND LOAD.

RETURN BACK THE SAME ROUTE TO BAZAAR.

- 7.1.1.7. KOPANONG TAXI RANK (Origin), MABOPANE STATION MAIN TAXI RANK (Destination) -GPTSH(GSHTA)1205(1001T81001T900054324)FROM KOPANONG TAXI RANK, LOAD, PROCEED AND TURN LEFT INTO R101, TURN LEFT INTO KUDUBE ROAD, PROCEED TO KANAKA, OFFLOAD AND LOAD, PROCEED TO SEKAMPANENG, DROP OFF AND LOAD, PROCEED TO SUURMAN, DROP OFF AND LOAD, PROCEED TO DILOPYE DROP OFF AND LOAD, PROCEED TO STINKWATER ,DROP OFF AND LOAD, PROCEED TO EESTERUS DROP OFF AND LOAD, PROCEED TO F4 DROP OFF AND LOAD PROCEED TO MABOPANE TAXI RANK DROP OFF AND LOAD RETURN BACK THE SAME ROUTE
- 7.1.1.8. SOUTPAN MAIN TAXI RANK (Origin), TEMBA MAGISTRATE COURT TAXI RANK (Destination) -GPTSH(GSHTA)1204(1001T71001T600054325)FROM SOUTPAN TAXI RANK,LOAD, PROCEED TO SOUTPAN ROAD, PROCEED STRAIGHT TO MOTLE,OFFLOAD AND LOAD, PROCEED TO MOGOGELE,OFFLOAD AND LOAD, PROCEEDAND TURN LEFT INTO STINKWATER,OFFLOAD AND LAOD, PROCEED TO DILOPYE,OFFLOAD AND LAOD, PROCEED TO SUURMAN,OFFLOAD AND LOAD, PROCEED TO SEKAMPANENG,OFFLOAD AND LOAD, PROCEED TO TEMBA MAGISTRATE COURT, OFFLOAD AND LOAD.

RETURN THE SAME ROUTE.

- 7.1.1.9. MARABASTAD MAIN TAXI RANK (Origin), HAMMANSKRAAL/(TEMBA CITY) MAIN TAXI RANK (Destination) -GPTSHGSHTA1201(1001IF1001MW00052375)FROM MARABASTAD TAXI RANK, LOAD, PROCEED TO SEVENTH STREET, TURN RIGHT INTO BLOED STREET, TURN RIGHTI INTO D.F. MALAN STREET, PROCEED AND TURN LEFT INTO PAULKRUGER STREET TURN RIGHT INTO (ROSSLYN ROAD) R101, PROCEED AND TURN LEFT TO HAMMANSKRAAL ROAD, OFFLOAD, , , PROCEED AND TURN LEFT INTO KUDUBE ROAD, PROCEED AND TURN RIGHT INTO JUBILEE ROAD, OFFLOAD, PROCEED TO TEMBA CITY SHOPPING CENTRE TEMPORARY ALLOCATED RANK, OFFLOAD, RETURN BACK TO JUBILEE ROAD AND TURN LEFT INTO KUDUBE ROAD PROCEED AND TURN RIGHT INTO R101, PASS HAMMANSKRAAL TAXI RANK, PROCEED WITH R101 UNTIL ROSSLYN ROAD, OFFLOAD AND LOAD, PROCEED AND TURN LEFT INTO PAUL KRUGER STREET, OFFLOAD AND LOAD, PROCEED TO WONDERBOOM OFFLOAD AND LOAD, PROCEED AND TURN RIGHT INTO D.F MALAN STREET, OFFLOAD AND LAOD, TURN LEFT INTO BOOM STREET, OFFLOAD, PROCEED AND TURN RIGHT INTO SCHURBART STREET, OFFLAOD, PROCEED AND TURN LEFT INTO VERMULEN STREET, OFFLOAD, PROCEED AND TURN LEFT INTO BEATRIX STREET, OFFLOAD, TURN LEFT INTO PROES STREET, PROCEED AND TURN RIGHT INTO DU TOIT STREET, PROCEED AND TURN LEFT INTO BLOED STREET, PROCEED AND TURN RIGHT INTO VADERWALDT STREET, PROCEED AND ENTER BLOED STREET TAXI RANK, OFFLOAD AND LOAD. NO LOADING OF PASSENGERS ON RETURN TRIP AT HAMMANSKRAAL TAXI RANK AND ON THE ROUTE IN HAMMANSKRAAI
- 7.1.1.1 MARABASTAD MAIN TAXI RANK (Origin), Postmasburg Taxi Rank (Destination) -GPTSH(GSHTA)1289INP(1001IF9001DM10181013)FROM MARABASTAD TAXI RANK, LOAD, PROCEED TO SEVENTH STREET, TURN RIGHT INTO BLOED
 STREET, TURN RIGHTI INTO N1, TURN LEFT INTO N14 PROCEED STRAIGHT AND TURN RIGHT INTO KRUGERSDORP TO VENTERSDORP (N.WEST)PROCEED WITH N14 TO OLIFANTSHOEK, PROCEED STRAGHT TO POSTMASBURG TAXI RANK.
 ALTINATIVE ROUTE: FROM N1 TURN LEFT INTO N12, PROCEED AND OFFRAMP INTO R54, PROCEED TO BLOEMHOFF, PROCEED STRAIGHT TO WARRENTON, PROCEED AND TURN RIGHT INTO R374 TO BAKLY WEST, TURN RIGHT INTO R31 TO KURUMAN, PROCEED TO POSTMASBURG TAXI RANK OFF-LOAD AND LOAD, RETURN BACK THE SAME ROUTE.
 No. Route Description Route Name National Route Code Board Route Code Route Nodes Printed
- 7.1.1.1 MARABASTAD MAIN TAXI RANK (Origin), Moria City (Polokwane Rural) (Destination) -GPTSH(GSHTA)1208A(1001IF520Al810178617)FROM MARABASTAD TAXI RANK LOAD, PROCEED AND TURN LEFT INTO SENTH STREET, TURN LEFT TO BOOM STREET, PROCEED AND TURN LEFT INTO PAUL KRUGER STREET, TURN RIGHT INTO ROSSLYN ROAD, TURN LEFT INTO R101, PROCEED AND TURN LEFT INTO HAMMANSKRAAL TAXI RANK, LOAD AND OFFLOAD, PROCEED TO JOIN N1 NORTH, PROCEED TO MOKOPANE TAXI RANK OFFLOAD, PROCEED AND JOIN N1 AGAIN TO POLOKWANE, OFFRAMP INTO GROBLER STREET, PROCEED STRAIGHT TO MORIA CITY AND RETURN BACK THE SAME ROUTE

1) AOGPGP0127524 2) PS NGOMA 8903245632085 7	3) 25 SNOW AVE CHANTELE EXT 8, SOSHANGUVE, PRETORIA, 0182 SOSHANGUVE LOCAL & LONG DISTANCE TAXI ASSOCIATION	
 4) not available New OL 6) 	5) 1 x 15 (Seating) Gazette Number: GPGTSHW914 (17 Jul 2019)	

7.1.) Proposed List of Routes

7.1.1.) Minibus taxi-type service

7.1.1.1. SOSHANGUVE RIETGAT MAIN TAXI RANK (Origin), SOSHANGUVE BLOCK F, G AND H. (TRANSFER) (Destination) -GPTSH(SOLLDTA)3501(1001OK10020W00056661)FROM RIETGAT MAIN TAXI RANK, LOAD, TURN RIGHT INTO BUITEKANT STREET, TURN LEFT INTO F WEST ROUTE, PROCEED STRAIGHT, TURN LEFT INTO OLD OFFICE ROAD, AT 3 WAY STOP TURN LEFT INTO TOTAL GARAGE ROAD BLOCK F, PROCEED STRAIGHT BETWEEN BLOCK F AND H, PROCEED STRAIGHT PASS FALALA UNTIL ENGEN GARAGE, BLOCK CC. RETURN BACK LOADING AND OFFLOADING, TURN LEFT INTO VILAKAZI ROAD, PROCEED STRAIGHT AND TURN RIGHT INTO COLLEGE ROAD PROCEED STRAIGHT UNTIL TRANSFER, DROP OFF AND LOAD ALONG THE ROUTE.

RETURN BACK THE SAME ROUTE TO RIETGAT MAIN TAXI RANK.

7.1.1.2. SOSHANGUVE RIETGAT MAIN TAXI RANK (Origin), SOSHANGUVE BLOCK F, G AND H. (TRANSFER) (Destination) - GPTSH(SOLLDTA)3501.A1(1001OK10020W00056663)ALTERNATIVE :A1

FROM RIETGAT MAIN TAXI RANK, LOAD, PROCEED STRAIGHT INTO CARAVAN ROAD, TURN RIGHT INTO

BLOCK AA, DROP OFF AND LOAD, PROCEED INTO NYATHIKAZI ROAD. DROP OFF AND LOAD, PROCEED AND TURN LEFT INTO BUITEKANT STREET, DROP OFF AND LOAD, TURN LEFT INTO F WEST ROAD, DROP OFF AND LOAD, PROCEED STRAIGHT AND TURN LEFT INTO OLD OFFICE ROAD, AT 3 WAY STOP TURN LEFT INTO TOTAL GARAGE ROAD BLOCK F, PROCEED STRAIGHT BETWEEN BLOCK F AND H, PROCEED STRAIGHT PASS FALALA UNTIL ENGEN GARAGE, BLOCK CC. RETURN BACK LOADING AND OFFLOADING, TURN LEFT INTO VILAKAZI ROAD, PROCEED STRAIGHT AND TURN RIGHT INTO COLLEGE ROAD PROCEED STRAIGHT UNTIL TRANSFER, DROP OFF AND LOAD ALONG THE ROUTE.

7.1.1.3. RIET-GAT TAXI RANK (MABOPANE) (Origin), SOSHANGUVE BLOCK K, L AND M ENDING AT CIRCUIT OFFICE (Destination) - GPTSH(SOLLDTA)3501.A3(1001KJ10020X00056672)ALTERNATIVE:3 FROM RIETGAT MAIN TAXI RANK, LOAD, TURN RIGHT INTO BUITERKANT STREET, PROCEED AND TURN RIGHT INTO BLOCK K, DROP OFF AND LOAD, PROCEED STRAIGHT INTO BLOCK M, DROP OFF AND LOAD, PROCEED UNTIL SOSHANGUVE TSHWANE UNIVERSITY OF TECHNOLOGY, DROP OFF AND LOAD, TURN RIGHT INTO T.U.T ROAD, PROCEED UNTIL CIRCUIT OFFICE, DROP OFF AND LOAD.

RETURN:

FROM CIRUIT OFFICE, LOAD, PROCEED STRAIGHT UNTIL T.U.T MAIN GATE, DROP OFF AND LOAD, PROCEED AND TURN RIGHT INTO PHILLIP ROAD, TURN RIGHT INTO BLOCK V V, PROCEED WITHIN BLOCK V V, TURN RIGHT INTO PHILLIP ROAD, PROCEED UNTIL TRANSFER ROAD, DROP OFF AND LOAD, PROCEED STRAIGHT AND RETURN BACK TO RIERGAT MAIN TAXI RANK.

7.1.1.4. RIET-GAT TAXI RANK (MABOPANE) (Origin), SOSHANGUVE BLOCK K, L AND M ENDING AT CIRCUIT OFFICE (Destination) - GPTSH(SOLLDTA)3501.A4(1001KJ10020X00056674)ALTERNATIVE:A4 FROM RIETGAT MAIN TAXI RANK, LOAD, TURN RIGHT INTO BUITERKANT STREET, PROCEED AND TURN RIGHT UNTIL BLOCK K (POWER STATION) PROCEED WITHIN BLOCK K, PROCEED AND PASS MASHIGO FUNERAL UNDERTAKER, PROCEED TURN RIGHT AT KALALA SHOPPING CENTRE (HILTOP), PROCEED STRAIGHT UNTIL T.JUNCTION AND TURN LEFT INTO T.U.T ROAD, TURN RIGHT AND PROCEED TOWARDS T.U.T MAIN GATE, PROCEED AND TURN LEFT INTO PHILLIP ROAD, DROP OFF AND LOAD, TURN RIGHT INTO BLOCK V V, PROCEED WITHIN BLOCK V V, TURN RIGHT INTO PHILLIP ROAD, PROCEED UNTIL TRANSFER ROAD, DROP OFF AND LOAD,

PROCEED STRAIGHT AND RETURN BACK TO RIERGAT MAIN TAXI RANK.

7.1.1.5. RIET-GAT TAXI RANK (MABOPANE) (Origin), ROSSLYN MAIN TAXI RANK (Destination) -GPTSH(SOLLDTA)3502(1001KJ1001Q600056680)NO INFORMATION ON ARTA FORM FROM REITGAT MAIN TAXI RANK, LOAD, TURN RIGHT INTO BUITERKANT STREET, PROCEED AND PASS COMMISIONER STREET, TURN RIGHT INTO RUTH FIRST STREET, TURN LEFT INTO M17, TURN LEFT INTO M20 (HEBRON ROAD), PROCEED AND TURN RIGHT INTO M20 (ROSSLYN ROAD), TURN RIGHT INTO KITSHOFF STREET, DROP OFF ONLY, TURN LEFT INTO PIET RAUTERNBACH STREET, DROP OFF ONLY, TURN LEFT INTO R566, DROP OFF, TURN RIGHT INTO HARDIE MULLER STREET, DROP OFF, PROCEED AND TURN RIGHT INTO FRANCE DU TOIT STREET, DROP OFF, PROCEED UNTIL BMW FACTORY, DROP OFF, TURN RIGHT INTO COR DELFOS STREET, DROP OFF, TURN RIGHT INTO HENDRIC VAN ECK STREET, DROP OFF, PROCEED AND TURN RIGHT INTO ERNEST OPPENHEIMER STREET, DROP OFF, PROCEED AND TURN RIGHT INTO PIET PRETORIUS STREET, PROCEED AND TURN RIGHT INTO M20 (ROSSLYN ROAD), PROCEED AND TURN RIGHT INTO PIET PRETORIUS STREET, PROCEED AND TURN RIGHT INTO M20 (ROSSLYN ROAD), PROCEED AND TURN RIGHT INTO PIET PRETORIUS STREET, PROCEED AND TURN RIGHT INTO M20 (ROSSLYN ROAD), PROCEED AND TURN RIGHT INTO PIET PRETORIUS STREET, PROCEED AND TURN RIGHT INTO ROSSLYN MAIN TAXI RANK, DROP OFF AND LOAD. RETURN

FROM ROSSLYN MAIN TAXI RANK, TURN LEFT INTO PIET PRETORIUS STREET, TURN LEFT INTO M20 ROSSLYN ROAD, PROCEED AND TURN LEFT M20 (HEBRON ROAD), TURN RIGHT INTO M17, PROCEED AND TURN RIGHT INTO RUTH FIRST ROAD, TURN LEFT INTO BUITEKANT STREET, PROCEED STRAIGHT TO RIETGAT MAIN TAXI RANK DROP OFF AND LOAD.

7.1.1.6. RIET-GAT TAXI RANK (MABOPANE) (Origin), AKASIA STATION MAIN TAXI RANK (Destination) -GPTSH(SOLLDTA)3503(1001KJ10020Y00056685)FROM RIETGAT MAIN TAXI RANK, LOAD, TURN RIGHT INTO BUITEKANT STREET, PROCEED AND PASS COMMISIONER STREET, TURN RIGHT INTO RUTH FIRST STREET, TURN LEFT INTO M17, TURN LEFT INTO M20 (HEBRON ROAD), PROCEED AND TURN RIGHT INTO M20 (ROSSLYN ROAD), TURN RIGHT INTO PIET PRETORIUS STREET, PROCEED AND TURN LEFT INTO DE-WAAL STREET, TURN RIGHT INTO DOREEN LAAN STREEET, PROCEED AND TURN LEFT INTO FRED OTTO STREET, PROCEED AND ENTER AKASIA STATION MAIN TAXI RANK, DROP OFF AND LOAD.

RETURN USING SAME ROUTE

7.1.1.7. RIET-GAT TAXI RANK (MABOPANE) (Origin), PRETORIA BLOED STREET RETAIL PARK MAIN TAXI RANK (Destination) - GPTSH(SOLLDTA)3505(1001KJ1001MX00056687)FROM RIETGAT MAIN TAXI RANK, LOAD, TURN RIGHT INTO BUITERKANT STREET, PROCEED AND TURN LEFT INTO COMMISIONER STREET, PROCEED STRAIGHT INTO R80, PROCEED STRAIGHT AND TURN RIGHT INTO DF MALAN ROAD, TURN LEFT INTO BOOM STREET, OFFLOAD, TURN RIGH INTO SCHURBAT STREET, DROP OFF ONLY, TURN LEFT INTO VERMEULEN

STREET, DROP OFF, TURN LEFT INTO VAN DER- WALT STREET, DROP OFF ONLY, TURN RIGHT INTO BOOM STREET, DROP OFF, TURN RIGHT INTO PRINSLO STREET, TURN RIGHT INTO BLOED STREET, PROCEED AND TURN RIGHT INTO BLOED STREET RETAIL PARK MAIN TAXI RANK. DROP OFF AND LOAD.

RETURN :

FROM BLOED MAIN TAXI RANK, LOAD, TURN RIGHT INTO BLOED STREET, TURN RIGHT INTO DF MALAN ROAD, TURN LEFT INTO R80, PROCEED STRAIGHT INTO COMMISSIONER STREET, PROCEED AND TURN RIGHT INTO BUITERKANT STREET, PROCEED AND TURN LEFT IINTO RIETGAT MAIN TAXI RANK. DROP OFF.

7.1.1.8. RIET-GAT TAXI RANK (MABOPANE) (Origin), PRETORIA BLOED STREET RETAIL PARK MAIN TAXI RANK (Destination) - GPTSH(SOLLDTA)3505.A1(1001KJ1001MX00056690)A1 ALTERNATIVE:A1 FROM RIETGAT MAIN TAXI RANK, LOAD, TURN RIGHT INTO BUITERKANT STREET, PROCEED AND TURN LEFT INTO COMMISIONER STREET, PROCEED STRAIGHT INTO R80, PROCEED STRAIGHT AND TURN RIGHT INTO DF MALAN ROAD, TURN LEFT INTO BOOM STREET, OFFLOAD, TURN RIGHT INTO SCHUBARD STREET, OFFLOAD, TURN LEFT INTO VERMEULEN STREET, OFFLOAD, TURN LEFT INTO DU TOIT STREET, OFFLOAD, PROCEED AND TURN LEFT INTO BLOED STREET, OFFLOAD, PROCEED AND TURN RIGHT INTO BLOED STREET RETAIL PARK MAIN TAXI RANK, DROP OFF AND LOAD.

RETURN :

FROM BLOED MAIN TAXI RANK, LOAD, TURN RIGHT INTO BLOED STREET, TURN RIGHT INTO DF MALAN ROAD, TURN LEFT INTO R80, PROCEED STRAIGHT INTO COMMISSIONER STREET, PROCEED AND TURN RIGHT INTO BUITERKANT STREET, PROCEED AND TURN LEFT IINTO RIETGAT MAIN TAXI RANK. DROP OFF.

7.1.1.9. RIET-GAT TAXI RANK (MABOPANE) (Origin), WONDERPARK SHOPPING COMPLEX TAXI RANK (Destination) -GPTSH(SOLLDTA)3504(1001KJ1001UM00056697)FROM RIETGAT MAIN TAXI RANK, LOAD, TURN RIGHT INTO BUITEKANT STREET, PROCEED AND PASS COMMISIONER STREET, TURN RIGHT INTO RUTH FIRST STREET, TURN LEFT INTO M17, TURN LEFT INTO M20 (HEBRON ROAD), PROCEED AND TURN RIGHT INTO M20 (ROSSLYN ROAD), TURN RIGHT INTO PIET PRETORIUS STREET, PROCEED AND TURN LEFT INTO DE-WAAL STREET, TURN RIGHT INTO DOREEN LAAN STREEET, TURN LEFT INTO FIRST AVENUE, TURN RIGHT INTO REGINALD LAAN STREET, TURN LEFT INTO DALE LAAN, DROP OFF AND LOAD, PROCEED TO AKASIA MUNICIPALITY OFFICES, OFFLOAD AND LOAD, TURN RIGHT INTO HENDRICK STREET, TURN LEFT INTO WONDERPARK SHOPPING COMPLEX, OFFLOAD AND LOAD.

RETURN BACK USING THE SAME ROUTE.

7.1.1.1 RIET-GAT TAXI RANK (MABOPANE) (Origin), PRETORIA BLOED STREET RETAIL PARK MAIN TAXI RANK (Destination) - GPTSH(SOLLDTA)3505.A4(1001KJ1001MX00056702)ALTERNATIVE:A4 FROM RIETGAT MAIN TAXI RANK, LOAD, TURN RIGHT INTO BUITERKANT STREET, PROCEED AND TURN LEFT INTO COMMISIONER STREET, PROCEED STRAIGHT INTO R80, PROCEED AND TURN RIGHT INTO DF MALAN ROAD, TURN LEFT INTO BOOM STREET, OFFLOAD, PROCEED AND TURN RIGHT INTO PAUL KRUGER, OFFOAD, TURNLEFT INTO VERMEULIN STREET, OFFLOAD, TURN LEFT INTO VANDER WALT STREET, OFFLOAD, TURN RIGHT INTO BOOM STREET, OFFLOAD, TURN RIGHT INTO PRINSLO STREET, PROCEED AND TURN RIGHT INTO BLOED STREET RATEIL PARK MAIN TAXI RANK.

RETURN :

FROM BLOED MAIN TAXI RANK, LOAD, TURN RIGHT INTO BLOED STREET, TURN RIGHT INTO DF MALAN ROAD, TURN LEFT INTO R80, PROCEED STRAIGHT INTO COMMISSIONER STREET, PROCEED AND TURN RIGHT INTO BUITERKANT STREET, PROCEED AND TURN LEFT IINTO RIETGAT MAIN TAXI RANK. DROP OFF.

7.1.1.1 RIET-GAT TAXI RANK (MABOPANE) (Origin), PRETORIA BLOED STREET RETAIL PARK MAIN TAXI RANK (Destination) - GPTSH(SOLLDTA)3505.A5(1001KJ1001MX00056709)ALTERNATIVE :A5 FROM RIETGAT MAIN TAXI RANK, LOAD, TURN RIGHT INTO BUITERKANT STREET, PROCEED AND TURN LEFT INTO COMMISIONER STREET, PROCEED STRAIGHT INTO R80, PROCEED AND OFF-RAMP LEFT INTO BREMMER STREET, OFFLOAD, PROCEED AND TURN LEFT INTO MOOT STREET, OFFLOAD, TURN RIGHT INTO DF MALAN ROAD, OFFLOAD, PROCEED AND TURN LEFT INTO BOOM STREET, OFFLOAD, PROCEED AND TURN RIGHT INTO PRINSLO STREET, OFFLOAD, TURN RIGHT INTO BLOED STREET, PROCEED AND TURN RIGHT INTO BLOED STREET MAIN TAXI RANK.

RETURN :

FROM BLOED MAIN TAXI RANK, LOAD, TURN RIGHT INTO BLOED STREET, TURN RIGHT INTO DF MALAN ROAD, TURN LEFT INTO R80, PROCEED STRAIGHT INTO COMMISSIONER STREET, PROCEED AND TURN RIGHT INTO BUITERKANT STREET, PROCEED AND TURN LEFT IINTO RIETGAT MAIN TAXI RANK. DROP OFF. 7.1.1.1 RIET-GAT TAXI RANK (MABOPANE) (Origin), SOSHANGUVE BLOCK HH (Destination) -

GPTSH(SOLLDTA)3510(1001KJ10021100056710)FROM RIETGAT MAIN TAXI RANK, LOAD, TURN LEFT INTO BUITEKANT STREET, PROCEED TO BLOCK IA TO FF, DROP OFF AND LOAD, PROCEED TO BLOCK LL AND GG, OFFLOAD AND LOAD, PROCEED TO BLOCK JJ AND HH, DROP OFF AND LOAD, TURN RIGHT INTO BLOCK HH, DROP OFF AND LOAD,

RETURN:

FROM SOSHANGUVE BLOCK HH, LOAD, PROCEED AND TURN LEFT INTO LERATO BOTTLE STORE ROAD, OFFLOAD AND LOAD, TURN LEFT INTO BUITEKANT STREET, LOAD AND OFFLOAD, PROCEED AND TURN RIGHT INTO RIETGAT MAIN TAXI RANK.

7.1.1.1 SOSHANGUVE RIETGAT MAIN TAXI RANK (Origin), SOSHANGUVE BLOCK F, G AND H. (TRANSFER) (Destination) -GPTSH(SOLLDTA)3501.A2(10010K10020W00056711)ALTERNATIVE : FROM REITGAT MAIN TAXI RANK, LOAD, TURN RIGHT INTO BUITEKANT STREET, TURN LEFT AT GARDEN CENTRE, PROCEED STRAIGHT AND TURN LEFT INTO TOTAL GARAGE ROAD, PROCEED AND TURN RIGHT INTO HALALA ROAD, TURN RIGHT INTO COLLEGE ROAD. PROCEED STRAIGHT UNTIL TRANSFER, DROP OFF AND LOAD ALONG THE ROUTE.

RETURN BACK THE SAME ROUTE TO RIETGAT MAIN TAXI RANK.

7.1.1.1 RIET-GAT TAXI RANK (MABOPANE) (Origin), PRETORIA BLOED STREET RETAIL PARK MAIN TAXI RANK (Destination) - GPTSH(SOLLDTA)3505.A2(1001KJ1001MX00056712)ALTERNATIVE: FROM RIETGAT MAIN TAXI RANK, LOAD, TURN RIGHT INTO BUITERKANT STREET, PROCEED AND TURN LEFT INTO COMMISIONER STREET, PROCEED STRAIGHT INTO R80, PROCEED STRAIGHT AND TURN RIGHT INTO DF MALAN, TURN LEFT INTO BOOM STREET, DROP OFF, TURN RIGH INTO SCHURBAT STREET, DROP OFF ONLY, TURN LEFT INTO VERMEULEN STREET, DROP OFF, PROCEED STRAIGHT AND TURN LEFT INTO BEATRIX STREET, DROP OFF, TURN RIGHT INTO DR SAVAGE ROAD, DROP OFF, PROCEED AND TURN RIGHT INTO BLOED STREET, DROP OFF, PROCEED AND TURN RIGHT INTO BLOED STREET MAIN TAXI RANK, DROP OFF AND LOAD.

RETURN :

FROM BLOED MAIN TAXI RANK, LOAD, TURN RIGHT INTO BLOED STREET, TURN RIGHT INTO DF MALAN ROAD, TURN LEFT INTO R80, PROCEED STRAIGHT INTO COMMISSIONER STREET, PROCEED AND TURN RIGHT INTO BUITERKANT STREET, PROCEED AND TURN LEFT IINTO RIETGAT MAIN TAXI RANK. DROP OFF.

7.1.1.1 RIET-GAT TAXI RANK (MABOPANE) (Origin), PRETORIA BLOED STREET RETAIL PARK MAIN TAXI RANK (Destination) - GPTSH(SOLLDTA)3505.A3(1001KJ1001MX00056713)ALTERNATIVE : FROM RIETGAT MAIN TAXI RANK, LOAD, TURN RIGHT INTO BUITERKANT STREET, PROCEED AND TURN LEFT INTO COMMISIONER STREET, PROCEED UNTIL R80, PROCEED STRAIGHT AND TURN RIGHT INTO DF MALAN ROAD, TURN LEFT INTO BOOM STREET, OFFLOAD, TURN RIGHT INTO SCHURBAT STREET, DROP OFF ONLY, TURN LEFT INTO VERMEULEN STREET, OFFLOAD, PROCEED AND TURN LEFT INTO BEATRIX STREET, OFFLOAD, PROCEED AND TURN LEFT INTO PROES STREET, OFFLOAD, TURN RIGHT INTO DU TOIT STREET, OFFLOAD, PROCEED STRAIGHT AND JOIN BLOED STREET, TURN RIGHT INTO BLOED STREET MAIN TAXI RANK. DROP OFF AND LOAD.

RETURN :

FROM BLOED MAIN TAXI RANK, LOAD, TURN RIGHT INTO BLOED STREET, TURN RIGHT INTO DF MALAN ROAD, TURN LEFT INTO R80, PROCEED STRAIGHT INTO COMMISSIONER STREET, PROCEED AND TURN RIGHT INTO BUITERKANT STREET, PROCEED AND TURN LEFT IINTO RIETGAT MAIN TAXI RANK. DROP OFF.

7.1.1.1 RIET-GAT TAXI RANK (MABOPANE) (Origin), PRETORIA BELLE OMBRE MAIN TAXI RANK (Destination) -GPTSH(SOLLDTA)3506(1001KJ1001R800056714)FROM RIETGAT MAIN TAXI RANK, LOAD, TURN RIGHT INTO BUITERKANT STREET, PROCEED AND TURN LEFT INTO COMMISIONER STREET, PROCEED STRAIGHT INTO R80, OFF RAMP AND TURN LEFT INTO BREMMER STREET, OFFLOAD, PROCEED AND TURN LEFT INTO MOOT STREET, OFFLOAD, TURN RIGHT INTO DF MALAN ROAD, OFFLOAD, PROCEED AND TURN LEFT INTO BOOM STREET, OFFLOAD, PROCEED AND TURN LEFT INTO PORTGITER STREET, OFFLOAD, PROCEED AND TURN RIGHT INTO BELLE OMBRE PLAZA MAIN TAXI RANK, DROP OFF AND LOAD.

RETURN :

FROM BELLE OMBRE PLAZA MAIN TAXI RANK, LOAD, PROCEED STRAIGHT INTO SCHUBARD STREET, TURN RIGHT INTO BLOED STREET, PROCEED AND TURN RIGHT INTO DF MALAN ROAD, PROCEED AND TURN LEFT INTO R80, PROCEED STRAIGHT INTO COMMISSIONER STREET, OFFLOAD, PROCEED AND TURN RIGHT INTO BUITERKANT STREET, OFFLOAD, PROCEED AND TURN LEFT INTO RIETGAT MAIN TAXI RANK.

7.1.1.1 RIET-GAT TAXI RANK (MABOPANE) (Origin), BELLE OMBRE STATION MAIN TAXI RANK (Destination) -

GPTSH(SOLLDTA)3506.A1(1001KJ1001RA00056715)ALTERNATIVE:

FROM RIETGAT MAIN TAXI RANK, LOAD, TURN RIGHT INTO BUITERKANT STREET, PROCEED AND TURN LEFT INTO COMMISIONER STREET, PROCEED STAIGHT INTO R80, OFF RAMP AND TURN LEFT INTO BREMMER STREET, OFFLOAD, PROCEED AND TURN LEFT INTO MOOT STREET, OFFLOAD, TURN RIGHT INTO DF MALAN ROAD, OFFLOAD, PROCEED AND TURN LEFT INTO BOOM STREET, OFFLOAD, PROCEED AND TURN LEFT INTO COWIE STREET, PROCEED AND TURN RIGHT INTO BELLE OMBRE STATION MAIN TAXI RANK, DROP OFF AND LOAD.

RETURN:

FROM BELLE OMBRE MAIN TAXI RANK, LOAD, TURN LEFT INTO COWIE STREET, TURN RIGHT INTO BLOED STREET, PROCEED AND TURN RIGHT INTO DF MALAN ROAD, TURN LEFT INTO MABOPANE HIGH-WAY (R80), PROCEED STAIGHT INTO COMMISIONER STREET, OFFLOAD, PROCEED AND TURN RIGHT INTO BUITERKANT STREET, OFFLOAD, PROCEED AND TURN LEFT INTO RIETGAT MAIN TAXI RANK, DROP OFF AND LOAD.

7.1.1.1 RIET-GAT TAXI RANK (MABOPANE) (Origin), PRETORIA BLOED STREET RETAIL PARK MAIN TAXI RANK (Destination) - GPTSH(SOLLDTA)3507(1001KJ1001MX00056716)FROM RIETGAT MAIN TAXI RANK, LOAD, TURN RIGHT INTO BUITERKANT STREET, PROCEEED AND TURN LEFT INTO COMMISIONER STREET, PROCEED STRAIGHT INTO R80, TURN LEFT INTO MOPANE ROAD, TURN RIGHT INTO SOUTPAN ROAD (M35), OFFLOAD, PROCEEED TO ONDERSTERPOORT HOSPITAL, OFFLOAD, TURN LEFT INTO R566, PROCEED AND TURN RIGHT INTO M1 SOUTH, PROCEED TO PRETORIA ROAD, DROP OFF AND LOAD, PROCEED AND TURN RIGHT INTO PAUL KRUGER STREET, OFFLOAD AND LOAD, TURN LEFT INTO BOOM STREET, OFFLOAD, TURN RIGHT INTO PRINSLOO STREET, OFFLOAD, TURN RIGHT INTO BLOED STREET, PROCEED AND TURN RIGHT INTO BLOED STREET MAIN TAXI RANK, DROP OFF AND LOAD.

RFTURN[.]

FROM BLOED STREET MAIN TAXI RANK, LOAD, TURN RIGHT INTO BLOED STREET, TURN RIGHT INTO PAUL KRUGER STREET, PROCEED STRAIGHT INTO MANSFIELD ROAD OR PAULKRUGER STREET, OFFLOAD, PROCEED AND STRAIGHT INTO DF MALAN ROAD, TURN LEFT INTO R566, TURN RIGHT INTO M35 (SOUTPAN ROAD), OFFLOAD, TURN LEFT INTO MOPANE ROAD, OFFLOAD, TURN RIGHT INTO COMMISIONER STREET, OFFLOAD, PROCEED AND TURN RIGHT INTO BUITERKANT STREET, OFFLOAD, PROCEED AND TURN LEFT INTO RIETGAT MAIN TAXI RANK.

7.1.1.1 RIET-GAT TAXI RANK (MABOPANE) (Origin), PRETORIA BLOED STREET RETAIL PARK MAIN TAXI RANK (Destination) - GPTSH(SOLLDTA)3507.A1(1001KJ1001MX00056717)ALTERNATIVE: FROM RIETGAT MAIN TAXI RAŃK, LOAD, TURN RIGHT INTO BUITERKANT STREET, PROCEEED, TURN LEFT INTO COMMISIONER STREET, PROCEED STRAIGHT INTO R80, TURN LEFT INTO MOPANE ROAD, TURN RIGHT INTO SOUTPAN ROAD (M35), OFFLOAD, PROCEEED TO ONDERSTERPOORT HOSPITAL, OFFLOAD, TURN LEFT INTO R556, PROCEED AND TURN RIGHT INTO M1, PROCEED AND PASS PRETORIA ROAD, DROP OFF AND LOAD. PROCEED AND TURN RIGHT INTO PAUL KRUGER STREET. DROP OFF AND LOAD. PROCEED AND TURN LEFT INTO VERMEULIN STREET, OFFLOAD, TURN LEFT INTO VAN DER WALT STREET, OFFLOAD, TURN RIGHT INTO BOOM STREET, OFFLOAD, TURN RIGHT INTO PRINSLOO STREET, OFFLOAD, PROCEED AND TURN RIGHT INTO BLOED STREET RETAIL PARK MAIN TAXI RANK, DROP OFF AND LOAD.

RETURN:

FROM BLOED STREET MAIN TAXI RANK, LOAD, TURN RIGHT INTO BLOED STREET, TURN RIGHT INTO PAUL KRUGER STREET. PROCEED STRAIGHT INTO MANSFIELD ROAD OR PAUL KRUGER STREET. PROCEED STRAIGHT INTO DF MALAN ROAD, TURN LEFT INTO R566, TURN RIGHT INTO M35 SOUTPAN ROAD, OFFLOAD, TURN LEFT INTO MOPANE ROAD, OFFLOAD, TURN RIGHT INTO COMMISIONER STREET, OFFLOAD, PROCEED AND TURN RIGHT INTO BUITERKANT STREET OFFLOAD, PROCEED AND TURN LEFT INTO RIETGAT MAIN TAXI RANK.

ALTERNATIVE RETURN:

FROM BLOED STREET MAIN TAXI RANK, LOAD, TURN RIGHT INTO BLOED STREET, TURN RIGHT INTO PAUL KRUGER STREET, PROCEED STRAIGHT INTO MANSFIELD ROAD OR PAULKRUGER STREET, PROCEED STRAIGHT INTO DF MALAN ROAD, TURN LEFT INTO R566, PROCEED STRAIGHT AND TURN LEFT INTO R80, PROCEED STRAIGHT INTO COMMISINER STREET, OFFLOAD, TURN RIGHT INTO BUITERKANT STREET, OFFLOAD, PROCEED AND TURN LEFT INTO RIETGAT MAIN TAXI RANK.

7.1.1.2 RIET-GAT TAXI RANK (MABOPANE) (Origin), PRETORIA BLOED STREET RETAIL PARK MAIN TAXI RANK (Destination) - GPTSH(SOLLDTA)3507.A3(1001KJ1001MX00056719)ALTERNATIVE: FROM RIETGAT MAIN TAXI RANK, LOAD, TURN RIGHT INTO BUITEKANT STREET, PROCEED AND TURN LEFT INTO RUTH FIRST ROAD, PROCEED TO BLOCK UU, WW, LKK, LOAD, PROCEED AND TURN LEFT INTO M20,

LOAD, TURN RIGHT INTO BLOCK XX, LOAD, TURN RIGHT INTO THAPELO KHUNGWANA FUNERAL PARLOUR, LOAD, TURN RIGHT WITHIN BLOCK XX AND PROCEED TO WHITE HOUSE, LOAD, PROCEED TO BIG TIME CELL C, LOAD, TURN RIGHT INTO LETLAPENG PASSAGE, LOAD, TURN LEFT NEXT TO MASHIPISANE SHOP, LOAD, TURN RIGHT INTO UMPHOKO STREET, LAOD, TURN RIGHT INTO UMPHAFA STREET, LAOD, TURN LEFT INTO

RETHUSASECHABA TUCK SHOP, LOAD, PROCEED TO THANDABANTU TUCK SHOP, LOAD, TURN AT PAULINE TACK SHOP, LOAD, TURN RIGHT INTO M20, TURN LEFT INTO R80, PROCEED AND TURN RIGHT INTO DF MALAN ROAD, TURN LEFT INTO BOOM STREET, OFFLOAD, TURN RIGHT INTO PRINSLOO STREET, OFFLOAD, TURN RIGHT INTO BLOED STREET, OFFLOAD, PROCEED AND TURN RIGHT INTO BLOED STREET MAIN TAXI RANK. OFFLOAD AND LOAD.

RETURN:

FROM BLOED STREET MAIN TAXI RANK, LOAD, TURN RIGHT INTO BLOED STREET, TURN RIGHT INTO DF MALAN ROAD, TURN LEFT INTO R80, PROCEED AND TURN LEFT INTO M20 (HEBRON ROAD), TURN LEFT INTO BLOCK XX, OFFLOAD, TURN RIGHT INTO THAPELO KHUNGWANA FUNERAL PARLOUR, OFFLOAD, TURN RIGHT AND PROCEED STRAIGHT TO WHITE HOUSE, OFFLOAD, PROCEED TO BIG TIME CELL C, OFFLOAD, TURN RIGHT AND TURN LEFT INTO LETLAPENG, OFFLOAD, TURN LEFT NEXT TO MASHIPISANE SHOP, OFFLOAD, TURN RIGHT INTO UMPHOKO STREET, OFFLOAD, TURN RIGHT INTO UMPHAFA STREET, OFFLOAD, TURN LEFT AND RIGHT INTO RETHUSASECHABA TUCK SHOP, OFFLOAD, PROCEED TO THANDABANTU TUCK SHOP OFFLOAD, MAKE A U-TURN TURN AT PAULINE TACK SHOP, TURN LEFT INTO M20, PROCEED AND TURN RIGHT INTO BLCKS UU AND WW, PROCEED STRAIGHT INTO BUITEKANT STREET, PROCEED AND CROSS COMMISSIONER STREET, PROCEED AND TURN LEFT INTO RIETGAT MAIN TAXI RANK. OFFLOAD AND LOAD.

7.1.1.2 SOSHANGUVE RIETGAT MAIN TAXI RANK (Origin), SOSHANGUVE BLOCK NN (Destination) -GPTSH(SOLLDTA)3508(1001OK10020200056720)FROM SOSHANGUVE RIETGAT MAIN TAXI RANK, LOAD, TURN LEFT INTO BUITEKANT STREET, PROCEED AND TURN LEFT INTO MASHAMAITE ROAD, TURN RIGHT INTO BUS DEPOT ROAD, TURN LEFT INTO BLOCK NN, DROP OFF AND LOAD,

RETURN

FROM SOSHANGUVE BLOCK NN, LOAD, TURN RIGHT INTO LUCAS MANGOPE HIGH-WAY, DROP OFF AND LOAD, TURN RIGHT INTO BUITEKANT STREET, TURN RIGHT INTO SOSHANGUVE RIETGAT MAIN TAXI RANK.

7.1.1.2 SOSHANGUVE RIETGAT MAIN TAXI RANK (Origin), SOSHANGUVE APLA SECTION (Destination) -GPTSH(SOLLDTA)3509(10010K10021000056721)FROM RIETGAT MAIN TAXI RANK, LOAD, TURN LEFT INTO BUITEKANT STREET, PROCEED STRAIGHT TO BLOCK IA AND FF, DROP OFF AND LOAD, PROCEED TO BLOCK LL AND GG, DROP OFF AND LOAD, PROCEED TO BLOCK JJ AND HH, DROP OFF AND LOAD, TURN LEFT INTO BLOCK JJ, PROCEED STRAIGHT UNTIL SOSHANGUVE APLA SECTION, DROP OFF AND LOAD,

RETURN BACK USING THE SAME ROUTE

7.1.1.2 RIET-GAT TAXI RANK (MABOPANE) (Origin), SOSHANGUVE BLOCK F, G AND H. (TRANSFER) (Destination) -GPTSH(SOLLDTA)3511(1001KJ10020W00056722)3511 FROM REITGAT MAIN TAXI RANK, LOAD, TURN RIGHT INTO BUITERKANT STREET, DROP OFF AND LOAD, TURN LEFT INTO GARDEN CENTER ROAD, OFFLOAD AND LOAD, PROCEED BETWEEN BLOCK AA AND F, OFFLOAD AND LOAD, TURN LEFT INTO TOTAL GARAGE ROAD, OFFLOAD AND LOAD, TURN RIGHT INTO HALALA ROAD, DROP OFF AND LOAD, PROCEED AND TURN RIGHT INTO COLLEGE ROAD, PROCEED UNTIL TRANSFER, OFFLOAD AND LOAD.

RETURN BACK THE SAME ROUTE

7.1.1.2 RIET-GAT TAXI RANK (MABOPANE) (Origin), SOSHANGUVE BLOCK F, G AND H. (TRANSFER) (Destination) -GPTSH(SOLLDTA)3512(1001KJ10020W00056726)FROM SOSHANGUVE REITGAT MAIN TAXI RANK, LOAD, PROCEED STRAIGHT INTO CARAVAN ROAD, TURN LEFT INTO SOSHANGUVE BLOCK BB, PROCEED ACROSS FOURWAY STOP, PROCEED INTO BLOCK DD, OFFLOAD AND OFFLOAD, PROCEED AND MAKE A U-TURN AT CIRCLE, OFFLOAD AND LOAD.

RETURN USING SAME ROUTE:

3512.A1 ALTERNATIVE:A1

FROM SOSHANGUVE RIETGAT MAIN TAXI RANK, LOAD, PROCEED STRAIGHT INTO CARAVAN ROAD, OFFLOAD AND LOAD, TURN LEFT BETWEEN BLOCK BB AND DD, OFFLOAD AND LOAD, TURN RIGHT INTO BLOCK DD, OFFLOAD AND LOAD, PROCEED AND MAKE AU-TURN AT END OF ROAD CIRCLE, DROP OFF AND LOAD,

RETURN

FROM BLOCK DD END OF ROAD CIRCLE, PROCEED AND TURN RIGHT BETWEEN BLOCK DD AND BB, OFFLOAD AND LOAD, PROCEED AND TURN LEFT INTO MASHAMAITE GARAGE ROAD, OFFLOAD AND LOAD, PROCEED AND TURN LEFT INTO BUITERKANT STREET, PROCEED AND TURN RIGHT INTO RIETGAT MAIN TAXI RANK, OFFLOAD AND LOAD.

7.1.1.2 RIET-GAT TAXI RANK (MABOPANE) (Origin), SOSHANGUVE BLOCK P AND Y (Destination) -GPTSH(SOLLDTA)3513(1001KJ10021200056728)FROM SOSHANGUVE RETGAT MAIN TAXI RANK, LOAD, TURN LEFT INTO BUITEKANT STREET, PROCEED AND TURN RIGHT IN TO MASHAMAITE GARAGE ROAD, OFFLOAD

AND LOAD, PROCEED AND TURN RIGHT INTO BLOCK SS, OFFLOAD AND LOAD, PROCEED STRAIGHT AND TURN LEFT INTO BLOCK P, OFFLOAD AND LOAD, PROCEED STRAIGHT INTO BLOCK Y, DROP OFF AND LOAD, TURN LEFT WITHIN BLOCK Y, OFFLOAD AND LOAD,

RETURN

FROM SOSHANGUVE BLOCK Y, LOAD, PROCEED INTO BLOCK P, TURN LEFT INTO MASHAMAITE ROAD, OFFLOAD AND LOAD, TURN LEFT INTO BUITERKANT STREET, OFFLOAD AND LOAD, PROCEED AND TURN RIGHT INTO RIETGAT MAIN TAXI RANK, DROP OFF AND LOAD.

7.1.1.2 RIET-GAT TAXI RANK (MABOPANE) (Origin), SOSHANGUVE BLOCK MM (Destination) -GPTSH(SOLLDTA)3514(1001KJ10021300056729)FROM SOSHANGUVE RETGAT MAIN TAXI RANK, LOAD, TURN LEFT INTO BUITEKANT STREET, PROCEED AND TURN RIGHT IN TO MASHAMAITE GARAGE ROAD, OFFLOAD AND LOAD, PROCEED AND TURN RIGHT INTO BLOCK SS, OFFLOAD AND LOAD, PROCEED STRAIGHT AND TURN LEFT INTO BLOCK P, OFFLOAD AND LOAD, PROCEED STRAIGHT INTO BLOCK Y, DROP OFF AND LOAD, TURN LEFT WITHIN BLOCK Y, OFFLOAD AND LOAD, PROCEED STRAIGHT AND TURN LEFT AT INTERSECTION, TURN LEFT INTO BLOCK MM, DROP OFF AND LOAD WITHIN BLOCK MM.

RETURN USING SAME ROUTE (OFFLOAD AND LOAD ALL THE WAY)

- 7.1.1.2 RIET-GAT TAXI RANK (MABOPANE) (Origin), SOSHANGUVE BLOCK KK, R, S, X AND P (Destination) -GPTSH(SOLLDTA)3515(1001KJ10021400056731)FROM RIETGAT MAIN TAXI RANK, LOAD, PROCEED AND TURN LEFT INTO BUITEKANT STREET, TURN RIGHT INTO MASHAMAITE ROAD, PROCEED TO BLOCK KK, OFFLOAD AND LOAD, TURN LEFT INTO BLOCK KK, TURN LEFT INTO SOUTPAN ROAD, PROCEED AND TURN RIGHT BETWEEEN BLOCK S AND R, OFFLOAD AND LOAD, PROCEED AND TURN RIGHT BETWEEEN BLOCK R AND X, OFFLOAD AND LOAD, PROCEED AND TURN RIGHT BETWEEEN BLOCK R AND LOAD, PROCEED AND CROSS SOUTPAN ROAD, PROCEED STRAIGHT INTO MASHAMAITE ROAD, TURN LEFT INTO BUITEKANT STREET, OFFLOAD AND LOAD, PROCEED AND TURN RIGHT INTO RIETGAT MAIN TAXI RANK.
- 7.1.1.2 RIET-GAT TAXI RANK (MABOPANE) (Origin), SOSHANGUVE BLOCK X (Destination) -GPTSH(SOLLDTA)3516(1001KJ10021500056733)FROM RIETGAT MAIN TAXI RANK, LOAD, TURN LEFT INTO BUITEKANT STREET, TURN RIGHT INTO MASHAMAITE ROAD, OFFLOAD AND LOAD, PROCEED TO BLOCK KK, OFFLAOD AND LOAD, PROCEED AND TURN LEFT INTO M35, PROCEED AND TURN RIGHT BETWEEN BLOCK S AND R, PROCEED STRAIGHT AND ENTER SOSHANGUVE BLOLCK X, PROCEED AND CIRCULATE WITHIN BLOCK X, OFFLOAD AND LOAD,

RETURN WITH THE SAME ROUTE BACK TO RIETGAT TAXI RANK, OFFLOADING AND LOAD ALL THE WAY.

7.1.1.2 RIET-GAT TAXI RANK (MABOPANE) (Origin), SOSHANGUVE BLOCK S AND W (Destination) -GPTSH(SOLLDTA)3517(1001KJ10021600056734)FROM RIETGAT MAIN TAXI RANK, LOAD, PROCEED AND TURN LEFT INTO BUITEKANT STREET, TURN RIGHT INTO MASHAMAITE ROAD, PROCEED TO KK, OFFLOAD AND LOAD, PROCEED AND TURN LEFT INTO SOUTPAN ROAD (M35), OFFLOAD AND LOAD, TURN RIGHT AND PROCEED BETWEEN BLOCK S AND R, OFFLOAD AND LOAD, TURN LEFT BETWEEN BLOCK S AND W, PROCEED AND TURN RIGHT INTO BLOCK W, OFFLOAD AND LOAD,

RETURN

FROM SOSHANGUVE BLOCK S AND W, LOAD, PROCEED AND TURN RIGHT BETWEEN S AND R, OFFLOAD AND LOAD, PROCEED AND TURN LEFT INTO SOUTPAN ROAD, OFFLOAD AND LOAD, TURN RIGHT INTO MASHAMAITE ROAD, OFFLOAD AND LOAD, TURN RIGHT INTO BUITEKANT ROAD, OFFLOAD AND LOAD, PROCEED AND TURN RIGHT INTO RIETGAT MAIN TAXI RANK, OFFLOAD AND LOAD

7.1.1.3 RIET-GAT TAXI RANK (MABOPANE) (Origin), SOSHANGUVE BLOCK FF, GG AND PP (Destination) -GPTSH(SOLLDTA)3518(1001KJ10021700056735)FROM RIETGAT MAIN TAXI RANK, LOAD, PROCEED AND TURN LEFT INTO BUITEKANT STREET, PROCEED AND TURN RIGHT INTO MASHAMAITE STREET, OFFLOAD AND LOAD, TURN LEFT INTO BLOCK FF, OFFLOAD AND LOAD, PROCEED AND TURN LEFT BETWEEN BLOCK FF AND GG, OFFLOAD AND LAOD, TURN RIGHT INTO BLOCK GG, OFFLOAD AND LOAD, PROCEED AND TURN RIGHT MANGOPE HIGHWAY, PROCEED AND TURN LEFT BETWEEN BLOCK HH AND CHRIS- HANI, OFFLOAD AND LOAD, PROCEED AND TURN RIGHT INTO BLOCK PP, OFFLOAD AND LOAD,

RETURN

FROM SOSHANGUVE CHRIS HANI (BLOCK PP), LOAD, PROCEED TO BLOCK HH, OFFLOAD AND LOAD, TURN LEFT BETWEEN BLOCK HH AND JJ, OFFLOAD AND LOAD, PROCEED STRAIGHT INTO BUITEKANT STREET, OFFLOAD AND LOAD, PROCEED AND TURN RIGHT INTO RIETGAT MAIN TAXI RANK, OFFLOAD AND LOAD.

7.1.1.3 RIET-GAT TAXI RANK (MABOPANE) (Origin), SOSHANGUVE BLOCK T AND V (Destination) -

GPTSH(SOLLDTA)3519(1001KJ10021800056736)FROM RIETGAT MAIN TAXI RANK, LOAD, PROCEED AND TURN LEFT INTO BUITEKANT STREET, PROCEED AND TURN RIGHT INTO MASHAMAITE STREET, PROCEED AND TURN LEFT INTO SOUTPAN ROAD, PROCEED STRAIGHT UNTIL STOOTSKOOL, OFFLOAD AND LOAD, TURN RIGHT INTO HAMMANSKRAAL ROAD, TURN LEFT INTO BLOCK T, OFFLOAD AND LOAD, PROCEED AND TURN RIGHT INTO BLOCK V, OFFLOAD AND LOAD,

RETURN

FROM SOSHANGUVE BLOCK V, PROCEED AND TURN RIGHT INTO HAMMANSKRAAL ROAD, PROCEED AND TURN LEFT INTO BLOCKS W, R, X, Y, P, S, MM, OFFLOAD AND LOD, TURN RIGHT INTO SOUTPAN ROAD, TURN LEFT INTO MASHAMAITE ROAD, PROCEED STRAIGHT AND TURN RIGHT INTO RIETGAT MAIN TAXI RANK, OFFLOAD AND LOAD, ALL THE WAY.

7.1.1.3 RIET-GAT TAXI RANK (MABOPANE) (Origin), SOSHANGUVE BLOCK T AND V (Destination) -GPTSH(SOLLDTA)3520(1001KJ10021800056737)FROM RIETGAT MAIN TAXI RANK, LOAD, TURN LEFT INTO BUITEKANT STREET, PROCEED AND TURN RIGHT INTO MASHAMAITE ROAD, PROCEED STRAIGHT UNTIL BLOCK DD CROSSROAD, TURN LEFT INTO BLOCK FF OUTLINE, PROCEED AND TURN RIGHT INTO HAMMANSKRAL ROAD, PROCEED AND TURN LEFT INTO BLOCK T, OFFLOAD AND LOAD, PROCEED AND TURN RIGHT INTO BLOCK V, PROCEED AND TURN RIGHT INTO HAMMANSKRAAL ROAD,

RETURN

ROM SOSHANGUVE BLOCK V, PROCEED AND TURN RIGHT INTO HAMMANSKRAAL ROAD, PROCEED AND TURN LEFT INTO BLOCKS W, R, X, Y, P, S, MM, OFFLOAD AND LOD, TURN RIGHT INTO SOUTPAN ROAD, TURN LEFT INTO MASHAMAITE ROAD, PROCEED STRAIGHT AND TURN RIGHT INTO RIETGAT MAIN TAXI RANK, OFFLOAD AND LOAD, ALL THE WAY.

- 7.1.1.3 RIET-GAT TAXI RANK (MABOPANE) (Origin), SOUTPAN TEMPORARY ALLOCATED TAXI RANK (Destination) -GPTSH(SOLLDTA)3521(1001KJ10021900056738)FROM RIETGAT MAIN TAXI RANK, LOAD, PROCEED AND TURN LEFT INTO BUITEKANT STREET, PROCEED AND TURN RIGHT INTO MASHAMAITE ROAD, PROCEED STRAIGHT UNTIL BLOCK DD CROSSROAD, TURN LEFT INTO BLOCK FF OUTLINE, PROCEED AND TURN RIGHT INTO HAMMANSKRAL ROAD, TURN LEFT INTO M35, PROCEED STRAIGHT UNTIL SOUTPAN TRADING STORE, OFFLOAD AND LOAD, TURN RIGHT INTO SOSHANGUVE SOUTPAN SECTION, PROCEED TO SOUTPAN TEMPORARY ALLOCATED TAXI RANK, DROP OFF AND LOAD. RETURN USING SAME ROUTE:
- 7.1.1.3 RIET-GAT TAXI RANK (MABOPANE) (Origin), GA-RANKUWA MAIN TAXI RANK (Destination) -GPTSH(SOLLDTA)3522(1001KJ10021A00056739)FROM RIETGAT MAIN TAXI RANK, LOAD, TURN RIGHT INTO BUITERKANT STREET, PROCEED AND TURN RIGHT INTO COMMISIONER STREET, PROCEED UNTIL WALTER GARAGE, TURN LEFT BETWEEN BLOCK A AND B, DROP OFF ONLY, PROCEED INTO GARANKUWA ZONE 16, PROCEED TO RAMOGODU SECTION, OFFLOAD, TURN LEFT INTO TAILUS STATION, OFFLOAD, PROCEED AND TURN RIGHT INTO HOSPITAL ROAD, OFFLOAD, PROCEED AND TURN LEFT INTO GEORGE MOKHARI HOSPITAL MAIN TAXI RANK, DROP OFF AND LOAD.

RETURN BACK THE SAME ROUTE.

- 7.1.1.3 RIET-GAT TAXI RANK (MABOPANE) (Origin), GA-RANKUWA GEORGE MUKHARI HOSPITAL TAXI RANK (Destination) - GPTSH(SOLLDTA)3522.A1(1001KJ1001ON00056740)ALTERNATIVE: FROM RIETGAT MAIN TAXI RANK, LOAD, TURN RIGHT INTO BUITERKANT STREET, PROCEED AND TURN RIGHT INTO COMMISIONER STREET, PROCEED UNTIL WALTER GARAGE, TURN LEFT BETWEEN BLOCK A AND B, PROCEED UNTIL OLD BUS TERMINUS, TURN LEFT AND PROCEED AND PROCEED AND TURN RIGHT INTO LOVEDAY STREET AT TRAFFIC CIRCLE, TURN LEFT INTO MORULA SUN ROAD, PROCEED TO HEBRON ROAD, DROP OFF ONLY, PROCEED AND TURN LEFT INTO OK SHOPPING CENTRE, DROP OFF ONLY, PROCEED STRAIGHT AND JOIN GEORGE MOKHARI ROAD, PROCEED STRAIGHT AND TURN LEFT INTO GEORGE MOKHARI HOSPITAL MAIN TAXI RANK. DROP OFF AND LOAD, RETURN BACK USING SAME ROUTE.
- 7.1.1.3 RIET-GAT TAXI RANK (MABOPANE) (Origin), Ga-Rankuwa Hospital (Ga-Rankuwa) (Destination) -GPTSH(SOLLDTA)3522.A2(1001KJ1000MP00056741)ALTERNATIVE: FROM REITGAT MAIN TAXI RANK, LOAD, TURN RIGHT INTO BUITERKANT STREET, TURN RIGHT INTO RUTH FIRST ROAD, TURN LEFT INTO M17, PROCEED STRAIGHT AND TURN RIGHT INTO GEORGE MOKHARI ROAD, PROCEED AND TURN RIGHT INTO GEORGE MOKHARI MAIN TAXI RANK ENTER MAIN TAXI RANK, DROP OFF AND LOAD,

RETURN BACK USING THE SAME ROUTE.

7.1.1.3 RIET-GAT TAXI RANK (MABOPANE) (Origin), SOSHANGUVE EXTENSION 10 (Destination) -GPTSH(SOLLDTA)3523(1001KJ10021B00056742)FROM REITGAT MAIN TAXI RANK, LOAD, TURN RIGHT INTO

BUITEKANT STREET, TURN RIGHT INTO RUTH FIRST ROAD, TURN LEFT INTO M17, TURN LEFT INTO BLOCK TT SHOPPING COMPLEX, PROCEED TO REFITLHILEPELE PRIMARY SCHOOL, OFFLOAD AND LOAD, TURN RIGHT INTO COLLEN TAVERN, OFFLOAD AND LOAD, TURN LEFT INTO MADIBA PRIMARY SCHOOL, OFFLOAD AND LOAD, PROCEED AND PASS DITAUNG SECTION NEXT TO ZCC CHURCH, TURN RIGHT INTO EXTENTION 3, OFFLOAD AND LOAD, PROCEED STRAIGHT UNTIL M20 CROSS ROAD, TURN RIGHT INTO KOPANONG RAILWAY STATION, DROP OFF AND LOAD, TURN RIGHT INTO SOSHANGUVE EXTENTION 4, DROP OFF AND LOAD, PROCEED TO PHOMOLONG STATION, OFFLOAD AND LOAD, TURN LEFT INTO M20, PROCEED UNTIL SOSHANGUVE EXTENTION 5, DROP OFF AND LOAD, TURN LEFT INTO SOSHANGUVE EXTENTION 9, DROP OFF AND LOAD, TURN RIGHT INTO EXTENTION 10, DROP OFF AND LOAD, PROCEED STRAIGHT AND PASS TUMISANG DAY CARE CENTRE, PROCEED TO BOIPELO DAY CARE CENTRE, DROP OFF AND LOAD, PROCEED TO KGETHEGO DAY CARE CENTRE, DROP OFF AND LOAD, PROCEED TO AYANDA PRIMARY SCHOOL, OFFLOAD AND LOAD, ROCEED TO NEW SOUTH AFRICA HARDWARE, OFFLOAD AND LOAD, TURN LEFT INTO SOSHANGUVE EXTENTION 2, OFFLOAD AND LOAD, PROCEED TO AYANDA PRIMARY SCHOOL, MIT, DROP OFF AND LOAD, TURN LEFT INTO SEKHIKHUNI STREET, PROCEED STRAIGHT AND JOIN M17, DROP OFF AND LOAD, TURN LEFT INTO SEKHIKHUNI STREET, PROCEED STRAIGHT AND JOIN

RETURN BACK THE SAME ROUTE

7.1.1.3 RIET-GAT TAXI RANK (MABOPANE) (Origin), WONDERBOOM STATION MAIN TAXI RANK (Destination) -GPTSH(SOLLDTA)3524(1001KJ1001U300056747)FROM RIETGAT MAIN TAXI RANK, LOAD, TURN RIGHT INTO BUITERKANT STREET, TURN LEFT INTO COMMISIONER STREET, OFF- RAMP INTO R566 (ROSSLYN ROAD), TURN RIGHT INTO WILLEM KRUYWAGEL ROAD, DROP OFF AND LOAD, PROCEED AND TURN LEFT INTO DAAN DEWAT NEL ROAD, OFFLOAD AND LOAD, PROCEED AND TURN LEFT INTO GERRIET MARITZ STREET, OFFLOAD AND LOAD, PROCEED AND TO OK SHOPPING COMPLEX, OFFLOAD AND LOAD, PROCEED INTO GERITZ MARITZ STREET, OFFLOAD AND LOAD, TURN RIGHT INTO KOOS DELAREY STREET, OFFLAOD AND LOAD, TURN LEFT INTO RACHEL- DE BEER STREET, DROP OFF AND LOAD, PROCEED UNTIL WONDERBOOOM STATION MAIN TAXI RANK, DROP OFF AND LOAD.

RETURN:

FROM WONERBOOM MAIN TAXI RANK, LOAD, TURN RIGHT INTO RACHEL DE-BEER STREET, TURN LEFT INTO KOOS DELAREY ROAD, PROCEED AND TURN RIGHT INTO DAAN DE-WET NEL SREET, TURN LEFT INTO WILLEM KRYWAGEL ROAD, TURN RIGHT AND JOIN R566, PROCEED AND ON RAMP LEFT ONTO R80, PROCED INTO COMMISSIONER STREET, OFFLOAD, TURN RIGHT INTO BUITERKANT STREET, OFFLOAD, PROCEED AND TURN LEFT INTO RIETGAT MAIN TAXI RANK, OFFLOAD AND LAOD,

7.1.1.3 RIET-GAT TAXI RANK (MABOPANE) (Origin), SOSHANGUVE EXTENTION 10, 12 AND 13 (Destination) -GPTSH(SOLLDTA)3523.A1(1001KJ10021C00056744)ALTERNATIVE: FROM RIETGAT MAIN TAXI RANK, LOAD, TURN RIGHT INTO BUITERKANT STREET, TURN RIGHT INTO RUTH FIRST STREET, OFFLOAD AND LOAD, TURN LEFT INTO M17, OFFLOAD AND LOAD, PROCEED STRAIGHT BETWEEN BLOCK TT AND EXTENTION 1, OFFLOAD AND LOAD, PROCEED AND TURN LEFT IKNTO HEBRON ROAD, OFFLOAD AND LOAD, TURN LEFT INTO EXTENTION 13 AND 12, DROP OFF AND LOAD, PROCEED AND TURN LEFT INTO EXTENTION 10, DROP OFF AND LOAD, PROCEED AND TURN RIGHT INTO KGETHEGO DAY CARE CENTRE ROAD, OFFLOAD AND LOAD, PROCEED TO AYANDA DAY CARE CENTRE, OFFLOAD AND LOAD, RETURN BACK USING THE SAME ROUTE.

7.1.1.4 RIET-GAT TAXI RANK (MABOPANE) (Origin), SOSHANGUVE EXTENTION 1 (Destination) -GPTSH(SOLLDTA)3523.A2(1001KJ10021D00056745)ALTERNATIVE: FROM RIETGAT MAIN TAXI RANK, LOAD, TURN RIGHT INTO BUITERKANT STREET, TURN RIGHT INTO RUTH FIRST ROAD, TURN LEFT INTO M17, TURN RIGHT AT FOURWAY STOP, PROCEED AND ENTER EXTENTION 1, DROP OFF AND LOAD, RETURN: FROM SOSHANGUVE EXTENSION 1, LOAD, PROCEED STRAIGHT INTO HEBRON ROAD, OFFLOAD AND LOAD,

PROCEED AND TURN LEFT INTO M17, PROCEED AND TURN RIGHT INTO HEBRON ROAD, OFFLOAD AND LOAD, PROCEED AND TURN LEFT INTO RUTH FIRST ROAD, PROCEED AND TURN LEFT INTO BUITEKANT STREET, PROCEED AND TURN LEFT INTO RIETGAT MAIN TAXI RANK,

7.1.1.4 SOSHANGUVE RIETGAT MAIN TAXI RANK (Origin), polokwane pick `n pay taxi rank (Pietersburg) (Destination) -GPTSH(SOLLDTA)3525.INP(10010K520AJX10119560)FROM RIETGAT TAXI RANK LOAD, TURN LEFT INTO BUITEKANT STREET, TURN RIGHT INTO MASHMAID STREET, PROCEED STRAIGHT AND TURN LEFT INTO OUTLINE ROAD, PROCEED AND TURN RIGHT INTO LUCAS MANGOPE ROAD, PROCEED STRAIGHT UNTIL HAMMANSKRAAL AND TURN RIGHT INTO SAPS COLLEGE ROAD AND TURN RIGHT INTO R101, TURN LEFT INTO SECOND ROBOTS, PROCEED STRAIGHT AND TURN LEFT INTO N1 NORTH, PROCEED STRAIGHT AND PASS MANZOLE, MANTSOLE, OFF RAMP INTO MOKGOPONG, ON R101, PROCEED STRAIGHT ON MOKOPANE ON THABO MBEKI ROAD, PROCEED STRAIGHT INTO RISSIK STREET,TURN RIGHT INTO PAUL KRUGER STREET UNTIL POLOKWANE PICK'N PAY TAXI RANK DROP OFF AND LOAD AND RETURN BACK SAME ROUTE TO RIETGAT TAXI RANK.

- 7.1.1.4 SOSHANGUVE RIETGAT MAIN TAXI RANK (Origin), polokwane pick 'n pay taxi rank (Pietersburg) (Destination) -GPTSH(SOLLDTA)3525.A1.INP(1001OK520AJX10119561)FROM RIETGAT TAXI RANK LOAD, TURN LEFT INTO BUITEKANT STREET, TURN RIGHT INTO MASHMAID STREET, PROCEED STRAIGHT AND TURN LEFT INTO OUTLINE ROAD, PROCEED AND TURN RIGHT INTO LUCAS MANGOPE ROAD, PROCEED STRAIGHT UNTIL HAMMANSKRAAL, PROCEED STRAIGHT ON LUCAS MANGOPE TURN RIGHT INTO TEMBA SHOPPING COMPLEX AND TURN RIGHT AN DPROCEED STRAIGHT ON TURN LEFT INTO R101, PASS MOKOPONG, PROCEED STRAIGHT ON MOKOPANE ON THABO MBEKI ROAD, PROCEED STRAIGHT ON R101 UNTIL POLOKWANE TURN LEFT INTO BOK STREET PROCEED STRAIGHT AND TURN RIGHT INTO RISSIK STREET, TURN RIGHT INTO PAUL KRUGER STREET UNTIL POLOKWANE PICK'N PAY TAXI RANK DROP OFF AND LOAD AND RETURN BACK SAME ROUTE TO RIETGAT TAXI RANK.
- 7.1.1.4 SOSHANGUVE RIETGAT MAIN TAXI RANK (Origin), polokwane pick `n pay taxi rank (Pietersburg) (Destination) -GPTSH(SOLLDTA)3525.A2.INP(1001OK520AJX10119562)FROM RIETGAT TAXI RANK LOAD, TURN LEFT INTO BUITEKANT STREET, TURN LEFT INTO COMMISIONER STREET, TURN LEFT INTI MOPANE STREET TUTN LEFT INTO ROOIVAAL ROAD, TURN LEFT INTO BUILT ROAD, TURN LEFT INTO LESHOF ROAD, TURN LEFT INTO WARMBATH ROAD TURN LEFT INTO MARRY HILL ROAD, TURN LEFT INTO N1 NORTH, PROCEED STRAIGHT INTO POLOKWANE PICK'N PAY TAXI RANK AND RETURN BACK SAME ROUTE TO RIETGAT TAXI RANK.
- 7.1.1.4 SOSHANGUVE RIETGAT MAIN TAXI RANK (Origin), Giyani Taxi Rank (Destination) -GPTSH(SOLLDTA)3526.INP(1001OK520AJX10119563)FROM RIETGAT TAXI RANK LOAD, TURN TURN LEFT INTO BUITEKANT STREET, TURN RIGHT INTO MASHMAID STREET, PROCEED STRAIGHT AND TURN LEFT INTO OUTLINE ROAD, PROCEED AND TURN RIGHT INTO LUCAS MANGOPE ROAD, PROCEED STRAIGHT UNTIL HAMMANSKRAAL AND TURN RIGHT INTO SAPS COLLEGE ROAD AND TURN RIGHT INTO R101, TURN LEFT INTO SECOND ROBOTS, PROCEED STRAIGHT AND TURN LEFT INTO N1 NORTH, PROCEED STRAIGHT AND PASS MANZOLE, MANTSOLE, OFF RAMP INTO MOKGOPONG, ON R101, PROCEED STRAIGHT ON MOKOPANE ON THABO MBEKI ROAD,PROCEED STRAIGHT ON R101 UNTIL POLOKWANE, PROCEED STRAIGHT IN GROBLER STREET, TURN LEFT INTO MOEKETSI ROAD, PROCEED STRIGHT INTO MAPALOLE AND PROCEED STRAIGHT INTO MAPAPATI VILLAGE, TURN RIGHT INTO GIYANE TAXI RANK LOFF LOAD AND LOAD AND RETURN BACK SAME ROUTE TO RIETGAT TAXI RANK.
- 7.1.1.4 SOSHANGUVE RIETGAT MAIN TAXI RANK (Origin), Kwamhlanga NU (Kwamahlanga) (Destination) -GPTSH(SOLLDTA)3527(1001OK8201D510119564)3527 FROM RIETGAT TAXI RANK LOAD TURN RIGHT INTO BUITEKANT STREET TURN LEFT INTO COMMISIONER TURNLEFT INTO MOPANE ROAD, TURN RIGHT INTO M35 SOUTPAN ROAD, TRUN LEFT INTO ROOIVAAL ROAD, TURN LEFT INTI WARMBATH ROAD, TURN LEFT INTO VAALMASDAL ROAD AND PASS VAALMANSDAL MILITARY BASE, PROCEED STRAIGHT AND TURN RIGHT INTO 573 ROAD MOLOTO ROAD, PROCEED STRAIGHT AND PASS MOLOTO PROCEED AND TURN INTO KWAMHLANGA TAXI RANK FROP OFF AND LOAD AND RETURN BACK SAME ROUTE TO RIETGAT TAXI RANK.

 7.1.1.4 RIET-GAT TAXI RANK (MABOPANE) (Origin), SOSHANGUVE BLOCK NN (Destination) -GPTSH(SOLLDTA)3512.A1(1001KJ10020200057152)ALTERNATIVE:A1
 FROM SOSHANGUVE RIETGAT MAIN TAXI RANK, LOAD, PROCEED STRAIGHT INTO CARAVAN ROAD, OFFLOAD AND LOAD, TURN LEFT BETWEEN BLOCK BB AND DD, OFFLOAD AND LOAD, TURN RIGHT INTO BLOCK DD, OFFLOAD AND LOAD, PROCEED AND MAKE A U-TURN AT END OF ROAD CIRCLE, DROP OFF AND LOAD,

RETURN

FROM BLOCK DD END OF ROAD CIRCLE, PROCEED AND TURN RIGHT BETWEEN BLOCK DD AND BB, OFFLOAD AND LOAD, PROCEED AND TURN LEFT INTO MASHAMAITE GARAGE ROAD, OFFLOAD AND LOAD, PROCEED AND TURN LEFT INTO BUITERKANT STREET, PROCEED AND TURN RIGHT INTO RIETGAT MAIN TAXI RANK, OFFLOAD AND LOAD.

1) AOGPGP0127526 2) P MBOWENI 7909065485083 6	3) 1043 BLOCK NN, SOSHANGUVE, TSHWANE, 0152 MABOPANE WINTERVELDT KLIPGAT TAXI ASSOCIATION
4) not available New OL	5) 1 x 15 (Seating)
6)	Gazette Number: GPGTSHW914 (17 Jul 2019)
7.1.) Proposed List of Routes	
7.1.1.) Minibus taxi-type service	
7.1.1.1. Mabopane railway Station Taxi Rank(Brits) (Origin)	

GPTSH(MAWIKTA)4503(1000ZC12062N00152893)Mabopane railway Station taxi rank(Brits) Klipgat(Brits rural) From Mabopane railway station taxi rank through Odi prison to klipgat and back. ALTERNATIVE

From Mabopane railway station taxi rank through Ipeleng Multipurpose centre Morula sun turn right into Odi hospital to klipgat and back

7.1.1.2. Mabopane railway Station Taxi Rank(Brits) (Origin), Winterveldt Ward11 (Winterveld) (Destination) -

GPTSH(MAWIKTA)4505(1000ZC12056F10153016)From Mabopane railway taxi rank through Makgatho,Flats,Nkuna, Checkers to Makaunyane and back.

ALTERNATIVE 1

From Mabopane railway taxi rank through Manamelong School, Pinkies, Seloane, Mabitsela, Phalane, Slovo and back ALTERNATIVE 2

From Mabopane railway station taxi rank through Jakalas, Maloka, Nonyane and back **ALTERNATIVE 3**

From Mabopane railway station taxi rank through Cosmos, Boekenhout office, turn right at Anglican church straight to winterveldt, Beirut, Slovo, Lebanon, Block U through malathleng to Terminus and back.

7.1.1.3. MABOPANE STATION MAIN TAXI RANK (Origin), BLOED STREET TAXI RANK (Destination) -

GPTSH(MAWIKTA)4506(1001T91001O500279076)Mabopane railway Station Taxi Rank(Brits) Bloed Street Taxi Rank(Pretoria)From various parts of Winterveldt and Mabopane through Sun valley,M17 into Ruth First into R80 Mabopane Highway joinWellen street, Claremont street to Moot street, DF Malan street, Schubart street, Vermuelen street.DU Toit street,Beatrix street,Bloed street to Bloed street taxi rank and back. ALTERNATIVE 1

From Mabopane to Pretoria through Sun valley,M17 into Ruth First join Bremmer street into Wellen street connecting Claremont street to Moot street.DF Malan street into Bloed street to Bloed street Taxi Rank and back. **ALTERNATIVE 2**

From mabopane through onderstepoort Pretoria north into DF Malan, Boom street, and rise street, du toit street into bloed street to bloed street taxi rank.

ALTERNATIVE 3

From Mabopane through onderstepoort into DF Malan, Boom street, paul kruger street, andries street, du doit street into bloed street to bloed street taxi rank and back.

7.1.1.4. MABOPANE STATION MAIN TAXI RANK (Origin), Brits Taxi Rank (Destination) -

GPTSH(PSTA)4502(1001T91000Z810152754)From Mabopane Railway Station taxi rank through M17 Turn left into Rosslyn road turn right into Brits road to Brits taxi rank.

ALTERNATIVE ROUTE

From Mabopane railway station through Morula Sun, Hebron, Garankuwa through zone 16 Ramogodi turn right into Brits road to Brits Taxi rank and back.

7.1.1.5. MABOPANE STATION MAIN TAXI RANK (Origin), Mahikeng Taxi Rank (Destination) -

GPTSH(MAWIKTA)4504(1001T96000YX10152755)From Mabopane railway station through M17, turn left into Rosslyn road at Garankuwa T junction, turn right into brits road, turn left into haartebees road turn right into Bakwena Platinum Mine highway through Rusternburg, Swartruggens, Zeerust to Mafikeng taxi Rank and Back. ALTERNATIVE ROUTE

From Mabopane railway station through M17 turn left into rosslyn road at Garankuwa T junction, turn right into Brits road.hartebeest road.bakwena Platinum highway.turn left into old rusternburg road.rex road.turn left into derby road.right into koster road through lichternburg, rooigrond to Mafikeng taxi rank and back.

1) AOGPGP0127530 2) N DOMBO 7509225759086		 308 CYME STREET, LOTUS GARDEN, PRETORIA,	
5		0008 Atteridgeville Saulsville Taxi Owners Association	
 4) not available 6) 	New OL	5) 1 x 15 (Seating) Gazette Number:) GPGTSHW914 (17 Jul 2019)

7.1.) Proposed List of Routes

7.1.1.) Minibus taxi-type service

7.1.1.1. MPHALANE MAIN TAXI RANK (Origin), BLOED STREET RETAIL PARK MAIN TAXI RANK (Destination) -GPTSHASTOA0201(1000K01001Q500052573)FROM MPHALANE MAIN TAXI RANK,LOAD,TURN INTO RIGHT INTO MAUNDE STREET, TURN LEFT INTO HLAHLA STREET, TURN RIGHT INTO MAREKA STREET, JOIN SEISO STREET, TURN RIGHT INTO R104, PROCEED , DROP OFF AND LOAD, TURN LEFT INTO BOOM STREET, TURN LEFT INTO ANDRIES STREET, TURN RIGHT INTO VERMEULIN STREET, TURN LEFT INTO DU-TOIT STREET, ENTER BLOED STREET RETAIL PARK MAIN TAXI RANK.

RETURN:

FROM PRETORIA RETAIL PARK MAIN TAXI RANK, LOAD, TURN LEFT INTO BLOED STREET, TURN LEFT INTO DF MALAN ROAD, TURN RIGHT INTO R104, DROP OFF AND LOAD, PROCEED STRAIGHT, TURN LEFT INTO SEISO STREET, JOIN MAREKA STREET, TURN LEFT INTO HLAHLA STREET, TURN RIGHT MAUNDE STREET, DROP OFF AND LOAD , PROCEED INTO EXTENTION 6,7,17 DROP OFF ONLY, RETURN BACK TO MPHALANE MAIN TAXI RANK.

7.1.1.2. MPHALANE MAIN TAXI RANK (Origin), BLOED STREET RETAIL PARK MAIN TAXI RANK (Destination) -

GPTSHASTOA0201A1(1000K01001Q500052574)ALTERNATIVE:A1

FROM MPHALANE MAIN TAXI RANK,LOAD,TURN RIGHT INTO R104,TURN LEFT INTO PAND ROAD,DROP OFF AND LOAD,PROCEED TO LUITUS TURN RIGHT INTO ARCADIAN,OFFRAMP INTO N4 TO KWAGAA PLAZA,JOIN VOM HAGEN STREET,TURN RIGHT DF MALN ,TURN LEFT INTO STRUBEN STREET,TURN RIGHT INTO SHURBAT STREET,TURN LEFT INTO VERMEULIN STREET,TURN LEFT INTO DU-TOIT STREET,ENTER BLOED STREET RETAIL PARK MAIN TAXI RANK.

RETURN:

FROM PRETORIA RETAIL PARK MAIN TAXI RANK,LOAD,TURN LEFT INTO BLOED STREET,TURN LEFT INTO DF MALAN ROAD,TURN LEFT INTO VOM-HAGEN STREET,JOIN N4,OFF-RAMP JOIN ARCADIAN STREET,PROCEED TURN LEFT INTO LAUTUS STREET,PASS LUITUS SECTION JOIN R104,DROP OFF,TURN LEFT INTO MASUPA STREET,ENTRE MPHALANE MAIN TAXI RANK.

7.1.1.3. MPHALANE MAIN TAXI RANK (Origin), VANDERWALT STREET TAXI RANK (Destination) -GPTSHASTOA0202(1000K01000LC00052575)FROM MPHALANE MAIN TAXI RANK,LOAD,TURN RIGHT INTO MAUNDE STREET,TURN LEFT INTO KWAGGA ROAD,TURN RIGHT INTO SOUTER STREET,DROP OFF AND LOAD,JOIN SCHUMAN STREET,DROP OFF ONLY,PROCEED ,TURN LEFT INTO DU-TOIT STREET,DROP OFF,TURN LEFT INTO PRETORIUS STREET,TURN RIGHT INTO WANDER-WALT STREET, WANDER WALT TAXI RANK.

RETURN:

FROM WANDER- WALT MAIN TAXI RANK,LOAD,TURN LEFT INTO PROES STREET,TURN LEFT INTO SCHURBAT STREET,TURN RIGHT INTO SKINNNER STREET, JOIN MICHEL STREET,DROP OFF AND LOAD,TURN LEFT INTO KWAGGA ROAD,DROP OFF AND LOAD,TURN RIHGT INTO MAUNDE STREET,ENTER MPHALANE MAIN TAXI RANK.

ALTERNATIVE RETURN:

FROM WANDER- WALT MAIN TAXI RANK,LOAD,TURN LEFT INTO PROES STREET,RIGHT INTO DF MALAN ROAD TURN LEFT INTO VOM-HAGEN STREET,JOIN N4 PROCEED INTO KWAGGA PLAZAAR,OFF-RAMP AND JOIN ACADIAN STREET,PROCEED INTO KALAFONG HOSPITAL ,DROP OFF ONLY,TURN RIGHT INTO MORWE STREET,TURN LEFT INTO KOMANE STREET,TURN RIGHT INTO RAMUSHU STREET,DROP OFF ONLY,TURN LEFT INTO SEKHU STREET,TURN RIGHT INTO RAMOKGOPA STREET,ENTER MPHALANE MAIN TAXI RANK.

7.1.1.4. ATTERIDGEVILLE MPHALANE MAIN TAXI RANK (Origin), LAUDIUM MAIN TAXI RANK (Destination) -GPTSHASTOA0203(1000JT1001QF00052576)FROM MPHALANE MAIN TAXI RANK,LOAD,TURN RIGHT INTO MAUNDE STREET,PROCEED STRAIGHT INTO ISCOR TAXI RANK DROP ONLY,ALONG THE ROUTE OF DROP OFF AND LOAD,TURN LEFT INTO KWAGA ROAD,TURN RIGHT INTO TRANSORANGE STREET,DROP OFF AND LOAD,TURN LEFT INTO KWAGA ROAD,TURN RIGHT INTO JEWEL STREET,TURN RIGHT INTO TANGERINE STREET,PROCEED STRAIGHT TO 9TH STREET,ENTER LAUDIUM MAIN TAXI RANK.

RETURN:

FROM LAUDIUM MAIN TAXI RANK,LOAD,TURN LEFT INTO JEWEL STREET,PROCEED AND TURN LEFT INTO KWAGA ROAD,TURN LEFT INTO ISCOR TAXI RANK DROP OFF AND LOAD,TURN RIGHT INTO MAUNDE STREET,DROP OFF ONLY,PROCEED AND DROP OFF INTO BRAZAVILLE,EXTENTION 6,DROP OFF ONLY,EXTERNTION 17, PHOMOLONG DROP OFF ONLY,JOIN MAUNDE STREET, ENTER MPHALANE MAIN TAXI RANK.

- 7.1.1.5. MPHALANE MAIN TAXI RANK (Origin), ISCOR MAIN TAXI RANK (Destination) -GPTSHASTOA0204(1000K01000K900052581)FROM MPHALANE MAIN TAXI RANK,TURN RIGHT INTO MAUNDE STREET,PROCEED STRAIGHT TURN LEFT INTO SEKHU STREET,TURN RIGHT INTO MORWE STREET,TURN LEFT INTO TLOU STREET,TURN RIGHT INTO R104,TURN LEFT INTO CITRON STREET,TURN LEFT INTO MAKHOSONKE STREET,TURN LEFT INTO RUTH FIRST,JOIN CITRON STREET,TURN LEFT INTO TLOU STREET,TURN RIGHT INTO MORWE STREET,TURN LEFT INTO SEKHU STREET,TURN LEFT INTO MAUNDE STREET,PROCEED STRAIGHT INTO ISCOR MAIN TAXI RANK, RETURN SAME ROUTE
- 7.1.1.6. ATTERIDGEVILLE MPHALANE MAIN TAXI RANK (Origin), SAUSVILLE STATION MAIN TAXI RANK (Destination) -GPTSHASTOA0205(1000JT1000K100052583)FROM ATTRIDGEVILLE MAIN TAXI RANK,LOAD,TURN LEFT INTO MAUNDE STREET,TURN RIGHT INTO MASUPA STREET,PROCEED STRAIGHT,PASS SAULSVILLE STATION,DROP OFF AND LOAD,TURN RIGHT INTO SEKHU STREET,DROP OFF AND LOAD,TURN RIGHT INTO MAUNDE STREET,ENTRE MPHALANE MAIN TAXI RANK.RETURN BACK USING THE SAME ROUTE
- 7.1.1.7. ATTERIDGEVILLE MPHALANE MAIN TAXI RANK (Origin), SAUSVILLE STATION MAIN TAXI RANK (Destination) -GPSHASTOA0205A1(1000JS1000K100052586)ALTERNATIVE:A1 FROM MPHALANE MAIN TAXI RANK ,LOAD,TURN LEFT INTO MAUNDE STREET,PROCEED STRAIGHT INTO PHOMOLONG SECTION,DROP OFF AND LOAD ,BRAZAVILLE, DROP OFF AND LOAD MABUNDA SECTION,DROP OFF AND LOAD,EXTENTION 17,DROP OFF AND LOAD,SUPERMAKET DROP OFF AND LOAD,TURN LEFT INTO

MOJAJI STREET, TURN LEFT INTO TLHAKOLE STREET, TURN RIGHT INTO CHAUKE STREET, PROCEED TURN LEFT INTO MASUPA STREET, PROCEED STRAIGHT INTO SAUSVILLE STATION.RETUN BACK SAME ROUTE. BACK TO MPHALANE MAIN TAXI RANK.

- 7.1.1.8. MPHALANE MAIN TAXI RANK (Origin), KALAFONG HOSPITAL TAXI RANK (Destination) -GPTSHASTOA0206(1000K01000K300052588)FROM MPHALANE MAIN TAXI RANK, ,TURN LEFT INTO MAUNDE STREET,TURN LEFT INTO KHOZA STREET,DROP OFF AND LOAD,PROCEED STRAIGHT TO TECHNICAL,DROP OFF AND LOAD,TURN RIGHT INTO KALAFONG MAIN TAXI RANK,RETURN BACK SAME ROUTE TO MPHALANE MAIN TAXI RANK
- 7.1.1.9. MPHALANE MAIN TAXI RANK (Origin), KALAFONG HOSPITAL TAXI RANK (Destination) -GPTSHASTOA0206A1(1000K01000K300052589)ALTERNATIVE A1: FROM MPHALANE MAIN TAXI RANK,LOAD,TURN RIGHT INTO MAUNDE STREET,DROP OFF AND LOAD,TURN LEFT INTO HLAHLA STREET,TURN RIGHT INTO MAREKA STREET,JOIN SEEISO STREET,DFROP OFF AND LOAD,TURN RIGHT INTO KALAFONG HOSPITAL,DROP OFF AND LOAD,RETURN BACK SAME ROUTE TO MPHALANE MAIN TAXI RANK
- 7.1.1.1 MPHALANE MAIN TAXI RANK (Origin), LAUDIUM MAIN TAXI RANK (Destination) -GPTSHASTOA0207(1000K01001QF00052590)FROM MPHALANE MAIN TAXI RANK,LOAD,TURN INTO RIGHT INTO MAUNDE STREET,DROP OFF AND LOAD,TURN RIGHT INTO KWAGA ROAD,TURN RIGHT INTO SCHURINEBERG STREET,ENTRE LADIUM MAIN TAXI RANK

RETURN:

FROM LAUDIUM MAIN TAXI RANK,LOAD,TURN RIGHT INTO SCHURINEBERG STREET,TURN LEFT INTO KWAGA ROAD,TURN LEFT INTO MAUNDE STREET,DROP OFF AND LOAD,PROCEED INTO EXTENTION 6,7,17,DROP OFF AND LOAD,RETURN BACK TO MPHALANE MAIN TAXI RANK.

- 7.1.1.1 MPHALANE MAIN TAXI RANK (Origin), ATTERIDGEVILLE STATION TAXI RANK (Destination) -GPTSHASTOA0208(1000K01000JT00052592)FROM MPHALANE MAIN TAXI RANK,TURN RIGHT INTO MAUNDE STREET,TURN RIGHT INTO HLAHLA STREER,PROCEED STRAIGHT TURN LEFT INTO LETSWALO STREET,TURN LEFT INTO MADIBA STREET,DROP OFF AND LOAD,TURN RIGHT INTO MAGOMBANE STREET,TURN LEFT INTO MAUNDE STREET,TURN RIGHT INTO HLAHLA STREET,PROCEED STRIAGHT INTO MORWE STREET,TURN RIGHT ENTER ATTRIDGEVILLE STATION,DROP OFF AND LOAD,RETURN BACK SAME ROUTE BACK TO MPHALANE MAIN TAXI RANK.
- 7.1.1.1 MPHALANE MAIN TAXI RANK (Origin), EXTENSION 6,7&17;RAZAVILLE;PHOMOLONG (Destination) -GPTSHASTOA0209(1000K01000GX00052593)FROM MPHALANE MAIN TAXI RANK,TURN LEFT INTO MAUNDE STREET,PROCEED,PASS PHOMOLONG SECTION,DROP OFF AND LOAD,BRAZAVILLE,SUPERMARKET DROP OFF AND LOAD,TURN LEFT INTO MASUPA STREET,TURN RIGHT INTO RAMOKGOPA STREET DROP OFF AND LOAD,TURN LEFT INTO KOMANE STREET,TURN RIGHT INTO MORWE STREET,RETURN BACK SAME ROUTE TO MPHALANE MAIN TAXI RANK.
- 7.1.1.1 MPHALANE MAIN TAXI RANK (Origin), PRETORIA RETAIL PARK MAIN TAXI RANK (Destination) -GPTSHASTOA0210(1000K01001MX00052594)FROM MPHALANE MAIN TAXI RANK,TURN LEFT INTO MASUPA STREET,TURN RIGHT INTO CHURCH STREET (R104),TURN LEFT INTO DF MALAN ROAD,TURN RIGHT INTO BOOM STREET,TURN LEFT INTO MARABASTARD MAIN TAXI RANK,DROP OFF ONLY,TURN RIGHT INTO ANDRIES STREET,TURN LEFT INTO VERMEULIN STREET,TURN LEFT INTO VANDER-WALT MAIN TAXI RANK.

RETURN:

FROM WANDER- WALT MAIN TAXI RANK,LOAD,TURN LEFT INTO PROED STREET,RIGHT INTO DF MALAN ROAD,OFF-RAMP INTO T.U.T,TURN LEFT INTO VAN-DEMBERG STREET,TURN RIGHT INTO STAATSARTILLERIE STREET,TURN LEFT INTO DUPLESSI STREET,TURN LEFT INTO ALBERTINO STREET,TURN RIGHT INTO MOKEL STREET,TURN LEFT INTO SECHARACHANG STREET,TURN RIGHT INTO N4,OFFRAMP INTO ARCADIAN STREET,TURN LEFT INTO LAUTUS STREET,PROCEED TO LAUTUAS EXTENTION,TURN RIGHT JOIN R104,TURN LEFT INTO MASUPA STREET,TURN RIGHT INTO MAUNDE STREET,JOIN R511,TURN LEFT INTO R512,TURN LEFT INTO R104, PROCEED INTO BROEDERSTROOM TAXI RANK,DROP OFF AND LOAD,PROCEED AND TURN RIGHT INTO MPHALANE MAIN TAXI RANK.

1) AOGPGP0127601 2) WINNIE NONTOKOZO DIGOMO 5 9004180052089	3) 15945 BOIKGANTSHO ST, MAMELODI EAST, TSHWANE, 0122 MAMELODI AMALGAMATED TAXI ASSOCIATION	
4) not available New OL 6)	5) 1 x 15 (Seating) Gazette Number: GPGTSHW914 (17 Jul 2019)	

- 7.1.) Proposed List of Routes
- 7.1.1.) Minibus taxi-type service
- 7.1.1.1. DENNEBOOM STATION MAIN TAXI RANK (Origin), PRETORIA BLOED STREET MAIN TAXI RANK (Destination) -GPTSHMATA1901(1001MY10010L00052037)FROM DENNEBOOM/MAMELODI EAST TAXI RANK, LOAD, TURN LEFT INTO TSAMAYA ROAD,PROCEED TO WATLOO ROAD, TURN RIGHT INTO OLD PRETORIA ROAD, PROCEED INTO CHURCH STREET, PROCEED AND TURN LEFT INTO PRINSLOO STREET,TURN RIGHT INTO PRETORIUS STREET, TURN RIGHT INTO VANDER WALT STREET, PROCEED AND TURN RIGHT INTO BLOED STREET TAXI RANK, OFFLOAD AND LOAD. OFFLOAD AND LOAD ALL THE WAY.

RETURN ROUTE:

FROM BLOED STREET MAIN TAXI RANK, LOAD, TURN RIGHT INTO PRINSLOO STREET, PROCEED AND TURN LEFT INTO VERMELEUN STREET, PROCEED INTO CHURCH STREET, PROCEED TO OLD PRETORIA ROAD, PROCEED AND TURN LEFT INTO WATLOO ROAD, TURN INTO ZASM STREET, TURN INTO MASAKHANE ROAD, PROCEED AND ENTER DENNEBOOM/ MAMELODI EAST TAXI RANK, OFFLOAD AND LOAD ALL THE WAY.

7.1.1.2. DENNEBOOM\MAMELODI MAIN TAXI RANK (Origin), PRETORIA CBD (Destination) -

GPTSHMATA1901A1(1001MY1001OL00052038)ALTERNATIVE 1. FROM DENNEBOOM STATION MAIN TAXI RANK, PROCEED AND JOIN PRETORIUS STREET, COLBAYN, PROCEED AND TURN LEFT INTO HEMILTON ROAD, TURN RIGHT IN EASLYN STREET, PROCEED TO SUNNYSIDE, JOIN SKINNER STREET, TURN RIGHT VAN DER WALT STRET, PROCEED INTO BLOED STREET, PROCEED TO BLOED STREET MAIN TAXI RANK, OFFLOAD ONLY,

RETURN ROUTE:

FROM BLOED STREET MAIN TAXI RANK, TURN RIGHT INTO BOOM STREET, TURN RIGHT INTO PRINSLOO STREET, LOAD, PROCEED AND TURN LEFT INTO SCHOEMAN STREET, PROCEED STRAIGHT INTO N4 EAST, TURN LEFT INTO WATERMEYER STREET, PROCEED STRAIGHT INTO WATLOO ROAD, PROCEED AND TURN LEFT INTO ZASM STREET, PROCEED AND TURN RIGHT INTO MASAKHANE STREET, PROCEED AND ENTER DENNEBOOM STATION MAIN TAXI RANK. OFFLOAD AND LOAD.

7.1.1.3. DENNEBOOM STATION MAIN TAXI RANK (Origin), BOSMAN STATION TAXI RANK (Destination) -GPTSHMATA1902(1001MY1001K100052041)FROM DENNEBOOM STATION MAIN TAXI RANK, LOAD, PROCEED STRAIGHT INTO MASAKHANE ROAD, PROCEED STRAIGHT INTO WATLOO ROAD, PROCEED STRAIGHT INTO WATERMEYER ROAD, PROCEED AND TURN RIGHT INTO N4 WEST, PROCEED STRAIGHT INTO PRETORIUS STREET, PROCEED AND TURN LEFT INTO GORDON ROAD, LOAD AND OFFLOAD, PROCEED AND TURN RIGHT INTO DUNCAN STREET, OFFLOAD ONLY, PROCEED AND TURN RIGHT INTO LYNWOOD ROAD, LOAD AND OFFLOAD, PROCEED AND TURN RIGHT INTO PARK STREET, OFFLOAD, PROCEED AND PASS LOFTUS STADIUM, PROCEED AND TURN LEFT INTO ANDRIES STREET OFFLOAD PROCEED AND TURN RIGHT INTO BOSMAN STATION MAIN TAXI RANK, LOAD AND OFFLOAD.

RETURN USING SAME ROUTE:

7.1.1.4. DENNEBOOM/MAMELODI EAST TAXI RANK (Origin), MARABASTAD VIA GEZINA/SOUTPAN/CHAMBELIN (Destination) - GPTSHMATA1903(1001MY1001IF00052042)(A) FROM DENNEBOOM TAXI RANK, LOAD, TURN LEFT INTO TSAMAYA ROAD, PROCEED TO STORMVEOL ROAD, PROCEED TO MICHAEL BRINK STREET, TURN LEFT INTO D.F. MALAN, TURN RIGHT INTO H.F VERWOED DRIVE, PROCEED AND TURN RIGHT INTO DR SALVAGE ROAD, PROCEED TURN LEFT INTO BLOED STREET, PROCEED TURN RIGHT INTO JERUSALEM STREET, PROCEED AND ENTER JERUSALEM TAXI RANK, OFFLOAD AND LOAD ALL THE WAY.

RETURN ROUTE:

FROM JERUSALEM TAXI RANK, LOAD, PROCEED TO BOOM STREET, PROCEED AND TURN LEFT INTO DR SALVAGE STREET, PROCEED AND TURN LEFT INTO VOORTREKKER ROAD, PROCEED TURN RIGHT INTO FREDERIKA STREET, PROCEED AND STURN RIGHT INTO FRATES STREET, PROCED AND TURN LEFT INTO MICHAEL BRIK, PROCEED TO STORMVOEL ROAD, PROCEED AND TURN RIGHT INTO MASAKHANE ROAD, PROCEED AND TURN RIGHT INTO ZASM STREET, TURN RIGHT INTO MASAKHANE STREET, PROCEED AND ENTER DENNEBOOM TAXI RANK, OFFLOAD AND LOAD ALL THE WAY.

7.1.1.5. DENNEBOOM/MAMELODI EAST TAXI RANK (Origin), MARABASTAD VIA GEZINA/SOUTPAN/CHAMBELIN (Destination) - GPTSHMATA1903A1(1001MY1001IF00052044)FROM DENNEBOOM TAXI RANK, LOAD, TURN LEFT INTO TSAMAYA ROAD, PROCEED TO STORMVOEL, PROCEED AND TURN LEFT INTO SOUTPAN ROAD, PROCEED TO BLOED STREET, OFFLOAD ONLY, TURN RIGHT INTO JERUSALEM STREET, PROCEED AND ENTER JERUSALEM TAXI RANK, OFFLOAD AND LOAD ALL THE WAY.

RETURN ROUTE:

FROM JERUSALEM TAXI RANK, LOAD, TURN RIGHT INTO BOOM STREET, PROCEED TO DR SALVAGE, PROCEED TO SOUTPAN ROAD, PROCEED AND TURN LEFT INTO SOUTPAN, PROCEED INTO MICHAEL BRINK, PROCEED TO STORMVOEL, PROCEED TO MASAKHANE ROAD, PROCEED AND TURN RIGHT INTO ZASM

STREET, TURN RIGHT INTO MASAKHANE STREET, PROCEED AND ENTER DENNEBOOM TAXI RANK, OFFLOAD AND LOAD ALL THE WAY.

7.1.1.6. DENNEBOOM/MAMELODI EAST TAXI RANK (Origin), MARABASTAD VIA GEZINA/SOUTPAN/CHAMBELIN (Destination) - GPTSHMATA1903A2(1001MY1001IF00052045)FROM DENNEBOOM TAXI RANK, TURN RIGHT INTO TSAMAYA ROAD, PROCEED TO STORMVOEL ROAD,PROCEED TO MICHAEL BRINK, TURN LEFT INTO CHAMBERLIAN ROAD, PROCEED TURN RIGHT INTO SOUTPAN ROAD,PROCEED TO BLOED STREET, OFFLOAD ONLY, TURN RIGHT INTO JERUSALEM STREET, PROCEED AND ENTER JERUSALEM TAXI RANK, OFFLOAD AND LOAD ALL THE WAY.

RETURN ROUTE:

FROM JERUSALEM TAXI RANK, LOAD, TURN RIGHT INTO BOOM STREET, PROCEED TO DR SALVAGE, PROCEED TO SOUTPAN ROAD, PROCEED AND TURN LEFT INTO SOUTPAN, PROCEED TO STORMVOEL, PROCEED TO MASAKHANE ROAD, PROCEED AND TURN RIGHT INTO ZASM STREET, TURN RIGHT INTO MASAKHANE STREET, PROCEED AND ENTER DENNEBOOM TAXI RANK, OFFLOAD AND LOAD ALL THE WAY

7.1.1.7. DENNEBOOM/MAMELODI EAST TAXI RANK (Origin), MARABASTAD VIA GEZINA/SOUTPAN/CHAMBELIN (Destination) - GPTSHMATA1903A3(1001MY1001IF00052051)FROM MAMELODI EAST TAXI RANK, LOAD, TURN LEFT INTO TSAMAYA ROAD, TURN RIGHT INTO CROSS ROAD, PROCEED INTO LEDWABA STREET, PROCEED INTO SIBANDA STREET, TURN RIGHT INTO TSAMAYA ROAD, PASS DENNEBOOM TAXI RANK, PROCEED TO STORMVEOL ROAD, PROCEED TO MICHAEL BRINK STREET, TURN LEFT INTO D.F. MALAN, TURN RIGHT INTO H.F VERWOED DRIVE, PROCEED AND TURN RIGHT INTO DR SALVAGE ROAD, PROCEED TURN LEFT INTO BLOED STREET, PROCEED TURN RIGHT INTO JERUSALEM STREET, PROCEED AND ENTER JERUSALEM TAXI RANK, OFFLOAD AND LOAD ALL THE WAY.

RETURN ROUTE:

FROM JERUSALEM TAXI RANK, LOAD, PROCEED TO BOOM STREET, PROCEED AND TURN LEFT INTO DR SALVAGE STREET, PROCEED AND TURN LEFT INTO VOORTREKKER ROAD, PROCEED TURN RIGHT INTO FREDERIKA STREET, PROCEED AND TURN RIGHT INTO FRATES STREET, PROCEED AND TURN LEFT INTO MICHAEL BRINK, PROCEED TO STORMVOEL ROAD, PROCEED AND TURN RIGHT INTO MASAKHANE ROAD, PROCEED INTO TSAMAYA ROAD, TURN LEFT INTO SIBANDA STREET, TURN RIGHT INTO LEDWABA STREET, PROCEED INTO CROSS ROAD, PROCEED AND TURN LEFT INTO TSAMAYA ROAD, PROCEED AND ENTER MAMELODI EAST TAXI RANK, OFFLOAD AND ALL THE WAY.

7.1.1.8. DENNEBOOM/MAMELODI EAST TAXI RANK (Origin), MARABASTAD VIA GEZINA/SOUTPAN/CHAMBELIN (Destination) - GPTSHMATA1903A4(1001MY1001IF00052052)FROM MAMELODI EAST TAXI RANK, LOAD, TURN LEFT INTO TSAMAYA ROAD, TURN RIGHT INTO CROSS ROAD, PROCEED INTO LEDWABA STREET, PROCEED INTO SIBANDA STREET, TURN RIGHT INTO TSAMAYA ROAD, PASS DENNEBOOM TAXI RANK, PROCEED TO STORMVEOL ROAD, TURN LEFT INTO SOUTPAN ROAD, PROCEED TO DR SALVAGE ROAD, PROCEED STRAIGHT INTO BLOED STREET, OFFLOAD AND LOAD, PROCEED AND TURN RIGHT INTO JERUSALEM STREET, PROCEED AND ENTER MARABASTAD MAIN TAXI RANK, OFFLOAD AND LOAD.

RETURN USING SAME ROUTE

7.1.1.9. NELLMAPIUS TAXI RANK (Origin), MARABASTAD\JERUSELEM TAXI RANK (Destination) -GPTSHMATA1904(1000PO1001IF00052069)FROM NELLMAPIUS TOWNSHIP MAIN TAXI RANK, LOAD, PROCEED TO ALWYN STREET, TURN RIGHT INTO OLD PRETORIA STREET,TURN RIGHT INTO HANS STRYDOM, TURN RIGHT INTO N4 WEST,PROCEED TO PRETORIUS STREET, PROCEED AND TURN RIGHT INTO BOSMAN STREET,PROCEED TURN LEFT INTO BLOEDSTREET, PROCEED TURN RIGHT INTO JERUSALEM STREET, PROCEED AND ENTER JERUSALEM TAXI RANK, OFFLOAD AND LOAD.

RETURN ROUTE:

FROM JERUSALEM TAXI RANK, LOAD, PROCEED TO BOOM STREET, PROCEED AND TURN RIGHTY INTO ANDRIES STREET, PROCEED AND TUR NLEFT INTO SCHOEMAN STREET, PROCEED TO N2 EAST, PROCEED, TURN HANS STRYDOM STREET, PROCEED AN D TURN LEFT INTO OLD PRETORIA ROAD, PROCEED AND TURN ALWYN STREET, PROCEED AND ENTER NELLMAPIUS TOWN, OFFLAOD AND LOAD ALL THE WAY.

7.1.1.1 NELLMAPIUS MAIN TAXI RANK (Origin), PRINSLOO TEMPORARY ALLOCATED TAXI RANK (Destination) -GPTSHMATA1905(1000PN1000LT00052070)FROM NELLMAPIUS MAIN TAXI RANK, LOAD, PROCEED TO ALWYN STREET, TURN RIGHT INTO OLD PRETORIA ROAD, PROCEED TO CHURCH STREET, PROCEED AND TUR NLEFT IJNTO PRINSLOO STREET, TURN RIGHT INTO PRETORIA STREET, PROCEED AND TURN RIGHT INTO VANDERWALT STREET, PROCEED TO BLOED TAXI RANK, OFFLOAD, PROCEED AND TURN RIGHT INTO BOOM STREET, PROCEED INTO PRINSLOO STREET, AND ENTER PRINSLOO STREET TEMPORARY RANK, OFFLOAD AND LOAD ALL THE WAY.

RETURN ROUTE:

FROM PRINSLOO STREET TEMPORARY TAXI RANK, LOAD, PROCEED AND TURN LEFT INTO CHURCH STREET, PROCEED TO OLD PRETORIA ROAD, PROCEED AND TURN LEFT INTO ALWYN STREET, AND ENTER NELLMAPIUS TAXI RANK, OFFLOAD AND LOAD ALL THE WAY.

7.1.1.1 NELLMAPIUS MAIN TAXI RANK (Origin), BOSMAN STATION TAXI RANK (Destination) -GPTSHMATA1906(1000PN10012J00052071)FROM NELLMAPIUS TAXI RANK, LOAD, PROCEED TO ALWYN STREET, TURN LEFT INTO LESEDI STREET, PROCEED TO OLD PRETORIA ROAD, TURN LEFT INTO SIMON VERMOTEN, PROCEED AND TURN RIGHT INTO N4, PROCEED TO PRETORIUS STREET, TURN LEFT INTO PAUL KRUGER STREET,TURN RIGHT INTO SCHIDING STREET,PROCEED TO BOSMAN STATION, OFFLOAD,

RETURN BY TURNING RIGHT INTO JACOB MAREE STREET, TURN RIGHT INTO SCHOEMAN STREET, BACK INTO N4 EAST, PROCEED TURN LEFT INTO SIMON VERMOTEN, PROCEED AND TURN RIGHT INTO OLD PRETORIA ROAD, PROCEED AND ENTER NELLMAPIUS TAXI RANK, OFFLOAD AND LOAD ALL THE WAY.

7.1.1.1 NELLMAPIUS MAIN TAXI RANK (Origin), PRETORIA BLOED STREET MAIN TAXI RANK (Destination) -GPTSHMATA1907(1000PN1001OL00052072)FROM NELLMIPIUS TAXI RANK, LOAD, PROCEED INTO ALWYN STREET, TURN RIGHT INTO OLD PRETORIA ROAD, PROCEED AND TURN LEFT INTO WATERMEYER ROAD, PROCEED AND TURN RIGHT INTO N4 WEST, PROCEED TO PRETORIA STREET, PROCEED AND TURN RIGHT INTO BEATRICE STREET, PROCEEDAND TURN LEFT INTO DR SALVAGE ROAD, PROCEED TO BLOED STREET, OFFLOAD AND LOAD ALL THE WAY.

RETURN ROUTE:

FROM BLOED STREET, LOAD, TURN RIGHT INTO BOOM STREET, PROCEED AND TURN RIGHT INTO PRINSLOO STREET, PROCEED AND TURN RIGHT INOT PRINSLOO STREET, PROCEED AND TURN LEFT INTO WATERMEYER ROAD, PROCEED AND TURN RIGHT INTO PRETORIA ROAD, PROCEED AND TURN LEFT INTO ALWYN STREET, PROCEED AND ENTER NELLMAPIUS TAXI RANK, OFFLOAD AND LOAD ALL THE WAY.

7.1.1.1 NELLMAPIUS MAIN TAXI RANK (Origin), PRETORIA BLOED STREET MAIN TAXI RANK (Destination) -GPTSHMATA1907A1(1000PN10010L00052073)FROM NELLMIPIUS TAXI RANK, LOAD, PROCEED ALWYN STREET, TURN RIGHT INTO OLD PRETORIA ROAD, PROCEED TRURN RIGHT INTO SILVERTON OAKLAND ROAD, PROCEED TO STORMVOEL ROAD, PROCEED TO MICHAEL BRINK ROAD, PROCEED AND TURN LEFT INTO H.F. VERWOED DRIVE, PROCEED AND TURN RIGHT INTO DOCTOR SAVAGE ROAD, PROCEDD TO BLOED STREET RANK OFFLOAD AND LOAD ALL THE WAY.

RETURN ROUTE:

FROM BLOED STREET TAXI RANK, TURN RIGHT INTO BOOM STREET, PROCEED TO DR SALVAGE ROAD, TURN LEFT INOT VOORTREKKER ROAD, PROCEED TURN RIGHT INTO FREDERIKA STREET, PROCEED AND TURN RIGHT INTO FRATES DRIVE, TURN LEFT INTO MICHAEL BRINK STREET, PROCEED TO STORMVOEL ROAD, PROCEED AND TURN RIGHT INTO SILVERTON AUCKLAND ROAD, PROCEED AND TURN RIGHT INTO PRETORIA ROAD, PROCEED AND TURN LEFT INTO ALWYN ROAD, PROCEED AND ENTER NELLMAPIUS TAXI RANK, OFFLOAD AND LOAD ALL THE WAY.

7.1.1.1 DENNEBOOM STATION MAIN TAXI RANK (Origin), BUFFERZONE/IKAGENG/PHOMOLONG/MAMELODI EXTENSION 6 TEMPORARY ALLOCATED TAXI RANK (Destination) -GPTSHMATA1908(1001MY1000GX00052074)FROM DENNEBOOM STATION MAIN TAXI RANK, LOAD, TURN RIGHT INTO TSAMAYA ROAD PROCEED INTO SERAPENG STREET, PASS MAMELODI DAY HOSPITAL PROCEED ,TURN LEFT INTO MOTIMALENYORA STREET, DROP OFF AND LOAD,PROCEED AND TURN RIGHT INTO POLOMETSI STREET, DROP OFF AND LOAD,TURN RIGHT INTO MOLOKOLOKO STREET DROP OFF AND LOAD ,PROCEED TURN RIGHT INTO HINTER LAND DRIVE,PROCEED AND PASS HANS STRYDOM ROAD, DROP OFF AND LOAD,PROCEED AND CHANGE INTO MOHWELERENG STREET PROCEED UP TO HANS STRYDOM ROAD DROP OFF AND LOAD.

RETURN BACK USING THE SAME ROUTES LOAD.

7.1.1.1 DENNEBOOM STATION MAIN TAXI RANK (Origin), SHELL GARAGE\PHOMOLONG\EXT 6 TEMPORARY ALLOCATED TAXI RANK (Destination) - GPTSHMATA1909(1001MY1000GX00052075)FROM DENNEBOOM STATION MAIN TAXI RANK, LOAD, TURN RIGHT INTO TSAMAYA ROAD PROCEED AND TURN RIGHT INTO HINTER LAND DRIVE PROCEED AND PASS HANS STRYDOM ROAD, DROP OFF AND LOAD,PROCEED AND CHANGE INTO MOHWELERENG STREET PROCEED UP TO HANS STRYDOM ROAD DROP OFF AND LOAD.

RETURN1:

FROM MAHWELERENG TURN LEFT INTO HANS STRYDOM ROAD, PROCEED TURN RIGHT INTO HINTER LAND DRIVE, PROCEED TURN LEFT INTO TSAMAYA ROAD PROCEED TURN LEFT INTO DENNEBOOM MAIN TAXI

RANK, DROP OFF AND LOAD.

- 7.1.1.1 DENNEBOOM STATION MAIN TAXI RANK (Origin), LION BRIDGE\MOTIMALENYORA\EXT 4 TEMPORARY ALLOCATED TAXI RANK (Destination) - GPTSHMATA1910(1001MY1001MY00052076)FROM DENNEBOOM STATION MAIN TAXI RANK .TURN RIGHT INTO TSAMAYA ROAD PROCEED AND TURN RIGHT INTO PHIRI STREET PROCEED TURN LEFT INTO HINTER LAND DRIVE PROCEED AND TURN LEFT INTO BROADWAY DRIVE ,PROCEED AND JOIN PHATUDI STREET,PROCEED TURN LEFT INTO TSAMAYA ROAD ,PROCEED NAD TURN LEFT INTO THE DENNEBOOM MAIN TAXI RANK.DROP OFF AND LOAD.
- 7.1.1.1 DENNEBOOM STATION MAIN TAXI RANK (Origin), PHASE 5\RDP\LUSAKA\EXT1\EXT 5 TEMPORARY ALLOACTED TAXI RANK (Destination) - GPTSHMATA1911(1001MY1205RN00052079)FROM DENNEBOOM STATION MAIN TAXI RANK .TURN RIGHT INTO TSAMAYA ROAD PROCEED AND TURN RIGHT INTO SHILOBANE STREET DROP OFF AND LOAD,PROCEED TURN LEFT INTO HANS STRYDOM ROAD,PROCEED AND TURN RIGHT INTO HECTOR PIETERSON DRIVE DROP OFF AND LOAD.

RETURN BACK USING THE SAME ROUTES.

- 7.1.1.1 DENNEBOOM STATION MAIN TAXI RANK (Origin), MAHUBE\EXT10\EXT17 TEMPORARY ALLOCATED TAXI RANK (Destination) - GPTSHMATA1912(1001MY1000NP00052081)FROM DENNEBOOM STATION MAIN TAXI RANK .TURN RIGHT INTO TSAMAYA ROAD PROCEED AND TURN RIGHT INTO MALULEKE STREET, JOIN HANS STRYDOM,TURN LEFT IN TSAMAYA ROAD PROCEED AND TURN LEFT INTO DENNEBOOM STATION MAIN TAXI RANK.
- 7.1.1.1 DENNEBOOM STATION MAIN TAXI RANK (Origin), SANDS\MASEKO TEMPORARY ALLOCATED TAXI RANK (Destination) - GPTSHMATA1913(1001MY138EEQ00052086)FROM DENNEBOOM STATION MAIN TAXI RANK .TURN RIGHT INTO TSAMAYA ROAD PROCEED AND TURN LEFT INTO DR REBEIRO DRIVE, TURN RIGHT INTO SHABANGU STREET, AND PROCEED PASS MASEKO SHOPPING CENTRE, PROCEED AND JOIN TSOMO STREET, TURN LEFT INTO SIBANDA STREET, DROP OFF AND LOAD PROCEED TO WATERKLOOF STREET.THEN JOIN TSAMAYA ROAD, DROP OFF AND LOAD, THE PROCEED TO DENNEBOOM STATION MAIN TAXI RANK,

RETURN BACK USING THE SAME ROUTES.

7.1.1.2 DENNEBOOM STATION MAIN TAXI RANK (Origin), SANDS\KUBONE TEMPORARY ALLOCATED TAXI RANK (Destination) - GPTSHMATA1914(1001MY138AP600052094)FROM DENNEBOOM STATION MAIN TAXI RANK .TURN LEFT INTO TSAMAYA ROAD ,TURN RIGHT INTO MAKHUBELA STREET,DROP OFF AND LOAD ,JOIN KUBONE STREET,PROCEED INTO H.M PITJE STREET,TURN LEFT INTO TSOMO STREET DROP OFF AND LOAD,PROCEED TO BALEBOGENG CENTRE,DROP OFF AND LOAD.

RETURN BACK USING THE SAME ROUTES.

7.1.1.2 DENNEBOOM STATION MAIN TAXI RANK (Origin), NEW ROAD\B3 TEMPORARY ALLOCATED TAXI RANK (Destination) - GPTSHMATA1915(1001MY13743Y00052095)FROM DENNEBOOM STATION MAIN TAXI RANK LOAD, TURN LEFT INTO TSAMAYA ROAD ,TURN RIGHT INTO MAKHUBELA STREET, DROP OFF AND LOAD,TURN LEFT INTO SHABANGU STREET, DROP OFF AND LOAD, TURN RIGHT INTO SIBANDA STREET, DROP OFF AND LOAD, PROCEED AND TURN RIGHT INTO MASEHLE STREET, DROP OFF AND LOAD, TURN RIGHT INTO KUBONE STREET, DROP OFF AND LOAD,

RETURN

FROM KUBONE STREET, PROCEED INTO MAKHUBELA STREET, DROP OFF AND LOAD, PROCEED AND TURN LEFT INTO TSAMAYA ROAD, DROP OFF AND LOAD, TURN RIGHT INTO DENNEBOOM STATION MAIN TAXI RANK.DROP OFF AND LOAD.

7.1.1.2 DENNEBOOM/MAMELODI EAST TAXI RANK (Origin), WATERKLOOF VIA HYPERAMA (INFORMALTAXI RANK) (Destination) - GPTSHMATA1917(1001MY1205O400052097)FROM DENNEBOOM/MAMELODI EAST TAXI RANK LOAD, PROCEED INTO MASAKHANE ROAD, DROP OFF AND LOAD PROCEED AND JOIN WATLOO ROAD, DROP OFF AND LOAD, PROCEED AND JOIN WATER MEYER STREET, DROP OFF AND LOAD, TURN LEFT INTO GLENWOOD ROAD, DROP OFF AND LOAD PROCEED AND TURN RIGHT INTO INGERSOL ROAD DROP OFF AND LOAD, PROCEED AND JOIN LOIS AVENUE DROP OFF AND LOAD, PROCEED STRAIGHT AND TURN RIGHT INTO HYPERAMA SHOPPING CENTRE DROP OFF AND LOAD.

RETURN BACK THE SAME ROUTE TO DENNEBOOM/ MAMELODI EAST TAXI RANK DROP OFF AND LOAD.

7.1.1.2 DENNEBOOM/MAMELODI EAST TAXI RANK (Origin), WATERKLOOF VIA LYNWOOD ROAD (BROOKLYN SHOPPING CENTRE) (Destination) - GPTSHMATA1918(1001MY1205O400052098)FROM DENNEBOOM/MAMELODI EAST TAXI RANK LOAD, PROCEED INTO MASAKHANE ROAD, PROCEED AND JOIN WATLOO ROAD, PROCEED AND JOIN WATER MEYER ROAD DROP OFF AND LOAD, PROCEED AND JOIN LYNBURG STREET DROP OFF AND LOAD. PROCEED AND TURN LEFT INTO GLENWOOD ROAD DROP OFF AND LOAD. TURN RIGHT INTO LYNWOOD ROAD DROP OFF AND LOAD, PROCEED STRAIGHT AND TURN LEFT INTO DUNCAN ROAD DROP OFF AND LOAD, TURN LEFT INTO CROWN STREET DROP OFF AND LOAD, PROCEED AND TURN RIGHT INTO BROOKLYN SHOPPING CENTRE DROP OFF AND LOAD.

RETURN BACK THE SAME ROUTE, DROP OFF AND LOAD.

7.1.1.2 DENNEBOOM/MAMELODI EAST TAXI RANK (Origin), ERASMUS KLOOF TAXI RANK (Destination) -GPTSHMATA1919(1001MY10011Q00052099)FROM DENNEBOOM/MAMELODI EAST TAXI RANK LOAD, PROCEED INTO MASAKHANE ROAD, TURN LEFT INTO SIMON VER MOOTEN ROAD DROP OFF AND LOAD, PROCEED STRAIGHT AND TURN LEFT INTO LYNWOOD ROAD DROP OFF AND LOAD, TURN RIGHT INTO HANS STRYDOM ROAD DROP OFF AND LOAD. PROCEED AND TURN LEFT INTO DELFY STREET DROP OFF AND LOAD. PROCEED AND TURN RIGHT INTO RUBEN STEIN ROAD DROP OFF AND LOAD, PROCEED STRAIGHT INTO ERASMUS KLOOF TAXI RANK DROP OFF AND LOAD.

RETURN BACK THE SAME ROUTE, AND DROPPING OFF AND LOAD.

7.1.1.2 DENNEBOOM/MAMELODI EAST TAXI RANK (Origin), SILVERLAKE TEMORARY ALLOCATED TAXI RANK (Destination) - GPTSHMATA1920(1001MY1000MM00052112)FROM DENNEBOOM/MAMELODI EAST TAXI RANK LOAD, PROCEED AND JOIN MASAKHANE ROAD, PROCEED AND JOIN SIMON VER MOOTEN ROAD DROP OFF AND LOAD, PROCEED AND TURN LEFT INTO LYNWOOD ROAD DROP OFF AND LOAD, PROCEED AND PASS HANSDRIJDOM ROAD, PROCEED STRAIGHT INTO SILVERLAKE TEMPORARY ALLOCATED TAXI RANK DROP OFF AND LOAD.

RFTURN

FROM SILVERLAKE TEMPORARY ALLOCATED TAXI RANK LOAD, PROCEED AND JOIN LYNWOOD ROAD. PROCEED STRAIGHT AND TURN RIGHT INTO SIMON VER MOOTEN ROAD DROP OFF AND LOAD. PROCEED AND JOIN ZASAM STREET DROP OFF AND LOAD, PROCEED AND TURN RIGHT INTO MASAKHANE ROAD, PROCEED INTO DENNEBOOM/MAMELODI EAST TAXI RANK.

7.1.1.2 DENNEBOOM/MAMELODI EAST TAXI RANK (Origin), SILVERLAKE TEMORARY ALLOCATED TAXI RANK (Destination) - GPTSHMATA1920A1(1001MY1000MM00052113)FROM DENNEBOOM/MAMELODI EAST TAXI RANK LOAD, PROCEED INTO MASAKHANE ROAD, PROCEED AND JOIN SIMON VER MOOTEN ROAD DROP OFF AND LOAD, PROCEED AND TURN LEFT INTO OLD PRETORIA ROAD DROP OFF AND LOAD, PROCEED AND TURN RIGHT INTO LIBERTAS ROAD DROP OFF AND LOAD, PROCEED AND TURN LEFT INTO STELLENBERG ROAD DROP OFF AND LOAD, PROCEED AND PASS HANSDRIJDOM ROAD, PROCEED INTO TRADE CENTRE DROP OFF AND LOAD

RETURN BACK THE SAME ROUTE, DROP OFF AND LOAD.

7.1.1.2 DENNEBOOM/MAMELODI EAST TAXI RANK (Origin), CONSTANTIA PARK TEMPORARY ALLOCATED TAXI RANK (Destination) - GPTSHMATA1921(1001MY1205OE00052114)FROM DENNEBOOM/MAMELODI EAST TAXI RANK LOAD, PROCEED AND JOIN MASAKHANE ROAD, PROCEED AND JOIN SIMON VER MOOTEN ROAD DROP OFF AND LOAD, PROCEED AND TURN RIGHT INTO LYNWOOD ROAD DROP OFF AND LOAD, PROCEED AND TURN LEFT INTO GENERAL LOUIS BOTHA AVENUE DROP OFF AND LOAD. PROCEED STRAIGHT AND TURN LEFT INTO ATTER BURY ROAD DROP OFF AND LOAD, PROCEED TURN RIGHT INTO WINDSOR DRIVE DROP OFF AND LOAD, PROCEED AND TURN RIGHT INTO JAQUELINE STREET DROP OFF AND LOAD, PROCEED TURN LEFT INTO SERENE STREET DROP OFF AND LOAD, PROCEED AND TURN LEFT INTO ISIE SMUTS STREET DROP OFF AND LOAD. PROCEED AND TURN LEFT INTO DUVERNOY STREET DROP OFF AND LOAD, PROCEED STRAIGHT INTO CONSTANTIA PARK TEMPORARY ALLOCATED TAXI RANK DROP OFF AND LOAD.

RETURN BACK THE SAME ROUTE, DROP OFF AND LOAD.

7.1.1.2 DENNEBOOM/MAMELODI EAST TAXI RANK (Origin), ELARDUSPARK VIA MORELETA PARK TEMPORARY ALLOCATED TAXI RANK (Destination) - GPTSHMATA1922(1001MY1205MT00052115)FROM DENNEBOOM/MAMELODI EAST TAXI RANK LOAD, PROCEED AND JOIN MASAKHANE ROAD, PROCEED AND JOIN WATLOO ROAD, PROCEED AND JOIN WATER MEYER STREET DROP OFF AND LOAD, PROCEED AND TURN RIGHT INTO CUSSONIA STREET DROP OFF AND LOAD, PROCEED AND TURN LEFT INTO MEIRING NAUDE STREET DROP OFF AND LOAD, PROCEED AND CROSS LYNWOOD ROAD, PROCEED STRAIGHT INTO 172

N1 SOUTH, PROCEED STRIAGHT AND TURN LEFT INTO DELMAS OFF RAMP, TURN RIGHT INTO ELARDUS PARK SHOPPING CENTRE DROP OFF AND LOAD.

RETURN BACK THE SAME ROUTE, DROP OFF AND LOAD.

7.1.1.2 DENNEBOOM/MAMELODI EAST TAXI RANK (Origin), WOODLOANDS/MORELETA EAST TEMPORARY ALLOCATED TAXI RANK (Destination) - GPTSHMATA1923(1001MY1205MW00052116)FROM DENNEBOOM/MAMELODI EAST TAXI RANK LOAD, PROCEED AND JOIN MASAKHANE ROAD, TURN LEFT INTO SIMON VER MOOTEN ROAD DROP OFF AND LOAD, PROCEED AND TURN LEFT INTO OLD PRETORIA ROAD DROP OFF AND LOAD, PROCEED TURN RIGHT INTO LIBERTAS ROAD DROP OFF AND LOAD, PROCEED TURN LEFT INTO STELLENBERG AVENUE DROP OFF AND LOAD, PROCEED AND TURN RIGHT INTO HANS STRYDOM ROAD DROP OFF AND LOAD, PROCEED AND TURN LEFT INTO OLYMPUS DRIVE DROP OFF AND LOAD, PROCEED AND JOIN DEVILLE BOIS MARVIL DRIVE DROP OFF AND LOAD, PROCEED AND PASS WOOD LANDS BOULEVARD AND GOLF COURT DROP OFF AND LOAD, PROCEED STRAIGHT UPTO OLIVEWOOD CENTRE DROP OFF AND LOAD, PROCEED STRAIGHT UPTO ELARDUS PARK SHOPPING CENTRE DROP OFF AND LOAD.

RETURN BACK THE SAME ROUTE, DROP OFF AND LOAD.

7.1.1.3 DENNEBOOM/MAMELODI EAST TAXI RANK (Origin), ONBEKEND/WELBEKEND TEMPORARY ALLOCATED TAXI RANK (Destination) - GPTSHMATA1924(1001MY1205UD00052118)FROM DENNEBOOM/MAMELODI EAST TAXI RANK LOAD, PROCEED AND JOIN MASAKHANE ROAD, PROCEED AND JOIN SIMON VER MOOTEN ROAD DROP OFF AND LOAD, PROCEED AND TURN LEFT INTO LYWOOD ROAD DROP OFF AND LOAD, PROCEED AND TURN RIGHT INTO HANS STRYDOM ROAD DROP OFF AND LOAD, PROCEED AND TURN LEFT INTO GARSFONTEIN ROAD DROP OFF AND LOAD, PROCEED AND PASS PRETORIA EAST HOSPITAL DROP OFF AND LOAD, PASS WOODLANDS BOULEVARD, MOOIKLOOF, RIETFONTIEN, GROOTFONTEIN, TIERPOORT, PROCEED AND TURN LEFT INTO R25 TO BRONKHORSPRUIT, PROCEED AND TURN LEFT INTO M6(LYNWOOD ROAD) DROP OFF AND LOAD.

RETURN BACK THE SAME ROUTE, DROP OFF AND LOAD.

7.1.1.3 DENNEBOOM/MAMELODI EAST TAXI RANK (Origin), BROOKLYN TAXI RANK (Destination) -GPTSHMATA1925(1001MY1000L300052119)FROM DENNEBOOM/MAMELODI EAST TAXI RANK LOAD, PROCEED AND JOIN MASAKHANE ROAD, PROCEED AND JOIN SIMON VER MOOTEN ROAD DROP OFF AND LOAD, PROCEED AND TURN RIGHT INTO N4, TO PRETORIA, PROCEED AND TURN LEFT INTO GORDON ROAD DROP OFF AND LOAD, PROCEED AND JOIN DUNCAN ROAD DROP OFF AND LOAD, PROCEED UPTO BROOKLYN SHOPPING CENTRE TAXI RANK DROP OFF AND LOAD.

RETURN ROUTE:

FROM BROOKLYN SHOPPING CENTRE TAXI RANK LOAD, PROCEED INTO DUNCAN STREET, PROCEED AND TURN RIGHT INTO LYNWOOD ROAD DROP OFF AND LOAD, PROCEED AND TURN LEFT INTO LYNBURN ROAD DROP OFF AND LOAD, PROCEED TURN RIGHT INTO WATER MEYER STREET DROP OFF AND LOAD, PROCEED AND JOIN WATLOO ROAD, TURN LEFT INTO ZASM ROAD, PROCEED STRAIGHT INTO DENNEBOOM/MAMELODI EAST TAXI RANK.

7.1.1.3 DENNEBOOM/MAMELODI EAST TAXI RANK (Origin), CENTURION TAXI RANK (Destination) -GPTSHMATA1926(1001MY1001KT00052120)FROM DENNEBOOM/MAMELODI EAST MAIN TAXI RANK, LOAD, PROCEED INTO MASAKHANE ROAD, PROCEED INTO WATLOO ROAD, PROCEED INTO WATERMEYER ROAD, PROCEED AND TURN RIGHT INTO N4 WEST, PROCEED ANDD TURN LEFT INTO N1 SOUTH, PROCEED AND OFFRAMP LEFT INTO JOHN VOSTER DRIVE, PROCEED AND TURN RIGHT INTO LENCHEN AVENUE, TURN LEFT INTO SOUTH STREET, TURN LEFT INTO CENTURION MAIN TAXI RANK, OFFLOAD AND LOAD.

RETURN TRIP.

FROM CENTURION MAIN TAXI RANK, LOAD, TURN RIGHT INTO SOUTH STREET, PROCEED AND TURN RIGHT INTO HEUEEL STREET, PROCEED AND TURN LEFT INTO JOHN VOSTER DRIVE, PROCEED AND TURN LEFT INTO N1 NORTH, PROCEED AND TURN LEFT INTO N4 EAST, PROCEED AND TURN LEFT INTO WATERMEYER ROAD, PROCEED AINTO WATLOO ROAD, TURN LEFT INTO ZASM STREET, PROCEED AND TURN RIGHT INTO MASAKHANE ROAD, PROCEED AND ENTER DENNEBOOM STATION MAIN TAXI RANK, OFFLOAD AND LOAD,

7.1.1.3 DENNEBOOM/MAMELODI EAST TAXI RANK (Origin), MIDRAND/ALEXANDRA/SANDTON CITY (Destination) -GPTSHMATA1927(1001MY1001KO10052121)FROM DENNEBOOM/MAMELODI EAST MAIN TAXI RANK, LOAD, PROCEED INTO MASAKHANE ROAD, PROCEED INTO WATLOO ROAD, PROCEED STRAIGHT INTO WATERMEYER ROAD, PROCEED AND TURN RIGHT INTO N4 WEST, PROCEED AND TURN LEFT N1 SOUTH, PROCEED AND PASS CENTURION, PROCEED TURN LEFT INTO OLD JOHANNESBURG ROAD, PROCEED AND TURN RIGHT INTO BRAKFONTEIN ROAD, PROCEED AND TURN LEFT INTO OLD JOHANNESBURG ROAD,

PROCEED AND TURN RIGHT INTO R562 WEST, TURN LEFT INTO NOORDWYK LEYER ROAD, PLROCEED AND TURN LEFT INTO VODACOM BOULEVARD, OFFLOAD ONLY, TURN BACK INTO BOULEVARD ROAD, PROCEED AND TURN LEFT INTO NOORDWYK LEYER ROAD, PROCEED AND TURN LEFT INTO NEW ROAD AVENUE, PROCEED AND TURN RIGHT INTO OLD PRETORIA MAIN ROAD, PROCEED AND TURN LEFT INTO SUID STREET, PROCEED INTO MIDRAND TAXI RANK, OFFLOAD ONLY, TURN RIGHT INTO SUID STREET, TURN LEFT INTO OLD PRETORIA MAIN ROAD, PROCEED AND TURN LEFT MIS OUTH, PROCEED AND OFFRAMP LEFT INTO WOODMEAD ROAD, PROCEED AND TURN LEFT MIS OUTH, PROCEED AND OFFRAMP LEFT INTO WOODMEAD ROAD, PROCEED AND TURN LEFT INTO WOODMEAD RIVE, PROCEED AND TURN RIGHT INTO PRETORIA MAIN ROAD, PROCEED AND TURN LEFT INTO WOODMEAD ROAD, PROCEED AND TURN LEFT INTO WOODMEAD ROAD, PROCEED AND TURN LEFT INTO WATT AVENUE, PROCEED AND TURN LEFT INTO THIRD AVENUE, PROCEED AND TURN LEFT INTO OLD PRETORIA MAIN ROAD, PROCEED AND TURN LEFT INTO OLD PRETORIA MAIN ROAD, PROCEED AND TURN LEFT INTO WOOTMEAD ROAD, PROCEED AND TURN LEFT INTO WATT AVENUE, PROCEED AND TURN LEFT INTO THIRD AVENUE, PROCEED AND TURN LEFT INTO OLD PRETORIA MAIN ROAD, PROCEED AND TURN LEFT INTO OLD PRETORIA MAIN ROAD, PROCEED AND TURN LEFT INTO OLD PRETORIA MAIN ROAD, PROCEED AND TURN LEFT INTO OLD PRETORIA MAIN ROAD, PROCEED AND TURN LEFT INTO OLD PRETORIA MAIN ROAD, PROCEED AND TURN LEFT INTO OLD PRETORIA MAIN ROAD, PROCEED AND TURN LEFT INTO OLD PRETORIA MAIN ROAD, PROCEED AND TURN RIGHT INTO THIRD AVENUE, PROCEED AND TURN LEFT INTO OLD PRETORIA MAIN ROAD, PROCEED AND TURN RIGHT INTO M85 (ARTRIGHT DRIVE), PROCEED AND TURN LEFT INTO METORIA MAIN ROAD, PROCEED AND TURN LEFT INTO OLD PRETORIA MAIN ROAD, PROCEED AND TURN RIGHT INTO M85 (ARTRIGHT DRIVE), PROCEED AND TURN LEFT INTO KATHERINE AVENUE, TURN RIGHT SANDTON CITY MAIN TAXI RANK, OFFLOAD AND LOAD.

RETURN BACK USING SAME ROUTE.

7.1.1.3 DENNEBOOM/MAMELODI EAST TAXI RANK (Origin), HAMMANSKRAAL/KOPANONG MAIN TAXI RANK (Destination) - GPTSHMATA1928(1001MY1001N100052122)FROM DENNEBOOM STATION MAIN TAXI RANK, LOAD, TURN LEFT INTO TSAMAYA ROAD, PROCEED STRAIGHT INTO STORMVOEL STREET, PROCEED AND TURN RIGHT INTO N1 NORTH, PROCEED TURN LEFT AT WALLMANSTHAL OFF RAMP, TURN RIGHT INTO R101 NORTH, PROCEED AND CROSS DOUGLAS ROAD, PROCEED AND TURN LEFT INTO HAMMANSKRAAL/KOPANONG MAIN TAXI RANK.

FROM HAMMANSKRAAL KOPANONG MAIN TAXI RANK, LOAD, TURN RIGHT INTO HERMAN STREET, TURN RIGHT INTO R101, TURN LEFT TOWARDS WALLMANSTHAL ROAD, PROCEED AND TURN RIGHT INTO N1 SOUTH, PROCEED AND TURN LEFT INTO STORMVOEL/MAMELODI OFF RAMP, PROCEED AND TURN LEFT STORMVOEL ROAD, PROCEED AND TURN RIGHT INTO MASAKHANE ROAD, TURN RIGHT INTO ZASM STREET, PROCEE INTO DENNEBOOM MAIN TAXI RANK. OFFLOAD AND LOAD

7.1.1.3 DENNEBOOM STATION MAIN TAXI RANK (Origin), EKANGALA TEMPORARY ALLOCATED TAXI RANK (Destination) - GPTSHMATA1929(1001MY1201D410052123)FROM DENNEBOOM STATION LOAD, TURN RIGHT INTO TSAMAYA ROAD, PROCEED AND TURN LEFT INTO BAVIAAN ROAD,PROCEED AND RIGHT INTO CULLINAN ROAD, PROCEED AND PASS CULLINAN SHOPPING CENTRE, PROCEED AND TURN LEFT INTO BRONKORSPRUIT ROAD, PROCEED AND TURN RIGHT INTO EKANGALA TAXI RANK, OFFLOAD AND LOAD.

RETURN SAME ROUTE

7.1.1.3 DENNEBOOM/MAMELODI EAST TAXI RANK (Origin), WONDERBOOM STATION/WONDERPARK/ROSSLYN (Destination) - GPTSHMATA1931(1001MY1000N800052124)FROM DENNEBOOM/MAMELODI EAST TAXI RANK LOAD, INTO TSAMAYA ROAD PROCEED AND JOIN STORMVOEL PROCEED TURN RIGHT INTO N1 TO PIETERSBURG PROCEED TURN LEFT INTO ZAMBESI DRIVE PROCEED PASS KOLONADE, SINOVILLE PROCEED AND TURN RIGHT INTO LAVENDER ROAD, TURN LEFT INTO ONDERSTEPOORT ROAD TURN LEFT INTO M1 TO PRETORIA PROCEED UPTO WONDERBOOM STATION DROP OFF AND LOAD, TURN RIGHT INTO RACHEL DE BEER STREET PROCEED PASS THERESA PARK DROP OFF, PROCEED ON RACHEL DE BEER, PROCEED AND JOIN BRITS ROAD, CROSS OVER (R80) MABOPANE HIGHWAY TURN RIGHT INTO HEINRICH AVENUE TURN RIGHT INTO WONDERPARK SHOPPING CENTRE DROP OFF AND LOAD, FROM WONDERPARK SHOPPING CENTRE TURN LEFT INTO HEINRICH AVENUE TURN LEFT INTO BRITS ROAD PROCEED AND TURN LEFT INTO R80 MABOPANE HIGHWAY PROCEED UNTIL AT ROSSLYN OFF RAMP TURN LEFT INTO BRITS ROAD PROCEED AND JOIN ROSSLYN ROAD INTO ROSSLYN SHOPPING CENTRE DROP OFF AND LOAD,

RETURN BACK SAME ROUTE TO WONDERBOOM STATION, TURN RIGHT INTO ONDERSTEPOORT ROAD PROCEED AND TURN RIGHT INTO LAVENDER ROAD PROCEED AND TURN LEFT INTO ZAMBESI ROAD PROCEED, PASS SINOVILLE, PASS KOLONADE PROCEED AND TURN RIGHT INTO N1 SOUTH PROCEED AND TURN LEFT INTO STORNVOEL / MAMELODI OFF RAMP PROCEED AND TURN LEFT STORMVOEL ROAD TURN RIGHT INTO MASAKHANE ROAD TURN RIGHT INTO ZASM STREET, TURN RIGHT INTO DENNEBOOM STATION DROP OFF.

7.1.1.3 DENNEBOOM/MAMELODI EAST TAXI RANK (Origin), WONDERBOOM STATION/WONDERPARK/ROSSLYN (Destination) - GPTSHMATA1931A1(1001MY1000N900052125)FROM DENNEBOOM/MAMELODI EAST TAXI RANK LOAD, INTO TSAMAYA ROAD PROCEED AND JOIN STORMVOEL PROCEED TURN RIGHT INTO N1 TO PIETERSBURG PROCEED TURN LEFT INTO ZAMBESI DRIVE PROCEED PASS KOLONADE, SINOVILLE PROCEED AND TURN RIGHT INTO LAVENDER ROAD, TURN LEFT INTO ONDERSTEPOORT, PROCEED AND PASS AKASIA, PROCEED AND JOIN BRITS ROAD PROCEED AND JOIN ROSSELYN ROAD, PROCEED STRAIGHT INTO ROSSLYN TAXI RANK DROP OFF AND LOAD.

RETURN BACK THE SAME ROUTE. DROP OFF AND LOAD.

7.1.1.3 DENNEBOOM/MAMELODI EAST TAXI RANK (Origin), TEMBISA OAKMOOR TAXI RANK (Destination) -GPTSHMATA1932(1001MY1001MK10052126)FROM DENNEBOOM/MAMELODI EAST TAXI RANK LOAD, PROCEED AND JOIN MASAKHANE ROAD, PROCEED AND JOIN WATLOO ROAD, PROCEED AND JOIN WATER MEYER ROAD, TURN RIGHT INTO N4 WEST, PROCEED AND TURN LEFT INTO N1 SOUTH, PROCEED TURN LEFT INTO JAN SMUTS OFF RAMP (R21) PROCEED AND TURN LEFT INTO OLIFANTSFONTEIN OFF RAMP, TURN RIGHT OLD KEMPTON PARK ROAD DROP OFF, PROCEED STRAIGHT AND TURN LEFT INTO OLD KEMPTON PARK DROP OFF ROAD, TURN RIGHT INTO TEMBISA SOUTH ROAD DROP OFF, PROCEED AND TURN LEFT INTO BRIAN MAZIBUKO STREET DROP OFF, PROCEED STRAIGHT INTO TEMBISA OAKMOOR TAXI RANK DROP OFF AND LOAD.

RETURN BACK THE SAME ROUTE.

7.1.1.3 DENNEBOOM/MAMELODI EAST TAXI RANK (Origin), TEMBISA OAKMOOR TAXI RANK (Destination) -GPTSHMATA1932A1(1001MY1001MK10052127)FROM DENNEBOOM/MAMELODI EAST TAXI RANK LOAD, PROCEED AND JOIN MASAKHANE ROAD, PROCEED AND JOIN WATLOO ROAD, PROCEED AND JOIN WATER MEYER ROAD, TURN RIGHT INTO N4 WEST, PROCEED AND TURN LEFT INTO N1 SOUTH, PROCEED TURN LEFT INTO BOTHA AVENUE, DROP OFF AT IRENE STATION, PROCEED AND JOIN IRENE ROAD, PROCEED STRAIGHT UNTIL AT OLIFANTS FONTEIN ROAD DROP OFF, PROCEED AND PASS TEMBISA HOSPITAL DROP OFF, PROCEED AND JOIN BRIAN MAZIBUKO STREET, PROCEED STRAIGHT INTO TEMBISA OAKMOOR TAXI RANK DROP OFF AND LOAD.

RETURN BACK THE SAME ROUTE.

7.1.1.4 DENNEBOOM STATION MAIN TAXI RANK (Origin), NELLMAPIUS\EXT1,2,3,4 (Destination) -GPTSHMATA1916(1001MY1001PO00052312)FROM DENNEBOOM STATION MAIN TAXI RANK .TURN LEFT INTO MASAKHANE ROAD,JOIN SIMON VERMOOTEN ROAD,DROP OFF AND LOAD,TURN LEFT INTO PRETORIA ROAD,TURN LEFT INTO LOV DRIVE AVENUE INTO NELLMAPIUS. DROP OFF AND LOAD.

RETURN BACK THE SAME ROUTES.

- 7.1.1.4 DENNEBOOM/MAMELODI EAST TAXI RANK (Origin), Cullinan (Oak Ave & R513) (Destination) -GPTSH(MATA)1930(1001QA1000Q210120460)FROM DENNEBOOM/ MAMELODI EAST TAXI RANK LOAD, TURN RIGHT INTO TSAMAYA ROAD, PROCEED AND TURN LEFT INTO BAVIAAN ROAD, PROCEED AND RIGHT INTO CULLINAN ROAD, PROCEED STRAIGHT INTO CULLINAN SHOPPING CENTRE DROP OFF AND LOAD, AND RETURN BACK SAME ROUTE TO DENNEBOOM /MAMELODI EAST TAXI RANK.
- 7.1.1.4 DENNEBOOM STATION MAIN TAXI RANK (Origin), Ga-Kgapane (Duiwelskloof) (Destination) -GPTSH(MATA)1939(1001MY1208Q810278267)DENNEBOOM /MAMELODI EAST TAXI RANK. GA-KGAPANE MAIN TAXI RANK FROM DENNEBOOM/MAMELODI EAST TAXI RANK, LOAD, TURN LEFT INTO TSAMAYA ROAD, PROCEED STRAIGHT AND JOIN STORMVOEL ROAD, TURN RIGHT INTO N1 NORTH, OFFRAMP INTO TZANEEN ROAD, PROCEED AND PASS PIETERSBURG, TURN RIGHT INTO SOLOMON DALE ROAD, PROCEED AND PASS MOEKETSI RAILWAY STATION, JOIN DUIWELKLOOF ROAD, TURN LEFT INTO MODJADJI DRIVE, TURN LEFT INTO GA-KGAPANE MAIN TAXI RANK. OFF-LOAD AND LOAD. RETURN BACK SAME ROUTE TO DENNEBOOM /MAMELODI EAST TAXI RANK.
- 7.1.1.4 MAMELODI EAST TEMPORARY ALLOCATED TAXI RANK (Origin), ROSSLYN MAIN TAXI RANK (Destination) -GPTSH(MATA)1931A1(10024D1001Q600170903)From Mamelodi East informal Taxi Rank join Baviaan Road proceed and turn left into Zambezi/ cullinan Road proceed, drop and load at Baviaanspoort, kameeldrift, Zambezi Shopping mall, kolonade, Sinoville proceed and turn right into Lavender road, turn left into Onderstepoort, proceed and pass Akasia proceed and join Brits Road proceed and join Rosslyn road proceed and turn left into Rosslyn Shopping Centre proceed and turn left into Rosslyn Taxi Rank drop and load all the way.

7.1.1.4 DENNEBOOM\MAMELODI MAIN TAXI RANK (Origin), DE LA REY (Lyttleton Manor) (Destination) -GPTSH(MATA)1938(1001P91372YD00170574)ALTERNATIVE
From Denneboom – Simon Ver Mooten turn left proceed – drop and load on corner Hans Strydom (M10) and R104 (Bronkhorstpruit) proceed straight drop and load into Mooiplaas A.H. proceed into Pienaarspoort A.H. area drop and load proceed and turn right on R515 (R25) Kempton park.
Proceed into Bapsfontein A.H. Road. Proceed drop & load in Donkerhoek A.H. area proceed drop/load in Boschkop A.H. area proceed drop/load in Kanana informal settlement area.
Proceed and turn left into R25 drop/load on Rietfontein A.H. area proceed drop/load in Dorstfontein A.H. area proceed drop/load in Vaalbank A.H. area. Proceed and turn left into Dela Ray street proceed turn right into Lamhan street informal

taxi rank. Return the same route drop off and load all the way. RETURN ROUTE

From Onbekend informal taxi rank proceed straight on R25 Bronkhorstpruit Road proceed and pass corner M6 and R25 informal taxi rank proceed on R25 north and turn left into R515 (R25) proceed and turn left into R104 proceed and turn right into Hans Strydom proceed into Mamelodi East taxi rank drop off and load all the way.

7.1.1.4 DENNEBOOM/MAMELODI EAST TAXI RANK (Origin), SOSHANGUVE (SOSHANGUVE) (Destination) -GPTSH(MATA)1936A(1001QA1000MW00170899)From Denneboom Taxi Rank in Mamelodi via Stormvoel Road into N1 High way join to Bakwena Platinum Road- join Mabopane High Way (R80) – join Commissioner Street- proceed and turn right into Buitekant Street – proceed and turn left into Rietgat Taxi Rank and back to Mamelodi using the same route off loading only.

From Rietgat Taxi rank in Soshanguve- turn right into Buitekant Street- proceed into Commissioner Street – join Mabopane High Way (R80) join Bakwena Platinum Road join N1 High Way into Stormvoel Road turn right into Denneboom Taxi rank off loading only and return back to Soshanguve using the same route. ALTERNATIVE ROUTE

From Denneboom Taxi Rank in Mamelodi turn left into Stormvoel road, proceed with Stormvoel road, turn right into N1 Pietersburg High Way proceed and turn left into Walmanstal R163 road proceed and turn right into Hammanskraal R101 road, turn right into Rooival R101 road proceed and turn right into Soutpans M35 road, proceed and turn left into Soshanguve road and turn right into Commissioner road proceed and turn right into Buitekant Street proceed and turn left into Rietgat Taxi Rank in Soshanguve and return using the same route(back to denneboom taxi rank) in Mamelodi.

7.1.1.4 DENNEBOOM STATION MAIN TAXI RANK (Origin), DENNILTON MAIN TAXI RANK* (Destination) -GPSTH(MATA)1933 (1001MY10020G00170533)FROM DENNEBOOM/ MAMELODI EAST TAXI RANK LOAD, TURN RIGHT INTO TSAMAYA ROAD, PROCEED AND TURN LEFT INTO BAVIAAN ROAD, PROCEED STRAIGHT AND JOIN MOLOTO, PROCEED AND PASS MOLOTO VILLAGE, PROCEED AND TURN LEFT INTO KWAMHLANGA TAXI RANK, OFF LOAD AND RETURN BACK TO MOLOTO ROAD, PROCEED AND TURN RIGHT INTO DENNILTON ROAD, PROCEED AND OFFF LOAD AT MOTHETSI SHOPPING CENTER, PHILADELPHIA HOSPITAL, TURN RIGHT INTO VERINA ROAD, TURN LEFT INTO DENNILTON TAXI RANK, OFFLOAD AND LOAD.

RETURN BACK SAME ROUTE TO DENNEBOOM /MAMELODI EAST TAXI RANK.

7.1.1.4 DENNEBOOM/MAMELODI MAIN TAXI RANK (Origin), CENTURION TAXI RANK (Destination) -

GPTSH(MATA)1935(1001P91001KT00170561)ALTERNATIVE: From N1 turn left into Rigel Avenue, turn right into Rigel Avenue proceed straight and turn left into Nepture street proceed and turn left into Orion street and turn right into Muskejaad street proceed turn right into Cliff street proceed into Skilpal street proceed and turn left into Elephant street proceed and turn left into Cliff street.

Proceed and off rand into Delmas Road turn right into Hans strydom proceed and join M10 Sunderland Ridge turn left into Kruger Avenue turn right into Hofmeyer turn left into Botha Avenue proceed and turn right into M19 Cantonment Road.

Proceed and join Rabie proceed and turn left into Jean Avenue proceed and turn right into Hendrick Verwoed Avenue. Proceed and turn left into Embarkment road proceed and turn right into Gordon Hood and turn left into Heuwel Avenue proceed and turn right into Mike Crawford street proceed into Centurion taxi rank.

RETURN ROUTE FROM CENTURION TO MAMELODI

Nellmapius to John Voster.

From Centurion main taxi rank proceed and turn right into South street proceed and turn right into Heuwel street proceed and turn left into John Voster proceed and turn left into Nellmapius road proceed straight pass R21 proceed and turn left into Delmas Road proceed and turn right into N1 north proceed and join N4 proceed and turn left into Water Meyer proceed and join Watloo Road proceed and turn right into Tsamaya Road, proceed and turn right into Denneboom main taxi rank.

7.1.1.4 Silverton (Old Pretoria Rd) (Origin), EASTLYN PLAZA MAIN TAXI RANK (Destination) -

GPTSH(MATA)1936(1000PH1001TZ00170565)From Silverton station on Moreleta street proceed straight towards west turn right into Dykor street proceed straight, turn left into Stormvoel street proceed straight turn right into Malgas road and turn left into East Lynn taxi rank. Drop off and load all the way.

B. From Silverton station on Moreleta street towards west proceed straight turn right into Cresswell street proceed turn left into koedoespoort street proceed straight into Baviaanspoort road and turn left into Malgas street and turn left into East Lynn taxi tank. Drop off and load all the way.

7.1.1.4 Silverton (Old Pretoria Rd) (Origin), Silverton (Old Pretoria Rd) (Destination) -

GPTSH(MATA)1937(1000PH1000PH00170570)FROM SILVERTON RAILWAY STATION TO AROUND SILVERTON AREA

From Silverton station on Moreleta street towards west proceed straight turn left into Cresswell street proceed turn right into Pretoria Road proceed straight turn left into Cussonia street proceed straight turn left into Onida street proceed join Fakkel street proceed straight turn left into Moreleta street to Silverton station load and off load. Drop off and load all the way.

B. From Silverton station on Moreleta street toward west into Dykor street proceed straight turn left into Pretoria street proceed and turn right into Fakkel street proceed and turn left into President street proceed straight turn left into Van wyk street proceed straight turn left into Jansmyn street proceed and turn right into Fountain street proceed turn left into Moreleta street. Proceed up to Silverton station informal taxi rank, drop off and load all the way.

6)

- 1) AOGPGP0127601 2) WINNIE NONTOKOZO DIGOMO 7 9004180052089
- 4) not available New OL

- 3) 15945 BOIKGANTSHO ST, MAMELODI EAST, TSHWANE, 0122 MAMELODI AMALGAMATED TAXI ASSOCIATION
- 5) 1 x 15 (Seating)

Gazette Number: GPGTSHW914 (17 Jul 2019)

7.1.) Proposed List of Routes

7.1.1.) Minibus taxi-type service

7.1.1.1. DENNEBOOM/MAMELODI EAST TAXI RANK (Origin), TEMBISA OAKMOOR TAXI RANK (Destination) -GPTSHMATA1932A1(1001MY1001MK10052127)FROM DENNEBOOM/MAMELODI EAST TAXI RANK LOAD, PROCEED AND JOIN MASAKHANE ROAD, PROCEED AND JOIN WATLOO ROAD, PROCEED AND JOIN WATER MEYER ROAD, TURN RIGHT INTO N4 WEST, PROCEED AND TURN LEFT INTO N1 SOUTH, PROCEED TURN LEFT INTO BOTHA AVENUE, DROP OFF AT IRENE STATION, PROCEED AND JOIN IRENE ROAD, PROCEED STRAIGHT UNTIL AT OLIFANTS FONTEIN ROAD DROP OFF, PROCEED AND PASS TEMBISA HOSPITAL DROP OFF, PROCEED AND JOIN BRIAN MAZIBUKO STREET, PROCEED STRAIGHT INTO TEMBISA OAKMOOR TAXI RANK DROP OFF AND LOAD.

RETURN BACK THE SAME ROUTE.

7.1.1.2. DENNEBOOM STATION MAIN TAXI RANK (Origin), NELLMAPIUS\EXT1,2,3,4 (Destination) -GPTSHMATA1916(1001MY1001PO00052312)FROM DENNEBOOM STATION MAIN TAXI RANK .TURN LEFT INTO MASAKHANE ROAD,JOIN SIMON VERMOOTEN ROAD,DROP OFF AND LOAD,TURN LEFT INTO PRETORIA ROAD,TURN LEFT INTO LOV DRIVE AVENUE INTO NELLMAPIUS. DROP OFF AND LOAD.

RETURN BACK THE SAME ROUTES.

7.1.1.3. DENNEBOOM/MAMELODI EAST TAXI RANK (Origin), WONDERBOOM STATION/WONDERPARK/ROSSLYN (Destination) - GPTSHMATA1931A1(1001MY1000N900052125)FROM DENNEBOOM/MAMELODI EAST TAXI RANK LOAD, INTO TSAMAYA ROAD PROCEED AND JOIN STORMVOEL PROCEED TURN RIGHT INTO N1 TO PIETERSBURG PROCEED TURN LEFT INTO ZAMBESI DRIVE PROCEED PASS KOLONADE, SINOVILLE PROCEED AND TURN RIGHT INTO LAVENDER ROAD, TURN LEFT INTO ONDERSTEPOORT, PROCEED AND PASS AKASIA, PROCEED AND JOIN BRITS ROAD PROCEED AND JOIN ROSSELYN ROAD, PROCEED STRAIGHT INTO ROSSLYN TAXI RANK DROP OFF AND LOAD.

RETURN BACK THE SAME ROUTE. DROP OFF AND LOAD.

7.1.1.4. DENNEBOOM/MAMELODI EAST TAXI RANK (Origin), TEMBISA OAKMOOR TAXI RANK (Destination) -GPTSHMATA1932(1001MY1001MK10052126)FROM DENNEBOOM/MAMELODI EAST TAXI RANK LOAD, PROCEED AND JOIN MASAKHANE ROAD, PROCEED AND JOIN WATLOO ROAD, PROCEED AND JOIN WATER MEYER ROAD, TURN RIGHT INTO N4 WEST, PROCEED AND TURN LEFT INTO N1 SOUTH, PROCEED TURN LEFT INTO JAN SMUTS OFF RAMP (R21) PROCEED AND TURN LEFT INTO OLIFANTSFONTEIN OFF RAMP, TURN RIGHT OLD KEMPTON PARK ROAD DROP OFF, PROCEED STRAIGHT AND TURN LEFT INTO OLD KEMPTON PARK DROP OFF ROAD, TURN RIGHT INTO TEMBISA SOUTH ROAD DROP OFF, PROCEED AND TURN LEFT INTO BRIAN MAZIBUKO STREET DROP OFF, PROCEED STRAIGHT INTO TEMBISA OAKMOOR TAXI RANK DROP OFF AND LOAD.

RETURN BACK THE SAME ROUTE.

7.1.1.5. DENNEBOOM STATION MAIN TAXI RANK (Origin), EKANGALA TEMPORARY ALLOCATED TAXI RANK (Destination) - GPTSHMATA1929(1001MY1201D410052123)FROM DENNEBOOM STATION LOAD, TURN RIGHT INTO TSAMAYA ROAD, PROCEED AND TURN LEFT INTO BAVIAAN ROAD,PROCEED AND RIGHT INTO CULLINAN ROAD, PROCEED AND PASS CULLINAN SHOPPING CENTRE, PROCEED AND TURN LEFT INTO BRONKORSPRUIT ROAD, PROCEED AND TURN RIGHT INTO EKANGALA TAXI RANK, OFFLOAD AND LOAD.

RETURN SAME ROUTE

7.1.1.6. DENNEBOOM/MAMELODI EAST TAXI RANK (Origin), WONDERBOOM STATION/WONDERPARK/ROSSLYN (Destination) - GPTSHMATA1931(1001MY1000N800052124)FROM DENNEBOOM/MAMELODI EAST TAXI RANK LOAD, INTO TSAMAYA ROAD PROCEED AND JOIN STORMVOEL PROCEED TURN RIGHT INTO N1 TO PIETERSBURG PROCEED TURN LEFT INTO ZAMBESI DRIVE PROCEED PASS KOLONADE, SINOVILLE PROCEED AND TURN RIGHT INTO LAVENDER ROAD, TURN LEFT INTO ONDERSTEPOORT ROAD TURN LEFT INTO M1 TO PRETORIA PROCEED UPTO WONDERBOOM STATION DROP OFF AND LOAD, TURN RIGHT INTO RACHEL DE BEER STREET PROCEED PASS THERESA PARK DROP OFF, PROCEED ON RACHEL DE BEER, PROCEED AND 177 JOIN BRITS ROAD, CROSS OVER (R80) MABOPANE HIGHWAY TURN RIGHT INTO HEINRICH AVENUE TURN RIGHT INTO WONDERPARK SHOPPING CENTRE DROP OFF AND LOAD, FROM WONDERPARK SHOPPING CENTRE TURN LEFT INTO HEINRICH AVENUE TURN LEFT INTO BRITS ROAD PROCEED AND TURN LEFT INTO R80 MABOPANE HIGHWAY PROCEED UNTIL AT ROSSLYN OFF RAMP TURN LEFT INTO BRITS ROAD PROCEED AND JOIN ROSSLYN ROAD INTO ROSSLYN SHOPPING CENTRE DROP OFF AND LOAD,

RETURN BACK SAME ROUTE TO WONDERBOOM STATION, TURN RIGHT INTO ONDERSTEPOORT ROAD PROCEED AND TURN RIGHT INTO LAVENDER ROAD PROCEED AND TURN LEFT INTO ZAMBESI ROAD PROCEED, PASS SINOVILLE, PASS KOLONADE PROCEED AND TURN RIGHT INTO N1 SOUTH PROCEED AND TURN LEFT INTO STORNVOEL / MAMELODI OFF RAMP PROCEED AND TURN LEFT STORMVOEL ROAD TURN RIGHT INTO MASAKHANE ROAD TURN RIGHT INTO ZASM STREET, TURN RIGHT INTO DENNEBOOM STATION DROP OFF.

7.1.1.7. DENNEBOOM/MAMELODI EAST TAXI RANK (Origin), MIDRAND/ALEXANDRA/SANDTON CITY (Destination) GPTSHMATA1927(1001MY1001KO10052121)FROM DENNEBOOM/MAMELODI EAST MAIN TAXI RANK, LOAD, PROCEED INTO MASAKHANE ROAD, PROCEED INTO WATLOO ROAD, PROCEED STRAIGHT INTO WATERMEYER ROAD, PROCEED AND TURN RIGHT INTO N4 WEST, PROCEED AND TURN LEFT N1 SOUTH, PROCEED AND PASS CENTURION, PROCEED TURN LEFT INTO OLD JOHANNESBURG ROAD, PROCEED AND TURN RIGHT INTO BRAKFONTEIN ROAD, PROCEED AND TURN LEFT INTO OLD JOHANNESBURG ROAD, PROCEED AND TURN RIGHT INTO R562 WEST, TURN LEFT INTO NOORDWYK LEYER ROAD, PLROCEED AND TURN LEFT INTO VODACOM BOULEVARD, OFFLOAD ONLY, TURN BACK INTO BOULEVARD ROAD, PROCEED AND TURN LEFT INTO NOORDWYK LEYER ROAD, PROCEED AND TURN LEFT INTO NEW ROAD AVENUE, PROCEED AND TURN RIGHT INTO OLD PRETORIA MAIN ROAD, PROCEED AND TURN LEFT INTO SUID STREET, PROCEED INTO MIDRAND TAXI RANK, OFFLOAD ONLY, TURN RIGHT INTO SUID STREET, TURN LEFT INTO OLD PRETORIA MAIN ROAD, PROCEED AND TURN RIGHT INTO ALLENDALE ROAD, TURN LEFT MI SOUTH, PROCEED AND OFFRAMP LEFT INTO WOODMEAD ROAD, PROCEED AND TURN LEFT INTO WOODMEAD DRIVE, PROCEED AND TURN RIGHT INTO PRETORIA MAIN ROAD, PROCEED AND TURN LEFT INTO WATT AVENUE, PROCEED AND TURN LEFT INTO THIRD AVENUE, PROCEED INTO ALEXANDER MAIN TAXI RANK, OFFLOAD ONLY, PROCEED AND TURN RIGHT INTO THIRD AVENUE, PROCEED AND TURN LEFT INTO OLD PRETORIA MAIN ROAD, PROCEED AND TURN RIGHT INTO M85 (ARTRIGHT DRIVE), PROCEED AND TURN LEFT INTO KATHERINE AVENUE, TURN RIGHT SANDTON CITY MAIN TAXI RANK, OFFLOAD AND LOAD.

RETURN BACK USING SAME ROUTE.

7.1.1.8. DENNEBOOM/MAMELODI EAST TAXI RANK (Origin), HAMMANSKRAAL/KOPANONG MAIN TAXI RANK (Destination) - GPTSHMATA1928(1001MY1001N100052122)FROM DENNEBOOM STATION MAIN TAXI RANK, LOAD, TURN LEFT INTO TSAMAYA ROAD, PROCEED STRAIGHT INTO STORMVOEL STREET, PROCEED AND TURN RIGHT INTO N1 NORTH, PROCEED TURN LEFT AT WALLMANSTHAL OFF RAMP, TURN RIGHT INTO R101 NORTH, PROCEED AND CROSS DOUGLAS ROAD, PROCEED AND TURN LEFT INTO HAMMANSKRAAL/KOPANONG MAIN TAXI RANK.

FROM HAMMANSKRAAL KOPANONG MAIN TAXI RANK, LOAD, TURN RIGHT INTO HERMAN STREET, TURN RIGHT INTO R101, TURN LEFT TOWARDS WALLMANSTHAL ROAD, PROCEED AND TURN RIGHT INTO N1 SOUTH, PROCEED AND TURN LEFT INTO STORMVOEL/MAMELODI OFF RAMP, PROCEED AND TURN LEFT STORMVOEL ROAD, PROCEED AND TURN RIGHT INTO MASAKHANE ROAD, TURN RIGHT INTO ZASM STREET, PROCEE INTO DENNEBOOM MAIN TAXI RANK. OFFLOAD AND LOAD

7.1.1.9. DENNEBOOM/MAMELODI EAST TAXI RANK (Origin), BROOKLYN TAXI RANK (Destination) -GPTSHMATA1925(1001MY1000L300052119)FROM DENNEBOOM/MAMELODI EAST TAXI RANK LOAD, PROCEED AND JOIN MASAKHANE ROAD, PROCEED AND JOIN SIMON VER MOOTEN ROAD DROP OFF AND LOAD, PROCEED AND TURN RIGHT INTO N4, TO PRETORIA, PROCEED AND TURN LEFT INTO GORDON ROAD DROP OFF AND LOAD, PROCEED AND JOIN DUNCAN ROAD DROP OFF AND LOAD, PROCEED UPTO BROOKLYN SHOPPING CENTRE TAXI RANK DROP OFF AND LOAD.

RETURN ROUTE:

FROM BROOKLYN SHOPPING CENTRE TAXI RANK LOAD, PROCEED INTO DUNCAN STREET, PROCEED AND TURN RIGHT INTO LYNWOOD ROAD DROP OFF AND LOAD, PROCEED AND TURN LEFT INTO LYNBURN ROAD DROP OFF AND LOAD, PROCEED TURN RIGHT INTO WATER MEYER STREET DROP OFF AND LOAD, PROCEED AND JOIN WATLOO ROAD, TURN LEFT INTO ZASM ROAD, PROCEED STRAIGHT INTO DENNEBOOM/MAMELODI EAST TAXI RANK.

7.1.1.1 DENNEBOOM/MAMELODI EAST TAXI RANK (Origin), CENTURION TAXI RANK (Destination) -GPTSHMATA1926(1001MY1001KT00052120)FROM DENNEBOOM/MAMELODI EAST MAIN TAXI RANK, LOAD, PROCEED INTO MASAKHANE ROAD, PROCEED INTO WATLOO ROAD, PROCEED INTO WATERMEYER ROAD, PROCEED AND TURN RIGHT INTO N4 WEST, PROCEED ANDD TURN LEFT INTO N1 SOUTH, PROCEED AND OFFRAMP LEFT INTO JOHN VOSTER DRIVE, PROCEED AND TURN RIGHT INTO LENCHEN AVENUE, TURN LEFT

INTO SOUTH STREET, TURN LEFT INTO CENTURION MAIN TAXI RANK, OFFLOAD AND LOAD.

RETURN TRIP.

FROM CENTURION MAIN TAXI RANK, LOAD, TURN RIGHT INTO SOUTH STREET, PROCEED AND TURN RIGHT INTO HEUEEL STREET, PROCEED AND TURN LEFT INTO JOHN VOSTER DRIVE, PROCEED AND TURN LEFT INTO N1 NORTH, PROCEED AND TURN LEFT INTO N4 EAST, PROCEED AND TURN LEFT INTO WATERMEYER ROAD, PROCEED AINTO WATLOO ROAD, TURN LEFT INTO ZASM STREET, PROCEED AND TURN RIGHT INTO MASAKHANE ROAD, PROCEED AND ENTER DENNEBOOM STATION MAIN TAXI RANK, OFFLOAD AND LOAD,

7.1.1.1 DENNEBOOM/MAMELODI EAST TAXI RANK (Origin), WOODLOANDS/MORELETA EAST TEMPORARY ALLOCATED TAXI RANK (Destination) - GPTSHMATA1923(1001MY1205MW00052116)FROM DENNEBOOM/MAMELODI EAST TAXI RANK LOAD, PROCEED AND JOIN MASAKHANE ROAD, TURN LEFT INTO SIMON VER MOOTEN ROAD DROP OFF AND LOAD, PROCEED AND TURN LEFT INTO OLD PRETORIA ROAD DROP OFF AND LOAD, PROCEED AND TURN LEFT INTO OLD PRETORIA ROAD DROP OFF AND LOAD, PROCEED TURN RIGHT INTO LIBERTAS ROAD DROP OFF AND LOAD, PROCEED TURN RIGHT INTO LIBERTAS ROAD DROP OFF AND LOAD, PROCEED TURN LEFT INTO STELLENBERG AVENUE DROP OFF AND LOAD, PROCEED AND TURN RIGHT INTO HANS STRYDOM ROAD DROP OFF AND LOAD, PROCEED AND TURN LEFT INTO OLYMPUS DRIVE DROP OFF AND LOAD, PROCEED AND JOIN DEVILLE BOIS MARVIL DRIVE DROP OFF AND LOAD, PROCEED AND PROCEED AND PROCEED AND SBOULEVARD AND GOLF COURT DROP OFF AND LOAD, PROCEED STRAIGHT UPTO OLIVEWOOD CENTRE DROP OFF AND LOAD, PROCEED STRAIGHT UPTO ELARDUS PARK SHOPPING CENTRE DROP OFF AND LOAD.

RETURN BACK THE SAME ROUTE, DROP OFF AND LOAD.

7.1.1.1 DENNEBOOM/MAMELODI EAST TAXI RANK (Origin), ONBEKEND/WELBEKEND TEMPORARY ALLOCATED TAXI RANK (Destination) - GPTSHMATA1924(1001MY1205UD00052118)FROM DENNEBOOM/MAMELODI EAST TAXI RANK LOAD, PROCEED AND JOIN MASAKHANE ROAD, PROCEED AND JOIN SIMON VER MOOTEN ROAD DROP OFF AND LOAD, PROCEED AND TURN LEFT INTO LYWOOD ROAD DROP OFF AND LOAD, PROCEED AND TURN RIGHT INTO HANS STRYDOM ROAD DROP OFF AND LOAD, PROCEED AND TURN LEFT INTO GARSFONTEIN ROAD DROP OFF AND LOAD, PROCEED AND PASS PRETORIA EAST HOSPITAL DROP OFF AND LOAD, PASS WOODLANDS BOULEVARD, MOOIKLOOF, RIETFONTIEN, GROOTFONTEIN, TIERPOORT, PROCEED AND TURN LEFT INTO R25 TO BRONKHORSPRUIT, PROCEED AND TURN LEFT INTO M6(LYNWOOD ROAD) DROP OFF AND LOAD.

RETURN BACK THE SAME ROUTE, DROP OFF AND LOAD.

7.1.1.1 DENNEBOOM/MAMELODI EAST TAXI RANK (Origin), CONSTANTIA PARK TEMPORARY ALLOCATED TAXI RANK (Destination) - GPTSHMATA1921(1001MY1205OE00052114)FROM DENNEBOOM/MAMELODI EAST TAXI RANK LOAD, PROCEED AND JOIN MASAKHANE ROAD, PROCEED AND JOIN SIMON VER MOOTEN ROAD DROP OFF AND LOAD, PROCEED AND TURN RIGHT INTO LYNWOOD ROAD DROP OFF AND LOAD, PROCEED AND TURN LEFT INTO GENERAL LOUIS BOTHA AVENUE DROP OFF AND LOAD, PROCEED STRAIGHT AND TURN LEFT INTO ATTER BURY ROAD DROP OFF AND LOAD, PROCEED TURN RIGHT INTO WINDSOR DRIVE DROP OFF AND LOAD, PROCEED AND TURN RIGHT INTO JAQUELINE STREET DROP OFF AND LOAD, PROCEED TURN LEFT INTO SERENE STREET DROP OFF AND LOAD, PROCEED AND TURN LEFT INTO SERENE STREET DROP OFF AND LOAD, PROCEED AND TURN LEFT INTO SERENE STREET DROP OFF AND LOAD, PROCEED AND TURN LEFT INTO DUVERNOY STREET DROP OFF AND LOAD, PROCEED STRAIGHT INTO CONSTANTIA PARK TEMPORARY ALLOCATED TAXI RANK DROP OFF AND LOAD.

RETURN BACK THE SAME ROUTE, DROP OFF AND LOAD.

7.1.1.1 DENNEBOOM/MAMELODI EAST TAXI RANK (Origin), ELARDUSPARK VIA MORELETA PARK TEMPORARY ALLOCATED TAXI RANK (Destination) - GPTSHMATA1922(1001MY1205MT00052115)FROM DENNEBOOM/MAMELODI EAST TAXI RANK LOAD, PROCEED AND JOIN MASAKHANE ROAD, PROCEED AND JOIN WATLOO ROAD, PROCEED AND JOIN WATER MEYER STREET DROP OFF AND LOAD, PROCEED AND TURN RIGHT INTO CUSSONIA STREET DROP OFF AND LOAD, PROCEED AND TURN LEFT INTO MEIRING NAUDE STREET DROP OFF AND LOAD, PROCEED AND CROSS LYNWOOD ROAD, PROCEED STRAIGHT INTO N1 SOUTH, PROCEED STRIAGHT AND TURN LEFT INTO DELMAS OFF RAMP, TURN RIGHT INTO ELARDUS PARK SHOPPING CENTRE DROP OFF AND LOAD.

RETURN BACK THE SAME ROUTE, DROP OFF AND LOAD.

7.1.1.1 DENNEBOOM/MAMELODI EAST TAXI RANK (Origin), SILVERLAKE TEMORARY ALLOCATED TAXI RANK (Destination) - GPTSHMATA1920(1001MY1000MM00052112)FROM DENNEBOOM/MAMELODI EAST TAXI RANK LOAD, PROCEED AND JOIN MASAKHANE ROAD, PROCEED AND JOIN SIMON VER MOOTEN ROAD DROP OFF AND LOAD, PROCEED AND TURN LEFT INTO LYNWOOD ROAD DROP OFF AND LOAD, PROCEED AND PASS HANSDRIJDOM ROAD, PROCEED STRAIGHT INTO SILVERLAKE TEMPORARY ALLOCATED TAXI RANK DROP OFF AND LOAD.

RETURN

FROM SILVERLAKE TEMPORARY ALLOCATED TAXI RANK LOAD, PROCEED AND JOIN LYNWOOD ROAD, PROCEED STRAIGHT AND TURN RIGHT INTO SIMON VER MOOTEN ROAD DROP OFF AND LOAD, PROCEED AND JOIN ZASAM STREET DROP OFF AND LOAD, PROCEED AND TURN RIGHT INTO MASAKHANE ROAD, PROCEED INTO DENNEBOOM/MAMELODI EAST TAXI RANK.

7.1.1.1 DENNEBOOM/MAMELODI EAST TAXI RANK (Origin), SILVERLAKE TEMORARY ALLOCATED TAXI RANK (Destination) - GPTSHMATA1920A1(1001MY1000MM00052113)FROM DENNEBOOM/MAMELODI EAST TAXI RANK LOAD, PROCEED INTO MASAKHANE ROAD, PROCEED AND JOIN SIMON VER MOOTEN ROAD DROP OFF AND LOAD, PROCEED AND TURN LEFT INTO OLD PRETORIA ROAD DROP OFF AND LOAD, PROCEED AND TURN RIGHT INTO LIBERTAS ROAD DROP OFF AND LOAD, PROCEED AND TURN LEFT INTO STELLENBERG ROAD DROP OFF AND LOAD, PROCEED AND PASS HANSDRIJDOM ROAD, PROCEED INTO TRADE CENTRE DROP OFF AND LOAD.

RETURN BACK THE SAME ROUTE, DROP OFF AND LOAD.

7.1.1.1 DENNEBOOM/MAMELODI EAST TAXI RANK (Origin), WATERKLOOF VIA LYNWOOD ROAD (BROOKLYN SHOPPING CENTRE) (Destination) - GPTSHMATA1918(1001MY1205O400052098)FROM DENNEBOOM/MAMELODI EAST TAXI RANK LOAD, PROCEED INTO MASAKHANE ROAD, PROCEED AND JOIN WATLOO ROAD, PROCEED AND JOIN WATER MEYER ROAD DROP OFF AND LOAD, PROCEED AND JOIN LYNBURG STREET DROP OFF AND LOAD, PROCEED AND TURN LEFT INTO GLENWOOD ROAD DROP OFF AND LOAD, TURN RIGHT INTO LYNWOOD ROAD DROP OFF AND LOAD, PROCEED STRAIGHT AND TURN LEFT INTO DUNCAN ROAD DROP OFF AND LOAD, TURN LEFT INTO CROWN STREET DROP OFF AND LOAD, PROCEED AND TURN RIGHT INTO BROOKLYN SHOPPING CENTRE DROP OFF AND LOAD.

RETURN BACK THE SAME ROUTE, DROP OFF AND LOAD.

7.1.1.1 DENNEBOOM/MAMELODI EAST TAXI RANK (Origin), ERASMUS KLOOF TAXI RANK (Destination) -GPTSHMATA1919(1001MY10011Q00052099)FROM DENNEBOOM/MAMELODI EAST TAXI RANK LOAD, PROCEED INTO MASAKHANE ROAD, TURN LEFT INTO SIMON VER MOOTEN ROAD DROP OFF AND LOAD, PROCEED STRAIGHT AND TURN LEFT INTO LYNWOOD ROAD DROP OFF AND LOAD, TURN RIGHT INTO HANS STRYDOM ROAD DROP OFF AND LOAD, PROCEED AND TURN LEFT INTO DELFY STREET DROP OFF AND LOAD, PROCEED AND TURN RIGHT INTO RUBEN STEIN ROAD DROP OFF AND LOAD, PROCEED STRAIGHT INTO ERASMUS KLOOF TAXI RANK DROP OFF AND LOAD.

RETURN BACK THE SAME ROUTE, AND DROPPING OFF AND LOAD.

7.1.1.1 DENNEBOOM STATION MAIN TAXI RANK (Origin), NEW ROAD\B3 TEMPORARY ALLOCATED TAXI RANK (Destination) - GPTSHMATA1915(1001MY13743Y00052095)FROM DENNEBOOM STATION MAIN TAXI RANK LOAD, TURN LEFT INTO TSAMAYA ROAD, TURN RIGHT INTO MAKHUBELA STREET, DROP OFF AND LOAD, TURN LEFT INTO SHABANGU STREET, DROP OFF AND LOAD, TURN RIGHT INTO SIBANDA STREET, DROP OFF AND LOAD, PROCEED AND TURN RIGHT INTO MASEHLE STREET, DROP OFF AND LOAD, TURN RIGHT INTO KUBONE STREET, DROP OFF AND LOAD,

RETURN

FROM KUBONE STREET, PROCEED INTO MAKHUBELA STREET, DROP OFF AND LOAD, PROCEED AND TURN LEFT INTO TSAMAYA ROAD, DROP OFF AND LOAD, TURN RIGHT INTO DENNEBOOM STATION MAIN TAXI RANK.DROP OFF AND LOAD.

7.1.1.2 DENNEBOOM/MAMELODI EAST TAXI RANK (Origin), WATERKLOOF VIA HYPERAMA (INFORMALTAXI RANK) (Destination) - GPTSHMATA1917(1001MY1205O400052097)FROM DENNEBOOM/MAMELODI EAST TAXI RANK LOAD, PROCEED INTO MASAKHANE ROAD, DROP OFF AND LOAD PROCEED AND JOIN WATLOO ROAD, DROP OFF AND LOAD, PROCEED AND JOIN WATER MEYER STREET, DROP OFF AND LOAD, TURN LEFT INTO GLENWOOD ROAD, DROP OFF AND LOAD PROCEED AND TURN RIGHT INTO INGERSOL ROAD DROP OFF AND LOAD, PROCEED AND JOIN LOIS AVENUE DROP OFF AND LOAD, PROCEED STRAIGHT AND TURN RIGHT INTO HYPERAMA SHOPPING CENTRE DROP OFF AND LOAD.

RETURN BACK THE SAME ROUTE TO DENNEBOOM/ MAMELODI EAST TAXI RANK DROP OFF AND LOAD.

7.1.1.2 DENNEBOOM STATION MAIN TAXI RANK (Origin), SANDS\MASEKO TEMPORARY ALLOCATED TAXI RANK (Destination) - GPTSHMATA1913(1001MY138EEQ00052086)FROM DENNEBOOM STATION MAIN TAXI RANK .TURN RIGHT INTO TSAMAYA ROAD PROCEED AND TURN LEFT INTO DR REBEIRO DRIVE, TURN RIGHT INTO

SHABANGU STREET, AND PROCEED PASS MASEKO SHOPPING CENTRE, PROCEED AND JOIN TSOMO STREET, TURN LEFT INTO SIBANDA STREET, DROP OFF AND LOAD PROCEED TO WATERKLOOF STREET.THEN JOIN TSAMAYA ROAD, DROP OFF AND LOAD, THE PROCEED TO DENNEBOOM STATION MAIN TAXI RANK,

RETURN BACK USING THE SAME ROUTES.

7.1.1.2 DENNEBOOM STATION MAIN TAXI RANK (Origin), SANDS\KUBONE TEMPORARY ALLOCATED TAXI RANK (Destination) - GPTSHMATA1914(1001MY138AP600052094)FROM DENNEBOOM STATION MAIN TAXI RANK .TURN LEFT INTO TSAMAYA ROAD ,TURN RIGHT INTO MAKHUBELA STREET,DROP OFF AND LOAD ,JOIN KUBONE STREET,PROCEED INTO H.M PITJE STREET,TURN LEFT INTO TSOMO STREET DROP OFF AND LOAD,PROCEED TO BALEBOGENG CENTRE,DROP OFF AND LOAD.

RETURN BACK USING THE SAME ROUTES.

7.1.1.2 DENNEBOOM STATION MAIN TAXI RANK (Origin), PHASE 5\RDP\LUSAKA\EXT1\EXT 5 TEMPORARY ALLOACTED TAXI RANK (Destination) - GPTSHMATA1911(1001MY1205RN00052079)FROM DENNEBOOM STATION MAIN TAXI RANK .TURN RIGHT INTO TSAMAYA ROAD PROCEED AND TURN RIGHT INTO SHILOBANE STREET DROP OFF AND LOAD,PROCEED TURN LEFT INTO HANS STRYDOM ROAD,PROCEED AND TURN RIGHT INTO HECTOR PIETERSON DRIVE DROP OFF AND LOAD.

RETURN BACK USING THE SAME ROUTES.

- 7.1.1.2 DENNEBOOM STATION MAIN TAXI RANK (Origin), MAHUBE\EXT10\EXT17 TEMPORARY ALLOCATED TAXI RANK (Destination) - GPTSHMATA1912(1001MY1000NP00052081)FROM DENNEBOOM STATION MAIN TAXI RANK .TURN RIGHT INTO TSAMAYA ROAD PROCEED AND TURN RIGHT INTO MALULEKE STREET, JOIN HANS STRYDOM,TURN LEFT IN TSAMAYA ROAD PROCEED AND TURN LEFT INTO DENNEBOOM STATION MAIN TAXI RANK.
- 7.1.1.2 DENNEBOOM STATION MAIN TAXI RANK (Origin), SHELL GARAGE\PHOMOLONG\EXT 6 TEMPORARY ALLOCATED TAXI RANK (Destination) - GPTSHMATA1909(1001MY1000GX00052075)FROM DENNEBOOM STATION MAIN TAXI RANK, LOAD, TURN RIGHT INTO TSAMAYA ROAD PROCEED AND TURN RIGHT INTO HINTER LAND DRIVE PROCEED AND PASS HANS STRYDOM ROAD, DROP OFF AND LOAD,PROCEED AND CHANGE INTO MOHWELERENG STREET PROCEED UP TO HANS STRYDOM ROAD DROP OFF AND LOAD.

RETURN1:

FROM MAHWELERENG TURN LEFT INTO HANS STRYDOM ROAD, PROCEED TURN RIGHT INTO HINTER LAND DRIVE, PROCEED TURN LEFT INTO TSAMAYA ROAD PROCEED TURN LEFT INTO DENNEBOOM MAIN TAXI RANK, DROP OFF AND LOAD.

- 7.1.1.2 DENNEBOOM STATION MAIN TAXI RANK (Origin), LION BRIDGE\MOTIMALENYORA\EXT 4 TEMPORARY ALLOCATED TAXI RANK (Destination) - GPTSHMATA1910(1001MY1001MY00052076)FROM DENNEBOOM STATION MAIN TAXI RANK .TURN RIGHT INTO TSAMAYA ROAD PROCEED AND TURN RIGHT INTO PHIRI STREET PROCEED TURN LEFT INTO HINTER LAND DRIVE PROCEED AND TURN LEFT INTO BROADWAY DRIVE ,PROCEED AND JOIN PHATUDI STREET,PROCEED TURN LEFT INTO TSAMAYA ROAD ,PROCEED NAD TURN LEFT INTO THE DENNEBOOM MAIN TAXI RANK.DROP OFF AND LOAD.
- 7.1.1.2 NELLMAPIUS MAIN TAXI RANK (Origin), PRETORIA BLOED STREET MAIN TAXI RANK (Destination) -GPTSHMATA1907A1(1000PN10010L00052073)FROM NELLMIPIUS TAXI RANK, LOAD, PROCEED ALWYN STREET, TURN RIGHT INTO OLD PRETORIA ROAD, PROCEED TRURN RIGHT INTO SILVERTON OAKLAND ROAD, PROCEED TO STORMVOEL ROAD, PROCEED TO MICHAEL BRINK ROAD, PROCEED AND TURN LEFT INTO H.F. VERWOED DRIVE, PROCEED AND TURN RIGHT INTO DOCTOR SAVAGE ROAD, PROCEDD TO BLOED STREET RANK OFFLOAD AND LOAD ALL THE WAY.

RETURN ROUTE:

FROM BLOED STREET TAXI RANK, TURN RIGHT INTO BOOM STREET, PROCEED TO DR SALVAGE ROAD, TURN LEFT INOT VOORTREKKER ROAD, PROCEED TURN RIGHT INTO FREDERIKA STREET, PROCEED AND TURN RIGHT INTO FRATES DRIVE, TURN LEFT INTO MICHAEL BRINK STREET, PROCEED TO STORMVOEL ROAD, PROCEED AND TURN RIGHT INTO SILVERTON AUCKLAND ROAD, PROCEED AND TURN RIGHT INTO PRETORIA ROAD, PROCEED AND TURN LEFT INTO ALWYN ROAD, PROCEED AND ENTER NELLMAPIUS TAXI RANK, OFFLOAD AND LOAD ALL THE WAY.

7.1.1.2 DENNEBOOM STATION MAIN TAXI RANK (Origin), BUFFERZONE/IKAGENG/PHOMOLONG/MAMELODI

EXTENSION 6 TEMPORARY ALLOCATED TAXI RANK (Destination) -

GPTSHMATA1908(1001MY1000GX00052074)FROM DENNEBOOM STATION MAIN TAXI RANK, LOAD, TURN RIGHT INTO TSAMAYA ROAD PROCEED INTO SERAPENG STREET, PASS MAMELODI DAY HOSPITAL PROCEED ,TURN LEFT INTO MOTIMALENYORA STREET, DROP OFF AND LOAD,PROCEED AND TURN RIGHT INTO POLOMETSI STREET, DROP OFF AND LOAD,TURN RIGHT INTO MOLOKOLOKO STREET DROP OFF AND LOAD ,PROCEED TURN RIGHT INTO HINTER LAND DRIVE,PROCEED AND PASS HANS STRYDOM ROAD, DROP OFF AND LOAD,PROCEED AND CHANGE INTO MOHWELERENG STREET PROCEED UP TO HANS STRYDOM ROAD DROP OFF AND LOAD.

RETURN BACK USING THE SAME ROUTES LOAD.

7.1.1.2 NELLMAPIUS MAIN TAXI RANK (Origin), BOSMAN STATION TAXI RANK (Destination) -GPTSHMATA1906(1000PN10012J00052071)FROM NELLMAPIUS TAXI RANK, LOAD, PROCEED TO ALWYN STREET, TURN LEFT INTO LESEDI STREET, PROCEED TO OLD PRETORIA ROAD, TURN LEFT INTO SIMON VERMOTEN, PROCEED AND TURN RIGHT INTO N4, PROCEED TO PRETORIUS STREET, TURN LEFT INTO PAUL KRUGER STREET,TURN RIGHT INTO SCHIDING STREET,PROCEED TO BOSMAN STATION, OFFLOAD,

RETURN BY TURNING RIGHT INTO JACOB MAREE STREET, TURN RIGHT INTO SCHOEMAN STREET, BACK INTO N4 EAST, PROCEED TURN LEFT INTO SIMON VERMOTEN, PROCEED AND TURN RIGHT INTO OLD PRETORIA ROAD, PROCEED AND ENTER NELLMAPIUS TAXI RANK, OFFLOAD AND LOAD ALL THE WAY.

7.1.1.3 NELLMAPIUS MAIN TAXI RANK (Origin), PRETORIA BLOED STREET MAIN TAXI RANK (Destination) -GPTSHMATA1907(1000PN1001OL00052072)FROM NELLMIPIUS TAXI RANK, LOAD, PROCEED INTO ALWYN STREET, TURN RIGHT INTO OLD PRETORIA ROAD, PROCEED AND TURN LEFT INTO WATERMEYER ROAD, PROCEED AND TURN RIGHT INTO N4 WEST, PROCEED TO PRETORIA STREET, PROCEED AND TURN RIGHT INTO BEATRICE STREET, PROCEEDAND TURN LEFT INTO DR SALVAGE ROAD, PROCEED TO BLOED STREET, OFFLOAD AND LOAD ALL THE WAY.

RETURN ROUTE:

FROM BLOED STREET, LOAD, TURN RIGHT INTO BOOM STREET, PROCEED AND TURN RIGHT INTO PRINSLOO STREET, PROCEED AND TURN RIGHT INOT PRINSLOO STREET, PROCEED AND TURN LEFT INTO WATERMEYER ROAD, PROCEED AND TURN RIGHT INTO PRETORIA ROAD, PROCEED AND TURN LEFT INTO ALWYN STREET, PROCEED AND ENTER NELLMAPIUS TAXI RANK, OFFLOAD AND LOAD ALL THE WAY.

7.1.1.3 NELLMAPIUS TAXI RANK (Origin), MARABASTAD\JERUSELEM TAXI RANK (Destination) -GPTSHMATA1904(1000PO1001IF00052069)FROM NELLMAPIUS TOWNSHIP MAIN TAXI RANK, LOAD, PROCEED TO ALWYN STREET, TURN RIGHT INTO OLD PRETORIA STREET,TURN RIGHT INTO HANS STRYDOM, TURN RIGHT INTO N4 WEST,PROCEED TO PRETORIUS STREET, PROCEED AND TURN RIGHT INTO BOSMAN STREET,PROCEED TURN LEFT INTO BLOEDSTREET, PROCEED TURN RIGHT INTO JERUSALEM STREET, PROCEED AND ENTER JERUSALEM TAXI RANK, OFFLOAD AND LOAD.

RETURN ROUTE:

FROM JERUSALEM TAXI RANK, LOAD, PROCEED TO BOOM STREET, PROCEED AND TURN RIGHTY INTO ANDRIES STREET, PROCEED AND TUR NLEFT INTO SCHOEMAN STREET, PROCEED TO N2 EAST, PROCEED, TURN HANS STRYDOM STREET, PROCEED AN D TURN LEFT INTO OLD PRETORIA ROAD, PROCEED AND TURN ALWYN STREET, PROCEED AND ENTER NELLMAPIUS TOWN, OFFLAOD AND LOAD ALL THE WAY.

7.1.1.3 NELLMAPIUS MAIN TAXI RANK (Origin), PRINSLOO TEMPORARY ALLOCATED TAXI RANK (Destination) -GPTSHMATA1905(1000PN1000LT00052070)FROM NELLMAPIUS MAIN TAXI RANK, LOAD, PROCEED TO ALWYN STREET, TURN RIGHT INTO OLD PRETORIA ROAD, PROCEED TO CHURCH STREET, PROCEED AND TUR NLEFT IJNTO PRINSLOO STREET, TURN RIGHT INTO PRETORIA STREET, PROCEED AND TURN RIGHT INTO VANDERWALT STREET, PROCEED TO BLOED TAXI RANK, OFFLOAD, PROCEED AND TURN RIGHT INTO BOOM STREET, PROCEED INTO PRINSLOO STREET, AND ENTER PRINSLOO STREET TEMPORARY RANK, OFFLOAD AND LOAD ALL THE WAY.

RETURN ROUTE:

FROM PRINSLOO STREET TEMPORARY TAXI RANK, LOAD, PROCEED AND TURN LEFT INTO CHURCH STREET, PROCEED TO OLD PRETORIA ROAD, PROCEED AND TURN LEFT INTO ALWYN STREET, AND ENTER NELLMAPIUS TAXI RANK, OFFLOAD AND LOAD ALL THE WAY.

7.1.1.3 DENNEBOOM/MAMELODI EAST TAXI RANK (Origin), MARABASTAD VIA GEZINA/SOUTPAN/CHAMBELIN (Destination) - GPTSHMATA1903A3(1001MY1001IF00052051)FROM MAMELODI EAST TAXI RANK, LOAD, TURN LEFT INTO TSAMAYA ROAD, TURN RIGHT INTO CROSS ROAD, PROCEED INTO LEDWABA STREET, PROCEED INTO SIBANDA STREET, TURN RIGHT INTO TSAMAYA ROAD, PASS DENNEBOOM TAXI RANK, PROCEED TO STORMVEOL ROAD, PROCEED TO MICHAEL BRINK STREET, TURN LEFT INTO D.F. MALAN, TURN RIGHT INTO

H.F VERWOED DRIVE, PROCEED AND TURN RIGHT INTO DR SALVAGE ROAD, PROCEED TURN LEFT INTO BLOED STREET, PROCEED TURN RIGHT INTO JERUSALEM STREET, PROCEED AND ENTER JERUSALEM TAXI RANK, OFFLOAD AND LOAD ALL THE WAY.

RETURN ROUTE:

FROM JERUSALEM TAXI RANK, LOAD, PROCEED TO BOOM STREET, PROCEED AND TURN LEFT INTO DR SALVAGE STREET, PROCEED AND TURN LEFT INTO VOORTREKKER ROAD, PROCEED TURN RIGHT INTO FREDERIKA STREET, PROCEED AND TURN RIGHT INTO FRATES STREET, PROCEED AND TURN LEFT INTO MICHAEL BRINK, PROCEED TO STORMVOEL ROAD, PROCEED AND TURN RIGHT INTO MASAKHANE ROAD, PROCEED INTO TSAMAYA ROAD, TURN LEFT INTO SIBANDA STREET, TURN RIGHT INTO LEDWABA STREET, PROCEED INTO CROSS ROAD, PROCEED AND TURN LEFT INTO TSAMAYA ROAD, PROCEED AND ENTER MAMELODI EAST TAXI RANK, OFFLOAD AND ALL THE WAY.

7.1.1.3 DENNEBOOM/MAMELODI EAST TAXI RANK (Origin), MARABASTAD VIA GEZINA/SOUTPAN/CHAMBELIN (Destination) - GPTSHMATA1903A4(1001MY1001IF00052052)FROM MAMELODI EAST TAXI RANK, LOAD, TURN LEFT INTO TSAMAYA ROAD, TURN RIGHT INTO CROSS ROAD, PROCEED INTO LEDWABA STREET, PROCEED INTO SIBANDA STREET, TURN RIGHT INTO TSAMAYA ROAD, PASS DENNEBOOM TAXI RANK, PROCEED TO STORMVEOL ROAD, TURN LEFT INTO SOUTPAN ROAD, PROCEED TO DR SALVAGE ROAD, PROCEED STRAIGHT INTO BLOED STREET, OFFLOAD AND LOAD, PROCEED AND TURN RIGHT INTO JERUSALEM STREET, PROCEED AND ENTER MARABASTAD MAIN TAXI RANK, OFFLOAD AND LOAD.

RETURN USING SAME ROUTE

7.1.1.3 DENNEBOOM/MAMELODI EAST TAXI RANK (Origin), MARABASTAD VIA GEZINA/SOUTPAN/CHAMBELIN (Destination) - GPTSHMATA1903A1(1001MY1001IF00052044)FROM DENNEBOOM TAXI RANK, LOAD, TURN LEFT INTO TSAMAYA ROAD, PROCEED TO STORMVOEL, PROCEED AND TURN LEFT INTO SOUTPAN ROAD, PROCEED TO BLOED STREET, OFFLOAD ONLY, TURN RIGHT INTO JERUSALEM STREET, PROCEED AND ENTER JERUSALEM TAXI RANK, OFFLOAD AND LOAD ALL THE WAY.

RETURN ROUTE:

FROM JERUSALEM TAXI RANK, LOAD, TURN RIGHT INTO BOOM STREET, PROCEED TO DR SALVAGE, PROCEED TO SOUTPAN ROAD, PROCEED AND TURN LEFT INTO SOUTPAN, PROCEED INTO MICHAEL BRINK, PROCEED TO STORMVOEL, PROCEED TO MASAKHANE ROAD, PROCEED AND TURN RIGHT INTO ZASM STREET, TURN RIGHT INTO MASAKHANE STREET, PROCEED AND ENTER DENNEBOOM TAXI RANK, OFFLOAD AND LOAD ALL THE WAY.

7.1.1.3 DENNEBOOM/MAMELODI EAST TAXI RANK (Origin), MARABASTAD VIA GEZINA/SOUTPAN/CHAMBELIN (Destination) - GPTSHMATA1903A2(1001MY1001IF00052045)FROM DENNEBOOM TAXI RANK, TURN RIGHT INTO TSAMAYA ROAD, PROCEED TO STORMVOEL ROAD,PROCEED TO MICHAEL BRINK, TURN LEFT INTO CHAMBERLIAN ROAD, PROCEED TURN RIGHT INTO SOUTPAN ROAD,PROCEED TO BLOED STREET, OFFLOAD ONLY, TURN RIGHT INTO JERUSALEM STREET, PROCEED AND ENTER JERUSALEM TAXI RANK, OFFLOAD AND LOAD ALL THE WAY.

RETURN ROUTE:

FROM JERUSALEM TAXI RANK, LOAD, TURN RIGHT INTO BOOM STREET, PROCEED TO DR SALVAGE, PROCEED TO SOUTPAN ROAD, PROCEED AND TURN LEFT INTO SOUTPAN, PROCEED TO STORMVOEL, PROCEED TO MASAKHANE ROAD, PROCEED AND TURN RIGHT INTO ZASM STREET, TURN RIGHT INTO MASAKHANE STREET, PROCEED AND ENTER DENNEBOOM TAXI RANK, OFFLOAD AND LOAD ALL THE WAY

7.1.1.3 DENNEBOOM STATION MAIN TAXI RANK (Origin), BOSMAN STATION TAXI RANK (Destination) -GPTSHMATA1902(1001MY1001K100052041)FROM DENNEBOOM STATION MAIN TAXI RANK, LOAD, PROCEED STRAIGHT INTO MASAKHANE ROAD, PROCEED STRAIGHT INTO WATLOO ROAD, PROCEED STRAIGHT INTO WATERMEYER ROAD, PROCEED AND TURN RIGHT INTO N4 WEST, PROCEED STRAIGHT INTO PRETORIUS STREET, PROCEED AND TURN LEFT INTO GORDON ROAD, LOAD AND OFFLOAD, PROCEED AND TURN RIGHT INTO DUNCAN STREET, OFFLOAD ONLY, PROCEED AND TURN RIGHT INTO LYNWOOD ROAD, LOAD AND OFFLOAD, PROCEED AND TURN RIGHT INTO PARK STREET, OFFLOAD, PROCEED AND PASS LOFTUS STADIUM, PROCEED AND TURN LEFT INTO ANDRIES STREET OFFLOAD PROCEED AND TURN RIGHT INTO BOSMAN STATION MAIN TAXI RANK, LOAD AND OFFLOAD.

RETURN USING SAME ROUTE:

7.1.1.3 DENNEBOOM/MAMELODI EAST TAXI RANK (Origin), MARABASTAD VIA GEZINA/SOUTPAN/CHAMBELIN (Destination) - GPTSHMATA1903(1001MY1001IF00052042)(A) FROM DENNEBOOM TAXI RANK, LOAD, TURN LEFT INTO TSAMAYA ROAD, PROCEED TO STORMVEOL ROAD, PROCEED TO MICHAEL BRINK STREET, TURN LEFT INTO D.F. MALAN, TURN RIGHT INTO H.F VERWOED

DRIVE, PROCEED AND TURN RIGHT INTO DR SALVAGE ROAD, PROCEED TURN LEFT INTO BLOED STREET, PROCEED TURN RIGHT INTO JERUSALEM STREET, PROCEED AND ENTER JERUSALEM TAXI RANK, OFFLOAD AND LOAD ALL THE WAY.

RETURN ROUTE:

FROM JERUSALEM TAXI RANK, LOAD, PROCEED TO BOOM STREET, PROCEED AND TURN LEFT INTO DR SALVAGE STREET, PROCEED AND TURN LEFT INTO VOORTREKKER ROAD, PROCEED TURN RIGHT INTO FREDERIKA STREET, PROCEED AND STURN RIGHT INTO FRATES STREET, PROCED AND TURN LEFT INTO MICHAEL BRIK, PROCEED TO STORMVOEL ROAD, PROCEED AND TURN RIGHT INTO MASAKHANE ROAD, PROCEED AND TURN RIGHT INTO ZASM STREET, TURN RIGHT INTO MASAKHANE STREET, PROCEED AND ENTER DENNEBOOM TAXI RANK, OFFLOAD AND LOAD ALL THE WAY.

7.1.1.3 DENNEBOOM STATION MAIN TAXI RANK (Origin), PRETORIA BLOED STREET MAIN TAXI RANK (Destination) -GPTSHMATA1901(1001MY1001OL00052037)FROM DENNEBOOM/MAMELODI EAST TAXI RANK, LOAD, TURN LEFT INTO TSAMAYA ROAD,PROCEED TO WATLOO ROAD, TURN RIGHT INTO OLD PRETORIA ROAD, PROCEED INTO CHURCH STREET, PROCEED AND TURN LEFT INTO PRINSLOO STREET,TURN RIGHT INTO PRETORIUS STREET, TURN RIGHT INTO VANDER WALT STREET, PROCEED AND TURN RIGHT INTO BLOED STREET TAXI RANK, OFFLOAD AND LOAD. OFFLOAD AND LOAD ALL THE WAY.

RETURN ROUTE:

FROM BLOED STREET MAIN TAXI RANK, LOAD, TURN RIGHT INTO PRINSLOO STREET, PROCEED AND TURN LEFT INTO VERMELEUN STREET, PROCEED INTO CHURCH STREET, PROCEED TO OLD PRETORIA ROAD, PROCEED AND TURN LEFT INTO WATLOO ROAD, TURN INTO ZASM STREET, TURN INTO MASAKHANE ROAD, PROCEED AND ENTER DENNEBOOM/ MAMELODI EAST TAXI RANK, OFFLOAD AND LOAD ALL THE WAY.

7.1.1.4 DENNEBOOM\MAMELODI MAIN TAXI RANK (Origin), PRETORIA CBD (Destination) -GPTSHMATA1901A1(1001MY1001OL00052038)ALTERNATIVE 1. FROM DENNEBOOM STATION MAIN TAXI RANK, PROCEED AND JOIN PRETORIUS STREET, COLBAYN, PROCEED AND TURN LEFT INTO HEMILTON ROAD, TURN RIGHT IN EASLYN STREET, PROCEED TO SUNNYSIDE, JOIN SKINNER STREET, TURN RIGHT VAN DER WALT STRET, PROCEED INTO BLOED STREET, PROCEED TO BLOED STREET MAIN TAXI RANK, OFFLOAD ONLY,

RETURN ROUTE:

FROM BLOED STREET MAIN TAXI RANK, TURN RIGHT INTO BOOM STREET, TURN RIGHT INTO PRINSLOO STREET, LOAD, PROCEED AND TURN LEFT INTO SCHOEMAN STREET, PROCEED STRAIGHT INTO N4 EAST, TURN LEFT INTO WATERMEYER STREET, PROCEED STRAIGHT INTO WATLOO ROAD, PROCEED AND TURN LEFT INTO ZASM STREET, PROCEED AND TURN RIGHT INTO MASAKHANE STREET, PROCEED AND ENTER DENNEBOOM STATION MAIN TAXI RANK. OFFLOAD AND LOAD.

7.1.1.4 Silverton (Old Pretoria Rd) (Origin), EASTLYN PLAZA MAIN TAXI RANK (Destination) -GPTSH(MATA)1936(1000PH1001TZ00170565)From Silverton station on Moreleta street proceed straight towards west turn right into Dykor street proceed straight, turn left into Stormvoel street proceed straight turn right into Malgas road and turn left into East Lynn taxi rank. Drop off and load all the way.
B. From Silverton station on Moreleta street towards west proceed straight turn right into Cresswell street proceed turn left into koedoespoort street proceed straight into Baviaanspoort road and turn left into Malgas street and turn left into East Lynn taxi tank. Drop off and load all the way.

7.1.1.4 Silverton (Old Pretoria Rd) (Origin), Silverton (Old Pretoria Rd) (Destination) -GPTSH(MATA)1937(1000PH1000PH00170570)FROM SILVERTON RAILWAY STATION TO AROUND SILVERTON AREA

From Silverton station on Moreleta street towards west proceed straight turn left into Cresswell street proceed turn right into Pretoria Road proceed straight turn left into Cussonia street proceed straight turn left into Onida street proceed join Fakkel street proceed straight turn left into Moreleta street to Silverton station load and off load. Drop off and load all the way.

B. From Silverton station on Moreleta street toward west into Dykor street proceed straight turn left into Pretoria street proceed and turn right into Fakkel street proceed and turn left into President street proceed straight turn left into Van wyk street proceed straight turn left into Jansmyn street proceed and turn right into Fountain street proceed turn left into Moreleta street. Proceed up to Silverton station informal taxi rank, drop off and load all the way.

7.1.1.4 DENNEBOOM STATION MAIN TAXI RANK (Origin), DENNILTON MAIN TAXI RANK* (Destination) -GPSTH(MATA)1933 (1001MY10020G00170533)FROM DENNEBOOM/ MAMELODI EAST TAXI RANK LOAD, TURN RIGHT INTO TSAMAYA ROAD, PROCEED AND TURN LEFT INTO BAVIAAN ROAD, PROCEED STRAIGHT AND JOIN MOLOTO, PROCEED AND PASS MOLOTO VILLAGE, PROCEED AND TURN LEFT INTO KWAMHLANGA TAXI RANK, OFF LOAD AND RETURN BACK TO MOLOTO ROAD, PROCEED AND TURN RIGHT INTO DENNILTON ROAD, PROCEED AND OFFF LOAD AT MOTHETSI SHOPPING CENTER, PHILADELPHIA HOSPITAL, TURN RIGHT INTO VERINA ROAD, TURN LEFT INTO DENNILTON TAXI RANK, OFFLOAD AND LOAD.

RETURN BACK SAME ROUTE TO DENNEBOOM /MAMELODI EAST TAXI RANK.

7.1.1.4 DENNEBOOM\MAMELODI MAIN TAXI RANK (Origin), CENTURION TAXI RANK (Destination) -

GPTSH(MATA)1935(1001P91001KT00170561)ALTERNATIVE: From N1 turn left into Rigel Avenue, turn right into Rigel Avenue proceed straight and turn left into Nepture street proceed and turn left into Orion street and turn right into Muskejaad street proceed turn right into Cliff street proceed into Skilpal street proceed and turn left into Elephant street proceed and turn left into Cliff street.

Proceed and off rand into Delmas Road turn right into Hans strydom proceed and join M10 Sunderland Ridge turn left into Kruger Avenue turn right into Hofmeyer turn left into Botha Avenue proceed and turn right into M19 Cantonment Road.

Proceed and join Rabie proceed and turn left into Jean Avenue proceed and turn right into Hendrick Verwoed Avenue. Proceed and turn left into Embarkment road proceed and turn right into Gordon Hood and turn left into Heuwel Avenue proceed and turn right into Mike Crawford street proceed into Centurion taxi rank.

RETURN ROUTE FROM CENTURION TO MAMELODI

Nellmapius to John Voster.

From Centurion main taxi rank proceed and turn right into South street proceed and turn right into Heuwel street proceed and turn left into John Voster proceed and turn left into Nellmapius road proceed straight pass R21 proceed and turn left into Delmas Road proceed and turn right into N1 north proceed and join N4 proceed and turn left into Water Meyer proceed and join Watloo Road proceed and turn right into Tsamaya Road, proceed and turn right into Denneboom main taxi rank.

7.1.1.4 DENNEBOOM\MAMELODI MAIN TAXI RANK (Origin), DE LA REY (Lyttleton Manor) (Destination) -

GPTSH(MATA)1938(1001P91372YD00170574)ALTERNATIVE

From Denneboom – Simon Ver Mooten turn left proceed – drop and load on corner Hans Strydom (M10) and R104 (Bronkhorstpruit) proceed straight drop and load into Mooiplaas A.H. proceed into Pienaarspoort A.H. area drop and load proceed and turn right on R515 (R25) Kempton park.

Proceed into Bapsfontein A.H. Road. Proceed drop & load in Donkerhoek A.H. area proceed drop/load in Boschkop A.H. area proceed drop/load in Kanana informal settlement area.

Proceed and turn left into R25 drop/load on Rietfontein A.H. area proceed drop/load in Dorstfontein A.H. area proceed drop/load in Vaalbank A.H. area. Proceed and turn left into Dela Ray street proceed turn right into Lamhan street informal taxi rank.

Return the same route drop off and load all the way.

RETURN ROUTE

From Onbekend informal taxi rank proceed straight on R25 Bronkhorstpruit Road proceed and pass corner M6 and R25 informal taxi rank proceed on R25 north and turn left into R515 (R25) proceed and turn left into R104 proceed and turn right into Hans Strydom proceed into Mamelodi East taxi rank drop off and load all the way.

7.1.1.4 DENNEBOOM/MAMELODI EAST TAXI RANK (Origin), SOSHANGUVE (SOSHANGUVE) (Destination) -

GPTSH(MATA)1936A(1001QA1000MW00170899)From Denneboom Taxi Rank in Mamelodi via Stormvoel Road into N1 High way join to Bakwena Platinum Road- join Mabopane High Way (R80) – join Commissioner Street- proceed and turn right into Buitekant Street – proceed and turn left into Rietgat Taxi Rank and back to Mamelodi using the same route off loading only.

From Rietgat Taxi rank in Soshanguve- turn right into Buitekant Street- proceed into Commissioner Street – join Mabopane High Way (R80) join Bakwena Platinum Road join N1 High Way into Stormvoel Road turn right into Denneboom Taxi rank off loading only and return back to Soshanguve using the same route. ALTERNATIVE ROUTE

From Denneboom Taxi Rank in Mamelodi turn left into Stormvoel road, proceed with Stormvoel road, turn right into N1 Pietersburg High Way proceed and turn left into Walmanstal R163 road proceed and turn right into Hammanskraal R101 road, turn right into Rooival R101 road proceed and turn right into Soutpans M35 road, proceed and turn left into Soshanguve road and turn right into Commissioner road proceed and turn right into Buitekant Street proceed and turn left into Rietgat Taxi Rank in Soshanguve and return using the same route(back to denneboom taxi rank) in Mamelodi.

- 7.1.1.4 MAMELODI EAST TEMPORARY ALLOCATED TAXI RANK (Origin), ROSSLYN MAIN TAXI RANK (Destination) -GPTSH(MATA)1931A1(10024D1001Q600170903)From Mamelodi East informal Taxi Rank join Baviaan Road proceed and turn left into Zambezi/ cullinan Road proceed, drop and load at Baviaanspoort, kameeldrift, Zambezi Shopping mall, kolonade, Sinoville proceed and turn right into Lavender road, turn left into Onderstepoort, proceed and pass Akasia proceed and join Brits Road proceed and join Rosslyn road proceed and turn left into Rosslyn Shopping Centre proceed and turn left into Rosslyn Taxi Rank drop and load all the way.
- 7.1.1.4 DENNEBOOM STATION MAIN TAXI RANK (Origin), Ga-Kgapane (Duiwelskloof) (Destination) -GPTSH(MATA)1939(1001MY1208Q810278267)DENNEBOOM /MAMELODI EAST TAXI RANK. GA-KGAPANE MAIN TAXI RANK FROM DENNEBOOM/MAMELODI EAST TAXI RANK, LOAD, TURN LEFT INTO TSAMAYA ROAD, PROCEED STRAIGHT AND JOIN STORMVOEL ROAD, TURN RIGHT INTO N1 NORTH, OFFRAMP INTO TZANEEN ROAD, PROCEED AND PASS PIETERSBURG, TURN RIGHT INTO SOLOMON DALE ROAD, PROCEED AND PASS MOEKETSI RAILWAY STATION, JOIN DUIWELKLOOF ROAD, TURN LEFT INTO MODJADJI DRIVE , TURN LEFT INTO GA-KGAPANE MAIN TAXI RANK. OFF-LOAD AND LOAD. RETURN BACK SAME ROUTE TO DENNEBOOM /MAMELODI EAST TAXI RANK.
- 7.1.1.4 DENNEBOOM/MAMELODI EAST TAXI RANK (Origin), Cullinan (Oak Ave & R513) (Destination) -GPTSH(MATA)1930(1001QA1000Q210120460)FROM DENNEBOOM/ MAMELODI EAST TAXI RANK LOAD, TURN RIGHT INTO TSAMAYA ROAD, PROCEED AND TURN LEFT INTO BAVIAAN ROAD, PROCEED AND RIGHT INTO

CULLINAN ROAD, PROCEED STRAIGHT INTO CULLINAN SHOPPING CENTRE DROP OFF AND LOAD, AND RETURN BACK SAME ROUTE TO DENNEBOOM /MAMELODI EAST TAXI RANK.

1) AOGPGP0127634 2) MATOME PATRICK NKUNA 1 8404295506089

4) not available New OL

6)

Mamelodi Local Long Distance Taxi Association 5) 1 x 15 (Seating) Gazette Number: GPGTSHW914 (17 Jul 2019)

3) 40659 EXT 20, MAMELODI, TSHWANE, 0122

7.1.) Proposed List of Routes

7.1.1.) Minibus taxi-type service

7.1.1.1. DENNEBOOM STATION MAIN TAXI RANK (Origin), FALBANK MAIN TAXI RANK* (Destination) -GPTSH(MALLDTA)2008.INP(1001MY10021S00056759)FROM DENNEBOOM STATION MAIN TAXI RANK, LOAD, TURN RIGHT INTO TSAMAYA ROAD, PROCEED AND TURN LEFT INTO HANS STRYDOM STREET, PROCEED STRAIGHT INTO R573, PROCEED AND TURN RIGHT INTO MOLOTO ROAD, PROCEED TO MOLOTO VILLAGE, OFFLOAD, PROCEED AND TURN INTO R568, PROCEED AND TURN LEFT INTO VALBANK ROAD, PROCEED AND TURN RIGHT INTO VALBANK MAIN TAXI RANK. OFFLOAD AND LOAD.

RETURN BACK USING SAME ROUTE

7.1.1.2. DENNEBOOM STATION MAIN TAXI RANK (Origin), BRONKHORSPRUIT MAIN TAXI RANK (Destination) -GPTSH(MALLDTA)2010.INP(1001MY10020800056761)FROM DENNEBOOM STATION MAIN TAXI RANK, LOAD, TURN LEFT INTO MASAKHANE ROAD, PROCEED STRAIGHT INTO WATLOO ROAD, TURN LEFT INTO CHURCH STREET, PROCEED SILVERTON, PROCEED INTO PRETORIA STREET, LOAD, PROCEED AND TURN LEFT INTO KRUGER STREET, PROCEED AND TURN RIGHT INTO BRONKHOSPRUIT MAIN TAXI RANK, OFFLAOD AND LOAD,

RETURN USING THE SAME ROUTE.

7.1.1.3. DENNEBOOM STATION MAIN TAXI RANK (Origin), MACHIDING MAIN TAXI RANK* (Destination) -GPTSH(MALLDTA)2006.INP(1001MY10021Q00056755)FROM DENNEBOOM STATION MAIN TAXI RANK, LOAD, TURN RIGHT INTO TSAMAYA ROAD, TURN LEFT INTO HANS STRYDOM ROAD, PROCEED STRAIGHT INTO R573, PROCEED AND TURN RIGHT INTO MOLOTO ROAD, PROCEED AND PASS KWA MHLANGA, PROCEED AND TURN RIGHT INTO DENILTON TAXI RANK, OFFLOAD ONLY, PROCEED AND TURN RIGHT INTO MOLOTO ROAD, PROCEED AND TURN LEFT INTO MACHIDING ROAD, PROCEED AND TURN RIGHT INTO MOLOTO ROAD, RIGHT INTO DENILTON TAXI RANK, OFFLOAD ONLY, PROCEED AND TURN RIGHT INTO MACHIDING MAIN TAXI RANK, OFFLOAD AND LOAD.

RETURN BACK USING SAME ROUTE:

7.1.1.4. DENNEBOOM STATION MAIN TAXI RANK (Origin), KWANDEBELE – KWA MHLANGA MAIN TAXI RANK* (Destination) - GPTSH(MALLDTA)2007.INP(1001MY10021R00056758)FROM DENNEBOOM STATION MAIN TAXI RANK, LOAD, TURN RIGHT INTO TSAMAYA ROAD, PROCEED AND TURN LEFT INTO HANS STRYDOM ROAD, PROCEED STRAIGHT R573, PROCEED AND TURN RIGHT INTO MOLOTO ROAD, PROCEED AND TURN LEFT INTO KWA MHLANGA TAXI RANK, OFFLOAD AND LOAD.

RETURN BACK USING SAME ROUTE.

7.1.1.5. DENNEBOOM STATION MAIN TAXI RANK (Origin), MAMELODI DENNEBOOM TAXI RANK (Destination) -GPTSH(MALLDTA)2004(1001MY1001KB00056750)FROM DENNEBOOM TAXI RANK , LOAD AND TURN RIGHT INTO TSAMAYA ROAD , OFFLOAD AND LOAD , PROCEED TO MAHUBE VALLEY , TURN RIGHT INTO BOKAMOSO ROAD , OFFLOAD AND LOAD , PROCEED AND TURN RIGHT INTO HECTOR PETERSON STREET , OFFLOAD AND LOAD , PROCEED AND TURN LEFT INTO TSAMAYA ROAD , OFFLOADN AND LOAD ALONG THE WAY ,AND TURN LEFT INTO DENNEBOOM TAXI RANK , OFFLOAD AND LOAD.

RETURN USING SAME ROUTE

7.1.1.6. DENNEBOOM STATION MAIN TAXI RANK (Origin), MAMELODI DENNEBOOM TAXI RANK (Destination) -GPTSH(MALLDTA)2005(1001MY1001KB00056751)FROM DENNEBOOM TAXI RANK TURN RIGHT INTO TSAMAYA ROAD, PROCEED AND TURN RIGHT INTO SHILOVANE STREET, PROCEED AND TURN LEFT INTO HANS STRYDOM STREET, PROCEED AND TURN RIGHT INTO HECTOR PETERSON, PROCEED AND PASS PHASE 5 SECTION, PROCEED TO SECTION 11, OFFLOAD AND LOAD, PROCEED TO SECTION EXTENTION 22, OFFLOAD AND LOAD AFTER TRAFFIC CIRCLE MAKE A U-TURN INTO HECTOR PETERSON AND RETURN USING THE SAME ROUTE.

7.1.1.7. DENNEBOOM STATION MAIN TAXI RANK (Origin), MAMELODI DENNEBOOM TAXI RANK (Destination) -GPTSH(MALLDTA)2003(1001MY1001KB00056749)FROM DENNEBOOM TAXI RANK LOAD AND PROCEED AND TURN RIGHT INTO TSAMAYA, PROCEED AND TURN RIGHT INTO BUFFERZONE SECTION, OFFLOAD AND LOAD, PROCEED TO IKAGENG SECTION, OFFLOAD AND LOAD, PROCEED TO EXTENTION 6, OFFLOAD AND LOAD ALL THE WAY, PROCEED TO EXTENTION 5, OFFLOAD AND LOAD.

RETURN ROUTE, FROM EXTENTION 5 TO DENNEBOOOM, FROM EXTENTION FIVE LOAD, RETURN USING THE SAME ROUTE, LOADING AND OFFLOADNG ALL THE WAY.

7.1.1.8. MAMELODI DENNEBOOM TAXI RANK (Origin), Daveyton Square (Daveyton Square) (Destination) -

GPTSH(MALLDTA) 2113(1001KB1000P610195630)From Mahube Maxcity Taxi Rank turn left into M8 proceed to Hans Strydom (Solomon Mahlangu) M10 road load and offload, pass Vista University load and offload proceed to Nellmaphius load and offload proceed to Trade Centre Six Fountains load and offload, proceed turn left into Graham road M6 (Onbekend), proceed pass Silverlakes offload and turn into R25 load and offload, proceed pass Wellbekend Police Station load and offload, turn left into R50 Delmas road proceed and turn right into Hollfontein road proceed into Ethwathwa proceed into Esselen street load and offload, proceed into the Circle turn left and proceed into SquareTaxi Rank load and offload using the same route back to Mamelodi Maxcity Taxi Rank.

On return:From Square Mall Taxi Rank turn right into Esselen street straight to the Circle Jan Heald street proceed straight to Kingsway road and turn right into Pretoria R51, proceed straight into M44 Bronkhorspruit road and turn left into Pamona M32, proceed straight into R24 and turn right, proceed into R21 to N1 North, proceed into N4 East ramp, proceed into Watermeyer off ramp North, proceed straight into Watloo road over Masakhane Bridge into Tsamaya turn right into Denneboom Taxi Rank load and offload, proceed into Tsamaya turn right and proceed to Mahube Maxcity Taxi Rank, turn back using the same route to Daveyton Square Taxi Rank.

From Square Mall Taxi Rank turn right into Esselen street straight to the Circle Jan Heald street proceed straight to Kingsway road and turn right straight to Springs road R51 turn right into M44 Bronkhorspruit road, turn left into M32 Pamona road, proceed into R23 and proceed into R21 to N1 North, proceed into Stormvoel offramp, proceed and turn right into Stormvoel road, proceed into baviaanspoort and turn left and proceed turn right into Eastlynn Satelite Taxi rank load and offload, proceed into Stormvoel road proceed load and offload pass Eersterust load and offload, proceed into Denlyn Satelite Taxi Rank load and offload, proceed into Tsamaya road turn right into Denneboom Taxi Rank load and offload, proceed to Mahube Maxcity Taxi Rank.

7.1.1.9. MAHUBE VALLEY (MAMELODI EAST) (Origin), Akasia (Northern Pretoria) (Destination) -

GPTSH(MALLDTA)2012A1(1000PR1201GG00195633)From Mamelodi East Taxi Rank (Mahube) turn left into Tsamaya Drive proceed at Balebogeng turn right into Cross Street proceed turn left into Ledwaba street proceed turn left into Sibande street proceed turn left into Tsomo Street proceed at the Traffic Circle turn left into Shabangu Street proceed at Maseko temporary allocated Taxi Rank load and turn right into Pitje Street proceed at Traffic Circle turn left into Sekhukhune Street proceed at Traffic Circle turn right into Kubone Street proceed at Traffic Circle turn left into Maphalla Street proceed at Traffic Circle load and turn left into Denneboom Drive proceed turn right at Stormvoel Road proceed turn right Jan Cotzee Street proceed at Spar Shopping Centre offload proceed at Baviaan Road turn right proceed turn left into Zambezi Drive using our original Road to Akasia and back.

7.1.1.1 MAHUBE VALLEY (MAMELODI EAST) (Origin), CENTURION CBD MAIN TAXI RANK (Destination) -

GPTSH(MALLDTA)2114(1000PR1001U900195631)From Mahube Maxcity Taxi Rank turn left to Hans Strydjom Road proceed turn left into Hector Peterson Avenue proceed to Lusaka at Trafic Circle on Konyane Street offload and load and get back to Hector Peterson Road proceed into Hector Peterson Avenue proceed past Kgarara Avenue on the left proceed past Tepanyeko Avenue on the right proceed pick - up at corner at Tshukudu street next to Victory General Dealer proceed past Meetsee – A – Bophelo Primary School on the right proceed past Benjamin Seema street proceed past Maswanganye street proceed past Benjamin Seema street on the right proceed Shubane Street on the left past Napasadi Street on the right proceed past the clinic on the left past Ndwandwa Street on the right past Rev. Smith Street on the right turn left into Hans Strydjom proceed past Shilovane Street proceed past Mohwelere street / Hintercand Avenue and Vista University Campus on the right proceed past Hartherland Landfill Road on the left proceed past Nellmapuis on the right proceed past Alwyn street on the right proceed past Pretoria road (104) proceed and turn right into the N4 Pretoria highway past Gateway industrial park on the right proceed to Simon Vermooten drive off- ramp on the left past Rousseau road off - ramp on the left past Watermeyer street off -ramp on the left proceed past CSIR on the left and turn left into the (N1) Johannesburg proceed past the King highway bridge proceed past Meiring Nause (M6) off - ramp on the laft proceed past Lynnwood road off- ramp on the left past Garsfontein road bridge (M10) proceed past Rigel Avenue off-ramp on the left proceed past OR Tambo International Airport (21) proceed at (M18) Botha Avenue. From (N1) Johannesburg South proceed on (M18) Botha Avenue and turn right into Alexandra roads proceed past Jean Avenue proceed past Agri company offices on the right offload and load proceed and turn left into john Vooster Drive (M17) proceed past the engine garage on the right proceed past the highveld Spar shopping centre on the right offload and load proceed past Golf Estate on the left offload and load proceed past Golf Estate on the left offload and load past Damelin College on the right on the right and proceed past Nellmapius Raod and turn right into South downs Mall drop off and load proceed and back with John Vooster Drive (M17) to the CBD Taxi Rank, Centurion Drop Off. RETURN JOURNEY

Pick- up from the CBD Taxi Rank in Centurion turn right into Lechen Avenue and turn right into South Street past

Continental Tyres and Tiger Wheel and tyre and turn right into Heuwel Street proceed and turn left into John Vooster Drive 0(M17) proceed past the Centurion gate Mall and turn left into (N1) Polokwane Highway and proceed in the same route in reverse and drop – off Lusaka at the Traffic Circle on Kenyana street.

- 7.1.1.1 MAMELODI DENNEBOOM TAXI RANK (Origin), Akasia (Northern Pretoria) (Destination) -GPTSH(MALLDTA)2012(1001KB1201GG00170129)MAMELODI TO WONDERPARK FROM MAMELODI EAST TAXI RANK(MAHUBE) TURN RIGHT INTO HANS STRYDJOM, TURN LEFT INTO BAVIAANSPOORT WEG, PROCEED INTO ZAMBESI DRIVE, PROCEED PASS KOLONADE SHOPPING COMPLEX OFFLOADING, PROCEED PASS SINOVILLE. OFFLOAD AND PROCEED PASS WONDERBOOM STATION, OFFLOAD AND TURN LEFT INTO GERITZ MARITZ STREET, PROCEED AND TURN LEFT INTO BRITS ROAD, PROCEED AND TURN RIGHT INTO WONDERPARK SHOPPING CENTRE. OFFLOAD AND LOAD, RETURN BACK TO MAMELODI EAST (MAHUBE) TAXI RANK USING THE SAME ROUTE.
- 7.1.1.1 DENNEBOOM STATION MAIN TAXI RANK (Origin), Monsterloos (Greater Groblersdal Rural) (Destination) -GPTSH(MALLDTA)2011(1001MY520B5S10170127)FROM DENNEBOOM TAXI RANK VIA TSAMAYA ROAD, TURN LEFT AT HANS STRYDJOM ROAD, PROCEED AND JOIN R573 ROAD, TURN RIGHT AT MOLOTO ROAD, PROCEED STRAIGHT PAST KWAMHLANGA, TURN RIGHT AT MOTETI ROAD PAST PHILADELPHIA HOSPITAL. TURN LEFT AT R25 ROAD, PROCEED RIGHT AT R33 ROAD AND PROCEED PAST GROBLERSOAL THROUGH JAN VAN RIEBECK STREET, TURN LEFT AT MOTETEMA ROAD, PROCEED PAST MOTETEMA, PROCEED PAST TAFELKOP, TURN RIGHT AT R759 ROAD PROCEED AND GET INTO MONSERLUS TAXI RANK, OFFLOAD AND LOAD RETURN BACK TO DENNEBOOM TAXI RANK USING THE SAME ROUTE.
- 7.1.1.1 Eerste Fabrieke (Eerste Fabrieke Station) (Origin), NELLMAPIUS MAIN TAXI RANK (Destination) -GPTSH(MALLDTA)2116(1000PP1001Q900195635)EERSTE FABRIEKE TAXI RANK TO LUSAKA VIA NELLMAPUIS From Eerste Fabrieke Taxi rank proceed turn left into Alwyn Street load and offload proceed into Traffic circle load and offload turn left into Hanstrydom road load and offload proceed turn right into Hatherley road load and offload proceed into Hatherley Cemetry and surrounding sections (Areas) load and offload turn and return back to Hanstrydom turn right proceed load and offload proceed turn right into Mohwelere Street load and offload proceed turn right to Hanstrydom proceed load and offload into Mahube Valley Maxcity proceed to StoffelPark load and offload return using the same route to Eerste Fabrieke Station.
- 7.1.1.1 DENNEBOOM/MAMELODI EAST TAXI RANK (Origin), DENNEBOOM/MAMELODI MAIN TAXI RANK (Destination) -GPTSH(MALLDTA)2115(1001QA1001P900195634)Dennboom into Tsamaya road and turn left and proceed into Stormvoel road proceed and pass Eersterus load and offload and proceed straight to East Lynn load and offload and proceed into Traffic Circle turn right into Fry Street proceed and turn left into Benswart Street proceed into Cordonia street offload and load proceed into Waverley Mall load and offload turn left into Heritzog proceed into Frates road and turn left load and offload proceed into Benswart Street turn right load and offload proceed into D. F. Malan Drive proceed into Mayville mall load and offload using Van Rensberg road turn right Mansfield Ave proceed into Fred Nicholson Street load and offload proceed pass Eugen Marais Hospital load and offload proceed cross Voortrekker road load and offload turn right into Hendrick Verwoed Drive proceed and turn left into Benswart road load and offload proceed and turn left into Stormvoel road load and offload proceed pass EastLynn load and offload pass Eersterus load and offload proceed into Treed into Denneboom.
- 7.1.1.1 DENNEBOOM STATION MAIN TAXI RANK (Origin), CENTURION CBD MAIN TAXI RANK (Destination) -GPTSH(MALLDTA)2117(1001MY1001U900195637)From DenneboomTaxi rank turn left into Tsamaya Road proceed at Masakhane Bridge ¡V turn left into Watloo road proceed and join Watermeyer road, turn right into N4 highway proceed and turn left into N1 Johannesburg highway ¡V proceed until John Vorster Drive offramp ¡V proceed until Lenchen Avenue North ¡V turn right and turn left into Centurion Taxi Rank and return (Back to Denneboom) turn into South street and turn left into Hendrick Verwoed (R25)street change into John Vorster drive Witbank and proceed / turn left into Watermeyer road ¡V change into Watloo road and turn left into Zasm road into Denneboom Taxi Rank. fæ ALTENATIVE ROAD FROM DENNEBOOM TO CENTURION TAXI RANK From Denneboom Taxi rank turn left to Tsamaya road, proceed straight to Sternvoort Road ¡V turn left into Petrolium road, proceed, turn right to Watloo Road, turn left into Pretoria Road proceed and turn right into Hans Strydjom road ¡V

proceed straight and join Delmas road join Littleton road iV turn right into Centurion Taxi rank iV offload and load turn right into Botha street, again go back to Denneboom Taxi Rank in Mamelodi using the same route. fæ ALTENATIVE ROAD FROM CENTURION TO DENNEBOOM TAXI RANK

Turn left into Botha Ave, proceed turn right into M10, left into Sunderland Ridge, proceed to M10 Garsfontein, proceed pass R21, proceed pass M29 proceed pass M57, proceed pass M50 Delmas Road, proceed pass M33 into Lynwood Ridge, proceed pass M30 into Menlyn proceed pass Gildah Street proceed pass S. T. Barnard Road proceed pass M11 Atterbury Road proceed pass M6 Onbekend Road, proceed pass Silverlake, proceed to Circle pass over N4 Witbank Highway turn into Pretoria Road, proceed turn left into Simon Vermoeten Road ¡V proceed into Watlooo Road and turn into right into Tsamaya Road into Denneboom Taxi Rank.

7.1.1.1 DENNEBOOM STATION MAIN TAXI RANK (Origin), BELLE OMBRE MAIN TAXI RANK (Destination) -GPTSH(MALLDTA)2001(1001MY1001R900056743)FROM DENNEBOOM STATION MAIN TAXI RANK, LOAD, TURN LEFT INTO TSAMAYA ROAD, PROCEED INTO STORMVOEL ROAD, PROCEED TO WATLOO STATION, OFFLOAD

AND LOAD, PROCEED TO EERSTERUS STATION, OFFLOAD AND LOAD, PROCEED TO EASTLY SHOPPING CENTER, OFFLOAD AND LOAD, PROCEED AND TURN LEFT INTO C.R SWART AVENUE, PROCEED TO KILNER PARK SHOPPING CENTER, OFFLOAD AND LOAD, PROCEED AND TURN RIGHT INTO SOUTPANSBERG ROAD, OFFLOAD AND LOAD, PROCEED TO QUEENSWOOD SHOPPING CENTER, OFFLOAD AND LOAD, PROCEED TO RIETEN DALE OLD AGE HOSPITAL, OFFLOAD AND LOAD, PROCEED STRAIGHT INTO DOCTOR SAVAGE ROAD, TURN RIGHT INTO BLOED STREET, PROCEED TO BLOED STREET TAXI RANK, OFFLOAD, PROCEED AND TURN RIGHT INTO JERUSALEM STREET, OFFLOAD, TURN RIGHT INTO BOOM STREET, OFFLOAD, PROCEED TO MARABASTAD/BELLE OMBRE MAIN TAXI RANK, OFFLOAD AND LOAD, RETURN BACK USING THE SAME ROUTE.

7.1.1.1 DENNEBOOM STATION MAIN TAXI RANK (Origin), BELLE OMBRE MAIN TAXI RANK (Destination) -GPTSH(MALLDTA)2001.A1(1001MY1001R900056746)FROM DENNEBOOM STATION MAIN TAXI RANK, LOAD, TURN LEFT INTO TSAMAYA ROAD, PROCEED INTO STORMVOEL ROAD, PROCEED TO WATLOO STATION, OFFLOAD AND LOAD, PROCEED TO EERSTERUS STATION, OFFLOAD AND LOAD, PROCEED TO EASTLY SHOPPING CENTER, OFFLOAD AND LOAD, PROCEED AND TURN LEFT INTO C.R SWART AVENUE, PROCEED INTO MICHEAL BRINK STREET, PROCEED TO VILLERIA, DROP OFF AN DLOAD, PROCEED TO GEZINA, DROP OFF AND LOAD, PROCEED AND TURN LEFT INTO HF VERWOERD 9TH AVENUE, DROP OFF AND LOAD, TURN RIGHT INTO DOCTOR SAVAGE ROAD, PROCEED TO HF VERWOERD HOSPITAL, DROP OFF AND LOAD, PROCEED AND TURN RIGHT INTO BLOED STREET, PROCEED TO PRINSLOO TAXI RANK, OFFLOA, PROCEED AND TURN RIGHT INTO JERUSALEM STREET, PROCEED AND TURN RIGHT INTO BOOM STREET, OFFLOAD, PROCEED TO MARABASTAD/BELLE OMBRE MAIN TAXI RANK, OFFLOAD AND LOAD,

RETURN ROUTE:

FROM MARABASTAD/BELLE OMBRE MAIN TAXI RANK, LOAD, TURN LEFT INTO BOOM STREET, TURN LEFT INTO VOORTEKKER ROAD, PROCEED AND TURN RIGHT INTO FREDERIKA STREET, OFFLOAD AND LOAD, TURN RIGHT INTO FRATES STRET, PROCEED AND TURN LEFT INTO MICHAEL BRINK STREET, OFFLOAD AND LOAD,...CONTINUE USING SAME ROUTE AS TAKEN WHEN COMING TO BELLE OMBRE, ALL THE WAY BACK TO DENNEBOOM STATIO MAIN TAXI RANK.

7.1.1.1 DENNEBOOM STATION MAIN TAXI RANK (Origin), Pretorius & Van Der Waldt (Pretorius & Van Der Waldt) (Destination) - GPTSH(MALLDTA)2002(1001MY1000L800056748)FROM DENNEBOOM STATION MAIN TAXI RANK, LOAD, TURN LEFT INTO MASAKHANE ROAD, PROCEED STRAIGHT INTO WATLOO ROAD, TURN RIGHT INTO PRETORIA STREET, PROCEED TO SILVERTON, OFFLOAD AND LOAD, PROCEED STRAIGHT INTO CHURCH STREET, OFFLOAD AND LOAD, PROCEED AND TURN RIGHT INTO VAN DER WALT STREET, OFFLOAD AND LOAD.

RETURN ROUTE:

FROM PRETORIA VAN DER WALT STREET INFORMAL TAXI, LOAD, TURN RIGHT INTO BOOM STREET, TURN RIGHT INTO PRINSLOO STREET, PROCEED AND TURN LEFT INTO CHURCH STREET,...PROCEED USING THE SAME ROUTE BACK TO DENNEBOOM STATION MAIN TAXI RANK.

5) 1 x 15 (Seating)

Gazette Number: GPGTSHW914 (17 Jul 2019)

1) AOGPGP0127634 2) MOHANA KATLEGO LLOYD MASHISHI3) 99 MOSWANA STREET, LOTUS GARDENS, 8 8909235335084 TSHWANE, 0008 Atteridgeville Saulsville Taxi Owners Association

- 4) not available New OL
- 6)

7.1.) Proposed List of Routes

- 7.1.1.) Minibus taxi-type service
- 7.1.1.1. MPHALANE MAIN TAXI RANK (Origin), BLOED STREET RETAIL PARK MAIN TAXI RANK (Destination) -GPTSHASTOA0201(1000K01001Q500052573)FROM MPHALANE MAIN TAXI RANK,LOAD,TURN INTO RIGHT INTO MAUNDE STREET,TURN LEFT INTO HLAHLA STREET,TURN RIGHT INTO MAREKA STREET,JOIN SEISO STREET,TURN RIGHT INTO R104, PROCEED ,DROP OFF AND LOAD,TURN LEFT INTO BOOM STREET,TURN LEFT INTO ANDRIES STREET,TURN RIGHT INTO VERMEULIN STREET,TURN LEFT INTO DU-TOIT STREET, ENTER BLOED STREET RETAIL PARK MAIN TAXI RANK.

RETURN:

FROM PRETORIA RETAIL PARK MAIN TAXI RANK,LOAD,TURN LEFT INTO BLOED STREET,TURN LEFT INTO DF MALAN ROAD,TURN RIGHT INTO R104, DROP OFF AND LOAD,PROCEED STRAIGHT,TURN LEFT INTO SEISO STREET,JOIN MAREKA STREET,TURN LEFT INTO HLAHLA STREET, TURN RIGHT MAUNDE STREET,DROP OFF AND LOAD ,PROCEED INTO EXTENTION 6,7,17 DROP OFF ONLY,RETURN BACK TO MPHALANE MAIN TAXI RANK.

7.1.1.2. MPHALANE MAIN TAXI RANK (Origin), BLOED STREET RETAIL PARK MAIN TAXI RANK (Destination) -

GPTSHASTOA0201A1(1000K01001Q500052574)ALTERNATIVE:A1

FROM MPHALANE MAIN TAXI RANK,LOAD,TURN RIGHT INTO R104,TURN LEFT INTO PAND ROAD,DROP OFF AND LOAD,PROCEED TO LUITUS TURN RIGHT INTO ARCADIAN,OFFRAMP INTO N4 TO KWAGAA PLAZA,JOIN VOM HAGEN STREET,TURN RIGHT DF MALN ,TURN LEFT INTO STRUBEN STREET,TURN RIGHT INTO SHURBAT STREET,TURN LEFT INTO VERMEULIN STREET,TURN LEFT INTO DU-TOIT STREET,ENTER BLOED STREET RETAIL PARK MAIN TAXI RANK.

RETURN:

FROM PRETORIA RETAIL PARK MAIN TAXI RANK,LOAD,TURN LEFT INTO BLOED STREET,TURN LEFT INTO DF MALAN ROAD,TURN LEFT INTO VOM-HAGEN STREET,JOIN N4,OFF-RAMP JOIN ARCADIAN STREET,PROCEED TURN LEFT INTO LAUTUS STREET,PASS LUITUS SECTION JOIN R104,DROP OFF,TURN LEFT INTO MASUPA STREET,ENTRE MPHALANE MAIN TAXI RANK.

7.1.1.3. MPHALANE MAIN TAXI RANK (Origin), PRETORIA RETAIL PARK MAIN TAXI RANK (Destination) -GPTSHASTOA0210(1000K01001MX00052594)FROM MPHALANE MAIN TAXI RANK,TURN LEFT INTO MASUPA STREET,TURN RIGHT INTO CHURCH STREET (R104),TURN LEFT INTO DF MALAN ROAD,TURN RIGHT INTO BOOM STREET,TURN LEFT INTO MARABASTARD MAIN TAXI RANK,DROP OFF ONLY,TURN RIGHT INTO ANDRIES STREET,TURN LEFT INTO VERMEULIN STREET,TURN LEFT INTO VANDER-WALT MAIN TAXI RANK.

RETURN:

FROM WANDER- WALT MAIN TAXI RANK,LOAD,TURN LEFT INTO PROED STREET,RIGHT INTO DF MALAN ROAD,OFF-RAMP INTO T.U.T,TURN LEFT INTO VAN-DEMBERG STREET,TURN RIGHT INTO STAATSARTILLERIE STREET,TURN LEFT INTO DUPLESSI STREET,TURN LEFT INTO ALBERTINO STREET,TURN RIGHT INTO MOKEL STREET,TURN LEFT INTO SECHARACHANG STREET,TURN RIGHT INTO N4,OFFRAMP INTO ARCADIAN STREET,TURN LEFT INTO LAUTUS STREET,PROCEED TO LAUTUAS EXTENTION,TURN RIGHT JOIN R104,TURN LEFT INTO MASUPA STREET,TURN RIGHT INTO MAUNDE STREET,JOIN R511,TURN LEFT INTO R512,TURN LEFT INTO R104, PROCEED INTO BROEDERSTROOM TAXI RANK,DROP OFF AND LOAD,PROCEED AND TURN RIGHT INTO MPHALANE MAIN TAXI RANK.

7.1.1.4. MPHALANE MAIN TAXI RANK (Origin), VANDERWALT STREET TAXI RANK (Destination) -GPTSHASTOA0202(1000K01000LC00052575)FROM MPHALANE MAIN TAXI RANK,LOAD,TURN RIGHT INTO MAUNDE STREET,TURN LEFT INTO KWAGGA ROAD,TURN RIGHT INTO SOUTER STREET,DROP OFF AND LOAD,JOIN SCHUMAN STREET,DROP OFF ONLY,PROCEED ,TURN LEFT INTO DU-TOIT STREET,DROP OFF,TURN LEFT INTO PRETORIUS STREET,TURN RIGHT INTO WANDER-WALT STREET, WANDER WALT TAXI RANK.

RETURN:

FROM WANDER- WALT MAIN TAXI RANK,LOAD,TURN LEFT INTO PROES STREET,TURN LEFT INTO SCHURBAT STREET,TURN RIGHT INTO SKINNNER STREET, JOIN MICHEL STREET,DROP OFF AND LOAD,TURN LEFT INTO KWAGGA ROAD,DROP OFF AND LOAD,TURN RIHGT INTO MAUNDE STREET,ENTER MPHALANE MAIN TAXI RANK.

ALTERNATIVE RETURN:

FROM WANDER- WALT MAIN TAXI RANK,LOAD,TURN LEFT INTO PROES STREET,RIGHT INTO DF MALAN ROAD TURN LEFT INTO VOM-HAGEN STREET,JOIN N4 PROCEED INTO KWAGGA PLAZAAR,OFF-RAMP AND JOIN ACADIAN STREET,PROCEED INTO KALAFONG HOSPITAL ,DROP OFF ONLY,TURN RIGHT INTO MORWE STREET,TURN LEFT INTO KOMANE STREET,TURN RIGHT INTO RAMUSHU STREET,DROP OFF ONLY,TURN LEFT INTO SEKHU STREET,TURN RIGHT INTO RAMOKGOPA STREET,ENTER MPHALANE MAIN TAXI RANK.

7.1.1.5. ATTERIDGEVILLE MPHALANE MAIN TAXI RANK (Origin), LAUDIUM MAIN TAXI RANK (Destination) -GPTSHASTOA0203(1000JT1001QF00052576)FROM MPHALANE MAIN TAXI RANK,LOAD,TURN RIGHT INTO MAUNDE STREET,PROCEED STRAIGHT INTO ISCOR TAXI RANK DROP ONLY,ALONG THE ROUTE OF DROP OFF AND LOAD,TURN LEFT INTO KWAGA ROAD,TURN RIGHT INTO TRANSORANGE STREET,DROP OFF AND LOAD,TURN LEFT INTO KWAGA ROAD,TURN RIGHT INTO JEWEL STREET,TURN RIGHT INTO TANGERINE STREET,PROCEED STRAIGHT TO 9TH STREET,ENTER LAUDIUM MAIN TAXI RANK.

RETURN:

FROM LAUDIUM MAIN TAXI RANK,LOAD,TURN LEFT INTO JEWEL STREET,PROCEED AND TURN LEFT INTO KWAGA ROAD,TURN LEFT INTO ISCOR TAXI RANK DROP OFF AND LOAD,TURN RIGHT INTO MAUNDE STREET,DROP OFF ONLY,PROCEED AND DROP OFF INTO BRAZAVILLE,EXTENTION 6,DROP OFF ONLY,EXTERNTION 17, PHOMOLONG DROP OFF ONLY,JOIN MAUNDE STREET, ENTER MPHALANE MAIN TAXI RANK.

7.1.1.6. ATTERIDGEVILLE MPHALANE MAIN TAXI RANK (Origin), SAUSVILLE STATION MAIN TAXI RANK (Destination) -GPSHASTOA0205A1(1000JS1000K100052586)ALTERNATIVE:A1 FROM MPHALANE MAIN TAXI RANK ,LOAD,TURN LEFT INTO MAUNDE STREET,PROCEED STRAIGHT INTO PHOMOLONG SECTION,DROP OFF AND LOAD ,BRAZAVILLE, DROP OFF AND LOAD MABUNDA SECTION,DROP

OFF AND LOAD, EXTENTION 17, DROP OFF AND LOAD, SUPERMAKET DROP OFF AND LOAD, TURN LEFT INTO MOJAJI STREET, TURN LEFT INTO TLHAKOLE STREET, TURN RIGHT INTO CHAUKE STREET, PROCEED TURN LEFT INTO MASUPA STREET, PROCEED STRAIGHT INTO SAUSVILLE STATION. RETUN BACK SAME ROUTE. BACK TO MPHALANE MAIN TAXI RANK.

- 7.1.1.7. MPHALANE MAIN TAXI RANK (Origin), KALAFONG HOSPITAL TAXI RANK (Destination) -GPTSHASTOA0206(1000K01000K300052588)FROM MPHALANE MAIN TAXI RANK, ,TURN LEFT INTO MAUNDE STREET,TURN LEFT INTO KHOZA STREET,DROP OFF AND LOAD,PROCEED STRAIGHT TO TECHNICAL,DROP OFF AND LOAD,TURN RIGHT INTO KALAFONG MAIN TAXI RANK,RETURN BACK SAME ROUTE TO MPHALANE MAIN TAXI RANK
- 7.1.1.8. MPHALANE MAIN TAXI RANK (Origin), ISCOR MAIN TAXI RANK (Destination) -GPTSHASTOA0204(1000K01000K900052581)FROM MPHALANE MAIN TAXI RANK,TURN RIGHT INTO MAUNDE STREET,PROCEED STRAIGHT TURN LEFT INTO SEKHU STREET,TURN RIGHT INTO MORWE STREET,TURN LEFT INTO TLOU STREET,TURN RIGHT INTO R104,TURN LEFT INTO CITRON STREET,TURN LEFT INTO MAKHOSONKE STREET,TURN LEFT INTO RUTH FIRST,JOIN CITRON STREET,TURN LEFT INTO TLOU STREET,TURN RIGHT INTO MORWE STREET,TURN LEFT INTO SEKHU STREET,TURN LEFT INTO TLOU STREET,TURN RIGHT INTO MORWE STREET,TURN LEFT INTO SEKHU STREET,TURN LEFT INTO MAUNDE STREET,PROCEED STRAIGHT INTO ISCOR MAIN TAXI RANK, RETURN SAME ROUTE
- 7.1.1.9. ATTERIDGEVILLE MPHALANE MAIN TAXI RANK (Origin), SAUSVILLE STATION MAIN TAXI RANK (Destination) -GPTSHASTOA0205(1000JT1000K100052583)FROM ATTRIDGEVILLE MAIN TAXI RANK,LOAD,TURN LEFT INTO MAUNDE STREET,TURN RIGHT INTO MASUPA STREET,PROCEED STRAIGHT,PASS SAULSVILLE STATION,DROP OFF AND LOAD,TURN RIGHT INTO SEKHU STREET,DROP OFF AND LOAD,TURN RIGHT INTO MAUNDE STREET,ENTRE MPHALANE MAIN TAXI RANK.RETURN BACK USING THE SAME ROUTE
- 7.1.1.1 MPHALANE MAIN TAXI RANK (Origin), ATTERIDGEVILLE STATION TAXI RANK (Destination) -GPTSHASTOA0208(1000K01000JT00052592)FROM MPHALANE MAIN TAXI RANK,TURN RIGHT INTO MAUNDE STREET,TURN RIGHT INTO HLAHLA STREER,PROCEED STRAIGHT TURN LEFT INTO LETSWALO STREET,TURN LEFT INTO MADIBA STREET,DROP OFF AND LOAD,TURN RIGHT INTO MAGOMBANE STREET,TURN LEFT INTO MAUNDE STREET,TURN RIGHT INTO HLAHLA STREET,PROCEED STRIAGHT INTO MORWE STREET,TURN LEFT INTO RIGHT ENTER ATTRIDGEVILLE STATION,DROP OFF AND LOAD,RETURN BACK SAME ROUTE BACK TO MPHALANE MAIN TAXI RANK.
- 7.1.1.1 MPHALANE MAIN TAXI RANK (Origin), EXTENSION 6,7&17;RAZAVILLE;PHOMOLONG (Destination) -GPTSHASTOA0209(1000K01000GX00052593)FROM MPHALANE MAIN TAXI RANK,TURN LEFT INTO MAUNDE STREET,PROCEED,PASS PHOMOLONG SECTION,DROP OFF AND LOAD,BRAZAVILLE,SUPERMARKET DROP OFF AND LOAD,TURN LEFT INTO MASUPA STREET,TURN RIGHT INTO RAMOKGOPA STREET DROP OFF AND LOAD,TURN LEFT INTO KOMANE STREET,TURN RIGHT INTO MORWE STREET,RETURN BACK SAME ROUTE TO MPHALANE MAIN TAXI RANK.
- 7.1.1.1 MPHALANE MAIN TAXI RANK (Origin), KALAFONG HOSPITAL TAXI RANK (Destination) -GPTSHASTOA0206A1(1000K01000K300052589)ALTERNATIVE A1: FROM MPHALANE MAIN TAXI RANK,LOAD,TURN RIGHT INTO MAUNDE STREET,DROP OFF AND LOAD,TURN LEFT INTO HLAHLA STREET,TURN RIGHT INTO MAREKA STREET,JOIN SEEISO STREET,DFROP OFF AND LOAD,TURN RIGHT INTO KALAFONG HOSPITAL,DROP OFF AND LOAD,RETURN BACK SAME ROUTE TO MPHALANE MAIN TAXI RANK
- 7.1.1.1 MPHALANE MAIN TAXI RANK (Origin), LAUDIUM MAIN TAXI RANK (Destination) -GPTSHASTOA0207(1000K01001QF00052590)FROM MPHALANE MAIN TAXI RANK,LOAD,TURN INTO RIGHT INTO MAUNDE STREET,DROP OFF AND LOAD,TURN RIGHT INTO KWAGA ROAD,TURN RIGHT INTO SCHURINEBERG STREET,ENTRE LADIUM MAIN TAXI RANK

RETURN: FROM LAUDIUM MAIN TAXI RANK,LOAD,TURN RIGHT INTO SCHURINEBERG STREET,TURN LEFT INTO KWAGA ROAD,TURN LEFT INTO MAUNDE STREET,DROP OFF AND LOAD,PROCEED INTO EXTENTION 6,7,17,DROP OFF AND LOAD,RETURN BACK TO MPHALANE MAIN TAXI RANK.

1) AOGPGP0127635 2) G E MOKOENA 7509085364084
03) 45 SKIMMER STREET, THE REEDS, TSHWANE,
0157 Pretoria Mabopane Pietersburg Taxi Association4) not availableNew OL5) 1 x 21 (Seating)
Gazette Number:6)GPGTSHW914 (17 Jul 2019)

- 7.1.) Proposed List of Routes
- 7.1.1.) Minibus taxi-type service
- 7.1.1.1. BOSMAN STREET/ DAIRY MALL TAXI RANK (Origin), Komatipoort (Komatiepoort) (Destination) -GPTSH(PMPTA)2723(1001XR8201E110141488)BOSMAN (DAIRY MALL TAXI RANK) - KOMATIPOORT KOMATIPOORTFROM DAIRY MALL CENTRE TURN LEFT INTO BOSMAN STREET AND RIGHT INTO SCHOEMAN STREET, PROCEED STRAIGHT INTO N4 PASS THE FOLLOWING TOWNS BROKONSPRUIT, WITBANK, MIDDLEBURG, BELFAST, WATERVAL BOVEN, NELSPRUIT, KWANYAMAZANE, MATSULU, MALELANE & HECTORSPRUIT INTO KOMATIPOORT TURN LEFT INTO THE TAXI RANK. RETURN TO PRETORIA ON THE SAME ROUTE.
- 7.1.1.2. BOSMAN STREET/ DAIRY MALL TAXI RANK (Origin), DAVEYTON MAIN TAXI RANK (Destination) -GPTSH(PMPTA)2909(1001XR1001K010141489)BOSMAN (DAIRY MALL TAXI RANK)DAVEYTON START AT DAIRY MALL CENTRE SITUATED ON C/O BOSMAN STREET AND JACOB MARE STREET. DRIVE INTO BOSMAN STREET TURN RIGHT INTO JACOB MARE STREET THEN TURN RIGHT AGAIN INTO ANDRIES STREET. TURN RIGHT INTO VAN BOESHOTEN AVENUE, PROCEED INTO R21 (JAN SMUTS HIGHWAY). OFF-RAMP INTO R23 (OLIFANTSFORNTEIN ROAD), TURN INTO ELMA STREET, BIRCH ROAD, M32 ZESFONTEIN ROAD, PRETORIA ROAD, GERDENHUIS ROAD, KERK STREET, LURIE ROAD, TUNTON ROAD, EISLEN STREET INTO DAVEYTON TAXI RANK. BACK TO PRETORIA ON THE SAME ROUTE INTO V/D WALT ST INTO BLOED ST TURN LEFT INTO ANDRIES ST. TURN RIGHT INTO SCHEIDING ST THEN RIGHT INTO BOSMAN ST & LEFT INTO DAIRY MALL TAXI RANK.
- 7.1.1.3. MABOPANE STATION MAIN TAXI RANK (Origin), Rustenburg Taxi Rank(Rustenburg) (Destination) -GPTSH(PMPTA)2722(1001T96000YJ10141490)FROM MABOPANE STATION INTO M17 TURN LEFT INTO HOSPITAL ROAD THEN RIGHT INTO R566. TURN LEFT INTO R512 THEN RIGHT INTO N4 FREEWAY TO THE WEST, OFFRAMP ON R24 TO THE RIGHT THEN TURNS LEFT INTO NELSON MANDELA DRIVE. DRIVE THROUGH THE TOWN ON THAT STREET TURN RIGHT INTO BETHLEHEM DRIVE THEN TURN LEFT INTO THE RANK AND OFFLOAD.

RETURN TO MABOPANE: - TURN LEFT INTO BETHLEHEM DRIVE THEN RIGHT INTO OLIVER TAMBO DRIVE. TURN RIGHT INTO BOSCH STREET, TURN LEFT INTO FATIMA BAYAT DRIVE AND TURN RIGHT INTO R24 TO KRUGERSDORP. TURN LEFT INTO N4 TO THE EASTERN DIRECTION. OFFRAMP TO R512 THEN TURN RIGHT INTO 566. TURN LEFT INTO HOSPITAL ROAD THEN RIGHT INTO M17 TO MABOPANE STATION TAXI RANK.

- 7.1.1.4. MABOPANE STATION MAIN TAXI RANK (Origin), polokwane pick `n pay taxi rank (Pietersburg) (Destination) -GPTSH(PMPTA)2721(1001T9520AJX10141809)MABOPANE PIETERSBURG FROM MABOPANE TO HAMMANSKRAAL TURN LEFT INTO R101 TO PIENAARSRIVIER TO JOIN N1 TO THE NORTH & PRCEED STRAIGHT, TURN LEFT INTO NABOOMSPRUIT, DRIVE THROUGH N1 TO MOKOPANE (POTGIETERSRUS). PASS MOKOPANE TOWN TO POLOKWANE [VEHICLE MAY USE N1 FREEWAY PENDING ON PASENGERS OFFLOADING]. INTO GROBELAAR STREET, TURN LEFT INTO DAHL ST & RIGHT INTO EXCELSIOR ST, OFFLOAD & PROCEED ON THE SAME STREET, TURN RIGHT INTO PRESIDENT KRUGER ST TO THE RANK TO OFFLOAD. BACK ON THE SAME ROUTE TO MABOPANE STATION.
- 7.1.1.5. BOSMAN STATION TAXI RANK (Origin), Makhado (Louis Trichardt Rural) (Destination) -GPTSH(PMPTA)2719(1001PF5209EZ10141813)FROM DAIRYMALL CENTRE TURN LEFT INTO BOSMAN STREETAND RIGHT INTO SCHOEMAN STREET, TURN LEFT INTO N1 NORTH FREE WAY AND PROCEED STRAIGHT, TURN LEFT INTO NABOOMSPRUIT, DRIVE THROUGH N1 TO MOKOPANE PREVIOUSLY CALLED POTGIETERSRUS. PASS MOKOPANE TOWN INTO POLOKWANE THROUGH N1 AND INTO GROBELAAR STREET, TURN LEFT INTO LANDROS MAREE STREET AND REJOINT N1 TO THE NORTH, PASS MATOKS INTO MAKHADO.

TURN RIGHT INTO KINGFISHER STREET ANED LEFT INTO BONGENI TAXI RANK OFFLOADAND LOAD BACK THE SAME ROUTE TO TSHEWANE AND RIGHT INTO M8 STORMVOEL ROAD, LEFT INTO C.R SWART HIGHWAY AND TURN RIGHT INTO M5 SOUTPANSBURG, PROCEED STRAIGHT INTO DR SAVAGE STREET AND RIGHT INTO BLOED STREET, TURN LEFT INTO ANDREIES STREET AND RIGHT INTO SCHEIDING STREET, TURN RIGHT INTO BOSMAN STREET ANS LEFT INTO BOSMAN TAXI RANK.

7.1.1.6. Dairy Mall (Bosmam Str) (Origin), RANDFONTEIN MAIN TAXI RANK (Destination) -GPTSH(PMPTA)2702(1000L01001G510141960)FROM DAIRY MALL CENTRE INTO BOSMAN ST TURN LEFT INTO JACOB MARE ST LEFT AGAIN INTO SCHUBART (R101). IT WILL AUTOMATICALLY TURN INTO BEN SCHOEMAN HIGHWAY (R28), OFF RAMP INTO N14 TO THE WEST. INTO R28 PAARDEKRAAL DR. TURN LEFT INTO VOORTREKKER RD THEN RIGHT INTO FREDERICK COOPER DR, PROCEED INTO CHAMDOR RD THEN RIGHT INTO ERASMUS ST & INTO LEOPARDVLEI TAXI RANK TO OFFLOAD. BACK ON THE SAME ROUTE INTO R28 PAARDEKRAAL DR. PROCEED INTO MARKET ST & TURN RIGHT INTO KRUGERSDORP TAXI RANK TO OFFLOAD. BACK ON MARKET ST TURN RIGHT INTOMAIN REEF RD. TURN RIGHT INTO CEMETERY ROAD THEN TURN LEFT INTO RAILWAY ST RIGHT INTO 6TH ST THEN RIGHT INTO STATION ST AND TURN RIGHT INTO SUTHERLAND AVE INTO THE RANDFONTEIN TAXI RANK. RETURN BACK TO PRETORIA ON THE SAME ROUTE, ENTER THE TOWN WITH R101 POTGIETER ST. TURN RIGHT INTO BOSMAN ST & LEFT INTO DAIRY MALL TAXI

RANK.

7.1.1.7. Dairy Mall (Bosmam Str) (Origin), BENONI STATION TAXI RANK (Destination) -

GPTSH(PMPTA)2704(1000L01000P110141961)FROM DAIRY MALL CENTRE INTO BOSMAN ST TURN RIGHT INTO JACOB MARE ST RIGHT INTO ANDRIES ST TURN RIGHT INTO VAN BOESHOTENST AVE, PROCEED INTO R21 JAN SMUTS HIGHWAY. OFF RAMP INTO R25 THEN HIGH RD, GREAT NORTH RD BUNYANE ST, ST HARPUR AVE, LIVERPOOL ST LUTTON RD, INTO BENONI TAXI RANK. BACK TO PTA ON THE SAME ROUTE INTO V/D WALT ST INTO BLOED ST TURN LEFT INTO ANDRIES ST. TURN RIGHT INTO SCHEIDING ST THEN RIGHT INTO BOSMAN ST & LEFT INTO DAIRY MALL TAXI RANK.

- 7.1.1.8. Dairy Mall (Bosmam Str) (Origin), Ellisras (Ellisras) (Destination) -GPTSH(PMPTA)2706(1000L05201KK10141968)FROM DAIRY MALL CENTRE INTO BOSMAN ST & RIGHT INTO SCHOEMAN ST, TURN LEFT TO N1 NORTH TURN LEFT INTO R33 INTO MODIMOLLE ON POTGIETER ST & PROCEED R33 TO VAALWATER PROCEED AGAIN ON R33 TO ELLISRUS TURN RIGHT INTO R517 LEFT INTO ELLISRUS LONG DIST TAXI RANK. BACK ON THE SAME ROUTE TO PRETORIA & RIGHT INTO STORMVOEL RD (M8). LEFT INTO C.R. SWART HIGHWAY & TURN RIGHT INTO MS SOUTPANBURG RD, PROCEED STRAIGHT INTO BLOED ST, TURN LEFT INTO ANDRIES ST & RJGHT INTO SCHEIDING ST, TURN RIGHT INTO BOSMAN ST & LEFT INTO THE DAIRY MALL CENTRE TAXI RANK. THE PURPOSE FOR DRIVING THROUGH THE STREETS IS TO OFFLOAD.
- 7.1.1.9. Dairy Mall (Bosmam Str) (Origin), Vryburg (Vryburg) (Destination) -GPTSH(PMPTA)2708(1000L062015Y10141969)START AT DAIRY MALL CENTRE SITUATED ON C/O BOSMAN STREET AND JACOB MARE STREET. DRIVE INTO BOSMAN STREET TURN LEFT INTO JACOB MARE STREET THEN TURN LEFT AGAIN INTO R101 SCHUBART STREET. IT WILL AUTOMATICALLY TURN INTO R28 – BEN SCHOEMAN HIGHWAY OFFRAMP TO JOIN N14 TO THE EASTERN DIRECTION TILL YOU TURN RIGHT ON N14 TO VENTERSDORPL PASS THE FOLLOWING TOWNS ON THE SAME ROUTE: COLIGNY, BESIESVLEI, SANNIESHOF, AND DELAREYVILLE. STILL ON THE SAME ROUTE UNTIL YOU REACH A T-JUNCTION TURN RIGHT INTO R34 INTO VRYBURG. TURN LEFT INTO MOLOPE ROAD THEN RIGHT INTO THE TAXI RANK. PASSENGERS MAY BE OFFLOADED ONT ROUTE AND NO PASSENGERS MAY BE LOADED ON THE ROUTE. LOAD AND RETURN ON THE SAME ROUTE BACK TO PRETORIA, ENTER THE TOWN WITH R101- POTGIETER STREET. TURN RIGHT ON BOOM STREET TO THE EAST, TURN RIGHT INTO BLOED STREET. DRIVE INTO THE RANK. TO OFF-LOAD AND BACK INTO BLOED STREET TURN LEFT INTO ANDRIES STREET. TURN RIGHT INTO SCHEIDING STREET THEN TURN RIGHT INTO JACOB MARE STREET. BOSMAN STREET AND LEFT INTO THE RANK.

ALTERNATIVE ROUTE TO VRYBURG

START AT DAIRY MALL CENTRE SITUATED ON THE C/O BOSMAN STREET AND JACOB MARE STREET. DRIVE INTO BOSMAN STREET TURN LEFT ON R104-CHURCH STREET TO THE EAST. PROCEED STRAIGHT ON THE SAME ROUTE INTO R27. TURN LEFT INTO R560. TURN LEFT ON R24 INTO MAGALIES TURN RIGHT INTO P47-2 TO DERBY AND PROCEED STRAIGHT THROUGH P47-2 TO KOSTER. TURN LEFT INTO R52 TO LITCHENBURG. TURN LEFT INTO R505 AND RIGHT BACK TO R52 PROCEED TO BESIESVLEI. TURN RIGHT INTO N14 PASSING THE SANNIESHOF & DELAREYVILLE ON THAT ROUTE. STILL ON THE SAME ROUTE UNTIL YOU REACH A T-JUNCTION TURN RIGHT INTO R34 INTO VRYBURG. TURN LEFT INTO MOLOPE ROAD THEN RIGHT INTO THE TAXI RANK. LOAD AND RETURN ON THE SAME ROUTE BACK TO PRETORIA, ENTRE THE TOWN WITH R104 – CHURCH STREET TURN LEFT INTO DF MALAN DRIVE. TURN RIGHT INTO BLOED STREET. DRIVE INTO THE RANK TO OFF-LOAD AND BACK INTO BLOED STREET TURN LEFT INTO ANDRIES STREET. TURN RIGHT INTO RIGHT INTO RIGHT BOSMAN STREET AND LEFT INTO ANDRIES STREET. TURN RIGHT INTO RIGHT INTO BLOED STREET TURN RIGHT INTO BLOED STREET. TURN RIGHT INTO SCHEIDING STREET THEN TURN RIGHT BOSMAN STREET AND LEFT INTO THE RANK.

7.1.1.1 Dairy Mall (Bosmam Str) (Origin), Fetakgomo Rural (Destination) -

GPTSH(PMPTA)2709(1000L051005L10141971)BOSMAN (DAIRY MALL TAXI RANK) APPEL/GA-NKOANA FROM DAIRY MALL CENTRE INTO BOSMAN ST & RIGHT INTO SCHOEMAN ST, TURN LEFT TO N1 NORTH RIGHT TO ZAMBEZI DR LEFT TO MOLOTO RD (R573) PASS MOLOTO ,KWA-MHLANGA, KWAGGAFONTEIN,SIYABUSWA. PROCEED STRAIGHT THROUGH MARBLE HALL PROCEED INTO 1ST ST TURN RIGHT FICUSS ST PROCEED STRAIGHT ON THE GRAVEL ROAD TO APEL (GA-NKOANA) VILLAGE TAXI RANK. BACK ON THE SAME ROUTE TO PRETORIA & RIGHT INTO STORMVOEL RD (M8). LEFT INTO C.R. SWART HIGHWAY & TURN RIGHT INTO M5 SOUTPANBURG RD, PROCEED STRAIGHT INTO BLOED ST, TURN LEFT INTO ANDRIES ST & RJGHT INTO SCHEIDING ST, TURN RIGHT INTO BOSMAN ST & LEFT INTO THE DAIRY MALL CENTRE TAXI RANK. THE PURPOSE FOR DRIVING THROUGH THE STREETS IS TO OFFLOAD.

7.1.1.1 Dairy Mall (Bosmam Str) (Origin), Kimberley Taxi Rank (Destination) -GPTSH(PMPTA)2710(1000L090011V10141972)FROM DAIRY MALL CENTRE INTO BOSMAN ST TURN LEFT INTO JACOB MARE ST LEFT AGAIN INTO SCHUBART (R101). IT WILL AUTOMATICALLY TURN INTO BEN SCHOEMAN HIGHWAY (R28), OFF RAMP INTO N14 TO THE WEST. INTO R28 PAARDEKRAAL DR. THEN TURN RIGHT INTO MAIN REEF ROAD TTHROUGH RANDFONTEIN TURN RIGHT INTO N12 PASSING THROUGH POTCHESTROOM,KLERKSDORP, WOLMARANSSTAD,BLOEMHOF,CHRISTIANA, WARRENTON INTO KIMBERLY USING THE EASIEST STREETS

TO THE LONG DISTANCE TAXI RANK. BACK ON THE SAME ROUTE TO PRETORIA.

7.1.1.1 Dairy Mall (Bosmam Str) (Origin), Tzaneen (Tzaneen) (Destination) -

GPTSH(PMPTA)2711(1000L05208Q010141973)FROM DAIRY MALL CENTRE TURN LEFT INTO BOSMAN STREET AND RIGHT INTO SCHOEMAN STREET, TURN LEFT INTO N1 TO MOKOPANE (POTGIETERSRUS), PASS MAKOPANE TOWN INTO POLOKWANE THROUHG N1, PROCEED INTO GROBLER STREET, PROCEED INTO R71, PROCEED INTO BOYNE, OFF LOAD AND PROCEED TO HANNEBURG OFFLOAD AND PROCEED INTO MAKGOBASKLOOF, PROCEEED STRAIGHT THROUGH R71 TO TZANEEN AND TURN LEFT INTO AGATTA STREET, TURN RIHGT INTO CLAUDE WEATLEY STREET, TURN RIHGT INTO PICK N' PAY PUSELA TAXI RANK, OFF LOAD AND RETURN BACK THE SAME UNTIL TURN RIHGT INTO M8 STORMVOEL ROAD PRETORIA, TURN LEFT INTO CR SWART HIGH WAY AND TURN RIHGT INTO M5 SOUTPANSBURG, PROCEED STRAIHGT INTO DR. SAVAGE STREET AND RIGHT INTO BLOED STREET, TURN LEFT INTO ANDRIES STREET AND TURN RIGHT INTO SCHEIDING STREET, TURN RIGHT INTO BOSMAN AND LEFT INTO BOSMAN TAXI RANK

ALTERNATIVE ROUTE

FROM DAIRY MALL CENTER TURN LEFT INTO BOSMAN STREET AND RIGHT INTO SCHOEMAN STREET, TURN LEFT INTO N1 NORTH FREE WAY AND PROCEED STRAIGHT, TURN LEFT INTO NABOOMSPRUIT, DRIVE THROUGH N1 TO MOKOPANE PREVIOUSLY CALLED POTGIETERSRUS. PASS MOKOPANE TOWN INTO POLOKWANE THROUGH N1 AND INTO GLOBERLAAR STREET, PROCEED STRAIGHT INTO R56, PROCEED STRAIGHT AND DROP OFF AT GA-SEKGOPO VILLAGE, PROCEED STRAIGHT INTO MOEKETSI VILLAGE, PROCEED STRAIGHT AND DROP OFF AT GA-SEKGOPO VILLAGE, PROCEED STRAIGHT INTO MOEKETSI VILLAGE, PROCEED STRAIGHT AND TURN LEFT INTO MODJADJI'S KRILL ROUTE, PROCEED AND TURN LEFT INTO GAKGAPANE VILLAGE, DROP OFF, RETURN TO MODJADJI'S KRILL ROUTE, PROCEED AND TURN LEFT INTO GAKGAPANE VILLAGE, DROP OFF, RETURN TO MODJADJI'S KLOOF, PROCEED STRAIGHT AND TURN LEFT INTO MODJADJI'S KLOOF, PROCEED STRAIGHT AND TURN LEFT INTO DANNIE JOUBERT STREET IN TZANEEN, TURN LEFT INTO AGATHA STREET PROCEED NORTHWARDS, AND TURN RIGHT INTO CLAUDE WHEATLEY STREET, AND TURN INTO PICK N PAY PUSELA TAXI RANK, OFF LOAD AND RETURN BACK THE SAME ROUTE TO PRETORIA AND TURN RIGHT INTO M8 STORMVOEL ROAD, LEFT INTO C.R SWART HIGH WAY AND TURN RIGHT INTO M5 SOUTPANSBURG, PROCEED STRAIGHT INTO DR. SAVAGE STREET AND RIGHT INTO BLOED STREET, TURN LEFT INTO ANDRIES STREET AND RIGHT INTO SCHEIDING STREET, TURN RIGHT INTO BOSMAN STREET AND TURN LEFT INTO BOSMAN TAXI RANK. THE PURPOSE OF DRIVING THROUGH THE ABOVE

7.1.1.1 Dairy Mall (Bosmam Str) (Origin), Bushbuckridge (Bushbuckridge Rural) (Destination) -

GPTSH(PMPTA)2712(1000L0820AMP10141974)FROM DAIRY MALL CENTRE TURN LEFT INTO BOSMAN STREET AND RIGHT INTO SCHOEMAN STREET, PROCEED STRAIGHT AND PASS THE FOLLOWING TOWNS BROKONSPRUIT, WITBANK, MIDDLEBURG, BELFAST, WATERVAL BOVEN, INTO NELSPRUIT THROUGH N4 AND TURN LEFT INTO GENERAL DAN PIENAAR(R40) AND TURN RIGHT INTO ANDREW STREET AND INTO HERSHAL STREET AND PROCEED INTO ANDREW STREET AND TURN RIGHT INTO ANDREW STREET AND INTO HERSHAL STREET AND PROCEED INTO ANDREW STREET AND RIGHT INTO GENERAL DAN PIENAAR (R40) INTO WHITE RIVER PROCEED INTO KRUGER PARK STREET AND TURN RIGHT INTO THEO KLEINHANS STREET AND RIGHT INTO THE TAXI RANK. OFFLOAD AND BACK TO THEO KLEINHANS STREET (R538) PROCEED STRAIGHT INTO HAZYVIEW AND THE ROAD TURNS TO R40 AND PROCEED STRAIGHT WITH R40 PASS MARITI ON THE SAME ROUTE INTO BUSHBUCKRIDGE ON THAT ROUTE AND TURN LEFT INTO MAHIA TAXI RANK. PROCEED THROUGH R40 TO ACKON HOEK OFFLOAD AND LOAD BACK.

FROM BUSHBUCKRIDGE

INTO R40 VIA THE SAME ROUTE INTO WHITE RIVER TIL MIDDLEBURG TURN RIGHT TO FONTEIN ROAD. TURN LEFT INTO R555 AND OFFLOAD. TURN LEFT INTO KERK STREET AND PROCEED ON MIDDLEBURG ROAD R555 THEN INTO VOORTREKKER ROAD TURN RIGHT INTO MAIN STREET TURN RIGHT INTO EADIE STREET INTO THE TAXI RANK. BACK ON EADIE STREET AND PROCEED ON R555 INTO N4 TO THE WEST OF PRETORIA. OFFRAM ON R25 TO THE RIGHT. TURN LEFT INTO R104 –CHRUCH STREET AND OFFLOAD INSIDE THE TAXI RANK. PROCEED WITH R104 (CHURCH STREET) THEN TURN LEFT TO N4 INTO PRETORIUS STREET. TURN RIGHT INTO VAN DER WALT STREET OFFLOAD ON THE CORNER OF BLOED STREET AND TURN LEFT INTO BLOED STREET. TURN LEFT INTO STREET. TURN RIGHT INTO BOOM STREET RIGHT INTO SCHUBART STREET AND LEFT INTO JACOB MARE, RIGHT INTO DAIRY MALL TAXI RANK.

ALTERNATIVE ROUTE

FROM BUSHBUCKRIDGE ON R533 AND INTO GRASKOP AND ROCKY RAPID STREET OUT ON R533. TURN LEFT INTO R36 LYDENBURG WITH VILJOEN STREET BACK INTO R36 LYDENBURG WITH VILJOEN STREET BACK INTO R36 LYDENBURG WITH VILJOEN STREET BACK INTO R36 TURN RIGHT R540 TO DULLSTROOM AND ON THE SAME ROUTE TO BELFAST IN VOORTREKKER STREET AND TURN LEFT INTO VERMOOTER STREET (R33) AND RIGHT INTO N4.

7.1.1.1 Dairy Mall (Bosmam Str) (Origin), Lebowakgomo (Lepelle-Nkumpi Rural) (Destination) -GPTSH(PMPTA)2713(1000L052097V10141976)FROM DAIRY MALL CENTRE INTO BOSMAN ST TURN RIGHT INTO SCHOEMAN ST, TURN LEFT INTO N1 NORTH & PROCEED STRAIGHT TURN RIGHT R55 TO CONDRINGTON PASSING SETTLERS, TUINPLAAS, ROEDTAN, OFFLOAD ZEBIDIELA TAXI RANK. PROCEED TO LEBOWAKGOMO[ZONE F] TAXI RANK OFFLOAD & PROCEED TO[ZONEO A] TAXI RANK. BACK ON THE SAME

ROUTE TO PRETORIA & RIGHT INTO STORMVOEL RD (M8). LEFT INTO C.R. SWART HIGHWAY & TURN RIGHT 194 INTO M5 SOUTPANBURG RD, PROCEED STRAIGHTINTO BLOED ST, TURN LEFT INTO ANDRIES ST & RJGHT INTO SCHEIDING ST, TURN RIGHT INTO BOSMAN ST & LEFT INTO THE DAIRY MALL CENTRE TAXI RANK. THE PURPOSE FOR DRIVING THROUGH THE STREETS IS TO OFFLOAD.

7.1.1.1 Dairy Mall (Bosmam Str) (Origin), Giyani Taxi Rank (Destination) -

GPTSH(PMPTA)2715(1000L05001EP10141977)FROM DAIRY MALL CENTRE TURN INTO BOSMAN STREET & RIGHT INTO SCHOEMAN STREET, TURN LEFT INTO N1 NORTH FREEWAY & PRCEED STRAIGHT, TURN LEFT INTO NABOOMSPRUIT, DRIVE THROUGH N1 TO MOKOPANE (POTGIETERSRUS). PASS MOKOPANE TOWN TO POLOKWANE ON N1 STILL. INTO GROBELAAR STREET, TURN LEFT INTO R81 PROCEED STRAIGHT INTO THABAMOOPO, TURN RIGHT TO R36 & LEFT TO R81. STRAIGHT TO GIYANI TOWN TURN RIGHT INTO MAIN STREET RIGHT INTO THE GIYANI TAXI RANK. BACK ON THE SAME ROUTE TO PRETORIA & RIGHT INTO STORMVOEL RD (M8). LEFT INTO C.R. SWART HIGHWAY & TURN RIGHT INTO SCOUPANBURG RD, PROCEED STRAIGHTINTO BLOED ST, TURN LEFT INTO ANDRIES ST & RJGHT INTO SCHEIDING ST, TURN RIGHT INTO BOSMAN ST & LEFT INTO THE DAIRY MALL CENTRE TAXI RANK. THE PURPOSE FOR DRIVING THROUGH THE STREETS IS TO OFFLOAD.

7.1.1.1 Dairy Mall (Bosmam Str) (Origin), Ladybrand (Ladybrand) (Destination) -

GPTSH(PMPTA)2716(1000L072012T10141978)BOSMAN (DAIRY MALL TAXI RANK)- FICKSBURG START AT DAIRY MALL CENTRE SITUATED ON C/O BOSMAN STREET AND JACOB MARE STREET. DRIVE INTO BOSMAN STREET TURN LEFT INTO JACOB MARE STREET THEN TURN LEFT AGAIN INTO R101 0 SCHUBART STREET. IT WILL AUTOMATICALLY TURN INTO R28 – BEN SCHOEMAN HIGHWAY TURN LEFT INTO N3 AND TURN RIGHT INTO N12 AND TURN LEFT INTO R59 PROCEED STRAIGHT PASS VEREENIGING AND TURN LEFT INTO R716, TURN RIGHT INTO R82, THEN LEFT INTO R57 PASS HEILBRON TO PIETERSTEIN AND RIGHT INTO R707 PASS LENDLEY AND ARLINGTON INTO N5 AND RIGHT INTO R70 TO ROSENDAAL TAOWN RIGHT INTO R26 AND TURN LEFT INTO FINTO FINTO FICKSBURG TAXI RANK. OFFLOAD AND LOADBACK ON THE SAME ROUTE BACK TO PRETORIA, ENTER THE TOWN WITH R101 – POTGIETER STREET. TURN RIGHT INTO BOOM STREET TO THE EAST, TURN RIGHT INTO BLOED STREET. DRIVE INTO THE RANK TO OFFLOAD AND BACK INTO BLOED STREET TURN LEFT INTO ANDRIES STREET. TURN RIGHT INTO SCHEDING STREET THEN TURN RIGHT INTO ANDRIES STREET. TURN RIGHT INTO SCHEDING STREET THEN TURN RIGHT INTO HE TAXI RANK.

ALTERNATIVE ROUTE

FROM PETURS STEYN PROCEED ON R57 REITZ AND TURN RIGHT INTO R26 TO BETHLEHAEM THEN PROCEED THROUGH KLOOF ROAD TO R26 INTO FOURIESBURG. PASS FOURISBURG THROUGH R26 TO FICKSBURG. ALTERNATIVE:

START AT DAIRY MALL CENTER SITUATED ON BOSMAN STREET AND JACOB MARE STREET. DRIVE INTO BOSMAN STREET TURN LEFT INTO JACOB MARE STREET AND TURN LEFT AGAIN INTO R101 SCHUBART STREET.

IT WILL AUTOMATICALLY TURN INTO R28-BEN SCHOEMAN HIGH WAY THEN TURN LEFT INTO N3 AND TURN RIGHT INTO N12 AND TURN LEFT INTO R59 PROCEED STRAIGHT AND PASS VEREENIGING AND TURN LEFT INTO R716, TURN RIGHT INTO R82, THEN LEFT INTO R57 PASS HEILBRON TO PIETER STEIN AND RIGHT INTO R707 PASS LENDLEY AND ARLINGTON INTO N5 AND RIGHT INTO R70 TO ROSENDAAL TOWN AND TURN RIGHT INTO R26 AND TURN LEFT INTO EINDE STREET AND LEFT INTO FICKSBURG TAXI RANK. OFF LOAD AND LOAD BACK ON THE SAME ROUTE BACK TO PRETORIA, ENTER THE TOWN WITH THE R101 POTGIETER STREET. TURN RIGHT ON BOOM STREET TO THE EAST, TURN RIGHT INTO BLOED STREET. DRIVE INTO THE RANK TO OFF LOAD AND BACK TO BLOED STREET TURN LEFT INTO ANDRIES STREET. TURN RIGHT INTO SCHEINDING STREET THEN TURN RIGHT INTO BOSMAN STREET AND LEFT INTO THE

ALTERNATIVE:

RANK.

FROM PETRUS STEYN PROCEED ONR57 REITZ AND TURN RIGHT INTO R26 TO BETHLEHEM THEN PROCEED THROUGH KLOOF ROAD TO R26 INTO FOURIESBURG. PASS FOURIESBURG THROUGH R26 TO FICKSBURG.

7.1.1.1 Dairy Mall (Bosmam Str) (Origin), GERMISTON STATION MAIN TAXI RANK (Destination) -

GPTSH(PMPTA)2703(1000L01001N310141980)FROM DAIRY MALL CENTRE INTO BOSMAN ST TURN LEFT INTO JACOB MARE ST LEFT AGAIN INTO SCHUBART (R101). IT WILL AUTOMATICALLY TURN INTO BEN SCHOEMAN HIGHWAY (R28), OFF RAMP INTO N3 & OFFRAMP TO M2. TURN RIGHT INTO REFINERY RD TURN LEFT INTO JACK ST & WILL PROCEED INTO PARK AVE & TURN RIGHT INTO RAILWAY ST & LEFT INTO GERMISTON TAXI RANK. RETURN BACK TO PRETORIA. INTO 1ST AVE TURN RIGHT INTO LELLPOIDT ST TURN LEFT INTO PARK PROCEED INTO JACK ST INTO M2 THEN INTO N3 NORTH. JOIN N1 NORHT INTO R28(BEN SCHOEMAN HIGHWAY) INTO R101 POTGIETER ST,

TURN RIGHT INTO BOOM ST INTO BLOED ST TURN LEFT INTO ANDRIES ST. TURN RIGHT INTO SCHEIDING ST THEN RIGHT INTO BOSMAN ST & LEFT INTO DAIRY MALL TAXI RANK.

7.1.1.1 Dairy Mall (Bosmam Str) (Origin), Pietersburg Industrial (Pietersburg) (Destination) -GPTSH(PMPTA)2701(1000L052083S10138202)FROM DAIRY MALL CENTRE TURN INTO BOSMAN STREET & RIGHT INTO SCHOEMAN STREET, TURN LEFT INTO N1 NORTH FREEWAY & PRCEED STRAIGHT, TURN LEFT

INTO NABOOMSPRUIT, DRIVE THROUGH N1 TO MOKOPANE (POTGIETERSRUS). PASS MOKOPANE TOWN TO POLOKWANE ON N1 STILL. INTO GROBELAAR STREET, TURN LEFT INTO DAHL ST & RIGHT INTO EXCELSIOR ST, OFFLOAD & PROCEED ON THE SAME STREET, TURN RIGHT INTO PRESIDENT KRUGER ST TO THE RANK TO OFFLOAD. BACK ON THE SAME ROUTE TO PRETORIA & RIGHT INTO STORMVOEL RD (M8). LEFT INTO C.R. SWART HIGHWAY & TURN RIGHT INTO M5 SOUTPANBURG RD, PROCEED STRAIGHT INTO BLOED ST, TURN LEFT INTO ANDRIES ST & RJGHT INTO SCHEIDING ST, TURN RIGHT INTO BOSMAN ST & LEFT INTO THE DAIRY MALL CENTRE TAXI RANK. THE PURPOSE FOR DRIVING THROUGH THE STREETS IS TO OFFLOAD.

1) AOGPGP012763	9 2) MOGATLOGEDI LINDIWE MATLALA	3) 31013 MAJIMISE STREET EXT 11, MAMELODI,	
9	7709040746082	TSHWANE, 0122 Mamelodi Local Long Distance Taxi	
		Association	
not available	New OL	5) 1 x 15 (Seating)	
6)		Gazette Number: GPGTSHW914 (17 Jul 2019)	

7.1.) Proposed List of Routes

7.1.1.) Minibus taxi-type service

7.1.1.1. DENNEBOOM STATION MAIN TAXI RANK (Origin), FALBANK MAIN TAXI RANK* (Destination) -GPTSH(MALLDTA)2008.INP(1001MY10021S00056759)FROM DENNEBOOM STATION MAIN TAXI RANK, LOAD, TURN RIGHT INTO TSAMAYA ROAD, PROCEED AND TURN LEFT INTO HANS STRYDOM STREET, PROCEED STRAIGHT INTO R573, PROCEED AND TURN RIGHT INTO MOLOTO ROAD, PROCEED TO MOLOTO VILLAGE, OFFLOAD, PROCEED AND TURN INTO R568, PROCEED AND TURN LEFT INTO VALBANK ROAD, PROCEED AND TURN RIGHT INTO VALBANK MAIN TAXI RANK. OFFLOAD AND LOAD.

RETURN BACK USING SAME ROUTE

7.1.1.2. DENNEBOOM STATION MAIN TAXI RANK (Origin), BRONKHORSPRUIT MAIN TAXI RANK (Destination) -GPTSH(MALLDTA)2010.INP(1001MY10020800056761)FROM DENNEBOOM STATION MAIN TAXI RANK, LOAD, TURN LEFT INTO MASAKHANE ROAD, PROCEED STRAIGHT INTO WATLOO ROAD, TURN LEFT INTO CHURCH STREET, PROCEED SILVERTON, PROCEED INTO PRETORIA STREET, LOAD, PROCEED AND TURN LEFT INTO KRUGER STREET, PROCEED AND TURN RIGHT INTO BRONKHOSPRUIT MAIN TAXI RANK, OFFLAOD AND LOAD,

RETURN USING THE SAME ROUTE.

7.1.1.3. DENNEBOOM STATION MAIN TAXI RANK (Origin), MAMELODI DENNEBOOM TAXI RANK (Destination) -GPTSH(MALLDTA)2004(1001MY1001KB00056750)FROM DENNEBOOM TAXI RANK , LOAD AND TURN RIGHT INTO TSAMAYA ROAD , OFFLOAD AND LOAD , PROCEED TO MAHUBE VALLEY , TURN RIGHT INTO BOKAMOSO ROAD , OFFLOAD AND LOAD , PROCEED AND TURN RIGHT INTO HECTOR PETERSON STREET , OFFLOAD AND LOAD , PROCEED AND TURN LEFT INTO TSAMAYA ROAD , OFFLOADN AND LOAD ALONG THE WAY ,AND TURN LEFT INTO DENNEBOOM TAXI RANK , OFFLOAD AND LOAD.

RETURN USING SAME ROUTE

- 7.1.1.4. DENNEBOOM STATION MAIN TAXI RANK (Origin), MAMELODI DENNEBOOM TAXI RANK (Destination) -GPTSH(MALLDTA)2005(1001MY1001KB00056751)FROM DENNEBOOM TAXI RANK TURN RIGHT INTO TSAMAYA ROAD, PROCEED AND TURN RIGHT INTO SHILOVANE STREET, PROCEED AND TURN LEFT INTO HANS STRYDOM STREET, PROCEED AND TURN RIGHT INTO HECTOR PETERSON, PROCEED AND PASS PHASE 5 SECTION, PROCEED TO SECTION 11, OFFLOAD AND LOAD, PROCEED TO SECTION EXTENTION 22, OFFLOAD AND LOAD AFTER TRAFFIC CIRCLE MAKE A U-TURN INTO HECTOR PETERSON AND RETURN USING THE SAME ROUTE.
- 7.1.1.5. DENNEBOOM STATION MAIN TAXI RANK (Origin), MACHIDING MAIN TAXI RANK* (Destination) -GPTSH(MALLDTA)2006.INP(1001MY10021Q00056755)FROM DENNEBOOM STATION MAIN TAXI RANK, LOAD, TURN RIGHT INTO TSAMAYA ROAD, TURN LEFT INTO HANS STRYDOM ROAD, PROCEED STRAIGHT INTO R573, PROCEED AND TURN RIGHT INTO MOLOTO ROAD, PROCEED AND PASS KWA MHLANGA, PROCEED AND TURN RIGHT INTO DENILTON TAXI RANK, OFFLOAD ONLY, PROCEED AND TURN RIGHT INTO MOLOTO ROAD, PROCEED AND TURN LEFT INTO MACHIDING ROAD, PROCEED AND TURN RIGHT INTO MOLOTO ROAD, RIGHT INTO DENILTON TAXI RANK, OFFLOAD ONLY, PROCEED AND TURN RIGHT INTO MACHIDING MAIN TAXI RANK, OFFLOAD AND LOAD.

RETURN BACK USING SAME ROUTE:

7.1.1.6. DENNEBOOM STATION MAIN TAXI RANK (Origin), KWANDEBELE – KWA MHLANGA MAIN TAXI RANK*

(Destination) - GPTSH(MALLDTA)2007.INP(1001MY10021R00056758)FROM DENNEBOOM STATION MAIN TAXI RANK, LOAD, TURN RIGHT INTO TSAMAYA ROAD, PROCEED AND TURN LEFT INTO HANS STRYDOM ROAD, PROCEED STRAIGHT R573, PROCEED AND TURN RIGHT INTO MOLOTO ROAD, PROCEED AND TURN LEFT INTO KWA MHLANGA TAXI RANK, OFFLOAD AND LOAD.

RETURN BACK USING SAME ROUTE.

- 7.1.1.7. DENNEBOOM STATION MAIN TAXI RANK (Origin), Monsterloos (Greater Groblersdal Rural) (Destination) -GPTSH(MALLDTA)2011(1001MY520B5S10170127)FROM DENNEBOOM TAXI RANK VIA TSAMAYA ROAD, TURN LEFT AT HANS STRYDJOM ROAD, PROCEED AND JOIN R573 ROAD, TURN RIGHT AT MOLOTO ROAD, PROCEED STRAIGHT PAST KWAMHLANGA, TURN RIGHT AT MOTETI ROAD PAST PHILADELPHIA HOSPITAL. TURN LEFT AT R25 ROAD, PROCEED RIGHT AT R33 ROAD AND PROCEED PAST GROBLERSOAL THROUGH JAN VAN RIEBECK STREET, TURN LEFT AT MOTETEMA ROAD, PROCEED PAST MOTETEMA, PROCEED PAST TAFELKOP, TURN RIGHT AT R759 ROAD PROCEED AND GET INTO MONSERLUS TAXI RANK, OFFLOAD AND LOAD RETURN BACK TO DENNEBOOM TAXI RANK USING THE SAME ROUTE.
- 7.1.1.8. MAMELODI DENNEBOOM TAXI RANK (Origin), Akasia (Northern Pretoria) (Destination) -GPTSH(MALLDTA)2012(1001KB1201GG00170129)MAMELODI TO WONDERPARK FROM MAMELODI EAST TAXI RANK(MAHUBE) TURN RIGHT INTO HANS STRYDJOM, TURN LEFT INTO BAVIAANSPOORT WEG, PROCEED INTO ZAMBESI DRIVE, PROCEED PASS KOLONADE SHOPPING COMPLEX OFFLOADING, PROCEED PASS SINOVILLE. OFFLOAD AND PROCEED PASS WONDERBOOM STATION, OFFLOAD AND TURN LEFT INTO GERITZ MARITZ STREET, PROCEED AND TURN LEFT INTO BRITS ROAD, PROCEED AND TURN RIGHT INTO WONDERPARK SHOPPING CENTRE. OFFLOAD AND LOAD, RETURN BACK TO MAMELODI EAST (MAHUBE) TAXI RANK USING THE SAME ROUTE.
- 7.1.1.9. MAMELODI DENNEBOOM TAXI RANK (Origin), Daveyton Square (Daveyton Square) (Destination) -GPTSH(MALLDTA) 2113(1001KB1000P610195630)From Mahube Maxcity Taxi Rank turn left into M8 proceed to Hans Strydom (Solomon Mahlangu) M10 road load and offload, pass Vista University load and offload proceed to Nellmaphius load and offload proceed to Trade Centre Six Fountains load and offload , proceed turn left into Graham road M6 (Onbekend), proceed pass Silverlakes offload and turn into R25 load and offload , proceed pass Wellbekend Police Station load and offload, turn left into R50 Delmas road proceed and turn right into Hollfontein road proceed into Ethwathwa proceed into Esselen street load and offload, proceed into the Circle turn left and proceed into SquareTaxi Rank load and offload using the same route back to Mamelodi Maxcity Taxi Rank. On return:From Square Mall Taxi Rank turn right into Pretoria R51, proceed straight to the Circle Jan Heald street proceed straight to Kingsway road and turn right into Pretoria R51, proceed straight into M44 Bronkhorspruit road and turn left into Pamona M32, proceed straight into R24 and turn right, proceed into R21 to N1 North, proceed into N4 East ramp, proceed into Watermeyer off ramp North, proceed straight into Watloo road over Masakhane Bridge into Tsamaya turn right into Denneboom Taxi Rank load and offload, proceed into Tsamaya turn right and proceed to Mahube Maxcity Taxi Rank, turn back using the same route to Daveyton Square Taxi Rank. Alternative Route

From Square Mall Taxi Rank turn right into Esselen street straight to the Circle Jan Heald street proceed straight to Kingsway road and turn right straight to Springs road R51 turn right into M44 Bronkhorspruit road, turn left into M32 Pamona road, proceed into R23 and proceed into R21 to N1 North, proceed into Stormvoel offramp, proceed and turn right into Stormvoel road, proceed into baviaanspoort and turn left and proceed turn right into Eastlynn Satelite Taxi rank load and offload, proceed into Stormvoel road proceed load and offload pass Eersterust load and offload, proceed into Denlyn Satelite Taxi Rank load and offload, proceed into Tsamaya road turn right into Denneboom Taxi Rank load and offload, proceed to Mahube Maxcity Taxi Rank.

7.1.1.1 MAHUBE VALLEY (MAMELODI EAST) (Origin), CENTURION CBD MAIN TAXI RANK (Destination) -

GPTSH(MALLDTA)2114(1000PR1001U900195631)From Mahube Maxcity Taxi Rank turn left to Hans Strydjom Road proceed turn left into Hector Peterson Avenue proceed to Lusaka at Trafic Circle on Konyane Street offload and load and get back to Hector Peterson Road proceed into Hector Peterson Avenue proceed past Kgarara Avenue on the left proceed past Tepanyeko Avenue on the right proceed pick - up at corner at Tshukudu street next to Victory General Dealer proceed past Meetsee - A - Bophelo Primary School on the right proceed past Benjamin Seema street proceed past Maswanganye street proceed past Benjamin Seema street on the right proceed Shubane Street on the left past Napasadi Street on the right proceed past the clinic on the left past Ndwandwa Street on the right past Rev. Smith Street on the right turn left into Hans Strydjom proceed past Shilovane Street proceed past Mohwelere street / Hintercand Avenue and Vista University Campus on the right proceed past Hartherland Landfill Road on the left proceed past Nellmapuis on the right proceed past Alwyn street on the right proceed past Pretoria road (104) proceed and turn right into the N4 Pretoria highway past Gateway industrial park on the right proceed to Simon Vermooten drive off- ramp on the left past Rousseau road off - ramp on the left past Watermeyer street off -ramp on the left proceed past CSIR on the left and turn left into the (N1) Johannesburg proceed past the King highway bridge proceed past Meiring Nause (M6) off - ramp on the laft proceed past Lynnwood road off- ramp on the left past Garsfontein road bridge (M10) proceed past Rigel Avenue off-ramp on the left proceed past OR Tambo International Airport (21) proceed at (M18) Botha Avenue. From (N1) Johannesburg South proceed on (M18) Botha Avenue and turn right into Alexandra roads proceed past Jean Avenue proceed past Agri company offices on the right offload and load proceed and turn left into john Vooster Drive (M17) proceed past the engine garage on the right proceed past the highveld Spar shopping centre on the right offload

and load proceed past Golf Estate on the left offload and load proceed past Golf Estate on the left offload and load past Damelin College on the right on the right and proceed past Nellmapius Raod and turn right into South downs Mall drop off and load proceed and back with John Vooster Drive (M17) to the CBD Taxi Rank, Centurion Drop Off. RETURN JOURNEY

Pick- up from the CBD Taxi Rank in Centurion turn right into Lechen Avenue and turn right into South Street past Continental Tyres and Tiger Wheel and tyre and turn right into Heuwel Street proceed and turn left into John Vooster Drive 0(M17) proceed past the Centurion gate Mall and turn left into (N1) Polokwane Highway and proceed in the same route in reverse and drop – off Lusaka at the Traffic Circle on Kenyana street.

7.1.1.1 Eerste Fabrieke (Eerste Fabrieke Station) (Origin), NELLMAPIUS MAIN TAXI RANK (Destination) -GPTSH(MALLDTA)2116(1000PP1001Q900195635)EERSTE FABRIEKE TAXI RANK TO LUSAKA VIA NELLMAPUIS From Eerste Fabrieke Taxi rank proceed turn left into Alwyn Street load and offload proceed into Traffic circle load and offload turn left into Hanstrydom road load and offload proceed turn right into Hatherley road load and offload proceed into Hatherley Cemetry and surrounding sections (Areas) load and offload turn and return back to Hanstrydom turn right proceed load and offload proceed turn right into Mohwelere Street load and offload proceed turn right to Hanstrydom proceed load and offload into Mahube Valley Maxcity proceed to StoffelPark load and offload return using the same route to Eerste Fabrieke Station.

7.1.1.1 DENNEBOOM STATION MAIN TAXI RANK (Origin), CENTURION CBD MAIN TAXI RANK (Destination) -GPTSH(MALLDTA)2117(1001MY1001U900195637)From DenneboomTaxi rank turn left into Tsamaya Road proceed at Masakhane Bridge ¡V turn left into Watloo road proceed and join Watermeyer road, turn right into N4 highway proceed and turn left into N1 Johannesburg highway ¡V proceed until John Vorster Drive offramp ¡V proceed until Lenchen Avenue North ¡V turn right and turn left into Centurion Taxi Rank and return (Back to Denneboom) turn into South street and turn left into Hendrick Verwoed (R25)street change into John Vorster drive Witbank and proceed / turn left into Watermeyer road ¡V change into Watloo road and turn left into Zasm road into Denneboom Taxi Rank. fæ ALTENATIVE ROAD FROM DENNEBOOM TO CENTURION TAXI RANK

From Denneboom Taxi rank turn left to Tsamaya road, proceed straight to Sternvoort Road ¡V turn left into Petrolium road, proceed, turn right to Watloo Road, turn left into Pretoria Road proceed and turn right into Hans Strydjom road ¡V proceed straight and join Delmas road join Littleton road ¡V turn right into Centurion Taxi rank ¡V offload and load turn right into Botha street, again go back to Denneboom Taxi Rank in Mamelodi using the same route.

Turn left into Botha Ave, proceed turn right into M10, left into Sunderland Ridge, proceed to M10 Garsfontein, proceed pass R21, proceed pass M29 proceed pass M57, proceed pass M50 Delmas Road, proceed pass M33 into Lynwood Ridge, proceed pass M30 into Menlyn proceed pass Gildah Street proceed pass S. T. Barnard Road proceed pass M11 Atterbury Road proceed pass M6 Onbekend Road, proceed pass Silverlake, proceed to Circle pass over N4 Witbank Highway turn into Pretoria Road, proceed turn left into Simon Vermoeten Road ¡V proceed into Watlooo Road and turn into right into Tsamaya Road into Denneboom Taxi Rank.

7.1.1.1 MAHUBE VALLEY (MAMELODI EAST) (Origin), Akasia (Northern Pretoria) (Destination) -GPTSH(MALLDTA)2012A1(1000PR1201GG00195633)From Mamelodi East Taxi Rank (Mahube) turn left into Tsamaya Drive proceed at Balebogeng turn right into Cross Street proceed turn left into Ledwaba street proceed turn left into Sibande street proceed turn left into Tsomo Street proceed at the Traffic Circle turn left into Shabangu Street proceed at Maseko temporary allocated Taxi Rank load and turn right into Pitje Street proceed at Traffic Circle turn left into Sekhukhune Street proceed at Traffic Circle turn left into Maphalla Street proceed at Traffic Circle load and turn left into Denneboom Drive proceed turn right at Stormvoel Road proceed turn right Jan Cotzee Street proceed at Spar Shopping Centre offload proceed at Baviaan Road turn right proceed turn left into Zambezi Drive using our original Road to Akasia and back.

- 7.1.1.1 DENNEBOOM/MAMELODI EAST TAXI RANK (Origin), DENNEBOOM/MAMELODI MAIN TAXI RANK (Destination) -GPTSH(MALLDTA)2115(1001QA1001P900195634)Dennboom into Tsamaya road and turn left and proceed into Stormvoel road proceed and pass Eersterus load and offload and proceed straight to East Lynn load and offload and proceed into Traffic Circle turn right into Fry Street proceed and turn left into Benswart Street proceed into Cordonia street offload and load proceed into Waverley Mall load and offload turn left into Heritzog proceed into Frates road and turn left load and offload proceed into Benswart Street turn right load and offload proceed into Voortrekker road load and offload proceed into Lavender road pass Wonderboom Junction load and offload proceed into D. F. Malan Drive proceed into Mayville mall load and offload using Van Rensberg road turn right Mansfield Ave proceed into Fred Nicholson Street load and offload proceed pass Eugen Marais Hospital load and offload proceed cross Voortrekker road load and offload turn right into Hendrick Verwoed Drive proceed and turn left into Benswart road load and offload proceed and turn left into Stormvoel road load and offload proceed pass EastLynn load and offload pass Eersterus load and offload proceed into Denneboom.
- 7.1.1.1 DENNEBOOM STATION MAIN TAXI RANK (Origin), Pretorius & Van Der Waldt (Pretorius & Van Der Waldt) (Destination) - GPTSH(MALLDTA)2002(1001MY1000L800056748)FROM DENNEBOOM STATION MAIN TAXI RANK, LOAD, TURN LEFT INTO MASAKHANE ROAD, PROCEED STRAIGHT INTO WATLOO ROAD, TURN RIGHT INTO PRETORIA STREET, PROCEED TO SILVERTON, OFFLOAD AND LOAD, PROCEED STRAIGHT INTO CHURCH STREET, OFFLOAD AND LOAD, PROCEED AND TURN RIGHT INTO VAN DER WALT STREET, OFFLOAD AND LOAD.

RETURN ROUTE:

FROM PRETORIA VAN DER WALT STREET INFORMAL TAXI, LOAD, TURN RIGHT INTO BOOM STREET, TURN RIGHT INTO PRINSLOO STREET, PROCEED AND TURN LEFT INTO CHURCH STREET,...PROCEED USING THE SAME ROUTE BACK TO DENNEBOOM STATION MAIN TAXI RANK.

7.1.1.1 DENNEBOOM STATION MAIN TAXI RANK (Origin), MAMELODI DENNEBOOM TAXI RANK (Destination) -GPTSH(MALLDTA)2003(1001MY1001KB00056749)FROM DENNEBOOM TAXI RANK LOAD AND PROCEED AND TURN RIGHT INTO TSAMAYA, PROCEED AND TURN RIGHT INTO BUFFERZONE SECTION, OFFLOAD AND LOAD, PROCEED TO IKAGENG SECTION, OFFLOAD AND LOAD, PROCEED TO EXTENTION 6, OFFLOAD AND LOAD ALL THE WAY, PROCEED TO EXTENTION 5, OFFLOAD AND LOAD.

RETURN ROUTE, FROM EXTENTION 5 TO DENNEBOOOM, FROM EXTENTION FIVE LOAD, RETURN USING THE SAME ROUTE, LOADING AND OFFLOADNG ALL THE WAY.

7.1.1.1 DENNEBOOM STATION MAIN TAXI RANK (Origin), BELLE OMBRE MAIN TAXI RANK (Destination) -GPTSH(MALLDTA)2001.A1(1001MY1001R900056746)FROM DENNEBOOM STATION MAIN TAXI RANK, LOAD, TURN LEFT INTO TSAMAYA ROAD, PROCEED INTO STORMVOEL ROAD, PROCEED TO WATLOO STATION, OFFLOAD AND LOAD, PROCEED TO EERSTERUS STATION, OFFLOAD AND LOAD, PROCEED TO EASTLY SHOPPING CENTER, OFFLOAD AND LOAD, PROCEED AND TURN LEFT INTO C.R SWART AVENUE, PROCEED INTO MICHEAL BRINK STREET, PROCEED TO VILLERIA, DROP OFF AN DLOAD, PROCEED TO GEZINA, DROP OFF AND LOAD, PROCEED AND TURN LEFT INTO HF VERWOERD 9TH AVENUE, DROP OFF AND LOAD, TURN RIGHT INTO DOCTOR SAVAGE ROAD, PROCEED TO HF VERWOERD HOSPITAL, DROP OFF AND LOAD, PROCEED AND TURN RIGHT INTO BLOED STREET, PROCEED TO PRINSLOO TAXI RANK, OFFLOA, PROCEED AND TURN RIGHT INTO JERUSALEM STREET, PROCEED AND TURN RIGHT INTO BOOM STREET, OFFLOAD, PROCEED TO MARABASTAD/BELLE OMBRE MAIN TAXI RANK, OFFLOAD AND LOAD,

RETURN ROUTE:

FROM MARABASTAD/BELLE OMBRE MAIN TAXI RANK, LOAD, TURN LEFT INTO BOOM STREET, TURN LEFT INTO VOORTEKKER ROAD, PROCEED AND TURN RIGHT INTO FREDERIKA STREET, OFFLOAD AND LOAD, TURN RIGHT INTO FRATES STRET, PROCEED AND TURN LEFT INTO MICHAEL BRINK STREET, OFFLOAD AND LOAD,...CONTINUE USING SAME ROUTE AS TAKEN WHEN COMING TO BELLE OMBRE, ALL THE WAY BACK TO DENNEBOOM STATIO MAIN TAXI RANK.

7.1.1.1 DENNEBOOM STATION MAIN TAXI RANK (Origin), BELLE OMBRE MAIN TAXI RANK (Destination) -GPTSH(MALLDTA)2001(1001MY1001R900056743)FROM DENNEBOOM STATION MAIN TAXI RANK, LOAD, TURN LEFT INTO TSAMAYA ROAD, PROCEED INTO STORMVOEL ROAD, PROCEED TO WATLOO STATION, OFFLOAD AND LOAD, PROCEED TO EERSTERUS STATION, OFFLOAD AND LOAD, PROCEED TO EASTLY SHOPPING CENTER, OFFLOAD AND LOAD, PROCEED AND TURN LEFT INTO C.R SWART AVENUE, PROCEED TO KILNER PARK SHOPPING CENTER, OFFLOAD AND LOAD, PROCEED AND TURN RIGHT INTO SOUTPANSBERG ROAD, OFFLOAD AND LOAD, PROCEED TO QUEENSWOOD SHOPPING CENTER, OFFLOAD AND LOAD, PROCEED TO RIETEN DALE OLD AGE HOSPITAL, OFFLOAD AND LOAD, PROCEED STRAIGHT INTO DOCTOR SAVAGE ROAD, TURN RIGHT INTO BLOED STREET, PROCEED TO BLOED STREET TAXI RANK, OFFLOAD, PROCEED AND TURN RIGHT INTO JERUSALEM STREET, OFFLOAD, TURN RIGHT INTO BOOM STREET, OFFLOAD, PROCEED TO MARABASTAD/BELLE OMBRE MAIN TAXI RANK, OFFLOAD AND LOAD, RETURN BACK USING THE SAME ROUTE.

1) AOGPGP0127648 2) MAFAHLE EPHRAIM BOSHEGO		3) 832 X15 MAHUBE VALLEY, MAMELODI, TSHWANE,
4	7607075402086	0122 MAMELODI AMALGAMATED TAXI
		ASSOCIATION
not available	New OL	5) 1 x 15 (Seating)
6)		Gazette Number: GPGTSHW914 (17 Jul 2019)

- 7.1.) Proposed List of Routes
- 7.1.1.) Minibus taxi-type service
- 7.1.1.1. DENNEBOOM STATION MAIN TAXI RANK (Origin), PRETORIA BLOED STREET MAIN TAXI RANK (Destination) -GPTSHMATA1901(1001MY1001OL00052037)FROM DENNEBOOM/MAMELODI EAST TAXI RANK, LOAD, TURN LEFT INTO TSAMAYA ROAD,PROCEED TO WATLOO ROAD, TURN RIGHT INTO OLD PRETORIA ROAD, PROCEED INTO CHURCH STREET, PROCEED AND TURN LEFT INTO PRINSLOO STREET,TURN RIGHT INTO PRETORIUS STREET, TURN RIGHT INTO VANDER WALT STREET, PROCEED AND TURN RIGHT INTO BLOED STREET TAXI RANK, OFFLOAD AND LOAD. OFFLOAD AND LOAD ALL THE WAY.

RETURN ROUTE: FROM BLOED STREET MAIN TAXI RANK, LOAD, TURN RIGHT INTO PRINSLOO STREET, PROCEED AND TURN LEFT INTO VERMELEUN STREET, PROCEED INTO CHURCH STREET, PROCEED TO OLD PRETORIA ROAD,

PROCEED AND TURN LEFT INTO WATLOO ROAD, TURN INTO ZASM STREET, TURN INTO MASAKHANE ROAD, PROCEED AND ENTER DENNEBOOM/ MAMELODI EAST TAXI RANK, OFFLOAD AND LOAD ALL THE WAY.

7.1.1.2. DENNEBOOM\MAMELODI MAIN TAXI RANK (Origin), PRETORIA CBD (Destination) -GPTSHMATA1901A1(1001MY1001OL00052038)ALTERNATIVE 1. FROM DENNEBOOM STATION MAIN TAXI RANK, PROCEED AND JOIN PRETORIUS STREET, COLBAYN, PROCEED AND TURN LEFT INTO HEMILTON ROAD, TURN RIGHT IN EASLYN STREET, PROCEED TO SUNNYSIDE, JOIN SKINNER STREET, TURN RIGHT VAN DER WALT STRET, PROCEED INTO BLOED STREET, PROCEED TO BLOED STREET MAIN TAXI RANK, OFFLOAD ONLY,

RETURN ROUTE:

FROM BLOED STREET MAIN TAXI RANK, TURN RIGHT INTO BOOM STREET, TURN RIGHT INTO PRINSLOO STREET, LOAD, PROCEED AND TURN LEFT INTO SCHOEMAN STREET, PROCEED STRAIGHT INTO N4 EAST, TURN LEFT INTO WATERMEYER STREET, PROCEED STRAIGHT INTO WATLOO ROAD, PROCEED AND TURN LEFT INTO ZASM STREET, PROCEED AND TURN RIGHT INTO MASAKHANE STREET, PROCEED AND ENTER DENNEBOOM STATION MAIN TAXI RANK. OFFLOAD AND LOAD.

7.1.1.3. DENNEBOOM STATION MAIN TAXI RANK (Origin), BOSMAN STATION TAXI RANK (Destination) -GPTSHMATA1902(1001MY1001K100052041)FROM DENNEBOOM STATION MAIN TAXI RANK, LOAD, PROCEED STRAIGHT INTO MASAKHANE ROAD, PROCEED STRAIGHT INTO WATLOO ROAD, PROCEED STRAIGHT INTO WATERMEYER ROAD, PROCEED AND TURN RIGHT INTO N4 WEST, PROCEED STRAIGHT INTO PRETORIUS STREET, PROCEED AND TURN LEFT INTO GORDON ROAD, LOAD AND OFFLOAD, PROCEED AND TURN RIGHT INTO DUNCAN STREET, OFFLOAD ONLY, PROCEED AND TURN RIGHT INTO LYNWOOD ROAD, LOAD AND OFFLOAD, PROCEED AND TURN RIGHT INTO PARK STREET, OFFLOAD, PROCEED AND PASS LOFTUS STADIUM, PROCEED AND TURN LEFT INTO ANDRIES STREET OFFLOAD PROCEED AND TURN RIGHT INTO BOSMAN STATION MAIN TAXI RANK, LOAD AND OFFLOAD.

RETURN USING SAME ROUTE:

7.1.1.4. DENNEBOOM/MAMELODI EAST TAXI RANK (Origin), MARABASTAD VIA GEZINA/SOUTPAN/CHAMBELIN (Destination) - GPTSHMATA1903(1001MY1001IF00052042)(A) FROM DENNEBOOM TAXI RANK, LOAD, TURN LEFT INTO TSAMAYA ROAD, PROCEED TO STORMVEOL ROAD, PROCEED TO MICHAEL BRINK STREET, TURN LEFT INTO D.F. MALAN, TURN RIGHT INTO H.F VERWOED DRIVE, PROCEED AND TURN RIGHT INTO DR SALVAGE ROAD, PROCEED TURN LEFT INTO BLOED STREET, PROCEED TURN RIGHT INTO JERUSALEM STREET, PROCEED AND ENTER JERUSALEM TAXI RANK, OFFLOAD AND LOAD ALL THE WAY.

RETURN ROUTE:

FROM JERUSALEM TAXI RANK, LOAD, PROCEED TO BOOM STREET, PROCEED AND TURN LEFT INTO DR SALVAGE STREET, PROCEED AND TURN LEFT INTO VOORTREKKER ROAD, PROCEED TURN RIGHT INTO FREDERIKA STREET, PROCEED AND STURN RIGHT INTO FRATES STREET, PROCED AND TURN LEFT INTO MICHAEL BRIK, PROCEED TO STORMVOEL ROAD, PROCEED AND TURN RIGHT INTO MASAKHANE ROAD, PROCEED AND TURN RIGHT INTO ZASM STREET, TURN RIGHT INTO MASAKHANE STREET, PROCEED AND ENTER DENNEBOOM TAXI RANK, OFFLOAD AND LOAD ALL THE WAY.

7.1.1.5. DENNEBOOM/MAMELODI EAST TAXI RANK (Origin), MARABASTAD VIA GEZINA/SOUTPAN/CHAMBELIN (Destination) - GPTSHMATA1903A1(1001MY1001IF00052044)FROM DENNEBOOM TAXI RANK, LOAD, TURN LEFT INTO TSAMAYA ROAD, PROCEED TO STORMVOEL, PROCEED AND TURN LEFT INTO SOUTPAN ROAD, PROCEED TO BLOED STREET, OFFLOAD ONLY, TURN RIGHT INTO JERUSALEM STREET, PROCEED AND ENTER JERUSALEM TAXI RANK, OFFLOAD AND LOAD ALL THE WAY.

RETURN ROUTE:

FROM JERUSALEM TAXI RANK, LOAD, TURN RIGHT INTO BOOM STREET, PROCEED TO DR SALVAGE, PROCEED TO SOUTPAN ROAD, PROCEED AND TURN LEFT INTO SOUTPAN, PROCEED INTO MICHAEL BRINK, PROCEED TO STORMVOEL, PROCEED TO MASAKHANE ROAD, PROCEED AND TURN RIGHT INTO ZASM STREET, TURN RIGHT INTO MASAKHANE STREET, PROCEED AND ENTER DENNEBOOM TAXI RANK, OFFLOAD AND LOAD ALL THE WAY.

7.1.1.6. DENNEBOOM/MAMELODI EAST TAXI RANK (Origin), MARABASTAD VIA GEZINA/SOUTPAN/CHAMBELIN (Destination) - GPTSHMATA1903A2(1001MY1001IF00052045)FROM DENNEBOOM TAXI RANK, TURN RIGHT INTO TSAMAYA ROAD, PROCEED TO STORMVOEL ROAD,PROCEED TO MICHAEL BRINK, TURN LEFT INTO CHAMBERLIAN ROAD, PROCEED TURN RIGHT INTO SOUTPAN ROAD,PROCEED TO BLOED STREET, OFFLOAD ONLY, TURN RIGHT INTO JERUSALEM STREET, PROCEED AND ENTER JERUSALEM TAXI RANK, OFFLOAD AND LOAD ALL THE WAY.

RETURN ROUTE: FROM JERUSALEM TAXI RANK, LOAD, TURN RIGHT INTO BOOM STREET, PROCEED TO DR SALVAGE,

PROCEED TO SOUTPAN ROAD, PROCEED AND TURN LEFT INTO SOUTPAN, PROCEED TO STORMVOEL, PROCEED TO MASAKHANE ROAD, PROCEED AND TURN RIGHT INTO ZASM STREET, TURN RIGHT INTO MASAKHANE STREET, PROCEED AND ENTER DENNEBOOM TAXI RANK, OFFLOAD AND LOAD ALL THE WAY

7.1.1.7. DENNEBOOM/MAMELODI EAST TAXI RANK (Origin), MARABASTAD VIA GEZINA/SOUTPAN/CHAMBELIN (Destination) - GPTSHMATA1903A3(1001MY1001IF00052051)FROM MAMELODI EAST TAXI RANK, LOAD, TURN LEFT INTO TSAMAYA ROAD, TURN RIGHT INTO CROSS ROAD, PROCEED INTO LEDWABA STREET, PROCEED INTO SIBANDA STREET, TURN RIGHT INTO TSAMAYA ROAD, PASS DENNEBOOM TAXI RANK, PROCEED TO STORMVEOL ROAD, PROCEED TO MICHAEL BRINK STREET, TURN LEFT INTO D.F. MALAN, TURN RIGHT INTO H.F VERWOED DRIVE, PROCEED AND TURN RIGHT INTO DR SALVAGE ROAD, PROCEED TURN LEFT INTO BLOED STREET, PROCEED TURN RIGHT INTO JERUSALEM STREET, PROCEED AND ENTER JERUSALEM TAXI RANK, OFFLOAD AND LOAD ALL THE WAY.

RETURN ROUTE:

FROM JERUSALEM TAXI RANK, LOAD, PROCEED TO BOOM STREET, PROCEED AND TURN LEFT INTO DR SALVAGE STREET, PROCEED AND TURN LEFT INTO VOORTREKKER ROAD, PROCEED TURN RIGHT INTO FREDERIKA STREET, PROCEED AND TURN RIGHT INTO FRATES STREET, PROCEED AND TURN LEFT INTO MICHAEL BRINK, PROCEED TO STORMVOEL ROAD, PROCEED AND TURN RIGHT INTO MASAKHANE ROAD, PROCEED INTO TSAMAYA ROAD, TURN LEFT INTO SIBANDA STREET, TURN RIGHT INTO LEDWABA STREET, PROCEED INTO CROSS ROAD, PROCEED AND TURN LEFT INTO TSAMAYA ROAD, PROCEED AND ENTER MAMELODI EAST TAXI RANK, OFFLOAD AND ALL THE WAY.

7.1.1.8. DENNEBOOM/MAMELODI EAST TAXI RANK (Origin), MARABASTAD VIA GEZINA/SOUTPAN/CHAMBELIN (Destination) - GPTSHMATA1903A4(1001MY1001IF00052052)FROM MAMELODI EAST TAXI RANK, LOAD, TURN LEFT INTO TSAMAYA ROAD, TURN RIGHT INTO CROSS ROAD, PROCEED INTO LEDWABA STREET, PROCEED INTO SIBANDA STREET, TURN RIGHT INTO TSAMAYA ROAD, PASS DENNEBOOM TAXI RANK, PROCEED TO STORMVEOL ROAD, TURN LEFT INTO SOUTPAN ROAD, PROCEED TO DR SALVAGE ROAD, PROCEED STRAIGHT INTO BLOED STREET, OFFLOAD AND LOAD, PROCEED AND TURN RIGHT INTO JERUSALEM STREET, PROCEED AND ENTER MARABASTAD MAIN TAXI RANK, OFFLOAD AND LOAD.

RETURN USING SAME ROUTE

7.1.1.9. NELLMAPIUS TAXI RANK (Origin), MARABASTAD\JERUSELEM TAXI RANK (Destination) -GPTSHMATA1904(1000PO1001IF00052069)FROM NELLMAPIUS TOWNSHIP MAIN TAXI RANK, LOAD, PROCEED TO ALWYN STREET, TURN RIGHT INTO OLD PRETORIA STREET,TURN RIGHT INTO HANS STRYDOM, TURN RIGHT INTO N4 WEST,PROCEED TO PRETORIUS STREET, PROCEED AND TURN RIGHT INTO BOSMAN STREET,PROCEED TURN LEFT INTO BLOEDSTREET, PROCEED TURN RIGHT INTO JERUSALEM STREET, PROCEED AND ENTER JERUSALEM TAXI RANK, OFFLOAD AND LOAD.

RETURN ROUTE:

FROM JERUSALEM TAXI RANK, LOAD, PROCEED TO BOOM STREET, PROCEED AND TURN RIGHTY INTO ANDRIES STREET, PROCEED AND TUR NLEFT INTO SCHOEMAN STREET, PROCEED TO N2 EAST, PROCEED, TURN HANS STRYDOM STREET, PROCEED AN D TURN LEFT INTO OLD PRETORIA ROAD, PROCEED AND TURN ALWYN STREET, PROCEED AND ENTER NELLMAPIUS TOWN, OFFLAOD AND LOAD ALL THE WAY.

7.1.1.1 NELLMAPIUS MAIN TAXI RANK (Origin), PRINSLOO TEMPORARY ALLOCATED TAXI RANK (Destination) -GPTSHMATA1905(1000PN1000LT00052070)FROM NELLMAPIUS MAIN TAXI RANK, LOAD, PROCEED TO ALWYN STREET, TURN RIGHT INTO OLD PRETORIA ROAD, PROCEED TO CHURCH STREET, PROCEED AND TUR NLEFT IJNTO PRINSLOO STREET, TURN RIGHT INTO PRETORIA STREET, PROCEED AND TURN RIGHT INTO VANDERWALT STREET, PROCEED TO BLOED TAXI RANK, OFFLOAD, PROCEED AND TURN RIGHT INTO BOOM STREET, PROCEED INTO PRINSLOO STREET, AND ENTER PRINSLOO STREET TEMPORARY RANK, OFFLOAD AND LOAD ALL THE WAY.

RETURN ROUTE:

FROM PRINSLOO STREET TEMPORARY TAXI RANK, LOAD, PROCEED AND TURN LEFT INTO CHURCH STREET, PROCEED TO OLD PRETORIA ROAD, PROCEED AND TURN LEFT INTO ALWYN STREET, AND ENTER NELLMAPIUS TAXI RANK, OFFLOAD AND LOAD ALL THE WAY.

7.1.1.1 NELLMAPIUS MAIN TAXI RANK (Origin), BOSMAN STATION TAXI RANK (Destination) -GPTSHMATA1906(1000PN10012J00052071)FROM NELLMAPIUS TAXI RANK, LOAD, PROCEED TO ALWYN STREET, TURN LEFT INTO LESEDI STREET, PROCEED TO OLD PRETORIA ROAD, TURN LEFT INTO SIMON VERMOTEN, PROCEED AND TURN RIGHT INTO N4, PROCEED TO PRETORIUS STREET, TURN LEFT INTO PAUL KRUGER STREET,TURN RIGHT INTO SCHIDING STREET,PROCEED TO BOSMAN STATION, OFFLOAD, RETURN BY TURNING RIGHT INTO JACOB MAREE STREET, TURN RIGHT INTO SCHOEMAN STREET, BACK INTO N4 EAST, PROCEED TURN LEFT INTO SIMON VERMOTEN, PROCEED AND TURN RIGHT INTO OLD PRETORIA ROAD, PROCEED AND ENTER NELLMAPIUS TAXI RANK, OFFLOAD AND LOAD ALL THE WAY.

7.1.1.1 NELLMAPIUS MAIN TAXI RANK (Origin), PRETORIA BLOED STREET MAIN TAXI RANK (Destination) -GPTSHMATA1907(1000PN1001OL00052072)FROM NELLMIPIUS TAXI RANK, LOAD, PROCEED INTO ALWYN STREET, TURN RIGHT INTO OLD PRETORIA ROAD, PROCEED AND TURN LEFT INTO WATERMEYER ROAD, PROCEED AND TURN RIGHT INTO N4 WEST, PROCEED TO PRETORIA STREET, PROCEED AND TURN RIGHT INTO BEATRICE STREET, PROCEEDAND TURN LEFT INTO DR SALVAGE ROAD, PROCEED TO BLOED STREET, OFFLOAD AND LOAD ALL THE WAY.

RETURN ROUTE:

FROM BLOED STREET, LOAD, TURN RIGHT INTO BOOM STREET, PROCEED AND TURN RIGHT INTO PRINSLOO STREET, PROCEED AND TURN RIGHT INOT PRINSLOO STREET, PROCEED AND TURN LEFT INTO WATERMEYER ROAD, PROCEED AND TURN RIGHT INTO PRETORIA ROAD, PROCEED AND TURN LEFT INTO ALWYN STREET, PROCEED AND ENTER NELLMAPIUS TAXI RANK, OFFLOAD AND LOAD ALL THE WAY.

7.1.1.1 NELLMAPIUS MAIN TAXI RANK (Origin), PRETORIA BLOED STREET MAIN TAXI RANK (Destination) -GPTSHMATA1907A1(1000PN10010L00052073)FROM NELLMIPIUS TAXI RANK, LOAD, PROCEED ALWYN STREET, TURN RIGHT INTO OLD PRETORIA ROAD, PROCEED TRURN RIGHT INTO SILVERTON OAKLAND ROAD, PROCEED TO STORMVOEL ROAD, PROCEED TO MICHAEL BRINK ROAD, PROCEED AND TURN LEFT INTO H.F. VERWOED DRIVE, PROCEED AND TURN RIGHT INTO DOCTOR SAVAGE ROAD, PROCEDD TO BLOED STREET RANK OFFLOAD AND LOAD ALL THE WAY.

RETURN ROUTE:

FROM BLOED STREET TAXI RANK, TURN RIGHT INTO BOOM STREET, PROCEED TO DR SALVAGE ROAD, TURN LEFT INOT VOORTREKKER ROAD, PROCEED TURN RIGHT INTO FREDERIKA STREET, PROCEED AND TURN RIGHT INTO FRATES DRIVE, TURN LEFT INTO MICHAEL BRINK STREET, PROCEED TO STORMVOEL ROAD, PROCEED AND TURN RIGHT INTO SILVERTON AUCKLAND ROAD, PROCEED AND TURN RIGHT INTO PRETORIA ROAD, PROCEED AND TURN LEFT INTO ALWYN ROAD, PROCEED AND ENTER NELLMAPIUS TAXI RANK, OFFLOAD AND LOAD ALL THE WAY.

7.1.1.1 DENNEBOOM STATION MAIN TAXI RANK (Origin), BUFFERZONE/IKAGENG/PHOMOLONG/MAMELODI EXTENSION 6 TEMPORARY ALLOCATED TAXI RANK (Destination) -GPTSHMATA1908(1001MY1000GX00052074)FROM DENNEBOOM STATION MAIN TAXI RANK, LOAD, TURN RIGHT INTO TSAMAYA ROAD PROCEED INTO SERAPENG STREET, PASS MAMELODI DAY HOSPITAL PROCEED, TURN LEFT INTO MOTIMALENYORA STREET, DROP OFF AND LOAD,PROCEED AND TURN RIGHT INTO POLOMETSI STREET, DROP OFF AND LOAD,TURN RIGHT INTO MOLOKOLOKO STREET DROP OFF AND LOAD,PROCEED TURN RIGHT INTO HINTER LAND DRIVE,PROCEED AND PASS HANS STRYDOM ROAD, DROP OFF AND LOAD,PROCEED AND CHANGE INTO MOHWELERENG STREET PROCEED UP TO HANS STRYDOM ROAD DROP OFF AND LOAD.

RETURN BACK USING THE SAME ROUTES LOAD.

7.1.1.1 DENNEBOOM STATION MAIN TAXI RANK (Origin), SHELL GARAGE\PHOMOLONG\EXT 6 TEMPORARY ALLOCATED TAXI RANK (Destination) - GPTSHMATA1909(1001MY1000GX00052075)FROM DENNEBOOM STATION MAIN TAXI RANK, LOAD, TURN RIGHT INTO TSAMAYA ROAD PROCEED AND TURN RIGHT INTO HINTER LAND DRIVE PROCEED AND PASS HANS STRYDOM ROAD, DROP OFF AND LOAD,PROCEED AND CHANGE INTO MOHWELERENG STREET PROCEED UP TO HANS STRYDOM ROAD DROP OFF AND LOAD.

RETURN1:

FROM MAHWELERENG TURN LEFT INTO HANS STRYDOM ROAD, PROCEED TURN RIGHT INTO HINTER LAND DRIVE, PROCEED TURN LEFT INTO TSAMAYA ROAD PROCEED TURN LEFT INTO DENNEBOOM MAIN TAXI RANK, DROP OFF AND LOAD.

- 7.1.1.1 DENNEBOOM STATION MAIN TAXI RANK (Origin), LION BRIDGE\MOTIMALENYORA\EXT 4 TEMPORARY ALLOCATED TAXI RANK (Destination) - GPTSHMATA1910(1001MY1001MY00052076)FROM DENNEBOOM STATION MAIN TAXI RANK .TURN RIGHT INTO TSAMAYA ROAD PROCEED AND TURN RIGHT INTO PHIRI STREET PROCEED TURN LEFT INTO HINTER LAND DRIVE PROCEED AND TURN LEFT INTO BROADWAY DRIVE ,PROCEED AND JOIN PHATUDI STREET,PROCEED TURN LEFT INTO TSAMAYA ROAD ,PROCEED NAD TURN LEFT INTO THE DENNEBOOM MAIN TAXI RANK.DROP OFF AND LOAD.
- 7.1.1.1 DENNEBOOM STATION MAIN TAXI RANK (Origin), PHASE 5\RDP\LUSAKA\EXT1\EXT 5 TEMPORARY ALLOACTED TAXI RANK (Destination) GPTSHMATA1911(1001MY1205RN00052079)FROM DENNEBOOM STATION MAIN TAXI

RANK .TURN RIGHT INTO TSAMAYA ROAD PROCEED AND TURN RIGHT INTO SHILOBANE STREET DROP OFF AND LOAD,PROCEED TURN LEFT INTO HANS STRYDOM ROAD,PROCEED AND TURN RIGHT INTO HECTOR PIETERSON DRIVE DROP OFF AND LOAD.

RETURN BACK USING THE SAME ROUTES.

- 7.1.1.1 DENNEBOOM STATION MAIN TAXI RANK (Origin), MAHUBE\EXT10\EXT17 TEMPORARY ALLOCATED TAXI RANK (Destination) - GPTSHMATA1912(1001MY1000NP00052081)FROM DENNEBOOM STATION MAIN TAXI RANK .TURN RIGHT INTO TSAMAYA ROAD PROCEED AND TURN RIGHT INTO MALULEKE STREET, JOIN HANS STRYDOM,TURN LEFT IN TSAMAYA ROAD PROCEED AND TURN LEFT INTO DENNEBOOM STATION MAIN TAXI RANK.
- 7.1.1.1 DENNEBOOM STATION MAIN TAXI RANK (Origin), SANDS\MASEKO TEMPORARY ALLOCATED TAXI RANK (Destination) - GPTSHMATA1913(1001MY138EEQ00052086)FROM DENNEBOOM STATION MAIN TAXI RANK .TURN RIGHT INTO TSAMAYA ROAD PROCEED AND TURN LEFT INTO DR REBEIRO DRIVE, TURN RIGHT INTO SHABANGU STREET, AND PROCEED PASS MASEKO SHOPPING CENTRE, PROCEED AND JOIN TSOMO STREET, TURN LEFT INTO SIBANDA STREET, DROP OFF AND LOAD PROCEED TO WATERKLOOF STREET.THEN JOIN TSAMAYA ROAD, DROP OFF AND LOAD, THE PROCEED TO DENNEBOOM STATION MAIN TAXI RANK,

RETURN BACK USING THE SAME ROUTES.

7.1.1.2 DENNEBOOM STATION MAIN TAXI RANK (Origin), SANDS\KUBONE TEMPORARY ALLOCATED TAXI RANK (Destination) - GPTSHMATA1914(1001MY138AP600052094)FROM DENNEBOOM STATION MAIN TAXI RANK .TURN LEFT INTO TSAMAYA ROAD ,TURN RIGHT INTO MAKHUBELA STREET,DROP OFF AND LOAD ,JOIN KUBONE STREET,PROCEED INTO H.M PITJE STREET,TURN LEFT INTO TSOMO STREET DROP OFF AND LOAD,PROCEED TO BALEBOGENG CENTRE,DROP OFF AND LOAD.

RETURN BACK USING THE SAME ROUTES.

7.1.1.2 DENNEBOOM STATION MAIN TAXI RANK (Origin), NEW ROAD\B3 TEMPORARY ALLOCATED TAXI RANK (Destination) - GPTSHMATA1915(1001MY13743Y00052095)FROM DENNEBOOM STATION MAIN TAXI RANK LOAD, TURN LEFT INTO TSAMAYA ROAD ,TURN RIGHT INTO MAKHUBELA STREET, DROP OFF AND LOAD,TURN LEFT INTO SHABANGU STREET, DROP OFF AND LOAD, TURN RIGHT INTO SIBANDA STREET, DROP OFF AND LOAD, PROCEED AND TURN RIGHT INTO MASEHLE STREET, DROP OFF AND LOAD, TURN RIGHT INTO KUBONE STREET, DROP OFF AND LOAD,

RETURN

FROM KUBONE STREET, PROCEED INTO MAKHUBELA STREET, DROP OFF AND LOAD, PROCEED AND TURN LEFT INTO TSAMAYA ROAD, DROP OFF AND LOAD, TURN RIGHT INTO DENNEBOOM STATION MAIN TAXI RANK.DROP OFF AND LOAD.

7.1.1.2 DENNEBOOM/MAMELODI EAST TAXI RANK (Origin), WATERKLOOF VIA HYPERAMA (INFORMALTAXI RANK) (Destination) - GPTSHMATA1917(1001MY1205O400052097)FROM DENNEBOOM/MAMELODI EAST TAXI RANK LOAD, PROCEED INTO MASAKHANE ROAD, DROP OFF AND LOAD PROCEED AND JOIN WATLOO ROAD, DROP OFF AND LOAD, PROCEED AND JOIN WATER MEYER STREET, DROP OFF AND LOAD, TURN LEFT INTO GLENWOOD ROAD, DROP OFF AND LOAD PROCEED AND TURN RIGHT INTO INGERSOL ROAD DROP OFF AND LOAD, PROCEED AND JOIN LOIS AVENUE DROP OFF AND LOAD, PROCEED STRAIGHT AND TURN RIGHT INTO HYPERAMA SHOPPING CENTRE DROP OFF AND LOAD.

RETURN BACK THE SAME ROUTE TO DENNEBOOM/ MAMELODI EAST TAXI RANK DROP OFF AND LOAD.

7.1.1.2 DENNEBOOM/MAMELODI EAST TAXI RANK (Origin), WATERKLOOF VIA LYNWOOD ROAD (BROOKLYN SHOPPING CENTRE) (Destination) - GPTSHMATA1918(1001MY1205O400052098)FROM DENNEBOOM/MAMELODI EAST TAXI RANK LOAD, PROCEED INTO MASAKHANE ROAD, PROCEED AND JOIN WATLOO ROAD, PROCEED AND JOIN WATER MEYER ROAD DROP OFF AND LOAD, PROCEED AND JOIN LYNBURG STREET DROP OFF AND LOAD, PROCEED AND TURN LEFT INTO GLENWOOD ROAD DROP OFF AND LOAD, TURN RIGHT INTO LYNWOOD ROAD DROP OFF AND LOAD, PROCEED STRAIGHT AND TURN LEFT INTO DUNCAN ROAD DROP OFF AND LOAD, TURN LEFT INTO CROWN STREET DROP OFF AND LOAD, PROCEED AND TURN RIGHT INTO BROOKLYN SHOPPING CENTRE DROP OFF AND LOAD.

RETURN BACK THE SAME ROUTE, DROP OFF AND LOAD.

7.1.1.2 DENNEBOOM/MAMELODI EAST TAXI RANK (Origin), ERASMUS KLOOF TAXI RANK (Destination) -GPTSHMATA1919(1001MY10011Q00052099)FROM DENNEBOOM/MAMELODI EAST TAXI RANK LOAD, PROCEED INTO MASAKHANE ROAD, TURN LEFT INTO SIMON VER MOOTEN ROAD DROP OFF AND LOAD, PROCEED STRAIGHT AND TURN LEFT INTO LYNWOOD ROAD DROP OFF AND LOAD, TURN RIGHT INTO HANS STRYDOM ROAD DROP OFF AND LOAD, PROCEED AND TURN LEFT INTO DELFY STREET DROP OFF AND LOAD, PROCEED AND TURN RIGHT INTO RUBEN STEIN ROAD DROP OFF AND LOAD, PROCEED STRAIGHT INTO ERASMUS KLOOF TAXI RANK DROP OFF AND LOAD.

RETURN BACK THE SAME ROUTE, AND DROPPING OFF AND LOAD.

7.1.1.2 DENNEBOOM/MAMELODI EAST TAXI RANK (Origin), SILVERLAKE TEMORARY ALLOCATED TAXI RANK (Destination) - GPTSHMATA1920(1001MY1000MM00052112)FROM DENNEBOOM/MAMELODI EAST TAXI RANK LOAD, PROCEED AND JOIN MASAKHANE ROAD, PROCEED AND JOIN SIMON VER MOOTEN ROAD DROP OFF AND LOAD, PROCEED AND TURN LEFT INTO LYNWOOD ROAD DROP OFF AND LOAD, PROCEED AND PASS HANSDRIJDOM ROAD, PROCEED STRAIGHT INTO SILVERLAKE TEMPORARY ALLOCATED TAXI RANK DROP OFF AND LOAD.

RETURN

FROM SILVERLAKE TEMPORARY ALLOCATED TAXI RANK LOAD, PROCEED AND JOIN LYNWOOD ROAD, PROCEED STRAIGHT AND TURN RIGHT INTO SIMON VER MOOTEN ROAD DROP OFF AND LOAD, PROCEED AND JOIN ZASAM STREET DROP OFF AND LOAD, PROCEED AND TURN RIGHT INTO MASAKHANE ROAD, PROCEED INTO DENNEBOOM/MAMELODI EAST TAXI RANK.

7.1.1.2 DENNEBOOM/MAMELODI EAST TAXI RANK (Origin), SILVERLAKE TEMORARY ALLOCATED TAXI RANK (Destination) - GPTSHMATA1920A1(1001MY1000MM00052113)FROM DENNEBOOM/MAMELODI EAST TAXI RANK LOAD, PROCEED INTO MASAKHANE ROAD, PROCEED AND JOIN SIMON VER MOOTEN ROAD DROP OFF AND LOAD, PROCEED AND TURN LEFT INTO OLD PRETORIA ROAD DROP OFF AND LOAD, PROCEED AND TURN RIGHT INTO LIBERTAS ROAD DROP OFF AND LOAD, PROCEED AND TURN LEFT INTO STELLENBERG ROAD DROP OFF AND LOAD, PROCEED AND PASS HANSDRIJDOM ROAD, PROCEED INTO TRADE CENTRE DROP OFF AND LOAD.

RETURN BACK THE SAME ROUTE, DROP OFF AND LOAD.

7.1.1.2 DENNEBOOM/MAMELODI EAST TAXI RANK (Origin), CONSTANTIA PARK TEMPORARY ALLOCATED TAXI RANK (Destination) - GPTSHMATA1921(1001MY1205OE00052114)FROM DENNEBOOM/MAMELODI EAST TAXI RANK LOAD, PROCEED AND JOIN MASAKHANE ROAD, PROCEED AND JOIN SIMON VER MOOTEN ROAD DROP OFF AND LOAD, PROCEED AND TURN RIGHT INTO LYNWOOD ROAD DROP OFF AND LOAD, PROCEED AND TURN LEFT INTO GENERAL LOUIS BOTHA AVENUE DROP OFF AND LOAD, PROCEED STRAIGHT AND TURN LEFT INTO ATTER BURY ROAD DROP OFF AND LOAD, PROCEED TURN RIGHT INTO WINDSOR DRIVE DROP OFF AND LOAD, PROCEED AND TURN RIGHT INTO JAQUELINE STREET DROP OFF AND LOAD, PROCEED TURN LEFT INTO SERENE STREET DROP OFF AND LOAD, PROCEED AND TURN LEFT INTO SERENE STREET DROP OFF AND LOAD, PROCEED AND TURN LEFT DROP OFF AND LOAD, PROCEED AND TURN LEFT INTO DUVERNOY STREET DROP OFF AND LOAD, PROCEED STRAIGHT INTO CONSTANTIA PARK TEMPORARY ALLOCATED TAXI RANK DROP OFF AND LOAD.

RETURN BACK THE SAME ROUTE, DROP OFF AND LOAD.

7.1.1.2 DENNEBOOM/MAMELODI EAST TAXI RANK (Origin), ELARDUSPARK VIA MORELETA PARK TEMPORARY ALLOCATED TAXI RANK (Destination) - GPTSHMATA1922(1001MY1205MT00052115)FROM DENNEBOOM/MAMELODI EAST TAXI RANK LOAD, PROCEED AND JOIN MASAKHANE ROAD, PROCEED AND JOIN WATLOO ROAD, PROCEED AND JOIN WATER MEYER STREET DROP OFF AND LOAD, PROCEED AND TURN RIGHT INTO CUSSONIA STREET DROP OFF AND LOAD, PROCEED AND TURN LEFT INTO MEIRING NAUDE STREET DROP OFF AND LOAD, PROCEED AND CROSS LYNWOOD ROAD, PROCEED STRAIGHT INTO N1 SOUTH, PROCEED STRIAGHT AND TURN LEFT INTO DELMAS OFF RAMP, TURN RIGHT INTO ELARDUS PARK SHOPPING CENTRE DROP OFF AND LOAD.

RETURN BACK THE SAME ROUTE, DROP OFF AND LOAD.

7.1.1.2 DENNEBOOM/MAMELODI EAST TAXI RANK (Origin), WOODLOANDS/MORELETA EAST TEMPORARY ALLOCATED TAXI RANK (Destination) - GPTSHMATA1923(1001MY1205MW00052116)FROM DENNEBOOM/MAMELODI EAST TAXI RANK LOAD, PROCEED AND JOIN MASAKHANE ROAD, TURN LEFT INTO SIMON VER MOOTEN ROAD DROP OFF AND LOAD, PROCEED AND TURN LEFT INTO OLD PRETORIA ROAD DROP OFF AND LOAD, PROCEED TURN RIGHT INTO LIBERTAS ROAD DROP OFF AND LOAD, PROCEED TURN LEFT INTO STELLENBERG AVENUE DROP OFF AND LOAD, PROCEED AND TURN RIGHT INTO HANS STRYDOM ROAD DROP OFF AND LOAD, PROCEED AND TURN LEFT INTO OLYMPUS DRIVE DROP OFF AND LOAD, PROCEED AND JOIN DEVILLE BOIS MARVIL DRIVE DROP OFF AND LOAD, PROCEED AND PASS WOOD LANDS BOULEVARD AND GOLF COURT DROP OFF AND LOAD, PROCEED STRAIGHT UPTO OLIVEWOOD CENTRE DROP OFF AND LOAD, PROCEED STRAIGHT UPTO ELARDUS PARK SHOPPING CENTRE DROP OFF AND LOAD.

RETURN BACK THE SAME ROUTE, DROP OFF AND LOAD.

7.1.1.3 DENNEBOOM STATION MAIN TAXI RANK (Origin), NELLMAPIUS\EXT1,2,3,4 (Destination) -GPTSHMATA1916(1001MY1001PO00052312)FROM DENNEBOOM STATION MAIN TAXI RANK .TURN LEFT INTO MASAKHANE ROAD,JOIN SIMON VERMOOTEN ROAD,DROP OFF AND LOAD,TURN LEFT INTO PRETORIA ROAD,TURN LEFT INTO LOV DRIVE AVENUE INTO NELLMAPIUS. DROP OFF AND LOAD.

RETURN BACK THE SAME ROUTES.

7.1.1.3 DENNEBOOM/MAMELODI EAST TAXI RANK (Origin), TEMBISA OAKMOOR TAXI RANK (Destination) -GPTSHMATA1932(1001MY1001MK10052126)FROM DENNEBOOM/MAMELODI EAST TAXI RANK LOAD, PROCEED AND JOIN MASAKHANE ROAD, PROCEED AND JOIN WATLOO ROAD, PROCEED AND JOIN WATER MEYER ROAD, TURN RIGHT INTO N4 WEST, PROCEED AND TURN LEFT INTO N1 SOUTH, PROCEED TURN LEFT INTO JAN SMUTS OFF RAMP (R21) PROCEED AND TURN LEFT INTO OLIFANTSFONTEIN OFF RAMP, TURN RIGHT OLD KEMPTON PARK ROAD DROP OFF, PROCEED STRAIGHT AND TURN LEFT INTO OLD KEMPTON PARK DROP OFF ROAD, TURN RIGHT INTO TEMBISA SOUTH ROAD DROP OFF, PROCEED AND TURN LEFT INTO BRIAN MAZIBUKO STREET DROP OFF, PROCEED STRAIGHT INTO TEMBISA OAKMOOR TAXI RANK DROP OFF AND LOAD.

RETURN BACK THE SAME ROUTE.

7.1.1.3 DENNEBOOM/MAMELODI EAST TAXI RANK (Origin), TEMBISA OAKMOOR TAXI RANK (Destination) -GPTSHMATA1932A1(1001MY1001MK10052127)FROM DENNEBOOM/MAMELODI EAST TAXI RANK LOAD, PROCEED AND JOIN MASAKHANE ROAD, PROCEED AND JOIN WATLOO ROAD, PROCEED AND JOIN WATER MEYER ROAD, TURN RIGHT INTO N4 WEST, PROCEED AND TURN LEFT INTO N1 SOUTH, PROCEED TURN LEFT INTO BOTHA AVENUE, DROP OFF AT IRENE STATION, PROCEED AND JOIN IRENE ROAD, PROCEED STRAIGHT UNTIL AT OLIFANTS FONTEIN ROAD DROP OFF, PROCEED AND PASS TEMBISA HOSPITAL DROP OFF, PROCEED AND JOIN BRIAN MAZIBUKO STREET, PROCEED STRAIGHT INTO TEMBISA OAKMOOR TAXI RANK DROP OFF AND LOAD.

RETURN BACK THE SAME ROUTE.

7.1.1.3 DENNEBOOM/MAMELODI EAST TAXI RANK (Origin), ONBEKEND/WELBEKEND TEMPORARY ALLOCATED TAXI RANK (Destination) - GPTSHMATA1924(1001MY1205UD00052118)FROM DENNEBOOM/MAMELODI EAST TAXI RANK LOAD, PROCEED AND JOIN MASAKHANE ROAD, PROCEED AND JOIN SIMON VER MOOTEN ROAD DROP OFF AND LOAD, PROCEED AND TURN LEFT INTO LYWOOD ROAD DROP OFF AND LOAD, PROCEED AND TURN RIGHT INTO HANS STRYDOM ROAD DROP OFF AND LOAD, PROCEED AND TURN LEFT INTO GARSFONTEIN ROAD DROP OFF AND LOAD, PROCEED AND PASS PRETORIA EAST HOSPITAL DROP OFF AND LOAD, PASS WOODLANDS BOULEVARD, MOOIKLOOF, RIETFONTIEN, GROOTFONTEIN, TIERPOORT, PROCEED AND TURN LEFT INTO R25 TO BRONKHORSPRUIT, PROCEED AND TURN LEFT INTO M6(LYNWOOD ROAD) DROP OFF AND LOAD.

RETURN BACK THE SAME ROUTE, DROP OFF AND LOAD.

7.1.1.3 DENNEBOOM/MAMELODI EAST TAXI RANK (Origin), BROOKLYN TAXI RANK (Destination) -GPTSHMATA1925(1001MY1000L300052119)FROM DENNEBOOM/MAMELODI EAST TAXI RANK LOAD, PROCEED AND JOIN MASAKHANE ROAD, PROCEED AND JOIN SIMON VER MOOTEN ROAD DROP OFF AND LOAD, PROCEED AND TURN RIGHT INTO N4, TO PRETORIA, PROCEED AND TURN LEFT INTO GORDON ROAD DROP OFF AND LOAD, PROCEED AND JOIN DUNCAN ROAD DROP OFF AND LOAD, PROCEED UPTO BROOKLYN SHOPPING CENTRE TAXI RANK DROP OFF AND LOAD.

RETURN ROUTE:

FROM BROOKLYN SHOPPING CENTRE TAXI RANK LOAD, PROCEED INTO DUNCAN STREET, PROCEED AND TURN RIGHT INTO LYNWOOD ROAD DROP OFF AND LOAD, PROCEED AND TURN LEFT INTO LYNBURN ROAD DROP OFF AND LOAD, PROCEED TURN RIGHT INTO WATER MEYER STREET DROP OFF AND LOAD, PROCEED AND JOIN WATLOO ROAD, TURN LEFT INTO ZASM ROAD, PROCEED STRAIGHT INTO DENNEBOOM/MAMELODI EAST TAXI RANK.

7.1.1.3 DENNEBOOM/MAMELODI EAST TAXI RANK (Origin), CENTURION TAXI RANK (Destination) -GPTSHMATA1926(1001MY1001KT00052120)FROM DENNEBOOM/MAMELODI EAST MAIN TAXI RANK, LOAD,

PROCEED INTO MASAKHANE ROAD, PROCEED INTO WATLOO ROAD, PROCEED INTO WATERMEYER ROAD, PROCEED AND TURN RIGHT INTO N4 WEST, PROCEED ANDD TURN LEFT INTO N1 SOUTH, PROCEED AND OFFRAMP LEFT INTO JOHN VOSTER DRIVE, PROCEED AND TURN RIGHT INTO LENCHEN AVENUE, TURN LEFT INTO SOUTH STREET, TURN LEFT INTO CENTURION MAIN TAXI RANK, OFFLOAD AND LOAD.

RETURN TRIP.

FROM CENTURION MAIN TAXI RANK, LOAD, TURN RIGHT INTO SOUTH STREET, PROCEED AND TURN RIGHT INTO HEUEEL STREET, PROCEED AND TURN LEFT INTO JOHN VOSTER DRIVE, PROCEED AND TURN LEFT INTO N1 NORTH, PROCEED AND TURN LEFT INTO N4 EAST, PROCEED AND TURN LEFT INTO WATERMEYER ROAD, PROCEED AINTO WATLOO ROAD, TURN LEFT INTO ZASM STREET, PROCEED AND TURN RIGHT INTO MASAKHANE ROAD, PROCEED AND ENTER DENNEBOOM STATION MAIN TAXI RANK, OFFLOAD AND LOAD,

7.1.1.3 DENNEBOOM/MAMELODI EAST TAXI RANK (Origin), MIDRAND/ALEXANDRA/SANDTON CITY (Destination) GPTSHMATA1927(1001MY1001KO10052121)FROM DENNEBOOM/MAMELODI EAST MAIN TAXI RANK, LOAD, PROCEED INTO MASAKHANE ROAD, PROCEED INTO WATLOO ROAD, PROCEED STRAIGHT INTO WATERMEYER ROAD, PROCEED AND TURN RIGHT INTO N4 WEST, PROCEED AND TURN LEFT N1 SOUTH, PROCEED AND PASS CENTURION, PROCEED TURN LEFT INTO OLD JOHANNESBURG ROAD, PROCEED AND TURN RIGHT INTO BRAKFONTEIN ROAD, PROCEED AND TURN LEFT INTO OLD JOHANNESBURG ROAD, PROCEED AND TURN RIGHT INTO R562 WEST, TURN LEFT INTO NOORDWYK LEYER ROAD, PLROCEED AND TURN LEFT INTO VODACOM BOULEVARD, OFFLOAD ONLY, TURN BACK INTO BOULEVARD ROAD, PROCEED AND TURN LEFT INTO NOORDWYK LEYER ROAD, PROCEED AND TURN LEFT INTO NEW ROAD AVENUE, PROCEED AND TURN RIGHT INTO OLD PRETORIA MAIN ROAD, PROCEED AND TURN LEFT INTO SUID STREET, PROCEED INTO MIDRAND TAXI RANK, OFFLOAD ONLY, TURN RIGHT INTO SUID STREET, TURN LEFT INTO OLD PRETORIA MAIN ROAD, PROCEED AND TURN RIGHT INTO ALLENDALE ROAD, TURN LEFT MI SOUTH, PROCEED AND OFFRAMP LEFT INTO WOODMEAD ROAD, PROCEED AND TURN LEFT INTO WOODMEAD DRIVE, PROCEED AND TURN RIGHT INTO PRETORIA MAIN ROAD, PROCEED AND TURN LEFT INTO WATT AVENUE, PROCEED AND TURN LEFT INTO THIRD AVENUE, PROCEED INTO ALEXANDER MAIN TAXI RANK, OFFLOAD ONLY, PROCEED AND TURN RIGHT INTO THIRD AVENUE, PROCEED AND TURN LEFT INTO OLD PRETORIA MAIN ROAD, PROCEED AND TURN RIGHT INTO M85 (ARTRIGHT DRIVE), PROCEED AND TURN LEFT INTO KATHERINE AVENUE, TURN RIGHT SANDTON CITY MAIN TAXI RANK, OFFLOAD AND LOAD.

RETURN BACK USING SAME ROUTE.

7.1.1.3 DENNEBOOM/MAMELODI EAST TAXI RANK (Origin), HAMMANSKRAAL/KOPANONG MAIN TAXI RANK (Destination) - GPTSHMATA1928(1001MY1001N100052122)FROM DENNEBOOM STATION MAIN TAXI RANK, LOAD, TURN LEFT INTO TSAMAYA ROAD, PROCEED STRAIGHT INTO STORMVOEL STREET, PROCEED AND TURN RIGHT INTO N1 NORTH, PROCEED TURN LEFT AT WALLMANSTHAL OFF RAMP, TURN RIGHT INTO R101 NORTH, PROCEED AND CROSS DOUGLAS ROAD, PROCEED AND TURN LEFT INTO HAMMANSKRAAL/KOPANONG MAIN TAXI RANK.

FROM HAMMANSKRAAL KOPANONG MAIN TAXI RANK, LOAD, TURN RIGHT INTO HERMAN STREET, TURN RIGHT INTO R101, TURN LEFT TOWARDS WALLMANSTHAL ROAD, PROCEED AND TURN RIGHT INTO N1 SOUTH, PROCEED AND TURN LEFT INTO STORMVOEL/MAMELODI OFF RAMP, PROCEED AND TURN LEFT STORMVOEL ROAD, PROCEED AND TURN RIGHT INTO MASAKHANE ROAD, TURN RIGHT INTO ZASM STREET, PROCEE INTO DENNEBOOM MAIN TAXI RANK. OFFLOAD AND LOAD

7.1.1.3 DENNEBOOM STATION MAIN TAXI RANK (Origin), EKANGALA TEMPORARY ALLOCATED TAXI RANK (Destination) - GPTSHMATA1929(1001MY1201D410052123)FROM DENNEBOOM STATION LOAD, TURN RIGHT INTO TSAMAYA ROAD, PROCEED AND TURN LEFT INTO BAVIAAN ROAD,PROCEED AND RIGHT INTO CULLINAN ROAD, PROCEED AND PASS CULLINAN SHOPPING CENTRE, PROCEED AND TURN LEFT INTO BRONKORSPRUIT ROAD, PROCEED AND TURN RIGHT INTO EKANGALA TAXI RANK, OFFLOAD AND LOAD.

RETURN SAME ROUTE

7.1.1.3 DENNEBOOM/MAMELODI EAST TAXI RANK (Origin), WONDERBOOM STATION/WONDERPARK/ROSSLYN (Destination) - GPTSHMATA1931(1001MY1000N800052124)FROM DENNEBOOM/MAMELODI EAST TAXI RANK LOAD, INTO TSAMAYA ROAD PROCEED AND JOIN STORMVOEL PROCEED TURN RIGHT INTO N1 TO PIETERSBURG PROCEED TURN LEFT INTO ZAMBESI DRIVE PROCEED PASS KOLONADE, SINOVILLE PROCEED AND TURN RIGHT INTO LAVENDER ROAD, TURN LEFT INTO ONDERSTEPOORT ROAD TURN LEFT INTO M1 TO PRETORIA PROCEED UPTO WONDERBOOM STATION DROP OFF AND LOAD, TURN RIGHT INTO RACHEL DE BEER STREET PROCEED PASS THERESA PARK DROP OFF, PROCEED ON RACHEL DE BEER, PROCEED AND JOIN BRITS ROAD, CROSS OVER (R80) MABOPANE HIGHWAY TURN RIGHT INTO HEINRICH AVENUE TURN RIGHT INTO WONDERPARK SHOPPING CENTRE DROP OFF AND LOAD, FROM WONDERPARK SHOPPING CENTRE TURN LEFT INTO HEINRICH AVENUE TURN LEFT INTO BRITS ROAD PROCEED AND TURN LEFT INTO 206 R80 MABOPANE HIGHWAY PROCEED UNTIL AT ROSSLYN OFF RAMP TURN LEFT INTO BRITS ROAD PROCEED AND JOIN ROSSLYN ROAD INTO ROSSLYN SHOPPING CENTRE DROP OFF AND LOAD,

RETURN BACK SAME ROUTE TO WONDERBOOM STATION, TURN RIGHT INTO ONDERSTEPOORT ROAD PROCEED AND TURN RIGHT INTO LAVENDER ROAD PROCEED AND TURN LEFT INTO ZAMBESI ROAD PROCEED, PASS SINOVILLE, PASS KOLONADE PROCEED AND TURN RIGHT INTO N1 SOUTH PROCEED AND TURN LEFT INTO STORNVOEL / MAMELODI OFF RAMP PROCEED AND TURN LEFT STORMVOEL ROAD TURN RIGHT INTO MASAKHANE ROAD TURN RIGHT INTO ZASM STREET, TURN RIGHT INTO DENNEBOOM STATION DROP OFF.

7.1.1.4 DENNEBOOM/MAMELODI EAST TAXI RANK (Origin), WONDERBOOM STATION/WONDERPARK/ROSSLYN (Destination) - GPTSHMATA1931A1(1001MY1000N900052125)FROM DENNEBOOM/MAMELODI EAST TAXI RANK LOAD, INTO TSAMAYA ROAD PROCEED AND JOIN STORMVOEL PROCEED TURN RIGHT INTO N1 TO PIETERSBURG PROCEED TURN LEFT INTO ZAMBESI DRIVE PROCEED PASS KOLONADE, SINOVILLE PROCEED AND TURN RIGHT INTO LAVENDER ROAD, TURN LEFT INTO ONDERSTEPOORT, PROCEED AND PASS AKASIA, PROCEED AND JOIN BRITS ROAD PROCEED AND JOIN ROSSELYN ROAD, PROCEED STRAIGHT INTO ROSSLYN TAXI RANK DROP OFF AND LOAD.

RETURN BACK THE SAME ROUTE. DROP OFF AND LOAD.

7.1.1.4 DENNEBOOM STATION MAIN TAXI RANK (Origin), DENNILTON MAIN TAXI RANK* (Destination) -GPSTH(MATA)1933 (1001MY10020G00170533)FROM DENNEBOOM/ MAMELODI EAST TAXI RANK LOAD, TURN RIGHT INTO TSAMAYA ROAD, PROCEED AND TURN LEFT INTO BAVIAAN ROAD, PROCEED STRAIGHT AND JOIN MOLOTO, PROCEED AND PASS MOLOTO VILLAGE, PROCEED AND TURN LEFT INTO KWAMHLANGA TAXI RANK, OFF LOAD AND RETURN BACK TO MOLOTO ROAD, PROCEED AND TURN RIGHT INTO DENNILTON ROAD, PROCEED AND OFFF LOAD AT MOTHETSI SHOPPING CENTER, PHILADELPHIA HOSPITAL, TURN RIGHT INTO VERINA ROAD, TURN LEFT INTO DENNILTON TAXI RANK, OFFLOAD AND LOAD.

RETURN BACK SAME ROUTE TO DENNEBOOM /MAMELODI EAST TAXI RANK.

7.1.1.4 DENNEBOOM\MAMELODI MAIN TAXI RANK (Origin), CENTURION TAXI RANK (Destination) -

GPTSH(MATA)1935(1001P91001KT00170561)ALTERNATIVE: From N1 turn left into Rigel Avenue, turn right into Rigel Avenue proceed straight and turn left into Nepture street proceed and turn left into Orion street and turn right into Muskejaad street proceed turn right into Cliff street proceed into Skilpal street proceed and turn left into Elephant street proceed and turn left into Cliff street.

Proceed and off rand into Delmas Road turn right into Hans strydom proceed and join M10 Sunderland Ridge turn left into Kruger Avenue turn right into Hofmeyer turn left into Botha Avenue proceed and turn right into M19 Cantonment Road.

Proceed and join Rabie proceed and turn left into Jean Avenue proceed and turn right into Hendrick Verwoed Avenue. Proceed and turn left into Embarkment road proceed and turn right into Gordon Hood and turn left into Heuwel Avenue proceed and turn right into Mike Crawford street proceed into Centurion taxi rank. RETURN ROUTE FROM CENTURION TO MAMELODI

Nellmapius to John Voster.

From Centurion main taxi rank proceed and turn right into South street proceed and turn right into Heuwel street proceed and turn left into John Voster proceed and turn left into Nellmapius road proceed straight pass R21 proceed and turn left into Delmas Road proceed and turn right into N1 north proceed and join N4 proceed and turn left into Water Meyer proceed and join Watloo Road proceed and turn right into Tsamaya Road, proceed and turn right into Denneboom main taxi rank.

7.1.1.4 Silverton (Old Pretoria Rd) (Origin), EASTLYN PLAZA MAIN TAXI RANK (Destination) -

GPTSH(MATA)1936(1000PH1001TZ00170565)From Silverton station on Moreleta street proceed straight towards west turn right into Dykor street proceed straight, turn left into Stormvoel street proceed straight turn right into Malgas road and turn left into East Lynn taxi rank. Drop off and load all the way.

B. From Silverton station on Moreleta street towards west proceed straight turn right into Cresswell street proceed turn left into koedoespoort street proceed straight into Baviaanspoort road and turn left into Malgas street and turn left into East Lynn taxi tank. Drop off and load all the way.

7.1.1.4 Silverton (Old Pretoria Rd) (Origin), Silverton (Old Pretoria Rd) (Destination) -

GPTSH(MATA)1937(1000PH1000PH00170570)FROM SILVERTON RAILWAY STATION TO AROUND SILVERTON AREA

From Silverton station on Moreleta street towards west proceed straight turn left into Cresswell street proceed turn right into Pretoria Road proceed straight turn left into Cussonia street proceed straight turn left into Onida street proceed join Fakkel street proceed straight turn left into Moreleta street to Silverton station load and off load. Drop off and load all the way.

B. From Silverton station on Moreleta street toward west into Dykor street proceed straight turn left into Pretoria street proceed and turn right into Fakkel street proceed and turn left into President street proceed straight turn left into Van wyk street proceed straight turn left into Jansmyn street proceed and turn right into Fountain street proceed turn left into Moreleta street. Proceed up to Silverton station informal taxi rank, drop off and load all the way.

7.1.1.4 DENNEBOOM\MAMELODI MAIN TAXI RANK (Origin), DE LA REY (Lyttleton Manor) (Destination) -GPTSH(MATA)1938(1001P91372YD00170574)ALTERNATIVE

From Denneboom – Simon Ver Mooten turn left proceed – drop and load on corner Hans Strydom (M10) and R104 (Bronkhorstpruit) proceed straight drop and load into Mooiplaas A.H. proceed into Pienaarspoort A.H. area drop and load proceed and turn right on R515 (R25) Kempton park.

Proceed into Bapsfontein A.H. Road. Proceed drop & load in Donkerhoek A.H. area proceed drop/load in Boschkop A.H. area proceed drop/load in Kanana informal settlement area.

Proceed and turn left into R25 drop/load on Rietfontein A.H. area proceed drop/load in Dorstfontein A.H. area proceed drop/load in Vaalbank A.H. area. Proceed and turn left into Dela Ray street proceed turn right into Lamhan street informal taxi rank.

Return the same route drop off and load all the way.

RETURN ROUTE

From Onbekend informal taxi rank proceed straight on R25 Bronkhorstpruit Road proceed and pass corner M6 and R25 informal taxi rank proceed on R25 north and turn left into R515 (R25) proceed and turn left into R104 proceed and turn right into Hans Strydom proceed into Mamelodi East taxi rank drop off and load all the way.

7.1.1.4 DENNEBOOM/MAMELODI EAST TAXI RANK (Origin), SOSHANGUVE (SOSHANGUVE) (Destination) -

GPTSH(MATA)1936A(1001QA1000MW00170899)From Denneboom Taxi Rank in Mamelodi via Stormvoel Road into N1 High way join to Bakwena Platinum Road- join Mabopane High Way (R80) – join Commissioner Street- proceed and turn right into Buitekant Street – proceed and turn left into Rietgat Taxi Rank and back to Mamelodi using the same route off loading only.

From Rietgat Taxi rank in Soshanguve- turn right into Buitekant Street- proceed into Commissioner Street – join Mabopane High Way (R80) join Bakwena Platinum Road join N1 High Way into Stormvoel Road turn right into Denneboom Taxi rank off loading only and return back to Soshanguve using the same route. ALTERNATIVE ROUTE

From Denneboom Taxi Rank in Mamelodi turn left into Stormvoel road, proceed with Stormvoel road, turn right into N1 Pietersburg High Way proceed and turn left into Walmanstal R163 road proceed and turn right into Hammanskraal R101 road, turn right into Rooival R101 road proceed and turn right into Soutpans M35 road, proceed and turn left into Soshanguve road and turn right into Commissioner road proceed and turn right into Buitekant Street proceed and turn left into Rietgat Taxi Rank in Soshanguve and return using the same route(back to denneboom taxi rank) in Mamelodi.

- 7.1.1.4 MAMELODI EAST TEMPORARY ALLOCATED TAXI RANK (Origin), ROSSLYN MAIN TAXI RANK (Destination) -GPTSH(MATA)1931A1(10024D1001Q600170903)From Mamelodi East informal Taxi Rank join Baviaan Road proceed and turn left into Zambezi/ cullinan Road proceed, drop and load at Baviaanspoort, kameeldrift, Zambezi Shopping mall, kolonade, Sinoville proceed and turn right into Lavender road, turn left into Onderstepoort, proceed and pass Akasia proceed and join Brits Road proceed and join Rosslyn road proceed and turn left into Rosslyn Shopping Centre proceed and turn left into Rosslyn Taxi Rank drop and load all the way.
- 7.1.1.4 DENNEBOOM STATION MAIN TAXI RANK (Origin), Ga-Kgapane (Duiwelskloof) (Destination) -GPTSH(MATA)1939(1001MY1208Q810278267)DENNEBOOM /MAMELODI EAST TAXI RANK. GA-KGAPANE MAIN TAXI RANK FROM DENNEBOOM/MAMELODI EAST TAXI RANK, LOAD, TURN LEFT INTO TSAMAYA ROAD, PROCEED STRAIGHT AND JOIN STORMVOEL ROAD, TURN RIGHT INTO N1 NORTH, OFFRAMP INTO TZANEEN ROAD, PROCEED AND PASS PIETERSBURG, TURN RIGHT INTO SOLOMON DALE ROAD, PROCEED AND PASS MOEKETSI RAILWAY STATION, JOIN DUIWELKLOOF ROAD, TURN LEFT INTO MODJADJI DRIVE , TURN LEFT INTO GA-KGAPANE MAIN TAXI RANK. OFF-LOAD AND LOAD. RETURN BACK SAME ROUTE TO DENNEBOOM /MAMELODI EAST TAXI RANK.
- 7.1.1.4 DENNEBOOM/MAMELODI EAST TAXI RANK (Origin), Cullinan (Oak Ave & R513) (Destination) -GPTSH(MATA)1930(1001QA1000Q210120460)FROM DENNEBOOM/ MAMELODI EAST TAXI RANK LOAD, TURN RIGHT INTO TSAMAYA ROAD, PROCEED AND TURN LEFT INTO BAVIAAN ROAD, PROCEED AND RIGHT INTO CULLINAN ROAD, PROCEED STRAIGHT INTO CULLINAN SHOPPING CENTRE DROP OFF AND LOAD,AND RETURN BACK SAME ROUTE TO DENNEBOOM /MAMELODI EAST TAXI RANK.

1) AOGPGP0127650 2) MISHACK PHUNYUKA THEKO 3 6809155455080	 15954, MAMELODI EAST, TSHWANE, 0122 Mamelodi Local Long Distance Taxi Association 			
4) not available New OL	5) 1 x 15 (Seating)			
6)	Gazette Number: GPGTSHW914 (17 Jul 2019)			
7.1.) Proposed List of Routes7.1.1.) Minibus taxi-type service				
7.1.1.1. DENNEBOOM STATION MAIN TAXI RANK (Origin), Monsterloos (Greater Groblersdal Rural) (Destination) - GPTSH(MALLDTA)2011(1001MY520B5S10170127)FROM DENNEBOOM TAXI RANK VIA TSAMAYA ROAD, TURN LEFT AT HANS STRYDJOM ROAD,				
PROCEED AND JOIN R573 ROAD, TURN RIGHT AT MOLOTO ROAD, PROCEED STRAIGHT PAST KWAMHLANGA, TURN RIGHT AT MOTETI ROAD PAST PHILADELPHIA HOSPITAL. TURN LEFT AT R25 ROAD,				

PROCEED RIGHT AT R33 ROAD AND PROCEED PAST GROBLERSOAL THROUGH JAN VAN RIEBECK STREET, TURN LEFT AT MOTETEMA ROAD, PROCEED PAST MOTETEMA, PROCEED PAST TAFELKOP, TURN RIGHT AT R759 ROAD PROCEED AND GET INTO MONSERLUS TAXI RANK, OFFLOAD AND LOAD RETURN BACK TO DENNEBOOM TAXI RANK USING THE SAME ROUTE.

- 7.1.1.2. MAMELODI DENNEBOOM TAXI RANK (Origin), Akasia (Northern Pretoria) (Destination) -GPTSH(MALLDTA)2012(1001KB1201GG00170129)MAMELODI TO WONDERPARK FROM MAMELODI EAST TAXI RANK(MAHUBE) TURN RIGHT INTO HANS STRYDJOM, TURN LEFT INTO BAVIAANSPOORT WEG, PROCEED INTO ZAMBESI DRIVE, PROCEED PASS KOLONADE SHOPPING COMPLEX OFFLOADING, PROCEED PASS SINOVILLE. OFFLOAD AND PROCEED PASS WONDERBOOM STATION, OFFLOAD AND TURN LEFT INTO GERITZ MARITZ STREET, PROCEED AND TURN LEFT INTO BRITS ROAD, PROCEED AND TURN RIGHT INTO WONDERPARK SHOPPING CENTRE. OFFLOAD AND LOAD, RETURN BACK TO MAMELODI EAST (MAHUBE) TAXI RANK USING THE SAME ROUTE.
- 7.1.1.3. DENNEBOOM STATION MAIN TAXI RANK (Origin), BELLE OMBRE MAIN TAXI RANK (Destination) -GPTSH(MALLDTA)2001(1001MY1001R900056743)FROM DENNEBOOM STATION MAIN TAXI RANK, LOAD, TURN LEFT INTO TSAMAYA ROAD, PROCEED INTO STORMVOEL ROAD, PROCEED TO WATLOO STATION, OFFLOAD AND LOAD, PROCEED TO EERSTERUS STATION, OFFLOAD AND LOAD, PROCEED TO EASTLY SHOPPING CENTER, OFFLOAD AND LOAD, PROCEED AND TURN LEFT INTO C.R SWART AVENUE, PROCEED TO KILNER PARK SHOPPING CENTER, OFFLOAD AND LOAD, PROCEED AND TURN RIGHT INTO SOUTPANSBERG ROAD, OFFLOAD AND LOAD, PROCEED TO QUEENSWOOD SHOPPING CENTER, OFFLOAD AND LOAD, PROCEED TO RIETEN DALE OLD AGE HOSPITAL, OFFLOAD AND LOAD, PROCEED STRAIGHT INTO DOCTOR SAVAGE ROAD, TURN RIGHT INTO BLOED STREET, PROCEED TO BLOED STREET TAXI RANK, OFFLOAD, PROCEED AND TURN RIGHT INTO JERUSALEM STREET, OFFLOAD, TURN RIGHT INTO BOOM STREET, OFFLOAD, PROCEED TO MARABASTAD/BELLE OMBRE MAIN TAXI RANK, OFFLOAD AND LOAD, RETURN BACK USING THE SAME ROUTE.
- 7.1.1.4. DENNEBOOM STATION MAIN TAXI RANK (Origin), BRONKHORSPRUIT MAIN TAXI RANK (Destination) -GPTSH(MALLDTA)2010.INP(1001MY10020800056761)FROM DENNEBOOM STATION MAIN TAXI RANK, LOAD, TURN LEFT INTO MASAKHANE ROAD, PROCEED STRAIGHT INTO WATLOO ROAD, TURN LEFT INTO CHURCH STREET, PROCEED SILVERTON, PROCEED INTO PRETORIA STREET, LOAD, PROCEED AND TURN LEFT INTO KRUGER STREET, PROCEED AND TURN RIGHT INTO BRONKHOSPRUIT MAIN TAXI RANK, OFFLAOD AND LOAD,

RETURN USING THE SAME ROUTE.

7.1.1.5. DENNEBOOM STATION MAIN TAXI RANK (Origin), KWANDEBELE – KWA MHLANGA MAIN TAXI RANK* (Destination) - GPTSH(MALLDTA)2007.INP(1001MY10021R00056758)FROM DENNEBOOM STATION MAIN TAXI RANK, LOAD, TURN RIGHT INTO TSAMAYA ROAD, PROCEED AND TURN LEFT INTO HANS STRYDOM ROAD, PROCEED STRAIGHT R573, PROCEED AND TURN RIGHT INTO MOLOTO ROAD, PROCEED AND TURN LEFT INTO KWA MHLANGA TAXI RANK, OFFLOAD AND LOAD.

RETURN BACK USING SAME ROUTE.

7.1.1.6. DENNEBOOM STATION MAIN TAXI RANK (Origin), Pretorius & Van Der Waldt (Pretorius & Van Der Waldt) (Destination) - GPTSH(MALLDTA)2002(1001MY1000L800056748)FROM DENNEBOOM STATION MAIN TAXI RANK, LOAD, TURN LEFT INTO MASAKHANE ROAD, PROCEED STRAIGHT INTO WATLOO ROAD, TURN RIGHT INTO PRETORIA STREET, PROCEED TO SILVERTON, OFFLOAD AND LOAD, PROCEED STRAIGHT INTO CHURCH STREET, OFFLOAD AND LOAD, PROCEED AND TURN RIGHT INTO VAN DER WALT STREET, OFFLOAD AND LOAD.

RETURN ROUTE:

FROM PRETORIA VAN DER WALT STREET INFORMAL TAXI, LOAD, TURN RIGHT INTO BOOM STREET, TURN RIGHT INTO PRINSLOO STREET, PROCEED AND TURN LEFT INTO CHURCH STREET,...PROCEED USING THE SAME ROUTE BACK TO DENNEBOOM STATION MAIN TAXI RANK.

7.1.1.7. DENNEBOOM STATION MAIN TAXI RANK (Origin), MAMELODI DENNEBOOM TAXI RANK (Destination) -GPTSH(MALLDTA)2004(1001MY1001KB00056750)FROM DENNEBOOM TAXI RANK , LOAD AND TURN RIGHT INTO TSAMAYA ROAD , OFFLOAD AND LOAD , PROCEED TO MAHUBE VALLEY , TURN RIGHT INTO BOKAMOSO ROAD , OFFLOAD AND LOAD , PROCEED AND TURN RIGHT INTO HECTOR PETERSON STREET , OFFLOAD AND LOAD , PROCEED AND TURN LEFT INTO TSAMAYA ROAD , OFFLOADN AND LOAD ALONG THE WAY ,AND TURN LEFT INTO DENNEBOOM TAXI RANK , OFFLOAD AND LOAD.

RETURN USING SAME ROUTE

7.1.1.8. DENNEBOOM STATION MAIN TAXI RANK (Origin), MACHIDING MAIN TAXI RANK* (Destination) -

GPTSH(MALLDTA)2006.INP(1001MY10021Q00056755)FROM DENNEBOOM STATION MAIN TAXI RANK, LOAD, TURN RIGHT INTO TSAMAYA ROAD, TURN LEFT INTO HANS STRYDOM ROAD, PROCEED STRAIGHT INTO R573, PROCEED AND TURN RIGHT INTO MOLOTO ROAD, PROCEED AND PASS KWA MHLANGA, PROCEED AND TURN RIGHT INTO DENILTON TAXI RANK, OFFLOAD ONLY, PROCEED AND TURN RIGHT INTO MOLOTO ROAD, PROCEED AND TURN LEFT INTO MACHIDING ROAD, PROCEED AND TURN RIGHT INTO MACHIDING MAIN TAXI RANK, OFFLOAD AND LOAD.

RETURN BACK USING SAME ROUTE:

7.1.1.9. DENNEBOOM STATION MAIN TAXI RANK (Origin), FALBANK MAIN TAXI RANK* (Destination) -GPTSH(MALLDTA)2008.INP(1001MY10021S00056759)FROM DENNEBOOM STATION MAIN TAXI RANK, LOAD, TURN RIGHT INTO TSAMAYA ROAD, PROCEED AND TURN LEFT INTO HANS STRYDOM STREET, PROCEED STRAIGHT INTO R573, PROCEED AND TURN RIGHT INTO MOLOTO ROAD, PROCEED TO MOLOTO VILLAGE, OFFLOAD, PROCEED AND TURN INTO R568, PROCEED AND TURN LEFT INTO VALBANK ROAD, PROCEED AND TURN RIGHT INTO VALBANK MAIN TAXI RANK. OFFLOAD AND LOAD.

RETURN BACK USING SAME ROUTE

7.1.1.1 Eerste Fabrieke (Eerste Fabrieke Station) (Origin), NELLMAPIUS MAIN TAXI RANK (Destination) -GPTSH(MALLDTA)2116(1000PP1001Q900195635)EERSTE FABRIEKE TAXI RANK TO LUSAKA VIA NELLMAPUIS From Eerste Fabrieke Taxi rank proceed turn left into Alwyn Street load and offload proceed into Traffic circle load and offload turn left into Hanstrydom road load and offload proceed turn right into Hatherley road load and offload proceed into Hatherley Cemetry and surrounding sections (Areas) load and offload turn and return back to Hanstrydom turn right proceed load and offload proceed turn right into Mohwelere Street load and offload proceed turn right to Hanstrydom proceed load and offload into Mahube Valley Maxcity proceed to StoffelPark load and offload return using the same route to Eerste Fabrieke Station.

7.1.1.1 DENNEBOOM STATION MAIN TAXI RANK (Origin), CENTURION CBD MAIN TAXI RANK (Destination) -GPTSH(MALLDTA)2117(1001MY1001U900195637)From DenneboomTaxi rank turn left into Tsamaya Road proceed at Masakhane Bridge ¡V turn left into Watloo road proceed and join Watermeyer road, turn right into N4 highway proceed and turn left into N1 Johannesburg highway iV proceed until John Vorster Drive offramp iV proceed until Lenchen Avenue North V turn right and turn left into Centurion Taxi Rank and return (Back to Denneboom) turn into South street and turn left into Hendrick Verwoed (R25)street change into John Vorster drive Witbank and proceed / turn left into Watermeyer road iV change into Watloo road and turn left into Zasm road into Denneboom Taxi Rank. ALTENATIVE ROAD FROM DENNEBOOM TO CENTURION TAXI RANK fæ From Denneboom Taxi rank turn left to Tsamaya road, proceed straight to Sternvoort Road ¡V turn left into Petrolium road, proceed, turn right to Watloo Road, turn left into Pretoria Road proceed and turn right into Hans Strydjom road iV proceed straight and join Delmas road join Littleton road ¡V turn right into Centurion Taxi rank ¡V offload and load turn right into Botha street, again go back to Denneboom Taxi Rank in Mamelodi using the same route. fæ ALTENATIVE ROAD FROM CENTURION TO DENNEBOOM TAXI RANK Turn left into Botha Ave, proceed turn right into M10, left into Sunderland Ridge, proceed to M10 Garsfontein, proceed pass R21, proceed pass M29 proceed pass M57, proceed pass M50 Delmas Road, proceed pass M33 into Lynwood Ridge, proceed pass M30 into Menlyn proceed pass Gildah Street proceed pass S. T. Barnard Road proceed pass M11 Atterbury Road proceed pass M6 Onbekend Road, proceed pass Silverlake, proceed to Circle pass over N4 Witbank Highway turn into Pretoria Road, proceed turn left into Simon Vermoeten Road iV proceed into Watlooo Road and turn into right into Tsamaya Road into Denneboom Taxi Rank.

7.1.1.1 MAHUBE VALLEY (MAMELODI EAST) (Origin), Akasia (Northern Pretoria) (Destination) -

GPTSH(MALLDTA)2012A1(1000PR1201GG00195633)From Mamelodi East Taxi Rank (Mahube) turn left into Tsamaya Drive proceed at Balebogeng turn right into Cross Street proceed turn left into Ledwaba street proceed turn left into Sibande street proceed turn left into Tsomo Street proceed at the Traffic Circle turn left into Shabangu Street proceed at Maseko temporary allocated Taxi Rank load and turn right into Pitje Street proceed at Traffic Circle turn left into Sekhukhune Street proceed at Traffic Circle turn left into Maphalla Street proceed at Traffic Circle load and turn left into Denneboom Drive proceed turn right at Stormvoel Road proceed turn right Jan Cotzee Street proceed at Spar Shopping Centre offload proceed at Baviaan Road turn right proceed turn left into Zambezi Drive using our original Road to Akasia and back.

7.1.1.1 DENNEBOOM/MAMELODI EAST TAXI RANK (Origin), DENNEBOOM/MAMELODI MAIN TAXI RANK (Destination) -GPTSH(MALLDTA)2115(1001QA1001P900195634)Dennboom into Tsamaya road and turn left and proceed into Stormvoel road proceed and pass Eersterus load and offload and proceed straight to East Lynn load and offload and proceed into Traffic Circle turn right into Fry Street proceed and turn left into Benswart Street proceed into Cordonia street offload and load proceed into Waverley Mall load and offload turn left into Heritzog proceed into Frates road and turn left load and offload proceed into Benswart Street turn right load and offload proceed into Voortrekker road load and offload proceed into Lavender road pass Wonderboom Junction load and offload proceed into F. Malan Drive proceed into Mayville mall load and offload using Van Rensberg road turn right Mansfield Ave proceed into Fred Nicholson Street load and offload proceed pass Eugen Marais Hospital load and offload proceed cross Voortrekker road load and offload turn right into Hendrick Verwoed Drive proceed and turn left into Benswart road load and offload proceed and turn left into

Stormvoel road load and offload proceed pass EastLynn load and offload pass Eersterus load and offload proceed into Denneboom.

7.1.1.1 MAMELODI DENNEBOOM TAXI RANK (Origin), Daveyton Square (Daveyton Square) (Destination) -

GPTSH(MALLDTA) 2113(1001KB1000P610195630)From Mahube Maxcity Taxi Rank turn left into M8 proceed to Hans Strydom (Solomon Mahlangu) M10 road load and offload, pass Vista University load and offload proceed to Nellmaphius load and offload proceed to Trade Centre Six Fountains load and offload , proceed turn left into Graham road M6 (Onbekend), proceed pass Silverlakes offload and turn into R25 load and offload , proceed pass Wellbekend Police Station load and offload, turn left into R50 Delmas road proceed and turn right into Hollfontein road proceed into Ethwathwa proceed into Esselen street load and offload, proceed into the Circle turn left and proceed into SquareTaxi Rank load and offload using the same route back to Mamelodi Maxcity Taxi Rank.

On return:From Square Mall Taxi Rank turn right into Esselen street straight to the Circle Jan Heald street proceed straight to Kingsway road and turn right into Pretoria R51, proceed straight into M44 Bronkhorspruit road and turn left into Pamona M32, proceed straight into R24 and turn right, proceed into R21 to N1 North, proceed into N4 East ramp, proceed into Watermeyer off ramp North, proceed straight into Watloo road over Masakhane Bridge into Tsamaya turn right into Denneboom Taxi Rank load and offload, proceed into Tsamaya turn right and proceed to Mahube Maxcity Taxi Rank, turn back using the same route to Daveyton Square Taxi Rank.

From Square Mall Taxi Rank turn right into Esselen street straight to the Circle Jan Heald street proceed straight to Kingsway road and turn right straight to Springs road R51 turn right into M44 Bronkhorspruit road, turn left into M32 Pamona road, proceed into R23 and proceed into R21 to N1 North, proceed into Stormvoel offramp, proceed and turn right into Stormvoel road, proceed into baviaanspoort and turn left and proceed turn right into Eastlynn Satelite Taxi rank load and offload, proceed into Stormvoel road proceed load and offload pass Eersterust load and offload, proceed into Denlyn Satelite Taxi Rank load and offload, proceed into Tsamaya road turn right into Denneboom Taxi Rank load and offload, proceed to Mahube Maxcity Taxi Rank.

7.1.1.1 MAHUBE VALLEY (MAMELODI EAST) (Origin), CENTURION CBD MAIN TAXI RANK (Destination) -

GPTSH(MALLDTA)2114(1000PR1001U900195631)From Mahube Maxcity Taxi Rank turn left to Hans Strydjom Road proceed turn left into Hector Peterson Avenue proceed to Lusaka at Trafic Circle on Konyane Street offload and load and get back to Hector Peterson Road proceed into Hector Peterson Avenue proceed past Kgarara Avenue on the left proceed past Tepanyeko Avenue on the right proceed pick - up at corner at Tshukudu street next to Victory General Dealer proceed past Meetsee - A - Bophelo Primary School on the right proceed past Benjamin Seema street proceed past Maswanganye street proceed past Benjamin Seema street on the right proceed Shubane Street on the left past Napasadi Street on the right proceed past the clinic on the left past Ndwandwa Street on the right past Rev. Smith Street on the right turn left into Hans Strydjom proceed past Shilovane Street proceed past Mohwelere street / Hintercand Avenue and Vista University Campus on the right proceed past Hartherland Landfill Road on the left proceed past Nellmapuis on the right proceed past Alwyn street on the right proceed past Pretoria road (104) proceed and turn right into the N4 Pretoria highway past Gateway industrial park on the right proceed to Simon Vermooten drive off- ramp on the left past Rousseau road off - ramp on the left past Watermeyer street off -ramp on the left proceed past CSIR on the left and turn left into the (N1) Johannesburg proceed past the King highway bridge proceed past Meiring Nause (M6) off - ramp on the laft proceed past Lynnwood road off- ramp on the left past Garsfontein road bridge (M10) proceed past Rigel Avenue off-ramp on the left proceed past OR Tambo International Airport (21) proceed at (M18) Botha Avenue. From (N1) Johannesburg South proceed on (M18) Botha Avenue and turn right into Alexandra roads proceed past Jean Avenue proceed past Agri company offices on the right offload and load proceed and turn left into john Vooster Drive (M17) proceed past the engine garage on the right proceed past the highveld Spar shopping centre on the right offload and load proceed past Golf Estate on the left offload and load proceed past Golf Estate on the left offload and load past Damelin College on the right on the right and proceed past Nellmapius Raod and turn right into South downs Mall drop off and load proceed and back with John Vooster Drive (M17) to the CBD Taxi Rank, Centurion Drop Off. **RETURN JOURNEY**

Pick- up from the CBD Taxi Rank in Centurion turn right into Lechen Avenue and turn right into South Street past Continental Tyres and Tiger Wheel and tyre and turn right into Heuwel Street proceed and turn left into John Vooster Drive 0(M17) proceed past the Centurion gate Mall and turn left into (N1) Polokwane Highway and proceed in the same route in reverse and drop – off Lusaka at the Traffic Circle on Kenyana street.

7.1.1.1 DENNEBOOM STATION MAIN TAXI RANK (Origin), BELLE OMBRE MAIN TAXI RANK (Destination) -GPTSH(MALLDTA)2001.A1(1001MY1001R900056746)FROM DENNEBOOM STATION MAIN TAXI RANK, LOAD, TURN LEFT INTO TSAMAYA ROAD, PROCEED INTO STORMVOEL ROAD, PROCEED TO WATLOO STATION, OFFLOAD AND LOAD, PROCEED TO EERSTERUS STATION, OFFLOAD AND LOAD, PROCEED TO EASTLY SHOPPING CENTER, OFFLOAD AND LOAD, PROCEED AND TURN LEFT INTO C.R SWART AVENUE, PROCEED INTO MICHEAL BRINK STREET, PROCEED TO VILLERIA, DROP OFF AN DLOAD, PROCEED TO GEZINA, DROP OFF AND LOAD, PROCEED AND TURN LEFT INTO HF VERWOERD 9TH AVENUE, DROP OFF AND LOAD, TURN RIGHT INTO DOCTOR SAVAGE ROAD, PROCEED TO HF VERWOERD HOSPITAL, DROP OFF AND LOAD, PROCEED AND TURN RIGHT INTO BLOED STREET, PROCEED TO PRINSLOO TAXI RANK, OFFLOA, PROCEED AND TURN RIGHT INTO JERUSALEM STREET, PROCEED AND TURN RIGHT INTO BOOM STREET, OFFLOAD, PROCEED TO MARABASTAD/BELLE OMBRE MAIN TAXI RANK, OFFLOAD AND LOAD,

RETURN ROUTE:

FROM MARABASTAD/BELLE OMBRE MAIN TAXI RANK, LOAD, TURN LEFT INTO BOOM STREET, TURN LEFT INTO VOORTEKKER ROAD, PROCEED AND TURN RIGHT INTO FREDERIKA STREET, OFFLOAD AND LOAD, TURN RIGHT INTO FRATES STRET, PROCEED AND TURN LEFT INTO MICHAEL BRINK STREET, OFFLOAD AND

LOAD,...CONTINUE USING SAME ROUTE AS TAKEN WHEN COMING TO BELLE OMBRE, ALL THE WAY BACK TO DENNEBOOM STATIO MAIN TAXI RANK.

- 7.1.1.1 DENNEBOOM STATION MAIN TAXI RANK (Origin), MAMELODI DENNEBOOM TAXI RANK (Destination) -GPTSH(MALLDTA)2005(1001MY1001KB00056751)FROM DENNEBOOM TAXI RANK TURN RIGHT INTO TSAMAYA ROAD, PROCEED AND TURN RIGHT INTO SHILOVANE STREET, PROCEED AND TURN LEFT INTO HANS STRYDOM STREET, PROCEED AND TURN RIGHT INTO HECTOR PETERSON, PROCEED AND PASS PHASE 5 SECTION, PROCEED TO SECTION 11, OFFLOAD AND LOAD, PROCEED TO SECTION EXTENTION 22, OFFLOAD AND LOAD AFTER TRAFFIC CIRCLE MAKE A U-TURN INTO HECTOR PETERSON AND RETURN USING THE SAME ROUTE.
- 7.1.1.1 DENNEBOOM STATION MAIN TAXI RANK (Origin), MAMELODI DENNEBOOM TAXI RANK (Destination) -GPTSH(MALLDTA)2003(1001MY1001KB00056749)FROM DENNEBOOM TAXI RANK LOAD AND PROCEED AND TURN RIGHT INTO TSAMAYA, PROCEED AND TURN RIGHT INTO BUFFERZONE SECTION, OFFLOAD AND LOAD, PROCEED TO IKAGENG SECTION, OFFLOAD AND LOAD, PROCEED TO EXTENTION 6, OFFLOAD AND LOAD ALL THE WAY, PROCEED TO EXTENTION 5, OFFLOAD AND LOAD.

RETURN ROUTE, FROM EXTENTION 5 TO DENNEBOOOM, FROM EXTENTION FIVE LOAD, RETURN USING THE SAME ROUTE, LOADING AND OFFLOADNG ALL THE WAY.

1) AOGPGP0127650 2) SE MASOMBUKA 8505066477084 4	 6794 TWENTY STREET, MAMELODI WEST, MAMELODI, 0122 Mamelodi Local Long Distance Taxi Association
4) not available New OL6)	5) 1 x 15 (Seating) Gazette Number: GPGTSHW914 (17 Jul 2019)

7.1.) Proposed List of Routes

- 7.1.1.) Minibus taxi-type service
- 7.1.1.1. MAMELODI DENNEBOOM TAXI RANK (Origin), Akasia (Northern Pretoria) (Destination) -GPTSH(MALLDTA)2012(1001KB1201GG00170129)MAMELODI TO WONDERPARK FROM MAMELODI EAST TAXI RANK(MAHUBE) TURN RIGHT INTO HANS STRYDJOM, TURN LEFT INTO BAVIAANSPOORT WEG, PROCEED INTO ZAMBESI DRIVE, PROCEED PASS KOLONADE SHOPPING COMPLEX OFFLOADING, PROCEED PASS SINOVILLE. OFFLOAD AND PROCEED PASS WONDERBOOM STATION, OFFLOAD AND TURN LEFT INTO GERITZ MARITZ STREET, PROCEED AND TURN LEFT INTO BRITS ROAD, PROCEED AND TURN RIGHT INTO WONDERPARK SHOPPING CENTRE. OFFLOAD AND LOAD, RETURN BACK TO MAMELODI EAST (MAHUBE) TAXI RANK USING THE SAME ROUTE.
- 7.1.1.2. DENNEBOOM STATION MAIN TAXI RANK (Origin), Monsterloos (Greater Groblersdal Rural) (Destination) -GPTSH(MALLDTA)2011(1001MY520B5S10170127)FROM DENNEBOOM TAXI RANK VIA TSAMAYA ROAD, TURN LEFT AT HANS STRYDJOM ROAD, PROCEED AND JOIN R573 ROAD, TURN RIGHT AT MOLOTO ROAD, PROCEED STRAIGHT PAST KWAMHLANGA, TURN RIGHT AT MOTETI ROAD PAST PHILADELPHIA HOSPITAL. TURN LEFT AT R25 ROAD, PROCEED RIGHT AT R33 ROAD AND PROCEED PAST GROBLERSOAL THROUGH JAN VAN RIEBECK STREET, TURN LEFT AT MOTETEMA ROAD, PROCEED PAST MOTETEMA, PROCEED PAST TAFELKOP, TURN RIGHT AT R759 ROAD PROCEED AND GET INTO MONSERLUS TAXI RANK, OFFLOAD AND LOAD RETURN BACK TO DENNEBOOM TAXI RANK USING THE SAME ROUTE.
- 7.1.1.3. DENNEBOOM STATION MAIN TAXI RANK (Origin), BELLE OMBRE MAIN TAXI RANK (Destination) -GPTSH(MALLDTA)2001(1001MY1001R900056743)FROM DENNEBOOM STATION MAIN TAXI RANK, LOAD, TURN LEFT INTO TSAMAYA ROAD, PROCEED INTO STORMVOEL ROAD, PROCEED TO WATLOO STATION, OFFLOAD AND LOAD, PROCEED TO EERSTERUS STATION, OFFLOAD AND LOAD, PROCEED TO EASTLY SHOPPING CENTER, OFFLOAD AND LOAD, PROCEED AND TURN LEFT INTO C.R SWART AVENUE, PROCEED TO KILNER PARK SHOPPING CENTER, OFFLOAD AND LOAD, PROCEED AND TURN RIGHT INTO SOUTPANSBERG ROAD, OFFLOAD AND LOAD, PROCEED TO QUEENSWOOD SHOPPING CENTER, OFFLOAD AND LOAD, PROCEED TO RIETEN DALE OLD AGE HOSPITAL, OFFLOAD AND LOAD, PROCEED STRAIGHT INTO DOCTOR SAVAGE ROAD, TURN RIGHT INTO BLOED STREET, OFFLOAD, TURN RIGHT INTO DOCTOR SAVAGE ROAD, RIGHT INTO JERUSALEM STREET, OFFLOAD, TURN RIGHT INTO BOOM STREET, OFFLOAD, PROCEED TO MARABASTAD/BELLE OMBRE MAIN TAXI RANK, OFFLOAD AND LOAD, RETURN BACK USING THE SAME ROUTE.

7.1.1.4. DENNEBOOM STATION MAIN TAXI RANK (Origin), MAMELODI DENNEBOOM TAXI RANK (Destination) -GPTSH(MALLDTA)2003(1001MY1001KB00056749)FROM DENNEBOOM TAXI RANK LOAD AND PROCEED AND TURN RIGHT INTO TSAMAYA, PROCEED AND TURN RIGHT INTO BUFFERZONE SECTION, OFFLOAD AND LOAD, PROCEED TO IKAGENG SECTION, OFFLOAD AND LOAD, PROCEED TO EXTENTION 6, OFFLOAD AND LOAD ALL THE WAY, PROCEED TO EXTENTION 5, OFFLOAD AND LOAD.

RETURN ROUTE, FROM EXTENTION 5 TO DENNEBOOOM, FROM EXTENTION FIVE LOAD, RETURN USING THE SAME ROUTE, LOADING AND OFFLOADNG ALL THE WAY.

7.1.1.5. DENNEBOOM STATION MAIN TAXI RANK (Origin), MAMELODI DENNEBOOM TAXI RANK (Destination) -GPTSH(MALLDTA)2004(1001MY1001KB00056750)FROM DENNEBOOM TAXI RANK , LOAD AND TURN RIGHT INTO TSAMAYA ROAD , OFFLOAD AND LOAD , PROCEED TO MAHUBE VALLEY , TURN RIGHT INTO BOKAMOSO ROAD , OFFLOAD AND LOAD , PROCEED AND TURN RIGHT INTO HECTOR PETERSON STREET , OFFLOAD AND LOAD , PROCEED AND TURN LEFT INTO TSAMAYA ROAD , OFFLOADN AND LOAD ALONG THE WAY ,AND TURN LEFT INTO DENNEBOOM TAXI RANK , OFFLOAD AND LOAD.

RETURN USING SAME ROUTE

- 7.1.1.6. DENNEBOOM STATION MAIN TAXI RANK (Origin), MAMELODI DENNEBOOM TAXI RANK (Destination) -GPTSH(MALLDTA)2005(1001MY1001KB00056751)FROM DENNEBOOM TAXI RANK TURN RIGHT INTO TSAMAYA ROAD , PROCEED AND TURN RIGHT INTO SHILOVANE STREET , PROCEED AND TURN LEFT INTO HANS STRYDOM STREET , PROCEED AND TURN RIGHT INTO HECTOR PETERSON , PROCEED AND PASS PHASE 5 SECTION , PROCEED TO SECTION 11 ,OFFLOAD AND LOAD , PROCEED TO SECTION EXTENTION 22 , OFFLOAD AND LOAD AFTER TRAFFIC CIRCLE MAKE A U-TURN INTO HECTOR PETERSON AND RETURN USING THE SAME ROUTE.
- 7.1.1.7. DENNEBOOM STATION MAIN TAXI RANK (Origin), MACHIDING MAIN TAXI RANK* (Destination) -GPTSH(MALLDTA)2006.INP(1001MY10021Q00056755)FROM DENNEBOOM STATION MAIN TAXI RANK, LOAD, TURN RIGHT INTO TSAMAYA ROAD, TURN LEFT INTO HANS STRYDOM ROAD, PROCEED STRAIGHT INTO R573, PROCEED AND TURN RIGHT INTO MOLOTO ROAD, PROCEED AND PASS KWA MHLANGA, PROCEED AND TURN RIGHT INTO DENILTON TAXI RANK, OFFLOAD ONLY, PROCEED AND TURN RIGHT INTO MOLOTO ROAD, PROCEED AND TURN LEFT INTO MACHIDING ROAD, PROCEED AND TURN RIGHT INTO MOLOTO ROAD, RIGHT INTO DENILTON TAXI RANK, OFFLOAD ONLY, PROCEED AND TURN RIGHT INTO MACHIDING MAIN TAXI RANK, OFFLOAD AND LOAD.

RETURN BACK USING SAME ROUTE:

7.1.1.8. DENNEBOOM STATION MAIN TAXI RANK (Origin), BELLE OMBRE MAIN TAXI RANK (Destination) -GPTSH(MALLDTA)2001.A1(1001MY1001R900056746)FROM DENNEBOOM STATION MAIN TAXI RANK, LOAD, TURN LEFT INTO TSAMAYA ROAD, PROCEED INTO STORMVOEL ROAD, PROCEED TO WATLOO STATION, OFFLOAD AND LOAD, PROCEED TO EERSTERUS STATION, OFFLOAD AND LOAD, PROCEED TO EASTLY SHOPPING CENTER, OFFLOAD AND LOAD, PROCEED AND TURN LEFT INTO C.R SWART AVENUE, PROCEED INTO MICHEAL BRINK STREET, PROCEED TO VILLERIA, DROP OFF AN DLOAD, PROCEED TO GEZINA, DROP OFF AND LOAD, PROCEED AND TURN LEFT INTO HF VERWOERD 9TH AVENUE, DROP OFF AND LOAD, TURN RIGHT INTO DOCTOR SAVAGE ROAD, PROCEED TO HF VERWOERD HOSPITAL, DROP OFF AND LOAD, PROCEED AND TURN RIGHT INTO BLOED STREET, PROCEED TO PRINSLOO TAXI RANK, OFFLOA, PROCEED AND TURN RIGHT INTO JERUSALEM STREET, PROCEED AND TURN RIGHT INTO BOOM STREET, OFFLOAD, PROCEED TO MARABASTAD/BELLE OMBRE MAIN TAXI RANK, OFFLOAD AND LOAD,

RETURN ROUTE:

FROM MARABASTAD/BELLE OMBRE MAIN TAXI RANK, LOAD, TURN LEFT INTO BOOM STREET, TURN LEFT INTO VOORTEKKER ROAD, PROCEED AND TURN RIGHT INTO FREDERIKA STREET, OFFLOAD AND LOAD, TURN RIGHT INTO FRATES STRET, PROCEED AND TURN LEFT INTO MICHAEL BRINK STREET, OFFLOAD AND LOAD,...CONTINUE USING SAME ROUTE AS TAKEN WHEN COMING TO BELLE OMBRE, ALL THE WAY BACK TO DENNEBOOM STATIO MAIN TAXI RANK.

7.1.1.9. DENNEBOOM STATION MAIN TAXI RANK (Origin), Pretorius & Van Der Waldt (Pretorius & Van Der Waldt) (Destination) - GPTSH(MALLDTA)2002(1001MY1000L800056748)FROM DENNEBOOM STATION MAIN TAXI RANK, LOAD, TURN LEFT INTO MASAKHANE ROAD, PROCEED STRAIGHT INTO WATLOO ROAD, TURN RIGHT INTO PRETORIA STREET, PROCEED TO SILVERTON, OFFLOAD AND LOAD, PROCEED STRAIGHT INTO CHURCH STREET, OFFLOAD AND LOAD, PROCEED AND TURN RIGHT INTO VAN DER WALT STREET, OFFLOAD AND LOAD.

RETURN ROUTE: FROM PRETORIA VAN DER WALT STREET INFORMAL TAXI, LOAD, TURN RIGHT INTO BOOM STREET, TURN

RIGHT INTO PRINSLOO STREET, PROCEED AND TURN LEFT INTO CHURCH STREET,...PROCEED USING THE SAME ROUTE BACK TO DENNEBOOM STATION MAIN TAXI RANK.

7.1.1.1 MAHUBE VALLEY (MAMELODI EAST) (Origin), CENTURION CBD MAIN TAXI RANK (Destination) -GPTSH(MALLDTA)2114(1000PR1001U900195631)From Mahube Maxcity Taxi Rank turn left to Hans Strydjom Road proceed turn left into Hector Peterson Avenue proceed to Lusaka at Trafic Circle on Konyane Street offload and load and get back to Hector Peterson Road proceed into Hector Peterson Avenue proceed past Kgarara Avenue on the left proceed past Tepanyeko Avenue on the right proceed pick - up at corner at Tshukudu street next to Victory General Dealer proceed past Meetsee - A - Bophelo Primary School on the right proceed past Benjamin Seema street proceed past Maswanganye street proceed past Benjamin Seema street on the right proceed Shubane Street on the left past Napasadi Street on the right proceed past the clinic on the left past Ndwandwa Street on the right past Rev. Smith Street on the right turn left into Hans Strydjom proceed past Shilovane Street proceed past Mohwelere street / Hintercand Avenue and Vista University Campus on the right proceed past Hartherland Landfill Road on the left proceed past Nellmapuis on the right proceed past Alwyn street on the right proceed past Pretoria road (104) proceed and turn right into the N4 Pretoria highway past Gateway industrial park on the right proceed to Simon Vermooten drive off- ramp on the left past Rousseau road off - ramp on the left past Watermeyer street off -ramp on the left proceed past CSIR on the left and turn left into the (N1) Johannesburg proceed past the King highway bridge proceed past Meiring Nause (M6) off – ramp on the laft proceed past Lynnwood road off- ramp on the left past Garsfontein road bridge (M10) proceed past Rigel Avenue off-ramp on the left proceed past OR Tambo International Airport (21) proceed at (M18) Botha Avenue. From (N1) Johannesburg South proceed on (M18) Botha Avenue and turn right into Alexandra roads proceed past Jean Avenue proceed past Agri company offices on the right offload and load proceed and turn left into john Vooster Drive (M17) proceed past the engine garage on the right proceed past the highveld Spar shopping centre on the right offload and load proceed past Golf Estate on the left offload and load proceed past Golf Estate on the left offload and load past Damelin College on the right on the right and proceed past Nellmapius Raod and turn right into South downs Mall drop off and load proceed and back with John Vooster Drive (M17) to the CBD Taxi Rank, Centurion Drop Off. **RETURN JOURNEY**

Pick- up from the CBD Taxi Rank in Centurion turn right into Lechen Avenue and turn right into South Street past Continental Tyres and Tiger Wheel and tyre and turn right into Heuwel Street proceed and turn left into John Vooster Drive 0(M17) proceed past the Centurion gate Mall and turn left into (N1) Polokwane Highway and proceed in the same route in reverse and drop – off Lusaka at the Traffic Circle on Kenyana street.

7.1.1.1 MAHUBE VALLEY (MAMELODI EAST) (Origin), Akasia (Northern Pretoria) (Destination) -

GPTSH(MALLDTA)2012A1(1000PR1201GG00195633)From Mamelodi East Taxi Rank (Mahube) turn left into Tsamaya Drive proceed at Balebogeng turn right into Cross Street proceed turn left into Ledwaba street proceed turn left into Sibande street proceed turn left into Tsomo Street proceed at the Traffic Circle turn left into Shabangu Street proceed at Maseko temporary allocated Taxi Rank load and turn right into Pitje Street proceed at Traffic Circle turn left into Sekhukhune Street proceed at Traffic Circle turn right into Kubone Street proceed at Traffic Circle turn left into Maphalla Street proceed at Traffic Circle load and turn left into Denneboom Drive proceed turn right at Stormvoel Road proceed turn right Jan Cotzee Street proceed at Spar Shopping Centre offload proceed at Baviaan Road turn right proceed turn left into Zambezi Drive using our original Road to Akasia and back.

7.1.1.1 MAMELODI DENNEBOOM TAXI RANK (Origin), Daveyton Square (Daveyton Square) (Destination) -GPTSH(MALLDTA) 2113(1001KB1000P610195630)From Mahube Maxcity Taxi Rank turn left into M8 proceed to Hans Strydom (Solomon Mahlangu) M10 road load and offload, pass Vista University load and offload proceed to Nellmaphius load and offload proceed to Trade Centre Six Fountains load and offload , proceed turn left into Graham road M6 (Onbekend), proceed pass Silverlakes offload and turn into R25 load and offload , proceed pass Wellbekend Police Station load and offload, turn left into R50 Delmas road proceed and turn right into Hollfontein road proceed into Ethwathwa proceed into Esselen street load and offload, proceed into the Circle turn left and proceed into SquareTaxi Rank load and offload using the same route back to Mamelodi Maxcity Taxi Rank.

On return:From Square Mall Taxi Rank turn right into Esselen street straight to the Circle Jan Heald street proceed straight to Kingsway road and turn right into Pretoria R51, proceed straight into M44 Bronkhorspruit road and turn left into Pamona M32, proceed straight into R24 and turn right, proceed into R21 to N1 North, proceed into N4 East ramp, proceed into Watermeyer off ramp North, proceed straight into Watloo road over Masakhane Bridge into Tsamaya turn right into Denneboom Taxi Rank load and offload, proceed into Tsamaya turn right and proceed to Mahube Maxcity Taxi Rank, turn back using the same route to Daveyton Square Taxi Rank.

From Square Mall Taxi Rank turn right into Esselen street straight to the Circle Jan Heald street proceed straight to Kingsway road and turn right straight to Springs road R51 turn right into M44 Bronkhorspruit road, turn left into M32 Pamona road, proceed into R23 and proceed into R21 to N1 North, proceed into Stormvoel offramp, proceed and turn right into Stormvoel road, proceed into baviaanspoort and turn left and proceed turn right into Eastlynn Satelite Taxi rank load and offload, proceed into Stormvoel road proceed into Tsamaya road turn right into Denneboom Taxi Rank load and offload, proceed to Mahube Maxcity Taxi Rank.

7.1.1.1 DENNEBOOM/MAMELODI EAST TAXI RANK (Origin), DENNEBOOM/MAMELODI MAIN TAXI RANK (Destination) -GPTSH(MALLDTA)2115(1001QA1001P900195634)Dennboom into Tsamaya road and turn left and proceed into Stormvoel road proceed and pass Eersterus load and offload and proceed straight to East Lynn load and offload and proceed into Traffic Circle turn right into Fry Street proceed and turn left into Benswart Street proceed into Cordonia street offload and load proceed into Waverley Mall load and offload turn left into Heritzog proceed into Frates road and turn left load and offload proceed into Benswart Street turn right load and offload proceed into Voortrekker road load and offload proceed into Lavender road pass Wonderboom Junction load and offload proceed into D. F. Malan Drive proceed into Mayville mall load and offload using Van Rensberg road turn right Mansfield Ave proceed into Fred Nicholson Street load and offload proceed pass Eugen Marais Hospital load and offload proceed cross Voortrekker road load and offload turn right into Hendrick Verwoed Drive proceed and turn left into Benswart road load and offload proceed and turn left into Stormvoel road load and offload proceed pass EastLynn load and offload pass Eersterus load and offload proceed into Denneboom.

7.1.1.1 Eerste Fabrieke (Eerste Fabrieke Station) (Origin), NELLMAPIUS MAIN TAXI RANK (Destination) -GPTSH(MALLDTA)2116(1000PP1001Q900195635)EERSTE FABRIEKE TAXI RANK TO LUSAKA VIA NELLMAPUIS From Eerste Fabrieke Taxi rank proceed turn left into Alwyn Street load and offload proceed into Traffic circle load and offload turn left into Hanstrydom road load and offload proceed turn right into Hatherley road load and offload proceed into Hatherley Cemetry and surrounding sections (Areas) load and offload turn and return back to Hanstrydom turn right proceed load and offload proceed turn right into Mohwelere Street load and offload proceed turn right to Hanstrydom proceed load and offload into Mahube Valley Maxcity proceed to StoffelPark load and offload return using the same route to Eerste Fabrieke Station.

7.1.1.1 DENNEBOOM STATION MAIN TAXI RANK (Origin), CENTURION CBD MAIN TAXI RANK (Destination) -GPTSH(MALLDTA)2117(1001MY1001U900195637)From DenneboomTaxi rank turn left into Tsamaya Road proceed at Masakhane Bridge ¡V turn left into Watloo road proceed and join Watermeyer road, turn right into N4 highway proceed and turn left into N1 Johannesburg highway ¡V proceed until John Vorster Drive offramp ¡V proceed until Lenchen Avenue North ¡V turn right and turn left into Centurion Taxi Rank and return (Back to Denneboom) turn into South street and turn left into Hendrick Verwoed (R25)street change into John Vorster drive Witbank and proceed / turn left into Watermeyer road ¡V change into Watloo road and turn left into Zasm road into Denneboom Taxi Rank. fæ ALTENATIVE ROAD FROM DENNEBOOM TO CENTURION TAXI RANK

From Denneboom Taxi rank turn left to Tsamaya road, proceed straight to Sternvoort Road _iV turn left into Petrolium road, proceed, turn right to Watloo Road, turn left into Pretoria Road proceed and turn right into Hans Strydjom road _iV proceed straight and join Delmas road join Littleton road _iV turn right into Centurion Taxi rank _iV offload and load turn right into Botha street, again go back to Denneboom Taxi Rank in Mamelodi using the same route. fæ ALTENATIVE ROAD FROM CENTURION TO DENNEBOOM TAXI RANK

Turn left into Botha Ave, proceed turn right into M10, left into Sunderland Ridge, proceed to M10 Garsfontein, proceed pass R21, proceed pass M29 proceed pass M57, proceed pass M50 Delmas Road, proceed pass M33 into Lynwood Ridge, proceed pass M30 into Menlyn proceed pass Gildah Street proceed pass S. T. Barnard Road proceed pass M11 Atterbury Road proceed pass M6 Onbekend Road, proceed pass Silverlake, proceed to Circle pass over N4 Witbank Highway turn into Pretoria Road, proceed turn left into Simon Vermoeten Road ¡V proceed into Watlooo Road and turn into right into Tsamaya Road into Denneboom Taxi Rank.

7.1.1.1 DENNEBOOM STATION MAIN TAXI RANK (Origin), KWANDEBELE – KWA MHLANGA MAIN TAXI RANK* (Destination) - GPTSH(MALLDTA)2007.INP(1001MY10021R00056758)FROM DENNEBOOM STATION MAIN TAXI RANK, LOAD, TURN RIGHT INTO TSAMAYA ROAD, PROCEED AND TURN LEFT INTO HANS STRYDOM ROAD, PROCEED STRAIGHT R573, PROCEED AND TURN RIGHT INTO MOLOTO ROAD, PROCEED AND TURN LEFT INTO KWA MHLANGA TAXI RANK, OFFLOAD AND LOAD.

RETURN BACK USING SAME ROUTE.

7.1.1.1 DENNEBOOM STATION MAIN TAXI RANK (Origin), FALBANK MAIN TAXI RANK* (Destination) -GPTSH(MALLDTA)2008.INP(1001MY10021S00056759)FROM DENNEBOOM STATION MAIN TAXI RANK, LOAD, TURN RIGHT INTO TSAMAYA ROAD, PROCEED AND TURN LEFT INTO HANS STRYDOM STREET, PROCEED STRAIGHT INTO R573, PROCEED AND TURN RIGHT INTO MOLOTO ROAD, PROCEED TO MOLOTO VILLAGE, OFFLOAD, PROCEED AND TURN INTO R568, PROCEED AND TURN LEFT INTO VALBANK ROAD, PROCEED AND TURN RIGHT INTO VALBANK MAIN TAXI RANK. OFFLOAD AND LOAD.

RETURN BACK USING SAME ROUTE

7.1.1.1 DENNEBOOM STATION MAIN TAXI RANK (Origin), BRONKHORSPRUIT MAIN TAXI RANK (Destination) -GPTSH(MALLDTA)2010.INP(1001MY10020800056761)FROM DENNEBOOM STATION MAIN TAXI RANK, LOAD, TURN LEFT INTO MASAKHANE ROAD, PROCEED STRAIGHT INTO WATLOO ROAD, TURN LEFT INTO CHURCH STREET, PROCEED SILVERTON, PROCEED INTO PRETORIA STREET, LOAD, PROCEED AND TURN LEFT INTO KRUGER STREET, PROCEED AND TURN RIGHT INTO BRONKHOSPRUIT MAIN TAXI RANK, OFFLAOD AND LOAD,

RETURN USING THE SAME ROUTE.

1) AOGPGP0127651 2) MALOHLE CLEOPAS UWANE 9 8901035289082 4) not available New OL

6)

ASSOCIATION 5) 1 x 15 (Seating) Gazette Number: GPGTSHW914 (17 Jul 2019)

7.1.) Proposed List of Routes

7.1.1.) Minibus taxi-type service

7.1.1.1. DENNEBOOM/MAMELODI EAST TAXI RANK (Origin), WONDERBOOM STATION/WONDERPARK/ROSSLYN (Destination) - GPTSHMATA1931A1(1001MY1000N900052125)FROM DENNEBOOM/MAMELODI EAST TAXI RANK LOAD, INTO TSAMAYA ROAD PROCEED AND JOIN STORMVOEL PROCEED TURN RIGHT INTO N1 TO PIETERSBURG PROCEED TURN LEFT INTO ZAMBESI DRIVE PROCEED PASS KOLONADE, SINOVILLE PROCEED AND TURN RIGHT INTO LAVENDER ROAD, TURN LEFT INTO ONDERSTEPOORT, PROCEED AND PASS AKASIA, PROCEED AND JOIN BRITS ROAD PROCEED AND JOIN ROSSELYN ROAD, PROCEED STRAIGHT INTO ROSSLYN TAXI RANK DROP OFF AND LOAD.

RETURN BACK THE SAME ROUTE. DROP OFF AND LOAD.

7.1.1.2. DENNEBOOM/MAMELODI EAST TAXI RANK (Origin), TEMBISA OAKMOOR TAXI RANK (Destination) -GPTSHMATA1932(1001MY1001MK10052126)FROM DENNEBOOM/MAMELODI EAST TAXI RANK LOAD, PROCEED AND JOIN MASAKHANE ROAD, PROCEED AND JOIN WATLOO ROAD, PROCEED AND JOIN WATER MEYER ROAD, TURN RIGHT INTO N4 WEST, PROCEED AND TURN LEFT INTO N1 SOUTH, PROCEED TURN LEFT INTO JAN SMUTS OFF RAMP (R21) PROCEED AND TURN LEFT INTO OLIFANTSFONTEIN OFF RAMP, TURN RIGHT OLD KEMPTON PARK ROAD DROP OFF, PROCEED STRAIGHT AND TURN LEFT INTO OLD KEMPTON PARK DROP OFF ROAD, TURN RIGHT INTO TEMBISA SOUTH ROAD DROP OFF, PROCEED AND TURN LEFT INTO BRIAN MAZIBUKO STREET DROP OFF, PROCEED STRAIGHT INTO TEMBISA OAKMOOR TAXI RANK DROP OFF AND LOAD.

RETURN BACK THE SAME ROUTE.

7.1.1.3. DENNEBOOM STATION MAIN TAXI RANK (Origin), EKANGALA TEMPORARY ALLOCATED TAXI RANK (Destination) - GPTSHMATA1929(1001MY1201D410052123)FROM DENNEBOOM STATION LOAD, TURN RIGHT INTO TSAMAYA ROAD, PROCEED AND TURN LEFT INTO BAVIAAN ROAD,PROCEED AND RIGHT INTO CULLINAN ROAD, PROCEED AND PASS CULLINAN SHOPPING CENTRE, PROCEED AND TURN LEFT INTO BRONKORSPRUIT ROAD, PROCEED AND TURN RIGHT INTO EKANGALA TAXI RANK, OFFLOAD AND LOAD.

RETURN SAME ROUTE

7.1.1.4. DENNEBOOM/MAMELODI EAST TAXI RANK (Origin), WONDERBOOM STATION/WONDERPARK/ROSSLYN (Destination) - GPTSHMATA1931(1001MY1000N800052124)FROM DENNEBOOM/MAMELODI EAST TAXI RANK LOAD, INTO TSAMAYA ROAD PROCEED AND JOIN STORMVOEL PROCEED TURN RIGHT INTO N1 TO PIETERSBURG PROCEED TURN LEFT INTO ZAMBESI DRIVE PROCEED PASS KOLONADE, SINOVILLE PROCEED AND TURN RIGHT INTO LAVENDER ROAD, TURN LEFT INTO ONDERSTEPOORT ROAD TURN LEFT INTO M1 TO PRETORIA PROCEED UPTO WONDERBOOM STATION DROP OFF AND LOAD, TURN RIGHT INTO RACHEL DE BEER STREET PROCEED PASS THERESA PARK DROP OFF, PROCEED ON RACHEL DE BEER, PROCEED AND JOIN BRITS ROAD, CROSS OVER (R80) MABOPANE HIGHWAY TURN RIGHT INTO HEINRICH AVENUE TURN RIGHT INTO WONDERPARK SHOPPING CENTRE DROP OFF AND LOAD, FROM WONDERPARK SHOPPING CENTRE TURN LEFT INTO HEINRICH AVENUE TURN LEFT INTO BRITS ROAD PROCEED AND TURN LEFT INTO R80 MABOPANE HIGHWAY PROCEED UNTIL AT ROSSLYN OFF RAMP TURN LEFT INTO BRITS ROAD PROCEED AND JOIN ROSSLYN ROAD INTO ROSSLYN SHOPPING CENTRE DROP OFF AND LOAD,

RETURN BACK SAME ROUTE TO WONDERBOOM STATION, TURN RIGHT INTO ONDERSTEPOORT ROAD PROCEED AND TURN RIGHT INTO LAVENDER ROAD PROCEED AND TURN LEFT INTO ZAMBESI ROAD PROCEED, PASS SINOVILLE, PASS KOLONADE PROCEED AND TURN RIGHT INTO N1 SOUTH PROCEED AND TURN LEFT INTO STORNVOEL / MAMELODI OFF RAMP PROCEED AND TURN LEFT STORMVOEL ROAD TURN RIGHT INTO MASAKHANE ROAD TURN RIGHT INTO ZASM STREET, TURN RIGHT INTO DENNEBOOM STATION DROP OFF.

7.1.1.5. DENNEBOOM/MAMELODI EAST TAXI RANK (Origin), MIDRAND/ALEXANDRA/SANDTON CITY (Destination) -GPTSHMATA1927(1001MY1001KO10052121)FROM DENNEBOOM/MAMELODI EAST MAIN TAXI RANK, LOAD, PROCEED INTO MASAKHANE ROAD, PROCEED INTO WATLOO ROAD, PROCEED STRAIGHT INTO WATERMEYER ROAD, PROCEED AND TURN RIGHT INTO N4 WEST, PROCEED AND TURN LEFT N1 SOUTH, PROCEED AND PASS CENTURION, PROCEED TURN LEFT INTO OLD JOHANNESBURG ROAD, PROCEED AND TURN RIGHT INTO BRAKFONTEIN ROAD, PROCEED AND TURN LEFT INTO OLD JOHANNESBURG ROAD, PROCEED AND TURN RIGHT INTO R562 WEST, TURN LEFT INTO NOORDWYK LEYER ROAD, PLROCEED AND TURN LEFT INTO VODACOM BOULEVARD, OFFLOAD ONLY, TURN BACK INTO BOULEVARD ROAD, PROCEED

AND TURN LEFT INTO NOORDWYK LEYER ROAD, PROCEED AND TURN LEFT INTO NEW ROAD AVENUE, PROCEED AND TURN RIGHT INTO OLD PRETORIA MAIN ROAD, PROCEED AND TURN LEFT INTO SUID STREET, PROCEED INTO MIDRAND TAXI RANK, OFFLOAD ONLY, TURN RIGHT INTO SUID STREET, TURN LEFT INTO OLD PRETORIA MAIN ROAD, PROCEED AND TURN RIGHT INTO ALLENDALE ROAD, TURN LEFT MI SOUTH, PROCEED AND OFFRAMP LEFT INTO WOODMEAD ROAD, PROCEED AND TURN LEFT INTO WOODMEAD DRIVE, PROCEED AND TURN RIGHT INTO PRETORIA MAIN ROAD, PROCEED AND TURN LEFT INTO WATT AVENUE, PROCEED AND TURN RIGHT INTO PRETORIA MAIN ROAD, PROCEED AND TURN LEFT INTO WATT AVENUE, PROCEED AND TURN LEFT INTO THIRD AVENUE, PROCEED INTO ALEXANDER MAIN TAXI RANK, OFFLOAD ONLY, PROCEED AND TURN RIGHT INTO THIRD AVENUE, PROCEED AND TURN LEFT INTO OLD PRETORIA MAIN ROAD, PROCEED AND TURN RIGHT INTO M85 (ARTRIGHT DRIVE), PROCEED AND TURN LEFT INTO KATHERINE AVENUE, TURN RIGHT SANDTON CITY MAIN TAXI RANK, OFFLOAD AND LOAD.

RETURN BACK USING SAME ROUTE.

7.1.1.6. DENNEBOOM/MAMELODI EAST TAXI RANK (Origin), HAMMANSKRAAL/KOPANONG MAIN TAXI RANK (Destination) - GPTSHMATA1928(1001MY1001N100052122)FROM DENNEBOOM STATION MAIN TAXI RANK, LOAD, TURN LEFT INTO TSAMAYA ROAD, PROCEED STRAIGHT INTO STORMVOEL STREET, PROCEED AND TURN RIGHT INTO N1 NORTH, PROCEED TURN LEFT AT WALLMANSTHAL OFF RAMP, TURN RIGHT INTO R101 NORTH, PROCEED AND CROSS DOUGLAS ROAD, PROCEED AND TURN LEFT INTO HAMMANSKRAAL/KOPANONG MAIN TAXI RANK.

FROM HAMMANSKRAAL KOPANONG MAIN TAXI RANK, LOAD, TURN RIGHT INTO HERMAN STREET, TURN RIGHT INTO R101, TURN LEFT TOWARDS WALLMANSTHAL ROAD, PROCEED AND TURN RIGHT INTO N1 SOUTH, PROCEED AND TURN LEFT INTO STORMVOEL/MAMELODI OFF RAMP, PROCEED AND TURN LEFT STORMVOEL ROAD, PROCEED AND TURN RIGHT INTO MASAKHANE ROAD, TURN RIGHT INTO ZASM STREET, PROCEE INTO DENNEBOOM MAIN TAXI RANK. OFFLOAD AND LOAD

7.1.1.7. DENNEBOOM/MAMELODI EAST TAXI RANK (Origin), BROOKLYN TAXI RANK (Destination) -GPTSHMATA1925(1001MY1000L300052119)FROM DENNEBOOM/MAMELODI EAST TAXI RANK LOAD, PROCEED AND JOIN MASAKHANE ROAD, PROCEED AND JOIN SIMON VER MOOTEN ROAD DROP OFF AND LOAD, PROCEED AND TURN RIGHT INTO N4, TO PRETORIA, PROCEED AND TURN LEFT INTO GORDON ROAD DROP OFF AND LOAD, PROCEED AND JOIN DUNCAN ROAD DROP OFF AND LOAD, PROCEED UPTO BROOKLYN SHOPPING CENTRE TAXI RANK DROP OFF AND LOAD.

RETURN ROUTE:

FROM BROOKLYN SHOPPING CENTRE TAXI RANK LOAD, PROCEED INTO DUNCAN STREET, PROCEED AND TURN RIGHT INTO LYNWOOD ROAD DROP OFF AND LOAD, PROCEED AND TURN LEFT INTO LYNBURN ROAD DROP OFF AND LOAD, PROCEED TURN RIGHT INTO WATER MEYER STREET DROP OFF AND LOAD, PROCEED AND JOIN WATLOO ROAD, TURN LEFT INTO ZASM ROAD, PROCEED STRAIGHT INTO DENNEBOOM/MAMELODI EAST TAXI RANK.

7.1.1.8. DENNEBOOM/MAMELODI EAST TAXI RANK (Origin), CENTURION TAXI RANK (Destination) -GPTSHMATA1926(1001MY1001KT00052120)FROM DENNEBOOM/MAMELODI EAST MAIN TAXI RANK, LOAD, PROCEED INTO MASAKHANE ROAD, PROCEED INTO WATLOO ROAD, PROCEED INTO WATERMEYER ROAD, PROCEED AND TURN RIGHT INTO N4 WEST, PROCEED ANDD TURN LEFT INTO N1 SOUTH, PROCEED AND OFFRAMP LEFT INTO JOHN VOSTER DRIVE, PROCEED AND TURN RIGHT INTO LENCHEN AVENUE, TURN LEFT INTO SOUTH STREET, TURN LEFT INTO CENTURION MAIN TAXI RANK, OFFLOAD AND LOAD.

RETURN TRIP.

FROM CENTURION MAIN TAXI RANK, LOAD, TURN RIGHT INTO SOUTH STREET, PROCEED AND TURN RIGHT INTO HEUEEL STREET, PROCEED AND TURN LEFT INTO JOHN VOSTER DRIVE, PROCEED AND TURN LEFT INTO N1 NORTH, PROCEED AND TURN LEFT INTO N4 EAST, PROCEED AND TURN LEFT INTO WATERMEYER ROAD, PROCEED AINTO WATLOO ROAD, TURN LEFT INTO ZASM STREET, PROCEED AND TURN RIGHT INTO MASAKHANE ROAD, PROCEED AND ENTER DENNEBOOM STATION MAIN TAXI RANK, OFFLOAD AND LOAD,

7.1.1.9. DENNEBOOM/MAMELODI EAST TAXI RANK (Origin), TEMBISA OAKMOOR TAXI RANK (Destination) -GPTSHMATA1932A1(1001MY1001MK10052127)FROM DENNEBOOM/MAMELODI EAST TAXI RANK LOAD, PROCEED AND JOIN MASAKHANE ROAD, PROCEED AND JOIN WATLOO ROAD, PROCEED AND JOIN WATER MEYER ROAD, TURN RIGHT INTO N4 WEST, PROCEED AND TURN LEFT INTO N1 SOUTH, PROCEED TURN LEFT INTO BOTHA AVENUE, DROP OFF AT IRENE STATION, PROCEED AND JOIN IRENE ROAD, PROCEED STRAIGHT UNTIL AT OLIFANTS FONTEIN ROAD DROP OFF, PROCEED AND PASS TEMBISA HOSPITAL DROP OFF, PROCEED AND JOIN BRIAN MAZIBUKO STREET, PROCEED STRAIGHT INTO TEMBISA OAKMOOR TAXI RANK DROP OFF AND LOAD.

RETURN BACK THE SAME ROUTE.

7.1.1.1 DENNEBOOM STATION MAIN TAXI RANK (Origin), NELLMAPIUS\EXT1,2,3,4 (Destination) -GPTSHMATA1916(1001MY1001PO00052312)FROM DENNEBOOM STATION MAIN TAXI RANK .TURN LEFT INTO MASAKHANE ROAD,JOIN SIMON VERMOOTEN ROAD,DROP OFF AND LOAD,TURN LEFT INTO PRETORIA ROAD,TURN LEFT INTO LOV DRIVE AVENUE INTO NELLMAPIUS. DROP OFF AND LOAD.

RETURN BACK THE SAME ROUTES.

- 7.1.1.1 MAMELODI EAST TEMPORARY ALLOCATED TAXI RANK (Origin), ROSSLYN MAIN TAXI RANK (Destination) -GPTSH(MATA)1931A1(10024D1001Q600170903)From Mamelodi East informal Taxi Rank join Baviaan Road proceed and turn left into Zambezi/ cullinan Road proceed, drop and load at Baviaanspoort, kameeldrift, Zambezi Shopping mall, kolonade, Sinoville proceed and turn right into Lavender road, turn left into Onderstepoort, proceed and pass Akasia proceed and join Brits Road proceed and join Rosslyn road proceed and turn left into Rosslyn Shopping Centre proceed and turn left into Rosslyn Taxi Rank drop and load all the way.
- 7.1.1.1 DENNEBOOM\MAMELODI MAIN TAXI RANK (Origin), DE LA REY (Lyttleton Manor) (Destination) -GPTSH(MATA)1938(1001P91372YD00170574)ALTERNATIVE

From Denneboom – Simon Ver Mooten turn left proceed – drop and load on corner Hans Strydom (M10) and R104 (Bronkhorstpruit) proceed straight drop and load into Mooiplaas A.H. proceed into Pienaarspoort A.H. area drop and load proceed and turn right on R515 (R25) Kempton park.

Proceed into Bapsfontein A.H. Road. Proceed drop & load in Donkerhoek A.H. area proceed drop/load in Boschkop A.H. area proceed drop/load in Kanana informal settlement area.

Proceed and turn left into R25 drop/load on Rietfontein A.H. area proceed drop/load in Dorstfontein A.H. area proceed drop/load in Vaalbank A.H. area. Proceed and turn left into Dela Ray street proceed turn right into Lamhan street informal taxi rank.

Return the same route drop off and load all the way.

RETURN ROUTE

From Onbekend informal taxi rank proceed straight on R25 Bronkhorstpruit Road proceed and pass corner M6 and R25 informal taxi rank proceed on R25 north and turn left into R515 (R25) proceed and turn left into R104 proceed and turn right into Hans Strydom proceed into Mamelodi East taxi rank drop off and load all the way.

7.1.1.1 DENNEBOOM/MAMELODI EAST TAXI RANK (Origin), SOSHANGUVE (SOSHANGUVE) (Destination) -

GPTSH(MATA)1936A(1001QA1000MW00170899)From Denneboom Taxi Rank in Mamelodi via Stormvoel Road into N1 High way join to Bakwena Platinum Road- join Mabopane High Way (R80) – join Commissioner Street- proceed and turn right into Buitekant Street – proceed and turn left into Rietgat Taxi Rank and back to Mamelodi using the same route off loading only.

From Rietgat Taxi rank in Soshanguve- turn right into Buitekant Street- proceed into Commissioner Street – join Mabopane High Way (R80) join Bakwena Platinum Road join N1 High Way into Stormvoel Road turn right into Denneboom Taxi rank off loading only and return back to Soshanguve using the same route. ALTERNATIVE ROUTE

From Denneboom Taxi Rank in Mamelodi turn left into Stormvoel road, proceed with Stormvoel road, turn right into N1 Pietersburg High Way proceed and turn left into Walmanstal R163 road proceed and turn right into Hammanskraal R101 road, turn right into Rooival R101 road proceed and turn right into Soutpans M35 road, proceed and turn left into Soshanguve road and turn right into Commissioner road proceed and turn right into Buitekant Street proceed and turn left into Rietgat Taxi Rank in Soshanguve and return using the same route(back to denneboom taxi rank) in Mamelodi.

7.1.1.1 Silverton (Old Pretoria Rd) (Origin), EASTLYN PLAZA MAIN TAXI RANK (Destination) -

GPTSH(MATA)1936(1000PH1001TZ00170565)From Silverton station on Moreleta street proceed straight towards west turn right into Dykor street proceed straight, turn left into Stormvoel street proceed straight turn right into Malgas road and turn left into East Lynn taxi rank. Drop off and load all the way.

B. From Silverton station on Moreleta street towards west proceed straight turn right into Cresswell street proceed turn left into koedoespoort street proceed straight into Baviaanspoort road and turn left into Malgas street and turn left into East Lynn taxi tank. Drop off and load all the way.

7.1.1.1 Silverton (Old Pretoria Rd) (Origin), Silverton (Old Pretoria Rd) (Destination) -GPTSH(MATA)1937(1000PH1000PH00170570)FROM SILVERTON RAILWAY STATION TO AROUND SILVERTON AREA

From Silverton station on Moreleta street towards west proceed straight turn left into Cresswell street proceed turn right into Pretoria Road proceed straight turn left into Cussonia street proceed straight turn left into Onida street proceed join Fakkel street proceed straight turn left into Moreleta street to Silverton station load and off load. Drop off and load all the way.

B. From Silverton station on Moreleta street toward west into Dykor street proceed straight turn left into Pretoria street proceed and turn right into Fakkel street proceed and turn left into President street proceed straight turn left into Van wyk street proceed straight turn left into Jansmyn street proceed and turn right into Fountain street proceed turn left into Moreleta street. Proceed up to Silverton station informal taxi rank, drop off and load all the way.

7.1.1.1 DENNEBOOM STATION MAIN TAXI RANK (Origin), DENNILTON MAIN TAXI RANK* (Destination) -

GPSTH(MATA)1933 (1001MY10020G00170533)FROM DENNEBOOM/ MAMELODI EAST TAXI RANK LOAD, TURN 218

RIGHT INTO TSAMAYA ROAD, PROCEED AND TURN LEFT INTO BAVIAAN ROAD, PROCEED STRAIGHT AND JOIN MOLOTO, PROCEED AND PASS MOLOTO VILLAGE, PROCEED AND TURN LEFT INTO KWAMHLANGA TAXI RANK, OFF LOAD AND RETURN BACK TO MOLOTO ROAD, PROCEED AND TURN RIGHT INTO DENNILTON ROAD, PROCEED AND OFFF LOAD AT MOTHETSI SHOPPING CENTER, PHILADELPHIA HOSPITAL, TURN RIGHT INTO VERINA ROAD, TURN LEFT INTO DENNILTON TAXI RANK, OFFLOAD AND LOAD.

RETURN BACK SAME ROUTE TO DENNEBOOM /MAMELODI EAST TAXI RANK.

7.1.1.1 DENNEBOOM\MAMELODI MAIN TAXI RANK (Origin), CENTURION TAXI RANK (Destination) -

GPTSH(MATA)1935(1001P91001KT00170561)ALTERNATIVE: From N1 turn left into Rigel Avenue, turn right into Rigel Avenue proceed straight and turn left into Nepture street proceed and turn left into Orion street and turn right into Muskejaad street proceed turn right into Cliff street proceed into Skilpal street proceed and turn left into Elephant street proceed and turn left into Cliff street.

Proceed and off rand into Delmas Road turn right into Hans strydom proceed and join M10 Sunderland Ridge turn left into Kruger Avenue turn right into Hofmeyer turn left into Botha Avenue proceed and turn right into M19 Cantonment Road.

Proceed and join Rabie proceed and turn left into Jean Avenue proceed and turn right into Hendrick Verwoed Avenue. Proceed and turn left into Embarkment road proceed and turn right into Gordon Hood and turn left into Heuwel Avenue proceed and turn right into Mike Crawford street proceed into Centurion taxi rank.

RETURN ROUTE FROM CENTURION TO MAMELODI

Nellmapius to John Voster.

From Centurion main taxi rank proceed and turn right into South street proceed and turn right into Heuwel street proceed and turn left into John Voster proceed and turn left into Nellmapius road proceed straight pass R21 proceed and turn left into Delmas Road proceed and turn right into N1 north proceed and join N4 proceed and turn left into Water Meyer proceed and join Watloo Road proceed and turn right into Tsamaya Road, proceed and turn right into Denneboom main taxi rank.

7.1.1.1 DENNEBOOM/MAMELODI EAST TAXI RANK (Origin), WOODLOANDS/MORELETA EAST TEMPORARY ALLOCATED TAXI RANK (Destination) - GPTSHMATA1923(1001MY1205MW00052116)FROM DENNEBOOM/MAMELODI EAST TAXI RANK LOAD, PROCEED AND JOIN MASAKHANE ROAD, TURN LEFT INTO SIMON VER MOOTEN ROAD DROP OFF AND LOAD, PROCEED AND TURN LEFT INTO OLD PRETORIA ROAD DROP OFF AND LOAD, PROCEED TURN RIGHT INTO LIBERTAS ROAD DROP OFF AND LOAD, PROCEED TURN LEFT INTO STELLENBERG AVENUE DROP OFF AND LOAD, PROCEED AND TURN RIGHT INTO HANS STRYDOM ROAD DROP OFF AND LOAD, PROCEED AND TURN LEFT INTO OLYMPUS DRIVE DROP OFF AND LOAD, PROCEED AND JOIN DEVILLE BOIS MARVIL DRIVE DROP OFF AND LOAD, PROCEED AND PASS WOOD LANDS BOULEVARD AND GOLF COURT DROP OFF AND LOAD, PROCEED STRAIGHT UPTO OLIVEWOOD CENTRE DROP OFF AND LOAD, PROCEED STRAIGHT UPTO ELARDUS PARK SHOPPING CENTRE DROP OFF AND LOAD.

RETURN BACK THE SAME ROUTE, DROP OFF AND LOAD.

7.1.1.1 DENNEBOOM/MAMELODI EAST TAXI RANK (Origin), ONBEKEND/WELBEKEND TEMPORARY ALLOCATED TAXI RANK (Destination) - GPTSHMATA1924(1001MY1205UD00052118)FROM DENNEBOOM/MAMELODI EAST TAXI RANK LOAD, PROCEED AND JOIN MASAKHANE ROAD, PROCEED AND JOIN SIMON VER MOOTEN ROAD DROP OFF AND LOAD, PROCEED AND TURN LEFT INTO LYWOOD ROAD DROP OFF AND LOAD, PROCEED AND TURN RIGHT INTO HANS STRYDOM ROAD DROP OFF AND LOAD, PROCEED AND TURN LEFT INTO GARSFONTEIN ROAD DROP OFF AND LOAD, PROCEED AND PASS PRETORIA EAST HOSPITAL DROP OFF AND LOAD, PASS WOODLANDS BOULEVARD, MOOIKLOOF, RIETFONTIEN, GROOTFONTEIN, TIERPOORT, PROCEED AND TURN LEFT INTO R25 TO BRONKHORSPRUIT, PROCEED AND TURN LEFT INTO M6(LYNWOOD ROAD) DROP OFF AND LOAD.

RETURN BACK THE SAME ROUTE, DROP OFF AND LOAD.

7.1.1.2 DENNEBOOM/MAMELODI EAST TAXI RANK (Origin), CONSTANTIA PARK TEMPORARY ALLOCATED TAXI RANK (Destination) - GPTSHMATA1921(1001MY1205OE00052114)FROM DENNEBOOM/MAMELODI EAST TAXI RANK LOAD, PROCEED AND JOIN MASAKHANE ROAD, PROCEED AND JOIN SIMON VER MOOTEN ROAD DROP OFF AND LOAD, PROCEED AND TURN RIGHT INTO LYNWOOD ROAD DROP OFF AND LOAD, PROCEED AND TURN LEFT INTO GENERAL LOUIS BOTHA AVENUE DROP OFF AND LOAD, PROCEED STRAIGHT AND TURN LEFT INTO ATTER BURY ROAD DROP OFF AND LOAD, PROCEED TURN RIGHT INTO WINDSOR DRIVE DROP OFF AND LOAD, PROCEED AND TURN RIGHT INTO JAQUELINE STREET DROP OFF AND LOAD, PROCEED TURN LEFT INTO SERENE STREET DROP OFF AND LOAD, PROCEED AND TURN LEFT INTO SERENE STREET DROP OFF AND LOAD, PROCEED AND TURN LEFT INTO ISIE SMUTS STREET DROP OFF AND LOAD, PROCEED AND TURN LEFT INTO DUVERNOY STREET DROP OFF AND LOAD, PROCEED STRAIGHT INTO CONSTANTIA PARK TEMPORARY ALLOCATED TAXI RANK DROP OFF AND LOAD.

RETURN BACK THE SAME ROUTE, DROP OFF AND LOAD.

7.1.1.2 DENNEBOOM/MAMELODI EAST TAXI RANK (Origin), ELARDUSPARK VIA MORELETA PARK TEMPORARY ALLOCATED TAXI RANK (Destination) - GPTSHMATA1922(1001MY1205MT00052115)FROM DENNEBOOM/MAMELODI EAST TAXI RANK LOAD, PROCEED AND JOIN MASAKHANE ROAD, PROCEED AND

JOIN WATLOO ROAD, PROCEED AND JOIN WATER MEYER STREET DROP OFF AND LOAD, PROCEED AND TURN RIGHT INTO CUSSONIA STREET DROP OFF AND LOAD, PROCEED AND TURN LEFT INTO MEIRING NAUDE STREET DROP OFF AND LOAD, PROCEED AND CROSS LYNWOOD ROAD, PROCEED STRAIGHT INTO N1 SOUTH, PROCEED STRIAGHT AND TURN LEFT INTO DELMAS OFF RAMP, TURN RIGHT INTO ELARDUS PARK SHOPPING CENTRE DROP OFF AND LOAD.

RETURN BACK THE SAME ROUTE, DROP OFF AND LOAD.

7.1.1.2 DENNEBOOM/MAMELODI EAST TAXI RANK (Origin), SILVERLAKE TEMORARY ALLOCATED TAXI RANK (Destination) - GPTSHMATA1920(1001MY1000MM00052112)FROM DENNEBOOM/MAMELODI EAST TAXI RANK LOAD, PROCEED AND JOIN MASAKHANE ROAD, PROCEED AND JOIN SIMON VER MOOTEN ROAD DROP OFF AND LOAD, PROCEED AND TURN LEFT INTO LYNWOOD ROAD DROP OFF AND LOAD, PROCEED AND PASS HANSDRIJDOM ROAD, PROCEED STRAIGHT INTO SILVERLAKE TEMPORARY ALLOCATED TAXI RANK DROP OFF AND LOAD.

RETURN

FROM SILVERLAKE TEMPORARY ALLOCATED TAXI RANK LOAD, PROCEED AND JOIN LYNWOOD ROAD, PROCEED STRAIGHT AND TURN RIGHT INTO SIMON VER MOOTEN ROAD DROP OFF AND LOAD, PROCEED AND JOIN ZASAM STREET DROP OFF AND LOAD, PROCEED AND TURN RIGHT INTO MASAKHANE ROAD, PROCEED INTO DENNEBOOM/MAMELODI EAST TAXI RANK.

7.1.1.2 DENNEBOOM/MAMELODI EAST TAXI RANK (Origin), SILVERLAKE TEMORARY ALLOCATED TAXI RANK (Destination) - GPTSHMATA1920A1(1001MY1000MM00052113)FROM DENNEBOOM/MAMELODI EAST TAXI RANK LOAD, PROCEED INTO MASAKHANE ROAD, PROCEED AND JOIN SIMON VER MOOTEN ROAD DROP OFF AND LOAD, PROCEED AND TURN LEFT INTO OLD PRETORIA ROAD DROP OFF AND LOAD, PROCEED AND TURN RIGHT INTO LIBERTAS ROAD DROP OFF AND LOAD, PROCEED AND TURN LEFT INTO STELLENBERG ROAD DROP OFF AND LOAD, PROCEED AND PASS HANSDRIJDOM ROAD, PROCEED INTO TRADE CENTRE DROP OFF AND LOAD.

RETURN BACK THE SAME ROUTE, DROP OFF AND LOAD.

7.1.1.2 DENNEBOOM/MAMELODI EAST TAXI RANK (Origin), WATERKLOOF VIA LYNWOOD ROAD (BROOKLYN SHOPPING CENTRE) (Destination) - GPTSHMATA1918(1001MY1205O400052098)FROM DENNEBOOM/MAMELODI EAST TAXI RANK LOAD, PROCEED INTO MASAKHANE ROAD, PROCEED AND JOIN WATLOO ROAD, PROCEED AND JOIN WATER MEYER ROAD DROP OFF AND LOAD, PROCEED AND JOIN LYNBURG STREET DROP OFF AND LOAD, PROCEED AND TURN LEFT INTO GLENWOOD ROAD DROP OFF AND LOAD, TURN RIGHT INTO LYNWOOD ROAD DROP OFF AND LOAD, PROCEED STRAIGHT AND TURN LEFT INTO DUNCAN ROAD DROP OFF AND LOAD, TURN LEFT INTO CROWN STREET DROP OFF AND LOAD, PROCEED AND TURN RIGHT INTO BROOKLYN SHOPPING CENTRE DROP OFF AND LOAD.

RETURN BACK THE SAME ROUTE, DROP OFF AND LOAD.

7.1.1.2 DENNEBOOM/MAMELODI EAST TAXI RANK (Origin), ERASMUS KLOOF TAXI RANK (Destination) -GPTSHMATA1919(1001MY10011Q00052099)FROM DENNEBOOM/MAMELODI EAST TAXI RANK LOAD, PROCEED INTO MASAKHANE ROAD, TURN LEFT INTO SIMON VER MOOTEN ROAD DROP OFF AND LOAD, PROCEED STRAIGHT AND TURN LEFT INTO LYNWOOD ROAD DROP OFF AND LOAD, TURN RIGHT INTO HANS STRYDOM ROAD DROP OFF AND LOAD, PROCEED AND TURN LEFT INTO DELFY STREET DROP OFF AND LOAD, PROCEED AND TURN RIGHT INTO RUBEN STEIN ROAD DROP OFF AND LOAD, PROCEED STRAIGHT INTO ERASMUS KLOOF TAXI RANK DROP OFF AND LOAD.

RETURN BACK THE SAME ROUTE, AND DROPPING OFF AND LOAD.

7.1.1.2 DENNEBOOM STATION MAIN TAXI RANK (Origin), NEW ROAD\B3 TEMPORARY ALLOCATED TAXI RANK (Destination) - GPTSHMATA1915(1001MY13743Y00052095)FROM DENNEBOOM STATION MAIN TAXI RANK LOAD, TURN LEFT INTO TSAMAYA ROAD, TURN RIGHT INTO MAKHUBELA STREET, DROP OFF AND LOAD, TURN LEFT INTO SHABANGU STREET, DROP OFF AND LOAD, TURN RIGHT INTO SIBANDA STREET, DROP OFF AND LOAD, PROCEED AND TURN RIGHT INTO MASEHLE STREET, DROP OFF AND LOAD, TURN RIGHT INTO KUBONE STREET, DROP OFF AND LOAD,

RETURN

FROM KUBONE STREET, PROCEED INTO MAKHUBELA STREET, DROP OFF AND LOAD, PROCEED AND TURN LEFT INTO TSAMAYA ROAD, DROP OFF AND LOAD, TURN RIGHT INTO DENNEBOOM STATION MAIN TAXI RANK.DROP OFF AND LOAD.

7.1.1.2 DENNEBOOM/MAMELODI EAST TAXI RANK (Origin), WATERKLOOF VIA HYPERAMA (INFORMALTAXI RANK) (Destination) - GPTSHMATA1917(1001MY1205O400052097)FROM DENNEBOOM/MAMELODI EAST TAXI RANK LOAD, PROCEED INTO MASAKHANE ROAD, DROP OFF AND LOAD PROCEED AND JOIN WATLOO ROAD, DROP OFF AND LOAD, PROCEED AND JOIN WATER MEYER STREET, DROP OFF AND LOAD, TURN LEFT INTO GLENWOOD ROAD, DROP OFF AND LOAD PROCEED AND TURN RIGHT INTO INGERSOL ROAD DROP OFF AND LOAD, PROCEED AND JOIN LOIS AVENUE DROP OFF AND LOAD, PROCEED STRAIGHT AND TURN RIGHT INTO HYPERAMA SHOPPING CENTRE DROP OFF AND LOAD.

RETURN BACK THE SAME ROUTE TO DENNEBOOM/ MAMELODI EAST TAXI RANK DROP OFF AND LOAD.

7.1.1.2 DENNEBOOM STATION MAIN TAXI RANK (Origin), SANDS\MASEKO TEMPORARY ALLOCATED TAXI RANK (Destination) - GPTSHMATA1913(1001MY138EEQ00052086)FROM DENNEBOOM STATION MAIN TAXI RANK .TURN RIGHT INTO TSAMAYA ROAD PROCEED AND TURN LEFT INTO DR REBEIRO DRIVE, TURN RIGHT INTO SHABANGU STREET, AND PROCEED PASS MASEKO SHOPPING CENTRE, PROCEED AND JOIN TSOMO STREET, TURN LEFT INTO SIBANDA STREET, DROP OFF AND LOAD PROCEED TO WATERKLOOF STREET.THEN JOIN TSAMAYA ROAD, DROP OFF AND LOAD, THE PROCEED TO DENNEBOOM STATION MAIN TAXI RANK,

RETURN BACK USING THE SAME ROUTES.

7.1.1.2 DENNEBOOM STATION MAIN TAXI RANK (Origin), SANDS\KUBONE TEMPORARY ALLOCATED TAXI RANK (Destination) - GPTSHMATA1914(1001MY138AP600052094)FROM DENNEBOOM STATION MAIN TAXI RANK .TURN LEFT INTO TSAMAYA ROAD ,TURN RIGHT INTO MAKHUBELA STREET,DROP OFF AND LOAD ,JOIN KUBONE STREET,PROCEED INTO H.M PITJE STREET,TURN LEFT INTO TSOMO STREET DROP OFF AND LOAD,PROCEED TO BALEBOGENG CENTRE,DROP OFF AND LOAD.

RETURN BACK USING THE SAME ROUTES.

7.1.1.3 DENNEBOOM STATION MAIN TAXI RANK (Origin), PHASE 5\RDP\LUSAKA\EXT1\EXT 5 TEMPORARY ALLOACTED TAXI RANK (Destination) - GPTSHMATA1911(1001MY1205RN00052079)FROM DENNEBOOM STATION MAIN TAXI RANK .TURN RIGHT INTO TSAMAYA ROAD PROCEED AND TURN RIGHT INTO SHILOBANE STREET DROP OFF AND LOAD,PROCEED TURN LEFT INTO HANS STRYDOM ROAD,PROCEED AND TURN RIGHT INTO HECTOR PIETERSON DRIVE DROP OFF AND LOAD.

RETURN BACK USING THE SAME ROUTES.

- 7.1.1.3 DENNEBOOM STATION MAIN TAXI RANK (Origin), MAHUBE\EXT10\EXT17 TEMPORARY ALLOCATED TAXI RANK (Destination) - GPTSHMATA1912(1001MY1000NP00052081)FROM DENNEBOOM STATION MAIN TAXI RANK .TURN RIGHT INTO TSAMAYA ROAD PROCEED AND TURN RIGHT INTO MALULEKE STREET, JOIN HANS STRYDOM,TURN LEFT IN TSAMAYA ROAD PROCEED AND TURN LEFT INTO DENNEBOOM STATION MAIN TAXI RANK.
- 7.1.1.3 DENNEBOOM STATION MAIN TAXI RANK (Origin), SHELL GARAGE\PHOMOLONG\EXT 6 TEMPORARY ALLOCATED TAXI RANK (Destination) - GPTSHMATA1909(1001MY1000GX00052075)FROM DENNEBOOM STATION MAIN TAXI RANK, LOAD, TURN RIGHT INTO TSAMAYA ROAD PROCEED AND TURN RIGHT INTO HINTER LAND DRIVE PROCEED AND PASS HANS STRYDOM ROAD, DROP OFF AND LOAD,PROCEED AND CHANGE INTO MOHWELERENG STREET PROCEED UP TO HANS STRYDOM ROAD DROP OFF AND LOAD.

RETURN1:

FROM MAHWELERENG TURN LEFT INTO HANS STRYDOM ROAD, PROCEED TURN RIGHT INTO HINTER LAND DRIVE, PROCEED TURN LEFT INTO TSAMAYA ROAD PROCEED TURN LEFT INTO DENNEBOOM MAIN TAXI RANK, DROP OFF AND LOAD.

- 7.1.1.3 DENNEBOOM STATION MAIN TAXI RANK (Origin), LION BRIDGE\MOTIMALENYORA\EXT 4 TEMPORARY ALLOCATED TAXI RANK (Destination) - GPTSHMATA1910(1001MY1001MY00052076)FROM DENNEBOOM STATION MAIN TAXI RANK .TURN RIGHT INTO TSAMAYA ROAD PROCEED AND TURN RIGHT INTO PHIRI STREET PROCEED TURN LEFT INTO HINTER LAND DRIVE PROCEED AND TURN LEFT INTO BROADWAY DRIVE ,PROCEED AND JOIN PHATUDI STREET,PROCEED TURN LEFT INTO TSAMAYA ROAD ,PROCEED NAD TURN LEFT INTO THE DENNEBOOM MAIN TAXI RANK.DROP OFF AND LOAD.
- 7.1.1.3 NELLMAPIUS MAIN TAXI RANK (Origin), PRETORIA BLOED STREET MAIN TAXI RANK (Destination) -GPTSHMATA1907A1(1000PN10010L00052073)FROM NELLMIPIUS TAXI RANK, LOAD, PROCEED ALWYN STREET,

TURN RIGHT INTO OLD PRETORIA ROAD, PROCEED TRURN RIGHT INTO SILVERTON OAKLAND ROAD, PROCEED TO STORMVOEL ROAD, PROCEED TO MICHAEL BRINK ROAD, PROCEED AND TURN LEFT INTO H.F. VERWOED DRIVE, PROCEED AND TURN RIGHT INTO DOCTOR SAVAGE ROAD, PROCEDD TO BLOED STREET RANK OFFLOAD AND LOAD ALL THE WAY.

RETURN ROUTE:

FROM BLOED STREET TAXI RANK, TURN RIGHT INTO BOOM STREET, PROCEED TO DR SALVAGE ROAD, TURN LEFT INOT VOORTREKKER ROAD, PROCEED TURN RIGHT INTO FREDERIKA STREET, PROCEED AND TURN RIGHT INTO FRATES DRIVE, TURN LEFT INTO MICHAEL BRINK STREET, PROCEED TO STORMVOEL ROAD, PROCEED AND TURN RIGHT INTO SILVERTON AUCKLAND ROAD, PROCEED AND TURN RIGHT INTO PRETORIA ROAD, PROCEED AND TURN LEFT INTO ALWYN ROAD, PROCEED AND ENTER NELLMAPIUS TAXI RANK, OFFLOAD AND LOAD ALL THE WAY.

7.1.1.3 DENNEBOOM STATION MAIN TAXI RANK (Origin), BUFFERZONE/IKAGENG/PHOMOLONG/MAMELODI EXTENSION 6 TEMPORARY ALLOCATED TAXI RANK (Destination) -GPTSHMATA1908(1001MY1000GX00052074)FROM DENNEBOOM STATION MAIN TAXI RANK, LOAD, TURN RIGHT INTO TSAMAYA ROAD PROCEED INTO SERAPENG STREET, PASS MAMELODI DAY HOSPITAL PROCEED ,TURN LEFT INTO MOTIMALENYORA STREET, DROP OFF AND LOAD,PROCEED AND TURN RIGHT INTO POLOMETSI STREET, DROP OFF AND LOAD,TURN RIGHT INTO MOLOKOLOKO STREET DROP OFF AND LOAD ,PROCEED TURN RIGHT INTO HINTER LAND DRIVE,PROCEED AND PASS HANS STRYDOM ROAD, DROP OFF AND LOAD,PROCEED AND CHANGE INTO MOHWELERENG STREET PROCEED UP TO HANS STRYDOM ROAD DROP OFF AND LOAD.

RETURN BACK USING THE SAME ROUTES LOAD.

7.1.1.3 NELLMAPIUS MAIN TAXI RANK (Origin), BOSMAN STATION TAXI RANK (Destination) -GPTSHMATA1906(1000PN10012J00052071)FROM NELLMAPIUS TAXI RANK, LOAD, PROCEED TO ALWYN STREET, TURN LEFT INTO LESEDI STREET, PROCEED TO OLD PRETORIA ROAD, TURN LEFT INTO SIMON VERMOTEN, PROCEED AND TURN RIGHT INTO N4, PROCEED TO PRETORIUS STREET, TURN LEFT INTO PAUL KRUGER STREET,TURN RIGHT INTO SCHIDING STREET,PROCEED TO BOSMAN STATION, OFFLOAD,

RETURN BY TURNING RIGHT INTO JACOB MAREE STREET, TURN RIGHT INTO SCHOEMAN STREET, BACK INTO N4 EAST, PROCEED TURN LEFT INTO SIMON VERMOTEN, PROCEED AND TURN RIGHT INTO OLD PRETORIA ROAD, PROCEED AND ENTER NELLMAPIUS TAXI RANK, OFFLOAD AND LOAD ALL THE WAY.

7.1.1.3 NELLMAPIUS MAIN TAXI RANK (Origin), PRETORIA BLOED STREET MAIN TAXI RANK (Destination) -GPTSHMATA1907(1000PN1001OL00052072)FROM NELLMIPIUS TAXI RANK, LOAD, PROCEED INTO ALWYN STREET, TURN RIGHT INTO OLD PRETORIA ROAD, PROCEED AND TURN LEFT INTO WATERMEYER ROAD, PROCEED AND TURN RIGHT INTO N4 WEST, PROCEED TO PRETORIA STREET, PROCEED AND TURN RIGHT INTO BEATRICE STREET, PROCEEDAND TURN LEFT INTO DR SALVAGE ROAD, PROCEED TO BLOED STREET, OFFLOAD AND LOAD ALL THE WAY.

RETURN ROUTE:

FROM BLOED STREET, LOAD, TURN RIGHT INTO BOOM STREET, PROCEED AND TURN RIGHT INTO PRINSLOO STREET, PROCEED AND TURN RIGHT INOT PRINSLOO STREET, PROCEED AND TURN LEFT INTO WATERMEYER ROAD, PROCEED AND TURN RIGHT INTO PRETORIA ROAD, PROCEED AND TURN LEFT INTO ALWYN STREET, PROCEED AND ENTER NELLMAPIUS TAXI RANK, OFFLOAD AND LOAD ALL THE WAY.

7.1.1.3 NELLMAPIUS TAXI RANK (Origin), MARABASTAD\JERUSELEM TAXI RANK (Destination) -GPTSHMATA1904(1000PO1001IF00052069)FROM NELLMAPIUS TOWNSHIP MAIN TAXI RANK, LOAD, PROCEED TO ALWYN STREET, TURN RIGHT INTO OLD PRETORIA STREET,TURN RIGHT INTO HANS STRYDOM, TURN RIGHT INTO N4 WEST,PROCEED TO PRETORIUS STREET, PROCEED AND TURN RIGHT INTO BOSMAN STREET,PROCEED TURN LEFT INTO BLOEDSTREET, PROCEED TURN RIGHT INTO JERUSALEM STREET, PROCEED AND ENTER JERUSALEM TAXI RANK, OFFLOAD AND LOAD.

RETURN ROUTE:

FROM JERUSALEM TAXI RANK, LOAD, PROCEED TO BOOM STREET, PROCEED AND TURN RIGHTY INTO ANDRIES STREET, PROCEED AND TUR NLEFT INTO SCHOEMAN STREET, PROCEED TO N2 EAST, PROCEED, TURN HANS STRYDOM STREET, PROCEED AND TURN LEFT INTO OLD PRETORIA ROAD, PROCEED AND TURN ALWYN STREET, PROCEED AND ENTER NELLMAPIUS TOWN, OFFLAOD AND LOAD ALL THE WAY.

7.1.1.3 NELLMAPIUS MAIN TAXI RANK (Origin), PRINSLOO TEMPORARY ALLOCATED TAXI RANK (Destination) -GPTSHMATA1905(1000PN1000LT00052070)FROM NELLMAPIUS MAIN TAXI RANK, LOAD, PROCEED TO ALWYN STREET, TURN RIGHT INTO OLD PRETORIA ROAD, PROCEED TO CHURCH STREET, PROCEED AND TUR NLEFT IJNTO PRINSLOO STREET, TURN RIGHT INTO PRETORIA STREET, PROCEED AND TURN RIGHT INTO 222 VANDERWALT STREET, PROCEED TO BLOED TAXI RANK, OFFLOAD, PROCEED AND TURN RIGHT INTO BOOM STREET, PROCEED INTO PRINSLOO STREET, AND ENTER PRINSLOO STREET TEMPORARY RANK, OFFLOAD AND LOAD ALL THE WAY.

RETURN ROUTE:

FROM PRINSLOO STREET TEMPORARY TAXI RANK, LOAD, PROCEED AND TURN LEFT INTO CHURCH STREET, PROCEED TO OLD PRETORIA ROAD, PROCEED AND TURN LEFT INTO ALWYN STREET, AND ENTER NELLMAPIUS TAXI RANK, OFFLOAD AND LOAD ALL THE WAY.

7.1.1.4 DENNEBOOM/MAMELODI EAST TAXI RANK (Origin), MARABASTAD VIA GEZINA/SOUTPAN/CHAMBELIN (Destination) - GPTSHMATA1903A3(1001MY1001IF00052051)FROM MAMELODI EAST TAXI RANK, LOAD, TURN LEFT INTO TSAMAYA ROAD, TURN RIGHT INTO CROSS ROAD, PROCEED INTO LEDWABA STREET, PROCEED INTO SIBANDA STREET, TURN RIGHT INTO TSAMAYA ROAD, PASS DENNEBOOM TAXI RANK, PROCEED TO STORMVEOL ROAD, PROCEED TO MICHAEL BRINK STREET, TURN LEFT INTO D.F. MALAN, TURN RIGHT INTO H.F VERWOED DRIVE, PROCEED AND TURN RIGHT INTO DR SALVAGE ROAD, PROCEED TURN LEFT INTO BLOED STREET, PROCEED TURN RIGHT INTO JERUSALEM STREET, PROCEED AND ENTER JERUSALEM TAXI RANK, OFFLOAD AND LOAD ALL THE WAY.

RETURN ROUTE:

FROM JERUSALEM TAXI RANK, LOAD, PROCEED TO BOOM STREET, PROCEED AND TURN LEFT INTO DR SALVAGE STREET, PROCEED AND TURN LEFT INTO VOORTREKKER ROAD, PROCEED TURN RIGHT INTO FREDERIKA STREET, PROCEED AND TURN RIGHT INTO FRATES STREET, PROCEED AND TURN LEFT INTO MICHAEL BRINK, PROCEED TO STORMVOEL ROAD, PROCEED AND TURN RIGHT INTO MASAKHANE ROAD, PROCEED INTO TSAMAYA ROAD, TURN LEFT INTO SIBANDA STREET, TURN RIGHT INTO LEDWABA STREET, PROCEED INTO CROSS ROAD, PROCEED AND TURN LEFT INTO TSAMAYA ROAD, PROCEED AND ENTER MAMELODI EAST TAXI RANK, OFFLOAD AND ALL THE WAY.

7.1.1.4 DENNEBOOM/MAMELODI EAST TAXI RANK (Origin), MARABASTAD VIA GEZINA/SOUTPAN/CHAMBELIN (Destination) - GPTSHMATA1903A4(1001MY1001IF00052052)FROM MAMELODI EAST TAXI RANK, LOAD, TURN LEFT INTO TSAMAYA ROAD, TURN RIGHT INTO CROSS ROAD, PROCEED INTO LEDWABA STREET, PROCEED INTO SIBANDA STREET, TURN RIGHT INTO TSAMAYA ROAD, PASS DENNEBOOM TAXI RANK, PROCEED TO STORMVEOL ROAD, TURN LEFT INTO SOUTPAN ROAD, PROCEED TO DR SALVAGE ROAD, PROCEED STRAIGHT INTO BLOED STREET, OFFLOAD AND LOAD, PROCEED AND TURN RIGHT INTO JERUSALEM STREET, PROCEED AND ENTER MARABASTAD MAIN TAXI RANK, OFFLOAD AND LOAD.

RETURN USING SAME ROUTE

7.1.1.4 DENNEBOOM/MAMELODI EAST TAXI RANK (Origin), MARABASTAD VIA GEZINA/SOUTPAN/CHAMBELIN (Destination) - GPTSHMATA1903A1(1001MY1001IF00052044)FROM DENNEBOOM TAXI RANK, LOAD, TURN LEFT INTO TSAMAYA ROAD, PROCEED TO STORMVOEL, PROCEED AND TURN LEFT INTO SOUTPAN ROAD, PROCEED TO BLOED STREET, OFFLOAD ONLY, TURN RIGHT INTO JERUSALEM STREET, PROCEED AND ENTER JERUSALEM TAXI RANK, OFFLOAD AND LOAD ALL THE WAY.

RETURN ROUTE:

FROM JERUSALEM TAXI RANK, LOAD, TURN RIGHT INTO BOOM STREET, PROCEED TO DR SALVAGE, PROCEED TO SOUTPAN ROAD, PROCEED AND TURN LEFT INTO SOUTPAN, PROCEED INTO MICHAEL BRINK, PROCEED TO STORMVOEL, PROCEED TO MASAKHANE ROAD, PROCEED AND TURN RIGHT INTO ZASM STREET, TURN RIGHT INTO MASAKHANE STREET, PROCEED AND ENTER DENNEBOOM TAXI RANK, OFFLOAD AND LOAD ALL THE WAY.

7.1.1.4 DENNEBOOM/MAMELODI EAST TAXI RANK (Origin), MARABASTAD VIA GEZINA/SOUTPAN/CHAMBELIN (Destination) - GPTSHMATA1903A2(1001MY1001IF00052045)FROM DENNEBOOM TAXI RANK, TURN RIGHT INTO TSAMAYA ROAD, PROCEED TO STORMVOEL ROAD,PROCEED TO MICHAEL BRINK, TURN LEFT INTO CHAMBERLIAN ROAD, PROCEED TURN RIGHT INTO SOUTPAN ROAD,PROCEED TO BLOED STREET, OFFLOAD ONLY, TURN RIGHT INTO JERUSALEM STREET, PROCEED AND ENTER JERUSALEM TAXI RANK, OFFLOAD AND LOAD ALL THE WAY.

RETURN ROUTE:

FROM JERUSALEM TAXI RANK, LOAD, TURN RIGHT INTO BOOM STREET, PROCEED TO DR SALVAGE, PROCEED TO SOUTPAN ROAD, PROCEED AND TURN LEFT INTO SOUTPAN, PROCEED TO STORMVOEL, PROCEED TO MASAKHANE ROAD, PROCEED AND TURN RIGHT INTO ZASM STREET, TURN RIGHT INTO MASAKHANE STREET, PROCEED AND ENTER DENNEBOOM TAXI RANK, OFFLOAD AND LOAD ALL THE WAY

7.1.1.4 DENNEBOOM STATION MAIN TAXI RANK (Origin), BOSMAN STATION TAXI RANK (Destination) -

GPTSHMATA1902(1001MY1001K100052041)FROM DENNEBOOM STATION MAIN TAXI RANK, LOAD, PROCEED STRAIGHT INTO MASAKHANE ROAD, PROCEED STRAIGHT INTO WATLOO ROAD, PROCEED STRAIGHT INTO WATERMEYER ROAD, PROCEED AND TURN RIGHT INTO N4 WEST, PROCEED STRAIGHT INTO PRETORIUS STREET, PROCEED AND TURN LEFT INTO GORDON ROAD, LOAD AND OFFLOAD, PROCEED AND TURN RIGHT INTO DUNCAN STREET, OFFLOAD ONLY, PROCEED AND TURN RIGHT INTO LYNWOOD ROAD, LOAD AND OFFLOAD, PROCEED AND TURN RIGHT INTO PARK STREET, OFFLOAD, PROCEED AND TURN RIGHT INTO PARK STREET, OFFLOAD, PROCEED AND TURN RIGHT INTO STADIUM, PROCEED AND TURN LEFT INTO ANDRIES STREET OFFLOAD PROCEED AND TURN RIGHT INTO BOSMAN STATION MAIN TAXI RANK, LOAD AND OFFLOAD.

RETURN USING SAME ROUTE:

7.1.1.4 DENNEBOOM/MAMELODI EAST TAXI RANK (Origin), MARABASTAD VIA GEZINA/SOUTPAN/CHAMBELIN (Destination) - GPTSHMATA1903(1001MY1001IF00052042)(A) FROM DENNEBOOM TAXI RANK, LOAD, TURN LEFT INTO TSAMAYA ROAD, PROCEED TO STORMVEOL ROAD, PROCEED TO MICHAEL BRINK STREET, TURN LEFT INTO D.F. MALAN, TURN RIGHT INTO H.F VERWOED DRIVE, PROCEED AND TURN RIGHT INTO DR SALVAGE ROAD, PROCEED TURN LEFT INTO BLOED STREET, PROCEED TURN RIGHT INTO JERUSALEM STREET, PROCEED AND ENTER JERUSALEM TAXI RANK, OFFLOAD AND LOAD ALL THE WAY.

RETURN ROUTE:

FROM JERUSALEM TAXI RANK, LOAD, PROCEED TO BOOM STREET, PROCEED AND TURN LEFT INTO DR SALVAGE STREET, PROCEED AND TURN LEFT INTO VOORTREKKER ROAD, PROCEED TURN RIGHT INTO FREDERIKA STREET, PROCEED AND STURN RIGHT INTO FRATES STREET, PROCED AND TURN LEFT INTO MICHAEL BRIK, PROCEED TO STORMVOEL ROAD, PROCEED AND TURN RIGHT INTO MASAKHANE ROAD, PROCEED AND TURN RIGHT INTO ZASM STREET, TURN RIGHT INTO MASAKHANE STREET, PROCEED AND ENTER DENNEBOOM TAXI RANK, OFFLOAD AND LOAD ALL THE WAY.

7.1.1.4 DENNEBOOM STATION MAIN TAXI RANK (Origin), PRETORIA BLOED STREET MAIN TAXI RANK (Destination) -GPTSHMATA1901(1001MY1001OL00052037)FROM DENNEBOOM/MAMELODI EAST TAXI RANK, LOAD, TURN LEFT INTO TSAMAYA ROAD,PROCEED TO WATLOO ROAD, TURN RIGHT INTO OLD PRETORIA ROAD, PROCEED INTO CHURCH STREET, PROCEED AND TURN LEFT INTO PRINSLOO STREET,TURN RIGHT INTO PRETORIUS STREET, TURN RIGHT INTO VANDER WALT STREET, PROCEED AND TURN RIGHT INTO BLOED STREET TAXI RANK, OFFLOAD AND LOAD. OFFLOAD AND LOAD ALL THE WAY.

RETURN ROUTE:

FROM BLOED STREET MAIN TAXI RANK, LOAD, TURN RIGHT INTO PRINSLOO STREET, PROCEED AND TURN LEFT INTO VERMELEUN STREET, PROCEED INTO CHURCH STREET, PROCEED TO OLD PRETORIA ROAD, PROCEED AND TURN LEFT INTO WATLOO ROAD, TURN INTO ZASM STREET, TURN INTO MASAKHANE ROAD, PROCEED AND ENTER DENNEBOOM/ MAMELODI EAST TAXI RANK, OFFLOAD AND LOAD ALL THE WAY.

7.1.1.4 DENNEBOOM\MAMELODI MAIN TAXI RANK (Origin), PRETORIA CBD (Destination) -GPTSHMATA1901A1(1001MY1001OL00052038)ALTERNATIVE 1. FROM DENNEBOOM STATION MAIN TAXI RANK, PROCEED AND JOIN PRETORIUS STREET, COLBAYN, PROCEED AND TURN LEFT INTO HEMILTON ROAD, TURN RIGHT IN EASLYN STREET, PROCEED TO SUNNYSIDE, JOIN SKINNER STREET, TURN RIGHT VAN DER WALT STRET, PROCEED INTO BLOED STREET, PROCEED TO BLOED STREET MAIN TAXI RANK, OFFLOAD ONLY,

RETURN ROUTE:

FROM BLOED STREET MAIN TAXI RANK, TURN RIGHT INTO BOOM STREET, TURN RIGHT INTO PRINSLOO STREET, LOAD, PROCEED AND TURN LEFT INTO SCHOEMAN STREET, PROCEED STRAIGHT INTO N4 EAST, TURN LEFT INTO WATERMEYER STREET, PROCEED STRAIGHT INTO WATLOO ROAD, PROCEED AND TURN LEFT INTO ZASM STREET, PROCEED AND TURN RIGHT INTO MASAKHANE STREET, PROCEED AND ENTER DENNEBOOM STATION MAIN TAXI RANK. OFFLOAD AND LOAD.

- 7.1.1.4 DENNEBOOM/MAMELODI EAST TAXI RANK (Origin), Cullinan (Oak Ave & R513) (Destination) -GPTSH(MATA)1930(1001QA1000Q210120460)FROM DENNEBOOM/ MAMELODI EAST TAXI RANK LOAD, TURN RIGHT INTO TSAMAYA ROAD, PROCEED AND TURN LEFT INTO BAVIAAN ROAD, PROCEED AND RIGHT INTO CULLINAN ROAD, PROCEED STRAIGHT INTO CULLINAN SHOPPING CENTRE DROP OFF AND LOAD, AND RETURN BACK SAME ROUTE TO DENNEBOOM /MAMELODI EAST TAXI RANK.
- 7.1.1.4 DENNEBOOM STATION MAIN TAXI RANK (Origin), Ga-Kgapane (Duiwelskloof) (Destination) -GPTSH(MATA)1939(1001MY1208Q810278267)DENNEBOOM /MAMELODI EAST TAXI RANK. GA-KGAPANE MAIN TAXI RANK FROM DENNEBOOM/MAMELODI EAST TAXI RANK, LOAD, TURN LEFT INTO TSAMAYA ROAD, PROCEED STRAIGHT AND JOIN STORMVOEL ROAD, TURN RIGHT INTO N1 NORTH, OFFRAMP INTO TZANEEN ROAD, PROCEED AND PASS PIETERSBURG, TURN RIGHT INTO SOLOMON DALE ROAD, PROCEED AND PASS MOEKETSI RAILWAY STATION, JOIN DUIWELKLOOF ROAD, TURN LEFT INTO MODJADJI DRIVE, TURN LEFT INTO GA-KGAPANE MAIN TAXI RANK. OFF-LOAD AND LOAD. RETURN BACK SAME ROUTE TO

DENNEBOOM /MAMELODI EAST TAXI RANK.

	1) AOGPGP0127661 9	2) TUNGWANE JOSEPH MAKETOANE 7903105842080	3) 36835 LUSAKE STREET, MAMELODI EAST, TSHWANE, 0122 MAMELODI AMALGAMATED TAXI ASSOCIATION	
	4) not available	New OL	5) 1 x 15 (Seating)	
	6)		Gazette Number: GPGTSHW914 (17 Jul 2019)	
7.1.) Proposed List of Routes				

7.1.1.) Minibus taxi-type service

7.1.1.1. DENNEBOOM STATION MAIN TAXI RANK (Origin), NELLMAPIUS\EXT1,2,3,4 (Destination) -GPTSHMATA1916(1001MY1001PO00052312)FROM DENNEBOOM STATION MAIN TAXI RANK .TURN LEFT INTO MASAKHANE ROAD,JOIN SIMON VERMOOTEN ROAD,DROP OFF AND LOAD,TURN LEFT INTO PRETORIA ROAD,TURN LEFT INTO LOV DRIVE AVENUE INTO NELLMAPIUS. DROP OFF AND LOAD.

RETURN BACK THE SAME ROUTES.

7.1.1.2. DENNEBOOM/MAMELODI EAST TAXI RANK (Origin), TEMBISA OAKMOOR TAXI RANK (Destination) -GPTSHMATA1932A1(1001MY1001MK10052127)FROM DENNEBOOM/MAMELODI EAST TAXI RANK LOAD, PROCEED AND JOIN MASAKHANE ROAD, PROCEED AND JOIN WATLOO ROAD, PROCEED AND JOIN WATER MEYER ROAD, TURN RIGHT INTO N4 WEST, PROCEED AND TURN LEFT INTO N1 SOUTH, PROCEED TURN LEFT INTO BOTHA AVENUE, DROP OFF AT IRENE STATION, PROCEED AND JOIN IRENE ROAD, PROCEED STRAIGHT UNTIL AT OLIFANTS FONTEIN ROAD DROP OFF, PROCEED AND PASS TEMBISA HOSPITAL DROP OFF, PROCEED AND JOIN BRIAN MAZIBUKO STREET, PROCEED STRAIGHT INTO TEMBISA OAKMOOR TAXI RANK DROP OFF AND LOAD.

RETURN BACK THE SAME ROUTE.

7.1.1.3. DENNEBOOM\MAMELODI MAIN TAXI RANK (Origin), PRETORIA CBD (Destination) -GPTSHMATA1901A1(1001MY1001OL00052038)ALTERNATIVE 1. FROM DENNEBOOM STATION MAIN TAXI RANK, PROCEED AND JOIN PRETORIUS STREET, COLBAYN, PROCEED AND TURN LEFT INTO HEMILTON ROAD, TURN RIGHT IN EASLYN STREET, PROCEED TO SUNNYSIDE, JOIN SKINNER STREET, TURN RIGHT VAN DER WALT STRET, PROCEED INTO BLOED STREET, PROCEED TO BLOED STREET MAIN TAXI RANK, OFFLOAD ONLY,

RETURN ROUTE:

FROM BLOED STREET MAIN TAXI RANK, TURN RIGHT INTO BOOM STREET, TURN RIGHT INTO PRINSLOO STREET, LOAD, PROCEED AND TURN LEFT INTO SCHOEMAN STREET, PROCEED STRAIGHT INTO N4 EAST, TURN LEFT INTO WATERMEYER STREET, PROCEED STRAIGHT INTO WATLOO ROAD, PROCEED AND TURN LEFT INTO ZASM STREET, PROCEED AND TURN RIGHT INTO MASAKHANE STREET, PROCEED AND ENTER DENNEBOOM STATION MAIN TAXI RANK. OFFLOAD AND LOAD.

7.1.1.4. DENNEBOOM STATION MAIN TAXI RANK (Origin), PRETORIA BLOED STREET MAIN TAXI RANK (Destination) -GPTSHMATA1901(1001MY1001OL00052037)FROM DENNEBOOM/MAMELODI EAST TAXI RANK, LOAD, TURN LEFT INTO TSAMAYA ROAD,PROCEED TO WATLOO ROAD, TURN RIGHT INTO OLD PRETORIA ROAD, PROCEED INTO CHURCH STREET, PROCEED AND TURN LEFT INTO PRINSLOO STREET,TURN RIGHT INTO PRETORIUS STREET, TURN RIGHT INTO VANDER WALT STREET, PROCEED AND TURN RIGHT INTO BLOED STREET TAXI RANK, OFFLOAD AND LOAD. OFFLOAD AND LOAD ALL THE WAY.

RETURN ROUTE:

FROM BLOED STREET MAIN TAXI RANK, LOAD, TURN RIGHT INTO PRINSLOO STREET, PROCEED AND TURN LEFT INTO VERMELEUN STREET, PROCEED INTO CHURCH STREET, PROCEED TO OLD PRETORIA ROAD, PROCEED AND TURN LEFT INTO WATLOO ROAD, TURN INTO ZASM STREET, TURN INTO MASAKHANE ROAD, PROCEED AND ENTER DENNEBOOM/ MAMELODI EAST TAXI RANK, OFFLOAD AND LOAD ALL THE WAY.

7.1.1.5. DENNEBOOM/MAMELODI EAST TAXI RANK (Origin), MARABASTAD VIA GEZINA/SOUTPAN/CHAMBELIN (Destination) - GPTSHMATA1903(1001MY1001IF00052042)(A) FROM DENNEBOOM TAXI RANK, LOAD, TURN LEFT INTO TSAMAYA ROAD, PROCEED TO STORMVEOL ROAD, PROCEED TO MICHAEL BRINK STREET, TURN LEFT INTO D.F. MALAN, TURN RIGHT INTO H.F VERWOED DRIVE, PROCEED AND TURN RIGHT INTO DR SALVAGE ROAD, PROCEED TURN LEFT INTO BLOED STREET, PROCEED TURN RIGHT INTO JERUSALEM STREET, PROCEED AND ENTER JERUSALEM TAXI RANK, OFFLOAD AND LOAD ALL THE WAY.

RETURN ROUTE:

FROM JERUSALEM TAXI RANK, LOAD, PROCEED TO BOOM STREET, PROCEED AND TURN LEFT INTO DR SALVAGE STREET, PROCEED AND TURN LEFT INTO VOORTREKKER ROAD, PROCEED TURN RIGHT INTO FREDERIKA STREET, PROCEED AND STURN RIGHT INTO FRATES STREET, PROCED AND TURN LEFT INTO MICHAEL BRIK, PROCEED TO STORMVOEL ROAD, PROCEED AND TURN RIGHT INTO MASAKHANE ROAD, PROCEED AND TURN RIGHT INTO ZASM STREET, TURN RIGHT INTO MASAKHANE STREET, PROCEED AND ENTER DENNEBOOM TAXI RANK, OFFLOAD AND LOAD ALL THE WAY.

7.1.1.6. DENNEBOOM STATION MAIN TAXI RANK (Origin), BOSMAN STATION TAXI RANK (Destination) -GPTSHMATA1902(1001MY1001K100052041)FROM DENNEBOOM STATION MAIN TAXI RANK, LOAD, PROCEED STRAIGHT INTO MASAKHANE ROAD, PROCEED STRAIGHT INTO WATLOO ROAD, PROCEED STRAIGHT INTO WATERMEYER ROAD, PROCEED AND TURN RIGHT INTO N4 WEST, PROCEED STRAIGHT INTO PRETORIUS STREET, PROCEED AND TURN LEFT INTO GORDON ROAD, LOAD AND OFFLOAD, PROCEED AND TURN RIGHT INTO DUNCAN STREET, OFFLOAD ONLY, PROCEED AND TURN RIGHT INTO LYNWOOD ROAD, LOAD AND OFFLOAD, PROCEED AND TURN RIGHT INTO PARK STREET, OFFLOAD, PROCEED AND TURN RIGHT STADIUM, PROCEED AND TURN LEFT INTO ANDRIES STREET OFFLOAD PROCEED AND TURN RIGHT INTO BOSMAN STATION MAIN TAXI RANK, LOAD AND OFFLOAD.

RETURN USING SAME ROUTE:

7.1.1.7. DENNEBOOM/MAMELODI EAST TAXI RANK (Origin), MARABASTAD VIA GEZINA/SOUTPAN/CHAMBELIN (Destination) - GPTSHMATA1903A2(1001MY1001IF00052045)FROM DENNEBOOM TAXI RANK, TURN RIGHT INTO TSAMAYA ROAD, PROCEED TO STORMVOEL ROAD,PROCEED TO MICHAEL BRINK, TURN LEFT INTO CHAMBERLIAN ROAD, PROCEED TURN RIGHT INTO SOUTPAN ROAD,PROCEED TO BLOED STREET, OFFLOAD ONLY, TURN RIGHT INTO JERUSALEM STREET, PROCEED AND ENTER JERUSALEM TAXI RANK, OFFLOAD AND LOAD ALL THE WAY.

RETURN ROUTE:

FROM JERUSALEM TAXI RANK, LOAD, TURN RIGHT INTO BOOM STREET, PROCEED TO DR SALVAGE, PROCEED TO SOUTPAN ROAD, PROCEED AND TURN LEFT INTO SOUTPAN, PROCEED TO STORMVOEL, PROCEED TO MASAKHANE ROAD, PROCEED AND TURN RIGHT INTO ZASM STREET, TURN RIGHT INTO MASAKHANE STREET, PROCEED AND ENTER DENNEBOOM TAXI RANK, OFFLOAD AND LOAD ALL THE WAY

7.1.1.8. DENNEBOOM/MAMELODI EAST TAXI RANK (Origin), MARABASTAD VIA GEZINA/SOUTPAN/CHAMBELIN (Destination) - GPTSHMATA1903A1(1001MY1001IF00052044)FROM DENNEBOOM TAXI RANK, LOAD, TURN LEFT INTO TSAMAYA ROAD, PROCEED TO STORMVOEL, PROCEED AND TURN LEFT INTO SOUTPAN ROAD, PROCEED TO BLOED STREET, OFFLOAD ONLY, TURN RIGHT INTO JERUSALEM STREET, PROCEED AND ENTER JERUSALEM TAXI RANK, OFFLOAD AND LOAD ALL THE WAY.

RETURN ROUTE:

FROM JERUSALEM TAXI RANK, LOAD, TURN RIGHT INTO BOOM STREET, PROCEED TO DR SALVAGE, PROCEED TO SOUTPAN ROAD, PROCEED AND TURN LEFT INTO SOUTPAN, PROCEED INTO MICHAEL BRINK, PROCEED TO STORMVOEL, PROCEED TO MASAKHANE ROAD, PROCEED AND TURN RIGHT INTO ZASM STREET, TURN RIGHT INTO MASAKHANE STREET, PROCEED AND ENTER DENNEBOOM TAXI RANK, OFFLOAD AND LOAD ALL THE WAY.

7.1.1.9. DENNEBOOM/MAMELODI EAST TAXI RANK (Origin), MARABASTAD VIA GEZINA/SOUTPAN/CHAMBELIN (Destination) - GPTSHMATA1903A4(1001MY1001IF00052052)FROM MAMELODI EAST TAXI RANK, LOAD, TURN LEFT INTO TSAMAYA ROAD, TURN RIGHT INTO CROSS ROAD, PROCEED INTO LEDWABA STREET, PROCEED INTO SIBANDA STREET, TURN RIGHT INTO TSAMAYA ROAD, PASS DENNEBOOM TAXI RANK, PROCEED TO STORMVEOL ROAD, TURN LEFT INTO SOUTPAN ROAD, PROCEED TO DR SALVAGE ROAD, PROCEED STRAIGHT INTO BLOED STREET, OFFLOAD AND LOAD, PROCEED AND TURN RIGHT INTO JERUSALEM STREET, PROCEED AND ENTER MARABASTAD MAIN TAXI RANK, OFFLOAD AND LOAD.

RETURN USING SAME ROUTE

7.1.1.1 DENNEBOOM/MAMELODI EAST TAXI RANK (Origin), MARABASTAD VIA GEZINA/SOUTPAN/CHAMBELIN (Destination) - GPTSHMATA1903A3(1001MY1001IF00052051)FROM MAMELODI EAST TAXI RANK, LOAD, TURN LEFT INTO TSAMAYA ROAD, TURN RIGHT INTO CROSS ROAD, PROCEED INTO LEDWABA STREET, PROCEED INTO SIBANDA STREET, TURN RIGHT INTO TSAMAYA ROAD, PASS DENNEBOOM TAXI RANK, PROCEED TO STORMVEOL ROAD, PROCEED TO MICHAEL BRINK STREET, TURN LEFT INTO D.F. MALAN, TURN RIGHT INTO H.F VERWOED DRIVE, PROCEED AND TURN RIGHT INTO DR SALVAGE ROAD, PROCEED TURN LEFT INTO BLOED STREET, PROCEED TURN RIGHT INTO JERUSALEM STREET, PROCEED AND ENTER JERUSALEM TAXI RANK, OFFLOAD AND LOAD ALL THE WAY.

RETURN ROUTE:

FROM JERUSALEM TAXI RANK, LOAD, PROCEED TO BOOM STREET, PROCEED AND TURN LEFT INTO DR SALVAGE STREET, PROCEED AND TURN LEFT INTO VOORTREKKER ROAD, PROCEED TURN RIGHT INTO FREDERIKA STREET, PROCEED AND TURN RIGHT INTO FRATES STREET, PROCEED AND TURN LEFT INTO MICHAEL BRINK, PROCEED TO STORMVOEL ROAD, PROCEED AND TURN RIGHT INTO MASAKHANE ROAD, PROCEED INTO TSAMAYA ROAD, TURN LEFT INTO SIBANDA STREET, TURN RIGHT INTO LEDWABA STREET, PROCEED INTO CROSS ROAD, PROCEED AND TURN LEFT INTO TSAMAYA ROAD, PROCEED AND ENTER MAMELODI EAST TAXI RANK, OFFLOAD AND ALL THE WAY.

7.1.1.1 NELLMAPIUS MAIN TAXI RANK (Origin), PRINSLOO TEMPORARY ALLOCATED TAXI RANK (Destination) -GPTSHMATA1905(1000PN1000LT00052070)FROM NELLMAPIUS MAIN TAXI RANK, LOAD, PROCEED TO ALWYN STREET, TURN RIGHT INTO OLD PRETORIA ROAD, PROCEED TO CHURCH STREET, PROCEED AND TUR NLEFT IJNTO PRINSLOO STREET, TURN RIGHT INTO PRETORIA STREET, PROCEED AND TURN RIGHT INTO VANDERWALT STREET, PROCEED TO BLOED TAXI RANK, OFFLOAD, PROCEED AND TURN RIGHT INTO BOOM STREET, PROCEED INTO PRINSLOO STREET, AND ENTER PRINSLOO STREET TEMPORARY RANK, OFFLOAD AND LOAD ALL THE WAY.

RETURN ROUTE:

FROM PRINSLOO STREET TEMPORARY TAXI RANK, LOAD, PROCEED AND TURN LEFT INTO CHURCH STREET, PROCEED TO OLD PRETORIA ROAD, PROCEED AND TURN LEFT INTO ALWYN STREET, AND ENTER NELLMAPIUS TAXI RANK, OFFLOAD AND LOAD ALL THE WAY.

7.1.1.1 NELLMAPIUS TAXI RANK (Origin), MARABASTAD\JERUSELEM TAXI RANK (Destination) -GPTSHMATA1904(1000PO1001IF00052069)FROM NELLMAPIUS TOWNSHIP MAIN TAXI RANK, LOAD, PROCEED TO ALWYN STREET, TURN RIGHT INTO OLD PRETORIA STREET,TURN RIGHT INTO HANS STRYDOM, TURN RIGHT INTO N4 WEST,PROCEED TO PRETORIUS STREET, PROCEED AND TURN RIGHT INTO BOSMAN STREET,PROCEED TURN LEFT INTO BLOEDSTREET, PROCEED TURN RIGHT INTO JERUSALEM STREET, PROCEED AND ENTER JERUSALEM TAXI RANK, OFFLOAD AND LOAD.

RETURN ROUTE:

FROM JERUSALEM TAXI RANK, LOAD, PROCEED TO BOOM STREET, PROCEED AND TURN RIGHTY INTO ANDRIES STREET, PROCEED AND TUR NLEFT INTO SCHOEMAN STREET, PROCEED TO N2 EAST, PROCEED, TURN HANS STRYDOM STREET, PROCEED AN D TURN LEFT INTO OLD PRETORIA ROAD, PROCEED AND TURN ALWYN STREET, PROCEED AND ENTER NELLMAPIUS TOWN, OFFLAOD AND LOAD ALL THE WAY.

7.1.1.1 NELLMAPIUS MAIN TAXI RANK (Origin), PRETORIA BLOED STREET MAIN TAXI RANK (Destination) -GPTSHMATA1907(1000PN1001OL00052072)FROM NELLMIPIUS TAXI RANK, LOAD, PROCEED INTO ALWYN STREET, TURN RIGHT INTO OLD PRETORIA ROAD, PROCEED AND TURN LEFT INTO WATERMEYER ROAD, PROCEED AND TURN RIGHT INTO N4 WEST, PROCEED TO PRETORIA STREET, PROCEED AND TURN RIGHT INTO BEATRICE STREET, PROCEEDAND TURN LEFT INTO DR SALVAGE ROAD, PROCEED TO BLOED STREET, OFFLOAD AND LOAD ALL THE WAY.

RETURN ROUTE:

FROM BLOED STREET, LOAD, TURN RIGHT INTO BOOM STREET, PROCEED AND TURN RIGHT INTO PRINSLOO STREET, PROCEED AND TURN RIGHT INOT PRINSLOO STREET, PROCEED AND TURN LEFT INTO WATERMEYER ROAD, PROCEED AND TURN RIGHT INTO PRETORIA ROAD, PROCEED AND TURN LEFT INTO ALWYN STREET, PROCEED AND ENTER NELLMAPIUS TAXI RANK, OFFLOAD AND LOAD ALL THE WAY.

7.1.1.1 NELLMAPIUS MAIN TAXI RANK (Origin), BOSMAN STATION TAXI RANK (Destination) -GPTSHMATA1906(1000PN10012J00052071)FROM NELLMAPIUS TAXI RANK, LOAD, PROCEED TO ALWYN STREET, TURN LEFT INTO LESEDI STREET, PROCEED TO OLD PRETORIA ROAD, TURN LEFT INTO SIMON VERMOTEN, PROCEED AND TURN RIGHT INTO N4, PROCEED TO PRETORIUS STREET, TURN LEFT INTO PAUL KRUGER STREET,TURN RIGHT INTO SCHIDING STREET,PROCEED TO BOSMAN STATION, OFFLOAD,

RETURN BY TURNING RIGHT INTO JACOB MAREE STREET, TURN RIGHT INTO SCHOEMAN STREET, BACK INTO N4 EAST, PROCEED TURN LEFT INTO SIMON VERMOTEN, PROCEED AND TURN RIGHT INTO OLD PRETORIA ROAD, PROCEED AND ENTER NELLMAPIUS TAXI RANK, OFFLOAD AND LOAD ALL THE WAY.

7.1.1.1 DENNEBOOM STATION MAIN TAXI RANK (Origin), BUFFERZONE/IKAGENG/PHOMOLONG/MAMELODI EXTENSION 6 TEMPORARY ALLOCATED TAXI RANK (Destination) -GPTSHMATA1908(1001MY1000GX00052074)FROM DENNEBOOM STATION MAIN TAXI RANK, LOAD, TURN RIGHT INTO TSAMAYA ROAD PROCEED INTO SERAPENG STREET, PASS MAMELODI DAY HOSPITAL PROCEED ,TURN LEFT INTO MOTIMALENYORA STREET, DROP OFF AND LOAD,PROCEED AND TURN RIGHT INTO POLOMETSI STREET, DROP OFF AND LOAD,TURN RIGHT INTO MOLOKOLOKO STREET DROP OFF AND LOAD ,PROCEED TURN RIGHT INTO HINTER LAND DRIVE,PROCEED AND PASS HANS STRYDOM ROAD, DROP OFF AND LOAD,PROCEED AND CHANGE INTO MOHWELERENG STREET PROCEED UP TO HANS STRYDOM ROAD DROP

OFF AND LOAD.

RETURN BACK USING THE SAME ROUTES LOAD.

7.1.1.1 NELLMAPIUS MAIN TAXI RANK (Origin), PRETORIA BLOED STREET MAIN TAXI RANK (Destination) -GPTSHMATA1907A1(1000PN10010L00052073)FROM NELLMIPIUS TAXI RANK, LOAD, PROCEED ALWYN STREET, TURN RIGHT INTO OLD PRETORIA ROAD, PROCEED TRURN RIGHT INTO SILVERTON OAKLAND ROAD, PROCEED TO STORMVOEL ROAD, PROCEED TO MICHAEL BRINK ROAD, PROCEED AND TURN LEFT INTO H.F. VERWOED DRIVE, PROCEED AND TURN RIGHT INTO DOCTOR SAVAGE ROAD, PROCEDD TO BLOED STREET RANK OFFLOAD AND LOAD ALL THE WAY.

RETURN ROUTE:

FROM BLOED STREET TAXI RANK, TURN RIGHT INTO BOOM STREET, PROCEED TO DR SALVAGE ROAD, TURN LEFT INOT VOORTREKKER ROAD, PROCEED TURN RIGHT INTO FREDERIKA STREET, PROCEED AND TURN RIGHT INTO FRATES DRIVE, TURN LEFT INTO MICHAEL BRINK STREET, PROCEED TO STORMVOEL ROAD, PROCEED AND TURN RIGHT INTO SILVERTON AUCKLAND ROAD, PROCEED AND TURN RIGHT INTO PRETORIA ROAD, PROCEED AND TURN LEFT INTO ALWYN ROAD, PROCEED AND ENTER NELLMAPIUS TAXI RANK, OFFLOAD AND LOAD ALL THE WAY.

- 7.1.1.1 DENNEBOOM STATION MAIN TAXI RANK (Origin), LION BRIDGE\MOTIMALENYORA\EXT 4 TEMPORARY ALLOCATED TAXI RANK (Destination) - GPTSHMATA1910(1001MY1001MY00052076)FROM DENNEBOOM STATION MAIN TAXI RANK .TURN RIGHT INTO TSAMAYA ROAD PROCEED AND TURN RIGHT INTO PHIRI STREET PROCEED TURN LEFT INTO HINTER LAND DRIVE PROCEED AND TURN LEFT INTO BROADWAY DRIVE ,PROCEED AND JOIN PHATUDI STREET,PROCEED TURN LEFT INTO TSAMAYA ROAD ,PROCEED NAD TURN LEFT INTO THE DENNEBOOM MAIN TAXI RANK.DROP OFF AND LOAD.
- 7.1.1.1 DENNEBOOM STATION MAIN TAXI RANK (Origin), SHELL GARAGE\PHOMOLONG\EXT 6 TEMPORARY ALLOCATED TAXI RANK (Destination) - GPTSHMATA1909(1001MY1000GX00052075)FROM DENNEBOOM STATION MAIN TAXI RANK, LOAD, TURN RIGHT INTO TSAMAYA ROAD PROCEED AND TURN RIGHT INTO HINTER LAND DRIVE PROCEED AND PASS HANS STRYDOM ROAD, DROP OFF AND LOAD,PROCEED AND CHANGE INTO MOHWELERENG STREET PROCEED UP TO HANS STRYDOM ROAD DROP OFF AND LOAD.

RETURN1:

FROM MAHWELERENG TURN LEFT INTO HANS STRYDOM ROAD, PROCEED TURN RIGHT INTO HINTER LAND DRIVE, PROCEED TURN LEFT INTO TSAMAYA ROAD PROCEED TURN LEFT INTO DENNEBOOM MAIN TAXI RANK, DROP OFF AND LOAD.

- 7.1.1.1 DENNEBOOM STATION MAIN TAXI RANK (Origin), MAHUBE\EXT10\EXT17 TEMPORARY ALLOCATED TAXI RANK (Destination) - GPTSHMATA1912(1001MY1000NP00052081)FROM DENNEBOOM STATION MAIN TAXI RANK .TURN RIGHT INTO TSAMAYA ROAD PROCEED AND TURN RIGHT INTO MALULEKE STREET, JOIN HANS STRYDOM,TURN LEFT IN TSAMAYA ROAD PROCEED AND TURN LEFT INTO DENNEBOOM STATION MAIN TAXI RANK.
- 7.1.1.2 DENNEBOOM STATION MAIN TAXI RANK (Origin), PHASE 5\RDP\LUSAKA\EXT1\EXT 5 TEMPORARY ALLOACTED TAXI RANK (Destination) - GPTSHMATA1911(1001MY1205RN00052079)FROM DENNEBOOM STATION MAIN TAXI RANK .TURN RIGHT INTO TSAMAYA ROAD PROCEED AND TURN RIGHT INTO SHILOBANE STREET DROP OFF AND LOAD,PROCEED TURN LEFT INTO HANS STRYDOM ROAD,PROCEED AND TURN RIGHT INTO HECTOR PIETERSON DRIVE DROP OFF AND LOAD.

RETURN BACK USING THE SAME ROUTES.

7.1.1.2 DENNEBOOM STATION MAIN TAXI RANK (Origin), SANDS\KUBONE TEMPORARY ALLOCATED TAXI RANK (Destination) - GPTSHMATA1914(1001MY138AP600052094)FROM DENNEBOOM STATION MAIN TAXI RANK .TURN LEFT INTO TSAMAYA ROAD ,TURN RIGHT INTO MAKHUBELA STREET,DROP OFF AND LOAD ,JOIN KUBONE STREET,PROCEED INTO H.M PITJE STREET,TURN LEFT INTO TSOMO STREET DROP OFF AND LOAD,PROCEED TO BALEBOGENG CENTRE,DROP OFF AND LOAD.

RETURN BACK USING THE SAME ROUTES.

7.1.1.2 DENNEBOOM STATION MAIN TAXI RANK (Origin), SANDS\MASEKO TEMPORARY ALLOCATED TAXI RANK (Destination) - GPTSHMATA1913(1001MY138EEQ00052086)FROM DENNEBOOM STATION MAIN TAXI RANK .TURN RIGHT INTO TSAMAYA ROAD PROCEED AND TURN LEFT INTO DR REBEIRO DRIVE, TURN RIGHT INTO SHABANGU STREET, AND PROCEED PASS MASEKO SHOPPING CENTRE, PROCEED AND JOIN TSOMO

STREET, TURN LEFT INTO SIBANDA STREET, DROP OFF AND LOAD PROCEED TO WATERKLOOF STREET.THEN JOIN TSAMAYA ROAD, DROP OFF AND LOAD, THE PROCEED TO DENNEBOOM STATION MAIN TAXI RANK,

RETURN BACK USING THE SAME ROUTES.

7.1.1.2 DENNEBOOM/MAMELODI EAST TAXI RANK (Origin), WATERKLOOF VIA HYPERAMA (INFORMALTAXI RANK) (Destination) - GPTSHMATA1917(1001MY1205O400052097)FROM DENNEBOOM/MAMELODI EAST TAXI RANK LOAD, PROCEED INTO MASAKHANE ROAD, DROP OFF AND LOAD PROCEED AND JOIN WATLOO ROAD, DROP OFF AND LOAD, PROCEED AND JOIN WATER MEYER STREET, DROP OFF AND LOAD, TURN LEFT INTO GLENWOOD ROAD, DROP OFF AND LOAD PROCEED AND TURN RIGHT INTO INGERSOL ROAD DROP OFF AND LOAD, PROCEED AND JOIN LOIS AVENUE DROP OFF AND LOAD, PROCEED STRAIGHT AND TURN RIGHT INTO HYPERAMA SHOPPING CENTRE DROP OFF AND LOAD.

RETURN BACK THE SAME ROUTE TO DENNEBOOM/ MAMELODI EAST TAXI RANK DROP OFF AND LOAD.

7.1.1.2 DENNEBOOM STATION MAIN TAXI RANK (Origin), NEW ROAD\B3 TEMPORARY ALLOCATED TAXI RANK (Destination) - GPTSHMATA1915(1001MY13743Y00052095)FROM DENNEBOOM STATION MAIN TAXI RANK LOAD, TURN LEFT INTO TSAMAYA ROAD ,TURN RIGHT INTO MAKHUBELA STREET, DROP OFF AND LOAD,TURN LEFT INTO SHABANGU STREET, DROP OFF AND LOAD, TURN RIGHT INTO SIBANDA STREET, DROP OFF AND LOAD, PROCEED AND TURN RIGHT INTO MASEHLE STREET, DROP OFF AND LOAD, TURN RIGHT INTO KUBONE STREET, DROP OFF AND LOAD,

RETURN

FROM KUBONE STREET, PROCEED INTO MAKHUBELA STREET, DROP OFF AND LOAD, PROCEED AND TURN LEFT INTO TSAMAYA ROAD, DROP OFF AND LOAD, TURN RIGHT INTO DENNEBOOM STATION MAIN TAXI RANK.DROP OFF AND LOAD.

7.1.1.2 DENNEBOOM/MAMELODI EAST TAXI RANK (Origin), ERASMUS KLOOF TAXI RANK (Destination) -GPTSHMATA1919(1001MY10011Q00052099)FROM DENNEBOOM/MAMELODI EAST TAXI RANK LOAD, PROCEED INTO MASAKHANE ROAD, TURN LEFT INTO SIMON VER MOOTEN ROAD DROP OFF AND LOAD, PROCEED STRAIGHT AND TURN LEFT INTO LYNWOOD ROAD DROP OFF AND LOAD, TURN RIGHT INTO HANS STRYDOM ROAD DROP OFF AND LOAD, PROCEED AND TURN LEFT INTO DELFY STREET DROP OFF AND LOAD, PROCEED AND TURN RIGHT INTO RUBEN STEIN ROAD DROP OFF AND LOAD, PROCEED STRAIGHT INTO ERASMUS KLOOF TAXI RANK DROP OFF AND LOAD.

RETURN BACK THE SAME ROUTE, AND DROPPING OFF AND LOAD.

7.1.1.2 DENNEBOOM/MAMELODI EAST TAXI RANK (Origin), WATERKLOOF VIA LYNWOOD ROAD (BROOKLYN SHOPPING CENTRE) (Destination) - GPTSHMATA1918(1001MY1205O400052098)FROM DENNEBOOM/MAMELODI EAST TAXI RANK LOAD, PROCEED INTO MASAKHANE ROAD, PROCEED AND JOIN WATLOO ROAD, PROCEED AND JOIN WATER MEYER ROAD DROP OFF AND LOAD, PROCEED AND JOIN LYNBURG STREET DROP OFF AND LOAD, PROCEED AND TURN LEFT INTO GLENWOOD ROAD DROP OFF AND LOAD, TURN RIGHT INTO LYNWOOD ROAD DROP OFF AND LOAD, PROCEED STRAIGHT AND TURN LEFT INTO DUNCAN ROAD DROP OFF AND LOAD, TURN LEFT INTO CROWN STREET DROP OFF AND LOAD, PROCEED AND TURN RIGHT INTO BROOKLYN SHOPPING CENTRE DROP OFF AND LOAD.

RETURN BACK THE SAME ROUTE, DROP OFF AND LOAD.

7.1.1.2 DENNEBOOM/MAMELODI EAST TAXI RANK (Origin), SILVERLAKE TEMORARY ALLOCATED TAXI RANK (Destination) - GPTSHMATA1920A1(1001MY1000MM00052113)FROM DENNEBOOM/MAMELODI EAST TAXI RANK LOAD, PROCEED INTO MASAKHANE ROAD, PROCEED AND JOIN SIMON VER MOOTEN ROAD DROP OFF AND LOAD, PROCEED AND TURN LEFT INTO OLD PRETORIA ROAD DROP OFF AND LOAD, PROCEED AND TURN RIGHT INTO LIBERTAS ROAD DROP OFF AND LOAD, PROCEED AND TURN LEFT INTO STELLENBERG ROAD DROP OFF AND LOAD, PROCEED AND PASS HANSDRIJDOM ROAD, PROCEED INTO TRADE CENTRE DROP OFF AND LOAD.

RETURN BACK THE SAME ROUTE, DROP OFF AND LOAD.

7.1.1.2 DENNEBOOM/MAMELODI EAST TAXI RANK (Origin), SILVERLAKE TEMORARY ALLOCATED TAXI RANK (Destination) - GPTSHMATA1920(1001MY1000MM00052112)FROM DENNEBOOM/MAMELODI EAST TAXI RANK LOAD, PROCEED AND JOIN MASAKHANE ROAD, PROCEED AND JOIN SIMON VER MOOTEN ROAD DROP OFF AND LOAD, PROCEED AND TURN LEFT INTO LYNWOOD ROAD DROP OFF AND LOAD, PROCEED AND PASS 229

This gazette is also available free online at www.gpwonline.co.za

HANSDRIJDOM ROAD, PROCEED STRAIGHT INTO SILVERLAKE TEMPORARY ALLOCATED TAXI RANK DROP OFF AND LOAD.

RETURN

FROM SILVERLAKE TEMPORARY ALLOCATED TAXI RANK LOAD, PROCEED AND JOIN LYNWOOD ROAD, PROCEED STRAIGHT AND TURN RIGHT INTO SIMON VER MOOTEN ROAD DROP OFF AND LOAD, PROCEED AND JOIN ZASAM STREET DROP OFF AND LOAD, PROCEED AND TURN RIGHT INTO MASAKHANE ROAD, PROCEED INTO DENNEBOOM/MAMELODI EAST TAXI RANK.

7.1.1.2 DENNEBOOM/MAMELODI EAST TAXI RANK (Origin), ELARDUSPARK VIA MORELETA PARK TEMPORARY ALLOCATED TAXI RANK (Destination) - GPTSHMATA1922(1001MY1205MT00052115)FROM DENNEBOOM/MAMELODI EAST TAXI RANK LOAD, PROCEED AND JOIN MASAKHANE ROAD, PROCEED AND JOIN WATLOO ROAD, PROCEED AND JOIN WATER MEYER STREET DROP OFF AND LOAD, PROCEED AND TURN RIGHT INTO CUSSONIA STREET DROP OFF AND LOAD, PROCEED AND TURN LEFT INTO MEIRING NAUDE STREET DROP OFF AND LOAD, PROCEED AND CROSS LYNWOOD ROAD, PROCEED STRAIGHT INTO N1 SOUTH, PROCEED STRIAGHT AND TURN LEFT INTO DELMAS OFF RAMP, TURN RIGHT INTO ELARDUS PARK SHOPPING CENTRE DROP OFF AND LOAD.

RETURN BACK THE SAME ROUTE, DROP OFF AND LOAD.

7.1.1.3 DENNEBOOM/MAMELODI EAST TAXI RANK (Origin), CONSTANTIA PARK TEMPORARY ALLOCATED TAXI RANK (Destination) - GPTSHMATA1921(1001MY1205OE00052114)FROM DENNEBOOM/MAMELODI EAST TAXI RANK LOAD, PROCEED AND JOIN MASAKHANE ROAD, PROCEED AND JOIN SIMON VER MOOTEN ROAD DROP OFF AND LOAD, PROCEED AND TURN RIGHT INTO LYNWOOD ROAD DROP OFF AND LOAD, PROCEED AND TURN LEFT INTO GENERAL LOUIS BOTHA AVENUE DROP OFF AND LOAD, PROCEED STRAIGHT AND TURN LEFT INTO ATTER BURY ROAD DROP OFF AND LOAD, PROCEED TURN RIGHT INTO WINDSOR DRIVE DROP OFF AND LOAD, PROCEED AND TURN RIGHT INTO JAQUELINE STREET DROP OFF AND LOAD, PROCEED TURN LEFT INTO SERENE STREET DROP OFF AND LOAD, PROCEED AND TURN LEFT INTO SERENE STREET DROP OFF AND LOAD, PROCEED AND TURN LEFT INTO ISIE SMUTS STREET DROP OFF AND LOAD, PROCEED AND TURN LEFT INTO DUVERNOY STREET DROP OFF AND LOAD, PROCEED STRAIGHT INTO CONSTANTIA PARK TEMPORARY ALLOCATED TAXI RANK DROP OFF AND LOAD.

RETURN BACK THE SAME ROUTE, DROP OFF AND LOAD.

7.1.1.3 DENNEBOOM/MAMELODI EAST TAXI RANK (Origin), ONBEKEND/WELBEKEND TEMPORARY ALLOCATED TAXI RANK (Destination) - GPTSHMATA1924(1001MY1205UD00052118)FROM DENNEBOOM/MAMELODI EAST TAXI RANK LOAD, PROCEED AND JOIN MASAKHANE ROAD, PROCEED AND JOIN SIMON VER MOOTEN ROAD DROP OFF AND LOAD, PROCEED AND TURN LEFT INTO LYWOOD ROAD DROP OFF AND LOAD, PROCEED AND TURN RIGHT INTO HANS STRYDOM ROAD DROP OFF AND LOAD, PROCEED AND TURN LEFT INTO GARSFONTEIN ROAD DROP OFF AND LOAD, PROCEED AND PASS PRETORIA EAST HOSPITAL DROP OFF AND LOAD, PASS WOODLANDS BOULEVARD, MOOIKLOOF, RIETFONTIEN, GROOTFONTEIN, TIERPOORT, PROCEED AND TURN LEFT INTO R25 TO BRONKHORSPRUIT, PROCEED AND TURN LEFT INTO M6(LYNWOOD ROAD) DROP OFF AND LOAD.

RETURN BACK THE SAME ROUTE, DROP OFF AND LOAD.

7.1.1.3 DENNEBOOM/MAMELODI EAST TAXI RANK (Origin), WOODLOANDS/MORELETA EAST TEMPORARY ALLOCATED TAXI RANK (Destination) - GPTSHMATA1923(1001MY1205MW00052116)FROM DENNEBOOM/MAMELODI EAST TAXI RANK LOAD, PROCEED AND JOIN MASAKHANE ROAD, TURN LEFT INTO SIMON VER MOOTEN ROAD DROP OFF AND LOAD, PROCEED AND TURN LEFT INTO OLD PRETORIA ROAD DROP OFF AND LOAD, PROCEED TURN RIGHT INTO LIBERTAS ROAD DROP OFF AND LOAD, PROCEED TURN LEFT INTO STELLENBERG AVENUE DROP OFF AND LOAD, PROCEED AND TURN RIGHT INTO HANS STRYDOM ROAD DROP OFF AND LOAD, PROCEED AND TURN LEFT INTO OLYMPUS DRIVE DROP OFF AND LOAD, PROCEED AND JOIN DEVILLE BOIS MARVIL DRIVE DROP OFF AND LOAD, PROCEED AND PROSEED AND PROSEED AND S BOULEVARD AND GOLF COURT DROP OFF AND LOAD, PROCEED STRAIGHT UPTO OLIVEWOOD CENTRE DROP OFF AND LOAD, PROCEED STRAIGHT UPTO ELARDUS PARK SHOPPING CENTRE DROP OFF AND LOAD.

RETURN BACK THE SAME ROUTE, DROP OFF AND LOAD.

7.1.1.3 DENNEBOOM/MAMELODI EAST TAXI RANK (Origin), CENTURION TAXI RANK (Destination) -GPTSHMATA1926(1001MY1001KT00052120)FROM DENNEBOOM/MAMELODI EAST MAIN TAXI RANK, LOAD, PROCEED INTO MASAKHANE ROAD, PROCEED INTO WATLOO ROAD, PROCEED INTO WATERMEYER ROAD, PROCEED AND TURN RIGHT INTO N4 WEST, PROCEED ANDD TURN LEFT INTO N1 SOUTH, PROCEED AND OFFRAMP LEFT INTO JOHN VOSTER DRIVE, PROCEED AND TURN RIGHT INTO LENCHEN AVENUE, TURN LEFT INTO SOUTH STREET, TURN LEFT INTO CENTURION MAIN TAXI RANK, OFFLOAD AND LOAD.

RETURN TRIP.

FROM CENTURION MAIN TAXI RANK, LOAD, TURN RIGHT INTO SOUTH STREET, PROCEED AND TURN RIGHT INTO HEUEEL STREET, PROCEED AND TURN LEFT INTO JOHN VOSTER DRIVE, PROCEED AND TURN LEFT INTO N1 NORTH, PROCEED AND TURN LEFT INTO N4 EAST, PROCEED AND TURN LEFT INTO WATERMEYER ROAD, PROCEED AINTO WATLOO ROAD, TURN LEFT INTO ZASM STREET, PROCEED AND TURN RIGHT INTO MASAKHANE ROAD, PROCEED AND ENTER DENNEBOOM STATION MAIN TAXI RANK, OFFLOAD AND LOAD,

7.1.1.3 DENNEBOOM/MAMELODI EAST TAXI RANK (Origin), BROOKLYN TAXI RANK (Destination) -GPTSHMATA1925(1001MY1000L300052119)FROM DENNEBOOM/MAMELODI EAST TAXI RANK LOAD, PROCEED AND JOIN MASAKHANE ROAD, PROCEED AND JOIN SIMON VER MOOTEN ROAD DROP OFF AND LOAD, PROCEED AND TURN RIGHT INTO N4, TO PRETORIA, PROCEED AND TURN LEFT INTO GORDON ROAD DROP OFF AND LOAD, PROCEED AND JOIN DUNCAN ROAD DROP OFF AND LOAD, PROCEED UPTO BROOKLYN SHOPPING CENTRE TAXI RANK DROP OFF AND LOAD.

RETURN ROUTE:

FROM BROOKLYN SHOPPING CENTRE TAXI RANK LOAD, PROCEED INTO DUNCAN STREET, PROCEED AND TURN RIGHT INTO LYNWOOD ROAD DROP OFF AND LOAD, PROCEED AND TURN LEFT INTO LYNBURN ROAD DROP OFF AND LOAD, PROCEED TURN RIGHT INTO WATER MEYER STREET DROP OFF AND LOAD, PROCEED AND JOIN WATLOO ROAD, TURN LEFT INTO ZASM ROAD, PROCEED STRAIGHT INTO DENNEBOOM/MAMELODI EAST TAXI RANK.

7.1.1.3 DENNEBOOM/MAMELODI EAST TAXI RANK (Origin), HAMMANSKRAAL/KOPANONG MAIN TAXI RANK (Destination) - GPTSHMATA1928(1001MY1001N100052122)FROM DENNEBOOM STATION MAIN TAXI RANK, LOAD, TURN LEFT INTO TSAMAYA ROAD, PROCEED STRAIGHT INTO STORMVOEL STREET, PROCEED AND TURN RIGHT INTO N1 NORTH, PROCEED TURN LEFT AT WALLMANSTHAL OFF RAMP, TURN RIGHT INTO R101 NORTH, PROCEED AND CROSS DOUGLAS ROAD, PROCEED AND TURN LEFT INTO HAMMANSKRAAL/KOPANONG MAIN TAXI RANK.

FROM HAMMANSKRAAL KOPANONG MAIN TAXI RANK, LOAD, TURN RIGHT INTO HERMAN STREET, TURN RIGHT INTO R101, TURN LEFT TOWARDS WALLMANSTHAL ROAD, PROCEED AND TURN RIGHT INTO N1 SOUTH, PROCEED AND TURN LEFT INTO STORMVOEL/MAMELODI OFF RAMP, PROCEED AND TURN LEFT STORMVOEL ROAD, PROCEED AND TURN RIGHT INTO MASAKHANE ROAD, TURN RIGHT INTO ZASM STREET, PROCEE INTO DENNEBOOM MAIN TAXI RANK. OFFLOAD AND LOAD

7.1.1.3 DENNEBOOM/MAMELODI EAST TAXI RANK (Origin), MIDRAND/ALEXANDRA/SANDTON CITY (Destination) -GPTSHMATA1927(1001MY1001KO10052121)FROM DENNEBOOM/MAMELODI EAST MAIN TAXI RANK, LOAD, PROCEED INTO MASAKHANE ROAD, PROCEED INTO WATLOO ROAD, PROCEED STRAIGHT INTO WATERMEYER ROAD, PROCEED AND TURN RIGHT INTO N4 WEST, PROCEED AND TURN LEFT N1 SOUTH, PROCEED AND PASS CENTURION, PROCEED TURN LEFT INTO OLD JOHANNESBURG ROAD, PROCEED AND TURN RIGHT INTO BRAKFONTEIN ROAD, PROCEED AND TURN LEFT INTO OLD JOHANNESBURG ROAD, PROCEED AND TURN RIGHT INTO R562 WEST, TURN LEFT INTO NOORDWYK LEYER ROAD, PLROCEED AND TURN LEFT INTO VODACOM BOULEVARD, OFFLOAD ONLY, TURN BACK INTO BOULEVARD ROAD, PROCEED AND TURN LEFT INTO NOORDWYK LEYER ROAD, PROCEED AND TURN LEFT INTO NEW ROAD AVENUE. PROCEED AND TURN RIGHT INTO OLD PRETORIA MAIN ROAD, PROCEED AND TURN LEFT INTO SUID STREET, PROCEED INTO MIDRAND TAXI RANK, OFFLOAD ONLY, TURN RIGHT INTO SUID STREET, TURN LEFT INTO OLD PRETORIA MAIN ROAD, PROCEED AND TURN RIGHT INTO ALLENDALE ROAD, TURN LEFT MI SOUTH, PROCEED AND OFFRAMP LEFT INTO WOODMEAD ROAD, PROCEED AND TURN LEFT INTO WOODMEAD DRIVE, PROCEED AND TURN RIGHT INTO PRETORIA MAIN ROAD, PROCEED AND TURN LEFT INTO WATT AVENUE, PROCEED AND TURN LEFT INTO THIRD AVENUE, PROCEED INTO ALEXANDER MAIN TAXI RANK, OFFLOAD ONLY, PROCEED AND TURN RIGHT INTO THIRD AVENUE, PROCEED AND TURN LEFT INTO OLD PRETORIA MAIN ROAD, PROCEED AND TURN RIGHT INTO M85 (ARTRIGHT DRIVE), PROCEED AND TURN LEFT INTO KATHERINE AVENUE, TURN RIGHT SANDTON CITY MAIN TAXI RANK, OFFLOAD AND LOAD.

RETURN BACK USING SAME ROUTE.

7.1.1.3 DENNEBOOM/MAMELODI EAST TAXI RANK (Origin), WONDERBOOM STATION/WONDERPARK/ROSSLYN (Destination) - GPTSHMATA1931(1001MY1000N800052124)FROM DENNEBOOM/MAMELODI EAST TAXI RANK LOAD, INTO TSAMAYA ROAD PROCEED AND JOIN STORMVOEL PROCEED TURN RIGHT INTO N1 TO PIETERSBURG PROCEED TURN LEFT INTO ZAMBESI DRIVE PROCEED PASS KOLONADE, SINOVILLE PROCEED AND TURN RIGHT INTO LAVENDER ROAD, TURN LEFT INTO ONDERSTEPOORT ROAD TURN LEFT INTO M1 TO PRETORIA PROCEED UPTO WONDERBOOM STATION DROP OFF AND LOAD, TURN RIGHT INTO RACHEL DE BEER STREET PROCEED PASS THERESA PARK DROP OFF, PROCEED ON RACHEL DE BEER, PROCEED AND JOIN BRITS ROAD, CROSS OVER (R80) MABOPANE HIGHWAY TURN RIGHT INTO HEINRICH AVENUE TURN RIGHT INTO WONDERPARK SHOPPING CENTRE DROP OFF AND LOAD, FROM WONDERPARK SHOPPING CENTRE TURN LEFT INTO HEINRICH AVENUE TURN LEFT INTO BRITS ROAD PROCEED AND TURN LEFT INTO

R80 MABOPANE HIGHWAY PROCEED UNTIL AT ROSSLYN OFF RAMP TURN LEFT INTO BRITS ROAD PROCEED AND JOIN ROSSLYN ROAD INTO ROSSLYN SHOPPING CENTRE DROP OFF AND LOAD,

RETURN BACK SAME ROUTE TO WONDERBOOM STATION, TURN RIGHT INTO ONDERSTEPOORT ROAD PROCEED AND TURN RIGHT INTO LAVENDER ROAD PROCEED AND TURN LEFT INTO ZAMBESI ROAD PROCEED, PASS SINOVILLE, PASS KOLONADE PROCEED AND TURN RIGHT INTO N1 SOUTH PROCEED AND TURN LEFT INTO STORNVOEL / MAMELODI OFF RAMP PROCEED AND TURN LEFT STORMVOEL ROAD TURN RIGHT INTO MASAKHANE ROAD TURN RIGHT INTO ZASM STREET, TURN RIGHT INTO DENNEBOOM STATION DROP OFF.

7.1.1.3 DENNEBOOM STATION MAIN TAXI RANK (Origin), EKANGALA TEMPORARY ALLOCATED TAXI RANK (Destination) - GPTSHMATA1929(1001MY1201D410052123)FROM DENNEBOOM STATION LOAD, TURN RIGHT INTO TSAMAYA ROAD, PROCEED AND TURN LEFT INTO BAVIAAN ROAD,PROCEED AND RIGHT INTO CULLINAN ROAD, PROCEED AND PASS CULLINAN SHOPPING CENTRE, PROCEED AND TURN LEFT INTO BRONKORSPRUIT ROAD, PROCEED AND TURN RIGHT INTO EKANGALA TAXI RANK, OFFLOAD AND LOAD.

RETURN SAME ROUTE

7.1.1.3 DENNEBOOM/MAMELODI EAST TAXI RANK (Origin), TEMBISA OAKMOOR TAXI RANK (Destination) -GPTSHMATA1932(1001MY1001MK10052126)FROM DENNEBOOM/MAMELODI EAST TAXI RANK LOAD, PROCEED AND JOIN MASAKHANE ROAD, PROCEED AND JOIN WATLOO ROAD, PROCEED AND JOIN WATER MEYER ROAD, TURN RIGHT INTO N4 WEST, PROCEED AND TURN LEFT INTO N1 SOUTH, PROCEED TURN LEFT INTO JAN SMUTS OFF RAMP (R21) PROCEED AND TURN LEFT INTO OLIFANTSFONTEIN OFF RAMP, TURN RIGHT OLD KEMPTON PARK ROAD DROP OFF, PROCEED STRAIGHT AND TURN LEFT INTO OLD KEMPTON PARK DROP OFF ROAD, TURN RIGHT INTO TEMBISA SOUTH ROAD DROP OFF, PROCEED AND TURN LEFT INTO BRIAN MAZIBUKO STREET DROP OFF, PROCEED STRAIGHT INTO TEMBISA OAKMOOR TAXI RANK DROP OFF AND LOAD.

RETURN BACK THE SAME ROUTE.

7.1.1.4 DENNEBOOM/MAMELODI EAST TAXI RANK (Origin), WONDERBOOM STATION/WONDERPARK/ROSSLYN (Destination) - GPTSHMATA1931A1(1001MY1000N900052125)FROM DENNEBOOM/MAMELODI EAST TAXI RANK LOAD, INTO TSAMAYA ROAD PROCEED AND JOIN STORMVOEL PROCEED TURN RIGHT INTO N1 TO PIETERSBURG PROCEED TURN LEFT INTO ZAMBESI DRIVE PROCEED PASS KOLONADE, SINOVILLE PROCEED AND TURN RIGHT INTO LAVENDER ROAD, TURN LEFT INTO ONDERSTEPOORT, PROCEED AND PASS AKASIA, PROCEED AND JOIN BRITS ROAD PROCEED AND JOIN ROSSELYN ROAD, PROCEED STRAIGHT INTO ROSSLYN TAXI RANK DROP OFF AND LOAD.

RETURN BACK THE SAME ROUTE. DROP OFF AND LOAD.

- 7.1.1.4 DENNEBOOM STATION MAIN TAXI RANK (Origin), Ga-Kgapane (Duiwelskloof) (Destination) -GPTSH(MATA)1939(1001MY1208Q810278267)DENNEBOOM /MAMELODI EAST TAXI RANK. GA-KGAPANE MAIN TAXI RANK FROM DENNEBOOM/MAMELODI EAST TAXI RANK, LOAD, TURN LEFT INTO TSAMAYA ROAD, PROCEED STRAIGHT AND JOIN STORMVOEL ROAD, TURN RIGHT INTO N1 NORTH, OFFRAMP INTO TZANEEN ROAD, PROCEED AND PASS PIETERSBURG, TURN RIGHT INTO SOLOMON DALE ROAD, PROCEED AND PASS MOEKETSI RAILWAY STATION, JOIN DUIWELKLOOF ROAD, TURN LEFT INTO MODJADJI DRIVE , TURN LEFT INTO GA-KGAPANE MAIN TAXI RANK. OFF-LOAD AND LOAD. RETURN BACK SAME ROUTE TO DENNEBOOM /MAMELODI EAST TAXI RANK.
- 7.1.1.4 DENNEBOOM/MAMELODI EAST TAXI RANK (Origin), Cullinan (Oak Ave & R513) (Destination) -GPTSH(MATA)1930(1001QA1000Q210120460)FROM DENNEBOOM/ MAMELODI EAST TAXI RANK LOAD, TURN RIGHT INTO TSAMAYA ROAD, PROCEED AND TURN LEFT INTO BAVIAAN ROAD, PROCEED AND RIGHT INTO CULLINAN ROAD, PROCEED STRAIGHT INTO CULLINAN SHOPPING CENTRE DROP OFF AND LOAD, AND RETURN BACK SAME ROUTE TO DENNEBOOM /MAMELODI EAST TAXI RANK.

 7.1.1.4 DENNEBOOM/MAMELODI EAST TAXI RANK (Origin), SOSHANGUVE (SOSHANGUVE) (Destination) -GPTSH(MATA)1936A(1001QA1000MW00170899)From Denneboom Taxi Rank in Mamelodi via Stormvoel Road into N1 High way join to Bakwena Platinum Road- join Mabopane High Way (R80) – join Commissioner Street- proceed and turn right into Buitekant Street – proceed and turn left into Rietgat Taxi Rank and back to Mamelodi using the same route off loading only.
 From Rietgat Taxi rank in Soshanguve- turn right into Buitekant Street- proceed into Commissioner Street – join Mabopane High Way (R80) join Bakwena Platinum Road join N1 High Way into Stormvoel Road turn right into

Mabopane High Way (R80) join Bakwena Platinum Road join N1 High Way into Stormvoel Road turn right into Denneboom Taxi rank off loading only and return back to Soshanguve using the same route. ALTERNATIVE ROUTE From Denneboom Taxi Rank in Mamelodi turn left into Stormvoel road, proceed with Stormvoel road, turn right into N1 Pietersburg High Way proceed and turn left into Walmanstal R163 road proceed and turn right into Hammanskraal R101 road, turn right into Rooival R101 road proceed and turn right into Soutpans M35 road, proceed and turn left into Soshanguve road and turn right into Commissioner road proceed and turn right into Buitekant Street proceed and turn left into Rietgat Taxi Rank in Soshanguve and return using the same route(back to denneboom taxi rank) in Mamelodi.

- 7.1.1.4 MAMELODI EAST TEMPORARY ALLOCATED TAXI RANK (Origin), ROSSLYN MAIN TAXI RANK (Destination) -GPTSH(MATA)1931A1(10024D1001Q600170903)From Mamelodi East informal Taxi Rank join Baviaan Road proceed and turn left into Zambezi/ cullinan Road proceed, drop and load at Baviaanspoort, kameeldrift, Zambezi Shopping mall, kolonade, Sinoville proceed and turn right into Lavender road, turn left into Onderstepoort, proceed and pass Akasia proceed and join Brits Road proceed and join Rosslyn road proceed and turn left into Rosslyn Shopping Centre proceed and turn left into Rosslyn Taxi Rank drop and load all the way.
- 7.1.1.4 DENNEBOOM STATION MAIN TAXI RANK (Origin), DENNILTON MAIN TAXI RANK* (Destination) -GPSTH(MATA)1933 (1001MY10020G00170533)FROM DENNEBOOM/ MAMELODI EAST TAXI RANK LOAD, TURN RIGHT INTO TSAMAYA ROAD, PROCEED AND TURN LEFT INTO BAVIAAN ROAD, PROCEED STRAIGHT AND JOIN MOLOTO, PROCEED AND PASS MOLOTO VILLAGE, PROCEED AND TURN LEFT INTO KWAMHLANGA TAXI RANK, OFF LOAD AND RETURN BACK TO MOLOTO ROAD, PROCEED AND TURN RIGHT INTO DENNILTON ROAD, PROCEED AND OFFF LOAD AT MOTHETSI SHOPPING CENTER, PHILADELPHIA HOSPITAL, TURN RIGHT INTO VERINA ROAD, TURN LEFT INTO DENNILTON TAXI RANK, OFFLOAD AND LOAD.

RETURN BACK SAME ROUTE TO DENNEBOOM /MAMELODI EAST TAXI RANK.

7.1.1.4 DENNEBOOM\MAMELODI MAIN TAXI RANK (Origin), CENTURION TAXI RANK (Destination) -

GPTSH(MATA)1935(1001P91001KT00170561)ALTERNATIVE: From N1 turn left into Rigel Avenue, turn right into Rigel Avenue proceed straight and turn left into Nepture street proceed and turn left into Orion street and turn right into Muskejaad street proceed turn right into Cliff street proceed into Skilpal street proceed and turn left into Elephant street proceed and turn left into Cliff street.

Proceed and off rand into Delmas Road turn right into Hans strydom proceed and join M10 Sunderland Ridge turn left into Kruger Avenue turn right into Hofmeyer turn left into Botha Avenue proceed and turn right into M19 Cantonment Road.

Proceed and join Rabie proceed and turn left into Jean Avenue proceed and turn right into Hendrick Verwoed Avenue. Proceed and turn left into Embarkment road proceed and turn right into Gordon Hood and turn left into Heuwel Avenue proceed and turn right into Mike Crawford street proceed into Centurion taxi rank.

RETURN ROUTE FROM CENTURION TO MAMELODI

Nellmapius to John Voster.

From Centurion main taxi rank proceed and turn right into South street proceed and turn right into Heuwel street proceed and turn left into John Voster proceed and turn left into Nellmapius road proceed straight pass R21 proceed and turn left into Delmas Road proceed and turn right into N1 north proceed and join N4 proceed and turn left into Water Meyer proceed and join Watloo Road proceed and turn right into Tsamaya Road, proceed and turn right into Denneboom main taxi rank.

7.1.1.4 Silverton (Old Pretoria Rd) (Origin), EASTLYN PLAZA MAIN TAXI RANK (Destination) -

GPTSH(MATA)1936(1000PH1001TZ00170565)From Silverton station on Moreleta street proceed straight towards west turn right into Dykor street proceed straight, turn left into Stormvoel street proceed straight turn right into Malgas road and turn left into East Lynn taxi rank. Drop off and load all the way.

B. From Silverton station on Moreleta street towards west proceed straight turn right into Cresswell street proceed turn left into koedoespoort street proceed straight into Baviaanspoort road and turn left into Malgas street and turn left into East Lynn taxi tank. Drop off and load all the way.

7.1.1.4 Silverton (Old Pretoria Rd) (Origin), Silverton (Old Pretoria Rd) (Destination) -

GPTSH(MATA)1937(1000PH1000PH00170570)FROM SILVERTON RAILWAY STATION TO AROUND SILVERTON AREA

From Silverton station on Moreleta street towards west proceed straight turn left into Cresswell street proceed turn right into Pretoria Road proceed straight turn left into Cussonia street proceed straight turn left into Onida street proceed join Fakkel street proceed straight turn left into Moreleta street to Silverton station load and off load. Drop off and load all the way.

B. From Silverton station on Moreleta street toward west into Dykor street proceed straight turn left into Pretoria street proceed and turn right into Fakkel street proceed and turn left into President street proceed straight turn left into Van wyk street proceed straight turn left into Jansmyn street proceed and turn right into Fountain street proceed turn left into Moreleta street. Proceed up to Silverton station informal taxi rank, drop off and load all the way.

7.1.1.4 DENNEBOOM\MAMELODI MAIN TAXI RANK (Origin), DE LA REY (Lyttleton Manor) (Destination) -GPTSH(MATA)1938(1001P91372YD00170574)ALTERNATIVE

From Denneboom – Simon Ver Mooten turn left proceed – drop and load on corner Hans Strydom (M10) and R104 (Bronkhorstpruit) proceed straight drop and load into Mooiplaas A.H. proceed into Pienaarspoort A.H. area drop and load proceed and turn right on R515 (R25) Kempton park.

Proceed into Bapsfontein A.H. Road. Proceed drop & load in Donkerhoek A.H. area proceed drop/load in Boschkop A.H. area proceed drop/load in Kanana informal settlement area.

Proceed and turn left into R25 drop/load on Rietfontein A.H. area proceed drop/load in Dorstfontein A.H. area proceed 233

drop/load in Vaalbank A.H. area. Proceed and turn left into Dela Ray street proceed turn right into Lamhan street informal taxi rank.

Return the same route drop off and load all the way.

RETURN ROUTE

From Onbekend informal taxi rank proceed straight on R25 Bronkhorstpruit Road proceed and pass corner M6 and R25 informal taxi rank proceed on R25 north and turn left into R515 (R25) proceed and turn left into R104 proceed and turn right into Hans Strydom proceed into Mamelodi East taxi rank drop off and load all the way.

1)	AOGPGP0127673 7	2) MOTLALE JOHANNES KEKANA 6903245327084		55 MOHLABANE STREET, SAULSVILLE, TSHWANE, 0125 Atteridgeville Saulsville Taxi Owners Association	
4) 6)	not available		')1 x 15 (Seating) azette Number: GPGTSHW914 (17 Jul 2019)	

7.1.) Proposed List of Routes

7.1.1.) Minibus taxi-type service

7.1.1.1. MPHALANE MAIN TAXI RANK (Origin), BLOED STREET RETAIL PARK MAIN TAXI RANK (Destination) -GPTSHASTOA0201A1(1000K01001Q500052574)ALTERNATIVE:A1 FROM MPHALANE MAIN TAXI RANK,LOAD,TURN RIGHT INTO R104,TURN LEFT INTO PAND ROAD,DROP OFF AND LOAD,PROCEED TO LUITUS TURN RIGHT INTO ARCADIAN,OFFRAMP INTO N4 TO KWAGAA PLAZA,JOIN VOM HAGEN STREET,TURN RIGHT DF MALN ,TURN LEFT INTO STRUBEN STREET,TURN RIGHT INTO SHURBAT STREET,TURN LEFT INTO VERMEULIN STREET,TURN LEFT INTO DU-TOIT STREET,ENTER BLOED STREET

RETAIL PARK MAIN TAXI RANK.

RETURN:

FROM PRETORIA RETAIL PARK MAIN TAXI RANK,LOAD,TURN LEFT INTO BLOED STREET,TURN LEFT INTO DF MALAN ROAD,TURN LEFT INTO VOM-HAGEN STREET,JOIN N4,OFF-RAMP JOIN ARCADIAN STREET,PROCEED TURN LEFT INTO LAUTUS STREET,PASS LUITUS SECTION JOIN R104,DROP OFF,TURN LEFT INTO MASUPA STREET,ENTRE MPHALANE MAIN TAXI RANK.

7.1.1.2. MPHALANE MAIN TAXI RANK (Origin), BLOED STREET RETAIL PARK MAIN TAXI RANK (Destination) -GPTSHASTOA0201(1000K01001Q500052573)FROM MPHALANE MAIN TAXI RANK,LOAD,TURN INTO RIGHT INTO MAUNDE STREET,TURN LEFT INTO HLAHLA STREET,TURN RIGHT INTO MAREKA STREET,JOIN SEISO STREET,TURN RIGHT INTO R104, PROCEED ,DROP OFF AND LOAD,TURN LEFT INTO BOOM STREET,TURN LEFT INTO ANDRIES STREET,TURN RIGHT INTO VERMEULIN STREET,TURN LEFT INTO DU-TOIT STREET, ENTER BLOED STREET RETAIL PARK MAIN TAXI RANK.

RETURN:

FROM PRETORIA RETAIL PARK MAIN TAXI RANK,LOAD,TURN LEFT INTO BLOED STREET,TURN LEFT INTO DF MALAN ROAD,TURN RIGHT INTO R104, DROP OFF AND LOAD,PROCEED STRAIGHT,TURN LEFT INTO SEISO STREET,JOIN MAREKA STREET,TURN LEFT INTO HLAHLA STREET, TURN RIGHT MAUNDE STREET,DROP OFF AND LOAD,PROCEED INTO EXTENTION 6,7,17 DROP OFF ONLY,RETURN BACK TO MPHALANE MAIN TAXI RANK.

7.1.1.3. MPHALANE MAIN TAXI RANK (Origin), LAUDIUM MAIN TAXI RANK (Destination) -GPTSHASTOA0207(1000K01001QF00052590)FROM MPHALANE MAIN TAXI RANK,LOAD,TURN INTO RIGHT INTO MAUNDE STREET,DROP OFF AND LOAD,TURN RIGHT INTO KWAGA ROAD,TURN RIGHT INTO SCHURINEBERG STREET,ENTRE LADIUM MAIN TAXI RANK

RETURN:

FROM LAUDIUM MAIN TAXI RANK,LOAD,TURN RIGHT INTO SCHURINEBERG STREET,TURN LEFT INTO KWAGA ROAD,TURN LEFT INTO MAUNDE STREET,DROP OFF AND LOAD,PROCEED INTO EXTENTION 6,7,17,DROP OFF AND LOAD,RETURN BACK TO MPHALANE MAIN TAXI RANK.

7.1.1.4. MPHALANE MAIN TAXI RANK (Origin), KALAFONG HOSPITAL TAXI RANK (Destination) -GPTSHASTOA0206A1(1000K01000K300052589)ALTERNATIVE A1: FROM MPHALANE MAIN TAXI RANK,LOAD,TURN RIGHT INTO MAUNDE STREET,DROP OFF AND LOAD,TURN LEFT INTO HLAHLA STREET,TURN RIGHT INTO MAREKA STREET,JOIN SEEISO STREET,DFROP OFF AND LOAD,TURN RIGHT INTO KALAFONG HOSPITAL,DROP OFF AND LOAD,RETURN BACK SAME ROUTE TO MPHALANE MAIN TAXI RANK

7.1.1.5. MPHALANE MAIN TAXI RANK (Origin), EXTENSION 6,7&17;RAZAVILLE;PHOMOLONG (Destination) -GPTSHASTOA0209(1000K01000GX00052593)FROM MPHALANE MAIN TAXI RANK,TURN LEFT INTO MAUNDE STREET,PROCEED,PASS PHOMOLONG SECTION,DROP OFF AND LOAD,BRAZAVILLE,SUPERMARKET DROP OFF AND LOAD,TURN LEFT INTO MASUPA STREET,TURN RIGHT INTO RAMOKGOPA STREET DROP OFF AND LOAD,TURN LEFT INTO KOMANE STREET,TURN RIGHT INTO MORWE STREET,RETURN BACK SAME ROUTE TO MPHALANE MAIN TAXI RANK.

- 7.1.1.6. MPHALANE MAIN TAXI RANK (Origin), ATTERIDGEVILLE STATION TAXI RANK (Destination) -GPTSHASTOA0208(1000K01000JT00052592)FROM MPHALANE MAIN TAXI RANK,TURN RIGHT INTO MAUNDE STREET,TURN RIGHT INTO HLAHLA STREER,PROCEED STRAIGHT TURN LEFT INTO LETSWALO STREET,TURN LEFT INTO MADIBA STREET,DROP OFF AND LOAD,TURN RIGHT INTO MAGOMBANE STREET,TURN LEFT INTO MAUNDE STREET,TURN RIGHT INTO HLAHLA STREET,PROCEED STRIAGHT INTO MORWE STREET,TURN RIGHT ENTER ATTRIDGEVILLE STATION,DROP OFF AND LOAD,RETURN BACK SAME ROUTE BACK TO MPHALANE MAIN TAXI RANK.
- 7.1.1.7. ATTERIDGEVILLE MPHALANE MAIN TAXI RANK (Origin), SAUSVILLE STATION MAIN TAXI RANK (Destination) -GPTSHASTOA0205(1000JT1000K100052583)FROM ATTRIDGEVILLE MAIN TAXI RANK,LOAD,TURN LEFT INTO MAUNDE STREET,TURN RIGHT INTO MASUPA STREET,PROCEED STRAIGHT,PASS SAULSVILLE STATION,DROP OFF AND LOAD,TURN RIGHT INTO SEKHU STREET,DROP OFF AND LOAD,TURN RIGHT INTO MAUNDE STREET,ENTRE MPHALANE MAIN TAXI RANK.RETURN BACK USING THE SAME ROUTE
- 7.1.1.8. MPHALANE MAIN TAXI RANK (Origin), ISCOR MAIN TAXI RANK (Destination) -GPTSHASTOA0204(1000K01000K900052581)FROM MPHALANE MAIN TAXI RANK,TURN RIGHT INTO MAUNDE STREET,PROCEED STRAIGHT TURN LEFT INTO SEKHU STREET,TURN RIGHT INTO MORWE STREET,TURN LEFT INTO TLOU STREET,TURN RIGHT INTO R104,TURN LEFT INTO CITRON STREET,TURN LEFT INTO MAKHOSONKE STREET,TURN LEFT INTO RUTH FIRST,JOIN CITRON STREET,TURN LEFT INTO TLOU STREET,TURN RIGHT INTO MORWE STREET,TURN LEFT INTO SEKHU STREET,TURN LEFT INTO MAUNDE STREET,TURN RIGHT INTO MORWE STREET,TURN LEFT INTO SEKHU STREET,TURN LEFT INTO MAUNDE STREET,PROCEED STRAIGHT INTO ISCOR MAIN TAXI RANK, RETURN SAME ROUTE
- 7.1.1.9. MPHALANE MAIN TAXI RANK (Origin), KALAFONG HOSPITAL TAXI RANK (Destination) -GPTSHASTOA0206(1000K01000K300052588)FROM MPHALANE MAIN TAXI RANK, ,TURN LEFT INTO MAUNDE STREET,TURN LEFT INTO KHOZA STREET,DROP OFF AND LOAD,PROCEED STRAIGHT TO TECHNICAL,DROP OFF AND LOAD,TURN RIGHT INTO KALAFONG MAIN TAXI RANK,RETURN BACK SAME ROUTE TO MPHALANE MAIN TAXI RANK
- 7.1.1.1 ATTERIDGEVILLE MPHALANE MAIN TAXI RANK (Origin), SAUSVILLE STATION MAIN TAXI RANK (Destination) -GPSHASTOA0205A1(1000JS1000K100052586)ALTERNATIVE:A1 FROM MPHALANE MAIN TAXI RANK ,LOAD,TURN LEFT INTO MAUNDE STREET,PROCEED STRAIGHT INTO PHOMOLONG SECTION,DROP OFF AND LOAD ,BRAZAVILLE, DROP OFF AND LOAD MABUNDA SECTION,DROP OFF AND LOAD,EXTENTION 17,DROP OFF AND LOAD,SUPERMAKET DROP OFF AND LOAD,TURN LEFT INTO MOJAJI STREET,TURN LEFT INTO TLHAKOLE STREET,TURN RIGHT INTO CHAUKE STREET, PROCEED TURN LEFT INTO MASUPA STREET,PROCEED STRAIGHT INTO SAUSVILLE STATION.RETUN BACK SAME ROUTE. BACK TO MPHALANE MAIN TAXI RANK.
- 7.1.1.1 ATTERIDGEVILLE MPHALANE MAIN TAXI RANK (Origin), LAUDIUM MAIN TAXI RANK (Destination) -GPTSHASTOA0203(1000JT1001QF00052576)FROM MPHALANE MAIN TAXI RANK,LOAD,TURN RIGHT INTO MAUNDE STREET,PROCEED STRAIGHT INTO ISCOR TAXI RANK DROP ONLY,ALONG THE ROUTE OF DROP OFF AND LOAD,TURN LEFT INTO KWAGA ROAD,TURN RIGHT INTO TRANSORANGE STREET,DROP OFF AND LOAD,TURN LEFT INTO KWAGA ROAD,TURN RIGHT INTO JEWEL STREET,TURN RIGHT INTO TANGERINE STREET,PROCEED STRAIGHT TO 9TH STREET,ENTER LAUDIUM MAIN TAXI RANK.

RETURN:

FROM LAUDIUM MAIN TAXI RANK,LOAD,TURN LEFT INTO JEWEL STREET,PROCEED AND TURN LEFT INTO KWAGA ROAD,TURN LEFT INTO ISCOR TAXI RANK DROP OFF AND LOAD,TURN RIGHT INTO MAUNDE STREET,DROP OFF ONLY,PROCEED AND DROP OFF INTO BRAZAVILLE,EXTENTION 6,DROP OFF ONLY,EXTERNTION 17, PHOMOLONG DROP OFF ONLY,JOIN MAUNDE STREET, ENTER MPHALANE MAIN TAXI RANK.

7.1.1.1 MPHALANE MAIN TAXI RANK (Origin), VANDERWALT STREET TAXI RANK (Destination) -GPTSHASTOA0202(1000K01000LC00052575)FROM MPHALANE MAIN TAXI RANK,LOAD,TURN RIGHT INTO MAUNDE STREET,TURN LEFT INTO KWAGGA ROAD,TURN RIGHT INTO SOUTER STREET,DROP OFF AND LOAD,JOIN SCHUMAN STREET,DROP OFF ONLY,PROCEED ,TURN LEFT INTO DU-TOIT STREET,DROP OFF,TURN LEFT INTO PRETORIUS STREET,TURN RIGHT INTO WANDER-WALT STREET, WANDER WALT TAXI RANK.

RETURN:

FROM WANDER- WALT MAIN TAXI RANK,LOAD,TURN LEFT INTO PROES STREET,TURN LEFT INTO SCHURBAT STREET,TURN RIGHT INTO SKINNNER STREET, JOIN MICHEL STREET,DROP OFF AND LOAD,TURN LEFT INTO KWAGGA ROAD,DROP OFF AND LOAD,TURN RIHGT INTO MAUNDE STREET,ENTER MPHALANE MAIN TAXI RANK.

ALTERNATIVE RETURN:

FROM WANDER- WALT MAIN TAXI RANK,LOAD,TURN LEFT INTO PROES STREET,RIGHT INTO DF MALAN ROAD TURN LEFT INTO VOM-HAGEN STREET,JOIN N4 PROCEED INTO KWAGGA PLAZAAR,OFF-RAMP AND JOIN ACADIAN STREET,PROCEED INTO KALAFONG HOSPITAL ,DROP OFF ONLY,TURN RIGHT INTO MORWE STREET,TURN LEFT INTO KOMANE STREET,TURN RIGHT INTO RAMUSHU STREET,DROP OFF ONLY,TURN LEFT INTO SEKHU STREET,TURN RIGHT INTO RAMOKGOPA STREET,ENTER MPHALANE MAIN TAXI RANK.

7.1.1.1 MPHALANE MAIN TAXI RANK (Origin), PRETORIA RETAIL PARK MAIN TAXI RANK (Destination) -GPTSHASTOA0210(1000K01001MX00052594)FROM MPHALANE MAIN TAXI RANK,TURN LEFT INTO MASUPA STREET,TURN RIGHT INTO CHURCH STREET (R104),TURN LEFT INTO DF MALAN ROAD,TURN RIGHT INTO BOOM STREET,TURN LEFT INTO MARABASTARD MAIN TAXI RANK,DROP OFF ONLY,TURN RIGHT INTO ANDRIES STREET,TURN LEFT INTO VERMEULIN STREET,TURN LEFT INTO VANDER-WALT MAIN TAXI RANK.

RETURN:

FROM WANDER- WALT MAIN TAXI RANK,LOAD,TURN LEFT INTO PROED STREET,RIGHT INTO DF MALAN ROAD,OFF-RAMP INTO T.U.T,TURN LEFT INTO VAN-DEMBERG STREET,TURN RIGHT INTO STAATSARTILLERIE STREET,TURN LEFT INTO DUPLESSI STREET,TURN LEFT INTO ALBERTINO STREET,TURN RIGHT INTO MOKEL STREET,TURN LEFT INTO SECHARACHANG STREET,TURN RIGHT INTO N4,OFFRAMP INTO ARCADIAN STREET,TURN LEFT INTO LAUTUS STREET,PROCEED TO LAUTUAS EXTENTION,TURN RIGHT JOIN R104,TURN LEFT INTO MASUPA STREET,TURN RIGHT INTO MAUNDE STREET,JOIN R511,TURN LEFT INTO R512,TURN LEFT INTO R104, PROCEED INTO BROEDERSTROOM TAXI RANK,DROP OFF AND LOAD,PROCEED AND TURN RIGHT INTO MPHALANE MAIN TAXI RANK.

1) AOGPGP0127673 2) CJ MSIZA 6709295335087 8	3) 328 BLOCK IA, SOSHANGUVE, PRETORIA, 0152 SOSHANGUVE LOCAL & LONG DISTANCE TAXI ASSOCIATION
4) not available New OL6)	5) 1 x 15 (Seating) Gazette Number: GPGTSHW914 (17 Jul 2019)

7.1.) Proposed List of Routes

- 7.1.1.) Minibus taxi-type service
- 7.1.1.1. RIET-GAT TAXI RANK (MABOPANE) (Origin), ROSSLYN MAIN TAXI RANK (Destination) -
- GPTSH(SOLLDTA)3502(1001KJ1001Q600056680)NO INFORMATION ON ARTA FORM

FROM REITGAT MAIN TAXI RANK, LOAD, TURN RIGHT INTO BUITERKANT STREET, PROCEED AND PASS COMMISIONER STREET, TURN RIGHT INTO RUTH FIRST STREET, TURN LEFT INTO M17, TURN LEFT INTO M20 (HEBRON ROAD), PROCEED AND TURN RIGHT INTO M20 (ROSSLYN ROAD), TURN RIGHT INTO KITSHOFF STREET, DROP OFF ONLY, TURN LEFT INTO PIET RAUTERNBACH STREET, DROP OFF ONLY, TURN LEFT INTO R566, DROP OFF, TURN RIGHT INTO HARDIE MULLER STREET, DROP OFF, PROCEED AND TURN RIGHT INTO FRANCE DU TOIT STREET, DROP OFF, PROCEED UNTIL BMW FACTORY, DROP OFF, TURN RIGHT INTO COR DELFOS STREET, DROP OFF, TURN RIGHT INTO HENDRIC VAN ECK STREET, DROP OFF, PROCEED AND TURN RIGHT INTO ERNEST OPPENHEIMER STREET, DROP OFF, PROCEED AND TURN LEFT INTO HILIUM STREET, DROP OFF, PROCEED AND TURN RIGHT INTO M20 (ROSSLYN ROAD), PROCEED AND TURN RIGHT INTO PIET PRETORIUS STREET, PROCEED AND TURN RIGHT INTO ROSSLYN MAIN TAXI RANK, DROP OFF AND LOAD. RETURN

FROM ROSSLYN MAIN TAXI RANK, TURN LEFT INTO PIET PRETORIUS STREET, TURN LEFT INTO M20 ROSSLYN ROAD, PROCEED AND TURN LEFT M20 (HEBRON ROAD), TURN RIGHT INTO M17, PROCEED AND TURN RIGHT INTO RUTH FIRST ROAD, TURN LEFT INTO BUITEKANT STREET, PROCEED STRAIGHT TO RIETGAT MAIN TAXI RANK DROP OFF AND LOAD.

7.1.1.2. RIET-GAT TAXI RANK (MABOPANE) (Origin), AKASIA STATION MAIN TAXI RANK (Destination) -GPTSH(SOLLDTA)3503(1001KJ10020Y00056685)FROM RIETGAT MAIN TAXI RANK, LOAD, TURN RIGHT INTO BUITEKANT STREET, PROCEED AND PASS COMMISIONER STREET, TURN RIGHT INTO RUTH FIRST STREET, TURN LEFT INTO M17, TURN LEFT INTO M20 (HEBRON ROAD), PROCEED AND TURN RIGHT INTO M20 (ROSSLYN ROAD), TURN RIGHT INTO PIET PRETORIUS STREET, PROCEED AND TURN LEFT INTO DE-WAAL STREET, TURN RIGHT INTO DOREEN LAAN STREEET, PROCEED AND TURN LEFT INTO FRED OTTO STREET, PROCEED AND ENTER AKASIA STATION MAIN TAXI RANK, DROP OFF AND LOAD.

RETURN USING SAME ROUTE

7.1.1.3. RIET-GAT TAXI RANK (MABOPANE) (Origin), SOSHANGUVE BLOCK K, L AND M ENDING AT CIRCUIT OFFICE (Destination) - GPTSH(SOLLDTA)3501.A3(1001KJ10020X00056672)ALTERNATIVE:3 FROM RIETGAT MAIN TAXI RANK, LOAD, TURN RIGHT INTO BUITERKANT STREET, PROCEED AND TURN RIGHT INTO BLOCK K, DROP OFF AND LOAD, PROCEED STRAIGHT INTO BLOCK M, DROP OFF AND LOAD,

PROCEED UNTIL SOSHANGUVE TSHWANE UNIVERSITY OF TECHNOLOGY, DROP OFF AND LOAD, TURN RIGHT INTO T.U.T ROAD, PROCEED UNTIL CIRCUIT OFFICE, DROP OFF AND LOAD.

RETURN:

FROM CIRUIT OFFICE, LOAD, PROCEED STRAIGHT UNTIL T.U.T MAIN GATE, DROP OFF AND LOAD, PROCEED AND TURN RIGHT INTO PHILLIP ROAD, TURN RIGHT INTO BLOCK V V, PROCEED WITHIN BLOCK V V, TURN RIGHT INTO PHILLIP ROAD, PROCEED UNTIL TRANSFER ROAD, DROP OFF AND LOAD, PROCEED STRAIGHT AND RETURN BACK TO RIERGAT MAIN TAXI RANK.

7.1.1.4. RIET-GAT TAXI RANK (MABOPANE) (Origin), SOSHANGUVE BLOCK K, L AND M ENDING AT CIRCUIT OFFICE (Destination) - GPTSH(SOLLDTA)3501.A4(1001KJ10020X00056674)ALTERNATIVE:A4 FROM RIETGAT MAIN TAXI RANK, LOAD, TURN RIGHT INTO BUITERKANT STREET, PROCEED AND TURN RIGHT UNTIL BLOCK K (POWER STATION) PROCEED WITHIN BLOCK K, PROCEED AND PASS MASHIGO FUNERAL UNDERTAKER, PROCEED TURN RIGHT AT KALALA SHOPPING CENTRE (HILTOP), PROCEED STRAIGHT UNTIL T.JUNCTION AND TURN LEFT INTO T.U.T ROAD, TURN RIGHT AND PROCEED TOWARDS T.U.T MAIN GATE, PROCEED AND TURN LEFT INTO PHILLIP ROAD, DROP OFF AND LOAD, TURN RIGHT INTO BLOCK V V, PROCEED WITHIN BLOCK V V, TURN RIGHT INTO PHILLIP ROAD, PROCEED UNTIL TRANSFER ROAD, DROP OFF AND LOAD,

PROCEED STRAIGHT AND RETURN BACK TO RIERGAT MAIN TAXI RANK.

7.1.1.5. SOSHANGUVE RIETGAT MAIN TAXI RANK (Origin), SOSHANGUVE BLOCK NN (Destination) -GPTSH(SOLLDTA)3508(1001OK10020Z00056720)FROM SOSHANGUVE RIETGAT MAIN TAXI RANK, LOAD, TURN LEFT INTO BUITEKANT STREET, PROCEED AND TURN LEFT INTO MASHAMAITE ROAD, TURN RIGHT INTO BUS DEPOT ROAD, TURN LEFT INTO BLOCK NN, DROP OFF AND LOAD,

RETURN

FROM SOSHANGUVE BLOCK NN, LOAD, TURN RIGHT INTO LUCAS MANGOPE HIGH-WAY, DROP OFF AND LOAD, TURN RIGHT INTO BUITEKANT STREET, TURN RIGHT INTO SOSHANGUVE RIETGAT MAIN TAXI RANK.

7.1.1.6. SOSHANGUVE RIETGAT MAIN TAXI RANK (Origin), SOSHANGUVE APLA SECTION (Destination) -GPTSH(SOLLDTA)3509(10010K10021000056721)FROM RIETGAT MAIN TAXI RANK, LOAD, TURN LEFT INTO BUITEKANT STREET, PROCEED STRAIGHT TO BLOCK IA AND FF, DROP OFF AND LOAD, PROCEED TO BLOCK LL AND GG, DROP OFF AND LOAD, PROCEED TO BLOCK JJ AND HH, DROP OFF AND LOAD, TURN LEFT INTO BLOCK JJ, PROCEED STRAIGHT UNTIL SOSHANGUVE APLA SECTION, DROP OFF AND LOAD,

RETURN BACK USING THE SAME ROUTE

7.1.1.7. RIET-GAT TAXI RANK (MABOPANE) (Origin), PRETORIA BLOED STREET RETAIL PARK MAIN TAXI RANK (Destination) - GPTSH(SOLLDTA)3507.A1(1001KJ1001MX00056717)ALTERNATIVE: FROM RIETGAT MAIN TAXI RANK, LOAD, TURN RIGHT INTO BUITERKANT STREET, PROCEEED, TURN LEFT INTO COMMISIONER STREET, PROCEED STRAIGHT INTO R80, TURN LEFT INTO MOPANE ROAD, TURN RIGHT INTO SOUTPAN ROAD (M35), OFFLOAD, PROCEED TO ONDERSTERPOORT HOSPITAL, OFFLOAD, TURN LEFT INTO R556, PROCEED AND TURN RIGHT INTO M1, PROCEED AND PASS PRETORIA ROAD, DROP OFF AND LOAD, PROCEED AND TURN RIGHT INTO PAUL KRUGER STREET, DROP OFF AND LOAD, PROCEED AND TURN LEFT INTO VERMEULIN STREET, OFFLOAD, TURN LEFT INTO VAN DER WALT STREET, OFFLOAD, TURN RIGHT INTO BOOM STREET, OFFLOAD, TURN RIGHT INTO PRINSLOO STREET, OFFLOAD, PROCEED AND TURN RIGHT INTO BLOED STREET RETAIL PARK MAIN TAXI RANK, DROP OFF AND LOAD.

RETURN:

FROM BLOED STREET MAIN TAXI RANK, LOAD, TURN RIGHT INTO BLOED STREET, TURN RIGHT INTO PAUL KRUGER STREET, PROCEED STRAIGHT INTO MANSFIELD ROAD OR PAUL KRUGER STREET, PROCEED STRAIGHT INTO DF MALAN ROAD, TURN LEFT INTO R566, TURN RIGHT INTO M35 SOUTPAN ROAD, OFFLOAD, TURN LEFT INTO MOPANE ROAD, OFFLOAD, TURN RIGHT INTO COMMISIONER STREET, OFFLOAD, PROCEED AND TURN RIGHT INTO BUITERKANT STREET OFFLOAD, PROCEED AND TURN LEFT INTO RIETGAT MAIN TAXI RANK.

ALTERNATIVE RETURN:

FROM BLOED STREET MAIN TAXI RANK, LOAD, TURN RIGHT INTO BLOED STREET, TURN RIGHT INTO PAUL KRUGER STREET, PROCEED STRAIGHT INTO MANSFIELD ROAD OR PAULKRUGER STREET, PROCEED STRAIGHT INTO DF MALAN ROAD, TURN LEFT INTO R566, PROCEED STRAIGHT AND TURN LEFT INTO R80, PROCEED STRAIGHT INTO COMMISINER STREET, OFFLOAD, TURN RIGHT INTO BUITERKANT STREET, OFFLOAD, PROCEED AND TURN LEFT INTO RIETGAT MAIN TAXI RANK.

7.1.1.8. RIET-GAT TAXI RANK (MABOPANE) (Origin), PRETORIA BLOED STREET RETAIL PARK MAIN TAXI RANK

(Destination) - GPTSH(SOLLDTA)3507.A3(1001KJ1001MX00056719)ALTERNATIVE:

FROM RIETGAT MAIN TAXI RANK, LOAD, TURN RIGHT INTO BUITEKANT STREET, PROCEED AND TURN LEFT INTO RUTH FIRST ROAD, PROCEED TO BLOCK UU, WW, LKK, LOAD, PROCEED AND TURN LEFT INTO M20, LOAD, TURN RIGHT INTO BLOCK XX, LOAD, TURN RIGHT INTO THAPELO KHUNGWANA FUNERAL PARLOUR, LOAD, TURN RIGHT WITHIN BLOCK XX AND PROCEED TO WHITE HOUSE, LOAD, PROCEED TO BIG TIME CELL C, LOAD, TURN RIGHT INTO LETLAPENG PASSAGE, LOAD, TURN LEFT NEXT TO MASHIPISANE SHOP, LOAD, TURN RIGHT INTO UMPHOKO STREET, LAOD, TURN RIGHT INTO UMPHAFA STREET, LAOD, TURN LEFT INTO RETHUSASECHABA TUCK SHOP, LOAD, PROCEED TO THANDABANTU TUCK SHOP, LOAD, TURN AT PAULINE TACK SHOP, LOAD, TURN RIGHT INTO M20, TURN LEFT INTO R80, PROCEED AND TURN RIGHT INTO DF MALAN ROAD, TURN LEFT INTO BOOM STREET, OFFLOAD, TURN RIGHT INTO PRINSLOO STREET, OFFLOAD, TURN RIGHT INTO BLOED STREET, OFFLOAD, PROCEED AND TURN RIGHT INTO BLOED STREET MAIN TAXI RANK. OFFLOAD AND LOAD.

RETURN:

FROM BLOED STREET MAIN TAXI RANK, LOAD, TURN RIGHT INTO BLOED STREET, TURN RIGHT INTO DF MALAN ROAD, TURN LEFT INTO R80, PROCEED AND TURN LEFT INTO M20 (HEBRON ROAD), TURN LEFT INTO BLOCK XX, OFFLOAD, TURN RIGHT INTO THAPELO KHUNGWANA FUNERAL PARLOUR, OFFLOAD, TURN RIGHT AND PROCEED STRAIGHT TO WHITE HOUSE, OFFLOAD, PROCEED TO BIG TIME CELL C, OFFLOAD, TURN RIGHT AND TURN LEFT INTO LETLAPENG, OFFLOAD, TURN LEFT NEXT TO MASHIPISANE SHOP, OFFLOAD, TURN RIGHT INTO UMPHOKO STREET, OFFLOAD, TURN RIGHT INTO UMPHAFA STREET, OFFLOAD, TURN LEFT AND RIGHT INTO RETHUSASECHABA TUCK SHOP, OFFLOAD, PROCEED TO THANDABANTU TUCK SHOP OFFLOAD, MAKE A U-TURN TURN AT PAULINE TACK SHOP, TURN LEFT INTO M20, PROCEED AND TURN RIGHT INTO BLCKS UU AND WW, PROCEED STRAIGHT INTO BUITEKANT STREET, PROCEED AND CROSS COMMISSIONER STREET, PROCEED AND TURN LEFT INTO RIETGAT MAIN TAXI RANK. OFFLOAD AND LOAD.

7.1.1.9. RIET-GAT TAXI RANK (MABOPANE) (Origin), BELLE OMBRE STATION MAIN TAXI RANK (Destination) -GPTSH(SOLLDTA)3506.A1(1001KJ1001RA00056715)ALTERNATIVE: FROM RIETGAT MAIN TAXI RANK, LOAD, TURN RIGHT INTO BUITERKANT STREET, PROCEED AND TURN LEFT INTO COMMISIONER STREET, PROCEED STAIGHT INTO R80, OFF RAMP AND TURN LEFT INTO BREMMER STREET, OFFLOAD, PROCEED AND TURN LEFT INTO MOOT STREET, OFFLOAD, TURN RIGHT INTO DF MALAN ROAD, OFFLOAD, PROCEED AND TURN LEFT INTO BOOM STREET, OFFLOAD, PROCEED AND TURN LEFT INTO COWIE STREET, PROCEED AND TURN RIGHT INTO BELLE OMBRE STATION MAIN TAXI RANK, DROP OFF AND LOAD.

RETURN:

FROM BELLE OMBRE MAIN TAXI RANK, LOAD, TURN LEFT INTO COWIE STREET, TURN RIGHT INTO BLOED STREET, PROCEED AND TURN RIGHT INTO DF MALAN ROAD, TURN LEFT INTO MABOPANE HIGH-WAY (R80), PROCEED STAIGHT INTO COMMISIONER STREET, OFFLOAD, PROCEED AND TURN RIGHT INTO BUITERKANT STREET, OFFLOAD, PROCEED AND TURN LEFT INTO RIETGAT MAIN TAXI RANK, DROP OFF AND LOAD.

7.1.1.1 RIET-GAT TAXI RANK (MABOPANE) (Origin), PRETORIA BLOED STREET RETAIL PARK MAIN TAXI RANK (Destination) - GPTSH(SOLLDTA)3507(1001KJ1001MX00056716)FROM RIETGAT MAIN TAXI RANK, LOAD, TURN RIGHT INTO BUITERKANT STREET, PROCEEED AND TURN LEFT INTO COMMISIONER STREET, PROCEED STRAIGHT INTO R80, TURN LEFT INTO MOPANE ROAD, TURN RIGHT INTO SOUTPAN ROAD (M35), OFFLOAD, PROCEEED TO ONDERSTERPOORT HOSPITAL, OFFLOAD, TURN LEFT INTO R566, PROCEED AND TURN RIGHT INTO M1 SOUTH, PROCEED TO PRETORIA ROAD, DROP OFF AND LOAD, PROCEED AND TURN RIGHT INTO PAUL KRUGER STREET, OFFLOAD AND LOAD, TURN LEFT INTO BOOM STREET, OFFLOAD, TURN RIGHT INTO PRINSLOO STREET, OFFLOAD, TURN RIGHT INTO BLOED STREET, PROCEED AND TURN RIGHT INTO BLOED STREET MAIN TAXI RANK, DROP OFF AND LOAD.

RETURN:

FROM BLOED STREET MAIN TAXI RANK, LOAD, TURN RIGHT INTO BLOED STREET, TURN RIGHT INTO PAUL KRUGER STREET, PROCEED STRAIGHT INTO MANSFIELD ROAD OR PAULKRUGER STREET, OFFLOAD, PROCEED AND STRAIGHT INTO DF MALAN ROAD, TURN LEFT INTO R566, TURN RIGHT INTO M35 (SOUTPAN ROAD), OFFLOAD, TURN LEFT INTO MOPANE ROAD, OFFLOAD, TURN RIGHT INTO COMMISIONER STREET, OFFLOAD, PROCEED AND TURN RIGHT INTO BUITERKANT STREET, OFFLOAD, PROCEED AND TURN LEFT INTO RIETGAT MAIN TAXI RANK.

7.1.1.1 RIET-GAT TAXI RANK (MABOPANE) (Origin), PRETORIA BLOED STREET RETAIL PARK MAIN TAXI RANK (Destination) - GPTSH(SOLLDTA)3505.A3(1001KJ1001MX00056713)ALTERNATIVE : FROM RIETGAT MAIN TAXI RANK, LOAD, TURN RIGHT INTO BUITERKANT STREET, PROCEED AND TURN LEFT INTO COMMISIONER STREET, PROCEED UNTIL R80, PROCEED STRAIGHT AND TURN RIGHT INTO DF MALAN ROAD, TURN LEFT INTO BOOM STREET, OFFLOAD, TURN RIGHT INTO SCHURBAT STREET, DROP OFF ONLY, TURN LEFT INTO VERMEULEN STREET, OFFLOAD, PROCEED AND TURN LEFT INTO BEATRIX STREET, OFFLOAD, PROCEED AND TURN LEFT INTO PROES STREET, OFFLOAD, TURN RIGHT INTO DU TOIT STREET, OFFLOAD, PROCEED STRAIGHT AND JOIN BLOED STREET, TURN RIGHT INTO BLOED STREET MAIN TAXI RANK. DROP OFF AND LOAD.

RETURN :

FROM BLOED MAIN TAXI RANK, LOAD, TURN RIGHT INTO BLOED STREET, TURN RIGHT INTO DF MALAN ROAD, TURN LEFT INTO R80, PROCEED STRAIGHT INTO COMMISSIONER STREET, PROCEED AND TURN RIGHT INTO BUITERKANT STREET, PROCEED AND TURN LEFT IINTO RIETGAT MAIN TAXI RANK. DROP OFF.

7.1.1.1 RIET-GAT TAXI RANK (MABOPANE) (Origin), PRETORIA BELLE OMBRE MAIN TAXI RANK (Destination) -GPTSH(SOLLDTA)3506(1001KJ1001R800056714)FROM RIETGAT MAIN TAXI RANK, LOAD, TURN RIGHT INTO BUITERKANT STREET, PROCEED AND TURN LEFT INTO COMMISIONER STREET, PROCEED STRAIGHT INTO R80, OFF RAMP AND TURN LEFT INTO BREMMER STREET, OFFLOAD, PROCEED AND TURN LEFT INTO MOOT STREET, OFFLOAD, TURN RIGHT INTO DF MALAN ROAD, OFFLOAD, PROCEED AND TURN LEFT INTO BOOM STREET, OFFLOAD, PROCEED AND TURN LEFT INTO PORTGITER STREET, OFFLOAD, PROCEED AND TURN RIGHT INTO BELLE OMBRE PLAZA MAIN TAXI RANK, DROP OFF AND LOAD.

RETURN :

FROM BELLE OMBRE PLAZA MAIN TAXI RANK, LOAD, PROCEED STRAIGHT INTO SCHUBARD STREET, TURN RIGHT INTO BLOED STREET, PROCEED AND TURN RIGHT INTO DF MALAN ROAD, PROCEED AND TURN LEFT INTO R80, PROCEED STRAIGHT INTO COMMISSIONER STREET, OFFLOAD, PROCEED AND TURN RIGHT INTO BUITERKANT STREET, OFFLOAD, PROCEED AND TURN LEFT INTO RIETGAT MAIN TAXI RANK.

7.1.1.1 SOSHANGUVE RIETGAT MAIN TAXI RANK (Origin), SOSHANGUVE BLOCK F, G AND H. (TRANSFER) (Destination) -GPTSH(SOLLDTA)3501.A2(10010K10020W00056711)ALTERNATIVE : FROM REITGAT MAIN TAXI RANK, LOAD, TURN RIGHT INTO BUITEKANT STREET, TURN LEFT AT GARDEN CENTRE, PROCEED STRAIGHT AND TURN LEFT INTO TOTAL GARAGE ROAD, PROCEED AND TURN RIGHT INTO HALALA ROAD, TURN RIGHT INTO COLLEGE ROAD. PROCEED STRAIGHT UNTIL TRANSFER, DROP OFF AND LOAD ALONG THE ROUTE.

RETURN BACK THE SAME ROUTE TO RIETGAT MAIN TAXI RANK.

7.1.1.1 RIET-GAT TAXI RANK (MABOPANE) (Origin), PRETORIA BLOED STREET RETAIL PARK MAIN TAXI RANK (Destination) - GPTSH(SOLLDTA)3505.A2(1001KJ1001MX00056712)ALTERNATIVE: FROM RIETGAT MAIN TAXI RANK, LOAD, TURN RIGHT INTO BUITERKANT STREET, PROCEED AND TURN LEFT INTO COMMISIONER STREET, PROCEED STRAIGHT INTO R80, PROCEED STRAIGHT AND TURN RIGHT INTO DF MALAN, TURN LEFT INTO BOOM STREET, DROP OFF, TURN RIGH INTO SCHURBAT STREET, DROP OFF ONLY, TURN LEFT INTO VERMEULEN STREET, DROP OFF, PROCEED STRAIGHT AND TURN LEFT INTO BEATRIX STREET, DROP OFF, TURN RIGHT INTO DR SAVAGE ROAD, DROP OFF, PROCEED AND TURN RIGHT INTO BLOED STREET, DROP OFF, PROCEED AND TURN RIGHT INTO BLOED STREET MAIN TAXI RANK, DROP OFF AND LOAD.

RETURN:

FROM BLOED MAIN TAXI RANK, LOAD, TURN RIGHT INTO BLOED STREET, TURN RIGHT INTO DF MALAN ROAD, TURN LEFT INTO R80, PROCEED STRAIGHT INTO COMMISSIONER STREET, PROCEED AND TURN RIGHT INTO BUITERKANT STREET, PROCEED AND TURN LEFT IINTO RIETGAT MAIN TAXI RANK. DROP OFF.

7.1.1.1 RIET-GAT TAXI RANK (MABOPANE) (Origin), PRETORIA BLOED STREET RETAIL PARK MAIN TAXI RANK (Destination) - GPTSH(SOLLDTA)3505.A5(1001KJ1001MX00056709)ALTERNATIVE :A5 FROM RIETGAT MAIN TAXI RANK, LOAD, TURN RIGHT INTO BUITERKANT STREET, PROCEED AND TURN LEFT INTO COMMISIONER STREET, PROCEED STRAIGHT INTO R80, PROCEED AND OFF-RAMP LEFT INTO BREMMER STREET, OFFLOAD, PROCEED AND TURN LEFT INTO MOOT STREET, OFFLOAD, TURN RIGHT INTO DF MALAN ROAD, OFFLOAD, PROCEED AND TURN LEFT INTO BOOM STREET, OFFLOAD, PROCEED AND TURN RIGHT INTO PRINSLO STREET, OFFLOAD, TURN RIGHT INTO BLOED STREET, PROCEED AND TURN RIGHT INTO BLOED STREET MAIN TAXI RANK.

RETURN:

FROM BLOED MAIN TAXI RANK, LOAD, TURN RIGHT INTO BLOED STREET, TURN RIGHT INTO DF MALAN ROAD, TURN LEFT INTO R80, PROCEED STRAIGHT INTO COMMISSIONER STREET, PROCEED AND TURN RIGHT INTO BUITERKANT STREET, PROCEED AND TURN LEFT IINTO RIETGAT MAIN TAXI RANK. DROP OFF.

7.1.1.1 RIET-GAT TAXI RANK (MABOPANE) (Origin), SOSHANGUVE BLOCK HH (Destination) -GPTSH(SOLLDTA)3510(1001KJ10021100056710)FROM RIETGAT MAIN TAXI RANK, LOAD, TURN LEFT INTO BUITEKANT STREET, PROCEED TO BLOCK IA TO FF, DROP OFF AND LOAD, PROCEED TO BLOCK LL AND GG, OFFLOAD AND LOAD, PROCEED TO BLOCK JJ AND HH, DROP OFF AND LOAD, TURN RIGHT INTO BLOCK HH, DROP OFF AND LOAD,

RETURN:

FROM SOSHANGUVE BLOCK HH, LOAD, PROCEED AND TURN LEFT INTO LERATO BOTTLE STORE ROAD,

OFFLOAD AND LOAD, TURN LEFT INTO BUITEKANT STREET, LOAD AND OFFLOAD, PROCEED AND TURN RIGHT INTO RIETGAT MAIN TAXI RANK.

7.1.1.1 RIET-GAT TAXI RANK (MABOPANE) (Origin), WONDERPARK SHOPPING COMPLEX TAXI RANK (Destination) -GPTSH(SOLLDTA)3504(1001KJ1001UM00056697)FROM RIETGAT MAIN TAXI RANK, LOAD, TURN RIGHT INTO BUITEKANT STREET, PROCEED AND PASS COMMISIONER STREET, TURN RIGHT INTO RUTH FIRST STREET, TURN LEFT INTO M17, TURN LEFT INTO M20 (HEBRON ROAD), PROCEED AND TURN RIGHT INTO M20 (ROSSLYN ROAD), TURN RIGHT INTO PIET PRETORIUS STREET, PROCEED AND TURN LEFT INTO DE-WAAL STREET, TURN RIGHT INTO DOREEN LAAN STREEET, TURN LEFT INTO FIRST AVENUE, TURN RIGHT INTO REGINALD LAAN STREET, TURN LEFT INTO DALE LAAN, DROP OFF AND LOAD, PROCEED TO AKASIA MUNICIPALITY OFFICES, OFFLOAD AND LOAD, TURN RIGHT INTO HENDRICK STREET, TURN LEFT INTO WONDERPARK SHOPPING COMPLEX, OFFLOAD AND LOAD.

RETURN BACK USING THE SAME ROUTE.

7.1.1.1 RIET-GAT TAXI RANK (MABOPANE) (Origin), PRETORIA BLOED STREET RETAIL PARK MAIN TAXI RANK (Destination) - GPTSH(SOLLDTA)3505.A4(1001KJ1001MX00056702)ALTERNATIVE:A4 FROM RIETGAT MAIN TAXI RANK, LOAD, TURN RIGHT INTO BUITERKANT STREET, PROCEED AND TURN LEFT INTO COMMISIONER STREET, PROCEED STRAIGHT INTO R80, PROCEED AND TURN RIGHT INTO DF MALAN ROAD, TURN LEFT INTO BOOM STREET, OFFLOAD, PROCEED AND TURN RIGHT INTO PAUL KRUGER, OFFOAD, TURNLEFT INTO VERMEULIN STREET, OFFLOAD, TURN LEFT INTO VANDER WALT STREET, OFFLOAD, TURN RIGHT INTO BOOM STREET, OFFLOAD, TURN RIGHT INTO PRINSLO STREET, PROCEED AND TURN RIGHT INTO BLOED STREET RATEIL PARK MAIN TAXI RANK.

RETURN :

FROM BLOED MAIN TAXI RANK, LOAD, TURN RIGHT INTO BLOED STREET, TURN RIGHT INTO DF MALAN ROAD, TURN LEFT INTO R80, PROCEED STRAIGHT INTO COMMISSIONER STREET, PROCEED AND TURN RIGHT INTO BUITERKANT STREET, PROCEED AND TURN LEFT IINTO RIETGAT MAIN TAXI RANK. DROP OFF.

7.1.1.1 RIET-GAT TAXI RANK (MABOPANE) (Origin), PRETORIA BLOED STREET RETAIL PARK MAIN TAXI RANK (Destination) - GPTSH(SOLLDTA)3505(1001KJ1001MX00056687)FROM RIETGAT MAIN TAXI RANK, LOAD, TURN RIGHT INTO BUITERKANT STREET, PROCEED AND TURN LEFT INTO COMMISIONER STREET, PROCEED STRAIGHT INTO R80, PROCEED STRAIGHT AND TURN RIGHT INTO DF MALAN ROAD, TURN LEFT INTO BOOM STREET, OFFLOAD, TURN RIGH INTO SCHURBAT STREET, DROP OFF ONLY, TURN LEFT INTO VERMEULEN STREET, DROP OFF, TURN LEFT INTO VAN DER- WALT STREET, DROP OFF ONLY, TURN RIGHT INTO BOOM STREET, DROP OFF, TURN RIGHT INTO PRINSLO STREET, TURN RIGHT INTO BLOED STREET, PROCEED AND TURN RIGHT INTO BLOED STREET RETAIL PARK MAIN TAXI RANK. DROP OFF AND LOAD.

RETURN :

FROM BLOED MAIN TAXI RANK, LOAD, TURN RIGHT INTO BLOED STREET, TURN RIGHT INTO DF MALAN ROAD, TURN LEFT INTO R80, PROCEED STRAIGHT INTO COMMISSIONER STREET, PROCEED AND TURN RIGHT INTO BUITERKANT STREET, PROCEED AND TURN LEFT IINTO RIETGAT MAIN TAXI RANK. DROP OFF.

7.1.1.2 RIET-GAT TAXI RANK (MABOPANE) (Origin), PRETORIA BLOED STREET RETAIL PARK MAIN TAXI RANK (Destination) - GPTSH(SOLLDTA)3505.A1(1001KJ1001MX00056690)A1 ALTERNATIVE:A1 FROM RIETGAT MAIN TAXI RANK, LOAD, TURN RIGHT INTO BUITERKANT STREET, PROCEED AND TURN LEFT INTO COMMISIONER STREET, PROCEED STRAIGHT INTO R80, PROCEED STRAIGHT AND TURN RIGHT INTO DF MALAN ROAD, TURN LEFT INTO BOOM STREET, OFFLOAD, TURN RIGHT INTO SCHUBARD STREET, OFFLOAD, TURN LEFT INTO VERMEULEN STREET, OFFLOAD, TURN LEFT INTO DU TOIT STREET, OFFLOAD, PROCEED AND TURN LEFT INTO BLOED STREET, OFFLOAD, PROCEED AND TURN RIGHT INTO BLOED STREET RETAIL PARK MAIN TAXI RANK, DROP OFF AND LOAD.

RETURN :

FROM BLOED MAIN TAXI RANK, LOAD, TURN RIGHT INTO BLOED STREET, TURN RIGHT INTO DF MALAN ROAD, TURN LEFT INTO R80, PROCEED STRAIGHT INTO COMMISSIONER STREET, PROCEED AND TURN RIGHT INTO BUITERKANT STREET, PROCEED AND TURN LEFT IINTO RIETGAT MAIN TAXI RANK. DROP OFF.

7.1.1.2 RIET-GAT TAXI RANK (MABOPANE) (Origin), SOSHANGUVE EXTENTION 10, 12 AND 13 (Destination) -GPTSH(SOLLDTA)3523.A1(1001KJ10021C00056744)ALTERNATIVE: FROM RIETGAT MAIN TAXI RANK, LOAD, TURN RIGHT INTO BUITERKANT STREET, TURN RIGHT INTO RUTH FIRST STREET, OFFLOAD AND LOAD, TURN LEFT INTO M17, OFFLOAD AND LOAD, PROCEED STRAIGHT BETWEEN BLOCK TT AND EXTENTION 1, OFFLOAD AND LOAD, PROCEED AND TURN LEFT IKNTO HEBRON

ROAD, OFFLOAD AND LOAD, TURN LEFT INTO EXTENTION 13 AND 12, DROP OFF AND LOAD, PROCEED AND TURN LEFT INTO EXTENTION 10, DROP OFF AND LOAD, PROCEED AND TURN RIGHT INTO KGETHEGO DAY CARE CENTRE ROAD, OFFLOAD AND LOAD, PROCEED TO AYANDA DAY CARE CENTRE, OFFLOAD AND LOAD, RETURN BACK USING THE SAME ROUTE.

7.1.1.2 RIET-GAT TAXI RANK (MABOPANE) (Origin), SOSHANGUVE EXTENTION 1 (Destination) -GPTSH(SOLLDTA)3523.A2(1001KJ10021D00056745)ALTERNATIVE: FROM RIETGAT MAIN TAXI RANK, LOAD, TURN RIGHT INTO BUITERKANT STREET, TURN RIGHT INTO RUTH FIRST ROAD, TURN LEFT INTO M17, TURN RIGHT AT FOURWAY STOP, PROCEED AND ENTER EXTENTION 1, DROP OFF AND LOAD, RETURN:

FROM SOSHANGUVE EXTENSION 1, LOAD, PROCEED STRAIGHT INTO HEBRON ROAD, OFFLOAD AND LOAD, PROCEED AND TURN LEFT INTO M17, PROCEED AND TURN RIGHT INTO RUTH FIRST ROAD, PROCEED AND TURN LEFT INTO BUITEKANT STREET, PROCEED AND TURN LEFT INTO RIETGAT MAIN TAXI RANK,

7.1.1.2 RIET-GAT TAXI RANK (MABOPANE) (Origin), WONDERBOOM STATION MAIN TAXI RANK (Destination) -GPTSH(SOLLDTA)3524(1001KJ1001U300056747)FROM RIETGAT MAIN TAXI RANK, LOAD, TURN RIGHT INTO BUITERKANT STREET, TURN LEFT INTO COMMISIONER STREET, OFF- RAMP INTO R566 (ROSSLYN ROAD), TURN RIGHT INTO WILLEM KRUYWAGEL ROAD, DROP OFF AND LOAD, PROCEED AND TURN LEFT INTO DAAN DEWAT NEL ROAD, OFFLOAD AND LOAD, PROCEED AND TURN LEFT INTO GERRIET MARITZ STREET, OFFLOAD AND LOAD, PROCEED AND TO OK SHOPPING COMPLEX, OFFLOAD AND LOAD, PROCEED INTO GERITZ MARITZ STREET, OFFLOAD AND LOAD, TURN RIGHT INTO KOOS DELAREY STREET, OFFLAOD AND LOAD, TURN LEFT INTO RACHEL- DE BEER STREET, DROP OFF AND LOAD, PROCEED UNTIL WONDERBOOOM STATION MAIN TAXI RANK, DROP OFF AND LOAD.

RETURN:

FROM WONERBOOM MAIN TAXI RANK, LOAD, TURN RIGHT INTO RACHEL DE-BEER STREET, TURN LEFT INTO KOOS DELAREY ROAD, PROCEED AND TURN RIGHT INTO DAAN DE-WET NEL SREET, TURN LEFT INTO WILLEM KRYWAGEL ROAD, TURN RIGHT AND JOIN R566, PROCEED AND ON RAMP LEFT ONTO R80, PROCED INTO COMMISSIONER STREET, OFFLOAD, TURN RIGHT INTO BUITERKANT STREET, OFFLOAD, PROCEED AND TURN LEFT INTO RIETGAT MAIN TAXI RANK, OFFLOAD AND LAOD,

7.1.1.2 RIET-GAT TAXI RANK (MABOPANE) (Origin), SOSHANGUVE EXTENSION 10 (Destination) -GPTSH(SOLLDTA)3523(1001KJ10021B00056742)FROM REITGAT MAIN TAXI RANK, LOAD, TURN RIGHT INTO BUITEKANT STREET, TURN RIGHT INTO RUTH FIRST ROAD, TURN LEFT INTO M17, TURN LEFT INTO BLOCK TT SHOPPING COMPLEX, PROCEED TO REFITLHILEPELE PRIMARY SCHOOL, OFFLOAD AND LOAD, TURN RIGHT INTO COLLEN TAVERN, OFFLOAD AND LOAD, TURN LEFT INTO MADIBA PRIMARY SCHOOL, OFFLOAD AND LOAD, PROCEED AND PASS DITAUNG SECTION NEXT TO ZCC CHURCH, TURN RIGHT INTO EXTENTION 3. OFFLOAD AND LOAD, PROCEED STRAIGHT UNTIL M20 CROSS ROAD, TURN RIGHT INTO KOPANONG RAILWAY STATION, DROP OFF AND LOAD, TURN RIGHT INTO SOSHANGUVE EXTENTION 4, DROP OFF AND LOAD, PROCEED TO PHOMOLONG STATION, OFFLOAD AND LOAD, TURN LEFT INTO M20, PROCEED UNTIL SOSHANGUVE EXTENTION 5, DROP OFF AND LOAD, TURN LEFT INTO SOSHANGUVE EXTENTION 9, DROP OFF AND LOAD, TURN RIGHT INTO EXTENTION 10, DROP OFF AND LOAD, PROCEED STRAIGHT AND PASS TUMISANG DAY CARE CENTRE, PROCEED TO BOIPELO DAY CARE CENTRE, DROP OFF AND LOAD, PROCEED TO KGETHEGO DAY CARE CENTRE, DROP OFF AND LOAD, PROCEED TO AYANDA PRIMARY SCHOOL OFFLOAD AND LOAD, PROCEED TO NEW SOUTH AFRICA HARDWARE, OFFLOAD AND LOAD, TURN LEFT INTO SOSHANGUVE EXTENTION 2, OFFLOAD AND LOAD, PROCEED AND TURN RIGHT INTO ITUMELENG PRIMARY SCHOOL ROAD, DROP OFF AND LOAD, TURN LEFT INTO SEKHIKHUNI STREET, PROCEED STRAIGHT AND JOIN M17, DROP OFF AND LOAD,

RETURN BACK THE SAME ROUTE

7.1.1.2 SOSHANGUVE RIETGAT MAIN TAXI RANK (Origin), SOSHANGUVE BLOCK F, G AND H. (TRANSFER) (Destination) -GPTSH(SOLLDTA)3501(1001OK10020W00056661)FROM RIETGAT MAIN TAXI RANK, LOAD, TURN RIGHT INTO BUITEKANT STREET, TURN LEFT INTO F WEST ROUTE, PROCEED STRAIGHT, TURN LEFT INTO OLD OFFICE ROAD, AT 3 WAY STOP TURN LEFT INTO TOTAL GARAGE ROAD BLOCK F, PROCEED STRAIGHT BETWEEN BLOCK F AND H, PROCEED STRAIGHT PASS FALALA UNTIL ENGEN GARAGE, BLOCK CC. RETURN BACK LOADING AND OFFLOADING, TURN LEFT INTO VILAKAZI ROAD, PROCEED STRAIGHT AND TURN RIGHT INTO COLLEGE ROAD PROCEED STRAIGHT UNTIL TRANSFER, DROP OFF AND LOAD ALONG THE ROUTE.

RETURN BACK THE SAME ROUTE TO RIETGAT MAIN TAXI RANK.

7.1.1.2 SOSHANGUVE RIETGAT MAIN TAXI RANK (Origin), SOSHANGUVE BLOCK F, G AND H. (TRANSFER) (Destination) - GPTSH(SOLLDTA)3501.A1(1001OK10020W00056663)ALTERNATIVE :A1

FROM RIETGAT MAIN TAXI RANK, LOAD, PROCEED STRAIGHT INTO CARAVAN ROAD, TURN RIGHT INTO BLOCK AA, DROP OFF AND LOAD, PROCEED INTO NYATHIKAZI ROAD. DROP OFF AND LOAD, PROCEED AND TURN LEFT INTO BUITEKANT STREET, DROP OFF AND LOAD, TURN LEFT INTO F WEST ROAD, DROP OFF AND LOAD, PROCEED STRAIGHT AND TURN LEFT INTO OLD OFFICE ROAD, AT 3 WAY STOP TURN LEFT INTO TOTAL GARAGE ROAD BLOCK F, PROCEED STRAIGHT BETWEEN BLOCK F AND H, PROCEED STRAIGHT PASS FALALA UNTIL ENGEN GARAGE, BLOCK CC. RETURN BACK LOADING AND OFFLOADING, TURN LEFT INTO VILAKAZI ROAD, PROCEED STRAIGHT AND TURN RIGHT INTO COLLEGE ROAD PROCEED STRAIGHT UNTIL TRANSFER, DROP OFF AND LOAD ALONG THE ROUTE.

- 7.1.1.2 RIET-GAT TAXI RANK (MABOPANE) (Origin), GA-RANKUWA GEORGE MUKHARI HOSPITAL TAXI RANK (Destination) - GPTSH(SOLLDTA)3522.A1(1001KJ1001ON00056740)ALTERNATIVE: FROM RIETGAT MAIN TAXI RANK, LOAD, TURN RIGHT INTO BUITERKANT STREET, PROCEED AND TURN RIGHT INTO COMMISIONER STREET, PROCEED UNTIL WALTER GARAGE, TURN LEFT BETWEEN BLOCK A AND B, PROCEED UNTIL OLD BUS TERMINUS, TURN LEFT AND PROCEED AND PROCEED AND TURN RIGHT INTO LOVEDAY STREET AT TRAFFIC CIRCLE, TURN LEFT INTO MORULA SUN ROAD, PROCEED TO HEBRON ROAD, DROP OFF ONLY, PROCEED AND TURN LEFT INTO OK SHOPPING CENTRE, DROP OFF ONLY, PROCEED STRAIGHT AND JOIN GEORGE MOKHARI ROAD, PROCEED STRAIGHT AND TURN LEFT INTO GEORGE MOKHARI HOSPITAL MAIN TAXI RANK. DROP OFF AND LOAD, RETURN BACK USING SAME ROUTE.
- 7.1.1.2 RIET-GAT TAXI RANK (MABOPANE) (Origin), Ga-Rankuwa Hospital (Ga-Rankuwa) (Destination) -GPTSH(SOLLDTA)3522.A2(1001KJ1000MP00056741)ALTERNATIVE: FROM REITGAT MAIN TAXI RANK, LOAD, TURN RIGHT INTO BUITERKANT STREET, TURN RIGHT INTO RUTH FIRST ROAD, TURN LEFT INTO M17, PROCEED STRAIGHT AND TURN RIGHT INTO GEORGE MOKHARI ROAD, PROCEED AND TURN RIGHT INTO GEORGE MOKHARI MAIN TAXI RANK ENTER MAIN TAXI RANK, DROP OFF AND LOAD,

RETURN BACK USING THE SAME ROUTE.

- 7.1.1.2 RIET-GAT TAXI RANK (MABOPANE) (Origin), SOUTPAN TEMPORARY ALLOCATED TAXI RANK (Destination) -GPTSH(SOLLDTA)3521(1001KJ10021900056738)FROM RIETGAT MAIN TAXI RANK, LOAD, PROCEED AND TURN LEFT INTO BUITEKANT STREET, PROCEED AND TURN RIGHT INTO MASHAMAITE ROAD, PROCEED STRAIGHT UNTIL BLOCK DD CROSSROAD, TURN LEFT INTO BLOCK FF OUTLINE, PROCEED AND TURN RIGHT INTO HAMMANSKRAL ROAD, TURN LEFT INTO M35, PROCEED STRAIGHT UNTIL SOUTPAN TRADING STORE, OFFLOAD AND LOAD, TURN RIGHT INTO SOSHANGUVE SOUTPAN SECTION, PROCEED TO SOUTPAN TEMPORARY ALLOCATED TAXI RANK, DROP OFF AND LOAD. RETURN USING SAME ROUTE:
- 7.1.1.3 RIET-GAT TAXI RANK (MABOPANE) (Origin), GA-RANKUWA MAIN TAXI RANK (Destination) -GPTSH(SOLLDTA)3522(1001KJ10021A00056739)FROM RIETGAT MAIN TAXI RANK, LOAD, TURN RIGHT INTO BUITERKANT STREET, PROCEED AND TURN RIGHT INTO COMMISIONER STREET, PROCEED UNTIL WALTER GARAGE, TURN LEFT BETWEEN BLOCK A AND B, DROP OFF ONLY, PROCEED INTO GARANKUWA ZONE 16, PROCEED TO RAMOGODU SECTION, OFFLOAD, TURN LEFT INTO TAILUS STATION, OFFLOAD, PROCEED AND TURN RIGHT INTO HOSPITAL ROAD, OFFLOAD, PROCEED AND TURN LEFT INTO GEORGE MOKHARI HOSPITAL MAIN TAXI RANK, DROP OFF AND LOAD.

RETURN BACK THE SAME ROUTE.

7.1.1.3 RIET-GAT TAXI RANK (MABOPANE) (Origin), SOSHANGUVE BLOCK T AND V (Destination) -GPTSH(SOLLDTA)3519(1001KJ10021800056736)FROM RIETGAT MAIN TAXI RANK, LOAD, PROCEED AND TURN LEFT INTO BUITEKANT STREET, PROCEED AND TURN RIGHT INTO MASHAMAITE STREET, PROCEED AND TURN LEFT INTO SOUTPAN ROAD, PROCEED STRAIGHT UNTIL STOOTSKOOL, OFFLOAD AND LOAD, TURN RIGHT INTO HAMMANSKRAAL ROAD, TURN LEFT INTO BLOCK T, OFFLOAD AND LOAD, PROCEED AND TURN RIGHT INTO BLOCK V, OFFLOAD AND LOAD,

RETURN

FROM SOSHANGUVE BLOCK V, PROCEED AND TURN RIGHT INTO HAMMANSKRAAL ROAD, PROCEED AND TURN LEFT INTO BLOCKS W, R, X, Y, P, S, MM, OFFLOAD AND LOD, TURN RIGHT INTO SOUTPAN ROAD, TURN LEFT INTO MASHAMAITE ROAD, PROCEED STRAIGHT AND TURN RIGHT INTO RIETGAT MAIN TAXI RANK, OFFLOAD AND LOAD, ALL THE WAY.

7.1.1.3 RIET-GAT TAXI RANK (MABOPANE) (Origin), SOSHANGUVE BLOCK T AND V (Destination) -GPTSH(SOLLDTA)3520(1001KJ10021800056737)FROM RIETGAT MAIN TAXI RANK, LOAD, TURN LEFT INTO BUITEKANT STREET, PROCEED AND TURN RIGHT INTO MASHAMAITE ROAD, PROCEED STRAIGHT UNTIL BLOCK DD CROSSROAD, TURN LEFT INTO BLOCK FF OUTLINE, PROCEED AND TURN RIGHT INTO HAMMANSKRAL ROAD, PROCEED AND TURN LEFT INTO BLOCK T, OFFLOAD AND LOAD, PROCEED AND TURN

RIGHT INTO BLOCK V, PROCEED AND TURN RIGHT INTO HAMMANSKRAAL ROAD,

RETURN

ROM SOSHANGUVE BLOCK V, PROCEED AND TURN RIGHT INTO HAMMANSKRAAL ROAD, PROCEED AND TURN LEFT INTO BLOCKS W, R, X, Y, P, S, MM, OFFLOAD AND LOD, TURN RIGHT INTO SOUTPAN ROAD, TURN LEFT INTO MASHAMAITE ROAD, PROCEED STRAIGHT AND TURN RIGHT INTO RIETGAT MAIN TAXI RANK, OFFLOAD AND LOAD, ALL THE WAY.

7.1.1.3 RIET-GAT TAXI RANK (MABOPANE) (Origin), SOSHANGUVE BLOCK S AND W (Destination) -GPTSH(SOLLDTA)3517(1001KJ10021600056734)FROM RIETGAT MAIN TAXI RANK, LOAD, PROCEED AND TURN LEFT INTO BUITEKANT STREET, TURN RIGHT INTO MASHAMAITE ROAD, PROCEED TO KK, OFFLOAD AND LOAD, PROCEED AND TURN LEFT INTO SOUTPAN ROAD (M35), OFFLOAD AND LOAD, TURN RIGHT AND PROCEED BETWEEN BLOCK S AND R, OFFLOAD AND LOAD, TURN LEFT BETWEEN BLOCK S AND W, PROCEED AND TURN RIGHT INTO BLOCK W, OFFLOAD AND LOAD,

RETURN

FROM SOSHANGUVE BLOCK S AND W, LOAD, PROCEED AND TURN RIGHT BETWEEN S AND R, OFFLOAD AND LOAD, PROCEED AND TURN LEFT INTO SOUTPAN ROAD, OFFLOAD AND LOAD, TURN RIGHT INTO MASHAMAITE ROAD, OFFLOAD AND LOAD, TURN RIGHT INTO BUITEKANT ROAD, OFFLOAD AND LOAD, PROCEED AND TURN RIGHT INTO RIETGAT MAIN TAXI RANK, OFFLOAD AND LOAD

7.1.1.3 RIET-GAT TAXI RANK (MABOPANE) (Origin), SOSHANGUVE BLOCK FF, GG AND PP (Destination) -GPTSH(SOLLDTA)3518(1001KJ10021700056735)FROM RIETGAT MAIN TAXI RANK, LOAD, PROCEED AND TURN LEFT INTO BUITEKANT STREET, PROCEED AND TURN RIGHT INTO MASHAMAITE STREET, OFFLOAD AND LOAD, TURN LEFT INTO BLOCK FF, OFFLOAD AND LOAD, PROCEED AND TURN LEFT BETWEEN BLOCK FF AND GG, OFFLOAD AND LAOD, TURN RIGHT INTO BLOCK GG, OFFLOAD AND LOAD, PROCEED AND TURN RIGHT MANGOPE HIGHWAY, PROCEED AND TURN LEFT BETWEEN BLOCK HH AND CHRIS- HANI, OFFLOAD AND LOAD, PROCEED AND TURN RIGHT INTO BLOCK PP, OFFLOAD AND LOAD,

RETURN

FROM SOSHANGUVE CHRIS HANI (BLOCK PP), LOAD, PROCEED TO BLOCK HH, OFFLOAD AND LOAD, TURN LEFT BETWEEN BLOCK HH AND JJ, OFFLOAD AND LOAD, PROCEED STRAIGHT INTO BUITEKANT STREET, OFFLOAD AND LOAD, PROCEED AND TURN RIGHT INTO RIETGAT MAIN TAXI RANK, OFFLOAD AND LOAD.

- 7.1.1.3 RIET-GAT TAXI RANK (MABOPANE) (Origin), SOSHANGUVE BLOCK KK, R, S, X AND P (Destination) -GPTSH(SOLLDTA)3515(1001KJ10021400056731)FROM RIETGAT MAIN TAXI RANK, LOAD, PROCEED AND TURN LEFT INTO BUITEKANT STREET, TURN RIGHT INTO MASHAMAITE ROAD, PROCEED TO BLOCK KK, OFFLOAD AND LOAD, TURN LEFT INTO BLOCK KK, TURN LEFT INTO SOUTPAN ROAD, PROCEED AND TURN RIGHT BETWEEEN BLOCK S AND R, OFFLOAD AND LOAD, PROCEED AND TURN RIGHT BETWEEEN BLOCK R AND X, OFFLOAD AND LOAD, PROCEED AND TURN RIGHT BETWEEEN BLOCK R AND LOAD, PROCEED AND CROSS SOUTPAN ROAD, PROCEED STRAIGHT INTO MASHAMAITE ROAD, TURN LEFT INTO BUITEKANT STREET, OFFLOAD AND LOAD, PROCEED AND TURN RIGHT INTO RIETGAT MAIN TAXI RANK.
- 7.1.1.3 RIET-GAT TAXI RANK (MABOPANE) (Origin), SOSHANGUVE BLOCK X (Destination) -GPTSH(SOLLDTA)3516(1001KJ10021500056733)FROM RIETGAT MAIN TAXI RANK, LOAD, TURN LEFT INTO BUITEKANT STREET, TURN RIGHT INTO MASHAMAITE ROAD, OFFLOAD AND LOAD, PROCEED TO BLOCK KK, OFFLAOD AND LOAD, PROCEED AND TURN LEFT INTO M35, PROCEED AND TURN RIGHT BETWEEN BLOCK S AND R, PROCEED STRAIGHT AND ENTER SOSHANGUVE BLOLCK X, PROCEED AND CIRCULATE WITHIN BLOCK X, OFFLOAD AND LOAD,

RETURN WITH THE SAME ROUTE BACK TO RIETGAT TAXI RANK, OFFLOADING AND LOAD ALL THE WAY.

7.1.1.3 RIET-GAT TAXI RANK (MABOPANE) (Origin), SOSHANGUVE BLOCK P AND Y (Destination) -GPTSH(SOLLDTA)3513(1001KJ10021200056728)FROM SOSHANGUVE RETGAT MAIN TAXI RANK, LOAD, TURN LEFT INTO BUITEKANT STREET, PROCEED AND TURN RIGHT IN TO MASHAMAITE GARAGE ROAD, OFFLOAD AND LOAD, PROCEED AND TURN RIGHT INTO BLOCK SS, OFFLOAD AND LOAD, PROCEED STRAIGHT AND TURN LEFT INTO BLOCK P, OFFLOAD AND LOAD, PROCEED STRAIGHT INTO BLOCK Y, DROP OFF AND LOAD, TURN LEFT WITHIN BLOCK Y, OFFLOAD AND LOAD,

RETURN

FROM SOSHANGUVE BLOCK Y, LOAD, PROCEED INTO BLOCK P, TURN LEFT INTO MASHAMAITE ROAD, OFFLOAD AND LOAD, TURN LEFT INTO BUITERKANT STREET, OFFLOAD AND LOAD, PROCEED AND TURN RIGHT INTO RIETGAT MAIN TAXI RANK, DROP OFF AND LOAD.

- 7.1.1.3 RIET-GAT TAXI RANK (MABOPANE) (Origin), SOSHANGUVE BLOCK MM (Destination) -
 - GPTSH(SOLLDTA)3514(1001KJ10021300056729)FROM SOSHANGUVE RETGAT MAIN TAXI RANK, LOAD, TURN LEFT INTO BUITEKANT STREET, PROCEED AND TURN RIGHT IN TO MASHAMAITE GARAGE ROAD, OFFLOAD AND LOAD, PROCEED AND TURN RIGHT INTO BLOCK SS, OFFLOAD AND LOAD, PROCEED STRAIGHT AND TURN LEFT INTO BLOCK P, OFFLOAD AND LOAD, PROCEED STRAIGHT INTO BLOCK Y, DROP OFF AND LOAD, TURN LEFT WITHIN BLOCK Y, OFFLOAD AND LOAD, PROCEED STRAIGHT AND TURN LEFT AT INTERSECTION, TURN LEFT INTO BLOCK MM, DROP OFF AND LOAD WITHIN BLOCK MM.

RETURN USING SAME ROUTE (OFFLOAD AND LOAD ALL THE WAY)

7.1.1.3 RIET-GAT TAXI RANK (MABOPANE) (Origin), SOSHANGUVE BLOCK F, G AND H. (TRANSFER) (Destination) -GPTSH(SOLLDTA)3511(1001KJ10020W00056722)3511 FROM REITGAT MAIN TAXI RANK, LOAD, TURN RIGHT INTO BUITERKANT STREET, DROP OFF AND LOAD, TURN LEFT INTO GARDEN CENTER ROAD, OFFLOAD AND LOAD, PROCEED BETWEEN BLOCK AA AND F, OFFLOAD AND LOAD, TURN LEFT INTO TOTAL GARAGE ROAD, OFFLOAD AND LOAD, TURN RIGHT INTO HALALA ROAD, DROP OFF AND LOAD, PROCEED AND TURN RIGHT INTO COLLEGE ROAD, PROCEED UNTIL TRANSFER, OFFLOAD AND LOAD.

RETURN BACK THE SAME ROUTE

7.1.1.4 RIET-GAT TAXI RANK (MABOPANE) (Origin), SOSHANGUVE BLOCK F, G AND H. (TRANSFER) (Destination) -GPTSH(SOLLDTA)3512(1001KJ10020W00056726)FROM SOSHANGUVE REITGAT MAIN TAXI RANK, LOAD, PROCEED STRAIGHT INTO CARAVAN ROAD, TURN LEFT INTO SOSHANGUVE BLOCK BB, PROCEED ACROSS FOURWAY STOP, PROCEED INTO BLOCK DD, OFFLOAD AND OFFLOAD, PROCEED AND MAKE A U-TURN AT CIRCLE, OFFLOAD AND LOAD.

RETURN USING SAME ROUTE:

3512.A1 ALTERNATIVE:A1

FROM SOSHANGUVE RIETGAT MAIN TAXI RANK, LOAD, PROCEED STRAIGHT INTO CARAVAN ROAD, OFFLOAD AND LOAD, TURN LEFT BETWEEN BLOCK BB AND DD, OFFLOAD AND LOAD, TURN RIGHT INTO BLOCK DD, OFFLOAD AND LOAD, PROCEED AND MAKE AU-TURN AT END OF ROAD CIRCLE, DROP OFF AND LOAD,

RETURN

FROM BLOCK DD END OF ROAD CIRCLE, PROCEED AND TURN RIGHT BETWEEN BLOCK DD AND BB, OFFLOAD AND LOAD, PROCEED AND TURN LEFT INTO MASHAMAITE GARAGE ROAD, OFFLOAD AND LOAD, PROCEED AND TURN LEFT INTO BUITERKANT STREET, PROCEED AND TURN RIGHT INTO RIETGAT MAIN TAXI RANK, OFFLOAD AND LOAD.

7.1.1.4 RIET-GAT TAXI RANK (MABOPANE) (Origin), SOSHANGUVE BLOCK NN (Destination) -GPTSH(SOLLDTA)3512.A1(1001KJ10020Z00057152)ALTERNATIVE:A1

FROM SOSHANGUVE RIETGAT MAIN TAXI RANK, LOAD, PROCEED STRAIGHT INTO CARAVAN ROAD, OFFLOAD AND LOAD, TURN LEFT BETWEEN BLOCK BB AND DD, OFFLOAD AND LOAD, TURN RIGHT INTO BLOCK DD, OFFLOAD AND LOAD, PROCEED AND MAKE A U-TURN AT END OF ROAD CIRCLE, DROP OFF AND LOAD,

RETURN

FROM BLOCK DD END OF ROAD CIRCLE, PROCEED AND TURN RIGHT BETWEEN BLOCK DD AND BB, OFFLOAD AND LOAD, PROCEED AND TURN LEFT INTO MASHAMAITE GARAGE ROAD, OFFLOAD AND LOAD, PROCEED AND TURN LEFT INTO BUITERKANT STREET, PROCEED AND TURN RIGHT INTO RIETGAT MAIN TAXI RANK, OFFLOAD AND LOAD.

- 7.1.1.4 SOSHANGUVE RIETGAT MAIN TAXI RANK (Origin), polokwane pick `n pay taxi rank (Pietersburg) (Destination) -GPTSH(SOLLDTA)3525.INP(10010K520AJX10119560)FROM RIETGAT TAXI RANK LOAD, TURN LEFT INTO BUITEKANT STREET, TURN RIGHT INTO MASHMAID STREET, PROCEED STRAIGHT AND TURN LEFT INTO OUTLINE ROAD, PROCEED AND TURN RIGHT INTO LUCAS MANGOPE ROAD, PROCEED STRAIGHT UNTIL HAMMANSKRAAL AND TURN RIGHT INTO SAPS COLLEGE ROAD AND TURN RIGHT INTO R101, TURN LEFT INTO SECOND ROBOTS, PROCEED STRAIGHT AND TURN LEFT INTO N1 NORTH, PROCEED STRAIGHT AND PASS MANZOLE, MANTSOLE, OFF RAMP INTO MOKGOPONG, ON R101, PROCEED STRAIGHT ON MOKOPANE ON THABO MBEKI ROAD, PROCEED STRAIGHT INTO RISSIK STREET,TURN RIGHT INTO PAUL KRUGER STREET UNTIL POLOKWANE PICK'N PAY TAXI RANK DROP OFF AND LOAD AND RETURN BACK SAME ROUTE TO RIETGAT TAXI RANK.
- 7.1.1.4 SOSHANGUVE RIETGAT MAIN TAXI RANK (Origin), Giyani Taxi Rank (Destination) -GPTSH(SOLLDTA)3526.INP(1001OK520AJX10119563)FROM RIETGAT TAXI RANK LOAD,TURN TURN LEFT INTO BUITEKANT STREET, TURN RIGHT INTO MASHMAID STREET, PROCEED STRAIGHT AND TURN LEFT INTO OUTLINE ROAD, PROCEED AND TURN RIGHT INTO LUCAS MANGOPE ROAD, PROCEED STRAIGHT UNTIL HAMMANSKRAAL AND TURN RIGHT INTO SAPS COLLEGE ROAD AND TURN RIGHT INTO R101, TURN LEFT

INTO SECOND ROBOTS, PROCEED STRAIGHT AND TURN LEFT INTO N1 NORTH, PROCEED STRAIGHT AND PASS MANZOLE, MANTSOLE, OFF RAMP INTO MOKGOPONG, ON R101, PROCEED STRAIGHT ON MOKOPANE ON THABO MBEKI ROAD, PROCEED STRAIGHT ON R101 UNTIL POLOKWANE, PROCEED STRIGHT IN GROBLER STREET, TURN LEFT INTO MOEKETSI ROAD, PROCEED STRIGHT INTO MAPALOLE AND PROCEED STRAIGHT INTO MAPAPATI VILLAGE, TURN RIGHT INTO GIYANE TAXI RANK LOFF LOAD AND LOAD AND RETURN BACK SAME ROUTE TO RIETGAT TAXI RANK.

- 7.1.1.4 SOSHANGUVE RIETGAT MAIN TAXI RANK (Origin), Kwamhlanga NU (Kwamahlanga) (Destination) -GPTSH(SOLLDTA)3527(10010K8201D510119564)3527 FROM RIETGAT TAXI RANK LOAD TURN RIGHT INTO BUITEKANT STREET TURN LEFT INTO COMMISIONER TURNLEFT INTO MOPANE ROAD, TURN RIGHT INTO M35 SOUTPAN ROAD, TRUN LEFT INTO ROOIVAAL ROAD, TURN LEFT INTI WARMBATH ROAD, TURN LEFT INTO VAALMASDAL ROAD AND PASS VAALMANSDAL MILITARY BASE, PROCEED STRAIGHT AND TURN RIGHT INTO 573 ROAD MOLOTO ROAD, PROCEED STRAIGHT AND PASS MOLOTO PROCEED AND TURN INTO KWAMHLANGA TAXI RANK FROP OFF AND LOAD AND RETURN BACK SAME ROUTE TO RIETGAT TAXI RANK.
- 7.1.1.4 SOSHANGUVE RIETGAT MAIN TAXI RANK (Origin), polokwane pick 'n pay taxi rank (Pietersburg) (Destination) -GPTSH(SOLLDTA)3525.A1.INP(10010K520AJX10119561)FROM RIETGAT TAXI RANK LOAD, TURN LEFT INTO BUITEKANT STREET, TURN RIGHT INTO MASHMAID STREET, PROCEED STRAIGHT AND TURN LEFT INTO OUTLINE ROAD, PROCEED AND TURN RIGHT INTO LUCAS MANGOPE ROAD, PROCEED STRAIGHT UNTIL HAMMANSKRAAL, PROCEED STRAIGHT ON LUCAS MANGOPE TURN RIGHT INTO TEMBA SHOPPING COMPLEX AND TURN RIGHT AN DPROCEED STRAIGHT SND TURN LEFT INTO R101, PASS MOKOPONG, PROCEED STRAIGHT ON MOKOPANE ON THABO MBEKI ROAD, PROCEED STRAIGHT ON R101 UNTIL POLOKWANE TURN LEFT INTO BOK STREET PROCEED STRAIGHT AND TURN RIGHT INTO RISSIK STREET, TURN RIGHT INTO PAUL KRUGER STREET UNTIL POLOKWANE PICK'N PAY TAXI RANK DROP OFF AND LOAD AND RETURN BACK SAME ROUTE TO RIETGAT TAXI RANK.
- 7.1.1.4 SOSHANGUVE RIETGAT MAIN TAXI RANK (Origin), polokwane pick 'n pay taxi rank (Pietersburg) (Destination) -GPTSH(SOLLDTA)3525.A2.INP(1001OK520AJX10119562)FROM RIETGAT TAXI RANK LOAD, TURN LEFT INTO BUITEKANT STREET, TURN LEFT INTO COMMISIONER STREET, TURN LEFT INTI MOPANE STREET TUTN LEFT INTO ROOIVAAL ROAD, TURN LEFT INTO BUILT ROAD, TURN LEFT INTO LESHOF ROAD, TURN LEFT INTO WARMBATH ROAD TURN LEFT INTO MARRY HILL ROAD, TURN LEFT INTO N1 NORTH, PROCEED STRAIGHT INTO POLOKWANE PICK'N PAY TAXI RANK AND RETURN BACK SAME ROUTE TO RIETGAT TAXI RANK.

1) AOGPGP0127677 2) MJ LEFAWANE 3008015310089	3) 1773 BLOCK BB, SOSHANGUVE, TSHWANE, 0152
0	LENGANENG TAXI ASSOCIATION
4) not available New OL6)	5) 1 x 15 (Seating) Gazette Number: GPGTSHW914 (17 Jul 2019)

- 7.1.) Proposed List of Routes
- 7.1.1.) Minibus taxi-type service
- 7.1.1.1. Johannesburg Taxi Rank (Origin), Lephalale Shoprite (Lephalale Rural) (Destination) -GPGJMC(LETA)1804(1000Z3520AOK10140205)FROM JOHANNESBURG KING GEORGE TEMPORARY TAXI RANK LOAD, TURN RIHGT INTO WOLMARANS STREET, ON RAMP INTO M1 NORTH, PROCEEED STRAIHGT INTO POTGIETER STREET, TURN LEFT INTO FISSAGE STREET, TURN RIHGT INTO DF MALAN, PROCEED INTO M1 NORTH, TURN INTO VAN DER HOFF ROAD, THROUGH HERCULES R514 ROAD, PROCEED TO R511 ROAD TO HENDRICK VERWOED AVE, IN BRITZ PROCEED TO R511 AND TURN RIHGT INTO R510 TO THABA ZIMBI OFF LOAD AND BACK TO R510 TO LEPHALALE AND TURN LEFT INTO PIKA STREET, TURN RIHGT INTO HENDRICK STREET, TURN LEFT INTO SHORPRITE TAXI RANK OFFLOAD, BACK TO R510 TURN RIHGT INTO HENDRICK STREET, TURN LEFT INTO SHORPRITE TAXI RANK OFFLOAD, BACK TO R510 TURN RIHGT INTO NELSON MANDELA STREET,, TURN LEFT TO STEENBOKPAN, PROCEED AND RIHGT INTO STEENBOKPAN TAXI RANK OFFLOAD AND LOAD, PROCEED TO STOKPOORT OFFLOAD AND LOAD AND RETURN BACK THE SAME ROUTE AND OFFLOAD AT BRITZ TAXI RANK, PROCEED STRAIHGT AND OFFLOAD AT BOSMAN DAIRY TAXI RANK, TURN LEFT INTO JACOB MARE, TURN LEFT TO M1 SOUTH TO JOHANNESBURG KING GEORGE TEMPORARY ALLOCATED TAXI RANK OFFLOAD AND LOAD.
- 7.1.1.2. Johannesburg Taxi Rank (Origin), Lephalale Shoprite (Lephalale Rural) (Destination) GPGJMC (LETA)1804A1(1000Z3520AOK10140013)FROM JOHANNESBURG KING GEORGE TEMPORARY TAXI RANK LOAD, TURN RIHGT INTO SMITH STREET, PROCEED STRAIGHT AND JOIN CHARLTON STREET, PROCEED AND JOIN BETH-RAMS STREET. TURN LEFT AND JOIN BEZUIDENHOUT, PROCEED AND JOIN KITCHENER STREET, PROCEED TO BROADWAY ROAD, PROCEED AND JOIN R24 TO OR TAMBO AIRPORT, PROCEED AND JOIN R21 TO PRETORIA, OFF RAMP TO M87, TURN RIGHT INTO TEMBISA SOUTH, TURN RIGHT TO M57 TO OAKMOOR, TURN LEFT TO M18, TURN LEFT INTO IMBISA STREET TO AOKMOOR TAXI RANK OFFLOAD AND LOAD, BACK TO M18, TURN LEFT INTO R57, TURN RIGHT INTO R562 TO TURN LE TO R21 TO PRETORIA, OFF RAMP AND PROCEED TO JOIN N1 NORTH ,PROCEED TO R33 ROADS OFFLOAD , PROCEED INTO MABATLANE TOWN OFFLOAD, PROCEED AND TURN RIGHT INTO R517 TURN RIGHT INTO R510, TURN LEFT INTO PIKA STREET IN

LEPHALALE, TURN RIGHT INTO HENDRICK STREET, TURN LEFT INTO SHOPRITE TAXI RANK OFFLOAD AND BACK TO R510, TURN RIGHT TO R572, TURN LEFT TO N11 PROCEED TO GROBLESBRIDGE TAXI RANK LOAD AND OFFLOAD.

BACK THE SAME ROOUTE TO JOHANNESBURG

7.1.1.3. BOSMAN STREET/ DAIRY MALL TAXI RANK (Origin), LEPHALALE SHOPRITE TAXI RANK* (Destination) -GPTSH(LETA)1801(1001XR1001XS00056286)FROM BOSMAN STREET/ DAIRY MALL TAXI RANK, LOAD, TURN RIGHT INTO JACOB MARE STREET, LEFT INTO BOSMAN STREET, TURN RIGHT INTO SCHOEMAN /SKINNER STREET, PROCEED AND ON RAMP INTO N1 NORTH, PROCEED OFF RAMP AT R33 ROAD, OFF LOAD ONLY, PROCEED INTO MABATLANE TOWN, OFF LOAD ONLY, PROCEED AND TURN RIGHT INTO R517 ROAD, TURN RIGHT INTO R510 ROAD, TURN LEFT INTO PIKA STREET, TURN RIGHT INTO HENDRICK STREET, TURN LEFT INTO LEPHALALE TAXI RANK. OFF LOAD AND LOAD.

RETURN TRIP

FROM LEPHALALE MAIN TAXI RANK,LOADTURN RIGHT INTO HENDRICK STREET, TURN LEFT INTO PIKA STREET, TURN RIGHT INTO R510,TURN LEFT INTO R517,TURN LEFT INTO R33 ROADS, PROCEED INTO MABATLANE TOWN OFF LOAD AND LOAD, PROCEED AND ON RAMP INTO N1 SOUTH, PROCEED AND OFF RAMP INTO PRETORIUS STREET,TURN RIGHT INTO DU TOIT STREET,TURN LEFT INTO BLOED STREET,OFF LOAD,TURN LEFT INTO ANDRIES STREET,TURN RIGHT INTO SCHEIDING STREET, TURN RIGHT INTO BOSMAN STREET, TURN RIGHT INTO BOSMAN STREET/DAIRY MALL TAXI RANK, OFF LOAD AND LOAD.

7.1.1.4. BOSMAN STREET/ DAIRY MALL TAXI RANK (Origin), LEPHALALE SHOPRITE TAXI RANK* (Destination) -GPTSH(LETA)1801.A1(1001XR1001XS00056287)FROM BOSMAN STREET/DAIRY MALL TAXI RANK TURN RIGHT INTO JACOB MARE STREET, TURN LEFT INTO BOSMAN STREET, TURN RIGHT INTO BOOM STREET, TURN LEFT INTO PAUL KRUGER STREET TURN RIGHT INTO R101 ROAD,PASS HAMMANSKRAAL,PROCEED STRAIGHT AND PASS BELA BELA,PROCEED STRAIGHT INTO THABO MBEKI STREET IN MODIMOLLE,OFF LOAD AT MODIMOLLE TAXI RANK TURN LEFT I NTO R33 ROAD,PASS MABATLANE,OFF LOAD,TURN RIGHT INTO MELKREVIER ROAD, LEFT INTO R518 TO MARKIEN, RIGHT INTO MARKIEN TAXI RANK OFFLOAD AND LOAD, BACK TO R518 TO SHONGOANE VILLAGE OFFLOAD PROCEED TO LEPHALALE, TURN LEFT INTO R510, RIGHT INTO FOX ORDINDAAL STREET AND TURN LEFT INTO HENDRICK STREET, RIGHT INTO SHOPRITE TAXI RANK OFFLOAD AND LOAD OR PROCEED STRAIGHT AND TURN RIGHT INTO R517,TURN RIGHT INTO SHOPRITE (LEPHALALE) TAXI RANK OFF LOAD AND LOAD, AND RETURN BACK SAME ROUTE UNTIL HAMMANSKRAAL, OFF LOAD AT HAMMANSKRAAL TAXI RANK,PROCEED STRAIGHT INTO PAUL KRUGER TURN LEFT INTO BOOM STREET AND TURN RIGHT INTO ANDRIES STREET AND TURN RIGHT INTO SCHEIDIENG STREET,AND TURN RIGHT INTO BOSMAN STREET AND TURN LEFT INTO THE BOSMAN DAIRY MALL TAXI RANK.

1) AOGPGP0127677 2) MJ LEFAWANE 3008015310089	3) 1773 BLOCK BB, SOSHANGUVE, TSHWANE, 0152
6	LENGANENG TAXI ASSOCIATION
4) not available New OL	5) 1 x 15 (Seating)
6)	Gazette Number:
0)	Gazelle Nullibel. GFG1511W314 (17 Jul 2019)

7.1.) Proposed List of Routes

7.1.1.) Minibus taxi-type service

7.1.1.1. Johannesburg Taxi Rank (Origin), Lephalale Shoprite (Lephalale Rural) (Destination) - GPGJMC (LETA)1804A1(1000Z3520AOK10140013)FROM JOHANNESBURG KING GEORGE TEMPORARY TAXI RANK LOAD, TURN RIHGT INTO SMITH STREET, PROCEED STRAIGHT AND JOIN CHARLTON STREET, PROCEED AND JOIN BETH-RAMS STREET. TURN LEFT AND JOIN BEZUIDENHOUT, PROCEED AND JOIN KITCHENER STREET, PROCEED TO BROADWAY ROAD, PROCEED AND JOIN R24 TO OR TAMBO AIRPORT, PROCEED AND JOIN R21 TO PRETORIA, OFF RAMP TO M87, TURN RIGHT INTO TEMBISA SOUTH, TURN RIGHT TO M57 TO OAKMOOR, TURN LEFT TO M18, TURN LEFT INTO IMBISA STREET TO AOKMOOR TAXI RANK OFFLOAD AND LOAD, BACK TO M18, TURN LEFT INTO R57, TURN RIGHT INTO R562 TO TURN LE TO R21 TO PRETORIA, OFF RAMP AND PROCEED TO JOIN N1 NORTH ,PROCEED TO R33 ROADS OFFLOAD , PROCEED INTO MABATLANE TOWN OFF LOAD, PROCEED AND TURN RIGHT INTO R517 TURN RIGHT INTO R510, TURN LEFT INTO PIKA STREET IN LEPHALALE, TURN RIGHT INTO HENDRICK STREET, TURN LEFT INTO PIKA STREET IN LEPHALALE, TURN RIGHT INTO R572, TURN LEFT TO N11 PROCEED TO GROBLESBRIDGE TAXI RANK LOAD AND DFFLOAD..

7.1.1.2. Johannesburg Taxi Rank (Origin), Lephalale Shoprite (Lephalale Rural) (Destination) -GPGJMC(LETA)1804(1000Z3520AOK10140205)FROM JOHANNESBURG KING GEORGE TEMPORARY TAXI RANK LOAD, TURN RIHGT INTO WOLMARANS STREET, ON RAMP INTO M1 NORTH, PROCEEED STRAIHGT INTO POTGIETER STREET, TURN LEFT INTO FISSAGE STREET, TURN RIHGT INTO DF MALAN, PROCEED INTO M1 NORTH, TURN INTO VAN DER HOFF ROAD, THROUGH HERCULES R514 ROAD, PROCEED TO R511 ROAD TO HENDRICK VERWOED AVE, IN BRITZ PROCEED TO R511 AND TURN RIHGT INTO R510 TO THABA ZIMBI OFF LOAD AND BACK TO R510 TO LEPHALALE AND TURN LEFT INTO PIKA STREET, TURN RIHGT INTO HENDRICK

STREET, TURN LEFT INTO SHORPRITE TAXI RANK OFFLOAD, BACK TO R510 TURN RIGHT INTO NELSON MANDELA STREET,, TURN LEFT TO STEENBOKPAN, PROCEED AND RIHGT INTO STEENBOKPAN TAXI RANK OFFLOAD AND LOAD, PROCEED TO STOKPOORT OFFLOAD AND LOAD AND RETURN BACK THE SAME ROUTE AND OFFLOAD AT BRITZ TAXI RANK, PROCEED STRAIHGT AND OFFLOAD AT BOSMAN DAIRY TAXI RANK, TURN LEFT INTO JACOB MARE, TURN LEFT TO M1 SOUTH TO JOHANNESBURG KING GEORGE TEMPORARY ALLOCATED TAXI RANK OFFLOAD AND LOAD.

- 7.1.1.3. BOSMAN STREET/ DAIRY MALL TAXI RANK (Origin), LEPHALALE SHOPRITE TAXI RANK* (Destination) -GPTSH(LETA)1801.A1(1001XR1001XS00056287)FROM BOSMAN STREET/DAIRY MALL TAXI RANK TURN RIGHT INTO JACOB MARE STREET, TURN LEFT INTO BOSMAN STREET, TURN RIGHT INTO BOOM STREET, TURN LEFT INTO PAUL KRUGER STREET TURN RIGHT INTO R101 ROAD,PASS HAMMANSKRAAL,PROCEED STRAIGHT AND PASS BELA BELA,PROCEED STRAIGHT INTO THABO MBEKI STREET IN MODIMOLLE,OFF LOAD AT MODIMOLLE TAXI RANK TURN LEFT I NTO R33 ROAD,PASS MABATLANE,OFF LOAD,TURN RIGHT INTO MELKREVIER ROAD, LEFT INTO R518 TO MARKIEN, RIGHT INTO MARKIEN TAXI RANK OFFLOAD AND LOAD, BACK TO R518 TO SHONGOANE VILLAGE OFFLOAD PROCEED TO LEPHALALE, TURN LEFT INTO R510, RIGHT INTO FOX ORDINDAAL STREET AND TURN LEFT INTO HENDRICK STREET, RIGHT INTO SHOPRITE TAXI RANK OFFLOAD AND LOAD OR PROCEED STRAIGHT AND TURN RIGHT INTO R517,TURN RIGHT INTO S10, TURN LEFT INTO PIKA STREET IN LEPHALALE,TURN RIGHT INTO HENDRICK STREET,TURN LEFT INTO SHOPRITE (LEPHALALE) TAXI RANK OFF LOAD AND LOAD, AND RETURN BACK SAME ROUTE UNTIL HAMMANSKRAAL, OFF LOAD AT HAMMANSKRAAL TAXI RANK,PROCEED STRAIGHT INTO PAUL KRUGER TURN LEFT INTO BOOM STREET AND TURN RIGHT INTO ANDRIES STREET AND TURN RIGHT INTO SCHEIDIENG STREET,AND TURN RIGHT INTO BOSMAN STREET AND TURN LEFT INTO THE BOSMAN DAIRY MALL TAXI RANK.
- 7.1.1.4. BOSMAN STREET/ DAIRY MALL TAXI RANK (Origin), LEPHALALE SHOPRITE TAXI RANK* (Destination) -GPTSH(LETA)1801(1001XR1001XS00056286)FROM BOSMAN STREET/ DAIRY MALL TAXI RANK, LOAD, TURN RIGHT INTO JACOB MARE STREET, LEFT INTO BOSMAN STREET, TURN RIGHT INTO SCHOEMAN /SKINNER STREET, PROCEED AND ON RAMP INTO N1 NORTH, PROCEED OFF RAMP AT R33 ROAD, OFF LOAD ONLY, PROCEED INTO MABATLANE TOWN, OFF LOAD ONLY, PROCEED AND TURN RIGHT INTO R517 ROAD, TURN RIGHT INTO R510 ROAD, TURN LEFT INTO PIKA STREET, TURN RIGHT INTO HENDRICK STREET, TURN LEFT INTO LEPHALALE TAXI RANK. OFF LOAD AND LOAD.

RETURN TRIP

FROM LEPHALALE MAIN TAXI RANK, LOADTURN RIGHT INTO HENDRICK STREET, TURN LEFT INTO PIKA STREET, TURN RIGHT INTO R510, TURN LEFT INTO R517, TURN LEFT INTO R33 ROADS, PROCEED INTO MABATLANE TOWN OFF LOAD AND LOAD, PROCEED AND ON RAMP INTO N1 SOUTH, PROCEED AND OFF RAMP INTO PRETORIUS STREET, TURN RIGHT INTO DU TOIT STREET, TURN LEFT INTO BLOED STREET, OFF LOAD, TURN LEFT INTO ANDRIES STREET, TURN RIGHT INTO SCHEIDING STREET, TURN RIGHT INTO BOSMAN STREET, TURN RIGHT INTO BOSMAN STREET/DAIRY MALL TAXI RANK, OFF LOAD AND LOAD.

JOHANNESBURG

Address to which representations must be submitted: The Secretary, Local Road Transportation Board, Private Bag X12, Johannesburg, 2000, and the respective applicant.

Adres waarheen vertoë gerig moet word: Die Sekretaris, Plaaslike Padvervoerraad, Privaat Sak X12, Johannesburg, 2000, en die betrokke applikant.

Full particulars in respect of each application are open to inspection at the Local Road Transportation Board's office.

Volle besonderhede ten opsigte van elke aansoek lê ter insae by die Plaaslike Padvervoerraad se kantoor.

NMBTSHW112

1) AOGPGP0125858 2) MOHAU LINCOLN MARETELA 3) 55 BORSIG STREET RENSTOWN. HAMMANSKRAAL, TSHWANE, 0407 8710095736084 5 4) not available New OL 5) 1 x 15 (Seating) 6) Gazette Number: NMBTSHW112 (08 Jul 2019) 7.1.) Proposed List of Routes 7.1.1.) Educational Transport 7.1.1.1. Area of Operation - THE CONVEYANCE OF EDUCATION SERVICES: NATIONAL ROUTE CODE: BOARD ROUTE CODE: RASBRCEDUTELA DESTINATION: To Schools and other Places of Learning at ALMA within TSHWANE Metropolitan Municipality. ORIGIN: From residential areas in and around HAMMANSKRAAL in Tshwane Metropolitan Municipality. DESCRIPTION: The Education service is specifically for the conveyance of learners, students, pre-school children, and supervisors between places of residence (their) and Education, institutions. TIME TABLES: The schedules for this service are as follows: DEPARTURE TIMES: 04:30 AM - 07:15 AM RETURN TIMES: 14:10PM- 16:45PM **ROUTE DESCRIPTION:** Conveyance of SCHOOLAR/EDUCATION type service passengers from residential areas within Tshwane Metropolitan -RASBRCEDUTELA(GPRASBRCEDUTE0296550)THE CONVEYANCE OF EDUCATION SERVICES: NATIONAL ROUTE CODE: BOARD ROUTE CODE: RASBRCEDUTELA DESTINATION: To Schools and other Places of Learning at ALMA within TSHWANE Metropolitan Municipality. ORIGIN: From residential areas in and around HAMMANSKRAAL in Tshwane Metropolitan Municipality. DESCRIPTION: The Education service is specifically for the conveyance of learners, students, pre-school children, and supervisors between places of residence (their) and Education, institutions. TIME TABLES: The schedules for this service are as follows: DEPARTURE TIMES: 04:30 AM - 07:15 AM RETURN TIMES: 14:10PM- 16:45PM ROUTE DESCRIPTION: Conveyance of SCHOOLAR/EDUCATION type service passengers from residential areas within Tshwane Metropolitan 7.1.2.) Charter service 7.1.2.1. Pretoria (Origin), Pretoria (Destination) - GPBRCCHARTER02(1100HM1100HM00210425)THE CONVEYANCE OF : CHARTER TYPE SERVICES. NATIONAL ROUTE CODE: BOARD ROUTE CODE: GPBRCCHARTER02 DESTINATION: To points with a common destination within the boundaries of the Republic of South Africa and back to points within the province of Gauteng. ORIGIN: From points situated within the Province of Gauteng. DESCRIPTION: Trips must be between points situated within the Province of Gauteng to points with a common destination within the boundaries of the Republic of South Africa and transporting the same group back to the starting points within the Province of Gauteng. TIME-TABLE: Pre-arranged trips. SERVICE CONDITIONS IMPOSED BY GAUTENG PROVINCIAL REGULATORY ENTITY : 1. This operating license is subject to all relevant provisions of the National Land Transport Act 05 of 2009, the National Land Transport Regulations of 2009, the Regulations of Gauteng Public Transport Regulatory Entity of 2011, National Road Traffic Act 93 of 1996, Regulations in terms of the National Road Traffic Act, 1996 and all the by-laws relevant to the local authority within the applicant's area of operation. 2. A valid certificate of fitness (COF) must be submitted to the Gauteng Provincial Regulatory Entity on an annual basis, that is, one year from the date of issue. 3. The vehicle that was approved for the operations shall not be altered without the approval of the Gauteng Provincial Regulatory Entity. 4. The distinguishing mark issued with the operating licence must be displayed on the vehicle at all times in the manner prescribed. 5. This service is for the conveyance of groups of passengers on pre-arranged trips including special events with a chauffer driven vehicle. 6. A "special event" means a cultural, marriage, funerals, religious, sporting (supporters or participants), recreational event, or any entertainment, conference, exhibition or show, which is to occur or be held on a specific day or a number of specific consecutive days at a predetermined venue or venues. 7. The vehicle must be marked in the prescribed manner. 8. In the case of a long distance service the holder must keep in the vehicle a complete passenger list as prescribed, namely, name of passenger, contact person, contact number and address. 9. The authority and conditions contained herein may be reviewed at any time. NOTE: THESE CONDITIONS MUST BE DISPLAYED WITHIN THE VEHICLE AT ALL TIMES.

1) AOGPO	GP0126412	2) JOHANNA PHILEPPINA MAGDALENA VAN DEN HEEVER 6910310223080	3) P O BOX 70242,	THE WILLOWS, TSHWANE, 0041
4) not ava 6)	ilable	New OL	5) 1 x 21 (Seating) Gazette Number:	NMBTSHW112 (08 Jul 2019)
, i	osed List of is-type-serv			
ИВООК кКЕ » Н ₩ Р № 20 К 8 Р 9 Р 9 9 Р 0 Р К Н 0 Н 0 Р Н К	IATIONAL F GOARD ROU DESTINATIC DRIGIN: From COUTE DES netropolitan (WaZulu Nat ORWARD & tanza Bopa] Urn left into nen take the ighway south 13 highway to farge onto E Guevara Rd ETURN JO rive straight farge onto E Guevara Rd ETURN JO rive straight fetermaritzt irections this irections this irectors that irectors that irectors that irectors that irectors that irectors that is a constant (ARRISMITI DURBAN (22 IME TABLE Departure Tin DURBAN (22 IME TABLE DURBAN (21 IME TABLE DURBAN (21 IME TABLE DURBAN (21 IME TABLE DURBAN (21 IME TABLE DURBAN (21 IME TABLE DURBAN (21 IME TABLE	IOURNEY: Departure point in Pretoria, From the turn left into Duncan street driving towards slipway N1 Ben Schoeman highway follow R21 Kempton-park highway on the left and the to Johanneburg take the slipway left onto to Durban Stay on the N3 highway towards N3 South highway towards Durban and ta Berea/King Dinuzulu Rd, Turn right into Bot until reaching Bp Garge 222 Che Guevara URNEY: Departure point in Durban From the towards Cleaver rd, Turn right in cleaver rd until you enter onto the N3 highway towards of until become R21 highway, Follow the F You will pass a few off ramps until you reach ning left is splitting left and right N4 highwas the Jan Shoba str turn right into Jan Shoba per d' and follow the rd until you rach numb S: Forward Journey (Pretoria to Durban) mes: Roadhouse) 06H00 AM 'ARK (Checkers centre) 06H50 AM 07 d (Bergview Engen garage) 10H00 AM 22 Che Guevara Road) 13H00 PM S: Return journey (Durban to Pretoria) mes: 22 Che Guevara Road) 06H00 AM (Engen garage N3) 08H00 AM 08H15 d (Bergview Engen garage) 10H15 AM	222 Che-Guevara roa thouse (GP) RVICES from points within the boundaries m Lollipop Roadhous road until the split be d keep on the highway or the N3 highway indiv- to burban Reaching Di- ke the exit 2 for Bere- canic Gardens rd, Cor- rd in Durban to offlo- ne Bp Garage situate till you reach King Di- ds Pietermaritzburg, 3 ds Pietermaritzburg, 3 leburg take the N2 hi R21 until you reach Pro- th Lynwood off ramp- ny, Take the left slipw- str follow this rd until ber 1340 Stanza Bopa H15 AM 10H15 AM	d (KZN) within the boundaries of TSHWANE s of eThekwini Metropolitan municipality in e at the Caltex Garage situated at: 1340 ay Take N4 highway towards Emalahleni, etween N1- R21 highway has been reached y reaching, R21 highway towards N2 cating direction Durban and follow this road urban and then take the N3 south highway a rd /M13 Berea Rd -Botanic Gardens, ntinue onto Cleaver rd then turn left into Che ad and load. d at: Garage 222 Che Guevara rd in Durban inizulu rd then turn left into King Dinizulu rd, Stay on the N3 highway towards ghway towards Kempton park and follow retoria take the N1 highway towards this is the last off ramp you will pass and the ay (N4) towards Pretoria city follow the rd you reach Stanza Bopape turn right into
 AOGPO 7 not ava 6) 		2) DANIEL ISAAC MALULEKA 7903135375085 New OL	 3) 25 BRUIDJIE AV TSHWANE, 0182 5) 1 x 22 (Seating) Gazette Number: 	/ENUE, KARENPARK X23, 2 NMBTSHW112 (08 Jul 2019)
7.1.) Prop	osed List of lucational T			
7.1.1.1. M c N B C C C S T T R R	Iamelodi (P onveyance lational Rou loard route o Destination: I Drigin: MAMI Description: ² upervisors b üme Tables: Departure tin Return times	retoria) (Origin), Sinoville (Pretoria) (Destina of Education service: te code:	conveyance of learn ucation, institutions. s:	

1. This operating license is subject to all relevant provisions of the National Land Transport Act 05 of 2009, the National Land Transport Regulations of 2009, the Regulations of Gauteng Public Transport Regulatory Entity of 2011, National Road Traffic Act 93 of 1996, Regulations in terms of the National Road Traffic Act, 1996 and all the by-laws relevant to the local authorities where the operator operates.

2. A valid certificate of fitness (COF) must be submitted to the Board on an annual basis, that is, one year from the date of issue.

3. The distinguishing mark issued with the operating licence must be displayed on the vehicle at all times in the manner prescribed.

4. The operator is also allowed to transport individuals or groups of passengers (Learners and educators) to and from their educational institution on unscheduled trips that are concerned exclusively with education-related activities.

5. The holder of this operating licence must have in their vehicle, at all times, a completed passenger list reflecting the name, contact person, contact number and address of each passenger.

6. The vehicle that was approved for the operations shall not be altered without the Gauteng Provincial Regulatory Entity approval.

7. The authority and conditions contained herein may be reviewed at any time.

NOTE: THESE CONDITIONS MUST BE DISPLAYED WITHIN THE VEHICLE AT ALL TIMES.

7.1.2.) Charter service

7.1.2.1. Pretoria (Origin), Pretoria (Destination) - GPBRCCHARTER02(1100HM1100HM00210425)THE CONVEYANCE OF : CHARTER TYPE SERVICES.

NATIONAL ROUTE CODE:

BOARD ROUTE CODE: GPBRCCHARTER02

DESTINATION: To points with a common destination within the boundaries of the Republic of South Africa and back to points within the province of Gauteng.

ORIGIN: From points situated within the Province of Gauteng.

DESCRIPTION: Trips must be between points situated within the Province of Gauteng to points with a common destination within the boundaries of the Republic of South Africa and transporting the same group back to the starting points within the Province of Gauteng.

TIME-TABLE: Pre-arranged trips.

SERVICE CONDITIONS IMPOSED BY GAUTENG PROVINCIAL REGULATORY ENTITY :

1. This operating license is subject to all relevant provisions of the National Land Transport Act 05 of 2009, the National Land Transport Regulations of 2009, the Regulations of Gauteng Public Transport Regulatory Entity of 2011, National Road Traffic Act 93 of 1996, Regulations in terms of the National Road Traffic Act, 1996 and all the by-laws relevant to the local authority within the applicant's area of operation.

2. A valid certificate of fitness (COF) must be submitted to the Gauteng Provincial Regulatory Entity on an annual basis, that is, one year from the date of issue.

3. The vehicle that was approved for the operations shall not be altered without the approval of the Gauteng Provincial Regulatory Entity.

4. The distinguishing mark issued with the operating licence must be displayed on the vehicle at all times in the manner prescribed.

5. This service is for the conveyance of groups of passengers on pre-arranged trips including special events with a chauffer driven vehicle.

6. A "special event" means a cultural, marriage, funerals, religious, sporting (supporters or participants), recreational event, or any entertainment, conference, exhibition or show, which is to occur or be held on a specific day or a number of specific consecutive days at a predetermined venue or venues.

7. The vehicle must be marked in the prescribed manner.

8. In the case of a long distance service the holder must keep in the vehicle a complete passenger list as prescribed, namely, name of passenger, contact person, contact number and address.

The authority and conditions contained herein may be reviewed at any time.

NOTE: THESE CONDITIONS MUST BE DISPLAYED WITHIN THE VEHICLE AT ALL TIMES.

1) AOGPGP0126994 2) SALOME TINY MOKONE 51090706070 84 09692 ZONE 0017, GARANKUA, TSHWANE, 0208 3					
4) not available	New OL	5) 1 x 15 (Seating)			
6)		Gazette Number:	NMBTSHW112 (08 Jul 2019)		
7.1.) Proposed List of Routes 7.1.1.) Educational Transport					
7.1.1.1. Area of Ope NATIONAL BOARD RC DESTINAT TSHWANE	eration - THE CONVEYANCE OF EDUCATI ROUTE CODE: DUTE CODE: RASBRCEDUKONE ION: WONDERPARK ESTATE ASSUMPTIC Metropolitan Municipality. om residential areas in and around WONDE	ON CONVENT SCH			

DESCRIPTION: The Education service is specifically for the conveyance of learners, students, pre-school children, and

supervisors between places of residence (their) and Education, institutions. TIME TABLES: The schedules for this service are as follows: DEPARTURE TIMES: 05:00 AM - 07:10 AM RETURN TIMES: 16:0PM- 16:45PM ROUTE DESCRIPTION: Conveyance of SCHOOLAR/EDUCATION type service passengers from residential areas within Tshwane Metropolitan. - RASBRCEDUKONE(GPRASBRCEDUKO0311977)THE CONVEYANCE OF EDUCATION SERVICES: NATIONAL ROUTE CODE: BOARD ROUTE CODE: RASBRCEDUKONE DESTINATION: WONDERPARK ESTATE ASSUMPTION CONVENT SCHOOL (PERETORIA NORTH) within TSHWANE Metropolitan Municipality. ORIGIN: From residential areas in and around WONDERPARK in Tshwane Metropolitan Municipality. DESCRIPTION: The Education service is specifically for the conveyance of learners, students, pre-school children, and supervisors between places of residence (their) and Education, institutions. TIME TABLES: The schedules for this service are as follows: DEPARTURE TIMES: 05:00 AM - 07:10 AM RETURN TIMES: 16:0PM- 16:45PM ROUTE DESCRIPTION: Conveyance of SCHOOLAR/EDUCATION type service passengers from residential areas within Tshwane Metropolitan. 7.1.2.) Charter service 7.1.2.1. Pretoria (Origin), Pretoria (Destination) - GPBRCCHARTER02(1100HM1100HM00210425)THE CONVEYANCE OF : CHARTER TYPE SERVICES. NATIONAL ROUTE CODE: BOARD ROUTE CODE: GPBRCCHARTER02 DESTINATION: To points with a common destination within the boundaries of the Republic of South Africa and back to points within the province of Gauteng. ORIGIN: From points situated within the Province of Gauteng. DESCRIPTION: Trips must be between points situated within the Province of Gauteng to points with a common destination within the boundaries of the Republic of South Africa and transporting the same group back to the starting points within the Province of Gauteng. TIME-TABLE: Pre-arranged trips SERVICE CONDITIONS IMPOSED BY GAUTENG PROVINCIAL REGULATORY ENTITY : 1. This operating license is subject to all relevant provisions of the National Land Transport Act 05 of 2009, the National Land Transport Regulations of 2009, the Regulations of Gauteng Public Transport Regulatory Entity of 2011, National Road Traffic Act 93 of 1996, Regulations in terms of the National Road Traffic Act, 1996 and all the by-laws relevant to the local authority within the applicant's area of operation. 2. A valid certificate of fitness (COF) must be submitted to the Gauteng Provincial Regulatory Entity on an annual basis, that is, one year from the date of issue. 3. The vehicle that was approved for the operations shall not be altered without the approval of the Gauteng Provincial Regulatory Entity. 4. The distinguishing mark issued with the operating licence must be displayed on the vehicle at all times in the manner prescribed. 5. This service is for the conveyance of groups of passengers on pre-arranged trips including special events with a chauffer driven vehicle. 6. A "special event" means a cultural, marriage, funerals, religious, sporting (supporters or participants), recreational event, or any entertainment, conference, exhibition or show, which is to occur or be held on a specific day or a number of specific consecutive days at a predetermined venue or venues. 7. The vehicle must be marked in the prescribed manner. 8. In the case of a long distance service the holder must keep in the vehicle a complete passenger list as prescribed, namely, name of passenger, contact person, contact number and address. 9. The authority and conditions contained herein may be reviewed at any time. NOTE: THESE CONDITIONS MUST BE DISPLAYED WITHIN THE VEHICLE AT ALL TIMES. 1) AOGPGP0127149 2) TD MOTSEPE 7806175432080 3) 70B WILLOW RUN STREET, NISHVELD, CENTURION, 0157 CENTURION METERED TAXI ASSOCIATION 5) 1 x 4 (Seating) 4) not available New OL Gazette Number: NMBTSHW112 (08 Jul 2019)

6)

7.1.) Proposed List of Routes

7.1.1.) Metered taxi

7.1.1.1. Area of Operation - THE CONVEYANCE OF METERED TAXI SERVICES. NATIONAL ROUTE CODE:

BOARD ROUTE CODE: GPBRCMETCENTURION

DESTINATION: To any where in the Republic of South Africa. ORIGIN: The operator is allowed to start the journey from

a Holding / Parking area in CENTURION MALL in TSHWANE Metropolitan municipality. DESCRIPTION: Conveyance of Metered taxi type services passengers from any point within the boundaries of TSHWANE Metropolitan Municipality to any point within the Boundaries of the Republic of South Africa. TIME TABLES: Not applicable - GPBRCMETCENTURION(1205MG1100HM00212833)THE CONVEYANCE OF METERED TAXI SERVICES. NATIONAL ROUTE CODE: BOARD ROUTE CODE: GPBRCMETCENTURION DESTINATION: To any where in the Republic of South Africa. ORIGIN: The operator is allowed to start the journey from a Holding / Parking area in CENTURION MALL in TSHWANE Metropolitan municipality. DESCRIPTION: Conveyance of Metered taxi type services passengers from any point within the boundaries of TSHWANE Metropolitan Municipality to any point within the Boundaries of the Republic of South Africa. TIME TABLES: Not applicable 1) AOGPGP0127153 2) MAROKE SHUTTLE SERVICES (PTY) 3) 305 SOSHANGUVE SOUTH, SOSHANGUVE, LTD 2019/047468/07 TSHWANE, 0152 4 4) not available New OL 5) 1 x 4 (Seating) Gazette Number: NMBTSHW112 (08 Jul 2019) 6) 7.1.) Proposed List of Routes 7.1.1.) Charter service 7.1.1.1. Pretoria (Origin), Pretoria (Destination) - GPBRCCHARTER02(1100HM1100HM00210425)THE CONVEYANCE OF : CHARTER TYPE SERVICES. NATIONAL ROUTE CODE: BOARD ROUTE CODE: GPBRCCHARTER02 DESTINATION: To points with a common destination within the boundaries of the Republic of South Africa and back to points within the province of Gauteng. ORIGIN: From points situated within the Province of Gauteng. DESCRIPTION: Trips must be between points situated within the Province of Gauteng to points with a common destination within the boundaries of the Republic of South Africa and transporting the same group back to the starting points within the Province of Gauteng. . TIME-TABLE: Pre-arranged trips. SERVICE CONDITIONS IMPOSED BY GAUTENG PROVINCIAL REGULATORY ENTITY : 1. This operating license is subject to all relevant provisions of the National Land Transport Act 05 of 2009, the National Land Transport Regulations of 2009, the Regulations of Gauteng Public Transport Regulatory Entity of 2011, National Road Traffic Act 93 of 1996, Regulations in terms of the National Road Traffic Act, 1996 and all the by-laws relevant to the local authority within the applicant's area of operation. 2. A valid certificate of fitness (COF) must be submitted to the Gauteng Provincial Regulatory Entity on an annual basis, that is, one year from the date of issue. 3. The vehicle that was approved for the operations shall not be altered without the approval of the Gauteng Provincial Regulatory Entity. 4. The distinguishing mark issued with the operating licence must be displayed on the vehicle at all times in the manner prescribed. 5. This service is for the conveyance of groups of passengers on pre-arranged trips including special events with a chauffer driven vehicle. 6. A "special event" means a cultural, marriage, funerals, religious, sporting (supporters or participants), recreational event, or any entertainment, conference, exhibition or show, which is to occur or be held on a specific day or a number of specific consecutive days at a predetermined venue or venues. 7. The vehicle must be marked in the prescribed manner. 8. In the case of a long distance service the holder must keep in the vehicle a complete passenger list as prescribed, namely, name of passenger, contact person, contact number and address. 9. The authority and conditions contained herein may be reviewed at any time. NOTE: THESE CONDITIONS MUST BE DISPLAYED WITHIN THE VEHICLE AT ALL TIMES. 1) AOGPGP0127153 2) MAROKE SHUTTLE SERVICES (PTY) 3) 305 SOSHANGUVE SOUTH, SOSHANGUVE, LTD 2019/047468/07 TSHWANE, 0152 4) not available New OL 5) 1 x 4 (Seating) Gazette Number: NMBTSHW112 (08 Jul 2019) 6) 7.1.) Proposed List of Routes 7.1.1.) Charter service 7.1.1.1. Pretoria (Origin), Pretoria (Destination) - GPBRCCHARTER02(1100HM1100HM00210425)THE CONVEYANCE OF : CHARTER TYPE SERVICES. NATIONAL ROUTE CODE: 5

BOARD ROUTE CODE: GPBRCCHARTER02

DESTINATION: To points with a common destination within the boundaries of the Republic of South Africa and back to points within the province of Gauteng.

ORIGIN: From points situated within the Province of Gauteng.

DESCRIPTION: Trips must be between points situated within the Province of Gauteng to points with a common destination within the boundaries of the Republic of South Africa and transporting the same group back to the starting points within the Province of Gauteng.

TIME-TABLE: Pre-arranged trips.

SERVICE CONDITIONS IMPOSED BY GAUTENG PROVINCIAL REGULATORY ENTITY :

1. This operating license is subject to all relevant provisions of the National Land Transport Act 05 of 2009, the National Land Transport Regulations of 2009, the Regulations of Gauteng Public Transport Regulatory Entity of 2011, National Road Traffic Act 93 of 1996, Regulations in terms of the National Road Traffic Act, 1996 and all the by-laws relevant to the local authority within the applicant's area of operation.

2. A valid certificate of fitness (COF) must be submitted to the Gauteng Provincial Regulatory Entity on an annual basis, that is, one year from the date of issue.

3. The vehicle that was approved for the operations shall not be altered without the approval of the Gauteng Provincial Regulatory Entity.

4. The distinguishing mark issued with the operating licence must be displayed on the vehicle at all times in the manner prescribed.

5. This service is for the conveyance of groups of passengers on pre-arranged trips including special events with a chauffer driven vehicle.

6. A "special event" means a cultural, marriage, funerals, religious, sporting (supporters or participants), recreational event, or any entertainment, conference, exhibition or show, which is to occur or be held on a specific day or a number of specific consecutive days at a predetermined venue or venues.

7. The vehicle must be marked in the prescribed manner.

8. In the case of a long distance service the holder must keep in the vehicle a complete passenger list as prescribed, namely, name of passenger, contact person, contact number and address.

9. The authority and conditions contained herein may be reviewed at any time.

NOTE: THESE CONDITIONS MUST BE DISPLAYED WITHIN THE VEHICLE AT ALL TIMES.

1) AOGPGP0127455 2) M MOKHETHWA 8107235376089 1	 JABULANI EXT 1, JOHANNESBURG, JOHANNESBURG, 2001 	
4) not available New OL	5) 1 x 15 (Seating)	
6)	Gazette Number: NMBTSHW112 (08 Jul 2019)	

7.1.) Proposed List of Routes

7.1.1.) Charter service

7.1.1.1. Pretoria (Origin), Pretoria (Destination) - GPBRCCHARTER02(1100HM1100HM00210425)THE CONVEYANCE OF : CHARTER TYPE SERVICES.

NATIONAL ROUTE CODE:

BOARD ROUTE CODE:GPBRCCHARTER02

DESTINATION: To points with a common destination within the boundaries of the Republic of South Africa and back to points within the province of Gauteng.

ORIGIN: From points situated within the Province of Gauteng.

DESCRIPTION: Trips must be between points situated within the Province of Gauteng to points with a common destination within the boundaries of the Republic of South Africa and transporting the same group back to the starting points within the Province of Gauteng.

TIME-TABLE: Pre-arranged trips.

SERVICE CONDITIONS IMPOSED BY GAUTENG PROVINCIAL REGULATORY ENTITY :

1. This operating license is subject to all relevant provisions of the National Land Transport Act 05 of 2009, the National Land Transport Regulations of 2009, the Regulations of Gauteng Public Transport Regulatory Entity of 2011, National Road Traffic Act 93 of 1996, Regulations in terms of the National Road Traffic Act, 1996 and all the by-laws relevant to the local authority within the applicant's area of operation.

2. A valid certificate of fitness (COF) must be submitted to the Gauteng Provincial Regulatory Entity on an annual basis, that is, one year from the date of issue.

3. The vehicle that was approved for the operations shall not be altered without the approval of the Gauteng Provincial Regulatory Entity.

4. The distinguishing mark issued with the operating licence must be displayed on the vehicle at all times in the manner prescribed.

5. This service is for the conveyance of groups of passengers on pre-arranged trips including special events with a chauffer driven vehicle.

6. A "special event" means a cultural, marriage, funerals, religious, sporting (supporters or participants), recreational event, or any entertainment, conference, exhibition or show, which is to occur or be held on a specific day or a number of specific consecutive days at a predetermined venue or venues.

7. The vehicle must be marked in the prescribed manner.

8. In the case of a long distance service the holder must keep in the vehicle a complete passenger list as prescribed, namely, name of passenger, contact person, contact number and address.

.....

9. The authority and conditions contained herein may be reviewed at any time. NOTE: THESE CONDITIONS MUST BE DISPLAYED WITHIN THE VEHICLE AT ALL TIMES.

1) AOGPGP012746	2 2) BUSISIWE NTULI 7606070703084	3) 33 THE VILLAGE, SILVERLAKES, PRETORIA, 0081		
 4) not available 6) 	New OL	5) 1 x 4 (Seating) Gazette Number: NMBTSHW112 (08 Jul 2019)		
7.1.) Proposed List (7.1.1.) Metered taxi				
 7.1.1.1 Area of Operation - THE CONVEYANCE: METERED TAXI SERVICE. NATIONAL ROUTE CODE: BOARD ROUTE CODE: GPBRCMETBUSISIWE DESTINATION: To Any Where in the Republic of South Africa. ORIGIN: The Operator is allowed to start the journey From a Private Holding / Parking Area at 1419 SOSHANGUVE -HH (SERITI CRESCENT 6613) – within TSHWANE Metropolitan Municipality. DESCRIPTION: Conveyance of Metered Taxi passengers may stand for hire at a holding area as defined above and is available for hire by hailing, by telephone or by any other communication the Tshwane Metropolitan Area to anywhere within the Boundaries of the Republic of South Africa. TIME TABLES: Not Applicable - GPBRCMETBUSISIWE(GPGPBRCMETBUS0318656)THE CONVEYANCE: METERED TAXI SERVICE. NATIONAL ROUTE CODE: BOARD ROUTE CODE: BOARD ROUTE CODE: GPBRCMETBUSISIWE DESTINATION: To Any Where in the Republic of South Africa. ORIGIN: The Operator is allowed to start the journey From a Private Holding / Parking Area at 1419 SOSHANGUVE -HH (SERITI CRESCENT 6613) –within TSHWANE Metropolitan Municipality. DESCRIPTION: Conveyance of Metered Taxi passengers may stand for hire at a holding area as defined above and is available for hire by hailing, by telephone or by any other communication the Tshwane Metropolitan Area to anywhere within the Boundaries of the Republic of South Africa. DRIGIN: The Operator is allowed to start the journey From a Private Holding / Parking Area at 1419 SOSHANGUVE -HH (SERITI CRESCENT 6613) –within TSHWANE Metropolitan Municipality. DESCRIPTION: Conveyance of Metered Taxi passengers may stand for hire at a holding area as defined above and is available for hire by hailing, by telephone or by any other communication the Tshwane Metropolitan Area to anywhere within the Boundaries of the Republic of South Africa. TIME TABLES: Not Applicable 				
1) AOGPGP012747 0	4 2) TP MAKAMU 6711115313088	3) 983 WEIR STREET, CLAREMONT, TSAHWANE, 0082 JAKARANDA CITY METERED TAXI CABS		
 4) not available 6) 	New OL	5) 1 x 4 (Seating) Gazette Number: NMBTSHW112 (08 Jul 2019)		
7.1.) Proposed List (7.1.1.) Metered taxi				
 7.1.1.1. Area of Operation - The conveyance: Metered taxi service. National Route code: Board route code: Destination: To any where in the Republic of South Africa. (This must be in accordance with the application made before the Gauteng Provincial Regulatory Entity.). Origin: The operator is allowed to start the journey from CNR JEPPE & ESSELEN STREET(SUNNYSIDE) IN TSHWANE METRO. Description: Time Tables: Not applicable - GPBRCMETPTA5(1205NB1205NB00205151)The conveyance: Metered taxi service. National Route code: Board route code: Destination: To any where in the Republic of South Africa. (This must be in accordance with the application made before the Gauteng Provincial Regulatory Entity.). Origin: The operator is allowed to start the journey from CNR JEPPE & ESSELEN STREET(SUNNYSIDE) IN TSHWANE METRO. Description: Time Tables: Not applicable of South Africa. (This must be in accordance with the application made before the Gauteng Provincial Regulatory Entity.). Origin: The operator is allowed to start the journey from CNR JEPPE & ESSELEN STREET(SUNNYSIDE) IN TSHWANE METRO. Description: Time Tables: Not applicable 				
Origin: The METRO. Description	: To any where in the Republic of South Afric g Provincial Regulatory Entity.). operator is allowed to start the journey from			
Origin: The METRO. Description Time Table	: To any where in the Republic of South Afric g Provincial Regulatory Entity.). operator is allowed to start the journey from			

6)

7.1.) Proposed List of Routes

Gazette Number: NMBTSHW112 (08 Jul 2019)

7.1.1.) Metered taxi 7.1.1.1. Area of Operation - THE CONVEYANCE: METERED TAXI SERVICE. NATIONAL ROUTE CODE: BOARD ROUTE CODE: THE CONVEYANCE: METERED TAXI SERVICE. NATIONAL ROUTE CODE: BOARD ROUTE CODE: GPBRCMETDRMINVESTMENTS DESTINATION: To Any Where in the Republic of South Africa. ORIGIN: The Operator is allowed to start the journey From a Private Holding / Parking Area at 3493 GARSFONTEIN X12 (SUNBIRD AVENUE 490) - within TSHWANE Metropolitan Municipality. DESCRIPTION: Conveyance of Metered Taxi passengers may stand for hire at a holding area as defined above and is available for hire by hailing, by telephone or by any other communication the Tshwane Metropolitan Area to anywhere within the Boundaries of the Republic of South Africa. TIME TABLES: Not Applicable DESTINATION: To Any Where in the Republic of South Africa. ORIGIN: The Operator is allowed to start the journey From a Private Holding / Parking Area at 3493 GARSFONTEIN X12 (SUNBIRD AVENUE 490) - within TSHWANE Metropolitan Municipality. DESCRIPTION: Conveyance of Metered Taxi passengers may stand for hire at a holding area as defined above and is available for hire by hailing, by telephone or by any other communication the Tshwane Metropolitan Area to anywhere within the Boundaries of the Republic of South Africa. TIME TABLES: Not Applicable - GPBRCMETDRMINVESTMENTS(GPGPBRCMETDRM0318645)THE CONVEYANCE: METERED TAXI SERVICE. NATIONAL ROUTE CODE: BOARD ROUTE CODE: THE CONVEYANCE: METERED TAXI SERVICE. NATIONAL ROUTE CODE: BOARD ROUTE CODE: GPBRCMETDRMINVESTMENTS DESTINATION: To Any Where in the Republic of South Africa. ORIGIN: The Operator is allowed to start the journey From a Private Holding / Parking Area at 3493 GARSFONTEIN X12 (SUNBIRD AVENUE 490) - within TSHWANE Metropolitan Municipality. DESCRIPTION: Conveyance of Metered Taxi passengers may stand for hire at a holding area as defined above and is available for hire by hailing, by telephone or by any other communication the Tshwane Metropolitan Area to anywhere within the Boundaries of the Republic of South Africa. TIME TABLES: Not Applicable DESTINATION: To Any Where in the Republic of South Africa. ORIGIN: The Operator is allowed to start the journey From a Private Holding / Parking Area at 3493 GARSFONTEIN X12 (SUNBIRD AVENUE 490) -within TSHWANE Metropolitan Municipality. DESCRIPTION: Conveyance of Metered Taxi passengers may stand for hire at a holding area as defined above and is available for hire by hailing, by telephone or by any other communication the Tshwane Metropolitan Area to anywhere within the Boundaries of the Republic of South Africa. TIME TABLES: Not Applicable 1) AOGPGP0127476 2) DR M INVESTMENTS (PTY) LTD 3) P.O BOX 39418, GARSFONTEIN OOS, TSHWANE, 2017/297713/07 0060 4) not available New OL 5) 1 x 4 (Seating) 6) Gazette Number: NMBTSHW112 (08 Jul 2019) 7.1.) Proposed List of Routes 7.1.1.) Metered taxi 7.1.1.1. Area of Operation - THE CONVEYANCE: METERED TAXI SERVICE. NATIONAL ROUTE CODE: BOARD ROUTE CODE: THE CONVEYANCE: METERED TAXI SERVICE. NATIONAL ROUTE CODE: BOARD ROUTE CODE: GPBRCMETDRMINVESTMENTS DESTINATION: To Any Where in the Republic of South Africa. ORIGIN: The Operator is allowed to start the journey From a Private Holding / Parking Area at 3493 GARSFONTEIN X12 (SUNBIRD AVENUE 490) - within TSHWANE Metropolitan Municipality. DESCRIPTION: Conveyance of Metered Taxi passengers may stand for hire at a holding area as defined above and is available for hire by hailing, by telephone or by any other communication the Tshwane Metropolitan Area to anywhere within the Boundaries of the Republic of South Africa. TIME TABLES: Not Applicable DESTINATION: To Any Where in the Republic of South Africa. ORIGIN: The Operator is allowed to start the journey From a Private Holding / Parking Area at 3493 GARSFONTEIN X12 (SUNBIRD AVENUE 490) - within TSHWANE Metropolitan Municipality. DESCRIPTION: Conveyance of Metered Taxi passengers may stand for hire at a holding area as defined above and is available for hire by hailing, by telephone or by any other communication the Tshwane Metropolitan Area to anywhere within the Boundaries of the Republic of South Africa. TIME TABLES: Not Applicable - GPBRCMETDRMINVESTMENTS(GPGPBRCMETDRM0318645)THE CONVEYANCE: 8

METERED TAXI SERVICE. NATIONAL ROUTE CODE: BOARD ROUTE CODE: THE CONVEYANCE: METERED TAXI SERVICE. NATIONAL ROUTE CODE: BOARD ROUTE CODE: GPBRCMETDRMINVESTMENTS DESTINATION: To Any Where in the Republic of South Africa. ORIGIN: The Operator is allowed to start the journey From a Private Holding / Parking Area at 3493 GARSFONTEIN X12 (SUNBIRD AVENUE 490) -within TSHWANE Metropolitan Municipality. DESCRIPTION: Conveyance of Metered Taxi passengers may stand for hire at a holding area as defined above and is available for hire by hailing, by telephone or by any other communication the Tshwane Metropolitan Area to anywhere within the Boundaries of the Republic of South Africa. TIME TABLES: Not Applicable DESTINATION: To Any Where in the Republic of South Africa. ORIGIN: The Operator is allowed to start the journey From a Private Holding / Parking Area at 3493 GARSFONTEIN X12 (SUNBIRD AVENUE 490) - within TSHWANE Metropolitan Municipality. DESCRIPTION: Conveyance of Metered Taxi passengers may stand for hire at a holding area as defined above and is available for hire by hailing, by telephone or by any other communication the Tshwane Metropolitan Area to anywhere within the Boundaries of the Republic of South Africa. TIME TABLES: Not Applicable 1) AOGPGP0127478 2) INHLOBO TOUR AND ENTERTAINMENT) 2034 GARANKUWA ZONE 2 RD, GARANKUWA, 9 (PTY) LTD 2015/335636/07 TSHWANE, 0208 New OL 5) 1 x 4 (Seating) 4) not available Gazette Number: NMBTSHW112 (08 Jul 2019) 6) 7.1.) Proposed List of Routes 7.1.1.) Charter service 7.1.1.1. Pretoria (Origin), Pretoria (Destination) - GPBRCCHARTER02(1100HM1100HM00210425)THE CONVEYANCE OF : CHARTER TYPE SERVICES. NATIONAL ROUTE CODE: BOARD ROUTE CODE: GPBRCCHARTER02 DESTINATION: To points with a common destination within the boundaries of the Republic of South Africa and back to points within the province of Gauteng. ORIGIN: From points situated within the Province of Gauteng. DESCRIPTION: Trips must be between points situated within the Province of Gauteng to points with a common destination within the boundaries of the Republic of South Africa and transporting the same group back to the starting points within the Province of Gauteng. TIME-TABLE: Pre-arranged trips. SERVICE CONDITIONS IMPOSED BY GAUTENG PROVINCIAL REGULATORY ENTITY : 1. This operating license is subject to all relevant provisions of the National Land Transport Act 05 of 2009, the National Land Transport Regulations of 2009, the Regulations of Gauteng Public Transport Regulatory Entity of 2011, National Road Traffic Act 93 of 1996, Regulations in terms of the National Road Traffic Act, 1996 and all the by-laws relevant to the local authority within the applicant's area of operation. 2. A valid certificate of fitness (COF) must be submitted to the Gauteng Provincial Regulatory Entity on an annual basis, that is, one year from the date of issue. 3. The vehicle that was approved for the operations shall not be altered without the approval of the Gauteng Provincial Regulatory Entity. 4. The distinguishing mark issued with the operating licence must be displayed on the vehicle at all times in the manner prescribed. 5. This service is for the conveyance of groups of passengers on pre-arranged trips including special events with a chauffer driven vehicle. 6. A "special event" means a cultural, marriage, funerals, religious, sporting (supporters or participants), recreational event, or any entertainment, conference, exhibition or show, which is to occur or be held on a specific day or a number of specific consecutive days at a predetermined venue or venues. 7. The vehicle must be marked in the prescribed manner. 8. In the case of a long distance service the holder must keep in the vehicle a complete passenger list as prescribed, namely, name of passenger, contact person, contact number and address. 9. The authority and conditions contained herein may be reviewed at any time. NOTE: THESE CONDITIONS MUST BE DISPLAYED WITHIN THE VEHICLE AT ALL TIMES. 1) AOGPGP0127479 2) INHLOBO TOUR AND ENTERTAINMENT) 2034 GARANKUWA ZONE 2 RD, GARANKUWA, 0 (PTY) LTD 2015/335636/07 TSHWANE, 0208 New OI 5) 1 x 7 (Seating) 4) not available Gazette Number: NMBTSHW112 (08 Jul 2019) 6)

7.1.) Proposed List of Routes

7.1.1.) Charter service

7.1.1.1. Pretoria (Origin), Pretoria (Destination) - GPBRCCHARTER02(1100HM1100HM00210425)THE CONVEYANCE OF : CHARTER TYPE SERVICES. NATIONAL ROUTE CODE:

BOARD ROUTE CODE:GPBRCCHARTER02

DESTINATION: To points with a common destination within the boundaries of the Republic of South Africa and back to points within the province of Gauteng.

ORIGIN: From points situated within the Province of Gauteng.

DESCRIPTION: Trips must be between points situated within the Province of Gauteng to points with a common destination within the boundaries of the Republic of South Africa and transporting the same group back to the starting points within the Province of Gauteng.

TIME-TABLE: Pre-arranged trips.

SERVICE CONDITIONS IMPOSED BY GAUTENG PROVINCIAL REGULATORY ENTITY :

1. This operating license is subject to all relevant provisions of the National Land Transport Act 05 of 2009, the National Land Transport Regulations of 2009, the Regulations of Gauteng Public Transport Regulatory Entity of 2011, National Road Traffic Act 93 of 1996, Regulations in terms of the National Road Traffic Act, 1996 and all the by-laws relevant to the local authority within the applicant's area of operation.

2. A valid certificate of fitness (COF) must be submitted to the Gauteng Provincial Regulatory Entity on an annual basis, that is, one year from the date of issue.

3. The vehicle that was approved for the operations shall not be altered without the approval of the Gauteng Provincial Regulatory Entity.

4. The distinguishing mark issued with the operating licence must be displayed on the vehicle at all times in the manner prescribed.

5. This service is for the conveyance of groups of passengers on pre-arranged trips including special events with a chauffer driven vehicle.

6. A "special event" means a cultural, marriage, funerals, religious, sporting (supporters or participants), recreational event, or any entertainment, conference, exhibition or show, which is to occur or be held on a specific day or a number of specific consecutive days at a predetermined venue or venues.

7. The vehicle must be marked in the prescribed manner.

8. In the case of a long distance service the holder must keep in the vehicle a complete passenger list as prescribed, namely, name of passenger, contact person, contact number and address.

9. The authority and conditions contained herein may be reviewed at any time.

NOTE: THESE CONDITIONS MUST BE DISPLAYED WITHIN THE VEHICLE AT ALL TIMES.

1) AOGPGP01274 2	79 2) INHLOBO TOUR AND ENTERTAINMI (PTY) LTD 2015/335636/07	EN31) 2034 GARANK TSHWANE, 020		
not available	New OL	5) 1 x 22 (Seating)	
6)		Gazette Number:	NMBTSHW112 (08 Jul 2019)	
7.1.) Proposed List of Routes				
7.1.1.) Charter service				

7.1.1.1. Pretoria (Origin), Pretoria (Destination) - GPBRCCHARTER02(1100HM1100HM00210425)THE CONVEYANCE OF : CHARTER TYPE SERVICES.

NATIONAL ROUTE CODE:

BOARD ROUTE CODE: GPBRCCHARTER02

DESTINATION: To points with a common destination within the boundaries of the Republic of South Africa and back to points within the province of Gauteng.

ORIGIN: From points situated within the Province of Gauteng.

DESCRIPTION: Trips must be between points situated within the Province of Gauteng to points with a common destination within the boundaries of the Republic of South Africa and transporting the same group back to the starting

points within the Province of Gauteng. TIME-TABLE: Pre-arranged trips.

SERVICE CONDITIONS IMPOSED BY GAUTENG PROVINCIAL REGULATORY ENTITY :

1. This operating license is subject to all relevant provisions of the National Land Transport Act 05 of 2009, the National Land Transport Regulations of 2009, the Regulations of Gauteng Public Transport Regulatory Entity of 2011, National Road Traffic Act 93 of 1996, Regulations in terms of the National Road Traffic Act, 1996 and all the by-laws relevant to the local authority within the applicant's area of operation.

2. A valid certificate of fitness (COF) must be submitted to the Gauteng Provincial Regulatory Entity on an annual basis, that is, one year from the date of issue.

3. The vehicle that was approved for the operations shall not be altered without the approval of the Gauteng Provincial Regulatory Entity.

4. The distinguishing mark issued with the operating licence must be displayed on the vehicle at all times in the manner prescribed.

5. This service is for the conveyance of groups of passengers on pre-arranged trips including special events with a chauffer driven vehicle.

6)

6)

6. A "special event" means a cultural, marriage, funerals, religious, sporting (supporters or participants), recreational event, or any entertainment, conference, exhibition or show, which is to occur or be held on a specific day or a number of specific consecutive days at a predetermined venue or venues. 7. The vehicle must be marked in the prescribed manner. 8. In the case of a long distance service the holder must keep in the vehicle a complete passenger list as prescribed, namely, name of passenger, contact person, contact number and address. 9. The authority and conditions contained herein may be reviewed at any time. NOTE: THESE CONDITIONS MUST BE DISPLAYED WITHIN THE VEHICLE AT ALL TIMES. 1) AOGPGP0127482 2) KGOMOTSO MICHAEL KGOBALALA 3) 5233 SECTION P, MAMELODI WEST, TSHWANE, 6901016062088 0122 BURGERS PARK MINNAR THABO SEHUME 4 SCHEIDING MANHATTAN METERED TAXI ASSOCIATION 4) not available New OL 5) 1 x 4 (Seating) Gazette Number: NMBTSHW112 (08 Jul 2019) 7.1.) Proposed List of Routes 7.1.1.) Metered taxi 7.1.1.1. Area of Operation - The conveyance: Metered taxi service. National Route code: Board route code: Destination: To any where in the Republic of South Africa. (This must be in accordance with the application made before the Gauteng Provincial Regulatory Entity.). Origin: The operator is allowed to start the journey from LILIAN NGOYI FORMERLY KNOWN AS VAN DER WALT(PRETORIA)IN TSHWANE METRO. Description: Time Tables: Not applicable - GPBRCMETVDW(1205N91205N900204969)The conveyance: Metered taxi service. National Route code: Board route code: Destination: To any where in the Republic of South Africa. (This must be in accordance with the application made before the Gauteng Provincial Regulatory Entity.). Origin: The operator is allowed to start the journey from LILIAN NGOYI FORMERLY KNOWN AS VAN DER WALT(PRETORIA)IN TSHWANE METRO. Description: Time Tables: Not applicable 1) AOGPGP0127483 2) INHLOBO TOUR AND ENTERTAINMENT) 2034 GARANKUWA ZONE 2 RD, GARANKUWA, 7 (PTY) LTD 2015/335636/07 TSHWANE, 0208 4) not available New OL 5) 1 x 32 (Seating) Gazette Number: NMBTSHW112 (08 Jul 2019) 7.1.) Proposed List of Routes 7.1.1.) Charter service 7.1.1.1. Pretoria (Origin), Pretoria (Destination) - GPBRCCHARTER02(1100HM1100HM00210425)THE CONVEYANCE OF : CHARTER TYPE SERVICES. NATIONAL ROUTE CODE: BOARD ROUTE CODE: GPBRCCHARTER02 DESTINATION: To points with a common destination within the boundaries of the Republic of South Africa and back to points within the province of Gauteng. ORIGIN: From points situated within the Province of Gauteng. DESCRIPTION: Trips must be between points situated within the Province of Gauteng to points with a common destination within the boundaries of the Republic of South Africa and transporting the same group back to the starting points within the Province of Gauteng. TIME-TABLE: Pre-arranged trips. SERVICE CONDITIONS IMPOSED BY GAUTENG PROVINCIAL REGULATORY ENTITY : 1. This operating license is subject to all relevant provisions of the National Land Transport Act 05 of 2009, the National Land Transport Regulations of 2009, the Regulations of Gauteng Public Transport Regulatory Entity of 2011, National Road Traffic Act 93 of 1996, Regulations in terms of the National Road Traffic Act, 1996 and all the by-laws relevant to the local authority within the applicant's area of operation. 2. A valid certificate of fitness (COF) must be submitted to the Gauteng Provincial Regulatory Entity on an annual basis, that is, one year from the date of issue. 3. The vehicle that was approved for the operations shall not be altered without the approval of the Gauteng Provincial Regulatory Entity 4. The distinguishing mark issued with the operating licence must be displayed on the vehicle at all times in the manner 11

prescribed.

5. This service is for the conveyance of groups of passengers on pre-arranged trips including special events with a chauffer driven vehicle.

6. A "special event" means a cultural, marriage, funerals, religious, sporting (supporters or participants), recreational event, or any entertainment, conference, exhibition or show, which is to occur or be held on a specific day or a number of specific consecutive days at a predetermined venue or venues.

7. The vehicle must be marked in the prescribed manner.

8. In the case of a long distance service the holder must keep in the vehicle a complete passenger list as prescribed, namely, name of passenger, contact person, contact number and address.

9. The authority and conditions contained herein may be reviewed at any time.

NOTE: THESE CONDITIONS MUST BE DISPLAYED WITHIN THE VEHICLE AT ALL TIMES.

1) AOGPGP0127501 2) ASIVHANGA TRANSPORT SERVICE C3) P.O.BOX 4627 HALFYHOUSE, 4 MONTE CLOSE Ω 2006/00401/23 NOORWYK MIDRAND, TSHWANE, 1685 5) 1 x 60 (Seating) 4) not available New OL Gazette Number: NMBTSHW112 (08 Jul 2019) 6) 7.1.) Proposed List of Routes 7.1.1.) Charter service 7.1.1.1. Pretoria (Origin), Pretoria (Destination) - GPBRCCHARTER02(1100HM1100HM00210425)THE CONVEYANCE OF : CHARTER TYPE SERVICES. NATIONAL ROUTE CODE: BOARD ROUTE CODE: GPBRCCHARTER02 DESTINATION: To points with a common destination within the boundaries of the Republic of South Africa and back to points within the province of Gauteng. ORIGIN: From points situated within the Province of Gauteng. DESCRIPTION: Trips must be between points situated within the Province of Gauteng to points with a common destination within the boundaries of the Republic of South Africa and transporting the same group back to the starting points within the Province of Gauteng. TIME-TABLE: Pre-arranged trips. SERVICE CONDITIONS IMPOSED BY GAUTENG PROVINCIAL REGULATORY ENTITY : 1. This operating license is subject to all relevant provisions of the National Land Transport Act 05 of 2009, the National Land Transport Regulations of 2009, the Regulations of Gauteng Public Transport Regulatory Entity of 2011, National Road Traffic Act 93 of 1996, Regulations in terms of the National Road Traffic Act, 1996 and all the by-laws relevant to the local authority within the applicant's area of operation. 2. A valid certificate of fitness (COF) must be submitted to the Gauteng Provincial Regulatory Entity on an annual basis, that is, one year from the date of issue. 3. The vehicle that was approved for the operations shall not be altered without the approval of the Gauteng Provincial Regulatory Entity. 4. The distinguishing mark issued with the operating licence must be displayed on the vehicle at all times in the manner prescribed. 5. This service is for the conveyance of groups of passengers on pre-arranged trips including special events with a chauffer driven vehicle. 6. A "special event" means a cultural, marriage, funerals, religious, sporting (supporters or participants), recreational event, or any entertainment, conference, exhibition or show, which is to occur or be held on a specific day or a number of specific consecutive days at a predetermined venue or venues. 7. The vehicle must be marked in the prescribed manner. 8. In the case of a long distance service the holder must keep in the vehicle a complete passenger list as prescribed, namely, name of passenger, contact person, contact number and address. 9. The authority and conditions contained herein may be reviewed at any time. NOTE: THESE CONDITIONS MUST BE DISPLAYED WITHIN THE VEHICLE AT ALL TIMES. 1) AOGPGP0127502 2) IRVIN TUMISO MOGALE 8305085304082 83 KEPISI SINGEL, MAMELODI EXT 8, TSHWANE, 0122 3 4) not available New OL 5) 1 x 15 (Seating) Gazette Number: NMBTSHW112 (08 Jul 2019) 6) 7.1.) Proposed List of Routes 7.1.1.) Charter service 7.1.1.1. Pretoria (Origin), Pretoria (Destination) - GPBRCCHARTER02(1100HM1100HM00210425)THE CONVEYANCE OF : CHARTER TYPE SERVICES. NATIONAL ROUTE CODE: BOARD ROUTE CODE: GPBRCCHARTER02 DESTINATION: To points with a common destination within the boundaries of the Republic of South Africa and back to 12

points within the province of Gauteng.

ORIGIN: From points situated within the Province of Gauteng.

DESCRIPTION: Trips must be between points situated within the Province of Gauteng to points with a common destination within the boundaries of the Republic of South Africa and transporting the same group back to the starting points within the Province of Gauteng.

TIME-TABLE: Pre-arranged trips.

SERVICE CONDITIONS IMPOSED BY GAUTENG PROVINCIAL REGULATORY ENTITY :

1. This operating license is subject to all relevant provisions of the National Land Transport Act 05 of 2009, the National Land Transport Regulations of 2009, the Regulations of Gauteng Public Transport Regulatory Entity of 2011, National Road Traffic Act 93 of 1996, Regulations in terms of the National Road Traffic Act, 1996 and all the by-laws relevant to the local authority within the applicant's area of operation.

2. A valid certificate of fitness (COF) must be submitted to the Gauteng Provincial Regulatory Entity on an annual basis, that is, one year from the date of issue.

3. The vehicle that was approved for the operations shall not be altered without the approval of the Gauteng Provincial Regulatory Entity.

4. The distinguishing mark issued with the operating licence must be displayed on the vehicle at all times in the manner prescribed.

5. This service is for the conveyance of groups of passengers on pre-arranged trips including special events with a chauffer driven vehicle.

6. A "special event" means a cultural, marriage, funerals, religious, sporting (supporters or participants), recreational event, or any entertainment, conference, exhibition or show, which is to occur or be held on a specific day or a number of specific consecutive days at a predetermined venue or venues.

7. The vehicle must be marked in the prescribed manner.

8. In the case of a long distance service the holder must keep in the vehicle a complete passenger list as prescribed, namely, name of passenger, contact person, contact number and address.

9. The authority and conditions contained herein may be reviewed at any time.

NOTE: THESE CONDITIONS MUST BE DISPLAYED WITHIN THE VEHICLE AT ALL TIMES.

1) AOGPGP0127503	2) ASIVHANGA TRANSPORT	3) STAND 686 TSHIKHUDINI VILLAGE, VENDA,	
9	2006/000401/23	VHEMBE, 0950	
not available	New OL	5) 1 x 60 (Seating)	
6)		Gazette Number: NMBTSHW112 (08 Jul 2019)	

7.1.) Proposed List of Routes

7.1.1.) Charter service

7.1.1.1. Pretoria (Origin), Pretoria (Destination) - GPBRCCHARTER02(1100HM1100HM00210425)THE CONVEYANCE OF : CHARTER TYPE SERVICES.

NATIONAL ROUTE CODE:

BOARD ROUTE CODE: GPBRCCHARTER02

DESTINATION: To points with a common destination within the boundaries of the Republic of South Africa and back to points within the province of Gauteng.

ORIGIN: From points situated within the Province of Gauteng.

DESCRIPTION: Trips must be between points situated within the Province of Gauteng to points with a common destination within the boundaries of the Republic of South Africa and transporting the same group back to the starting points within the Province of Gauteng.

TIME-TABLE: Pre-arranged trips.

SERVICE CONDITIONS IMPOSED BY GAUTENG PROVINCIAL REGULATORY ENTITY :

1. This operating license is subject to all relevant provisions of the National Land Transport Act 05 of 2009, the National Land Transport Regulations of 2009, the Regulations of Gauteng Public Transport Regulatory Entity of 2011, National Road Traffic Act 93 of 1996, Regulations in terms of the National Road Traffic Act, 1996 and all the by-laws relevant to the local authority within the applicant's area of operation.

2. A valid certificate of fitness (COF) must be submitted to the Gauteng Provincial Regulatory Entity on an annual basis, that is, one year from the date of issue.

3. The vehicle that was approved for the operations shall not be altered without the approval of the Gauteng Provincial Regulatory Entity.

4. The distinguishing mark issued with the operating licence must be displayed on the vehicle at all times in the manner prescribed.

5. This service is for the conveyance of groups of passengers on pre-arranged trips including special events with a chauffer driven vehicle.

6. A "special event" means a cultural, marriage, funerals, religious, sporting (supporters or participants), recreational event, or any entertainment, conference, exhibition or show, which is to occur or be held on a specific day or a number of specific consecutive days at a predetermined venue or venues.

7. The vehicle must be marked in the prescribed manner.

8. In the case of a long distance service the holder must keep in the vehicle a complete passenger list as prescribed,

namely, name of passenger, contact person, contact number and address.

9. The authority and conditions contained herein may be reviewed at any time.

NOTE: THESE CONDITIONS MUST BE DISPLAYED WITHIN THE VEHICLE AT ALL TIMES.

4) 400000040750					
3	4 2) ASIVHANGA TRANSPORT 2006/000401/23	VHEMBE, 0950			
 4) not available 6) 	New OL	5) 1 x 60 (Seating) Gazette Number:	NMBTSHW112 (08 Jul 2019)		
,					
7.1.) Proposed List (7.1.1.) Charter serv					
,	rigin), Pretoria (Destination) - GPBRCCHAR				
CHARTER	TYPE SERVICES. ROUTE CODE:	TERU2(TTUUHMITTUU	HINUUZ 10425)THE CONVETANCE OF .		
	OUTE CODE:GPBRCCHARTER02 ION: To points with a common destination w	ithin the boundaries (of the Republic of South Africa and back to		
	n the province of Gauteng.		of the Republic of South Amea and back to		
	om points situated within the Province of Ga ION: Trips must be between points situated		f Gauteng to points with a common		
	within the boundaries of the Republic of Sou				
	n the Province of Gauteng. .E: Pre-arranged trips.				
	CONDITIONS IMPOSED BY GAUTENG PRO	OVINCIAL REGULAT	FORY ENTITY :		
	rating license is subject to all relevant provis port Regulations of 2009, the Regulations of				
Road Traffi	c Act 93 of 1996, Regulations in terms of the	National Road Traff			
	thority within the applicant's area of operatio ertificate of fitness (COF) must be submitted		vincial Regulatory Entity on an annual basis.		
that is, one	year from the date of issue.	•			
3. The veh Regulatory	icle that was approved for the operations sha Entity.	all not be altered with	out the approval of the Gauteng Provincial		
	nguishing mark issued with the operating lice	ence must be display	ed on the vehicle at all times in the manner		
	ice is for the conveyance of groups of passe	engers on pre-arrange	ed trips including special events with a		
	ven vehicle. al event'' means a cultural, marriage, funeral	s religious sporting	(supporters or participants) recreational		
event, or ar	ny entertainment, conference, exhibition or sl	how, which is to occu	ir or be held on a specific day or a number of		
	secutive days at a predetermined venue or cle must be marked in the prescribed manne				
8. In the case	se of a long distance service the holder mus	t keep in the vehicle	a complete passenger list as prescribed,		
	me of passenger, contact person, contact nu ority and conditions contained herein may be				
	ESE CONDITIONS MUST BE DISPLAYED				
	4 2) ASIVHANGA TRANSPORT		HIKHUDINI VILLAGE, VENDA,		
4	2006/000401/23	VHEMBE, 0950			
4) not available	New OL	5) 1 x 60 (Seating)			
6)		Gazette Number:	NMBTSHW112 (08 Jul 2019)		
7.1.) Proposed List of Routes					
7.1.1.) Charter serv	ice				
CHARTER	igin), Pretoria (Destination) - GPBRCCHAR TYPE SERVICES. ROUTE CODE:	TER02(1100HM1100	HM00210425)THE CONVEYANCE OF :		
BOARD RC	OUTE CODE: GPBRCCHARTER02				
	ION: To points with a common destination w n the province of Gauteng.	ithin the boundaries of	of the Republic of South Africa and back to		
ORIGIN: Fr	om points situated within the Province of Ga				
	DESCRIPTION: Trips must be between points situated within the Province of Gauteng to points with a common destination within the boundaries of the Republic of South Africa and transporting the same group back to the starting				
points within	n the Province of Gauteng.		stang the same group back to the standing		
	.E: Pre-arranged trips. CONDITIONS IMPOSED BY GAUTENG PR				
	rating license is subject to all relevant provis				
	port Regulations of 2009, the Regulations of c Act 93 of 1996, Regulations in terms of the				
	thority within the applicant's area of operatio		and and an the by-laws relevant to		

2. A valid certificate of fitness (COF) must be submitted to the Gauteng Provincial Regulatory Entity on an annual basis, that is, one year from the date of issue.

3. The vehicle that was approved for the operations shall not be altered without the approval of the Gauteng Provincial Regulatory Entity.

4. The distinguishing mark issued with the operating licence must be displayed on the vehicle at all times in the manner prescribed.

5. This service is for the conveyance of groups of passengers on pre-arranged trips including special events with a chauffer driven vehicle.

6. A "special event" means a cultural, marriage, funerals, religious, sporting (supporters or participants), recreational event, or any entertainment, conference, exhibition or show, which is to occur or be held on a specific day or a number of specific consecutive days at a predetermined venue or venues.

7. The vehicle must be marked in the prescribed manner.

8. In the case of a long distance service the holder must keep in the vehicle a complete passenger list as prescribed,

namely, name of passenger, contact person, contact number and address.

9. The authority and conditions contained herein may be reviewed at any time. NOTE: THESE CONDITIONS MUST BE DISPLAYED WITHIN THE VEHICLE AT ALL TIMES.

1) AOGPGP0127504 2) ASIVHANGA TRANSPORT	3) STAND 686 TSHIKHUDINI VILLAGE, VENDA,
7 2006/000401/23	VHEMBE, 0950
4) not available New OL	5) 1 x 60 (Seating)
6)	Gazette Number: NMBTSHW112 (08 Jul 2019)

7.1.) Proposed List of Routes

7.1.1.) Charter service

7.1.1.1. Pretoria (Origin), Pretoria (Destination) - GPBRCCHARTER02(1100HM1100HM00210425)THE CONVEYANCE OF : CHARTER TYPE SERVICES.

NATIONAL ROUTE CODE:

BOARD ROUTE CODE: GPBRCCHARTER02

DESTINATION: To points with a common destination within the boundaries of the Republic of South Africa and back to points within the province of Gauteng.

ORIGIN: From points situated within the Province of Gauteng.

DESCRIPTION: Trips must be between points situated within the Province of Gauteng to points with a common destination within the boundaries of the Republic of South Africa and transporting the same group back to the starting points within the Province of Gauteng.

TIME-TABLE: Pre-arranged trips.

SERVICE CONDITIONS IMPOSED BY GAUTENG PROVINCIAL REGULATORY ENTITY :

1. This operating license is subject to all relevant provisions of the National Land Transport Act 05 of 2009, the National Land Transport Regulations of 2009, the Regulations of Gauteng Public Transport Regulatory Entity of 2011, National Road Traffic Act 93 of 1996, Regulations in terms of the National Road Traffic Act, 1996 and all the by-laws relevant to the local authority within the applicant's area of operation.

2. A valid certificate of fitness (COF) must be submitted to the Gauteng Provincial Regulatory Entity on an annual basis, that is, one year from the date of issue.

3. The vehicle that was approved for the operations shall not be altered without the approval of the Gauteng Provincial Regulatory Entity.

4. The distinguishing mark issued with the operating licence must be displayed on the vehicle at all times in the manner prescribed.

5. This service is for the conveyance of groups of passengers on pre-arranged trips including special events with a chauffer driven vehicle.

6. A "special event" means a cultural, marriage, funerals, religious, sporting (supporters or participants), recreational event, or any entertainment, conference, exhibition or show, which is to occur or be held on a specific day or a number of specific consecutive days at a predetermined venue or venues.

7. The vehicle must be marked in the prescribed manner.

8. In the case of a long distance service the holder must keep in the vehicle a complete passenger list as prescribed, namely, name of passenger, contact person, contact number and address.

9. The authority and conditions contained herein may be reviewed at any time.

NOTE: THESÉ CONDITIONS MUST BE DISPLAYÉD WITHIN THE VÉHICLE AT ALL TIMES.

1) AOGPGP0127505	2) ASIVHANGA TRANSPORT	3) STAND 686 TSI	HIKHUDINI VILLAGE, VENDA,
5	2006/000401/23	VHEMBE, 0950	
4) not available	New OL	5) 1 x 60 (Seating)	
6)		Gazette Number:	NMBTSHW112 (08 Jul 2019)

7.1.) Proposed List of Routes

7.1.1.) Charter service

7.1.1.1. Pretoria (Origin), Pretoria (Destination) - GPBRCCHARTER02(1100HM1100HM00210425)THE CONVEYANCE OF : CHARTER TYPE SERVICES.

NATIONAL ROUTE CODE:

BOARD ROUTE CODE: GPBRCCHARTER02

DESTINATION: To points with a common destination within the boundaries of the Republic of South Africa and back to points within the province of Gauteng.

ORIGIN: From points situated within the Province of Gauteng.

DESCRIPTION: Trips must be between points situated within the Province of Gauteng to points with a common destination within the boundaries of the Republic of South Africa and transporting the same group back to the starting points within the Province of Gauteng.

TIME-TABLE: Pre-arranged trips.

SERVICE CONDITIONS IMPOSED BY GAUTENG PROVINCIAL REGULATORY ENTITY :

1. This operating license is subject to all relevant provisions of the National Land Transport Act 05 of 2009, the National Land Transport Regulations of 2009, the Regulations of Gauteng Public Transport Regulatory Entity of 2011, National Road Traffic Act 93 of 1996, Regulations in terms of the National Road Traffic Act, 1996 and all the by-laws relevant to the local authority within the applicant's area of operation.

2. A valid certificate of fitness (COF) must be submitted to the Gauteng Provincial Regulatory Entity on an annual basis, that is, one year from the date of issue.

3. The vehicle that was approved for the operations shall not be altered without the approval of the Gauteng Provincial Regulatory Entity.

4. The distinguishing mark issued with the operating licence must be displayed on the vehicle at all times in the manner prescribed.

5. This service is for the conveyance of groups of passengers on pre-arranged trips including special events with a chauffer driven vehicle.

6. A "special event" means a cultural, marriage, funerals, religious, sporting (supporters or participants), recreational event, or any entertainment, conference, exhibition or show, which is to occur or be held on a specific day or a number of specific consecutive days at a predetermined venue or venues.

7. The vehicle must be marked in the prescribed manner.

8. In the case of a long distance service the holder must keep in the vehicle a complete passenger list as prescribed, namely, name of passenger, contact person, contact number and address.

9. The authority and conditions contained herein may be reviewed at any time.

NOTE: THESE CONDITIONS MUST BE DISPLAYED WITHIN THE VEHICLE AT ALL TIMES.

1) AOGPGP0127505 2) ASIVHANGA TRANSPORT	3) STAND 686 TSHIKHUDINI VILLAGE, VENDA,
7 2006/000401/23	VHEMBE, 0950
4) not available New OL	5) 1 x 64 (Seating)
6)	Gazette Number: NMBTSHW112 (08 Jul 2019)

7.1.) Proposed List of Routes

7.1.1.) Charter service

7.1.1.1. Pretoria (Origin), Pretoria (Destination) - GPBRCCHARTER02(1100HM1100HM00210425)THE CONVEYANCE OF : CHARTER TYPE SERVICES.

NATIONAL ROUTE CODE:

BOARD ROUTE CODE:GPBRCCHARTER02

DESTINATION: To points with a common destination within the boundaries of the Republic of South Africa and back to points within the province of Gauteng.

ORIGIN: From points situated within the Province of Gauteng.

DESCRIPTION: Trips must be between points situated within the Province of Gauteng to points with a common destination within the boundaries of the Republic of South Africa and transporting the same group back to the starting points within the Province of Gauteng.

TIME-TABLE: Pre-arranged trips.

SERVICE CONDITIONS IMPOSED BY GAUTENG PROVINCIAL REGULATORY ENTITY :

1. This operating license is subject to all relevant provisions of the National Land Transport Act 05 of 2009, the National Land Transport Regulations of 2009, the Regulations of Gauteng Public Transport Regulatory Entity of 2011, National Road Traffic Act 93 of 1996, Regulations in terms of the National Road Traffic Act, 1996 and all the by-laws relevant to the local authority within the applicant's area of operation.

2. A valid certificate of fitness (COF) must be submitted to the Gauteng Provincial Regulatory Entity on an annual basis, that is, one year from the date of issue.

3. The vehicle that was approved for the operations shall not be altered without the approval of the Gauteng Provincial Regulatory Entity.

4. The distinguishing mark issued with the operating licence must be displayed on the vehicle at all times in the manner prescribed.

5. This service is for the conveyance of groups of passengers on pre-arranged trips including special events with a chauffer driven vehicle.

6. A "special event" means a cultural, marriage, funerals, religious, sporting (supporters or participants), recreational event, or any entertainment, conference, exhibition or show, which is to occur or be held on a specific day or a number of specific consecutive days at a predetermined venue or venues.

- 7. The vehicle must be marked in the prescribed manner.8. In the case of a long distance service the holder must keep in the vehicle a complete passenger list as prescribed,
- namely, name of passenger, contact person, contact number and address.
- 9. The authority and conditions contained herein may be reviewed at any time. NOTE: THESE CONDITIONS MUST BE DISPLAYED WITHIN THE VEHICLE AT ALL TIMES.

1) AOGPGP0127505 2) ASIVHANGA TRANSPORT 8 2006/000401/23	3) STAND 686 TSHIKHUDINI VILLAGE, VENDA, VHEMBE, 0950
4) not available New OL	5) 1 x 60 (Seating)
6)	Gazette Number: NMBTSHW112 (08 Jul 2019)
7.1.) Proposed List of Routes	
7.1.1.) Charter service	
 points within the province of Gauteng. ORIGIN: From points situated within the Province of Gau DESCRIPTION: Trips must be between points situated v destination within the boundaries of the Republic of Sou points within the Province of Gauteng. TIME-TABLE: Pre-arranged trips. SERVICE CONDITIONS IMPOSED BY GAUTENG PRO 1. This operating license is subject to all relevant provisi Land Transport Regulations of 2009, the Regulations of Road Traffic Act 93 of 1996, Regulations in terms of the the local authority within the applicant's area of operation 2. A valid certificate of fitness (COF) must be submitted that is, one year from the date of issue. 3. The vehicle that was approved for the operating lice prescribed. 5. This service is for the conveyance of groups of passe chauffer driven vehicle. 6. A "special event" means a cultural, marriage, funerals event, or any entertainment, conference, exhibition or sh specific consecutive days at a predetermined venue or v 7. The vehicle must be marked in the prescribed manne 8. In the case of a long distance service the holder must namely, name of passenger, contact person, contact nuu 9. The authority and conditions contained herein may be NOTE: THESE CONDITIONS MUST BE DISPLAYED v 	thin the boundaries of the Republic of South Africa and back to uteng. within the Province of Gauteng to points with a common th Africa and transporting the same group back to the starting DVINCIAL REGULATORY ENTITY : ons of the National Land Transport Act 05 of 2009, the National Gauteng Public Transport Regulatory Entity of 2011, National National Road Traffic Act, 1996 and all the by-laws relevant to n. to the Gauteng Provincial Regulatory Entity on an annual basis, all not be altered without the approval of the Gauteng Provincial ence must be displayed on the vehicle at all times in the manner ngers on pre-arranged trips including special events with a s, religious, sporting (supporters or participants), recreational how, which is to occur or be held on a specific day or a number of renues. r. keep in the vehicle a complete passenger list as prescribed, mber and address. e reviewed at any time. WITHIN THE VEHICLE AT ALL TIMES.
1) AOGPGP0127505 2) ASIVHANGA TRANSPORT 9 2006/000401/23	 STAND 686 TSHIKHUDINI VILLAGE, VENDA, VHEMBE, 0950
4) not available New OL	5) 1 x 60 (Seating)
6)	Gazette Number: NMBTSHW112 (08 Jul 2019)
7.1.) Proposed List of Routes	
7.1.1.) Charter service	
points within the province of Gauteng. ORIGIN: From points situated within the Province of Gau DESCRIPTION: Trips must be between points situated v	thin the boundaries of the Republic of South Africa and back to uteng.

SERVICE CONDITIONS IMPOSED BY GAUTENG PROVINCIAL REGULATORY ENTITY :

1. This operating license is subject to all relevant provisions of the National Land Transport Act 05 of 2009, the National Land Transport Regulations of 2009, the Regulations of Gauteng Public Transport Regulatory Entity of 2011, National Road Traffic Act 93 of 1996, Regulations in terms of the National Road Traffic Act, 1996 and all the by-laws relevant to the local authority within the applicant's area of operation.

2. A valid certificate of fitness (COF) must be submitted to the Gauteng Provincial Regulatory Entity on an annual basis, that is, one year from the date of issue.

3. The vehicle that was approved for the operations shall not be altered without the approval of the Gauteng Provincial Regulatory Entity.

4. The distinguishing mark issued with the operating licence must be displayed on the vehicle at all times in the manner prescribed.

5. This service is for the conveyance of groups of passengers on pre-arranged trips including special events with a chauffer driven vehicle.

6. A "special event" means a cultural, marriage, funerals, religious, sporting (supporters or participants), recreational event, or any entertainment, conference, exhibition or show, which is to occur or be held on a specific day or a number of specific consecutive days at a predetermined venue or venues.

7. The vehicle must be marked in the prescribed manner.

8. In the case of a long distance service the holder must keep in the vehicle a complete passenger list as prescribed, namely, name of passenger, contact person, contact number and address.

9. The authority and conditions contained herein may be reviewed at any time.

NOTE: THESE CONDITIONS MUST BE DISPLAYED WITHIN THE VEHICLE AT ALL TIMES.

1) AOGPGP01275	06 2) SARAH RAMASELELA BONOKO	3) 107 ISRAEL PHARASI AVENUE, MAMELODI X18,
0	7703220382081	TSHWANE, 0122
not available	New OL	5) 1 x 21 (Seating)
6)		Gazette Number: NMBTSHW112 (08 Jul 2019)

7.1.) Proposed List of Routes

7.1.1.) Charter service

7.1.1.1. Pretoria (Origin), Pretoria (Destination) - GPBRCCHARTER02(1100HM1100HM00210425)THE CONVEYANCE OF : CHARTER TYPE SERVICES.

NATIONAL ROUTE CODE:

BOARD ROUTE CODE: GPBRCCHARTER02

DESTINATION: To points with a common destination within the boundaries of the Republic of South Africa and back to points within the province of Gauteng.

ORIGIN: From points situated within the Province of Gauteng.

DESCRIPTION: Trips must be between points situated within the Province of Gauteng to points with a common destination within the boundaries of the Republic of South Africa and transporting the same group back to the starting points within the Province of Gauteng.

TIME-TABLE: Pre-arranged trips.

SERVICE CONDITIONS IMPOSED BY GAUTENG PROVINCIAL REGULATORY ENTITY :

1. This operating license is subject to all relevant provisions of the National Land Transport Act 05 of 2009, the National Land Transport Regulations of 2009, the Regulations of Gauteng Public Transport Regulatory Entity of 2011, National Road Traffic Act 93 of 1996, Regulations in terms of the National Road Traffic Act, 1996 and all the by-laws relevant to the local authority within the applicant's area of operation.

2. A valid certificate of fitness (COF) must be submitted to the Gauteng Provincial Regulatory Entity on an annual basis, that is, one year from the date of issue.

3. The vehicle that was approved for the operations shall not be altered without the approval of the Gauteng Provincial Regulatory Entity.

4. The distinguishing mark issued with the operating licence must be displayed on the vehicle at all times in the manner prescribed.

5. This service is for the conveyance of groups of passengers on pre-arranged trips including special events with a chauffer driven vehicle.

6. A "special event" means a cultural, marriage, funerals, religious, sporting (supporters or participants), recreational event, or any entertainment, conference, exhibition or show, which is to occur or be held on a specific day or a number of specific consecutive days at a predetermined venue or venues.

7. The vehicle must be marked in the prescribed manner.

8. In the case of a long distance service the holder must keep in the vehicle a complete passenger list as prescribed, namely, name of passenger, contact person, contact number and address.

9. The authority and conditions contained herein may be reviewed at any time.

NOTE: THESE CONDITIONS MUST BE DISPLAYED WITHIN THE VEHICLE AT ALL TIMES.

1) AOGPGP0127506 2) ASIVHANGA TRANSPORT 2006/000401/23 New OL


4) not available

3) STAND 686 TSHIKHUDINI VILLAGE, VENDA, **VHEMBE**, 0950

5) 1 x 60 (Seating)

CONTINUES ON PAGE 770 - PART 7

This gazette is also available free online at www.gpwonline.co.za



6)

Gazette Number: NMBTSHW112 (08 Jul 2019)

7.1.) Proposed List of Routes

7.1.1.) Charter service

7.1.1.1. Pretoria (Origin), Pretoria (Destination) - GPBRCCHARTER02(1100HM1100HM00210425)THE CONVEYANCE OF : CHARTER TYPE SERVICES.

NATIONAL ROUTE CODE:

BOARD ROUTE CODE: GPBRCCHARTER02

DESTINATION: To points with a common destination within the boundaries of the Republic of South Africa and back to points within the province of Gauteng.

ORIGIN: From points situated within the Province of Gauteng.

DESCRIPTION: Trips must be between points situated within the Province of Gauteng to points with a common destination within the boundaries of the Republic of South Africa and transporting the same group back to the starting points within the Province of Gauteng.

TIME-TABLE: Pre-arranged trips.

SERVICE CONDITIONS IMPOSED BY GAUTENG PROVINCIAL REGULATORY ENTITY :

1. This operating license is subject to all relevant provisions of the National Land Transport Act 05 of 2009, the National Land Transport Regulations of 2009, the Regulations of Gauteng Public Transport Regulatory Entity of 2011, National Road Traffic Act 93 of 1996, Regulations in terms of the National Road Traffic Act, 1996 and all the by-laws relevant to the local authority within the applicant's area of operation.

2. A valid certificate of fitness (COF) must be submitted to the Gauteng Provincial Regulatory Entity on an annual basis, that is, one year from the date of issue.

3. The vehicle that was approved for the operations shall not be altered without the approval of the Gauteng Provincial Regulatory Entity.

4. The distinguishing mark issued with the operating licence must be displayed on the vehicle at all times in the manner prescribed.

5. This service is for the conveyance of groups of passengers on pre-arranged trips including special events with a chauffer driven vehicle.

6. A "special event" means a cultural, marriage, funerals, religious, sporting (supporters or participants), recreational event, or any entertainment, conference, exhibition or show, which is to occur or be held on a specific day or a number of specific consecutive days at a predetermined venue or venues.

7. The vehicle must be marked in the prescribed manner.

8. In the case of a long distance service the holder must keep in the vehicle a complete passenger list as prescribed, namely, name of passenger, contact person, contact number and address.

9. The authority and conditions contained herein may be reviewed at any time.

NOTE: THESE CONDITIONS MUST BE DISPLAYED WITHIN THE VEHICLE AT ALL TIMES.

1) AOGPGP0127512 2) REMEDIATION AND ENVIRONMENTAL3) 902 ND AVENUE SALVOKOP, PRETORIA, 6 6 MONITORING (PTY) LTD 2015/202502/07 TSHWANE, 0002 4) not available New OL 5) 1 x 22 (Seating)

6)

Gazette Number: NMBTSHW112 (08 Jul 2019)

7.1.) Proposed List of Routes

7.1.1.) Charter service

7.1.1.1. Pretoria (Origin), Pretoria (Destination) - GPBRCCHARTER02(1100HM1100HM00210425)THE CONVEYANCE OF : CHARTER TYPE SERVICES.

NATIONAL ROUTE CODE:

BOARD ROUTE CODE:GPBRCCHARTER02

DESTINATION: To points with a common destination within the boundaries of the Republic of South Africa and back to points within the province of Gauteng.

ORIGIN: From points situated within the Province of Gauteng.

DESCRIPTION: Trips must be between points situated within the Province of Gauteng to points with a common destination within the boundaries of the Republic of South Africa and transporting the same group back to the starting points within the Province of Gauteng.

TIME-TABLE: Pre-arranged trips.

SERVICE CONDITIONS IMPOSED BY GAUTENG PROVINCIAL REGULATORY ENTITY :

1. This operating license is subject to all relevant provisions of the National Land Transport Act 05 of 2009, the National Land Transport Regulations of 2009, the Regulations of Gauteng Public Transport Regulatory Entity of 2011, National Road Traffic Act 93 of 1996, Regulations in terms of the National Road Traffic Act, 1996 and all the by-laws relevant to the local authority within the applicant's area of operation.

2. A valid certificate of fitness (COF) must be submitted to the Gauteng Provincial Regulatory Entity on an annual basis, that is, one year from the date of issue.

3. The vehicle that was approved for the operations shall not be altered without the approval of the Gauteng Provincial Regulatory Entity.

4. The distinguishing mark issued with the operating licence must be displayed on the vehicle at all times in the manner prescribed.

5. This service is for the conveyance of groups of passengers on pre-arranged trips including special events with a chauffer driven vehicle.

6. A "special event" means a cultural, marriage, funerals, religious, sporting (supporters or participants), recreational event, or any entertainment, conference, exhibition or show, which is to occur or be held on a specific day or a number of specific consecutive days at a predetermined venue or venues.

7. The vehicle must be marked in the prescribed manner.

8. In the case of a long distance service the holder must keep in the vehicle a complete passenger list as prescribed, namely, name of passenger, contact person, contact number and address.

9. The authority and conditions contained herein may be reviewed at any time.

NOTE: THESE CONDITIONS MUST BE DISPLAYED WITHIN THE VEHICLE AT ALL TIMES.

1) AOGPGP0127539 2	2) ASIVHANGA TRANSPORT 2006/000401/23	 STAND 686 TSHIKHUDINI VILLAGE, VENDA, VHEMBE, 0950
 not available 	New OL	5) 1 x 60 (Seating)
6)		Gazette Number: NMBTSHW112 (08 Jul 2019)
7.1.) Proposed List of	f Routes	
7.1.1.) Charter servio	ce	
CHARTER T NATIONAL F BOARD ROU DESTINATIO points within ORIGIN: Fro DESCRIPTIO destination v points within TIME-TABLE SERVICE CO 1. This opera Land Transp Road Traffic the local auti 2. A valid ce that is, one y 3. The vehic Regulatory E 4. The distin prescribed. 5. This servic chauffer driv 6. A "special event, or any specific cons 7. The vehic 8. In the cas namely, nam 9. The autho NOTE: THE	YPE SERVICES. ROUTE CODE: JTE CODE:GPBRCCHARTER02 DN: To points with a common destination the province of Gauteng. m points situated within the Province of DN: Trips must be between points situated within the boundaries of the Republic of the Province of Gauteng. E: Pre-arranged trips. DNDITIONS IMPOSED BY GAUTENG ating license is subject to all relevant pro- ort Regulations of 2009, the Regulation Act 93 of 1996, Regulations in terms of nority within the applicant's area of oper erificate of fitness (COF) must be subm rear from the date of issue. de that was approved for the operations entity. guishing mark issued with the operating ce is for the conveyance of groups of pa- en vehicle. event'' means a cultural, marriage, fun v entertainment, conference, exhibition secutive days at a predetermined venue e must be marked in the prescribed ma- e of a long distance service the holder r is of a long distance service the holder r	ted within the Province of Gauteng to points with a common South Africa and transporting the same group back to the starting PROVINCIAL REGULATORY ENTITY : ovisions of the National Land Transport Act 05 of 2009, the National s of Gauteng Public Transport Regulatory Entity of 2011, National the National Road Traffic Act, 1996 and all the by-laws relevant to ration. Itted to the Gauteng Provincial Regulatory Entity on an annual basis, s shall not be altered without the approval of the Gauteng Provincial licence must be displayed on the vehicle at all times in the manner assengers on pre-arranged trips including special events with a erals, religious, sporting (supporters or participants), recreational or venues. Inner. nust keep in the vehicle a complete passenger list as prescribed, t number and address.
3 4) not available	2006/000401/23 New OL	VHEMBE, 0950 5) 1 x 60 (Seating)
6)		Gazette Number: NMBTSHW112 (08 Jul 2019)
7.1.) Proposed List o 7.1.1.) Charter servic		
CHARTER T NATIONAL F BOARD ROU DESTINATIO	YPE SERVICES. ROUTE CODE: JTE CODE:GPBRCCHARTER02	ARTER02(1100HM1100HM00210425)THE CONVEYANCE OF : n within the boundaries of the Republic of South Africa and back to

ORIGIN: From points situated within the Province of Gauteng.

DESCRIPTION: Trips must be between points situated within the Province of Gauteng to points with a common destination within the boundaries of the Republic of South Africa and transporting the same group back to the starting points within the Province of Gauteng.

TIME-TABLE: Pre-arranged trips.

SERVICE CONDITIONS IMPOSED BY GAUTENG PROVINCIAL REGULATORY ENTITY :

1. This operating license is subject to all relevant provisions of the National Land Transport Act 05 of 2009, the National Land Transport Regulations of 2009, the Regulations of Gauteng Public Transport Regulatory Entity of 2011, National Road Traffic Act 93 of 1996, Regulations in terms of the National Road Traffic Act, 1996 and all the by-laws relevant to the local authority within the applicant's area of operation.

2. A valid certificate of fitness (COF) must be submitted to the Gauteng Provincial Regulatory Entity on an annual basis, that is, one year from the date of issue.

3. The vehicle that was approved for the operations shall not be altered without the approval of the Gauteng Provincial Regulatory Entity.

4. The distinguishing mark issued with the operating licence must be displayed on the vehicle at all times in the manner prescribed.

5. This service is for the conveyance of groups of passengers on pre-arranged trips including special events with a chauffer driven vehicle.

6. A "special event" means a cultural, marriage, funerals, religious, sporting (supporters or participants), recreational event, or any entertainment, conference, exhibition or show, which is to occur or be held on a specific day or a number of specific consecutive days at a predetermined venue or venues.

VHEMBE, 0950

5) 1 x 64 (Seating)

3) STAND 686 TSHIKHUDINI VILLAGE, VENDA,

Gazette Number: NMBTSHW112 (08 Jul 2019)

7. The vehicle must be marked in the prescribed manner.

8. In the case of a long distance service the holder must keep in the vehicle a complete passenger list as prescribed, namely, name of passenger, contact person, contact number and address.

9. The authority and conditions contained herein may be reviewed at any time.

NOTE: THESE CONDITIONS MUST BE DISPLAYED WITHIN THE VEHICLE AT ALL TIMES.

1) AOGPGP0127539 2) ASIVHANGA TRANSPORT 4 2006/000401/23

4) not available New OL

6)

7.1.) Proposed List of Routes

7.1.1.) Charter service

7.1.1.1. Pretoria (Origin), Pretoria (Destination) - GPBRCCHARTER02(1100HM1100HM00210425)THE CONVEYANCE OF : CHARTER TYPE SERVICES.

NATIONAL ROUTE CODE:

BOARD ROUTE CODE: GPBRCCHARTER02

DESTINATION: To points with a common destination within the boundaries of the Republic of South Africa and back to points within the province of Gauteng.

ORIGIN: From points situated within the Province of Gauteng.

DESCRIPTION: Trips must be between points situated within the Province of Gauteng to points with a common destination within the boundaries of the Republic of South Africa and transporting the same group back to the starting points within the Province of Gauteng.

TIME-TABLE: Pre-arranged trips.

SERVICE CONDITIONS IMPOSED BY GAUTENG PROVINCIAL REGULATORY ENTITY :

1. This operating license is subject to all relevant provisions of the National Land Transport Act 05 of 2009, the National Land Transport Regulations of 2009, the Regulations of Gauteng Public Transport Regulatory Entity of 2011, National Road Traffic Act 93 of 1996, Regulations in terms of the National Road Traffic Act, 1996 and all the by-laws relevant to the local authority within the applicant's area of operation.

2. A valid certificate of fitness (COF) must be submitted to the Gauteng Provincial Regulatory Entity on an annual basis, that is, one year from the date of issue.

3. The vehicle that was approved for the operations shall not be altered without the approval of the Gauteng Provincial Regulatory Entity.

4. The distinguishing mark issued with the operating licence must be displayed on the vehicle at all times in the manner prescribed.

5. This service is for the conveyance of groups of passengers on pre-arranged trips including special events with a chauffer driven vehicle.

6. A "special event" means a cultural, marriage, funerals, religious, sporting (supporters or participants), recreational event, or any entertainment, conference, exhibition or show, which is to occur or be held on a specific day or a number of specific consecutive days at a predetermined venue or venues.

7. The vehicle must be marked in the prescribed manner.

8. In the case of a long distance service the holder must keep in the vehicle a complete passenger list as prescribed, namely, name of passenger, contact person, contact number and address.

9. The authority and conditions contained herein may be reviewed at any time.

NOTE: THESE CONDITIONS MUST BE DISPLAYED WITHIN THE VEHICLE AT ALL TIMES.

1) AOGPGP01275 5	39 2) ASIVHANGA TRANSPORT 2006/000401/23	 STAND 686 TSHIKHUDINI VILLAGE, VENDA, VHEMBE, 0950
4) not available	New OL	5) 1 x 60 (Seating)
6)		Gazette Number: NMBTSHW112 (08 Jul 2019)
7.1.) Proposed Lis 7.1.1.) Charter se		
 7.1.1.1. Pretoria (CHARTEL NATIONA BOARD F DESTINA points witi ORIGIN: I DESCRIF destinatio points witi TIME-TAE SERVICE 1. This op Land Trar Road Trai the local a 2. A valid that is, on 3. The ve Regulator 4. The dis prescribed 5. This se chauffer of event, or specific of 7. The vel 8. In the of namely, n 9. The au 	Origin), Pretoria (Destination) - GPBRCC R TYPE SERVICES. L ROUTE CODE: ROUTE CODE:GPBRCCHARTER02 TION: To points with a common destinat hin the province of Gauteng. From points situated within the Province PTION: Trips must be between points situ n within the boundaries of the Republic of hin the Province of Gauteng. 3LE: Pre-arranged trips. CONDITIONS IMPOSED BY GAUTENO rerating license is subject to all relevant p haport Regulations of 2009, the Regulation fic Act 93 of 1996, Regulations in terms authority within the applicant's area of op I certificate of fitness (COF) must be sub- te year from the date of issue. Thicle that was approved for the operation y Entity. tinguishing mark issued with the operation gent is for the conveyance of groups of liriven vehicle. cial event" means a cultural, marriage, fu any entertainment, conference, exhibition onsecutive days at a predetermined venu- hicle must be marked in the prescribed n case of a long distance service the holded ame of passenger, contact person, conta thority and conditions contained herein n	ated within the Province of Gauteng to points with a common f South Africa and transporting the same group back to the starting B PROVINCIAL REGULATORY ENTITY : rovisions of the National Land Transport Act 05 of 2009, the National ns of Gauteng Public Transport Regulatory Entity of 2011, National of the National Road Traffic Act, 1996 and all the by-laws relevant to eration. nitted to the Gauteng Provincial Regulatory Entity on an annual basis, as shall not be altered without the approval of the Gauteng Provincial g licence must be displayed on the vehicle at all times in the manner passengers on pre-arranged trips including special events with a nerals, religious, sporting (supporters or participants), recreational or show, which is to occur or be held on a specific day or a number of e or venues. anner. must keep in the vehicle a complete passenger list as prescribed, ict number and address.
1) AOGPGP01275 7	39 2) ASIVHANGA TRANSPORT 2006/000401/23	 STAND 686 TSHIKHUDINI VILLAGE, VENDA, VHEMBE, 0950
4) not available	New OL	5) 1 x 60 (Seating)
6)		Gazette Number: NMBTSHW112 (08 Jul 2019)
7.1.) Proposed Lis 7.1.1.) Charter se		
7.1.1.1. Pretoria (CHARTEI NATIONA BOARD F DESTINA points witi ORIGIN: I DESCRIF destinatio points witi TIME-TAE	Origin), Pretoria (Destination) - GPBRCC R TYPE SERVICES. L ROUTE CODE: ROUTE CODE:GPBRCCHARTER02 TION: To points with a common destinat hin the province of Gauteng. From points situated within the Province PTION: Trips must be between points situ	ated within the Province of Gauteng to points with a common f South Africa and transporting the same group back to the starting

that is, one year from the date of issue.

3. The vehicle that was approved for the operations shall not be altered without the approval of the Gauteng Provincial Regulatory Entity.

4. The distinguishing mark issued with the operating licence must be displayed on the vehicle at all times in the manner prescribed.

5. This service is for the conveyance of groups of passengers on pre-arranged trips including special events with a chauffer driven vehicle.

6. A "special event" means a cultural, marriage, funerals, religious, sporting (supporters or participants), recreational event, or any entertainment, conference, exhibition or show, which is to occur or be held on a specific day or a number of specific consecutive days at a predetermined venue or venues.

7. The vehicle must be marked in the prescribed manner.

8. In the case of a long distance service the holder must keep in the vehicle a complete passenger list as prescribed, namely, name of passenger, contact person, contact number and address.

The authority and conditions contained herein may be reviewed at any time.

NOTE: THESE CONDITIONS MUST BE DISPLAYED WITHIN THE VEHICLE AT ALL TIMES.

 AOGPGP0127539 2) ASIVHANGA TRANSPORT 8 2006/000401/23 3) STAND 686 TSHIKHUDINI VILLAGE, VENDA, VHEMBE, 0950 AND 686 CSHIKHUDINI VILLAGE, VENDA, VHEMBE, 0950 STAND 686 TSHIKHUDINI VILLAGE, VENDA, VHEMBE, 0950 TAID 606 CSeating) Gazette Number: NMBTSHW112 (08 Jul 2019) F.1.1) Charter service T.1.1.1. Pretoria (Origin), Pretoria (Destination) - GPBRCCHARTER02(1100HM1100HM00210425)THE CONVEYANCE of CHARTER TYPE SERVICES. NATIONAL ROUTE CODE: BOARD ROUTE CODE: BOARD ROUTE CODE: CPBRCCHARTER02 DESTINATION: To points with a common destination within the boundaries of the Republic of South Africa and bo points within the province of Gauteng. ORIGIN: From points situated within the Province of Gauteng to points with a common destination within the province of Gauteng. DESCRIPTION: Trips must be between points situated within the Province of Gauteng to points with a common destination within the Province of Gauteng. TIME-TABLE: Pre-arranged trips. SERVICE CONDITIONS IMPOSED BY GAUTENG PROVINCIAL REGULATORY ENTITY : 1. This operating license is subject to all relevant provisions of the National Land Transport Act 05 of 2009, the Ni Land Transport Regulations of 2009, the Regulations of Gauteng Public Transport Regulatory Entity of 2011, Nat Road Traffic Act 39 of 1996, Regulations in terms of the National Raad Traffic Act, 1996 and all the by-laws relev the local authority within the applicant's area of operation. A valid certificate of fineses (COF) must be submitted to the Gauteng Provincial Regulatory Entity on an annua that is, one year from the date of issue. This service is for the conveyance of groups of passengers on pre-arranged trips including special events with chauffer driven vehicle. A "special event" means a cultural, marriage, funerals, religious, sporting (supporters or participants), recreatid event, or any entertainment, conference, exhibition or sho	
 7.1.1.) Charter service 7.1.1.1. Pretoria (Origin), Pretoria (Destination) - GPBRCCHARTER02(1100HM1100HM00210425)THE CONVEYANCE 4 CHARTER TYPE SERVICES. NATIONAL ROUTE CODE: BOARD ROUTE CODE:GPBRCCHARTER02 DESTINATION: To points with a common destination within the boundaries of the Republic of South Africa and be points within the province of Gauteng. ORIGIN: From points situated within the Province of Gauteng. DESCRIPTION: Trips must be between points situated within the Province of Gauteng to points with a common destination within the boundaries of the Republic of South Africa and transporting the same group back to the sta points within the Province of Gauteng. TIME-TABLE: Pre-arranged trips. SERVICE CONDITIONS IMPOSED BY GAUTENG PROVINCIAL REGULATORY ENTITY : 1. This operating license is subject to all relevant provisions of the National Land Transport Act 05 of 2009, the Na Land Transport Regulations of 2009, the Regulations of Gauteng Public Transport Regulatory Entity of 2011, Nat Road Traffic Act 93 of 1996, Regulations in terms of the National Road Traffic Act, 1996 and all the by-laws releve the local authority within the applicant's area of operation. 2. A valid certificate of fitness (COF) must be submitted to the Gauteng Provincial Regulatory Entity on an annua that is, one year from the date of issue. 3. The vehicle that was approved for the operating licence must be displayed on the vehicle at all times in the m prescribed. 5. This service is for the conveyance of groups of passengers on pre-arranged trips including special events with chauffer driven vehicle. 6. A "special event" means a cultural, marriage, funerals, religious, sporting (supporters or participants), recreatic event, or any entertainment, conference, exhibition or show, which is to occur or be held on a specific day or a nu specific consecutive days at a predetermined venue or venues. 7. The vehicle must be marked in the prescribed manner. <li< td=""><td></td></li<>	
 CHARTÉR TYPE SERVICES. NATIONAL ROUTE CODE: BOARD ROUTE CODE: GPBRCCHARTER02 DESTINATION: To points with a common destination within the boundaries of the Republic of South Africa and be points within the province of Gauteng. ORIGIN: From points situated within the Province of Gauteng. DESCRIPTION: Trips must be between points situated within the Province of Gauteng to points with a common destination within the boundaries of the Republic of South Africa and transporting the same group back to the stat points within the boundaries of the Republic of South Africa and transporting the same group back to the stat points within the Province of Gauteng. TIME-TABLE: Pre-arranged trips. SERVICE CONDITIONS IMPOSED BY GAUTENG PROVINCIAL REGULATORY ENTITY : This operating license is subject to all relevant provisions of the National Land Transport Act 05 of 2009, the Nat Land Transport Regulations of 2009, the Regulations of Gauteng Public Transport Regulatory Entity of 2011, Nat Road Traffic Act 93 of 1996, Regulations in terms of the National Road Traffic Act, 1996 and all the by-laws releventhe local authority within the applicant's area of operation. A valid certificate of fitness (COF) must be submitted to the Gauteng Provincial Regulatory Entity on an annua that is, one year from the date of issue. The vehicle that was approved for the operating licence must be displayed on the vehicle at all times in the rescribed. This service is for the conveyance of groups of passengers on pre-arranged trips including special events with chauffer driven vehicle. A "special event" means a cultural, marriage, funerals, religious, sporting (supporters or participants), recreatic event, or any entertainment, conference, exhibition or show, which is to occur or be held on a specific day or an specific consecutive days at a predetermined venue or venues. The vehicle must be marked in the prescribed manner.<td></td>	
NOTE. THESE CONDITIONS WOST BE DISPERTED WITHIN THE VEHICLE AT ALL TIMES.	ack to rting ational ional ant to I basis, vincial nanner a nal mber of
1) AOGPGP0127539 2) PORTIA FIKILE NGOMANE 3) STAND 4025, ZITHOBENI, TSHWANE, 1024 9 8409291468085	
4) not availableNew OL5) 1 x 8 (Seating)6)Gazette Number:NMBTSHW112 (08 Jul 2019)	
7.1.) Proposed List of Routes	

7.1.1.) Charter service

7.1.1.1. Pretoria (Origin), Pretoria (Destination) - GPBRCCHARTER02(1100HM1100HM00210425)THE CONVEYANCE OF :

CHARTER TYPE SERVICES.

NATIONAL ROUTE CODE: BOARD ROUTE CODE: GPBRCCHARTER02

DESTINATION: To points with a common destination within the boundaries of the Republic of South Africa and back to points within the province of Gauteng.

ORIGIN: From points situated within the Province of Gauteng.

DESCRIPTION: Trips must be between points situated within the Province of Gauteng to points with a common destination within the boundaries of the Republic of South Africa and transporting the same group back to the starting points within the Province of Gauteng.

TIME-TABLE: Pre-arranged trips.

SERVICE CONDITIONS IMPOSED BY GAUTENG PROVINCIAL REGULATORY ENTITY :

1. This operating license is subject to all relevant provisions of the National Land Transport Act 05 of 2009, the National Land Transport Regulations of 2009, the Regulations of Gauteng Public Transport Regulatory Entity of 2011, National Road Traffic Act 93 of 1996, Regulations in terms of the National Road Traffic Act, 1996 and all the by-laws relevant to the local authority within the applicant's area of operation.

2. A valid certificate of fitness (COF) must be submitted to the Gauteng Provincial Regulatory Entity on an annual basis, that is, one year from the date of issue.

3. The vehicle that was approved for the operations shall not be altered without the approval of the Gauteng Provincial Regulatory Entity.

4. The distinguishing mark issued with the operating licence must be displayed on the vehicle at all times in the manner prescribed.

5. This service is for the conveyance of groups of passengers on pre-arranged trips including special events with a chauffer driven vehicle.

6. A "special event" means a cultural, marriage, funerals, religious, sporting (supporters or participants), recreational event, or any entertainment, conference, exhibition or show, which is to occur or be held on a specific day or a number of specific consecutive days at a predetermined venue or venues.

7. The vehicle must be marked in the prescribed manner.

8. In the case of a long distance service the holder must keep in the vehicle a complete passenger list as prescribed, namely, name of passenger, contact person, contact number and address.

9. The authority and conditions contained herein may be reviewed at any time.

NOTE: THESE CONDITIONS MUST BE DISPLAYED WITHIN THE VEHICLE AT ALL TIMES.

1) AOGPGP0127543 2) GUDANI EDWIN BUDELI 84020558630389 24 SOLOMA COURT, SUNNYSIDE, TSHWANE, 0127 6

4) not available	New OL	5) 1 x 15 (Seating)	
6)		Gazette Number:	NMBTSHW112 (08 Jul 2019)

7.1.) Proposed List of Routes

7.1.1.) Charter service

7.1.1.1. Pretoria (Origin), Pretoria (Destination) - GPBRCCHARTER02(1100HM1100HM00210425)THE CONVEYANCE OF : CHARTER TYPE SERVICES.

NATIONAL ROUTE CODE:

BOARD ROUTE CODE:GPBRCCHARTER02

DESTINATION: To points with a common destination within the boundaries of the Republic of South Africa and back to points within the province of Gauteng.

ORIGIN: From points situated within the Province of Gauteng.

DESCRIPTION: Trips must be between points situated within the Province of Gauteng to points with a common destination within the boundaries of the Republic of South Africa and transporting the same group back to the starting points within the Province of Gauteng.

TIME-TABLE: Pre-arranged trips.

SERVICE CONDITIONS IMPOSED BY GAUTENG PROVINCIAL REGULATORY ENTITY

1. This operating license is subject to all relevant provisions of the National Land Transport Act 05 of 2009, the National Land Transport Regulations of 2009, the Regulations of Gauteng Public Transport Regulatory Entity of 2011, National Road Traffic Act 93 of 1996, Regulations in terms of the National Road Traffic Act, 1996 and all the by-laws relevant to the local authority within the applicant's area of operation.

2. A valid certificate of fitness (COF) must be submitted to the Gauteng Provincial Regulatory Entity on an annual basis, that is, one year from the date of issue.

3. The vehicle that was approved for the operations shall not be altered without the approval of the Gauteng Provincial Regulatory Entity.

4. The distinguishing mark issued with the operating licence must be displayed on the vehicle at all times in the manner prescribed.

5. This service is for the conveyance of groups of passengers on pre-arranged trips including special events with a chauffer driven vehicle.

6. A "special event" means a cultural, marriage, funerals, religious, sporting (supporters or participants), recreational event, or any entertainment, conference, exhibition or show, which is to occur or be held on a specific day or a number of specific consecutive days at a predetermined venue or venues.

7. The vehicle must be marked in the prescribed manner.

6)

6)

8. In the case of a long distance service the holder must keep in the vehicle a complete passenger list as prescribed, namely, name of passenger, contact person, contact number and address. 9. The authority and conditions contained herein may be reviewed at any time. NOTE: THESE CONDITIONS MUST BE DISPLAYED WITHIN THE VEHICLE AT ALL TIMES. 1) AOGPGP0127543 2) GUDANI EDWIN BUDELI 8402055863089 24 SOLOMA COURT, SUNNYSIDE, TSHWANE, 0127 4) not available New OL 5) 1 x 15 (Seating) Gazette Number: NMBTSHW112 (08 Jul 2019) 7.1.) Proposed List of Routes 7.1.1.) Charter service 7.1.1.1. Pretoria (Origin), Pretoria (Destination) - GPBRCCHARTER02(1100HM1100HM00210425)THE CONVEYANCE OF : CHARTER TYPE SERVICES. NATIONAL ROUTE CODE: BOARD ROUTE CODE: GPBRCCHARTER02 DESTINATION: To points with a common destination within the boundaries of the Republic of South Africa and back to points within the province of Gauteng. ORIGIN: From points situated within the Province of Gauteng. DESCRIPTION: Trips must be between points situated within the Province of Gauteng to points with a common destination within the boundaries of the Republic of South Africa and transporting the same group back to the starting points within the Province of Gauteng. TIME-TABLE: Pre-arranged trips. SERVICE CONDITIONS IMPOSED BY GAUTENG PROVINCIAL REGULATORY ENTITY : 1. This operating license is subject to all relevant provisions of the National Land Transport Act 05 of 2009, the National Land Transport Regulations of 2009, the Regulations of Gauteng Public Transport Regulatory Entity of 2011, National Road Traffic Act 93 of 1996, Regulations in terms of the National Road Traffic Act, 1996 and all the by-laws relevant to the local authority within the applicant's area of operation. 2. A valid certificate of fitness (COF) must be submitted to the Gauteng Provincial Regulatory Entity on an annual basis, that is, one year from the date of issue. 3. The vehicle that was approved for the operations shall not be altered without the approval of the Gauteng Provincial Regulatory Entity. 4. The distinguishing mark issued with the operating licence must be displayed on the vehicle at all times in the manner prescribed. 5. This service is for the conveyance of groups of passengers on pre-arranged trips including special events with a chauffer driven vehicle. 6. A "special event" means a cultural, marriage, funerals, religious, sporting (supporters or participants), recreational event, or any entertainment, conference, exhibition or show, which is to occur or be held on a specific day or a number of specific consecutive days at a predetermined venue or venues. 7. The vehicle must be marked in the prescribed manner. 8. In the case of a long distance service the holder must keep in the vehicle a complete passenger list as prescribed, namely, name of passenger, contact person, contact number and address. 9. The authority and conditions contained herein may be reviewed at any time. NOTE: THESE CONDITIONS MUST BE DISPLAYED WITHIN THE VEHICLE AT ALL TIMES. 1) AOGPGP0127545 2) MARIA LESIMULE MAGASHULE 3) 215 MADIBA VERMEULEN, PRETORIA, TSHWANE, 9105190425080 0002 CENTURION METERED TAXI ASSOCIATION 1 4) not available New OL 5) 1 x 4 (Seating) Gazette Number: NMBTSHW112 (08 Jul 2019) 7.1.) Proposed List of Routes 7.1.1.) Metered taxi 7.1.1.1. Area of Operation - THE CONVEYANCE OF METERED TAXI SERVICES. NATIONAL ROUTE CODE: BOARD ROUTE CODE: GPBRCMETCENTURION

DESTINATION: To any where in the Republic of South Africa. ORIGIN: The operator is allowed to start the journey from a Holding / Parking area in CENTURION MALL in TSHWANE Metropolitan municipality. DESCRIPTION: Conveyance of Metered taxi type services passengers from any point within the boundaries of TSHWANE Metropolitan Municipality to any point within the Boundaries of the Republic of South Africa.

TIME TABLES: Not applicable - GPBRCMETCENTURION(1205MG1100HM00212833)THE CONVEYANCE OF METERED TAXI SERVICES.

NATIONAL ROUTE CODE:

BOARD ROUTE CODE: GPBRCMETCENTURION

DESTINATION: To any where in the Republic of South Africa. ORIGIN: The operator is allowed to start the journey from

a Holding / Parking area in CENTURION MALL in TSHWANE Metropolitan municipality. DESCRIPTION:Conveyance of Metered taxi type services passengers from any point within the boundaries of TSHWANE Metropolitan Municipality to any point within the Boundaries of the Republic of South Africa. TIME TABLES: Not applicable

.

1) A0GPGP0127551 2) AM RAMASODI 8009156630084 9) 4 STRET, JOHANNESBURG, JOHANNESBURG, 2004NNESBURG, 2004NNESBU		
4) not available New OL 5) T x 15 (Sealing) 6) Gazette Number: NMBTSHW112 (08 Jul 2019) 7.1.) Proposed List of Roules 7.1.1) Charter service 7.1.1) Charter service 7.1.1.1 Pretoria (Origin), Pretoria (Destination) - GPBRCCHARTER02(1100HM1100HM00210425)THE CONVEYANCE OF : CHARTER TYPE SERVICES. NATIONAL ROUTE CODE: BOARD ROUTE CODE:GPBRCCHARTER02 DESTINATION: To points with a common destination within the boundaries of the Republic of South Africa and back to points within the province of Gauteng. ORIGIN. From points situated within the Province of Gauteng. ORIGIN. From points situated within the Province of Gauteng. ORIGIN. From points situated within the Province of Gauteng. ORIGIN. From points situated within the Province of Gauteng. ORIGIN. From points situated within the Province of Gauteng. ORIGIN. From points Situated within the Province of Gauteng. DESCRIPTION: They must be between points situated within the Province of Gauteng to points with a common destination within the boundaries of the Republic of South Africa and transporting the same group back to the starting points with the Province of Gauteng. TIME_TABLE. Pre-arranged trips SERVICE CONDITIONS IMPOSED by CAUTENG PROVINCIAL REGULATORY ENTITY: SERVICE CONDITIONS IMPOSED by CAUTENG PROVINCIAL REGULATORY ENTITY: 1. and Transport Regulations of 2009, the Regulations of Gauteng Provincial Land Transport Act DG of 2009, the National Road Transport Regulations at 2009, the Regulations of Gauteng Provincial Regulatory Entity of 2011. National Regulatory Entity 4. The desting units the submitted to the Gauteng Provincial Reputer that was approved for the operations shall not be altered without the approval of the Gauteng Provincial Reputer the which as a submitted or evenes. 7. The vehicle flat was approved for the operations shall not be altered without the approval of the Gauteng Provincial Reputer which. 6. A "sp	1) AOGPGP0127551 2) AM RAMASODI 8909155630084	
 7.1.) Proposed List of Routes 7.1.1) Charter service 7.1.1) Pretoria (Origin), Pretoria (Destination) - GPBRCCHARTER02(1100HM1100HM00210425)THE CONVEYANCE OF : CHARTER TYPE SERVICES. NATIONAL ROUTE CODE: GPBRCCHARTER02 DESTINATION: To points with a common destination within the boundaries of the Republic of South Africa and back to points within the province of Gauteng. ORIGIN: From points situated within the Province of Gauteng. DESTINATION: To points with a common destination within the Province of Gauteng. DESTINATION: To points with a common destination within the Province of Gauteng. DESTINATION: The province of Gauteng. DESTINATION: The province of Gauteng. DESTINATION: The province of Gauteng. TIME: TABLE: Pre-arranged trips. SERVICE CONDITIONS IMPOSED BY GAUTENG PROVINCIAL REGULATORY ENTITY: : This operating license is subject to all relevant provisions of the National Land Transport Act 05 of 2009, the National Land Transport Regulators of 2009, the Regulations of Gauteng Public Transport Regulatory Entity of 2011, National Road Traffic Act, 1996 and all the by-laws relevant to the local authority within the applicant's area of operation. A valid certificate of fitness (COP) must be submitted to the Gauteng Provincial Regulatory Entity on an annual basis, that is, one year from the date of issue. The vehicle that was approved for the operations shall not be altered without the approval of the Gauteng Provincial Regulatory Entity. The vehicle that use approvance of groups of passengers on pre-arranged trips including special events with a chauffer driven vehicle. A Tis service is for the conveyance of paroting licence must be displayed on the vehicle at all times in the manner prescribed. A Tis vehicle must be marked i	4) not available New OL	
 7.1.1) Charter service 7.1.1.1 Pretoria (Origin), Pretoria (Destination) - GPBRCCHARTER02(1100HM1100HM00210425)THE CONVEYANCE OF : CHARTER TYPE SERVICES. NATIONAL ROUTE CODE: BOARD ROUTE CODE GPBRCCHARTER02 DESTINATION: To points with a common destination within the boundaries of the Republic of South Africa and back to points within the province of Gauteng. ORIGIN: From points situated within the Province of Gauteng. DESCRIPTION: Trips must be between points situated within the Province of Gauteng to points with a common destination within the province of Gauteng. DESCRIPTION: Trips must be between points situated within the Province of Gauteng to points with a common destination within the Province of Gauteng. TIME-TABLE: Pre-arranged tips. SERVICE CONDITIONS IMPOSED BY GAUTENG PROVINCIAL REGULATORY ENTITY : 1. This operating license is subject to all relevant provisions of the National Land Transport Act DS of 2009, the National Road Traffic Act, 1996 and all the by-laws relevant to the local authority within the approach of Gauteng Provincial Regulatory Entity of 2011, National Road Traffic Act, 1996 and all the by-laws relevant to the local authority within the approaries are aof operation. 2. A valid certificate of timess (COF) must be submitted to the Gauteng Provincial Regulatory Entity on an annual basis, that is, one year from the date of issue. 3. The vehicle that was approved for the operating licence must be displayed on the vehicle at all times in the manner prescribed. 5. This service is for the conveyance of groups of passengers on pre-arranged trips including special events with a chautiff driven vehicle. 6. A "special event" means a cultural, marriage, funerals, religious, sporting (supporters or participants), recreational event, orany entertainment, conference, exhibition or show, which is to accur or be heid an a specific day or a number of specific cons	6)	Gazette Number: NMBTSHW112 (08 Jul 2019)
 7.1.1) Charter service 7.1.1.1 Pretoria (Origin), Pretoria (Destination) - GPBRCCHARTER02(1100HM1100HM00210425)THE CONVEYANCE OF : CHARTER TYPE SERVICES. NATIONAL ROUTE CODE: BOARD ROUTE CODE GPBRCCHARTER02 DESTINATION: To points with a common destination within the boundaries of the Republic of South Africa and back to points within the province of Gauteng. ORIGIN: From points situated within the Province of Gauteng. DESCRIPTION: Trips must be between points situated within the Province of Gauteng to points with a common destination within the province of Gauteng. DESCRIPTION: Trips must be between points situated within the Province of Gauteng to points with a common destination within the Province of Gauteng. TIME-TABLE: Pre-arranged tips. SERVICE CONDITIONS IMPOSED BY GAUTENG PROVINCIAL REGULATORY ENTITY : 1. This operating license is subject to all relevant provisions of the National Land Transport Act DS of 2009, the National Road Traffic Act, 1996 and all the by-laws relevant to the local authority within the approach of Gauteng Provincial Regulatory Entity of 2011, National Road Traffic Act, 1996 and all the by-laws relevant to the local authority within the approaries are aof operation. 2. A valid certificate of timess (COF) must be submitted to the Gauteng Provincial Regulatory Entity on an annual basis, that is, one year from the date of issue. 3. The vehicle that was approved for the operating licence must be displayed on the vehicle at all times in the manner prescribed. 5. This service is for the conveyance of groups of passengers on pre-arranged trips including special events with a chautiff driven vehicle. 6. A "special event" means a cultural, marriage, funerals, religious, sporting (supporters or participants), recreational event, orany entertainment, conference, exhibition or show, which is to accur or be heid an a specific day or a number of specific cons	7.1.) Proposed List of Routes	
1.1.1. Pretoria (Origin). Pretoria (Destination) - GPBRCCHARTER02(1100HM100H00210425)THE CONVEYANCE OF : CHARTER TYPE SERVICES. NATIONAL ROUTE CODE: BOARD ROUTE CODE: GPBRCCHARTER02 DESTINATION: To points with a common destination within the boundaries of the Republic of South Africa and back to points with a twinne the Province of Gauteng. DESCRIPTION: Trips must be between points situated within the Province of Gauteng to points with a common destination within the Province of Gauteng. DESCRIPTION: Trips must be between points situated within the Province of Gauteng to points with a common destination within the Province of Gauteng to points with a common destination within the province of Gauteng. DESCRIPTION: Trips must be between points situated within the Province of Gauteng to points with a common destination within the province of Gauteng. DESCRIPTION: Trips must be between points situated within the Province of Gauteng to points with a common destination within the province of Gauteng to points with a common destination of the Repulatory Entity of 200, the National Land Transport Act 05 of 2000, the National Land Transport Act 01 the terms of the National Acad Traffic Act, 1996 and all the by-laws relevant to the focal authority within the approvant serve action. 2. A valid certificate of fitness (COF) must be submitted to the Gauteng Provincial Regulatory Entity on an annual basis, that is, one year from the date of issue. 3. The vehicle that was approved for the operating licence must be displayed on the vehicle at all times in the manner prescribed. 5. This service is for the conveyance of groups of passengers on pre-arranged tips including special events with a chauffer driven vehicle. 5. This service is for the conveyance of groups o		
2 7604285376085 RIDGE, TSHWANE, 0082 4) not available New OL 5) 1 x 22 (Seating) 6) Gazette Number: NMBTSHW112 (08 Jul 2019) 7.1.) Proposed List of Routes 7.1.1.) Charter service 7.1.1. Pretoria (Origin), Pretoria (Destination) - GPBRCCHARTER02(1100HM1100HM00210425)THE CONVEYANCE OF : CHARTER TYPE SERVICES. NATIONAL ROUTE CODE: BOARD ROUTE CODE:GPBRCCHARTER02 DESTINATION: To points with a common destination within the boundaries of the Republic of South Africa and back to points within the province of Gauteng. ORIGIN: From points situated within the Province of Gauteng. DESCRIPTION: Trips must be between points situated within the Province of Gauteng to points with a common destination within the Province of Gauteng. DESCRIPTION: Trips must be between points situated within the Province of Gauteng to points with a common destination within the Province of Gauteng. DESCRIPTION: Trips must be between points situated within the Province of Gauteng to points with a common destination within the Province of Gauteng. TIME-TABLE: Pre-arranged trips.	 7.1.1.1 Pretoria (Origin), Pretoria (Destination) - GPBRCCHARCHARTER TYPE SERVICES. NATIONAL ROUTE CODE: BOARD ROUTE CODE:GPBRCCHARTER02 DESTINATION: To points with a common destination points within the province of Gauteng. ORIGIN: From points situated within the Province of G DESCRIPTION: Trips must be between points situated destination within the boundaries of the Republic of Sc points within the Province of Gauteng. TIME-TABLE: Pre-arranged trips. SERVICE CONDITIONS IMPOSED BY GAUTENG PI 1. This operating license is subject to all relevant prov Land Transport Regulations of 2009, the Regulations Road Traffic Act 93 of 1996, Regulations in terms of th the local authority within the applicant's area of operat 2. A valid certificate of fitness (COF) must be submitted that is, one year from the date of issue. 3. The vehicle that was approved for the operating lip prescribed. 5. This service is for the conveyance of groups of pass chauffer driven vehicle. 6. A "special event" means a cultural, marriage, funer- event, or any entertainment, conference, exhibition or specific consecutive days at a predetermined venue o 7. The vehicle must be marked in the prescribed mann 8. In the case of a long distance service the holder mu namely, name of passenger, contact person, contact r 9. The authority and conditions contained herein may 	within the boundaries of the Republic of South Africa and back to Sauteng. d within the Province of Gauteng to points with a common bouth Africa and transporting the same group back to the starting ROVINCIAL REGULATORY ENTITY : isions of the National Land Transport Act 05 of 2009, the National of Gauteng Public Transport Regulatory Entity of 2011, National ne National Road Traffic Act, 1996 and all the by-laws relevant to tion. ed to the Gauteng Provincial Regulatory Entity on an annual basis, shall not be altered without the approval of the Gauteng Provincial cence must be displayed on the vehicle at all times in the manner sengers on pre-arranged trips including special events with a rals, religious, sporting (supporters or participants), recreational show, which is to occur or be held on a specific day or a number of r venues. ner. Ist keep in the vehicle a complete passenger list as prescribed, number and address. be reviewed at any time.
2 7604285376085 RIDGE, TSHWANE, 0082 4) not available New OL 5) 1 x 22 (Seating) 6) Gazette Number: NMBTSHW112 (08 Jul 2019) 7.1.) Proposed List of Routes 7.1.1.) Charter service 7.1.1. Pretoria (Origin), Pretoria (Destination) - GPBRCCHARTER02(1100HM1100HM00210425)THE CONVEYANCE OF : CHARTER TYPE SERVICES. NATIONAL ROUTE CODE: BOARD ROUTE CODE:GPBRCCHARTER02 DESTINATION: To points with a common destination within the boundaries of the Republic of South Africa and back to points within the province of Gauteng. ORIGIN: From points situated within the Province of Gauteng. DESCRIPTION: Trips must be between points situated within the Province of Gauteng to points with a common destination within the Province of Gauteng. DESCRIPTION: Trips must be between points situated within the Province of Gauteng to points with a common destination within the Province of Gauteng. DESCRIPTION: Trips must be between points situated within the Province of Gauteng to points with a common destination within the Province of Gauteng. TIME-TABLE: Pre-arranged trips.		
4) not available New OL 5) 1 x 22 (Seating) Gazette Number: NMBTSHW112 (08 Jul 2019) 7.1.) Proposed List of Routes 7.1.1) Charter service 7.1.1. Pretoria (Origin), Pretoria (Destination) - GPBRCCHARTER02(1100HM1100HM00210425)THE CONVEYANCE OF : CHARTER TYPE SERVICES. NATIONAL ROUTE CODE: BOARD ROUTE CODE: BOARD ROUTE CODE: BOARD ROUTE CODE: CHISTINATION: To points with a common destination within the boundaries of the Republic of South Africa and back to points within the province of Gauteng. DESCRIPTION: Trips must be between points situated within the Province of Gauteng to points with a common destination within the boundaries of the Republic of South Africa and transporting the same group back to the starting points within the Province of Gauteng. TIME-TABLE: Pre-arranged trips.		
 7.1.) Proposed List of Routes 7.1.1) Charter service 7.1.1. Pretoria (Origin), Pretoria (Destination) - GPBRCCHARTER02(1100HM1100HM00210425)THE CONVEYANCE OF : CHARTER TYPE SERVICES. NATIONAL ROUTE CODE: BOARD ROUTE CODE:GPBRCCHARTER02 DESTINATION: To points with a common destination within the boundaries of the Republic of South Africa and back to points within the province of Gauteng. ORIGIN: From points situated within the Province of Gauteng. DESCRIPTION: Trips must be between points situated within the Province of Gauteng to points with a common destination within the Province of Gauteng. DESCRIPTION: Trips must be between points situated within the Province of Gauteng to points with a common destination within the Province of Gauteng. TIME-TABLE: Pre-arranged trips. 		
 7.1.1) Charter service 7.1.1. Pretoria (Origin), Pretoria (Destination) - GPBRCCHARTER02(1100HM1100HM00210425)THE CONVEYANCE OF : CHARTER TYPE SERVICES. NATIONAL ROUTE CODE: BOARD ROUTE CODE: GPBRCCHARTER02 DESTINATION: To points with a common destination within the boundaries of the Republic of South Africa and back to points within the province of Gauteng. ORIGIN: From points situated within the Province of Gauteng. DESCRIPTION: Trips must be between points situated within the Province of Gauteng to points with a common destination within the Province of Gauteng to points with a common destination within the Province of Gauteng to points with a common destination within the Province of Gauteng. DESCRIPTION: Trips must be between points situated within the Province of Gauteng to points with a common destination within the Province of Gauteng. DESCRIPTION: Trips must be between points situated within the Province of Gauteng to points with a common destination within the Province of Gauteng. DESCRIPTION: Trips must be between points situated within the Province of Gauteng to points with a common destination within the Province of Gauteng. DESCRIPTION: Trips must be between points situated within the Province of Gauteng to points with a common destination within the Province of Gauteng. TIME-TABLE: Pre-arranged trips. 		Gazette Number: NMBTSHW112 (08 Jul 2019)
 7.1.1.1. Pretoria (Origin), Pretoria (Destination) - GPBRCCHARTER02(1100HM1100HM00210425)THE CONVEYANCE OF : CHARTER TYPE SERVICES. NATIONAL ROUTE CODE: BOARD ROUTE CODE: GPBRCCHARTER02 DESTINATION: To points with a common destination within the boundaries of the Republic of South Africa and back to points within the province of Gauteng. ORIGIN: From points situated within the Province of Gauteng. DESCRIPTION: Trips must be between points situated within the Province of Gauteng to points with a common destination within the Province of Gauteng to points with a common destination within the Province of Gauteng. DESCRIPTION: Trips must be between points situated within the Province of Gauteng to points with a common destination within the Province of Gauteng. DESCRIPTION: Trips must be between points situated within the Province of Gauteng to points with a common destination within the Province of Gauteng. TIME-TABLE: Pre-arranged trips. 		
CHARTER TYPE SERVICES. NATIONAL ROUTE CODE: BOARD ROUTE CODE:GPBRCCHARTER02 DESTINATION: To points with a common destination within the boundaries of the Republic of South Africa and back to points within the province of Gauteng. ORIGIN: From points situated within the Province of Gauteng. DESCRIPTION: Trips must be between points situated within the Province of Gauteng to points with a common destination within the boundaries of the Republic of South Africa and transporting the same group back to the starting points within the Province of Gauteng. TIME-TABLE: Pre-arranged trips.	,	
26	CHARTER TYPE SERVICES. NATIONAL ROUTE CODE: BOARD ROUTE CODE:GPBRCCHARTER02 DESTINATION: To points with a common destination points within the province of Gauteng. ORIGIN: From points situated within the Province of G DESCRIPTION: Trips must be between points situated destination within the boundaries of the Republic of So points within the Province of Gauteng.	within the boundaries of the Republic of South Africa and back to Gauteng. d within the Province of Gauteng to points with a common
		26

SERVICE CONDITIONS IMPOSED BY GAUTENG PROVINCIAL REGULATORY ENTITY :

1. This operating license is subject to all relevant provisions of the National Land Transport Act 05 of 2009, the National Land Transport Regulations of 2009, the Regulations of Gauteng Public Transport Regulatory Entity of 2011, National Road Traffic Act 93 of 1996, Regulations in terms of the National Road Traffic Act, 1996 and all the by-laws relevant to the local authority within the applicant's area of operation.

2. A valid certificate of fitness (COF) must be submitted to the Gauteng Provincial Regulatory Entity on an annual basis, that is, one year from the date of issue.

3. The vehicle that was approved for the operations shall not be altered without the approval of the Gauteng Provincial Regulatory Entity.

4. The distinguishing mark issued with the operating licence must be displayed on the vehicle at all times in the manner prescribed.

5. This service is for the conveyance of groups of passengers on pre-arranged trips including special events with a chauffer driven vehicle.

6. A "special event" means a cultural, marriage, funerals, religious, sporting (supporters or participants), recreational event, or any entertainment, conference, exhibition or show, which is to occur or be held on a specific day or a number of specific consecutive days at a predetermined venue or venues.

7. The vehicle must be marked in the prescribed manner.

8. In the case of a long distance service the holder must keep in the vehicle a complete passenger list as prescribed, namely, name of passenger, contact person, contact number and address.

The authority and conditions contained herein may be reviewed at any time.

NOTE: THESE CONDITIONS MUST BE DISPLAYED WITHIN THE VEHICLE AT ALL TIMES.

1) AOGPGP0127572 2) SELAELO JOHANNES MASUPA		3) 251 JEFF MASEMOLA JACOB MARE, PRETORIA,	
1	7109135559088	TSHWANE, 0002	
not available	New OL	5) 1 x 15 (Seating)	
6)		Gazette Number: NMBTSHW112 (08 Jul 2019)	

7.1.) Proposed List of Routes

7.1.1.) Charter service

7.1.1.1. Pretoria (Origin), Pretoria (Destination) - GPBRCCHARTER02(1100HM1100HM00210425)THE CONVEYANCE OF : CHARTER TYPE SERVICES.

NATIONAL ROUTE CODE:

BOARD ROUTE CODE:GPBRCCHARTER02

DESTINATION: To points with a common destination within the boundaries of the Republic of South Africa and back to points within the province of Gauteng.

ORIGIN: From points situated within the Province of Gauteng.

DESCRIPTION: Trips must be between points situated within the Province of Gauteng to points with a common destination within the boundaries of the Republic of South Africa and transporting the same group back to the starting points within the Province of Gauteng.

TIME-TABLE: Pre-arranged trips.

SERVICE CONDITIONS IMPOSED BY GAUTENG PROVINCIAL REGULATORY ENTITY :

1. This operating license is subject to all relevant provisions of the National Land Transport Act 05 of 2009, the National Land Transport Regulations of 2009, the Regulations of Gauteng Public Transport Regulatory Entity of 2011, National Road Traffic Act 93 of 1996, Regulations in terms of the National Road Traffic Act, 1996 and all the by-laws relevant to the local authority within the applicant's area of operation.

2. A valid certificate of fitness (COF) must be submitted to the Gauteng Provincial Regulatory Entity on an annual basis, that is, one year from the date of issue.

3. The vehicle that was approved for the operations shall not be altered without the approval of the Gauteng Provincial Regulatory Entity.

4. The distinguishing mark issued with the operating licence must be displayed on the vehicle at all times in the manner prescribed.

5. This service is for the conveyance of groups of passengers on pre-arranged trips including special events with a chauffer driven vehicle.

6. A "special event" means a cultural, marriage, funerals, religious, sporting (supporters or participants), recreational event, or any entertainment, conference, exhibition or show, which is to occur or be held on a specific day or a number of specific consecutive days at a predetermined venue or venues.

7. The vehicle must be marked in the prescribed manner.

8. In the case of a long distance service the holder must keep in the vehicle a complete passenger list as prescribed, namely, name of passenger, contact person, contact number and address.

The authority and conditions contained herein may be reviewed at any time.

NOTE: THESE CONDITIONS MUST BE DISPLAYED WITHIN THE VEHICLE AT ALL TIMES.

1) AOGPGP0127578 2)	MOKONE TRANSPORT SERVICES
4	2006/203439/23

 28 CELLIERS STREET, SUNNYSIDE, TSHWANE, 0002

4) not available New OL

5) 1 x 15 (Seating)

Gazette Number: NMBTSHW112 (08 Jul 2019)

7.1.) Proposed List of Routes

7.1.1.) Charter service

6)

7.1.1.1. Pretoria (Origin), Pretoria (Destination) - GPBRCCHARTER02(1100HM1100HM00210425)THE CONVEYANCE OF : CHARTER TYPE SERVICES.

NATIONAL ROUTE CODE:

BOARD ROUTE CODE:GPBRCCHARTER02

DESTINATION: To points with a common destination within the boundaries of the Republic of South Africa and back to points within the province of Gauteng.

ORIGIN: From points situated within the Province of Gauteng.

DESCRIPTION: Trips must be between points situated within the Province of Gauteng to points with a common destination within the boundaries of the Republic of South Africa and transporting the same group back to the starting points within the Province of Gauteng.

TIME-TABLE: Pre-arranged trips.

SERVICE CONDITIONS IMPOSED BY GAUTENG PROVINCIAL REGULATORY ENTITY :

1. This operating license is subject to all relevant provisions of the National Land Transport Act 05 of 2009, the National Land Transport Regulations of 2009, the Regulations of Gauteng Public Transport Regulatory Entity of 2011, National Road Traffic Act 93 of 1996, Regulations in terms of the National Road Traffic Act, 1996 and all the by-laws relevant to the local authority within the applicant's area of operation.

2. A valid certificate of fitness (COF) must be submitted to the Gauteng Provincial Regulatory Entity on an annual basis, that is, one year from the date of issue.

3. The vehicle that was approved for the operations shall not be altered without the approval of the Gauteng Provincial Regulatory Entity.

4. The distinguishing mark issued with the operating licence must be displayed on the vehicle at all times in the manner prescribed.

5. This service is for the conveyance of groups of passengers on pre-arranged trips including special events with a chauffer driven vehicle.

6. A "special event" means a cultural, marriage, funerals, religious, sporting (supporters or participants), recreational event, or any entertainment, conference, exhibition or show, which is to occur or be held on a specific day or a number of specific consecutive days at a predetermined venue or venues.

7. The vehicle must be marked in the prescribed manner.

8. In the case of a long distance service the holder must keep in the vehicle a complete passenger list as prescribed, namely, name of passenger, contact person, contact number and address.

9. The authority and conditions contained herein may be reviewed at any time.

NOTE: THESE CONDITIONS MUST BE DISPLAYED WITHIN THE VEHICLE AT ALL TIMES.

1) AOGPGP012758	5 2) NKOPONG JOHANNAH MATHELELE	3) 6515 EXT 21, MAHUBE VALLEY, TSHWANE, 0122
3	8610061023089	Mamelodi Local Long Distance Taxi Association
not available	New OL	5) 1 x 15 (Seating)
6)		Gazette Number: NMBTSHW112 (08 Jul 2019)

7.1.) Proposed List of Routes

7.1.1.) Minibus taxi-type service

7.1.1.1. DENNEBOOM STATION MAIN TAXI RANK (Origin), MAMELODI DENNEBOOM TAXI RANK (Destination) -GPTSH(MALLDTA)2004(1001MY1001KB00056750)FROM DENNEBOOM TAXI RANK , LOAD AND TURN RIGHT INTO TSAMAYA ROAD , OFFLOAD AND LOAD , PROCEED TO MAHUBE VALLEY , TURN RIGHT INTO BOKAMOSO ROAD , OFFLOAD AND LOAD , PROCEED AND TURN RIGHT INTO HECTOR PETERSON STREET , OFFLOAD AND LOAD , PROCEED AND TURN LEFT INTO TSAMAYA ROAD , OFFLOADN AND LOAD ALONG THE WAY ,AND TURN LEFT INTO DENNEBOOM TAXI RANK , OFFLOAD AND LOAD.

RETURN USING SAME ROUTE

7.1.1.2. DENNEBOOM STATION MAIN TAXI RANK (Origin), Monsterloos (Greater Groblersdal Rural) (Destination) -GPTSH(MALLDTA)2011(1001MY520B5S10170127)FROM DENNEBOOM TAXI RANK VIA TSAMAYA ROAD, TURN LEFT AT HANS STRYDJOM ROAD, PROCEED AND JOIN R573 ROAD, TURN RIGHT AT MOLOTO ROAD, PROCEED STRAIGHT PAST KWAMHLANGA, TURN RIGHT AT MOTETI ROAD PAST PHILADELPHIA HOSPITAL. TURN LEFT AT R25 ROAD, PROCEED RIGHT AT R33 ROAD AND PROCEED PAST GROBLERSOAL THROUGH JAN VAN RIEBECK STREET, TURN LEFT AT MOTETEMA ROAD, PROCEED PAST MOTETEMA, PROCEED PAST TAFELKOP, TURN RIGHT AT R759 ROAD PROCEED AND GET INTO MONSERLUS TAXI RANK, OFFLOAD AND LOAD RETURN BACK TO DENNEBOOM TAXI RANK USING THE SAME ROUTE.

7.1.1.3. DENNEBOOM STATION MAIN TAXI RANK (Origin), BRONKHORSPRUIT MAIN TAXI RANK (Destination) -GPTSH(MALLDTA)2010.INP(1001MY10020800056761)FROM DENNEBOOM STATION MAIN TAXI RANK, LOAD, TURN LEFT INTO MASAKHANE ROAD, PROCEED STRAIGHT INTO WATLOO ROAD, TURN LEFT INTO CHURCH

STREET, PROCEED SILVERTON, PROCEED INTO PRETORIA STREET, LOAD, PROCEED AND TURN LEFT INTO KRUGER STREET, PROCEED AND TURN RIGHT INTO BRONKHOSPRUIT MAIN TAXI RANK, OFFLAOD AND LOAD,

RETURN USING THE SAME ROUTE.

- 7.1.1.4. MAMELODI DENNEBOOM TAXI RANK (Origin), Akasia (Northern Pretoria) (Destination) -GPTSH(MALLDTA)2012(1001KB1201GG00170129)MAMELODI TO WONDERPARK FROM MAMELODI EAST TAXI RANK(MAHUBE) TURN RIGHT INTO HANS STRYDJOM, TURN LEFT INTO BAVIAANSPOORT WEG, PROCEED INTO ZAMBESI DRIVE, PROCEED PASS KOLONADE SHOPPING COMPLEX OFFLOADING, PROCEED PASS SINOVILLE. OFFLOAD AND PROCEED PASS WONDERBOOM STATION, OFFLOAD AND TURN LEFT INTO GERITZ MARITZ STREET, PROCEED AND TURN LEFT INTO BRITS ROAD, PROCEED AND TURN RIGHT INTO WONDERPARK SHOPPING CENTRE. OFFLOAD AND LOAD, RETURN BACK TO MAMELODI EAST (MAHUBE) TAXI RANK USING THE SAME ROUTE.
- 7.1.1.5. DENNEBOOM STATION MAIN TAXI RANK (Origin), FALBANK MAIN TAXI RANK* (Destination) -GPTSH(MALLDTA)2008.INP(1001MY10021S00056759)FROM DENNEBOOM STATION MAIN TAXI RANK, LOAD, TURN RIGHT INTO TSAMAYA ROAD, PROCEED AND TURN LEFT INTO HANS STRYDOM STREET, PROCEED STRAIGHT INTO R573, PROCEED AND TURN RIGHT INTO MOLOTO ROAD, PROCEED TO MOLOTO VILLAGE, OFFLOAD, PROCEED AND TURN INTO R568, PROCEED AND TURN LEFT INTO VALBANK ROAD, PROCEED AND TURN RIGHT INTO VALBANK MAIN TAXI RANK. OFFLOAD AND LOAD.

RETURN BACK USING SAME ROUTE

7.1.1.6. DENNEBOOM STATION MAIN TAXI RANK (Origin), KWANDEBELE – KWA MHLANGA MAIN TAXI RANK* (Destination) - GPTSH(MALLDTA)2007.INP(1001MY10021R00056758)FROM DENNEBOOM STATION MAIN TAXI RANK, LOAD, TURN RIGHT INTO TSAMAYA ROAD, PROCEED AND TURN LEFT INTO HANS STRYDOM ROAD, PROCEED STRAIGHT R573, PROCEED AND TURN RIGHT INTO MOLOTO ROAD, PROCEED AND TURN LEFT INTO KWA MHLANGA TAXI RANK, OFFLOAD AND LOAD.

RETURN BACK USING SAME ROUTE.

7.1.1.7. DENNEBOOM STATION MAIN TAXI RANK (Origin), MACHIDING MAIN TAXI RANK* (Destination) -GPTSH(MALLDTA)2006.INP(1001MY10021Q00056755)FROM DENNEBOOM STATION MAIN TAXI RANK, LOAD, TURN RIGHT INTO TSAMAYA ROAD, TURN LEFT INTO HANS STRYDOM ROAD, PROCEED STRAIGHT INTO R573, PROCEED AND TURN RIGHT INTO MOLOTO ROAD, PROCEED AND PASS KWA MHLANGA, PROCEED AND TURN RIGHT INTO DENILTON TAXI RANK, OFFLOAD ONLY, PROCEED AND TURN RIGHT INTO MOLOTO ROAD, PROCEED AND TURN LEFT INTO MACHIDING ROAD, PROCEED AND TURN RIGHT INTO MOLOTO ROAD, RIGHT INTO DENILTON TAXI RANK, OFFLOAD ONLY, PROCEED AND TURN RIGHT INTO MACHIDING MAIN TAXI RANK, OFFLOAD AND LOAD.

RETURN BACK USING SAME ROUTE:

7.1.1.8. DENNEBOOM STATION MAIN TAXI RANK (Origin), MAMELODI DENNEBOOM TAXI RANK (Destination) -GPTSH(MALLDTA)2003(1001MY1001KB00056749)FROM DENNEBOOM TAXI RANK LOAD AND PROCEED AND TURN RIGHT INTO TSAMAYA, PROCEED AND TURN RIGHT INTO BUFFERZONE SECTION, OFFLOAD AND LOAD, PROCEED TO IKAGENG SECTION, OFFLOAD AND LOAD, PROCEED TO EXTENTION 6, OFFLOAD AND LOAD ALL THE WAY, PROCEED TO EXTENTION 5, OFFLOAD AND LOAD.

RETURN ROUTE, FROM EXTENTION 5 TO DENNEBOOOM, FROM EXTENTION FIVE LOAD, RETURN USING THE SAME ROUTE, LOADING AND OFFLOADNG ALL THE WAY.

7.1.1.9. DENNEBOOM STATION MAIN TAXI RANK (Origin), Pretorius & Van Der Waldt (Pretorius & Van Der Waldt) (Destination) - GPTSH(MALLDTA)2002(1001MY1000L800056748)FROM DENNEBOOM STATION MAIN TAXI RANK, LOAD, TURN LEFT INTO MASAKHANE ROAD, PROCEED STRAIGHT INTO WATLOO ROAD, TURN RIGHT INTO PRETORIA STREET, PROCEED TO SILVERTON, OFFLOAD AND LOAD, PROCEED STRAIGHT INTO CHURCH STREET, OFFLOAD AND LOAD, PROCEED AND TURN RIGHT INTO VAN DER WALT STREET, OFFLOAD AND LOAD.

RETURN ROUTE:

FROM PRETORIA VAN DER WALT STREET INFORMAL TAXI, LOAD, TURN RIGHT INTO BOOM STREET, TURN RIGHT INTO PRINSLOO STREET, PROCEED AND TURN LEFT INTO CHURCH STREET,...PROCEED USING THE SAME ROUTE BACK TO DENNEBOOM STATION MAIN TAXI RANK.

7.1.1.1 DENNEBOOM STATION MAIN TAXI RANK (Origin), BELLE OMBRE MAIN TAXI RANK (Destination) -

GPTSH(MALLDTA)2001.A1(1001MY1001R900056746)FROM DENNEBOOM STATION MAIN TAXI RANK, LOAD, TURN LEFT INTO TSAMAYA ROAD, PROCEED INTO STORMVOEL ROAD, PROCEED TO WATLOO STATION, OFFLOAD AND LOAD, PROCEED TO EERSTERUS STATION, OFFLOAD AND LOAD, PROCEED TO EASTLY SHOPPING CENTER, OFFLOAD AND LOAD, PROCEED AND TURN LEFT INTO C.R SWART AVENUE, PROCEED INTO MICHEAL BRINK STREET, PROCEED TO VILLERIA, DROP OFF AN DLOAD, PROCEED TO GEZINA, DROP OFF AND LOAD, PROCEED AND TURN LEFT INTO HF VERWOERD 9TH AVENUE, DROP OFF AND LOAD, PROCEED TO BERSTERUS TO HF VERWOERD HOSPITAL, DROP OFF AND LOAD, RIGHT INTO DOCTOR SAVAGE ROAD, PROCEED TO HF VERWOERD HOSPITAL, DROP OFF AND LOAD, PROCEED AND TURN RIGHT INTO BLOED STREET, PROCEED TO PRINSLOO TAXI RANK, OFFLOA, PROCEED AND TURN RIGHT INTO JERUSALEM STREET, PROCEED AND TURN RIGHT INTO BOOM STREET, OFFLOAD, PROCEED TO MARABASTAD/BELLE OMBRE MAIN TAXI RANK, OFFLOAD AND LOAD,

RETURN ROUTE:

FROM MARABASTAD/BELLE OMBRE MAIN TAXI RANK, LOAD, TURN LEFT INTO BOOM STREET, TURN LEFT INTO VOORTEKKER ROAD, PROCEED AND TURN RIGHT INTO FREDERIKA STREET, OFFLOAD AND LOAD, TURN RIGHT INTO FRATES STRET, PROCEED AND TURN LEFT INTO MICHAEL BRINK STREET, OFFLOAD AND LOAD,...CONTINUE USING SAME ROUTE AS TAKEN WHEN COMING TO BELLE OMBRE, ALL THE WAY BACK TO DENNEBOOM STATIO MAIN TAXI RANK.

- 7.1.1.1 DENNEBOOM STATION MAIN TAXI RANK (Origin), MAMELODI DENNEBOOM TAXI RANK (Destination) -GPTSH(MALLDTA)2005(1001MY1001KB00056751)FROM DENNEBOOM TAXI RANK TURN RIGHT INTO TSAMAYA ROAD, PROCEED AND TURN RIGHT INTO SHILOVANE STREET, PROCEED AND TURN LEFT INTO HANS STRYDOM STREET, PROCEED AND TURN RIGHT INTO HECTOR PETERSON, PROCEED AND PASS PHASE 5 SECTION, PROCEED TO SECTION 11, OFFLOAD AND LOAD, PROCEED TO SECTION EXTENTION 22, OFFLOAD AND LOAD AFTER TRAFFIC CIRCLE MAKE A U-TURN INTO HECTOR PETERSON AND RETURN USING THE SAME ROUTE.
- 7.1.1.1 DENNEBOOM STATION MAIN TAXI RANK (Origin), BELLE OMBRE MAIN TAXI RANK (Destination) -GPTSH(MALLDTA)2001(1001MY1001R900056743)FROM DENNEBOOM STATION MAIN TAXI RANK, LOAD, TURN LEFT INTO TSAMAYA ROAD, PROCEED INTO STORMVOEL ROAD, PROCEED TO WATLOO STATION, OFFLOAD AND LOAD, PROCEED TO EERSTERUS STATION, OFFLOAD AND LOAD, PROCEED TO EASTLY SHOPPING CENTER, OFFLOAD AND LOAD, PROCEED AND TURN LEFT INTO C.R SWART AVENUE, PROCEED TO KILNER PARK SHOPPING CENTER, OFFLOAD AND LOAD, PROCEED AND TURN RIGHT INTO SOUTPANSBERG ROAD, OFFLOAD AND LOAD, PROCEED TO QUEENSWOOD SHOPPING CENTER, OFFLOAD AND LOAD, PROCEED TO RIETEN DALE OLD AGE HOSPITAL, OFFLOAD AND LOAD, PROCEED STRAIGHT INTO DOCTOR SAVAGE ROAD, TURN RIGHT INTO BLOED STREET, PROCEED TO BLOED STREET TAXI RANK, OFFLOAD, PROCEED AND TURN RIGHT INTO JERUSALEM STREET, OFFLOAD, TURN RIGHT INTO BOOM STREET, OFFLOAD, PROCEED TO MARABASTAD/BELLE OMBRE MAIN TAXI RANK, OFFLOAD AND LOAD, RETURN BACK USING THE SAME ROUTE.
- 7.1.1.1 Eerste Fabrieke (Eerste Fabrieke Station) (Origin), NELLMAPIUS MAIN TAXI RANK (Destination) -GPTSH(MALLDTA)2116(1000PP1001Q900195635)EERSTE FABRIEKE TAXI RANK TO LUSAKA VIA NELLMAPUIS From Eerste Fabrieke Taxi rank proceed turn left into Alwyn Street load and offload proceed into Traffic circle load and offload turn left into Hanstrydom road load and offload proceed turn right into Hatherley road load and offload proceed into Hatherley Cemetry and surrounding sections (Areas) load and offload turn and return back to Hanstrydom turn right proceed load and offload proceed turn right into Mohwelere Street load and offload proceed turn right to Hanstrydom proceed load and offload into Mahube Valley Maxcity proceed to StoffelPark load and offload return using the same route to Eerste Fabrieke Station.
- 7.1.1.1 DENNEBOOM STATION MAIN TAXI RANK (Origin), CENTURION CBD MAIN TAXI RANK (Destination) -GPTSH(MALLDTA)2117(1001MY1001U900195637)From DenneboomTaxi rank turn left into Tsamaya Road proceed at Masakhane Bridge ¡V turn left into Watloo road proceed and join Watermeyer road, turn right into N4 highway proceed and turn left into N1 Johannesburg highway ¡V proceed until John Vorster Drive offramp ¡V proceed until Lenchen Avenue North ¡V turn right and turn left into Centurion Taxi Rank and return (Back to Denneboom) turn into South street and turn left into Hendrick Verwoed (R25)street change into John Vorster drive Witbank and proceed / turn left into Watermeyer road ¡V change into Watloo road and turn left into Zasm road into Denneboom Taxi Rank. fæ ALTENATIVE ROAD FROM DENNEBOOM TO CENTURION TAXI RANK

From Denneboom Taxi rank turn left to Tsamaya road, proceed straight to Sternvoort Road ¡V turn left into Petrolium road, proceed, turn right to Watloo Road, turn left into Pretoria Road proceed and turn right into Hans Strydjom road ¡V proceed straight and join Delmas road join Littleton road ¡V turn right into Centurion Taxi rank ¡V offload and load turn right into Botha street, again go back to Denneboom Taxi Rank in Mamelodi using the same route. fæ ALTENATIVE ROAD FROM CENTURION TO DENNEBOOM TAXI RANK

Turn left into Botha Ave, proceed turn right into M10, left into Sunderland Ridge, proceed to M10 Garsfontein, proceed pass R21, proceed pass M29 proceed pass M57, proceed pass M50 Delmas Road, proceed pass M33 into Lynwood Ridge, proceed pass M30 into Menlyn proceed pass Gildah Street proceed pass S. T. Barnard Road proceed pass M11

Atterbury Road proceed pass M6 Onbekend Road, proceed pass Silverlake, proceed to Circle pass over N4 Witbank Highway turn into Pretoria Road, proceed turn left into Simon Vermoeten Road ¡V proceed into Watlooo Road and turn into right into Tsamaya Road into Denneboom Taxi Rank.

7.1.1.1 MAMELODI DENNEBOOM TAXI RANK (Origin), Daveyton Square (Daveyton Square) (Destination) -

GPTSH(MALLDTA) 2113(1001KB1000P610195630)From Mahube Maxcity Taxi Rank turn left into M8 proceed to Hans Strydom (Solomon Mahlangu) M10 road load and offload, pass Vista University load and offload proceed to Nellmaphius load and offload proceed to Trade Centre Six Fountains load and offload, proceed turn left into Graham road M6 (Onbekend), proceed pass Silverlakes offload and turn into R25 load and offload, proceed pass Wellbekend Police Station load and offload, turn left into R50 Delmas road proceed and turn right into Hollfontein road proceed into Ethwathwa proceed into Esselen street load and offload, proceed into the Circle turn left and proceed into SquareTaxi Rank load and offload using the same route back to Mamelodi Maxcity Taxi Rank.

On return:From Square Mall Taxi Rank turn right into Esselen street straight to the Circle Jan Heald street proceed straight to Kingsway road and turn right into Pretoria R51, proceed straight into M44 Bronkhorspruit road and turn left into Pamona M32, proceed straight into R24 and turn right, proceed into R21 to N1 North, proceed into N4 East ramp, proceed into Watermeyer off ramp North, proceed straight into Watloo road over Masakhane Bridge into Tsamaya turn right into Denneboom Taxi Rank load and offload, proceed into Tsamaya turn right and proceed to Mahube Maxcity Taxi Rank, turn back using the same route to Daveyton Square Taxi Rank.

From Square Mall Taxi Rank turn right into Esselen street straight to the Circle Jan Heald street proceed straight to Kingsway road and turn right straight to Springs road R51 turn right into M44 Bronkhorspruit road, turn left into M32 Pamona road, proceed into R23 and proceed into R21 to N1 North, proceed into Stormvoel offramp, proceed and turn right into Stormvoel road, proceed into baviaanspoort and turn left and proceed turn right into Eastlynn Satelite Taxi rank load and offload, proceed into Stormvoel road proceed load and offload pass Eersterust load and offload, proceed into Denlyn Satelite Taxi Rank load and offload, proceed into Tsamaya road turn right into Denneboom Taxi Rank load and offload, proceed to Mahube Maxcity Taxi Rank.

7.1.1.1 MAHUBE VALLEY (MAMELODI EAST) (Origin), CENTURION CBD MAIN TAXI RANK (Destination) -GPTSH(MALLDTA)2114(1000PR1001U900195631)From Mahube Maxcity Taxi Rank turn left to Hans Strydjom Road proceed turn left into Hector Peterson Avenue proceed to Lusaka at Trafic Circle on Konyane Street offload and load and get back to Hector Peterson Road proceed into Hector Peterson Avenue proceed past Kgarara Avenue on the left proceed past Tepanyeko Avenue on the right proceed pick - up at corner at Tshukudu street next to Victory General Dealer proceed past Meetsee - A - Bophelo Primary School on the right proceed past Benjamin Seema street proceed past Maswanganye street proceed past Benjamin Seema street on the right proceed Shubane Street on the left past Napasadi Street on the right proceed past the clinic on the left past Ndwandwa Street on the right past Rev. Smith Street on the right turn left into Hans Strydjom proceed past Shilovane Street proceed past Mohwelere street / Hintercand Avenue and Vista University Campus on the right proceed past Hartherland Landfill Road on the left proceed past Nellmapuis on the right proceed past Alwyn street on the right proceed past Pretoria road (104) proceed and turn right into the N4 Pretoria highway past Gateway industrial park on the right proceed to Simon Vermooten drive off- ramp on the left past Rousseau road off - ramp on the left past Watermeyer street off -ramp on the left proceed past CSIR on the left and turn left into the (N1) Johannesburg proceed past the King highway bridge proceed past Meiring Nause (M6) off - ramp on the laft proceed past Lynnwood road off- ramp on the left past Garsfontein road bridge (M10) proceed past Rigel Avenue off-ramp on the left proceed past OR Tambo International Airport (21) proceed at (M18) Botha Avenue. From (N1) Johannesburg South proceed on (M18) Botha Avenue and turn right into Alexandra roads proceed past Jean Avenue proceed past Agri company offices on the right offload and load proceed and turn left into john Vooster Drive (M17) proceed past the engine garage on the right proceed past the highveld Spar shopping centre on the right offload and load proceed past Golf Estate on the left offload and load proceed past Golf Estate on the left offload and load past Damelin College on the right on the right and proceed past Nellmapius Raod and turn right into South downs Mall drop off and load proceed and back with John Vooster Drive (M17) to the CBD Taxi Rank, Centurion Drop Off. RETURN JOURNEY

Pick- up from the CBD Taxi Rank in Centurion turn right into Lechen Avenue and turn right into South Street past Continental Tyres and Tiger Wheel and tyre and turn right into Heuwel Street proceed and turn left into John Vooster Drive 0(M17) proceed past the Centurion gate Mall and turn left into (N1) Polokwane Highway and proceed in the same route in reverse and drop – off Lusaka at the Traffic Circle on Kenyana street.

7.1.1.1 MAHUBE VALLEY (MAMELODI EAST) (Origin), Akasia (Northern Pretoria) (Destination) -

GPTSH(MALLDTA)2012A1(1000PR1201GG00195633)From Mamelodi East Taxi Rank (Mahube) turn left into Tsamaya Drive proceed at Balebogeng turn right into Cross Street proceed turn left into Ledwaba street proceed turn left into Sibande street proceed turn left into Tsomo Street proceed at the Traffic Circle turn left into Shabangu Street proceed at Maseko temporary allocated Taxi Rank load and turn right into Pitje Street proceed at Traffic Circle turn left into Sekhukhune Street proceed at Traffic Circle turn left into Maphalla Street proceed at Traffic Circle load and turn right into Denneboom Drive proceed turn right at Stormvoel Road proceed turn right Jan Cotzee Street proceed at Spar Shopping Centre offload proceed at Baviaan Road turn right proceed turn left into Zambezi Drive using our original Road to Akasia and back.

7.1.1.1 DENNEBOOM/MAMELODI EAST TAXI RANK (Origin), DENNEBOOM/MAMELODI MAIN TAXI RANK (Destination) -GPTSH(MALLDTA)2115(1001QA1001P900195634)Dennboom into Tsamaya road and turn left and proceed into Stormvoel road proceed and pass Eersterus load and offload and proceed straight to East Lynn load and offload and proceed into Traffic Circle turn right into Fry Street proceed and turn left into Benswart Street proceed into Cordonia street offload and load proceed into Waverley Mall load and offload turn left into Heritzog proceed into Frates road and

turn left load and offload proceed into Benswart Street turn right load and offload proceed into Voortrekker road load and offload proceed into Lavender road pass Wonderboom Junction load and offload proceed into D. F. Malan Drive proceed into Mayville mall load and offload using Van Rensberg road turn right Mansfield Ave proceed into Fred Nicholson Street load and offload proceed pass Eugen Marais Hospital load and offload proceed cross Voortrekker road load and offload turn right into Hendrick Verwoed Drive proceed and turn left into Benswart road load and offload proceed and turn left into Stormvoel road load and offload proceed pass EastLynn load and offload pass Eersterus load and offload proceed into Denneboom.

´4		5 2) MOROKWE STEVE LETSOALO 8511295846081	0152 CENTUR	8, SOSHANGUVE-WW, PRETORIA, ION METERED TAXI ASSOCIATION
4) not	available	New OL	5) 1 x 4 (Seating)	
6)			Gazette Number:	NMBTSHW112 (08 Jul 2019)
,	7.1.) Proposed List of Routes7.1.1.) Metered taxi			
 7.1.1.1. Area of Operation - THE CONVEYANCE OF METERED TAXI SERVICES. NATIONAL ROUTE CODE: BOARD ROUTE CODE:GPBRCMETCENTURION DESTINATION: To any where in the Republic of South Africa. ORIGIN: The operator is allowed to start the journey from a Holding / Parking area in CENTURION MALL in TSHWANE Metropolitan municipality. DESCRIPTION:Conveyance of Metered taxi type services passengers from any point within the boundaries of TSHWANE Metropolitan Municipality to any point within the Boundaries of the Republic of South Africa. TIME TABLES: Not applicable GPBRCMETCENTURION(1205MG1100HM00212833)THE CONVEYANCE OF METERED TAXI SERVICES. NATIONAL ROUTE CODE: BOARD ROUTE CODE:GPBRCMETCENTURION DESTINATION: To any where in the Republic of South Africa. ORIGIN: The operator is allowed to start the journey from a Holding / Parking area in CENTURION MALL in TSHWANE Metropolitan municipality. DESCRIPTION:Conveyance of Metered taxi type services passengers from any point within the boundaries of TSHWANE Metropolitan dunicipality to any point within the Boundaries of the Republic of South Africa. TIME TABLES: Not applicable 				

JOHANNESBURG

Address to which representations must be submitted: The Secretary, Local Road Transportation Board, Private Bag X12, Johannesburg, 2000, and the respective applicant.

Adres waarheen vertoë gerig moet word: Die Sekretaris, Plaaslike Padvervoerraad, Privaat Sak X12, Johannesburg, 2000, en die betrokke applikant.

Full particulars in respect of each application are open to inspection at the Local Road Transportation Board's office.

Volle besonderhede ten opsigte van elke aansoek lê ter insae by die Plaaslike Padvervoerraad se kantoor.

NMBTSHW113

- 1) ACGPGP0127425 2) M MOKWENE 7604240423089
- 4) not available 1 Minibus Permit to 1 Minibus OL
- 6)
- 3) BENONI, BENONI, BENONI, 1500 Benoni Taxi Association
- 5) 1 x 15 (Seating)
- Gazette Number: NMBTSHW113 (22 Jul 2019)

- 7.1.) Proposed List of Routes
- 7.1.1.) Minibus taxi-type service
- 7.1.1.1. DUNSWART STATION TAXI RANK (Origin), ATLAS TAXI RANK (Destination) -GPEMMBTA0123(1000P81000J400050998)FROM DUNSWART STATION TAXI RANK LOAD, TURN LEFT INTO COMMISIONER STREET, TURN RIGHT INTO MAIN REEF ROAD, TURN LEFT INTO EDWARD STREET DROP OFF AND LOAD, TURN RIGHT INTO SUNNYSIDE STREET DROP OFF AND LOAD, TURN RIGHT INTO LAKEFIELD ROAD DROP OFF AND LOAD, PROCEED STRAIGHT INTO MAIN REEF ROAD DROP OFF AND LOAD , TURN LEFT INTO FUELED STREET DROP OFF AND LOAD, PROCEED STRAIGHT INTO MERCURY STREET DROP OFF AND LOAD, PROCEED STRAIGHT INTO ATLAS TAXI RANK DROP OFF AND LOAD AND RETURN BACK SAME ROUTE TO DUNSWART STATION TAXI RANK.
- 7.1.1.2. BENONI STATION TAXI RANK (Origin), KEMPTON PARK STATION TAXI RANK (Destination) -GPEMMBTA0128(1000J41000P800051006)FROM BENONI STATION TAXI RANK LOAD,TURN LEFT INTO LURTON ROAD,TURN LEFT INTO LIVERPOOL ROAD,TURN RIGHT INTO HAPUR AVENUE,TURN LEFT INTO BUNYAN STREET ,PROCEED STRAIGHT INTO GREAT NORTH ROAD, POMONA M32,TURN LEFT INTO ALBERTROSS ROAD,TURN RIGHT INTO LANGHOVEN STREET,TURN LEFT INTO CENTRAL AVENUE, TURN LEFT INTO PRETORIA ROAD,TURN RIGHT INTO KEPMTON PARK STATION TAXI RANK DROP OFF AND LOAD AND RETURN BACK SAME ROUTE TO BENONI STATION TAXI RANK.
- 7.1.1.3. BENONI STATION TAXI RANK (Origin), OAKMORE STATION TAXI RANK (Destination) -GPEMMBTA0129(1000P81000OS00051007)FROM BENONI STATION TAXI RANK LOAD,TURN LEFT INTO LURTON ROAD,TURN LEFT INTO LIVERPOOL ROAD, TURN RIGHT INTO HARPUR AVENUE,TURN LEFT INTO BUNYAN STREET, PROCEED STRAIGHT INTO GREAT NORTH ROAD,TURN RIGHT INTO HIGH ROAD,PROCEED STRAIGHT INTO R23,TURN RIGHT INTO WORTHS STREET,TURN LEFT INTO OAKMORE STATION TAXI RANK DROP OFF AND LOAD AND RETURN BACK SAME ROUTE TO BENONI STATION TAXI RANK.
- 7.1.1.4. DAVEYTON MAIN TAXI RANK (Origin), APEX-INDUSTRIES TAXI RANK (Destination) -GPEMMBTA0130(1000J11000P500051009)FROM DAVEYTON TAXI RANK LOAD,TURN RIGHT INTO EISELEN STREET, PROCEED STRAIGHT INTO HEALD STREET,PROCEED STRAIGHT INTO DAVEYTON ROAD,TURN LEFT INTO MAIN REEF ROAD,TURN RIGHT INTO APEX ROAD DROP OFF AND LOAD,TURN LEFT INTO DE TROIT ROAD,TURN RIGHT INTO APEX STREET,IN APEX INDUSTRIES DROP OFF AND LOAD AND RETURN BACK SAME ROUTE TO DAVEYTON TAXI RANK.
- 7.1.1.5. LAKESIDE TAXI RANK (Lake Side Mall) (Origin), SEYISO & EISELEN STREET TEMPORARY ALLOCATED TAXI RANK (DAVEYTON) (Destination) - GPEMMBTA0103A1(1000P21000P800051265)FROM TEMPORARY ALLOCATED TAXI RANK NEXT TO LAKESIDE MALL IN BENONI LOAD,TURN LEFT INTO VOORTREKKER STREET,TURN LEFT INTO KEMPSTON STREET,TURN RIGHT INTO WILLSTEAD STREET,TURN LEFT INTO PRINCESS STREET,PROCEED STRAIGHT AND JOIN NEW MODDER ROAD,TURN LEFT INTO DAVEYTON ROAD,PROCEED STRAIGHT INTO HEALD STREET DROP OFF AND LOAD ,PROCEED STRAIGHT INTO MATHEWSON STREET DROP OFF AND LOAD,PROCEED STRAIGHT INTO BRITS STREET DROP OFF AND LOAD,U-TURN AT MATHEWSON STREET,TURN LEFT INTO SEHOKO STREET DROP OFF AND LOAD,PROCEED STRAIGHT INTO THONGA STREET DROP OFF AND LOAD, TURN LEFT INTO DUNGENI STREET DROP OFF AND LOAD,U-TURN AT DUNGENI STREET, INTO EISELEN STREET TEMPORARY ALLOCATED TAXI RANK DROP OFF AND LOAD,U-TURN AT DUNGENI STREET, INTO EISELEN STREET TEMPORARY ALLOCATED TAXI RANK DROP OFF AND LOAD AND RETURN BACK SAME ROUTE TO LAKESIDE TAXI RANK.
- 7.1.1.6. LAKESIDE TAXI RANK (Lake Side Mall) (Origin), SEYISO & EISELEN STREET TEMPORARY ALLOCATED TAXI RANK (DAVEYTON) (Destination) - GPEMMBTA0103A2(1000P21000P800051268)FROM TEMPORARY ALLOCATED TAXI RANK NEXT TO LAKESIDE MALL IN BENONI LOAD, TURN LEFT INTO VOORTREKKER STREET, TURN LEFT INTO KEMPSTON STREET, TURN RIGHT INTO WILLSTEAD STREET, TURN LEFT INTO PRINCESS STREET, PROCEED STRAIGHT AND JOIN NEW MODDER ROAD, TURN LEFT INTO DAVEYTON ROAD, PROCEED STRAIGHT INTO HEALD STREET DROP OFF AND LOAD, PROCEED STRAIGHT INTO MATHEWSON STREET DROP OFF AND LOAD, TURN LEFT INTO PHASWANA STREET DROP OFF AND LOAD, PROCEED STRAIGHT AND TURN RIGHT INTO SEHOKO STREET DROP OFF AND LOAD, PROCEED STRAIGHT AND OFF AND LOAD, PROCEED STRAIGHT INTO RHAMZA STREET DROP OFF AND LOAD, PROCEED STRAIGHT AND TURN RIGHT INTO GUMEDE STREET DROP- OFF AND LOAD, TURN LEFT INTO MOCKE STREET DROP OFF AND LOAD, TURN LEFT INTO EISELEN STREET DROP- OFF AND LOAD, PROCEED STRAIGHT AND TURN RIGHT INTO EISELEN STREET DROP-OFF AND LOAD, PROCEED STRAIGHT INTO EISELEN STREET DROP OFF AND LOAD, TURN LEFT INTO PHAMZA STREET DROP OFF AND LOAD, PROCEED STRAIGHT AND TURN RIGHT INTO GUMEDE STREET DROP- OFF AND LOAD, TURN LEFT INTO MOCKE STREET DROP OFF AND LOAD, TURN LEFT INTO EISELEN STREET DROP-OFF AND LOAD, PROCEED STRAIGHT INTO EISELEN STREET TEMPORARY ALLOCATED TAXI RANK DROP OFF AND LOAD AND RETURN BACK SAME ROUTE TO LAKESIDE MALL TAXI RANK(BENONI).
- 7.1.1.7. LAKESIDE TAXI RANK (Lake Side Mall) (Origin), SEYISO & EISELEN STREET TEMPORARY ALLOCATED TAXI RANK (DAVEYTON) (Destination) - GPEMMBTA0103A3(1000P21000P800051269)FROM TEMPORARY ALLOCATED TAXI RANK NEXT TO LAKESIDE MALL IN BENONI LOAD,TURN LEFT INTO VOORTREKKER STREET,TURN LEFT INTO KEMPSTON STREET,TURN RIGHT INTO WILLSTEAD STREET,TURN LEFT INTO PRINCESS STREET,PROCEED STRAIGHT AND JOIN NEW MODDER ROAD,TURN LEFT INTO DAVEYTON ROAD,PROCEED 1

STRAIGHT INTO HEALD STREET DROP OFF AND LOAD, TURN LEFT INTO NGOMANI STREET DROP OFF AND LOAD, TUN RIGHT INTO SIGALO STREET DROP OFF AND LOAD, TURN RIGHT INTI GIJA STREET DROP-OFF AND LOAD, PROCEED STRAIGHT INTO HLAKWANE STREET DROP OFF AND LOAD, PROCEED STRAIGHT AND TURN LEFT INTO TUTON STREET DROP-OFF AND LOAD, PROCEED STRAIGHT INTO EISELEN DROP OFF AND LOAD, PROCEED STRAIGHT INTO SEVISO AND EISELEN STREET TEMPORARY ALLCATED TAXI RANK DROP OFF AND LOAD AND RETURN BACK SAME ROUTE TO LAKESIDE MALL TAXI RANK(BENONI).

- 7.1.1.8. LAKESIDE TAXI RANK (Lake Side Mall) (Origin), SEYISO & EISELEN STREET TEMPORARY ALLOCATED TAXI RANK (DAVEYTON) (Destination) - GPEMMBTA0103A4(1000P21000P800051271)FROM TEMPORARY ALLOCATED TAXI RANK NEXT TO LAKESIDE MALL LOAD, TURN LEFT INTO VOORTREKKER STREET, TURN LEFT INTO KEMPSTON STREET, TURN RIGHT INTO WILLSTEAD STREET, TURN LEFT INTO PRINCESS STREET, PROCEED STRAIGHT AND JOIN NEW MODDE ROAD, TURN LEFT INTO DAVEYTON ROAD, PROCEED STRAIGHT INTO HEALD STREET DROP OFF AND LOAD, PROCEED STRAIGHT AND JOIN EISELEN STREET, TURN LEFT INTO MOCKE STREET DROP OFF AND LOAD, PROCEED STRAIGHT AND TURN LEFT INTO EISELEN STREET, PROCEED STRAIGHT INTO SEYISO AND EISELEN TEMPORARY ALLOCATED TAXI RANK DROP OFF AND LOAD, AND RETURN BACK SAME ROUTE TO LAKESIDE TAXI RANK.
- 7.1.1.9. LAKESIDE TAXI RANK (Lake Side Mall) (Origin), SEYISO & EISELEN STREET TEMPORARY ALLOCATED TAXI RANK (DAVEYTON) (Destination) - GPEMMBTA0103A5(1000P21000P800051272)FROM TEMPORARY ALLOCATED TAXI RANK NEXT TO LAKESIDE MALL IN BENONI LOAD,TURN RIGHT INTO VOORTREKKER STREET,PROCEED STRAIGHT AND JOIN 7TH STREET,TURN RIGHT INTO 5TH STREET,TURN LEFT INTO 2ND STREET DROP OFF AND LOAD,TURN RIGHT INTO ELEVENTH STREET DROP OFF AND LOAD,TURN LEFT INTO PRETORIA ROAD DROP OFF AND LOAD,TURN RIGHT INTO SPRINGS ROAD R51 DROP OFF AND LOAD,TURN RIGHT INTO CONCOURT STREET/SENTRAST STREET DROP OFF AND LOAD,TURN LEFT INTO TOTIUS STREET DROP OFF AND LOAD,TURN RIGHT AND JOIN SPRINGS ROAD DROP OFFAND LOAD,TURN RIGHT INTO KINGSWAY ROAD DROP OFF AND LOAD,TURN LEFT INTO HEALD STREET, DROP OFF AND LOAD,TURN RIGHT INTO KINGSWAY ROAD DROP OFF AND LOAD,TURN LEFT INTO HEALD STREET, DROP OFF AND LOAD AND PROCEED STRAIGHT INTO VARIOUS ALTERNATIVES,DROP OFF AND LOAD AND RETURN BACK TO LAKESIDE TAXI RANK.
- 7.1.1.1 DAVEYTON CENTRAL TAXI RANK (Origin), FARAMEYER HOSPITAL ROAD TAXI RANK (Destination) -GPEMMBTA0108(1000P81000KP00051280)FROM DAVEYTON CENTRAL TAXI RANK LOAD,PROCEED STRAIGHT INTO TURTON STREET,PROCEED STRAIGHT AND JOIN LURRIE ROAD,TURN LEFT INTO KERK STREET,PROCEED STRAIGHT INTO KINGSWAY ROAD, TURN RIGHT INTO PUTFONTEIN, PROCEED STRAIGHT INTO N12,TURN LEFT INTO TOM JONES STREET,TURN RIGHT INTO GREAT NORTH ROAD,TURN LEFT INTO MAIN ROAD,TURN RIGHT INTO BAILEY ROAD,PROCEED STRAIGHT AND JOIN MERCURY STREET,TURN RIGHT INTO SOUTHY STREET,PROCEED STRAIGHT INTO KEI STREET,PROCEED STRAIGHT INTO HOSPITAL ROAD TURN LEFT INTO HOSPITAL TAXI RANK DROP OFF AND LOAD AND RETURN BACK SAME ROUTE TO DAVEYTON CENTRAL TAXI RANK.
- 7.1.1.1 LAKESIDE TAXI RANK (Lake Side Mall) (Origin), NORTHMEAD TAXI RANK (Destination) -GPEMMBTA0109(1000P21000J400051281)FROM BENONI LAKESIDE TAXI RANK LOAD, PROCEED STRAIGHT INTO KEMPSTON STREET, TURN RIGHT INTO VOORTREKKER STREET, PROCEED STRAIGHT AND JOIN SEVENTH STREET, TURN RIGHT INTO WEBB STREET, PROCEED STRAIGHT AND JOIN HANNEKOM STREET, TURN LEFT INTO OAK STREET, PROCEED STRAIGHT AND JOIN BENONI ROAD, TURN RIGHT INTO QUEENSBERRY STREET DROP OFF AND LOAD, TURN LEFT AND TURN RIGHT INTO HIGH ROAD, PROCEED STRAIGHT INTO GREAT NORTH ROAD DROP OFF AND LOAD, TURN RIGHT INTO BAILEY STREET DROP OFF AND LOAD, PROCEED STRAIGHT INTO STOCKROSS STREET, PROCEED STRAIGHT INTO SOUTHY STREET DROP OFF AND LOAD, PROCEED STRAIGHT INTO MAIN ROAD, PROCEED STRAIGHT INTO NORTHMEAD TAXI RANK DROP OFF AND LOAD AND RETURN BACK SAME ROUTE BACK TO BENONI LAKESIDE TAXI RANK.
- 7.1.1.1 LAKESIDE TAXI RANK (Lake Side Mall) (Origin), FOURWAY STOP BP GARAGE TEMPORARY ALLOCATED TAXI RANK (BAPSFONTEIN) (Destination) - GPEMMBTA0110(1000P21000P800051282)FROM BENONI LAKESIDE TAXI RANK LOAD, TURN RIGHT INTO VOORTREKKER STREET, PROCEED AND JOIN SEVENTH STREET, TURN RIGHT INTO FIFTH STREET, TURN LEFT INTO PRETORIA ROAD, PROCEED STRAIGHT INTO BAPSFONTEIN FOURWAY STOP BP GARAGE TEMPORARY ALLOCATED TAXI RANK DROP OFF AND LOAD AND RETURN BACK SAME ROUTE TO BENONI LAKESIDE TAXI RANK.
- 7.1.1.1 NORTHMEAD MALL TAXI RANK (Origin), DAVEYTON MAIN TAXI RANK (Destination) -GPEMMBTA0139(1000J41000P800051300)FROM NORTHMEAD MALL TAXI RANK LOAD, PROCEED STRAIGHT INTO SECOND STREET, TURN LEFT INTO FIFTH STREET, TURN RIGHT INTO SNAKE ROAD, TURN LEFT INTO N12, OFF-RAMP AND TURN LEFT INTO R51 PAUL KRUGER ROAD, TURN RIGHT INTO KINGSWAY ROAD, TURN LEFT INTO HEALD ROAD DROP OFF AND LOAD, TURN LEFT INTO PASWANE STREET DROP OFF AND LOAD, TURN LEFT INTO NGOMANE STREET DROP OFF AND LOAD, TURN RIGHT INTO SEHOKO STREET DROP OFF AND LOAD, PROCEED STRAIGHT INTO SIGALO STREET DROP OFF AND LOAD ALONG THE ROUTE, PROCEED STRAIGHT INTO TONGA STREET DROP OFF ALONG THE ROUTE , PROCEED STRAIGHT INTO RAMZA STREET DROP OFF AND LOAD ALONG THE ROUTE, PROCEED STRAIGHT INTO RAMZA STREET DROP OFF AND LOAD ALONG THE ROUTE, PROCEED STRAIGHT INTO MOLOAD ALONG THE ROUTE, PROCEED STRAIGHT INTO TURTON STREET DROP OFF AND LOAD, PROCEED STRAIGHT INTO MOCKE STREET DROP OFF AND LOAD ALONG THE ROUTE, PROCEED STRAIGHT INTO MOCKE STREET DROP OFF AND LOAD ALONG THE ROUTE, PROCEED STRAIGHT INTO MOCKE STREET DROP OFF AND LOAD ALONG THE ROUTE, PROCEED STRAIGHT INTO MOCKE STREET DROP OFF AND LOAD ALONG THE ROUTE, PROCEED STRAIGHT INTO MOCKE STREET DROP OFF AND LOAD ALONG THE ROUTE, PROCEED STRAIGHT INTO MOCKE STREET DROP OFF AND LOAD ALONG THE ROUTE, PROCEED STRAIGHT INTO MOCKE STREET DROP OFF AND LOAD ALONG THE ROUTE, PROCEED STRAIGHT INTO MOCKE STREET DROP

LOAD, TURN RIGHT INTO INAMA STREET DROP OFF AND LOAD, TURN LEFT INTO EISELEN STREET DROP OFF AND LOAD ALONG THE ROUTE, PROCEED STRAIGHT INTO DAVEYTON MAIN TAXI RANK DROP OFF AND LOAD AND RETURN BACK SAME ROUTE TO NORTHMEAD MALL TAXI RANK.

- 7.1.1.1 DAVEYTON MAIN TAXI RANK (Origin), SPRINGS STATION MAIN TAXI RANK (Destination) -GPEMMBTA0142(1000P81000OS00051301)FROM DAVEYTON STATION TAXI RANK LOAD,TURN RIGHT INTO EISELEN STREET, PROCEED STRAIGHT INTO HEALD ROAD,TURN RIGHT INTO KINGSWAY ROAD,TURN LEFT INTO R51 PAUL KRUGER ROAD,TURN LEFT INTO FOURTH AVENUE DROP OFF AND LOAD,TURN RIGHT INTO FIRST AVENUE DROP OFF AND LOAD,TURN LEFT INTO FIRST STREET DROP OFF AND LOAD,PROCEED STRAIGHT INTO SPRINGS STATION TAXI RANK DROP OFF AND LOAD AND RETURN BACK SAME ROUTE TO DAVEYTON MAIN TAXI RANK.
- 7.1.1.1 DUNSWART STATION TAXI RANK (Origin), KINGSWAY TAXI RANK (Destination) -GPEMMBTA0151(1000J31000P500051302)FROM DUNSWART STATION TAXI RANK LOAD, TURN LEFT INTO LINCOLN STREET, TURN RIGHT INTO BENLEY STREET, TURN LEFT INTO READING ROAD, TURN LEFT INTO LANCASTER STREET, TURN LEFT INTO R23, TURN RIGHT INTO MAIN REEF ROAD, TURN LEFT INTO R29, TURN LEFT INTO R51, DROP OFF AND LOAD, TURN LEFT INTO KINGSWAY TAXI RANK DROP OFF LOAD AND RETURN BACK SAME ROUTE TO DUNSWART STATION TAXI RANK.
- 7.1.1.1 ACTONVILLE CIRCLE TAXI RANK (Origin), KINGSWAY TAXI RANK (Destination) -GPEMMBTA0153(1000BW1000P500051303)FROM ACTONVILLE CIRCLE TAXI RANK LOAD, PROCEED STRAIGHT INTO READING ROAD, TURN LEFT INTO LANCASTER ROAD, TURN LEFT INTO R23, TURN RTGHT INTO MAIN REEF ROAD, TURN LOEFT INTO R29, TURN LEFT INTO R51, DROP OFF AND LOAD, TURN LEFT INTO KINGSWAY TAXI RANK DROP OFF AND LOAD AND RETURN BACK SAME ROUTE TO ACTONVILLE CIRCLE TAXI RANK.
- 7.1.1.1 MAHAMBA TAXI RANK (Origin), KINGSWAY TAXI RANK (Destination) -GPEMMBTA0154(1000BX1000P500051304)FROM APEX INDUSTRIAL TEMPORARY ALLOCATED TAXI RANK LOAD, PROCEED STRAIGHT INTO APEX STREET, TURN RIGHT INTO DE TROIT ROAD, PROCEED STRAIGHT INTO APEX ROAD, TURN LEFT INTO MAIN REEF ROAD, TURN RIGHT INTO R29, TURN LEFT INTO R51 DROP OFF AND LOAD, TURN LEFT INTO KINGSWAY TAXI RANK DROP OFF AND LOAD AND RETURN BACK SAME ROUTE TO APEX INDUSTRIAL TEMPORARY ALLOCATED TAXI RANK.,
- 7.1.1.1 DAVEYTON CENTRAL TAXI RANK (Origin), ETWATWA EAST LASVEGAS TAXI RANK (Destination) -GPEMMBTA0158(1000P61001JI00051307)FROM DAVEYTON MAIN TAXI RANK LOAD, TURN LEFT INTO EISELEN STREET,TURN RIGHT INTO EISELEN STREET,TURN LEFT INTO KOPPIE MOTIBANG STREET DROP OFF AND LOAD,PROCEED STRAIGHT INTO LONDON CITY STREET DROP OFF AND LOAD,TURN LEFT INTO NGUNGUNYANE STREET DROP OFF AND LOD,TURN RIGHT ITO EMPILWENI STREET DROP OFF AND LOAD,PROCEED STRAIGHT INTO STATION STREET DROP OFF AND LOAD,TURN LEFT INTO EISELEN STREET DROP OFF AND LOAD,TURN LEFT INTO CHRIS HANI DRIVE DROP OFF AND LOAD, TURN RIGHT INTO MADIKIZELA ROAD DROP OFF AND LOAD,TURN RIGHT INTO GUINEA FOUL STREET DROP OFF AND LOAD,PROCEED STRAIGHT INTO MAIN STREET DROP OFF AND LOAD,TURN LEFT INTO EISELEN STREET DROP OFF AND LOAD TURN RIGHT INTO GUINEA FOUL STREET DROP OFF AND LOAD,PROCEED STRAIGHT INTO MAIN STREET DROP OFF AND LOAD,TURN LEFT INTO EISELEN STREET DROP OFF AND LOAD TURN RIGHT INTO ETWATWA EAST (LASVEGAS) TAXI RANK DROP OFF AND LOAD AND RETURN BACK SAME ROUTE TO DAVEYTON MAIN TAXI RANK.
- 7.1.1.1 BENONI STATION TAXI RANK (Origin), Polokwane Indian Centre Taxi rank (Destination) -GPEMM(BTA-LD)0137(1000P150023G10198710)BENONI STATION TAXI RANK TO POLOKWANE TAXI RANK FROM BENONI STATION TAXI RANK LOAD,TURN RIGHT INTO LUTON ROAD,TURN LEFT INTO LIVERPOOL STREET,TURN RIGHT INTO HARPUR STREET,TURN LEFT INTO BUNYAN STREET,PROCEED STRAIGHT AND JOIN GREAT NORTH,TURN RIGHT INTO HIGH ROAD,PROCEED STRAIGHT AND JOIN R23,TURN RIGHT INTO R21,OFF RAMP INTO NI NORTH,TURN LEFT INTO R101,PROCEED STRAIGHT AND PASS NABOOMSPRUIT,POTGIETERRUS,PROCEED STRAIGHT WITH R101, PROCEED STRAIGHT INTO POLOKWANE TOWNLANDS,TURN RIGHT INTO POLOKWANE TAXI RANK DROP OFF AND LOAD AND RETURN BACK SAME ROUTE TO BENONI STATION TAXI RANK.
- 7.1.1.2 BENONI STATION TAXI RANK (Origin), Kwamhlanga (Kwamahlanga) (Destination) -GPEMM(BTALD)0101(1000P18201D610198778)FROM BENONI STATION TAXI RANK LOAD, PROCEED STRAIGHT INTO LUTON ROAD, TURN LEFT INTO LIVERPOOL ROAD, TURN RIGHT INTO HARPUR AVENUE, TURN RIGHT INTO VOORTREKKER STREET, TURN LEFT INTO RANGEVIEW ROAD, PROCEED STRAIGHT AND JOIN SNAKE ROAD, PROCEED STRAIGHT AND JOIN PRETORIA ROAD, PROCEED STRAIGHT AND JOIN R25, BAPSFONTEIN ROAD, TURN LEFT INTO R568, PROCEED STRAIGHT INTO EKANGALA DROP OFF ALONG THE ROUTE, PROCEED STRAIGHT INTO KWAMHLANGA DROP OFF ALONG THE ROUTE, PROCEED STRAIGHT AND TURN RIGHT INTO KWA MHLANGA TAXI RANK DROP OFF AND LOAD AND RETURN BACK SAME ROUTE TO BENONI STATION TAXI RANK.
- 7.1.1.2 BENONI STATION TAXI RANK (Origin), Jane Furse Taxi rank(Ngwaritsi) (Destination) -GPEMM(BTALD)0143(1000P15000ZM10198782)FROM BENONI STATION RAXI RANK LOAD TURN LEFT INOT LUTON ROAD TURN RIGHT INTO LIVERPOOL ROAD TURN LEFT IOHARPUR STREET TURN RIGHT INO

VOORTREEKEER TURN LEFT IO SNAKE ROAD PROCEED STRAIGHT ADNJOIN PRETORIA ROAD PROCEED STRAIGHT INO BAPSFONTEIN R25 PROCEED STRAIGHT INTO BRONKHORSTSPRUIT PROCEES INO DENNILTON PROCEED STRAIGHT INO GROBLESDAL PROCEED INTO STRAIGHT INO MOTETEMA PROCEED STRAIGHT INO TEFELKOP PROCEED STRAIGHT INTO MOSTERLOOS PROCEED STRAIGHT INO VLEISBOOM (MALAITA) PROCEED STRAIGHT INO NEBO PROCEED STRAIGHT INO GLENCOWIE PROCEED STRAIGHT INTO JANE FURSE TAXI RANK DROP OFF AND LOAD AND RETURN BACK SME ROUTE TO BENONI STATION TAXI RANK. KRUGER ROAD R51 TURN LEFT INTO N12 WITBANK PROCEED STRAIGHT AND JOIN N4 TURN LEFT INTO R40 WHIT RIVER DROP OFF ALONG THE ROUTE PROCEED STRAIGHT WITH R40 TO RETURN BACK SAME ROUTE TO DAVEYTON CBD TAXI RANK.

7.1.1.2 BENONI STATION TAXI RANK (Origin), Piet Retief (Piet Retief) (Destination) -GPEMM(BTALD)0141(1000P18201I410198861)FROM BENONI STATION TAXI RANK LOAD, TURN LEFT INTO LUTON ROAD, TURN RIGHT INTO LIVERPOOL ROAD, TURN LEFT INTO LANCASTER ROAD, TURN LEFT INTO R23,TURN RIGHT INTO MAIN REEF ROAD, TURN RIGHT INTO R51,TURN LEFT INTO FOURTH STREET,TURN LEFT INTO R29,ERMELO ROAD,PROCEED STRAIGHT AND PASS BETHAL N17,PROCEED STRAIGHT INTO ERMELLO R29,PROCEED STRAIGHT AND TURN RIGHT INTO PIET RETIEF, TURN RIGHT INTO VOORTREKKER STREET INTO PIET RETIEF TAXI RANK DROP OFF AND LOAD AND RETURN BACK SAME ROUTE TO BENONI STATION TAXI RANK.

- 7.1.1.2 BENONI STATION TAXI RANK (Origin), Groblersdal (Groblersdal) (Destination) -GPEMM(BTALD)0169(1000P15201NM10198865)FROM BENONI STATION TAXI RANK LOAD, TURN LEFT INTO LUTON ROAD, TURN LEFT INTO LIVERPOOL ROAD, TURN RIGHT INTO HARPUR AVENUE, TURN RIGHT INTO VOORTREKKER STREET, TURN LEFT INTO R23, PROCEED STRAIGHT AND JOIN SNAKE ROAD, PROCEED STRAIGHT AND JOIN PRETORIA ROAD R25 (BAPSFONTEIN), PROCEED STRAIGHT AND PASS BRONKHORSPRUIT, PAS VERENA, PROCEED STRAIGHT AND PASS DENNILTON .TURNRIGHTITNO R25, PROCEED STRAIGHT AND JOIN VAN RIEBEECK STREET, TURN RIGHT INTO VOORTREKKER STREET, TURN LEFT INTO KLIP STREET INTO GROBLERSDAL TAXI RANK DROP OFF AND LOAD AND RETURN BACK SAME ROUTE TO BENONI STATION TAXI RANK.
- 7.1.1.2 BENONI STATION TAXI RANK (Origin), Vryheid Taxi Rank (Destination) -GPEMM(BTALD)1133(1000P12001A410198868)BENONI STATION TAXI RANK VRYHEID TAXI RANK FROM BENONI STATION TAXI RANK LOAD, TURN RIGHT INTO LUTON ROAD, TURN RIGHT INTO LIVERPOOL STREET. TURN LEFT INTO LANCASTER ROAD, TURN RIGHT INTO R23 HEIDELBURG ROAD, TURN LEFT INTO N3, TURN LEFT ITNO R23, PROCEED STRAIGHT INTO BALFOUR ROAD, PROCEED STRAIGHT INTO STANDERTON, TURN RIGHT INTO WALTER SISULU DRIVE, TURN LEFT INTO DR. NELSON MANDELA DRIVE, RETURN BACK TO R23, PROCEED STRAIGHT INTO DAN PIENAAR STREET IN VOLKRUST, TURN LEFT INTO JOUBERT STREET, TURN RIGHT INTO LAINGSNEK STREET, PROCEED STRAIGHT INTO N11, PROCEED STRAIGHT AND TURN RIGHT INTO ALLEN STREET IN NEW CASTLE, INTO NEWCASTLE TAXI RANK DROP OFF, TURN LEFT INTO ALLEN STREET, PROCEED STRAIGHT AND JOIN N11, PROCEED STRAIGHT AND TURN LEFT INTO R68, TURN LEFT INTO R621 PROCEED STRAIGHT INTO KARREL LANDMAN STREET TURN LEFT INTO VICTORIA STREET INTO DUNDEE TAXI RANK DROP OFF, PROCEED STRAIGHT INTO R34, PROCEED STRAIGHT AND PASS KNGSLEY, BLOODRIVER, PROCEED STRAIGHT INTO CHURH STREEET, TURNLEFT INTO VRYHEID TAXI RANK DROP OFF AND LOAD AND RETURN BACK SAME ROUTE TO BENONI STATION TAXI RANK.
- 7.1.1.2 BENONI STATION TAXI RANK (Origin), OAKMOOR A (OAKMOOR STATION) (Destination) -GPEMMBTA0121(1000P11000J00050997)FROM BENONI STATION TAXI RANK LOAD,TURN LEFT INTO LURTON ROAD,TURN LEFT INTO LIVERPOOL ROAD, TURN RIGHT INTO HARPUR AVENUE,TURN LEFT INTO BUNYAN STREET, PROCEED STRAIGHT INTO GREAT NORTH ROAD,TURN RIGHT INTO HIGH ROAD,PROCEED STRAIGHT INTO R23,TURN RIGHT INTO WORTHS STREET,TURN LEFT INTO OAKMORE STATION TAXI RANK DROP OFF AND LOAD AND RETURN BACK SAME ROUTE TO BENONI STATION TAXI RANK.
- 7.1.1.2 LAS VEGAS TAXI RANK (ETWATWA) (Origin), SPRINGS STATION MAIN TAXI RANK (Destination) -GPEMMBTA0132(1000BX1000P500050993)FROM LASVEGAS TAXI RANK (ETWATWA) LOAD,TURN LEFT INTO EISELEN STREET,TURN RIGHT INTO R555, PROCEED STRAIGHT INTO PANSY STREET,PROCEED STRAIGHT INTO MAIN WELGEDACHT DROP OFF AND LOAD,TURN LEFT INTO R29 SPRINGS ROAD DROP OFF AND LOAD,TURN RIGHT INTO SECOND STREET DROP OFF AND LOAD,PROCEED STRAIGHT INTO SPRINGS STATION TAXI RANK DROP OFF AND LOAD AND RETURN BACK SAME ROUTE TO LASVEGAS TAXI RANK(ETWATWA).
- 7.1.1.2 LAKESIDE TAXI RANK (Lake Side Mall) (Origin), DUNGENI (Daveyton) (Destination) -GPEMMBTA0102(1000P21383T900050992)FROM LAKESIDE MALL TAXI RANK LOAD, TURN LEFT INTO VOORTREKKER STREET, TURN LEFT INTO KEMPSTON STREET, TURN RIGHT INTO WILLSTEAD STREET, TURN LEFT INTO PRINCESS STREET, PROCEED STRAIGHT AND JOIN NEW MODDE ROAD, TURN LEFT INTO DAVEYTON ROAD, PROCEED STRAIGHT INTO HEALD STREET DROP OFF AND LOAD , PROCEED STRAIGHT INTO MATHEWSON STREET DROP OFF AND LOAD, PROCEED STRAIGHT INTO BRITS STREET DROP OFF AND LOAD, U-TURN AT MATHEWSON STREET, TURN LEFT INTO SEHOKO STREET DROP OFF AND LOAD, PROCEED

STRAIGHT INTO THONGA STREET DROP OFF AND LOAD, TURN LEFT INTO DUNGENI STREET DROP OFF AND LOAD,U-TURN AT DUNGENI STREET, INTO EISELEN STREET DROP OFF AND LOAD AND RETURN BACK SAME ROUTE TO LAKESIDE TAXI RANK.

- 7.1.1.2 BENONI STATION TAXI RANK (Origin), BARCELONA TAXI RANK (Destination) -GPEMMBTA0119(1000P11000PD00050981)FROM BENONI STATION TAXI RANK LOAD, TURN LEFT INTO LURTON ROAD, TURN LEFT INTO LIVERPOOL ROAD, TURN RIGHT INTO HAPUR AVENUE, TURN LEFT INTO BUNYAN STREET, TURN RIGHT INTO N12, OFF-RAMP AND TURN LEFT INTO PUTFONTEIN ROAD DROP OFF AND LOAD, TURN LEFT INTO R51 DROP OFF AND LOAD, PROCEED STRAIGHT INTO DURANT ROAD DROP OFF AND LOAD, PROCEED STRAIGHT INTO MORGAN TEBATABA ROAD DROP OFF AND LOAD, PROCEED STRAIGHT INTO BARCELONA TAXI RANK DROP OFF AND LOAD AND RETURN BACK SAME ROUTE TO BENONI STATION TAXI RANK,
- 7.1.1.2 DAVEYTON MAIN TAXI RANK (Origin), OAKMORE STATION TAXI RANK (Destination) -GPEMMBTA0118(1000J21000J300050980)FROM DAVEYTON MAIN TAXI RANK LOAD, TURN RIGHT INTO EISELEN STREET, PROCEED STRAIGHT INTO HEALD STREET, TURN RIGHT INTO KINGSWAY ROAD, TURN RIGHT INTO R51, TURN LEFT INTO SPRINGS ROAD, PROCEED STRAIGHT AND TURN RIGHT INTO PRETORIA ROAD, TURN LEFT INTO PUTFONTEIN ROAD, TURN RIGHT INTO R23, TURN RIGHT INTO OLD PRETORIA ROAD, TURN LEFT INTO OAKMOOR STATION TAXI RANK DROP OFF AND LOAD AND RETURN BACK SAME ROUTE TO DAVEYTON MAIN TAXI RANK.
- 7.1.1.3 BENONI STATION TAXI RANK (Origin), PRETORIA BOSMAN STATION TAXI RANK (Destination) -GPEMMBTA0114(1000P71000L810050975)FROM BENONI STATION TAXI RANK LOAD,PROCEED STRAIGHT INTO LURTON ROAD, TURN LEFT INTO LIVERPOOL STREET,TURN RIGHT INTO HARPUR AVENUE,TURN LEFT INTO BUNYAN STREET,PROCEED STRAIGHT AND JOIN GREAT NORTH ROAD,TURN RIGHT INTO HIGH ROAD,PROCEED STRAIGHT AND JOIN R25 (OLIFANTS ROAD) TURN RIGHT INTO FREEWAY R21,PROCEED STRAIGHT INTO MANDELA DRIVE ,TURN LEFT INTO BOSMAN STREET, PROCEED STRAIGHT INTO BOSMAN STATION TAXI RANK DROP OFF AND LOAD AND RETURN BACK SAME ROUTE TO BENONI TAXI RANK.
- 7.1.1.3 BARCELONA TAXI RANK (Origin), DUNSWART STATION TAXI RANK (Destination) -GPEMMBTA0111(1000P81000J100050971)FROM BARCELONA TAXI RANK LOAD, PROCEED STRAIGHT INTO ETWATWA WEST TAXI RANK LOAD,PROCEED STRAIGHT INTO KOPIE MOTEBANG AVENUE,TURN RIGHT INTO HOLLFONTEIN ROAD,TURN RIGHT INTO N12,OFF RAMP INTO ATLAS ROAD, TURN RIGHT INTO COMMISIONER STREET,PROCEED STRAIGHT INTO DUNSWARD STATION TAXI RANK DROP OFF AND LOAD AND RETURN BACK SAME ROUTE TO BARCELONA TAXI RANK.

1) ACGPGP0127570 2) N.T. MABUZA 7909230762085 3	3) 258 SELINA STREET, PALM SPRINGS, JOHANNESBUEG, 2010 JOHANNESBURG BENONI BRAKPAN SPRINGS SECUNDA WITBANK TAXI ASSOCIATION
4) not available1 Minibus Permit to 1 Minibus OL6)	5) 1 x 15 (Seating) Gazette Number: NMBTSHW113 (22 Jul 2019)

7.1.) Proposed List of Routes

7.1.1.) Minibus taxi-type service

7.1.1.1. JOHANNESBURG PARK CITY MAIN TAXI RANK (Origin), Embalenhle taxi rank(Secunda) (Destination) -GPCOJ(JBBSSWTA)2803.A1(1001S08000XJ10120850)FROM JOHANNESBURG PARK CITY TAXI RANK LOAD,TURN RIGHT INTO WANDERERS STREET,TURN RIGHT INTO DE VILLIERS STREET,TURN LEFT INTO LOVEDAY STREET,TURN LEFT INTO PRESIDENT STREET,TURN RIGHT INTO VON WIELLIGH STREET,PROCEED STRAIGHT INTO ROSSETENVILLE ROAD,TURN LEFT INTO R77,PROCEED STRAIGHT AND TURN LEFT INTO LEANDRA ROAD,TURN RIGHT INTO ERMELO ROAD, ALONG THE ROUTE DROP OFF,PROCEED STRAIGHT INTO KINGROSS DROP OFF ALONG THE ROUTE,PROCEEED STRAIGHT INTO EMBALENHLE BLUE TAXI RANK DROP OFF AND LOAD. RETURN BACK SAME ROUTE UNTIL ROSSETENVILLE ROAD OFF RAMP,PROCEED STRAIGHT INTO VON

WILLIEGH STREET, PROCEED STRAIGHT INTO VON WILLIEGH STREET, PROCEED STRAIGHT INTO KLEIN STREET, TURN LEFT INTO PLEIN STREET, TURN RIGHT INTO RISSIK STREET, TURN RIGHT INTO DE VILLIERS STREET, TURN LEFT INTO WANDERERS STREET PROCEED STRAIGHT INTO JOHANNESBURG PARK CITY TAXI RANK.

7.1.1.2. JOHANNESBURG PARK CITY MAIN TAXI RANK (Origin), Embalenhle taxi rank(Secunda) (Destination) -GPCOJ(JBBSSWTA)2803(1001S08000XJ10120849)FROM JOHANNESBURG PARK CITY TAXI RANK LOAD,TURN RIGHT INTO WANDERERS STREET,TURN RIGHT INTO DE VILLIERS STREET,TURN LEFT INTO LOVEDAY STREET,TURN LEFT INTO PRESIDENT STREET,TURN RIGHT INTO VON WIELLIGH STREET,PROCEED STRAIGHT INTO ROSSETENVILLE ROAD, TURN LEFT INTO R77, PROCEED STRAIGHT AND TURN RIGHT INTO STANDERTON ROAD, PROCEED STRAIGHT AND TURN LEFT INTO LESSLEY GOLD MINE ROAD, PROCEED STRAIGHT AND TURN RIGHT INTO EMBALENTLE TAXI RANK DROP OFF AND LOAD. RETURN BACK SAME ROUTE UNTIL ROSSETENVILLE ROAD OFF RAMP, PROCEED STRAIGHT INTO VON

WILLIEGH STREET, PROCEED STRAIGHT INTO KLEIN STREET, TURN LEFT INTO PLEIN STREET, TURN RIGHT INTO RISSIK STREET, TURN RIGHT INTO DE VILLIERS STREET, TURN LEFT INTO WANDERERS STREET PROCEED STRAIGHT INTO JOHANNESBURG PARK CITY TAXI RANK.

7.1.1.3. JOHANNESBURG PARK CITY MAIN TAXI RANK (Origin), Witbank (Witbank) (Destination) -GPCOJ(JBBSSWTA)2804.A1(1001S08203FF10120481)FROM JOHANNESBURG PARK CITY TAXI RANK LOAD,TURN RIGHT INTO WANDERERS STREET,TURN RIGHT INTO DE VILLIERS STREET,TURN RIGHT INTO RISSIK STREET,TURN RIGHT INTO SMITH STREET,PROCEED STRAIGHT INTO SARATOGA, PROCEED STRAIGHT INTO CHARLTON TERRACE BEREA ROAD,PROCEED STRAIGHT INTO HOME STEAD STREET,PROCEED STRAIGHT INTO OBSERVATORY STREET,TURN LEFT INTO N12,TURN LEFT INTO BALMORAL OFF RAMP,PROCEED STRAIGHT AND TURN RIGHT INTO OGIES,ALONG THE ROUTE DROP OFF,PROCEED STRAIGHT INTO BLACK HILL,PROCEED STRAIGHT INTO WITBANK,PROCEED STRAIGHT AND TURN LEFT INTO EIDIE STREET,TURN RIGHT INTO ESCOMBE STREET, PROCEED STREET INTO WITBANK LONG DISTANCE TAXI RANK DROP OFF AND LOAD.

RETURN ROUTE:FROM THE RANK TURN RIGHT INTO ESCOMBE STREET,TURN RIGHT INTO O. R. TAMBO ROAD,TURN RIGHT INTO R22,PROCEED STRAIGHT AND PASS EASTGATE SHOPPING MALL,PROCEED STRAIGHT INTO BROADWAY,PROCEED STRAIGHT INTO BEZUIDENHOUT STREET,PROCEED STRAIGHT INTO COMMISSIONER STREET,TURN RIGHT INTO VON WILLIEGH STREET,PROCEED STRAIGHT INTO KLEIN STREET,TURN LEFT INTO PLEIN STREET,TURN RIGHT INTO RISSIK STREET,TURN RIGHT INTO DE VILLIERRS STREET,TURN LEFT INTO WANDERERS STREET,PROCEED STRAIGHT INTO JOHANNESBURG PARK CITY TAXI RANK.

7.1.1.4. JOHANNESBURG PARK CITY MAIN TAXI RANK (Origin), Witbank (Witbank) (Destination) -GPCOJ(JBBSSWTA)2804(1001S08203FF10120478)FROM JOHANNESBURG PARK CITY TAXI RANK LOAD, TURN RIGHT INTO WANDERERS STREET, TURN RIGHT INTO DE VILLIERS STREET, TURN RIGHT INTO RISSIK STREET, TURN ROGHT INTO SMITH STREET, PROCEED STRAIGHT INTO SARATOGA, PROCEED STRAIGHT INTO CHARLTON TERRACE BEREA ROAD, PROCEED STRAIGHT INTO HOME STEAD STREET, PROCEED STRAIGHT INTO OBSERVATORY STREET, TURN LEFT INTO N12, TURN LEFT INTO KLIPFONTEIN OF RAMP, PROCEED STRAIGHT INTO O.R. TAMBO STREET, TURN LEFT INTO ESCOMBE STREET, PROCEED STRAIGHT INTO WITBANK LONG DISTANCE TAXI RANK.

1) AOGPGP0125910	2) RITZ SHUTTLE AND TOUR SE	RVICES3) 32 DOREEN STREET REDS EXT 5, CENTURION,
7	(PTY) LTD 2018/392805/07	TSHWANE, 0157
4) not available	New OL	5) 1 x 15 (Seating)

6)

- 7.1.) Proposed List of Routes
- 7.1.1.) Educational Transport
- 7.1.1.1. Pretoria (Origin), Pretoria (Destination) GPBRCCHARTER02(1100HM1100HM00210425)THE CONVEYANCE OF : CHARTER TYPE SERVICES.

NATIONAL ROUTE CODE:

BOARD ROUTE CODE: GPBRCCHARTER02

DESTINATION: To points with a common destination within the boundaries of the Republic of South Africa and back to points within the province of Gauteng.

Gazette Number: NMBTSHW113 (22 Jul 2019)

ORIGIN: From points situated within the Province of Gauteng.

DESCRIPTION: Trips must be between points situated within the Province of Gauteng to points with a common destination within the boundaries of the Republic of South Africa and transporting the same group back to the starting points within the Province of Gauteng.

TIME-TABLE: Pre-arranged trips.

SERVICE CONDITIONS IMPOSED BY GAUTENG PROVINCIAL REGULATORY ENTITY :

1. This operating license is subject to all relevant provisions of the National Land Transport Act 05 of 2009, the National Land Transport Regulations of 2009, the Regulations of Gauteng Public Transport Regulatory Entity of 2011, National Road Traffic Act 93 of 1996, Regulations in terms of the National Road Traffic Act, 1996 and all the by-laws relevant to the local authority within the applicant's area of operation.

2. A valid certificate of fitness (COF) must be submitted to the Gauteng Provincial Regulatory Entity on an annual basis, that is, one year from the date of issue.

3. The vehicle that was approved for the operations shall not be altered without the approval of the Gauteng Provincial Regulatory Entity.

4. The distinguishing mark issued with the operating licence must be displayed on the vehicle at all times in the manner prescribed.

5. This service is for the conveyance of groups of passengers on pre-arranged trips including special events with a chauffer driven vehicle.

6. A "special event" means a cultural, marriage, funerals, religious, sporting (supporters or participants), recreational event, or any entertainment, conference, exhibition or show, which is to occur or be held on a specific day or a number of specific consecutive days at a predetermined venue or venues.

7. The vehicle must be marked in the prescribed manner.

8. In the case of a long distance service the holder must keep in the vehicle a complete passenger list as prescribed, namely, name of passenger, contact person, contact number and address. 9. The authority and conditions contained herein may be reviewed at any time. NOTE: THESE CONDITIONS MUST BE DISPLAYED WITHIN THE VEHICLE AT ALL TIMES. 7.1.1.2. Area of Operation - THE CONVEYANCE OF EDUCATION SERVICES: NATIONAL ROUTE CODE: BOARD ROUTE CODE: RASBRCEDURITZ DESTINATION: To Schools and other Places of Learning at LAUDIUM HEIGHTS Primary School within TSHWANE Metropolitan Municipality. ORIGIN: From residential areas in and around LAUDIUM in Tshwane Metropolitan Municipality. DESCRIPTION: The Education service is specifically for the conveyance of learners, students, pre-school children, and supervisors between places of residence (their) and Education, institutions. TIME TABLES: The schedules for this service are as follows: DEPARTURE TIMES: 06:00 AM - 07:00 AM RETURN TIMES: 14:30 PM- 16:45 PM ROUTE DESCRIPTION: Conveyance of SCHOOLAR/EDUCATION type service passengers from residential areas within Tshwane Metropolitan. -RASBRCEDURITZ(GPRASBRCEDURI0296593)THE CONVEYANCE OF EDUCATION SERVICES: NATIONAL ROUTE CODE: BOARD ROUTE CODE: RASBRCEDURITZ DESTINATION: To Schools and other Places of Learning at LAUDIUM HEIGHTS Primary School within TSHWANE Metropolitan Municipality. ORIGIN: From residential areas in and around LAUDIUM in Tshwane Metropolitan Municipality. DESCRIPTION: The Education service is specifically for the conveyance of learners, students, pre-school children, and supervisors between places of residence (their) and Education, institutions. TIME TABLES: The schedules for this service are as follows: DEPARTURE TIMES: 06:00 AM - 07:00 AM RETURN TIMES: 14:30 PM- 16:45 PM ROUTE DESCRIPTION: Conveyance of SCHOOLAR/EDUCATION type service passengers from residential areas within Tshwane Metropolitan.

7.1.2.) Charter service

7.1.2.1. Pretoria (Origin), Pretoria (Destination) - GPBRCCHARTER02(1100HM1100HM00210425)THE CONVEYANCE OF : CHARTER TYPE SERVICES.

NATIONAL ROUTE CODE:

BOARD ROUTE CODE: GPBRCCHARTER02

DESTINATION: To points with a common destination within the boundaries of the Republic of South Africa and back to points within the province of Gauteng.

ORIGIN: From points situated within the Province of Gauteng.

DESCRIPTION: Trips must be between points situated within the Province of Gauteng to points with a common destination within the boundaries of the Republic of South Africa and transporting the same group back to the starting points within the Province of Gauteng.

. TIME-TABLE: Pre-arranged trips.

SERVICE CONDITIONS IMPOSED BY GAUTENG PROVINCIAL REGULATORY ENTITY :

1. This operating license is subject to all relevant provisions of the National Land Transport Act 05 of 2009, the National Land Transport Regulations of 2009, the Regulations of Gauteng Public Transport Regulatory Entity of 2011, National Road Traffic Act 93 of 1996, Regulations in terms of the National Road Traffic Act, 1996 and all the by-laws relevant to the local authority within the applicant's area of operation.

2. A valid certificate of fitness (COF) must be submitted to the Gauteng Provincial Regulatory Entity on an annual basis, that is, one year from the date of issue.

3. The vehicle that was approved for the operations shall not be altered without the approval of the Gauteng Provincial Regulatory Entity.

4. The distinguishing mark issued with the operating licence must be displayed on the vehicle at all times in the manner prescribed.

5. This service is for the conveyance of groups of passengers on pre-arranged trips including special events with a chauffer driven vehicle.

6. A "special event" means a cultural, marriage, funerals, religious, sporting (supporters or participants), recreational event, or any entertainment, conference, exhibition or show, which is to occur or be held on a specific day or a number of specific consecutive days at a predetermined venue or venues.

The vehicle must be marked in the prescribed manner.

8. In the case of a long distance service the holder must keep in the vehicle a complete passenger list as prescribed, namely, name of passenger, contact person, contact number and address.

9. The authority and conditions contained herein may be reviewed at any time.

NOTE: THESE CONDITIONS MUST BE DISPLAYED WITHIN THE VEHICLE AT ALL TIMES.

1) AOGPGP0126811 2) RICHARD ABRAHAM MASOTE

3) STAND 3713, WINTERVELD EXT 2, TSHWANE, 0198 7

2 6008215864080

4) not available New OL

6)

5) 1 x 11 (Seating) Gazette Number: NMBTSHW113 (22 Jul 2019)

7.1.) Proposed List of Routes

7.1.1.) Educational Transport

7.1.1.1. Area of Operation - THE CONVEYANCE OF EDUCATION SERVICES: NATIONAL ROUTE CODE: BOARD ROUTE CODE: RASBRCEDUMASO DESTINATION: To Schools and other Places of Learning at HLANGANANI SECONDARY SCHOOL within TSHWANE Metropolitan Municipality. ORIGIN: From residential areas in and around KARENPARK in Tshwane Metropolitan Municipality. DESCRIPTION: The Education service is specifically for the conveyance of learners, students, pre-school children, and supervisors between places of residence (their) and Education, institutions. TIME TABLES: The schedules for this service are as follows: DEPARTURE TIMES: 06:00AM - 07:45 AM RETURN TIMES: 1430 PM- 15:30PM ROUTE DESCRIPTION: Conveyance of SCHOOLAR/EDUCATION type service passengers from residential areas within Tshwane Metropolitan -RASBRCEDUMASO(GPRASBRCEDUMA0309643)THE CONVEYANCE OF EDUCATION SERVICES: NATIONAL ROUTE CODE: BOARD ROUTE CODE: RASBRCEDUMASO DESTINATION: To Schools and other Places of Learning at HLANGANANI SECONDARY SCHOOL within TSHWANE Metropolitan Municipality ORIGIN: From residential areas in and around KARENPARK in Tshwane Metropolitan Municipality. DESCRIPTION: The Education service is specifically for the conveyance of learners, students, pre-school children, and supervisors between places of residence (their) and Education, institutions. TIME TABLES: The schedules for this service are as follows: DEPARTURE TIMES: 06:00AM - 07:45 AM RETURN TIMES: 1430 PM- 15:30PM ROUTE DESCRIPTION: Conveyance of SCHOOLAR/EDUCATION type service passengers from residential areas within Tshwane Metropolitan

7.1.2.) Charter service

7.1.2.1. Pretoria (Origin), Pretoria (Destination) - GPBRCCHARTER02(1100HM1100HM00210425)THE CONVEYANCE OF : CHARTER TYPE SERVICES.

NATIONAL ROUTE CODE:

BOARD ROUTE CODE: GPBRCCHARTER02

DESTINATION: To points with a common destination within the boundaries of the Republic of South Africa and back to points within the province of Gauteng.

ORIGIN: From points situated within the Province of Gauteng.

DESCRIPTION: Trips must be between points situated within the Province of Gauteng to points with a common destination within the boundaries of the Republic of South Africa and transporting the same group back to the starting points within the Province of Gauteng.

TIME-TABLE: Pre-arranged trips.

SERVICE CONDITIONS IMPOSED BY GAUTENG PROVINCIAL REGULATORY ENTITY :

1. This operating license is subject to all relevant provisions of the National Land Transport Act 05 of 2009, the National Land Transport Regulations of 2009, the Regulations of Gauteng Public Transport Regulatory Entity of 2011, National Road Traffic Act 93 of 1996, Regulations in terms of the National Road Traffic Act, 1996 and all the by-laws relevant to the local authority within the applicant's area of operation.

2. A valid certificate of fitness (COF) must be submitted to the Gauteng Provincial Regulatory Entity on an annual basis, that is, one year from the date of issue.

3. The vehicle that was approved for the operations shall not be altered without the approval of the Gauteng Provincial Regulatory Entity.

4. The distinguishing mark issued with the operating licence must be displayed on the vehicle at all times in the manner prescribed.

5. This service is for the conveyance of groups of passengers on pre-arranged trips including special events with a chauffer driven vehicle.

6. A "special event" means a cultural, marriage, funerals, religious, sporting (supporters or participants), recreational event, or any entertainment, conference, exhibition or show, which is to occur or be held on a specific day or a number of specific consecutive days at a predetermined venue or venues.

7. The vehicle must be marked in the prescribed manner.

8. In the case of a long distance service the holder must keep in the vehicle a complete passenger list as prescribed, namely, name of passenger, contact person, contact number and address.

9. The authority and conditions contained herein may be reviewed at any time.

NOTE: THESE CONDITIONS MUST BE DISPLAYED WITHIN THE VEHICLE AT ALL TIMES.

1) AOG 1	PGP0126838 2) ELIZABETH MMASOPENG MFULWA 6004121088088		DUCATION TRANSPORT SERVICES
 4) not a 6) 	available New OL	5) 1 x 9 (Seating) Gazette Number:	NMBTSHW113 (22 Jul 2019)
71) Pr	roposed List of Routes		
,	Educational Transport		
,	Educational Transport Mabopane (Pretoria Rural) (Origin), Pretoria Univ & Sci RASGPBRCEDUMETSA(12062J1205NN00264696)TH NATIONAL ROUTE CODE: BOARD ROUTE CODE: RASGPBRCEDUMETSA DESTINATION: To Schools and other Places of Learni ORIGIN: From residential areas in and around MABOP DESCRIPTION: The Education service is specifically for supervisors between places of residence (their) and Ed TIME TABLES: The schedules for this service are as for DEPARTURE TIMES: 05H00AM – 07h00AM RETURN TIMES: 14H00PM - 17H00PM DETAILED ROUTE DESCRIPTION: Conveyance of Learners / Students from residential area Tshwane Metropolitan Municipality and return the same SERVICE CONDITIONS IMPOSED BY THE GAUTENA 1. This operating license is subject to all relevant provis Land Transport Regulations of 2009, and the Regulation National Road Traffic Act 93 of 1996, Regulations in terrelevant to the local authorities where the operator oper 2. A valid certificate of fitness (COF) must be submitted of issue. 3. The distinguishing mark issued with the operating licer prescribed. 4. The operator is also allowed to transport individuals of their educational institution on unscheduled trips that and 5. The holder of this operating licence must have in the	IE CONVEYANCE O Ing within TSHWANE ANE in Tshwane Me or the conveyance of lucation, institutions. Illows: eas within Mabopane e route in reverse. G PROVINCIAL REG sions of the National I ns of Gauteng Public rms of the National R rates. I to the Board on an a ence must be display or groups of passeng re concerned exclusiv	F EDUCATION SERVICES: Metropolitan Municipality. tropolitan Municipality. learners, students, pre-school children, and to place of Learning or schools within City GULATORY ENTITY: Land Transport Act 05 of 2009, the National transport Regulatory Entity of 2011, oad Traffic Act, 1996 and all the by-laws annual basis, that is, one year from the date red on the vehicle at all times in the manner vers (Learners and educators) to and from vely with education-related activities.
	name, contact person, contact number and address of 6. The vehicle that was approved for the operations sha approval. NOTE: THESE CONDITIONS MUST BE DISPLAYED	all not be altered with	
,	Charter service Pretoria (Origin), Pretoria (Destination) - GPBRCCHAR CHARTER TYPE SERVICES. NATIONAL ROUTE CODE: BOARD ROUTE CODE:GPBRCCHARTER02	TER02(1100HM110	DHM00210425)THE CONVEYANCE OF :
	DESTINATION: To points with a common destination w points within the province of Gauteng. ORIGIN: From points situated within the Province of Ga DESCRIPTION: Trips must be between points situated destination within the boundaries of the Republic of Son points within the Province of Gauteng. TIME-TABLE: Pre-arranged trips.	auteng. within the Province of	of Gauteng to points with a common
	SERVICE CONDITIONS IMPOSED BY GAUTENG PR 1. This operating license is subject to all relevant provis Land Transport Regulations of 2009, the Regulations o Road Traffic Act 93 of 1996, Regulations in terms of the the local authority within the applicant's area of operatio 2. A valid certificate of fitness (COF) must be submitted	sions of the National I f Gauteng Public Tra e National Road Trafi on.	Land Transport Act 05 of 2009, the Nationa nsport Regulatory Entity of 2011, National fic Act, 1996 and all the by-laws relevant to
	that is, one year from the date of issue.The vehicle that was approved for the operations sh Regulatory Entity.		
	 The distinguishing mark issued with the operating lic prescribed. This service is for the conveyance of groups of passe about for driven vehicle. 		
	 chauffer driven vehicle. 6. A "special event" means a cultural, marriage, funera event, or any entertainment, conference, exhibition or s specific consecutive days at a predetermined venue or 	how, which is to occu	
	specine consecutive days at a predetermined vehice of		9

7. The vehicle must be marked in the prescribed manner.

 8. In the case of a long distance service the holder must keep in the vehicle a complete passenger list as prescribed, namely, name of passenger, contact person, contact number and address. 9. The authority and conditions contained herein may be reviewed at any time. NOTE: THESE CONDITIONS MUST BE DISPLAYED WITHIN THE VEHICLE AT ALL TIMES. 				
1) AOGPGP0126892 2) REFILWE EMMA MASHILWANE 3 3 7009230408084	B) P.O BOX 512, GARANKUWA, TSHWANE, 0208			
,	5) 1 x 7 (Seating) Gazette Number: NMBTSHW113 (22 Jul 2019)			
7.1.) Proposed List of Routes7.1.1.) Educational Transport				
 7.1.1.1. Area of Operation - THE CONVEYANCE OF EDUCATION SERVICES: NATIONAL ROUTE CODE: BOARD ROUTE CODE: RASBRCEDUMASH DESTINATION: To Schools and other Places of Learning at ASSUMPTION CONVENT PRIMARY SCHOOL within TSHWANE Metropolitan Municipality. ORIGIN: From residential areas in and around GARANKUWA in Tshwane Metropolitan Municipality. DESCRIPTION: The Education service is specifically for the conveyance of learners, students, pre-school children, and supervisors between places of residence (their) and Education, institutions. TIME TABLES: The schedules for this service are as follows: DEPARTURE TIMES: 05:15 AM – 07:15 AM RETURN TIMES: 13:00 PM- 16:00 PM ROUTE DESCRIPTION: Conveyance of SCHOOLAR/EDUCATION type service passengers from residential areas within Tshwane Metropolitan RASBRCEDUMASH(GPRASBRCEDUMA0303639)THE CONVEYANCE OF EDUCATION SERVICES: NATIONAL ROUTE CODE: BOARD ROUTE CODE: BOARD ROUTE CODE: BOARD ROUTE CODE: MATIONAL ROUTE CODE: BOARD ROUTE CODE: ASBRCEDUMASH DESTINATION: To Schools and other Places of Learning at ASSUMPTION CONVENT PRIMARY SCHOOL within TSHWANE Metropolitan Municipality. ORIGIN: From residential areas in and around GARANKUWA in Tshwane Metropolitan Municipality. DESCRIPTION: The Education service is specifically for the conveyance of learners, students, pre-school children, and supervisors between places of residence (their) and Education, institutions. TIME TABLES: The schedules for this service are as follows: DEPARTURE TIMES: 05:15 AM – 07:15 AM RETURN TIMES: 13:00 PM- 16:00 PM ROUTE DESCRIPTION: CONVEY TIMES: 13:00 PM- 16:00 PM ROUTE DESCRIPTION: CONVEY TIMES: 13:00 PM- 16:00 PM ROUTE DESCRIPTION: 				
7 8103236168088 4) not available New OL	 B) STAND 7352/33, SOSHANGUVE EAST EXT 3, TSHWANE, 0152 5) 1 x 7 (Seating) 5) 2 x 7 (Seating) 			
6)7.1.) Proposed List of Routes	Gazette Number: NMBTSHW113 (22 Jul 2019)			
 7.1.1) Educational Transport 7.1.1.1. Centurion (Centurion) (Origin), Pretoria Univ & Schools (Pretoria) (Destination) - GPBRCEDUKGOMO(1205MG1205NN00241386) THE CONVEYANCE OF EDUCATION SERVICES: NATIONAL ROUTE CODE: BOARD ROUTE CODE: GPBRCEDUKGOMO DESTINATION: To PHILLENA SCHOOL within TSHWANE Metropolitan Municipality. ORIGIN: From 7 Minuet Crescent, OLIEVENHOUTBOSCH X 4 in Tshwane metropolitan Municipality. DESCRIPTION: The Education service is specifically for the conveyance of learners, students, pre-school children, and supervisors between places of residence (their) and Education, institutions. TIME TABLES: The schedules for this service are as follows: DEPARTURE TIMES: 05H35AM-07H30AM RETURN TIMES: 13H30PM-15H30PM DETAILED ROUTE DESCRIPTION: Depart from Minuet Crescent Centurion with two learners, turn right into Sarena Street to pick up four learners, back to same route drive to Waterberg road pass R55 proceed straight and turn left into Muruti Street to pick up three learners, turn left into Buhlale Street to pick up another three learners, turn right into Cycad Street to pick two learners, proceed straight and turn left into Umbangolo Street and Buhlale Street to drop off at Phillena School in Ext 23. Same route back 				

to learners destination.

SERVICE CONDITIONS IMPOSED BY THE GAUTENG PROVINCIAL REGULATORY drop

ENTITY: 1. This operating license is subject to all relevant provisions of the National Land Transport Act 05 of 2009, the National Land Transport Regulations of 2009, and the Regulations of Gauteng Public Transport Regulatory Entity of 2011, National Road Traffic Act 93 of 1996, Regulations in terms of the National Road Traffic Act, 1996 and all the by-laws relevant to the local authorities where the operator operates.

2.A valid certificate of fitness (COF) must be submitted to the Board on an annual basis, that is, one year from the date of issue.

3. The distinguishing mark issued with the operating licence must be displayed on the vehicle at all times in the manner prescribed.

4. The operator is also allowed to transport individuals or groups of passengers (Learners and educators) to and from their educational institution on unscheduled trips that are concerned exclusively with education-related activities.

5. The holder of this operating licence must have in their vehicle, at all times, a completed passenger list reflecting the name, contact person, contact number and address of each passenger.

6. The vehicle that was approved for the operations shall not be altered without the Gauteng Provincial Regulatory Entity approval.

7. The authority and conditions contained herein may be reviewed at any time.

NOTE: THESE CONDITIONS MUST BE DISPLAYED WITHIN THE VEHICLE AT ALL TIMES

7.1.2.) Charter service

7.1.2.1. Pretoria (Origin), Pretoria (Destination) - GPBRCCHARTER02(1100HM1100HM00210425)THE CONVEYANCE OF : CHARTER TYPE SERVICES.

NATIONAL ROUTE CODE:

BOARD ROUTE CODE: GPBRCCHARTER02

DESTINATION: To points with a common destination within the boundaries of the Republic of South Africa and back to points within the province of Gauteng.

ORIGIN: From points situated within the Province of Gauteng.

DESCRIPTION: Trips must be between points situated within the Province of Gauteng to points with a common destination within the boundaries of the Republic of South Africa and transporting the same group back to the starting points within the Province of Gauteng.

TIME-TABLE: Pre-arranged trips.

SERVICE CONDITIONS IMPOSED BY GAUTENG PROVINCIAL REGULATORY ENTITY :

1. This operating license is subject to all relevant provisions of the National Land Transport Act 05 of 2009, the National Land Transport Regulations of 2009, the Regulations of Gauteng Public Transport Regulatory Entity of 2011, National Road Traffic Act 93 of 1996, Regulations in terms of the National Road Traffic Act, 1996 and all the by-laws relevant to the local authority within the applicant's area of operation.

2. A valid certificate of fitness (COF) must be submitted to the Gauteng Provincial Regulatory Entity on an annual basis, that is, one year from the date of issue.

3. The vehicle that was approved for the operations shall not be altered without the approval of the Gauteng Provincial Regulatory Entity.

4. The distinguishing mark issued with the operating licence must be displayed on the vehicle at all times in the manner prescribed.

5. This service is for the conveyance of groups of passengers on pre-arranged trips including special events with a chauffer driven vehicle.

6. A "special event" means a cultural, marriage, funerals, religious, sporting (supporters or participants), recreational event, or any entertainment, conference, exhibition or show, which is to occur or be held on a specific day or a number of specific consecutive days at a predetermined venue or venues.

7. The vehicle must be marked in the prescribed manner.

8. In the case of a long distance service the holder must keep in the vehicle a complete passenger list as prescribed,

namely, name of passenger, contact person, contact number and address.

9. The authority and conditions contained herein may be reviewed at any time.

NOTE: THESE CONDITIONS MUST BE DISPLAYED WITHIN THE VEHICLE AT ALL TIMES.

1) AOGPGP0126940 2) (PTY) LTD LIMITLESS PURSUITS 8 2017/027403/07	3) 67643 HIGHVELD, CENTURION, PRETORIA, 0001		
4) not available New OL	5) 1 x 6 (Seating)		
6)	Gazette Number: NMBTSHW113 (22 Jul 2019)		
7.1.) Proposed List of Routes			
7.1.1.) Educational Transport			
7.1.1.1. Area of Operation - THE CONVEYANCE OF EDUCATIONAL ROUTE CODE: BOARD ROUTE CODE: RASBRCEDUMITS DESTINATION: To Schools and other Places of Learnin Municipality.	ON SERVICES:		

ORIGIN: From residential areas in and around centurion in Tshwane Metropolitan Municipality.

DESCRIPTION: The Education service is specifically for the conveyance of learners, students, pre-school children, and supervisors between places of residence (their) and Education, institutions. TIME TABLES: The schedules for this service are as follows: DEPARTURE TIMES: 06:30 AM - 07:10 AM RETURN TIMES: 13:45 PM- 15:30 PM ROUTE DESCRIPTION: Conveyance of SCHOOLAR/EDUCATION type service passengers from residential areas within Tshwane Metropolitan. -RASBRCEDUMITS(GPRASBRCEDUMI0306445)THE CONVEYANCE OF EDUCATION SERVICES: NATIONAL ROUTE CODE: BOARD ROUTE CODE: RASBRCEDUMITS DESTINATION: To Schools and other Places of Learning at IRENE PRIMARY SCHOOL within TSHWANE Metropolitan Municipality. ORIGIN: From residential areas in and around centurion in Tshwane Metropolitan Municipality. DESCRIPTION: The Education service is specifically for the conveyance of learners, students, pre-school children, and supervisors between places of residence (their) and Education, institutions. TIME TABLES: The schedules for this service are as follows: DEPARTURE TIMES: 06:30 AM - 07:10 AM RETURN TIMES: 13:45 PM- 15:30 PM ROUTE DESCRIPTION: Conveyance of SCHOOLAR/EDUCATION type service passengers from residential areas within Tshwane Metropolitan. 7.1.2.) Charter service 7.1.2.1. Pretoria (Origin), Pretoria (Destination) - GPBRCCHARTER02(1100HM1100HM00210425)THE CONVEYANCE OF : CHARTER TYPE SERVICES. NATIONAL ROUTE CODE: BOARD ROUTE CODE: GPBRCCHARTER02 DESTINATION: To points with a common destination within the boundaries of the Republic of South Africa and back to points within the province of Gauteng. ORIGIN: From points situated within the Province of Gauteng. DESCRIPTION: Trips must be between points situated within the Province of Gauteng to points with a common destination within the boundaries of the Republic of South Africa and transporting the same group back to the starting points within the Province of Gauteng. TIME-TABLE: Pre-arranged trips. SERVICE CONDITIONS IMPOSED BY GAUTENG PROVINCIAL REGULATORY ENTITY : 1. This operating license is subject to all relevant provisions of the National Land Transport Act 05 of 2009, the National Land Transport Regulations of 2009, the Regulations of Gauteng Public Transport Regulatory Entity of 2011, National Road Traffic Act 93 of 1996, Regulations in terms of the National Road Traffic Act, 1996 and all the by-laws relevant to the local authority within the applicant's area of operation. 2. A valid certificate of fitness (COF) must be submitted to the Gauteng Provincial Regulatory Entity on an annual basis, that is, one year from the date of issue. 3. The vehicle that was approved for the operations shall not be altered without the approval of the Gauteng Provincial Regulatory Entity. 4. The distinguishing mark issued with the operating licence must be displayed on the vehicle at all times in the manner prescribed. 5. This service is for the conveyance of groups of passengers on pre-arranged trips including special events with a chauffer driven vehicle. 6. A "special event" means a cultural, marriage, funerals, religious, sporting (supporters or participants), recreational event, or any entertainment, conference, exhibition or show, which is to occur or be held on a specific day or a number of specific consecutive days at a predetermined venue or venues. 7. The vehicle must be marked in the prescribed manner. 8. In the case of a long distance service the holder must keep in the vehicle a complete passenger list as prescribed, namely, name of passenger, contact person, contact number and address. 9. The authority and conditions contained herein may be reviewed at any time. NOTE: THESE CONDITIONS MUST BE DISPLAYED WITHIN THE VEHICLE AT ALL TIMES. 1) AOGPGP0127128 2) RATLHWARE PETRUS MOLEFE 3) 706 TELLEKUN VILLA FLAT, PRETORIA, TSHWANE, 6106095844089 0001 JAKARANDA CITY METERED TAXI CABS 5) 1 x 4 (Seating) 4) not available New OL Gazette Number: NMBTSHW113 (22 Jul 2019) 7.1.) Proposed List of Routes 7.1.1.) Metered taxi

7.1.1.1. Area of Operation - The conveyance: Metered taxi service.

National Route code: Board route code:

3

6)

Destination: To any where in the Republic of South Africa. (This must be in accordance with the application made before

the Gauteng Provincial Regulatory Entity.).

Origin: The operator is allowed to start the journey from CNR SCHEIDING & PAUL KRUGER(PRETORIA STATION) IN TSHWANE METRO. Description: Time Tables: Not applicable - GPBRCMETTMTC1(136V34136V3400204580)The conveyance: Metered taxi service. National Route code: Board route code: Destination: To any where in the Republic of South Africa. (This must be in accordance with the application made before the Gauteng Provincial Regulatory Entity.). Origin: The operator is allowed to start the journey from CNR SCHEIDING & PAUL KRUGER(PRETORIA STATION) IN TSHWANE METRO. Description: Time Tables: Not applicable 1) AOGPGP0127128 2) NKOSIYABANTU CYPRIAN MTHETHWA) 12785B 3RD STREET EXT 17, PRETORIA, 7803035988088 TSAHWANE, 0008 JAKARANDA CITY METERED TAXI CABS New OI 5) 1 x 4 (Seating) 4) not available 6) Gazette Number: NMBTSHW113 (22 Jul 2019) 7.1.) Proposed List of Routes 7.1.1.) Metered taxi 7.1.1.1. Area of Operation - THE CONVEYANCE OF METERED TAXI SERVICES. NATIONAL ROUTE CODE BOARD ROUTE CODE: GPBRCMETCENTURION DESTINATION: To any where in the Republic of South Africa. ORIGIN: The operator is allowed to start the journey from a Holding / Parking area in CENTURION MALL in TSHWANE Metropolitan municipality. DESCRIPTION: Conveyance of Metered taxi type services passengers from any point within the boundaries of TSHWANE Metropolitan Municipality to any point within the Boundaries of the Republic of South Africa. TIME TABLES: Not applicable - GPBRCMETCENTURION(1205MG1100HM00212833)THE CONVEYANCE OF METERED TAXI SERVICES. NATIONAL ROUTE CODE: BOARD ROUTE CODE: GPBRCMETCENTURION DESTINATION: To any where in the Republic of South Africa. ORIGIN: The operator is allowed to start the journey from a Holding / Parking area in CENTURION MALL in TSHWANE Metropolitan municipality. DESCRIPTION: Conveyance of Metered taxi type services passengers from any point within the boundaries of TSHWANE Metropolitan Municipality to any point within the Boundaries of the Republic of South Africa. TIME TABLES: Not applicable 1) AOGPGP0127134 2) HAYLOFT (PTY) LTD 2013/025659/07 3) 311EESTERUS EXT 2 WINKLER AVENUE AKASIA, PRETORIA, TSHWANE, 0208 3 4) not available New OL 5) 1 x 13 (Seating) Gazette Number: NMBTSHW113 (22 Jul 2019) 6) 7.1.) Proposed List of Routes 7.1.1.) Charter service 7.1.1.1. Pretoria (Origin), Pretoria (Destination) - GPBRCCHARTER02(1100HM1100HM00210425)THE CONVEYANCE OF : CHARTER TYPE SERVICES. NATIONAL ROUTE CODE: BOARD ROUTE CODE: GPBRCCHARTER02 DESTINATION: To points with a common destination within the boundaries of the Republic of South Africa and back to points within the province of Gauteng. ORIGIN: From points situated within the Province of Gauteng. DESCRIPTION: Trips must be between points situated within the Province of Gauteng to points with a common destination within the boundaries of the Republic of South Africa and transporting the same group back to the starting points within the Province of Gauteng. TIME-TABLE: Pre-arranged trips. SERVICE CONDITIONS IMPOSED BY GAUTENG PROVINCIAL REGULATORY ENTITY : 1. This operating license is subject to all relevant provisions of the National Land Transport Act 05 of 2009, the National Land Transport Regulations of 2009, the Regulations of Gauteng Public Transport Regulatory Entity of 2011, National Road Traffic Act 93 of 1996, Regulations in terms of the National Road Traffic Act, 1996 and all the by-laws relevant to the local authority within the applicant's area of operation. 2. A valid certificate of fitness (COF) must be submitted to the Gauteng Provincial Regulatory Entity on an annual basis, 13

that is, one year from the date of issue.

3. The vehicle that was approved for the operations shall not be altered without the approval of the Gauteng Provincial Regulatory Entity.

4. The distinguishing mark issued with the operating licence must be displayed on the vehicle at all times in the manner prescribed.

5. This service is for the conveyance of groups of passengers on pre-arranged trips including special events with a chauffer driven vehicle.

6. A "special event" means a cultural, marriage, funerals, religious, sporting (supporters or participants), recreational event, or any entertainment, conference, exhibition or show, which is to occur or be held on a specific day or a number of specific consecutive days at a predetermined venue or venues.

7. The vehicle must be marked in the prescribed manner.

8. In the case of a long distance service the holder must keep in the vehicle a complete passenger list as prescribed, namely, name of passenger, contact person, contact number and address.

The authority and conditions contained herein may be reviewed at any time.

NOTE: THESE CONDITIONS MUST BE DISPLAYED WITHIN THE VEHICLE AT ALL TIMES.

1) AOGPGP0127137 4	7 2) MAIJANG SAMUEL MPHERWANE 8008175408082	3) F216 V ERGESING, 106 VERMULEN, TSHWANE, 0127
4) not available	New OL	5) 1 x 22 (Seating)
6)		Gazette Number: NMBTSHW113 (22 Jul 2019)
7.1.) Proposed List of		
7.1.1.) Charter servi	ce	
CHARTER NATIONAL BOARD RO DESTINATI points withir ORIGIN: Fri DESCRIPTI destination points withir TIME-TABL SERVICE O 1. This oper Land Transp Road Traffic the local au 2. A valid c that is, one 3. The vehi Regulatory 4. The distir prescribed. 5. This serv chauffer driv 6. A "specia event, or an specific con 7. The vehic 8. In the cas namely, nar 9. The author	TYPE SERVICES. ROUTE CODE: DUTE CODE:GPBRCCHARTER02 ON: To points with a common destination we in the province of Gauteng. Om points situated within the Province of Ga ION: Trips must be between points situated within the boundaries of the Republic of Sound the Province of Gauteng. E: Pre-arranged trips. CONDITIONS IMPOSED BY GAUTENG PR rating license is subject to all relevant provise port Regulations of 2009, the Regulations of c Act 93 of 1996, Regulations in terms of the thority within the applicant's area of operation ertificate of fitness (COF) must be submitted year from the date of issue. Icle that was approved for the operations sh Entity. Inguishing mark issued with the operating lice ice is for the conveyance of groups of passe ven vehicle. al event'' means a cultural, marriage, funeral by entertainment, conference, exhibition or s issecutive days at a predetermined venue or cle must be marked in the prescribed manne se of a long distance service the holder mus ne of passenger, contact person, contact nu ority and conditions CONTER DISPLAYED	within the Province of Gauteng to points with a common th Africa and transporting the same group back to the starting OVINCIAL REGULATORY ENTITY : ions of the National Land Transport Act 05 of 2009, the National Gauteng Public Transport Regulatory Entity of 2011, National National Road Traffic Act, 1996 and all the by-laws relevant to in. It to the Gauteng Provincial Regulatory Entity on an annual basis, all not be altered without the approval of the Gauteng Provincial ence must be displayed on the vehicle at all times in the manner engers on pre-arranged trips including special events with a s, religious, sporting (supporters or participants), recreational how, which is to occur or be held on a specific day or a number of venues. er. t keep in the vehicle a complete passenger list as prescribed, imber and address. e reviewed at any time. WITHIN THE VEHICLE AT ALL TIMES.
1) AOGPGP0127168 6	8 2) KEORAPETSE WA ODI TRADING AN ENTERPRISES (PTY) LTD 2019/099929/07	D3) PO BOX 40293, MORELETA PARK, TSHWANE, 0044
4) 1 1 1	Naw OI	$(\mathbf{r}) = (\mathbf{r}) (\mathbf{r}) (\mathbf{r})$

4) not available New OL

6)

5) 1 x 8 (Seating) Gazette Number: NMBTSHW113 (22 Jul 2019)

7.1.) Proposed List of Routes

7.1.1.) Charter service

7.1.1.1. Pretoria (Origin), Pretoria (Destination) - GPBRCCHARTER02(1100HM1100HM00210425)THE CONVEYANCE OF : CHARTER TYPE SERVICES.

NATIONAL ROUTE CODE:

BOARD ROUTE CODE: GPBRCCHARTER02

DESTINATION: To points with a common destination within the boundaries of the Republic of South Africa and back to points within the province of Gauteng.

ORIGIN: From points situated within the Province of Gauteng.

DESCRIPTION: Trips must be between points situated within the Province of Gauteng to points with a common destination within the boundaries of the Republic of South Africa and transporting the same group back to the starting points within the Province of Gauteng.

TIME-TABLE: Pre-arranged trips.

SERVICE CONDITIONS IMPOSED BY GAUTENG PROVINCIAL REGULATORY ENTITY :

1. This operating license is subject to all relevant provisions of the National Land Transport Act 05 of 2009, the National Land Transport Regulations of 2009, the Regulations of Gauteng Public Transport Regulatory Entity of 2011, National Road Traffic Act 93 of 1996, Regulations in terms of the National Road Traffic Act, 1996 and all the by-laws relevant to the local authority within the applicant's area of operation.

2. A valid certificate of fitness (COF) must be submitted to the Gauteng Provincial Regulatory Entity on an annual basis, that is, one year from the date of issue.

3. The vehicle that was approved for the operations shall not be altered without the approval of the Gauteng Provincial Regulatory Entity.

4. The distinguishing mark issued with the operating licence must be displayed on the vehicle at all times in the manner prescribed.

5. This service is for the conveyance of groups of passengers on pre-arranged trips including special events with a chauffer driven vehicle.

6. A "special event" means a cultural, marriage, funerals, religious, sporting (supporters or participants), recreational event, or any entertainment, conference, exhibition or show, which is to occur or be held on a specific day or a number of specific consecutive days at a predetermined venue or venues.

7. The vehicle must be marked in the prescribed manner.

8. In the case of a long distance service the holder must keep in the vehicle a complete passenger list as prescribed, namely, name of passenger, contact person, contact number and address.

9. The authority and conditions contained herein may be reviewed at any time.

NOTE: THESE CONDITIONS MUST BE DISPLAYED WITHIN THE VEHICLE AT ALL TIMES.

1) AOGPGP0127168 2) KEORAPETSE WA ODI TRADING AND3) PO BOX 40293, MORELETA PARK, TSHWANE, 0044 ENTERPRISES (PTY) LTD

2019/099929/07 New OI 5) 1 x 4 (Seating) 4) not available Gazette Number: NMBTSHW113 (22 Jul 2019)

7.1.) Proposed List of Routes

7.1.1.) Charter service

6)

7.1.1.1. Pretoria (Origin), Pretoria (Destination) - GPBRCCHARTER02(1100HM1100HM00210425)THE CONVEYANCE OF : CHARTER TYPE SERVICES.

NATIONAL ROUTE CODE:

BOARD ROUTE CODE: GPBRCCHARTER02

DESTINATION: To points with a common destination within the boundaries of the Republic of South Africa and back to points within the province of Gauteng.

ORIGIN: From points situated within the Province of Gauteng.

DESCRIPTION: Trips must be between points situated within the Province of Gauteng to points with a common destination within the boundaries of the Republic of South Africa and transporting the same group back to the starting points within the Province of Gauteng.

. TIME-TABLE: Pre-arranged trips.

SERVICE CONDITIONS IMPOSED BY GAUTENG PROVINCIAL REGULATORY ENTITY :

1. This operating license is subject to all relevant provisions of the National Land Transport Act 05 of 2009, the National Land Transport Regulations of 2009, the Regulations of Gauteng Public Transport Regulatory Entity of 2011, National Road Traffic Act 93 of 1996, Regulations in terms of the National Road Traffic Act, 1996 and all the by-laws relevant to the local authority within the applicant's area of operation.

2. A valid certificate of fitness (COF) must be submitted to the Gauteng Provincial Regulatory Entity on an annual basis, that is, one year from the date of issue.

3. The vehicle that was approved for the operations shall not be altered without the approval of the Gauteng Provincial Regulatory Entity.

4. The distinguishing mark issued with the operating licence must be displayed on the vehicle at all times in the manner prescribed.

5. This service is for the conveyance of groups of passengers on pre-arranged trips including special events with a chauffer driven vehicle.

6. A "special event" means a cultural, marriage, funerals, religious, sporting (supporters or participants), recreational event, or any entertainment, conference, exhibition or show, which is to occur or be held on a specific day or a number of specific consecutive days at a predetermined venue or venues.

7. The vehicle must be marked in the prescribed manner. 8. In the case of a long distance service the holder must keep in the vehicle a complete passenger list as prescribed, namely, name of passenger, contact person, contact number and address. 9. The authority and conditions contained herein may be reviewed at any time. NOTE: THESE CONDITIONS MUST BE DISPLAYED WITHIN THE VEHICLE AT ALL TIMES. 1) AOGPGP0127184 2) LETSEMA THABONG 3) 4061 ZONE 3, GA RANKUWA, TSHWANE, 0203 MANUFACTURING AND TRANSPORT 2005/163415/23 4) not available New OI 5) 1 x 15 (Seating) Gazette Number: NMBTSHW113 (22 Jul 2019) 6) 7.1.) Proposed List of Routes 7.1.1.) Charter service 7.1.1.1. Pretoria (Origin), Pretoria (Destination) - GPBRCCHARTER02(1100HM1100HM00210425)THE CONVEYANCE OF : CHARTER TYPE SERVICES. NATIONAL ROUTE CODE: BOARD ROUTE CODE: GPBRCCHARTER02 DESTINATION: To points with a common destination within the boundaries of the Republic of South Africa and back to points within the province of Gauteng. ORIGIN: From points situated within the Province of Gauteng. DESCRIPTION: Trips must be between points situated within the Province of Gauteng to points with a common destination within the boundaries of the Republic of South Africa and transporting the same group back to the starting points within the Province of Gauteng. TIME-TABLE: Pre-arranged trips. SERVICE CONDITIONS IMPOSED BY GAUTENG PROVINCIAL REGULATORY ENTITY : 1. This operating license is subject to all relevant provisions of the National Land Transport Act 05 of 2009, the National Land Transport Regulations of 2009, the Regulations of Gauteng Public Transport Regulatory Entity of 2011, National Road Traffic Act 93 of 1996, Regulations in terms of the National Road Traffic Act, 1996 and all the by-laws relevant to the local authority within the applicant's area of operation. 2. A valid certificate of fitness (COF) must be submitted to the Gauteng Provincial Regulatory Entity on an annual basis, that is, one year from the date of issue. 3. The vehicle that was approved for the operations shall not be altered without the approval of the Gauteng Provincial Regulatory Entity. 4. The distinguishing mark issued with the operating licence must be displayed on the vehicle at all times in the manner prescribed. 5. This service is for the conveyance of groups of passengers on pre-arranged trips including special events with a chauffer driven vehicle. 6. A "special event" means a cultural, marriage, funerals, religious, sporting (supporters or participants), recreational event, or any entertainment, conference, exhibition or show, which is to occur or be held on a specific day or a number of specific consecutive days at a predetermined venue or venues. 7. The vehicle must be marked in the prescribed manner. 8. In the case of a long distance service the holder must keep in the vehicle a complete passenger list as prescribed, namely, name of passenger, contact person, contact number and address. 9. The authority and conditions contained herein may be reviewed at any time. NOTE: THESE CONDITIONS MUST BE DISPLAYED WITHIN THE VEHICLE AT ALL TIMES. 1) AOGPGP0127193 2) LETSEMA THABONG 3) 4061 ZONE 3, GA RANKUWA, TSHWANE, 0203 MANUFACTURING AND TRANSPORT 8 2005/163415/23 5) 1 x 15 (Seating) 4) not available New OL Gazette Number: NMBTSHW113 (22 Jul 2019) 6) 7.1.) Proposed List of Routes 7.1.1.) Charter service 7.1.1.1. Pretoria (Origin), Pretoria (Destination) - GPBRCCHARTER02(1100HM1100HM00210425)THE CONVEYANCE OF : CHARTER TYPE SERVICES. NATIONAL ROUTE CODE: BOARD ROUTE CODE: GPBRCCHARTER02 DESTINATION: To points with a common destination within the boundaries of the Republic of South Africa and back to points within the province of Gauteng. ORIGIN: From points situated within the Province of Gauteng. DESCRIPTION: Trips must be between points situated within the Province of Gauteng to points with a common

destination within the boundaries of the Republic of South Africa and transporting the same group back to the starting points within the Province of Gauteng.

TIME-TABLE: Pre-arranged trips.

SERVICE CONDITIONS IMPOSED BY GAUTENG PROVINCIAL REGULATORY ENTITY :

1. This operating license is subject to all relevant provisions of the National Land Transport Act 05 of 2009, the National Land Transport Regulations of 2009, the Regulations of Gauteng Public Transport Regulatory Entity of 2011, National Road Traffic Act 93 of 1996, Regulations in terms of the National Road Traffic Act, 1996 and all the by-laws relevant to the local authority within the applicant's area of operation.

2. A valid certificate of fitness (COF) must be submitted to the Gauteng Provincial Regulatory Entity on an annual basis, that is, one year from the date of issue.

3. The vehicle that was approved for the operations shall not be altered without the approval of the Gauteng Provincial Regulatory Entity.

4. The distinguishing mark issued with the operating licence must be displayed on the vehicle at all times in the manner prescribed.

5. This service is for the conveyance of groups of passengers on pre-arranged trips including special events with a chauffer driven vehicle.

6. A "special event" means a cultural, marriage, funerals, religious, sporting (supporters or participants), recreational event, or any entertainment, conference, exhibition or show, which is to occur or be held on a specific day or a number of specific consecutive days at a predetermined venue or venues.

7. The vehicle must be marked in the prescribed manner.

8. In the case of a long distance service the holder must keep in the vehicle a complete passenger list as prescribed, namely, name of passenger, contact person, contact number and address.

9. The authority and conditions contained herein may be reviewed at any time.

NOTE: THESE CONDITIONS MUST BE DISPLAYED WITHIN THE VEHICLE AT ALL TIMES.

1) AOGPGP012720	4 2) LENKWATI TOURS 2019/021317/07	3) UNIT 1050 ZONE H, SOSHANGUVE, TSWANE, 0152
o 4) not available	New OL	5) 1 x 9 (Seating)
6)		Gazette Number: NMBTSHW113 (22 Jul 2019)

7.1.) Proposed List of Routes

7.1.1.) Charter service

7.1.1.1. Pretoria (Origin), Pretoria (Destination) - GPBRCCHARTER02(1100HM1100HM00210425)THE CONVEYANCE OF : CHARTER TYPE SERVICES.

NATIONAL ROUTE CODE:

BOARD ROUTE CODE: GPBRCCHARTER02

DESTINATION: To points with a common destination within the boundaries of the Republic of South Africa and back to points within the province of Gauteng.

ORIGIN: From points situated within the Province of Gauteng.

DESCRIPTION: Trips must be between points situated within the Province of Gauteng to points with a common destination within the boundaries of the Republic of South Africa and transporting the same group back to the starting points within the Province of Gauteng.

TIME-TABLE: Pre-arranged trips.

SERVICE CONDITIONS IMPOSED BY GAUTENG PROVINCIAL REGULATORY ENTITY :

1. This operating license is subject to all relevant provisions of the National Land Transport Act 05 of 2009, the National Land Transport Regulations of 2009, the Regulations of Gauteng Public Transport Regulatory Entity of 2011, National Road Traffic Act 93 of 1996, Regulations in terms of the National Road Traffic Act, 1996 and all the by-laws relevant to the local authority within the applicant's area of operation.

2. A valid certificate of fitness (COF) must be submitted to the Gauteng Provincial Regulatory Entity on an annual basis, that is, one year from the date of issue.

3. The vehicle that was approved for the operations shall not be altered without the approval of the Gauteng Provincial Regulatory Entity.

4. The distinguishing mark issued with the operating licence must be displayed on the vehicle at all times in the manner prescribed.

5. This service is for the conveyance of groups of passengers on pre-arranged trips including special events with a chauffer driven vehicle.

6. A "special event" means a cultural, marriage, funerals, religious, sporting (supporters or participants), recreational event, or any entertainment, conference, exhibition or show, which is to occur or be held on a specific day or a number of specific consecutive days at a predetermined venue or venues.

7. The vehicle must be marked in the prescribed manner.

8. In the case of a long distance service the holder must keep in the vehicle a complete passenger list as prescribed, namely, name of passenger, contact person, contact number and address.

9. The authority and conditions contained herein may be reviewed at any time.

NOTE: THESE CONDITIONS MUST BE DISPLAYED WITHIN THE VEHICLE AT ALL TIMES.

 AOGPGP012722 9 4) not available 6) 	1 2) THEMBEKILE GLORIA NDUBANI 5402130250080 New OL	 4305 TAWNEY TSHWANE, 019 1 x 15 (Seating) Gazette Number: 	
7.1.) Proposed List (7.1.1.) Educational			
 7.1.1.1 Cuduational manipole 7.1.1.1 Area of Operation - THE CONVEYANCE OF EDUCATION SERVICES: NATIONAL ROUTE CODE: BOARD ROUTE CODE: RASBRCEDUNDU DESTINATION: To Schools and other Places of CAPITAL PARK PRIMARY SCHOOL within TSHWANE Metropolitan Municipality. ORIGIN: From residential areas in and around WINTERVELDT in Tshwane Metropolitan Municipality. DESCRIPTION: The Education service is specifically for the conveyance of learners, students, pre-school children, and supervisors between places of residence (their) and Education, institutions. TIME TABLES: The schedules for this service are as follows: DEPARTURE TIMES: 05:00AM – 07:30 AM RETURN TIMES: 14:00PM 15:00PM ROUTE DESCRIPTION: Conveyance of SCHOOLAR/EDUCATION type service passengers from residential areas within Tshwane Metropolitan RASBRCEDUNDU(GPRASBRCEDUND0316193)THE CONVEYANCE OF EDUCATION SERVICES: NATIONAL ROUTE CODE: BOARD ROUTE			
 AOGPGP012722 6 4) not available 6) 	4 2) THEMBEKILE GLORIA NDUBANI 5402130250080 New OL	 3) 4305 TAWNEY TSHWANE, 019 5) 1 x 15 (Seating) Gazette Number: 	
7.1.) Proposed List 7.1.1.) Educational			
 7.1.1.1. Area of Operation - THE CONVEYANCE OF EDUCATION SERVICES: NATIONAL ROUTE CODE: BOARD ROUTE CODE: RASBRCEDUNDU DESTINATION: To Schools and other Places of CAPITAL PARK PRIMARY SCHOOL within TSHWANE Metropolitan Municipality. ORIGIN: From residential areas in and around WINTERVELDT in Tshwane Metropolitan Municipality. DESCRIPTION: The Education service is specifically for the conveyance of learners, students, pre-school children, and supervisors between places of residence (their) and Education, institutions. TIME TABLES: The schedules for this service are as follows: DEPARTURE TIMES: 05:00AM – 07:30 AM RETURN TIMES: 14:00PM- 15:00PM ROUTE DESCRIPTION: Conveyance of SCHOOLAR/EDUCATION type service passengers from residential areas within Tshwane Metropolitan RASBRCEDUNDU(GPRASBRCEDUND0316193)THE CONVEYANCE OF EDUCATION SERVICES: NATIONAL ROUTE CODE: BOARD ROUTE CODE: BOARD ROUTE CODE: RASBRCEDUNDU DESTINATION: To Schools and other Places of CAPITAL PARK PRIMARY SCHOOL within TSHWANE Metropolitan Municipality. ORIGIN: From residential areas in and around WINTERVELDT in Tshwane Metropolitan Municipality. DESCRIPTION: The Education service is specifically for the conveyance of learners, students, pre-school children, and supervisors between places of residence (their) and Education, institutions. TIME TABLES: The schedules for this service are as follows: DEPARTURE TIMES: 05:00AM – 07:30 AM 			

DEPARTURE TIMES: 05:00AM – 07:30 RETURN TIMES: 14:00PM- 15:00PM ROUTE DESCRIPTION:

Conveyance of SCHOOLAR/EDUCATION type service passengers from residential areas within Tshwane Metropolitan.

 ACOPCR0127233 2) TTTS ADVENTURES (FTY) LTD 5 2018/1993507 ALBERCROMBIE ROAD UT, PRETORIA NORTH, 5 3018/1993507 TSHWARE, OLS 5 1 x 22 (Seating) Gazette Number: NMBTSHW113 (22 Jul 2019) Jongosed List of Routes Charters ervice Charters ervice Charters ervice CHARTER TYPE SERVICES MATION. ROUTE CODE: BOARD ROUTE CODE: ROUTE CODE: BOARD ROUTE CODE: ROUTE CODE: BOARD ROUTE CODE: ROUTE CODE: ROUTE				
Gazette Number: MMBTSHW113 (22 Jul 2019) 7.1.) Proposed List of Routes 7.1.3. Charter service 7.1.4. Charter Service 7.1.5. Charter Ser	5	, , , , , , , , , , , , , , , , , , , ,	,	
 7.1.1.1 Charter service 7.1.1.1. Pretoria (Origin), Pretoria (Destination) - GPBRCCHARTER02(1100HM1100HM00210425)THE CONVEYANCE OF : CHARTER TYPE SERVICES. NATIONAL ROUTE CODE: BOARD ROUTE CODE: BOARD ROUTE CODE: GPBRCCHARTER02 DESTINATION: To points with a common destination within the boundaries of the Republic of South Africa and back to points within the province of Gauleng. DESCRIPTION: Tips must be between points situated within the Province of Gauleng to points with a common destination within the boundaries of the Republic of South Africa and transporting the same group back to the starting methods. 7.1.1.1. Provide CODE: SERVICE CONDITIONS IMPOSED BY GAUTENG PROVINCIAL REGULATORY ENTITY : 1. This operating license is subject oal relevant provisions of the National Land Transport Add 50 of 2009, the National Road Transport Regulations of 2009, the Regulations of Gauleng Public Transport Regulatory Entity on an annual basis, that is, one year from the date of fixes. 3. The vehicle that was approved for the operation shall not be altered without the approval of the Gauleng Provincial Regulatory Entity. 3. The vehicle that was approved for the operations shall not be altered without the approval of the Gauleng Provincial Regulatory Entity. 4. The distinguishing mark issued with the operating licence must be displayed on the vehicle at all times in the manner prescribed. 6. A "special event" means a cultural, marriage, funerals, religious, sporting (supporters or participants), recreational event, or any entertainment, conterence, exhibition or show, which is to occur or be held on a specific day or a number of specific consecutive days at a predefermative evence or evences. 7. The vehicle must be marked in the prescribed manner. 8. The ease of a long distance service the holder must keep in the vehicle a complete passenger list as prescribed, namely, name of passenger, contact presso, contact number and address.		New OL		
 T.1.1. Pretoria (Origin), Pretoria (Destination) - GPBRCCHARTER02(1100HM1100HM00210425)THE CONVEYANCE OF : CHARTER TYPE SERVICES. MATIONAL ROUTE CODE: GHARTER 71PE SERVICES. MATIONAL ROUTE CODE: GHARTER 72PE SERVICES COMPARIANCE of Gauleng. Origins with a common destination within the browne of Gauleng. ORIGIN: From points situated within the Province of Gauleng. ORIGIN: From points situated within the Province of Gauleng. DESCIPTION: Tigs must be between points situated within the Province of Gauleng to points with a common destination within the Province of Gauleng. TIME-TABLE: Pre-arranged trips. SERVICE CONDITIONS IMPOSED BY GAUTENG PROVINCIAL REGULATORY ENTITY : This operating license is subject to all relevant provisions of the National Land Transport Regulations of 2009, the National Land Transport Regulations of 2009, the Regulations of Gauleng Public Transport Regulatory Entity of 2011. National Road Traffic Act 33 of 1996, Regulations in terms of the National Road Traffic Act, 1996 and all the by-laws relevant to the local authority within the applicart's area of oparation. A valid certificate of fitness (COP) must be submitted to the Gauleng Provincial Regulatory Entity. The vehicle that was approved for the operating licence must be displayed on the vehicle at all times in the manner precision. or precision regulatory Entity on an annual basis, that is, one yearing mark issued with the operating licence envice to end to a specific day or a number of specific consecutive days at a predenter religious. Specify on participants), recreational event, or any enterianment, conference, exhibition or show, which is to occur or be held on a specific day or a number of specific consecutive days at a predenter means a cultural. The relivence of any time. NOTE: THESE CONDITIONS MUST BE DISPLAYED WITHIN THE VEHICLE AT ALL TIMES.<td>, ,</td><td></td><td></td><td></td>	, ,			
7 2012/011788/07 4) not available New OL 5) 1 x 13 (Seating) 6) Gazette Number: NMBTSHW113 (22 Jul 2019) 7.1.) Proposed List of Routes 7.1.1) Educational Transport 7.1.1 Area of Operation - THE CONVEYANCE OF EDUCATION SERVICES: NATIONAL ROUTE CODE: BOARD ROUTE CODE: BOARD ROUTE CODE: RASBRCEDUMLZ DESTINATION: To Schools and other Places of TSHWANE SECONDARY SCHOOL within TSHWANE Metropolitan Municipality. ORIGIN: From residential areas in and around PRETORIA CENTRAL in Tshwane Metropolitan Municipality. DESCRIPTION: The Education service is specifically for the conveyance of learners, students, pre-school children, and supervisors between places of residence (their) and Education, institutions. TIME TABLES: The schedules for this service are as follows: DEPARTURE TIMES: 05:00 AM – 07:30 AM RETURN TIMES: 02:00PM- 03:00 PM ROUTE DESCRIPTION: Conveyance of SCHOOLAR/EDUCATION type service passengers from residential areas within Tshwane Metropolitan RASBRCEDUMLZ(GPRASBRCEDUML0314217)THE CONVEYANCE OF EDUCATION SERVICES: NATIONAL ROUTE CODE:	CHARTER NATIONAL BOARD RC DESTINAT points withii ORIGIN: Fr DESCRIPT destination points withii TIME-TABL SERVICE C 1. This oper Land Trans Road Traffit the local au 2. A valid c that is, one 3. The veh Regulatory 4. The distin prescribed. 5. This serv chauffer dri 6. A "specia event, or ar specific cor 7. The vehit 8. In the cas namely, nar 9. The auth	TYPE SERVICES. ROUTE CODE: DUTE CODE: DUTE CODE:GPBRCCHARTER02 ION: To points with a common destination w on the province of Gauteng. Own points situated within the Province of Ga ION: Trips must be between points situated within the boundaries of the Republic of Sou on the Province of Gauteng. E: Pre-arranged trips. CONDITIONS IMPOSED BY GAUTENG PRI- rating license is subject to all relevant provis port Regulations of 2009, the Regulations of c Act 93 of 1996, Regulations in terms of the thority within the applicant's area of operations cartificate of fitness (COF) must be submitted year from the date of issue. icle that was approved for the operating lice vice is for the conveyance of groups of passed ven vehicle. al event'' means a cultural, marriage, funeral my entertainment, conference, exhibition or s issecutive days at a predetermined venue or cle must be marked in the prescribed mannes se of a long distance service the holder muss me of passenger, contact person, contact nu ority and conditions contained herein may b	ithin the boundaries of within the Province of th Africa and transport OVINCIAL REGULAT ions of the National L f Gauteng Public Trans National Road Traffion. d to the Gauteng Prov all not be altered with ence must be displayed engers on pre-arranged s, religious, sporting of how, which is to occur venues. er. t keep in the vehicle a imber and address. e reviewed at any tim	of the Republic of South Africa and back to f Gauteng to points with a common orting the same group back to the starting TORY ENTITY : and Transport Act 05 of 2009, the National hsport Regulatory Entity of 2011, National c Act, 1996 and all the by-laws relevant to vincial Regulatory Entity on an annual basis, out the approval of the Gauteng Provincial ed on the vehicle at all times in the manner ed trips including special events with a (supporters or participants), recreational r or be held on a specific day or a number of a complete passenger list as prescribed, e.
 6) Gazette Number: NMBTSHW113 (22 Jul 2019) 7.1.) Proposed List of Routes 7.1.1.) Educational Transport 7.1.1.1. Area of Operation - THE CONVEYANCE OF EDUCATION SERVICES: NATIONAL ROUTE CODE: BOARD ROUTE CODE: RASBRCEDUMLZ DESTINATION: To Schools and other Places of TSHWANE SECONDARY SCHOOL within TSHWANE Metropolitan Municipality. ORIGIN: From residential areas in and around PRETORIA CENTRAL in Tshwane Metropolitan Municipality. DESCRIPTION: The Education service is specifically for the conveyance of learners, students, pre-school children, and supervisors between places of residence (their) and Education, institutions. TIME TABLES: The schedules for this service are as follows: DEPARTURE TIMES: 05:00 AM – 07:30 AM RETURN TIMES: 02:00PM- 03:00 PM ROUTE DESCRIPTION: Conveyance of SCHOOLAR/EDUCATION type service passengers from residential areas within Tshwane Metropolitan RASBRCEDUMLZ(GPRASBRCEDUML0314217)THE CONVEYANCE OF EDUCATION SERVICES: NATIONAL ROUTE CODE: 	7	2012/011788/07	,	
 7.1.1.) Educational Transport 7.1.1.1. Area of Operation - THE CONVEYANCE OF EDUCATION SERVICES: NATIONAL ROUTE CODE: BOARD ROUTE CODE: RASBRCEDUMLZ DESTINATION: To Schools and other Places of TSHWANE SECONDARY SCHOOL within TSHWANE Metropolitan Municipality. ORIGIN: From residential areas in and around PRETORIA CENTRAL in Tshwane Metropolitan Municipality. DESCRIPTION: The Education service is specifically for the conveyance of learners, students, pre-school children, and supervisors between places of residence (their) and Education, institutions. TIME TABLES: The schedules for this service are as follows: DEPARTURE TIMES: 05:00 AM – 07:30 AM RETURN TIMES: 02:00PM- 03:00 PM ROUTE DESCRIPTION: Conveyance of SCHOOLAR/EDUCATION type service passengers from residential areas within Tshwane Metropolitan RASBRCEDUMLZ(GPRASBRCEDUML0314217)THE CONVEYANCE OF EDUCATION SERVICES: NATIONAL ROUTE CODE: 	,	New OL	, , , ,	
NATIONAL ROUTE CODE: BOARD ROUTE CODE: RASBRCEDUMLZ DESTINATION: To Schools and other Places of TSHWANE SECONDARY SCHOOL within TSHWANE Metropolitan Municipality. ORIGIN: From residential areas in and around PRETORIA CENTRAL in Tshwane Metropolitan Municipality. DESCRIPTION: The Education service is specifically for the conveyance of learners, students, pre-school children, and supervisors between places of residence (their) and Education, institutions. TIME TABLES: The schedules for this service are as follows: DEPARTURE TIMES: 05:00 AM – 07:30 AM RETURN TIMES: 02:00PM- 03:00 PM ROUTE DESCRIPTION: Conveyance of SCHOOLAR/EDUCATION type service passengers from residential areas within Tshwane Metropolitan RASBRCEDUMLZ(GPRASBRCEDUML0314217)THE CONVEYANCE OF EDUCATION SERVICES: NATIONAL ROUTE CODE:	, ,			
	NATIONAL BOARD RC DESTINAT Municipality ORIGIN: Fr DESCRIPT supervisors TIME TABL DEPARTUF RETURN T ROUTE DE Conveyanc RASBRCEI	ROUTE CODE: DUTE CODE: RASBRCEDUMLZ ION: To Schools and other Places of TSHW. more residential areas in and around PRETOF ION: The Education service is specifically for between places of residence (their) and Ed .ES: The schedules for this service are as for RE TIMES: 05:00 AM – 07:30 AM IMES: 02:00PM- 03:00 PM SCRIPTION: e of SCHOOLAR/EDUCATION type service DUMLZ(GPRASBRCEDUML0314217)THE 0	ANE SECONDARY S RIA CENTRAL in Tsh r the conveyance of I ucation, institutions. llows: passengers from res	wane Metropolitan Municipality. earners, students, pre-school children, and idential areas within Tshwane Metropolitan DUCATION SERVICES:

BOARD ROUTE CODE: RASBRCEDUMLZ

DESTINATION: To Schools and other Places of TSHWANE SECONDARY SCHOOL within TSHWANE Metropolitan Municipality.

ORIGIN: From residential areas in and around PRETORIA CENTRAL in Tshwane Metropolitan Municipality.

DESCRIPTION: The Education service is specifically for the conveyance of learners, students, pre-school children, and supervisors between places of residence (their) and Education, institutions.

TIME TABLES: The schedules for this service are as follows:

DEPARTURE TIMES: 05:00 AM - 07:30 AM

RETURN TIMES: 02:00PM- 03:00 PM

ROUTE DESCRIPTION:

Conveyance of SCHOOLAR/EDUCATION type service passengers from residential areas within Tshwane Metropolitan.

7.1.2.) Charter service

7.1.2.1. Pretoria (Origin), Pretoria (Destination) - GPBRCCHARTER02(1100HM1100HM00210425)THE CONVEYANCE OF : CHARTER TYPE SERVICES.

NATIONAL ROUTE CODE:

BOARD ROUTE CODE: GPBRCCHARTER02

DESTINATION: To points with a common destination within the boundaries of the Republic of South Africa and back to points within the province of Gauteng.

ORIGIN: From points situated within the Province of Gauteng.

DESCRIPTION: Trips must be between points situated within the Province of Gauteng to points with a common destination within the boundaries of the Republic of South Africa and transporting the same group back to the starting points within the Province of Gauteng.

TIME-TABLE: Pre-arranged trips.

SERVICE CONDITIONS IMPOSED BY GAUTENG PROVINCIAL REGULATORY ENTITY :

1. This operating license is subject to all relevant provisions of the National Land Transport Act 05 of 2009, the National Land Transport Regulations of 2009, the Regulations of Gauteng Public Transport Regulatory Entity of 2011, National Road Traffic Act 93 of 1996, Regulations in terms of the National Road Traffic Act, 1996 and all the by-laws relevant to the local authority within the applicant's area of operation.

2. A valid certificate of fitness (COF) must be submitted to the Gauteng Provincial Regulatory Entity on an annual basis, that is, one year from the date of issue.

3. The vehicle that was approved for the operations shall not be altered without the approval of the Gauteng Provincial Regulatory Entity.

4. The distinguishing mark issued with the operating licence must be displayed on the vehicle at all times in the manner prescribed.

5. This service is for the conveyance of groups of passengers on pre-arranged trips including special events with a chauffer driven vehicle.

6. A "special event" means a cultural, marriage, funerals, religious, sporting (supporters or participants), recreational event, or any entertainment, conference, exhibition or show, which is to occur or be held on a specific day or a number of specific consecutive days at a predetermined venue or venues.

7. The vehicle must be marked in the prescribed manner.

8. In the case of a long distance service the holder must keep in the vehicle a complete passenger list as prescribed,

namely, name of passenger, contact person, contact number and address. 9. The authority and conditions contained herein may be reviewed at any time.

NOTE: THESE CONDITIONS MUST BE DISPLAYED WITHIN THE VEHICLE AT ALL TIMES.

1) AOGPGP012724	14 2) . FRALEP BUSINESS ENTERPRISE	3) EXT 24, GARANKUWA, TSHWANE, 0152
6	2003/012714/23	
not available	New OL	5) 1 x 15 (Seating)
6)		Gazette Number: NMBTSHW113 (22 Jul 2019)

6)

7.1.) Proposed List of Routes

7.1.1.) Charter service

7.1.1.1. Pretoria (Origin), Pretoria (Destination) - GPBRCCHARTER02(1100HM1100HM00210425)THE CONVEYANCE OF : CHARTER TYPE SERVICES.

NATIONAL ROUTE CODE:

BOARD ROUTE CODE: GPBRCCHARTER02

DESTINATION: To points with a common destination within the boundaries of the Republic of South Africa and back to points within the province of Gauteng.

ORIGIN: From points situated within the Province of Gauteng.

DESCRIPTION: Trips must be between points situated within the Province of Gauteng to points with a common destination within the boundaries of the Republic of South Africa and transporting the same group back to the starting points within the Province of Gauteng.

TIME-TABLE: Pre-arranged trips.

SERVICE CONDITIONS IMPOSED BY GAUTENG PROVINCIAL REGULATORY ENTITY :

1. This operating license is subject to all relevant provisions of the National Land Transport Act 05 of 2009, the National

Land Transport Regulations of 2009, the Regulations of Gauteng Public Transport Regulatory Entity of 2011, National Road Traffic Act 93 of 1996, Regulations in terms of the National Road Traffic Act, 1996 and all the by-laws relevant to the local authority within the applicant's area of operation.

2. A valid certificate of fitness (COF) must be submitted to the Gauteng Provincial Regulatory Entity on an annual basis, that is, one year from the date of issue.

3. The vehicle that was approved for the operations shall not be altered without the approval of the Gauteng Provincial Regulatory Entity.

4. The distinguishing mark issued with the operating licence must be displayed on the vehicle at all times in the manner prescribed.

5. This service is for the conveyance of groups of passengers on pre-arranged trips including special events with a chauffer driven vehicle.

6. A "special event" means a cultural, marriage, funerals, religious, sporting (supporters or participants), recreational event, or any entertainment, conference, exhibition or show, which is to occur or be held on a specific day or a number of specific consecutive days at a predetermined venue or venues.

7. The vehicle must be marked in the prescribed manner.

8. In the case of a long distance service the holder must keep in the vehicle a complete passenger list as prescribed, namely, name of passenger, contact person, contact number and address.

9. The authority and conditions contained herein may be reviewed at any time.

NOTE: THESE CONDITIONS MUST BE DISPLAYED WITHIN THE VEHICLE AT ALL TIMES.

1) AOGPGP0127251 9	2) DICE SHUTTLES (PTY) LTD 2013/006325/07	3) PO BOX 40842, ARCADIA, JOHANNESBURG, 0007	
 4) not available 6) 	New OL	5) 1 x 8 (Seating) Gazette Number: NMBTSHW113 (22 Jul 2019)	

7.1.) Proposed List of Routes

7.1.1.) Charter service

7.1.1.1. Pretoria (Origin), Pretoria (Destination) - GPBRCCHARTER02(1100HM1100HM00210425)THE CONVEYANCE OF : CHARTER TYPE SERVICES.

NATIONAL ROUTE CODE:

BOARD ROUTE CODE:GPBRCCHARTER02

DESTINATION: To points with a common destination within the boundaries of the Republic of South Africa and back to points within the province of Gauteng.

ORIGIN: From points situated within the Province of Gauteng.

DESCRIPTION: Trips must be between points situated within the Province of Gauteng to points with a common destination within the boundaries of the Republic of South Africa and transporting the same group back to the starting points within the Province of Gauteng.

TIME-TABLE: Pre-arranged trips.

SERVICE CONDITIONS IMPOSED BY GAUTENG PROVINCIAL REGULATORY ENTITY :

1. This operating license is subject to all relevant provisions of the National Land Transport Act 05 of 2009, the National Land Transport Regulations of 2009, the Regulations of Gauteng Public Transport Regulatory Entity of 2011, National Road Traffic Act 93 of 1996, Regulations in terms of the National Road Traffic Act, 1996 and all the by-laws relevant to the local authority within the applicant's area of operation.

2. A valid certificate of fitness (COF) must be submitted to the Gauteng Provincial Regulatory Entity on an annual basis, that is, one year from the date of issue.

3. The vehicle that was approved for the operations shall not be altered without the approval of the Gauteng Provincial Regulatory Entity.

4. The distinguishing mark issued with the operating licence must be displayed on the vehicle at all times in the manner prescribed.

5. This service is for the conveyance of groups of passengers on pre-arranged trips including special events with a chauffer driven vehicle.

6. A "special event" means a cultural, marriage, funerals, religious, sporting (supporters or participants), recreational event, or any entertainment, conference, exhibition or show, which is to occur or be held on a specific day or a number of specific consecutive days at a predetermined venue or venues.

7. The vehicle must be marked in the prescribed manner.

8. In the case of a long distance service the holder must keep in the vehicle a complete passenger list as prescribed, namely, name of passenger, contact person, contact number and address.

9. The authority and conditions contained herein may be reviewed at any time.

NOTE: THESE CONDITIONS MUST BE DISPLAYED WITHIN THE VEHICLE AT ALL TIMES.

1) AOGPGP0127252 2) DICE SHUTTLES (PTY) LTD

0 2013/006325/07

4) not available New OL

6)

3) PO BOX 40842, ARCADIA, JOHANNESBURG, 0007

5) 1 x 13 (Seating) Gazette Number: NMBTSHW113 (22 Jul 2019)

7.1.) Proposed List of Routes

7.1.1.) Charter service

7.1.1.1. Pretoria (Origin), Pretoria (Destination) - GPBRCCHARTER02(1100HM1100HM00210425)THE CONVEYANCE OF : CHARTER TYPE SERVICES.

NATIONAL ROUTE CODE:

BOARD ROUTE CODE:GPBRCCHARTER02

DESTINATION: To points with a common destination within the boundaries of the Republic of South Africa and back to points within the province of Gauteng.

ORIGIN: From points situated within the Province of Gauteng.

DESCRIPTION: Trips must be between points situated within the Province of Gauteng to points with a common destination within the boundaries of the Republic of South Africa and transporting the same group back to the starting points within the Province of Gauteng.

TIME-TABLE: Pre-arranged trips.

SERVICE CONDITIONS IMPOSED BY GAUTENG PROVINCIAL REGULATORY ENTITY :

1. This operating license is subject to all relevant provisions of the National Land Transport Act 05 of 2009, the National Land Transport Regulations of 2009, the Regulations of Gauteng Public Transport Regulatory Entity of 2011, National Road Traffic Act 93 of 1996, Regulations in terms of the National Road Traffic Act, 1996 and all the by-laws relevant to the local authority within the applicant's area of operation.

2. A valid certificate of fitness (COF) must be submitted to the Gauteng Provincial Regulatory Entity on an annual basis, that is, one year from the date of issue.

3. The vehicle that was approved for the operations shall not be altered without the approval of the Gauteng Provincial Regulatory Entity.

4. The distinguishing mark issued with the operating licence must be displayed on the vehicle at all times in the manner prescribed.

5. This service is for the conveyance of groups of passengers on pre-arranged trips including special events with a chauffer driven vehicle.

6. A "special event" means a cultural, marriage, funerals, religious, sporting (supporters or participants), recreational event, or any entertainment, conference, exhibition or show, which is to occur or be held on a specific day or a number of specific consecutive days at a predetermined venue or venues.

7. The vehicle must be marked in the prescribed manner.

8. In the case of a long distance service the holder must keep in the vehicle a complete passenger list as prescribed,

namely, name of passenger, contact person, contact number and address. 9. The authority and conditions contained herein may be reviewed at any time.

NOTE: THESE CONDITIONS MUST BE DISPLAYED WITHIN THE VEHICLE AT ALL TIMES.

1) AOGPGP0127252 2) DICE SHUTTLES (PTY) LTD 1 2013/006325/07	3) PO BOX 40842, ARCADIA, JOHANNESBURG, 0007		
4) not available New OL	5) 1 x 4 (Seating)		
6)	Gazette Number: NMBTSHW113 (22 Jul 2019)		
7.1.) Proposed List of Routes7.1.1.) Charter service			
7.1.1.1. Pretoria (Origin), Pretoria (Destination) - GPBRCCHARTER02(1100HM1100HM00210425)THE CONVEYANCE OF : CHARTER TYPE SERVICES.			

NATIONAL ROUTE CODE:

BOARD ROUTE CODE:GPBRCCHARTER02

DESTINATION: To points with a common destination within the boundaries of the Republic of South Africa and back to points within the province of Gauteng.

ORIGIN: From points situated within the Province of Gauteng.

DESCRIPTION: Trips must be between points situated within the Province of Gauteng to points with a common

destination within the boundaries of the Republic of South Africa and transporting the same group back to the starting points within the Province of Gauteng.

TIME-TABLE: Pre-arranged trips.

SERVICE CONDITIONS IMPOSED BY GAUTENG PROVINCIAL REGULATORY ENTITY :

1. This operating license is subject to all relevant provisions of the National Land Transport Act 05 of 2009, the National Land Transport Regulations of 2009, the Regulations of Gauteng Public Transport Regulatory Entity of 2011, National Road Traffic Act 93 of 1996, Regulations in terms of the National Road Traffic Act, 1996 and all the by-laws relevant to the local authority within the applicant's area of operation.

2. A valid certificate of fitness (COF) must be submitted to the Gauteng Provincial Regulatory Entity on an annual basis, that is, one year from the date of issue.

3. The vehicle that was approved for the operations shall not be altered without the approval of the Gauteng Provincial Regulatory Entity.

4. The distinguishing mark issued with the operating licence must be displayed on the vehicle at all times in the manner prescribed.

5. This service is for the conveyance of groups of passengers on pre-arranged trips including special events with a chauffer driven vehicle.

6. A "special event" means a cultural, marriage, funerals, religious, sporting (supporters or participants), recreational event, or any entertainment, conference, exhibition or show, which is to occur or be held on a specific day or a number of specific consecutive days at a predetermined venue or venues.

7. The vehicle must be marked in the prescribed manner.

8. In the case of a long distance service the holder must keep in the vehicle a complete passenger list as prescribed,

namely, name of passenger, contact person, contact number and address.

9. The authority and conditions contained herein may be reviewed at any time.

NOTE: THESÉ CONDITIONS MUST BE DISPLAYED WITHIN THE VEHICLE AT ALL TIMES.

1) AOGPGP0127252 2) DICE SHUTTLES (PTY) LTD 2 2013/006325/07	3) PO BOX 40842, ARCADIA, JOHANNESBURG, 0007
4) not available New OL6)	5) 1 x 4 (Seating) Gazette Number: NMBTSHW113 (22 Jul 2019)
7.1.) Proposed List of Routes	
7.1.1.) Charter service	
 points within the province of Gauteng. ORIGIN: From points situated within the Province of Ga DESCRIPTION: Trips must be between points situated destination within the boundaries of the Republic of Sou points within the Province of Gauteng. TIME-TABLE: Pre-arranged trips. SERVICE CONDITIONS IMPOSED BY GAUTENG PRO 1. This operating license is subject to all relevant provis Land Transport Regulations of 2009, the Regulations of Road Traffic Act 93 of 1996, Regulations in terms of the the local authority within the applicant's area of operatio 2. A valid certificate of fitness (COF) must be submitted that is, one year from the date of issue. 3. The vehicle that was approved for the operating lice prescribed. 5. This service is for the conveyance of groups of passe chauffer driven vehicle. 6. A "special event" means a cultural, marriage, funeral event, or any entertainment, conference, exhibition or si specific consecutive days at a predetermined venue or 7. The vehicle must be marked in the prescribed manner 	ithin the boundaries of the Republic of South Africa and back to nuteng. within the Province of Gauteng to points with a common uth Africa and transporting the same group back to the starting OVINCIAL REGULATORY ENTITY : ions of the National Land Transport Act 05 of 2009, the National f Gauteng Public Transport Regulatory Entity of 2011, National e National Road Traffic Act, 1996 and all the by-laws relevant to on. d to the Gauteng Provincial Regulatory Entity on an annual basis, all not be altered without the approval of the Gauteng Provincial ence must be displayed on the vehicle at all times in the manner engers on pre-arranged trips including special events with a ls, religious, sporting (supporters or participants), recreational how, which is to occur or be held on a specific day or a number of venues. er. t keep in the vehicle a complete passenger list as prescribed, imber and address. e reviewed at any time.
3 2013/006325/07 4) not available New OL	5) 1 x 22 (Seating)
6)	Gazette Number: NMBTSHW113 (22 Jul 2019)
7.1.) Proposed List of Routes	
7.1.1.) Charter service	
 7.1.1.1. Pretoria (Origin), Pretoria (Destination) - GPBRCCHAR CHARTER TYPE SERVICES. NATIONAL ROUTE CODE: BOARD ROUTE CODE:GPBRCCHARTER02 DESTINATION: To points with a common destination w points within the province of Gauteng. 	TER02(1100HM1100HM00210425)THE CONVEYANCE OF : ithin the boundaries of the Republic of South Africa and back to

ORIGIN: From points situated within the Province of Gauteng.

DESCRIPTION: Trips must be between points situated within the Province of Gauteng to points with a common

destination within the boundaries of the Republic of South Africa and transporting the same group back to the starting points within the Province of Gauteng.

TIME-TABLE: Pre-arranged trips.

SERVICE CONDITIONS IMPOSED BY GAUTENG PROVINCIAL REGULATORY ENTITY :

1. This operating license is subject to all relevant provisions of the National Land Transport Act 05 of 2009, the National Land Transport Regulations of 2009, the Regulations of Gauteng Public Transport Regulatory Entity of 2011, National Road Traffic Act 93 of 1996, Regulations in terms of the National Road Traffic Act, 1996 and all the by-laws relevant to the local authority within the applicant's area of operation.

2. A valid certificate of fitness (COF) must be submitted to the Gauteng Provincial Regulatory Entity on an annual basis, that is, one year from the date of issue.

3. The vehicle that was approved for the operations shall not be altered without the approval of the Gauteng Provincial Regulatory Entity.

4. The distinguishing mark issued with the operating licence must be displayed on the vehicle at all times in the manner prescribed.

5. This service is for the conveyance of groups of passengers on pre-arranged trips including special events with a chauffer driven vehicle.

6. A "special event" means a cultural, marriage, funerals, religious, sporting (supporters or participants), recreational event, or any entertainment, conference, exhibition or show, which is to occur or be held on a specific day or a number of specific consecutive days at a predetermined venue or venues.

5) 1 x 7 (Seating)

3) PO BOX 40842, ARCADIA, JOHANNESBURG, 0007

Gazette Number: NMBTSHW113 (22 Jul 2019)

7. The vehicle must be marked in the prescribed manner.

8. In the case of a long distance service the holder must keep in the vehicle a complete passenger list as prescribed, namely, name of passenger, contact person, contact number and address.

The authority and conditions contained herein may be reviewed at any time.

NOTE: THESE CONDITIONS MUST BE DISPLAYED WITHIN THE VEHICLE AT ALL TIMES.

1) AOGPGP0127252 2)	DICE SHUTTLES (PTY) LTD
5	2013/006325/07

4) not available New OL

6)

7.1.) Proposed List of Routes

7.1.1.) Charter service

7.1.1.1. Pretoria (Origin), Pretoria (Destination) - GPBRCCHARTER02(1100HM1100HM00210425)THE CONVEYANCE OF : CHARTER TYPE SERVICES.

NATIONAL ROUTE CODE:

BOARD ROUTE CODE: GPBRCCHARTER02

DESTINATION: To points with a common destination within the boundaries of the Republic of South Africa and back to points within the province of Gauteng.

ORIGIN: From points situated within the Province of Gauteng.

DESCRIPTION: Trips must be between points situated within the Province of Gauteng to points with a common destination within the boundaries of the Republic of South Africa and transporting the same group back to the starting points within the Province of Gauteng.

TIME-TABLE: Pre-arranged trips.

SERVICE CONDITIONS IMPOSED BY GAUTENG PROVINCIAL REGULATORY ENTITY :

1. This operating license is subject to all relevant provisions of the National Land Transport Act 05 of 2009, the National Land Transport Regulations of 2009, the Regulations of Gauteng Public Transport Regulatory Entity of 2011, National Road Traffic Act 93 of 1996, Regulations in terms of the National Road Traffic Act, 1996 and all the by-laws relevant to the local authority within the applicant's area of operation.

2. A valid certificate of fitness (COF) must be submitted to the Gauteng Provincial Regulatory Entity on an annual basis, that is, one year from the date of issue.

3. The vehicle that was approved for the operations shall not be altered without the approval of the Gauteng Provincial Regulatory Entity.

4. The distinguishing mark issued with the operating licence must be displayed on the vehicle at all times in the manner prescribed.

5. This service is for the conveyance of groups of passengers on pre-arranged trips including special events with a chauffer driven vehicle.

6. A "special event" means a cultural, marriage, funerals, religious, sporting (supporters or participants), recreational event, or any entertainment, conference, exhibition or show, which is to occur or be held on a specific day or a number of specific consecutive days at a predetermined venue or venues.

7. The vehicle must be marked in the prescribed manner.

8. In the case of a long distance service the holder must keep in the vehicle a complete passenger list as prescribed, namely, name of passenger, contact person, contact number and address.

9. The authority and conditions contained herein may be reviewed at any time.

NOTE: THESE CONDITIONS MUST BE DISPLAYED WITHIN THE VEHICLE AT ALL TIMES.

1) AOGPGP0127252 6	 DICE SHUTTLES (PTY) LTD 2013/006325/07 	3) PO BOX 40842	, ARCADIA, JOHANNESBURG, 0007
4) not available6)	New OL	5) 1 x 14 (Seating) Gazette Number:	NMBTSHW113 (22 Jul 2019)
7.1.) Proposed List of 7.1.1.) Charter service			
CHARTER T NATIONAL F BOARD ROU DESTINATIO points within ORIGIN: Fro DESCRIPTIO destination w points within TIME-TABLE SERVICE CO 1. This opera Land Transp Road Traffic the local auth 2. A valid ce that is, one y 3. The vehic Regulatory E 4. The disting prescribed. 5. This servic chauffer driv 6. A "special event, or any specific cons 7. The vehicl 8. In the case namely, nam 9. The autho NOTE: THE	the province of Gauteng. m points situated within the Province of Ga DN: Trips must be between points situated within the boundaries of the Republic of So the Province of Gauteng. E: Pre-arranged trips. ONDITIONS IMPOSED BY GAUTENG PR ating license is subject to all relevant provise ort Regulations of 2009, the Regulations of Act 93 of 1996, Regulations in terms of the hority within the applicant's area of operative erificate of fitness (COF) must be submitted rear from the date of issue. I that was approved for the operations sh entity. guishing mark issued with the operating license ce is for the conveyance of groups of pass en vehicle. event'' means a cultural, marriage, funeral	vithin the boundaries auteng. I within the Province of uth Africa and transpo- control of the National I of Gauteng Public Trais e National Road Traff on. d to the Gauteng Pro- hall not be altered with thence must be display engers on pre-arrang als, religious, sporting show, which is to occu- venues. er. st keep in the vehicle umber and address. be reviewed at any tim WITHIN THE VEHIC	of the Republic of South Africa and back to of Gauteng to points with a common borting the same group back to the starting TORY ENTITY : Land Transport Act 05 of 2009, the National nsport Regulatory Entity of 2011, National ic Act, 1996 and all the by-laws relevant to vincial Regulatory Entity on an annual basis, nout the approval of the Gauteng Provincial red on the vehicle at all times in the manner ed trips including special events with a (supporters or participants), recreational ur or be held on a specific day or a number of a complete passenger list as prescribed, ne.
3	2013/006325/07	5) 1 o Box 40042	

4) not available
 6)

7.1.) Proposed List of Routes

7.1.1.) Charter service

7.1.1.1. Pretoria (Origin), Pretoria (Destination) - GPBRCCHARTER02(1100HM1100HM00210425)THE CONVEYANCE OF : CHARTER TYPE SERVICES.

NATIONAL ROUTE CODE:

New OL

BOARD ROUTE CODE: GPBRCCHARTER02

DESTINATION: To points with a common destination within the boundaries of the Republic of South Africa and back to points within the province of Gauteng.

5) 1 x 30 (Seating)

Gazette Number: NMBTSHW113 (22 Jul 2019)

ORIGIN: From points situated within the Province of Gauteng.

DESCRIPTION: Trips must be between points situated within the Province of Gauteng to points with a common destination within the boundaries of the Republic of South Africa and transporting the same group back to the starting points within the Province of Gauteng.

TIME-TABLE: Pre-arranged trips.

SERVICE CONDITIONS IMPOSED BY GAUTENG PROVINCIAL REGULATORY ENTITY :

1. This operating license is subject to all relevant provisions of the National Land Transport Act 05 of 2009, the National Land Transport Regulations of 2009, the Regulations of Gauteng Public Transport Regulatory Entity of 2011, National Road Traffic Act 93 of 1996, Regulations in terms of the National Road Traffic Act, 1996 and all the by-laws relevant to the local authority within the applicant's area of operation.

2. A valid certificate of fitness (COF) must be submitted to the Gauteng Provincial Regulatory Entity on an annual basis, that is, one year from the date of issue.

3. The vehicle that was approved for the operations shall not be altered without the approval of the Gauteng Provincial

Regulatory Entity.

4. The distinguishing mark issued with the operating licence must be displayed on the vehicle at all times in the manner prescribed.

5. This service is for the conveyance of groups of passengers on pre-arranged trips including special events with a chauffer driven vehicle.

6. A "special event" means a cultural, marriage, funerals, religious, sporting (supporters or participants), recreational event, or any entertainment, conference, exhibition or show, which is to occur or be held on a specific day or a number of specific consecutive days at a predetermined venue or venues.

7. The vehicle must be marked in the prescribed manner.

8. In the case of a long distance service the holder must keep in the vehicle a complete passenger list as prescribed, namely, name of passenger, contact person, contact number and address.

The authority and conditions contained herein may be reviewed at any time.

NOTE: THESE CONDITIONS MUST BE DISPLAYED WITHIN THE VEHICLE AT ALL TIMES.

1) AOGPGP0127253 2) TSHILILO MERINA MANDIWANA 7 6107070126088	 113 MAZABUKA FLATS, SUNNYSIDE, PRETORIA, 0001
4) not available New OL	5) 1 x 4 (Seating)
6)	Gazette Number: NMBTSHW113 (22 Jul 2019)
7.1.) Proposed List of Routes	
7.1.1.) Metered taxi	
Metropolitan Municipality. DESCRIPTION: Conveyance of Metered Taxi passen available for hire by hailing, by telephone or by any ot within the Boundaries of the Republic of South Africa. TIME TABLES: Not Applicable - GPBRCMETUBER1(SERVICE. NATIONAL ROUTE CODE: BOARD ROUTE CODE: GPBRCMETUBER1 DESTINATION: To Any Where in the Republic Of Sou ORIGIN: The Operator is allowed to start the journey Metropolitan Municipality. DESCRIPTION: Conveyance of Metered Taxi passen	uth Africa. from Cnr. Eskia Mphahlele and WF Nkomo within TSHWANE agers may stand for hire at a holding area as defined above and is ther communication the Tshwane Metropolitan Area to anywhere (1205N912059J10261158)THE CONVEYANCE: METERED TAXI uth Africa. from Cnr. Eskia Mphahlele and WF Nkomo within TSHWANE agers may stand for hire at a holding area as defined above and is ther communication the Tshwane Metropolitan Area to anywhere
1) AOGPGP0127258 2) SIPHIWE DAVID MOSIA 821015588	0088) 481GRANAAT STREET, MONTANA, TSHWANE, 0002
2 4) not available New OL	5) 1 x 14 (Seating)
6)	Gazette Number: NMBTSHW113 (22 Jul 2019)
7.1.) Proposed List of Routes	
7.1.1.) Educational Transport	
7.1.1.1. Area of Operation - THE CONVEYANCE OF EDUCA NATIONAL ROUTE CODE: BOARD ROUTE CODE: RASBRCEDUMOS DESTINATION: To Schools and other Places of SPAI ORIGIN: From residential areas in and around OLIEV DESCRIPTION: The Education service is specifically supervisors between places of residence (their) and E TIME TABLES: The schedules for this service are as DEPARTURE TIMES: 05:00AM – 06:05 AM RETURN TIMES: 14:00PM- 16:30PM ROUTE DESCRIPTION:	RK SCHOOLS within TSHWANE Metropolitan Municipality. (ENHOUTBOSCH in Tshwane Metropolitan Municipality. for the conveyance of learners, students, pre-school children, and Education, institutions. follows: ce passengers from residential areas within Tshwane Metropolitan IE CONVEYANCE OF EDUCATION SERVICES:
	26

DESTINATION: To Schools and other Places of SPARK SCHOOLS within TSHWANE Metropolitan Municipality. ORIGIN: From residential areas in and around OLIEVENHOUTBOSCH in Tshwane Metropolitan Municipality. DESCRIPTION: The Education service is specifically for the conveyance of learners, students, pre-school children, and supervisors between places of residence (their) and Education, institutions. TIME TABLES: The schedules for this service are as follows: DEPARTURE TIMES: 05:00AM - 06:05 AM **RETURN TIMES: 14:00PM- 16:30PM** ROUTE DESCRIPTION: Conveyance of SCHOOLAR/EDUCATION type service passengers from residential areas within Tshwane Metropolitan. 7.1.2.) Charter service 7.1.2.1. Pretoria (Origin), Pretoria (Destination) - GPBRCCHARTER02(1100HM1100HM00210425)THE CONVEYANCE OF : CHARTER TYPE SERVICES. NATIONAL ROUTE CODE: BOARD ROUTE CODE: GPBRCCHARTER02 DESTINATION: To points with a common destination within the boundaries of the Republic of South Africa and back to points within the province of Gauteng. ORIGIN: From points situated within the Province of Gauteng. DESCRIPTION: Trips must be between points situated within the Province of Gauteng to points with a common destination within the boundaries of the Republic of South Africa and transporting the same group back to the starting points within the Province of Gauteng. TIME-TABLE: Pre-arranged trips SERVICE CONDITIONS IMPOSED BY GAUTENG PROVINCIAL REGULATORY ENTITY : 1. This operating license is subject to all relevant provisions of the National Land Transport Act 05 of 2009, the National Land Transport Regulations of 2009, the Regulations of Gauteng Public Transport Regulatory Entity of 2011, National Road Traffic Act 93 of 1996, Regulations in terms of the National Road Traffic Act, 1996 and all the by-laws relevant to the local authority within the applicant's area of operation. 2. A valid certificate of fitness (COF) must be submitted to the Gauteng Provincial Regulatory Entity on an annual basis, that is, one year from the date of issue. 3. The vehicle that was approved for the operations shall not be altered without the approval of the Gauteng Provincial Regulatory Entity. 4. The distinguishing mark issued with the operating licence must be displayed on the vehicle at all times in the manner prescribed. 5. This service is for the conveyance of groups of passengers on pre-arranged trips including special events with a chauffer driven vehicle. 6. A "special event" means a cultural, marriage, funerals, religious, sporting (supporters or participants), recreational event, or any entertainment, conference, exhibition or show, which is to occur or be held on a specific day or a number of specific consecutive days at a predetermined venue or venues. 7. The vehicle must be marked in the prescribed manner. 8. In the case of a long distance service the holder must keep in the vehicle a complete passenger list as prescribed, namely, name of passenger, contact person, contact number and address. 9. The authority and conditions contained herein may be reviewed at any time. NOTE: THESE CONDITIONS MUST BE DISPLAYED WITHIN THE VEHICLE AT ALL TIMES. 1) AOGPGP0127309 2) ORIA KAGISO LEDWABA 3) MARJORAM ESTATE NO 19, 53 MARJORAM 7909065511086 AVENUE, ANNLIN, 0001 CENTURION METERED TAXI ASSOCIATION 4) not available New OL 5) 1 x 4 (Seating) Gazette Number: NMBTSHW113 (22 Jul 2019) 7.1.) Proposed List of Routes 7.1.1.) Metered taxi 7.1.1.1. Area of Operation - THE CONVEYANCE OF METERED TAXI SERVICES. NATIONAL ROUTE CODE: BOARD ROUTE CODE: GPBRCMETCENTURION

DESTINATION: To any where in the Republic of South Africa. ORIGIN: The operator is allowed to start the journey from a Holding / Parking area in CENTURION MALL in TSHWANE Metropolitan municipality. DESCRIPTION: Conveyance of Metered taxi type services passengers from any point within the boundaries of TSHWANE Metropolitan Municipality to any point within the Boundaries of the Republic of South Africa. TIME TABLES: Not applicable

- GPBRCMETCENTURION(1205MG1100HM00212833)THE CONVEYANCE OF METERED TAXI SERVICES. NATIONAL ROUTE CODE:

BOARD ROUTE CODE: GPBRCMETCENTURION

6)

DESTINATION: To any where in the Republic of South Africa. ORIGIN: The operator is allowed to start the journey from a Holding / Parking area in CENTURION MALL in TSHWANE Metropolitan municipality.

DESCRIPTION: Conveyance of Metered taxi type services passengers from any point within the boundaries of

.

TSHWANE Metropolitan Municipality to any point within the Boundaries of the Republic of South Africa. TIME TABLES: Not applicable

1) AOGPGP0127320 2) 2) W.R. BALOYI 6805145318081	3) 1133 PORTION TSHWANE, 040	0 0 MAROKILONG, HAMMANSKRAAL,
4) not available	New OL	5) 1 x 15 (Seating)	
6)		Gazette Number:	NMBTSHW113 (22 Jul 2019)
7.1.) Proposed List c			
7.1.1.) Charter servi			
CHARTER NATIONAL BOARD RO DESTINATI points withir ORIGIN: Fro DESCRIPTI destination v points withir TIME-TABL SERVICE C 1. This oper Land Transp Road Traffic the local aut 2. A valid c that is, one 3. The vehi Regulatory I 4. The distir prescribed. 5. This serv chauffer driv 6. A "specia event, or an specific con 7. The vehic 8. In the cas namely, nar 9. The autho	year from the date of issue. cle that was approved for the operations sh Entity. iguishing mark issued with the operating lice ice is for the conveyance of groups of passe yen vehicle. Il event" means a cultural, marriage, funeral	ithin the boundaries of within the Province of uth Africa and transpo OVINCIAL REGULAT ions of the National L f Gauteng Public Trar National Road Traffi on. d to the Gauteng Prov all not be altered with ence must be displaye engers on pre-arrange ls, religious, sporting of how, which is to occu venues. er. t keep in the vehicle a umber and address. e reviewed at any tim	of the Republic of South Africa and back to f Gauteng to points with a common orting the same group back to the starting TORY ENTITY : and Transport Act 05 of 2009, the National hsport Regulatory Entity of 2011, National c Act, 1996 and all the by-laws relevant to vincial Regulatory Entity on an annual basis, out the approval of the Gauteng Provincial ed on the vehicle at all times in the manner ed trips including special events with a (supporters or participants), recreational r or be held on a specific day or a number of a complete passenger list as prescribed, e.
1) AOGPGP0127362 1	2 2) MANDLA MISHACK MASANGO 7909255684081	3) 2768 SECTION	TWO, TEMBA, TSHWANE, 0407
4) not available	New OL	5) 1 x 11 (Seating)	
6)		Gazette Number:	NMBTSHW113 (22 Jul 2019)
7.1.) Proposed List of7.1.1.) Charter servi			
 7.1.1.) Charter service 7.1.1.1. Pretoria (Origin), Pretoria (Destination) - GPBRCCHARTER02(1100HM1100HM00210425)THE CONVEYANCE OF : CHARTER TYPE SERVICES. NATIONAL ROUTE CODE: BOARD ROUTE CODE:GPBRCCHARTER02 DESTINATION: To points with a common destination within the boundaries of the Republic of South Africa and back to points within the province of Gauteng. ORIGIN: From points situated within the Province of Gauteng. DESCRIPTION: Trips must be between points situated within the Province of Gauteng to points with a common destination within the Province of South Africa and transporting the same group back to the starting points within the Province of Gauteng. TIME-TABLE: Pre-arranged trips. SERVICE CONDITIONS IMPOSED BY GAUTENG PROVINCIAL REGULATORY ENTITY : 1. This operating license is subject to all relevant provisions of the National Land Transport Act 05 of 2009, the National 28 			

Land Transport Regulations of 2009, the Regulations of Gauteng Public Transport Regulatory Entity of 2011, National Road Traffic Act 93 of 1996, Regulations in terms of the National Road Traffic Act, 1996 and all the by-laws relevant to the local authority within the applicant's area of operation.

2. A valid certificate of fitness (COF) must be submitted to the Gauteng Provincial Regulatory Entity on an annual basis, that is, one year from the date of issue.

3. The vehicle that was approved for the operations shall not be altered without the approval of the Gauteng Provincial Regulatory Entity.

4. The distinguishing mark issued with the operating licence must be displayed on the vehicle at all times in the manner prescribed.

5. This service is for the conveyance of groups of passengers on pre-arranged trips including special events with a chauffer driven vehicle.

6. A "special event" means a cultural, marriage, funerals, religious, sporting (supporters or participants), recreational event, or any entertainment, conference, exhibition or show, which is to occur or be held on a specific day or a number of specific consecutive days at a predetermined venue or venues.

7. The vehicle must be marked in the prescribed manner.

8. In the case of a long distance service the holder must keep in the vehicle a complete passenger list as prescribed, namely, name of passenger, contact person, contact number and address.

9. The authority and conditions contained herein may be reviewed at any time.

NOTE: THESE CONDITIONS MUST BE DISPLAYED WITHIN THE VEHICLE AT ALL TIMES.

1) AOGPGP0127368 2) MDABAZI BUSINESS ENTERPRISESS 3) UNIT 4 STAND 4538, TEMBA, TSHWANE, 0407 2004/031675/23 1 New OL 4) not available 5) 1 x 22 (Seating)

6)

7.1.) Proposed List of Routes

7.1.1.) Charter service

7.1.1.1. Pretoria (Origin), Pretoria (Destination) - GPBRCCHARTER02(1100HM1100HM00210425)THE CONVEYANCE OF : CHARTER TYPE SERVICES.

NATIONAL ROUTE CODE:

BOARD ROUTE CODE: GPBRCCHARTER02

DESTINATION: To points with a common destination within the boundaries of the Republic of South Africa and back to points within the province of Gauteng.

Gazette Number: NMBTSHW113 (22 Jul 2019)

ORIGIN: From points situated within the Province of Gauteng.

DESCRIPTION: Trips must be between points situated within the Province of Gauteng to points with a common destination within the boundaries of the Republic of South Africa and transporting the same group back to the starting points within the Province of Gauteng.

TIME-TABLE: Pre-arranged trips.

SERVICE CONDITIONS IMPOSED BY GAUTENG PROVINCIAL REGULATORY ENTITY :

1. This operating license is subject to all relevant provisions of the National Land Transport Act 05 of 2009, the National Land Transport Regulations of 2009, the Regulations of Gauteng Public Transport Regulatory Entity of 2011, National Road Traffic Act 93 of 1996, Regulations in terms of the National Road Traffic Act, 1996 and all the by-laws relevant to the local authority within the applicant's area of operation.

2. A valid certificate of fitness (COF) must be submitted to the Gauteng Provincial Regulatory Entity on an annual basis, that is, one year from the date of issue.

3. The vehicle that was approved for the operations shall not be altered without the approval of the Gauteng Provincial Regulatory Entity.

4. The distinguishing mark issued with the operating licence must be displayed on the vehicle at all times in the manner prescribed

5. This service is for the conveyance of groups of passengers on pre-arranged trips including special events with a chauffer driven vehicle.

6. A "special event" means a cultural, marriage, funerals, religious, sporting (supporters or participants), recreational event, or any entertainment, conference, exhibition or show, which is to occur or be held on a specific day or a number of specific consecutive days at a predetermined venue or venues.

7. The vehicle must be marked in the prescribed manner.

8. In the case of a long distance service the holder must keep in the vehicle a complete passenger list as prescribed, namely, name of passenger, contact person, contact number and address.

9. The authority and conditions contained herein may be reviewed at any time.

NOTE: THESE CONDITIONS MUST BE DISPLAYED WITHIN THE VEHICLE AT ALL TIMES.

1) AOGPGP012737	2 2) BATANDWA NTLEBI 8609036332088	3) 10600 YHATCH	I HILL HOA, CENTU	IRION, TSHWANE
2		0157		
not available	New OL	5) 1 x 4 (Seating)		
6)		Gazette Number:	NMBTSHW113 (22	2 Jul 2019)

6)

7.1.) Proposed List of Routes

7.1.1.) Metered taxi

7.1.1.1. Area of Operation - THE CONVEYANCE: METERED TAXI SERVICE. NATIONAL ROUTE CODE: BOARD ROUTE CODE: GPBRCMETUBER1 DESTINATION: To Any Where in the Republic Of South Africa. ORIGIN: The Operator is allowed to start the journey from Cnr. Eskia Mphahlele and WF Nkomo within TSHWANE Metropolitan Municipality. DESCRIPTION: Conveyance of Metered Taxi passengers may stand for hire at a holding area as defined above and is available for hire by hailing, by telephone or by any other communication the Tshwane Metropolitan Area to anywhere within the Boundaries of the Republic of South Africa. TIME TABLES: Not Applicable - GPBRCMETUBER1(1205N912059J10261158)THE CONVEYANCE: METERED TAXI SERVICE. NATIONAL ROUTE CODE: BOARD ROUTE CODE: GPBRCMETUBER1 DESTINATION: To Any Where in the Republic Of South Africa. ORIGIN: The Operator is allowed to start the journey from Cnr. Eskia Mphahlele and WF Nkomo within TSHWANE Metropolitan Municipality. DESCRIPTION: Conveyance of Metered Taxi passengers may stand for hire at a holding area as defined above and is available for hire by hailing, by telephone or by any other communication the Tshwane Metropolitan Area to anywhere

within the Boundaries of the Republic of South Africa.

TIME TABLES: Not Applicable

1) AOGPGP0127378 2) SOKESIMBONE TRANSPORT	3) PO BOX 1666, BRONKHORSTSPRUIT, TSHWANE,	
2 SERVICES 2004/112664/23	1020	
4) not available New OL	5) 1 x 23 (Seating)	
6)	Gazette Number: NMBTSHW113 (22 Jul 2019)	

7.1.) Proposed List of Routes

7.1.1.) Charter service

7.1.1.1. Pretoria (Origin), Pretoria (Destination) - GPBRCCHARTER02(1100HM1100HM00210425)THE CONVEYANCE OF : CHARTER TYPE SERVICES.

NATIONAL ROUTE CODE: BOARD ROUTE CODE:GPBRCCHARTER02

DESTINATION: To points with a common destination within the boundaries of the Republic of South Africa and back to points within the province of Gauteng.

ORIGIN: From points situated within the Province of Gauteng.

DESCRIPTION: Trips must be between points situated within the Province of Gauteng to points with a common destination within the boundaries of the Republic of South Africa and transporting the same group back to the starting points within the Province of Gauteng.

TIME-TABLE: Pre-arranged trips.

SERVICE CONDITIONS IMPOSED BY GAUTENG PROVINCIAL REGULATORY ENTITY :

1. This operating license is subject to all relevant provisions of the National Land Transport Act 05 of 2009, the National Land Transport Regulations of 2009, the Regulations of Gauteng Public Transport Regulatory Entity of 2011, National Road Traffic Act 93 of 1996, Regulations in terms of the National Road Traffic Act, 1996 and all the by-laws relevant to the local authority within the applicant's area of operation.

2. A valid certificate of fitness (COF) must be submitted to the Gauteng Provincial Regulatory Entity on an annual basis, that is, one year from the date of issue.

3. The vehicle that was approved for the operations shall not be altered without the approval of the Gauteng Provincial Regulatory Entity.

4. The distinguishing mark issued with the operating licence must be displayed on the vehicle at all times in the manner prescribed.

5. This service is for the conveyance of groups of passengers on pre-arranged trips including special events with a chauffer driven vehicle.

6. A "special event" means a cultural, marriage, funerals, religious, sporting (supporters or participants), recreational event, or any entertainment, conference, exhibition or show, which is to occur or be held on a specific day or a number of specific consecutive days at a predetermined venue or venues.

7. The vehicle must be marked in the prescribed manner.

8. In the case of a long distance service the holder must keep in the vehicle a complete passenger list as prescribed, namely, name of passenger, contact person, contact number and address.

The authority and conditions contained herein may be reviewed at any time.

NOTE: THESE CONDITIONS MUST BE DISPLAYED WITHIN THE VEHICLE AT ALL TIMES.

1) AOGPGP0127378 2) SOKESIMBONE TRANSPORT

3) PO BOX 1666, BRONKHORSTSPRUIT, TSHWANE,

8 SERVICES 2004/112664/23 1020 4) not available 5) 1 x 23 (Seating) New OL Gazette Number: NMBTSHW113 (22 Jul 2019) 6) 7.1.) Proposed List of Routes 7.1.1.) Charter service 7.1.1.1. Pretoria (Origin), Pretoria (Destination) - GPBRCCHARTER02(1100HM1100HM00210425)THE CONVEYANCE OF : CHARTER TYPE SERVICES. NATIONAL ROUTE CODE: BOARD ROUTE CODE: GPBRCCHARTER02 DESTINATION: To points with a common destination within the boundaries of the Republic of South Africa and back to points within the province of Gauteng. ORIGIN: From points situated within the Province of Gauteng. DESCRIPTION: Trips must be between points situated within the Province of Gauteng to points with a common destination within the boundaries of the Republic of South Africa and transporting the same group back to the starting points within the Province of Gauteng. TIME-TABLE: Pre-arranged trips. SERVICE CONDITIONS IMPOSED BY GAUTENG PROVINCIAL REGULATORY ENTITY : 1. This operating license is subject to all relevant provisions of the National Land Transport Act 05 of 2009, the National Land Transport Regulations of 2009, the Regulations of Gauteng Public Transport Regulatory Entity of 2011, National Road Traffic Act 93 of 1996, Regulations in terms of the National Road Traffic Act, 1996 and all the by-laws relevant to the local authority within the applicant's area of operation. 2. A valid certificate of fitness (COF) must be submitted to the Gauteng Provincial Regulatory Entity on an annual basis, that is, one year from the date of issue. 3. The vehicle that was approved for the operations shall not be altered without the approval of the Gauteng Provincial Regulatory Entity. 4. The distinguishing mark issued with the operating licence must be displayed on the vehicle at all times in the manner prescribed. 5. This service is for the conveyance of groups of passengers on pre-arranged trips including special events with a chauffer driven vehicle. 6. A "special event" means a cultural, marriage, funerals, religious, sporting (supporters or participants), recreational event, or any entertainment, conference, exhibition or show, which is to occur or be held on a specific day or a number of specific consecutive days at a predetermined venue or venues. 7. The vehicle must be marked in the prescribed manner. 8. In the case of a long distance service the holder must keep in the vehicle a complete passenger list as prescribed, namely, name of passenger, contact person, contact number and address. 9. The authority and conditions contained herein may be reviewed at any time. NOTE: THESE CONDITIONS MUST BE DISPLAYED WITHIN THE VEHICLE AT ALL TIMES. 1) AOGPGP0127384 2) THEFU CONSULTING AND PROJECTS3) 14 MOKWAPE STREET, MAMELODI EAST, CC 2011/077418/23 TSHWANE, 0122 BURGERS PARK MINNAR THABO q SEHUME SCHEIDING MANHATTAN METERED TAXI ASSOCIATION New OL 5) 1 x 6 (Seating) 4) not available 6) Gazette Number: NMBTSHW113 (22 Jul 2019) 7.1.) Proposed List of Routes 7.1.1.) Metered taxi 7.1.1.1. Area of Operation - The conveyance: Metered taxi service. National Route code: Board route code: Destination: To any where in the Republic of South Africa. (This must be in accordance with the application made before the Gauteng Provincial Regulatory Entity.). Origin: The operator is allowed to start the journey from LILIAN NGOYI FORMERLY KNOWN AS VAN DER WALT(PRETORIA)IN TSHWANE METRO. Description: Time Tables: Not applicable - GPBRCMETVDW(1205N91205N900204969)The conveyance: Metered taxi service. National Route code: Board route code: Destination: To any where in the Republic of South Africa. (This must be in accordance with the application made before the Gauteng Provincial Regulatory Entity.). Origin: The operator is allowed to start the journey from LILIAN NGOYI FORMERLY KNOWN AS VAN DER WALT(PRETORIA)IN TSHWANE METRO. Description:

Time Tables: Not applicable

1) AOGPGP012738 7	7 2) VUYANI TEMBANI 9003286231084	3) 17 RIVERSIDE, 101 WILD AVENUE, NEWLANDS, 0181 BURGERS PARK MINNAR THABO SEHUME SCHEIDING MANHATTAN METERED TAXI ASSOCIATION
 4) not available 6) 	New OL	5) 1 x 4 (Seating) Gazette Number: NMBTSHW113 (22 Jul 2019)
7.1.) Proposed List of 7.1.1.) Metered taxi	of Routes	
National Ro Board route Destination the Gauten Origin: The WALT(PRE Description. Time Table National Ro Board route Destination the Gauten Origin: The WALT(PRE Description	code: To any where in the Republic of South Afric provincial Regulatory Entity.). operator is allowed to start the journey from TORIA)IN TSHWANE METRO. S: Not applicable - GPBRCMETVDW(1205N) inte code: To any where in the Republic of South Afric provincial Regulatory Entity.). operator is allowed to start the journey from TORIA)IN TSHWANE METRO.	ce. ca. (This must be in accordance with the application made before LILIAN NGOYI FORMERLY KNOWN AS VAN DER 91205N900204969)The conveyance: Metered taxi service. ca. (This must be in accordance with the application made before LILIAN NGOYI FORMERLY KNOWN AS VAN DER
1) AOGPGP012738 8	7 2) VUYO TEMBANI 9003285206087	3) 17 RIVERSIDE, NEWLANDS, TSHWANE, 0181 BURGERS PARK MINNAR THABO SEHUME SCHEIDING MANHATTAN METERED TAXI ASSOCIATION
 4) not available 6) 	New OL	5) 1 x 4 (Seating) Gazette Number: NMBTSHW113 (22 Jul 2019)
7.1.) Proposed List of 7.1.1.) Metered taxi		
National Ro Board route Destination the Gauten Origin: The WALT(PRE Description Time Table National Ro Board route Destination the Gauten Origin: The WALT(PRE Description	code: To any where in the Republic of South Afric provincial Regulatory Entity.). operator is allowed to start the journey from TORIA)IN TSHWANE METRO. S: Not applicable - GPBRCMETVDW(1205N) ute code: To any where in the Republic of South Afric provincial Regulatory Entity.). operator is allowed to start the journey from TORIA)IN TSHWANE METRO.	ce. ca. (This must be in accordance with the application made before LILIAN NGOYI FORMERLY KNOWN AS VAN DER 91205N900204969)The conveyance: Metered taxi service. ca. (This must be in accordance with the application made before LILIAN NGOYI FORMERLY KNOWN AS VAN DER
1) AOGPGP012739 8	0 2) KELIFILWE NTLHOKOANE TERENCE MAGODIELO 6802205492088	3) PO BOX 4882, THE REEDS, TSHWANE, 0061
4) not available	New OL	5) 1 x 22 (Seating)

4) not available
 6)

5) 1 x 22 (Seating) Gazette Number: NMBTSHW113 (22 Jul 2019)

7.1.) Proposed List of Routes

7.1.1.) Educational Transport

7.1.1.1. Area of Operation - THE CONVEYANCE OF EDUCATION SERVICES: NATIONAL ROUTE CODE: BOARD ROUTE CODE: RASBRCEDUELO DESTINATION: To Schools and other Places of JOLLY JUMPING KIDZ PRE-PRIMARY SCHOOL within TSHWANE Metropolitan Municipality. ORIGIN: From residential areas in and around THE REEDS in Tshwane Metropolitan Municipality. DESCRIPTION: The Education service is specifically for the conveyance of learners, students, pre-school children, and supervisors between places of residence (their) and Education, institutions. TIME TABLES: The schedules for this service are as follows: DEPARTURE TIMES: 05:45AM - 06:20AM RETURN TIMES: 12:45- 15:50PM ROUTE DESCRIPTION: Conveyance of SCHOOLAR/EDUCATION type service passengers from residential areas within Tshwane Metropolitan. -RASBRCEDUELO(GPRASBRCEDUEL0317194)THE CONVEYANCE OF EDUCATION SERVICES: NATIONAL ROUTE CODE: BOARD ROUTE CODE: RASBRCEDUELO DESTINATION: To Schools and other Places of JOLLY JUMPING KIDZ PRE-PRIMARY SCHOOL within TSHWANE Metropolitan Municipality. ORIGIN: From residential areas in and around THE REEDS in Tshwane Metropolitan Municipality. DESCRIPTION: The Education service is specifically for the conveyance of learners, students, pre-school children, and supervisors between places of residence (their) and Education, institutions. TIME TABLES: The schedules for this service are as follows: DEPARTURE TIMES: 05:45AM - 06:20AM RETURN TIMES: 12:45- 15:50PM ROUTE DESCRIPTION: Conveyance of SCHOOLAR/EDUCATION type service passengers from residential areas within Tshwane Metropolitan. 1) AOGPGP0127395 2) MP SEKGOBELA 7009215787080 3) 4063 ETSOSENG, ERASMUS, TSHWANE, 0152 7 4) not available New OL 5) 1 x 15 (Seating) 6) Gazette Number: NMBTSHW113 (22 Jul 2019) 7.1.) Proposed List of Routes 7.1.1.) Charter service 7.1.1.1. Pretoria (Origin), Pretoria (Destination) - GPBRCCHARTER02(1100HM1100HM00210425)THE CONVEYANCE OF : CHARTER TYPE SERVICES. NATIONAL ROUTE CODE: BOARD ROUTE CODE: GPBRCCHARTER02 DESTINATION: To points with a common destination within the boundaries of the Republic of South Africa and back to points within the province of Gauteng. ORIGIN: From points situated within the Province of Gauteng. DESCRIPTION: Trips must be between points situated within the Province of Gauteng to points with a common destination within the boundaries of the Republic of South Africa and transporting the same group back to the starting points within the Province of Gauteng. . TIME-TABLE: Pre-arranged trips. SERVICE CONDITIONS IMPOSED BY GAUTENG PROVINCIAL REGULATORY ENTITY : 1. This operating license is subject to all relevant provisions of the National Land Transport Act 05 of 2009, the National Land Transport Regulations of 2009, the Regulations of Gauteng Public Transport Regulatory Entity of 2011, National Road Traffic Act 93 of 1996, Regulations in terms of the National Road Traffic Act, 1996 and all the by-laws relevant to the local authority within the applicant's area of operation. 2. A valid certificate of fitness (COF) must be submitted to the Gauteng Provincial Regulatory Entity on an annual basis, that is, one year from the date of issue. 3. The vehicle that was approved for the operations shall not be altered without the approval of the Gauteng Provincial Regulatory Entity. 4. The distinguishing mark issued with the operating licence must be displayed on the vehicle at all times in the manner prescribed. 5. This service is for the conveyance of groups of passengers on pre-arranged trips including special events with a chauffer driven vehicle 6. A "special event" means a cultural, marriage, funerals, religious, sporting (supporters or participants), recreational event, or any entertainment, conference, exhibition or show, which is to occur or be held on a specific day or a number of specific consecutive days at a predetermined venue or venues. 7. The vehicle must be marked in the prescribed manner. 8. In the case of a long distance service the holder must keep in the vehicle a complete passenger list as prescribed, namely, name of passenger, contact person, contact number and address. 9. The authority and conditions contained herein may be reviewed at any time. NOTE: THESE CONDITIONS MUST BE DISPLAYED WITHIN THE VEHICLE AT ALL TIMES. 33

1) AOGPGP01273992 9	2) SOKESIMBONE TRANSPORT SERVICES 2004/112664/23	 PO BOX 1666, BRONKHORSTSPRUIT, TSHWANE, 1020
 4) not available 6) 	New OL	5) 1 x 14 (Seating) Gazette Number: NMBTSHW113 (22 Jul 2019)
7.1.) Proposed List of 7.1.1.) Charter service		
 7.1.1.1. Pretoria (Orig CHARTER TY NATIONAL R BOARD ROU DESTINATIO points within t ORIGIN: Fron DESCRIPTIO destination wi points within t TIME-TABLE: SERVICE CO 1. This operat Land Transpo Road Traffic A the local auth 2. A valid cer that is, one ye 3. The vehicl Regulatory Er 4. The disting prescribed. 5. This service chauffer drive 6. A "special of event, or any specific conse 7. The vehicle 8. In the case namely, name 9. The author 	 yin), Pretoria (Destination) - GPBRCCHAR YPE SERVICES. GUTE CODE: ITE CODE:GPBRCCHARTER02 N: To points with a common destination with the province of Gauteng. n points situated within the Province of Ga N: Trips must be between points situated within the boundaries of the Republic of Southe Province of Gauteng. : Pre-arranged trips. DNDITIONS IMPOSED BY GAUTENG PRO ting license is subject to all relevant provision of Act 93 of 1996, Regulations in terms of the ority within the applicant's area of operation trificate of fitness (COF) must be submitted ear from the date of issue. le that was approved for the operations shan tity. uishing mark issued with the operating license en vehicle. event" means a cultural, marriage, funeral- entertainment, conference, exhibition or si ecutive days at a predetermined venue or ve must be marked in the prescribed manne 	within the Province of Gauteng to points with a common th Africa and transporting the same group back to the starting DVINCIAL REGULATORY ENTITY : ons of the National Land Transport Act 05 of 2009, the National Gauteng Public Transport Regulatory Entity of 2011, National National Road Traffic Act, 1996 and all the by-laws relevant to n. to the Gauteng Provincial Regulatory Entity on an annual basis, all not be altered without the approval of the Gauteng Provincial ence must be displayed on the vehicle at all times in the manner ngers on pre-arranged trips including special events with a s, religious, sporting (supporters or participants), recreational how, which is to occur or be held on a specific day or a number of renues. r. keep in the vehicle a complete passenger list as prescribed, mber and address. e reviewed at any time.
7	2) SIPHUMELELE GIFT MTSHWENI 8405165464085 New OL	 3) 25 ROOS STREET, BRONKHORDTSPRUIT, TSHWANE, 1020 5) 1 x 4 (Seating)
6)		Gazette Number: NMBTSHW113 (22 Jul 2019)
7.1.) Proposed List of7.1.1.) Metered taxi	Routes	
NATIONAL R BOARD ROU DESTINATIO ORIGIN: The Metropolitan I DESCRIPTIO available for h within the Bou TIME TABLES SERVICE. NATIONAL R BOARD ROU DESTINATIO ORIGIN: The Metropolitan I	Municipality. DN: Conveyance of Metered Taxi passengenire by hailing, by telephone or by any other undaries of the Republic of South Africa. S: Not Applicable - GPBRCMETUBER1(12) COUTE CODE: ITE CODE: GPBRCMETUBER1 N: To Any Where in the Republic Of South Operator is allowed to start the journey from Municipality.	Africa. m Cnr. Eskia Mphahlele and WF Nkomo within TSHWANE rs may stand for hire at a holding area as defined above and is r communication the Tshwane Metropolitan Area to anywhere 05N912059J10261158)THE CONVEYANCE: METERED TAXI

available for hire by hailing, by telephone or by any other communication the Tshwane Metropolitan Area to anywhere within the Boundaries of the Republic of South Africa. TIME TABLES: Not Applicable

1) AOGPGP012742 4	4 2) IAN TALJAARD 8206245032086	3) 407 BUSH ROA	D, DIE WILGERS, PRETORIA, 0184
44) not available6)	New OL	5) 1 x 4 (Seating) Gazette Number:	NMBTSHW113 (22 Jul 2019)
7.1.) Proposed List 7.1.1.) Metered taxi			
NATIONAL BOARD RC DESTINAT ORIGIN: TH Metropolita DESCRIPT available fo within the E TIME TABL SERVICE. NATIONAL BOARD RC DESTINAT ORIGIN: TH Metropolita DESCRIPT available fo within the E	eration - THE CONVEYANCE: METERED TA ROUTE CODE: DUTE CODE: GPBRCMETUBER1 ION: To Any Where in the Republic Of South the Operator is allowed to start the journey from n Municipality. ION: Conveyance of Metered Taxi passenge r hire by hailing, by telephone or by any other boundaries of the Republic of South Africa. .ES: Not Applicable - GPBRCMETUBER1(12 ROUTE CODE: DUTE CODE: DUTE CODE: GPBRCMETUBER1 ION: To Any Where in the Republic Of South the Operator is allowed to start the journey from n Municipality. ION: Conveyance of Metered Taxi passenge r hire by hailing, by telephone or by any other Boundaries of the Republic of South Africa. .ES: Not Applicable	n Africa. om Cnr. Eskia Mphah ers may stand for hire er communication the 205N912059J102611 n Africa. om Cnr. Eskia Mphah ers may stand for hire	e at a holding area as defined above and is Tshwane Metropolitan Area to anywhere 158)THE CONVEYANCE: METERED TAXI Intele and WF Nkomo within TSHWANE e at a holding area as defined above and is
1) AOGPGP012742 7	7 2) THKEDEE (PTY) LTD 2019/082942/07	3) 09 FIMPSONS, 1111	CRESENT, MIDSTREAM, TSHWANE,
4) not available6)	New OL	5) 1 x 9 (Seating) Gazette Number:	NMBTSHW113 (22 Jul 2019)
7.1.) Proposed List 7.1.1.) Charter serv			
7.1.1.1. Pretoria (O CHARTER NATIONAL BOARD RC DESTINAT points withi ORIGIN: Fr DESCRIPT destination points withi TIME-TABL SERVICE (C 1. This ope Land Trans Road Traffi the local au 2. A valid o that is, one 3. The veh Regulatory 4. The disti prescribed. 5. This serv chauffer dri	rigin), Pretoria (Destination) - GPBRCCHAR TYPE SERVICES. ROUTE CODE: DUTE CODE:GPBRCCHARTER02 ION: To points with a common destination w n the province of Gauteng. om points situated within the Province of Ga ION: Trips must be between points situated within the boundaries of the Republic of Sou n the Province of Gauteng. .E: Pre-arranged trips. CONDITIONS IMPOSED BY GAUTENG PRO rating license is subject to all relevant provisi port Regulations of 2009, the Regulations of c Act 93 of 1996, Regulations in terms of the thority within the applicant's area of operatio year from the date of issue. icle that was approved for the operations sha Entity. nguishing mark issued with the operating lice	ithin the boundaries of within the Province of th Africa and transport OVINCIAL REGULAT Gauteng Public Trans National Road Traffin. I to the Gauteng Prov all not be altered with ence must be display engers on pre-arrange	of the Republic of South Africa and back to of Gauteng to points with a common borting the same group back to the starting TORY ENTITY : Land Transport Act 05 of 2009, the National insport Regulatory Entity of 2011, National ic Act, 1996 and all the by-laws relevant to vincial Regulatory Entity on an annual basis, nout the approval of the Gauteng Provincial ed on the vehicle at all times in the manner ed trips including special events with a

event, or any entertainment, conference, exhibition or show, which is to occur or be held on a specific day or a number of specific consecutive days at a predetermined venue or venues.

5) 1 x 65 (Seating)

Gazette Number: NMBTSHW113 (22 Jul 2019)

7. The vehicle must be marked in the prescribed manner.

8. In the case of a long distance service the holder must keep in the vehicle a complete passenger list as prescribed,

namely, name of passenger, contact person, contact number and address.

9. The authority and conditions contained herein may be reviewed at any time.

NOTE: THESE CONDITIONS MUST BE DISPLAYED WITHIN THE VEHICLE AT ALL TIMES.

1) AOGPGP0127432 2) CEMERA TRANSPORT SERVICES CC 3) 316 BLOCK M, SOSHANGUVE, PRETORIA, 0152 0 2006/017238/23

4)	not available	New OL

6)

7.1.) Proposed List of Routes

7.1.1.) Charter service

7.1.1.1. Pretoria (Origin), Pretoria (Destination) - GPBRCCHARTER02(1100HM1100HM00210425)THE CONVEYANCE OF : CHARTER TYPE SERVICES.

NATIONAL ROUTE CODE:

BOARD ROUTE CODE:GPBRCCHARTER02

DESTINATION: To points with a common destination within the boundaries of the Republic of South Africa and back to points within the province of Gauteng.

ORIGIN: From points situated within the Province of Gauteng.

DESCRIPTION: Trips must be between points situated within the Province of Gauteng to points with a common destination within the boundaries of the Republic of South Africa and transporting the same group back to the starting points within the Province of Gauteng.

TIME-TABLE: Pre-arranged trips.

SERVICE CONDITIONS IMPOSED BY GAUTENG PROVINCIAL REGULATORY ENTITY :

1. This operating license is subject to all relevant provisions of the National Land Transport Act 05 of 2009, the National Land Transport Regulations of 2009, the Regulations of Gauteng Public Transport Regulatory Entity of 2011, National Road Traffic Act 93 of 1996, Regulations in terms of the National Road Traffic Act, 1996 and all the by-laws relevant to the local authority within the applicant's area of operation.

2. A valid certificate of fitness (COF) must be submitted to the Gauteng Provincial Regulatory Entity on an annual basis, that is, one year from the date of issue.

3. The vehicle that was approved for the operations shall not be altered without the approval of the Gauteng Provincial Regulatory Entity.

4. The distinguishing mark issued with the operating licence must be displayed on the vehicle at all times in the manner prescribed.

5. This service is for the conveyance of groups of passengers on pre-arranged trips including special events with a chauffer driven vehicle.

6. A "special event" means a cultural, marriage, funerals, religious, sporting (supporters or participants), recreational event, or any entertainment, conference, exhibition or show, which is to occur or be held on a specific day or a number of specific consecutive days at a predetermined venue or venues.

7. The vehicle must be marked in the prescribed manner.

8. In the case of a long distance service the holder must keep in the vehicle a complete passenger list as prescribed,

namely, name of passenger, contact person, contact number and address.

9. The authority and conditions contained herein may be reviewed at any time.

NOTE: THESE CONDITIONS MUST BE DISPLAYED WITHIN THE VEHICLE AT ALL TIMES.

1) AOGPGP0127432 2) CEMERA TRANSPORT SERVICES CC 3) 316 BLOCK M, SOSHANGUVE, PRETORIA, 0152 2006/017238/23 1 4) not available New OL 5) 1 x 65 (Seating) 6) Gazette Number: NMBTSHW113 (22 Jul 2019) 7.1.) Proposed List of Routes 7.1.1.) Charter service 7.1.1.1. Pretoria (Origin), Pretoria (Destination) - GPBRCCHARTER02(1100HM1100HM00210425)THE CONVEYANCE OF : CHARTER TYPE SERVICES. NATIONAL ROUTE CODE: BOARD ROUTE CODE: GPBRCCHARTER02 DESTINATION: To points with a common destination within the boundaries of the Republic of South Africa and back to points within the province of Gauteng. ORIGIN: From points situated within the Province of Gauteng. DESCRIPTION: Trips must be between points situated within the Province of Gauteng to points with a common destination within the boundaries of the Republic of South Africa and transporting the same group back to the starting 36

points within the Province of Gauteng.

TIME-TABLE: Pre-arranged trips.

SERVICE CONDITIONS IMPOSED BY GAUTENG PROVINCIAL REGULATORY ENTITY :

1. This operating license is subject to all relevant provisions of the National Land Transport Act 05 of 2009, the National Land Transport Regulations of 2009, the Regulations of Gauteng Public Transport Regulatory Entity of 2011, National Road Traffic Act 93 of 1996, Regulations in terms of the National Road Traffic Act, 1996 and all the by-laws relevant to the local authority within the applicant's area of operation.

2. A valid certificate of fitness (COF) must be submitted to the Gauteng Provincial Regulatory Entity on an annual basis, that is, one year from the date of issue.

3. The vehicle that was approved for the operations shall not be altered without the approval of the Gauteng Provincial Regulatory Entity.

4. The distinguishing mark issued with the operating licence must be displayed on the vehicle at all times in the manner prescribed.

5. This service is for the conveyance of groups of passengers on pre-arranged trips including special events with a chauffer driven vehicle.

6. A "special event" means a cultural, marriage, funerals, religious, sporting (supporters or participants), recreational event, or any entertainment, conference, exhibition or show, which is to occur or be held on a specific day or a number of specific consecutive days at a predetermined venue or venues.

7. The vehicle must be marked in the prescribed manner.

8. In the case of a long distance service the holder must keep in the vehicle a complete passenger list as prescribed,

namely, name of passenger, contact person, contact number and address.

9. The authority and conditions contained herein may be reviewed at any time.

NOTE: THESE CONDITIONS MUST BE DISPLAYED WITHIN THE VEHICLE AT ALL TIMES.

1) AOGPGP0127432 2) CEMERA TRANSPORT SERVICES CC 3) 316 BLOCK M, SOSHANGUVE, PRETORIA, 0152 2006/017238/23

4) not availableNew OL5) 1 x 65 (Seating)6)Gazette Number:NMBTSHW113 (22 Jul 2019)

7.1.) Proposed List of Routes

7.1.1.) Charter service

7.1.1.1. Pretoria (Origin), Pretoria (Destination) - GPBRCCHARTER02(1100HM1100HM00210425)THE CONVEYANCE OF : CHARTER TYPE SERVICES.

NATIONAL ROUTE CODE:

BOARD ROUTE CODE: GPBRCCHARTER02

DESTINATION: To points with a common destination within the boundaries of the Republic of South Africa and back to points within the province of Gauteng.

ORIGIN: From points situated within the Province of Gauteng.

DESCRIPTION: Trips must be between points situated within the Province of Gauteng to points with a common destination within the boundaries of the Republic of South Africa and transporting the same group back to the starting points within the Province of Gauteng.

TIME-TABLE: Pre-arranged trips.

SERVICE CONDITIONS IMPOSED BY GAUTENG PROVINCIAL REGULATORY ENTITY :

1. This operating license is subject to all relevant provisions of the National Land Transport Act 05 of 2009, the National Land Transport Regulations of 2009, the Regulations of Gauteng Public Transport Regulatory Entity of 2011, National Road Traffic Act 93 of 1996, Regulations in terms of the National Road Traffic Act, 1996 and all the by-laws relevant to the local authority within the applicant's area of operation.

2. A valid certificate of fitness (COF) must be submitted to the Gauteng Provincial Regulatory Entity on an annual basis, that is, one year from the date of issue.

3. The vehicle that was approved for the operations shall not be altered without the approval of the Gauteng Provincial Regulatory Entity.

4. The distinguishing mark issued with the operating licence must be displayed on the vehicle at all times in the manner prescribed.

5. This service is for the conveyance of groups of passengers on pre-arranged trips including special events with a chauffer driven vehicle.

6. A "special event" means a cultural, marriage, funerals, religious, sporting (supporters or participants), recreational event, or any entertainment, conference, exhibition or show, which is to occur or be held on a specific day or a number of specific consecutive days at a predetermined venue or venues.

7. The vehicle must be marked in the prescribed manner.

8. In the case of a long distance service the holder must keep in the vehicle a complete passenger list as prescribed, namely, name of passenger, contact person, contact number and address.

9. The authority and conditions contained herein may be reviewed at any time.

NOTE: THESE CONDITIONS MUST BE DISPLAYED WITHIN THE VEHICLE AT ALL TIMES.

1) AOGPGP0127432 2) CEMERA TRANSPORT SERVICES CC 3) 316 BLOCK M, SOSHANGUVE, PRETORIA, 0152

5) 1 x 65 (Seating)

Gazette Number: NMBTSHW113 (22 Jul 2019)

3) PO BOX 12037, THE TRAMSHED, TSHWANE, 0001

Gazette Number: NMBTSHW113 (22 Jul 2019)

3 2006/017238/23

4) not available New OL

6)

7.1.) Proposed List of Routes

7.1.1.) Charter service

7.1.1.1. Pretoria (Origin), Pretoria (Destination) - GPBRCCHARTER02(1100HM1100HM00210425)THE CONVEYANCE OF : CHARTER TYPE SERVICES.

NATIONAL ROUTE CODE:

BOARD ROUTE CODE:GPBRCCHARTER02

DESTINATION: To points with a common destination within the boundaries of the Republic of South Africa and back to points within the province of Gauteng.

ORIGIN: From points situated within the Province of Gauteng.

DESCRIPTION: Trips must be between points situated within the Province of Gauteng to points with a common destination within the boundaries of the Republic of South Africa and transporting the same group back to the starting points within the Province of Gauteng.

TIME-TABLE: Pre-arranged trips.

SERVICE CONDITIONS IMPOSED BY GAUTENG PROVINCIAL REGULATORY ENTITY :

1. This operating license is subject to all relevant provisions of the National Land Transport Act 05 of 2009, the National Land Transport Regulations of 2009, the Regulations of Gauteng Public Transport Regulatory Entity of 2011, National Road Traffic Act 93 of 1996, Regulations in terms of the National Road Traffic Act, 1996 and all the by-laws relevant to the local authority within the applicant's area of operation.

2. A valid certificate of fitness (COF) must be submitted to the Gauteng Provincial Regulatory Entity on an annual basis, that is, one year from the date of issue.

3. The vehicle that was approved for the operations shall not be altered without the approval of the Gauteng Provincial Regulatory Entity.

4. The distinguishing mark issued with the operating licence must be displayed on the vehicle at all times in the manner prescribed.

5. This service is for the conveyance of groups of passengers on pre-arranged trips including special events with a chauffer driven vehicle.

6. A "special event" means a cultural, marriage, funerals, religious, sporting (supporters or participants), recreational event, or any entertainment, conference, exhibition or show, which is to occur or be held on a specific day or a number of specific consecutive days at a predetermined venue or venues.

5) 1 x 22 (Seating)

7. The vehicle must be marked in the prescribed manner.

8. In the case of a long distance service the holder must keep in the vehicle a complete passenger list as prescribed, namely, name of passenger, contact person, contact number and address.

The authority and conditions contained herein may be reviewed at any time.

NOTE: THESE CONDITIONS MUST BE DISPLAYED WITHIN THE VEHICLE AT ALL TIMES.

1) AOGPGP0127433 2) BOKE TRADING AND PROJECTS 2 2008/107578/23

2 2008/107578/23 4) not available New OL

6)

7.1.) Proposed List of Routes

7.1.1.) Charter service

7.1.1.1. Pretoria (Origin), Pretoria (Destination) - GPBRCCHARTER02(1100HM1100HM00210425)THE CONVEYANCE OF : CHARTER TYPE SERVICES.

NATIONAL ROUTE CODE:

BOARD ROUTE CODE: GPBRCCHARTER02

DESTINATION: To points with a common destination within the boundaries of the Republic of South Africa and back to points within the province of Gauteng.

ORIGIN: From points situated within the Province of Gauteng.

DESCRIPTION: Trips must be between points situated within the Province of Gauteng to points with a common destination within the boundaries of the Republic of South Africa and transporting the same group back to the starting points within the Province of Gauteng.

TIME-TABLE: Pre-arranged trips.

SERVICE CONDITIONS IMPOSED BY GAUTENG PROVINCIAL REGULATORY ENTITY :

1. This operating license is subject to all relevant provisions of the National Land Transport Act 05 of 2009, the National Land Transport Regulations of 2009, the Regulations of Gauteng Public Transport Regulatory Entity of 2011, National Road Traffic Act 93 of 1996, Regulations in terms of the National Road Traffic Act, 1996 and all the by-laws relevant to the local authority within the applicant's area of operation.

2. A valid certificate of fitness (COF) must be submitted to the Gauteng Provincial Regulatory Entity on an annual basis, that is, one year from the date of issue.

3. The vehicle that was approved for the operations shall not be altered without the approval of the Gauteng Provincial Regulatory Entity.

4. The distinguishing mark issued with the operating licence must be displayed on the vehicle at all times in the manner prescribed.

5. This service is for the conveyance of groups of passengers on pre-arranged trips including special events with a chauffer driven vehicle.

6. A "special event" means a cultural, marriage, funerals, religious, sporting (supporters or participants), recreational event, or any entertainment, conference, exhibition or show, which is to occur or be held on a specific day or a number of specific consecutive days at a predetermined venue or venues.

7. The vehicle must be marked in the prescribed manner.

8. In the case of a long distance service the holder must keep in the vehicle a complete passenger list as prescribed, namely, name of passenger, contact person, contact number and address.

The authority and conditions contained herein may be reviewed at any time.

NOTE: THESE CONDITIONS MUST BE DISPLAYED WITHIN THE VEHICLE AT ALL TIMES.

1) AOGPGP012743 5	3 2) PETERSON NKAGENG MODISE 7503086097082	 NO 85, LYTTEI CITY METERE 	LTON, CENTURION, 0157 JAKARANDA D TAXI CABS	
4) not available	New OL	5) 1 x 4 (Seating)		
6)		Gazette Number:	NMBTSHW113 (22 Jul 2019)	
7.1.) Proposed List 7.1.1.) Metered tax				
,				
NATIONAL BOARD RC DESTINAT a Holding / DESCRIPT TSHWANE TIME TABL GPBRCI NATIONAL BOARD RC DESTINAT a Holding / DESCRIPT TSHWANE	Parking area in CENTURION MALL in TSH TON:Conveyance of Metered taxi type servic Metropolitan Municipality to any point within LES: Not applicable METCENTURION(1205MG1100HM0021283 ROUTE CODE: DUTE CODE:GPBRCMETCENTURION	Africa. ORIGIN: The WANE Metropolitan ces passengers from n the Boundaries of t 33)THE CONVEYAN Africa. ORIGIN: The WANE Metropolitan ces passengers from	any point within the boundaries of he Republic of South Africa. ICE OF METERED TAXI SERVICES. e operator is allowed to start the journey from municipality. any point within the boundaries of	
6	3 2) PHINEAS NKETSI MATHABATHE 6005295592086	0122 JAKARAN	AKA, CRESCENT X 22, MAMELODI, NDA CITY METERED TAXI CABS	
 4) not available 6) 	New OL	5) 1 x 4 (Seating) Gazette Number:	NMBTSHW113 (22 Jul 2019)	
,				
7.1.) Proposed List 7.1.1.) Metered tax				
7.1.1.1. Area of Op	eration - THE CONVEYANCE OF METEREI	D TAXI SERVICES.		
NATIONAL	. ROUTE CODE:			
	DUTE CODE:GPBRCMETSOUTHERNS TON: To any where in the Republic of South	Africa. ORIGIN: The	operator is allowed to start the journey from	
Holding / P	arking area at SOUTHERN SUN, Cnr. Churc	h and Beatrix streets	s in TSHWANE Metropolitan Municipality.	
	TON:Conveyance of Metered Taxi Type Ser E metropolitan Municipality to any points with			
	-ES: Not applicable - GPBRCMETSOUTHEI TAXI SERVICES.	RNS(1374AU1100HI	M00212839)THE CONVEYANCE OF	
NATIONAL ROUTE CODE:				
	OUTE CODE:GPBRCMETSOUTHERNS	Africa ORIGIN [.] The	operator is allowed to start the journey from	
Holding / P	arking area at SOUTHERN SUN, Cnr. Churc	h and Beatrix streets	s in TSHWANE Metropolitan Municipality.	
DESCRIPTION:Conveyance of Metered Taxi Type Services passengers from any points within the Boundaries of TSHWANE metropolitan Municipality to any points within the Boundaries of Republic of South Africa.				
TIME TABL	ES: Not applicable			

.....

1) AOGPGP0127442 6	2 2) THEFU CONSULTING AND PROJECT CC 2011/077418/23	TSHWANE, 012	STREET, MAMELODI EAST, 22 BURGERS PARK MINNAR THABO EIDING MANHATTAN METERED TAXI
 4) not available 6) 	New OL	5) 1 x 4 (Seating) Gazette Number:	NMBTSHW113 (22 Jul 2019)
7.1.) Proposed List of7.1.1.) Metered taxi	of Routes		
National Ro Board route Destination: the Gauteng Origin: The WALT(PRE Description: Time Tables National Ro Board route Destination: the Gauteng Origin: The WALT(PRE Description:	code: To any where in the Republic of South Afric Provincial Regulatory Entity.). operator is allowed to start the journey from TORIA)IN TSHWANE METRO. s: Not applicable - GPBRCMETVDW(1205Ns ute code: code: To any where in the Republic of South Afric Provincial Regulatory Entity.). operator is allowed to start the journey from TORIA)IN TSHWANE METRO.	a. (This must be in a LILIAN NGOYI FOF 91205N900204969) a. (This must be in a	The conveyance: Metered taxi service.
9	7 2) MJ MOTSAKE TOURS (PTY) LTD 2019/155324/07	0152	SOSHANGUVE SOUTH, TSHWANE,
 4) not available 6) 	New OL	5) 1 x 15 (Seating) Gazette Number:) NMBTSHW113 (22 Jul 2019)
7.1.) Proposed List c7.1.1.) Charter servi			
CHARTER NATIONAL BOARD RO DESTINATI points withir ORIGIN: Fro DESCRIPTI destination v points withir TIME-TABL SERVICE C 1. This oper Land Transp Road Traffic the local aut 2. A valid cc that is, one y 3. The vehi Regulatory I 4. The distin prescribed. 5. This servi chauffer driv 6. A "specia event, or an specific com 7. The vehic 8. In the cas namely, nan 9. The author	year from the date of issue. cle that was approved for the operations sha Entity. Inguishing mark issued with the operating lice ice is for the conveyance of groups of passe yen vehicle. Il event" means a cultural, marriage, funerals	thin the boundaries within the Province of th Africa and transpo- DVINCIAL REGULA' ons of the National I Gauteng Public Tra National Road Traff n. to the Gauteng Pro all not be altered with nce must be display ngers on pre-arrang s, religious, sporting now, which is to occur renues. r. keep in the vehicle mber and address.	of the Republic of South Africa and back to of Gauteng to points with a common borting the same group back to the starting TORY ENTITY : Land Transport Act 05 of 2009, the National nsport Regulatory Entity of 2011, National ic Act, 1996 and all the by-laws relevant to vincial Regulatory Entity on an annual basis, nout the approval of the Gauteng Provincial red on the vehicle at all times in the manner ed trips including special events with a (supporters or participants), recreational ur or be held on a specific day or a number of a complete passenger list as prescribed, ne.

1) AOGPGP012746 7	6 2) EXLNT PROJECTS (PTY) LTD 2016/217268/07	,	WOODPECKER STREET T, SHWANE, 0081
4) not available	New OL	5) 1 x 6 (Seating)	
6)		Gazette Number:	NMBTSHW113 (22 Jul 2019)
7.1.) Proposed List	of Routes		
7.1.1.) Educational	Transport		
NATIONAL BOARD RC DESTINAT Metropolita ORIGIN: Fr DESCRIPT supervisors TIME TABL DEPARTUI RETURN T ROUTE DE Conveyanc RASBRCEI NATIONAL BOARD RC DESTINAT Metropolita ORIGIN: Fr DESCRIPT supervisors TIME TABL DEPARTUI RETURN T ROUTE DE	eration - THE CONVEYANCE OF EDUCATIO ROUTE CODE: DUTE CODE: RASBRCEDUEXL ION: To Schools and other Places of MARAO IN Municipality. om residential areas in and around OLIEVEN ION: The Education service is specifically for between places of residence (their) and Edu ES: The schedules for this service are as fol RE TIMES: 05:00AM – 06:05 AM IMES: 14:00PM- 16:30PM SCRIPTION: e of SCHOOLAR/EDUCATION type service DUEXL(GPRASBRCEDUEX0316713)THE C POUTE CODE: DUTE CODE: AMARAO IN Municipality. om residential areas in and around OLIEVEN ION: The Education service is specifically for between places of residence (their) and Edu ES: The schedules for this service are as fol RE TIMES: 05:00AM – 06:05 AM IMES: 14:00PM- 16:30PM SCRIPTION: e of SCHOOLAR/EDUCATION type service	GON MOOIKLOOF H NHOUTBOSCH in Ts r the conveyance of l ucation, institutions. lows: passengers from res CONVEYANCE OF E GON MOOIKLOOF H NHOUTBOSCH in Ts r the conveyance of l ucation, institutions. lows:	shwane Metropolitan Municipality. learners, students, pre-school children, and idential areas within Tshwane Metropolitan DUCATION SERVICES: IIGH SCHOOL within TSHWANE shwane Metropolitan Municipality. learners, students, pre-school children, and
7.1.2.) Charter serv	ice		
7.1.2.1. Pretoria (O CHARTER NATIONAL BOARD RC	rigin), Pretoria (Destination) - GPBRCCHAR TYPE SERVICES. ROUTE CODE: DUTE CODE:GPBRCCHARTER02	,	
points withi	ION: To points with a common destination wi n the province of Gauteng. om points situated within the Province of Ga		of the Republic of South Africa and back to
DESCRIPT destination points withi	ION: Trips must be between points situated within the boundaries of the Republic of Soundaries of the Province of Gauteng. E: Pre-arranged trips.	within the Province o	f Gauteng to points with a common rting the same group back to the starting
SERVICE (1. This ope Land Trans Road Traffi the local au	CONDITIONS IMPOSED BY GAUTENG PRO rating license is subject to all relevant provisi port Regulations of 2009, the Regulations of c Act 93 of 1996, Regulations in terms of the thority within the applicant's area of operatio	ons of the National L Gauteng Public Trar National Road Traffi n.	and Transport Act 05 of 2009, the National nsport Regulatory Entity of 2011, National ic Act, 1996 and all the by-laws relevant to
	certificate of fitness (COF) must be submitted year from the date of issue.	to the Gauteng Prov	vincial Regulatory Entity on an annual basis,
 The veh Regulatory 	icle that was approved for the operations sha Entity.	all not be altered with	out the approval of the Gauteng Provincial
4. The distiprescribed.	nguishing mark issued with the operating lice	nce must be display	ed on the vehicle at all times in the manner
5. This serv	vice is for the conveyance of groups of passe ven vehicle.	ngers on pre-arrange	ed trips including special events with a
6. A "specia event, or ar specific cor	al event" means a cultural, marriage, funeral	now, which is to occu venues.	(supporters or participants), recreational Ir or be held on a specific day or a number of
8. In the ca	se of a long distance service the holder must me of passenger, contact person, contact nu	keep in the vehicle	a complete passenger list as prescribed,
			41

.....

9. The authority and conditions contained herein may be reviewed at any time. NOTE: THESE CONDITIONS MUST BE DISPLAYED WITHIN THE VEHICLE AT ALL TIMES.

1) AOGPGP0127466 2) EXLNT PROJECTS (PTY) LTD 9 2016/217268/07			 STAND NO 285 WOODPECKER STREET T, MOOIKLOOF, TSHWANE, 0081 				
4) not ava	ailable	New OL	5) 1 x 6 (Seating) Gazette Number:				
6)			Gazette Number:	NMBTSHW113 (22 Jul 2019)			
, ,	posed List o ducational T						
,			ON SERVICES.				
7.1.1.1. Area of Operation - THE CONVEYANCE OF EDUCATION SERVICES: NATIONAL ROUTE CODE:							
	BOARD ROUTE CODE: RASBRCEDUEXL DESTINATION: To Schools and other Places of MARAGON MOOIKLOOF HIGH SCHOOL within TSHWANE Metropolitan Municipality. ORIGIN: From residential areas in and around OLIEVENHOUTBOSCH in Tshwane Metropolitan Municipality.						
[DESCRIPTION: The Education service is specifically for the conveyance of learners, students, pre-school children, and						
	supervisors between places of residence (their) and Education, institutions. TIME TABLES: The schedules for this service are as follows:						
		E TIMES: 05:00AM – 06:05 AM MES: 14:00PM- 16:30PM					
F	ROUTE DES	SCRIPTION:					
F	Conveyance of SCHOOLAR/EDUCATION type service passengers from residential areas within Tshwane Metropolitan. RASBRCEDUEXL(GPRASBRCEDUEX0316713)THE CONVEYANCE OF EDUCATION SERVICES: NATIONAL ROUTE CODE:						
		JTE CODE: RASBRCEDUEXL DN: To Schools and other Places of MARA		IIGH SCHOOL within TSHWANE			
ľ	Metropolitan	Municipality.					
		m residential areas in and around OLIEVE ON: The Education service is specifically fo		shwane Metropolitan Municipality. learners, students, pre-school children, and			
		between places of residence (their) and Ed ES: The schedules for this service are as fo					
[DEPARTUR	E TIMES: 05:00AM – 06:05 AM					
F	ROUTE DES	MES: 14:00PM- 16:30PM SCRIPTION:					
(Conveyance	of SCHOOLAR/EDUCATION type service	passengers from res	idential areas within Tshwane Metropolitan.			
7.1.2.) C	harter servio	ce					
(CHARTER 1	gin), Pretoria (Destination) - GPBRCCHAR YPE SERVICES. ROUTE CODE:	TER02(1100HM1100	0HM00210425)THE CONVEYANCE OF :			
E	BOARD RO	JTE CODE:GPBRCCHARTER02	ithin the houndarion (of the Depublic of South Africa and back to			
ĥ	points within	DN: To points with a common destination w the province of Gauteng.					
		m points situated within the Province of Ga ON: Trips must be between points situated		f Gauteng to points with a common			
C	destination v	vithin the boundaries of the Republic of Sou the Province of Gauteng.	th Africa and transpo	orting the same group back to the starting			
Ī	TIME-TABLE	E: Pre-arranged trips.					
	SERVICE CONDITIONS IMPOSED BY GAUTENG PROVINCIAL REGULATORY ENTITY : 1. This operating license is subject to all relevant provisions of the National Land Transport Act 05 of 2009, th						
L	nsport Regulatory Entity of 2011, National ic Act, 1996 and all the by-laws relevant to						
2	2. A valid ce	hority within the applicant's area of operatic ertificate of fitness (COF) must be submitted rear from the date of issue.		vincial Regulatory Entity on an annual basis,			
	 The vehic Regulatory E 		all not be altered with	out the approval of the Gauteng Provincial			
2			ence must be display	ed on the vehicle at all times in the manner			
	5. This servi chauffer driv	ce is for the conveyance of groups of passe en vehicle.	engers on pre-arrange	ed trips including special events with a			
e	event, or any specific cons	event" means a cultural, marriage, funeral y entertainment, conference, exhibition or s secutive days at a predetermined venue or le must be marked in the prescribed manne	how, which is to occu venues.	(supporters or participants), recreational Ir or be held on a specific day or a number of			
,				42			

8. In the case of a long distance service the holder must keep in the vehicle a complete passenger list as prescribed, namely, name of passenger, contact person, contact number and address.
9. The authority and conditions contained herein may be reviewed at any time.
NOTE: THESE CONDITIONS MUST BE DISPLAYED WITHIN THE VEHICLE AT ALL TIMES.

1) AOGPGP0127467 2) EXLNT PROJECTS (PTY) LTD 1 2016/217268/07		3) STAND NO 285 WOODPECKER STREET T, MOOIKLOOF, TSHWANE, 0081				
 4) not available 6) 	New OL	5) 1 x 4 (Seating) Gazette Number:	NMBTSHW113 (22 Jul 2019)			
7.1.) Proposed List of Routes7.1.1.) Educational Transport						
NATIONAL BOARD RG DESTINAT Metropolita ORIGIN: F DESCRIPT Supervisors TIME TABI DEPARTU RETURN 1 ROUTE DE Conveyand RASBRCE NATIONAL BOARD RG DESTINAT Metropolita ORIGIN: F DESCRIPT Supervisors TIME TABI DEPARTU RETURN 1 ROUTE DE	eration - THE CONVEYANCE OF EDUCATI ROUTE CODE: DUTE CODE: RASBRCEDUEXL ION: To Schools and other Places of MARA In Municipality. rom residential areas in and around OLIEVEI ION: The Education service is specifically for is between places of residence (their) and Ed LS: The schedules for this service are as for RE TIMES: 05:00AM – 06:05 AM IMES: 14:00PM- 16:30PM ESCRIPTION: the of SCHOOLAR/EDUCATION type service DUEXL(GPRASBRCEDUEX0316713)THE CODE: DUTE CODE: DUTE CODE: DUTE CODE: COUTE CODE: DUTE CODE: COUTE CODE: DUTE CODE: RASBRCEDUEXL ION: To Schools and other Places of MARA In Municipality. rom residential areas in and around OLIEVEI ION: The Education service is specifically for is between places of residence (their) and Ed LS: The schedules for this service are as for RE TIMES: 05:00AM – 06:05 AM IMES: 14:00PM- 16:30PM ESCRIPTION: the of SCHOOLAR/EDUCATION type service and the service are as for RE TIMES: 05:00AM – 06:05 AM IMES: 14:00PM- 16:30PM ESCRIPTION: the of SCHOOLAR/EDUCATION type service	GON MOOIKLOOF H NHOUTBOSCH in Ts r the conveyance of l ucation, institutions. llows: passengers from res CONVEYANCE OF E GON MOOIKLOOF H NHOUTBOSCH in Ts r the conveyance of l ucation, institutions. llows:	shwane Metropolitan Municipality. learners, students, pre-school children, and sidential areas within Tshwane Metropolitan DUCATION SERVICES: HIGH SCHOOL within TSHWANE shwane Metropolitan Municipality. learners, students, pre-school children, and			
7.1.2.) Charter serv	vice					
7.1.2.1. Pretoria (O CHARTER NATIONAL BOARD RG DESTINAT points with ORIGIN: F DESCRIPT destination points with TIME-TABI SERVICE 1. This ope Land Trans Road Traff the local au 2. A valid that is, one 3. The veh Regulatory 4. The dist prescribed 5. This sen chauffer dr 6. A "speci	rigin), Pretoria (Destination) - GPBRCCHAR TYPE SERVICES. . ROUTE CODE: DUTE CODE: DUTE CODE:GPBRCCHARTER02 ION: To points with a common destination w in the province of Gauteng. rom points situated within the Province of Ga ION: Trips must be between points situated within the boundaries of the Republic of Sou in the Province of Gauteng. LE: Pre-arranged trips. CONDITIONS IMPOSED BY GAUTENG PR irating license is subject to all relevant provis sport Regulations of 2009, the Regulations of ic Act 93 of 1996, Regulations in terms of the uthority within the applicant's area of operation certificate of fitness (COF) must be submitted year from the date of issue. incle that was approved for the operations sha Entity. nguishing mark issued with the operating licen- vice is for the conveyance of groups of passe iven vehicle. al event'' means a cultural, marriage, funeral	ithin the boundaries of within the Province of th Africa and transpo OVINCIAL REGULA Gauteng Public Trans National Road Traff on. I to the Gauteng Prov all not be altered with ence must be display engers on pre-arrango s, religious, sporting	of the Republic of South Africa and back to of Gauteng to points with a common porting the same group back to the starting TORY ENTITY : Land Transport Act 05 of 2009, the National insport Regulatory Entity of 2011, National ic Act, 1996 and all the by-laws relevant to vincial Regulatory Entity on an annual basis, nout the approval of the Gauteng Provincial red on the vehicle at all times in the manner ed trips including special events with a			

chauffer driven vehicle.

6)

specific consecutive days at a predetermined venue or venues. 7. The vehicle must be marked in the prescribed manner. 8. In the case of a long distance service the holder must keep in the vehicle a complete passenger list as prescribed, namely, name of passenger, contact person, contact number and address. 9. The authority and conditions contained herein may be reviewed at any time. NOTE: THESE CONDITIONS MUST BE DISPLAYED WITHIN THE VEHICLE AT ALL TIMES. 1) AOGPGP0127493 2) NGHEZIMANI THOMAS MASHIMBYI 3) 1554 LEOKA STREET, OLIEVENHOUTBOSCH, TSHWANE, 0187 7206045679087 4) not available New OL 5) 1 x 15 (Seating) Gazette Number: NMBTSHW113 (22 Jul 2019) 7.1.) Proposed List of Routes 7.1.1.) Educational Transport 7.1.1.1. Area of Operation - THE CONVEYANCE OF EDUCATION SERVICES: NATIONAL ROUTE CODE: BOARD ROUTE CODE: RASBRCEDUBYI DESTINATION: To Schools and other Places of LYTTELTON PRIMARY SCHOOL within TSHWANE Metropolitan Municipality. ORIGIN: From residential areas in and around OLIEVENHOUTBOSCH in Tshwane Metropolitan Municipality. DESCRIPTION: The Education service is specifically for the conveyance of learners, students, pre-school children, and supervisors between places of residence (their) and Education, institutions. TIME TABLES: The schedules for this service are as follows: DEPARTURE TIMES: 05:00AM - 06:05 AM RETURN TIMES: 14:00PM- 16:30PM ROUTE DESCRIPTION: Conveyance of SCHOOLAR/EDUCATION type service passengers from residential areas within Tshwane Metropolitan. -RASBRCEDUBYI(GPRASBRCEDUBY0316196)THE CONVEYANCE OF EDUCATION SERVICES: NATIONAL ROUTE CODE: BOARD ROUTE CODE: RASBRCEDUBYI DESTINATION: To Schools and other Places of LYTTELTON PRIMARY SCHOOL within TSHWANE Metropolitan Municipality. ORIGIN: From residential areas in and around OLIEVENHOUTBOSCH in Tshwane Metropolitan Municipality. DESCRIPTION: The Education service is specifically for the conveyance of learners, students, pre-school children, and supervisors between places of residence (their) and Education, institutions. TIME TABLES: The schedules for this service are as follows: DEPARTURE TIMES: 05:00AM - 06:05 AM RETURN TIMES: 14:00PM- 16:30PM ROUTE DESCRIPTION: Conveyance of SCHOOLAR/EDUCATION type service passengers from residential areas within Tshwane Metropolitan. 7.1.2.) Charter service 7.1.2.1. Pretoria (Origin), Pretoria (Destination) - GPBRCCHARTER02(1100HM1100HM00210425)THE CONVEYANCE OF : CHARTER TYPE SERVICES. NATIONAL ROUTE CODE: BOARD ROUTE CODE: GPBRCCHARTER02 DESTINATION: To points with a common destination within the boundaries of the Republic of South Africa and back to points within the province of Gauteng. ORIGIN: From points situated within the Province of Gauteng. DESCRIPTION: Trips must be between points situated within the Province of Gauteng to points with a common destination within the boundaries of the Republic of South Africa and transporting the same group back to the starting points within the Province of Gauteng. TIME-TABLE: Pre-arranged trips. SERVICE CONDITIONS IMPOSED BY GAUTENG PROVINCIAL REGULATORY ENTITY : 1. This operating license is subject to all relevant provisions of the National Land Transport Act 05 of 2009, the National Land Transport Regulations of 2009, the Regulations of Gauteng Public Transport Regulatory Entity of 2011, National Road Traffic Act 93 of 1996, Regulations in terms of the National Road Traffic Act, 1996 and all the by-laws relevant to the local authority within the applicant's area of operation. 2. A valid certificate of fitness (COF) must be submitted to the Gauteng Provincial Regulatory Entity on an annual basis, that is, one year from the date of issue. 3. The vehicle that was approved for the operations shall not be altered without the approval of the Gauteng Provincial Regulatory Entity 4. The distinguishing mark issued with the operating licence must be displayed on the vehicle at all times in the manner prescribed 5. This service is for the conveyance of groups of passengers on pre-arranged trips including special events with a

6. A "special event" means a cultural, marriage, funerals, religious, sporting (supporters or participants), recreational event, or any entertainment, conference, exhibition or show, which is to occur or be held on a specific day or a number of specific consecutive days at a predetermined venue or venues.

7. The vehicle must be marked in the prescribed manner.

8. In the case of a long distance service the holder must keep in the vehicle a complete passenger list as prescribed,

namely, name of passenger, contact person, contact number and address.

9. The authority and conditions contained herein may be reviewed at any time.

NOTE: THESE CONDITIONS MUST BE DISPLAYED WITHIN THE VEHICLE AT ALL TIMES.

1) AOGPGP0127513 2) SHOKS 53 TRANSPORT SERVICES 3) 53, SEKHU STREET, SAULSVILLE, TSHWANE, 0125 Ω (PTY) LTD 2019/212705/07 New OL 4) not available 5) 1 x 15 (Seating) 6) Gazette Number: NMBTSHW113 (22 Jul 2019) 7.1.) Proposed List of Routes 7.1.1.) Charter service 7.1.1.1. Pretoria (Origin), Pretoria (Destination) - GPBRCCHARTER02(1100HM1100HM00210425)THE CONVEYANCE OF : CHARTER TYPE SERVICES. NATIONAL ROUTE CODE: BOARD ROUTE CODE: GPBRCCHARTER02 DESTINATION: To points with a common destination within the boundaries of the Republic of South Africa and back to points within the province of Gauteng. ORIGIN: From points situated within the Province of Gauteng. DESCRIPTION: Trips must be between points situated within the Province of Gauteng to points with a common destination within the boundaries of the Republic of South Africa and transporting the same group back to the starting points within the Province of Gauteng. TIME-TABLE: Pre-arranged trips SERVICE CONDITIONS IMPOSED BY GAUTENG PROVINCIAL REGULATORY ENTITY : 1. This operating license is subject to all relevant provisions of the National Land Transport Act 05 of 2009, the National Land Transport Regulations of 2009, the Regulations of Gauteng Public Transport Regulatory Entity of 2011, National Road Traffic Act 93 of 1996, Regulations in terms of the National Road Traffic Act, 1996 and all the by-laws relevant to the local authority within the applicant's area of operation. 2. A valid certificate of fitness (COF) must be submitted to the Gauteng Provincial Regulatory Entity on an annual basis, that is, one year from the date of issue. 3. The vehicle that was approved for the operations shall not be altered without the approval of the Gauteng Provincial Regulatory Entity 4. The distinguishing mark issued with the operating licence must be displayed on the vehicle at all times in the manner prescribed. 5. This service is for the conveyance of groups of passengers on pre-arranged trips including special events with a chauffer driven vehicle. 6. A "special event" means a cultural, marriage, funerals, religious, sporting (supporters or participants), recreational event, or any entertainment, conference, exhibition or show, which is to occur or be held on a specific day or a number of specific consecutive days at a predetermined venue or venues. 7. The vehicle must be marked in the prescribed manner. 8. In the case of a long distance service the holder must keep in the vehicle a complete passenger list as prescribed, namely, name of passenger, contact person, contact number and address. 9. The authority and conditions contained herein may be reviewed at any time. NOTE: THESE CONDITIONS MUST BE DISPLAYED WITHIN THE VEHICLE AT ALL TIMES. 1) AOGPGP0127516 2) MOLEFE LEVY RAMMUTLA 3) 8381 STAND8381, MAMBOPANE-M, TSHWANE, 0191 9409035268089 PRETORIA WEST EDUCATION TRANSPORT SERVICES ASSOCIATION 5) 1 x 15 (Seating) 4) not available New OL Gazette Number: NMBTSHW113 (22 Jul 2019) 6) 7.1.) Proposed List of Routes 7.1.1.) Educational Transport

 7.1.1.1. Pretoria West (Pretoria) (Origin), Pretoria Univ & Schools (Pretoria) (Destination) -RASGPBRCEDUPREWETSA(1205UD1205NN00265103)THE CONVEYANCE OF EDUCATION SERVICES: NATIONAL ROUTE CODE: BOARD ROUTE CODE: RASGPBRCEDUPREWETSA DESTINATION: To Schools and other Places of Learning within TSHWANE Metropolitan Municipality. ORIGIN: From residential areas in and around PRETORIA WEST in Tshwane Metropolitan Municipality.

DESCRIPTION: The Education service is specifically for the conveyance of learners, students, pre-school children, and

supervisors between places of residence (their) and Education, institutions.

TIME TABLES: The schedules for this service are as follows:

DEPARTURE TIMES: 05H00AM - 07h00AM

RETURN TIMES: 14H00PM - 17H00PM DETAILED ROUTE DESCRIPTION:

Conveyance of Learners / Students from residential areas within Pretoria West to place of Learning or schools within City of Tshwane Metropolitan Municipality and return the same route in reverse.

SERVICE CONDITIONS IMPOSED BY THE GAUTENG PROVINCIAL REGULATORY ENTITY:

1. This operating license is subject to all relevant provisions of the National Land Transport Act 05 of 2009, the National Land Transport Regulations of 2009, and the Regulations of Gauteng Public Transport Regulatory Entity of 2011, National Road Traffic Act 93 of 1996, Regulations in terms of the National Road Traffic Act, 1996 and all the by-laws relevant to the local authorities where the operator operates.

2. A valid certificate of fitness (COF) must be submitted to the Board on an annual basis, that is, one year from the date of issue.

3. The distinguishing mark issued with the operating licence must be displayed on the vehicle at all times in the manner prescribed.

4. The operator is also allowed to transport individuals or groups of passengers (Learners and educators) to and from their educational institution on unscheduled trips that are concerned exclusively with education-related activities. 5. The holder of this operating licence must have in their vehicle, at all times, a completed passenger list reflecting the name, contact person, contact number and address of each passenger.

6. The vehicle that was approved for the operations shall not be altered without the Gauteng Provincial Regulatory Entity approval.

NOTE: THESE CONDITIONS MUST BE DISPLAYED WITHIN THE VEHICLE AT ALL TIMES

7.1.2.) Charter service

7.1.2.1. Pretoria (Origin), Pretoria (Destination) - GPBRCCHARTER02(1100HM1100HM00210425)THE CONVEYANCE OF : CHARTER TYPE SERVICES.

NATIONAL ROUTE CODE:

BOARD ROUTE CODE:GPBRCCHARTER02

DESTINATION: To points with a common destination within the boundaries of the Republic of South Africa and back to points within the province of Gauteng.

ORIGIN: From points situated within the Province of Gauteng.

DESCRIPTION: Trips must be between points situated within the Province of Gauteng to points with a common destination within the boundaries of the Republic of South Africa and transporting the same group back to the starting points within the Province of Gauteng.

TIME-TABLE: Pre-arranged trips.

SERVICE CONDITIONS IMPOSED BY GAUTENG PROVINCIAL REGULATORY ENTITY :

1. This operating license is subject to all relevant provisions of the National Land Transport Act 05 of 2009, the National Land Transport Regulations of 2009, the Regulations of Gauteng Public Transport Regulatory Entity of 2011, National Road Traffic Act 93 of 1996, Regulations in terms of the National Road Traffic Act, 1996 and all the by-laws relevant to the local authority within the applicant's area of operation.

2. A valid certificate of fitness (COF) must be submitted to the Gauteng Provincial Regulatory Entity on an annual basis, that is, one year from the date of issue.

3. The vehicle that was approved for the operations shall not be altered without the approval of the Gauteng Provincial Regulatory Entity.

4. The distinguishing mark issued with the operating licence must be displayed on the vehicle at all times in the manner prescribed.

5. This service is for the conveyance of groups of passengers on pre-arranged trips including special events with a chauffer driven vehicle.

6. A "special event" means a cultural, marriage, funerals, religious, sporting (supporters or participants), recreational event, or any entertainment, conference, exhibition or show, which is to occur or be held on a specific day or a number of specific consecutive days at a predetermined venue or venues.

7. The vehicle must be marked in the prescribed manner.

8. In the case of a long distance service the holder must keep in the vehicle a complete passenger list as prescribed, namely, name of passenger, contact person, contact number and address.

9. The authority and conditions contained herein may be reviewed at any time.

NOTE: THESE CONDITIONS MUST BE DISPLAYED WITHIN THE VEHICLE AT ALL TIMES.

1) AOGPGP0127530 2) MAKADI JOSHUA RABOSHABA 4 6010065778089	3) 0589 BLOCK U, MABOPANE, TSHWANE, 0190				
4) not available New OL6)	5) 1 x 15 (Seating) Gazette Number: NMBTSHW113 (22 Jul 2019)				
7.1.) Proposed List of Routes					

7.1.1.) Charter service

(.1.1.) Charter service

7.1.1.1. Pretoria (Origin), Pretoria (Destination) - GPBRCCHARTER02(1100HM1100HM00210425)THE CONVEYANCE OF :

CHARTER TYPE SERVICES.

NATIONAL ROUTE CODE: BOARD ROUTE CODE:GPBRCCHARTER02

DESTINATION: To points with a common destination within the boundaries of the Republic of South Africa and back to points within the province of Gauteng.

ORIGIN: From points situated within the Province of Gauteng.

DESCRIPTION: Trips must be between points situated within the Province of Gauteng to points with a common destination within the boundaries of the Republic of South Africa and transporting the same group back to the starting points within the Province of Gauteng.

TIME-TABLE: Pre-arranged trips.

SERVICE CONDITIONS IMPOSED BY GAUTENG PROVINCIAL REGULATORY ENTITY :

1. This operating license is subject to all relevant provisions of the National Land Transport Act 05 of 2009, the National Land Transport Regulations of 2009, the Regulations of Gauteng Public Transport Regulatory Entity of 2011, National Road Traffic Act 93 of 1996, Regulations in terms of the National Road Traffic Act, 1996 and all the by-laws relevant to the local authority within the applicant's area of operation.

2. A valid certificate of fitness (COF) must be submitted to the Gauteng Provincial Regulatory Entity on an annual basis, that is, one year from the date of issue.

3. The vehicle that was approved for the operations shall not be altered without the approval of the Gauteng Provincial Regulatory Entity.

4. The distinguishing mark issued with the operating licence must be displayed on the vehicle at all times in the manner prescribed.

5. This service is for the conveyance of groups of passengers on pre-arranged trips including special events with a chauffer driven vehicle.

6. A "special event" means a cultural, marriage, funerals, religious, sporting (supporters or participants), recreational event, or any entertainment, conference, exhibition or show, which is to occur or be held on a specific day or a number of specific consecutive days at a predetermined venue or venues.

7. The vehicle must be marked in the prescribed manner.

8. In the case of a long distance service the holder must keep in the vehicle a complete passenger list as prescribed, namely, name of passenger, contact person, contact number and address.

9. The authority and conditions contained herein may be reviewed at any time.

NOTE: THESE CONDITIONS MUST BE DISPLAYED WITHIN THE VEHICLE AT ALL TIMES.

1) AOGPGP0127538 2) BUTANA MARKS BALOYI 4 5005065571089	3) 10170 EXT3, WINTERVELDT, TSHWANE, 0198	
4) not available New OL	5) 1 x 15 (Seating)	
6)	Gazette Number: NMBTSHW113 (22 Jul 2019)	

7.1.) Proposed List of Routes

7.1.1.) Educational Transport

7.1.1.1. Area of Operation - THE CONVEYANCE OF EDUCATION SERVICES: NATIONAL ROUTE CODE: BOARD ROUTE CODE: RASBRCEDUOYI DESTINATION: To Schools and other Places of Learning at THABANG CHILDREN, S PROJECT within TSHWANE Metropolitan Municipality. ORIGIN: From residential areas in and around WINTERVELDT in Tshwane Metropolitan Municipality. DESCRIPTION: The Education service is specifically for the conveyance of learners, students, pre-school children, and supervisors between places of residence (their) and Education, institutions. TIME TABLES: The schedules for this service are as follows: DEPARTURE TIMES: 06:00 AM - 08:00 AM RETURN TIMES: 16:30 PM- 17:00 PM ROUTE DESCRIPTION: - RASBRCEDUOYI(GPRASBRCEDUOY0319380)THE CONVEYANCE OF EDUCATION SERVICES: NATIONAL ROUTE CODE: BOARD ROUTE CODE: RASBRCEDUOYI DESTINATION: To Schools and other Places of Learning at THABANG CHILDREN,S PROJECT within TSHWANE Metropolitan Municipality. ORIGIN: From residential areas in and around WINTERVELDT in Tshwane Metropolitan Municipality. DESCRIPTION: The Education service is specifically for the conveyance of learners, students, pre-school children, and supervisors between places of residence (their) and Education, institutions. TIME TABLES: The schedules for this service are as follows: DEPARTURE TIMES: 06:00 AM - 08:00 AM RETURN TIMES: 16:30 PM- 17:00 PM ROUTE DESCRIPTION:

7.1.2.) Charter service

7.1.2.1. Pretoria (Origin), Pretoria (Destination) - GPBRCCHARTER02(1100HM1100HM00210425)THE CONVEYANCE OF :

CHARTER TYPE SERVICES.

NATIONAL ROUTE CODE: BOARD ROUTE CODE: GPBRCCHARTER02

DESTINATION: To points with a common destination within the boundaries of the Republic of South Africa and back to points within the province of Gauteng.

ORIGIN: From points situated within the Province of Gauteng.

DESCRIPTION: Trips must be between points situated within the Province of Gauteng to points with a common destination within the boundaries of the Republic of South Africa and transporting the same group back to the starting points within the Province of Gauteng.

TIME-TABLE: Pre-arranged trips.

SERVICE CONDITIONS IMPOSED BY GAUTENG PROVINCIAL REGULATORY ENTITY :

1. This operating license is subject to all relevant provisions of the National Land Transport Act 05 of 2009, the National Land Transport Regulations of 2009, the Regulations of Gauteng Public Transport Regulatory Entity of 2011, National Road Traffic Act 93 of 1996, Regulations in terms of the National Road Traffic Act, 1996 and all the by-laws relevant to the local authority within the applicant's area of operation.

2. A valid certificate of fitness (COF) must be submitted to the Gauteng Provincial Regulatory Entity on an annual basis, that is, one year from the date of issue.

3. The vehicle that was approved for the operations shall not be altered without the approval of the Gauteng Provincial Regulatory Entity.

4. The distinguishing mark issued with the operating licence must be displayed on the vehicle at all times in the manner prescribed.

5. This service is for the conveyance of groups of passengers on pre-arranged trips including special events with a chauffer driven vehicle.

6. A "special event" means a cultural, marriage, funerals, religious, sporting (supporters or participants), recreational event, or any entertainment, conference, exhibition or show, which is to occur or be held on a specific day or a number of specific consecutive days at a predetermined venue or venues.

7. The vehicle must be marked in the prescribed manner.

8. In the case of a long distance service the holder must keep in the vehicle a complete passenger list as prescribed, namely, name of passenger, contact person, contact number and address.

9. The authority and conditions contained herein may be reviewed at any time.

NOTE: THESE CONDITIONS MUST BE DISPLAYED WITHIN THE VEHICLE AT ALL TIMES.

1) AOGPGP0127568 2) PHILLIP BUTINYANA BALOYI		3) 4630 DARKEY AFRICA AVENUE, WINTERVELDT
7	9002065481084	SLOVILLE, TSHWANE, 0198
not available	New OL	5) 1 x 15 (Seating)
6)		Gazette Number: NMBTSHW113 (22 Jul 2019)

6)

- 7.1.) Proposed List of Routes
- 7.1.1.) Educational Transport

7.1.1.1. Area of Operation - THE CONVEYANCE OF EDUCATION SERVICES: NATIONAL ROUTE CODE: BOARD ROUTE CODE: RASBRCEDULIP DESTINATION: To Schools and other Places of PRINCESS PARK- GREENWOOD COLLEGE within TSHWANE Metropolitan Municipality. ORIGIN: From residential areas in and around WINTERVILDTL in Tshwane Metropolitan Municipality. DESCRIPTION: The Education service is specifically for the conveyance of learners, students, pre-school children, and supervisors between places of residence (their) and Education, institutions. TIME TABLES: The schedules for this service are as follows: DEPARTURE TIMES: 05:00 AM - 07:30 AM RETURN TIMES: 15:30PM- 16:30PM ROUTE DESCRIPTION: - RASBRCEDULIP(GPRASBRCEDULI0319792)THE CONVEYANCE OF EDUCATION SERVICES: NATIONAL ROUTE CODE: BOARD ROUTE CODE: RASBRCEDULIP DESTINATION: To Schools and other Places of PRINCESS PARK- GREENWOOD COLLEGE within TSHWANE Metropolitan Municipality. ORIGIN: From residential areas in and around WINTERVILDTL in Tshwane Metropolitan Municipality. DESCRIPTION: The Education service is specifically for the conveyance of learners, students, pre-school children, and

supervisors between places of residence (their) and Education, institutions.

TIME TABLES: The schedules for this service are as follows:

DEPARTURE TIMES: 05:00 AM - 07:30 AM

RETURN TIMES: 15:30PM- 16:30PM ROUTE DESCRIPTION:

7.1.2.) Charter service

7.1.2.1. Pretoria (Origin), Pretoria (Destination) - GPBRCCHARTER02(1100HM1100HM00210425)THE CONVEYANCE OF : CHARTER TYPE SERVICES. NATIONAL ROUTE CODE: BOARD ROUTE CODE: GPBRCCHARTER02 DESTINATION: To points with a common destination within the boundaries of the Republic of South Africa and back to points within the province of Gauteng. ORIGIN: From points situated within the Province of Gauteng. DESCRIPTION: Trips must be between points situated within the Province of Gauteng to points with a common destination within the boundaries of the Republic of South Africa and transporting the same group back to the starting points within the Province of Gauteng. TIME-TABLE: Pre-arranged trips. SERVICE CONDITIONS IMPOSED BY GAUTENG PROVINCIAL REGULATORY ENTITY : 1. This operating license is subject to all relevant provisions of the National Land Transport Act 05 of 2009, the National Land Transport Regulations of 2009, the Regulations of Gauteng Public Transport Regulatory Entity of 2011, National Road Traffic Act 93 of 1996, Regulations in terms of the National Road Traffic Act, 1996 and all the by-laws relevant to the local authority within the applicant's area of operation. 2. A valid certificate of fitness (COF) must be submitted to the Gauteng Provincial Regulatory Entity on an annual basis, that is, one year from the date of issue. 3. The vehicle that was approved for the operations shall not be altered without the approval of the Gauteng Provincial Regulatory Entity. 4. The distinguishing mark issued with the operating licence must be displayed on the vehicle at all times in the manner prescribed 5. This service is for the conveyance of groups of passengers on pre-arranged trips including special events with a chauffer driven vehicle. 6. A "special event" means a cultural, marriage, funerals, religious, sporting (supporters or participants), recreational event, or any entertainment, conference, exhibition or show, which is to occur or be held on a specific day or a number of specific consecutive days at a predetermined venue or venues. The vehicle must be marked in the prescribed manner. 8. In the case of a long distance service the holder must keep in the vehicle a complete passenger list as prescribed, namely, name of passenger, contact person, contact number and address. 9. The authority and conditions contained herein may be reviewed at any time. NOTE: THESE CONDITIONS MUST BE DISPLAYED WITHIN THE VEHICLE AT ALL TIMES. 3) S 203 SILVER PLACE EASTWAT CENTRE, 1) AOGPGP0127673 2) CHRISTOPHER MOGOMOTSI PELOTSAME 7109145858082 SILVERTON, TSHWANE, 0184 5) 1 x 4 (Seating) 4) not available New OL Gazette Number: NMBTSHW113 (22 Jul 2019) 6) 7.1.) Proposed List of Routes 7.1.1.) Metered taxi 7.1.1.1. Area of Operation - THE CONVEYANCE: METERED TAXI SERVICE. NATIONAL ROUTE CODE: BOARD ROUTE CODE: GPBRCMETPELOTSAME DESTINATION: To Any Where in the Republic of South Africa. ORIGIN: The Operator is allowed to start the journey From a Private Holding / Parking Area R/1965 SILVERTON (VAN WYK STREET 161)-within TSHWANE Metropolitan Municipality. DESCRIPTION: Conveyance of Metered Taxi passengers may stand for hire at a holding area as defined above and is available for hire by hailing, by telephone or by any other communication the Tshwane Metropolitan Area to anywhere within the Boundaries of the Republic of South Africa. TIME TABLES: Not Applicable - GPBRCMETPELOTSAME(GPGPBRCMETPEL0321360)THE CONVEYANCE: METERED TAXI SERVICE. NATIONAL ROUTE CODE: BOARD ROUTE CODE: GPBRCMETPELOTSAME DESTINATION: To Any Where in the Republic of South Africa. ORIGIN: The Operator is allowed to start the journey From a Private Holding / Parking Area R/1965 SILVERTON (VAN WYK STREET 161)-within TSHWANE Metropolitan Municipality. DESCRIPTION: Conveyance of Metered Taxi passengers may stand for hire at a holding area as defined above and is available for hire by hailing, by telephone or by any other communication the Tshwane Metropolitan Area to anywhere within the Boundaries of the Republic of South Africa. TIME TABLES: Not Applicable

This gazette is also available free online at www.gpwonline.co.za

Printed by and obtainable from the Government Printer, Bosman Street, Private Bag X85, Pretoria, 0001 Contact Centre Tel: 012-748 6200. eMail: info.egazette@gpw.gov.za Publications: Tel: (012) 748 6053, 748 6061, 748 6065