

IMPORTANT NOTICE OF OFFICE RELOCATION

GOVERNMENT PRINTING WORKS PUBLICATIONS SECTION

Dear valued customer,

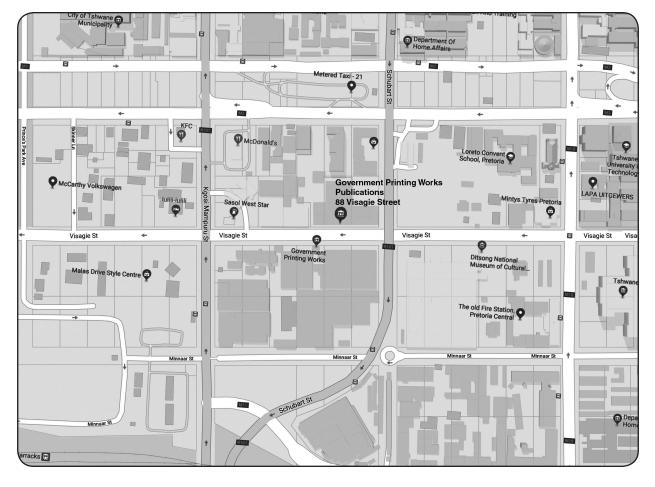
We would like to inform you that with effect from the 1st of November 2019, the Publications Section will be relocating to a new facility at the corner of **Sophie de Bruyn** and **Visagie Street**, **Pretoria**. The main telephone and facsimile numbers as well as the e-mail address for the Publications Section will remain unchanged.

Our New Address: 88 Visagie Street Pretoria 0001

Should you encounter any difficulties in contacting us via our landlines during the relocation period, please contact:

Ms Maureen Toka Assistant Director: Publications Cell: 082 859 4910 Tel: 012 748-6066

We look forward to continue serving you at our new address, see map below for our new location.



IMPORTANT NOTICE:

THE GOVERNMENT PRINTING WORKS WILL NOT BE HELD RESPONSIBLE FOR ANY ERRORS THAT MIGHT OCCUR DUE TO THE SUBMISSION OF INCOMPLETE / INCORRECT / ILLEGIBLE COPY.

NO FUTURE QUERIES WILL BE HANDLED IN CONNECTION WITH THE ABOVE.

Contents

I I I I I I I I I I I I I I I I I I I	Page
	No.
ransport, Department of	
Cross-Border Road Transport Agency: Applications for Permits	
Menlyn	4
Applications concerning Operating Licences	
Goodwood	.21
Johannesburg – GPGTSHW925	104
Mpumalanga –11 APRIL 2019	329
Pretoria – ACCREDITATION AS A TOURIST TRANSPORT OPERATORS	373

CROSS-BORDER ROAD TRANSPORT AGENCY

APPLICATIONS FOR PERMITS

Particulars in respect of applications for permits as submitted to the Cross-Border Road Transport Agency, indicating, firstly, the reference number, and then-

- (i) the name of the applicant and the name of the applicant's representative, if applicable;
- (ii) the country of departure, destination and, where applicable, transit;
- (iii) the applicant's postal address or, in the case of a representative applying on behalf of the applicant, the representative's postal address;
- (iv) the number and type of vehicles, including the carrying capacity of each vehicle; and
- (v) a full route description

Particulars concerning any existing authorization of the applicant must be available for scrutiny at the offices of the Agency.

In terms of the regulation 3 of the Cross-Border Road Transport Regulations, 1998, if any interested party wants to object to an application being granted, he or she has to do so by putting the reasons therefor in writing and handing over five copies thereof personally, or by posting them by registered post, to the Regulatory Committee, and so handing over or posting one copy thereof to the applicant or his or her representative, within 21 days of the publication in the Gazette.

MENLYN

Address to which representations must be submitted:

The Chief Executive Officer, PO Box 560, Menlyn, 0063 and the respective applicant.

Full particulars in respect of each applicant are open to inspection at the Regulatory Committee, Glen Manor Office Block, Building No 3, Frikkie de Beer Street, Menlyn, Pretoria, 0063.

O.P. 1042849 (2) LOPUELA JFJ I.N. 30MA60143 (3) Regions: Republic of South Africa/Mozambique (4) C/O NORTHAM TAXI ASSOCIATION P O BOX 187 NORTHAM 0360 (5) **New Permit** (6) 1 x 14 passenger Micro bus (7) Taxi Passengers and their personal effects from Northam Taxi Rank in Botha Street, onto the R511 pass Atlanta and Brits, onto the Bakwena Platinum Highway, onto the N1, onto the N4, pass Bronkhorspruit, Witbank, Wonderfontein, Water-Boven, Nelspruit, Malelane, Komatipoort to the RSA/Mozambique Border at Lebombo/Ressano Garcia Border Post onto the EN4 pass Moamba Tollgate and Matola Tollgate, Maputo onto EN1 pass Macia, Xai-Xai, Inharrime, and Maxixe to Massinga Taxi Rank. + Return via the same route in reverse. Subject to the condition that on the forward journey passengers may only be picked up from Northam Taxi Rank and set down at Massinga Taxi Rank, Mozambique and set down at the Northam Taxi Rank. No intermediate passengers may be conveyed on the route.

O.P. 1043325 (2) SUNWAY SAFARIS CC I.N. 943921723 (3) Regions: Republic of South Africa - Tourism (4) PO BOX 2807 SUNNING HILL 2157 (5) New Permit (6) 1 x 14 passenger Micro bus (7) Tourists and their personal effects from: SOUTH AFRICA-SWAZILAND Tourists and their personal effects from points within South Africa to points within Swaziland through the RSA/Swaziland border at (see list below); and/or tourists from points within Swaziland to points within South Africa through the Swaziland/RSA border at (see border post list below): South Africa/Swaziland: Mananga Border Gate/Mananga Border Gate Jeppe's Reef/Matsamo Josefsdal/Bulembu Oshoek/Ngwenya Waverley/Lunatsi Nerston/Sandlane Houtkop Bothashoop/Gege Onverwacht/Salitje Mahamba/Mahamba Emahlathini/Sicunusa Golela/Lavumisa SWAZILAND - MOZAMBIQUE Tourists and their personal effects from points within Swaziland to points within Mozambigue through the Swaziland/Mozambigue border at border post (see list below); and/or tourists and their personal effects from points within Mozambique to points within Swaziland through the Mozambique/Swaziland border at (see border post list below): Swaziland/Mozambique: Lomahasha/Namaacha Mhlumeni/Goba Fronteira MOZAMBIQUE-MALAWI Tourists and their personal effects from points within Mozambique to points within Malawi through the Mozambique/Malawi border at (see border post list below); and/or tourists and their personal effects from points within Malawi to points within Mozambique through the Malawi/Mozambique border at (see border post list below); Mozambique/Malawi: Ulongwe/Dedza Zobue/Mwanza Milange/Mulanje Mandimba/Chiponde MOZAMBIQUE-ZIMBABWE Tourists and their personal effects from points within Mozambique to points within Zimbabwe through the Mozambique/Zimbabwe border at (see border post list below); and/or tourists and their personal effects from points within Zimbabwe to points within Mozambique through the Mozambique/Zimbabwe border at (see border post list below): Mozambique/Zimbabwe Chicualacuala/Sango Espungabera/Mount Selinda Machipanda/Forbes-Mutare Rotanda/Cashel Cochemane/Nyamapanda Mukumbura/Mukumbura Zomba/Kanyemba SOUTH AFRICA-MOZAMBIQUE Tourists and their personal effects from points within South Africa to points within Mozambique through the RSA/Mozambique border at (see border post list below); and/or tourists and their personal effects from points within Mozambique to points within South Africa through the Mozambique/RSA border at (see border post list below): South Africa/Mozambique Lebombo /Ressano Garcia Kosi Bay (Tourist use only) Giriyondo (Tourist use only) Pafuri (Tourist use only) SOUTH AFRICA-ZIMBABWE Tourists and their personal effects from points within South Africa to points within Zimbabwe through the RSA/Zimbabwe border at (see border post list below); and/or tourists and their personal effects from points within Zimbabwe to points within South Africa through the Zimbabwe/RSA border at (see border post list below): South Africa/Zimbabwe Beit Bridge/Beit Bridge ZIMBABWE-ZAMBIA Tourists and their personal effects from points within Zimbabwe to points within Zambia through the Zimbabwe/Zambia border at (see border post list below); and/or tourists and their personal effects from points within Zambia to points within Zimbabwe through the Zambia/Zimbabwe border at (see border post list below): Zimbabwe/Zambia Victoria Falls/Livingstone Kariba/Kariba Chirundu/Chirundu ZAMBIA-MALAWI Tourists and their personal effects from points within Zambia to points within Malawi through the Zambia/Malawi border at (see border post list below); and/or tourists and their personal effects from points within Malawi to points within Zambia through the Malawi/Zambia border at (see border post list below): Zambia/Malawi Chipata/Mchinji Chitipa;/Nyika Plateau ZIMBABWE-BOTSWANA Tourists and their personal effects from points within Zimbabwe to points within Botswana through the Zimbabwe/Botswana border at (see border post list below); and/or tourists and their personal effects from points within Botswana to points within Zimbabwe through the Botswana/ Zimbabwe border at (see border post list below): Zimbabwe/Botswana: Kazungula/Kazungula Road Pandamatenga/Pandamatenga Plumtree/Ramokawebana SOUTH AFRICA-BOTSWANA Tourists and their personal effects from points within

South Africa to points within Botswana through the RSA/Botswana border at (see border post list below); and/or tourists and their personal effects from points within Botswana to points within South Africa through the Botswana/RSA border at (see border post list below): South Africa/Botswana: Boshoek Bray Derdepoort/Sikwane Gemsbok Groblersbrug/Martin's Drift Kopfontein/Tlokweng Makgobistad McCarthysrust Middelputs Makopong Platjan/Baine's Drift Pontdrift/Mashatu Ramatlabama/Ramatlabama Skilpadshek/Pioneer Gate Stockpoort/Parr's Halt Swartkoppiesfontein/Ramotswa Zanzibar BOTSWANA-ZAMBIA Tourists and their personal effects from points within Botswana to points within Zambia through the Botswana/Zambia border at (see border post list below); and/or tourists and their personal effects from points within Zambia to points within Botswana through the Botswana/Zambia border at (see border post list below): Botswana/Zambia: Kazungula Ferry/Kazungula Ferry BOTSWANA-NAMIBIA Tourists and their personal effects from points within Botswana to points within Namibia through the Botswana/Namibia border at (see border post list below); and/or tourists and their personal effects from points within Namibia to points within Botswana through the Namibia/Botswana border at (see border post list below): Botswana/Namibia: Ngoma Bridge/Ngoma Shakawe/Muhembo Buitepos/Mamuno NAMIBIA-ZAMBIA Tourists and their personal effects from points within Namibia to points within Zambia through the Namibia/Zambia border at (see border post list below); and/or tourists and their personal effects from points within Zambia to points within Namibia through the Zambia/Namibia border at (see border post list below): Namibia/Zambia: Katima Mulilo/Sesheke SOUTH AFRICA-NAMIBIA Tourists and their personal effects from points within South Africa to points within Namibia through the RSA/Namibia border at (see border post list below); and/or tourists and their personal effects from points within Namibia to points within South Africa through the Namibia/RSA border at (see border post list below): South Africa/Namibia Klein Menasse/Rietfontein Nakop/Ariamsvlei Noenieput Onseepkans/Velloorsdrift Vioolsdrift/Noordoewer Mata-Mata (Tourist use only)/Welverdiend Sendelingsdrif (Tourist use only)/Sendelingsdrif SOUTH AFRICA-LESOTHO Tourists and their personal effects from points within South Africa to points within Lesotho through the RSA/Lesotho border at (see border post list below); and/or Tourists and their personal effects from points within Lesotho to points within South Africa through the Lesotho/RSA border at (see border post list below): South Africa/Lesotho: Caledonspoort/Caledonspoort Ficksburg Bridge/Maputsoe Makhaleen Bridge/Makhaleen Bridge Maseru Bridge/Maseru Bridge Monantsa's Pass/Monantsa's Pass Ongeluksnek/Ongeluksnek Peka Bridge/Peka Bridge Qacha's Nek/Qacha's Nek Ramatseliso's Gate/Ramatseliso's Gate Sani Pass Sepapu's Gate/Sepapu's Gate Bushman's Nek/Nkonkoana Tele Bridge/Tele Bridge Van Rooyen's Gate/Mafeteng General Conditions: Any tour conducted in terms of this permit and route description must start and/or end within the Republic of South Africa.

O.P. 1043448 (2) NCUBE G I.N. 4908055152185 (3) Regions: Republic of South Africa/Botswana/Zimbabwe (4) C/O ZIMBABWE INTERNATIONAL LONG DISTANCE TAXI ASSOCIATION PO BOX 1152 CROWN MINES 2025 (5) New Permit (6) 1 x 22 passenger Midi-Bus Taxi passengers and their personal effects depart from Park Station Taxi Rank in Johannesburg, turn left into Wanderers Street, proceed and turn left into Wolmarans Street, proceed and Wolmarans Street becomes Viljoen Street and then Smit Street, proceed and turn right under M1 Highway and onramp M1 freeway proceed Northerly direction past Midrand and off ramp into N1 North, proceed past Centurion, Pretoria still on N1 North, proceed through all Tollgates up to Polokwane then N1 becomes Grobler Street, proceed turn left into Market Street, continuation of Market Street becomes N1 North again, proceed to Makhado proceed through Tunnels to Musina Town, proceed to RSA/Zimbabwe border at Beit Bridge border post. Proceed into Zimbabwe, proceed on A6 Beit Bridge Bulawayo Road proceed past Mazunga, Makhado, drop passengers at West Nicholson, Gwanda, Esigodini proceed to Mbalabala proceed to Bulawayo on Leopold Takawira Avenue, turn right into Josiah Tongogara Street into ZILDTA Taxi Rank in Stand Number 603 Bulawayo number 74 Josiah Tongogara Street and drop passengers. Proceed from Bulawayo past Figtree, Marula on A7 to Plumtree Town, turn right into Kingsway Street and turn left into ZILDTA Taxi Rank at Plumtree Zimbabwe Railways Prescient. Return back the same way picking passengers from Plumtree, Bulawayo and Gwanda to Park Station Johannesburg. No dropping of passengers within the borders of Zimbabwe when returning to Park Station in Johannesburg. Alternatively at Kranskop Tollgate on N1 North, turn left on R33 proceed past Modimolle, Valle Water proceed and turn right on R510 to Lephalale, Mont Christo, Beauty, Gaseleke, Tom Burke turn left on N11 to the RSA/Botswana border at Groblersbrug/Martins Drift Border Post, proceed into Botswana, proceed and turn right into A1 to Francistown, proceed to Botswana/Zimbabwe border at Ramokawebana/Plumtree or Mayitengwe/Matsiloje Border post, proceed to Zimbabwe to Plumtree Town into ZILDTA Taxi Rank at Plumtree Zimbabwe Railways Prescient and drop off passengers, proceed and turn left into A7 Plumtree Bulawayo road past Marula, Figtree to Bulawayo and turn right

into Leopold Takawira Avenue and left into Josiah Tongogara Street into ZILDTA Taxi Rank at number 74 Josiah Tongogara Street and drop passengers. Pick up passenger from Bulawayo and return the same way and pick passengers also in Plumtree back to Park Station in Johannesburg. There will be no dropping of passengers within the borders of Zimbabwe and Botswana on a return trip to Park Station in Johannesburg. The operator will be allowed to drop off at multiple points within Zimbabwe going North bound but are not permitted to convey passengers from any drop off to any destination within Zimbabwe. The operator will be allowed to pick up at multiple points within Zimbabwe going South bound but are not permitted to drop off passengers within Zimbabwe on their return to South Africa.

O.P. 1043586 (2) NDLOVU FC I.N. 8011265266089 (3) Regions: Republic of South Africa/Zimbabwe (4) C/O BEITBRIDGE TAXI ASSOCIATION PO BOX 1138 MUSINA 0900 (5) **New Permit** (6) 1 x 16 passenger Micro bus (7) Taxi passengers and their personal effects from Park City Taxi Rank in Johannesburg, into Wanderers Street, into De Villiers Street, into Rissik Street, into Wolmarans Street, into Smit Street, onto the M1 North, onto the N1 pass Midrand, Pretoria, Hammanskraal, Modimolle, Mookgophong, Mokopane, Polokwane, Makhado and Musina to the RSA/Zimbabwe Border at Beit Bridge border post and continue for 500 meters, turn left to Dulubadzimu Bus and Taxi Rank. Return via the same route in reverse. Subject to the condition that on the forward journey passengers may only be picked up at Park City Taxi Rank in Johannesburg and set down at Dulubadzimu Bus and Taxi Rank in Zimbabwe and that on the return journey passengers may be picked up only at Dulubadzimu Bus and Taxi Rank in Zimbabwe and set down at Park City Taxi Rank in Johannesburg. No intermediate passengers may be conveyed on the route.

O.P. 1043615 (2) CHAIA MW I.N. 6707015220084 (3) Regions: Republic of South Africa/Mozambique (4) C/O VAAL MAPUTO TAXI ASSOCIATION P O BOX 357 ZONE 11 SEBOKENG 1982 (5) **New Permit** (6) 2 x 16 passenger Micro bus (7) Taxi Passengers and their personal effects from Sebokeng Taxi Rank pass the four way stop into Vereeniging Road, into the Golden Highway, pass Evaton, Palm Springs, Orange Farm, Fine Town, Ennerdale, Lenasia, Zachariah Park and Kliprivier Bridge onto the N12 East pass Germiston, Boksburg and Benoni onto the N4 pass Witbank, Middleburg, Belfast, Machadodorp, Nelspruit, Kaapmuiden, Malelane, Hectorspruit and Komatipoort to the RSA/Mozambique border at the Lebombo/Ressano Garcia border post, onto the EN4 pass Moamba Tollgate and Matola Tollgate, Maputo onto the EN1 pass Macia, Xai-Xai, Inharrime, Maxixe, Massinga to Beira Taxi Rank. Return via same route in reverse. Subject to the condition that on the forward journey passengers will be picked up from Sebokeng Taxi Rank and set down at Beira Taxi Rank and that on the return journey passengers may be conveyed on the route.

O.P. 1043658 (2) NGWENYA J I.N. 6902030595087 (3) Regions: Republic of South Africa/Mozambique (4) C/O KEMPTON PARK TAXI ASSOCIATION P O BOX 1113 KEMPTON PARK 1620 (5) **New Permit** (6) 1 x 16 passenger Micro bus (7) Taxi passengers and their personal effects from Thiteng/Esangweni Taxi Rank in Tembisa, turn left into Pretoria Road onto N4 pass Witbank, Middleburg, Belfast, Machadodorp, Nelspruit, Kaapmuiden, Malelane, Hectorspruit and Komatipoort to the RSA/Mozambique border at Lebombo/Ressano Garcia border post pass Maputo, Manhica, Macia, ,Xai-Xai, Chokwe to Chibuto into Nucleo De Guija Taxi Rank. Return via the same route in reverse. Subject to the condition that on the forward journey passengers will be picked up only from Kempton Park Taxi Rank and set down at Nucleo De Guija Taxi Rank and that on the return journey passengers will be picked up only Nucleo De Guija Taxi Rank in Mozambique and set down at Kempton Park Taxi Rank. No intermediate passengers may be picked up on the route.

O.P. 1043839 (2) MUNYUKU SM I.N. 6103125795084 (3) Regions: Republic of South Africa/Zimbabwe (4) C/O CAPRICORN CROSS BORDER TRANSPORT SERVICES P O BOX 31032 SUPERBIA 0759 (5) **New Permit** (6) 1 x 22 passenger Midi-Bus (7) Taxi passengers and their personal effects from Polokwane Bus Terminal onto the N1 North pass Makhado and Mussina to the RSA/Zimbabwe Border at Beit Bridge Border Post, onto the A4, proceed and pass Bubi to Ngundu, turn right onto the A10, pass Triangle, Chiredzi, proceed and turn right onto A16 to Chipinge Taxi Rank. Return via the same route in reverse. Subject to the condition that on the forward journey passengers may only be picked up Polokwane Bus and Taxi Terminal Centre and set down at Chipinge Taxi Rank

and that on the return journey passengers may only be picked up from Chipinge Taxi Rank Centre and set down at Polokwane Bus and Taxi Terminal Centre. No intermediate passengers may be conveyed on the route.

O.P. 1043840 (2) SETHOSA TL I.N. 6410225372080 (3) Regions: Republic of South Africa/Zimbabwe (4) C/O CAPRICORN CROSS BORDER TRANSPORT SERVICES P O BOX 31032 SUPERBIA 0759 (5) **New Permit** (6) 1 x 22 passenger Midi-Bus (7) Taxi passengers and their personal effects from Polokwane Bus Terminal onto the N1 North pass Makhado and Mussina to the RSA/Zimbabwe Border at Beit Bridge Border Post, onto the A4, proceed and pass Bubi to Ngundu, turn right onto the A10, pass Triangle, Chiredzi, proceed and turn right onto A16 to Chipinge Taxi Rank. Return via the same route in reverse. Subject to the condition that on the forward journey passengers may only be picked up Polokwane Bus and Taxi Terminal Centre and set down at Chipinge Taxi Rank and that on the return journey passengers may only be picked up from Chipinge Taxi Rank Centre and set down at Polokwane Bus and Taxi Terminal Centre. No intermediate passengers may be conveyed on the route.

O.P. 1043950 (2) NEDONDWE D I.N. 7306055173086 (3) Regions: Republic of South Africa/Zimbabwe (4) C/O NANCEFIELD TAXI ASSOCIATION BOX 499 MUSINA 0900 (5) **New Permit** (6) 1 x 15 passenger Micro bus (7) Taxi passengers and their personal effects from Musina Taxi Rank, onto the N1, onto the R10, into Ralph Small Street, into Elias Ramuthivheli Street, into Pontdrift Road, onto the R572 to the RSA/Zimbabwe Border at Beit Bridge Border Post, onto the A6, pass West Nicholson, Gwanda and Esigodini to Entumbane District Commercial Centre Bus Terminus in Bulawayo, Zimbabwe. Return via the same route in reverse. Subject to the condition that on the forward journey passengers may only be picked up from Musina Taxi Rank and set down at Entumbane District Commercial Centre Bus Terminus in Bulawayo, Zimbabwe and that on the return journey passengers may only be picked up from Tertunbane District Commercial Centre Bus Terminus in Bulawayo, Zimbabwe and that on the return journey passengers may only be picked up from Tertunbane District Commercial Centre Bus Terminus in Bulawayo, Zimbabwe and that on the return journey passengers may only be picked up from Tertunbane District Commercial Centre Bus Terminus in Bulawayo, Zimbabwe and that on the return journey passengers may only be picked up from Entumbane District Commercial Centre Bus Terminus in Bulawayo, Zimbabwe and that on the return journey passengers may only be picked up from Entumbane District Commercial Centre Bus Terminus in Bulawayo, Zimbabwe and set down at the Musina Taxi Rank. No intermediate passengers may be conveyed on the route.

O.P. 1044048 (2) TRANSNAT COACHLINES(PTY) LTD I.N. 200101199407 (3) Regions: Republic of South Africa - Tourism (4) PO BOX 176 NEWCASTLE 2940 (5) New Permit (6) 1 x 55 passenger Bus (Single Deck) (7) Tourists and their personal effects from: SOUTH AFRICA-SWAZILAND Tourists and their personal effects from points within South Africa to points within Swaziland through the RSA/Swaziland border at (see list below); and/or tourists from points within Swaziland to points within South Africa through the Swaziland/RSA border at (see border post list below): South Africa/Swaziland: Mananga Border Gate/Mananga Border Gate Jeppe's Reef/Matsamo Josefsdal/Bulembu Oshoek/Ngwenya Waverley/Lunatsi Nerston/Sandlane Houtkop Bothashoop/Gege Onverwacht/Salitje Mahamba //Mahamba Emahlathini/Sicunusa Golela/Lavumisa SWAZILAND - MOZAMBIQUE Tourists and their personal effects from points within Swaziland to points within Mozambigue through the Swaziland/Mozambigue border at border post (see list below); and/or tourists and their personal effects from points within Mozambigue to points within Swaziland through the Mozambigue/Swaziland border at (see border post list below): Swaziland/Mozambique: Lomahasha/Namaacha Mhlumeni/Goba Fronteira MOZAMBIQUE-MALAWI Tourists and their personal effects from points within Mozambique to points within Malawi through the Mozambique/Malawi border at (see border post list below); and/or tourists and their personal effects from points within Malawi to points within Mozambique through the Malawi/Mozambique border at (see border post list below); Mozambique/Malawi: Ulongwe/Dedza Zobue/Mwanza Milange/Mulanje Mandimba/Chiponde MOZAMBIQUE-ZIMBABWE Tourists and their personal effects from points within Mozambigue to points within Zimbabwe through the Mozambique/Zimbabwe border at (see border post list below); and/or tourists and their personal effects from points within Zimbabwe to points within Mozambique through the Mozambique/Zimbabwe border at (see border post list below): Mozambique/Zimbabwe Chicualacuala/Sango Espungabera/Mount Selinda Machipanda/Forbes-Mutare Rotanda/Cashel Cochemane/Nyamapanda Mukumbura/Mukumbura Zomba/Kanyemba SOUTH AFRICA-MOZAMBIQUE Tourists and their personal effects from points within South Africa to points within Mozambique through the RSA/Mozambique border at (see border post list below); and/or tourists and their personal effects from points within Mozambique to points within South Africa through the Mozambique/RSA border at (see border post list below): South Africa/Mozambique Lebombo /Ressano Garcia Kosi Bay (Tourist use only) Giriyondo (Tourist use only) Pafuri (Tourist use only) SOUTH AFRICA-ZIMBABWE Tourists and their personal effects from points within South Africa to points within Zimbabwe through the RSA/Zimbabwe border at (see border post list below); and/or tourists and their personal effects from points within Zimbabwe to points within South Africa through the Zimbabwe/RSA border at (see border post list below): South Africa/Zimbabwe Beit Bridge/Beit Bridge ZIMBABWE-

ZAMBIA Tourists and their personal effects from points within Zimbabwe to points within Zambia through the Zimbabwe/Zambia border at (see border post list below); and/or tourists and their personal effects from points within Zambia to points within Zimbabwe through the Zambia/Zimbabwe border at (see border post list below): Zimbabwe/Zambia Victoria Falls/Livingstone Kariba/Kariba Chirundu/Chirundu ZAMBIA-MALAWI Tourists and their personal effects from points within Zambia to points within Malawi through the Zambia/Malawi border at (see border post list below); and/or tourists and their personal effects from points within Malawi to points within Zambia through the Malawi/Zambia border at (see border post list below): Zambia/Malawi Chipata/Mchinji Chitipa;/Nyika Plateau ZIMBABWE-BOTSWANA Tourists and their personal effects from points within Zimbabwe to points within Botswana through the Zimbabwe/Botswana border at (see border post list below); and/or tourists and their personal effects from points within Botswana to points within Zimbabwe through the Botswana/ Zimbabwe border at (see border Road Pandamatenga/Pandamatenga post list below): Zimbabwe/Botswana: Kazungula/Kazungula Plumtree/Ramokawebana SOUTH AFRICA-BOTSWANA Tourists and their personal effects from points within South Africa to points within Botswana through the RSA/Botswana border at (see border post list below); and/or tourists and their personal effects from points within Botswana to points within South Africa through the Botswana/RSA border at (see border post list below): South Africa/Botswana: Boshoek Bray Derdepoort/Sikwane Gemsbok Groblersbrug/Martin's Drift Kopfontein/Tlokweng Makgobistad McCarthysrust Middelputs Makopong Platjan/Baine's Drift Pontdrift/Mashatu Ramatlabama/Ramatlabama Skilpadshek/Pioneer Gate Stockpoort/Parr's Halt Swartkoppiesfontein/Ramotswa Zanzibar BOTSWANA-ZAMBIA Tourists and their personal effects from points within Botswana to points within Zambia through the Botswana/Zambia border at (see border post list below); and/or tourists and their personal effects from points within Zambia to points within Botswana through the Botswana/Zambia border at (see border post list below): Botswana/Zambia: Kazungula Ferry/Kazungula Ferry BOTSWANA-NAMIBIA Tourists and their personal effects from points within Botswana to points within Namibia through the Botswana/Namibia border at (see border post list below); and/or tourists and their personal effects from points within Namibia to points within Botswana through the Namibia/Botswana border at (see border post list below): Botswana/Namibia: Ngoma Bridge/Ngoma Shakawe/Muhembo Buitepos/Mamuno NAMIBIA-ZAMBIA Tourists and their personal effects from points within Namibia to points within Zambia through the Namibia/Zambia border at (see border post list below); and/or tourists and their personal effects from points within Zambia to points within Namibia through the Zambia/Namibia border at (see border post list below): Namibia/Zambia: Katima Mulilo/Sesheke SOUTH AFRICA-NAMIBIA Tourists and their personal effects from points within South Africa to points within Namibia through the RSA/Namibia border at (see border post list below); and/or tourists and their personal effects from points within Namibia to points within South Africa through the Namibia/RSA border at (see border post list below): South Africa/Namibia Klein Menasse/Rietfontein Nakop/Ariamsvlei Noenieput Onseepkans/Velloorsdrift Vioolsdrift/Noordoewer Mata-Mata (Tourist use only)/Welverdiend Sendelingsdrif (Tourist use only)/Sendelingsdrif SOUTH AFRICA-LESOTHO Tourists and their personal effects from points within South Africa to points within Lesotho through the RSA/Lesotho border at (see border post list below); and/or Tourists and their personal effects from points within Lesotho to points within South Africa through the Lesotho/RSA border at (see border post list below): South Africa/Lesotho: Caledonspoort/Caledonspoort Ficksburg Bridge/Maputsoe Makhaleen Bridge/Makhaleen Bridge Maseru Bridge/Maseru Bridge Monantsa's Pass/Monantsa's Pass Ongeluksnek/Ongeluksnek Peka Bridge/Peka Bridge Qacha's Nek/Qacha's Nek Ramatseliso's Gate/Ramatseliso's Gate Sani Pass Sepapu's Gate/Sepapu's Gate Bushman's Nek/Nkonkoana Tele Bridge/Tele Bridge Van Rooyen's Gate/Mafeteng General Conditions: Any tour conducted in terms of this permit and route description must start and/or end within the Republic of South Africa.

O.P. 1044050 (2) TRANSNAT COACHLINES(PTY) LTD I.N. 200101199407 (3) Regions: Republic of South Africa - Tourism (4) PO BOX 176 NEWCASTLE 2940 (5) **New Permit** (6) 1 x 54 passenger Bus (Single Deck) (7) Tourists and their personal effects from: SOUTH AFRICA-SWAZILAND Tourists and their personal effects from points within Swaziland through the RSA/Swaziland border at (see list below); and/or tourists from points within Swaziland to points within South Africa through the Swaziland/RSA border at (see border post list below): South Africa/Swaziland: Mananga Border Gate/Mananga Border Gate Jeppe's Reef/Matsamo Josefsdal/Bulembu Oshoek/Ngwenya Waverley/Lunatsi Nerston/Sandlane Houtkop Bothashoop/Gege Onverwacht/Salitje Mahamba/Mahamba Emahlathini/Sicunusa Golela/Lavumisa SWAZILAND - MOZAMBIQUE Tourists and their personal effects from points within Swaziland to points Nerston/Sandlane Houtkop Bothashoop/Gege Onverwacht/Salitje Mahamba/Mahamba Emahlathini/Sicunusa Golela/Lavumisa SWAZILAND - MOZAMBIQUE Tourists and their personal effects from points within Swaziland to points within Personal effects from points within Swaziland to points within Mozambique through the Swaziland/Mozambique border at border post (see list below); and/or tourists and their personal effects from points within Swaziland to points within Mozambique through the Swaziland/Mozambique border at border post (see list below); and/or tourists and their personal effects from points within Swaziland to points within Mozambique through the Swaziland/Mozambique border at border post (see list below); and/or tourists and their personal effects from points

within Mozambique to points within Swaziland through the Mozambique/Swaziland border at (see border post list below): Swaziland/Mozambique: Lomahasha/Namaacha Mhlumeni/Goba Fronteira MOZAMBIQUE-MALAWI Tourists and their personal effects from points within Mozambique to points within Malawi through the Mozambique/Malawi border at (see border post list below); and/or tourists and their personal effects from points within Malawi to points within Mozambique through the Malawi/Mozambique border at (see border post list below); Mozambigue/Malawi: Ulongwe/Dedza Zobue/Mwanza Milange/Mulanje Mandimba/Chiponde MOZAMBIQUE-ZIMBABWE Tourists and their personal effects from points within Mozambigue to points within Zimbabwe through the Mozambique/Zimbabwe border at (see border post list below); and/or tourists and their personal effects from points within Zimbabwe to points within Mozambique through the Mozambique/Zimbabwe border at (see border post list below): Mozambique/Zimbabwe Chicualacuala/Sango Espungabera/Mount Selinda Machipanda/Forbes-Mutare Rotanda/Cashel Cochemane/Nyamapanda Mukumbura/Mukumbura Zomba/Kanyemba SOUTH AFRICA-MOZAMBIQUE Tourists and their personal effects from points within South Africa to points within Mozambigue through the RSA/Mozambigue border at (see border post list below); and/or tourists and their personal effects from points within Mozambique to points within South Africa through the Mozambique/RSA border at (see border post list below): South Africa/Mozambique Lebombo /Ressano Garcia Kosi Bay (Tourist use only) Giriyondo (Tourist use only) Pafuri (Tourist use only) SOUTH AFRICA-ZIMBABWE Tourists and their personal effects from points within South Africa to points within Zimbabwe through the RSA/Zimbabwe border at (see border post list below); and/or tourists and their personal effects from points within Zimbabwe to points within South Africa through the Zimbabwe/RSA border at (see border post list below): South Africa/Zimbabwe Beit Bridge/Beit Bridge ZIMBABWE-ZAMBIA Tourists and their personal effects from points within Zimbabwe to points within Zambia through the Zimbabwe/Zambia border at (see border post list below); and/or tourists and their personal effects from points within Zambia to points within Zimbabwe through the Zambia/Zimbabwe border at (see border post list below): Zimbabwe/Zambia Victoria Falls/Livingstone Kariba/Kariba Chirundu/Chirundu ZAMBIA-MALAWI Tourists and their personal effects from points within Zambia to points within Malawi through the Zambia/Malawi border at (see border post list below); and/or tourists and their personal effects from points within Malawi to points within Zambia through the Malawi/Zambia border at (see border post list below): Zambia/Malawi Chipata/Mchinji Chitipa;/Nyika Plateau ZIMBABWE-BOTSWANA Tourists and their personal effects from points within Zimbabwe to points within Botswana through the Zimbabwe/Botswana border at (see border post list below); and/or tourists and their personal effects from points within Botswana to points within Zimbabwe through the Botswana/ Zimbabwe border at (see border post list below): Zimbabwe/Botswana: Kazungula/Kazungula Road Pandamatenga/Pandamatenga Plumtree/Ramokawebana SOUTH AFRICA-BOTSWANA Tourists and their personal effects from points within South Africa to points within Botswana through the RSA/Botswana border at (see border post list below); and/or tourists and their personal effects from points within Botswana to points within South Africa through the Botswana/RSA border at (see border post list below): South Africa/Botswana: Boshoek Bray Derdepoort/Sikwane Gemsbok Groblersbrug/Martin's Drift Kopfontein/Tlokweng Makgobistad McCarthysrust Middelputs Makopong Platjan/Baine's Drift Pontdrift/Mashatu Ramatlabama/Ramatlabama Skilpadshek/Pioneer Gate Stockpoort/Parr's Halt Swartkoppiesfontein/Ramotswa Zanzibar BOTSWANA-ZAMBIA Tourists and their personal effects from points within Botswana to points within Zambia through the Botswana/Zambia border at (see border post list below); and/or tourists and their personal effects from points within Zambia to points within Botswana through the Botswana/Zambia border at (see border post list below): Botswana/Zambia: Kazungula Ferry/Kazungula Ferry BOTSWANA-NAMIBIA Tourists and their personal effects from points within Botswana to points within Namibia through the Botswana/Namibia border at (see border post list below); and/or tourists and their personal effects from points within Namibia to points within Botswana through the Namibia/Botswana border at (see border post list below): Botswana/Namibia: Ngoma Bridge/Ngoma Shakawe/Muhembo Buitepos/Mamuno NAMIBIA-ZAMBIA Tourists and their personal effects from points within Namibia to points within Zambia through the Namibia/Zambia border at (see border post list below); and/or tourists and their personal effects from points within Zambia to points within Namibia through the Zambia/Namibia border at (see border post list below): Namibia/Zambia: Katima Mulilo/Sesheke SOUTH AFRICA-NAMIBIA Tourists and their personal effects from points within South Africa to points within Namibia through the RSA/Namibia border at (see border post list below); and/or tourists and their personal effects from points within Namibia to points within South Africa through the Namibia/RSA border at (see border post list below): South Africa/Namibia Klein Menasse/Rietfontein Nakop/Ariamsvlei Noenieput Onseepkans/Velloorsdrift Vioolsdrift/Noordoewer Mata-Mata (Tourist use only)/Welverdiend Sendelingsdrif (Tourist use only)/Sendelingsdrif SOUTH AFRICA-LESOTHO Tourists and their personal effects from points within South

Africa to points within Lesotho through the RSA/Lesotho border at (see border post list below); and/or Tourists and their personal effects from points within Lesotho to points within South Africa through the Lesotho/RSA border at (see border post list below): South Africa/Lesotho: Caledonspoort/Caledonspoort Ficksburg Bridge/Maputsoe Makhaleen Bridge/Makhaleen Bridge Maseru Bridge/Maseru Bridge Monantsa's Pass/Monantsa's Pass Ongeluksnek/Ongeluksnek Peka Bridge/Peka Bridge Qacha's Nek/Qacha's Nek Ramatseliso's Gate/Ramatseliso's Gate Sani Pass Sepapu's Gate/Sepapu's Gate Bushman's Nek/Nkonkoana Tele Bridge/Tele Bridge Van Rooyen's Gate/Mafeteng General Conditions: Any tour conducted in terms of this permit and route description must start and/or end within the Republic of South Africa.

O.P. 1044051 (2) TRANSNAT COACHLINES(PTY) LTD I.N. 200101199407 (3) Regions: Republic of South Africa - Tourism (4) PO BOX 176 NEWCASTLE 2940 (5) New Permit (6) 1 x 37 passenger Bus (Single Deck) (7) Tourists and their personal effects from: SOUTH AFRICA-SWAZILAND Tourists and their personal effects from points within South Africa to points within Swaziland through the RSA/Swaziland border at (see list below); and/or tourists from points within Swaziland to points within South Africa through the Swaziland/RSA border at (see border post list below): South Africa/Swaziland: Mananga Border Gate/Mananga Border Gate Jeppe's Reef/Matsamo Josefsdal/Bulembu Oshoek/Ngwenya Waverley/Lunatsi Nerston/Sandlane Houtkop Bothashoop/Gege Onverwacht/Salitje Mahamba //Mahamba Emahlathini/Sicunusa Golela/Lavumisa SWAZILAND - MOZAMBIQUE Tourists and their personal effects from points within Swaziland to points within Mozambique through the Swaziland/Mozambigue border at border post (see list below); and/or tourists and their personal effects from points within Mozambique to points within Swaziland through the Mozambique/Swaziland border at (see border post list below): Swaziland/Mozambique: Lomahasha/Namaacha Mhlumeni/Goba Fronteira MOZAMBIQUE-MALAWI Tourists and their personal effects from points within Mozambique to points within Malawi through the Mozambique/Malawi border at (see border post list below); and/or tourists and their personal effects from points within Malawi to points within Mozambique through the Malawi/Mozambique border at (see border post list below); Mozambigue/Malawi: Ulongwe/Dedza Zobue/Mwanza Milange/Mulanje Mandimba/Chiponde MOZAMBIQUE-ZIMBABWE Tourists and their personal effects from points within Mozambigue to points within Zimbabwe through the Mozambigue/Zimbabwe border at (see border post list below); and/or tourists and their personal effects from points within Zimbabwe to points within Mozambigue through the Mozambigue/Zimbabwe border at (see border post list below): Mozambigue/Zimbabwe Chicualacuala/Sango Espungabera/Mount Selinda Machipanda/Forbes-Mutare Rotanda/Cashel Cochemane/Nyamapanda Mukumbura/Mukumbura Zomba/Kanyemba SOUTH AFRICA-MOZAMBIQUE Tourists and their personal effects from points within South Africa to points within Mozambigue through the RSA/Mozambigue border at (see border post list below); and/or tourists and their personal effects from points within Mozambique to points within South Africa through the Mozambique/RSA border at (see border post list below): South Africa/Mozambigue Lebombo /Ressano Garcia Kosi Bay (Tourist use only) Giriyondo (Tourist use only) Pafuri (Tourist use only) SOUTH AFRICA-ZIMBABWE Tourists and their personal effects from points within South Africa to points within Zimbabwe through the RSA/Zimbabwe border at (see border post list below); and/or tourists and their personal effects from points within Zimbabwe to points within South Africa through the Zimbabwe/RSA border at (see border post list below): South Africa/Zimbabwe Beit Bridge/Beit Bridge ZIMBABWE-ZAMBIA Tourists and their personal effects from points within Zimbabwe to points within Zambia through the Zimbabwe/Zambia border at (see border post list below); and/or tourists and their personal effects from points within Zambia to points within Zimbabwe through the Zambia/Zimbabwe border at (see border post list below): Zimbabwe/Zambia Victoria Falls/Livingstone Kariba/Kariba Chirundu/Chirundu ZAMBIA-MALAWI Tourists and their personal effects from points within Zambia to points within Malawi through the Zambia/Malawi border at (see border post list below); and/or tourists and their personal effects from points within Malawi to points within Zambia through the Malawi/Zambia border at (see border post list below): Zambia/Malawi Chipata/Mchinji Chitipa;/Nyika Plateau ZIMBABWE-BOTSWANA Tourists and their personal effects from points within Zimbabwe to points within Botswana through the Zimbabwe/Botswana border at (see border post list below); and/or tourists and their personal effects from points within Botswana to points within Zimbabwe through the Botswana/ Zimbabwe border at (see border post below): Zimbabwe/Botswana: Kazungula/Kazungula Road Pandamatenga/Pandamatenga list Plumtree/Ramokawebana SOUTH AFRICA-BOTSWANA Tourists and their personal effects from points within South Africa to points within Botswana through the RSA/Botswana border at (see border post list below); and/or tourists and their personal effects from points within Botswana to points within South Africa through the Botswana/RSA border at (see border post list below): South Africa/Botswana: Boshoek Bray Derdepoort/Sikwane

Gemsbok Groblersbrug/Martin's Drift Kopfontein/Tlokweng Makgobistad McCarthysrust Middelputs Makopong Platjan/Baine's Drift Pontdrift/Mashatu Ramatlabama/Ramatlabama Skilpadshek/Pioneer Gate Stockpoort/Parr's Halt Swartkoppiesfontein/Ramotswa Zanzibar BOTSWANA-ZAMBIA Tourists and their personal effects from points within Botswana to points within Zambia through the Botswana/Zambia border at (see border post list below); and/or tourists and their personal effects from points within Zambia to points within Botswana through the Botswana/Zambia border at (see border post list below): Botswana/Zambia: Kazungula Ferry/Kazungula Ferry BOTSWANA-NAMIBIA Tourists and their personal effects from points within Botswana to points within Namibia through the Botswana/Namibia border at (see border post list below); and/or tourists and their personal effects from points within Namibia to points within Botswana through the Namibia/Botswana border at (see border post list below): Botswana/Namibia: Ngoma Bridge/Ngoma Shakawe/Muhembo Buitepos/Mamuno NAMIBIA-ZAMBIA Tourists and their personal effects from points within Namibia to points within Zambia through the Namibia/Zambia border at (see border post list below); and/or tourists and their personal effects from points within Zambia to points within Namibia through the Zambia/Namibia border at (see border post list below): Namibia/Zambia: Katima Mulilo/Sesheke SOUTH AFRICA-NAMIBIA Tourists and their personal effects from points within South Africa to points within Namibia through the RSA/Namibia border at (see border post list below); and/or tourists and their personal effects from points within Namibia to points within South Africa through the Namibia/RSA border at (see border post list below): South Africa/Namibia Klein Menasse/Rietfontein Nakop/Ariamsvlei Noenieput Onseepkans/Velloorsdrift Vioolsdrift/Noordoewer Mata-Mata (Tourist use only)/Welverdiend Sendelingsdrif (Tourist use only)/Sendelingsdrif SOUTH AFRICA-LESOTHO Tourists and their personal effects from points within South Africa to points within Lesotho through the RSA/Lesotho border at (see border post list below); and/or Tourists and their personal effects from points within Lesotho to points within South Africa through the Lesotho/RSA border at (see border post list below): South Africa/Lesotho: Caledonspoort/Caledonspoort Ficksburg Bridge/Maputsoe Makhaleen Bridge/Makhaleen Bridge Maseru Bridge/Maseru Bridge Monantsa's Pass/Monantsa's Pass Ongeluksnek/Ongeluksnek Peka Bridge/Peka Bridge Qacha's Nek/Qacha's Nek Ramatseliso's Gate/Ramatseliso's Gate Sani Pass Sepapu's Gate/Sepapu's Gate Bushman's Nek/Nkonkoana Tele Bridge/Tele Bridge Van Rooven's Gate/Mafeteng General Conditions: Any tour conducted in terms of this permit and route description must start and/or end within the Republic of South Africa.

O.P. 1044052 (2) TRANSNAT COACHLINES(PTY) LTD I.N. 200101199407 (3) Regions: Republic of South Africa - Tourism (4) PO BOX 176 NEWCASTLE 2940 (5) New Permit (6) 1 x 21 passenger Midi-Bus (7) Tourists and their personal effects from: SOUTH AFRICA-SWAZILAND Tourists and their personal effects from points within South Africa to points within Swaziland through the RSA/Swaziland border at (see list below); and/or tourists from points within Swaziland to points within South Africa through the Swaziland/RSA border at (see border post list below): South Africa/Swaziland: Mananga Border Gate/Mananga Border Gate Jeppe's Reef/Matsamo Josefsdal/Bulembu Oshoek/Ngwenya Waverley/Lunatsi Nerston/Sandlane Houtkop Bothashoop/Gege Onverwacht/Salitie Mahamba/Mahamba Emahlathini/Sicunusa Golela/Lavumisa SWAZILAND - MOZAMBIQUE Tourists and their personal effects from points within Swaziland to points within Mozambique through the Swaziland/Mozambique border at border post (see list below); and/or tourists and their personal effects from points within Mozambique to points within Swaziland through the Mozambique/Swaziland border at (see border post list below): Swaziland/Mozambique: Lomahasha/Namaacha Mhlumeni/Goba Fronteira MOZAMBIQUE-MALAWI Tourists and their personal effects from points within Mozambique to points within Malawi through the Mozambique/Malawi border at (see border post list below); and/or tourists and their personal effects from points within Malawi to points within Mozambique through the Malawi/Mozambique border at (see border post list below); Mozambique/Malawi: Ulongwe/Dedza Zobue/Mwanza Milange/Mulanje Mandimba/Chiponde MOZAMBIQUE-ZIMBABWE Tourists and their personal effects from points within Mozambique to points within Zimbabwe through the Mozambique/Zimbabwe border at (see border post list below); and/or tourists and their personal effects from points within Zimbabwe to points within Mozambique through the Mozambique/Zimbabwe border at (see border post list below): Mozambique/Zimbabwe Chicualacuala/Sango Espungabera/Mount Selinda Machipanda/Forbes-Mutare Rotanda/Cashel Cochemane/Nyamapanda Mukumbura/Mukumbura Zomba/Kanyemba SOUTH AFRICA-MOZAMBIQUE Tourists and their personal effects from points within South Africa to points within Mozambique through the RSA/Mozambique border at (see border post list below); and/or tourists and their personal effects from points within Mozambique to points within South Africa through the Mozambique/RSA border at (see border post list below): South Africa/Mozambique Lebombo /Ressano Garcia Kosi Bay (Tourist use only) Giriyondo (Tourist use only) Pafuri (Tourist use only) SOUTH AFRICA-ZIMBABWE Tourists and their personal effects from points within South Africa to points within Zimbabwe through the RSA/Zimbabwe border at (see border post list below); and/or tourists and their personal effects from points within Zimbabwe to points within South Africa through the Zimbabwe/RSA border at (see border post list below): South Africa/Zimbabwe Beit Bridge/Beit Bridge ZIMBABWE-ZAMBIA Tourists and their personal effects from points within Zimbabwe to points within Zambia through the Zimbabwe/Zambia border at (see border post list below); and/or tourists and their personal effects from points within Zambia to points within Zimbabwe through the Zambia/Zimbabwe border at (see border post list below): Zimbabwe/Zambia Victoria Falls/Livingstone Kariba/Kariba Chirundu/Chirundu ZAMBIA-MALAWI Tourists and their personal effects from points within Zambia to points within Malawi through the Zambia/Malawi border at (see border post list below); and/or tourists and their personal effects from points within Malawi to points within Zambia through the Malawi/Zambia border at (see border post list below): Zambia/Malawi Chipata/Mchinji Chitipa;/Nyika Plateau ZIMBABWE-BOTSWANA Tourists and their personal effects from points within Zimbabwe to points within Botswana through the Zimbabwe/Botswana border at (see border post list below); and/or tourists and their personal effects from points within Botswana to points within Zimbabwe through the Botswana/ Zimbabwe border at (see border Zimbabwe/Botswana: Kazungula/Kazungula Road list below): Pandamatenga/Pandamatenga post Plumtree/Ramokawebana SOUTH AFRICA-BOTSWANA Tourists and their personal effects from points within South Africa to points within Botswana through the RSA/Botswana border at (see border post list below); and/or tourists and their personal effects from points within Botswana to points within South Africa through the Botswana/RSA border at (see border post list below): South Africa/Botswana: Boshoek Bray Derdepoort/Sikwane Gemsbok Groblersbrug/Martin's Drift Kopfontein/Tlokweng Makgobistad McCarthysrust Middelputs Makopong Platjan/Baine's Drift Pontdrift/Mashatu Ramatlabama/Ramatlabama Skilpadshek/Pioneer Gate Stockpoort/Parr's Halt Swartkoppiesfontein/Ramotswa Zanzibar BOTSWANA-ZAMBIA Tourists and their personal effects from points within Botswana to points within Zambia through the Botswana/Zambia border at (see border post list below); and/or tourists and their personal effects from points within Zambia to points within Botswana through the Botswana/Zambia border at (see border post list below): Botswana/Zambia: Kazungula Ferry/Kazungula Ferry BOTSWANA-NAMIBIA Tourists and their personal effects from points within Botswana to points within Namibia through the Botswana/Namibia border at (see border post list below); and/or tourists and their personal effects from points within Namibia to points within Botswana through the Namibia/Botswana border at (see border post list below): Botswana/Namibia: Ngoma Bridge/Ngoma Shakawe/Muhembo Buitepos/Mamuno NAMIBIA-ZAMBIA Tourists and their personal effects from points within Namibia to points within Zambia through the Namibia/Zambia border at (see border post list below); and/or tourists and their personal effects from points within Zambia to points within Namibia through the Zambia/Namibia border at (see border post list below): Namibia/Zambia: Katima Mulilo/Sesheke SOUTH AFRICA-NAMIBIA Tourists and their personal effects from points within South Africa to points within Namibia through the RSA/Namibia border at (see border post list below); and/or tourists and their personal effects from points within Namibia to points within South Africa through the Namibia/RSA border at (see border post list below): South Africa/Namibia Klein Menasse/Rietfontein Nakop/Ariamsvlei Noenieput Onseepkans/Velloorsdrift Vioolsdrift/Noordoewer Mata-Mata (Tourist use only)/Welverdiend Sendelingsdrif (Tourist use only)/Sendelingsdrif SOUTH AFRICA-LESOTHO Tourists and their personal effects from points within South Africa to points within Lesotho through the RSA/Lesotho border at (see border post list below); and/or Tourists and their personal effects from points within Lesotho to points within South Africa through the Lesotho/RSA border at (see border post list below): South Africa/Lesotho: Caledonspoort/Caledonspoort Ficksburg Bridge/Maputsoe Makhaleen Bridge/Makhaleen Bridge Maseru Bridge/Maseru Bridge Monantsa's Pass/Monantsa's Pass Ongeluksnek/Ongeluksnek Peka Bridge/Peka Bridge Qacha's Nek/Qacha's Nek Ramatseliso's Gate/Ramatseliso's Gate Sani Pass Sepapu's Gate/Sepapu's Gate Bushman's Nek/Nkonkoana Tele Bridge/Tele Bridge Van Rooyen's Gate/Mafeteng General Conditions: Any tour conducted in terms of this permit and route description must start and/or end within the Republic of South Africa.

O.P. 1044053 (2) TRANSNAT COACHLINES(PTY) LTD I.N. 200101199407 (3) Regions: Republic of South Africa - Tourism (4) PO BOX 176 NEWCASTLE 2940 (5) **New Permit** (6) 1 x 21 passenger Midi-Bus (7) Tourists and their personal effects from: SOUTH AFRICA-SWAZILAND Tourists and their personal effects from points within South Africa to points within Swaziland through the RSA/Swaziland border at (see list below); and/or tourists from points within Swaziland to points within South Africa through the Swaziland/RSA border at (see border post list below): South Africa/Swaziland: Mananga Border Gate/Mananga Border Gate Jeppe's Reef/Matsamo Josefsdal/Bulembu

Oshoek/Ngwenya Waverley/Lunatsi Nerston/Sandlane Houtkop Bothashoop/Gege Onverwacht/Salitje Mahamba/Mahamba Emahlathini/Sicunusa Golela/Lavumisa SWAZILAND - MOZAMBIQUE Tourists and their personal effects from points within Swaziland to points within Mozambigue through the Swaziland/Mozambigue border at border post (see list below); and/or tourists and their personal effects from points within Mozambique to points within Swaziland through the Mozambique/Swaziland border at (see border post list below): Swaziland/Mozambigue: Lomahasha/Namaacha Mhlumeni/Goba Fronteira MOZAMBIQUE-MALAWI Tourists and their personal effects from points within Mozambique to points within Malawi through the Mozambique/Malawi border at (see border post list below); and/or tourists and their personal effects from points within Malawi to points within Mozambique through the Malawi/Mozambique border at (see border post list below); Mozambique/Malawi: Ulongwe/Dedza Zobue/Mwanza Milange/Mulanje Mandimba/Chiponde MOZAMBIQUE-ZIMBABWE Tourists and their personal effects from points within Mozambigue to points within Zimbabwe through the Mozambigue/Zimbabwe border at (see border post list below); and/or tourists and their personal effects from points within Zimbabwe to points within Mozambique through the Mozambique/Zimbabwe border at (see border post list below): Mozambique/Zimbabwe Chicualacuala/Sango Espungabera/Mount Selinda Machipanda/Forbes-Mutare Rotanda/Cashel Cochemane/Nyamapanda Mukumbura/Mukumbura Zomba/Kanyemba SOUTH AFRICA-MOZAMBIQUE Tourists and their personal effects from points within South Africa to points within Mozambique through the RSA/Mozambique border at (see border post list below); and/or tourists and their personal effects from points within Mozambique to points within South Africa through the Mozambique/RSA border at (see border post list below): South Africa/Mozambique Lebombo /Ressano Garcia Kosi Bay (Tourist use only) Giriyondo (Tourist use only) Pafuri (Tourist use only) SOUTH AFRICA-ZIMBABWE Tourists and their personal effects from points within South Africa to points within Zimbabwe through the RSA/Zimbabwe border at (see border post list below); and/or tourists and their personal effects from points within Zimbabwe to points within South Africa through the Zimbabwe/RSA border at (see border post list below): South Africa/Zimbabwe Beit Bridge/Beit Bridge ZIMBABWE-ZAMBIA Tourists and their personal effects from points within Zimbabwe to points within Zambia through the Zimbabwe/Zambia border at (see border post list below); and/or tourists and their personal effects from points within Zambia to points within Zimbabwe through the Zambia/Zimbabwe border at (see border post list below): Zimbabwe/Zambia Victoria Falls/Livingstone Kariba/Kariba Chirundu/Chirundu ZAMBIA-MALAWI Tourists and their personal effects from points within Zambia to points within Malawi through the Zambia/Malawi border at (see border post list below); and/or tourists and their personal effects from points within Malawi to points within Zambia through the Malawi/Zambia border at (see border post list below): Zambia/Malawi Chipata/Mchinji Chitipa;/Nyika Plateau ZIMBABWE-BOTSWANA Tourists and their personal effects from points within Zimbabwe to points within Botswana through the Zimbabwe/Botswana border at (see border post list below); and/or tourists and their personal effects from points within Botswana to points within Zimbabwe through the Botswana/ Zimbabwe border at (see border post below): Zimbabwe/Botswana: Kazungula/Kazungula Road Pandamatenga/Pandamatenga list Plumtree/Ramokawebana SOUTH AFRICA-BOTSWANA Tourists and their personal effects from points within South Africa to points within Botswana through the RSA/Botswana border at (see border post list below); and/or tourists and their personal effects from points within Botswana to points within South Africa through the Botswana/RSA border at (see border post list below): South Africa/Botswana: Boshoek Bray Derdepoort/Sikwane Gemsbok Groblersbrug/Martin's Drift Kopfontein/Tlokweng Makgobistad McCarthysrust Middelputs Makopong Platjan/Baine's Drift Pontdrift/Mashatu Ramatlabama/Ramatlabama Skilpadshek/Pioneer Gate Stockpoort/Parr's Halt Swartkoppiesfontein/Ramotswa Zanzibar BOTSWANA-ZAMBIA Tourists and their personal effects from points within Botswana to points within Zambia through the Botswana/Zambia border at (see border post list below); and/or tourists and their personal effects from points within Zambia to points within Botswana through the Botswana/Zambia border at (see border post list below): Botswana/Zambia: Kazungula Ferry/Kazungula Ferry BOTSWANA-NAMIBIA Tourists and their personal effects from points within Botswana to points within Namibia through the Botswana/Namibia border at (see border post list below); and/or tourists and their personal effects from points within Namibia to points within Botswana through the Namibia/Botswana border at (see border post list below): Botswana/Namibia: Ngoma Bridge/Ngoma Shakawe/Muhembo Buitepos/Mamuno NAMIBIA-ZAMBIA Tourists and their personal effects from points within Namibia to points within Zambia through the Namibia/Zambia border at (see border post list below); and/or tourists and their personal effects from points within Zambia to points within Namibia through the Zambia/Namibia border at (see border post list below): Namibia/Zambia: Katima Mulilo/Sesheke SOUTH AFRICA-NAMIBIA Tourists and their personal effects from points within South Africa to points within Namibia through the RSA/Namibia border at (see border post list below); and/or tourists and their

personal effects from points within Namibia to points within South Africa through the Namibia/RSA border at (see border post list below): South Africa/Namibia Klein Menasse/Rietfontein Nakop/Ariamsvlei Noenieput Onseepkans/Velloorsdrift Vioolsdrift/Noordoewer Mata-Mata (Tourist use only)/Welverdiend Sendelingsdrif (Tourist use only)/Sendelingsdrif SOUTH AFRICA-LESOTHO Tourists and their personal effects from points within South Africa to points within Lesotho through the RSA/Lesotho border at (see border post list below); and/or Tourists and their personal effects from points within Lesotho to points within South Africa through the Lesotho/RSA border at (see border post list below): South Africa/Lesotho: Caledonspoort/Caledonspoort Ficksburg Bridge/Maputsoe Makhaleen Bridge/Makhaleen Bridge Maseru Bridge/Maseru Bridge Monantsa's Pass/Monantsa's Pass Ongeluksnek/Ongeluksnek Peka Bridge/Peka Bridge Qacha's Nek/Qacha's Nek Ramatseliso's Gate/Ramatseliso's Gate Sani Pass Sepapu's Gate/Sepapu's Gate Bushman's Nek/Nkonkoana Tele Bridge/Tele Bridge Van Rooyen's Gate/Mafeteng General Conditions: Any tour conducted in terms of this permit and route description must start and/or end within the Republic of South Africa.

O.P. 1044054 (2) TRANSNAT COACHLINES(PTY) LTD I.N. 200101199407 (3) Regions: Republic of South Africa - Tourism (4) PO BOX 176 NEWCASTLE 2940 (5) New Permit (6) 1 x 55 passenger Bus (Single Deck) (7) Tourists and their personal effects from: SOUTH AFRICA-SWAZILAND Tourists and their personal effects from points within South Africa to points within Swaziland through the RSA/Swaziland border at (see list below); and/or tourists from points within Swaziland to points within South Africa through the Swaziland/RSA border at (see border post list below): South Africa/Swaziland: Mananga Border Gate/Mananga Border Gate Jeppe's Reef/Matsamo Josefsdal/Bulembu Oshoek/Ngwenya Waverley/Lunatsi Nerston/Sandlane Houtkop Bothashoop/Gege Onverwacht/Salitje Mahamba //Mahamba Emahlathini/Sicunusa Golela/Lavumisa SWAZILAND - MOZAMBIQUE Tourists and their personal effects from points within Swaziland to points within Mozambigue through the Swaziland/Mozambique border at border post (see list below); and/or tourists and their personal effects from points within Mozambique to points within Swaziland through the Mozambique/Swaziland border at (see border post list below): Swaziland/Mozambique: Lomahasha/Namaacha Mhlumeni/Goba Fronteira MOZAMBIQUE-MALAWI Tourists and their personal effects from points within Mozambigue to points within Malawi through the Mozambigue/Malawi border at (see border post list below); and/or tourists and their personal effects from points within Malawi to points within Mozambigue through the Malawi/Mozambigue border at (see border post list below); Mozambigue/Malawi: Ulongwe/Dedza Zobue/Mwanza Milange/Mulanje Mandimba/Chiponde MOZAMBIQUE-ZIMBABWE Tourists and their personal effects from points within Mozambigue to points within Zimbabwe through the Mozambigue/Zimbabwe border at (see border post list below); and/or tourists and their personal effects from points within Zimbabwe to points within Mozambigue through the Mozambigue/Zimbabwe border at (see border post list below): Mozambique/Zimbabwe Chicualacuala/Sango Espungabera/Mount Selinda Machipanda/Forbes-Mutare Rotanda/Cashel Cochemane/Nyamapanda Mukumbura/Mukumbura Zomba/Kanyemba SOUTH AFRICA-MOZAMBIQUE Tourists and their personal effects from points within South Africa to points within Mozambique through the RSA/Mozambique border at (see border post list below); and/or tourists and their personal effects from points within Mozambique to points within South Africa through the Mozambique/RSA border at (see border post list below): South Africa/Mozambigue Lebombo /Ressano Garcia Kosi Bay (Tourist use only) Giriyondo (Tourist use only) Pafuri (Tourist use only) SOUTH AFRICA-ZIMBABWE Tourists and their personal effects from points within South Africa to points within Zimbabwe through the RSA/Zimbabwe border at (see border post list below); and/or tourists and their personal effects from points within Zimbabwe to points within South Africa through the Zimbabwe/RSA border at (see border post list below): South Africa/Zimbabwe Beit Bridge/Beit Bridge ZIMBABWE-ZAMBIA Tourists and their personal effects from points within Zimbabwe to points within Zambia through the Zimbabwe/Zambia border at (see border post list below); and/or tourists and their personal effects from points within Zambia to points within Zimbabwe through the Zambia/Zimbabwe border at (see border post list below): Zimbabwe/Zambia Victoria Falls/Livingstone Kariba/Kariba Chirundu/Chirundu ZAMBIA-MALAWI Tourists and their personal effects from points within Zambia to points within Malawi through the Zambia/Malawi border at (see border post list below); and/or tourists and their personal effects from points within Malawi to points within Zambia through the Malawi/Zambia border at (see border post list below): Zambia/Malawi Chipata/Mchinji Chitipa;/Nyika Plateau ZIMBABWE-BOTSWANA Tourists and their personal effects from points within Zimbabwe to points within Botswana through the Zimbabwe/Botswana border at (see border post list below); and/or tourists and their personal effects from points within Botswana to points within Zimbabwe through the Botswana/ Zimbabwe border at (see border below): Zimbabwe/Botswana: Kazungula/Kazungula Road post list Pandamatenga/Pandamatenga

Plumtree/Ramokawebana SOUTH AFRICA-BOTSWANA Tourists and their personal effects from points within South Africa to points within Botswana through the RSA/Botswana border at (see border post list below); and/or tourists and their personal effects from points within Botswana to points within South Africa through the Botswana/RSA border at (see border post list below): South Africa/Botswana: Boshoek Bray Derdepoort/Sikwane Gemsbok Groblersbrug/Martin's Drift Kopfontein/Tlokweng Makgobistad McCarthysrust Middelputs Makopong Platjan/Baine's Drift Pontdrift/Mashatu Ramatlabama/Ramatlabama Skilpadshek/Pioneer Gate Stockpoort/Parr's Halt Swartkoppiesfontein/Ramotswa Zanzibar BOTSWANA-ZAMBIA Tourists and their personal effects from points within Botswana to points within Zambia through the Botswana/Zambia border at (see border post list below); and/or tourists and their personal effects from points within Zambia to points within Botswana through the Botswana/Zambia border at (see border post list below): Botswana/Zambia: Kazungula Ferry/Kazungula Ferry BOTSWANA-NAMIBIA Tourists and their personal effects from points within Botswana to points within Namibia through the Botswana/Namibia border at (see border post list below); and/or tourists and their personal effects from points within Namibia to points within Botswana through the Namibia/Botswana border at (see border post list below): Botswana/Namibia: Ngoma Bridge/Ngoma Shakawe/Muhembo Buitepos/Mamuno NAMIBIA-ZAMBIA Tourists and their personal effects from points within Namibia to points within Zambia through the Namibia/Zambia border at (see border post list below); and/or tourists and their personal effects from points within Zambia to points within Namibia through the Zambia/Namibia border at (see border post list below): Namibia/Zambia: Katima Mulilo/Sesheke SOUTH AFRICA-NAMIBIA Tourists and their personal effects from points within South Africa to points within Namibia through the RSA/Namibia border at (see border post list below); and/or tourists and their personal effects from points within Namibia to points within South Africa through the Namibia/RSA border at (see border post list below): South Africa/Namibia Klein Menasse/Rietfontein Nakop/Ariamsvlei Noenieput Onseepkans/Velloorsdrift Vioolsdrift/Noordoewer Mata-Mata (Tourist use only)/Welverdiend Sendelingsdrif (Tourist use only)/Sendelingsdrif SOUTH AFRICA-LESOTHO Tourists and their personal effects from points within South Africa to points within Lesotho through the RSA/Lesotho border at (see border post list below); and/or Tourists and their personal effects from points within Lesotho to points within South Africa through the Lesotho/RSA border at (see border post list below): South Africa/Lesotho: Caledonspoort/Caledonspoort Ficksburg Bridge/Maputsoe Makhaleen Bridge/Makhaleen Bridge Maseru Bridge/Maseru Bridge Monantsa's Pass/Monantsa's Pass Ongeluksnek/Ongeluksnek Peka Bridge/Peka Bridge Qacha's Nek/Qacha's Nek Ramatseliso's Gate/Ramatseliso's Gate Sani Pass Sepapu's Gate/Sepapu's Gate Bushman's Nek/Nkonkoana Tele Bridge/Tele Bridge Van Rooven's Gate/Mafeteng General Conditions: Any tour conducted in terms of this permit and route description must start and/or end within the Republic of South Africa.

O.P. 1044055 (2) TRANSNAT COACHLINES(PTY) LTD I.N. 200101199407 (3) Regions: Republic of South Africa - Tourism (4) PO BOX 176 NEWCASTLE 2940 (5) New Permit (6) 1 x 54 passenger Bus (Single Deck) (7) Tourists and their personal effects from: SOUTH AFRICA-SWAZILAND Tourists and their personal effects from points within South Africa to points within Swaziland through the RSA/Swaziland border at (see list below); and/or tourists from points within Swaziland to points within South Africa through the Swaziland/RSA border at (see border post list below): South Africa/Swaziland: Mananga Border Gate/Mananga Border Gate Jeppe's Reef/Matsamo Josefsdal/Bulembu Oshoek/Ngwenya Waverley/Lunatsi Nerston/Sandlane Houtkop Bothashoop/Gege Onverwacht/Salitie Mahamba /Mahamba Emahlathini/Sicunusa Golela/Lavumisa SWAZILAND - MOZAMBIQUE Tourists and their personal effects from points within Swaziland to points within Mozambique through the Swaziland/Mozambique border at border post (see list below); and/or tourists and their personal effects from points within Mozambique to points within Swaziland through the Mozambique/Swaziland border at (see border post list below): Swaziland/Mozambique: Lomahasha/Namaacha Mhlumeni/Goba Fronteira MOZAMBIQUE-MALAWI Tourists and their personal effects from points within Mozambique to points within Malawi through the Mozambigue/Malawi border at (see border post list below); and/or tourists and their personal effects from points within Malawi to points within Mozambique through the Malawi/Mozambique border at (see border post list below); Mozambigue/Malawi: Ulongwe/Dedza Zobue/Mwanza Milange/Mulanje Mandimba/Chiponde MOZAMBIQUE-ZIMBABWE Tourists and their personal effects from points within Mozambigue to points within Zimbabwe through the Mozambigue/Zimbabwe border at (see border post list below); and/or tourists and their personal effects from points within Zimbabwe to points within Mozambigue through the Mozambigue/Zimbabwe border at (see border post list below): Mozambigue/Zimbabwe Chicualacuala/Sango Espungabera/Mount Selinda Machipanda/Forbes-Mutare Rotanda/Cashel Cochemane/Nyamapanda Mukumbura/Mukumbura Zomba/Kanyemba SOUTH AFRICA-

MOZAMBIQUE Tourists and their personal effects from points within South Africa to points within Mozambique through the RSA/Mozambigue border at (see border post list below); and/or tourists and their personal effects from points within Mozambique to points within South Africa through the Mozambique/RSA border at (see border post list below): South Africa/Mozambigue Lebombo /Ressano Garcia Kosi Bay (Tourist use only) Giriyondo (Tourist use only) Pafuri (Tourist use only) SOUTH AFRICA-ZIMBABWE Tourists and their personal effects from points within South Africa to points within Zimbabwe through the RSA/Zimbabwe border at (see border post list below); and/or tourists and their personal effects from points within Zimbabwe to points within South Africa through the Zimbabwe/RSA border at (see border post list below): South Africa/Zimbabwe Beit Bridge/Beit Bridge ZIMBABWE-ZAMBIA Tourists and their personal effects from points within Zimbabwe to points within Zambia through the Zimbabwe/Zambia border at (see border post list below); and/or tourists and their personal effects from points within Zambia to points within Zimbabwe through the Zambia/Zimbabwe border at (see border post list below): Zimbabwe/Zambia Victoria Falls/Livingstone Kariba/Kariba Chirundu/Chirundu ZAMBIA-MALAWI Tourists and their personal effects from points within Zambia to points within Malawi through the Zambia/Malawi border at (see border post list below); and/or tourists and their personal effects from points within Malawi to points within Zambia through the Malawi/Zambia border at (see border post list below): Zambia/Malawi Chipata/Mchinji Chitipa;/Nyika Plateau ZIMBABWE-BOTSWANA Tourists and their personal effects from points within Zimbabwe to points within Botswana through the Zimbabwe/Botswana border at (see border post list below); and/or tourists and their personal effects from points within Botswana to points within Zimbabwe through the Botswana/ Zimbabwe border at (see border post list below): Zimbabwe/Botswana: Kazungula/Kazungula Road Pandamatenga/Pandamatenga Plumtree/Ramokawebana SOUTH AFRICA-BOTSWANA Tourists and their personal effects from points within South Africa to points within Botswana through the RSA/Botswana border at (see border post list below); and/or tourists and their personal effects from points within Botswana to points within South Africa through the Botswana/RSA border at (see border post list below): South Africa/Botswana: Boshoek Bray Derdepoort/Sikwane Gemsbok Groblersbrug/Martin's Drift Kopfontein/Tlokweng Makgobistad McCarthysrust Middelputs Makopong Platjan/Baine's Drift Pontdrift/Mashatu Ramatlabama/Ramatlabama Skilpadshek/Pioneer Gate Stockpoort/Parr's Halt Swartkoppiesfontein/Ramotswa Zanzibar BOTSWANA-ZAMBIA Tourists and their personal effects from points within Botswana to points within Zambia through the Botswana/Zambia border at (see border post list below); and/or tourists and their personal effects from points within Zambia to points within Botswana through the Botswana/Zambia border at (see border post list below): Botswana/Zambia: Kazungula Ferry/Kazungula Ferry BOTSWANA-NAMIBIA Tourists and their personal effects from points within Botswana to points within Namibia through the Botswana/Namibia border at (see border post list below); and/or tourists and their personal effects from points within Namibia to points within Botswana through the Namibia/Botswana border at (see border post list below): Botswana/Namibia: Ngoma Bridge/Ngoma Shakawe/Muhembo Buitepos/Mamuno NAMIBIA-ZAMBIA Tourists and their personal effects from points within Namibia to points within Zambia through the Namibia/Zambia border at (see border post list below); and/or tourists and their personal effects from points within Zambia to points within Namibia through the Zambia/Namibia border at (see border post list below): Namibia/Zambia: Katima Mulilo/Sesheke SOUTH AFRICA-NAMIBIA Tourists and their personal effects from points within South Africa to points within Namibia through the RSA/Namibia border at (see border post list below); and/or tourists and their personal effects from points within Namibia to points within South Africa through the Namibia/RSA border at (see border post list below): South Africa/Namibia Klein Menasse/Rietfontein Nakop/Ariamsvlei Noenieput Onseepkans/Velloorsdrift Vioolsdrift/Noordoewer Mata-Mata (Tourist use only)/Welverdiend Sendelingsdrif (Tourist use only)/Sendelingsdrif SOUTH AFRICA-LESOTHO Tourists and their personal effects from points within South Africa to points within Lesotho through the RSA/Lesotho border at (see border post list below); and/or Tourists and their personal effects from points within Lesotho to points within South Africa through the Lesotho/RSA border at (see border post list below): South Africa/Lesotho: Caledonspoort/Caledonspoort Ficksburg Bridge/Maputsoe Makhaleen Bridge/Makhaleen Bridge Maseru Bridge/Maseru Bridge Monantsa's Pass/Monantsa's Pass Ongeluksnek/Ongeluksnek Peka Bridge/Peka Bridge Qacha's Nek/Qacha's Nek Ramatseliso's Gate/Ramatseliso's Gate Sani Pass Sepapu's Gate/Sepapu's Gate Bushman's Nek/Nkonkoana Tele Bridge/Tele Bridge Van Rooyen's Gate/Mafeteng General Conditions: Any tour conducted in terms of this permit and route description must start and/or end within the Republic of South Africa.

O.P. 1044191 (2) NKOMO CK I.N. 5506065350184 (3) Regions: Republic of South Africa/Zimbabwe (4) 31 SCULLY STREET ROSEVELT PARK 2001 (5) **New Permit** (6) 1 x 16 passenger Micro bus (7) Members of funeral

and their personal effects from Flair Funeral Parlour, Hillbrow, Johannesburg, through the RSA/Zimbabwe border at Beit Bridge border post, to place of burial in Zimbabwe and return via the same route in reverse

APPLICATIONS CONCERNING OPERATING LICENCES

Particulars in respect of applications concerning operating licences and permits (as submitted to the respective Provincial Regulatory Entities/Operating Licensing Boards or the National Public Transport Regulator) indicating, firstly, the reference number, and then—

- (a) the name of the applicant;
- (b) the place where the applicant conducts his/her/its business or wishes to conduct such business, as well as his/her/its postal address;
- (c) the nature of the application, that is whether it is an application for-
 - (i) the granting of an operating licence;
 - (ii) the granting of additional authority;
 - (iii) the amendment of a route;
 - (iv) the amendment of a time-table;
 - (v) the amendment of tariffs;
 - (vi) the transfer of an operating licence or permit;
 - (vii) the change of the name of the undertaking concerned;
 - (viii) an additional vehicle with existing authorisation; or,
 - (ix) the conversion of a permit to an operating licence (conversion from radius/area based permit to route specific operating licence in case of a minibus taxi-type or scheduled service);

as well as, in the case of an application contemplated in (ii) to (ix)-

- (x) the number of the operating licence or permit concerned.
- (d) the number and type of the vehicle or vehicles, including the passenger carrying capacity of the vehicle or vehicles involved in the application;
- (e) the nature of the public transport or proposed public transport; and
- (f) the points between or the route or routes along or the area or areas within which the public transport is conducted or the proposed public transport is to be conducted,

where any of (a) to (f) above are applicable, are published below in terms of section 59 of the National Land Transport Act, 2009 (Act No. 5 of 2009).

In terms of regulation 17 (4) of the National Land Transport Regulations, 2009, written representations supporting or opposing these applications must be lodged by hand with, or sent by registered post, electronic mail (e-mail) or fax to, the Provincial Regulatory Entity/Operating Licensing Board concerned/Public Transport Regulatory Entity, in quadruplicate and lodged by hand with, or sent by registered post, e-mail or fax to, the applicant at his/her/its advertised address [see (b) above], in single copy, within 21 (twenty-one) days from the date of this publication.

AANSOEKE AANGAANDE BEDRYFSLISENSIES

Besonderhede ten opsigte van aansoeke om bedryfslisensies en permitte (soos by die onderskeie Provinsiale Reguleringsentiteite/Bedryfslisensierade of die Nasionale Openbare Vervoerreguleerder), met aanduiding van, eerstens die verwysingsnommer, en dan-

- (a) die naam van die aansoeker;
- (b) die plek waar die aansoeker sy/haar besigheid dryf of wil dryf, asook sy/haar posadres;
- (c) die aard van die aansoek, dit wil sê of dit 'n aansoek is om-
 - (i) die toestaan van 'n bedryfslisensie;
 - (ii) die toestaan van bykomende magtiging;
 - (iii) die wysiging van 'n roete;
 - (iv) die wysiging van 'n tydtafel;
 - (v) die wysiging van tariewe;
 - (vi) die oordrag van 'n bedryfslisensie of permit;
 - (vii) die verandering van die naam van die betrokke onderneming;
 - (viii) 'n bykomende voertuig met bestaande magtiging; of
 - (ix) die omskakeling van 'n permit in 'n bedryfslisensie (omskakeling van radius/gebiedgebaseerde permit na roetespesifieke bedryfslisensie in die geval van 'n minibus taxitipe of geskeduleerde diens);

asook in die geval van 'n aansoek in (ii) tot (ix) bedoel-

- (x) die nommer van die betrokke bedryfslisensie of permit;
- (d) die getal en tipe voertuig of voertuie, met inbegrip van die passasierdravermoë van die voertuig of voertuie wat by die aansoek betrokke is;
- (e) die aard van die openbare vervoer of voorgenome openbare vervoer; en,
- (f) die punte waartussen, die roete of roetes waaroor, of die gebied of geiede waarbinne die openbare vervoer of voorgestelde openbare vervoer onderneem word of staan te word,

waar enige van (a) tot (f) hierbo van toepassing is, word ingevolge artikel 59 van die Wet op Nasionale Landvervoer, 2009 (Wet No. 5 van 2009), hieronder gepubliseer.

Ingevolge regulasie 17 (4) van die Nasionale Landvervoerregulasies, 2009, moet skriftelike vertoë ter ondersteuning of bestryding van hierdie aansoeke, binne 21 (een-en-twintig) dae vanaf die datum van hierdie publikasie, in viervoud, óf per hand ingedien word by, óf per geregistreerde pos gestuur word aan, die betrokke Provinsiale Reguleringsentiteit/Bedryfslisensieraad of die Nasionale Openbare Vervoerreguleerder en in enkelvoud óf per hand ingedien word óf per geregistreerde pos gestuur word aan die aansoeker by sy gepubliseerde adres [kyk (b) hierbo].

GOODWOOD

Address to which representations must be submitted: The Secretary, Local Road Transportation Board, Private Bag X8, Goodwood, 7460, and the respective applicant.

Adres waarheen vertoë gerig moet word: Die Sekretaris, Plaaslike Padvervoerraad, Privaat Sak X8, Goodwood, 7460, en die betrokke applikant.

Full particulars in respect of each application are open to inspection at the Local Road Transportation Board's Office, 5 Magnolia, Valencia Park, 1201.

Volle besonderhede ten opsigte van elke aansoek lê ter insae by die Plaaslike Padvervoerraad se Kantoor, Magnolia 5, Valencia Park, 1201.

FROM/VAN: 2019/08/23	TO/TOT: 2019/08/23
FROM/VAN: 2019/08/23	TO/TOT: 2019/08/23

OP.8426933. (2) FRANSMAN EDWARD GEORGE EG EG ID NO 5610215051088. (3) DISTRIK: VREDENDAL. POSADRES: POSBUS 587, VREDENDAL, 8160. (4) REPL& INCR OF PASS(16-22). (5) 1 X 23 PASSASIERS. (6) DIE VERVOER VAN ANDER. (7) MAGTIGING: CHARTER SERVICE

LWC74605712/1

FROM PICK UP POINTS WITHIN MATZIKAMA DISTRICT TO POINTS WITHIN THE WESTERN CAPE AND RETURN.

OP.8428230. (2) TSHOLODI ZAMILE PETRUS ZP ID NO 6212015745081. (3) DISTRICT: CALEDON. POSTAL ADDRESS: P.O BOX 1230, GRABOUW, 7160. (4) ADDITIONAL AUTHORITY, PERMIT NO. 511595/12 FROM TSHOLODI ZAMILE PETRUS ZP (14 X PASSENGERS, DISTRICT: CALEDON). (5) 1 X 14 PASSENGERS. (6) THE CONVEYANCE OF TAXI PASSENGERS. (7) AUTHORITY:

Permit No. 511595/12 ADDITIONAL AUTHORITY

MINIBUS TAXI SERVICE

T52 GRABOUW - ELLIOTDALE

GRABOUW TO VILLIERSDORP LEFT INTO R321 ALONG R321 THROUGH VILLIERSDORP ALONG R43 RIGHT INTO N1, R61 LAINGSBURG, BEAUFORT WEST, GRAAF REINET, PEARSTON, SOMERSET EAST, BEDFORT, ADELAIDE, FORT BEAUFORT, ALICE, QONCE, QUMRHA, BUTTERWORTH, IDUTYWA, UMTATA, MQAUNDULI, ELLIOTDALE AND RETURN VIA THE SAME ROUTE. 850 GRABOUW - MATATIELE

FROM TAXI RANK IN GRABOUW, INTO MAIN ROAD, LEFT INTO R321, ALONG R321 THROUGH VILLIERSDORP, ALONG R43, RIGHT INTO N1, ALONG N1 TO BEAUFORT WEST, RIGHT INTO R61 THROUGH GRAAFF REINETTE, ALONG N9 TO MIDDLEBURG, ALONG R56 THROUGH STEYNSBURG, MOLTENO, DORDRECHT, INDWE, ELLIOT, UGIE, MACLEAR, MOUNT FLETCHER TO MATATIELE AND RETURN ALONG THE SAME ROUTE. OP.8428231. (2) TSHOLODI ZAMILE PETRUS ZP ID NO 6212015745081. (3) DISTRICT: CALEDON. POSTAL ADDRESS: P.O BOX 1230, GRABOUW, 7160. (4) ADDITIONAL AUTHORITY, PERMIT NO. 1814244/4 FROM TSHOLODI ZAMILE PETRUS ZP (15 X PASSENGERS, DISTRICT: CALEDON). (5) 1 X 15 PASSENGERS. (6) THE CONVEYANCE OF TAXI PASSENGERS. (7) AUTHORITY: Permit No. 1814244/4

ADDITIONAL AUTHORITY -----

MINIBUS TAXI-TYPE SERVICE

T52 GRABOUW - ELLIOTDALE

GRABOUW TO VILLIERSDORP LEFT INTO R321 ALONG R321 THROUGH VILLIERSDORP ALONG R43 RIGHT INTO N1, R61 LAINGSBURG, BEAUFORT WEST, GRAAF REINET, PEARSTON, SOMERSET EAST, BEDFORT, ADELAIDE, FORT BEAUFORT, ALICE, QONCE, QUMRHA, BUTTERWORTH, IDUTYWA, UMTATA, MQAUNDULI, ELLIOTDALE AND RETURN VIA THE SAME ROUTE.

850 GRABOUW - MATATIELE

FROM TAXI RANK IN GRABOUW, INTO MAIN ROAD, LEFT INTO R321, ALONG R321 THROUGH VILLIERSDORP, ALONG R43, RIGHT INTO N1, ALONG N1 TO BEAUFORT WEST, RIGHT INTO R61 THROUGH GRAAFF REINETTE, ALONG N9 TO MIDDLEBURG, ALONG R56 THROUGH STEYNSBURG, MOLTENO, DORDRECHT, INDWE, ELLIOT, UGIE, MACLEAR, MOUNT FLETCHER TO MATATIELE AND RETURN ALONG THE SAME ROUTE. OP.8428232. (2) TSHOLODI ZAMILE PETRUS ZP ID NO 6212015745081. (3) DISTRICT: CALEDON. POSTAL ADDRESS: P.O BOX 1230, GRABOUW, 7160. (4) ADDITIONAL AUTHORITY, PERMIT NO. 515772/12 FROM TSHOLODI ZAMILE PETRUS ZP (15 X PASSENGERS, DISTRICT: CALEDON). (5) 1 X 15 PASSENGERS. (6)

THE CONVEYANCE OF TAXI PASSENGERS. (7) AUTHORITY:

Permit No. 515772/12 ADDITIONAL AUTHORITY

METERED TAXI-TYPE SERVICE

T52 GRABOUW - ELLIOTDALE

GRABOUW TO VILLIERSDORP LEFT INTO R321 ALONG R321 THROUGH VILLIERSDORP ALONG R43 RIGHT INTO N1, R61 LAINGSBURG, BEAUFORT WEST, GRAAF REINET, PEARSTON, SOMERSET EAST, BEDFORT, ADELAIDE, FORT BEAUFORT, ALICE, QONCE, QUMRHA, BUTTERWORTH, IDUTYWA, UMTATA, MQAUNDULI, ELLIOTDALE AND RETURN VIA THE SAME ROUTE. 850 GRABOUW - MATATIELE

FROM TAXI RANK IN GRABOUW, INTO MAIN ROAD, LEFT INTO R321, ALONG R321 THROUGH VILLIERSDORP, ALONG R43, RIGHT INTO N1, ALONG N1 TO BEAUFORT WEST, RIGHT INTO R61 THROUGH GRAAFF REINETTE, ALONG N9 TO MIDDLEBURG, ALONG R56 THROUGH STEYNSBURG, MOLTENO, DORDRECHT, INDWE, ELLIOT, UGIE, MACLEAR, MOUNT FLETCHER TO MATATIELE AND RETURN ALONG THE SAME ROUTE. OP.8428233. (2) TSHOLODI ZAMILE PETRUS ZP ID NO 6212015745081. (3) DISTRICT: CALEDON. POSTAL ADDRESS: P.O BOX 1230, GRABOUW, 7160. (4) ADDITIONAL AUTHORITY, PERMIT NO. 516584/12 FROM TSHOLODI ZAMILE PETRUS ZP (13 X PASSENGERS, DISTRICT: CALEDON). (5) 1 X 13 PASSENGERS. (6) THE CONVEYANCE OF TAXI PASSENGERS. (7) AUTHORITY:

Permit No. 516584/12 ADDITIONAL AUTHORITY

MINIBUS TAXI SERVICE

850 GRABOUW - MATATIELE

FROM TAXI RANK IN GRABOUW, INTO MAIN ROAD, LEFT INTO R321, ALONG R321 THROUGH VILLIERSDORP, ALONG R43, RIGHT INTO N1, ALONG N1 TO BEAUFORT WEST, RIGHT INTO R61 THROUGH GRAAFF REINETTE, ALONG N9 TO MIDDLEBURG, ALONG R56 THROUGH STEYNSBURG, MOLTENO, DORDRECHT, INDWE, ELLIOT, UGIE, MACLEAR, MOUNT FLETCHER TO MATATIELE AND RETURN ALONG THE SAME ROUTE. OP.8432919. (2) MTSITSHE NOMLUNGISI N ID NO 5906140945083. (3) DISTRICT: BELLVILLE. POSTAL ADDRESS: 26130 MLONZI STREET, WALLACEDENE, KRAAIFONTEIN, 7570. (4) NEW APPLICATION. (5) 1 X 15 PASSENGERS. (6) THE CONVEYANCE OF OTHER. (7) AUTHORITY: SCHOLAR SERVICES

THE CONVEYANCE OF LEARNERS FROM THEIR PLACE OF RESIDENCES SITUATED IN WALLACEDENE TO THEIR RESPECTIVE SCHOOLS NAMELY KHULANI EDUCARE SCHOOL AND RETURN ALONG THE SAME ROUTE. TIME TABLE

------MORNING: 07H00 - 08H30 AFTERNOON: 15H00 - 16H00 CHARTER SERVICES

FROM HOLDER'S PLACE OF BUSINESS SITUATED AT 26130 MLOZI STREET, WALLACEDENE TO POINTS WITHIN THE REPUBLIC OF SOUTH AFRICA AND RETURN ALONG THE SAME ROUTE. STAFF SERVICES

THE CONVEYANCE OF EMPLOYEES/STAFF FROM THEIR PLACES OF RESIDENCE SITUATED IN KRAAIFONTEIN TO THEIR PLACES OF EMPLOYMENT AT PRECISION PLASTICS IN BRACKENFELL AND RETURN ALONG THE SAME ROUTE. TIME TABLE

MORNING: 05H00 - 06H00

AFTERNOON: 18H00 - 19H30

OP.8433468. (2) JOCHIMS CS ID NO 7405025153085. (3) DISTRIK: PIKETBERG. POSADRES: 15 MEUL STREET, SARON, POSBUS 67, 6812. (4) ADDITIONAL AUTHORITY, PERMIT NO. 1910118/0 VAN JOCHIMS CS (13 X PASSASIERS, DISTRIK: PIKETBERG). (5) 1 X 13 PASSASIERS. (6) DIE VERVOER VAN ANDER. (7) MAGTIGING:

Permit No. 1910118/0 ADDITIONAL AUTHORITY SCHOLAR SERVICE FROM THEIR PLACE OF RESIDENCE IN 15 MEUL STREET SARON TO THEIR SCHOOL NAMELY TO SARON LIBRARY, THEN ON MAIN ROAD TO R44 TO GOUDA LIBRARY THEN AGAIN TO R44 TO MALMESBURY CAMPUS IN LOEDOLFSTREET MALMESBURY AND RETURN ALONG THE SAME ROUTE. TIMETABLE; MORNINGS: 06:45 AFTERNOONS: 16:30 OP.8433607. (2) MUSTAPHA ANWAR A ID NO 7007225106085. (3) DISTRICT: WYNBERG. POSTAL ADDRESS: 20 B CORLI ROAD, SOUTHFIELD, CAPE TOWN, 8001. (4) NEW APPLICATION. (5) 1 X 7 PASSENGERS. (6) THE CONVEYANCE OF OTHER. (7) AUTHORITY: METERED TAXI SERVICE FROM THE HOLDER'S PLACE OF BUSINESS SITUATED AT 20 B CORLIE ROAD. SOUTHFIELD TO PLACES WITHIN ARADIUS OF 35 KILOMETRES AND RETURN ALONG THE SAME ROUTE. TARIFFS START (FLAG FALL): R15.00 RATE - PER KILOMETRE: R13.00 WAITING RATE - PER HOUR: R60.00 OP.8433706. (2) NEVILLE GROOTBOOM ID NO 6906115279087. (3) DISTRICT: GEORGE. POSTAL ADDRESS: 28 BESTER STRAAT, TOUSRATEN, HOEKWIL, 6538. (4) ADDITIONAL AUTHORITY, PERMIT NO. 1886645/1 FROM NEVILLE GROOTBOOM (15 X PASSENGERS, DISTRICT: GEORGE). (5) 1 X 15 PASSENGERS. (6) THE CONVEYANCE OF OTHER. (7) AUTHORITY: Permit No. 1886645/1 ADDITIONAL AUTHORITY STAFF SERVICES CONVEYANCE OF STAFF OR EMPLOYEES FROM THEIR REDIDENCES SITUATED IN HOEKWIL AND GEORGE TO THEIR PLACE OF EMPLOYMENT KWIKSPAR WILDERNESS, AND CARMEL GUEST FARM, GARDEN ROUTE MALL AND RETURN ALONG THE SAME ROUTE. TIME TABLE : MORNING : 06H00 - 08H00 14H00 - 16H00 18H00 - 22H00 SCHOLAR SERVICES FROM THIER PLACE OF RESIDENCE IN HOEKWIL AND GEORGE TO THEIR RESPECTIVE SCHOOLS NAMELY KLEINKRANTZ CHILD CARE AND YOUTH DEVELOPMENT CENTER, VINE CHRISTIAN SCHOOL , GEORGE HIGH, OUTENIQUA HIGH, OUTENIQUA PRIMARY, PW BOTHA COLLEGE, YORK HIGH AND RETURN ALONG THE SAME ROUTE TIME TABLE : MORNING :06H00 - 08H00 :13H00 - 17H00 OP.8433708. (2) NEVILLE GROOTBOOM ID NO 6906115279087. (3) DISTRICT: GEORGE. POSTAL ADDRESS: 28 BESTER STRAAT, TOUSRATEN, HOEKWIL, 6538. (4) ADDITIONAL AUTHORITY, PERMIT NO. 1894720/1 FROM NEVILLE GROOTBOOM (15 X PASSENGERS, DISTRICT: GEORGE). (5) 1 X 15 PASSENGERS. (6) THE CONVEYANCE OF OTHER. (7) AUTHORITY: Permit No. 1894720/1 ADDITIONAL AUTHORITY SCHOLAR SERVICES FROM THIER PLACE OF RESIDENCE IN HOEKWIL AND GEORGE TO THEIR RESPECTIVE SCHOOLS NAMELY KLEINKRANTZ CHILD CARE AND YOUTH DEVELOPMENT CENTER, VINE CHRISTIAN SCHOOL, GEORGE HIGH, OUTENIQUA HIGH, OUTENIQUA PRIMARY, PW BOTHA COLLEGE, YORK HIGH AND RETURN ALONG THE SAME ROUTE

TIME TABLE : MORNING :06H00 - 08H00 AFTERNOON :13H00 - 17H00 STAFF SERVICES CONVEYANCE OF STAFF OR EMPLOYEES FROM THEIR REDIDENCES SITUATED IN HOEKWIL AND GEORGE TO THEIR PLACE OF EMPLOYMENT KWIKSPAR WILDERNESS, AND CARMEL GUEST FARM, GARDEN ROUTE MALL AND RETURN ALONG THE SAME ROUTE. TIME TABLE : MORNINGS :06H00 - 08H00 AFTERNOON :14H00 - 16H00 :18H00 - 22H00 OP.8433709. (2) NEVILLE GROOTBOOM ID NO 6906115279087. (3) DISTRICT: GEORGE. POSTAL ADDRESS: 28 BESTER STRAAT, TOUSRATEN, HOEKWIL, 6538. (4) ADDITIONAL AUTHORITY, PERMIT NO. 1886975/2 FROM NEVILLE GROOTBOOM (15 X PASSENGERS, DISTRICT: GEORGE). (5) 1 X 15 PASSENGERS. (6) THE CONVEYANCE OF OTHER. (7) AUTHORITY: Permit No. 1886975/2 ADDITIONAL AUTHORITY SCHOLAR SERVICES FROM THIER PLACE OF RESIDENCE IN HOEKWIL AND GEORGE TO THEIR RESPECTIVE SCHOOLS NAMELY KLEINKRANTZ CHILD CARE AND YOUTH DEVELOPMENT CENTER, VINE CHRISTIAN SCHOOL ,GEORGE HIGH, OUTENIQUA HIGH, OUTENIQUA PRIMARY, PW BOTHA COLLEGE, YORK HIGH AND RETURN ALONG THE SAME ROUTE. TIME TABLE : MORNING : 06H00 - 08H00 AFTERNOON: 13H00 - 17H00 STAFF SERVICES CONVEYANCE OF STAFF OR EMPLOYEES FROM THEIR REDIDENCES SITUATED IN HOEKWIL AND GEORGE TO THEIR PLACE OF EMPLOYMENT KWIKSPAR WILDERNESS, AND CARMEL GUEST FARM, GARDEN ROUTE MALL AND RETURN ALONG THE SAME ROUTE. TIME TABLE : MORNING :06H00 - 08H00 14H00 - 16H00 18H00 - 22H00 OP.8433714. (2) BOTHA JOSEPH HENRY JH JH ID NO 6611045117080. (3) DISTRICT: EERSTE RIVER. POSTAL ADDRESS: 19 SMARAG STREET, FOREST HEIGHTS, EERSTE RIVIER, 7100. (4) NEW APPLICATION. (5) 1 X 13 PASSENGERS. (6) THE CONVEYANCE OF OTHER. (7) AUTHORITY: CHARTER SERVICE FROM PLACE OF BUSINESS SITUATED AT 19 SMARAG STREET, EERSTE RIVER TO POINTS SITUATED WITHIN THE REPUBLIC OF SOUTH AFRICA AND RETURN. STAFF SERVICE THE CONVEYANCE OF STAFF FROM THEIR PLACES OF RESIDENCES SITUATED IN DELFT, BLACKHEATH, BONTEHEUWEL, EERSTE RIVER, KUILSRIVER, KHAYALITSHA, MFULENI, MANENBERG, MITCHELL'S PLAIN, SAMORA MACHEL, PHILIPPI, LOWER CROSSROADS, WESBANK, ELSIES RIVER, BELLVILLE AND LANGVERWACHT TO THEIR RESPECTIVE WORKPLACES NAMELY GOOSEBUMPS FROZEN FOOD LOGISTICS, TYGERBERG HOSPITAL, PLASLANTIC AND RETURN AS PER TIMETABLE. TIMETABLE MORNING : 05H00 - 07H00 AFTERNOON : 13H00 - 15H00 EVENING : 21H00 - 23H00 OP.8433735. (2) LOUW MANWELL MORTEN MM ID NO 7208145165082. (3) DISTRICT: PIKETBERG. POSTAL ADDRESS: 82 SAND STREET, WITTEWATER, WITTEWATER, 7322. (4) NEW APPLICATION. (5) 1 X 7 PASSENGERS. (6) THE CONVEYANCE OF OTHER. (7) AUTHORITY: CHARTER SERVICE FROM PLACE OF BUSINESS SITUATED AT SAND STR 82 WITTEWATER TO POINTS WITHIN THE REPUBLIC OF SOUTH AFRICA AND RETURN. OP.8433859. (2) MUJAKACHI MORGEN M ID NO FN474499. (3) DISTRICT: CAPE TOWN. POSTAL ADDRESS: 858 NORTHGATE OFFICE PARK, 20 SECTION STREET, CAPE TOWN, 8001. (4) NEW APPLICATION. (5) 1 X 4 PASSENGERS. (6) THE CONVEYANCE OF OTHER. (7) AUTHORITY:

METERED TAXI SERVICES

FROM THE HOLDER'S PLACE OF BUSINESS SITUATED AT 858 NORTHGATE OFFICE PARK, 20 SECTION STREET, NORTHGATE ESTATE, CAPE TOWN TO PLACES WITHIN A RADIUS OF 35 KILOMETRES AND RETURN ALONG THE SAME ROUTE. TARIFFS

START (FLAG FALL): R15.00 RATE - PER KILOMETRE: R13.00 WAITING RATE - PER HOUR: R60.00 OP.8433926. (2) TASANA SIMPHIWE S ID NO 7312256580087. (3) DISTRICT: WYNBERG. POSTAL ADDRESS: 433 MONWABISI STREET, NEW CROSS ROADS, NYANGA EAST, 7755 C/O XOLISWA LAMANI NO 53 GREAT DUTCH STR, NYANGA, 7755. (4) ADDITIONAL AUTHORITY, PERMIT NO. 1846496/1 FROM TASANA SIMPHIWE S (15 X PASSENGERS, DISTRICT: WYNBERG). (5) 1 X 15 PASSENGERS. (6) THE CONVEYANCE OF TAXI PASSENGERS. (7) AUTHORITY:

Permit No. 1846496/1

ADDITIONAL AUTHORITY

MINIBUS TAXI TYPE SERVICE

T28 NYANGA - LUSIKISIKI

FROM THE TAXI RANK IN NYANGA, INTO SITHANDATHU AVENUE, LEFT INTO NTLANGANO CRESCENT, INTO BORCHERDS QUARRY ROAD, RIGHT INTO SETTLERS WAY, LEFT ONTO N2, LEFT ONTO R300, RIGHT ONTO N1 ALONG N1 TO BEAUFORT WEST, RIGHT ONTO R61, LEFT ONTO N9 TO GRAAFF - REINET, RIGHT ONTO N10 TO CRADOCK, FROM N10 RIGHT ONTO R61 TO TARKASTAD RIGHT ONTO N6 TO QUEENSTOWN INTO CATHCART RIGHT INTO COFIMVABE INTO ENGCOBO INTO UMTATA, LEFT INTO N2 TO QUMBU, INTO MOUNT FINTO FLAGSTAFF TO LUSISKISIKI AND RETURN ALONG THE SAME ROUTE. T29 NYANGA - PORT ST. JOHNS

FROM THE TAXI RANK IN NYANGA, INTO SITHANDATHU AVENUE, LEFT INTO NTLANGANO CRESCENT, INTO BORCHERDS QUARRY ROAD, RIGHT INTO SETTLERS WAY, LEFT INTO R300, RIGHT ONTO N1 ALONG N1 TO BEAUFORT WEST, RIGHT INTO R61, LEFT ONTO N9 TO GRAAF - REINET, RIGHT INTO N10 TO CRADOCK, FROM N10 RIGHT INTO R61 TO TARKASTAD RIGHT ONTO N6 TO QUEENSTOWN INTO CATHCART ROAD, RIGHT INTO R61 TO COFIMVABA INTO ENGCOBO INTO UMTATA INTO BANDINGVILLE INTO LIBODE VIA NTLAZA TO PORT ST.JOHNS AND RETURN ALONG THE SAME ROUTE. T30 NYANGA - COFFI BAY

FROM THE TAXI RANK IN NYANGA, INTO SITHANDU AVENUE, LEFT INTO NTLANGANO CRESCENT, INTO BORCHERDS QUARRY ROAD, RIGHT INTO SETTLERS WAY, LEFT ONTO N2, LEFT ONTO R300, RIGHT ONTO N1 ALONG N1 TO BEAUFORT WEST, RIGHT INTO R61 LEFT ONTO N9 TO GRAAFF - REINET, RIGHT ONTO N10 TO CRADOCK, FROM N10 RIGHT INTO R61 TO TARKASTAD RIGHT ONTO N6 TO QUEENSTOWN INTO CATHCART ROAD, RIGHT INTO COFIMVABA, INTO ENGCOBO INTO UMTATA LEFT INTO N2 LEFT INTO VIEDGERSVILLE ROAD TO MQUANDULI TO COFFI BAY AND RETURN ALONG THE SAME ROUTE.

T31 NYANGA - BHIZANA

FROM THE TAXI RANK IN NYANGA, INTO SITHANDATHU AVENUE, LEFT INTO NTLANGANO CRESCENT, INTO BORCHERDS QUARRY ROAD, RIGHT INTO SETTLERS WAY, LEFT ONTO N2, LEFT ONTO R300, RIGHT ONTO N1 ALONG N1 TO BEAUFORT WEST, RIGHT ONTO R61, LEFT ONTO N9 GRAAFF - REINET, RIGHT ONTO N10 TO CRADOCK, FROM N10 RIGHT ONTO R61 TO UMTATA, LEFT ONTO N2 TO MOUNT AYLIFF RIGHT ONTO R61 TO BHIZANA AND RETURN ALONG THE SAME ROUTE. T32 NYANGA - ELLIOTDALE (XHORHA)

FROM THE TAXI RANK IN NYANGA, INTO SITHANDATHU AVENUE, LEFT INTO NTLANGANO CRESCENT, INTO BORCHERDS QUARRY ROAD, RIGHT INTO SETTLERS WAY, LEFT ONTO N2, LEFT ONTO R300, RIGHT ONTO N1 ALONG N1 TO BEAUFORT WEST, RIGHT ONTO R61, LEFT ONTO N9 TO GRAAFF - REINET, RIGHT ONTO N10 TO CRADOCK, FROM N10

RIGHT ONTO R61 TO TARKASTAD RIGHT ONTO N6 TO QUEENSTOWN INTO CATHCART ROAD, RIGHT INTO R61 TO COFIMVABA RIGHT TO TSOMO INTO NGQAMAKHWE TO NDABAKAZI LEFT ONTO N2 TO B UTTERWORTH INTO IDUTYWA ALONG N2 RIGHT INTO VIEDGESVILLE INTO MQUANDULI TO ELLIOTDALE AND RETURN ALONG THE SAME ROUTE. V55 OUDTSHOORN - GEORGE

FROM TAXI RANK AT UNION SQUARE OUDTSHOORN INTO BONDSTREET RIGHT INTO ADDERLEY STREET, RIGHT INTO VOORTREKKER ROAD, LEFT INTO HIGH STREET, LEFT INTO LANGENHOVEN ROAD, OVER THE OUTENIQUA PASS INTO HIBERNIA STREET, RIGHT INTO CRADOCK STREET TAXI RANK IN GEORGE AND RETURN. V78 NYANGA - EAST LONDON

FROM NYANGA CENTRAL MINIBUS TAXI TERMINUS SITUATED AT THE CORNER OF EMMS DRIVE, RIGHT INTO EMMS DRIVE, LEFT INTO TERMINUS ROAD, LEFT INTO GREAT DUTCH STREET, WHICH BECOMES NTLANGANO CRESCENT STRAIGHT INTO BORCHERDS QUARRY ROAD, RIGHT ONTO THE N2 PROCEED STRAIGHT ALONG THE N2 TO GRABOUW, CALEDON, SWELLENDAM, RIVIERSONDEREND, MOSSEL BAY, GEORGE, KNYSNA, PORT ELIZABETH, PORT ALFRED, GRAHAMSTOWN, PEDDIE TO EAST LONDON AND RETURN ALONG THE SAME ROUTE.

V79 NYANGA - EAST LONDON

FROM NYANGA CENTRAL MINIBUS TAXI TERMINUS SITUATED AT THE CORNER OF EMMS DRIVE, RIGHT INTO EMMS DRIVE, LEFT INTO TERMINUS ROAD, LEFT INTO GREAT DUTCH STREET, WHICH BECOMES NTLANGANO CRESCENT STRAIGHT INTO BORCHERDS QUARRY ROAD, RIGHT ONTO THE N2 TURN LEFT INTO R300 PROCEED STRAIGHT ALONG THE R300, RIGHT ONTO N1 OFF-RAMP ONTO THE N1 TOWARDS PAARL, WORCESTER, ASHTON, SWELLENDAM, HEIDELBERG, GEORGE, KNYSNA, PLETTENBERG BAY,PORT ELIZABETH, PORT ALFRED TO EAST LONDON AND RETURN ALONG THE SAME ROUTE. V80 NYANGA - MATATIELE

FROM NYANGA CENTRAL MINIBUS TAXI TERMINUS SITUATED AT THE CORNER OF EMMS DRIVE, RIGHT INTO EMMS DRIVE, LEFT INTO TERMINUS ROAD, LEFT INTO GREAT DUTCH STREET, WHICH BECOMES NTLANGANO CRESCENT STRAIGHT INTO BORCHERDS QUARRY ROAD, RIGHT ONTO THE N2 TURN LEFT INTO R300 PROCEED STRAIGHT ALONG THE R300, RIGHT ONTO N1 OFF-RAMP ONTO THE N1 TOWARDS PAARL, WORCESTER, LAINGSBURG, BEAUFORT WEST, ABERDEEN, GRAAFF-REINET, MIDDLEBURG, STEYNSBERG, MOLTENO, DORDRECHT, INDWE, ELLIOT, UGIE, MACLEAR, MOUNT FLETCHER TO MATATIELE AND RETURN ALONG THE SAME ROUTE. V81 NYANGA - MATATIELE

FROM NYANGA CENTRAL MINIBUS TAXI TERMINUS SITUATED AT THE CORNER OF EMMS DRIVE, RIGHT INTO EMMS DRIVE, LEFT INTO TERMINUS ROAD, LEFT INTO GREAT DUTCH STREET, WHICH BECOMES NTLANGANO CRESCENT STRAIGHT INTO BORCHERDS QUARRY ROAD, RIGHT ONTO THE N2 TURN LEFT INTO R300 PROCEED STRAIGHT ALONG THE R300, RIGHT ONTO N1 OFF-RAMP ONTO THE N1 TOWARDS PAARL, WORCESTER, LAINGSBURG, BEAUFORT WEST, ABERDEEN, GRAAFF-REINET, CRADOCK, TARKASTAD, QUEENSTOWN, LADY FRERE, CALLA, ELLIOT, UGIE, MACLEAR, MOUNT FLETCHER TO MATATIELE AND RETURN ALONG THE SAME ROUTE. V82 NYANGA - KEISKAMMAHOEK

FROM NYANGA CENTRAL MINIBUS TAXI TERMINUS SITUATED AT THE CORNER OF EMMS DRIVE, RIGHT INTO EMMS DRIVE, LEFT INTO TERMINUS ROAD, LEFT INTO GREAT DUTCH STREET, WHICH BECOMES NTLANGANO CRESCENT STRAIGHT INTO BORCHERDS QUARRY ROAD, RIGHT ONTO THE N2 TURN LEFT INTO R300 PROCEED STRAIGHT ALONG THE R300, RIGHT ONTO N1 OFF-RAMP ONTO THE N1 TOWARDS PAARL, WORCESTER, LAINGSBURG, BEAUFORT WEST, ABERDEEN, GRAAFF-REINET, PEARSTON, COOKHOUSE, FORT BEAUFORT, ALICE, PEDDIE TO KEISKAMMAHOEK AND RETURN ALONG THE SAME ROUTE.

V87 NYANGA - TELLE BRIDGE

FROM NYANGA CENTRAL MINIBUS TAXI TERMINUS SITUATED AT THE CORNER OF EMMS DRIVE, RIGHT INTO EMMS DRIVE, LEFT INTO TERMINUS ROAD, LEFT INTO GREAT

DUTCH STREET, WHICH BECOMES NTLANGANO CRESCENT STRAIGHT INTO BORCHERDS QUARRY ROAD, RIGHT ONTO THE N2 TURN LEFT INTO R300 PROCEED STRAIGHT ALONG THE R300, RIGHT ONTO N1 OFF-RAMP ONTO THE N1 TOWARDS PAARL, WORCESTER, LAINGSBURG, BEAUFORT WEST, THREE SISTERS, RICHMOND, HANOVER, COLESBURG, VENTERSTAD, BURGERSDORP, ALIWAL NORTH, STERKSPRUIT TO TELLE BRIDGE AND RETURN ALONG THE SAME ROUTE. V88 NYANGA - BHIZANA

FROM NYANGA CENTRAL MINIBUS TAXI TERMINUS SITUATED AT THE CORNER OF EMMS DRIVE, RIGHT INTO EMMS DRIVE, LEFT INTO TERMINUS ROAD, LEFT INTO GREAT DUTCH STREET, WHICH BECOMES NTLANGANO CRESCENT STRAIGHT INTO BORCHERDS QUARRY ROAD, RIGHT ONTO THE N2 TURN LEFT INTO R300 PROCEED STRAIGHT ALONG THE R300, RIGHT ONTO N1 OFF-RAMP ONTO THE N1 TOWARDS PAARL, WORCESTER, LAINGSBURG, BEAUFORT WEST, ABERDEEN, GRAAFF-REINET, CRADOCK, TARKASTAD, QUEENSTOWN, COFIMVABA, ENGCOBO, UMTATA, QUMBU, MOUNT FRERE, MOUNT FLETCHER, MOUNT AYLIFF TO BHIZANA AND RETURN ALONG THE SAME ROUTE. T33 NYANGA - PORT ELIZABETH

FROM THE TAXI RANK IN NYANGA, INTO SITHANDATHU AVENUE, LEFT INTO NTLANGANO CRESCENT, INTO BORCHERDS QUARRY ROAD, RIGHT INTO SETTLERS WAY (N2) VIA GRABOUW VIA CALEDON ALONG N2 INTO RIVIERSENDEREND INTO SWELLENDAM INTO RIVERSDALE VIA MOSSEL BAY BACK TO N2 VIA GEORGE BACK TO N2 INTO UITENHAGE TO PORT ELIZABETH AND RETURN ALONG THE SAME ROUTE. T34 NYANGA - EAST LONDON

FROM THE TAXI RANK IN NYANGA, INTO SITHANDATHU AVENUE, LEFT INTO NLANGANO CRESCENT, INTO BORCHERDS QUARRY ROAD, RIGHT INTO SETTLERS WAY (N2) ALONG N2 TO PORT ELIZABETH INTO GRAHAMSTOWN, SETTLERS WAY, BACK TO N2 ALONG N2 INTO PEDDIE IN KING WILLIAMS TOWN INTO MDANTSANE INTO EAST LONDON AND RETURN ALONG THE SAME ROUTE. T27 NYANGA - TSOLO

FROM THE TAXI RANK NYANGA, INTO SITHANDATHU AVENUE, LEFT INTO NTLANGANO CRESCENT, INTO BORCHERDS QUARRY ROAD, RIGHT INTO SETTLERS WAY, LEFT ONTO N2, LEFT ONTO R300, RIGHT ONTO N1 ALONG N1 TO BEAUFORT WEST, RIGHT INTO R61, LEFT ONTO N9 TO GRAAFF - REINET ALONG N9 ONTO R56 TO STEYNSBURG INTO MOLTENO, INTO DODRECHT, INTO INDWE, INTO UGIE INTO MCLEAR TO TSOLO AND RETURN ALONG THE SAME ROUTE. V50 NYANGA - GEORGE

FROM NYANGA CENTRAL MINIBUS TAXI TERMINUS SITUATED AT THE CORNER OF EMMS DRIVE, RIGHT INTO EMMS DRIVE, LEFT INTO TERMINUS ROAD, LEFT INTO GREAT DUTCH STREET, WHICH BECOMES NTLANGANO CRESCENT STRAIGHT INTO BORCHERDS QUARRY ROAD, RIGHT ONTO THE N2 PROCEED STRAIGHT ALONG THE N2 TO SWELLENDAM, HEIDELBERG, RIVERSDALE AND MOSSEL BAY TOWARDS GEORGE AND RETURN ALONG THE SAME ROUTE.

A53 NYANGA - UMTATA

FROM THE TAXI RANK IN NYANGA, INTO SITHANDDATU DRIVE, LEFT INTO ZWELITSHA DRIVE, LEFT INTO MILLER ROAD, RIGHT INTO OWEN ROAD, RIGHT INTO KLIPFONTEIN ROAD, LEFT INTO QUARRY ROAD, RIGHT INTO SETTLERS WAY (N2), LEFT ONTO R300, RIGHT ONTO N1, ALONG N1 TO BEAUFORT WEST, RIGHT ONTO R61, ALONG R61 TO ABERDEEN, LEFT ONTO R57 TO GRAAF-REINET, RIGHT ONTO R61 TO TAXI RANK IN UMTATA AND RETURN ALONG THE SAME ROUTE. A54 NYANGA - TELLE BRIDGE

FROM THE TAXI RANK IN NYANGA, INTO SITHANDDATU DRIVE, LEFT INTO ZWELITSHA DRIVE, LEFT INTO MILLER ROAD, RIGHT INTO OWEN ROAD, RIGHT INTO KLIPFONTEIN ROAD, LEFT INTO QUARRY ROAD, RIGHT INTO SETTLERS WAY (N2), LEFT ONTO R300, RIGHT ONTO N1, ALONG N1 TO COLESBERG, RIGHT ONTO R58 TO LADY GREY, RIGHT ONTO R393 TO STERKSPRUIT ONTO PALMIET AT TELLE BRIDGE AND RETURN ALONG THE SAME ROUTE.

A55 NYANGA - KING WILLIAMSTOWN

FROM THE TAXI RANK IN NYANGA, INTO SITHANDDATU DRIVE, LEFT INTO ZWELITSHA DRIVE, LEFT INTO MILLER ROAD, RIGHT INTO OWEN ROAD, RIGHT INTO KLIPFONTEIN ROAD, LEFT INTO QUARRY ROAD, RIGHT INTO SETTLERS WAY (N2), LEFT ONTO R300, RIGHT ONTO N1, ALONG N1 TO BEAUFORT WEST, RIGHT ONTO R61, ALONG R61 TO ABERDEEN, LEFT ONTO R57 TO GRAAF-REINET, RIGHT ONTO R63 TO KEISKAMMAHOEK, PROCEED ALONG R352 TO TANDALA, LEFT ONTO N2 TO KING WILLIAMS TOWN, RIGHT INTO WELLINGTON STREET TO TAXI RANK IN KING WILLIAMS TOWN AND RETURN ALONG THE SAME ROUTE.

A56 NYANGA - EAST LONDON

FROM THE TAXI RANK IN NYANGA, INTO SITHANDDATU DRIVE, LEFT INTO ZWELITSHA DRIVE, LEFT INTO MILLER ROAD, RIGHT INTO OWEN ROAD, RIGHT INTO KLIPFONTEIN ROAD, LEFT INTO QUARRY ROAD, RIGHT INTO SETTLERS WAY (N2), ALONG N2 TO EAST LONDON AND RETURN ALONG THE SAME ROUTE.

OP.8433937. (2) QWILISO RICHARD R ID NO 7110135496081. (3) DISTRICT: BELLVILLE. POSTAL ADDRESS: 15103 NOMASI STREET, BLOEKOMBOS, KRAAIFONTEIN, 7570 C/O MR P MLOTYWA P O BOX 12, MAIN ROAD, MFULENI, 7100. (4) NEW APPLICATION. (5) 1 X 15 PASSENGERS. (6) THE CONVEYANCE OF OTHER. (7) AUTHORITY:

MINIBUS TAXI TYPE SERVICE

F15 BLOEKOMBOS - BELLVILLE

FROM TAXI RANK IN OLD PAARL ROAD BLOEKOMBOS, ALONG OLD PAARL ROAD, RIGHT INTO VOORTREKKER ROAD, LEFT INTO MODDERDAM ROAD, RIGHT INTO BELLRAIL STREET TO TAXI TERMINUS BELLVILLE AND RETURN AS FOLLOWS: INTO BELLRAIL STREET, RIGHT INTO VOORTREKKER ROAD, LEFT INTO OLD PAARL ROAD, ALONG OLD PAARL ROAD

TO TAXI RANK IN BLOEKOMBOS. 468 BLOEKOMBOS - DURBANVILLE

FROM TAXI RANK IN OLD PAARL ROAD BLOEKOMBOS, ALONG OLD PAARL ROAD, INTO VOORTREKKER ROAD, RIGHT INTO VAN RIEBEECK ROAD, INTO BRIGHTON ROAD, INTO LANGEBERG ROAD, LEFT INTO WELLINGTON ROAD TO TAXI RANK IN NUWE STREET DURBANVILLE AND RETURN ALONG THE SAME ROUTE SUBJECT TO THE CONDITION THAT PASSENGERS ARE ONLY DROPPED-OFF IN DURBANVILLE AND NOT PICKED-UP. 466 BLOEKOMBOS - WALLACEDENE

FROM TAXI RANK IN OLD PAARL ROAD BLOEKOMBOS, INTO VOORTREKKER ROAD, RIGHT INTO STATION ROAD KRAAIFONTEIN, BACK INTO STATION ROAD, RIGHT INTO OLD PAARL ROAD, LEFT INTO BOTFONTEIN ROAD, LEFT INTO LABOHEME ROAD TO TAXI RANK IN BOESAK STREET WALLACEDENE AND RETURN ALONG THE SAME ROUTE. G14 BLOEKOMBOS - DURBANVILLE

FROM TAXI RANK IN OLD PAARL ROAD BLOEKOMBOS, INTO OLD PAARL ROAD, ALONG OLD PAARL ROAD, RIGHT INTO VAN RIEBEECK ROAD, RIGHT ONTO N1, ALONG N1, LEFT AT JOOSTENBERG VLAKTE TURN-OFF, INTO KLIPHEUWEL ROAD, INTO FISANTEKRAAL FARM, LEFT INTO LICHTENBERG ROAD, LEFT INTO KLIPHEUWEL ROAD, ALONG KLIPHEUWEL ROAD WHICH BECOMES WELLINGTON ROAD, RIGHT INTO NEW STREET DURBANVILLE TO TAXI RANK AT DURBANVILLE AND RETURN ALONG THE SAME ROUTE. G13 BLOEKOMBOS - KRAAIFONTEIN STATION KRAAIFONTEIN

FROM TAXI RANK IN OLD PAARL ROAD BLOEKOMBOS, INTO OLD PAARL ROAD, INTO VOORTREKKER ROAD, RIGHT INTO STATION ROAD KRAAIFONTEIN , ALONG STATION ROAD TO KRAAIFONTEIN RAILWAY STATION KRAAIFONTEIN AND RETURN ALONG THE SAME ROUTE.

OP.8433941. (2) JAMES RASHAAD R ID NO 5906245110088. (3) DISTRICT: BELLVILLE. POSTAL ADDRESS: 208 17TH AVENUE, EIKENDAL, KRAAIFONTEIN, 7370. (4) NEW APPLICATION. (5) 1 X 7 PASSENGERS. (6) THE CONVEYANCE OF OTHER. (7) AUTHORITY: SCHOLAR SERVICES

THE CONVEYANCE OF LEARNERS FROM THEIR PLACE OF RESIDENCES SITUATED IN

KRAAIFONTEIN, BRACKENFELL, NORTH PINE, BERNERDINO HEIGHTS, BLOEKOMBOS AND WALLACEDEINE TO THEIR RESPECTIVE SCHOOLS NAMELY FANIE THERON PRIMARY SCHOOL AND SIMONSBERG PRIMARY SCHOOL AND RETURN ALONG THE SAME ROUTE. TIME TABLE

 MORNING:
 06H00 - 08H00

 AFTERNOON:
 12H00 - 16H00

 CHARTER SERVICES

FROM HOLDER'S PLACE OF BUSINESS SITUATED AT 208 7TH AVENUE, EIKENDAL, KRAAIFONTEIN 7570 TO POINTS WITHIN THE REPUBLIC OF SOUTH AFRICA AND RETURN ALONG THE SAME ROUTE. OP.8433946. (2) MTUZULA NOKWANDA N ID NO 6208081133087. (3) DISTRICT: WYNBERG. POSTAL ADDRESS: W182 SITE B, KHAYELITSHA, KHAYELITSHA, 7784. (4) NEW APPLICATION. (5) 1 X 15 PASSENGERS. (6) THE CONVEYANCE OF TAXI PASSENGERS. (7) AUTHORITY: MINIBUS TAXI SERVICES

E79 KUWAIT - HARARE

FROM TAXI RANK IN SITE C KUWAIT, LEFT INTO SOLOMON TSHUKU STREET, LEFT INTO MAPHONGWANA AVENUE, RIGHT INTO LANSDOWNE ROAD, INTO LUZUKO AND DRIFTSAND, INTO OLD FAURE ROAD, BACK INTO LANSDOWNE ROAD, RIGHT INTO MEW WAY, LEFT INTO PAMA ROAD, RIGHT INTO KUSANA ROAD, RIGHT INTO MAKABENI ROAD, LEFT INTO SPINE ROAD, LEFT INTO NTLAZANE ROAD, RIGHT INTO STEVE BIKO ROAD, LEFT INTO BUKWAYO ROAD, RIGHT INTO NCUMO ROAD, RIGHT INTO FUNZA STREET, INTO KUYASA, INTO WALTER SISULU ROAD, INTO MAKAYA OSCAR MPETHA, INTO TAMBO ROAD, INTO BATANDWA NDONDO ROAD TO HARARE AND RETURN ALONG THE SAME ROUTE. E80 KUWAIT - MAKAZA

FROM TAXI RANK IN SITE C KUWAIT, LEFT INTO SOLOMON TSHUKU STREET, LEFT INTO MAPHONGWANA AVENUE, RIGHT INTO LANSDOWNE ROAD, INTO LUZUKO AND DRIFTSAND, INTO OLD FAURE ROAD, BACK INTO LANSDOWNE ROAD, RIGHT INTO MEW WAY, LEFT INTO PAMA ROAD, RIGHT INTO KUSANA ROAD, RIGHT INTO MAKABENI ROAD, LEFT INTO SPINE ROAD, INTO LWANDLE DRIVE, INTO ALBERTINA SISULU, INTO MONGEZI ROAD, INTO LAWULO, RIGHT INTO LANSDOWNE ROAD, INTO TUTU AVENUE, RIGHT INTO LINDELA ROAD TO MAKAZA AND RETURN ALONG THE SAME ROUTE. E81 KUWAIT - MACASSAR

FROM TAXI RANK IN SITE C KUWAIT, RIGHT INTO SOLOMON TSHUKU STREET, LEFT INTO LANSDOWNE ROAD, RIGHT INTO MEW WAY, LEFT INTO PAMA ROAD, LEFT INTO BONGA DRIVE (M45), INTO SULANI DRIVE, INTO NYATHI AVENUE, INTO LANSDOWNE ROAD, RIGHT INTO FUKUTHA ROAD, INTO CEKECHA ROAD TO MACASSAR AND RETURN ALONG THE SAME ROUTE.

Y86 KHAYELITSHA SITE C - CLAREMONT VIA JAN SMUTS DRIVE

FROM TAXI RANK IN KHAYELITSHA SITE C OFF SOLOMON TSHUKU AVENUE, LEFT INTO JEFF MASEMOLE ROAD, LEFT INTO MEW WAY, LEFT ONTO N2 FREEWAY, LEFT ONTO R300 FREEWAY, RIGHT INTO JAKES GERWEL DRIVE, LEFT INTO GOVAN MBEKI ROAD, RIGHT INTO JAN SMUTS STREET, LEFT INTO TURFHALL ROAD, RIGHT INTO PRINCE ARTHUR ROAD, LEFT INTO IMAM HARON ROAD, LEFT INTO STANHOPE, RIGHT INTO STATION ROAD TO TAXI RANK IN CLAREMONT AND RETURN ALONG THE SAME ROUTE. Y85 KHAYELITSHA SITE C - WYNBERG VIA PLANTATION ROAD

FROM TAXI RANK IN KHAYELITSHA SITE C OFF SOLOMON TSHUKU AVENUE, LEFT INTO JEFF MASEMOLE ROAD, LEFT INTO MEW WAY, LEFT ONTO N2 FREEWAY, LEFT ONTO R300 FREEWAY, RIGHT ONTO JAKES GERWEL DRIVE, LEFT INTO GOVAN MBEKI ROAD, INTO WETTON ROAD, LEFT INTO PLANTATION ROAD, LEFT INTO FERNESS ROAD, LEFT INTO OTTERY ROAD, RIGHT INTO ROSMEAD AVENUE, LEFT INTO WETTON ROAD, LEFT INTO MOROM RAOD TO TAXI RANK AT WYNBERG STATION AND RETURN ALONG WETTON ROAD TO GOVAN MBEKI ROAD, RIGHT INTO DUINEFONTEIN ROAD, LEFT ONTO JAKES GERWEL DRIVE, LEFT INTO R300 CAPE FLATS FREEWAY, RIGHT ONTO N2 FREEWAY, LEFT ONTO MEW WAY OFF-RAMP, RIGHT ONTO MEW WAY, RIGHT INTO JEFF MASEMOLA ROAD, RIGHT INTO SOLOMON TSHUKU AVENUE TO TAXI RANK IN SITE C KHAYELITSHA. X56 KHAYELITSHA - FISH HOEK VIA BLUEROUTE MALL

FROM SITE C TRANSPORT INTERCHANGE SITUATED IN KHAYELITSHA, TURN LEFT INTO GOVAN MBEKI ROAD, RIGHT INTO STEVE BIKO ROAD, LEFT TO SWARTKLIP ROAD, RIGHT TO BADEN POWELL DRIVE AROUND TRAFFIC CIRCLE AT PRINCE GEORGE DRIVE, INTO ROYAL ROAD, INTO BEACH ROAD, INTO ATLANTIC ROAD MUIZENBERG, RIGHT INTO MAIN ROAD, LEFT INTO STEENBERG ROAD, LEFT ONTO SIMON VAN DER STEL (M3), LEFT INTO TOKAI OFF-RAMP, RIGHT INTO TOKAI ROAD TO EMBAYMENT IN TOKAI ROAD, RIGHT INTO MAIN ROAD TO FISH HOEK MAIN ROAD, LEFT INTO BEACH ROAD, LEFT INTO TAXI RANK AT FISH HOEK STATION AND RETURN FROM TAXI RANK FISH HOEK STATION, RIGHT INTO STATION ROAD AND RIGHT INTO MAIN ROAD. 7 KHAYELITSHA - WYNBERG

FROM SITE C KHAYELITSHA VIA LANSDOWNE ROAD, INTO WETTON ROAD, LEFT INTO MORON ROAD TO TAXI RANK AT WYNBERG RAILWAY STATION AND RETURN AS FOLLOWS: INTO CHURCH STREET, RIGHT INTO EGHAM ROAD, RIGHT INTO WETTON ROAD, INTO LANSDOWNE ROAD TO SITE C KHAYELITSHA. 131 KHAYELITSHA - CLAREMONT

FROM TAXI RANK AT KHAYELITSHA. LEFT INTO LANSDOWNE ROAD. ALONG LANSDOWNE ROAD, RIGHT INTO JAN SMUTS DRIVE, LEFT INTO TURFHALL ROAD, RIGHT INTO PRINCE ARTHUR ROAD, LEFT INTO LANSDOWNE ROAD WHICH BECOMES STANHOPE ROAD, RIGHT INTO STATION ROAD TO TAXI RANK AT CLAREMONT RAILWAY STATION AND RETURN ALONG THE SAME ROUTE. J06 KHAYELITSHA - FISH HOEK

FROM SITE C TAXI RANK, TURN LEFT INTO LANSDOWNE ROAD, RIGHT INTO STEVE BIKO ROAD, LEFT TO SWARTKLIP ROAD, RIGHT TO BADEN POWELL DRIVE AROUND TRAFFIC CIRCLE AT PRINCE GEORGE DRIVE, INTO ROYAL ROAD, INTO BEACH ROAD INTO ATLANTIC ROAD MUIZENBERG, LEFT INTO MAIN ROAD TO FISH HOEK MAIN ROAD, LEFT INTO SURRAY, INTO BEACH ROAD, LEFT INTO TAXI RANK AT FISH HOEK STATION AND RETURN FROM TAXI RANK FISH HOEK STATION, RIGHT INTO STATION ROAD AND RIGHT INTO MAIN ROAD TO KHAYELITSHA TRANS VERSING THE SAME ROUTE ON THE RETURN JOURNEY SUBJECT TO THE FOLLOWING CONDITION: NO PICKING UP OF PASSENGERS AFTER LEAVING THE TAXI RANK ON THE FORWARD AND RETURN JOURNEY AND NO RANKING.

X58 MFULENI - KUILSRIVER CBD

FROM MFULENI PTI, RIGHT INTO MAIN STREET, LEFT INTO EERSTERIVER WAY, LEFT INTO WIMBLEDON ROAD, RIGHT INTO SCHOOL ROAD, LEFT INTO RANGE ROAD, RIGHT INTO STATION ROAD, RIGHT INTO RANGE ROAD, RIGHT INTO STELLENBOSCH ARTERIAL, WHICH BECOMES POLKADRAAI DRIVE, TO STELLENBOSCH KLOOF ROAD, BACK ONTO POLKADRAAI DRIVE, RIGHT INTO VAN RIEBEECK ROAD, LEFT INTO COMPAGNE STREET, LEFT INTO FABRIEK STREET, WHICH BECOMES MURRAY STREET, RIGHT INTO DE KUILEN STREET, LEFT INTO CARINUS ROAD, RIGHT INTO NOOIENSFONTEIN ROAD, LEFT INTO VAN RIEBEECK ROAD, RIGHT INTO ANNENDALE ROAD, LEFT INTO BOSMAN ROAD, RIGHT INTO PIONEER STREET, LEFT INTO LANGEHOVEN STREET, RIGHT INTO GLADIOLI CRESCENT, LEFT INTO COBIA STREET AND RETURN ALONG THE SAME ROUTE. E9 KHAYELITSHA - EAST LONDON

FROM TAXI RANK AT THE TREK GARAGE IN KHAYELITSHA, INTO LANSDOWNE ROAD, LEFT INTO MEW WAY, RIGHT ONTO N2, ALONG N2 TO KING WILLIAMS TOWN, ALONG N2 TO THE AMALINDA OFF-RAMP IN EAST LONDON, PROCEED ALONG THE OFF-RAMP TO THE STOP STREET, TURN RIGHT INTO VOORTREKKER ROAD AND PROCEED ALONG VOORTREKKER ROAD WHICH BECOMES AMALINDA MAIN ROAD TO THE FRERE HOSPITAL, TURN RIGHT INTO LENNOX ROAD AND PROCEED TO THE 4 WAY STOP AT THE ORIENTAL PLAZA, PROCEED ALONG MILNER ROAD TO THE STOP STREET, TURN RIGHT INTO ST. JOHN'S ROAD TO THE ROBOT, THEN TURN LEFT INTO NORTH WEST EXPRESS WAY, PROCEED ALONG NORTH WEST EXPRESS WAY WHICH BECOMES BUFFALO STREET, TURN INTO EAST LONDON TAXI CITY RANK AND RETURN. E8 KHAYELITSHA - EAST LONDON

FROM TAXI RANK AT THE TREK GARAGE IN KHAYELITSHA, INTO LANSDOWNE ROAD, LEFT INTO MEW WAY, RIGHT ONTO N2, ALONG N2 TO PORT ELIZABETH, INTO R72, ALONG R72 TO TAXI RANK IN EAST LONDON AND RETURN ALONG THE SAME ROUTE. M39 KHAYELITSHA - EAST LONDON

FROM KHAYELITSHA VIA SOMERSET WEST, SWELLENDAM, RIVERSDALE, GEORGE, KNYSNA, HUMANSDORP, PORT ELIZABETH, GRAHAMSTOWN, PEDDIE, KING WILLIAM'S TOWN TO EAST LONDON AND RETURN SUBJECT TO THE CONDITION THAT NO PERSONS MAY BE PICKED UP ON THE FORWARD JOURNEY AFTER LEAVING KHAYELITSHA AND ON THE RETURN JOURNEY NO PERSONS TO BE PICKED UP AFTER LEAVING EAST LONDON AND NOT SET DOWN BEFORE REACHING KHAYELITSHA. **O64 KHAYELITSHA - EAST LONDON**

FROM KHAYELITSHA, LEFT INTO MEW WAY, RIGHT ONTO N2, PAST SOMERSET WEST, GRABOUW, CALEDON, SWELLENDAM, RIVERSDALE, GEORGE, KNYSNA, HUMANSDORP, PORT ELIZABETH, GRAHAMSTOWN, FORT BEAUFORT, ALICE, KING WILLIAMS TOWN, MDANTSANE TO EAST LONDON AND RETURN THE SAME ROUTE. M41 KHAYELITSHA - EAST LONDON

FROM KHAYELITSHA VIA PAARL, WORCESTER, TOUWSRIVER, LAINGSBURG, LEEU GAMKA, BEAUFORT WEST, ABERDEEN, PEARSTON, SOMERSET EAST, COOKHOUSE, ADELAIDE, FORT BEAUFORT TO MDALA AND FROM TANDALA TO EAST LONDON VIA KING WILLIAM'S TOWN AND RETURN SUBJECT TO THE CONDITION THAT NO PERSONS MAY BE PICKED UP ON THE FORWARD JOURNEY AFTER LEAVING KHAYELITSHA AND ON THE RETURN JOURNEY NO PERSONS MAY BE SET DOWN BEFORE REACHING KHAYELITSHA. 536 KHAYELITSHA - UMTATA

FROM THE TREK GARAGE IN LANSDOWNE ROAD KHAYELITSHA, LEFT INTO MEW WAY, LEFT ONTO N2, LEFT ONTO R300, ONTO N1, ALONG N1 UNTIL BEAUFORT WEST, RIGHT INTO R61, ALONG R61 UNTIL UMTATA, R61 BECOMES MAIN ROAD UMTATA TO TAXI RANK IN MAIN ROAD UMTATA AND RETURN ALONG THE SAME ROUTE. 537 KHAYELITSHA - EAST LONDON

FROM THE TREK GARAGE IN LANSDOWNE ROAD KHAYELITSHA, LEFT INTO MEW WAY, LEFT ONTO N2, LEFT ONTO R300, ONTO N1, ALONG N1 UNTIL BEAUFORT WEST, RIGHT INTO R61, ALONG R61 TOWARDS GRAAFF REINETTE, TURN RIGHT TO PORT ELIZABETH, THROUGH JANSENVILLE, SOMERSET EAST, ADELAIDE, FORT BEAUFORT, MADALA, ALICE, KING WILLIAMS TOWN TO EAST LONDON AND RETURN ALONG THE SAME ROUTE. F55 KHAYELITSHA - KING WILLIAMS TOWN

FROM TAXI RANK AT THE TREK GARAGE IN KHAYELITSHA, INTO LANSDOWNE ROAD, LEFT INTO MEW WAY, RIGHT ONTO N2, ALONG N2 TO KING WILLIAMSTOWN AND RETURN ALONG THE SAME ROUTE. L79 KHAYELITSHA - LADY FRERE

FROM TAXI RANK AT THE TREK GARAGE IN LANSDOWNE ROAD KHAYELITSHA, LEFT INTO MEW WAY, LEFT ONTO R300, ONTO N1 ALONG N1 TO BEAUFORT WEST INTO DONKIN STREET, RIGHT INTO VOORTREKKER STREET, INTO R61, ALONG R61 TO ABERDEEN, LEFT ONTO R57 TO GRAAF REINET, THEN ALONG THE R61 TO QUEENSTOWN, STRAIGHT TO LADY FRERE AND RETURN THE SAME ROUTE. L80 KHAYELITSHA - WILLOWVALE

FROM TAXI RANK AT THE TREK GARAGE IN LANSDOWNE ROAD KHAYELITSHA, LEFT INTO MEW WAY, LEFT ONTO R300, ONTO N1 ALONG N1 TO BEAUFORT WEST, INTO DONKIN STREET, RIGHT INTO VOORTREKKER STREET, INTO R61, ALONG R61 TO ABERDEEN, LEFT ONTO R57 TO GRAAFF REINET, THEN ALONG THE R61 TO QUEENSTOWN, COFIMVABA, TSOMO, NGQAMAKHWE, BUTTERWORTH, IDUTYWA STRAIGHT TO WILLOWVALE AND RETURN.

M51 KHAYELITSHA - MATATIELE

FROM TAXI RANK AT THE TREK GARAGE IN LANSDOWNE ROAD KHAYELITSHA, LEFT INTO

MEW-WAY, LEFT ONTO R300, ONTO N1 ALONG N1 TO BEAUFORT WEST, INTO DONKIN STREET, RIGHT INTO VOORTREKKER STREET, INTO R61 TO ABERDEEN, LEFT ONTO R57 TO GRAAFF REINET, LEFT ONTO N10 TO MIDDELBURG, LEFT ONTO R58 TO STEYNSBURG, MOLTENO, DORDRECHT, ELLIOT, INDWE, MACLAER, MOUNT FLETCHER STRAIGHT TO MATATIELE AND RETURN THE SAME ROUTE. M44 KHAYELITSHA - MATATIELE

FROM THE TAXI RANK AT THE TREK GARAGE IN LANSDOWNE ROAD KHAYELITSHA, LEFT INTO MEW WAY, LEFT ONTO R300, ONTO N1 ALONG N1 TO BEAUFORT WEST, INTO DONKIN STREET, RIGHT INTO VOORTREKKER STREET, ONTO R61 TO ABERDEEN, LEFT ONTO R57 TO GRAAF REINETT, LEFT ONTO N10 TO MIDDELBURG, LEFT ONTO R58 TO STEYNSBURG, MOLTENO, DORDRECHT, ELLIOT, INDWE, MACLEAR, MOUNT FLETCHER STRAIGHT TO MATATIELE AND RETURN THE SAME ROUTE. E98 KHAYELITSHA - UMTATA

FROM THE TAXI RANK AT THE TREK GARAGE IN LANSDOWNE ROAD KHAYELITSHA, LEFT INTO MEW WAY, LEFT ONTO R300, ONTO N1, ALONG N1 TO BEAUFORT WEST, INTO DONKIN STREET, RIGHT INTO VOORTREKKER STREET, INTO R61, ALONG R61 TO ABERDEEN, LEFT ONTO R57 TO GRAAFF REINET, THEN ALONG THE R61 TO QUEENSTOWN, RIGHT INTO ROBERTSON ROAD, RIGHT INTO CALDERWOOD STREET TO TAXI RANK IN CALDERWOOD STREET QUEENSTOWN, INTO R61 TO TAXI RANK IN UMTATA AND RETURN ALONG THE SAME ROUTE. E99 KHAYELITSHA - MDANTSANE

FROM THE TREK GARAGE IN LANSDOWNE ROAD KHAYELITSHA, LEFT INTO MEW WAY, LEFT ONTO N2, LEFT ONTO R300, ONTO N1, ALONG N1 TO BEAUFORT WEST, RIGHT INTO R61, ALONG R61 TOWARDS GRAAFF REINETTE, TURN RIGHT TO PORT ELIZABETH, THROUGH JANSENVILLE, SOMERSET EAST, ADELAIDE, FORT BEAUFORT, MADALA, ALICE, KING WILLIAMS TOWN TO MDANTSANE AND RETURN ALONG THE SAME ROUTE SUBJECT TO THE CONDITION THAT ON THE FORWARD JOURNEY NO PASSENGERS ARE PICKED -UP AFTER LEAVING KHAYELITSHA AND ON THE RETURN JOURNEY NO PASSENGERS ARE DROPPED-OFF BEFORE REACHING KHAYELITSHA. O60 KHAYELITSHA - MDANTSANE

FROM KHAYELITSHA LEFT INTO MEW WAY, LEFT ONTO R300, RIGHT ONTO N1 ALONG N1 TO BEAUFORT WEST RIGHT ONTO R61 TO ABERDEEN, RIGHT ONTO R63 TO KEISKAMMAHOEK, PROCEED ALONG R352 TO TANDALA, LEFT ONTO N2 TO KING WILLIAMS TOWN, RIGHT INTO WELLINGTON STREET TO TAXI RANK IN KING WILLIAMS TOWN, MDANTSANE AND RETURN THE SAME ROUTE. O61 KHAYELITSHA - MDANTSANE

FROM KHAYELITSHA LEFT INTO MEW WAY, RIGHT ONTO N2, PAST SOMERSET WEST, GRABOUW, CALEDON, SWELLENDAM, RIVERSDALE, GEORGE, KNYSNA, HUMANSDORP, PORT ELIZABETH, GRAHAMSTOWN TO FISH RIVER NEAR PEDDIE AND RAY TO KING WILLIAMS TOWN MDANTSANE AND RETURN THE SAME ROUTE. 062 KHAYELITSHA - UMTATA

FROM KHAYELITSHA, LEFT ONTO R300, ONTO N1 ALONG N1 TO BEAUFORT WEST, RIGHT ONTO R61 TOWARDS GRAAF REINET, PEARSTON, THROUGH JANSENVILLE, SOMERSET EAST, ADELAIDE, FORT BEAUFORT, MADALA, ALICE, KING WILLIAMS TOWN, BISHO, KOMGA, BUTTERWORTH, IDUTYWA, UMTATA AND RETURN THE SAME ROUTE. O63 KHAYELITSHA - QUEENSTOWN

FROM KHAYELITSHA, LEFT ONTO R300 ONTO N1, ALONG N1 TO BEAUFORT WEST, RIGHT INTO R61 TOWARDS GRAAF REINET, PEARSTON THROUGH JANSENVILLE, SOMERSET EAST, ADELAIDE, FORT BEAUFORT, TURN LEFT SEYMOUR, SADA, WHITTLESEA, CATHCART, QUEENSTOWN AND RETURN THE SAME ROUTE. C38 KHAYELITSHA - QUEENSTOWN

FROM THE TAXI RANK AT THE TREK GARAGE IN LANSDOWNE ROAD KHAYELITSHA, LEFT INTO MEW WAY, LEFT ONTO R300, ONTO N1, ALONG N1 TO BEAUFORT WEST, INTO DONKIN STREET, RIGHT INTO VOORTREKKER STREET, INTO R61, ALONG R61 TO

ABERDEEN, LEFT ONTO R57 TO GRAAFF REINET, THEN ALONG THE R61 TO QUEENSTOWN, RIGHT INTO ROBERTSON ROAD, RIGHT INTO CALDERWOOD STREET TO TAXI RANK IN CALDERWOOD STREET QUEENSTOWN AND RETURN ALONG THE SAME ROUTE. F44 KHAYELITSHA - IDUTYWA

FROM TAXI RANK AT TREK GARAGE IN LANSDOWNE ROAD KHAYELITSHA, LEFT INTO MEW WAY, LEFT ONTO N2, ALONG N2 TO R300, ONTO R300 TO N1, ONTO N1 TO WORCESTER, RIGHT ONTO R60 THROUGH ROBERTSON AND ASHTON, RIGHT TO SWELLENDAM, LEFT ONTO N2, ALONG N2 TO COLCHESTER, RIGHT INTO R72 TO EAST LONDON, LEFT ONTO N2 TO IDUTYWA AND RETURN ALONG THE SAME ROUTE. L80 KHAYELITSHA - WILLOWVALE

FROM TAXI RANK AT THE TREK GARAGE IN LANSDOWNE ROAD KHAYELITSHA, LEFT INTO MEW WAY, LEFT ONTO R300, ONTO N1 ALONG N1 TO BEAUFORT WEST, INTO DONKIN STREET, RIGHT INTO VOORTREKKER STREET, INTO R61, ALONG R61 TO ABERDEEN, LEFT ONTO R57 TO GRAAFF REINET, THEN ALONG THE R61 TO QUEENSTOWN, COFIMVABA, TSOMO, NGQAMAKHWE, BUTTERWORTH, IDUTYWA STRAIGHT TO WILLOWVALE AND RETURN.

E97 KHAYELITSHA - MDANTSANE

FROM TAXI RANK AT THE TREK GARAGE IN KHAYELITSHA, INTO LANSDOWNE ROAD, LEFT INTO MEW WAY, RIGHT ONTO N2, ALONG N2 TO PORT ELIZABETH, INTO R72, ALONG R72 TO TAXI RANK IN MDANTSANE AND RETURN ALONG THE SAME ROUTE SUBJECT TO THE CONDITION THAT ON THE FORWARD JOURNEY NO PASSENGERS ARE PICKED -UP AFTER LEAVING KHAYELITSHA AND ON THE RETURN JOURNEY NO PASSENGERS ARE DROPPED-OFF BEFORE REACHING KHAYELITSHA. F61 KHAYELITSHA - TELLE BRIDGE

FROM TAXI RANK AT TREK GARAGE IN LANSDOWNE ROAD KHAYELITSHA, LEFT INTO MEW WAY, LEFT ONTO N2, ALONG N2 TO R300, ONTO R300 TO N1, ONTO N1 TO COLESBERG, RIGHT ONTO R58 TO LADY GREY, RIGHT ONTO R393 TO STERKSPRUIT ONTO PALMIET AT TELLE BRIDGE AND RETURN ALONG THE SAME ROUTE. E20 KHAYELITSHA - TSOLO

FROM TAXI RANK AT THE TREK GARAGE KHAYELITSHA, INTO LANSDOWNE ROAD, LEFT INTO MEW WAY, LEFT ONTO N2, ALONG N2, LEFT ONTO R300 TOWARDS N1, ONTO N1, ALONG N1 TO RICHMOND, RIGHT ONTO R398, ALONG R398 TO MIDDELBURG, ONTO R56, ALONG R56 TO INDWE, RIGHT ONTO R396, ALONG R396 TO TAXI RANK AT TSOLO AND RETURN ALONG THE SAME ROUTE. S52 KHAYELITSHA - EAST LONDON

FROM KHAYELITSHA, LEFT INTO LANSDOWNE ROAD, LEFT INTO MEW WAY, LEFT ONTO N2 OFF-RAMP TO THE R300, ONTO THE N1 PROCERED ALONG THE N1 TO BEAYFORT WEST, RIGHT INTO R61 TOWARDS GRAAF REINET, PEARSTON THROUGH JANSENVILLE, SOMERSET EAST, ADELAIDE, ALICE, FORT BEAUFORT, MADALA, KING WILLIAMS TOWN, BISHO, MDANTSANE, EAST LONDON AND RETURN ALONG THE SAME ROUTE. S37 KHAYELITSHA - EAST LONDON

FROM KHAYELITSHA, LEFT INTO LANSDOWNE ROAD, LEFT INTO MEW WAY, LEFT ONTO N2 OFF-RAMP TO THE R300, ONTO THE N1 PROCEED ALONG THE N1 TO BEAUFORT WEST, RIGHT INTO R61 TOWARDS GRAAF REINET, PEARSON THROUGH JANSENVILLE, SOMERSET EAST, ADELAIDE, ALICE, FORT BEAUFORT, MADALA, KING WILLIAMS TOWN, BISHO, MDANTSANE, EAST LONDON AND RETURN ALONG THE SAME ROUTE. S74 KHAYELITSHA - TELLE BRIDGE

FROM KHAYELITSHA, LEFT INTO LANSDOWNE ROAD, LEFT INTO MEW WAY, LEFT ONTO N2 OFF-RAMP TO THE R300, ONTO THE N1 PROCEED ALONG THE N1 TO BEAUFORT WEST, THREE SISTERS, RICHMOND, HANOVER, COLESBURG, VENTERSTAD, BURGERSDORP, ALIWAL NORTH, LADY GREY, RIGHT ONTO R393 TO STERKSPRUIT, PALMIET AT TELLE BRIDGE AND RETURN. W25 KHAYELITSHA - UMTATA

FROM KHAYELITSHA SITE C LONG DISTANCE MINIBUS TAXI RANK, SITUATED OFF SOLOMON TSHUKU AVENUE, LEFT INTO SOLOMON TSHUKU, LEFT INTO JEPHTA K MASEMOLA ROAD, LEFT ONTO MEW WAY, LEFT ONTO N2 OFF-RAMP ONTO THE N2, PROCEED STRAIGHT ALONG THE N2, RIGHT ONTO R300 OFF-RAMP STRAIGHT ONTO THE R300, RIGHT ONTO N1 OFFRAMP, PROCEED STRAIGHT ONTO THE N1 TOWARDS BEAUFORT WEST, ABERDEEN, GRAAFF-REINET, CRADOCK, SADA, QUEENSTOWN, COFIMVABA, TSOMO, BUTTERWORTH, IDUTYWA, CENTANE, WILLOWVALE TO UMTATA AND RETURN ALONG THE SAME ROUTE.

W24 KHAYELITSHA - UMTATA

FROM KHAYELITSHA SITE C LONG DISTANCE MINIBUS TAXI RANK, SITUATED OFF SOLOMON TSHUKU AVENUE, LEFT INTO SOLOMON TSHUKU, LEFT INTO JEPHTA K MOSEMELA ROAD, LEFT ONTO MEW WAY, LEFT ONTO N2 OFF-RAMP ONTO THE N2, PROCEED STRAIGHT ALONG THE N2, RIGHT ONTO R300 OFF-RAMP STRAIGHT ONTO THE R300, RIGHT ONTO N1 OFFRAMP, PROCEED STRAIGHT ONTO THE N1 0FF-RAMP, PROCEED STRAIGHT ONTO THE N1 TOWARDS BEAUFORT WEST, ABERDEEN, GRAAFF-REINET, CRADOCK, SADA, QUEENSTOWN, COFIMVABA, ENGCOBO TO UMTATA AND RETURN ALONG THE SAME ROUTE.

R30 KHAYELITSHA - UMTATA

FROM KHAYELITHSA LEFT INTO LANSDOWNE ROAD LEFT INTO MEW WAY LEFT ONTO N2 OFF RAMP TO THE R300 ONTO N1 TO BEAUFORT WEST RIGHT ONTO R61 TOWARDS GRAAF REINET, PEARSTON THROUGH JANSENVILLE, SOMERSET EAST, ADELAIDE, ALICE, FORT BEAUFORT, MADALA, KING WILLIAMS TOWN, BISHO, MDANTSANE, EAST LONDON AND RETURN ALONG THE SAME ROUTE. R28 KHAYELITSHA - TSOLO

FROM KHAYELITSHA LEFT INTO LANSDOWNE ROAD LEFT INTO MEW WAY LEFT ONTO N2 OFF RAMP TO THE R300 ONTO N1 TO BEAUFORT WEST INTO DONKIN STREET RIGHT INTO VOORTREKKER ROAD INTO R61 TO ABERDEEN LEFT ONTO R57 TO GRAAF REINET LEFT ONTO N10 TO MIDDELBURG LEFT ONTO R58 TO STEYNBURG, MOLTENO, DORDRECHT, ELLIOT, MACLEAR, TSOLO AND RETURN ALONG THE SAME ROUTE. S75 KHAYELITSHA - UMTATA

FROM KHAYELITSHA, LEFT INTO LANSDOWNE ROAD, LEFT INTO MEW WAY, LEFT ONTO N2 OFF-RAMP TO THE R300, ONTO N1 TO BEAUFORT WEST INTO DONKIN STREET, RIGHT INTO VOORTREKKER ROAD INTO R61 ALONG R61 TO ABERDEEN, LEFT ONTO R57 TO GRAAFF REINET THEN ALONG THE R61 TO QUEENSTOWN, COFIMVABA, ENGCOBO STRAIGHT TO UMTATA AND RETURN. S37 KHAYELITSHA - EAST LONDON

FROM KHAYELITSHA, LEFT INTO LANSDOWNE ROAD, LEFT INTO MEW WAY, LEFT ONTO N2 OFF-RAMP TO THE R300, ONTO THE N1 PROCEED ALONG THE N1 TO BEAUFORT WEST, RIGHT INTO R61 TOWARDS GRAAF REINET, PEARSON THROUGH JANSENVILLE, SOMERSET EAST, ADELAIDE, ALICE, FORT BEAUFORT, MADALA, KING WILLIAMS TOWN, BISHO, MDANTSANE, EAST LONDON AND RETURN ALONG THE SAME ROUTE. S39 KHAYELITSHA - UMTATA

FROM KHAYELITSHA, LEFT INTO LANSDOWNE ROAD, LEFT INTO MEW WAY, LEFT ONTO N2 OFFRAMP TO THE R300, ONTO N1 TO BEAUFORT WEST INTO DONKIN STREET, RIGHT INTO VOORTREKKER ROAD INTO R61 ALONG R61 TO ABERDEEN, LEFT ONTO R57 TO GRAAF REINET THEN ALONG THE R61 TO QUEENSTOWN, COFIMVABA, ENGCOBO STRAIGHT TO UMTATA AND RETURN.

OP.8433947. (2) MTUZULA NOKWANDA N ID NO 6208081133087. (3) DISTRICT: WYNBERG. POSTAL ADDRESS: W182 SITE B, KHAYELITSHA, KHAYELITSHA, 7784. (4) NEW APPLICATION. (5) 1 X 15 PASSENGERS. (6) THE CONVEYANCE OF TAXI PASSENGERS. (7) AUTHORITY: MINIBUS TAXI SERVICES

E79 KUWAIT - HARARE

FROM TAXI RANK IN SITE C KUWAIT, LEFT INTO SOLOMON TSHUKU STREET, LEFT INTO MAPHONGWANA AVENUE, RIGHT INTO LANSDOWNE ROAD, INTO LUZUKO AND DRIFTSAND,

INTO OLD FAURE ROAD, BACK INTO LANSDOWNE ROAD, RIGHT INTO MEW WAY, LEFT INTO PAMA ROAD, RIGHT INTO KUSANA ROAD, RIGHT INTO MAKABENI ROAD, LEFT INTO SPINE ROAD, LEFT INTO NTLAZANE ROAD, RIGHT INTO STEVE BIKO ROAD, LEFT INTO BUKWAYO ROAD, RIGHT INTO NCUMO ROAD, RIGHT INTO FUNZA STREET, INTO KUYASA, INTO WALTER SISULU ROAD, INTO MAKAYA OSCAR MPETHA, INTO TAMBO ROAD, INTO BATANDWA NDONDO ROAD TO HARARE AND RETURN ALONG THE SAME ROUTE. E80 KUWAIT - MAKAZA

FROM TAXI RANK IN SITE C KUWAIT, LEFT INTO SOLOMON TSHUKU STREET, LEFT INTO MAPHONGWANA AVENUE, RIGHT INTO LANSDOWNE ROAD, INTO LUZUKO AND DRIFTSAND, INTO OLD FAURE ROAD, BACK INTO LANSDOWNE ROAD, RIGHT INTO MEW WAY, LEFT INTO PAMA ROAD, RIGHT INTO KUSANA ROAD, RIGHT INTO MAKABENI ROAD, LEFT INTO SPINE ROAD, INTO LWANDLE DRIVE, INTO ALBERTINA SISULU, INTO MONGEZI ROAD, INTO LAWULO, RIGHT INTO LANSDOWNE ROAD, INTO TUTU AVENUE, RIGHT INTO LINDELA ROAD TO MAKAZA AND RETURN ALONG THE SAME ROUTE. E81 KUWAIT - MACASSAR

FROM TAXI RANK IN SITE C KUWAIT, RIGHT INTO SOLOMON TSHUKU STREET, LEFT INTO LANSDOWNE ROAD, RIGHT INTO MEW WAY, LEFT INTO PAMA ROAD, LEFT INTO BONGA DRIVE (M45), INTO SULANI DRIVE, INTO NYATHI AVENUE, INTO LANSDOWNE ROAD, RIGHT INTO FUKUTHA ROAD, INTO CEKECHA ROAD TO MACASSAR AND RETURN ALONG THE SAME ROUTE.

Y86 KHAYELITSHA SITE C - CLAREMONT VIA JAN SMUTS DRIVE

FROM TAXI RANK IN KHAYELITSHA SITE C OFF SOLOMON TSHUKU AVENUE, LEFT INTO JEFF MASEMOLE ROAD, LEFT INTO MEW WAY, LEFT ONTO N2 FREEWAY, LEFT ONTO R300 FREEWAY, RIGHT INTO JAKES GERWEL DRIVE, LEFT INTO GOVAN MBEKI ROAD, RIGHT INTO JAN SMUTS STREET, LEFT INTO TURFHALL ROAD, RIGHT INTO PRINCE ARTHUR ROAD, LEFT INTO IMAM HARON ROAD, LEFT INTO STANHOPE, RIGHT INTO STATION ROAD TO TAXI RANK IN CLAREMONT AND RETURN ALONG THE SAME ROUTE. Y85 KHAYELITSHA SITE C - WYNBERG VIA PLANTATION ROAD

FROM TAXI RANK IN KHAYELITSHA SITE C OFF SOLOMON TSHUKU AVENUE, LEFT INTO JEFF MASEMOLE ROAD, LEFT INTO MEW WAY, LEFT ONTO N2 FREEWAY, LEFT ONTO R300 FREEWAY, RIGHT ONTO JAKES GERWEL DRIVE, LEFT INTO GOVAN MBEKI ROAD, INTO WETTON ROAD, LEFT INTO PLANTATION ROAD, LEFT INTO FERNESS ROAD, LEFT INTO OTTERY ROAD, RIGHT INTO ROSMEAD AVENUE, LEFT INTO WETTON ROAD, LEFT INTO MOROM RAOD TO TAXI RANK AT WYNBERG STATION AND RETURN ALONG WETTON ROAD TO GOVAN MBEKI ROAD, RIGHT INTO DUINEFONTEIN ROAD, LEFT ONTO JAKES GERWEL DRIVE, LEFT INTO R300 CAPE FLATS FREEWAY, RIGHT ONTO N2 FREEWAY, LEFT ONTO MEW WAY OFF-RAMP, RIGHT ONTO MEW WAY, RIGHT INTO JEFF MASEMOLA ROAD, RIGHT INTO SOLOMON TSHUKU AVENUE TO TAXI RANK IN SITE C KHAYELITSHA. X56 KHAYELITSHA - FISH HOEK VIA BLUEROUTE MALL

FROM SITE C TRANSPORT INTERCHANGE SITUATED IN KHAYELITSHA, TURN LEFT INTO GOVAN MBEKI ROAD, RIGHT INTO STEVE BIKO ROAD, LEFT TO SWARTKLIP ROAD, RIGHT TO BADEN POWELL DRIVE AROUND TRAFFIC CIRCLE AT PRINCE GEORGE DRIVE, INTO ROYAL ROAD, INTO BEACH ROAD, INTO ATLANTIC ROAD MUIZENBERG, RIGHT INTO MAIN ROAD, LEFT INTO STEENBERG ROAD, LEFT ONTO SIMON VAN DER STEL (M3), LEFT INTO TOKAI OFF-RAMP, RIGHT INTO TOKAI ROAD TO EMBAYMENT IN TOKAI ROAD, RIGHT INTO MAIN ROAD TO FISH HOEK MAIN ROAD, LEFT INTO BEACH ROAD, LEFT INTO TAXI RANK AT FISH HOEK STATION AND RETURN FROM TAXI RANK FISH HOEK STATION, RIGHT INTO STATION ROAD AND RIGHT INTO MAIN ROAD. 7 KHAYELITSHA - WYNBERG

FROM SITE C KHAYELITSHA VIA LANSDOWNE ROAD, INTO WETTON ROAD, LEFT INTO MORON ROAD TO TAXI RANK AT WYNBERG RAILWAY STATION AND RETURN AS FOLLOWS: INTO CHURCH STREET, RIGHT INTO EGHAM ROAD, RIGHT INTO WETTON ROAD, INTO LANSDOWNE ROAD TO SITE C KHAYELITSHA. 131 KHAYELITSHA - CLAREMONT

FROM TAXI RANK AT KHAYELITSHA, LEFT INTO LANSDOWNE ROAD, ALONG LANSDOWNE

ROAD, RIGHT INTO JAN SMUTS DRIVE, LEFT INTO TURFHALL ROAD, RIGHT INTO PRINCE ARTHUR ROAD, LEFT INTO LANSDOWNE ROAD WHICH BECOMES STANHOPE ROAD, RIGHT INTO STATION ROAD TO TAXI RANK AT CLAREMONT RAILWAY STATION AND RETURN ALONG THE SAME ROUTE. J06 KHAYELITSHA - FISH HOEK

FROM SITE C TAXI RANK, TURN LEFT INTO LANSDOWNE ROAD, RIGHT INTO STEVE BIKO ROAD, LEFT TO SWARTKLIP ROAD, RIGHT TO BADEN POWELL DRIVE AROUND TRAFFIC CIRCLE AT PRINCE GEORGE DRIVE, INTO ROYAL ROAD, INTO BEACH ROAD INTO ATLANTIC ROAD MUIZENBERG, LEFT INTO MAIN ROAD TO FISH HOEK MAIN ROAD, LEFT INTO SURRAY, INTO BEACH ROAD, LEFT INTO TAXI RANK AT FISH HOEK STATION AND RETURN FROM TAXI RANK FISH HOEK STATION, RIGHT INTO STATION ROAD AND RIGHT INTO MAIN ROAD TO KHAYELITSHA TRANS VERSING THE SAME ROUTE ON THE RETURN JOURNEY SUBJECT TO THE FOLLOWING CONDITION: NO PICKING UP OF PASSENGERS AFTER LEAVING THE TAXI RANK ON THE FORWARD AND RETURN JOURNEY AND NO RANKING.

X58 MFULENI - KUILSRIVER CBD

FROM MFULENI PTI, RIGHT INTO MAIN STREET, LEFT INTO EERSTERIVER WAY, LEFT INTO WIMBLEDON ROAD, RIGHT INTO SCHOOL ROAD, LEFT INTO RANGE ROAD, RIGHT INTO STATION ROAD, RIGHT INTO RANGE ROAD, RIGHT INTO STELLENBOSCH ARTERIAL, WHICH BECOMES POLKADRAAI DRIVE, TO STELLENBOSCH KLOOF ROAD, BACK ONTO POLKADRAAI DRIVE, RIGHT INTO VAN RIEBEECK ROAD, LEFT INTO COMPAGNE STREET, LEFT INTO FABRIEK STREET, WHICH BECOMES MURRAY STREET, RIGHT INTO DE KUILEN STREET, LEFT INTO CARINUS ROAD, RIGHT INTO NOOIENSFONTEIN ROAD, LEFT INTO VAN RIEBEECK ROAD, RIGHT INTO ANNENDALE ROAD, LEFT INTO BOSMAN ROAD, RIGHT INTO PIONEER STREET, LEFT INTO LANGEHOVEN STREET, RIGHT INTO GLADIOLI CRESCENT, LEFT INTO COBIA STREET AND RETURN ALONG THE SAME ROUTE. E9 KHAYELITSHA - EAST LONDON

FROM TAXI RANK AT THE TREK GARAGE IN KHAYELITSHA, INTO LANSDOWNE ROAD, LEFT INTO MEW WAY, RIGHT ONTO N2, ALONG N2 TO KING WILLIAMS TOWN, ALONG N2 TO THE AMALINDA OFF-RAMP IN EAST LONDON, PROCEED ALONG THE OFF-RAMP TO THE STOP STREET, TURN RIGHT INTO VOORTREKKER ROAD AND PROCEED ALONG VOORTREKKER ROAD WHICH BECOMES AMALINDA MAIN ROAD TO THE FRERE HOSPITAL, TURN RIGHT INTO LENNOX ROAD AND PROCEED TO THE 4 WAY STOP AT THE ORIENTAL PLAZA, PROCEED ALONG MILNER ROAD TO THE STOP STREET, TURN RIGHT INTO ST. JOHN'S ROAD TO THE ROBOT, THEN TURN LEFT INTO NORTH WEST EXPRESS WAY, PROCEED ALONG NORTH WEST EXPRESS WAY WHICH BECOMES BUFFALO STREET, TURN INTO EAST LONDON TAXI CITY RANK AND RETURN. E8 KHAYELITSHA - EAST LONDON

EO KHATELIISHA - EAST LUNDUN

FROM TAXI RANK AT THE TREK GARAGE IN KHAYELITSHA, INTO LANSDOWNE ROAD, LEFT INTO MEW WAY, RIGHT ONTO N2, ALONG N2 TO PORT ELIZABETH, INTO R72, ALONG R72 TO TAXI RANK IN EAST LONDON AND RETURN ALONG THE SAME ROUTE. M39 KHAYELITSHA - EAST LONDON

FROM KHAYELITSHA VIA SOMERSET WEST, SWELLENDAM, RIVERSDALE, GEORGE, KNYSNA, HUMANSDORP, PORT ELIZABETH, GRAHAMSTOWN, PEDDIE, KING WILLIAM'S TOWN TO EAST LONDON AND RETURN SUBJECT TO THE CONDITION THAT NO PERSONS MAY BE PICKED UP ON THE FORWARD JOURNEY AFTER LEAVING KHAYELITSHA AND ON THE RETURN JOURNEY NO PERSONS TO BE PICKED UP AFTER LEAVING EAST LONDON AND NOT SET DOWN BEFORE REACHING KHAYELITSHA.

O64 KHAYELITSHA - EAST LONDON

FROM KHAYELITSHA, LEFT INTO MEW WAY, RIGHT ONTO N2, PAST SOMERSET WEST, GRABOUW, CALEDON, SWELLENDAM, RIVERSDALE, GEORGE, KNYSNA, HUMANSDORP, PORT ELIZABETH, GRAHAMSTOWN, FORT BEAUFORT, ALICE, KING WILLIAMS TOWN, MDANTSANE TO EAST LONDON AND RETURN THE SAME ROUTE. M41 KHAYELITSHA - EAST LONDON

FROM KHAYELITSHA VIA PAARL, WORCESTER, TOUWSRIVER, LAINGSBURG, LEEU GAMKA,

BEAUFORT WEST, ABERDEEN, PEARSTON, SOMERSET EAST, COOKHOUSE, ADELAIDE, FORT BEAUFORT TO MDALA AND FROM TANDALA TO EAST LONDON VIA KING WILLIAM'S TOWN AND RETURN SUBJECT TO THE CONDITION THAT NO PERSONS MAY BE PICKED UP ON THE FORWARD JOURNEY AFTER LEAVING KHAYELITSHA AND ON THE RETURN JOURNEY NO PERSONS MAY BE SET DOWN BEFORE REACHING KHAYELITSHA. 536 KHAYELITSHA - UMTATA

FROM THE TREK GARAGE IN LANSDOWNE ROAD KHAYELITSHA, LEFT INTO MEW WAY, LEFT ONTO N2, LEFT ONTO R300, ONTO N1, ALONG N1 UNTIL BEAUFORT WEST, RIGHT INTO R61, ALONG R61 UNTIL UMTATA, R61 BECOMES MAIN ROAD UMTATA TO TAXI RANK IN MAIN ROAD UMTATA AND RETURN ALONG THE SAME ROUTE. 537 KHAYELITSHA - EAST LONDON

FROM THE TREK GARAGE IN LANSDOWNE ROAD KHAYELITSHA, LEFT INTO MEW WAY, LEFT ONTO N2, LEFT ONTO R300, ONTO N1, ALONG N1 UNTIL BEAUFORT WEST, RIGHT INTO R61, ALONG R61 TOWARDS GRAAFF REINETTE, TURN RIGHT TO PORT ELIZABETH, THROUGH JANSENVILLE, SOMERSET EAST, ADELAIDE, FORT BEAUFORT, MADALA, ALICE, KING WILLIAMS TOWN TO EAST LONDON AND RETURN ALONG THE SAME ROUTE. F55 KHAYELITSHA - KING WILLIAMS TOWN

FROM TAXI RANK AT THE TREK GARAGE IN KHAYELITSHA, INTO LANSDOWNE ROAD, LEFT INTO MEW WAY, RIGHT ONTO N2, ALONG N2 TO KING WILLIAMSTOWN AND RETURN ALONG THE SAME ROUTE.

L79 KHAYELITSHA - LADY FRERE

FROM TAXI RANK AT THE TREK GARAGE IN LANSDOWNE ROAD KHAYELITSHA, LEFT INTO MEW WAY, LEFT ONTO R300, ONTO N1 ALONG N1 TO BEAUFORT WEST INTO DONKIN STREET, RIGHT INTO VOORTREKKER STREET, INTO R61, ALONG R61 TO ABERDEEN, LEFT ONTO R57 TO GRAAF REINET, THEN ALONG THE R61 TO QUEENSTOWN, STRAIGHT TO LADY FRERE AND RETURN THE SAME ROUTE. L80 KHAYELITSHA - WILLOWVALE

FROM TAXI RANK AT THE TREK GARAGE IN LANSDOWNE ROAD KHAYELITSHA, LEFT INTO MEW WAY, LEFT ONTO R300, ONTO N1 ALONG N1 TO BEAUFORT WEST, INTO DONKIN STREET, RIGHT INTO VOORTREKKER STREET, INTO R61, ALONG R61 TO ABERDEEN, LEFT ONTO R57 TO GRAAFF REINET, THEN ALONG THE R61 TO QUEENSTOWN, COFIMVABA, TSOMO, NGQAMAKHWE, BUTTERWORTH, IDUTYWA STRAIGHT TO WILLOWVALE AND RETURN.

M51 KHAYELITSHA - MATATIELE

FROM TAXI RANK AT THE TREK GARAGE IN LANSDOWNE ROAD KHAYELITSHA, LEFT INTO MEW-WAY, LEFT ONTO R300, ONTO N1 ALONG N1 TO BEAUFORT WEST, INTO DONKIN STREET, RIGHT INTO VOORTREKKER STREET, INTO R61 TO ABERDEEN, LEFT ONTO R57 TO GRAAFF REINET, LEFT ONTO N10 TO MIDDELBURG, LEFT ONTO R58 TO STEYNSBURG, MOLTENO, DORDRECHT, ELLIOT, INDWE, MACLAER, MOUNT FLETCHER STRAIGHT TO MATATIELE AND RETURN THE SAME ROUTE. M44 KHAYELITSHA - MATATIELE

FROM THE TAXI RANK AT THE TREK GARAGE IN LANSDOWNE ROAD KHAYELITSHA, LEFT INTO MEW WAY, LEFT ONTO R300, ONTO N1 ALONG N1 TO BEAUFORT WEST, INTO DONKIN STREET, RIGHT INTO VOORTREKKER STREET, ONTO R61 TO ABERDEEN, LEFT ONTO R57 TO GRAAF REINETT, LEFT ONTO N10 TO MIDDELBURG, LEFT ONTO R58 TO STEYNSBURG, MOLTENO, DORDRECHT, ELLIOT, INDWE, MACLEAR, MOUNT FLETCHER STRAIGHT TO MATATIELE AND RETURN THE SAME ROUTE. E98 KHAYELITSHA - UMTATA

FROM THE TAXI RANK AT THE TREK GARAGE IN LANSDOWNE ROAD KHAYELITSHA, LEFT INTO MEW WAY, LEFT ONTO R300, ONTO N1, ALONG N1 TO BEAUFORT WEST, INTO DONKIN STREET, RIGHT INTO VOORTREKKER STREET, INTO R61, ALONG R61 TO ABERDEEN, LEFT ONTO R57 TO GRAAFF REINET, THEN ALONG THE R61 TO QUEENSTOWN, RIGHT INTO ROBERTSON ROAD, RIGHT INTO CALDERWOOD STREET TO TAXI RANK IN CALDERWOOD STREET QUEENSTOWN, INTO R61 TO TAXI RANK IN UMTATA AND RETURN

ALONG THE SAME ROUTE. E99 KHAYELITSHA - MDANTSANE

FROM THE TREK GARAGE IN LANSDOWNE ROAD KHAYELITSHA, LEFT INTO MEW WAY, LEFT ONTO N2, LEFT ONTO R300, ONTO N1, ALONG N1 TO BEAUFORT WEST, RIGHT INTO R61, ALONG R61 TOWARDS GRAAFF REINETTE, TURN RIGHT TO PORT ELIZABETH, THROUGH JANSENVILLE, SOMERSET EAST, ADELAIDE, FORT BEAUFORT, MADALA, ALICE, KING WILLIAMS TOWN TO MDANTSANE AND RETURN ALONG THE SAME ROUTE SUBJECT TO THE CONDITION THAT ON THE FORWARD JOURNEY NO PASSENGERS ARE PICKED -UP AFTER LEAVING KHAYELITSHA AND ON THE RETURN JOURNEY NO PASSENGERS ARE DROPPED-OFF BEFORE REACHING KHAYELITSHA. O60 KHAYELITSHA - MDANTSANE

FROM KHAYELITSHA LEFT INTO MEW WAY, LEFT ONTO R300, RIGHT ONTO N1 ALONG N1 TO BEAUFORT WEST RIGHT ONTO R61 TO ABERDEEN, RIGHT ONTO R63 TO KEISKAMMAHOEK, PROCEED ALONG R352 TO TANDALA, LEFT ONTO N2 TO KING WILLIAMS TOWN, RIGHT INTO WELLINGTON STREET TO TAXI RANK IN KING WILLIAMS TOWN, MDANTSANE AND RETURN THE SAME ROUTE. O61 KHAYELITSHA - MDANTSANE

FROM KHAYELITSHA LEFT INTO MEW WAY, RIGHT ONTO N2, PAST SOMERSET WEST, GRABOUW, CALEDON, SWELLENDAM, RIVERSDALE, GEORGE, KNYSNA, HUMANSDORP, PORT ELIZABETH, GRAHAMSTOWN TO FISH RIVER NEAR PEDDIE AND RAY TO KING WILLIAMS TOWN MDANTSANE AND RETURN THE SAME ROUTE. 062 KHAYELITSHA - UMTATA

FROM KHAYELITSHA, LEFT ONTO R300, ONTO N1 ALONG N1 TO BEAUFORT WEST, RIGHT ONTO R61 TOWARDS GRAAF REINET, PEARSTON, THROUGH JANSENVILLE, SOMERSET EAST, ADELAIDE, FORT BEAUFORT, MADALA, ALICE, KING WILLIAMS TOWN, BISHO, KOMGA, BUTTERWORTH, IDUTYWA, UMTATA AND RETURN THE SAME ROUTE. O63 KHAYELITSHA - QUEENSTOWN

FROM KHAYELITSHA, LEFT ONTO R300 ONTO N1, ALONG N1 TO BEAUFORT WEST, RIGHT INTO R61 TOWARDS GRAAF REINET, PEARSTON THROUGH JANSENVILLE, SOMERSET EAST, ADELAIDE, FORT BEAUFORT, TURN LEFT SEYMOUR, SADA, WHITTLESEA, CATHCART, QUEENSTOWN AND RETURN THE SAME ROUTE. C38 KHAYELITSHA - QUEENSTOWN

FROM THE TAXI RANK AT THE TREK GARAGE IN LANSDOWNE ROAD KHAYELITSHA, LEFT INTO MEW WAY, LEFT ONTO R300, ONTO N1, ALONG N1 TO BEAUFORT WEST, INTO DONKIN STREET, RIGHT INTO VOORTREKKER STREET, INTO R61, ALONG R61 TO ABERDEEN, LEFT ONTO R57 TO GRAAFF REINET, THEN ALONG THE R61 TO QUEENSTOWN, RIGHT INTO ROBERTSON ROAD, RIGHT INTO CALDERWOOD STREET TO TAXI RANK IN CALDERWOOD STREET QUEENSTOWN AND RETURN ALONG THE SAME ROUTE. F44 KHAYELITSHA - IDUTYWA

FROM TAXI RANK AT TREK GARAGE IN LANSDOWNE ROAD KHAYELITSHA, LEFT INTO MEW

WAY, LEFT ONTO N2, ALONG N2 TO R300, ONTO R300 TO N1, ONTO N1 TO WORCESTER, RIGHT ONTO R60 THROUGH ROBERTSON AND ASHTON, RIGHT TO SWELLENDAM, LEFT ONTO N2, ALONG N2 TO COLCHESTER, RIGHT INTO R72 TO EAST LONDON, LEFT ONTO N2 TO IDUTYWA AND RETURN ALONG THE SAME ROUTE. L80 KHAYELITSHA - WILLOWVALE

FROM TAXI RANK AT THE TREK GARAGE IN LANSDOWNE ROAD KHAYELITSHA, LEFT INTO MEW WAY, LEFT ONTO R300, ONTO N1 ALONG N1 TO BEAUFORT WEST, INTO DONKIN STREET, RIGHT INTO VOORTREKKER STREET, INTO R61, ALONG R61 TO ABERDEEN, LEFT ONTO R57 TO GRAAFF REINET, THEN ALONG THE R61 TO QUEENSTOWN, COFIMVABA, TSOMO, NGQAMAKHWE, BUTTERWORTH, IDUTYWA STRAIGHT TO WILLOWVALE AND RETURN.

E97 KHAYELITSHA - MDANTSANE

FROM TAXI RANK AT THE TREK GARAGE IN KHAYELITSHA, INTO LANSDOWNE ROAD, LEFT

INTO MEW WAY, RIGHT ONTO N2, ALONG N2 TO PORT ELIZABETH, INTO R72, ALONG R72 TO TAXI RANK IN MDANTSANE AND RETURN ALONG THE SAME ROUTE SUBJECT TO THE CONDITION THAT ON THE FORWARD JOURNEY NO PASSENGERS ARE PICKED -UP AFTER LEAVING KHAYELITSHA AND ON THE RETURN JOURNEY NO PASSENGERS ARE DROPPED-OFF BEFORE REACHING KHAYELITSHA. F61 KHAYELITSHA - TELLE BRIDGE

FROM TAXI RANK AT TREK GARAGE IN LANSDOWNE ROAD KHAYELITSHA, LEFT INTO MEW WAY, LEFT ONTO N2, ALONG N2 TO R300, ONTO R300 TO N1, ONTO N1 TO COLESBERG, RIGHT ONTO R58 TO LADY GREY, RIGHT ONTO R393 TO STERKSPRUIT ONTO PALMIET AT TELLE BRIDGE AND RETURN ALONG THE SAME ROUTE. E20 KHAYELITSHA - TSOLO

FROM TAXI RANK AT THE TREK GARAGE KHAYELITSHA, INTO LANSDOWNE ROAD, LEFT INTO MEW WAY, LEFT ONTO N2, ALONG N2, LEFT ONTO R300 TOWARDS N1, ONTO N1, ALONG N1 TO RICHMOND, RIGHT ONTO R398, ALONG R398 TO MIDDELBURG, ONTO R56, ALONG R56 TO INDWE, RIGHT ONTO R396, ALONG R396 TO TAXI RANK AT TSOLO AND RETURN ALONG THE SAME ROUTE.

S52 KHAYELITSHA - EAST LONDON

FROM KHAYELITSHA, LEFT INTO LANSDOWNE ROAD, LEFT INTO MEW WAY, LEFT ONTO N2 OFF-RAMP TO THE R300, ONTO THE N1 PROCERED ALONG THE N1 TO BEAYFORT WEST, RIGHT INTO R61 TOWARDS GRAAF REINET, PEARSTON THROUGH JANSENVILLE, SOMERSET EAST, ADELAIDE, ALICE, FORT BEAUFORT, MADALA, KING WILLIAMS TOWN, BISHO, MDANTSANE, EAST LONDON AND RETURN ALONG THE SAME ROUTE. S37 KHAYELITSHA - EAST LONDON

FROM KHAYELITSHA, LEFT INTO LANSDOWNE ROAD, LEFT INTO MEW WAY, LEFT ONTO N2 OFF-RAMP TO THE R300, ONTO THE N1 PROCEED ALONG THE N1 TO BEAUFORT WEST, RIGHT INTO R61 TOWARDS GRAAF REINET, PEARSON THROUGH JANSENVILLE, SOMERSET EAST, ADELAIDE, ALICE, FORT BEAUFORT, MADALA, KING WILLIAMS TOWN, BISHO, MDANTSANE, EAST LONDON AND RETURN ALONG THE SAME ROUTE. S74 KHAYELITSHA - TELLE BRIDGE

FROM KHAYELITSHA, LEFT INTO LANSDOWNE ROAD, LEFT INTO MEW WAY, LEFT ONTO N2 OFF-RAMP TO THE R300, ONTO THE N1 PROCEED ALONG THE N1 TO BEAUFORT WEST, THREE SISTERS, RICHMOND, HANOVER, COLESBURG, VENTERSTAD, BURGERSDORP, ALIWAL NORTH, LADY GREY, RIGHT ONTO R393 TO STERKSPRUIT, PALMIET AT TELLE BRIDGE AND RETURN. W25 KHAYELITSHA - UMTATA

W25 KHATEEH SHA-C

FROM KHAYELITSHA SITE C LONG DISTANCE MINIBUS TAXI RANK, SITUATED OFF SOLOMON TSHUKU AVENUE, LEFT INTO SOLOMON TSHUKU, LEFT INTO JEPHTA K MASEMOLA ROAD, LEFT ONTO MEW WAY, LEFT ONTO N2 OFF-RAMP ONTO THE N2, PROCEED STRAIGHT ALONG THE N2, RIGHT ONTO R300 OFF-RAMP STRAIGHT ONTO THE R300, RIGHT ONTO N1 OFFRAMP, PROCEED STRAIGHT ONTO THE N1 TOWARDS BEAUFORT WEST, ABERDEEN, GRAAFF-REINET, CRADOCK, SADA, QUEENSTOWN, COFIMVABA, TSOMO, BUTTERWORTH, IDUTYWA, CENTANE, WILLOWVALE TO UMTATA AND RETURN ALONG THE SAME ROUTE.

W24 KHAYELITSHA - UMTATA

FROM KHAYELITSHA SITE C LONG DISTANCE MINIBUS TAXI RANK, SITUATED OFF SOLOMON TSHUKU AVENUE, LEFT INTO SOLOMON TSHUKU, LEFT INTO JEPHTA K MOSEMELA ROAD, LEFT ONTO MEW WAY, LEFT ONTO N2 OFF-RAMP ONTO THE N2, PROCEED STRAIGHT ALONG THE N2, RIGHT ONTO R300 OFF-RAMP STRAIGHT ONTO THE R300, RIGHT ONTO N1 OFFRAMP, PROCEED STRAIGHT ONTO THE N1 0FF-RAMP, PROCEED STRAIGHT ONTO THE N1 TOWARDS BEAUFORT WEST, ABERDEEN, GRAAFF-REINET, CRADOCK, SADA, QUEENSTOWN, COFIMVABA, ENGCOBO TO UMTATA AND RETURN ALONG THE SAME ROUTE.

R30 KHAYELITSHA - UMTATA

FROM KHAYELITHSA LEFT INTO LANSDOWNE ROAD LEFT INTO MEW WAY LEFT ONTO N2

OFF RAMP TO THE R300 ONTO N1 TO BEAUFORT WEST RIGHT ONTO R61 TOWARDS GRAAF REINET, PEARSTON THROUGH JANSENVILLE, SOMERSET EAST, ADELAIDE, ALICE, FORT BEAUFORT, MADALA, KING WILLIAMS TOWN, BISHO, MDANTSANE, EAST LONDON AND RETURN ALONG THE SAME ROUTE. **R28 KHAYELITSHA - TSOLO** FROM KHAYELITSHA LEFT INTO LANSDOWNE ROAD LEFT INTO MEW WAY LEFT ONTO N2 OFF RAMP TO THE R300 ONTO N1 TO BEAUFORT WEST INTO DONKIN STREET RIGHT INTO VOORTREKKER ROAD INTO R61 TO ABERDEEN LEFT ONTO R57 TO GRAAF REINET LEFT ONTO N10 TO MIDDELBURG LEFT ONTO R58 TO STEYNBURG, MOLTENO, DORDRECHT, ELLIOT, MACLEAR, TSOLO AND RETURN ALONG THE SAME ROUTE. S75 KHAYELITSHA - UMTATA FROM KHAYELITSHA, LEFT INTO LANSDOWNE ROAD, LEFT INTO MEW WAY, LEFT ONTO N2 OFF-RAMP TO THE R300, ONTO N1 TO BEAUFORT WEST INTO DONKIN STREET, RIGHT INTO VOORTREKKER ROAD INTO R61 ALONG R61 TO ABERDEEN, LEFT ONTO R57 TO GRAAFF REINET THEN ALONG THE R61 TO QUEENSTOWN, COFIMVABA, ENGCOBO STRAIGHT TO UMTATA AND RETURN. S37 KHAYELITSHA - EAST LONDON FROM KHAYELITSHA, LEFT INTO LANSDOWNE ROAD, LEFT INTO MEW WAY, LEFT ONTO N2 OFF-RAMP TO THE R300, ONTO THE N1 PROCEED ALONG THE N1 TO BEAUFORT WEST. RIGHT INTO R61 TOWARDS GRAAF REINET, PEARSON THROUGH JANSENVILLE, SOMERSET EAST, ADELAIDE, ALICE, FORT BEAUFORT, MADALA, KING WILLIAMS TOWN, BISHO, MDANTSANE, EAST LONDON AND RETURN ALONG THE SAME ROUTE. S39 KHAYELITSHA - UMTATA FROM KHAYELITSHA, LEFT INTO LANSDOWNE ROAD, LEFT INTO MEW WAY, LEFT ONTO N2 OFFRAMP TO THE R300, ONTO N1 TO BEAUFORT WEST INTO DONKIN STREET, RIGHT INTO VOORTREKKER ROAD INTO R61 ALONG R61 TO ABERDEEN, LEFT ONTO R57 TO GRAAF REINET THEN ALONG THE R61 TO QUEENSTOWN, COFIMVABA, ENGCOBO STRAIGHT TO UMTATA AND RETURN. OP.8433948. (2) GEORGE ASHNA KYLA AK ID NO 7810160077082. (3) DISTRICT: PIKETBERG. POSTAL ADDRESS: 14 SUIKERKAN STREET, PIKETBERG, PIKETBERG, 7320. (4) NEW APPLICATION. (5) 1 X 5 PASSENGERS. (6) THE CONVEYANCE OF OTHER. (7) AUTHORITY: SCHOLAR SERVICE FROM THEIR PLACES OF RESIDENCE IN PIKETBERG TO THEIR SCHOOL NAMELY STEYNVILLE PRIMARY AND RETURN ALONG THE SAME ROUTE. TIMETABLE: MORNING:06:30 - 07:30 AFTERNOON:12:30 - 14:30 OP.8433949. (2) RAZAK SHUTTLE SERVICES ID NO 201419754507. (3) DISTRICT: CAPE TOWN. POSTAL ADDRESS: 17 LEVER STREET, WALMER ESTATE, WALMER ESTATE, 7925. (4) NEW APPLICATION. (5) 1 X 8 PASSENGERS. (6) THE CONVEYANCE OF OTHER. (7) AUTHORITY: STAFF SERVICE THE CONVEYANCE OF STAFF FROM THEIR PLACES OF RESIDENCE IN THE WESTERN CAPE TO THEIR PLACE OF EMPLOYMENT AT KELVIN GROVE CLUB IN NEWLANDS AND RETURN ALONG THE SAME ROUTE. ROUTE 1(KHAYELITSHA) DRIFTSANDS, MANDALAY, KKWEZI PARK, SITE B, KHAYELITSHA SECTION A-J, TOWN 2,MAKHAYA,MAKHAZA,MANDELA PARK,ELITHA PARK,KANENE,KHUYASA,HARERE,ZWEZWE. ROUTE 2(PHILLIPI /DELFT) PHILLIPI,NYANGA,CROSS ROADS,BETTER LIFE,LOWER CROSS ROADS,SUBURBAN BLISS, LEIDEN, THE HAGUE, ROOSENDAL, EINDHOVEN, WESBANK, MFULENI, GUGULETHU (SECTION 1-2), NEW CROSS ROADS, THAMBO SQUARE. ROUTE 3(STEENBERG)

CLAREMONT, ROSEBANK, KENILWORTH, WYNBERG, PLUMSTEAD, OTTERY, PARKWOOD, LOTUS RIVER,ZEEKOEVLEI,GRASSY PARK,RETREAT,HEATHFIELD,CAFDA,DIEP RIVER,LAVENDER HILL, SEAWIND, CAPRICORN, STEENBERG, MUIZENBERG, SOUTHFIELD. ROUTE 4(MITCHELL'S PLAIN/MANENBERG) LANSDOWNE, COLORADO PARK, HANOVER PARK, SURREY ESTATE, MANENBERG, TAMBO SQUARE, SHERWOOD PARK, SAMORA MACHEL, THE LEAGUS, WOODLANDS, LENTEGEUR, PORTLANDS, BEACON VALLEY, WESTRIDGE, EASTRIDGE, ROCKLANDS, TAFELSIG, BAYVIEW, STANDFONTEIN, PELICAN PARK, PELICAN HEIGHTS, EAGLE PARK, SIQALO, BROWNS FARM, PHILLIPI HORTICULTURE, KENWYN/WETTON. ROUTE 5(LANGA) RONDEBOSCH, MOWBRAY, SYBRAND PARK, ATHLONE, KEWTOWN, SILVERTOWN, BRIDGETOWN, RYLANDS, HEIDEVELD, WELCOME ESTATE, VANGUARD ESTATE, GUGULETHU/SECTION 3, MONTANA, CHARLESVILLE, BONTHEUWEL, VALHALLA PARK, PINELANDS, MAITLAND, BROOKLYN, SALT RIVER,WOODSTOCK,OBSERVATORY,CAPE TOWN CENTRAL,LANGA,GOODWOOD,ELSIES RIVER, RUITEWAGHT. TIME TABLE MORNING - PICK-UP: 03H00 - 06H30 EVENING - DROP-OFF: 19H00 - 03H00 CHARTER SERVICES FROM HOLDER'S PLACE OF BUSINESS SITUATED AT 17 LEVER STREET, WALMER ESTATE, CAPE TOWN TO POINTS WITHIN THE REPUBLIC OF SOUTH AFRICA AND RETURN ALONG THE SAME ROUTE. OP.8433950. (2) RAZAK SHUTTLE SERVICES ID NO 201419754507. (3) DISTRICT: CAPE TOWN. POSTAL ADDRESS: 17 LEVER STREET, WALMER ESTATE, WALMER ESTATE, 7925. (4) NEW APPLICATION. (5) 1 X 13 PASSENGERS. (6) THE CONVEYANCE OF OTHER. (7) AUTHORITY: CHARTER SERVICE FROM THEIR PLACE OF BUSINESS SITUATED AT NUMBER 17 LEVER STREET, WALMER ESTATE, CAPE TOWN TO POINTS WITHIN THE REPUBLIC OF SOUTH AFRICA AND RETURN. STAFF SERVICE THE CONVEYANCE OF STAFF FROM THEIR PLACES OF RESIDENCE IN THE WESTERN CAPE TO THEIR PLACE OF EMPLOYMENT AT KELVIN GROVE CLUB IN NEWLANDS AND RETURN ALONG THE SAME ROUTE. ROUTE 1(KHAYELITSHA) DRIFTSANDS, MANDALAY, KKWEZI PARK, SITE B, KHAYELITSHA SECTION A-J, TOWN 2,MAKHAYA,MAKHAZA,MANDELA PARK,ELITHA PARK,KANENE,KHUYASA,HARERE,ZWEZWE. ROUTE 2(PHILLIPI /DELFT) PHILLIPI,NYANGA,CROSS ROADS,BETTER LIFE,LOWER CROSS ROADS,SUBURBAN BLISS, LEIDEN, THE HAGUE, ROOSENDAL, EINDHOVEN, WESBANK, MFULENI, GUGULETHU (SECTION 1-2), NEW CROSS ROADS, THAMBO SQUARE. ROUTE 3(STEENBERG) CLAREMONT, ROSEBANK, KENILWORTH, WYNBERG, PLUMSTEAD, OTTERY, PARKWOOD, LOTUS RIVER,ZEEKOEVLEI,GRASSY PARK,RETREAT,HEATHFIELD,CAFDA,DIEP RIVER,LAVENDER HILL, SEAWIND, CAPRICORN, STEENBERG, MUIZENBERG, SOUTHFIELD. ROUTE 4(MITCHELL'S PLAIN/MANENBERG) LANSDOWNE, COLORADO PARK, HANOVER PARK, SURREY ESTATE, MANENBERG, TAMBO SQUARE, SHERWOOD PARK, SAMORA MACHEL, THE LEAGUS, WOODLANDS, LENTEGEUR, PORTLANDS, BEACON VALLEY, WESTRIDGE, EASTRIDGE, ROCKLANDS, TAFELSIG, BAYVIEW, STANDFONTEIN, PELICAN PARK, PELICAN HEIGHTS, EAGLE PARK, SIQALO, BROWNS FARM, PHILLIPI HORTICULTURE, KENWYN/WETTON. ROUTE 5(LANGA)

RONDEBOSCH, MOWBRAY, SYBRAND PARK, ATHLONE, KEWTOWN, SILVERTOWN, BRIDGETOWN, RYLANDS, HEIDEVELD, WELCOME ESTATE, VANGUARD ESTATE, GUGULETHU/SECTION 3, MONTANA, CHARLESVILLE, BONTHEUWEL, VALHALLA PARK, PINELANDS, MAITLAND, BROOKLYN, SALT RIVER, WOODSTOCK, OBSERVATORY, CAPE TOWN CENTRAL, LANGA, GOODWOOD, ELSIES RIVER, RUITEWAGHT. TIME TABLE MORNING - PICK-UP: 03H00 - 06H30 EVENING - DROP-OFF: 19H00 - 03H00 OP.8433951. (2) RAZAK SHUTTLE SERVICES ID NO 201419754507. (3) DISTRICT: CAPE TOWN. POSTAL ADDRESS: 17 LEVER STREET, WALMER ESTATE, WALMER ESTATE, 7925. (4) NEW APPLICATION. (5) 1 X 9 PASSENGERS. (6) THE CONVEYANCE OF OTHER. (7) AUTHORITY: CHARTER SERVICE FROM THEIR PLACE OF BUSINESS SITUATED AT NUMBER 17 LEVER STREET, WALMER ESTATE, CAPE TOWN TO POINTS WITHIN THE REPUBLIC OF SOUTH AFRICA AND RETURN. STAFF SERVICE THE CONVEYANCE OF STAFF FROM THEIR PLACES OF RESIDENCE IN THE WESTERN CAPE TO THEIR PLACE OF EMPLOYMENT AT KELVIN GROVE CLUB IN NEWLANDS AND RETURN ALONG THE SAME ROUTE. ROUTE 1(KHAYELITSHA) DRIFTSANDS, MANDALAY, KKWEZI PARK, SITE B, KHAYELITSHA SECTION A-J, TOWN 2,MAKHAYA,MAKHAZA,MANDELA PARK,ELITHA PARK,KANENE,KHUYASA,HARERE,ZWEZWE. ROUTE 2(PHILLIPI /DELFT) PHILLIPI,NYANGA,CROSS ROADS,BETTER LIFE,LOWER CROSS ROADS,SUBURBAN BLISS, LEIDEN, THE HAGUE, ROOSENDAL, EINDHOVEN, WESBANK, MFULENI, GUGULETHU (SECTION 1-2), NEW CROSS ROADS, THAMBO SQUARE. ROUTE 3(STEENBERG) CLAREMONT, ROSEBANK, KENILWORTH, WYNBERG, PLUMSTEAD, OTTERY, PARKWOOD, LOTUS RIVER,ZEEKOEVLEI,GRASSY PARK,RETREAT,HEATHFIELD,CAFDA,DIEP RIVER,LAVENDER HILL, SEAWIND, CAPRICORN, STEENBERG, MUIZENBERG, SOUTHFIELD. ROUTE 4(MITCHELL'S PLAIN/MANENBERG) LANSDOWNE, COLORADO PARK, HANOVER PARK, SURREY ESTATE, MANENBERG, TAMBO SQUARE, SHERWOOD PARK, SAMORA MACHEL, THE LEAGUS, WOODLANDS, LENTEGEUR, PORTLANDS, BEACON VALLEY, WESTRIDGE, EASTRIDGE, ROCKLANDS, TAFELSIG, BAYVIEW, STANDFONTEIN, PELICAN PARK, PELICAN HEIGHTS, EAGLE PARK, SIQALO, BROWNS FARM, PHILLIPI HORTICULTURE, KENWYN/WETTON. ROUTE 5(LANGA) RONDEBOSCH, MOWBRAY, SYBRAND PARK, ATHLONE, KEWTOWN, SILVERTOWN, BRIDGETOWN, RYLANDS, HEIDEVELD, WELCOME ESTATE, VANGUARD ESTATE, GUGULETHU/SECTION 3, MONTANA, CHARLESVILLE, BONTHEUWEL, VALHALLA PARK, PINELANDS, MAITLAND, BROOKLYN, SALT RIVER,WOODSTOCK,OBSERVATORY,CAPE TOWN CENTRAL,LANGA,GOODWOOD,ELSIES RIVER, RUITEWAGHT. TIME TABLE MORNING - PICK-UP: 03H00 - 06H30 EVENING - DROP-OFF: 19H00 - 03H00 OP.8433952. (2) RAZAK SHUTTLE SERVICES ID NO 201419754507. (3) DISTRICT: CAPE TOWN. POSTAL ADDRESS: 17 LEVER STREET, WALMER ESTATE, WALMER ESTATE, 7925. (4) NEW APPLICATION. (5) 1 X 13 PASSENGERS. (6) THE CONVEYANCE OF OTHER. (7) AUTHORITY: CHARTER SERVICE FROM THEIR PLACE OF BUSINESS SITUATED AT NUMBER 17 LEVER STREET, WALMER

ESTATE, CAPE TOWN TO POINTS WITHIN THE REPUBLIC OF SOUTH AFRICA AND RETURN.

STAFF SERVICE

THE CONVEYANCE OF STAFF FROM THEIR PLACES OF RESIDENCE IN THE WESTERN CAPE TO THEIR PLACE OF EMPLOYMENT AT KELVIN GROVE CLUB IN NEWLANDS AND RETURN ALONG THE SAME ROUTE. ROUTE 1(KHAYELITSHA) DRIFTSANDS, MANDALAY, KKWEZI PARK, SITE B, KHAYELITSHA SECTION A-J, TOWN 2,MAKHAYA,MAKHAZA,MANDELA PARK,ELITHA PARK,KANENE,KHUYASA,HARERE,ZWEZWE. ROUTE 2(PHILLIPI /DELFT) PHILLIPI,NYANGA,CROSS ROADS,BETTER LIFE,LOWER CROSS ROADS,SUBURBAN BLISS, LEIDEN, THE HAGUE, ROOSENDAL, EINDHOVEN, WESBANK, MFULENI, GUGULETHU (SECTION 1-2), NEW CROSS ROADS, THAMBO SQUARE. ROUTE 3(STEENBERG) CLAREMONT, ROSEBANK, KENILWORTH, WYNBERG, PLUMSTEAD, OTTERY, PARKWOOD, LOTUS RIVER,ZEEKOEVLEI,GRASSY PARK,RETREAT,HEATHFIELD,CAFDA,DIEP RIVER,LAVENDER HILL, SEAWIND, CAPRICORN, STEENBERG, MUIZENBERG, SOUTHFIELD. ROUTE 4(MITCHELL'S PLAIN/MANENBERG) LANSDOWNE, COLORADO PARK, HANOVER PARK, SURREY ESTATE, MANENBERG, TAMBO SQUARE,SHERWOOD PARK,SAMORA MACHEL,THE LEAGUS,WOODLANDS,LENTEGEUR, PORTLANDS, BEACON VALLEY, WESTRIDGE, EASTRIDGE, ROCKLANDS, TAFELSIG, BAYVIEW, STANDFONTEIN, PELICAN PARK, PELICAN HEIGHTS, EAGLE PARK, SIQALO, BROWNS FARM, PHILLIPI HORTICULTURE, KENWYN/WETTON. ROUTE 5(LANGA) RONDEBOSCH, MOWBRAY, SYBRAND PARK, ATHLONE, KEWTOWN, SILVERTOWN, BRIDGETOWN, RYLANDS, HEIDEVELD, WELCOME ESTATE, VANGUARD ESTATE, GUGULETHU/SECTION 3, MONTANA, CHARLESVILLE, BONTHEUWEL, VALHALLA PARK, PINELANDS, MAITLAND, BROOKLYN, SALT RIVER,WOODSTOCK,OBSERVATORY,CAPE TOWN CENTRAL,LANGA,GOODWOOD,ELSIES RIVER, RUITEWAGHT. TIME TABLE MORNING - PICK-UP: 03H00 - 06H30 EVENING - DROP-OFF: 19H00 - 03H00 OP.8433953. (2) RAZAK SHUTTLE SERVICES ID NO 201419754507. (3) DISTRICT: CAPE TOWN. POSTAL ADDRESS: 17 LEVER STREET, WALMER ESTATE, WALMER ESTATE, 7925. (4) NEW APPLICATION. (5) 1 X 7 PASSENGERS. (6) THE CONVEYANCE OF OTHER. (7) AUTHORITY: CHARTER SERVICE FROM THEIR PLACE OF BUSINESS SITUATED AT NUMBER 17 LEVER STREET, WALMER ESTATE, CAPE TOWN TO POINTS WITHIN THE REPUBLIC OF SOUTH AFRICA AND RETURN. STAFF SERVICE THE CONVEYANCE OF STAFF FROM THEIR PLACES OF RESIDENCE IN THE WESTERN CAPE TO THEIR PLACE OF EMPLOYMENT AT KELVIN GROVE CLUB IN NEWLANDS AND RETURN ALONG THE SAME ROUTE. ROUTE 1(KHAYELITSHA) DRIFTSANDS, MANDALAY, KKWEZI PARK, SITE B, KHAYELITSHA SECTION A-J, TOWN 2,MAKHAYA,MAKHAZA,MANDELA PARK,ELITHA PARK,KANENE,KHUYASA,HARERE,ZWEZWE. ROUTE 2(PHILLIPI /DELFT) PHILLIPI,NYANGA,CROSS ROADS,BETTER LIFE,LOWER CROSS ROADS,SUBURBAN BLISS, LEIDEN, THE HAGUE, ROOSENDAL, EINDHOVEN, WESBANK, MFULENI, GUGULETHU (SECTION 1-2), NEW CROSS ROADS, THAMBO SQUARE. ROUTE 3(STEENBERG) _____

CLAREMONT, ROSEBANK, KENILWORTH, WYNBERG, PLUMSTEAD, OTTERY, PARKWOOD, LOTUS RIVER,ZEEKOEVLEI,GRASSY PARK,RETREAT,HEATHFIELD,CAFDA,DIEP RIVER,LAVENDER HILL, SEAWIND, CAPRICORN, STEENBERG, MUIZENBERG, SOUTHFIELD. ROUTE 4(MITCHELL'S PLAIN/MANENBERG) LANSDOWNE, COLORADO PARK, HANOVER PARK, SURREY ESTATE, MANENBERG, TAMBO SQUARE, SHERWOOD PARK, SAMORA MACHEL, THE LEAGUS, WOODLANDS, LENTEGEUR, PORTLANDS, BEACON VALLEY, WESTRIDGE, EASTRIDGE, ROCKLANDS, TAFELSIG, BAYVIEW, STANDFONTEIN, PELICAN PARK, PELICAN HEIGHTS, EAGLE PARK, SIQALO, BROWNS FARM, PHILLIPI HORTICULTURE, KENWYN/WETTON. ROUTE 5(LANGA) RONDEBOSCH, MOWBRAY, SYBRAND PARK, ATHLONE, KEWTOWN, SILVERTOWN, BRIDGETOWN, RYLANDS, HEIDEVELD, WELCOME ESTATE, VANGUARD ESTATE, GUGULETHU/SECTION 3, MONTANA, CHARLESVILLE, BONTHEUWEL, VALHALLA PARK, PINELANDS, MAITLAND, BROOKLYN, SALT RIVER, WOODSTOCK, OBSERVATORY, CAPE TOWN CENTRAL, LANGA, GOODWOOD, ELSIES RIVER, RUITEWAGHT. TIME TABLE MORNING - PICK-UP: 03H00 - 06H30 EVENING - DROP-OFF: 19H00 - 03H00 OP.8433954. (2) ADAMS ZAEEM AZ ID NO 8810105116085. (3) DISTRICT: GANYESA. POSTAL ADDRESS: 7 SILVER OAK, THORNTON, GOODWOOD, 7460. (4) NEW APPLICATION. (5) 1 X 5 PASSENGERS. (6) THE CONVEYANCE OF OTHER. (7) AUTHORITY: METERED TAXI SERVICE FROM THE HOLDER'S PLACE OF BUSINESS SITUATED AT 127 WEMBLEY CENTRE, GUNNERS CIRCLES EPPING, CAPE TOWN TO PLACES WITHIN A RADIUS OF 35 KILOMETRES AND RETURN ALONG THE SAME ROUTE. TARIFFS _____ START (FLAG FALL): R15.00 R13.00 RATE - PER KILOMETRE: WAITING RATE - PER HOUR: R60.00 OP.8433955. (2) ADAMS ZAEEM AZ ID NO 8810105116085. (3) DISTRICT: GANYESA. POSTAL ADDRESS: 7 SILVER OAK, THORNTON, GOODWOOD, 7460. (4) NEW APPLICATION. (5) 1 X 7 PASSENGERS. (6) THE CONVEYANCE OF OTHER. (7) AUTHORITY: METERED TAXI SERVICE FROM THE HOLDER'S PLACE OF BUSINESS SITUATED AT 127 WEMBLEY CENTRE, GUNNERS CIRCLES EPPING, CAPE TOWN TO PLACES WITHIN A RADIUS OF 35 KILOMETRES AND RETURN ALONG THE SAME ROUTE. TARIFFS START (FLAG FALL): R15.00 RATE - PER KILOMETRE: R13.00 WAITING RATE - PER HOUR: R60.00 OP.8433958. (2) ADAMS ZAEEM AZ ID NO 8810105116085. (3) DISTRICT: GANYESA. POSTAL ADDRESS: 7 SILVER OAK, THORNTON, GOODWOOD, 7460. (4) NEW APPLICATION. (5) 1 X 5 PASSENGERS. (6) THE CONVEYANCE OF OTHER. (7) AUTHORITY: METERED TAXI SERVICE FROM THE HOLDER'S PLACE OF BUSINESS SITUATED AT 127 WEMBLEY CENTRE, GUNNERS CIRCLES EPPING, CAPE TOWN TO PLACES WITHIN A RADIUS OF 35 KILOMETRES AND RETURN ALONG THE SAME ROUTE. TARIFFS START (FLAG FALL): R15.00 RATE - PER KILOMETRE: R13.00 WAITING RATE - PER HOUR: R60.00

OP.8433959. (2) JACOBS MALCOLM RICHARD MR ID NO 6511205245087. (3) DISTRICT: WYNBERG. POSTAL ADDRESS: 200 BOTWA STREET, STEENBERG, STEENBERG, 7945. (4) NEW APPLICATION. (5) 1 X 7 PASSENGERS. (6) THE CONVEYANCE OF OTHER. (7) AUTHORITY: SCHOLAR SERVICES THE CONVEYANCE OF LEARNERS FROM THEIR PLACE OF RESIDENCES SITUATED IN LAVENDER HILL, STEENBERG, KIRSTENHOF AND RETREAT TO THEIR RESPECTIVE SCHOOLS NAMELY STEENBERG PRIMARY SCHOOL, LEVANA PRIMARY SCHOOL, THOMAS WILDSCHUTT SENIOR PRIMARY SCHOOL, HARMONY PRIMARY SCHOOL AND SULLIVAN PRIMARY SCHOOL AND RETURN ALONG THE SAME ROUTE. TIME TABLE 06H00 - 08H00 MORNING: AFTERNOON: 12H00 - 16H00 OP.8433961. (2) BANGI MLULAMI M ID NO 8508075556088. (3) DISTRICT: BELLVILLE. POSTAL ADDRESS: 13200 LONDA STREET, WALLACEDENE, KRAAIFONTEIN, 7570 C/O H SPEELMAN P O BOX 462, CENTURY CITY, 7446. (4) NEW APPLICATION. (5) 1 X 16 PASSENGERS. (6) THE CONVEYANCE OF OTHER. (7) AUTHORITY: CHARTER SERVICE FROM THEIR PLACE OF BUSINESS SITUATED AT NUMBER 13200 LONG STREET, KRAAIFONTEIN TO POINTS WITHIN THE REPUBLIC OF SOUTH AFRICA AND RETURN. OP.8433962. (2) DYANTYI ANDILE A ID NO 7609215323081. (3) DISTRICT: WYNBERG. POSTAL ADDRESS: 30 AMDEL STREET, DU NOON, MILNERTON, 7349 C/O H SPEELMAN P O BOX 462, CENTURY CITY, 7446. (4) NEW APPLICATION. (5) 1 X 16 PASSENGERS. (6) THE CONVEYANCE OF OTHER. (7) AUTHORITY: CHARTER SERVICE _____ FROM HOLDER'S PLACE OF BUSINESS SITUATED AT 43202 SOLOKO STREET MAKHAZA, KHAYELITSHA TO POINTS WITHIN THE REPUBLIC OF SOUTH AFRICA AND RETURN ALONG THE SAME ROUTE. OP.8433963. (2) DLAMBULO MZIWETHU M ID NO 8411116227084. (3) DISTRICT: WYNBERG. POSTAL ADDRESS: 44504 NCWADI CRESCENT, MAKHAZA, KHAYELITSHA, 7784 C/O H SPEELMAN P O BOX 462, CENTURY CITY, 7446. (4) NEW APPLICATION. (5) 1 X 15 PASSENGERS. (6) THE CONVEYANCE OF OTHER. (7) AUTHORITY: CHARTER SERVICE FROM HOLDER'S PLACE OF BUSINESS SITUATED AT 44504 NCWADI CRESCENT, KHAYELITSHA TO POINTS WITHIN THE REPUBLIC OF SOUTH AFRICA AND RETURN ALONG THE SAME ROUTE. OP.8433964. (2) PACKYAK ID NO 201517361307. (3) DISTRICT: WYNBERG. POSTAL ADDRESS: REGENT PARK CRESCENT, WESLAKE, TOKAI, 8001. (4) NEW APPLICATION. (5) 1 X 4 PASSENGERS. (6) THE CONVEYANCE OF OTHER. (7) AUTHORITY: METERED TAXI SERVICE FROM THE HOLDER'S PLACE OF BUSINESS SITUATED AT REGENT PARK, BELL CRESCENT, WESTLAKE PARK, TOKAI, CAPE TOWN 8001 TO PLACES WITHIN A RADIUS OF 35 KILOMETRES AND RETURN. TARIFFS START (FLAG FALL).....R15.00 RATE PER KILOMETRE.....R13.00 WAITING RATE PER HOUR......R60.00 OP.8433965. (2) PACKYAK ID NO 201517361307. (3) DISTRICT: WYNBERG. POSTAL ADDRESS: REGENT PARK CRESCENT, WESLAKE, TOKAI, 8001. (4) NEW APPLICATION. (5) 1 X 4 PASSENGERS. (6) THE CONVEYANCE OF OTHER. (7) AUTHORITY: METERED TAXI SERVICE FROM THE HOLDER'S PLACE OF BUSINESS SITUATED AT REGENT PARK, BELL CRESCENT, WSTLAKE PARK, TOKAI TO PLACES WITHIN A RADIUS OF 35 KILOMETRES AND RETURN TARIFFS START(FLAG FALL): R15.00

No. 42654 47

RATE-PER KILOMETRE: R13.00 WATING RATE-PER HOUR R60.00 OP.8433966. (2) PACKYAK ID NO 201517361307. (3) DISTRICT: WYNBERG. POSTAL ADDRESS: REGENT PARK CRESCENT, WESLAKE, TOKAI, 8001. (4) NEW APPLICATION. (5) 1 X 4 PASSENGERS. (6) THE CONVEYANCE OF OTHER. (7) AUTHORITY: METERED TAXI SERVICE FROM THE HOLDER'S PLACE OF BUSINESS SITUATED AT REGENT PARK, BELL CRESCENT, WSTLAKE PARK, TOKAI TO PLACES WITHIN A RADIUS OF 35 KILOMETRES AND RETURN TARIFFS START(FLAG FALL): R15.00 RATE-PER KILOMETRE: R13.00 WATING RATE-PER HOUR R60.00 OP.8433967. (2) PACKYAK ID NO 201517361307. (3) DISTRICT: WYNBERG. POSTAL ADDRESS: REGENT PARK CRESCENT, WESLAKE, TOKAI, 8001. (4) NEW APPLICATION. (5) 1 X 4 PASSENGERS. (6) THE CONVEYANCE OF OTHER. (7) AUTHORITY: METERED TAXI SERVICE FROM THE HOLDER'S PLACE OF BUSINESS SITUATED AT REGENT PARK, BELL CRESCENT, WESTLAKE PARK, TOKAI, CAPE TOWN 8001 TO PLACES WITHIN A RADIUS OF 35 KILOMETRES AND RETURN. TARIFFS START (FLAG FALL).....R15.00 RATE PER KILOMETRE......R13.00 WAITING RATE PER HOUR......R60.00 OP.8433968. (2) PACKYAK ID NO 201517361307. (3) DISTRICT: WYNBERG. POSTAL ADDRESS: REGENT PARK CRESCENT, WESLAKE, TOKAI, 8001. (4) NEW APPLICATION. (5) 1 X 4 PASSENGERS. (6) THE CONVEYANCE OF OTHER. (7) AUTHORITY: METERED TAXI SERVICE FROM THE HOLDER'S PLACE OF BUSINESS SITUATED AT REGENT PARK, BELL CRESCENT, WSTLAKE PARK, TOKAI TO PLACES WITHIN A RADIUS OF 35 KILOMETRES AND RETURN TARIFFS START(FLAG FALL): R15.00 RATE-PER KILOMETRE: R13.00 WATING RATE-PER HOUR R60.00 OP.8433969. (2) TITUS SIRAAJ S ID NO 7001175203083. POSTAL ADDRESS: 8 DURANT ROAD, ATHLONE, SILVERTON, 7764 (4) REPLACEMENT OF VEHICLE, PERMIT NO. 1870493/1 FROM TITUS SIRAAJ S (16 X PASSENGERS, DISTRICT: WYNBERG). Permit No. 1870493/1 CHARTER SERVICE FROM PICK UP POINTS WITHIN A RADIUS OF 35 KM FROM PLACE OF BUSINESS WHICH IS SITUATED AT NO 9 BOESCHOTEN ROAD, GLEEMOR, ATHLONE TO POINTS WITHIN THE REPUBLIC OF SOUTH AFRICA AND RETURN. OP.8433971. (2) MAGWEVANA NOMONDE N ID NO 8003021017088. (3) DISTRICT: WYNBERG. POSTAL ADDRESS: 6710 ERIC HEWU STREET, SAMORA MACHEL, 7788. (4) NEW APPLICATION. (5) 1 X 14 PASSENGERS. (6) THE CONVEYANCE OF ORGANISED PARTIES. (7) AUTHORITY: CHARTER SERVICE FROM THEIR PLACE OF BUSINESS SITUATED AT NUMBER 65710 ERIC HEWU STREET, SAMORA MACHEL TO POINTS WITHIN THE REPUBLIC OF SOUTH AFRICA AND RETURN. OP.8433972. (2) BOBANI SIBONGILE BETHWELL SB ID NO 7610245513089. (3) DISTRICT: WYNBERG. POSTAL ADDRESS: Q515 MATHABA CRESCENT, SITE B, KHAYELITSHA, 7764. (4) NEW APPLICATION. (5) 1 X 16 PASSENGERS. (6) THE CONVEYANCE OF ORGANISED PARTIES. (7) AUTHORITY: CHARTER SERVICES

FROM HOLDER'S PLACE OF BUSINESS SITUATED AT Q515 MATHABA, SITE B, KHAYELITSHA TO POINTS WITHIN THE REPUBLIC OF SOUTH AFRICA AND RETURN ALONG

THE SAME ROUTE. OP.8433973. (2) THOMPSON CAROLUS KAREL CK ID NO 5707265175088. (3) DISTRICT: DZANANI. POSTAL ADDRESS: UITSIG STRAAT 18, VANRHYNSDORP, VANRHYNSDORP, 8160. (4) ADDITIONAL AUTHORITY, PERMIT NO. 1902800/1 FROM THOMPSON CAROLUS KAREL CK (15 X PASSENGERS, DISTRICT: DZANANI). (5) 1 X 15 PASSENGERS. (6) THE CONVEYANCE OF OTHER. (7) AUTHORITY: Permit No. 1902800/1 ADDITIONAL AUTHORITY SCHOLAR SERVICE FROM THEIR PLACES OF RESIDENCE IN VANRHYNSDORP TO THEIR SCHOOLS NAMELY MORESTER AKADIEMIE, MIEKIE MUIS KLEURTERSKOOL AND RETURN. TIMETABLE: MORNINGS: 07:00 - 08:00 AFTERNOON: 12:00 - 14:30 STAFF SERVICES CONVEYANCE OF STAFF OR EMPLOYEES FROM THEIR RESIDENCES SITUATED VANRHYNSDORP TO THE PLACE OF EMPLOYMENT USAVE, PEP, KAAP AGRI, SPEKTRUM, NAMAQUA QUICK STOP AND RETURN ALONG THE SAME ROUTE. TIMETABLE: MORNINGS: 06:00 - 08:00 AFTERNOONS: 16:00 - 18:00 OP.8433974. (2) KHALA SABELO KS ID NO 7406095576080. (3) DISTRICT: HERMANUS. POSTAL ADDRESS: 8525 KWASA KWASA, ZWELIHLE, HERMANUS, 7200. (4) ADDITIONAL AUTHORITY, PERMIT NO. 1886723/0 FROM KHALA SABELO KS (15 X PASSENGERS, DISTRICT: HERMANUS). (5) 1 X 15 PASSENGERS. (6) THE CONVEYANCE OF TAXI PASSENGERS. (7) AUTHORITY: Permit No. 1886723/0 ADDITIONAL AUTHORITY SCHOLAR SERVICE THE CONVEYANCE OF LEARNERS FROM THEIR PLACES OF RESIDENCE IN SANDBAAI, ZWELITHLE AND MOUNT PLEASANT TO THEIR SCHOOL NAMELY GANSBAAI ACADEMIA AND RETURN ALONG THE SAME ROUTE. TIME TABLE MORNING: 06H45 - 07H45 AFTERNOON: 16H00 - 17H00 OP.8433975. (2) KHALA SABELO KS ID NO 7406095576080. (3) DISTRICT: HERMANUS. POSTAL ADDRESS: 8525 KWASA KWASA, ZWELIHLE, HERMANUS, 7200. (4) ADDITIONAL AUTHORITY, PERMIT NO. 1907902/0 FROM KHALA SABELO KS (15 X PASSENGERS, DISTRICT: HERMANUS). (5) 1 X 15 PASSENGERS. (6) THE CONVEYANCE OF TAXI PASSENGERS. (7) AUTHORITY: Permit No. 1907902/0 ADDITIONAL AUTHORITY SCHOLAR SERVICE THE CONVEYANCE OF LEARNERS FROM THEIR PLACES OF RESIDENCE IN SANDBAAI, ZWELITHLE AND MOUNT PLEASANT TO THEIR SCHOOL NAMELY GANSBAAI ACADEMIA AND RETURN ALONG THE SAME ROUTE. TIME TABLE MORNING: 06H45 - 07H45 AFTERNOON: 16H00 - 17H00 OP.8433977. (2) DAVIDS ERNEST OSCAR EO ID NO 8806265073082. (3) DISTRICT: PAARL. POSTAL ADDRESS: 11 STIEBEUL STREET, GROENDAL, FRANSHOEK, 7690. (4) NEW APPLICATION. (5) 1 X 16 PASSENGERS. (6) THE CONVEYANCE OF OTHER. (7) AUTHORITY: CHARTER SERVICE

FROM HOLDER'S PLACE OF BUSINESS SITUATED AT 11 STIEBEUL STREET, GROENDAL, FRANSHOEK TO POINTS WITHIN THE REPUBLIC OF SOUTH AFRICA AND RETURN ALONG THE SAME ROUTE. SCHOLAR SERVICE THE CONVEYANCE OF LEARNERS FROM THEIR PLACE OF RESIDENCES SITUATED IN GROENDAL FRANSHOEK TO THEIR RESPECTIVE SCHOOLS NAMELY WES EIND PRIMARY SCHOOL AND GOENDAL SECONDARY SCHOOL AND RETURN ALONG THE SAME ROUTE. TIME TABLE MORNINGS: 06H00-08H00 AFTERNOONS: 12H00-16H00 OP.8433978. (2) DAVIDS ERNEST OSCAR EO ID NO 8806265073082. (3) DISTRICT: PAARL. POSTAL ADDRESS: 11 STIEBEUL STREET, GROENDAL, FRANSHOEK, 7690. (4) NEW APPLICATION. (5) 1 X 30 PASSENGERS. (6) THE CONVEYANCE OF OTHER. (7) AUTHORITY: CHARTER SERVICE FROM HOLDER'S PLACE OF BUSINESS SITUATED AT 11 STIEBEUL STREET, GROENDAL, FRANSHOEK TO POINTS WITHIN THE REPUBLIC SOUTH AFRICA AND RETURN ALONG THE SAME ROUTE. SCHOLAR SERVICE THE CONVEYANCE OF LEARNERS FROM THEIR PLACE OF RESIDENCES SITUATED IN GROENDAL FRANSHOEK TO THEIR RESPECTIVE SCHOOLS NAMELY WES EIND PRIMARY SCHOOL AND GOENDAL SECONDARY SCHOOL AND RETURN ALONG THE SAME ROUTE. TIME TABLE MORNINGS: 06H00-08H00 AFTERNOONS: 12H00-16H00 OP.8433981. (2) LOSE NKULULEKO N ID NO 7301018770086. (3) DISTRICT: CAPE TOWN. POSTAL ADDRESS: 2642 FREEDOM STREET, BOTRIVIER, CALEDON, 7185. (4) ADDITIONAL AUTHORITY, PERMIT NO. 1885387/0 FROM LOSE NKULULEKO N (15 X PASSENGERS, DISTRICT: CAPE TOWN). (5) 1 X 15 PASSENGERS. (6) THE CONVEYANCE OF OTHER. (7) AUTHORITY: Permit No. 1885387/0 ADDITIONAL AUTHORITY MINIBUS TAXI SERVICES _____ J59 BOTRIVIER - ARABELLA HOTEL DEPART FROM ST PETERS ROAD AND TURN LEFT INTO PLANTASIE ROAD PROCEED WITH PLANTASIE ROAD UNTIL THE STOP STREET OF BOTRIVIER ROAD TURN RIGHT INTO BOTRIVIER ROAD AND PROCEED WITH BOTRIVIER ROAD CROSS THE RAILWAY CROSSING UNTIL THE MAIN ROAD PROCEED WITH MAIN STREET UNTIL THE R43 INTERSECTION TO HERMANUS PROCEED ALONG THE R43 UNTIL THE KLEINMOND TURN OFF TURN RIGHT AND PROCEED ALONG THE KLEINMOND ROAD UNTIL ENTRANCE TO THE ARABELLA GOLF ESTATE AND TURN LEFT AND PROCEED TO THE ENTRANCE OF THE HOTEL AND DROP OFF ARETURN ALONG THE SAME ROUTE BACK TO BOTRIVIER W50 BOTRIVER - BREDASDORP FROM BOTRIVER MAIN ROAD NEAR THE RAILWAY, TURN LEFT ONTO THE N2, ALONG TURN RIGHT TO CALEDON THROUGH CALEDON TO R316 TO NAPIER THROUGH TO BREDASDORP AND RETURN ALONG THE SAME WAY. W51 BOTRIVER - TESSELAARSDAL FROM BOTRIVER MAIN ROAD NEAR THE RAILWAY, TURN LEFT ONTO THE N2, ALONG TURN TO JOIN R406 TO TESSELAARSDAL AND RETURN ALONG THE SAME ROUTE.

OP.8433985. (2) MASAYA SEMBO ROGER SR ID NO 7505145953262. (3) DISTRICT: CAPE TOWN. POSTAL ADDRESS: 51 NETBALL CRESCENT, BEACON VALLEY, M/PLAIN, 8001. (4) NEW APPLICATION. (5) 1 X 5 PASSENGERS. (6) THE CONVEYANCE OF OTHER. (7) AUTHORITY: METERED TAXI SERVICES

This gazette is also available free online at www.gpwonline.co.za

FROM THE HOLDER'S PLACE OF BUSINESS SITUATED AT 51 NETBALL CRESCENT, BEACON VALLEY, CAPE TOWN 8001 TO PLACES WITHIN A RADIUS OF 35 KILOMETRES AND RETURN ALONG THE SAME ROUTE. TARIFFS START (FLAG FALL): R15.00 RATE - PER KILOMETRE: R13.00 WAITING RATE - PER HOUR: R60.00 PRINCESS NP (15 X PASSENGERS, DISTRICT: BELLVILLE). (7) AUTHORITY AS IN LAST MENTIONED PERMIT(S). OP.8433999. (2) GLEN AND JANE TRANSPORT SERVICES PTY LTD ID NO 201808800107. (3) DISTRICT: SIMONSTAD. POSTAL ADDRESS: 17 HATING ROAD, MUIZENBERG, CAPE TOWN, 7945. (4) NEW APPLICATION. (5) 1 X 5 PASSENGERS. (6) THE CONVEYANCE OF OTHER. (7) AUTHORITY: CHARTER SERVICE FROM HOLDER'S PLACE OF BUSINESS SITUATED AT 17 HASTING ROAD, MUIZENBERG TO POINTS WITHIN THE REPUBLIC OF SOUTH AFRICA AND RETURN ALONG THE SAME ROUTE. OP.8434000. (2) TSUBHE ZUKILE Z ID NO 9204216073089. (3) DISTRICT: PAARL. POSTAL ADDRESS: 274 DROMMEDARIES STREET, MBEKWENI, PAARL, 7646 C/O SOBETHWA CODELIA NOSISA 9 HALFWAY STR, D BLOCK WESBANK, KUILSRIVIER, 7850. (4) NEW APPLICATION. (5) 1 X 16 PASSENGERS. (6) THE CONVEYANCE OF ORGANISED PARTIES. (7) AUTHORITY: CHARTER SERVICE FROM THEIR PLACE OF BUSINESS SITUATED AT NUMBER 274 DROMMEDARIS STREET, MBEKWENI, PAARL TO POINTS WITHIN THE REPUBLIC OF SOUTH AFRICA AND RETURN. OP.8434001. (2) PIKINI KHAYALETHU SLYVESTER KS ID NO 7209275905081. (3) DISTRICT: KUILSRIVIER. POSTAL ADDRESS: 49 VAN GAURD DRIVE, TUSCANY GLEN, CAPE TOWN, 7100 C/O SOBETHWA CODELIA NOSISA 9 HALFWAY STR, D BLOCK WESBANK, KUILSRIVIER, 7850. (4) NEW APPLICATION. (5) 1 X 23 PASSENGERS. (6) THE CONVEYANCE OF ORGANISED PARTIES. (7) AUTHORITY: CHARTER SERVICE FROM THEIR PLACE OF BUSINESS SITUATED AT NUMBER 49 VAN GUARD DRIVE, TUSCANY GLEN TO POINTS WITHIN THE REPUBLIC OF SOUTH AFRICA AND RETURN. OP.8434003. (2) STOTO ZAMOKWAKHE SIPHO ZS ID NO 7204056059083. (3) DISTRICT: PAARL. POSTAL ADDRESS: 3568 NOZALILE STREET, PROJECT 2, MBEKWENI PAARL, 7626. (4) NEW APPLICATION. (5) 1 X 16 PASSENGERS. (6) THE CONVEYANCE OF OTHER. (7) AUTHORITY: CHARTER SERVICE FROM HOLDER'S PLACE OF BUSINESS SITUATED AT 3568 NOZOLILE STREET, PROJECT2, MBEKWENI TO POINTS WITHIN THE REPUBLIC OF SOUTH AFRICA AND RETURN ALONG THE SAME ROUTE. SCHOLAR SERVICE THE CONVEYANCE OF LEARNERS FROM THEIR PLACE OF RESIDENCES SITUATED IN MBEKWENI TO THEIR RESPECTIVE SCHOOLS NAMELY PAUW GEDENK PRIMARY SCHOOL AND CHARLESTON HILL PRIMARY SCHOOL RETURN ALONG THE SAME ROUTE. TIME TABLE MORNINGS: 06H00-08H00 AFTERNOONS: 12H00-16H00 STAFF SERVICE THE CONVEYANCE OF EMPLOYEES/STAFF FROM THEIR PLACES OF RESIDENCE SITUATED IN MBEKWENI AND DAL JOSAPHAT TO THEIR PLACES OF EMPLOYMENT AT UNLOCK'D IN PAARL AND RETURN ALONG THE SAME ROUTE. TIME TABLE MORNINGS: 07H30-08H30 16H30-17H30 AFTERNOONS:

OP.8434004. (2) STOTO ZAMOKWAKHE SIPHO ZS ID NO 7204056059083. (3) DISTRICT: PAARL. POSTAL ADDRESS: 3568 NOZALILE STREET, PROJECT 2, MBEKWENI PAARL, 7626. (4) NEW APPLICATION. (5) 1 X 7 PASSENGERS. (6) THE CONVEYANCE OF OTHER. (7) AUTHORITY: CHARTER SERVICE FROM HOLDER'S PLACE OF BUSINESS SITUATED AT 3568 NOZOLILE STREET, PROJECT2, MBEKWENI TO POINTS WITHIN THE REPUBLIC OF SOUTH AFRICA AND RETURN ALONG THE SAME ROUTE. SCHOLAR SERVICE THE CONVEYANCE OF LEARNERS FROM THEIR PLACE OF RESIDENCES SITUATED IN MBEKWENI TO THEIR RESPECTIVE SCHOOLS NAMELY PAUW GEDENK PRIMARY SCHOOL AND CHARLESTON HILL PRIMARY SCHOOL RETURN ALONG THE SAME ROUTE. TIME TABLE MORNINGS: 06H00-08H00 AFTERNOONS: 12H00-16H00 STAFF SERVICE THE CONVEYANCE OF EMPLOYEES/STAFF FROM THEIR PLACES OF RESIDENCE SITUATED IN MBEKWENI AND DAL JOSAPHAT TO THEIR PLACES OF EMPLOYMENT AT UNLOCK'D IN PAARL AND RETURN ALONG THE SAME ROUTE. TIME TABLE MORNINGS: 07H30-08H30 AFTERNOONS: 16H30-17H30 OP.8434011. (2) STRYDOM JEAN-PIERRE JP ID NO 8212085173089. (3) DISTRICT: PIKETBERG. POSTAL ADDRESS: POSBUS 281, BROODKRAAL, LANGGOED, PIKETBERG, 7320 C/O DENVER/LUCY APOLLIS BLUEGUM STREET 10, KUILSRIVIER, 7580. (4) NEW APPLICATION. (5) 1 X 6 PASSENGERS. (6) THE CONVEYANCE OF ORGANISED PARTIES. (7) AUTHORITY: CHARTER SERVICE FROM HOLDER'S PLACE OF BUSINESS SITUATED AT C BROODKRAAL LANDGOED, PIKETBERG TO POINTS WITHIN THE REPUBLIC OF SOUTH AFRICA AND RETURN ALONG THE SAME ROUTE. OP.8434012. (2) AKEMDIEN WARREN KALVIN WK ID NO 8511025040088. (3) DISTRICT: WYNBERG. POSTAL ADDRESS: 130 APPLEDENE ROAD, ATHLONE, SILVERTOWN, 7764 C/O DENVER/LUCY APOLLIS BLUEGUM STREET 10, KUILSRIVIER, 7580. (4) NEW APPLICATION. (5) 1 X 6 PASSENGERS. (6) THE CONVEYANCE OF OTHER. (7) AUTHORITY: CHARTER SERVICE FROM HOLDER'S PLACE OF BUSINESS SITUATED AT C30 APPLEDENE ROAD, ATHLONE, SILVERTOWN TO POINTS WITHIN THE WESTERN CAPE PROVINCE AND RETURN ALONG THE SAME ROUTE. OP.8434014. (2) TABANE MVULENI ALBART MA ID NO 6801045935082. (3) DISTRICT: KUILSRIVIER. POSTAL ADDRESS: 12 ASTER STREET, FRANSCHHOEK, 7600 C/O MR P MLOTYWA P O BOX 12, MAIN ROAD, MFULENI, 7100. (4) ADDITIONAL AUTHORITY, PERMIT NO. 521301/4 FROM TABANE MVULENI ALBART MA (22 X PASSENGERS, DISTRICT: KUILSRIVIER). (5) 1 X 22 PASSENGERS. (6) THE CONVEYANCE OF PERSONS ON A PARTICULAR BUS ROUTE. (7) AUTHORITY: Permit No. 521301/4 ADDITIONAL AUTHORITY LONG DISTANCE BUS SERVICE Z02 STOCK ROAD PHILLIPI - JOHANNESBURG VIA N1 FROM JOE GQABI LONG DISTANCE FACILITY, RIGHT INTO TERMINUS ROAD, AT INTERSECTION TURN RIGHT INTO MARKET ROAD, AT INTERSECTION TURN RIGHT INTO STOCK ROAD (M36). TURN LEFT ONTO R300 ONRAMP AT STOCK ROAD / AZ BERMAN INTERSECTION. CARRY ON ALONG R300. TAKE N1 (PAARL) OFF RAMP TO THE RIGHT AT R300 / N1 INTERCHANGE AND CONTINUE ALONG N1. ALONG N1 TO BEAUFORT WEST, THREE SISTERS, RICHMOND, HANOVER, COLESBURG, TROMPSBURG, BLOEMFONTEIN,

WINBURG, VENTERSBURG, BRANDFORT, THEUNISSEN, WELKOM, KROONSTAD, KOPPIES, VREDEFORT, PARYS, SASOLBURG, VEREENIGING, VANDERBIJLPARK, SEBONKENG, EVATON, ORANGE FARM, MEYERTON, LENASIA, SOWETO TO JOHANNESBURG AND RETURN ALONG THE SAME ROUTE.

Z03 STOCK ROAD PHILLIPI - JOHANNESBURG VIA N12

FROM JOE GQABI LONG DISTANCE FACILITY, RIGHT INTO TERMINUS ROAD, AT INTERSECTION TURN RIGHT INTO MARKET ROAD, AT INTERSECTION TURN RIGHT INTO STOCK ROAD (M36). TURN LEFT ONTO R300 ONRAMP AT STOCK ROAD / AZ BERMAN INTERSECTION. CARRY ON ALONG R300. TAKE N1 (PAARL) OFF RAMP TO THE RIGHT AT R300 / N1 INTERCHANGE AND CONTINUE ALONG N1. ALONG N1 TO BEAUFORT WEST, THREE SISTERS, LEFT ONTO N12 TO VICTORIA WEST, BRITSTOWN, STRYDEDBURG, HOPETOWN, INTO KIMBERLEY, TO WARRENTON, CHRISTIANA, BLOEMHOF, WOLMARANSTAD, KLERKSDORP, POTCHEFSTROOM, CARLTONVILLE, RANDOFNTEIN, KRUGERSDORP, ROODEPOORT, BOKSBURG, BENONI, SPRINGS, GERMISTON TO JOHANNESBURG AND RETURN ALONG THE SAME ROUTE.

Z04 STOCK ROAD PHILLIPI - RICHARDS BAY

FROM JOE GQABI LONG DISTANCE FACILITY, RIGHT INTO TERMINUS ROAD, AT INTERSECTION TURN RIGHT INTO MARKET ROAD, AT INTERSECTION TURN RIGHT INTO STOCK ROAD (M36). TURN LEFT ONTO R300 ONRAMP AT STOCK ROAD / AZ BERMAN INTERSECTION. CARRY ON ALONG R300. TAKE N1 (PAARL) OFF RAMP TO THE RIGHT AT R300 / N1 INTERCHANGE AND CONTINUE ALONG N1. ALONG N1 TO BEAUFORT WEST, RIGHT INTO R61, ALONG TO UMTATA, LEFT INTO N2 TO KOKSTAD, INTO PORT SHEPSTONE ALONG N2 VIA IXOPO INTO PIETERMARITZBURG, TO DURBAN, ALONG N2 TO UMDLOTI, TO TONGAAT, KWA DUKUZA, TUGELA MOUTH, MTUNZINI, LEFT TO EMPANGENI AND RIGHT TO RICHARDS BAY AND RETURN ALONG THE SAME ROUTE. Z05 STOCK ROAD PHILLIPI - DURBAN VIA BLOEMFONTEIN

FROM JOE GQABI LONG DISTANCE FACILITY, RIGHT INTO TERMINUS ROAD, AT INTERSECTION TURN RIGHT INTO MARKET ROAD, AT INTERSECTION TURN RIGHT INTO STOCK ROAD (M36). TURN LEFT ONTO R300 ONRAMP AT STOCK ROAD / AZ BERMAN INTERSECTION. CARRY ON ALONG R300. TAKE N1 (PAARL) OFF RAMP TO THE RIGHT AT R300 / N1 INTERCHANGE AND CONTINUE ALONG N1. ALONG N1 TO BEAUFORT WEST, THREE SISTERS, RICHMOND, HANOVER, COLESBURG, TROMPSBURG, BLOEMFONTEIN, WINBURG, SENEKAL, BETHLEHEM, HARRISMITH, RIGHT INTO N3 TO ESTCORT, HOWICK TO PIETERMARITZBURG, CAMPER DOWN, CATO RIDGE, HILLCREST, PINETOWN TO DURBAN AND RETURN ALONG THE SAME ROUTE.

Z06 STOCK ROAD PHILLIPI - DURBAN VIA EASTERN CAPE

FROM JOE GQABI LONG DISTANCE FACILITY, RIGHT INTO TERMINUS ROAD, AT INTERSECTION TURN RIGHT INTO MARKET ROAD, AT INTERSECTION TURN RIGHT INTO STOCK ROAD (M36). TURN LEFT ONTO R300 ONRAMP AT STOCK ROAD / AZ BERMAN INTERSECTION. CARRY ON ALONG R300. TAKE N1 (PAARL) OFF RAMP TO THE RIGHT AT R300 / N1 INTERCHANGE AND CONTINUE ALONG N1. ALONG N1 TO BEAUFORT WEST, RIGHT INTO R61, ALONG R61 TO ABERDEEN, GRAAFF REINET, CRADOCK, TARKASTAD, QUEENSTOWN, COFIMVABA, ENGCOBO TO UMTATA, LEFT INTO N2 QUMBU, MOUNT AYLIFF, TO KOKSTAD, HARDING, PADDOCK, PORT SHEPSTONE, TO UMKOMAAS, UMGABABA, AMANZIMTOTI, UMLAZI, CHATSWORTH TO DURBAN AND RETURN ALONG THE SAME ROUTE. Z07 STOCK ROAD PHILLIPI - PORT ELIZABETH

FROM JOE GQABI LONG DISTANCE FACILITY, RIGHT INTO TERMINUS ROAD, AT INTERSECTION TURN RIGHT INTO MARKET ROAD, AT INTERSECTION TURN RIGHT INTO STOCK ROAD (M36). TURN LEFT ONTO R300 ONRAMP AT STOCK ROAD / AZ BERMAN INTERSECTION. CARRY ON ALONG R300. TAKE N1 OFF RAMP TO THE RIGHT AND CONTINUE ALONG N1, TAKE N2 (SOMERSET WEST) OFF RAMP TO THE RIGHT AT R300 / N2 INTERCHANGE. ALONG N2 TO VIA GRABOUW, VIA CALEDON, ALONG N2 TO RIVIERSONDEREND, STORMSVLEI, TO SWELLENDAM, VIA RIVERSDALE, TO MOSSEL BAY, BACK TO N2, VIA GEORGE, KNYSNA, TO PLETTENBERG BAY, BACK TO N2 VIA TSITSIKAMA, INTO HUMANDSDORP, VIA JEFFREYS BAY, BACK TO N2, VIA UITENHAGE, TO PORT ELIZABETH AND RETURN ALONG THE SAME ROUTE. SCHEDULED BUS SERVICE - JOE GWABI

(01) CISKEI ROUTE

FROM STOCK ROAD/JOE GQABI BUS RANK VIA STOCK ROAD AND TURN LEFT INTO R300, TURN RIGHT INTO N1, PAARL, WORCESTER, LAINGSBURG, BEAUFORT WEST, ABERDEEN, GRAAF REINETT, PEARSTON, COOKHOUSE, SOMERSET WEST, BEDFORD, ADELAIDE, FORT BEAUFORT, ALICE, KING WILLIAMSTOWN, MARKET SQUARE, EAST LONDON AND RETURN ALONG THE SAME ROUTE. (02) SOUTH ROUTE

(02) 0001111(00

FROM STOCK ROAD/JOE GQABI RANK VIA STOCK ROAD TURN LEFT INTO R300, TURN RIGHT INTO N1, PAARL, WORCESTER, LAINGSBURG, BEAUFORT WEST, ABERDEEN, GRAAF REINETT, CRADOCK, TARKASTAD, QUEENSTOWN, COFIMVABA, TSOMO, NGQAMAKHWE, BUTTERWORTH, IDUTYWA, WILOWVALE AND RETURN ALONG THE SAME ROUTE. (03) MAIN ROUTE

FROM STOCK ROAD/JOE GQABI RANK VIA STOCK ROAD TURN LEFT INTO R300, TURN RIGHT INTO N1, PAARL, WORCESTER, LAINGSBURG, BEAUFORT WEST, ABERDEEN, GRAAF REINETT, CRADOCK, TARKASTAD, QUEENSTOWN, COFIMVABA, ENGCOBO, UMTHTHA, TSOLO, QUMBU, MOUNT FRERE AND RETURN ALONG THE SAME ROUTE. (04) TOP ROUTE = 1

FROM STOCK ROAD/JOE GQABI RANK VIA STOCK ROAD TURN LEFT INTO R300, TURN RIGHT INTO N1, PAARL, WORCESTER, LAINGSBURG, BEAUFORT WEST, ABERDEEN, GRAAF REINETT, MIDDELBURG, STEYNSBURG, MOLTENO, DORDRECHT, INDIWE, ELLIOTT, UGGIE, MACLEAR, MOUNT FLETCHER, MATATIELE, AND RETURN ALONG THE SAME ROUTE. (05) TOP ROUTE = 2

FROM STOCK ROAD/JOE GQABI RANK VIA STOCK ROAD TURN LEFT INTO R300, TURN RIGHT INTO N1, PAARL, WORCESTER, LAINGSBURG, BEAUFORT WEST, ABERDEEN, GRAAF REINETT, MIDDELBURG, STEYNSBURG, MOLTENO, DORDRECHT, INDIWE, ELLIOTT, UGGIE, MACLEAR, TSOLO, QUMBU, MOUNT FRERE, LIBODE, LUSIKISIKI, AND RETURN ALONG THE SAME ROUTE. (06) NORTH ROUTE

FROM STOCK ROAD/JOE GQABI RANK VIA STOCK ROAD TURN LEFT INTO R300, TURN RIGHT INTO N1, PAARL, WORCESTER, LAINGSBURG, BEAUFORT WEST, THREE SISTERS, RICHMOND, HANOVER, VENTERSTAD, BURGERSDORP, ALIWAL NORTH, HERSCHELL, STERKSPRUIT AND RETURN ALONG THE SAME ROUTE. (07) CALA ROUTE

FROM STOCK ROAD/JOE GQABI RANK VIA STOCK ROAD TURN LEFT INTO R300, TURN RIGHT INTO N1, PAARL, WORCESTER, LAINGSBURG, BEAUFORT WEST, ABERDEEN, GRAAF REINETT, CRADOCK, TARKASTAD, QUEENSTOWN, LADY FRERE, CALA AND RETURN ALONG THE SAME ROUTE.

OP.8434015. (2) YEKIWE NDODILE N ID NO 4303035681083. (3) DISTRICT: WYNBERG. POSTAL ADDRESS: C1048A SITE C, KHAYELITSHA, 7784 C/O MR P MLOTYWA P O BOX 12, MAIN ROAD, MFULENI, 7100. (4) ADDITIONAL AUTHORITY, PERMIT NO. 1880036/0 FROM YEKIWE NDODILE N (65 X PASSENGERS, DISTRICT: WYNBERG). (5) 1 X 65 PASSENGERS. (6) THE CONVEYANCE OF PERSONS ON A PARTICULAR BUS ROUTE. (7) AUTHORITY:

Permit No. 1880036/0 ADDITIONAL AUTHORITY

LONG DISTANCE BUS SERVICE

Z02 STOCK ROAD PHILLIPI - JOHANNESBURG VIA N1

FROM JOE GQABI LONG DISTANCE FACILITY, RIGHT INTO TERMINUS ROAD, AT INTERSECTION TURN RIGHT INTO MARKET ROAD, AT INTERSECTION TURN RIGHT INTO STOCK ROAD (M36). TURN LEFT ONTO R300 ONRAMP AT STOCK ROAD / AZ BERMAN INTERSECTION. CARRY ON ALONG R300. TAKE N1 (PAARL) OFF RAMP TO THE RIGHT AT R300 / N1 INTERCHANGE AND CONTINUE ALONG N1. ALONG N1 TO BEAUFORT WEST, THREE SISTERS, RICHMOND, HANOVER, COLESBURG, TROMPSBURG, BLOEMFONTEIN, WINBURG, VENTERSBURG, BRANDFORT, THEUNISSEN, WELKOM, KROONSTAD, KOPPIES, VREDEFORT, PARYS, SASOLBURG, VEREENIGING, VANDERBIJLPARK, SEBONKENG, EVATON, ORANGE FARM, MEYERTON, LENASIA, SOWETO TO JOHANNESBURG AND RETURN ALONG THE SAME ROUTE.

Z03 STOCK ROAD PHILLIPI - JOHANNESBURG VIA N12

FROM JOE GQABI LONG DISTANCE FACILITY, RIGHT INTO TERMINUS ROAD, AT INTERSECTION TURN RIGHT INTO MARKET ROAD, AT INTERSECTION TURN RIGHT INTO STOCK ROAD (M36). TURN LEFT ONTO R300 ONRAMP AT STOCK ROAD / AZ BERMAN INTERSECTION. CARRY ON ALONG R300. TAKE N1 (PAARL) OFF RAMP TO THE RIGHT AT R300 / N1 INTERCHANGE AND CONTINUE ALONG N1. ALONG N1 TO BEAUFORT WEST, THREE SISTERS, LEFT ONTO N12 TO VICTORIA WEST, BRITSTOWN, STRYDEDBURG, HOPETOWN, INTO KIMBERLEY, TO WARRENTON, CHRISTIANA, BLOEMHOF, WOLMARANSTAD, KLERKSDORP, POTCHEFSTROOM, CARLTONVILLE, RANDOFNTEIN, KRUGERSDORP, ROODEPOORT, BOKSBURG, BENONI, SPRINGS, GERMISTON TO JOHANNESBURG AND RETURN ALONG THE SAME ROUTE.

Z04 STOCK ROAD PHILLIPI - RICHARDS BAY

FROM JOE GQABI LONG DISTANCE FACILITY, RIGHT INTO TERMINUS ROAD, AT INTERSECTION TURN RIGHT INTO MARKET ROAD, AT INTERSECTION TURN RIGHT INTO STOCK ROAD (M36). TURN LEFT ONTO R300 ONRAMP AT STOCK ROAD / AZ BERMAN INTERSECTION. CARRY ON ALONG R300. TAKE N1 (PAARL) OFF RAMP TO THE RIGHT AT R300 / N1 INTERCHANGE AND CONTINUE ALONG N1. ALONG N1 TO BEAUFORT WEST, RIGHT INTO R61, ALONG TO UMTATA, LEFT INTO N2 TO KOKSTAD, INTO PORT SHEPSTONE ALONG N2 VIA IXOPO INTO PIETERMARITZBURG, TO DURBAN, ALONG N2 TO UMDLOTI, TO TONGAAT, KWA DUKUZA, TUGELA MOUTH, MTUNZINI, LEFT TO EMPANGENI AND RIGHT TO RICHARDS BAY AND RETURN ALONG THE SAME ROUTE. Z05 SOCK ROAD PHILLIPI - DURBAN VIA BLOEMFONTEIN

FROM JOE GQABI LONG DISTANCE FACILITY, RIGHT INTO TERMINUS ROAD, AT INTERSECTION TURN RIGHT INTO MARKET ROAD, AT INTERSECTION TURN RIGHT INTO STOCK ROAD (M36). TURN LEFT ONTO R300 ONRAMP AT STOCK ROAD / AZ BERMAN INTERSECTION. CARRY ON ALONG R300. TAKE N1 (PAARL) OFF RAMP TO THE RIGHT AT R300 / N1 INTERCHANGE AND CONTINUE ALONG N1. ALONG N1 TO BEAUFORT WEST, THREE SISTERS, RICHMOND, HANOVER, COLESBURG, TROMPSBURG, BLOEMFONTEIN, WINBURG, SENEKAL, BETHLEHEM, HARRISMITH, RIGHT INTO N3 TO ESTCORT, HOWICK TO PIETERMARITZBURG, CAMPER DOWN, CATO RIDGE, HILLCREST, PINETOWN TO DURBAN AND RETURN ALONG THE SAME ROUTE.

Z06 STOCK ROAD PHILLIPI - DURBAN VIA EASTERN CAPE

FROM JOE GQABI LONG DISTANCE FACILITY, RIGHT INTO TERMINUS ROAD, AT INTERSECTION TURN RIGHT INTO MARKET ROAD, AT INTERSECTION TURN RIGHT INTO STOCK ROAD (M36). TURN LEFT ONTO R300 ONRAMP AT STOCK ROAD / AZ BERMAN INTERSECTION. CARRY ON ALONG R300. TAKE N1 (PAARL) OFF RAMP TO THE RIGHT AT R300 / N1 INTERCHANGE AND CONTINUE ALONG N1. ALONG N1 TO BEAUFORT WEST, RIGHT INTO R61, ALONG R61 TO ABERDEEN, GRAAFF REINET, CRADOCK, TARKASTAD, QUEENSTOWN, COFIMVABA, ENGCOBO TO UMTATA, LEFT INTO N2 QUMBU, MOUNT AYLIFF, TO KOKSTAD, HARDING, PADDOCK, PORT SHEPSTONE, TO UMKOMAAS, UMGABABA, AMANZIMTOTI, UMLAZI, CHATSWORTH TO DURBAN AND RETURN ALONG THE SAME ROUTE. Z07 STOCK ROAD PHILLIPI - PORT ELIZABETH

FROM JOE GQABI LONG DISTANCE FACILITY, RIGHT INTO TERMINUS ROAD, AT INTERSECTION TURN RIGHT INTO MARKET ROAD, AT INTERSECTION TURN RIGHT INTO STOCK ROAD (M36). TURN LEFT ONTO R300 ONRAMP AT STOCK ROAD / AZ BERMAN INTERSECTION. CARRY ON ALONG R300. TAKE N1 OFF RAMP TO THE RIGHT AND CONTINUE ALONG N1, TAKE N2 (SOMERSET WEST) OFF RAMP TO THE RIGHT AT R300 / N2 INTERCHANGE. ALONG N2 TO VIA GRABOUW, VIA CALEDON, ALONG N2 TO RIVIERSONDEREND, STORMSVLEI, TO SWELLENDAM, VIA RIVERSDALE, TO MOSSEL BAY, BACK TO N2, VIA GEORGE, KNYSNA, TO PLETTENBERG BAY, BACK TO N2 VIA TSITSIKAMA, INTO HUMANDSDORP, VIA JEFFREYS BAY, BACK TO N2, VIA UITENHAGE, TO PORT ELIZABETH AND RETURN ALONG THE SAME ROUTE, OP.8434016. (2) NDABA SAMUEL GEORGE SG ID NO 7209265999086. (3) DISTRICT: WYNBERG. POSTAL ADDRESS: 3 SLOVO CRESCENT, HAPPY VALLEY, BLACKHEATH, 7580 C/O MR P MLOTYWA P O BOX 12, MAIN ROAD, MFULENI, 7100. (4) ADDITIONAL AUTHORITY, PERMIT NO. 1822725/1 FROM NDABA SAMUEL GEORGE SG (22 X PASSENGERS, DISTRICT: WYNBERG). (5) 1 X 22 PASSENGERS. (6) THE CONVEYANCE OF PERSONS ON A PARTICULAR BUS ROUTE. (7) AUTHORITY:

Permit No. 1822725/1 ADDITIONAL AUTHORITY

LONG DISTANCE BUS SERVICE

Z02 STOCK ROAD PHILLIPI - JOHANNESBURG VIA N1

FROM JOE GQABI LONG DISTANCE FACILITY, RIGHT INTO TERMINUS ROAD, AT INTERSECTION TURN RIGHT INTO MARKET ROAD, AT INTERSECTION TURN RIGHT INTO STOCK ROAD (M36). TURN LEFT ONTO R300 ONRAMP AT STOCK ROAD / AZ BERMAN INTERSECTION. CARRY ON ALONG R300. TAKE N1 (PAARL) OFF RAMP TO THE RIGHT AT R300 / N1 INTERCHANGE AND CONTINUE ALONG N1. ALONG N1 TO BEAUFORT WEST, THREE SISTERS, RICHMOND, HANOVER, COLESBURG, TROMPSBURG, BLOEMFONTEIN, WINBURG, VENTERSBURG, BRANDFORT, THEUNISSEN, WELKOM, KROONSTAD, KOPPIES, VREDEFORT, PARYS, SASOLBURG, VEREENIGING, VANDERBIJLPARK, SEBONKENG, EVATON, ORANGE FARM, MEYERTON, LENASIA, SOWETO TO JOHANNESBURG AND RETURN ALONG THE SAME ROUTE.

Z03 STOCK ROAD PHILLIPI - JOHANNESBURG VIA N12

FROM JOE GQABI LONG DISTANCE FACILITY, RIGHT INTO TERMINUS ROAD, AT INTERSECTION TURN RIGHT INTO MARKET ROAD, AT INTERSECTION TURN RIGHT INTO STOCK ROAD (M36). TURN LEFT ONTO R300 ONRAMP AT STOCK ROAD / AZ BERMAN INTERSECTION. CARRY ON ALONG R300. TAKE N1 (PAARL) OFF RAMP TO THE RIGHT AT R300 / N1 INTERCHANGE AND CONTINUE ALONG N1. ALONG N1 TO BEAUFORT WEST, THREE SISTERS, LEFT ONTO N12 TO VICTORIA WEST, BRITSTOWN, STRYDEDBURG, HOPETOWN, INTO KIMBERLEY, TO WARRENTON, CHRISTIANA, BLOEMHOF, WOLMARANSTAD, KLERKSDORP, POTCHEFSTROOM, CARLTONVILLE, RANDOFNTEIN, KRUGERSDORP, ROODEPOORT, BOKSBURG, BENONI, SPRINGS, GERMISTON TO JOHANNESBURG AND RETURN ALONG THE SAME ROUTE.

Z04 STOCK ROAD PHILLIPI - RICHARDS BAY

FROM JOE GQABI LONG DISTANCE FACILITY, RIGHT INTO TERMINUS ROAD, AT INTERSECTION TURN RIGHT INTO MARKET ROAD, AT INTERSECTION TURN RIGHT INTO STOCK ROAD (M36). TURN LEFT ONTO R300 ONRAMP AT STOCK ROAD / AZ BERMAN INTERSECTION. CARRY ON ALONG R300. TAKE N1 (PAARL) OFF RAMP TO THE RIGHT AT R300 / N1 INTERCHANGE AND CONTINUE ALONG N1. ALONG N1 TO BEAUFORT WEST, RIGHT INTO R61, ALONG TO UMTATA, LEFT INTO N2 TO KOKSTAD, INTO PORT SHEPSTONE ALONG N2 VIA IXOPO INTO PIETERMARITZBURG, TO DURBAN, ALONG N2 TO UMDLOTI, TO TONGAAT, KWA DUKUZA, TUGELA MOUTH, MTUNZINI, LEFT TO EMPANGENI AND RIGHT TO RICHARDS BAY AND RETURN ALONG THE SAME ROUTE. Z05 STOCK ROAD PHILLIPI - DURBAN VIA BLOEMFONTEIN

FROM JOE GQABI LONG DISTANCE FACILITY, RIGHT INTO TERMINUS ROAD, AT INTERSECTION TURN RIGHT INTO MARKET ROAD, AT INTERSECTION TURN RIGHT INTO STOCK ROAD (M36). TURN LEFT ONTO R300 ONRAMP AT STOCK ROAD / AZ BERMAN INTERSECTION. CARRY ON ALONG R300. TAKE N1 (PAARL) OFF RAMP TO THE RIGHT AT R300 / N1 INTERCHANGE AND CONTINUE ALONG N1. ALONG N1 TO BEAUFORT WEST, THREE SISTERS, RICHMOND, HANOVER, COLESBURG, TROMPSBURG, BLOEMFONTEIN, WINBURG, SENEKAL, BETHLEHEM, HARRISMITH, RIGHT INTO N3 TO ESTCORT, HOWICK TO PIETERMARITZBURG, CAMPER DOWN, CATO RIDGE, HILLCREST, PINETOWN TO DURBAN AND RETURN ALONG THE SAME ROUTE.

Z06 STOCK ROAD PHILLIPI - DURBAN VIA EASTERN CAPE

FROM JOE GQABI LONG DISTANCE FACILITY, RIGHT INTO TERMINUS ROAD, AT INTERSECTION TURN RIGHT INTO MARKET ROAD, AT INTERSECTION TURN RIGHT INTO STOCK ROAD (M36). TURN LEFT ONTO R300 ONRAMP AT STOCK ROAD / AZ BERMAN INTERSECTION. CARRY ON ALONG R300. TAKE N1 (PAARL) OFF RAMP TO THE RIGHT AT R300 / N1 INTERCHANGE AND CONTINUE ALONG N1. ALONG N1 TO BEAUFORT WEST, RIGHT INTO R61, ALONG R61 TO ABERDEEN, GRAAFF REINET, CRADOCK, TARKASTAD, QUEENSTOWN, COFIMVABA, ENGCOBO TO UMTATA, LEFT INTO N2 QUMBU, MOUNT AYLIFF, TO KOKSTAD, HARDING, PADDOCK, PORT SHEPSTONE, TO UMKOMAAS, UMGABABA, AMANZIMTOTI, UMLAZI, CHATSWORTH TO DURBAN AND RETURN ALONG THE SAME ROUTE. Z07 STOCK ROAD PHILLIPI - PORT ELIZABETH

FROM JOE GQABI LONG DISTANCE FACILITY, RIGHT INTO TERMINUS ROAD, AT INTERSECTION TURN RIGHT INTO MARKET ROAD, AT INTERSECTION TURN RIGHT INTO STOCK ROAD (M36). TURN LEFT ONTO R300 ONRAMP AT STOCK ROAD / AZ BERMAN INTERSECTION. CARRY ON ALONG R300. TAKE N1 OFF RAMP TO THE RIGHT AND CONTINUE ALONG N1, TAKE N2 (SOMERSET WEST) OFF RAMP TO THE RIGHT AT R300 / N2 INTERCHANGE. ALONG N2 TO VIA GRABOUW, VIA CALEDON, ALONG N2 TO RIVIERSONDEREND, STORMSVLEI, TO SWELLENDAM, VIA RIVERSDALE, TO MOSSEL BAY, BACK TO N2, VIA GEORGE, KNYSNA, TO PLETTENBERG BAY, BACK TO N2 VIA TSITSIKAMA, INTO HUMANDSDORP, VIA JEFFREYS BAY, BACK TO N2, VIA UITENHAGE, TO PORT ELIZABETH AND RETURN ALONG THE SAME ROUTE.

OP.8434017. (2) FALTEIN LOYISO VICTOR LV ID NO 7606105785080. (3) DISTRICT: WYNBERG. POSTAL ADDRESS: 36045 QAMBA CRESCENT, MAKHAZA, KHAYELITSHA, 7784 C/O MR P MLOTYWA P O BOX 12, MAIN ROAD, MFULENI, 7100. (4) ADDITIONAL AUTHORITY, PERMIT NO. 1823809/3 FROM FALTEIN LOYISO VICTOR LV (22 X PASSENGERS, DISTRICT: WYNBERG). (5) 1 X 22 PASSENGERS. (6) THE CONVEYANCE OF PERSONS ON A PARTICULAR BUS ROUTE. (7) AUTHORITY:

Permit No. 1823809/3 ADDITIONAL AUTHORITY

LONG DISTANCE BUS SERVICE

Z02 STOCK ROAD PHILLIPI - JOHANNESBURG VIA N1

FROM JOE GQABI LONG DISTANCE FACILITY, RIGHT INTO TERMINUS ROAD, AT INTERSECTION TURN RIGHT INTO MARKET ROAD, AT INTERSECTION TURN RIGHT INTO STOCK ROAD (M36). TURN LEFT ONTO R300 ONRAMP AT STOCK ROAD / AZ BERMAN INTERSECTION. CARRY ON ALONG R300. TAKE N1 (PAARL) OFF RAMP TO THE RIGHT AT R300 / N1 INTERCHANGE AND CONTINUE ALONG N1. ALONG N1 TO BEAUFORT WEST, THREE SISTERS, RICHMOND, HANOVER, COLESBURG, TROMPSBURG, BLOEMFONTEIN, WINBURG, VENTERSBURG, BRANDFORT, THEUNISSEN, WELKOM, KROONSTAD, KOPPIES, VREDEFORT, PARYS, SASOLBURG, VEREENIGING, VANDERBIJLPARK, SEBONKENG, EVATON, ORANGE FARM, MEYERTON, LENASIA, SOWETO TO JOHANNESBURG AND RETURN ALONG THE SAME ROUTE.

Z03 STOCK ROAD PHILLIPI - JOHANNESBURG VIA N12

FROM JOE GQABI LONG DISTANCE FACILITY, RIGHT INTO TERMINUS ROAD, AT INTERSECTION TURN RIGHT INTO MARKET ROAD, AT INTERSECTION TURN RIGHT INTO STOCK ROAD (M36). TURN LEFT ONTO R300 ONRAMP AT STOCK ROAD / AZ BERMAN INTERSECTION. CARRY ON ALONG R300. TAKE N1 (PAARL) OFF RAMP TO THE RIGHT AT R300 / N1 INTERCHANGE AND CONTINUE ALONG N1. ALONG N1 TO BEAUFORT WEST, THREE SISTERS, LEFT ONTO N12 TO VICTORIA WEST, BRITSTOWN, STRYDEDBURG, HOPETOWN, INTO KIMBERLEY, TO WARRENTON, CHRISTIANA, BLOEMHOF, WOLMARANSTAD, KLERKSDORP, POTCHEFSTROOM, CARLTONVILLE, RANDOFNTEIN, KRUGERSDORP, ROODEPOORT, BOKSBURG, BENONI, SPRINGS, GERMISTON TO JOHANNESBURG AND RETURN ALONG THE SAME ROUTE.

Z04 STOCK ROAD PHILLIPI - RICHARDS BAY

FROM JOE GQABI LONG DISTANCE FACILITY, RIGHT INTO TERMINUS ROAD, AT INTERSECTION TURN RIGHT INTO MARKET ROAD, AT INTERSECTION TURN RIGHT INTO STOCK ROAD (M36). TURN LEFT ONTO R300 ONRAMP AT STOCK ROAD / AZ BERMAN INTERSECTION. CARRY ON ALONG R300. TAKE N1 (PAARL) OFF RAMP TO THE RIGHT AT R300 / N1 INTERCHANGE AND CONTINUE ALONG N1. ALONG N1 TO BEAUFORT WEST, RIGHT INTO R61, ALONG TO UMTATA, LEFT INTO N2 TO KOKSTAD, INTO PORT SHEPSTONE ALONG N2 VIA IXOPO INTO PIETERMARITZBURG, TO DURBAN, ALONG N2 TO UMDLOTI, TO TONGAAT, KWA DUKUZA, TUGELA MOUTH, MTUNZINI, LEFT TO EMPANGENI AND RIGHT TO RICHARDS BAY AND RETURN ALONG THE SAME ROUTE.

Z05 STOCK ROAD PHILLIPI - DURBAN VIA BLOEMFONTEIN

FROM JOE GQABI LONG DISTANCE FACILITY, RIGHT INTO TERMINUS ROAD, AT INTERSECTION TURN RIGHT INTO MARKET ROAD, AT INTERSECTION TURN RIGHT INTO STOCK ROAD (M36). TURN LEFT ONTO R300 ONRAMP AT STOCK ROAD / AZ BERMAN INTERSECTION. CARRY ON ALONG R300. TAKE N1 (PAARL) OFF RAMP TO THE RIGHT AT R300 / N1 INTERCHANGE AND CONTINUE ALONG N1. ALONG N1 TO BEAUFORT WEST, THREE SISTERS, RICHMOND, HANOVER, COLESBURG, TROMPSBURG, BLOEMFONTEIN, WINBURG, SENEKAL, BETHLEHEM, HARRISMITH, RIGHT INTO N3 TO ESTCORT, HOWICK TO PIETERMARITZBURG, CAMPER DOWN, CATO RIDGE, HILLCREST, PINETOWN TO DURBAN AND RETURN ALONG THE SAME ROUTE.

Z06 STOCK ROAD PHILLIPI - DURBAN VIA EASTERN CAPE

FROM JOE GQABI LONG DISTANCE FACILITY, RIGHT INTO TERMINUS ROAD, AT INTERSECTION TURN RIGHT INTO MARKET ROAD, AT INTERSECTION TURN RIGHT INTO STOCK ROAD (M36). TURN LEFT ONTO R300 ONRAMP AT STOCK ROAD / AZ BERMAN INTERSECTION. CARRY ON ALONG R300. TAKE N1 (PAARL) OFF RAMP TO THE RIGHT AT R300 / N1 INTERCHANGE AND CONTINUE ALONG N1. ALONG N1 TO BEAUFORT WEST, RIGHT INTO R61, ALONG R61 TO ABERDEEN, GRAAFF REINET, CRADOCK, TARKASTAD, QUEENSTOWN, COFIMVABA, ENGCOBO TO UMTATA, LEFT INTO N2 QUMBU, MOUNT AYLIFF, TO KOKSTAD, HARDING, PADDOCK, PORT SHEPSTONE, TO UMKOMAAS, UMGABABA, AMANZIMTOTI, UMLAZI, CHATSWORTH TO DURBAN AND RETURN ALONG THE SAME ROUTE. Z07 STOCK ROAD PHILLIPI - PORT ELIZABETH

FROM JOE GQABI LONG DISTANCE FACILITY, RIGHT INTO TERMINUS ROAD, AT INTERSECTION TURN RIGHT INTO MARKET ROAD, AT INTERSECTION TURN RIGHT INTO STOCK ROAD (M36). TURN LEFT ONTO R300 ONRAMP AT STOCK ROAD / AZ BERMAN INTERSECTION. CARRY ON ALONG R300. TAKE N1 OFF RAMP TO THE RIGHT AND CONTINUE ALONG N1, TAKE N2 (SOMERSET WEST) OFF RAMP TO THE RIGHT AT R300 / N2 INTERCHANGE. ALONG N2 TO VIA GRABOUW, VIA CALEDON, ALONG N2 TO

RIVIERSONDEREND, STORMSVLEI, TO SWELLENDAM, VIA RIVERSDALE, TO MOSSEL BAY, BACK TO N2, VIA GEORGE, KNYSNA, TO PLETTENBERG BAY, BACK TO N2 VIA TSITSIKAMA, INTO HUMANDSDORP, VIA JEFFREYS BAY, BACK TO N2, VIA UITENHAGE, TO PORT ELIZABETH AND RETURN ALONG THE SAME ROUTE. OR 8434018 (2) WYLD KIDDIES CARS WKC ID NO 20164255207 (3) DISTRICT: WYNBERG, PC

OP.8434018. (2) WYLD KIDDIES CABS WKC ID NO 201642525207. (3) DISTRICT: WYNBERG. POSTAL ADDRESS: 48 WOODLANDS DRIVE, RICHWOOD, CAPE TOWN, 7441 C/O MR P MLOTYWA P O BOX 12, MAIN ROAD, MFULENI, 7100. (4) ADDITIONAL AUTHORITY, PERMIT NO. 1873602/1 FROM WYLD KIDDIES CABS WKC (22 X PASSENGERS, DISTRICT: WYNBERG). (5) 1 X 22 PASSENGERS. (6) THE CONVEYANCE OF OTHER. (7) AUTHORITY:

Permit No. 1873602/1 ADDITIONAL AUTHORITY

SCHEDULE BUS SERVICE - JOE GWABI

(01) CISKEI ROUTE

FROM STOCK ROAD/JOE GQABI BUS RANK VIA STOCK ROAD AND TURN LEFT INTO R300, TURN RIGHT INTO N1, PAARL, WORCESTER, LAINGSBURG, BEAUFORT WEST, ABERDEEN, GRAAF REINETT, PEARSTON, COOKHOUSE, SOMERSET WEST, BEDFORD, ADELAIDE, FORT BEAUFORT, ALICE, KING WILLIAMSTOWN, MARKET SQUARE, EAST LONDON AND RETURN ALONG THE SAME ROUTE. (02) SOUTH ROUTE

(0-) 000000

FROM STOCK ROAD/JOE GQABI RANK VIA STOCK ROAD TURN LEFT INTO R300, TURN RIGHT INTO N1, PAARL, WORCESTER, LAINGSBURG, BEAUFORT WEST, ABERDEEN, GRAAF REINETT, CRADOCK, TARKASTAD, QUEENSTOWN, COFIMVABA, TSOMO, NGQAMAKHWE, BUTTERWORTH, IDUTYWA, WILOWVALE AND RETURN ALONG THE SAME ROUTE. (03) MAIN ROUTE

FROM STOCK ROAD/JOE GQABI RANK VIA STOCK ROAD TURN LEFT INTO R300, TURN RIGHT INTO N1, PAARL, WORCESTER, LAINGSBURG, BEAUFORT WEST, ABERDEEN, GRAAF REINETT, CRADOCK, TARKASTAD, QUEENSTOWN, COFIMVABA, ENGCOBO, UMTHTHA, TSOLO, QUMBU, MOUNT FRERE AND RETURN ALONG THE SAME ROUTE. (04) TOP ROUTE = 1

FROM STOCK ROAD/JOE GQABI RANK VIA STOCK ROAD TURN LEFT INTO R300, TURN RIGHT INTO N1, PAARL, WORCESTER, LAINGSBURG, BEAUFORT WEST, ABERDEEN, GRAAF REINETT, MIDDELBURG, STEYNSBURG, MOLTENO, DORDRECHT, INDIWE, ELLIOTT, UGGIE, MACLEAR, MOUNT FLETCHER, MATATIELE, AND RETURN ALONG THE SAME ROUTE. (05) TOP ROUTE = 2

FROM STOCK ROAD/JOE GQABI RANK VIA STOCK ROAD TURN LEFT INTO R300, TURN RIGHT INTO N1, PAARL, WORCESTER, LAINGSBURG, BEAUFORT WEST, ABERDEEN, GRAAF REINETT, MIDDELBURG, STEYNSBURG, MOLTENO, DORDRECHT, INDIWE, ELLIOTT, UGGIE, MACLEAR, TSOLO, QUMBU, MOUNT FRERE, LIBODE, LUSIKISIKI, AND RETURN ALONG THE SAME ROUTE. (06) NORTH ROUTE

(00) 110111111

FROM STOCK ROAD/JOE GQABI RANK VIA STOCK ROAD TURN LEFT INTO R300, TURN RIGHT INTO N1, PAARL, WORCESTER, LAINGSBURG, BEAUFORT WEST, THREE SISTERS, RICHMOND, HANOVER, VENTERSTAD, BURGERSDORP, ALIWAL NORTH, HERSCHELL, STERKSPRUIT AND RETURN ALONG THE SAME ROUTE. (07) CALA ROUTE

FROM STOCK ROAD/JOE GQABI RANK VIA STOCK ROAD TURN LEFT INTO R300, TURN RIGHT INTO N1, PAARL, WORCESTER, LAINGSBURG, BEAUFORT WEST, ABERDEEN, GRAAF REINETT, CRADOCK, TARKASTAD, QUEENSTOWN, LADY FRERE, CALA AND RETURN ALONG THE SAME ROUTE.

LONG DISTANCE BUS SERVICE

Z02 STOCK ROAD PHILLIPI - JOHANNESBURG N1

FROM JOE GQABI LONG DISTANCE FACILITY, RIGHT INTO TERMINUS ROAD, AT INTERSECTION TURN RIGHT INTO MARKET ROAD, AT INTERSECTION TURN RIGHT INTO STOCK ROAD (M36). TURN LEFT ONTO R300 ONRAMP AT STOCK ROAD / AZ BERMAN INTERSECTION. CARRY ON ALONG R300. TAKE N1 (PAARL) OFF RAMP TO THE RIGHT AT R300 / N1 INTERCHANGE AND CONTINUE ALONG N1. ALONG N1 TO BEAUFORT WEST, THREE SISTERS, RICHMOND, HANOVER, COLESBURG, TROMPSBURG, BLOEMFONTEIN, WINBURG, VENTERSBURG, BRANDFORT, THEUNISSEN, WELKOM, KROONSTAD, KOPPIES, VREDEFORT, PARYS, SASOLBURG, VEREENIGING, VANDERBIJLPARK, SEBONKENG, EVATON, ORANGE FARM, MEYERTON, LENASIA, SOWETO TO JOHANNESBURG AND RETURN ALONG THE SAME ROUTE.

Z03 STOCK ROAD PHILLIPI - JOHANNESBURG VIA N12

FROM JOE GQABI LONG DISTANCE FACILITY, RIGHT INTO TERMINUS ROAD, AT INTERSECTION TURN RIGHT INTO MARKET ROAD, AT INTERSECTION TURN RIGHT INTO STOCK ROAD (M36). TURN LEFT ONTO R300 ONRAMP AT STOCK ROAD / AZ BERMAN INTERSECTION. CARRY ON ALONG R300. TAKE N1 (PAARL) OFF RAMP TO THE RIGHT AT R300 / N1 INTERCHANGE AND CONTINUE ALONG N1. ALONG N1 TO BEAUFORT WEST, THREE SISTERS, LEFT ONTO N12 TO VICTORIA WEST, BRITSTOWN, STRYDEDBURG, HOPETOWN, INTO KIMBERLEY, TO WARRENTON, CHRISTIANA, BLOEMHOF, WOLMARANSTAD, KLERKSDORP, POTCHEFSTROOM, CARLTONVILLE, RANDOFNTEIN, KRUGERSDORP, ROODEPOORT, BOKSBURG, BENONI, SPRINGS, GERMISTON TO JOHANNESBURG AND RETURN ALONG THE SAME ROUTE.

Z04 STOCK ROAD PHILLIPI - RICHARDS BAY

FROM JOE GQABI LONG DISTANCE FACILITY, RIGHT INTO TERMINUS ROAD, AT INTERSECTION TURN RIGHT INTO MARKET ROAD, AT INTERSECTION TURN RIGHT INTO STOCK ROAD (M36). TURN LEFT ONTO R300 ONRAMP AT STOCK ROAD / AZ BERMAN INTERSECTION. CARRY ON ALONG R300. TAKE N1 (PAARL) OFF RAMP TO THE RIGHT AT R300 / N1 INTERCHANGE AND CONTINUE ALONG N1. ALONG N1 TO BEAUFORT WEST, RIGHT INTO R61, ALONG TO UMTATA, LEFT INTO N2 TO KOKSTAD, INTO PORT SHEPSTONE ALONG N2 VIA IXOPO INTO PIETERMARITZBURG, TO DURBAN, ALONG N2 TO UMDLOTI, TO TONGAAT, KWA DUKUZA, TUGELA MOUTH, MTUNZINI, LEFT TO EMPANGENI AND RIGHT TO RICHARDS BAY AND RETURN ALONG THE SAME ROUTE. Z05 STCK ROAD PHILLIPI - DURBAN VIA BLOEMFONTEIN

FROM JOE GQABI LONG DISTANCE FACILITY, RIGHT INTO TERMINUS ROAD, AT INTERSECTION TURN RIGHT INTO MARKET ROAD, AT INTERSECTION TURN RIGHT INTO STOCK ROAD (M36). TURN LEFT ONTO R300 ONRAMP AT STOCK ROAD / AZ BERMAN INTERSECTION. CARRY ON ALONG R300. TAKE N1 (PAARL) OFF RAMP TO THE RIGHT AT R300 / N1 INTERCHANGE AND CONTINUE ALONG N1. ALONG N1 TO BEAUFORT WEST, THREE SISTERS, RICHMOND, HANOVER, COLESBURG, TROMPSBURG, BLOEMFONTEIN, WINBURG, SENEKAL, BETHLEHEM, HARRISMITH, RIGHT INTO N3 TO ESTCORT, HOWICK TO PIETERMARITZBURG, CAMPER DOWN, CATO RIDGE, HILLCREST, PINETOWN TO DURBAN AND RETURN ALONG THE SAME ROUTE.

Z06 STCK ROAD PHILLIPI - DURBAN VIA EASTERN CAPE

FROM JOE GQABI LONG DISTANCE FACILITY, RIGHT INTO TERMINUS ROAD, AT INTERSECTION TURN RIGHT INTO MARKET ROAD, AT INTERSECTION TURN RIGHT INTO STOCK ROAD (M36). TURN LEFT ONTO R300 ONRAMP AT STOCK ROAD / AZ BERMAN INTERSECTION. CARRY ON ALONG R300. TAKE N1 (PAARL) OFF RAMP TO THE RIGHT AT R300 / N1 INTERCHANGE AND CONTINUE ALONG N1. ALONG N1 TO BEAUFORT WEST, RIGHT INTO R61, ALONG R61 TO ABERDEEN, GRAAFF REINET, CRADOCK, TARKASTAD, QUEENSTOWN, COFIMVABA, ENGCOBO TO UMTATA, LEFT INTO N2 QUMBU, MOUNT AYLIFF, TO KOKSTAD, HARDING, PADDOCK, PORT SHEPSTONE, TO UMKOMAAS, UMGABABA, AMANZIMTOTI, UMLAZI, CHATSWORTH TO DURBAN AND RETURN ALONG THE SAME ROUTE. Z07 STOCK ROAD PHILLIPI - PORT ELIZABETH

FROM JOE GQABI LONG DISTANCE FACILITY, RIGHT INTO TERMINUS ROAD, AT INTERSECTION TURN RIGHT INTO MARKET ROAD, AT INTERSECTION TURN RIGHT INTO STOCK ROAD (M36). TURN LEFT ONTO R300 ONRAMP AT STOCK ROAD / AZ BERMAN INTERSECTION. CARRY ON ALONG R300. TAKE N1 OFF RAMP TO THE RIGHT AND CONTINUE ALONG N1, TAKE N2 (SOMERSET WEST) OFF RAMP TO THE RIGHT AT R300 / N2 INTERCHANGE. ALONG N2 TO VIA GRABOUW, VIA CALEDON, ALONG N2 TO RIVIERSONDEREND, STORMSVLEI, TO SWELLENDAM, VIA RIVERSDALE, TO MOSSEL BAY, BACK TO N2, VIA GEORGE, KNYSNA, TO PLETTENBERG BAY, BACK TO N2 VIA TSITSIKAMA, INTO HUMANDSDORP, VIA JEFFREYS BAY, BACK TO N2, VIA UITENHAGE, TO PORT ELIZABETH AND RETURN ALONG THE SAME ROUTE. OP.8434028. (2) ERASMUS TAXIS E ID NO 201542121107. (3) DISTRICT: MALMESBURY. POSTAL ADDRESS: 53 MONTIQUE STREET, SAXONEA, ATLANTIS, 7349. (4) NEW APPLICATION. (5) 1 X 15 PASSENGERS. (6) THE CONVEYANCE OF OTHER. (7) AUTHORITY: STAFF SERVICE

THE CONVEYANCE OF EMPLOYEES/STAFF FROM THEIR PLACES OF RESIDENCE SITUATED IN DELFT,BLACKHEATH, EESTE RIVER, KHAYELITSHA, MANENBERG, PHILIPPI, LENTEGEUR, SAMORA, PORTLANDS, WESTGATE, WEASTRIDGE, RETREAT, PALICAN PARK, STRANDFONTEIN, ROCKLANDS, TAFELSIG, MFULENI, MITCHELS PLAIN, HAZENDAL, RONDEBOSCH, OTTERY, SEAWINDS, CAPRICON PARK, WOODLANDS, HEINS PARK, NYANGA, MANDELA PARK, SITE C, EASTRIDGE, BELHAR, LOST CITY, KHAYELITSHA TOWN2, STEENBERG, BRIDGETOWN, KENSIGTON, GARDEN VILLAGE, LANGA, KEWTOWN, LOTUS RIVER, SAMORA MACHEL, PHILIPPI LOWER CROSS ROAD, GUGULETHU, BONTEHEUWEL, KUILSRIVER, UITSIG, MAKHAZA, KUYASA, I SECTION, W SECTION, LUZUKO, BRAKENFELL, G PARK, LAVENDER HILL, LANGA, DUNOON, HANOVER PARK, N2, NY64, HEIDEVELD, BISHOP LAVIS, MATROOSFONTEIN, RUYTEWATCH, ELSIES RIVER, RAVENSMEAD, ATLANTIS, DARLING MAMRE TO THEIR PLACES OF EMPLOYMENT AT VISSERSHOK LANDFILL SITE AND RETURN ALONG THE SAME ROUTE. TIME TABLE

MORNINGS: 05H00 - 08H00 AFTERNOON: 15H00 - 19H00 OP.8434029. (2) ERASMUS TAXIS E ID NO 201542121107. (3) DISTRICT: MALMESBURY. POSTAL ADDRESS: 53 MONTIQUE STREET, SAXONEA, ATLANTIS, 7349. (4) NEW APPLICATION. (5) 1 X 15 PASSENGERS. (6) THE CONVEYANCE OF OWN EMPLOYEES. (7) AUTHORITY: STAFF SERVICE -----

THE CONVEYANCE OF EMPLOYEES/STAFF FROM THEIR PLACES OF RESIDENCE SITUATED IN DELFT, BLACKHEATH, EESTE RIVER, KHAYELITSHA, MANENBERG, PHILIPPI, LENTEGEUR, SAMORA, PORTLANDS, WESTGATE, WEASTRIDGE, RETREAT, PALICAN PARK, STRANDFONTEIN, ROCKLANDS, TAFELSIG, MFULENI, MITCHELS PLAIN, HAZENDAL, RONDEBOSCH, OTTERY, SEAWINDS, CAPRICON PARK, WOODLANDS, HEINS PARK, NYANGA, MANDELA PARK, SITE C, EASTRIDGE, BELHAR, LOST CITY, KHAYELITSHA TOWN2, STEENBERG, BRIDGETOWN, KENSIGTON, GARDEN VILLAGE, LANGA, KEWTOWN, LOTUS RIVER, SAMORA MACHEL, PHILIPPI LOWER CROSS ROAD, GUGULETHU, BONTEHEUWEL, KUILSRIVER, UITSIG, MAKHAZA, KUYASA, I SECTION, W SECTION, LUZUKO, BRAKENFELL, G PARK, LAVENDER HILL, LANGA, DUNOON, HANOVER PARK, N2, NY64, HEIDEVELD, BISHOP LAVIS, MATROOSFONTEIN, RUYTEWATCH, ELSIES RIVER, RAVENSMEAD, ATLANTIS, DARLING MAMRE TO THEIR PLACES OF EMPLOYMENT AT VISSERSHOK LANDFILL SITE AND RETURN ALONG THE SAME ROUTE. TIME TABLE MORNINGS: 05H00 - 08H00 AFTERNOON: 15H00 - 19H00 OP.8434035. (2) TEDDOS TRANSPORT ID NO 200717710323. (3) DISTRICT: GANYESA. POSTAL ADDRESS: 18 17TH AVENUE, ELSIES RIVER, ELSIES RIVER, 7490. (4) NEW APPLICATION. (5) 1 X 10 PASSENGERS. (6) THE CONVEYANCE OF OTHER. (7) AUTHORITY: CHARTER SERVICE FROM HOLDER'S PLACE OF BUSINESS SITUATED AT 18 17TH AVENUE, ELSIES RIVER TO POINTS WITHIN THE WESTERN CAPE PROVINCE AND RETURN ALONG THE SAME ROUTE. STAFF SERVICE THE CONVEYANCE OF EMPLOYEES/STAFF FROM THEIR PLACES OF RESIDENCE SITUATED IN BELLVILLE, PAROW TO THEIR PLACES OF EMPLOYMENT AT PARMALAT PAROW INDUSTRIA AND RETURN ALONG THE SAME ROUTE. TIME TABLE MORNINGS: 05H00 - 08H00 13H00 - 16H00 AFTERNOON: OP.8434036. (2) TEDDOS TRANSPORT ID NO 200717710323. (3) DISTRICT: GANYESA. POSTAL ADDRESS: 18 17TH AVENUE, ELSIES RIVER, ELSIES RIVER, 7490. (4) NEW APPLICATION. (5) 1 X 10 PASSENGERS. (6) THE CONVEYANCE OF OTHER. (7) AUTHORITY: CHARTER SERVICE FROM HOLDER'S PLACE OF BUSINESS SITUATED AT 18 17TH AVENUE, ELSIES RIVER TO POINTS WITHIN THE REPUBLIC OF SOUTH AFRICA AND RETURN ALONG THE SAME ROUTE. STAFF SERVICE THE CONVEYANCE OF EMPLOYEES/STAFF FROM THEIR PLACES OF RESIDENCE SITUATED IN BELLVILLE, PAROW TO THEIR PLACES OF EMPLOYMENT AT PARMALAT PAROW INDUSTRIA AND RETURN ALONG THE SAME ROUTE. TIME TABLE MORNINGS: 05H00 - 08H00 AFTERNOON: 13H00 - 16H00 OP.8434037. (2) MTAMBEKA WELILE TIMOTHY WT ID NO 6508235759087. (3) DISTRICT: WYNBERG. POSTAL ADDRESS: 12 SIERA WAY, MANDALAY, MITCHELLS PLAIN, 7785 C/O MR P MLOTYWA P O BOX 12, MAIN ROAD, MFULENI, 7100. (4) ADDITIONAL AUTHORITY, PERMIT NO. 1811380/4 FROM MTAMBEKA WELILE TIMOTHY WT (15 X PASSENGERS, DISTRICT: WYNBERG). (5) 1 X 15 PASSENGERS. (6) THE CONVEYANCE OF TAXI PASSENGERS. (7) AUTHORITY: Permit No. 1811380/4 ADDITIONAL AUTHORITY MINIBUS TAXI SERVICES

V51 NYANGA - PORT ELIZABETH

FROM NYANGA CENTRAL MINIBUS TAXI TERMINUS SITUATED AT THE CORNER OF EMMS DRIVE, RIGHT INTO EMMS DRIVE, LEFT INTO TERMINUS ROAD, LEFT INTO GREAT DUTCH STREET, WHICH BECOMES NTLANGANO CRESCENT STRAIGHT INTO BORCHERDS QUARRY ROAD, RIGHT ONTO THE N2 PROCEED STRAIGHT ALONG THE N2 TO RIVIERSONDEREND, SWELLENDAM, HEIDELBERG, RIVERSDALE, GEORGE, KNYSNA, PLETTENBERG BAY TO PORT ELIZABETH AND RETURN ALONG THE SAME ROUTE. V52 NYANGA - HERMANUS

FROM NYANGA CENTRAL MINIBUS TAXI TERMINUS SITUATED AT THE CORNER OF EMMS DRIVE, RIGHT INTO EMMS DRIVE, LEFT INTO TERMINUS ROAD, LEFT INTO GREAT DUTCH STREET, WHICH BECOMES NTLANGANO CRESCENT STRAIGHT INTO BORCHERDS QUARRY ROAD, RIGHT ONTO THE N2 PROCEED STRAIGHT ALONG THE N2 TO HERMANUS AND RETURN ALONG THE SAME ROUTE. V53 NYANGA - DURBAN

FROM NYANGA CENTRAL MINIBUS TAXI TERMINUS SITUATED AT THE CORNER OF EMMS DRIVE, RIGHT INTO EMMS DRIVE, LEFT INTO TERMINUS ROAD, LEFT INTO GREAT DUTCH STREET, WHICH BECOMES NTLANGANO CRESCENT STRAIGHT INTO BORCHERDS QUARRY ROAD, RIGHT ONTO THE N2 PROCEED STRAIGHT ALONG THE N2 LEFT ONTO R300 OFF-RAMP ONTO R300 RIGHT ONTO N1 PROCEED STRAIGHT ALONG THE N1 TO PAARL, WORCESTER, LAINGSBURG, BEAUFORT WEST, ABERDEEN, GRAAFF-REINET, CRADOCK, TARKASTAD, QUEENSTOWN, COFIMVABA, ENGCOBO, UMTATA, QUMBU, MOUNT FRERE, MOUNT AYLIFF, BROOKS NEK, HARDING, PORT SHEPSTONE TO DURBAN AND RETURN ALONG THE SAME ROUTE.

V54 NYANGA - BUTTERWORTH

FROM THE TAXI RANK IN NYANGA INTO SITHANDATHU AVENUE, LEFT INTO NTLANGANO CRESCENT INTO BORCHERDS QUARRY ROAD, RIGHT INTO SETTLERS WAY LEFT INTO N2, LEFT INTO R300 RIGHT INTO N1 ALONG N1 TO PAARL, WORCESTER, LAINGSBURG, PRINCE ALBERT, LEEU GAMKA, BEAUFORT WEST, ABERDEEN, GRAAFF-REINET, SOMERSET EAST, FORT BEAUFORT, ALICE, KING WILLIAMS TOWN, BISHO TO BUTTERWORTH AND RETURN ALONG THE SAME ROUTE **T28 NYANGA - LUSIKISIKI**

FROM THE TAXI RANK IN NYANGA, INTO SITHANDATHU AVENUE, LEFT INTO NTLANGANO CRESCENT, INTO BORCHERDS QUARRY ROAD, RIGHT INTO SETTLERS WAY, LEFT INTO N2, LEFT INTO R300, RIGHT INTO N1 ALONG N1 TO BEAUFORT WEST, RIGHT INTO R61, LEFT INTO N9 TO GRAAFF - REINET, RIGHT INTO N10 TO CRADOCK, FROM N10 RIGHT INTO R61 TO TARKASTAD RIGHT INTO N6 TO QUEENSTOWN INTO CATHCART RIGHT INTO COFIMVABA INTO ENGCOBO INTO UMTATA, LEFT INTO N2 TO QUMBU, INTO MOUNT AYLIFF, MOUNT FLETCHER INTO FLAGSTAFF TO LUSIKISIKI AND RETURN ALONG THE SAME ROUTE.

T29 NYANGA - PORT ST. JOHNS

FROM THE TAXI RANK IN NYANGA, INTO SITHANDATHU AVENUE, LEFT INTO NTLANGANO CRESCENT, INTO BORCHERDS QUARRY ROAD, RIGHT INTO SETTLERS WAY, LEFT INTO N2, LEFT INTO R300, RIGHT INTO N1 ALONG N1 TO BEAUFORT WEST, RIGHT INTO R61, LEFT INTO N9 TO GRAAFF - REINET, RIGHT INTO N10 TO CRADOCK, FROM N10 RIGHT INTO R61 TO TARKASTAD RIGHT INTO N6 TO QUEENSTOWN INTO CATHCART ROAD. RIGHT INTO R61 TO COFIMVABA INTO ENGCOBO INTO UMTATA INTO BANDINGVILLE INTO LIBODE VIA NTLAZA TO PORT ST. JOHNS AND RETURN ALONG THE SAME ROUTE. T30 NYANGA - COFFI BAY

FROM THE TAXI RANK IN NYANGA, INTO SITHANDATHU AVENUE, LEFT INTO NTLANGANO CRESCENT, INTO BORCHERDS QUARRY ROAD, RIGHT INTO SETTLERS WAY, LEFT INTO N2, LEFT INTO R300, RIGHT INTO N1 ALONG N1 TO BEAUFORT WEST, RIGHT INTO R61, LEFT INTO N9 TO GRAAFF - REINET, RIGHT INTO N10 TO CRADOCK, FROM N10 RIGHT INTO R61 TO TARKASTAD RIGHT INTO N6 TO QUEENSTOWN INTO CATHCART ROAD, RIGHT INTO COFIMVABA, INTO ENGCOBO INTO UMTATA LEFT INTO N2 LEFT INTO VIEDGERSVILLE ROAD TO MQUANDULI TO COFFI BAY AND RETURN ALONG THE SAME ROUTE.

T31 NYANGA - BHIZANA

FROM THE TAXI RANK IN NYANGA, INTO SITHANDATHU AVENUE, LEFT INTO NTLANGANO CRESCENT, INTO BORCHERDS QUARRY ROAD, RIGHT INTO SETTLERS WAY, LEFT INTO N2, LEFT INTO R300, RIGHT INTO N1 ALONG N1 TO BEAUFORT WEST, RIGHT INTO R61, LEFT INTO N9 TO GRAAFF - REINET, RIGHT INTO N10 TO CRADOCK, FROM N10 RIGHT INTO R61 TO TARKASTAD RIGHT INTO N6 TO QUEENSTOWN INTO CATHCART ROAD, RIGHT INTO R61, ALONG R61 TO UMTATA, LEFT INTO N2 TO MOUNT AYLIFF RIGHT INTO R61 TO BHIZANA AND RETURN ALONG THE SAME ROUTE. T32 NYANGA - ELLIOTDALE (XHORHA)

FROM THE TAXI RANK IN NYANGA, INTO SITHANDATHU AVENUE, LEFT INTO NTLANGANO CRESCENT, INTO BORCHERDS QUARRY ROAD, RIGHT INTO SETTLERS WAY, LEFT INTO N2, LEFT INTO R300, RIGHT INTO N1 ALONG N1 TO BEAUFORT WEST, RIGHT INTO R61, LEFT INTO N9 TO GRAAFF - REINET, RIGHT INTO N10 TO CRADOCK, FROM N10 RIGHT INTO R61 TO TARKASTAD RIGHT INTO N6 TO QUEENSTOWN INTO CATHCART ROAD, RIGHT INTO R61 TO COFIMVABA RIGHT TO TSOMO INTO NGQAMAKHWE TO NDABAKAZI LEFT INTO N2 TO BUTTERWORTH INTO IDUTYWA ALONG N2 RIGHT INTO VIEDGESVILLE INTO MQUANDULI TO ELLIOTDALE AND RETURN ALONG THE SAME ROUTE. V78 NYANGA - EAST LONDON

FROM NYANGA CENTRAL MINIBUS TAXI TERMINUS SITUATED AT THE CORNER OF EMMS DRIVE, RIGHT INTO EMMS DRIVE, LEFT INTO TERMINUS ROAD, LEFT INTO GREAT DUTCH STREET, WHICH BECOMES NTLANGANO CRESCENT STRAIGHT INTO BORCHERDS QUARRY ROAD, RIGHT ONTO THE N2 PROCEED STRAIGHT ALONG THE N2 TO GRABOUW, CALEDON, SWELLENDAM, RIVIERSONDEREND, MOSSEL BAY, GEORGE, KNYSNA, PORT ELIZABETH, PORT ALFRED, GRAHAMSTOWN, PEDDIE TO EAST LONDON AND RETURN ALONG THE SAME ROUTE.

V79 NYANGA - EAST LONDON

FROM NYANGA CENTRAL MINIBUS TAXI TERMINUS SITUATED AT THE CORNER OF EMMS DRIVE, RIGHT INTO EMMS DRIVE, LEFT INTO TERMINUS ROAD, LEFT INTO GREAT DUTCH STREET, WHICH BECOMES NTLANGANO CRESCENT STRAIGHT INTO BORCHERDS QUARRY ROAD, RIGHT ONTO THE N2 TURN LEFT INTO R300 PROCEED STRAIGHT ALONG THE R300, RIGHT ONTO N1 OFF-RAMP ONTO THE N1 TOWARDS PAARL, WORCESTER, ASHTON, SWELLENDAM, HEIDELBERG, GEORGE, KNYSNA, PLETTENBERG BAY, PORT ELIZABETH, PORT ALFRED TO EAST LONDON AND RETURN ALONG THE SAME ROUTE. V80 NYANGA - MATATIELE

FROM NYANGA CENTRAL MINIBUS TAXI TERMINUS SITUATED AT THE CORNER OF EMMS DRIVE, RIGHT INTO EMMS DRIVE, LEFT INTO TERMINUS ROAD, LEFT INTO GREAT DUTCH STREET, WHICH BECOMES NTLANGANO CRESCENT STRAIGHT INTO BORCHERDS QUARRY ROAD, RIGHT ONTO THE N2 TURN LEFT INTO R300 PROCEED STRAIGHT ALONG THE R300, RIGHT ONTO N1 OFF-RAMP ONTO THE N1 TOWARDS PAARL, WORCESTER, LAINGSBURG, BEAUFORT WEST, ABERDEEN, GRAAFFREINET, MIDDLEBURG, STEYNSBERG, MOLTENO, DORDRECHT, INDWE, ELLIOT, UGIE, MACLEAR, MOUNT FLETCHER TO MATATIELE AND RETURN ALONG THE SAME ROUTE. V81 NYANGA - MATATIELE

FROM NYANGA CENTRAL MINIBUS TAXI TERMINUS SITUATED AT THE CORNER OF EMMS. DRIVE, RIGHT INTO EMMS DRIVE, LEFT INTO TERMINUS ROAD, LEFT INTO GREAT DUTCH STREET, WHICH BECOMES NTLANGANO CRESCENT STRAIGHT INTO BORCHERDS QUARRY ROAD, RIGHT ONTO THE N2 TURN LEFT INTO R300 PROCEED STRAIGHT ALONG THE R300, RIGHT ONTO N1 OFF-RAMP ONTO THE N1 TOWARDS PAARL, WORCESTER, LAINGSBURG, BEAUFORT WEST, ABERDEEN, GRAAFFREINET, CRADOCK, TARKASTAD, QUEENSTOWN, LADY FRERE, CALLA, ELLIOT, UGIE, MACLEAR, MOUNT FLETCHER TO MATATIELE AND RETURN ALONG THE SAME ROUTE. V82 NYANGA - KEISKAMMAHOEK

FROM NYANGA CENTRAL MINIBUS TAXI TERMINUS SITUATED AT THE CORNER OF EMMS DRIVE, RIGHT INTO EMMS DRIVE, LEFT INTO TERMINUS ROAD, LEFT INTO GREAT DUTCH STREET, WHICH BECOMES NTLANGANO CRESCENT STRAIGHT INTO BORCHERDS QUARRY ROAD, RIGHT ONTO THE N2 TURN LEFT INTO R300 PROCEED STRAIGHT ALONG THE R300, RIGHT ONTO N1 OFF-RAMP ONTO THE N1 TOWARDS PAARL, WORCESTER, LAINGSBURG, BEAUFORT WEST, ABERDEEN, GRAAFFREINET, PEARSTON, COOKHOUSE, FORT BEAUFORT, ALICE, PEDDIE TO KEISKAMMAHOEK AND RETURN ALONG THE SAME ROUTE.

V87 NYANGA - TELLE BRIDGE

FROM NYANGA CENTRAL MINIBUS TAXI TERMINUS SITUATED AT THE CORNER OF EMMS DRIVE, RIGHT INTO EMMS DRIVE, LEFT INTO TERMINUS ROAD, LEFT INTO GREAT DUTCH STREET, WHICH BECOMES NTLANGANO CRESCENT STRAIGHT INTO BORCHERDS QUARRY ROAD, RIGHT ONTO THE N2 TURN LEFT INTO R300 PROCEED STRAIGHT ALONG THE R300 RIGHT ONTO N1 OFE-RAMP ONTO THE N1 TOWARDS PAARL WORCESTER

QUARRY ROAD, RIGHT ONTO THE N2 TURN LEFT INTO R300 PROCEED STRAIGHT ALONG THE R300, RIGHT ONTO N1 OFF-RAMP ONTO THE N1 TOWARDS PAARL, WORCESTER, LAINGSBURG, BEAUFORT WEST, THREE SISTERS, RICHMOND, HANOVER, COLESBURG, VENTERSTAD, BURGERSDORP, ALIWAL NORTH, STERKSPRUIT TO TELLE BRIDGE AND RETURN ALONG THE SAME ROUTE.

V88 NYANGA - BHIZANA

FROM NYANGA CENTRAL MINIBUS TAXI TERMINUS SITUATED AT THE CORNER OF EMMS DRIVE, RIGHT INTO EMMS DRIVE, LEFT INTO TERMINUS ROAD, LEFT INTO GREAT DUTCH STREET, WHICH BECOMES NTLANGANO CRESCENT STRAIGHT INTO BORCHERDS QUARRY ROAD, RIGHT ONTO THE N2 TURN LEFT INTO R300 PROCEED STRAIGHT ALONG THE R300, RIGHT ONTO N1 OFF-RAMP ONTO THE N1 TOWARDS PAARL, WORCESTER, LAINGSBURG, BEAUFORT WEST, ABERDEEN, GRAAFFREINET, CRADOCK, TARKASTAD, QUEENSTOWN, COFIMVABA, ENGCOBO, UMTATA, QUMBU, MOUNT FRERE, MOUNT FLETCHER, MOUNT AYLIFF TO BHIZANA AND RETURN ALONG THE SAME ROUTE. T33 NYANGA - PORT ELIZABETH

FROM THE TAXI RANK IN NYANGA, INTO SITHANDATHU AVENUE, LEFT INTO NTLANGANO CRESCENT, INTO BORCHERDS QUARRY ROAD, RIGHT INTO SETTLERS WAY (N2) VIA GRABOUW VIA CALEDON ALONG N2 INTO RIVIERSONDEREND INTO SWELLENDAM INTO RIVERSDALE VIA MOSSEL BAY BACK TO N2 VIA GEORGE BACK TO N2 INTO UITENHAGE TO PORT ELIZABETH AND RETURN ALONG THE SAME ROUTE. T34 NYANGA - EAST LONDON

FROM THE TAXI RANK IN NYANGA, INTO SITHANDATHU AVENUE, LEFT INTO NTLANGANO CRESCENT, INTO BORCHERDS QUARRY ROAD, RIGHT INTO SETTLERS WAY (N2) ALONG N2 TO PORT ELIZABETH INTO GRAHAMSTOWN SETTLERS WAY, BACK TO N2 ALONG N2 INTO PEDDIE INTO KING WILLIAMS TOWN INTO MDANTSANE INTO EAST LONDON AND RETURN ALONG THE SAME ROUTE. T27 NYANGA - TSOLO

FROM THE TAXI RANK IN NYANGA, INTO SITHANDATHU AVENUE, LEFT INTO NTLANGANO CRESCENT, INTO BORCHERDS QUARRY ROAD, RIGHT INTO SETTLERS WAY, LEFT INTO N2, LEFT INTO R300, RIGHT INTO N1 ALONG N1 TO BEAUFORT WEST, RIGHT INTO R61, LEFT INTO N9 TO GRAAFF - REINET ALONG N9 TO MIDDLEBURG, LEFT INTO R56 TO STEYNSBURG INTO MOLTENO, INTO DODRECHT, INTO INDWE INTO UGIE INTO MCLEAR TO TSOLO AND RETURN ALONG THE SAME ROUTE. V50 NYANGA - GEORGE

FROM NYANGA CENTRAL MINIBUS TAXI TERMINUS SITUATED AT THE CORNER OF EMMS DRIVE, RIGHT INTO EMMS DRIVE, LEFT INTO TERMINUS ROAD, LEFT INTO GREAT DUTCH STREET, WHICH BECOMES NTLANGANO CRESCENT STRAIGHT INTO BORCHERDS QUARRY ROAD, RIGHT ONTO THE N2 PROCEED STRAIGHT ALONG THE N2 TO SWELLENDAM, HEIDELBERG, RIVERSDALE AND MOSSEL BAY TOWARDS GEORGE AND RETURN ALONG THE SAME ROUTE.

V83 NYANGA - CALA

FROM NYANGA CENTRAL MINIBUS TAXI TERMINUS SITUATED AT THE CORNER OF EMMS DRIVE, RIGHT INTO EMMS DRIVE, LEFT INTO TERMINUS ROAD, LEFT INTO GREAT DUTCH STREET, WHICH BECOMES NTLANGANO CRESCENT STRAIGHT INTO BORCHERDS QUARRY ROAD, RIGHT ONTO THE N2 TURN LEFT INTO R300 PROCEED STRAIGHT ALONG THE R300, RIGHT ONTO N1 OFF-RAMP ONTO THE N1 TOWARDS PAARL, WORCESTER, LAINGSBURG, BEAUFORT WEST, ABERDEEN, GRAAFFREINET, CRADOCK, TARKASTAD, QUEENSTOWN, LADY FRERE TO CALA AND RETURN ALONG THE SAME ROUTE. V84 NYANGA - UMTATA

FROM NYANGA CENTRAL MINIBUS TAXI TERMINUS SITUATED AT THE CORNER OF EMMS DRIVE, RIGHT INTO EMMS DRIVE, LEFT INTO TERMINUS ROAD, LEFT INTO GREAT DUTCH STREET, WHICH BECOMES NTLANGANO CRESCENT STRAIGHT INTO BORCHERDS QUARRY ROAD, RIGHT ONTO THE N2 TURN LEFT INTO R300 PROCEED STRAIGHT ALONG THE R300, RIGHT ONTO N1 OFF-RAMP ONTO THE N1 TOWARDS PAARL, WORCESTER, LAINGSBURG, BEAUFORT WEST, ABERDEEN, GRAAFFREINET, CRADOCK, TARKASTAD, QUEENSTOWN, COFIMVABA, TSOMO, NGQAMAKWE, BUTTERWORTH, CENTANE, IDUTYWA, ELLIOTSDALE, MQANDULI TO UMTATA AND RETURN ALONG THE SAME ROUTE. V85 NYANGA - WILLOWVALE

FROM NYANGA CENTRAL MINIBUS TAXI TERMINUS SITUATED AT THE CORNER OF EMMS DRIVE, RIGHT INTO EMMS DRIVE, LEFT INTO TERMINUS ROAD, LEFT INTO GREAT DUTCH STREET, WHICH BECOMES NTLANGANO CRESCENT STRAIGHT INTO BORCHERDS QUARRY ROAD, RIGHT ONTO THE N2 TURN LEFT INTO R300 PROCEED STRAIGHT ALONG THE R300, RIGHT ONTO N1 OFF-RAMP ONTO THE N1 TOWARDS PAARL, WORCESTER, LAINGSBURG, BEAUFORT WEST, ABERDEEN, GRAAFFREINET, CRADOCK, TARKASTAD, QUEENSTOWN, COFIMVABA, TSOMO, NGQAMAKWE, BUTTERWORTH, CENTANE TO WILLOWVALE AND RETURN ALONG THE SAME ROUTE. V86 NYANGA - UMTATA

FROM NYANGA CENTRAL MINIBUS TAXI TERMINUS SITUATED AT THE CORNER OF EMMS DRIVE, RIGHT INTO EMMS DRIVE, LEFT INTO TERMINUS ROAD, LEFT INTO GREAT DUTCH STREET, WHICH BECOMES NTLANGANO CRESCENT STRAIGHT INTO BORCHERDS QUARRY ROAD, RIGHT ONTO THE N2 TURN LEFT INTO R300 PROCEED STRAIGHT ALONG THE R300, RIGHT ONTO N1 OFF-RAMP ONTO THE N1 TOWARDS PAARL, WORCESTER, LAINGSBURG, BEAUFORT WEST, ABERDEEN, GRAAFFREINET, MIDDLEBURG, STEYNSBURG, THREE SISTERS, HANOVER, COLESBURG, BURGERSDORP, ALIWAL NORTH, STERKSPRUIT, CRADOCK, SADA, QUEENSTOWN, LADY FRERE,

COFIMVABA, TSOMO, ENGCOBO, DORDRECHT, INDWE,

UGIE, MACLEAR, TSOLO, QUMBU, MOUNT FRERE, MOUNT FLETCHER, MATATIELE, KOKSTAD, PEARSTON, ADELAIDE, FORT BEAUFORT, ALICE, PEDDIE, KING WILLIAMS TOWN, EAST LONDON, BUTTERWORTH, CENTANE, IDUTYWA, WILLOWVALE TO UMTATA AND RETURN ALONG THE SAME ROUTE.

OP.8434038. (2) NTLABATI ZIPHILELE GELATI ZG ID NO 6411155679080. (3) DISTRICT: WYNBERG. POSTAL ADDRESS: 5 ERF 16475, DYUSHU ROAD, BROWNS FARM, 7785 C/O MR P MLOTYWA P O BOX 12, MAIN ROAD, MFULENI, 7100. (4) ADDITIONAL AUTHORITY, PERMIT NO. 1778041/6 FROM NTLABATI ZIPHILELE GELATI ZG (15 X PASSENGERS, DISTRICT: WYNBERG). (5) 1 X 15 PASSENGERS. (6) THE CONVEYANCE OF TAXI PASSENGERS. (7) AUTHORITY:

Permit No. 1778041/6 ADDITIONAL AUTHORITY

MINIBUS TAXI SERVICE

V51 NYANGA - PORT ELIZABETH

.....

FROM NYANGA CENTRAL MINIBUS TAXI TERMINUS SITUATED AT THE CORNER OF EMMS DRIVE, RIGHT INTO EMMS DRIVE, LEFT INTO TERMINUS ROAD, LEFT INTO GREAT DUTCH STREET, WHICH BECOMES NTLANGANO CRESCENT STRAIGHT INTO BORCHERDS QUARRY ROAD, RIGHT ONTO THE N2 PROCEED STRAIGHT ALONG THE N2 TO RIVIERSONDEREND, SWELLENDAM, HEIDELBERG, RIVERSDALE, GEORGE, KNYSNA, PLETTENBERG BAY TO PORT ELIZABETH AND RETURN ALONG THE SAME ROUTE. V52 NYANGA - HERMANUS

FROM NYANGA CENTRAL MINIBUS TAXI TERMINUS SITUATED AT THE CORNER OF EMMS DRIVE, RIGHT INTO EMMS DRIVE, LEFT INTO TERMINUS ROAD, LEFT INTO GREAT DUTCH STREET, WHICH BECOMES NTLANGANO CRESCENT STRAIGHT INTO BORCHERDS QUARRY ROAD, RIGHT ONTO THE N2 PROCEED STRAIGHT ALONG THE N2 TO HERMANUS AND RETURN ALONG THE SAME ROUTE.

V53 NYANGA - DURBAN

FROM NYANGA CENTRAL MINIBUS TAXI TERMINUS SITUATED AT THE CORNER OF EMMS DRIVE, RIGHT INTO EMMS DRIVE, LEFT INTO TERMINUS ROAD, LEFT INTO GREAT DUTCH STREET, WHICH BECOMES NTLANGANO CRESCENT STRAIGHT INTO BORCHERDS QUARRY ROAD, RIGHT ONTO THE N2 PROCEED STRAIGHT ALONG THE N2 LEFT ONTO R300 OFF-RAMP ONTO R300 RIGHT ONTO N1 PROCEED STRAIGHT ALONG THE N1 TO PAARL, WORCESTER, LAINGSBURG, BEAUFORT WEST, ABERDEEN, GRAAFF-REINET, CRADOCK,TARKASTAD, QUEENSTOWN, COFIMVABA, ENGCOBO, UMTATA, QUMBU, MOUNT FRERE, MOUNT AYLIFF, BROOKS NEK, HARDING, PORT SHEPSTONE TO DURBAN AND RETURN ALONG THE SAME ROUTE.

V54 NYANGA - BUTTERWORTH

FROM THE TAXI RANK IN NYANGA INTO SITHANDATHU AVENUE, LEFT INTO NTLANGANO CRESCENT INTO BORCHERDS QUARRY ROAD, RIGHT INTO SETTLERS WAY LEFT ONTO N2, LEFT ONTO R300 RIGHT ONTO N1 ALONG N1 TO PAARL, WORCESTER, LAINGSBURG, PRINCE ALBERT, LEEU GAMKA, BEAUFORT WEST, ABERDEEN, GRAAFF-REINET, SOMERSET EAST, FORT BEAUFORT, ALICE, KING WILLIAMS TOWN, BISHO TO BUTTERWORTH AND RETURN ALONG THE SAME ROUTE. T28 NYANGA - LUSIKISIKI

FROM THE TAXI RANK IN NYANGA, INTO SITHANDATHU AVENUE, LEFT INTO NTLANGANO CRESCENT, INTO BORCHERDS QUARRY ROAD, RIGHT INTO SETTLERS WAY, LEFT ONTO N2, LEFT ONTO R300, RIGHT ONTO N1 ALONG N1 TO BEAUFORT WEST, RIGHT ONTO R61, LEFT ONTO N9 TO GRAAFF - REINET, RIGHT ONTO N10 TO CRADOCK, FROM N10 RIGHT ONTO R61 TO TARKASTAD RIGHT ONTO N6 TO QUEENSTOWN INTO CATHCART RIGHT INTO COFIMVABE INTO ENGCOBO INTO UMTATA, LEFT INTO N2 TO QUMBU, INTO MOUNT FLETCHER, INTO FLAGSTAFF TO LUSISKISIKI AND RETURN ALONG THE SAME ROUTE. T29 NYANGA - PORT ST. JOHNS

FROM THE TAXI RANK IN NYANGA, INTO SITHANDATHU AVENUE, LEFT INTO NTLANGANO CRESCENT, INTO BORCHERDS QUARRY ROAD, RIGHT INTO SETTLERS WAY, LEFT INTO R300, RIGHT ONTO N1 ALONG N1 TO BEAUFORT WEST, RIGHT INTO R61, LEFT ONTO N9 TO GRAAF - REINET, RIGHT INTO N10 TO CRADOCK, FROM N10 RIGHT INTO R61 TO TARKASTAD RIGHT ONTO N6 TO QUEENSTOWN INTO CATHCART ROAD, RIGHT INTO R61 TO COFIMVABA INTO ENGCOBO INTO UMTATA INTO BANDINGVILLE INTO LIBODE VIA NTLAZA TO PORT ST.JOHNS AND RETURN ALONG THE SAME ROUTE. T30 NYANGA - COFFI BAY

FROM THE TAXI RANK IN NYANGA, INTO SITHANDU AVENUE, LEFT INTO NTLANGANO CRESCENT, INTO BORCHERDS QUARRY ROAD, RIGHT INTO SETTLERS WAY, LEFT ONTO N2, LEFT ONTO R300, RIGHT ONTO N1 ALONG N1 TO BEAUFORT WEST, RIGHT INTO R61 LEFT ONTO N9 TO GRAAFF - REINET, RIGHT ONTO N10 TO CRADOCK, FROM N10 RIGHT INTO R61 TO TARKASTAD RIGHT ONTO N6 TO QUEENSTOWN INTO CATHCART ROAD, RIGHT INTO COFIMVABA, INTO ENGCOBO INTO UMTATA LEFT INTO N2 LEFT INTO VIEDGERSVILLE ROAD TO MQUANDULI TO COFFI BAY AND RETURN ALONG THE SAME ROUTE.

T31 NYANGA - BHIZANA

FROM THE TAXI RANK IN NYANGA, INTO SITHANDATHU AVENUE, LEFT INTO NTLANGANO CRESCENT, INTO BORCHERDS QUARRY ROAD, RIGHT INTO SETTLERS WAY, LEFT ONTO N2, LEFT ONTO R300, RIGHT ONTO N1 ALONG N1 TO BEAUFORT WEST, RIGHT ONTO R61, LEFT ONTO N9 GRAAFF - REINET, RIGHT ONTO N10 TO CRADOCK, FROM N10 RIGHT ONTO R61 TO UMTATA, LEFT ONTO N2 TO MOUNT AYLIFF RIGHT ONTO R61 TO BHIZANA AND RETURN ALONG THE SAME ROUTE. T32 NYANGA - ELLIOTDALE (XHORHA)

132 NTANGA - ELLIOTDALE (ANORNA)

FROM THE TAXI RANK IN NYANGA, INTO SITHANDATHU AVENUE, LEFT INTO NTLANGANO CRESCENT, INTO BORCHERDS QUARRY ROAD, RIGHT INTO SETTLERS WAY, LEFT ONTO N2, LEFT ONTO R300, RIGHT ONTO N1 ALONG N1 TO BEAUFORT WEST, RIGHT ONTO R61, LEFT ONTO N9 TO GRAAFF - REINET, RIGHT ONTO N10 TO CRADOCK, FROM N10 RIGHT ONTO R61 TO TARKASTAD RIGHT ONTO N6 TO QUEENSTOWN INTO CATHCART ROAD, RIGHT INTO R61 TO COFIMVABA RIGHT TO TSOMO INTO NGQAMAKHWE TO NDABAKAZI LEFT ONTO N2 TO B UTTERWORTH INTO IDUTYWA ALONG N2 RIGHT INTO VIEDGESVILLE INTO MQUANDULI TO ELLIOTDALE AND RETURN ALONG THE SAME ROUTE. V78 NYANGA - EAST LONDON

FROM NYANGA CENTRAL MINIBUS TAXI TERMINUS SITUATED AT THE CORNER OF EMMS DRIVE, RIGHT INTO EMMS DRIVE, LEFT INTO TERMINUS ROAD, LEFT INTO GREAT DUTCH STREET, WHICH BECOMES NTLANGANO CRESCENT STRAIGHT INTO BORCHERDS QUARRY ROAD, RIGHT ONTO THE N2 PROCEED STRAIGHT ALONG THE N2 TO GRABOUW, CALEDON, SWELLENDAM, RIVIERSONDEREND, MOSSEL BAY, GEORGE, KNYSNA, PORT ELIZABETH, PORT ALFRED, GRAHAMSTOWN, PEDDIE TO EAST LONDON AND RETURN ALONG THE SAME ROUTE.

V79 NYANGA - EAST LONDON

FROM NYANGA CENTRAL MINIBUS TAXI TERMINUS SITUATED AT THE CORNER OF EMMS DRIVE, RIGHT INTO EMMS DRIVE, LEFT INTO TERMINUS ROAD, LEFT INTO GREAT DUTCH STREET, WHICH BECOMES NTLANGANO CRESCENT STRAIGHT INTO BORCHERDS QUARRY ROAD, RIGHT ONTO THE N2 TURN LEFT INTO R300 PROCEED STRAIGHT ALONG THE R300, RIGHT ONTO N1 OFF-RAMP ONTO THE N1 TOWARDS PAARL, WORCESTER, ASHTON, SWELLENDAM, HEIDELBERG, GEORGE, KNYSNA, PLETTENBERG BAY,PORT ELIZABETH, PORT ALFRED TO EAST LONDON AND RETURN ALONG THE SAME ROUTE. V80 NYANGA - MATATIELE

FROM NYANGA CENTRAL MINIBUS TAXI TERMINUS SITUATED AT THE CORNER OF EMMS DRIVE, RIGHT INTO EMMS DRIVE, LEFT INTO TERMINUS ROAD, LEFT INTO GREAT DUTCH STREET, WHICH BECOMES NTLANGANO CRESCENT STRAIGHT INTO BORCHERDS QUARRY ROAD, RIGHT ONTO THE N2 TURN LEFT INTO R300 PROCEED STRAIGHT ALONG THE R300, RIGHT ONTO N1 OFF-RAMP ONTO THE N1 TOWARDS PAARL, WORCESTER, LAINGSBURG, BEAUFORT WEST, ABERDEEN, GRAAFF-REINET, MIDDLEBURG, STEYNSBERG, MOLTENO, DORDRECHT, INDWE, ELLIOT, UGIE, MACLEAR, MOUNT FLETCHER TO MATATIELE AND RETURN ALONG THE SAME ROUTE. V81 NYANGA - MATATIELE

FROM NYANGA CENTRAL MINIBUS TAXI TERMINUS SITUATED AT THE CORNER OF EMMS DRIVE, RIGHT INTO EMMS DRIVE, LEFT INTO TERMINUS ROAD, LEFT INTO GREAT DUTCH STREET, WHICH BECOMES NTLANGANO CRESCENT STRAIGHT INTO BORCHERDS QUARRY ROAD, RIGHT ONTO THE N2 TURN LEFT INTO R300 PROCEED STRAIGHT ALONG THE R300, RIGHT ONTO N1 OFF-RAMP ONTO THE N1 TOWARDS PAARL, WORCESTER, LAINGSBURG, BEAUFORT WEST, ABERDEEN, GRAAFF-REINET, CRADOCK, TARKASTAD, QUEENSTOWN, LADY FRERE, CALLA, ELLIOT, UGIE, MACLEAR, MOUNT FLETCHER TO MATATIELE AND RETURN ALONG THE SAME ROUTE. V82 NYANGA - KEISKAMMAHOEK

FROM NYANGA CENTRAL MINIBUS TAXI TERMINUS SITUATED AT THE CORNER OF EMMS DRIVE, RIGHT INTO EMMS DRIVE, LEFT INTO TERMINUS ROAD, LEFT INTO GREAT DUTCH STREET, WHICH BECOMES NTLANGANO CRESCENT STRAIGHT INTO BORCHERDS QUARRY ROAD, RIGHT ONTO THE N2 TURN LEFT INTO R300 PROCEED STRAIGHT ALONG THE R300, RIGHT ONTO N1 OFF-RAMP ONTO THE N1 TOWARDS PAARL, WORCESTER, LAINGSBURG, BEAUFORT WEST, ABERDEEN, GRAAFF-REINET, PEARSTON, COOKHOUSE, FORT BEAUFORT, ALICE, PEDDIE TO KEISKAMMAHOEK AND RETURN ALONG THE SAME ROUTE.

V82 NYANGA - KEISKAMMAHOEK

FROM NYANGA CENTRAL MINIBUS TAXI TERMINUS SITUATED AT THE CORNER OF EMMS DRIVE, RIGHT INTO EMMS DRIVE, LEFT INTO TERMINUS ROAD, LEFT INTO GREAT DUTCH STREET, WHICH BECOMES NTLANGANO CRESCENT STRAIGHT INTO BORCHERDS QUARRY ROAD, RIGHT ONTO THE N2 TURN LEFT INTO R300 PROCEED STRAIGHT ALONG THE R300, RIGHT ONTO N1 OFF-RAMP ONTO THE N1 TOWARDS PAARL, WORCESTER, LAINGSBURG, BEAUFORT WEST, ABERDEEN, GRAAFF-REINET, PEARSTON, COOKHOUSE, FORT BEAUFORT, ALICE, PEDDIE TO KEISKAMMAHOEK AND RETURN ALONG THE SAME ROUTE.

V87 NYANGA - TELLE BRIDGE

FROM NYANGA CENTRAL MINIBUS TAXI TERMINUS SITUATED AT THE CORNER OF EMMS DRIVE, RIGHT INTO EMMS DRIVE, LEFT INTO TERMINUS ROAD, LEFT INTO GREAT DUTCH STREET, WHICH BECOMES NTLANGANO CRESCENT STRAIGHT INTO BORCHERDS QUARRY ROAD, RIGHT ONTO THE N2 TURN LEFT INTO R300 PROCEED STRAIGHT ALONG THE R300, RIGHT ONTO N1 OFF-RAMP ONTO THE N1 TOWARDS PAARL, WORCESTER, LAINGSBURG, BEAUFORT WEST, THREE SISTERS, RICHMOND, HANOVER, COLESBURG, VENTERSTAD, BURGERSDORP, ALIWAL NORTH, STERKSPRUIT TO TELLE BRIDGE AND RETURN ALONG THE SAME ROUTE. V88 NYANGA - BHIZANA

FROM NYANGA CENTRAL MINIBUS TAXI TERMINUS SITUATED AT THE CORNER OF EMMS DRIVE, RIGHT INTO EMMS DRIVE, LEFT INTO TERMINUS ROAD, LEFT INTO GREAT DUTCH STREET, WHICH BECOMES NTLANGANO CRESCENT STRAIGHT INTO BORCHERDS QUARRY ROAD, RIGHT ONTO THE N2 TURN LEFT INTO R300 PROCEED STRAIGHT ALONG THE R300, RIGHT ONTO N1 OFF-RAMP ONTO THE N1 TOWARDS PAARL, WORCESTER, LAINGSBURG, BEAUFORT WEST, ABERDEEN, GRAAFF-REINET, CRADOCK, TARKASTAD QUEENSTOWN, COFIMVABA, ENGCOBO, UMTATA, QUMBU, MOUNT FRERE, MOUNT FLETCHER, MOUNT AYLIFF TO BHIZANA AND RETURN ALONG THE SAME ROUTE. T33 NYANGA - PORT ELIZABETH

FROM THE TAXI RANK IN NYANGA, INTO SITHANDATHU AVENUE, LEFT INTO NTLANGANO CRESCENT, INTO BORCHERDS QUARRY ROAD, RIGHT INTO SETTLERS WAY (N2) VIA GRABOUW VIA CALEDON ALONG N2 INTO RIVIERSENDEREND INTO SWELLENDAM INTO RIVERSDALE VIA MOSSEL BAY BACK TO N2 VIA GEORGE BACK TO N2 INTO UITENHAGE TO PORT ELIZABETH AND RETURN ALONG THE SAME ROUTE. T34 NYANGA - EAST LONDON

FROM THE TAXI RANK IN NYANGA, INTO SITHANDATHU AVENUE, LEFT INTO NLANGANO CRESCENT, INTO BORCHERDS QUARRY ROAD, RIGHT INTO SETTLERS WAY (N2) ALONG N2 TO PORT ELIZABETH INTO GRAHAMSTOWN, SETTLERS WAY, BACK TO N2 ALONG N2 INTO PEDDIE IN KING WILLIAMS TOWN INTO MDANTSANE INTO EAST LONDON AND RETURN ALONG THE SAME ROUTE.

T27 NYANGA - TSOLO

FROM THE TAXI RANK NYANGA, INTO SITHANDATHU AVENUE, LEFT INTO NTLANGANO CRESCENT, INTO BORCHERDS QUARRY ROAD, RIGHT INTO SETTLERS WAY, LEFT ONTO N2, LEFT ONTO R300, RIGHT ONTO N1 ALONG N1 TO BEAUFORT WEST, RIGHT INTO R61, LEFT ONTO N9 TO GRAAFF - REINET ALONG N9 ONTO R56 TO STEYNSBURG INTO MOLTENO, INTO DODRECHT, INTO INDWE, INTO UGIE INTO MCLEAR TO TSOLO AND RETURN ALONG THE SAME ROUTE. V50 NYANGA - GEORGE

FROM NYANGA CENTRAL MINIBUS TAXI TERMINUS SITUATED AT THE CORNER OF EMMS DRIVE, RIGHT INTO EMMS DRIVE, LEFT INTO TERMINUS ROAD, LEFT INTO GREAT DUTCH STREET, WHICH BECOMES NTLANGANO CRESCENT STRAIGHT INTO BORCHERDS QUARRY ROAD, RIGHT ONTO THE N2 PROCEED STRAIGHT ALONG THE N2 TO SWELLENDAM, HEIDELBERG, RIVERSDALE AND MOSSEL BAY TOWARDS GEORGE AND RETURN ALONG THE SAME ROUTE.

OP.8434044. (2) LUDWE LOLIWE L ID NO 8001036347086. (3) DISTRICT: MALMESBURY. POSTAL ADDRESS: 9912 MKONTO STREET, MALMESBURY, MALMESBURY, 7300. (4) NEW APPLICATION. (5) 1 X 15 PASSENGERS. (6) THE CONVEYANCE OF OTHER. (7) AUTHORITY: CHARTER SERVICE

FROM PLACE OF BUSINESS SITUATED AT MALMESBURY TO POINTS WITHIN THE REPUBLIC OF SOUTH AFRICA AND RETURN. OP.8434045. (2) SOMDAKA NOBALA N ID NO 7001017731085. (3) DISTRICT: WYNBERG. POSTAL ADDRESS: 77 BABA STREET, EXT.4, MFULENI, 7100. (4) NEW APPLICATION. (5) 1 X 23 PASSENGERS. (6) THE CONVEYANCE OF PERSONS ON A PARTICULAR BUS ROUTE. (7) AUTHORITY: **BUS SERVICES**

CISKEI ROUTE

FROM STOCK ROAD / JOE GQABI BUS RANK PHILLIPI EAST VIA STOCK ROAD AND TURN LEFT INTO R300, TURN RIGHT INTO N1, PAARL, WORCESTER, LAINGSBURG, BEAUFORT WEST, ABERDEEN, GRAAF REINET, PEARSTON, COOK HOUSE, SOMERSET EAST, BEDFORD, ADEELAIDE, FORT BEAUFORT, ALICE, KING WILLIAMS TOWN, BISHO, KUMGA JOIN N2 TO BUTTERWORTH, IDUTYWA, R410 WILLOWVALE AND RETURN ALONG THE SAME ROUTE. SOUTH ROUTE

FROM STOCK ROAD BUS RANK PHILLIPI EAST, VIA STOCK ROAD AND TURN LEFT INTO R300, TURN RIGHT INTO N1, PAARL, WORCESTER, LAINGSBURG, BEAUFORT WEST, ABEDERDEEN, GRAAF REINET, CRADOCK, TARKASTAD, QUEENSTOWN, COFIMVABA, TSOMO, NGQAMAKHWE,BUTTERWORTH, CENTANE, IDUTYWA, WILLOWVALE AND RETURN. MAIN ROUTE

FROM STOCK ROAD BUS RANK PHILLIPI EAST VIA STOCK ROAD AND TURN LEFT INTO R300, TURN RIGHT INTO N1, PAARL, WORCESTER, LAINGSBURG, BEAUFORT WEST, ABERDEEN, GRAAF REINET, CRADOCK, TARKASTAD, QUEENSTOWN, COFIMVABA, ENGCOBO, UMTATA, TSOLO, QUMBU, MOUNT FRERE AND RETURN. TOP ROUTE = 1

FROM STOCK ROAD BUS RANK PHILLIPI EAST VIA STOCK ROAD AND TURN LEFT INTO R300, TURN RIGHT INTO N1, PAARL, WORCESTER, LAINGSBURG, LEEU GAMGA, BEAUFORT WEST, ABERDEEN, GRAAF REINET, MIDDLEBURG, STEYNSBURG, MOLTENO, DORDRECHT, INDWE, ELLIOT, UGGIE, MACLEAR, MOUNT FLETCHER, MATATIELE AND RETURN.

TOP ROUTE = 2

FROM STOCK ROAD BUS RANK PHILLIPI EAST VIA STOCK ROAD AND TURN LEFT INTO R300, TURN RIGHT INTO N1, PAARL, WORCESTER, LAINGSBURG, LEEU GAMGA, BEAUFORT WEST, ABERDEEN, GRAAF REINET, MIDDLEBURG, STEYNSBURG, MOLTENO, DORDRECHT, INDWE, ELLIOT, UGGIE, MACLEAR, TSOLO, QUMBU, MOUNT FRERE, LIBODE, LUSIKISIKI AND RETURN. NORTH ROUTE

FROM STOCK ROAD BUS RANK PHILLIPI EAST VIA STOCK ROAD AND TURN LEFT INTO R300, TURN RIGHT INTO N1, PAARL, WORCESTER, LAINGSBURG, LEEU GAMGA, BEAUFORT WEST, THREE SISTERS, RICHMOND, HANVER, VENTERSTAD, BURGERSDORP, ALIWAL NORTH, HERSCHELL, STERKSPRUIT, AND RETURN. CALA ROUTE

FROM STOCK ROAD BUS RANK PHILLIPI EAST VIA STOCK ROAD AND TURN LEFT INTO R300, TURN RIGHT INTO N1, PAARL, WORCESTER, LAINGSBURG, LEEU GAMGA, BEAUFORT WEST, ABERDEEN, GRAAF REINET, CRADOCK, TARKASTAD, QUEENSTOWN, LADY FRERE, CALA AND RETURN.

Z02 STOCK ROAD, PHILLIPI - JOHANNESBURG VIA N1

FROM JOE GQABI LONG DISTANCE FACILITY, RIGHT INTO TERMINUS ROAD, AT

INTERSECTION TURN RIGHT INTO MARKET ROAD, AT INTERSECTION TURN RIGHT INTO STOCK ROAD (M36). TURN LEFT ONTO R300 ONRAMP AT STOCK ROAD / AZ BERMAN INTERSECTION. CARRY ON ALONG R300. TAKE N1 (PAARL) OFF RAMP TO THE RIGHT AT R300 / N1 INTERCHANGE AND CONTINUE ALONG N1. ALONG N1 TO BEAUFORT WEST, THREE SISTERS, RICHMOND, HANOVER, COLESBURG, TROMPSBURG, BLOEMFONTEIN, WINBURG, VENTERSBURG, BRANDFORT, THEUNISSEN, WELKOM, KROONSTAD, KOPPIES, VREDEFORT, PARYS, SASOLBURG, VEREENIGING,VANDERBIJLPARK, SEBONKENG, EVATON, ORANGE FARM, MEYERTON, LENASIA, SOWETO TO JOHANNESBURG AND RETURN ALONG THE SAME ROUTE.

Z03 STOCK ROAD, PHILLIPI - JOHANNESBURG VIA N12

FROM JOE GQABI LONG DISTANCE FACILITY, RIGHT INTO TERMINUS ROAD, AT INTERSECTION TURN RIGHT INTO MARKET ROAD, AT INTERSECTION TURN RIGHT INTO STOCK ROAD (M36). TURN LEFT ONTO R300 ONRAMP AT STOCK ROAD / AZ BERMAN INTERSECTION. CARRY ON ALONG R300. TAKE N1 (PAARL) OFF RAMP TO THE RIGHT AT R300 / N1 INTERCHANGE AND CONTINUE ALONG N1. ALONG N1 TO BEAUFORT WEST, THREE SISTERS, LEFT ONTO N12 TO VICTORIA WEST, BRITSTOWN, STRYDEDBURG, HOPETOWN, INTO KIMBERLEY, TO WARRENTON, CHRISTIANA, BLOEMHOF, WOLMARANSTAD, KLERKSDORP, POTCHEFSTROOM, CARLTONVILLE, RANDOFNTEIN, KRUGERSDORP, ROODEPOORT, BOKSBURG, BENONI, SPRINGS, GERMISTON TO JOHANNESBURG AND RETURN ALONG THE SAME ROUTE.

Z04 STOCK ROAD, PHILLIPI - RICHARDS BAY

FROM JOE GQABI LONG DISTANCE FACILITY, RIGHT INTO TERMINUS ROAD, AT INTERSECTION TURN RIGHT INTO MARKET ROAD, AT INTERSECTION TURN RIGHT INTO STOCK ROAD (M36). TURN LEFT ONTO R300 ONRAMP AT STOCK ROAD / AZ BERMAN INTERSECTION. CARRY ON ALONG R300. TAKE N1 (PAARL) OFF RAMP TO THE RIGHT AT R300 / N1 INTERCHANGE AND CONTINUE ALONG N1. ALONG N1 TO BEAUFORT WEST, RIGHT INTO R61, ALONG TO UMTATA, LEFT INTO N2 TO KOKSTAD, INTO PORT SHEPSTONE ALONG N2 VIA IXOPO INTO PIETERMARITZBURG, TO DURBAN, ALONG N2 TO UMDLOTI, TO TONGAAT, KWA DUKUZA, TUGELA MOUTH, MTUNZINI, LEFT TO EMPANGENI AND RIGHT TO RICHARDS BAY AND RETURN ALONG THE SAME ROUTE. Z05 STOCK ROAD, PHILLIPI - DURBAN VIA BLOEMFONTEIN

FROM JOE GQABI LONG DISTANCE FACILITY, RIGHT INTO TERMINUS ROAD, AT INTERSECTION TURN RIGHT INTO MARKET ROAD, AT INTERSECTION TURN RIGHT INTO STOCK ROAD (M36). TURN LEFT ONTO R300 ONRAMP AT STOCK ROAD / AZ BERMAN INTERSECTION. CARRY ON ALONG R300. TAKE N1 (PAARL) OFF RAMP TO THE RIGHT AT R300 / N1 INTERCHANGE AND CONTINUE ALONG N1. ALONG N1 TO BEAUFORT WEST, THREE SISTERS, RICHMOND, HANOVER, COLESBURG, TROMPSBURG, BLOEMFONTEIN, WINBURG, SENEKAL, BETHLEHEM, HARRISMITH, RIGHT INTO N3 TO ESTCORT, HOWICK TO PIETERMARITZBURG, CAMPER DOWN, CATO RIDGE, HILLCREST, PINETOWN TO DURBAN AND RETURN ALONG THE SAME ROUTE.

Z06 STOCK ROAD, PHILLIPI - DURBAN VIA EASTERN CAPE

FROM JOE GQABI LONG DISTANCE FACILITY, RIGHT INTO TERMINUS ROAD, AT INTERSECTION TURN RIGHT INTO MARKET ROAD, AT INTERSECTION TURN RIGHT INTO STOCK ROAD (M36). TURN LEFT ONTO R300 ONRAMP AT STOCK ROAD / AZ BERMAN INTERSECTION. CARRY ON ALONG R300. TAKE N1 (PAARL) OFF RAMP TO THE RIGHT AT R300 / N1 INTERCHANGE AND CONTINUE ALONG N1. ALONG N1 TO BEAUFORT WEST, RIGHT INTO R61, ALONG R61 TO ABERDEEN, GRAAFF REINET, CRADOCK, TARKASTAD, QUEENSTOWN, COFIMVABA, ENGCOBO TO UMTATA, LEFT INTO N2 QUMBU, MOUNT AYLIFF, TO KOKSTAD, HARDING, PADDOCK, PORT SHEPSTONE, TO UMKOMAAS, UMGABABA, AMANZIMTOTI, UMLAZI, CHATSWORTH TO DURBAN AND RETURN ALONG THE SAME ROUTE. Z07 STOCK ROAD, PHILLIPI - PORT ELIZABETH

FROM JOE GQABI LONG DISTANCE FACILITY, RIGHT INTO TERMINUS ROAD, AT INTERSECTION TURN RIGHT INTO MARKET ROAD, AT INTERSECTION TURN RIGHT INTO STOCK ROAD (M36). TURN LEFT ONTO R300 ONRAMP AT STOCK ROAD / AZ BERMAN INTERSECTION. CARRY ON ALONG R300. TAKE N1 OFF RAMP TO THE RIGHT AND CONTINUE ALONG N1, TAKE N2 (SOMERSET WEST) OFF RAMP TO THE RIGHT AT R300 / N2 INTERCHANGE. ALONG N2 TO VIA GRABOUW, VIA CALEDON, ALONG N2 TO RIVIERSONDEREND, STORMSVLEI, TO SWELLENDAM, VIA RIVERSDALE, TO MOSSEL BAY, BACK TO N2, VIA GEORGE, KNYSNA, TO PLETTENBERG BAY, BACK TO N2 VIA TSITSIKAMA, INTO HUMANDSDORP, VIA JEFFREYS BAY, BACK TO N2, VIA UITENHAGE, TO PORT ELIZABETH AND RETURN ALONG THE SAME ROUTE. OP.8434047. (2) SOMDAKA NOBALA N ID NO 7001017731085. (3) DISTRICT: WYNBERG. POSTAL ADDRESS: 77 BABA STREET, EXT.4, MFULENI, 7100. (4) NEW APPLICATION. (5) 1 X 23 PASSENGERS. (6) THE CONVEYANCE OF PERSONS ON A PARTICULAR BUS ROUTE. (7) AUTHORITY: BUS SERVICES

CISKEI ROUTE

FROM STOCK ROAD / JOE GQABI BUS RANK PHILLIPI EAST VIA STOCK ROAD AND TURN LEFT INTO R300, TURN RIGHT INTO N1, PAARL, WORCESTER, LAINGSBURG, BEAUFORT WEST, ABERDEEN, GRAAF REINET, PEARSTON, COOK HOUSE, SOMERSET EAST, BEDFORD, ADEELAIDE, FORT BEAUFORT, ALICE, KING WILLIAMS TOWN, BISHO, KUMGA JOIN N2 TO BUTTERWORTH, IDUTYWA, R410 WILLOWVALE AND RETURN ALONG THE SAME ROUTE. SOUTH ROUTE

FROM STOCK ROAD BUS RANK PHILLIPI EAST, VIA STOCK ROAD AND TURN LEFT INTO R300, TURN RIGHT INTO N1, PAARL, WORCESTER, LAINGSBURG, BEAUFORT WEST, ABEDERDEEN, GRAAF REINET, CRADOCK, TARKASTAD, QUEENSTOWN, COFIMVABA, TSOMO, NGQAMAKHWE,BUTTERWORTH, CENTANE, IDUTYWA, WILLOWVALE AND RETURN. MAIN ROUTE

FROM STOCK ROAD BUS RANK PHILLIPI EAST VIA STOCK ROAD AND TURN LEFT INTO R300, TURN RIGHT INTO N1, PAARL, WORCESTER, LAINGSBURG, BEAUFORT WEST, ABERDEEN, GRAAF REINET, CRADOCK, TARKASTAD, QUEENSTOWN, COFIMVABA, ENGCOBO, UMTATA, TSOLO, QUMBU, MOUNT FRERE AND RETURN. TOP ROUTE = 1

FROM STOCK ROAD BUS RANK PHILLIPI EAST VIA STOCK ROAD AND TURN LEFT INTO R300, TURN RIGHT INTO N1, PAARL, WORCESTER, LAINGSBURG, LEEU GAMGA, BEAUFORT WEST, ABERDEEN, GRAAF REINET, MIDDLEBURG, STEYNSBURG, MOLTENO, DORDRECHT, INDWE, ELLIOT, UGGIE, MACLEAR, MOUNT FLETCHER, MATATIELE AND RETURN.

TOP ROUTE = 2

FROM STOCK ROAD BUS RANK PHILLIPI EAST VIA STOCK ROAD AND TURN LEFT INTO R300, TURN RIGHT INTO N1, PAARL, WORCESTER, LAINGSBURG, LEEU GAMGA, BEAUFORT WEST, ABERDEEN, GRAAF REINET, MIDDLEBURG, STEYNSBURG, MOLTENO, DORDRECHT, INDWE, ELLIOT, UGGIE, MACLEAR, TSOLO, QUMBU, MOUNT FRERE, LIBODE, LUSIKISIKI AND RETURN. NORTH ROUTE

FROM STOCK ROAD BUS RANK PHILLIPI EAST VIA STOCK ROAD AND TURN LEFT INTO R300, TURN RIGHT INTO N1, PAARL, WORCESTER, LAINGSBURG, LEEU GAMGA, BEAUFORT WEST, THREE SISTERS, RICHMOND, HANVER, VENTERSTAD, BURGERSDORP, ALIWAL NORTH, HERSCHELL, STERKSPRUIT, AND RETURN. CALA ROUTE

FROM STOCK ROAD BUS RANK PHILLIPI EAST VIA STOCK ROAD AND TURN LEFT INTO R300, TURN RIGHT INTO N1, PAARL, WORCESTER, LAINGSBURG, LEEU GAMGA, BEAUFORT WEST, ABERDEEN, GRAAF REINET, CRADOCK, TARKASTAD, QUEENSTOWN, LADY FRERE, CALA AND RETURN.

Z02 STOCK ROAD, PHILLIPI - JOHANNESBURG VIA N1

FROM JOE GQABI LONG DISTANCE FACILITY, RIGHT INTO TERMINUS ROAD, AT INTERSECTION TURN RIGHT INTO MARKET ROAD, AT INTERSECTION TURN RIGHT INTO STOCK ROAD (M36). TURN LEFT ONTO R300 ONRAMP AT STOCK ROAD / AZ BERMAN INTERSECTION. CARRY ON ALONG R300. TAKE N1 (PAARL) OFF RAMP TO THE RIGHT AT R300 / N1 INTERCHANGE AND CONTINUE ALONG N1. ALONG N1 TO BEAUFORT WEST, THREE SISTERS, RICHMOND, HANOVER, COLESBURG, TROMPSBURG, BLOEMFONTEIN, WINBURG, VENTERSBURG, BRANDFORT, THEUNISSEN, WELKOM, KROONSTAD, KOPPIES, VREDEFORT, PARYS, SASOLBURG, VEREENIGING, VANDERBIJLPARK, SEBONKENG, EVATON, ORANGE FARM, MEYERTON, LENASIA, SOWETO TO JOHANNESBURG AND RETURN ALONG THE SAME ROUTE.

Z03 STOCK ROAD, PHILLIPI - JOHANNESBURG VIA N12

FROM JOE GQABI LONG DISTANCE FACILITY, RIGHT INTO TERMINUS ROAD, AT INTERSECTION TURN RIGHT INTO MARKET ROAD, AT INTERSECTION TURN RIGHT INTO STOCK ROAD (M36). TURN LEFT ONTO R300 ONRAMP AT STOCK ROAD / AZ BERMAN INTERSECTION. CARRY ON ALONG R300. TAKE N1 (PAARL) OFF RAMP TO THE RIGHT AT R300 / N1 INTERCHANGE AND CONTINUE ALONG N1. ALONG N1 TO BEAUFORT WEST, THREE SISTERS, LEFT ONTO N12 TO VICTORIA WEST, BRITSTOWN, STRYDEDBURG, HOPETOWN, INTO KIMBERLEY, TO WARRENTON, CHRISTIANA, BLOEMHOF, WOLMARANSTAD, KLERKSDORP, POTCHEFSTROOM, CARLTONVILLE, RANDOFNTEIN, KRUGERSDORP, ROODEPOORT, BOKSBURG, BENONI, SPRINGS, GERMISTON TO JOHANNESBURG AND RETURN

ALONG THE SAME ROUTE. Z04 STOCK ROAD, PHILLIPI - RICHARDS BAY

FROM JOE GQABI LONG DISTANCE FACILITY, RIGHT INTO TERMINUS ROAD, AT INTERSECTION TURN RIGHT INTO MARKET ROAD, AT INTERSECTION TURN RIGHT INTO STOCK ROAD (M36). TURN LEFT ONTO R300 ONRAMP AT STOCK ROAD / AZ BERMAN INTERSECTION. CARRY ON ALONG R300. TAKE N1 (PAARL) OFF RAMP TO THE RIGHT AT R300 / N1 INTERCHANGE AND CONTINUE ALONG N1. ALONG N1 TO BEAUFORT WEST, RIGHT INTO R61, ALONG TO UMTATA, LEFT INTO N2 TO KOKSTAD, INTO PORT SHEPSTONE ALONG N2 VIA IXOPO INTO PIETERMARITZBURG, TO DURBAN, ALONG N2 TO UMDLOTI, TO TONGAAT, KWA DUKUZA, TUGELA MOUTH, MTUNZINI, LEFT TO EMPANGENI AND RIGHT TO RICHARDS BAY AND RETURN ALONG THE SAME ROUTE. Z05 STOCK ROAD, PHILLIPI - DURBAN VIA BLOEMFONTEIN

FROM JOE GQABI LONG DISTANCE FACILITY, RIGHT INTO TERMINUS ROAD, AT INTERSECTION TURN RIGHT INTO MARKET ROAD, AT INTERSECTION TURN RIGHT INTO STOCK ROAD (M36). TURN LEFT ONTO R300 ONRAMP AT STOCK ROAD / AZ BERMAN INTERSECTION. CARRY ON ALONG R300. TAKE N1 (PAARL) OFF RAMP TO THE RIGHT AT R300 / N1 INTERCHANGE AND CONTINUE ALONG N1. ALONG N1 TO BEAUFORT WEST, THREE SISTERS, RICHMOND, HANOVER, COLESBURG, TROMPSBURG, BLOEMFONTEIN, WINBURG, SENEKAL, BETHLEHEM, HARRISMITH, RIGHT INTO N3 TO ESTCORT, HOWICK TO PIETERMARITZBURG, CAMPER DOWN, CATO RIDGE, HILLCREST, PINETOWN TO DURBAN AND RETURN ALONG THE SAME ROUTE.

Z06 STOCK ROAD, PHILLIPI - DURBAN VIA EASTERN CAPE

FROM JOE GQABI LONG DISTANCE FACILITY, RIGHT INTO TERMINUS ROAD, AT INTERSECTION TURN RIGHT INTO MARKET ROAD, AT INTERSECTION TURN RIGHT INTO STOCK ROAD (M36). TURN LEFT ONTO R300 ONRAMP AT STOCK ROAD / AZ BERMAN INTERSECTION. CARRY ON ALONG R300. TAKE N1 (PAARL) OFF RAMP TO THE RIGHT AT R300 / N1 INTERCHANGE AND CONTINUE ALONG N1. ALONG N1 TO BEAUFORT WEST, RIGHT INTO R61, ALONG R61 TO ABERDEEN, GRAAFF REINET, CRADOCK, TARKASTAD, QUEENSTOWN, COFIMVABA, ENGCOBO TO UMTATA, LEFT INTO N2 QUMBU, MOUNT AYLIFF, TO KOKSTAD, HARDING, PADDOCK, PORT SHEPSTONE, TO UMKOMAAS, UMGABABA, AMANZIMTOTI, UMLAZI, CHATSWORTH TO DURBAN AND RETURN ALONG THE SAME ROUTE. Z07 STOCK ROAD, PHILLIPI - PORT ELIZABETH

FROM JOE GQABI LONG DISTANCE FACILITY, RIGHT INTO TERMINUS ROAD, AT INTERSECTION TURN RIGHT INTO MARKET ROAD, AT INTERSECTION TURN RIGHT INTO STOCK ROAD (M36). TURN LEFT ONTO R300 ONRAMP AT STOCK ROAD / AZ BERMAN INTERSECTION. CARRY ON ALONG R300. TAKE N1 OFF RAMP TO THE RIGHT AND CONTINUE ALONG N1, TAKE N2 (SOMERSET WEST) OFF RAMP TO THE RIGHT AT R300 / N2 INTERCHANGE. ALONG N2 TO VIA GRABOUW, VIA CALEDON, ALONG N2 TO RIVIERSONDEREND, STORMSVLEI, TO SWELLENDAM, VIA RIVERSDALE, TO MOSSEL BAY, BACK TO N2, VIA GEORGE, KNYSNA, TO PLETTENBERG BAY, BACK TO N2 VIA TSITSIKAMA, INTO HUMANDSDORP, VIA JEFFREYS BAY, BACK TO N2, VIA UITENHAGE, TO PORT ELIZABETH AND RETURN ALONG THE SAME ROUTE. OP.8434050. (2) TAKAENDESA SAUL S ID NO EN290967. (3) DISTRICT: CAPE TOWN. POSTAL ADDRESS: NO. 3 CURLEN STREET, BROOKLYN, MILNERTON, 7441. (4) NEW APPLICATION. (5) 1 X 4 PASSENGERS. (6) THE CONVEYANCE OF OTHER. (7) AUTHORITY: METERED TAXI SERVICES

FROM THE HOLDER'S PLACE OF BUSINESS SITUATED AT 44 MANHATTEN ROAD, BONQUINAR INDUSTRIAL AREA, CAPE TOWN 8001 TO PLACES WITHIN ARADIUS OF 35 KILOMETRES AND RETURN ALONG THE SAME ROUTE. TARIFFS

START (FLAG): R15.00 RATE - PER KILOMETRE: R13.00 WAITING RATE - PER HOUR: R60.00 OP.8434053. (2) MALI PHILISWA DILLIAN PD ID NO 7012290564085. (3) DISTRICT: CAPE TOWN. POSTAL ADDRESS: 126 EMARALD WAY, SUMMERGREENS, CAPE TOWN, 7441. (4) NEW APPLICATION. (5) 1 X 7 PASSENGERS. (6) THE CONVEYANCE OF OTHER. (7) AUTHORITY:

SCHOLAR SERVICES

THE CONVEYANCE OF LEARNERS FROM THEIR PLACE OF RESIDENCES SITUATED IN PARKLANDS TO THEIR RESPECTIVE SCHOOLS NAMELY TABLE VIEW PRIMARY SCHOOL AND RETURN ALONG THE SAME ROUTE. TIME TABLE MORNING: 06H00 - 08H00 AFTERNOON: 12H00 - 17H00 OP.8434061. (2) MUSHANEWANA SIMBIRISIYO S ID NO FN384374. (3) DISTRICT: CAPE TOWN. POSTAL ADDRESS: 5 NAUTILUS WAY, PHOENIX, MILNERTON, 7441. (4) NEW APPLICATION. (5) 1 X 6 PASSENGERS. (6) THE CONVEYANCE OF ORGANISED PARTIES. (7) AUTHORITY: CHARTER SERVICE FROM THEIR PLACE OF BUSINESS SITUATED AT NUMBER 5 NAUTILUS WAY, PHOENIX, MILNERTON TO POINTS WITHIN THE REPUBLIC OF SOUTH AFRICA AND RETURN. OP.8434062. (2) MAFUNGWA SIVIWE SHEPHERED SS ID NO 8805106299088. (3) DISTRICT: WYNBERG. POSTAL ADDRESS: 35476 LUMA STREET, HARARE, KHAYELITSHA, 7784 C/O XOLISWA LAMANI NO 53 GREAT DUTCH STR, NYANGA, 7755. (4) NEW APPLICATION. (5) 1 X 16 PASSENGERS. (6) THE CONVEYANCE OF OTHER. (7) AUTHORITY: CHARTER SERVICE FROM HOLDER'S PLACE OF BUSINESS SITUATED AT 35476 LUMA CRESCENT, HARARE, KHAYELITSHA TO POINTS WITHIN THE REPUBLIC OF SOUTH AFRICA AND RETURN ALONG THE SAME ROUTE. OP.8434066. (2) MANDYOLI SIYABULELA WILBERFORCE SW ID NO 7101195449086. (3) DISTRICT: PAARL. POSTAL ADDRESS: A 20 LAZOLA STREET, MBEKWENI, PAARL, 7626. (4) NEW APPLICATION. (5) 1 X 15 PASSENGERS. (6) THE CONVEYANCE OF OTHER. (7) AUTHORITY: SCHOLAR SERVICES THE CONVEYANCE OF LEARNERS FROM THEIR PLACE OF RESIDENCES SITUATED IN MBEKWENI, NEW REST, PAARL EAST, NEWTON, WELLINGTON TO THEIR RESPECTIVE SCHOOLS NAMELY PEUW GEDENK PRIMARY SCHOOL AND MBEKWENI PRIMARY SCHOOL AND RETURN ALONG THE SAME ROUTE. TIME TABLE MORNING: 06H00 - 08H00 AFTERNOON: 12H00 - 16H00 CHARTER SERVICES FROM HOLDER'S PLACE OF BUSINESS SITUATED AT A20 LAZOLA STREET, MBEKWENI, PAARL TO POINTS WITHIN THE REPUBLIC OF SOUTH AFRICA AND RETURN ALONG THE SAME ROUTE. OP.8434073. (2) DIMINGO SIMBARASHE S ID NO CN363738. (3) DISTRICT: CAPE TOWN. POSTAL ADDRESS: 48 MANHATTAN ROAD, INDUSTRIAL AREA, CAPE TOWN, 8001. (4) NEW APPLICATION. (5) 1 X 4 PASSENGERS. (6) THE CONVEYANCE OF OTHER. (7) AUTHORITY: METERED TAXI FROM THE HOLDER'S PLACE OF BUSINESS SITUATED AT 48 MAHATTAN ROAD, BOQUINAR INDUSTRIA AREA, CAPE TOWN TO PLACES WITHIN A RADIUS OF 35 KILOMETRES AND RETURN ALONG THE SAME ROUTE. TARIFFS START (FLAG FALL): R15.00 RATE - PER KILOMETRE: R13.00 WAITING RATE - PER HOUR: R60.00 OP.8434074. (2) DIMINGO SIMBARASHE S ID NO CN363738. (3) DISTRICT: CAPE TOWN. POSTAL ADDRESS: 48 MANHATTAN ROAD, INDUSTRIAL AREA, CAPE TOWN, 8001. (4) NEW APPLICATION. (5) 1 X 4 PASSENGERS. (6) THE CONVEYANCE OF OTHER. (7) AUTHORITY: METERED TAXI

FROM THE HOLDER'S PLACE OF BUSINESS SITUATED AT 48 MAHATTAN ROAD, BOQUINAR

INDUSTRIA AREA, CAPE TOWN TO PLACES WITHIN A RADIUS OF 35 KILOMETRES AND RETURN ALONG THE SAME ROUTE. TARIFFS START (FLAG FALL): R15.00 RATE - PER KILOMETRE: R13.00 WAITING RATE - PER HOUR: R60.00 OP.8434083. (2) OFFSHORE MARITIME SERVICES ID NO 200601960923. (3) DISTRICT: CAPE TOWN. POSTAL ADDRESS: P O BOX 7744, ROGGEBAAI, CAPE TOWN, 8012. (4) NEW APPLICATION. (5) 1 X 13 PASSENGERS. (6) THE CONVEYANCE OF ORGANISED PARTIES. (7) AUTHORITY: CHARTER SERVICES FROM HOLDER'S PLACE OF BUSINESS SITUATED AT 6 FOREGATE SQUARE, CAPE TOWN TO POINTS WITHIN THE WESTERN CAPE AND RETURN ALONG THE SAME ROUTE. OP.8434085. (2) OFFSHORE MARITIME SERVICES ID NO 200601960923. (3) DISTRICT: CAPE TOWN. POSTAL ADDRESS: P O BOX 7744, ROGGEBAAI, CAPE TOWN, 8012. (4) NEW APPLICATION. (5) 1 X 7 PASSENGERS. (6) THE CONVEYANCE OF ORGANISED PARTIES. (7) AUTHORITY: CHARTER SERVICES FROM HOLDER'S PLACE OF BUSINESS SITUATED AT 6 FOREGATE SQUARE, CAPE TOWN TO POINTS WITHIN THE WESTERN CAPE AND RETURN ALONG THE SAME ROUTE. OP.8434088. (2) MKHIZE MVUSENI MSHISENI MM ID NO 6801165330080. (3) DISTRICT: WYNBERG. POSTAL ADDRESS: NO 4 8TH AVENUE, LOST CITY TAFELSIG, MITCHELLS PLAIN, 7785 C/O MR P MLOTYWA P O BOX 12, MAIN ROAD, MFULENI, 7100. (4) NEW APPLICATION. (5) 1 X 16 PASSENGERS. (6) THE CONVEYANCE OF ORGANISED PARTIES. (7) AUTHORITY: CHARTER SERVICE FROM THEIR PLACE OF BUSINESS SITUATED AT 48TH AVENUE, TAFELSIG, MITCHELL'S PLAIN TO POINTS WITHIN THE REPUBLIC OF SOUTH AFRICA AND RETURN. OP.8434089. (2) MADUBELA MHLANGULI ALBERT MA ID NO 7301105960087. (3) DISTRICT: BELLVILLE. POSTAL ADDRESS: 12428 NTONGANA, WALLACEDENE, KRAAIFONTEIN, 7570 C/O MR P MLOTYWA P O BOX 12, MAIN ROAD, MFULENI, 7100. (4) NEW APPLICATION. (5) 1 X 16 PASSENGERS. (6) THE CONVEYANCE OF ORGANISED PARTIES. (7) AUTHORITY: CHARTER SERVICE FROM HOLDER'S PLACE OF BUSINESS SITUATED AT 12428 NTONGANA, WALLACEDENE, KRAAIFONTEIN TO POINTS WITHIN THE REPUBLIC OF SOUTH AFRICA AND RETURN ALONG THE SAME ROUTE. OP.8434095. (2) LOSE NKULULEKO N ID NO 7301018770086. (3) DISTRICT: CALEDON. POSTAL ADDRESS: 2642 FREEDOM STREET, BOTRIVIER, CALEDON, 7185. (4) ADDITIONAL AUTHORITY, PERMIT NO. 1724079/7 FROM LOSE NKULULEKO N (15 X PASSENGERS, DISTRICT: CALEDON). (5) 1 X 15 PASSENGERS. (6) THE CONVEYANCE OF OTHER. (7) AUTHORITY: Permit No. 1724079/7 ADDITIONAL AUTHORITY MINIBUS TAXI SERVICES W50 BOTRIVER - BREDASDORP FROM BOTRIVER MAIN ROAD NEAR THE RAILWAY, TURN LEFT ONTO THE N2, ALONG TURN RIGHT TO CALEDON THROUGH CALEDON TO R316 TO NAPIER THROUGH TO BREDASDORP AND RETURN ALONG THE SAME WAY. W51 BOTRIVER - TESSELAARSDAL FROM BOTRIVER MAIN ROAD NEAR THE RAILWAY, TURN LEFT ONTO THE N2, ALONG TURN TO JOIN R406 TO TESSELAARSDAL AND RETURN ALONG THE SAME ROUTE. V34 BOTRIVIER - KLEINMOND FROM BOTRIVIER TURN LEFT TO N2, ALONG TURN RIGHT TO R43, RIGHT ONTO R44 ALONG R44 MAIN ROAD KLEINMOND, RIGHT INTO FYNBOS STREET TO SQUATTER CAMP AT KLEINMOND AND RETURN ALONG THE SAME ROUTE V31 BOTRIVIER - MQUANDULI

FROM BOTRIVIER LEFT ONTO N2, CALEDON, SWELLENDAM, RIVERSDAL, MOSSEL BAY, GEORGE, KNYSNA, PORT ELIZABETH, GRAHAMSTOWN, KING WILLIAMSTOWN, R63, KOMGA, N2 TO MQANDULI AND RETURN ALONG THE SAME ROUTE. V32 BOTRIVIER - ELLIOTDALE

FROM BOTRVIER TURN LEFT TO N2 RIGHT ALONG TURN LEFT TO R33, TURN RIGHT TO R321 IN VILLIERSDORP ALONG R321 THOUGHT VILLIERSDOPR R43 RIGHT ONTO N1, R61, LAINGSBURG, BEAUFORT WEST, GRAAFF REINET, PEARSTON, SOMERSET EAST, BEDFORD, ADELAIDE, FORT BEAUFORT, ALICE, QONCE, QUMRHA, BUTTERWORTH, IDUTYWA, UMTATA, MQANDULI, ELLIOTDALE AND RETURN ALONG THE SAME ROUTE. V33 BOTRIVIER - MATATIELE

FROM BOTRVIER TURN LEFT TO N2 RIGHT ALONG TURN LEFT TO R33, TURN RIGHT TO R321 IN VILLIERSDORP ALONG R321 THOUGHT VILLIERSDOPR R43 RIGHT ONTO N1, R61, LAINGSBURG, BEAUFORT WEST, GRAAFF REINET ALONG N9 TO MIDDLEBURG ALONG R56 THROUGH STEYNSBURG, MOLTENO, DORDRECHT, INDWE, ELLIOT, UGIE, MACLEAR, MOUNT FLETCHER TO MATATIEL AND RETURN ALONG THE SAME ROUTE. V35 BOTRIVIER - UMTATA

FROM BOTRVIER TURN LEFT TO N2 RIGHT ALONG TURN LEFT TO R33, TURN RIGHT TO R321 IN VILLIERSDORP ALONG R321 THOUGHT VILLIERSDOPR R43 RIGHT ONTO N1, R61, LAINGSBURG, BEAUFORT WEST, TURN RIGHT ON R61 TO ABERDEEN LEFT ON R10 TO GRAAFF REINET THROUGH TO CRADDOCK TO TARKASTAD TO QUEENSTOWN TO COFIMVABA TO NGCOBO TO UMTATA AND RTURN ALONG THE SAME ROUTE. V36 BOTRIVIER - TSOLO

FROM BOTRIVIER TURN RIGHT ONTO THE N2 TO LEFT R300 ALONG JOINING N1 TOLLGATE ALONG TO WORCESTER, DE DOORNS, TOUWSRIVIER, LIANGSBURG, PRINCE ALBERT ROAD, LEEU-GAMKA, BEAUFORT WEST TURN RIGHT ON R61 TO ABERDEEN LEFT ON N10 TO GRAAFF REINET THROUGH TO CRADOCK TO TARKASTAD TO QUEENSTOWN TO TURN LEFT TO R396 ALONG LADY FRERE, ASKEATON ALONG R396 TO CALA, CALA PASS R393 ALONG TO ELLIOT JOIN R56 TO UGIE RIGHT THROUGH TO MACLEAR AND TURN RIGHT TO R396 TO TSOLO AND RETURN ALONG THE SAME ROUTE. V37 BOTRIVIER - MOUNT FLETCHER

FROM BOTRIVIER TURN LEFT TO N2 RIGHT ALONG TURN LEFT TO R33 TURN RIGHT TO R321 IN VILLIERSDORP ALONG R321 THROUGH VILLIERSDORP R43 RIGHT ONTO N1, R61, LAINGSBURG, BEAUFORT WEST, GRAAFF REINET, ALONG N9 TO MIDDLEBURG ALONG R56 THROUGH STEYNSBURG, MOLTENO, DORDRECHT, INDWE, ELLIOTDALE, UGIE, MACLEAR TO MOUNT FLETCHER AND RETURN. V38 BOTRIVIER - QUMBU

FROM BOTRIVIER TURN LEFT TO N2 RIGHT ALONG TURN LEFT TO R33, TURN RIGHT TO R321 IN VILLIERSDORP ALONG R321 THROUGH VILLIERSDORP R43 RIGHT ONTO N1, R61, LAINGSBURG, BEAUFORT WEST TURN RIGHT ON R61 TO ABERDEEN TURN LEFT ON N10 TO GRAAF REINET THROUGH TO CRADOCK, TARKASTAD TO QUEENSTOWN TO COFIMVABA TO NGCOBO TO UMTATA, N2 TO QUMBU AND RETURN ALONG THE SAME ROUTE. OP.8434096. (2) LOSE NKULULEKO N ID NO 7301018770086. (3) DISTRICT: CALEDON. POSTAL ADDRESS: 2642 FREEDOM STREET, BOTRIVIER, CALEDON, 7185. (4) ADDITIONAL AUTHORITY, PERMIT NO. 1866558/2 FROM LOSE NKULULEKO N (13 X PASSENGERS, DISTRICT: CALEDON). (5) 1 X 13 PASSENGERS. (6) THE CONVEYANCE OF OTHER. (7) AUTHORITY:

Permit No. 1866558/2

ADDITIONAL AUTHORITY

MINIBUS TAXI SERVICES

L60 BOTRIVIER - GRABOUW

FROM BOTRIVIER TAXI RANK, NEW FRANS CAMP, TURN RIGHT INTO N2, TURN LEFT INTO R43, TURN RIGHT TO VELAPHI HOSTEL, TURN LEFT TO N2, TURN RIGHT TO MAIN ROAD, TURN RIGHT TO WORCESTER RIGHT TO TAXI RANK GRABOUW AND RETURN SUBJECT TO THE CONDITION THAT NO PASSENGERS ARE PICKED UP ALONG THE ROAD. J55 BOTRIVIER - HERMANUS

VERTREK VANAF ST. PETERSWEG EN DRAAI LINKS IN PLANTASIEWEG, BEWEEG MET PLANTASIEWEG TOT BY DIE STOPSTRAAT VAN BOTRIVIERWEG, DRAAI REGS IN BOTRIVIERWEG EN BEWEEG MET BOTRIVIERWEG, OOR SPOORWEGOORGANG TOT IN DIE HOOFWEG, BEWEEG MET DIE HOOFSTRAAT TOT BY DIE R43 AANSLUITING NA HERMANUS, DRAAI LINKS IN R43 EN BEWEEG TOT BY DIE VERKEERSLIGTE IN ONRUSRIVIER, DRAAI LINKS BY DIE VERKEERSLIGTE TOT BY ONRUS MANOR EN BEWEEG MET DIESELFDE ROETE NA VERKEERSLIGTE NET VOOR DIE VERKEERSLIGTE DRAAI LINKS EN BEWEEG NA KIDBROOKE BEJAARDE SORG, LAAI AF EN BEWEEG TERUG NA R43, DRAAI LINKS BY DIE VERKEERSLIGTE EN BEWEEG TOT BY SANDBAAI VERKEERSLIGTE, BEWEEG OOR DIE LIGTE TOT BY VERKEERSLIGTE BY GATEWAY SENTRUM, DRAAI REGS BY DIE VERKEERSLIGTE IN MIMOSAWEG EN BEWEEG TOT BY DIE AFDRAAI NA DIE HOSPITAAL, LAAI AF EN BEWEEG TOT BY BEACHWEG STOPSTRAAT, DRAAI LINKS EN BEWEEG MET BEACHWEG TOT BY DIE HOOFWEG, DRAAI LINKS IN DIE HOOFWEG EN WEER REGS TOT BY DIE TAXI STAANPLEK, LAAI AF EN BEWEEG TOT BY DIE HOOFWEG, DRAAI REGS IN HOOFWEG EN BEWEEG MET DIE PAD TERUG TOT IN BOTRIVIER. **J56 BOTRIVIER - DASSIESFONTEIN**

VERTREK VANAF ST. PETERSWEG EN DRAAI LINKS IN PLANTASIEWEG, BEWEEG MET PLANTASIEWEG TOT BY DIE STOPSTRAAT IN BOTRIVIERWEG, DRAAI REGS IN BOTRIVIER EN BEWEEG MET BOTRIVIERWEG OOR DIE SPOORWEGOORGANG TOT IN DIE HOOFSTRAAT, BEWEEG MET DIE HOOFSTRAAT TOT BY DIE INTERSEKSIE VAN DIE N2 NA CALEDON BEWEEG MET DIE N2 TOT BY DASSIESFONTEIN AFDRAAI EN DRAAI REGS, LAAI AF EN BEWEEG MET DIESELFDE ROETE TERUG TOT IN BOTRIVIER. J57 BOTRIVIER - CASINO CALEDON

VERTREK VANAF ST. PETERSWEG EN DRAAI LINKS IN PLANTASIEWEG, BEWEEG MET PLANTASIEWEG TOT BY DIE STOPSTRAAT IN BOTRIVIERWEG, DRAAI REGS IN BOTRIVIER EN BEWEEG MET BOTRIVIERWEG OOR DIE SPOORWEGOORGANG TOT IN DIE HOOFSTRAAT, BEWEEG MET DIE HOOFSTRAAT TOT BY DIE INTERSEKSIE VAN DIE N2 MET N2 TOT BY DIE AFDRAAIPAD BY DIE CALEDON PROVINSIALE HOSPITAAL EN DRAAI REGS TOT IN TUINWEG, BEWEEG ONGEVEER 50 METER EN DRAAI LINKS BY DIE CALEDON CASINO INGANG, LAAI MENSE AF EN BEWEEG MET DIESELFDE ROETE TERUG NA BOTRIVIER. J58 BOTRIVIER - CALEDON

VANAF ST. PETERSWEG EN DRAAI LINKS IN PLANTASIEWEG, BEWEEG MET PLANTASIEWEG TOT BY DIE STOPSTRAAT IN BOTRIVIERWEG, DRAAI REGS IN BOTRIVIER EN BEWEEG MET BOTRIVIERWEG OOR DIE SPOORWEGOORGANG TOT IN DIE HOOFSTRAAT, BEWEEG MET DIE HOOFSTRAAT TOT BY DIE INTERSEKSIE VAN DIE N2 MET N2 TOT BY DIE AFDRAAIPAD BY CALEDON BEWEEG TOT BY DIE WESTERLIKE INGANG NA CALEDON, DRAAI REGS IN PRINCE ALFREDWEG EN BEWEEG TOT BY DIE TAXI STAANPLEK, CALEDON EN BEWEEG MET DIESELFDE ROETE TERUG NA BOTRIVIER. J59 BOTRIVIER - ARABELLA HOTEL

VERTREK VANAF ST. PETERSWEG EN DRAAI LINKS IN PLANTASIEWEG, BEWEEG MET PLANTASIEWEG TOT BY DIE STOPSTRAAT VAN BOTRIVIERWEG, BEWEEG MET BOTRIVIERWEG OOR DIE SPOORWEGOORGANG TOT IN DIE HOOFSTRAAT, BEWEEG MET DIE HOOFSTRAAT TOT BY DIE AANSLUITING VAN DIE R43 NA HERMANUS, BEWEEG MET DIE R43 TOT BY DIE KLEINMOND AFRIT, DRAAI REGS EN BEWEEG MET DIE KLEINMOND PAD TOT BY DIE INGANG NA ARABELLA GHOLFBANE EN DRAAI LINKS EN BEWEEG MET DIE INGANG TOT BY DIE HOTEL EN LAAI AF EN TERUG OP DIESELFDE ROETE. W50 BOTRIVER - BREDASDORP

FROM BOTRIVER MAIN ROAD NEAR THE RAILWAY, TURN LEFT ONTO THE N2, ALONG TURN RIGHT TO CALEDON THROUGH CALEDON TO R316 TO NAPIER THROUGH TO BREDASDORP AND RETURN ALONG THE SAME WAY. W51 BOTRIVER -TESSELAARSDAL

FROM BOTRIVER MAIN ROAD NEAR THE RAILWAY, TURN LEFT ONTO THE N2, ALONG TURN TO JOIN R406 TO TESSELAARSDAL AND RETURN ALONG THE SAME ROUTE.

V34 BOTRIVIER - KLEINMOND

FROM BOTRIVIER TURN LEFT TO N2, ALONG TURN RIGHT TO R43, RIGHT ONTO R44 ALONG R44 MAIN ROAD KLEINMOND, RIGHT INTO FYNBOS STREET TO SQUATTER CAMP AT KLEINMOND AND RETURN ALONG THE SAME ROUTE V31 BOTRIVIER - MQUANDULI

FROM BOTRIVIER LEFT ONTO N2, CALEDON, SWELLENDAM, RIVERSDAL, MOSSEL BAY, GEORGE, KNYSNA, PORT ELIZABETH, GRAHAMSTOWN, KING WILLIAMSTOWN, R63, KOMGA, N2 TO MQANDULI AND RETURN ALONG THE SAME ROUTE. V32 BOTRIVIER - ELLIOTDALE

FROM BOTRVIER TURN LEFT TO N2 RIGHT ALONG TURN LEFT TO R33, TURN RIGHT TO R321 IN VILLIERSDORP ALONG R321 THOUGHT VILLIERSDOPR R43 RIGHT ONTO N1, R61, LAINGSBURG, BEAUFORT WEST, GRAAFF REINET, PEARSTON, SOMERSET EAST, BEDFORD, ADELAIDE, FORT BEAUFORT, ALICE, QONCE, QUMRHA, BUTTERWORTH, IDUTYWA, UMTATA, MQANDULI, ELLIOTDALE AND RETURN ALONG THE SAME ROUTE. V33 BOTRIVIER - MATATIELE

FROM BOTRVIER TURN LEFT TO N2 RIGHT ALONG TURN LEFT TO R33, TURN RIGHT TO R321 IN VILLIERSDORP ALONG R321 THOUGHT VILLIERSDOPR R43 RIGHT ONTO N1, R61, LAINGSBURG, BEAUFORT WEST, GRAAFF REINET ALONG N9 TO MIDDLEBURG ALONG R56 THROUGH STEYNSBURG, MOLTENO, DORDRECHT, INDWE, ELLIOT, UGIE, MACLEAR, MOUNT FLETCHER TO MATATIEL AND RETURN ALONG THE SAME ROUTE. V35 BOTRIVIER - UMTATA

FROM BOTRVIER TURN LEFT TO N2 RIGHT ALONG TURN LEFT TO R33, TURN RIGHT TO R321 IN VILLIERSDORP ALONG R321 THOUGHT VILLIERSDOPR R43 RIGHT ONTO N1, R61, LAINGSBURG, BEAUFORT WEST, TURN RIGHT ON R61 TO ABERDEEN LEFT ON R10 TO GRAAFF REINET THROUGH TO CRADDOCK TO TARKASTAD TO QUEENSTOWN TO COFIMVABA TO NGCOBO TO UMTATA AND RTURN ALONG THE SAME ROUTE. V36 BOTRIVIER - TSOLO

FROM BOTRIVIER TURN RIGHT ONTO THE N2 TO LEFT R300 ALONG JOINING N1 TOLLGATE ALONG TO WORCESTER, DE DOORNS, TOUWSRIVIER, LIANGSBURG, PRINCE ALBERT ROAD, LEEU-GAMKA, BEAUFORT WEST TURN RIGHT ON R61 TO ABERDEEN LEFT ON N10 TO GRAAFF REINET THROUGH TO CRADOCK TO TARKASTAD TO QUEENSTOWN TO TURN LEFT TO R396 ALONG LADY FRERE, ASKEATON ALONG R396 TO CALA, CALA PASS R393 ALONG TO ELLIOT JOIN R56 TO UGIE RIGHT THROUGH TO MACLEAR AND TURN RIGHT TO R396 TO TSOLO AND RETURN ALONG THE SAME ROUTE. V37 BOTRIVIER - MOUNT FLETCHER

FROM BOTRIVIER TURN LEFT TO N2 RIGHT ALONG TURN LEFT TO R33 TURN RIGHT TO R321 IN VILLIERSDORP ALONG R321 THROUGH VILLIERSDORP R43 RIGHT ONTO N1, R61, LAINGSBURG, BEAUFORT WEST, GRAAFF REINET, ALONG N9 TO MIDDLEBURG ALONG R56 THROUGH STEYNSBURG, MOLTENO, DORDRECHT, INDWE, ELLIOTDALE, UGIE, MACLEAR TO MOUNT FLETCHER AND RETURN. V38 BOTRIVIER - QUMBU

FROM BOTRIVIER TURN LEFT TO N2 RIGHT ALONG TURN LEFT TO R33, TURN RIGHT TO R321 IN VILLIERSDORP ALONG R321 THROUGH VILLIERSDORP R43 RIGHT ONTO N1, R61, LAINGSBURG, BEAUFORT WEST TURN RIGHT ON R61 TO ABERDEEN TURN LEFT ON N10 TO GRAAF REINET THROUGH TO CRADOCK, TARKASTAD TO QUEENSTOWN TO COFIMVABA TO NGCOBO TO UMTATA, N2 TO QUMBU AND RETURN ALONG THE SAME ROUTE. OP.8434098. (2) LOSE NKULULEKO N ID NO 7301018770086. (3) DISTRICT: CALEDON. POSTAL ADDRESS: 2642 FREEDOM STREET, BOTRIVIER, CALEDON, 7185. (4) ADDITIONAL AUTHORITY, PERMIT NO. 1911539/0 FROM LOSE NKULULEKO N (13 X PASSENGERS, DISTRICT: CALEDON). (5) 1 X 13 PASSENGERS. (6) THE CONVEYANCE OF OTHER. (7) AUTHORITY: Permit No. 1911539/0

ADDITIONAL AUTHORITY

MINIBUS TAXI SERVICES

L60 BOTRIVIER - GRABOUW

FROM BOTRIVIER TAXI RANK, NEW FRANS CAMP, TURN RIGHT ONTO N2, TURN LEFT ONTO R43, TURN RIGHT TO VELAPHI HOSTEL, TURN LEFT ONTO N2, TURN RIGHT TO MAIN ROAD, TURN RIGHT TO WORCESTER RIGHT TO TAXI RANK GRABOUW AND RETURN ALONG THE SAME ROUTE SUBJECT TO THE CONDITION THAT NO PASSENGERS ARE PICKED UP ALONG THE ROAD. J55 BOTRIVIER - HERMANUS

DEPART FROM ST PETERS ROAD AND TURN LEFT INTO PLANTASIE ROAD PROCEED WITH PLANTASIE ROAD UNTIL THE STOP STREET OF BOTRIVIER ROAD TURN RIGHT INTO BOTRIVIER ROAD AND PROCEED WITH BOTRIVIER ROAD CROSS THE RAILWAY CROSSING UNTIL THE MAIN ROAD PROCEED WITH MAIN STREET UNTIL THE R43 INTERSECTION TO HERMANUS TURN LEFT ONTO THE R43 AND PROCEED UNTIL TRAFFIC LIGHTS AT ONRUSRIVIER TURN LEFT AT TRAFFIC LIGHTS PROCEED UNTIL ONRUS MANOR AND PROCEED TO TRAFFIC LIGHTS AND ANS JUST BEFORE TRAFFIC LIGHTS TURN LEFT AND PROCEED TO KIDBROOKE OLD AGE HOME DROP OFF AND RETURN TO THE R43 TURN LEFT AT TRAFFIC LIGHTS AND PROCEED UNTIL SANDBAAI TRAFFIC LIGHTS PROCEED PASS TRAFFIC LIGHTS UNTIL GATEWAY CENTRE

TURN RIGHT AT TRAFFIC LIGHTS IN MIMOSA ROAD PROCEED TO TURN OFF TO THE HOSPITAL DROP OFF AND PROCEED TO BEACH ROAD STOP STREET TURN LEFT AND PROCEED WITH BEACH ROAD UNTIL MAIN ROAD TURN LEFT INTO MAIN ROAD AND RIGHT AGAIN PROCEED UNTIL TAXI RANK DROP OFF AND PROCEED UNTIL MAIN ROAD TURN RIGHT INTO MAIN ROAD AND RETURN ALONG WITH THIS ROAD TO BOTRIVIER. J56 BOTRIVIER - DASSIESFONTEIN

DEPART FROM ST PETERS ROAD AND TURN LEFT INTO PLANTASIE ROAD PROCEED WITH PLANTASIE ROAD UNTIL THE STOP STREET OF BOTRIVIER ROAD TURN RIGHT INTO BOTRIVIER ROAD AND PROCEED WITH BOTRIVIER ROAD CROSS THE RAILWAY CROSSING UNTIL THE MAIN ROAD PROCEED WITH MAIN STREET THE N2 TO CALEDON PROCEED WITH THE N2 UNTIL DASSIESFONTEIN TURN OFF AND TURN RIGHT DROP OFF AND PROCEED ALONG THE SAME BACK TO BOTRIVIER. J57 BOTRIVIER - CASINO CALEDON

DEPART FROM ST PETERS ROAD AND TURN LEFT INTO PLANTASIE ROAD PROCEED WITH PLANTASIE ROAD UNTIL THE STOP STREET OF BOTRIVIER ROAD TURN RIGHT INTO BOTRIVIER ROAD AND PROCEED WITH BOTRIVIER ROAD CROSS THE RAILWAY CROSSING UNTIL THE MAIN ROAD PROCEED WITH MAIN STREET THE N2 ALONG THE N2 TILL TURN OFF THE CALEDON PROVINCIAL HOSPITAL AND TURN RIGHT PROCEED UNTIL TUIN ROAD PROCEED ESTIMATE 50 METERS AND TURN LEFT AT THE CALEDON CASINO ENTRANCE DROP OFF AND RETURN ALONG THE SAME ROUTE BACK TO BOTRIVIER. J58 BOTRIVIER - CALEDON

DEPART FROM ST PETERS ROAD AND TURN LEFT INTO PLANTASIE ROAD PROCEED WITH PLANTASIE ROAD UNTIL THE STOP STREET OF BOTRIVIER ROAD TURN RIGHT INTO BOTRIVIER ROAD AND PROCEED WITH BOTRIVIER ROAD CROSS THE RAILWAY CROSSING UNTIL THE MAIN ROAD PROCEED WITH MAIN STREET THE N2 ALONG THE N2 TILL TURN OFF AT CALEDON PROCEED UNTIL THE WEST ENTRANCE OF CALEDON TURN RIGHT INTO PRINCE ALFRED ROAD AND PROCEED UNTIL TAXI RANK AT CALEDON AND RETURN ALONG THE SAME ROUTE BACK TO BOTRIVIER.

J59 BOTRIVIER - ARABELLA HOTEL

DEPART FROM ST PETERS ROAD AND TURN LEFT INTO PLANTASIE ROAD PROCEED WITH PLANTASIE ROAD UNTIL THE STOP STREET OF BOTRIVIER ROAD TURN RIGHT INTO BOTRIVIER ROAD AND PROCEED WITH BOTRIVIER ROAD CROSS THE RAILWAY CROSSING UNTIL THE MAIN ROAD PROCEED WITH MAIN STREET UNTIL THE R43 INTERSECTION TO HERMANUS PROCEED ALONG THE R43 UNTIL THE KLEINMOND TURN OFF TURN RIGHT AND PROCEED ALONG THE KLEINMOND ROAD UNTIL ENTRANCE TO THE ARABELLA GOLF ESTATE AND TURN LEFT AND PROCEED TO THE ENTRANCE OF THE HOTEL AND DROP OFF AND RETURN ALONG THE SAME ROUTE BACK TO BOTRIVIER

W50 BOTRIVER - BREDASDORP

FROM BOTRIVER MAIN ROAD NEAR THE RAILWAY, TURN LEFT ONTO THE N2, ALONG TURN RIGHT TO CALEDON THROUGH CALEDON TO R316 TO NAPIER THROUGH TO BREDASDORP AND RETURN ALONG THE SAME WAY. W51 BOTRIVER -TESSELAARSDAL

FROM BOTRIVER MAIN ROAD NEAR THE RAILWAY, TURN LEFT ONTO THE N2, ALONG TURN TO JOIN R406 TO TESSELAARSDAL AND RETURN ALONG THE SAME ROUTE. V34 BOTRIVIER - KLEINMOND

FROM BOTRIVIER TURN LEFT TO N2, ALONG TURN RIGHT TO R43, RIGHT ONTO R44 ALONG R44 MAIN ROAD KLEINMOND, RIGHT INTO FYNBOS STREET TO SQUATTER CAMP AT KLEINMOND AND RETURN ALONG THE SAME ROUTE V31 BOTRIVIER - MQUANDULI

FROM BOTRIVIER LEFT ONTO N2, CALEDON, SWELLENDAM, RIVERSDAL, MOSSEL BAY, GEORGE, KNYSNA, PORT ELIZABETH, GRAHAMSTOWN, KING WILLIAMSTOWN, R63, KOMGA, N2 TO MQANDULI AND RETURN ALONG THE SAME ROUTE. V32 BOTRIVIER - ELLIOTDALE

FROM BOTRVIER TURN LEFT TO N2 RIGHT ALONG TURN LEFT TO R33, TURN RIGHT TO R321 IN VILLIERSDORP ALONG R321 THOUGHT VILLIERSDOPR R43 RIGHT ONTO N1, R61, LAINGSBURG, BEAUFORT WEST, GRAAFF REINET, PEARSTON, SOMERSET EAST, BEDFORD, ADELAIDE, FORT BEAUFORT, ALICE, QONCE, QUMRHA, BUTTERWORTH, IDUTYWA, UMTATA, MQANDULI, ELLIOTDALE AND RETURN ALONG THE SAME ROUTE. V33 BOTRIVIER - MATATIELE

FROM BOTRVIER TURN LEFT TO N2 RIGHT ALONG TURN LEFT TO R33, TURN RIGHT TO R321 IN VILLIERSDORP ALONG R321 THOUGHT VILLIERSDOPR R43 RIGHT ONTO N1, R61, LAINGSBURG, BEAUFORT WEST, GRAAFF REINET ALONG N9 TO MIDDLEBURG ALONG R56 THROUGH STEYNSBURG, MOLTENO, DORDRECHT, INDWE, ELLIOT, UGIE, MACLEAR, MOUNT FLETCHER TO MATATIEL AND RETURN ALONG THE SAME ROUTE. V35 BOTRIVIER - UMTATA

FROM BOTRVIER TURN LEFT TO N2 RIGHT ALONG TURN LEFT TO R33, TURN RIGHT TO R321 IN VILLIERSDORP ALONG R321 THOUGHT VILLIERSDOPR R43 RIGHT ONTO N1, R61, LAINGSBURG, BEAUFORT WEST, TURN RIGHT ON R61 TO ABERDEEN LEFT ON R10 TO GRAAFF REINET THROUGH TO CRADDOCK TO TARKASTAD TO QUEENSTOWN TO COFIMVABA TO NGCOBO TO UMTATA AND RTURN ALONG THE SAME ROUTE. V36 BOTRIVIER - TSOLO

FROM BOTRIVIER TURN RIGHT ONTO THE N2 TO LEFT R300 ALONG JOINING N1 TOLLGATE ALONG TO WORCESTER, DE DOORNS, TOUWSRIVIER, LIANGSBURG, PRINCE ALBERT ROAD, LEEU-GAMKA, BEAUFORT WEST TURN RIGHT ON R61 TO ABERDEEN LEFT ON N10 TO GRAAFF REINET THROUGH TO CRADOCK TO TARKASTAD TO QUEENSTOWN TO TURN LEFT TO R396 ALONG LADY FRERE, ASKEATON ALONG R396 TO CALA, CALA PASS R393 ALONG TO ELLIOT JOIN R56 TO UGIE RIGHT THROUGH TO MACLEAR AND TURN RIGHT TO R396 TO TSOLO AND RETURN ALONG THE SAME ROUTE. V37 BOTRIVIER - MOUNT FLETCHER

FROM BOTRIVIER TURN LEFT TO N2 RIGHT ALONG TURN LEFT TO R33 TURN RIGHT TO R321 IN VILLIERSDORP ALONG R321 THROUGH VILLIERSDORP R43 RIGHT ONTO N1, R61, LAINGSBURG, BEAUFORT WEST, GRAAFF REINET, ALONG N9 TO MIDDLEBURG ALONG R56 THROUGH STEYNSBURG, MOLTENO, DORDRECHT, INDWE, ELLIOTDALE, UGIE, MACLEAR TO MOUNT FLETCHER AND RETURN. V38 BOTRIVIER - QUMBU

FROM BOTRIVIER TURN LEFT TO N2 RIGHT ALONG TURN LEFT TO R33, TURN RIGHT TO R321 IN VILLIERSDORP ALONG R321 THROUGH VILLIERSDORP R43 RIGHT ONTO N1, R61, LAINGSBURG, BEAUFORT WEST TURN RIGHT ON R61 TO ABERDEEN TURN LEFT ON N10 TO GRAAF REINET THROUGH TO CRADOCK, TARKASTAD TO QUEENSTOWN TO

COFIMVABA TO NGCOBO TO UMTATA, N2 TO QUMBU AND RETURN ALONG THE SAME ROUTE. OP.8434108. (2) NOQHOLOTA THEMBISILE RICHMAN TR ID NO 6205125803089. (3) DISTRICT: KUILSRIVIER. POSTAL ADDRESS: D21 ZOLA CRESCENT, MFULENI, BLACKHEATH, 7100. (4) ADDITIONAL AUTHORITY, PERMIT NO. 1745734/7 FROM NOQHOLOTA THEMBISILE RICHMAN TR (15 X PASSENGERS, DISTRICT: KUILSRIVIER). (5) 1 X 15 PASSENGERS. (6) THE CONVEYANCE OF TAXI PASSENGERS. (7) AUTHORITY: Permit No. 1745734/7

ADDITIONAL AUTHORITY

MINIBUS TAXI SERVICE

X58 MFULENI - KUILSRIVER CBD

FROM MFULENI PTI, RIGHT INTO MAIN STREET, LEFT INTO EERSTERIVER WAY, LEFT INTO WIMBLEDON ROAD, RIGHT INTO SCHOOL ROAD, LEFT INTO RANGE ROAD, RIGHT INTO STATION ROAD, RIGHT INTO RANGE ROAD, RIGHT INTO STELLENBOSCH ARTERIAL, WHICH BECOMES POLKADRAAI DRIVE, TO STELLENBOSCH KLOOF ROAD, BACK ONTO POLKADRAAI DRIVE, RIGHT INTO VAN RIEBEECK ROAD,

LEFT INTO COMPAGNE STREET, LEFT INTO FABRIEK STREET, WHICH BECOMES MURRAY STREET, RIGHT INTO DE KUILEN STREET, LEFT INTO CARINUS ROAD, RIGHT INTO NOOIENSFONTEIN ROAD, LEFT INTO VAN RIEBEECK ROAD, RIGHT INTO ANNENDALE ROAD, LEFT INTO BOSMAN ROAD, RIGHT INTO PIONEER STREET, LEFT INTO LANGEHOVEN STREET, RIGHT INTO GLADIOLI CRESCENT, LEFT INTO COBIA STREET AND RETURN ALONG THE SAME ROUTE.

X59 MFULENI - ZEVENWACHT MALL

FROM MFULENI PTI, ALONG MFULENI MAIN ROAD, LEFT INTO EERSTERIVER WAY, PROCEED ALONG EERSTERIVER WAY TO THE FOUR WAY STOP, LEFT INTO WIMBLEDON ROAD, RIGHT INTO SCHOOL STREET, LEFT INTO RANGE ROAD, RIGHT TO BLACKHEAT STATION TAXI RANK, DROP OFF PASSENGERS, PROCEED ALONG RANGE ROAD, RIGHT INTO STELLENBOSCH ARTERIAL, ACROSS THE R102 INTO POLKADRAAI ROAD, PROCEED ALONG POLKADRAAI ROAD AND RETURN TO ZEVENWACHT MALL TAXI RANK AND RETURN ALONG THE SAME ROUTE. K69 MFULENI - KUILSRIVER

FROM MFULENI TAXI RANK, TURN RIGHT INTO MAIN ROAD, TURN LEFT INTO EERSTE RIVER WAY TO THREE WAY STOP, TURN LEFT INTO BUTTSKOP ROAD, TURN LEFT INTO RANKGE ROAD, RIGHT INTO BLACKHEATH RAILWAY STATION DROP OFF PASSENGERS, TURN RIGHT INTO RANGE ROAD, TURN RIGHT INTO STELLENBOSCH ARTERIAL, TURN LEFT INTO STRAND ROAD WHICH BECOMES VAN RIEBEECK ROAD, TURN LEFT INTO CARINUS STREET TO KUILSRIVER TAXI RANK AND RETURN 470 MFULENI - KUILSRIVER

FROM TAXI RANK IN MAIN ROAD MFULENI, LEFT INTO EERSTERIVER ROAD, LEFT INTO ROTTERDAM ROAD, RIGHT INTO NOOIENSFONTEIN ROAD, RIGHT INTO CARINUS ROAD, LEFT INTO TAXI RANK IN KUILSRIVER AND RETURN ALONG THE SAME ROUTE. 37 MFULENI - BLACKHEATH

FROM TAXI RANK AT MAIN ROAD MFULENI, LEFT INTO EERSTE RIVER ROAD, RIGHT AFTER 4-WAY STOP INTO BUTSKOP ROAD, LEFT INTO RANGE ROAD TO BLACKHEATH RAILWAY STATION BLACKHEATH AND RETURN ALONG THE SAME ROUTE. OP.8434109. (2) NOQHOLOTA THEMBISILE RICHMAN TR ID NO 6205125803089. (3) DISTRICT: KUILSRIVIER. POSTAL ADDRESS: D21 ZOLA CRESCENT, MFULENI, BLACKHEATH, 7100. (4) ADDITIONAL AUTHORITY, PERMIT NO. 1850077/1 FROM NOQHOLOTA THEMBISILE RICHMAN TR (15 X PASSENGERS, DISTRICT: KUILSRIVIER). (5) 1 X 15 PASSENGERS. (6) THE CONVEYANCE OF TAXI PASSENGERS. (7) AUTHORITY: Permit No. 1850077/1

ADDITIONAL AUTHORITY

MINIBUS TAXI SERVICE

L16 MFULENI - TOP DECK CAPE TOWN RAILWAY STATION, CAPE TOWN

FROM TAXI RANK IN MAIN ROAD, TURN RIGHT INTO LOYOLO STREET, TURN LEFT INTO

NKOHLA STREET, TURN LEFT INTO SCHOOL STREET, TURN RIGHT INTO INCINIBA STREET, TURN LEFT INTO INQILO STREET, TURN RIGHT INTO OLD FAURE ROAD, TURN LEFT INTO MEWAY ROAD, TURN RIGHT INTO OFF RAMP TO N2, TURN LEFT INTO SIR LOWRY ROAD, TURN RIGHT INTO STATION TOP DECK CAPE TOWN RAILWAY STATION, CAPE TOWN AND RETURN ALONG THE SAME ROUTE. ROUTE NAME

X58 MFULENI - KUILSRIVER CBD

FROM MFULENI PTI, RIGHT INTO MAIN STREET, LEFT INTO EERSTERIVER WAY, LEFT INTO WIMBLEDON ROAD, RIGHT INTO

SCHOOL ROAD, LEFT INTO RANGE ROAD, RIGHT INTO STATION ROAD, RIGHT INTO RANGE ROAD, RIGHT INTO

STELLENBOSCH ARTERIAL, WHICH BECOMES POLKADRAAI DRIVE, TO STELLENBOSCH KLOOF ROAD, BACK ONTO

POLKADRAAI DRIVE, RIGHT INTO VAN RIEBEECK ROAD, LEFT INTO COMPAGNE STREET, LEFT INTO FABRIEK STREET, WHICH

BECOMES MURRAY STREET, RIGHT INTO DE KUILEN STREET, LEFT INTO CARINUS ROAD, RIGHT INTO NOOIENSFONTEIN

ROAD, LEFT INTO VAN RIEBEECK ROAD, RIGHT INTO ANNENDALE ROAD, LEFT INTO BOSMAN ROAD, RIGHT INTO PIONEER STREET,LEFT INTO LANGENHOVEN STREET,RIGHT INTO GLADIOLI CRESCENT,LEFT INTO COBIA STREET AND RETURN ALONG THE SAME ROUTE. X59 MFULENI - ZEEVENWACHT MALL

FROM MFULENI PTI, ALONG MFULENI MAIN ROAD, LEFT INTO EERSTERIVER WAY, PROCEED ALONG EERSTERIVER WAY TO THE FOUR WAY STOP, LEFT INTO WIMBLEDON ROAD, RIGHT INTO SCHOOL STREET, LEFT INTO RANGE ROAD, RIGHT TO BLACKHEAT STATION TAXI RANK, DROP OFF PASSENGERS, PROCEED ALONG RANGE ROAD, RIGHT INTO STELLENBOSCH ARTERIAL, ACROSS THE R102 INTO POLKADRAAI ROAD, PROCEED ALONG POLKADRAAI ROAD AND RETURN TO ZEVENWACHT MALL TAXI RANK AND RETURN ALONG THE SAME ROUTE.

K69 MFULENI - KUILSRIVER

FROM MFULENI TAXI RANK, TURN RIGHT INTO MAIN ROAD, TURN LEFT INTO EERSTE RIVER WAY TO THREE WAY STOP, TURN LEFT INTO BUTTSKOP ROAD, TURN LEFT INTO RANGE ROAD, RIGHT INTO BLACKHEATH RAILWAY STATION DROP OFF PASSENGERS, TURN RIGHT INTO RANGE ROAD, TURN RIGHT INTO STELLENBOSCH ARTERIAL, TURN LEFT INTO STRAND ROAD WHICH BECOMES VAN RIEBEECK ROAD, TURN LEFT INTO CARINUS STREET TO KUILSRIVER TAXI RANK AND RETURN.

OP.8434112. (2) MABUKELA GCININKOSI G ID NO 7902056057086. (3) DISTRICT: SIMONSTAD. POSTAL ADDRESS: 866 BERG STREET, CAPRICON, MUIZENBERG, 7945. (4) NEW APPLICATION. (5) 1 X 15 PASSENGERS. (6) THE CONVEYANCE OF ORGANISED PARTIES. (7) AUTHORITY: CHARTER SERVICE

FROM THEIR PLACE OF BUSINESS SITUATED AT NUMBER 866 BERG STREET, CAPRICORN, MUIZENBERG TO POINTS WITHIN THE REPUBLIC OF SOUTH AFRICA AND RETURN. OP.8434115. (2) MSENGENI NTOBEKO N ID NO 7010065842082. (3) DISTRICT: CAPE TOWN. POSTAL ADDRESS: 28864 CURRY STREET, DUNOON, MILNERTON, 7441. (4) NEW APPLICATION. (5) 1 X 16 PASSENGERS. (6) THE CONVEYANCE OF ORGANISED PARTIES. (7) AUTHORITY: CHARTER SERVICE

FROM THEIR PLACE OF BUSINESS SITUATED AT NUMBER 100 CURRY STREET, DU NOON TO POINTS WITHIN THE REPUBLIC OF SOUTH AFRICA AND RETURN. OP.8434116. (2) GORVALLA-CUMMINGS SONYA FELICIA SF ID NO 5605050107086. (3) DISTRICT: CAPE TOWN. POSTAL ADDRESS: WINELANDS OFFICE PARK (ERF 135, WINELANDS CLOSE, LA BELLE ROAD, STIKLAND, 7530. (4) NEW APPLICATION. (5) 1 X 9 PASSENGERS. (6) THE CONVEYANCE OF OWN EMPLOYEES. (7) AUTHORITY:

STAFF SERVICE

THE CONVEYANCE OF EMPLOYEES/STAFF FROM THEIR PLACES OF RESIDENCE SITUATED IN BELHAR, BELLVILLE, BISHOP LAVIS, BLEU DOWNS, DELFT, DU NOON, EERSTE RIVE, ELSIES RIVER, PAROW, SAMORA MACHELL, WESTBANK, EPPING, GOODWOOD, GUGULETHU, JOE SLOVO, KHAYELITSHA, KILLARNEY GARDENS, KRAAIFONTEIN, KUILSRIVER, PHILLIPI, SHERWOOD PARK, KUYASA, LANGA, MAKHAZA, MALIBU, MFULENI, MITCHELS PLAIN, MONTAGUE GARDENS, NYANGA, RAVENSMEAD, SILVERSANDS TO THEIR PLACES OF EMPLOYMENT AT IMPERIAL LOGISTICS IN BRAKENFELL AND RETURN ALONG THE SAME ROUTE. TIME TABLE

AM SHIFT: START: 07H00 END 15H00 PM SHIFT: (WEEKEND) START: 15H00 END 23H00 NIGHT SHIFT: (WEEKEND) START: 23H00 END 07H00 AM SHIFT: (WEEKEND) START: 07H00 END 19H00 AND PUBLIC HOLIDAYS PM SHIFT: (WEEKEND) START: 19H00 END 07H00 AND PUBLIC HOLIDAYS OP.8434124. (2) ADAMS SYDNEY JANNIE SJ ID NO 7905135070087. (3) DISTRICT: SIMONSTAD. POSTAL ADDRESS: P O BOX 26829, IMIZAMO YETHO, HOUT BAY, 7806. (4) NEW APPLICATION. (5) 1 X 6 PASSENGERS. (6) THE CONVEYANCE OF TAXI PASSENGERS. (7) AUTHORITY: MINIBUS TAXI SERVICE

D30 KHAYELITSHA - WOODSTOCK

FROM TAXI RANK IN SITE C KHAYELITSHA, RIGHT INTO HOZA STREET, LEFT INTO LANSDOWNE EXTENSION, LEFT ONTO N2, LEFT INTO RAPENBERG/FOREST DRIVE, RIGHT INTO KLIPFONTEIN ROAD, KLIPFONTEIN ROAD BECOMES DURBAN ROAD, ALONG DURBAN ROAD, INTO ST PETERS ROAD, RIGHT INTO MAIN ROAD MOWBRAY, ALONG MAIN ROAD WHICH BECOMES VICTORIA ROAD TO SEARLE STREET WOODSTOCK SUBJECT TO THE CONDITION THAT NO PASSENGERS ARE PICKED-UP BETWEEN MAIN ROAD MOWBRAY AND SEARLE STREET WOODSTOCK.

W92 KHAYELITSHA PINELANDS - MUTUAL STATION

FROM KHAYELITSHA TRANSPORT INTERCHANGE (SITE C) SITUATED OFF SOLOMON TSHUKU AVENUE, RIGHT INTO IDADA AVENUE, LEFT GOVAN MBEKI ROAD , LEFT INTO MEW WAY , LEFT ONTO N2 (SETTLERS WAY) OFF-RAMP ONTO THE N2 (SETTLERS WAY), PROCEED STRAIGHT ALONG THE N2 (SETTLERS WAY) LEFT ONTO N2 (SETTLERS WAY) OFF-RAMP RIGHT ONTO RAAPENSBERG ROAD WHICH BECOME FOREST DRIVE SERVICE ROAD, RIGHT INTO FOREST DRIVE SERVICE ROAD, (PICK UP & DROP OFFS) VIA HOWARD CENTRE, LEFT INTO JAN SMUTS DRIVE , RIGHT INTO MUTUAL WAY TOWARDS MUTUAL STATION TRANSPORT INTERCHANGE (SOUTHERN SIDE) AND RETURN ALONG THE SAME ROUTE.

W91 KHAYELITSHA - MILNER ROAD

FROM KHAYELITSHA TRANSPORT INTERCHANGE (SITE C) SITUATED OFF SOLOMON TSHUKU AVENUE, RIGHT INTO IDADA AVENUE, LEFT GOVAN MBEKI ROAD, LEFT INTO MEW WAY, LEFT ONTO N2 (SETTLERS WAY) OFF-RAMP ONTO THE N2 (SETTLERS WAY), PROCEED STRAIGHT ALONG THE N2 (SETTLERS WAY) LEFT ONTO N2 (SETTLERS WAY) OFF - RAMP ONTO CAPE FLATS FREEWAY (R300), PROCEED STRAIGHT ALONG CAPE FLATS FREEWAY (R300), RIGHT INTO JAKES GERWELL DRIVE, LEFT INTO MILNER ROAD, PROCEED STRAIGHT ALONG MILNER ROAD, LEFT INTO KROMBOOM ROAD, PROCEED ALONG KROMBOOM ROAD, LEFT INTO JAN SMUTS DRIVE, RIGHT INTO KLIPFONTEIN ROAD, LEFT INTO OLD KLIPFONTEIN ROAD TOWARDS ATHLONE STATION TRANSPORT INTERCHANGE. E98 KHAYELITSHA - UMTATA

FROM THE TAXI RANK AT THE TREK GARAGE IN LANSDOWNE ROAD KHAYELITSHA, LEFT INTO MEW WAY, LEFT ONTO R300, ONTO N1, ALONG N1 TO BEAUFORT WEST, INTO DONKIN STREET, RIGHT INTO VOORTREKKER STREET, INTO R61, ALONG R61 TO ABERDEEN, LEFT ONTO R57 TO GRAAFF REINET, THEN ALONG THE R61 TO QUEENSTOWN, RIGHT INTO ROBERTSON ROAD, RIGHT INTO CALDERWOOD STREET TO TAXI RANK IN CALDERWOOD STREET QUEENSTOWN, INTO R61 TO TAXI RANK IN UMTATA AND RETURN ALONG THE SAME ROUTE. 060 KHAYELITSHA - MDANTSANE

FROM KHAYELITSHA LEFT INTO MEW WAY, LEFT ONTO R300, RIGHT ONTO N1 ALONG N1 TO BEAUFORT WEST RIGHT ONTO R61 TO ABERDEEN, RIGHT ONTO R63 TO KEISKAMMAHOEK, PROCEED ALONG R352 TO TANDALA, LEFT ONTO N2 TO KING WILLIAMS TOWN, RIGHT INTO WELLINGTON STREET TO TAXI RANK IN KING WILLIAMS TOWN, MDANTSANE AND RETURN THE SAME ROUTE. 061 KHAYELITSHA - MDANTSANE

FROM KHAYELITSHA LEFT INTO MEW WAY, RIGHT ONTO N2, PAST SOMERSET WEST, GRABOUW, CALEDON, SWELLENDAM, RIVERSDALE, GEORGE, KNYSNA, HUMANSDORP, PORT ELIZABETH, GRAHAMSTOWN TO FISH RIVER NEAR PEDDIE AND RAY TO KING WILLIAMS TOWN MDANTSANE AND RETURN THE SAME ROUTE. E97 KHAYELITSHA - MDANTSANE

FROM TAXI RANK AT THE TREK GARAGE IN KHAYELITSHA, INTO LANSDOWNE ROAD, LEFT INTO MEW WAY, RIGHT ONTO N2, ALONG N2 TO PORT ELIZABETH, INTO R72, ALONG R72 TO TAXI RANK IN MDANTSANE AND RETURN ALONG THE SAME ROUTE SUBJECT TO THE CONDITION THAT ON THE FORWARD JOURNEY NO PASSENGERS ARE PICKED -UP AFTER LEAVING KHAYELITSHA AND ON THE RETURN JOURNEY NO PASSENGERS ARE DROPPED-OFF BEFORE REACHING KHAYELITSHA. M51 KHAYELITSHA - MATATIELE

FROM TAXI RANK AT THE TREK GARAGE IN LANSDOWNE ROAD KHAYELITSHA, LEFT INTO MEW-WAY, LEFT ONTO R300, ONTO N1 ALONG N1 TO BEAUFORT WEST, INTO DONKIN STREET, RIGHT INTO VOORTREKKER STREET, INTO R61 TO ABERDEEN, LEFT ONTO R57 TO GRAAFF REINET, LEFT ONTO N10 TO MIDDELBURG, LEFT ONTO R58 TO STEYNSBURG, MOLTENO, DORDRECHT, ELLIOT, INDWE, MACLAER, MOUNT FLETCHER STRAIGHT TO MATATIELE AND RETURN THE SAME ROUTE. E20 KHAYELITSHA - TSOLO

FROM TAXI RANK AT THE TREK GARAGE KHAYELITSHA, INTO LANSDOWNE ROAD, LEFT INTO MEW WAY, LEFT ONTO N2, ALONG N2, LEFT ONTO R300 TOWARDS N1, ONTO N1, ALONG N1 TO RICHMOND, RIGHT ONTO R398, ALONG R398 TO MIDDELBURG, ONTO R56, ALONG R56 TO INDWE, RIGHT ONTO R396, ALONG R396 TO TAXI RANK AT TSOLO AND RETURN ALONG THE SAME ROUTE. F61 KHAYELITSHA - TELLE BRIDGE

FOI KHATELIISHA-TELL

FROM TAXI RANK AT TREK GARAGE IN LANSDOWNE ROAD KHAYELITSHA, LEFT INTO MEW WAY, LEFT ONTO N2, ALONG N2 TO R300, ONTO R300 TO N1, ONTO N1 TO COLESBERG, RIGHT ONTO R58 TO LADY GREY, RIGHT ONTO R393 TO STERKSPRUIT ONTO PALMIET AT TELLE BRIDGE AND RETURN ALONG THE SAME ROUTE. L80 KHAYELITSHA - WILLOWVALE

FROM TAXI RANK AT THE TREK GARAGE IN LANSDOWNE ROAD KHAYELITSHA, LEFT INTO MEW WAY, LEFT ONTO R300, ONTO N1 ALONG N1 TO BEAUFORT WEST, INTO DONKIN STREET, RIGHT INTO VOORTREKKER STREET, INTO R61, ALONG R61 TO ABERDEEN, LEFT ONTO R57 TO GRAAFF REINET, THEN ALONG THE R61 TO QUEENSTOWN, COFIMVABA, TSOMO, NGQAMAKHWE, BUTTERWORTH, IDUTYWA STRAIGHT TO WILLOWVALE AND RETURN.

537 KHAYELITSHA - EAST LONDON

FROM THE TREK GARAGE IN LANSDOWNE ROAD KHAYELITSHA, LEFT INTO MEW WAY, LEFT ONTO N2, LEFT ONTO R300, ONTO N1, ALONG N1 UNTIL BEAUFORT WEST, RIGHT INTO R61, ALONG R61 TOWARDS GRAAFF REINETTE, TURN RIGHT TO PORT ELIZABETH, THROUGH JANSENVILLE, SOMERSET EAST, ADELAIDE, FORT BEAUFORT, MADALA, ALICE, KING WILLIAMS TOWN TO EAST LONDON AND RETURN ALONG THE SAME ROUTE. C38 KHAYELITSHA - QUEENSTOWN

FROM THE TAXI RANK AT THE TREK GARAGE IN LANSDOWNE ROAD KHAYELITSHA, LEFT INTO MEW WAY, LEFT ONTO R300, ONTO N1, ALONG N1 TO BEAUFORT WEST, INTO DONKIN STREET, RIGHT INTO VOORTREKKER STREET, INTO R61, ALONG R61 TO ABERDEEN, LEFT ONTO R57 TO GRAAFF REINET, THEN ALONG THE R61 TO QUEENSTOWN, RIGHT INTO ROBERTSON ROAD, RIGHT INTO CALDERWOOD STREET TO TAXI RANK IN CALDERWOOD STREET QUEENSTOWN AND RETURN ALONG THE SAME ROUTE. F55 KHAYELITSHA - KING WILLIAMS TOWN

FROM TAXI RANK AT THE TREK GARAGE IN KHAYELITSHA, INTO LANSDOWNE ROAD, LEFT INTO MEW WAY, RIGHT ONTO N2, ALONG N2 TO KING WILLIAMSTOWN AND RETURN ALONG THE SAME ROUTE. L79 KHAYELITSHA - LADY FRERE

FROM TAXI RANK AT THE TREK GARAGE IN LANSDOWNE ROAD KHAYELITSHA, LEFT INTO MEW WAY, LEFT ONTO R300, ONTO N1 ALONG N1 TO BEAUFORT WEST INTO DONKIN STREET, RIGHT INTO VOORTREKKER STREET, INTO R61, ALONG R61 TO ABERDEEN, LEFT ONTO R57 TO GRAAF REINET, THEN ALONG THE R61 TO QUEENSTOWN, STRAIGHT TO LADY FRERE AND RETURN THE SAME ROUTE. E9 KHAYELITSHA - EAST LONDON

FROM TAXI RANK AT THE TREK GARAGE IN KHAYELITSHA, INTO LANSDOWNE ROAD, LEFT INTO MEW WAY, RIGHT ONTO N2, ALONG N2 TO KING WILLIAMS TOWN, ALONG N2 TO THE AMALINDA OFF-RAMP IN EAST LONDON, PROCEED ALONG THE OFF-RAMP TO THE STOP STREET, TURN RIGHT INTO VOORTREKKER ROAD AND PROCEED ALONG VOORTREKKER ROAD WHICH BECOMES AMALINDA MAIN ROAD TO THE FRERE HOSPITAL, TURN RIGHT INTO LENNOX ROAD AND PROCEED TO THE 4 WAY STOP AT THE ORIENTAL PLAZA, PROCEED ALONG MILNER ROAD TO THE STOP STREET, TURN RIGHT INTO ST. JOHN'S ROAD TO THE ROBOT, THEN TURN LEFT INTO NORTH WEST EXPRESS WAY, PROCEED ALONG NORTH WEST EXPRESS WAY WHICH BECOMES BUFFALO STREET, TURN INTO EAST LONDON TAXI CITY RANK AND RETURN.

W90 KHAYELITSH VIA NDABENI - MUTUAL STATION

FROM KHAYELITSHA TRANSPORT INTERCHANGE (SITE C) SITUATED OFF SOLOMON TSHUKU AVENUE, RIGHT INTO IDADA AVENUE, LEFT GOVAN MBEKI ROAD,LEFT INTO MEW WAY, LEFT ONTO N2 (SETTLERS DRIVE) OFF-RAMP ONTO THE N2 (SETTLERS DRIVE), PROCEED STRAIGHT ALONG THE N2 (SETTLERS DRIVE) LEFT ONTO N2 (SETTLERS DRIVE) OFF-RAMP RIGHT ONTO RAAPENSBERG ROAD, LEFT ONTO ALEXANDER ROAD, RIGHT INTO BERKLEY ROAD, RIGHT ONTO SUNRISE CIRCLE, RIGHT INTO AVONDUUR ROAD, RIGHT INTO OLD MILL ROAD , RIGHT INTO INYONI STREET NDABENI STATION (PICK UP & DROP OFFS ONLY), LEFT INTO OLD MILL STREET, LEFT INTO MORNINGSIDE STREET, RIGHT INTO SUNRISE CIRCLE, LEFT INTO JAN SMUTS DRIVE, LEFT INTO MUTUAL WAY TOWARDS MUTUAL STATION TRANSPORT INTERCHANGE (SOUTHERN SIDE) AND RETURN ALONG THE SAME ROUTE. OP.8434126. (2) JOHANNES GILBERT G ID NO 7904175121082. (3) DISTRICT: CAPE TOWN. POSTAL ADDRESS: VILLIERSSTRAAT 91, BREDASDORP, 7280. (4) ADDITIONAL AUTHORITY, PERMIT NO. 1819805/5 FROM JOHANNES GILBERT G (15 X PASSENGERS, DISTRICT: CAPE TOWN). (5) 1 X 15 PASSENGERS. (6) THE CONVEYANCE OF OTHER. (7) AUTHORITY:

Permit No. 1819805/5

ADDITIONAL AUTHORITY

MINIBUS TAXI TYPE SERVICE

R79 BREDASDORP - STRUISBAAI/AGULHAS

VANAF TAXI STAANPLEK TE SEALY STRAAT, BREDASDORP VERBY SAPS KANTORE OP R319 NA STRUISBAAI, LAAI AF BY TAXI STAANPLEK STRUISBAAI EN DAN NA AGULHAS EN WEER OP DIESELFDE ROETE TERUG. OP.8434131. (2) VAN WYKS TRANSPORT (PTY) LTD VWT ID NO 201908304707. (3) DISTRICT: BELLVILLE. POSTAL ADDRESS: 172 7TH AVENUE, BELMONT PARK, KRAAFONTEIN, 7570. (4) NEW APPLICATION. (5) 1 X 15 PASSENGERS. (6) THE CONVEYANCE OF OTHER. (7) AUTHORITY: CHARTER SERVICE

FROM THEIR PLACE OF BUSINESS SITUATED AT NUMBER 172, 7TH AVENUE, BELMONT PARK, KRAAIFONTEIN TO POINTS WITHIN THE REPUBLIC OF SOUTH AFRICA AND RETURN. SCHOLAR SERVICE

THE CONVEYANCE OF LEARNERS FROM THEIR PLACES OF RESIDENCE IN BELLMONT PARK, KRAAIFONTEIN, SCOTTSVILLE, SCOTTSDENE AND NORTHPINE TO THEIR RESPECTIVE SCHOOLS NAMELY MONUMENT PARK HIGH, EBEN DONGES HIGH, BERNADINO HEIGHTS HIGH, ARISTEA PRIMARY, SIMONSBERG PRIMARY AND FANIE THERON PRIMARY SCHOOLS AND RETURN ALONG THE SAME ROUTE. TIME TABLE MORNING: 06H10 - 07H45 AFTERNOON: 12H30 - 16H00 OP.8434148. (2) GLIDER TRAVEL AND TOURS ID NO 201606778607. (3) DISTRICT: CAPE TOWN. POSTAL ADDRESS: 406 MSK HOUSE, BUITENGRACHT STREET, CAPE TOWN, 8001. (4) NEW APPLICATION. (5) 1 X 7 PASSENGERS. (6) THE CONVEYANCE OF OTHER. (7) AUTHORITY: METERED TAXI SERVICE FROM THE HOLDER'S PLACE OF BUSINESS SITUATED AT 406 MSK HOUSE, 13BUITENGRACHT STREET, CAPE TOWN TO PLACES WITHIN A RADIUS OF 35 KILOMETRES AND RETURN ALONG THE SAME ROUTE. TARIFFS START (FLAG FALL): R15.00 RATE - PER KILOMETRE: R13.00 WAITING RATE - PER HOUR: R60.00 OP.8434150. (2) GLIDER TRAVEL AND TOURS ID NO 201606778607. (3) DISTRICT: CAPE TOWN. POSTAL ADDRESS: 406 MSK HOUSE, BUITENGRACHT STREET, CAPE TOWN, 8001. (4) NEW APPLICATION. (5) 1 X 7 PASSENGERS. (6) THE CONVEYANCE OF OTHER. (7) AUTHORITY: METERED TAXI SERVICES FROM THE HOLDER'S PLACE OF BUSINESS SITUATED AT UNIT 406 MSK HOUSE, 13 BUITENGRACHT STREET, CAPE TOWN 8001 TO PLACES WITHIN ARADIUS OF 35 KILOMETRES AND RETURN ALONG THE SAME ROUTE. TARIFFS START (FLAG FALL): R15.00 RATE - PER KILOMETRE: R13.00 WAITING RATE - PER HOUR: R60.00 OP.8434160. (2) GAIDIEN OMAR O ID NO 6909215013083. (3) DISTRICT: CAPE TOWN. POSTAL ADDRESS: 118 COMET ROAD, SURREY ESTATE, ATHLONE, 7764. (4) NEW APPLICATION. (5) 1 X 7 PASSENGERS. (6) THE CONVEYANCE OF OTHER. (7) AUTHORITY: METERED TAXI SERVICE FROM THE HOLDER'S PLACE OF BUSINESS SITUATED AT 406 MSK HOUSE, 13BUITENGRACHT STREET, CAPE TOWN TO PLACES WITHIN A RADIUS OF 35 KILOMETRES AND RETURN ALONG THE SAME ROUTE. TARIFFS START (FLAG FALL): R15.00 RATE - PER KILOMETRE: R13.00 WAITING RATE - PER HOUR: R60.00 OP.8434162. (2) GAIDIEN OMAR O ID NO 6909215013083. (3) DISTRICT: CAPE TOWN. POSTAL ADDRESS: 118 COMET ROAD, SURREY ESTATE, ATHLONE, 7764. (4) NEW APPLICATION. (5) 1 X 7 PASSENGERS. (6) THE CONVEYANCE OF OTHER. (7) AUTHORITY: METERED TAXI SERVICES FROM THE HOLDER'S PLACE OF BUSINESS SITUATED AT UNIT 406 MSK HOUSE, 13 BUITENGRACHT STREET, CAPE TOWN 8001 TO PLACES WITHIN ARADIUS OF 35 KILOMETRES AND RETURN ALONG THE SAME ROUTE. TARIFFS START (FLAG FALL): R15.00 RATE - PER KILOMETRE: R13.00 WAITING RATE - PER HOUR: R60.00 OP.8434163. (2) GAIDIEN OMAR O ID NO 6909215013083. (3) DISTRICT: CAPE TOWN. POSTAL ADDRESS: 118 COMET ROAD, SURREY ESTATE, ATHLONE, 7764. (4) NEW APPLICATION. (5) 1 X 7 PASSENGERS. (6) THE CONVEYANCE OF OTHER. (7) AUTHORITY: METERED TAXI SERVICES

FROM THE HOLDER'S PLACE OF BUSINESS SITUATED AT UNIT 406 MSK HOUSE, 13 BUITENGRACHT STREET, CAPE TOWN 8001 TO PLACES WITHIN ARADIUS OF 35 KILOMETRES AND RETURN ALONG THE SAME ROUTE. TARIFFS START (FLAG FALL): R15.00 RATE - PER KILOMETRE: R13.00 WAITING RATE - PER HOUR: R60.00 OP.8434164. (2) GAIDIEN OMAR O ID NO 6909215013083. (3) DISTRICT: CAPE TOWN. POSTAL ADDRESS: 118 COMET ROAD, SURREY ESTATE, ATHLONE, 7764. (4) NEW APPLICATION. (5) 1 X 7 PASSENGERS. (6) THE CONVEYANCE OF OTHER. (7) AUTHORITY: METERED TAXI SERVICES FROM THE HOLDER'S PLACE OF BUSINESS SITUATED AT UNIT 406 MSK HOUSE, 13 BUITENGRACHT STREET, CAPE TOWN 8001 TO PLACES WITHIN ARADIUS OF 35 KILOMETRES AND RETURN ALONG THE SAME ROUTE. TARIFFS START (FLAG FALL): R15.00 RATE - PER KILOMETRE: R13.00 WAITING RATE - PER HOUR: R60.00 OP.8434165. (2) GAIDIEN OMAR O ID NO 6909215013083. (3) DISTRICT: CAPE TOWN. POSTAL ADDRESS: 118 COMET ROAD, SURREY ESTATE, ATHLONE, 7764. (4) NEW APPLICATION. (5) 1 X 7 PASSENGERS. (6) THE CONVEYANCE OF OTHER. (7) AUTHORITY: METERED TAXI SERVICES FROM THE HOLDER'S PLACE OF BUSINESS SITUATED AT UNIT 406 MSK HOUSE, 13 BUITENGRACHT STREET, CAPE TOWN 8001 TO PLACES WITHIN ARADIUS OF 35 KILOMETRES AND RETURN ALONG THE SAME ROUTE. TARIFFS START (FLAG FALL): R15.00 RATE - PER KILOMETRE: R13.00 WAITING RATE - PER HOUR: R60.00 OP.8434169. (2) JEUSCHENAK HERMANN ARNULF HA ID NO 7311115194080. (3) DISTRICT: WYNBERG. POSTAL ADDRESS: WESTLAKE BUSINESS PARK, TOKIA, CAPE TOWN, 8001. (4) NEW APPLICATION. (5) 1 X 4 PASSENGERS. (6) THE CONVEYANCE OF OTHER. (7) AUTHORITY: METERED TAXI SERVICE FROM THE HOLDER'S PLACE OF BUSINESS SITUATED AT SILVAN PARK, BELL CRESCENT, WESTLAKE BUSSINESS PARK TO PLACES WITHIN A RADIUS OF 35 KILOMETRES AND RETURN. TARIFFS START(FLAF FALL): R15.00 RATE - PER KILOMETRE: R13.00 WAITING RATE - PER HOUR: R60.00 OP.8434170. (2) JEUSCHENAK HERMANN ARNULF HA ID NO 7311115194080. (3) DISTRICT: WYNBERG. POSTAL ADDRESS: WESTLAKE BUSINESS PARK, TOKIA, CAPE TOWN, 8001. (4) NEW APPLICATION. (5) 1 X 4 PASSENGERS. (6) THE CONVEYANCE OF OTHER. (7) AUTHORITY: METERED TAXI SERVICE FROM THE HOLDER'S PLACE OF BUSINESS SITUATED AT SILVAN PARK, BELL CRESCENT, WESTLAKE BUSSINESS PARK TO PLACES WITHIN A RADIUS OF 35 KILOMETRES AND RETURN TARIFFS START(FLAG FALL): R15.00 RATE - PER KILOMETRE: R13.00 WAITING RATE - PER HOUR: R60.00

OP.8434171. (2) JEUSCHENAK HERMANN ARNULF HA ID NO 7311115194080. (3) DISTRICT: WYNBERG. POSTAL ADDRESS: WESTLAKE BUSINESS PARK, TOKIA, CAPE TOWN, 8001. (4) NEW APPLICATION. (5) 1 X 4 PASSENGERS. (6) THE CONVEYANCE OF OTHER. (7) AUTHORITY: METERED TAXI SERVICE FROM THE HOLDER'S PLACE OF BUSINESS SITUATED AT SILVAN PARK, BELL CRESCENT, WESTLAKE BUSINESS PARK TO PLACES WITHIN A RADIUS OF 35 KILOMETRES AND RETURN ALONG THE SAME ROUTE. TARIFFS START (FLAG FALL): R15.00 RATE - PER KILOMETRE: R13.00 WAITING RATE - PER HOUR: R60.00 OP.8434172. (2) JEUSCHENAK HERMANN ARNULF HA ID NO 7311115194080. (3) DISTRICT: WYNBERG. POSTAL ADDRESS: WESTLAKE BUSINESS PARK, TOKIA, CAPE TOWN, 8001. (4) NEW APPLICATION. (5) 1 X 4 PASSENGERS. (6) THE CONVEYANCE OF OTHER. (7) AUTHORITY: METERED TAXI SERVICE FROM THE HOLDER'S PLACE OF BUSINESS SITUATED AT SILVAN PARK, BELL CRESCENT, WESTLAKE BUSINESS PARK TO PLACES WITHIN A RADIUS OF 35 KILOMETRES AND RETURN ALONG THE SAME ROUTE. TARIFFS START (FLAG FALL): R15.00 RATE - PER KILOMETRE: R13.00 WAITING RATE - PER HOUR: R60.00 OP.8434189. (2) VELILE SIYABULELA KINGBOY SK ID NO 8101075418085. (3) DISTRICT: PAARL. POSTAL ADDRESS: A-27 JABULANI STREET, MBEKWENI, PAARL, 7620. (4) ADDITIONAL AUTHORITY, PERMIT NO. 1820133/5 FROM VELILE SIYABULELA KINGBOY SK (15 X PASSENGERS, DISTRICT: PAARL). (5) 1 X 15 PASSENGERS. (6) THE CONVEYANCE OF TAXI PASSENGERS. (7) AUTHORITY: Permit No. 1820133/5 ADDITIONAL AUTHORITY SCHOLAR SERVICE THE CONVEYANCE OF LEARNERS FROM THEIR PLACE OF RESIDENCES SITUATED IN PAARL, WELLINGTON, MBEKWENI AND AGTER PAARL TO THEIR RESPECTIVE SCHOOL NAMELY WEST COAST COLLAGE AND RETURN ALONG THE SAME ROUTE. TIME TABLE MORNINGS: 06H00-08H00 AFTERNOONS: 12H00-16H00 OP.8434204. (2) TSHUNGWANA THOBINCEBA FREEZIL TF ID NO 7506256096081. (3) DISTRICT: CALEDON. POSTAL ADDRESS: 5045 MAKHANYA STREET, SITE VIEW, GRABOUW, 7160. (4) NEW APPLICATION. (5) 1 X 16 PASSENGERS. (6) THE CONVEYANCE OF ORGANISED PARTIES. (7) AUTHORITY: CHARTER SERVICE FROM THEIR PLACE OF BUSINESS SITUATED AT NUMBER 5045 MAKHAYA STREET, SHEVIEW, GRABOUW TO POINTS WITHIN THE REPUBLIC OF SOUTH AFRICA AND RETURN. OP.8434210. (2) ZOLA LENNOX NDUNGE ZL ID NO 5710195430086. (3) DISTRICT: WYNBERG. POSTAL ADDRESS: 90 DICKEN'S DRIVE, MANDALAY, MITCHEL'S PLAIN, 7785. (4) NEW APPLICATION. (5) 1 X 15 PASSENGERS. (6) THE CONVEYANCE OF OTHER. (7) AUTHORITY: CHARTER SERVICE FROM HOLDER'S PLACE OF BUSINESS SITUATED AT 90 DICKENS DRIVE, MANDALAY TO POINTS WITHIN THE REPUBLIC OF SOUTH AFRICA AND RETURN ALONG THE SAME ROUTE. SCHOLAR SERVICE THE CONVEYANCE OF LEARNERS OF ROSMEAD CENTRAL PRIMARY SCHOOL AND LWANDLE P.P SCHOOL FROM THEIR RESIDENCES TO THEIR RESPECTIVE SCHOOLS AND RETURN ALONG THE SAME ROUTE. TIME TABLE

MORNINGS: 05H30-08H30 AFTERNOONS: 12H30-17H00 OP.8434211. (2) OPEDUN NTOMBOMBUSO N ID NO 6510170830089. (3) DISTRICT: WYNBERG. POSTAL ADDRESS: P O BOX 420, PLUMSTEAD, PLUMSTEAD, 7800. (4) NEW APPLICATION. (5) 1 X 7 PASSENGERS. (6) THE CONVEYANCE OF OTHER. (7) AUTHORITY: CHARTER SERVICE FROM HOLDER'S PLACE OF BUSINESS SITUATED AT PO BOX420, PLUMSTEAD TO POINTS WITHIN THE WESTERN CAPE AND RETURN ALONG THE SAME ROUTE. OP.8434212. (2) OPEDUN NTOMBOMBUSO N ID NO 6510170830089. (3) DISTRICT: WYNBERG. POSTAL ADDRESS: P O BOX 420, PLUMSTEAD, PLUMSTEAD, 7800. (4) NEW APPLICATION. (5) 1 X 7 PASSENGERS. (6) THE CONVEYANCE OF OTHER. (7) AUTHORITY: CHARTER SERVICE FROM HOLDER'S PLACE OF BUSINESS SITUATED AT PO BOX420, PLUMSTEAD TO POINTS WITHIN THE REPUBLIC OF SOUTH AFRICA AND RETURN ALONG THE SAME ROUTE. SCHOLAR SERVICE THE CONVEYANCE OF LEARNERS FROM THEIR PLACE OF RESIDENCES SITUATED IN MANENBERG, GUGULETHU, NYANGA, MITCHELS PLAIN TO THEIR RESPECTIVE SCHOOLS NAMELY: THORNTON PRIMARY SCHOOL AND RETURN ALONG THE SAME ROUTE. TIME TABLE MORNING: 06H30 - 07H30 AFTERNOON: 13H00 - 16H00 OP.8434214. (2) MAJIJA NTUTUZELO N ID NO 7405215606082. (3) DISTRICT: WYNBERG. POSTAL ADDRESS: 14 BHIKWE CRESCENT, ILITHA PARK, KHAYELITSHA, 7750. (4) NEW APPLICATION. (5) 1 X 7 PASSENGERS. (6) THE CONVEYANCE OF OTHER. (7) AUTHORITY: CHARTER SERVICE FROM HOLDER'S PLACE OF BUSINESS SITUATED AT 14 BIKHWE CRESCENT, ILITHA PARK, KHAYELITSHA TO POINTS WITHIN THE REPUBLIC OF SOUTH AFRICA AND RETURN ALONG THE SAME ROUTE. SCHOLAR SERVICE THE CONVEYANCE OF LEARNERS FROM THEIR PLACE OF RESIDENCES SITUATED IN ATHLONE, KHYELITSHA, NYANGA, MITCHELL'S PLAIN AND DELFT TO THEIR RESPECTIVE SCHOOLS NAMELY MANDALAY PRIMARY SCHOOL AND MASIJID-US-SALAAM EDUCARE CENTRE AND RETURN ALONG THE SAME ROUTE. TIME TABLE MORNINGS: 06H00-09H00 AFTERNOONS: 13H00-16H00 STAFF SERVICE THE CONVEYANCE OF EMPLOYEES/STAFF FROM THEIR PLACES OF RESIDENCE SITUATED IN GUGULETHU AND DELFT TO THEIR PLACES OF EMPLOYMENT AT MASJID-US-SALAAM AND RETURN ALONG THE SAME ROUTE. TIME TABLE 06H00-09H00 MORNINGS: AFTERNOONS: 13H00-16H00 OP.8434222. (2) JAMES EDWARD JOHN EJ ID NO 6702125166087. (3) DISTRICT: WYNBERG. POSTAL ADDRESS: 37 LISBOA STREET, RUYTERWACHT, 7460. (4) ADDITIONAL AUTHORITY, PERMIT NO. 501505/10 FROM JAMES EDWARD JOHN EJ (15 X PASSENGERS, DISTRICT: WYNBERG). (5) 1 X 15 PASSENGERS. (6) THE CONVEYANCE OF TAXI PASSENGERS. (7) AUTHORITY: Permit No. 501505/10 ADDITIONAL AUTHORITY CHARTER SERVICES

FROM HOLDER'S PLACE OF BUSINESS SITUATED AT 37 LISBOA STREET, RUYTERWACHT, GOODWOOD TO POINTS WITHIN THE REPUBLIC OF SOUTH AFRICA AND RETURN ALONG THE SAME ROUTE. OP.8434223. (2) JAMES EDWARD JOHN EJ ID NO 6702125166087. (3) DISTRICT: WYNBERG. POSTAL ADDRESS: 37 LISBOA STREET, RUYTERWACHT, 7460. (4) ADDITIONAL AUTHORITY, PERMIT NO. 501397/10 FROM JAMES EDWARD JOHN EJ (15 X PASSENGERS, DISTRICT: WYNBERG). (5) 1 X 15 PASSENGERS. (6) THE CONVEYANCE OF TAXI PASSENGERS. (7) AUTHORITY: Permit No. 501397/10 ADDITIONAL AUTHORITY CHARTER SERVICES FROM HOLDER'S PLACE OF BUSINESS SITUATED AT 37 LISBOA STREET, RUYTERWACHT, GOODWOOD TO POINTS WITHIN THE REPUBLIC OF SOUTH AFRICA AND RETURN ALONG THE SAME ROUTE OP.8434224. (2) SEBUSHUMBA FRANKA F ID NO 6806126910268. (3) DISTRICT: CAPE TOWN. POSTAL ADDRESS: 12 BONCROFT STREET, RUGBY, 7405. (4) NEW APPLICATION. (5) 1 X 6 PASSENGERS. (6) THE CONVEYANCE OF OTHER. (7) AUTHORITY: METERED TAXI SERVICES FROM THE HOLDER'S PLACE OF BUSINESS SITUATED AT 12 BONCROFT STREET RUGBY. BROKLYN, CAPE TOWN TO PLACES WITHIN A RADIUS OF 35 KILOMETRES AND RETURN ALONG THE SAME ROUTE. TARIFFS START (FLAG FALL): R15.00 RATE - PER KILOMETRE: R13.00 WAITING RATE - PER HOUR: R60.00 OP.8434230. (2) MVELELI LUSANDA M ID NO 8407185416087. (3) DISTRICT: WYNBERG. POSTAL ADDRESS: 19 DABUA STREET, LUYOLOVILLE, GUGULETHU, 7750 C/O ANDILE SIBUKU B355 BENAYO STREET, KHAYELITSHA, 7784. (4) NEW APPLICATION. (5) 1 X 16 PASSENGERS. (6) THE CONVEYANCE OF ORGANISED PARTIES. (7) AUTHORITY: CHARTER SERVICE FROM THEIR PLACE OF BUSINESS SITUATED AT NUMBER 19 DUBA STREET, LUYOLOVILLE, GUGULETHU TO POINTS WITHIN THE REPUBLIC OF SOUTH AFRICA AND RETURN. OP.8434251. (2) OCTALINK FLEET(PTY)LTD ID NO 201931768507. (3) DISTRICT: CAPE TOWN. POSTAL ADDRESS: 4 LUTGENS ROAD, RONDEBOSCH, RONDEBOSCH, 7700. (4) NEW APPLICATION. (5) 1 X 4 PASSENGERS. (6) THE CONVEYANCE OF OTHER. (7) AUTHORITY: METERED TAXI SERVICE FROM THE HOLDER'S PLACE OF BUSINESS SITUATED AT 30 COLE STREET, OBSERVATORY TO PLACES WITHIN A RADIUS OF 35 KILOMETRES AND RETURN ALONG THE SAME ROUTE. TARIFFS START (FLAG FALL): R15.00 R13.00 RATE - PER KILOMETRE: WAITING RATE - PER HOUR: R60.00 OP.8434252. (2) OCTALINK FLEET(PTY)LTD ID NO 201931768507. (3) DISTRICT: CAPE TOWN. POSTAL ADDRESS: 4 LUTGENS ROAD, RONDEBOSCH, RONDEBOSCH, 7700. (4) NEW APPLICATION. (5) 1 X 4 PASSENGERS. (6) THE CONVEYANCE OF OTHER. (7) AUTHORITY: METERED TAXI SERVICE FROM THE HOLDER'S PLACE OF BUSINESS SITUATED AT 30 COLE STREET. OBSERVATORY TO PLACES WITHIN A RADIUS OF 35 KILOMETRES AND RETURN ALONG THE SAME ROUTE. TARIFFS START (FLAG FALL): R15.00 RATE - PER KILOMETRE: R13.00

No. 42654 89

WAITING RATE - PER HOUR: R60.00 OP.8434253. (2) OCTALINK FLEET(PTY)LTD ID NO 201931768507. (3) DISTRICT: CAPE TOWN. POSTAL ADDRESS: 4 LUTGENS ROAD, RONDEBOSCH, RONDEBOSCH, 7700. (4) NEW APPLICATION. (5) 1 X 4 PASSENGERS. (6) THE CONVEYANCE OF OTHER. (7) AUTHORITY: METERED TAXI SERVICE FROM THE HOLDER'S PLACE OF BUSINESS SITUATED AT 30 COLE STREET, OBSERVATORY TO PLACES WITHIN A RADIUS OF 35 KILOMETRES AND RETURN ALONG THE SAME ROUTE. TARIFFS START (FLAG FALL): R2 RATE - PER KILOMETRE: R10 WAITING RATE - PER HOUR: R48 OP.8434254. (2) NDUNGANE VATISWA V ID NO 7902230620080. (3) DISTRICT: BELLVILLE. POSTAL ADDRESS: 13463 LABOHIM STREET, WALLACEDENE, KRAIFONTEIN, 7570 C/O XOLISWA LAMANI NO 53 GREAT DUTCH STR, NYANGA, 7755. (4) NEW APPLICATION. (5) 1 X 16 PASSENGERS. (6) THE CONVEYANCE OF OTHER. (7) AUTHORITY: CHARTER SERVICE FROM HOLDER'S PLACE OF BUSINESS SITUATED AT JAFTER STREET. KRAAIFONTEIN TO POINTS WITHIN THE REPUBLIC OF SOUTH AFRICA AND RETURN ALONG THE SAME ROUTE. SCHOLAR SERVICE THE CONVEYANCE OF LEARNERS FROM THEIR PLACE OF RESIDENCES SITUATED IN KRAAIFONTEIN TO THEIR RESPECTIVE SCHOOLS NAMELY WALLACEDENE PRIMARY SCHOOL PARKDENE PRIMARY SCHOOL AND EIKENDAL PRIMARY SCHOOL AND RETURN ALONG THE SAME ROUTE. TIME TABLE MORNINGS: 05H30-08H00 AFTERNOONS: 13H30-17H30 OP.8434255. (2) OCTALINK FLEET(PTY)LTD ID NO 201931768507. (3) DISTRICT: CAPE TOWN. POSTAL ADDRESS: 4 LUTGENS ROAD, RONDEBOSCH, RONDEBOSCH, 7700. (4) NEW APPLICATION. (5) 1 X 4 PASSENGERS. (6) THE CONVEYANCE OF OTHER. (7) AUTHORITY: METERED TAXI SERVICE FROM THE HOLDER'S PLACE OF BUSINESS SITUATED AT 30 COLE STREET, OBSERVATORY TO PLACES WITHIN A RADIUS OF 35 KILOMETRES AND RETURN ALONG THE SAME ROUTE. TARIFFS START (FLAG FALL): R2 RATE - PER KILOMETRE: R10 WAITING RATE - PER HOUR: R48 OP.8434256. (2) HERMANUS RENE CANDICE RC RC ID NO 9102200220080. (3) DISTRICT: KUILSRIVIER. POSTAL ADDRESS: 38 KWAZAKELE CRESCENT, WESBANK, KUILSRIVER, 7580 C/O XOLISWA LAMANI NO 53 GREAT DUTCH STR, NYANGA, 7755. (4) ADDITIONAL AUTHORITY, PERMIT NO. 1914951/0 FROM HERMANUS RENE CANDICE RC RC (13 X PASSENGERS, DISTRICT: KUILSRIVIER). (5) 1 X 13 PASSENGERS. (6) THE CONVEYANCE OF OTHER. (7) AUTHORITY: Permit No. 1914951/0 ADDITIONAL AUTHORITY SCHOLAR SERVICES THE CONVEYANCE OF LEARNERS FROM THEIR PLACE OF RESIDENCES SITUATED IN WESBANK AND PAARL TO THEIR RESPECTIVE SCHOOLS NAMELY JAN-KRIEL SECONDARY SCHOOL, DE KUILEN PRIMARY SCHOOL, HIGBURY TECHNICAL SECONDARY SCHOOL, SONEIKE SECONDARY SCHOOL, SILVERSANDS SECONDARY SCHOOL AND FOREST HEIGHTS SECONDARY SCHOOL AND RETURN ALONG THE SAME ROUTE. TIME TABLE

MORNING: 06H00 - 08H00

AFTERNOON: 13H00 - 16H00 OP.8434257. (2) OCTALINK FLEET(PTY)LTD ID NO 201931768507. (3) DISTRICT: CAPE TOWN. POSTAL ADDRESS: 4 LUTGENS ROAD, RONDEBOSCH, RONDEBOSCH, 7700. (4) NEW APPLICATION. (5) 1 X 4 PASSENGERS. (6) THE CONVEYANCE OF OTHER. (7) AUTHORITY: METERED TAXI SERVICE FROM THE HOLDER'S PLACE OF BUSINESS SITUATED AT 30 COLE STREET, OBSERVATORY TO PLACES WITHIN A RADIUS OF 35 KILOMETRES AND RETURN ALONG THE SAME ROUTE. TARIFFS START (FLAG FALL): R2 RATE - PER KILOMETRE: R10 WAITING RATE - PER HOUR: R48 OP.8434258. (2) OCTALINK FLEET(PTY)LTD ID NO 201931768507. (3) DISTRICT: CAPE TOWN. POSTAL ADDRESS: 4 LUTGENS ROAD, RONDEBOSCH, RONDEBOSCH, 7700. (4) NEW APPLICATION. (5) 1 X 4 PASSENGERS. (6) THE CONVEYANCE OF OTHER. (7) AUTHORITY: METERED TAXI SERVICE FROM THE HOLDER'S PLACE OF BUSINESS SITUATED AT 30 COLE STREET, OBSERVATORY TO PLACES WITHIN A RADIUS OF 35 KILOMETRES AND RETURN ALONG THE SAME ROUTE. TARIFFS START (FLAG FALL): **R**2 RATE - PER KILOMETRE: R10 WAITING RATE - PER HOUR: R48 OP.8434259. (2) OCTALINK FLEET(PTY)LTD ID NO 201931768507. (3) DISTRICT: CAPE TOWN. POSTAL ADDRESS: 4 LUTGENS ROAD, RONDEBOSCH, RONDEBOSCH, 7700. (4) NEW APPLICATION. (5) 1 X 4 PASSENGERS. (6) THE CONVEYANCE OF OTHER. (7) AUTHORITY: METERED TAXI SERVICE FROM THE HOLDER'S PLACE OF BUSINESS SITUATED AT 30 COLE STREET, OBSERVATORY TO PLACES WITHIN A RADIUS OF 35 KILOMETRES AND RETURN ALONG THE SAME ROUTE. TARIFFS START (FLAG FALL): R2 RATE - PER KILOMETRE: R10 WAITING RATE - PER HOUR: R48 OP.8434260. (2) OCTALINK FLEET(PTY)LTD ID NO 201931768507. (3) DISTRICT: CAPE TOWN. POSTAL ADDRESS: 4 LUTGENS ROAD, RONDEBOSCH, RONDEBOSCH, 7700. (4) NEW APPLICATION. (5) 1 X 4 PASSENGERS. (6) THE CONVEYANCE OF OTHER. (7) AUTHORITY: METERED TAXI SERVICE FROM THE HOLDER'S PLACE OF BUSINESS SITUATED AT 30 COLE STREET, OBSERVATORY TO PLACES WITHIN A RADIUS OF 35 KILOMETRES AND RETURN ALONG THE SAME ROUTE. TARIFFS _____ START (FLAG FALL): R2 RATE - PER KILOMETRE: R10 WAITING RATE - PER HOUR: R48 OP.8434261. (2) OCTALINK FLEET(PTY)LTD ID NO 201931768507. (3) DISTRICT: CAPE TOWN. POSTAL ADDRESS: 4 LUTGENS ROAD, RONDEBOSCH, RONDEBOSCH, 7700. (4) NEW APPLICATION. (5) 1 X 4 PASSENGERS. (6) THE CONVEYANCE OF OTHER. (7) AUTHORITY: METERED TAXI SERVICE FROM THE HOLDER'S PLACE OF BUSINESS SITUATED AT 30 COLE STREET, OBSERVATORY TO PLACES WITHIN A RADIUS OF 35 KILOMETRES AND RETURN ALONG THE SAME ROUTE. TARIFFS START (FLAG FALL): R2 RATE - PER KILOMETRE: R10 WAITING RATE - PER HOUR: R48

OP.8434262. (2) OCTALINK FLEET(PTY)LTD ID NO 201931768507. (3) DISTRICT: CAPE TOWN. POSTAL ADDRESS: 4 LUTGENS ROAD, RONDEBOSCH, RONDEBOSCH, 7700. (4) NEW APPLICATION. (5) 1 X 4 PASSENGERS. (6) THE CONVEYANCE OF OTHER. (7) AUTHORITY: METERED TAXI SERVICE FROM THE HOLDER'S PLACE OF BUSINESS SITUATED AT 30 COLE STREET, OBSERVATORY TO PLACES WITHIN A RADIUS OF 35 KILOMETRES AND RETURN ALONG THE SAME ROUTE. TARIFFS START (FLAG FALL): R2 RATE - PER KILOMETRE: R10 WAITING RATE - PER HOUR: R48 OP.8434265. (2) DEVILS PEAK TAXI SERVICES(PTY)LTD ID NO 201934218707. (3) DISTRICT: CAPE TOWN. POSTAL ADDRESS: 4 LUTGENS ROAD, RONDEBOSCH, RONDEBOSCH, 7700. (4) NEW APPLICATION. (5) 1 X 4 PASSENGERS. (6) THE CONVEYANCE OF OTHER. (7) AUTHORITY: METERED TAXI SERVICE FROM THE HOLDER'S PLACE OF BUSINESS SITUATED AT 30 COLE STREET, OBSERVATORY TO PLACES WITHIN A RADIUS OF 35 KILOMETRES AND RETURN ALONG THE SAME ROUTE. TARIFFS START (FLAG FALL): R2 RATE - PER KILOMETRE: R10 WAITING RATE - PER HOUR: R48 OP.8434266. (2) DEVILS PEAK TAXI SERVICES(PTY)LTD ID NO 201934218707. (3) DISTRICT: CAPE TOWN. POSTAL ADDRESS: 4 LUTGENS ROAD, RONDEBOSCH, RONDEBOSCH, 7700. (4) NEW APPLICATION. (5) 1 X 4 PASSENGERS. (6) THE CONVEYANCE OF OTHER. (7) AUTHORITY: METERED TAXI SERVICE FROM THE HOLDER'S PLACE OF BUSINESS SITUATED AT 30 COLE STREET, OBSERVATORY TO PLACES WITHIN A RADIUS OF 35 KILOMETRES AND RETURN ALONG THE SAME ROUTE. TARIFFS START (FLAG FALL): R2 R10 RATE - PER KILOMETRE: WAITING RATE - PER HOUR: R48 OP.8434267. (2) DEVILS PEAK TAXI SERVICES(PTY)LTD ID NO 201934218707. (3) DISTRICT: CAPE TOWN. POSTAL ADDRESS: 4 LUTGENS ROAD, RONDEBOSCH, RONDEBOSCH, 7700. (4) NEW APPLICATION. (5) 1 X 4 PASSENGERS. (6) THE CONVEYANCE OF OTHER. (7) AUTHORITY:

METERED TAXI SERVICE

FROM THE HOLDER'S PLACE OF BUSINESS SITUATED AT 30 COLE STREET, OBSERVATORY TO PLACES WITHIN A RADIUS OF 35 KILOMETRES AND RETURN ALONG THE SAME ROUTE. TARIFFS

START (FLAG FALL): R2 RATE - PER KILOMETRE: R10 WAITING RATE - PER HOUR: R48 OP.8434268. (2) DEVILS PEAK TAXI SERVICES(PTY)LTD ID NO 201934218707. (3) DISTRICT: CAPE TOWN. POSTAL ADDRESS: 4 LUTGENS ROAD, RONDEBOSCH, RONDEBOSCH, 7700. (4) NEW APPLICATION. (5) 1 X 4 PASSENGERS. (6) THE CONVEYANCE OF OTHER. (7) AUTHORITY: METERED TAXI SERVICE

FROM THE HOLDER'S PLACE OF BUSINESS SITUATED AT 30 COLE STREET, OBSERVATORY TO PLACES WITHIN A RADIUS OF 35 KILOMETRES AND RETURN ALONG THE SAME ROUTE. TARIFFS

START (FLAG FALL):R2RATE - PER KILOMETRE:R10WAITING RATE - PER HOUR:R48

OP.8434270. (2) DEVILS PEAK TAXI SERVICES(PTY)LTD ID NO 201934218707. (3) DISTRICT: CAPE TOWN. POSTAL ADDRESS: 4 LUTGENS ROAD, RONDEBOSCH, RONDEBOSCH, 7700. (4) NEW APPLICATION. (5) 1 X 4 PASSENGERS. (6) THE CONVEYANCE OF OTHER. (7) AUTHORITY: METERED TAXI SERVICE FROM THE HOLDER'S PLACE OF BUSINESS SITUATED AT 30 COLE STREET, OBSERVATORY TO PLACES WITHIN A RADIUS OF 35 KILOMETRES AND RETURN ALONG THE SAME ROUTE. TARIFFS START (FLAG FALL): R2 RATE - PER KILOMETRE: R10 WAITING RATE - PER HOUR: R48 OP.8434271. (2) DEVILS PEAK TAXI SERVICES(PTY)LTD ID NO 201934218707. (3) DISTRICT: CAPE TOWN. POSTAL ADDRESS: 4 LUTGENS ROAD, RONDEBOSCH, RONDEBOSCH, 7700. (4) NEW APPLICATION. (5) 1 X 4 PASSENGERS. (6) THE CONVEYANCE OF OTHER. (7) AUTHORITY: METERED TAXI SERVICE FROM THE HOLDER'S PLACE OF BUSINESS SITUATED AT 30 COLE STREET, OBSERVATORY TO PLACES WITHIN A RADIUS OF 35 KILOMETRES AND RETURN ALONG THE SAME ROUTE. TARIFFS START (FLAG FALL): R2 RATE - PER KILOMETRE: R10 WAITING RATE - PER HOUR: R48 OP.8434273. (2) DEVILS PEAK TAXI SERVICES(PTY)LTD ID NO 201934218707. (3) DISTRICT: CAPE TOWN. POSTAL ADDRESS: 4 LUTGENS ROAD, RONDEBOSCH, RONDEBOSCH, 7700. (4) NEW APPLICATION. (5) 1 X 4 PASSENGERS. (6) THE CONVEYANCE OF OTHER. (7) AUTHORITY: METERED TAXI SERVICE FROM THE HOLDER'S PLACE OF BUSINESS SITUATED AT 30 COLE STREET, OBSERVATORY TO PLACES WITHIN A RADIUS OF 35 KILOMETRES AND RETURN ALONG THE SAME ROUTE. TARIFFS START (FLAG FALL): R2 R10 RATE - PER KILOMETRE: WAITING RATE - PER HOUR: R48 OP.8434274. (2) DEVILS PEAK TAXI SERVICES(PTY)LTD ID NO 201934218707. (3) DISTRICT: CAPE TOWN. POSTAL ADDRESS: 4 LUTGENS ROAD, RONDEBOSCH, RONDEBOSCH, 7700. (4) NEW APPLICATION. (5) 1 X 4 PASSENGERS. (6) THE CONVEYANCE OF OTHER. (7) AUTHORITY: METERED TAXI SERVICE FROM THE HOLDER'S PLACE OF BUSINESS SITUATED AT 30 COLE STREET, OBSERVATORY TO PLACES WITHIN A RADIUS OF 35 KILOMETRES AND RETURN ALONG THE SAME ROUTE. TARIFFS START (FLAG FALL): R2 RATE - PER KILOMETRE: R10 WAITING RATE - PER HOUR: R48 OP.8434275. (2) DEVILS PEAK TAXI SERVICES(PTY)LTD ID NO 201934218707. (3) DISTRICT: CAPE TOWN. POSTAL ADDRESS: 4 LUTGENS ROAD, RONDEBOSCH, RONDEBOSCH, 7700. (4) NEW APPLICATION. (5) 1 X 4 PASSENGERS. (6) THE CONVEYANCE OF OTHER. (7) AUTHORITY: METERED TAXI SERVICE FROM THE HOLDER'S PLACE OF BUSINESS SITUATED AT 30 COLE STREET, OBSERVATORY TO PLACES WITHIN A RADIUS OF 35 KILOMETRES AND RETURN ALONG THE SAME ROUTE. TARIFFS START (FLAG FALL): R2 RATE - PER KILOMETRE: R10 WAITING RATE - PER HOUR: R48

OP.8434276. (2) DEVILS PEAK TAXI SERVICES(PTY)LTD ID NO 201934218707. (3) DISTRICT: CAPE TOWN. POSTAL ADDRESS: 4 LUTGENS ROAD, RONDEBOSCH, RONDEBOSCH, 7700. (4) NEW APPLICATION. (5) 1 X 4 PASSENGERS. (6) THE CONVEYANCE OF OTHER. (7) AUTHORITY: METERED TAXI SERVICE

FROM THE HOLDER'S PLACE OF BUSINESS SITUATED AT 30 COLE STREET, OBSERVATORY TO PLACES WITHIN A RADIUS OF 35 KILOMETRES AND RETURN ALONG THE SAME ROUTE. TARIFFS

START (FLAG FALL): R2 RATE - PER KILOMETRE: R10 WAITING RATE - PER HOUR: R48 OP.8434293. (2) EUGENE LIONAL ALBERTS EL ID NO 5712285139080. (3) DISTRICT: STELLENBOSCH. POSTAL ADDRESS: 6 THE MEADOWS, WINDHOVEN STREET, KIRTENHOF, 7945. (4) NEW APPLICATION. (5) 1 X 4 PASSENGERS. (6) THE CONVEYANCE OF ORGANISED PARTIES. (7) AUTHORITY: CHARTER SERVICE

FROM THEIR PLACE OF BUSINESS SITUATED AT NUMBER 6 THE MEADOWS, WINDHOVER STREET, KIRSTENHOF TO POINTS WITHIN THE REPUBLIC OF SOUTH AFRICA AND RETURN.

OP.8434296. (2) DECEMBER TITIKO ANDRIES TA ID NO 4410075468089. (3) DISTRICT: WYNBERG. POSTAL ADDRESS: 30 LEKOMA WAY, SETTLERS PLACE, LANGA, 7455. (4) ADDITIONAL AUTHORITY, PERMIT NO. 1832624/2 FROM DECEMBER TITIKO ANDRIES TA (15 X PASSENGERS, DISTRICT: WYNBERG). (5) 1 X 15 PASSENGERS. (6) THE CONVEYANCE OF TAXI PASSENGERS. (7) AUTHORITY:

Permit No. 1832624/2 ADDITIONAL AUTHORITY

MINIBUS TAXI SERVICE

E9 KHAYELITSHA - EAST LONDON

FROM TAXI RANK AT THE TREK GARAGE IN KHAYELITSHA, INTO LANSDOWNE ROAD, LEFT INTO MEW WAY, RIGHT ONTO N2, ALONG N2 TO KING WILLIAMS TOWN, ALONG N2 TO THE AMALINDA OFF-RAMP IN EAST LONDON, PROCEED ALONG THE OFF-RAMP TO THE STOP STREET, TURN RIGHT INTO VOORTREKKER ROAD AND PROCEED ALONG VOORTREKKER ROAD WHICH BECOMES AMALINDA MAIN ROAD TO THE FRERE HOSPITAL, TURN RIGHT INTO LENNOX ROAD AND PROCEED TO THE 4 WAY STOP AT THE ORIENTAL PLAZA, PROCEED ALONG MILNER ROAD TO THE STOP STREET, TURN RIGHT INTO ST. JOHN'S ROAD TO THE ROBOT, THEN TURN LEFT INTO NORTH WEST EXPRESS WAY, PROCEED ALONG NORTH WEST EXPRESS WAY WHICH BECOMES BUFFALO STREET, TURN INTO EAST LONDON TAXI CITY RANK AND RETURN. E8 KHAYELITSHA - EAST LONDON

FROM TAXI RANK AT THE TREK GARAGE IN KHAYELITSHA, INTO LANSDOWNE ROAD, LEFT INTO MEW WAY, RIGHT ONTO N2, ALONG N2 TO PORT ELIZABETH, INTO R72, ALONG R72 TO TAXI RANK IN EAST LONDON AND RETURN ALONG THE SAME ROUTE. M39 KHAYELITSHA - EAST LONDON

FROM KHAYELITSHA VIA SOMERSET WEST, SWELLENDAM, RIVERSDALE, GEORGE, KNYSNA, HUMANSDORP, PORT ELIZABETH, GRAHAMSTOWN, PEDDIE, KING WILLIAM'S TOWN TO EAST LONDON AND RETURN SUBJECT TO THE CONDITION THAT NO PERSONS MAY BE PICKED UP ON THE FORWARD JOURNEY AFTER LEAVING KHAYELITSHA AND ON THE RETURN JOURNEY NO PERSONS TO BE PICKED UP AFTER LEAVING EAST LONDON AND NOT SET DOWN BEFORE REACHING KHAYELITSHA. 064 KHAYELITSHA - EAST LONDON

FROM KHAYELITSHA, LEFT INTO MEW WAY, RIGHT ONTO N2, PAST SOMERSET WEST, GRABOUW, CALEDON, SWELLENDAM, RIVERSDALE, GEORGE, KNYSNA, HUMANSDORP, PORT ELIZABETH, GRAHAMSTOWN, FORT BEAUFORT, ALICE, KING WILLIAMS TOWN, MDANTSANE TO EAST LONDON AND RETURN THE SAME ROUTE. ROUTE NAME

M41 KHAYELITSHA - EAST LONDON

FROM KHAYELITSHA VIA PAARL, WORCESTER, TOUWSRIVER, LAINGSBURG, LEEU GAMKA, BEAUFORT WEST, ABERDEEN, PEARSTON, SOMERSET EAST, COOKHOUSE, ADELAIDE, FORT BEAUFORT TO MDALA AND FROM TANDALA TO EAST LONDON VIA KING WILLIAM'S TOWN AND RETURN SUBJECT TO THE CONDITION THAT NO PERSONS MAY BE PICKED UP ON THE FORWARD JOURNEY AFTER LEAVING KHAYELITSHA AND ON THE RETURN JOURNEY NO PERSONS MAY BE SET DOWN BEFORE REACHING KHAYELITSHA. 536 KHAYELITSHA - UMTATA

FROM THE TREK GARAGE IN LANSDOWNE ROAD KHAYELITSHA, LEFT INTO MEW WAY, LEFT ONTO N2, LEFT ONTO R300, ONTO N1, ALONG N1 UNTIL BEAUFORT WEST, RIGHT INTO R61, ALONG R61 UNTIL UMTATA, R61 BECOMES MAIN ROAD UMTATA TO TAXI RANK IN MAIN ROAD UMTATA AND RETURN ALONG THE SAME ROUTE. 537 KHAYELITSHA - EAST LONDON

FROM THE TREK GARAGE IN LANSDOWNE ROAD KHAYELITSHA, LEFT INTO MEW WAY, LEFT ONTO N2, LEFT ONTO R300, ONTO N1, ALONG N1 UNTIL BEAUFORT WEST, RIGHT INTO R61, ALONG R61 TOWARDS GRAAFF REINETTE, TURN RIGHT TO PORT ELIZABETH, THROUGH JANSENVILLE, SOMERSET EAST, ADELAIDE, FORT BEAUFORT, MADALA, ALICE, KING WILLIAMS TOWN TO EAST LONDON AND RETURN ALONG THE SAME ROUTE. F55 KHAYELITSHA - KING WILLIAM'S TOWN

FROM TAXI RANK AT THE TREK GARAGE IN KHAYELITSHA, INTO LANSDOWNE ROAD, LEFT INTO MEW WAY, RIGHT ONTO N2, ALONG N2 TO KING WILLIAMSTOWN AND RETURN ALONG THE SAME ROUTE.

L79 KHAYELITSHA - LADY FRERE

FROM TAXI RANK AT THE TREK GARAGE IN LANSDOWNE ROAD KHAYELITSHA, LEFT INTO MEW WAY, LEFT ONTO R300, ONTO N1 ALONG N1 TO BEAUFORT WEST INTO DONKIN STREET, RIGHT INTO VOORTREKKER STREET, INTO R61, ALONG R61 TO ABERDEEN, LEFT ONTO R57 TO GRAAF REINET, THEN ALONG THE R61 TO QUEENSTOWN, STRAIGHT TO LADY FRERE AND RETURN THE SAME ROUTE. L80 KHAYELITSHA - WILLOWVALE

FROM TAXI RANK AT THE TREK GARAGE IN LANSDOWNE ROAD KHAYELITSHA, LEFT INTO MEW WAY, LEFT ONTO R300, ONTO N1 ALONG N1 TO BEAUFORT WEST, INTO DONKIN STREET, RIGHT INTO VOORTREKKER STREET, INTO R61, ALONG R61 TO ABERDEEN, LEFT ONTO R57 TO GRAAFF REINET, THEN ALONG THE R61 TO QUEENSTOWN, COFIMVABA, TSOMO, NGQAMAKHWE, BUTTERWORTH, IDUTYWA STRAIGHT TO WILLOWVALE AND RETURN.

M51 KHAYELITSHA - MATATIELE

FROM TAXI RANK AT THE TREK GARAGE IN LANSDOWNE ROAD KHAYELITSHA, LEFT INTO MEW-WAY, LEFT ONTO R300, ONTO N1 ALONG N1 TO BEAUFORT WEST, INTO DONKIN STREET, RIGHT INTO VOORTREKKER STREET, INTO R61 TO ABERDEEN, LEFT ONTO R57 TO GRAAFF REINET, LEFT ONTO N10 TO MIDDELBURG, LEFT ONTO R58 TO STEYNSBURG, MOLTENO, DORDRECHT, ELLIOT, INDWE, MACLAER, MOUNT FLETCHER STRAIGHT TO MATATIELE AND RETURN THE SAME ROUTE. M44 KHAYELITSHA - MATATIELE

FROM THE TAXI RANK AT THE TREK GARAGE IN LANSDOWNE ROAD KHAYELITSHA, LEFT INTO MEW WAY, LEFT ONTO R300, ONTO N1 ALONG N1 TO BEAUFORT WEST, INTO DONKIN STREET, RIGHT INTO VOORTREKKER STREET, ONTO R61 TO ABERDEEN, LEFT ONTO R57 TO GRAAF REINETT, LEFT ONTO N10 TO MIDDELBURG, LEFT ONTO R58 TO STEYNSBURG, MOLTENO, DORDRECHT, ELLIOT, INDWE, MACLEAR, MOUNT FLETCHER STRAIGHT TO MATATIELE AND RETURN THE SAME ROUTE. E98 KHAYELITSHA - UMTATA

FROM THE TAXI RANK AT THE TREK GARAGE IN LANSDOWNE ROAD KHAYELITSHA, LEFT INTO MEW WAY, LEFT ONTO R300, ONTO N1, ALONG N1 TO BEAUFORT WEST, INTO DONKIN STREET, RIGHT INTO VOORTREKKER STREET, INTO R61, ALONG R61 TO ABERDEEN, LEFT ONTO R57 TO GRAAFF REINET, THEN ALONG THE R61 TO QUEENSTOWN, RIGHT INTO ROBERTSON ROAD, RIGHT INTO CALDERWOOD STREET TO TAXI RANK IN CALDERWOOD STREET QUEENSTOWN, INTO R61 TO TAXI RANK IN UMTATA AND RETURN ALONG THE SAME ROUTE. E99 KHAYELITSHA - MDANTSANE

FROM THE TREK GARAGE IN LANSDOWNE ROAD KHAYELITSHA, LEFT INTO MEW WAY, LEFT ONTO N2, LEFT ONTO R300, ONTO N1, ALONG N1 TO BEAUFORT WEST, RIGHT INTO R61, ALONG R61 TOWARDS GRAAFF REINETTE, TURN RIGHT TO PORT ELIZABETH, THROUGH JANSENVILLE, SOMERSET EAST, ADELAIDE, FORT BEAUFORT, MADALA, ALICE, KING WILLIAMS TOWN TO MDANTSANE AND RETURN ALONG THE SAME ROUTE SUBJECT TO THE CONDITION THAT ON THE FORWARD JOURNEY NO PASSENGERS ARE PICKED -UP AFTER LEAVING KHAYELITSHA AND ON THE RETURN JOURNEY NO PASSENGERS ARE DROPPED-OFF BEFORE REACHING KHAYELITSHA. 060 KHAYELITSHA - MDANTSANE

FROM KHAYELITSHA LEFT INTO MEW WAY, LEFT ONTO R300, RIGHT ONTO N1 ALONG N1 TO BEAUFORT WEST RIGHT ONTO R61 TO ABERDEEN, RIGHT ONTO R63 TO KEISKAMMAHOEK, PROCEED ALONG R352 TO TANDALA, LEFT ONTO N2 TO KING WILLIAMS TOWN, RIGHT INTO WELLINGTON STREET TO TAXI RANK IN KING WILLIAMS TOWN, MDANTSANE AND RETURN THE SAME ROUTE. 061 KHAYELITSHA - MDANTSANE

FROM KHAYELITSHA LEFT INTO MEW WAY, RIGHT ONTO N2, PAST SOMERSET WEST, GRABOUW, CALEDON, SWELLENDAM, RIVERSDALE, GEORGE, KNYSNA, HUMANSDORP, PORT ELIZABETH, GRAHAMSTOWN TO FISH RIVER NEAR PEDDIE AND RAY TO KING WILLIAMS TOWN MDANTSANE AND RETURN THE SAME ROUTE. 062 KHAYELITSHA - UMTATA

FROM KHAYELITSHA, LEFT ONTO R300, ONTO N1 ALONG N1 TO BEAUFORT WEST, RIGHT ONTO R61 TOWARDS GRAAF REINET, PEARSTON, THROUGH JANSENVILLE, SOMERSET EAST, ADELAIDE, FORT BEAUFORT, MADALA, ALICE, KING WILLIAMS TOWN, BISHO, KOMGA, BUTTERWORTH, IDUTYWA, UMTATA AND RETURN THE SAME ROUTE. 063 KHAYELITSHA - QUEENSTOWN

FROM KHAYELITSHA, LEFT ONTO R300 ONTO N1, ALONG N1 TO BEAUFORT WEST, RIGHT INTO R61 TOWARDS GRAAF REINET, PEARSTON THROUGH JANSENVILLE, SOMERSET EAST, ADELAIDE, FORT BEAUFORT, TURN LEFT SEYMOUR, SADA, WHITTLESEA, CATHCART, QUEENSTOWN AND RETURN THE SAME ROUTE. C38 KHAYELITSHA - QUEENSTOWN

FROM THE TAXI RANK AT THE TREK GARAGE IN LANSDOWNE ROAD KHAYELITSHA, LEFT INTO MEW WAY, LEFT ONTO R300, ONTO N1, ALONG N1 TO BEAUFORT WEST, INTO DONKIN STREET, RIGHT INTO VOORTREKKER STREET, INTO R61, ALONG R61 TO ABERDEEN, LEFT ONTO R57 TO GRAAFF REINET, THEN ALONG THE R61 TO QUEENSTOWN, RIGHT INTO ROBERTSON ROAD, RIGHT INTO CALDERWOOD STREET TO TAXI RANK IN CALDERWOOD STREET QUEENSTOWN AND RETURN ALONG THE SAME ROUTE. F44 KHAYELITSHA - IDUTYWA

FROM TAXI RANK AT TREK GARAGE IN LANSDOWNE ROAD KHAYELITSHA, LEFT INTO MEW WAY, LEFT ONTO N2, ALONG N2 TO R300, ONTO R300 TO N1, ONTO N1 TO WORCESTER, RIGHT ONTO R60 THROUGH ROBERTSON AND ASHTON, RIGHT TO SWELLENDAM, LEFT ONTO N2, ALONG N2 TO COLCHESTER, RIGHT INTO R72 TO EAST LONDON, LEFT ONTO N2 TO IDUTYWA AND RETURN ALONG THE SAME ROUTE. L80 KHAYELITSHA - WILLOWVALE

FROM TAXI RANK AT THE TREK GARAGE IN LANSDOWNE ROAD KHAYELITSHA, LEFT INTO MEW WAY, LEFT ONTO R300, ONTO N1 ALONG N1 TO BEAUFORT WEST, INTO DONKIN STREET, RIGHT INTO VOORTREKKER STREET, INTO R61, ALONG R61 TO ABERDEEN, LEFT ONTO R57 TO GRAAFF REINET, THEN ALONG THE R61 TO QUEENSTOWN, COFIMVABA, TSOMO, NGQAMAKHWE, BUTTERWORTH, IDUTYWA STRAIGHT TO WILLOWVALE AND RETURN.

E79 KHAYELITSHA - MDANTSANE

FROM TAXI RANK AT THE TREK GARAGE IN KHAYELITSHA, INTO LANSDOWNE ROAD, LEFT INTO MEW WAY, RIGHT ONTO N2, ALONG N2 TO PORT ELIZABETH, INTO R72, ALONG R72 TO TAXI RANK IN MDANTSANE AND RETURN ALONG THE SAME ROUTE SUBJECT TO THE CONDITION THAT ON THE FORWARD JOURNEY NO PASSENGERS ARE PICKED -UP AFTER LEAVING KHAYELITSHA AND ON THE RETURN JOURNEY NO PASSENGERS ARE DROPPED-OFF BEFORE REACHING KHAYELITSHA. F61 KHAYELITSHA - TELLE BRIDGE

FROM TAXI RANK AT TREK GARAGE IN LANSDOWNE ROAD KHAYELITSHA, LEFT INTO MEW WAY, LEFT ONTO N2, ALONG N2 TO R300, ONTO R300 TO N1, ONTO N1 TO COLESBERG, RIGHT ONTO R58 TO LADY GREY, RIGHT ONTO R393 TO STERKSPRUIT ONTO PALMIET AT TELLE BRIDGE AND RETURN ALONG THE SAME ROUTE. E20 KHAYELITSHA - TSOLO

FROM TAXI RANK AT THE TREK GARAGE KHAYELITSHA, INTO LANSDOWNE ROAD, LEFT INTO MEW WAY, LEFT ONTO N2, ALONG N2, LEFT ONTO R300 TOWARDS N1, ONTO N1, ALONG N1 TO RICHMOND, RIGHT ONTO R398, ALONG R398 TO MIDDELBURG, ONTO R56, ALONG R56 TO INDWE, RIGHT ONTO R396, ALONG R396 TO TAXI RANK AT TSOLO AND RETURN ALONG THE SAME ROUTE. S52 KHAYELITSHA - EAST LONDON

FROM KHAYELITSHA, LEFT INTO LANSDOWNE ROAD, LEFT INTO MEW WAY, LEFT ONTO N2 OFF-RAMP TO THE R300, ONTO THE N1 PROCERED ALONG THE N1 TO BEAYFORT WEST, RIGHT INTO R61 TOWARDS GRAAF REINET, PEARSTON THROUGH JANSENVILLE, SOMERSET EAST, ADELAIDE, ALICE, FORT BEAUFORT, MADALA, KING WILLIAMS TOWN, BISHO, MDANTSANE, EAST LONDON AND RETURN ALONG THE SAME ROUTE. S37 KHAYELITSHA - EAST LONDON

FROM KHAYELITSHA, LEFT INTO LANSDOWNE ROAD, LEFT INTO MEW WAY, LEFT ONTO N2 OFF-RAMP TO THE R300, ONTO THE N1 PROCEED ALONG THE N1 TO BEAUFORT WEST, RIGHT INTO R61 TOWARDS GRAAF REINET, PEARSON THROUGH JANSENVILLE, SOMERSET EAST, ADELAIDE, ALICE, FORT BEAUFORT, MADALA, KING WILLIAMS TOWN, BISHO, MDANTSANE, EAST LONDON AND RETURN ALONG THE SAME ROUTE. S74 KHAYELITSHA - TELLE BRIDGE

FROM KHAYELITSHA, LEFT INTO LANSDOWNE ROAD, LEFT INTO MEW WAY, LEFT ONTO N2 OFF-RAMP TO THE R300, ONTO THE N1 PROCEED ALONG THE N1 TO BEAUFORT WEST, THREE SISTERS, RICHMOND, HANOVER, COLESBURG, VENTERSTAD, BURGERSDORP, ALIWAL NORTH, LADY GREY, RIGHT ONTO R393 TO STERKSPRUIT, PALMIET AT TELLE BRIDGE AND RETURN.

W25 KHAYELITSHA - UMTATA

FROM KHAYELITSHA SITE C LONG DISTANCE MINIBUS TAXI RANK, SITUATED OFF SOLOMON TSHUKU AVENUE, LEFT INTO SOLOMON TSHUKU, LEFT INTO JEPHTA K MASEMOLA ROAD, LEFT ONTO MEW WAY, LEFT ONTO N2 OFF-RAMP ONTO THE N2, PROCEED STRAIGHT ALONG THE N2, RIGHT ONTO R300 OFF-RAMP STRAIGHT ONTO THE R300, RIGHT ONTO N1 OFFRAMP, PROCEED STRAIGHT ONTO THE N1 TOWARDS BEAUFORT WEST, ABERDEEN, GRAAFF-REINET, CRADOCK, SADA, QUEENSTOWN, COFIMVABA, TSOMO, BUTTERWORTH, IDUTYWA, CENTANE, WILLOWVALE TO UMTATA AND RETURN ALONG THE SAME ROUTE.

W24 KHAYELITSHA - UMTATA

FROM KHAYELITSHA SITE C LONG DISTANCE MINIBUS TAXI RANK, SITUATED OFF SOLOMON TSHUKU AVENUE, LEFT INTO SOLOMON TSHUKU, LEFT INTO JEPHTA K MOSEMELA ROAD, LEFT ONTO MEW WAY, LEFT ONTO N2 OFF-RAMP ONTO THE N2, PROCEED STRAIGHT ALONG THE N2, RIGHT ONTO R300 OFF-RAMP STRAIGHT ONTO THE R300, RIGHT ONTO N1 OFFRAMP, PROCEED STRAIGHT ONTO THE N1 OFF-RAMP, PROCEED STRAIGHT ONTO THE N1 TOWARDS BEAUFORT WEST, ABERDEEN, GRAAFF-REINET, CRADOCK, SADA, QUEENSTOWN, COFIMVABA, ENGCOBO TO UMTATA AND RETURN ALONG THE SAME ROUTE.

R30 KHAYELITSHA - UMTATA

FROM KHAYELITHSA LEFT INTO LANSDOWNE ROAD LEFT INTO MEW WAY LEFT ONTO N2 OFF RAMP TO THE R300 ONTO N1 TO BEAUFORT WEST RIGHT ONTO R61 TOWARDS GRAAF REINET, PEARSTON THROUGH JANSENVILLE, SOMERSET EAST, ADELAIDE, ALICE, FORT BEAUFORT, MADALA, KING WILLIAMS TOWN, BISHO, MDANTSANE, EAST LONDON AND RETURN ALONG THE SAME ROUTE. R28 KHAYELITSHA - TSOLO

FROM KHAYELITSHA LEFT INTO LANSDOWNE ROAD LEFT INTO MEW WAY LEFT ONTO N2 OFF RAMP TO THE R300 ONTO N1 TO BEAUFORT WEST INTO DONKIN STREET RIGHT INTO VOORTREKKER ROAD INTO R61 TO ABERDEEN LEFT ONTO R57 TO GRAAF REINET LEFT ONTO N10 TO MIDDELBURG LEFT ONTO R58 TO STEYNBURG, MOLTENO, DORDRECHT, ELLIOT, MACLEAR, TSOLO AND RETURN ALONG THE SAME ROUTE. S75 KHAYELITSHA - UMTATA

FROM KHAYELITSHA, LEFT INTO LANSDOWNE ROAD, LEFT INTO MEW WAY, LEFT ONTO N2 OFF-RAMP TO THE R300, ONTO N1 TO BEAUFORT WEST INTO DONKIN STREET, RIGHT INTO VOORTREKKER ROAD INTO R61 ALONG R61 TO ABERDEEN, LEFT ONTO R57 TO GRAAFF REINET THEN ALONG THE R61 TO QUEENSTOWN, COFIMVABA, ENGCOBO STRAIGHT TO UMTATA AND RETURN.

S37 KHAYELITSHA - EAST LONDON

FROM KHAYELITSHA, LEFT INTO LANSDOWNE ROAD, LEFT INTO MEW WAY, LEFT ONTO N2 OFF-RAMP TO THE R300, ONTO THE N1 PROCEED ALONG THE N1 TO BEAUFORT WEST, RIGHT INTO R61 TOWARDS GRAAF REINET, PEARSON THROUGH JANSENVILLE, SOMERSET EAST, ADELAIDE, ALICE, FORT BEAUFORT, MADALA, KING WILLIAMS TOWN, BISHO, MDANTSANE, EAST LONDON AND RETURN ALONG THE SAME ROUTE. S39 KHAYELITSHA - UMTATA

FROM KHAYELITSHA, LEFT INTO LANSDOWNE ROAD, LEFT INTO MEW WAY, LEFT ONTO N2 OFFRAMP TO THE R300, ONTO N1 TO BEAUFORT WEST INTO DONKIN STREET, RIGHT INTO VOORTREKKER ROAD INTO R61 ALONG R61 TO ABERDEEN, LEFT ONTO R57 TO GRAAF REINET THEN ALONG THE R61 TO QUEENSTOWN, COFIMVABA, ENGCOBO STRAIGHT TO UMTATA AND RETURN.

OP.8434297. (2) DECEMBER TITIKO ANDRIES TA ID NO 4410075468089. (3) DISTRICT: WYNBERG. POSTAL ADDRESS: 30 LEKOMA WAY, SETTLERS PLACE, LANGA, 7455. (4) ADDITIONAL AUTHORITY, PERMIT NO. 1698311/7 FROM DECEMBER TITIKO ANDRIES TA (15 X PASSENGERS, DISTRICT: WYNBERG). (5) 1 X 15 PASSENGERS. (6) THE CONVEYANCE OF TAXI PASSENGERS. (7) AUTHORITY:

Permit No. 1698311/7

ADDITIONAL AUTHORITY

MINIBUS TAXI TYPE SERVICE

E9 KHAYELITSHA - EAST LONDON

FROM TAXI RANK AT THE TREK GARAGE IN KHAYELITSHA, INTO LANSDOWNE ROAD, LEFT INTO MEW WAY, RIGHT ONTO N2, ALONG N2 TO KING WILLIAMS TOWN, ALONG N2 TO THE AMALINDA OFF-RAMP IN EAST LONDON, PROCEED ALONG THE OFF-RAMP TO THE STOP STREET, TURN RIGHT INTO VOORTREKKER ROAD AND PROCEED ALONG VOORTREKKER ROAD WHICH BECOMES AMALINDA MAIN ROAD TO THE FRERE HOSPITAL, TURN RIGHT INTO LENNOX ROAD AND PROCEED TO THE 4 WAY STOP AT THE ORIENTAL PLAZA, PROCEEALONG MILNER ROAD TO THE STOP STREET, TURN RIGHT INTO ST. JOHN'S ROAD TO THE ROBOT, THEN TURN LEFT INTO NORTH WEST EXPRESS WAY, PROCEED ALONG NORTH WEST EXPRESS WAY WHICH BECOMES BUFFALO STREET, TURN INTO EAST LONDON TAXI CITY RANK AND RETURN. E8 KHAYELITSHA - EAST LONDON

EO KHATELIISHA - EAST LUNDUI

FROM TAXI RANK AT THE TREK GARAGE IN KHAYELITSHA, INTO LANSDOWNE ROAD, LEFT INTO MEW WAY, RIGHT ONTO N2, ALONG N2 TO PORT ELIZABETH, INTO R72, ALONG R72 TO TAXI RANK IN EAST LONDON AND RETURN ALONG THE SAME ROUTE. M39 KHAYELITSHA - EAST LONDON

FROM KHAYELITSHA VIA SOMERSET WEST, SWELLENDAM, RIVERSDALE, GEORGE, KNYSNA, HUMANSDORP, PORT ELIZABETH, GRAHAMSTOWN, PEDDIE, KING WILLIAM'S TOWN TO EAST LONDON AND RETURN SUBJECT TO THE CONDITION THAT NO PERSONS MAY BE PICKED UP ON THE FORWARD JOURNEY AFTER LEAVING KHAYELITSHA AND ON THE RETURN JOURNEY NO PERSONS TO BE PICKED UP AFTER LEAVING EAST LONDON AND NOT SET DOWN BEFORE REACHING KHAYELITSHA.

O64 KHAYELITSHA - EAST LONDON

FROM KHAYELITSHA, LEFT INTO MEW WAY, RIGHT ONTO N2, PAST SOMERSET WEST, GRABOUW, CALEDON, SWELLENDAM, RIVERSDALE, GEORGE, KNYSNA, HUMANSDORP, PORT ELIZABETH, GRAHAMSTOWN, FORT BEAUFORT, ALICE, KING WILLIAMS TOWN, MDANTSANE TO EAST LONDON AND RETURN THE SAME ROUTE. M41 KHAYELITSHA - EAST LONDON

FROM KHAYELITSHA VIA PAARL, WORCESTER, TOUWSRIVER, LAINGSBURG, LEEU GAMKA. BEAUFORT WEST, ABERDEEN, PEARSTON, SOMERSET EAST, COOKHOUSE, ADELAIDE, FORT BEAUFORT TO MDALA AND FROM TANDALA TO EAST LONDON VIA KING WILLIAM'S TOWN AND RETURN SUBJECT TO THE CONDITION THAT NO PERSONS MAY BE PICKED UP ON THE FORWARD JOURNEY AFTER LEAVING KHAYELITSHA AND ON THE RETURN JOURNEY NO PERSONS MAY BE SET DOWN BEFORE REACHING KHAYELITSHA. 536 KHAYELITSHA - UMTATA

FROM THE TREK GARAGE IN LANSDOWNE ROAD KHAYELITSHA, LEFT INTO MEW WAY, LEFT ONTO N2, LEFT ONTO R300, ONTO N1, ALONG N1 UNTIL BEAUFORT WEST, RIGHT INTO R61, ALONG R61 UNTIL UMTATA, R61 BECOMES MAIN ROAD UMTATA TO TAXI RANK IN MAIN ROAD UMTATA AND RETURN ALONG THE SAME ROUTE. 537 KHAYELITSHA - EAST LONDON

FROM THE TREK GARAGE IN LANSDOWNE ROAD KHAYELITSHA, LEFT INTO MEW WAY, LEFT ONTO N2, LEFT ONTO R300, ONTO N1, ALONG N1 UNTIL BEAUFORT WEST, RIGHT INTO R61, ALONG R61 TOWARDS GRAAFF REINETTE, TURN RIGHT TO PORT ELIZABETH, THROUGH JANSENVILLE, SOMERSET EAST, ADELAIDE, FORT BEAUFORT, MADALA, ALICE, KING WILLIAMS TOWN TO EAST LONDON AND RETURN ALONG THE SAME ROUTE. F55 KHAYELITSHA - KING WILLIAMS TOWN

FROM TAXI RANK AT THE TREK GARAGE IN KHAYELITSHA, INTO LANSDOWNE ROAD, LEFT INTO MEW WAY, RIGHT ONTO N2, ALONG N2 TO KING WILLIAMSTOWN AND RETURN ALONG THE SAME ROUTE.

L79 KHAYELITSHA - LADY FRERE

FROM TAXI RANK AT THE TREK GARAGE IN LANSDOWNE ROAD KHAYELITSHA, LEFT INTO MEW WAY, LEFT ONTO R300, ONTO N1 ALONG N1 TO BEAUFORT WEST INTO DONKIN STREET, RIGHT INTO VOORTREKKER STREET, INTO R61, ALONG R61 TO ABERDEEN, LEFT ONTO R57 TO GRAAF REINET, THEN ALONG THE R61 TO QUEENSTOWN, STRAIGHT TO LADY FRERE AND RETURN THE SAME ROUTE. L80 KHAYELITSHA - WILLOWVALE

FROM TAXI RANK AT THE TREK GARAGE IN LANSDOWNE ROAD KHAYELITSHA, LEFT INTO MEW WAY, LEFT ONTO R300, ONTO N1 ALONG N1 TO BEAUFORT WEST, INTO DONKIN STREET, RIGHT INTO VOORTREKKER STREET, INTO R61, ALONG R61 TO ABERDEEN, LEFT ONTO R57 TO GRAAFF REINET, THEN ALONG THE R61 TO QUEENSTOWN, COFIMVABA, TSOMO, NGQAMAKHWE, BUTTERWORTH, IDUTYWA STRAIGHT TO WILLOWVALE AND RETURN.

M51 KHAYELITSHA - MATATIELE

FROM TAXI RANK AT THE TREK GARAGE IN LANSDOWNE ROAD KHAYELITSHA. LEFT INTO MEW-WAY, LEFT ONTO R300, ONTO N1 ALONG N1 TO BEAUFORT WEST, INTO DONKIN STREET, RIGHT INTO VOORTREKKER STREET, INTO R61 TO ABERDEEN, LEFT ONTO R57 TO GRAAFF REINET, LEFT ONTO N10 TO MIDDELBURG, LEFT ONTO R58 TO STEYNSBURG, MOLTENO, DORDRECHT, ELLIOT, INDWE, MACLAER, MOUNT FLETCHER STRAIGHT TO MATATIELE AND RETURN THE SAME ROUTE. M44 KHAYELITSHA - MATATIELE

FROM THE TAXI RANK AT THE TREK GARAGE IN LANSDOWNE ROAD KHAYELITSHA, LEFT INTO MEW WAY, LEFT ONTO R300, ONTO N1 ALONG N1 TO BEAUFORT WEST, INTO DONKIN STREET, RIGHT INTO VOORTREKKER STREET, ONTO R61 TO ABERDEEN, LEFT ONTO R57 TO GRAAF REINETT, LEFT ONTO N10 TO MIDDELBURG, LEFT ONTO R58 TO STEYNSBURG, MOLTENO, DORDRECHT, ELLIOT, INDWE, MACLEAR, MOUNT FLETCHER STRAIGHT TO MATATIELE AND RETURN THE SAME ROUTE. E98 KHAYELITSHA - UMTATA

FROM THE TAXI RANK AT THE TREK GARAGE IN LANSDOWNE ROAD KHAYELITSHA, LEFT INTO MEW WAY, LEFT ONTO R300, ONTO N1, ALONG N1 TO BEAUFORT WEST, INTO DONKIN STREET, RIGHT INTO VOORTREKKER STREET, INTO R61, ALONG R61 TO ABERDEEN, LEFT ONTO R57 TO GRAAFF REINET, THEN ALONG THE R61 TO QUEENSTOWN, RIGHT INTO ROBERTSON ROAD, RIGHT INTO CALDERWOOD STREET TO TAXI RANK IN CALDERWOOD STREET QUEENSTOWN, INTO R61 TO TAXI RANK IN UMTATA AND RETURN ALONG THE SAME ROUTE.

E99 KHAYELITSHA - MDANTSANE

FROM THE TREK GARAGE IN LANSDOWNE ROAD KHAYELITSHA, LEFT INTO MEW WAY, LEFT ONTO N2, LEFT ONTO R300, ONTO N1, ALONG N1 TO BEAUFORT WEST, RIGHT INTO R61, ALONG R61 TOWARDS GRAAFF REINETTE, TURN RIGHT TO PORT ELIZABETH, THROUGH JANSENVILLE, SOMERSET EAST, ADELAIDE, FORT BEAUFORT, MADALA, ALICE, KING WILLIAMS TOWN TO MDANTSANE AND RETURN ALONG THE SAME ROUTE SUBJECT TO THE CONDITION THAT ON THE FORWARD JOURNEY NO PASSENGERS ARE PICKED -UP AFTER LEAVING KHAYELITSHA AND ON THE RETURN JOURNEY NO PASSENGERS ARE DROPPED-OFF BEFORE REACHING KHAYELITSHA. O60 KHAYELITSHA - MDANTSANE

FROM KHAYELITSHA LEFT INTO MEW WAY, LEFT ONTO R300, RIGHT ONTO N1 ALONG N1 TO BEAUFORT WEST RIGHT ONTO R61 TO ABERDEEN, RIGHT ONTO R63 TO KEISKAMMAHOEK, PROCEED ALONG R352 TO TANDALA, LEFT ONTO N2 TO KING WILLIAMS TOWN, RIGHT INTO WELLINGTON STREET TO TAXI RANK IN KING WILLIAMS TOWN, MDANTSANE AND RETURN THE SAME ROUTE. O61 KHAYELITSHA - MDANTSANE

FROM KHAYELITSHA LEFT INTO MEW WAY, RIGHT ONTO N2, PAST SOMERSET WEST, GRABOUW, CALEDON, SWELLENDAM, RIVERSDALE, GEORGE, KNYSNA, HUMANSDORP, PORT ELIZABETH, GRAHAMSTOWN TO FISH RIVER NEAR PEDDIE AND RAY TO KING WILLIAMS TOWN MDANTSANE AND RETURN THE SAME ROUTE. 062 KHAYELITSHA - UMTATA

FROM KHAYELITSHA, LEFT ONTO R300, ONTO N1 ALONG N1 TO BEAUFORT WEST, RIGHT ONTO R61 TOWARDS GRAAF REINET, PEARSTON, THROUGH JANSENVILLE, SOMERSET EAST, ADELAIDE, FORT BEAUFORT, MADALA, ALICE, KING WILLIAMS TOWN, BISHO, KOMGA, BUTTERWORTH, IDUTYWA, UMTATA AND RETURN THE SAME ROUTE. O63 KHAYELITSHA - QUEENSTOWN

FROM KHAYELITSHA, LEFT ONTO R300 ONTO N1, ALONG N1 TO BEAUFORT WEST, RIGHT INTO R61 TOWARDS GRAAF REINET, PEARSTON THROUGH JANSENVILLE, SOMERSET EAST, ADELAIDE, FORT BEAUFORT, TURN LEFT SEYMOUR, SADA, WHITTLESEA, CATHCART, QUEENSTOWN AND RETURN THE SAME ROUTE. C38 KHAYELITSHA - QUEENSTOWN

FROM THE TAXI RANK AT THE TREK GARAGE IN LANSDOWNE ROAD KHAYELITSHA, LEFT INTO MEW WAY, LEFT ONTO R300, ONTO N1, ALONG N1 TO BEAUFORT WEST, INTO DONKIN STREET, RIGHT INTO VOORTREKKER STREET, INTO R61, ALONG R61 TO ABERDEEN, LEFT ONTO R57 TO GRAAFF REINET, THEN ALONG THE R61 TO QUEENSTOWN, RIGHT INTO ROBERTSON ROAD, RIGHT INTO CALDERWOOD STREET TO TAXI RANK IN

CALDERWOOD STREET QUEENSTOWN AND RETURN ALONG THE SAME ROUTE. F44 KHAYELITSHA - IDUTYWA

FROM TAXI RANK AT TREK GARAGE IN LANSDOWNE ROAD KHAYELITSHA, LEFT INTO MEW

WAY, LEFT ONTO N2, ALONG N2 TO R300, ONTO R300 TO N1, ONTO N1 TO WORCESTER, RIGHT ONTO R60 THROUGH ROBERTSON AND ASHTON, RIGHT TO SWELLENDAM, LEFT ONTO N2, ALONG N2 TO COLCHESTER, RIGHT INTO R72 TO EAST LONDON, LEFT ONTO N2 TO IDUTYWA AND RETURN ALONG THE SAME ROUTE. E97 KHAYELITSHA - MDANTSANE

FROM TAXI RANK AT THE TREK GARAGE IN KHAYELITSHA, INTO LANSDOWNE ROAD, LEFT INTO MEW WAY, RIGHT ONTO N2, ALONG N2 TO PORT ELIZABETH, INTO R72, ALONG R72 TO TAXI RANK IN MDANTSANE AND RETURN ALONG THE SAME ROUTE SUBJECT TO THE CONDITION THAT ON THE FORWARD JOURNEY NO PASSENGERS ARE PICKED -UP AFTER LEAVING KHAYELITSHA AND ON THE RETURN JOURNEY NO PASSENGERS ARE DROPPED-OFF BEFORE REACHING KHAYELITSHA. F61 KHAYELITSHA - TELLE BRIDGE

FROM TAXI RANK AT TREK GARAGE IN LANSDOWNE ROAD KHAYELITSHA, LEFT INTO MEW WAY, LEFT ONTO N2, ALONG N2 TO R300, ONTO R300 TO N1, ONTO N1 TO COLESBERG, RIGHT ONTO R58 TO LADY GREY, RIGHT ONTO R393 TO STERKSPRUIT ONTO PALMIET AT TELLE BRIDGE AND RETURN ALONG THE SAME ROUTE. E20 KHAYELITSHA - TSOLO

FROM TAXI RANK AT THE TREK GARAGE KHAYELITSHA, INTO LANSDOWNE ROAD, LEFT INTO MEW WAY, LEFT ONTO N2, ALONG N2, LEFT ONTO R300 TOWARDS N1, ONTO N1, ALONG N1 TO RICHMOND, RIGHT ONTO R398, ALONG R398 TO MIDDELBURG, ONTO R56, ALONG R56 TO INDWE, RIGHT ONTO R396, ALONG R396 TO TAXI RANK AT TSOLO AND RETURN ALONG THE SAME ROUTE.

S52 KHAYELITSHA - EAST LONDON

FROM KHAYELITSHA, LEFT INTO LANSDOWNE ROAD, LEFT INTO MEW WAY, LEFT ONTO N2 OFF-RAMP TO THE R300, ONTO THE N1 PROCERED ALONG THE N1 TO BEAYFORT WEST, RIGHT INTO R61 TOWARDS GRAAF REINET, PEARSTON THROUGH JANSENVILLE, SOMERSET EAST, ADELAIDE, ALICE, FORT BEAUFORT, MADALA, KING WILLIAMS TOWN, BISHO, MDANTSANE, EAST LONDON AND RETURN ALONG THE SAME ROUTE. S37 KHAYELITSHA - EAST LONDON

FROM KHAYELITSHA, LEFT INTO LANSDOWNE ROAD, LEFT INTO MEW WAY, LEFT ONTO N2 OFF-RAMP TO THE R300, ONTO THE N1 PROCEED ALONG THE N1 TO BEAUFORT WEST, RIGHT INTO R61 TOWARDS GRAAF REINET, PEARSON THROUGH JANSENVILLE, SOMERSET EAST, ADELAIDE, ALICE, FORT BEAUFORT, MADALA, KING WILLIAMS TOWN, BISHO, MDANTSANE, EAST LONDON AND RETURN ALONG THE SAME ROUTE. S74 KHAYELITSHA - TELLE BRIDGE

FROM KHAYELITSHA, LEFT INTO LANSDOWNE ROAD, LEFT INTO MEW WAY, LEFT ONTO N2 OFF-RAMP TO THE R300, ONTO THE N1 PROCEED ALONG THE N1 TO BEAUFORT WEST, THREE SISTERS, RICHMOND, HANOVER, COLESBURG, VENTERSTAD, BURGERSDORP, ALIWAL NORTH, LADY GREY, RIGHT ONTO R393 TO STERKSPRUIT, PALMIET AT TELLE BRIDGE AND RETURN.

W25 KHAYELITSHA - UMTATA

FROM KHAYELITSHA SITE C LONG DISTANCE MINIBUS TAXI RANK, SITUATED OFF SOLOMON TSHUKU AVENUE, LEFT INTO SOLOMON TSHUKU, LEFT INTO JEPHTA K MASEMOLA ROAD, LEFT ONTO MEW WAY, LEFT ONTO N2 OFF-RAMP ONTO THE N2, PROCEED STRAIGHT ALONG THE N2, RIGHT ONTO R300 OFF-RAMP STRAIGHT ONTO THE R300, RIGHT ONTO N1 OFFRAMP, PROCEED STRAIGHT ONTO THE N1 TOWARDS BEAUFORT WEST, ABERDEEN, GRAAFF-REINET, CRADOCK, SADA, QUEENSTOWN, COFIMVABA, TSOMO, BUTTERWORTH, IDUTYWA, CENTANE, WILLOWVALE TO UMTATA AND RETURN ALONG THE SAME ROUTE.

W24 KHAYELITSHA - UMTATA

FROM KHAYELITSHA SITE C LONG DISTANCE MINIBUS TAXI RANK, SITUATED OFF SOLOMON TSHUKU AVENUE, LEFT INTO SOLOMON TSHUKU, LEFT INTO JEPHTA K MOSEMELA ROAD, LEFT ONTO MEW WAY, LEFT ONTO N2 OFF-RAMP ONTO THE N2, PROCEED STRAIGHT ALONG THE N2, RIGHT ONTO R300 OFF-RAMP STRAIGHT ONTO THE R300, RIGHT ONTO N1 OFFRAMP, PROCEED STRAIGHT ONTO THE N1 0FF-RAMP, PROCEED STRAIGHT ONTO THE N1 TOWARDS BEAUFORT WEST, ABERDEEN, GRAAFF-REINET, CRADOCK, SADA, QUEENSTOWN, COFIMVABA, ENGCOBO TO UMTATA AND RETURN ALONG THE SAME ROUTE. R30 KHAYELITSHA - UMTATA

RSU KHATELITSHA - UMITATA

FROM KHAYELITHSA LEFT INTO LANSDOWNE ROAD LEFT INTO MEW WAY LEFT ONTO N2 OFF RAMP TO THE R300 ONTO N1 TO BEAUFORT WEST RIGHT ONTO R61 TOWARDS GRAAF REINET, PEARSTON THROUGH JANSENVILLE, SOMERSET EAST, ADELAIDE, ALICE, FORT BEAUFORT, MADALA, KING WILLIAMS TOWN, BISHO, MDANTSANE, EAST LONDON AND RETURN ALONG THE SAME ROUTE. R28 KHAYELITSHA - TSOLO

FROM KHAYELITSHA LEFT INTO LANSDOWNE ROAD LEFT INTO MEW WAY LEFT ONTO N2 OFF RAMP TO THE R300 ONTO N1 TO BEAUFORT WEST INTO DONKIN STREET RIGHT INTO VOORTREKKER ROAD INTO R61 TO ABERDEEN LEFT ONTO R57 TO GRAAF REINET LEFT ONTO N10 TO MIDDELBURG LEFT ONTO R58 TO STEYNBURG, MOLTENO, DORDRECHT, ELLIOT, MACLEAR, TSOLO AND RETURN ALONG THE SAME ROUTE. S75 KHAYELITSHA - UMTATA

FROM KHAYELITSHA, LEFT INTO LANSDOWNE ROAD, LEFT INTO MEW WAY, LEFT ONTO N2 OFF-RAMP TO THE R300, ONTO N1 TO BEAUFORT WEST INTO DONKIN STREET, RIGHT INTO VOORTREKKER ROAD INTO R61 ALONG R61 TO ABERDEEN, LEFT ONTO R57 TO GRAAFF REINET THEN ALONG THE R61 TO QUEENSTOWN, COFIMVABA, ENGCOBO STRAIGHT TO UMTATA AND RETURN.

S39 KHAYELITSHA - UMTATA

FROM KHAYELITSHA, LEFT INTO LANSDOWNE ROAD, LEFT INTO MEW WAY, LEFT ONTO N2 OFFRAMP TO THE R300, ONTO N1 TO BEAUFORT WEST INTO DONKIN STREET, RIGHT INTO VOORTREKKER ROAD INTO R61 ALONG R61 TO ABERDEEN, LEFT ONTO R57 TO GRAAF REINET THEN ALONG THE R61 TO QUEENSTOWN, COFIMVABA, ENGCOBO STRAIGHT TO UMTATA AND RETURN.

OP.8434301. (2) NOGIXA SAMKELO S ID NO 8510115927089. (3) DISTRICT: BELLVILLE. POSTAL ADDRESS: 20644 BLACKI STREET, BLOEKOMBOS, KRAAIFONTEIN, 7570. (4) NEW APPLICATION. (5) 1 X 16 PASSENGERS. (6) THE CONVEYANCE OF OTHER. (7) AUTHORITY: SCHOLAR SERVICE

THE CONVEYANCE OF LEARNERS FROM THEIR PLACE OF RESIDENCES SITUATED IN WALLACEDENE, BLOEKOMBOS AND NORTHPINE TO THEIR RESPECTIVE SCHOOL NAMELY ST VINCENT R.C PRIMARY SCHOOL AND RETURN ALONG THE SAME ROUTE. TIME TABLE

MORNINGS: 06H00-08H00 AFTERNOONS: 14H30-15H30

AFTERNOONS: 14H30-15H30 OP.8434307. (2) T N T TRAVEL AND TOURS (PTY)LTD ID NO 201847104407. (3) DISTRICT: CAPE TOWN. POSTAL ADDRESS: 12 LORRAINE AVENUE, UNIVERSITY ESTATE, WOODSTOCK, 7925. (4) NEW APPLICATION. (5) 1 X 9 PASSENGERS. (6) THE CONVEYANCE OF OTHER. (7) AUTHORITY: CHARTER SERVICE

FROM HOLDER'S PLACE OF BUSINESS SITUATED AT 12 LORRAINE AVENUE, UNIVERSITY ESTATE, WOODSTOCK TO POINTS WITHIN THE REPUBLIC OF SOUTH AFRICA AND RETURN ALONG THE SAME ROUTE. OP.8434308. (2) T N T TRAVEL AND TOURS (PTY)LTD ID NO 201847104407. (3) DISTRICT: CAPE TOWN. POSTAL ADDRESS: 12 LORRAINE AVENUE, UNIVERSITY ESTATE, WOODSTOCK, 7925. (4) NEW APPLICATION. (5) 1 X 9 PASSENGERS. (6) THE CONVEYANCE OF OTHER. (7) AUTHORITY: CHARTER SERVICE

FROM HOLDER'S PLACE OF BUSINESS SITUATED AT 12 LORRAINE AVENUE, UNIVERSITY ESTATE, WOODSTOCK TO POINTS WITHIN THE REPUBLIC OF SOUTH AFRICA AND RETURN ALONG THE SAME ROUTE.

OP.8434325. (2) SOSEBENZA CONSTRUCTION ID NO 201521586407. (3) DISTRICT: KUILSRIVIER. POSTAL ADDRESS: 20 SWORDWEES STREET, BARDALE VILLAGE, BLUE DOWNS, 7580. (4) NEW APPLICATION. (5) 1 X 6 PASSENGERS. (6) THE CONVEYANCE OF OTHER. (7) AUTHORITY: METERED TAXI SERVICES

FROM THE HOLDER'S PLACE OF BUSINESS SITUATED AT 20 SWORDWEED STREET, BARDALE VILLAGE, BLUE DOWNS, KUILS RIVER, CAPE TOWN 8001 TO PLACES WITHIN ARADIUS OF 35 KILOMETRES AND RETURN ALONG THE SAME ROUTE. TARIFFS

START (FLAG FALL): R15.00 RATE - PER KILOMETRE: R13.00 WAITINGRATE - PER HOUR: R60.00 OP.8434326. (2) BASSON PERCY P ID NO 7011305122087. (3) DISTRICT: HERMANUS. POSTAL ADDRESS: 21 GEORGE VILJOENSTREET, HAWSTON, 7202. (4) NEW APPLICATION. (5) 1 X 16 PASSENGERS. (6) THE CONVEYANCE OF OTHER. (7) AUTHORITY: MINIBUS TAXI SERVICE

768 HAWSTON - HERMANUS

FROM HAWSTON INTO KERK STREET INTO WOODLANDS STREET INTO ESSEX STREET INTO CHESTER STREET INTO GEORGE VILJOEN STREET INTO R43 INTO ONRUS MAIN ROAD RETURN INTO R43 INTO SANDBAAI MAIN ROAD RETURN INTO R43 INTO MAIN ROAD HERMANUS INTO LORD ROBERTSON STREET INTO MITCHELL STREET TO TAXI RANK AT HERMANUS AND RETURN ALONG THE SAME ROUTE. 769 MOUNT PLEASANT HERMANUS - HERMANUS

FROM MOUNT PLEASANT INTO ASTER STREET INTO MALVA STREET INTO MAIN ROAD INTO HIBISCUSS STREET INTO ALWYN STREET INTO MAIN ROAD INTO ALWYN STREET INTO ANGELIER STREET INTO MALVA STREET INTO MAIN STREET INTO LORD ROBERTSON STREET INTO MAIN ROAD TILL TAXI RANK AT MITCHELL STREET HERMANUS AND RETURN ALONG THE SAME ROUTE.

770 ZWELIHLE HERMANUS - HERMANUS

FROM ZWELIHLE HERMANUS INTO SWARTDAM ROAD INTO MAIN ROAD INTO STILL STREET INTO WESTCLIFF MAIN STREET INTO PATTERSON STREET TO TAXI RANK AT HERMANUS AND RETURN AS FOLLOW INTO ABERDEEN STREET INTO MITCHELL STREET INTO LORD ROBERTSON STREET INTO MAIN STREET INTO 7TH STREET INTO 18TH AVENUE INTO 10TH STREET.

Y55 HERMANUS - KLEINMOND

FROM MALL TO STOP TURN RIGHT ONTO BERGSIGWEG THEN AT THE CIRCLE TURN RIGHT ONTO SANDBAAI HOOFWEG TOWARDS ROBOT. AT THE ROBOT TURN LEFT ONTO R43 TOWARDS BOTRIVIER THEN TURN LEFT ON R44 TOWARDS KLEINMOND TILL AT KLEINMOND TAXI RANK AND RETURN ALONG THE SAME ROUTE. Z44 HAWSTON - VERMONT

244 11/2/1011 - 12

FROM HAWSTON TAXI RANK CHURCH STREET, LEFT INTO GEORGE VILJOEN STREET, RIGHT ONTO R43 AND THEN RIGHT INTO LYNX AVENUE, LEFT INTO SIFFIESINGEL, RIGHT INTO GWARRIE STREET, LEFT INTO KANDELAAR STREET, LEFT INTO GLASOLIEN STREET, RIGHT INTO PETREL CRESCENT, LEFT INTO MALMOK CRESCENT, RIGHT INTO FULMAR STREET, LEFT ONTO VERMONT AVENUE, RIGHT INTO ONRUS MAIN ROAD AND RIGHT AT HERMANUS TAXI RANK. Z45 HAWSTON - SANDBAAI MALL

245 HAVISTON - SANDE

FROM HAWSTON TAXI RANK, CHURCH STREET, LEFT INTO GEORGE VILJOEN AND RIGHT ONTO R43 TO SANDBAAI, RIGHT INTO SANDBAAI MAIN ROAD, LEFT IN BERGSIG STREET TO SANDBAAI MALL. TURN LEFT AT SCHULPHOEK ROAD AND RIGHT ON R43 TO HERMANUS TAXI RANK.

Z46 SANDBAAI MALL - CALEDON

FROM SANDBAAI MALL, TURN RIGHT INTO BERGSIG STREET, TURN RIGHT AT SANDBAAI

MAIN ROAD, CROSS OVER R43 INTO R320 TOWARDS CALEDON, AT CALEDON TURN LEFT AT R316, FOLLOW TO PRINCE ALFRED STREET AT THE TAXI RANK AND RETURN ON THE SAME ROUTE. M16 HERMANUS - MQANDULI

FROM HERMANUS TAXI RANK LEFT TO SPENCE STREET ONTO MAIN ROAD RIGHT ONTO R43 PROCEED TO N2 LEFT TO R43 PROCEED TO WORCESTER RIGHT ONTO N1, BEAUFORT WEST RIGHT ONTO R61, ABERDEEN TURN LEFT ONTO R57 PROCEES TO GRAAF REINET RIGHT RO CRADOCK PROCEED ONTO R61 TARKASTAD PROCEED TO QUEENSTOWN PROCEED TO R61 PROCEED TO MQANDULI TAXI RANK AND RETURN ALONG THE SAME ROUTE. ROUTE NAME

W53 HERMANUS - ELLIOTSDALE

FROM HERMANUS TAXI RANK TO STANFORD, LEFT ON R326 TOWARDS N2 TURN RIGHT ONTO N2 TOWARDS GEORGE AND PORT ELIZABETH TURN RIGHT IN BUFFALO ROAD TURN LEFT ONTO GREY STREET CONTINUE TO MAITLAND ROAD. R63 TURN LEFT ONTO N2 AND TURN RIGHT INTO ELLIOTSDALE TAXI RANK AND RETURN ON THE SAME ROUTE. STAFF SERVICE

THE CONVEYANCE OF STAFF FROM THEIR PLACES OF RESIDENCE IN HERMANUS, HAWSTON, MOUNT PLEASSANT AND ZWELIHLE TO THEIR PLACE OF EMPLOYMENT AT PICK AND PAY IN HERMANUS AND RETURN ALONG THE SAME ROUTE. TIME TABLE

 MORNING:
 04H00 - 05H00

 AFTERNOON:
 19H00 - 21H00

 STAFF SERVICE
 19H00 - 21H00

THE CONVEYANCE OF STAFF FROM THEIR PLACES OF RESIDENCE IN BOTRIVER MIDNIGHT SHOP AND ZWELIHLE LIBRARY TO THEIR PLACE OF EMPLOYMENT AT HAYGROVE FARM AND RETURN ALONG THE SAME ROUTE. TIME TABLE

MORNING: 04H00 - 07H30

EVENING: 19H00 - 20H00 OP.8434333. (2) MASIENYANE MOLEBOHENG M ID NO 9410140241086. (3) DISTRICT: KUILSRIVIER. POSTAL ADDRESS: 37 AMANDEL STREET, DELFT SOUTH, DELFT, 7100. (4) NEW APPLICATION. (5) 1 X 16 PASSENGERS. (6) THE CONVEYANCE OF ORGANISED PARTIES. (7) AUTHORITY: CHARTER SERVICES

FROM HOLDER'S PLACE OF BUSINESS SITUATED AT 37 AMANDEL STREET, DELFT SOUTH 7100 TO POINTS WITHIN THE REPUBLIC OF SOUTH AFRICA AND RETURN ALONG THE SAME ROUTE.

JOHANNESBURG

Address to which representations must be submitted: The Secretary, Local Road Transportation Board, Private Bag X12, Johannesburg, 2000, and the respective applicant.

Adres waarheen vertoë gerig moet word: Die Sekretaris, Plaaslike Padvervoerraad, Privaat Sak X12, Johannesburg, 2000, en die betrokke applikant.

Full particulars in respect of each application are open to inspection at the Local Road Transportation Board's office.

Volle besonderhede ten opsigte van elke aansoek lê ter insae by die Plaaslike Padvervoerraad se kantoor.

GPGTSHW925

5) 1 x 15 (Seating)

3) 3443 LESWANENG SECTION, MATHIBESTAD, HAMMANSKRAAL, 0418 SOSHANGUVE LOCAL &

Gazette Number: GPGTSHW925 (22 Aug 2019)

LONG DISTANCE TAXI ASSOCIATION

- 1) AOGPGP0127925 2) STEPHENS DIBE 8001045863081 3
- 4) not available New OL
- 6)
- 7.1.) Proposed List of Routes
- 7.1.1.) Minibus taxi-type service
- 7.1.1.1. SOSHANGUVE RIETGAT MAIN TAXI RANK (Origin), SOSHANGUVE BLOCK F, G AND H. (TRANSFER) (Destination) -GPTSH(SOLLDTA)3501(1001OK10020W00056661)FROM RIETGAT MAIN TAXI RANK, LOAD, TURN RIGHT INTO BUITEKANT STREET, TURN LEFT INTO F WEST ROUTE, PROCEED STRAIGHT, TURN LEFT INTO OLD OFFICE ROAD, AT 3 WAY STOP TURN LEFT INTO TOTAL GARAGE ROAD BLOCK F, PROCEED STRAIGHT BETWEEN BLOCK F AND H, PROCEED STRAIGHT PASS FALALA UNTIL ENGEN GARAGE, BLOCK CC. RETURN BACK LOADING AND OFFLOADING, TURN LEFT INTO VILAKAZI ROAD, PROCEED STRAIGHT AND TURN RIGHT INTO COLLEGE ROAD PROCEED STRAIGHT UNTIL TRANSFER, DROP OFF AND LOAD ALONG THE ROUTE.

RETURN BACK THE SAME ROUTE TO RIETGAT MAIN TAXI RANK.

7.1.1.2. SOSHANGUVE RIETGAT MAIN TAXI RANK (Origin), SOSHANGUVE BLOCK F, G AND H. (TRANSFER) (Destination) - GPTSH(SOLLDTA)3501.A1(1001OK10020W00056663)ALTERNATIVE :A1

FROM RIETGAT MAIN TAXI RANK, LOAD, PROCEED STRAIGHT INTO CARAVAN ROAD, TURN RIGHT INTO BLOCK AA, DROP OFF AND LOAD, PROCEED INTO NYATHIKAZI ROAD. DROP OFF AND LOAD, PROCEED AND TURN LEFT INTO BUITEKANT STREET, DROP OFF AND LOAD, TURN LEFT INTO F WEST ROAD, DROP OFF AND LOAD, PROCEED STRAIGHT AND TURN LEFT INTO OLD OFFICE ROAD, AT 3 WAY STOP TURN LEFT INTO TOTAL GARAGE ROAD BLOCK F, PROCEED STRAIGHT BETWEEN BLOCK F AND H, PROCEED STRAIGHT PASS FALALA UNTIL ENGEN GARAGE, BLOCK CC. RETURN BACK LOADING AND OFFLOADING, TURN LEFT INTO VILAKAZI ROAD, PROCEED STRAIGHT AND TURN RIGHT INTO COLLEGE ROAD PROCEED STRAIGHT UNTIL TRANSFER, DROP OFF AND LOAD ALONG THE ROUTE.

7.1.1.3. RIET-GAT TAXI RANK (MABOPANE) (Origin), SOSHANGUVE BLOCK K, L AND M ENDING AT CIRCUIT OFFICE (Destination) - GPTSH(SOLLDTA)3501.A3(1001KJ10020X00056672)ALTERNATIVE:3 FROM RIETGAT MAIN TAXI RANK, LOAD, TURN RIGHT INTO BUITERKANT STREET, PROCEED AND TURN RIGHT INTO BLOCK K, DROP OFF AND LOAD, PROCEED STRAIGHT INTO BLOCK M, DROP OFF AND LOAD, PROCEED UNTIL SOSHANGUVE TSHWANE UNIVERSITY OF TECHNOLOGY, DROP OFF AND LOAD, TURN RIGHT INTO T.U.T ROAD, PROCEED UNTIL CIRCUIT OFFICE, DROP OFF AND LOAD.

RETURN:

FROM CIRUIT OFFICE, LOAD, PROCEED STRAIGHT UNTIL T.U.T MAIN GATE, DROP OFF AND LOAD, PROCEED AND TURN RIGHT INTO PHILLIP ROAD, TURN RIGHT INTO BLOCK V V, PROCEED WITHIN BLOCK V V, TURN RIGHT INTO PHILLIP ROAD, PROCEED UNTIL TRANSFER ROAD, DROP OFF AND LOAD, PROCEED STRAIGHT AND RETURN BACK TO RIERGAT MAIN TAXI RANK.

7.1.1.4. RIET-GAT TAXI RANK (MABOPANE) (Origin), SOSHANGUVE BLOCK K, L AND M ENDING AT CIRCUIT OFFICE (Destination) - GPTSH(SOLLDTA)3501.A4(1001KJ10020X00056674)ALTERNATIVE:A4 FROM RIETGAT MAIN TAXI RANK, LOAD, TURN RIGHT INTO BUITERKANT STREET, PROCEED AND TURN RIGHT UNTIL BLOCK K (POWER STATION) PROCEED WITHIN BLOCK K, PROCEED AND PASS MASHIGO FUNERAL UNDERTAKER, PROCEED TURN RIGHT AT KALALA SHOPPING CENTRE (HILTOP), PROCEED STRAIGHT UNTIL T.JUNCTION AND TURN LEFT INTO T.U.T ROAD, TURN RIGHT AND PROCEED TOWARDS T.U.T MAIN GATE, PROCEED AND TURN LEFT INTO PHILLIP ROAD, DROP OFF AND LOAD, TURN RIGHT INTO BLOCK V V, PROCEED WITHIN BLOCK V V, TURN RIGHT INTO PHILLIP ROAD, PROCEED UNTIL TRANSFER ROAD, DROP OFF AND LOAD,

PROCEED STRAIGHT AND RETURN BACK TO RIERGAT MAIN TAXI RANK.

7.1.1.5. RIET-GAT TAXI RANK (MABOPANE) (Origin), ROSSLYN MAIN TAXI RANK (Destination) -GPTSH(SOLLDTA)3502(1001KJ1001Q600056680)NO INFORMATION ON ARTA FORM FROM REITGAT MAIN TAXI RANK, LOAD, TURN RIGHT INTO BUITERKANT STREET, PROCEED AND PASS COMMISIONER STREET, TURN RIGHT INTO RUTH FIRST STREET, TURN LEFT INTO M17, TURN LEFT INTO M20 (HEBRON ROAD), PROCEED AND TURN RIGHT INTO M20 (ROSSLYN ROAD), TURN RIGHT INTO KITSHOFF STREET, DROP OFF ONLY, TURN LEFT INTO PIET RAUTERNBACH STREET, DROP OFF ONLY, TURN LEFT INTO R566, DROP OFF, TURN RIGHT INTO HARDIE MULLER STREET, DROP OFF, PROCEED AND TURN RIGHT INTO FRANCE DU TOIT STREET, DROP OFF, PROCEED UNTIL BMW FACTORY, DROP OFF, TURN RIGHT INTO COR DELFOS STREET, DROP OFF, TURN RIGHT INTO HENDRIC VAN ECK STREET, DROP OFF, PROCEED AND TURN RIGHT INTO ERNEST OPPENHEIMER STREET, DROP OFF, PROCEED AND TURN RIGHT INTO HILIUM STREET, DROP OFF, PROCEED AND TURN RIGHT INTO M20 (ROSSLYN ROAD), PROCEED AND TURN RIGHT INTO PIET PRETORIUS STREET, PROCEED AND TURN RIGHT INTO ROSSLYN MAIN TAXI RANK, DROP OFF AND LOAD. RETURN

FROM ROSSLYN MAIN TAXI RANK, TURN LEFT INTO PIET PRETORIUS STREET, TURN LEFT INTO M20 ROSSLYN ROAD, PROCEED AND TURN LEFT M20 (HEBRON ROAD), TURN RIGHT INTO M17, PROCEED AND TURN RIGHT INTO RUTH FIRST ROAD, TURN LEFT INTO BUITEKANT STREET, PROCEED STRAIGHT TO RIETGAT MAIN TAXI RANK DROP OFF AND LOAD.

7.1.1.6. RIET-GAT TAXI RANK (MABOPANE) (Origin), AKASIA STATION MAIN TAXI RANK (Destination) -GPTSH(SOLLDTA)3503(1001KJ10020Y00056685)FROM RIETGAT MAIN TAXI RANK, LOAD, TURN RIGHT INTO BUITEKANT STREET, PROCEED AND PASS COMMISIONER STREET, TURN RIGHT INTO RUTH FIRST STREET, TURN LEFT INTO M17, TURN LEFT INTO M20 (HEBRON ROAD), PROCEED AND TURN RIGHT INTO M20 (ROSSLYN ROAD), TURN RIGHT INTO PIET PRETORIUS STREET, PROCEED AND TURN LEFT INTO DE-WAAL STREET, TURN RIGHT INTO DOREEN LAAN STREEET, PROCEED AND TURN LEFT INTO FRED OTTO STREET, PROCEED AND ENTER AKASIA STATION MAIN TAXI RANK, DROP OFF AND LOAD.

RETURN USING SAME ROUTE

7.1.1.7. RIET-GAT TAXI RANK (MABOPANE) (Origin), PRETORIA BLOED STREET RETAIL PARK MAIN TAXI RANK (Destination) - GPTSH(SOLLDTA)3505(1001KJ1001MX00056687)FROM RIETGAT MAIN TAXI RANK, LOAD, TURN RIGHT INTO BUITERKANT STREET, PROCEED AND TURN LEFT INTO COMMISIONER STREET, PROCEED STRAIGHT INTO R80, PROCEED STRAIGHT AND TURN RIGHT INTO DF MALAN ROAD, TURN LEFT INTO BOOM STREET, OFFLOAD, TURN RIGH INTO SCHURBAT STREET, DROP OFF ONLY, TURN LEFT INTO VERMEULEN STREET, DROP OFF, TURN LEFT INTO VAN DER- WALT STREET, DROP OFF ONLY, TURN RIGHT INTO BOOM STREET, DROP OFF, TURN RIGHT INTO PRINSLO STREET, TURN RIGHT INTO BLOED STREET, PROCEED AND TURN RIGHT INTO BLOED STREET RETAIL PARK MAIN TAXI RANK. DROP OFF AND LOAD.

RETURN :

FROM BLOED MAIN TAXI RANK, LOAD, TURN RIGHT INTO BLOED STREET, TURN RIGHT INTO DF MALAN ROAD, TURN LEFT INTO R80, PROCEED STRAIGHT INTO COMMISSIONER STREET, PROCEED AND TURN RIGHT INTO BUITERKANT STREET, PROCEED AND TURN LEFT IINTO RIETGAT MAIN TAXI RANK. DROP OFF.

7.1.1.8. RIET-GAT TAXI RANK (MABOPANE) (Origin), PRETORIA BLOED STREET RETAIL PARK MAIN TAXI RANK (Destination) - GPTSH(SOLLDTA)3505.A1(1001KJ1001MX00056690)A1 ALTERNATIVE:A1 FROM RIETGAT MAIN TAXI RANK, LOAD, TURN RIGHT INTO BUITERKANT STREET, PROCEED AND TURN LEFT INTO COMMISIONER STREET, PROCEED STRAIGHT INTO R80, PROCEED STRAIGHT AND TURN RIGHT INTO DF MALAN ROAD, TURN LEFT INTO BOOM STREET, OFFLOAD, TURN RIGHT INTO SCHUBARD STREET, OFFLOAD, TURN LEFT INTO VERMEULEN STREET, OFFLOAD, TURN LEFT INTO DU TOIT STREET, OFFLOAD, PROCEED AND TURN LEFT INTO BLOED STREET, OFFLOAD, PROCEED AND TURN RIGHT INTO BLOED STREET RETAIL PARK MAIN TAXI RANK, DROP OFF AND LOAD.

RETURN :

FROM BLOED MAIN TAXI RANK, LOAD, TURN RIGHT INTO BLOED STREET, TURN RIGHT INTO DF MALAN ROAD, TURN LEFT INTO R80, PROCEED STRAIGHT INTO COMMISSIONER STREET, PROCEED AND TURN RIGHT INTO BUITERKANT STREET, PROCEED AND TURN LEFT IINTO RIETGAT MAIN TAXI RANK. DROP OFF.

7.1.1.9. RIET-GAT TAXI RANK (MABOPANE) (Origin), WONDERPARK SHOPPING COMPLEX TAXI RANK (Destination) -GPTSH(SOLLDTA)3504(1001KJ1001UM00056697)FROM RIETGAT MAIN TAXI RANK, LOAD, TURN RIGHT INTO BUITEKANT STREET, PROCEED AND PASS COMMISIONER STREET, TURN RIGHT INTO RUTH FIRST STREET, TURN LEFT INTO M17, TURN LEFT INTO M20 (HEBRON ROAD), PROCEED AND TURN RIGHT INTO M20 (ROSSLYN ROAD), TURN RIGHT INTO PIET PRETORIUS STREET, PROCEED AND TURN LEFT INTO DE-WAAL STREET, TURN RIGHT INTO DOREEN LAAN STREEET, TURN LEFT INTO FIRST AVENUE, TURN RIGHT INTO REGINALD LAAN STREET, TURN LEFT INTO DALE LAAN, DROP OFF AND LOAD, PROCEED TO AKASIA MUNICIPALITY OFFICES, OFFLOAD AND LOAD, TURN RIGHT INTO HENDRICK STREET, TURN LEFT INTO WONDERPARK SHOPPING COMPLEX, OFFLOAD AND LOAD.

RETURN BACK USING THE SAME ROUTE.

7.1.1.1 RIET-GAT TAXI RANK (MABOPANE) (Origin), PRETORIA BLOED STREET RETAIL PARK MAIN TAXI RANK (Destination) - GPTSH(SOLLDTA)3505.A4(1001KJ1001MX00056702)ALTERNATIVE:A4 FROM RIETGAT MAIN TAXI RANK, LOAD, TURN RIGHT INTO BUITERKANT STREET, PROCEED AND TURN LEFT INTO COMMISIONER STREET, PROCEED STRAIGHT INTO R80, PROCEED AND TURN RIGHT INTO DF MALAN ROAD, TURN LEFT INTO BOOM STREET, OFFLOAD, PROCEED AND TURN RIGHT INTO PAUL KRUGER, OFFOAD, TURNLEFT INTO VERMEULIN STREET, OFFLOAD, TURN LEFT INTO VANDER WALT STREET, OFFLOAD, TURN RIGHT INTO BOOM STREET, OFFLOAD, TURN RIGHT INTO PRINSLO STREET, PROCEED AND

2

TURN RIGHT INTO BLOED STREET RATEIL PARK MAIN TAXI RANK.

RETURN :

FROM BLOED MAIN TAXI RANK, LOAD, TURN RIGHT INTO BLOED STREET, TURN RIGHT INTO DF MALAN ROAD, TURN LEFT INTO R80, PROCEED STRAIGHT INTO COMMISSIONER STREET, PROCEED AND TURN RIGHT INTO BUITERKANT STREET, PROCEED AND TURN LEFT IINTO RIETGAT MAIN TAXI RANK. DROP OFF.

7.1.1.1 RIET-GAT TAXI RANK (MABOPANE) (Origin), PRETORIA BLOED STREET RETAIL PARK MAIN TAXI RANK (Destination) - GPTSH(SOLLDTA)3505.A5(1001KJ1001MX00056709)ALTERNATIVE :A5 FROM RIETGAT MAIN TAXI RANK, LOAD, TURN RIGHT INTO BUITERKANT STREET, PROCEED AND TURN LEFT INTO COMMISIONER STREET, PROCEED STRAIGHT INTO R80, PROCEED AND OFF-RAMP LEFT INTO BREMMER STREET, OFFLOAD, PROCEED AND TURN LEFT INTO MOOT STREET, OFFLOAD, TURN RIGHT INTO DF MALAN ROAD, OFFLOAD, PROCEED AND TURN LEFT INTO BOOM STREET, OFFLOAD, PROCEED AND TURN RIGHT INTO PRINSLO STREET, OFFLOAD, TURN RIGHT INTO BLOED STREET, PROCEED AND TURN RIGHT INTO BLOED STREET MAIN TAXI RANK.

RETURN :

FROM BLOED MAIN TAXI RANK, LOAD, TURN RIGHT INTO BLOED STREET, TURN RIGHT INTO DF MALAN ROAD, TURN LEFT INTO R80, PROCEED STRAIGHT INTO COMMISSIONER STREET, PROCEED AND TURN RIGHT INTO BUITERKANT STREET, PROCEED AND TURN LEFT IINTO RIETGAT MAIN TAXI RANK. DROP OFF.

7.1.1.1 RIET-GAT TAXI RANK (MABOPANE) (Origin), SOSHANGUVE BLOCK HH (Destination) -GPTSH(SOLLDTA)3510(1001KJ10021100056710)FROM RIETGAT MAIN TAXI RANK, LOAD, TURN LEFT INTO BUITEKANT STREET, PROCEED TO BLOCK IA TO FF, DROP OFF AND LOAD, PROCEED TO BLOCK LL AND GG, OFFLOAD AND LOAD, PROCEED TO BLOCK JJ AND HH, DROP OFF AND LOAD, TURN RIGHT INTO BLOCK HH, DROP OFF AND LOAD,

RETURN:

FROM SOSHANGUVE BLOCK HH, LOAD, PROCEED AND TURN LEFT INTO LERATO BOTTLE STORE ROAD, OFFLOAD AND LOAD, TURN LEFT INTO BUITEKANT STREET, LOAD AND OFFLOAD, PROCEED AND TURN RIGHT INTO RIETGAT MAIN TAXI RANK.

7.1.1.1 SOSHANGUVE RIETGAT MAIN TAXI RANK (Origin), SOSHANGUVE BLOCK F, G AND H. (TRANSFER) (Destination) -GPTSH(SOLLDTA)3501.A2(1001OK10020W00056711)ALTERNATIVE : FROM REITGAT MAIN TAXI RANK, LOAD, TURN RIGHT INTO BUITEKANT STREET, TURN LEFT AT GARDEN CENTRE, PROCEED STRAIGHT AND TURN LEFT INTO TOTAL GARAGE ROAD, PROCEED AND TURN RIGHT INTO HALALA ROAD, TURN RIGHT INTO COLLEGE ROAD. PROCEED STRAIGHT UNTIL TRANSFER, DROP OFF AND LOAD ALONG THE ROUTE.

RETURN BACK THE SAME ROUTE TO RIETGAT MAIN TAXI RANK.

7.1.1.1 RIET-GAT TAXI RANK (MABOPANE) (Origin), PRETORIA BLOED STREET RETAIL PARK MAIN TAXI RANK (Destination) - GPTSH(SOLLDTA)3505.A2(1001KJ1001MX00056712)ALTERNATIVE: FROM RIETGAT MAIN TAXI RANK, LOAD, TURN RIGHT INTO BUITERKANT STREET, PROCEED AND TURN LEFT INTO COMMISIONER STREET, PROCEED STRAIGHT INTO R80, PROCEED STRAIGHT AND TURN RIGHT INTO DF MALAN, TURN LEFT INTO BOOM STREET, DROP OFF, TURN RIGH INTO SCHURBAT STREET, DROP OFF ONLY, TURN LEFT INTO VERMEULEN STREET, DROP OFF, PROCEED STRAIGHT AND TURN LEFT INTO BEATRIX STREET, DROP OFF, TURN RIGHT INTO DR SAVAGE ROAD, DROP OFF, PROCEED AND TURN RIGHT INTO BLOED STREET, DROP OFF, PROCEED AND TURN RIGHT INTO BLOED STREET MAIN TAXI RANK, DROP OFF AND LOAD.

RETURN:

FROM BLOED MAIN TAXI RANK, LOAD, TURN RIGHT INTO BLOED STREET, TURN RIGHT INTO DF MALAN ROAD, TURN LEFT INTO R80, PROCEED STRAIGHT INTO COMMISSIONER STREET, PROCEED AND TURN RIGHT INTO BUITERKANT STREET, PROCEED AND TURN LEFT IINTO RIETGAT MAIN TAXI RANK. DROP OFF.

7.1.1.1 RIET-GAT TAXI RANK (MABOPANE) (Origin), PRETORIA BLOED STREET RETAIL PARK MAIN TAXI RANK (Destination) - GPTSH(SOLLDTA)3505.A3(1001KJ1001MX00056713)ALTERNATIVE : FROM RIETGAT MAIN TAXI RANK, LOAD, TURN RIGHT INTO BUITERKANT STREET, PROCEED AND TURN LEFT INTO COMMISIONER STREET, PROCEED UNTIL R80, PROCEED STRAIGHT AND TURN RIGHT INTO DF MALAN ROAD, TURN LEFT INTO BOOM STREET, OFFLOAD, TURN RIGHT INTO SCHURBAT STREET, DROP OFF ONLY, TURN LEFT INTO VERMEULEN STREET, OFFLOAD, PROCEED AND TURN LEFT INTO BEATRIX STREET, OFFLOAD, PROCEED AND TURN LEFT INTO PROES STREET, OFFLOAD, TURN RIGHT INTO DU TOIT STREET, OFFLOAD, PROCEED STRAIGHT AND JOIN BLOED STREET, TURN RIGHT INTO BLOED STREET MAIN TAXI

3

RANK. DROP OFF AND LOAD.

RETURN :

FROM BLOED MAIN TAXI RANK, LOAD, TURN RIGHT INTO BLOED STREET, TURN RIGHT INTO DF MALAN ROAD, TURN LEFT INTO R80, PROCEED STRAIGHT INTO COMMISSIONER STREET, PROCEED AND TURN RIGHT INTO BUITERKANT STREET, PROCEED AND TURN LEFT IINTO RIETGAT MAIN TAXI RANK. DROP OFF.

7.1.1.1 RIET-GAT TAXI RANK (MABOPANE) (Origin), PRETORIA BELLE OMBRE MAIN TAXI RANK (Destination) -GPTSH(SOLLDTA)3506(1001KJ1001R800056714)FROM RIETGAT MAIN TAXI RANK, LOAD, TURN RIGHT INTO BUITERKANT STREET, PROCEED AND TURN LEFT INTO COMMISIONER STREET, PROCEED STRAIGHT INTO R80, OFF RAMP AND TURN LEFT INTO BREMMER STREET, OFFLOAD, PROCEED AND TURN LEFT INTO MOOT STREET, OFFLOAD, TURN RIGHT INTO DF MALAN ROAD, OFFLOAD, PROCEED AND TURN LEFT INTO BOOM STREET, OFFLOAD, PROCEED AND TURN LEFT INTO PORTGITER STREET, OFFLOAD, PROCEED AND TURN RIGHT INTO BELLE OMBRE PLAZA MAIN TAXI RANK, DROP OFF AND LOAD.

RETURN :

FROM BELLE OMBRE PLAZA MAIN TAXI RANK, LOAD, PROCEED STRAIGHT INTO SCHUBARD STREET, TURN RIGHT INTO BLOED STREET, PROCEED AND TURN RIGHT INTO DF MALAN ROAD, PROCEED AND TURN LEFT INTO R80, PROCEED STRAIGHT INTO COMMISSIONER STREET, OFFLOAD, PROCEED AND TURN RIGHT INTO BUITERKANT STREET, OFFLOAD, PROCEED AND TURN LEFT INTO RIETGAT MAIN TAXI RANK.

7.1.1.1 RIET-GAT TAXI RANK (MABOPANE) (Origin), BELLE OMBRE STATION MAIN TAXI RANK (Destination) -GPTSH(SOLLDTA)3506.A1(1001KJ1001RA00056715)ALTERNATIVE: FROM RIETGAT MAIN TAXI RANK, LOAD, TURN RIGHT INTO BUITERKANT STREET, PROCEED AND TURN LEFT INTO COMMISIONER STREET, PROCEED STAIGHT INTO R80, OFF RAMP AND TURN LEFT INTO BREMMER STREET, OFFLOAD, PROCEED AND TURN LEFT INTO MOOT STREET, OFFLOAD, TURN RIGHT INTO DF MALAN ROAD, OFFLOAD, PROCEED AND TURN LEFT INTO BOOM STREET, OFFLOAD, PROCEED AND TURN LEFT INTO COWIE STREET, PROCEED AND TURN RIGHT INTO BELLE OMBRE STATION MAIN TAXI RANK, DROP OFF AND LOAD.

RETURN:

FROM BELLE OMBRE MAIN TAXI RANK, LOAD, TURN LEFT INTO COWIE STREET, TURN RIGHT INTO BLOED STREET, PROCEED AND TURN RIGHT INTO DF MALAN ROAD, TURN LEFT INTO MABOPANE HIGH-WAY (R80), PROCEED STAIGHT INTO COMMISIONER STREET, OFFLOAD, PROCEED AND TURN RIGHT INTO BUITERKANT STREET, OFFLOAD, PROCEED AND TURN LEFT INTO RIETGAT MAIN TAXI RANK, DROP OFF AND LOAD.

7.1.1.1 RIET-GAT TAXI RANK (MABOPANE) (Origin), PRETORIA BLOED STREET RETAIL PARK MAIN TAXI RANK (Destination) - GPTSH(SOLLDTA)3507(1001KJ1001MX00056716)FROM RIETGAT MAIN TAXI RANK, LOAD, TURN RIGHT INTO BUITERKANT STREET, PROCEEED AND TURN LEFT INTO COMMISIONER STREET, PROCEED STRAIGHT INTO R80, TURN LEFT INTO MOPANE ROAD, TURN RIGHT INTO SOUTPAN ROAD (M35), OFFLOAD, PROCEEED TO ONDERSTERPOORT HOSPITAL, OFFLOAD, TURN LEFT INTO R566, PROCEED AND TURN RIGHT INTO M1 SOUTH, PROCEED TO PRETORIA ROAD, DROP OFF AND LOAD, PROCEED AND TURN RIGHT INTO PAUL KRUGER STREET, OFFLOAD AND LOAD, TURN LEFT INTO BOOM STREET, OFFLOAD, TURN RIGHT INTO PRINSLOO STREET, OFFLOAD, TURN RIGHT INTO BLOED STREET, PROCEED AND TURN RIGHT INTO BLOED STREET MAIN TAXI RANK, DROP OFF AND LOAD.

RETURN:

FROM BLOED STREET MAIN TAXI RANK, LOAD, TURN RIGHT INTO BLOED STREET, TURN RIGHT INTO PAUL KRUGER STREET, PROCEED STRAIGHT INTO MANSFIELD ROAD OR PAULKRUGER STREET, OFFLOAD, PROCEED AND STRAIGHT INTO DF MALAN ROAD, TURN LEFT INTO R566, TURN RIGHT INTO M35 (SOUTPAN ROAD), OFFLOAD, TURN LEFT INTO MOPANE ROAD, OFFLOAD, TURN RIGHT INTO COMMISIONER STREET, OFFLOAD, PROCEED AND TURN RIGHT INTO BUITERKANT STREET, OFFLOAD, PROCEED AND TURN LEFT INTO RIETGAT MAIN TAXI RANK.

7.1.1.1 RIET-GAT TAXI RANK (MABOPANE) (Origin), PRETORIA BLOED STREET RETAIL PARK MAIN TAXI RANK (Destination) - GPTSH(SOLLDTA)3507.A1(1001KJ1001MX00056717)ALTERNATIVE: FROM RIETGAT MAIN TAXI RANK, LOAD, TURN RIGHT INTO BUITERKANT STREET, PROCEEED, TURN LEFT INTO COMMISIONER STREET, PROCEED STRAIGHT INTO R80, TURN LEFT INTO MOPANE ROAD, TURN RIGHT INTO SOUTPAN ROAD (M35), OFFLOAD, PROCEED TO ONDERSTERPOORT HOSPITAL, OFFLOAD, TURN LEFT INTO R556, PROCEED AND TURN RIGHT INTO M1, PROCEED AND PASS PRETORIA ROAD, DROP OFF AND LOAD, PROCEED AND TURN RIGHT INTO PAUL KRUGER STREET, DROP OFF AND LOAD, PROCEED AND TURN LEFT INTO VERMEULIN STREET, OFFLOAD, TURN LEFT INTO VAN DER WALT STREET, OFFLOAD, TURN RIGHT INTO BOOM STREET, OFFLOAD, TURN RIGHT INTO PRINSLOO STREET, OFFLOAD, PROCEED AND TURN RIGHT INTO BLOED STREET RETAIL PARK MAIN TAXI RANK, DROP OFF AND LOAD.

RETURN:

FROM BLOED STREET MAIN TAXI RANK, LOAD, TURN RIGHT INTO BLOED STREET, TURN RIGHT INTO PAUL KRUGER STREET, PROCEED STRAIGHT INTO MANSFIELD ROAD OR PAUL KRUGER STREET, PROCEED STRAIGHT INTO DF MALAN ROAD, TURN LEFT INTO R566, TURN RIGHT INTO M35 SOUTPAN ROAD, OFFLOAD, TURN LEFT INTO MOPANE ROAD, OFFLOAD, TURN RIGHT INTO COMMISIONER STREET, OFFLOAD, PROCEED AND TURN RIGHT INTO BUITERKANT STREET OFFLOAD, PROCEED AND TURN LEFT INTO RIETGAT MAIN TAXI RANK.

ALTERNATIVE RETURN:

FROM BLOED STREET MAIN TAXI RANK, LOAD, TURN RIGHT INTO BLOED STREET, TURN RIGHT INTO PAUL KRUGER STREET, PROCEED STRAIGHT INTO MANSFIELD ROAD OR PAULKRUGER STREET, PROCEED STRAIGHT INTO DF MALAN ROAD, TURN LEFT INTO R566, PROCEED STRAIGHT AND TURN LEFT INTO R80, PROCEED STRAIGHT INTO COMMISINER STREET, OFFLOAD, TURN RIGHT INTO BUITERKANT STREET, OFFLOAD, PROCEED AND TURN LEFT INTO RIETGAT MAIN TAXI RANK.

7.1.1.2 RIET-GAT TAXI RANK (MABOPANE) (Origin), PRETORIA BLOED STREET RETAIL PARK MAIN TAXI RANK (Destination) - GPTSH(SOLLDTA)3507.A3(1001KJ1001MX00056719)ALTERNATIVE: FROM RIETGAT MAIN TAXI RANK, LOAD, TURN RIGHT INTO BUITEKANT STREET, PROCEED AND TURN LEFT INTO RUTH FIRST ROAD, PROCEED TO BLOCK UU, WW, LKK, LOAD, PROCEED AND TURN LEFT INTO MUTH FIRST ROAD, PROCEED TO BLOCK UU, WW, LKK, LOAD, PROCEED AND TURN LEFT INTO MAD, TURN RIGHT INTO BLOCK XX, LOAD, TURN RIGHT INTO THAPELO KHUNGWANA FUNERAL PARLOUR, LOAD, TURN RIGHT WITHIN BLOCK XX, LOAD, TURN RIGHT INTO THAPELO KHUNGWANA FUNERAL PARLOUR, LOAD, TURN RIGHT WITHIN BLOCK XX AND PROCEED TO WHITE HOUSE, LOAD, PROCEED TO BIG TIME CELL C, LOAD, TURN RIGHT INTO LETLAPENG PASSAGE, LOAD, TURN LEFT NEXT TO MASHIPISANE SHOP, LOAD, TURN RIGHT INTO UMPHOKO STREET, LAOD, TURN RIGHT INTO UMPHAFA STREET, LAOD, TURN LEFT INTO RETHUSASECHABA TUCK SHOP, LOAD, PROCEED TO THANDABANTU TUCK SHOP, LOAD, TURN AT PAULINE TACK SHOP, LOAD, TURN RIGHT INTO M20, TURN LEFT INTO RAD, TURN RIGHT INTO DF MALAN ROAD, TURN LEFT INTO BOOM STREET, OFFLOAD, TURN RIGHT INTO PRINSLOO STREET, OFFLOAD, PROCEED AND TURN RIGHT INTO BLOED STREET MAIN TAXI RANK. OFFLOAD AND LOAD.

RETURN:

FROM BLOED STREET MAIN TAXI RANK, LOAD, TURN RIGHT INTO BLOED STREET, TURN RIGHT INTO DF MALAN ROAD, TURN LEFT INTO R80, PROCEED AND TURN LEFT INTO M20 (HEBRON ROAD), TURN LEFT INTO BLOCK XX, OFFLOAD, TURN RIGHT INTO THAPELO KHUNGWANA FUNERAL PARLOUR, OFFLOAD, TURN RIGHT AND PROCEED STRAIGHT TO WHITE HOUSE, OFFLOAD, PROCEED TO BIG TIME CELL C, OFFLOAD, TURN RIGHT AND TURN LEFT INTO LETLAPENG, OFFLOAD, TURN LEFT NEXT TO MASHIPISANE SHOP, OFFLOAD, TURN RIGHT INTO UMPHOKO STREET, OFFLOAD, TURN RIGHT INTO UMPHAFA STREET, OFFLOAD, TURN LEFT AND RIGHT INTO RETHUSASECHABA TUCK SHOP, OFFLOAD, PROCEED TO THANDABANTU TUCK SHOP OFFLOAD, MAKE A U-TURN TURN AT PAULINE TACK SHOP, TURN LEFT INTO M20, PROCEED AND TURN RIGHT INTO BLCKS UU AND WW, PROCEED STRAIGHT INTO BUITEKANT STREET, PROCEED AND CROSS COMMISSIONER STREET, PROCEED AND TURN LEFT INTO RIETGAT MAIN TAXI RANK. OFFLOAD AND LOAD.

7.1.1.2 SOSHANGUVE RIETGAT MAIN TAXI RANK (Origin), SOSHANGUVE BLOCK NN (Destination) -GPTSH(SOLLDTA)3508(1001OK10020200056720)FROM SOSHANGUVE RIETGAT MAIN TAXI RANK, LOAD, TURN LEFT INTO BUITEKANT STREET, PROCEED AND TURN LEFT INTO MASHAMAITE ROAD, TURN RIGHT INTO BUS DEPOT ROAD, TURN LEFT INTO BLOCK NN, DROP OFF AND LOAD,

RETURN

FROM SOSHANGUVE BLOCK NN, LOAD, TURN RIGHT INTO LUCAS MANGOPE HIGH-WAY, DROP OFF AND LOAD, TURN RIGHT INTO BUITEKANT STREET, TURN RIGHT INTO SOSHANGUVE RIETGAT MAIN TAXI RANK.

7.1.1.2 SOSHANGUVE RIETGAT MAIN TAXI RANK (Origin), SOSHANGUVE APLA SECTION (Destination) -GPTSH(SOLLDTA)3509(10010K10021000056721)FROM RIETGAT MAIN TAXI RANK, LOAD, TURN LEFT INTO BUITEKANT STREET, PROCEED STRAIGHT TO BLOCK IA AND FF, DROP OFF AND LOAD, PROCEED TO BLOCK LL AND GG, DROP OFF AND LOAD, PROCEED TO BLOCK JJ AND HH, DROP OFF AND LOAD, TURN LEFT INTO BLOCK JJ, PROCEED STRAIGHT UNTIL SOSHANGUVE APLA SECTION, DROP OFF AND LOAD,

RETURN BACK USING THE SAME ROUTE

7.1.1.2 RIET-GAT TAXI RANK (MABOPANE) (Origin), SOSHANGUVE BLOCK F, G AND H. (TRANSFER) (Destination) -GPTSH(SOLLDTA)3511(1001KJ10020W00056722)3511 FROM REITGAT MAIN TAXI RANK, LOAD, TURN RIGHT INTO BUITERKANT STREET, DROP OFF AND LOAD, TURN LEFT INTO GARDEN CENTER ROAD, OFFLOAD AND LOAD, PROCEED BETWEEN BLOCK AA AND F, OFFLOAD AND LOAD, TURN LEFT INTO TOTAL GARAGE ROAD, OFFLOAD AND LOAD, TURN RIGHT INTO HALALA ROAD, DROP OFF AND LOAD, PROCEED AND TURN RIGHT INTO COLLEGE ROAD, PROCEED UNTIL TRANSFER, OFFLOAD AND LOAD.

RETURN BACK THE SAME ROUTE

7.1.1.2 RIET-GAT TAXI RANK (MABOPANE) (Origin), SOSHANGUVE BLOCK F, G AND H. (TRANSFER) (Destination) -GPTSH(SOLLDTA)3512(1001KJ10020W00056726)FROM SOSHANGUVE REITGAT MAIN TAXI RANK, LOAD, PROCEED STRAIGHT INTO CARAVAN ROAD, TURN LEFT INTO SOSHANGUVE BLOCK BB, PROCEED ACROSS FOURWAY STOP, PROCEED INTO BLOCK DD, OFFLOAD AND OFFLOAD, PROCEED AND MAKE A U-TURN AT CIRCLE, OFFLOAD AND LOAD.

RETURN USING SAME ROUTE:

3512.A1 ALTERNATIVE:A1

FROM SOSHANGUVE RIETGAT MAIN TAXI RANK, LOAD, PROCEED STRAIGHT INTO CARAVAN ROAD, OFFLOAD AND LOAD, TURN LEFT BETWEEN BLOCK BB AND DD, OFFLOAD AND LOAD, TURN RIGHT INTO BLOCK DD, OFFLOAD AND LOAD, PROCEED AND MAKE AU-TURN AT END OF ROAD CIRCLE, DROP OFF AND LOAD,

RETURN

FROM BLOCK DD END OF ROAD CIRCLE, PROCEED AND TURN RIGHT BETWEEN BLOCK DD AND BB, OFFLOAD AND LOAD, PROCEED AND TURN LEFT INTO MASHAMAITE GARAGE ROAD, OFFLOAD AND LOAD, PROCEED AND TURN LEFT INTO BUITERKANT STREET, PROCEED AND TURN RIGHT INTO RIETGAT MAIN TAXI RANK, OFFLOAD AND LOAD.

7.1.1.2 RIET-GAT TAXI RANK (MABOPANE) (Origin), SOSHANGUVE BLOCK P AND Y (Destination) -GPTSH(SOLLDTA)3513(1001KJ10021200056728)FROM SOSHANGUVE RETGAT MAIN TAXI RANK, LOAD, TURN LEFT INTO BUITEKANT STREET, PROCEED AND TURN RIGHT IN TO MASHAMAITE GARAGE ROAD, OFFLOAD AND LOAD, PROCEED AND TURN RIGHT INTO BLOCK SS, OFFLOAD AND LOAD, PROCEED STRAIGHT AND TURN LEFT INTO BLOCK P, OFFLOAD AND LOAD, PROCEED STRAIGHT INTO BLOCK Y, DROP OFF AND LOAD, TURN LEFT WITHIN BLOCK Y, OFFLOAD AND LOAD,

RETURN

FROM SOSHANGUVE BLOCK Y, LOAD, PROCEED INTO BLOCK P, TURN LEFT INTO MASHAMAITE ROAD, OFFLOAD AND LOAD, TURN LEFT INTO BUITERKANT STREET, OFFLOAD AND LOAD, PROCEED AND TURN RIGHT INTO RIETGAT MAIN TAXI RANK, DROP OFF AND LOAD.

7.1.1.2 RIET-GAT TAXI RANK (MABOPANE) (Origin), SOSHANGUVE BLOCK MM (Destination) -GPTSH(SOLLDTA)3514(1001KJ10021300056729)FROM SOSHANGUVE RETGAT MAIN TAXI RANK, LOAD, TURN LEFT INTO BUITEKANT STREET, PROCEED AND TURN RIGHT IN TO MASHAMAITE GARAGE ROAD, OFFLOAD AND LOAD, PROCEED AND TURN RIGHT INTO BLOCK SS, OFFLOAD AND LOAD, PROCEED STRAIGHT AND TURN LEFT INTO BLOCK P, OFFLOAD AND LOAD, PROCEED STRAIGHT INTO BLOCK Y, DROP OFF AND LOAD, TURN LEFT WITHIN BLOCK Y, OFFLOAD AND LOAD, PROCEED STRAIGHT AND TURN LEFT AT INTERSECTION, TURN LEFT INTO BLOCK MM, DROP OFF AND LOAD WITHIN BLOCK MM.

RETURN USING SAME ROUTE (OFFLOAD AND LOAD ALL THE WAY)

- 7.1.1.2 RIET-GAT TAXI RANK (MABOPANE) (Origin), SOSHANGUVE BLOCK KK, R, S, X AND P (Destination) -GPTSH(SOLLDTA)3515(1001KJ10021400056731)FROM RIETGAT MAIN TAXI RANK, LOAD, PROCEED AND TURN LEFT INTO BUITEKANT STREET, TURN RIGHT INTO MASHAMAITE ROAD, PROCEED TO BLOCK KK, OFFLOAD AND LOAD, TURN LEFT INTO BLOCK KK, TURN LEFT INTO SOUTPAN ROAD, PROCEED AND TURN RIGHT BETWEEEN BLOCK S AND R, OFFLOAD AND LOAD, PROCEED AND TURN RIGHT BETWEEN BLOCK R AND X, OFFLOAD AND LOAD, PROCEED AND TURN RIGHT BETWEEEN BLOCK R AND P, OFFLOAD AND LOAD, PROCEED AND CROSS SOUTPAN ROAD, PROCEED STRAIGHT INTO MASHAMAITE ROAD, TURN LEFT INTO BUITEKANT STREET, OFFLOAD AND LOAD, PROCEED AND TURN RIGHT INTO RIETGAT MAIN TAXI RANK.
- 7.1.1.2 RIET-GAT TAXI RANK (MABOPANE) (Origin), SOSHANGUVE BLOCK X (Destination) -GPTSH(SOLLDTA)3516(1001KJ10021500056733)FROM RIETGAT MAIN TAXI RANK, LOAD, TURN LEFT INTO BUITEKANT STREET, TURN RIGHT INTO MASHAMAITE ROAD, OFFLOAD AND LOAD, PROCEED TO BLOCK KK, OFFLAOD AND LOAD, PROCEED AND TURN LEFT INTO M35, PROCEED AND TURN RIGHT BETWEEN BLOCK S AND R, PROCEED STRAIGHT AND ENTER SOSHANGUVE BLOLCK X, PROCEED AND CIRCULATE WITHIN BLOCK X, OFFLOAD AND LOAD,

RETURN WITH THE SAME ROUTE BACK TO RIETGAT TAXI RANK, OFFLOADING AND LOAD ALL THE WAY.

7.1.1.2 RIET-GAT TAXI RANK (MABOPANE) (Origin), SOSHANGUVE BLOCK S AND W (Destination) -GPTSH(SOLLDTA)3517(1001KJ10021600056734)FROM RIETGAT MAIN TAXI RANK, LOAD, PROCEED AND TURN LEFT INTO BUITEKANT STREET, TURN RIGHT INTO MASHAMAITE ROAD, PROCEED TO KK, OFFLOAD AND LOAD, PROCEED AND TURN LEFT INTO SOUTPAN ROAD (M35), OFFLOAD AND LOAD, TURN RIGHT AND PROCEED BETWEEN BLOCK S AND R, OFFLOAD AND LOAD, TURN LEFT BETWEEN BLOCK S AND W,

PROCEED AND TURN RIGHT INTO BLOCK W, OFFLOAD AND LOAD,

RETURN

FROM SOSHANGUVE BLOCK S AND W, LOAD, PROCEED AND TURN RIGHT BETWEEN S AND R, OFFLOAD AND LOAD, PROCEED AND TURN LEFT INTO SOUTPAN ROAD, OFFLOAD AND LOAD, TURN RIGHT INTO MASHAMAITE ROAD, OFFLOAD AND LOAD, TURN RIGHT INTO BUITEKANT ROAD, OFFLOAD AND LOAD, PROCEED AND TURN RIGHT INTO RIETGAT MAIN TAXI RANK, OFFLOAD AND LOAD

7.1.1.3 RIET-GAT TAXI RANK (MABOPANE) (Origin), SOSHANGUVE BLOCK FF, GG AND PP (Destination) -GPTSH(SOLLDTA)3518(1001KJ10021700056735)FROM RIETGAT MAIN TAXI RANK, LOAD, PROCEED AND TURN LEFT INTO BUITEKANT STREET, PROCEED AND TURN RIGHT INTO MASHAMAITE STREET, OFFLOAD AND LOAD, TURN LEFT INTO BLOCK FF, OFFLOAD AND LOAD, PROCEED AND TURN LEFT BETWEEN BLOCK FF AND GG, OFFLOAD AND LAOD, TURN RIGHT INTO BLOCK GG, OFFLOAD AND LOAD, PROCEED AND TURN RIGHT MANGOPE HIGHWAY, PROCEED AND TURN LEFT BETWEEN BLOCK HH AND CHRIS- HANI, OFFLOAD AND LOAD, PROCEED AND TURN RIGHT INTO BLOCK PP, OFFLOAD AND LOAD,

RETURN

FROM SOSHANGUVE CHRIS HANI (BLOCK PP), LOAD, PROCEED TO BLOCK HH, OFFLOAD AND LOAD, TURN LEFT BETWEEN BLOCK HH AND JJ, OFFLOAD AND LOAD, PROCEED STRAIGHT INTO BUITEKANT STREET, OFFLOAD AND LOAD, PROCEED AND TURN RIGHT INTO RIETGAT MAIN TAXI RANK, OFFLOAD AND LOAD.

7.1.1.3 RIET-GAT TAXI RANK (MABOPANE) (Origin), SOSHANGUVE BLOCK T AND V (Destination) -GPTSH(SOLLDTA)3519(1001KJ10021800056736)FROM RIETGAT MAIN TAXI RANK, LOAD, PROCEED AND TURN LEFT INTO BUITEKANT STREET, PROCEED AND TURN RIGHT INTO MASHAMAITE STREET, PROCEED AND TURN LEFT INTO SOUTPAN ROAD, PROCEED STRAIGHT UNTIL STOOTSKOOL, OFFLOAD AND LOAD, TURN RIGHT INTO HAMMANSKRAAL ROAD, TURN LEFT INTO BLOCK T, OFFLOAD AND LOAD, PROCEED AND TURN RIGHT INTO BLOCK V, OFFLOAD AND LOAD,

RETURN

FROM SOSHANGUVE BLOCK V, PROCEED AND TURN RIGHT INTO HAMMANSKRAAL ROAD, PROCEED AND TURN LEFT INTO BLOCKS W, R, X, Y, P, S, MM, OFFLOAD AND LOD, TURN RIGHT INTO SOUTPAN ROAD, TURN LEFT INTO MASHAMAITE ROAD, PROCEED STRAIGHT AND TURN RIGHT INTO RIETGAT MAIN TAXI RANK, OFFLOAD AND LOAD, ALL THE WAY.

7.1.1.3 RIET-GAT TAXI RANK (MABOPANE) (Origin), SOSHANGUVE BLOCK T AND V (Destination) -GPTSH(SOLLDTA)3520(1001KJ10021800056737)FROM RIETGAT MAIN TAXI RANK, LOAD, TURN LEFT INTO BUITEKANT STREET, PROCEED AND TURN RIGHT INTO MASHAMAITE ROAD, PROCEED STRAIGHT UNTIL BLOCK DD CROSSROAD, TURN LEFT INTO BLOCK FF OUTLINE, PROCEED AND TURN RIGHT INTO HAMMANSKRAL ROAD, PROCEED AND TURN LEFT INTO BLOCK T, OFFLOAD AND LOAD, PROCEED AND TURN RIGHT INTO BLOCK V, PROCEED AND TURN RIGHT INTO HAMMANSKRAAL ROAD,

RETURN

ROM SOSHANGUVE BLOCK V, PROCEED AND TURN RIGHT INTO HAMMANSKRAAL ROAD, PROCEED AND TURN LEFT INTO BLOCKS W, R, X, Y, P, S, MM, OFFLOAD AND LOD, TURN RIGHT INTO SOUTPAN ROAD, TURN LEFT INTO MASHAMAITE ROAD, PROCEED STRAIGHT AND TURN RIGHT INTO RIETGAT MAIN TAXI RANK, OFFLOAD AND LOAD, ALL THE WAY.

- 7.1.1.3 RIET-GAT TAXI RANK (MABOPANE) (Origin), SOUTPAN TEMPORARY ALLOCATED TAXI RANK (Destination) -GPTSH(SOLLDTA)3521(1001KJ10021900056738)FROM RIETGAT MAIN TAXI RANK, LOAD, PROCEED AND TURN LEFT INTO BUITEKANT STREET, PROCEED AND TURN RIGHT INTO MASHAMAITE ROAD, PROCEED STRAIGHT UNTIL BLOCK DD CROSSROAD, TURN LEFT INTO BLOCK FF OUTLINE, PROCEED AND TURN RIGHT INTO HAMMANSKRAL ROAD, TURN LEFT INTO M35, PROCEED STRAIGHT UNTIL SOUTPAN TRADING STORE, OFFLOAD AND LOAD, TURN RIGHT INTO SOSHANGUVE SOUTPAN SECTION, PROCEED TO SOUTPAN TEMPORARY ALLOCATED TAXI RANK, DROP OFF AND LOAD. RETURN USING SAME ROUTE:
- 7.1.1.3 RIET-GAT TAXI RANK (MABOPANE) (Origin), GA-RANKUWA MAIN TAXI RANK (Destination) -GPTSH(SOLLDTA)3522(1001KJ10021A00056739)FROM RIETGAT MAIN TAXI RANK, LOAD, TURN RIGHT INTO BUITERKANT STREET, PROCEED AND TURN RIGHT INTO COMMISIONER STREET, PROCEED UNTIL WALTER GARAGE, TURN LEFT BETWEEN BLOCK A AND B, DROP OFF ONLY, PROCEED INTO GARANKUWA ZONE 16, PROCEED TO RAMOGODU SECTION, OFFLOAD, TURN LEFT INTO TAILUS STATION, OFFLOAD, PROCEED AND TURN RIGHT INTO HOSPITAL ROAD, OFFLOAD, PROCEED AND TURN LEFT INTO GEORGE MOKHARI HOSPITAL MAIN TAXI RANK, DROP OFF AND LOAD.

RETURN BACK THE SAME ROUTE.

- 7.1.1.3 RIET-GAT TAXI RANK (MABOPANE) (Origin), GA-RANKUWA GEORGE MUKHARI HOSPITAL TAXI RANK (Destination) - GPTSH(SOLLDTA)3522.A1(1001KJ1001ON00056740)ALTERNATIVE: FROM RIETGAT MAIN TAXI RANK, LOAD, TURN RIGHT INTO BUITERKANT STREET, PROCEED AND TURN RIGHT INTO COMMISIONER STREET, PROCEED UNTIL WALTER GARAGE, TURN LEFT BETWEEN BLOCK A AND B, PROCEED UNTIL OLD BUS TERMINUS, TURN LEFT AND PROCEED AND PROCEED AND TURN RIGHT INTO LOVEDAY STREET AT TRAFFIC CIRCLE, TURN LEFT INTO MORULA SUN ROAD, PROCEED TO HEBRON ROAD, DROP OFF ONLY, PROCEED AND TURN LEFT INTO OK SHOPPING CENTRE, DROP OFF ONLY, PROCEED STRAIGHT AND JOIN GEORGE MOKHARI ROAD, PROCEED STRAIGHT AND TURN LEFT INTO GEORGE MOKHARI HOSPITAL MAIN TAXI RANK. DROP OFF AND LOAD, RETURN BACK USING SAME ROUTE.
- 7.1.1.3 RIET-GAT TAXI RANK (MABOPANE) (Origin), Ga-Rankuwa Hospital (Ga-Rankuwa) (Destination) -GPTSH(SOLLDTA)3522.A2(1001KJ1000MP00056741)ALTERNATIVE: FROM REITGAT MAIN TAXI RANK, LOAD, TURN RIGHT INTO BUITERKANT STREET, TURN RIGHT INTO RUTH FIRST ROAD, TURN LEFT INTO M17, PROCEED STRAIGHT AND TURN RIGHT INTO GEORGE MOKHARI ROAD, PROCEED AND TURN RIGHT INTO GEORGE MOKHARI MAIN TAXI RANK ENTER MAIN TAXI RANK, DROP OFF AND LOAD,

RETURN BACK USING THE SAME ROUTE.

7.1.1.3 RIET-GAT TAXI RANK (MABOPANE) (Origin), SOSHANGUVE EXTENSION 10 (Destination) -GPTSH(SOLLDTA)3523(1001KJ10021B00056742)FROM REITGAT MAIN TAXI RANK, LOAD, TURN RIGHT INTO BUITEKANT STREET, TURN RIGHT INTO RUTH FIRST ROAD, TURN LEFT INTO M17, TURN LEFT INTO BLOCK TT SHOPPING COMPLEX, PROCEED TO REFITLHILEPELE PRIMARY SCHOOL, OFFLOAD AND LOAD, TURN RIGHT INTO COLLEN TAVERN, OFFLOAD AND LOAD, TURN LEFT INTO MADIBA PRIMARY SCHOOL, OFFLOAD AND LOAD, PROCEED AND PASS DITAUNG SECTION NEXT TO ZCC CHURCH, TURN RIGHT INTO EXTENTION 3, OFFLOAD AND LOAD, PROCEED STRAIGHT UNTIL M20 CROSS ROAD, TURN RIGHT INTO KOPANONG RAILWAY STATION, DROP OFF AND LOAD, TURN RIGHT INTO SOSHANGUVE EXTENTION 4, DROP OFF AND LOAD, PROCEED TO PHOMOLONG STATION, OFFLOAD AND LOAD, TURN LEFT INTO M20, PROCEED UNTIL SOSHANGUVE EXTENTION 5, DROP OFF AND LOAD, TURN LEFT INTO SOSHANGUVE EXTENTION 9, DROP OFF AND LOAD, TURN RIGHT INTO EXTENTION 10, DROP OFF AND LOAD, PROCEED STRAIGHT AND PASS TUMISANG DAY CARE CENTRE, PROCEED TO BOIPELO DAY CARE CENTRE, DROP OFF AND LOAD, PROCEED TO KGETHEGO DAY CARE CENTRE, DROP OFF AND LOAD, PROCEED TO AYANDA PRIMARY SCHOOL OFFLOAD AND LOAD, PROCEED TO NEW SOUTH AFRICA HARDWARE, OFFLOAD AND LOAD, TURN LEFT INTO SOSHANGUVE EXTENTION 2, OFFLOAD AND LOAD, PROCEED AND TURN RIGHT INTO ITUMELENG PRIMARY SCHOOL ROAD, DROP OFF AND LOAD, TURN LEFT INTO SEKHIKHUNI STREET, PROCEED STRAIGHT AND JOIN M17, DROP OFF AND LOAD,

RETURN BACK THE SAME ROUTE

7.1.1.3 RIET-GAT TAXI RANK (MABOPANE) (Origin), SOSHANGUVE EXTENTION 10, 12 AND 13 (Destination) -GPTSH(SOLLDTA)3523.A1(1001KJ10021C00056744)ALTERNATIVE: FROM RIETGAT MAIN TAXI RANK, LOAD, TURN RIGHT INTO BUITERKANT STREET, TURN RIGHT INTO RUTH FIRST STREET, OFFLOAD AND LOAD, TURN LEFT INTO M17, OFFLOAD AND LOAD, PROCEED STRAIGHT BETWEEN BLOCK TT AND EXTENTION 1, OFFLOAD AND LOAD, PROCEED AND TURN LEFT IKNTO HEBRON ROAD, OFFLOAD AND LOAD, TURN LEFT INTO EXTENTION 13 AND 12, DROP OFF AND LOAD, PROCEED AND TURN LEFT INTO EXTENTION 10, DROP OFF AND LOAD, PROCEED AND TURN RIGHT INTO KGETHEGO DAY CARE CENTRE ROAD, OFFLOAD AND LOAD, PROCEED TO AYANDA DAY CARE CENTRE, OFFLOAD AND LOAD, RETURN BACK USING THE SAME ROUTE.

7.1.1.3 RIET-GAT TAXI RANK (MABOPANE) (Origin), SOSHANGUVE EXTENTION 1 (Destination) -GPTSH(SOLLDTA)3523.A2(1001KJ10021D00056745)ALTERNATIVE: FROM RIETGAT MAIN TAXI RANK, LOAD, TURN RIGHT INTO BUITERKANT STREET, TURN RIGHT INTO RUTH FIRST ROAD, TURN LEFT INTO M17, TURN RIGHT AT FOURWAY STOP, PROCEED AND ENTER EXTENTION 1, DROP OFF AND LOAD, RETURN: FROM SOSHANGUVE EXTENSION 1, LOAD, PROCEED STRAIGHT INTO HEBRON ROAD, OFFLOAD AND LOAD, PROCEED AND TURN LEFT INTO M17, PROCEED AND TURN RIGHT INTO RUTH FIRST ROAD, PROCEED AND TURN LEFT INTO BUITEKANT STREET, PROCEED AND TURN LEFT INTO RIETGAT MAIN TAXI RANK,

7.1.1.4 RIET-GAT TAXI RANK (MABOPANE) (Origin), WONDERBOOM STATION MAIN TAXI RANK (Destination) -GPTSH(SOLLDTA)3524(1001KJ1001U300056747)FROM RIETGAT MAIN TAXI RANK, LOAD, TURN RIGHT INTO BUITERKANT STREET, TURN LEFT INTO COMMISIONER STREET, OFF- RAMP INTO R566 (ROSSLYN ROAD), TURN RIGHT INTO WILLEM KRUYWAGEL ROAD, DROP OFF AND LOAD, PROCEED AND TURN LEFT INTO DAAN DEWAT NEL ROAD, OFFLOAD AND LOAD, PROCEED AND TURN LEFT INTO GERRIET MARITZ STREET,

OFFLOAD AND LOAD, PROCEED AND TO OK SHOPPING COMPLEX, OFFLOAD AND LOAD, PROCEED INTO GERITZ MARITZ STREET, OFFLOAD AND LOAD, TURN RIGHT INTO KOOS DELAREY STREET, OFFLAOD AND LOAD, TURN LEFT INTO RACHEL- DE BEER STREET, DROP OFF AND LOAD, PROCEED UNTIL WONDERBOOOM STATION MAIN TAXI RANK, DROP OFF AND LOAD.

RETURN:

FROM WONERBOOM MAIN TAXI RANK, LOAD, TURN RIGHT INTO RACHEL DE-BEER STREET, TURN LEFT INTO KOOS DELAREY ROAD, PROCEED AND TURN RIGHT INTO DAAN DE-WET NEL SREET, TURN LEFT INTO WILLEM KRYWAGEL ROAD, TURN RIGHT AND JOIN R566, PROCEED AND ON RAMP LEFT ONTO R80, PROCED INTO COMMISSIONER STREET, OFFLOAD, TURN RIGHT INTO BUITERKANT STREET, OFFLOAD, PROCEED AND TURN LEFT INTO RIETGAT MAIN TAXI RANK, OFFLOAD AND LAOD,

 7.1.1.4 RIET-GAT TAXI RANK (MABOPANE) (Origin), SOSHANGUVE BLOCK NN (Destination) -GPTSH(SOLLDTA)3512.A1(1001KJ10020200057152)ALTERNATIVE:A1
 FROM SOSHANGUVE RIETGAT MAIN TAXI RANK, LOAD, PROCEED STRAIGHT INTO CARAVAN ROAD, OFFLOAD AND LOAD, TURN LEFT BETWEEN BLOCK BB AND DD, OFFLOAD AND LOAD, TURN RIGHT INTO BLOCK DD, OFFLOAD AND LOAD, PROCEED AND MAKE A U-TURN AT END OF ROAD CIRCLE, DROP OFF AND LOAD,

RETURN

FROM BLOCK DD END OF ROAD CIRCLE, PROCEED AND TURN RIGHT BETWEEN BLOCK DD AND BB, OFFLOAD AND LOAD, PROCEED AND TURN LEFT INTO MASHAMAITE GARAGE ROAD, OFFLOAD AND LOAD, PROCEED AND TURN LEFT INTO BUITERKANT STREET, PROCEED AND TURN RIGHT INTO RIETGAT MAIN TAXI RANK, OFFLOAD AND LOAD.

- 7.1.1.4 SOSHANGUVE RIETGAT MAIN TAXI RANK (Origin), polokwane pick `n pay taxi rank (Pietersburg) (Destination) -GPTSH(SOLLDTA)3525.INP(10010K520AJX10119560)FROM RIETGAT TAXI RANK LOAD, TURN LEFT INTO BUITEKANT STREET, TURN RIGHT INTO MASHMAID STREET, PROCEED STRAIGHT AND TURN LEFT INTO OUTLINE ROAD, PROCEED AND TURN RIGHT INTO LUCAS MANGOPE ROAD, PROCEED STRAIGHT UNTIL HAMMANSKRAAL AND TURN RIGHT INTO SAPS COLLEGE ROAD AND TURN RIGHT INTO R101, TURN LEFT INTO SECOND ROBOTS, PROCEED STRAIGHT AND TURN LEFT INTO NI NORTH, PROCEED STRAIGHT AND PASS MANZOLE, MANTSOLE, OFF RAMP INTO MOKGOPONG, ON R101, PROCEED STRAIGHT ON MOKOPANE ON THABO MBEKI ROAD, PROCEED STRAIGHT ON R101 UNTIL POLOKWANE TURN LEFT INTO BOK STREET PROCEED STRAIGHT AND TURN RIGHT INTO RISSIK STREET,TURN RIGHT INTO PAUL KRUGER STREET UNTIL POLOKWANE PICK'N PAY TAXI RANK DROP OFF AND LOAD AND RETURN BACK SAME ROUTE TO RIETGAT TAXI RANK.
- 7.1.1.4 SOSHANGUVE RIETGAT MAIN TAXI RANK (Origin), polokwane pick `n pay taxi rank (Pietersburg) (Destination) -GPTSH(SOLLDTA)3525.A1.INP(1001OK520AJX10119561)FROM RIETGAT TAXI RANK LOAD, TURN LEFT INTO BUITEKANT STREET, TURN RIGHT INTO MASHMAID STREET, PROCEED STRAIGHT AND TURN LEFT INTO OUTLINE ROAD, PROCEED AND TURN RIGHT INTO LUCAS MANGOPE ROAD, PROCEED STRAIGHT UNTIL HAMMANSKRAAL, PROCEED STRAIGHT ON LUCAS MANGOPE TURN RIGHT INTO TEMBA SHOPPING COMPLEX AND TURN RIGHT AN DPROCEED STRAIGHT SND TURN LEFT INTO R101, PASS MOKOPONG, PROCEED STRAIGHT ON MOKOPANE ON THABO MBEKI ROAD, PROCEED STRAIGHT ON R101 UNTIL POLOKWANE TURN LEFT INTO BOK STREET PROCEED STRAIGHT AND TURN RIGHT INTO RISSIK STREET, TURN RIGHT INTO PAUL KRUGER STREET UNTIL POLOKWANE PICK'N PAY TAXI RANK DROP OFF AND LOAD AND RETURN BACK SAME ROUTE TO RIETGAT TAXI RANK.
- 7.1.1.4 SOSHANGUVE RIETGAT MAIN TAXI RANK (Origin), polokwane pick `n pay taxi rank (Pietersburg) (Destination) -GPTSH(SOLLDTA)3525.A2.INP(1001OK520AJX10119562)FROM RIETGAT TAXI RANK LOAD, TURN LEFT INTO BUITEKANT STREET, TURN LEFT INTO COMMISIONER STREET, TURN LEFT INTI MOPANE STREET TUTN LEFT INTO ROOIVAAL ROAD, TURN LEFT INTO BUILT ROAD, TURN LEFT INTO LESHOF ROAD, TURN LEFT INTO WARMBATH ROAD TURN LEFT INTO MARRY HILL ROAD, TURN LEFT INTO N1 NORTH, PROCEED STRAIGHT INTO POLOKWANE PICK'N PAY TAXI RANK AND RETURN BACK SAME ROUTE TO RIETGAT TAXI RANK.
- 7.1.1.4 SOSHANGUVE RIETGAT MAIN TAXI RANK (Origin), Giyani Taxi Rank (Destination) -GPTSH(SOLLDTA)3526.INP(10010K520AJX10119563)FROM RIETGAT TAXI RANK LOAD, TURN TURN LEFT INTO BUITEKANT STREET, TURN RIGHT INTO MASHMAID STREET, PROCEED STRAIGHT AND TURN LEFT INTO OUTLINE ROAD, PROCEED AND TURN RIGHT INTO LUCAS MANGOPE ROAD, PROCEED STRAIGHT UNTIL HAMMANSKRAAL AND TURN RIGHT INTO SAPS COLLEGE ROAD AND TURN RIGHT INTO R101, TURN LEFT INTO SECOND ROBOTS, PROCEED STRAIGHT AND TURN LEFT INTO N1 NORTH, PROCEED STRAIGHT AND PASS MANZOLE, MANTSOLE, OFF RAMP INTO MOKGOPONG, ON R101, PROCEED STRAIGHT ON MOKOPANE ON THABO MBEKI ROAD,PROCEED STRAIGHT ON R101 UNTIL POLOKWANE, PROCEED STRAIGHT IN GROBLER STREET, TURN LEFT INTO MOEKETSI ROAD, PROCEED STRIGHT INTO MAPALOLE AND PROCEED STRAIGHT INTO MAPAPATI VILLAGE, TURN RIGHT INTO GIYANE TAXI RANK LOFF LOAD AND LOAD AND RETURN BACK SAME ROUTE TO RIETGAT TAXI RANK.

7.1.1.4 SOSHANGUVE RIETGAT MAIN TAXI RANK (Origin), Kwamhlanga NU (Kwamahlanga) (Destination) -GPTSH(SOLLDTA)3527(10010K8201D510119564)3527 FROM RIETGAT TAXI RANK LOAD TURN RIGHT INTO BUITEKANT STREET TURN LEFT INTO COMMISIONER TURNLEFT INTO MOPANE ROAD, TURN RIGHT INTO M35 SOUTPAN ROAD, TRUN LEFT INTO ROOIVAAL ROAD, TURN LEFT INTI WARMBATH ROAD, TURN LEFT INTO VAALMASDAL ROAD AND PASS VAALMANSDAL MILITARY BASE, PROCEED STRAIGHT AND TURN RIGHT INTO 573 ROAD MOLOTO ROAD, PROCEED STRAIGHT AND PASS MOLOTO PROCEED AND TURN INTO KWAMHLANGA TAXI RANK FROP OFF AND LOAD AND RETURN BACK SAME ROUTE TO RIETGAT TAXI RANK.

1) AOGPGP0127926 2) BF NTANJANA 4909185523089		 262 BLOCK DD, SOSHANGUVE, PRETORIA, 0152		
6		Pretoria Mabopane Pietersburg Taxi Association		
 4) not available 6) 	New OL	,	21 (Seating) e Number:	GPGTSHW925 (22 Aug 2019)

7.1.) Proposed List of Routes

7.1.1.) Minibus taxi-type service

- 7.1.1.1. Dairy Mall (Bosmam Str) (Origin), Pietersburg Industrial (Pietersburg) (Destination) -GPTSH(PMPTA)2701(1000L052083S10138202)FROM DAIRY MALL CENTRE TURN INTO BOSMAN STREET & RIGHT INTO SCHOEMAN STREET, TURN LEFT INTO N1 NORTH FREEWAY & PRCEED STRAIGHT, TURN LEFT INTO NABOOMSPRUIT, DRIVE THROUGH N1 TO MOKOPANE (POTGIETERSRUS). PASS MOKOPANE TOWN TO POLOKWANE ON N1 STILL. INTO GROBELAAR STREET, TURN LEFT INTO DAHL ST & RIGHT INTO EXCELSIOR ST, OFFLOAD & PROCEED ON THE SAME STREET, TURN RIGHT INTO PRESIDENT KRUGER ST TO THE RANK TO OFFLOAD. BACK ON THE SAME ROUTE TO PRETORIA & RIGHT INTO STORMVOEL RD (M8). LEFT INTO C.R. SWART HIGHWAY & TURN RIGHT INTO M5 SOUTPANBURG RD, PROCEED STRAIGHT INTO BLOED ST, TURN LEFT INTO ANDRIES ST & RJGHT INTO SCHEIDING ST, TURN RIGHT INTO BOSMAN ST & LEFT INTO THE DAIRY MALL CENTRE TAXI RANK. THE PURPOSE FOR DRIVING THROUGH THE STREETS IS TO OFFLOAD.
- 7.1.1.2. BOSMAN STREET/ DAIRY MALL TAXI RANK (Origin), Komatipoort (Komatiepoort) (Destination) -GPTSH(PMPTA)2723(1001XR8201E110141488)BOSMAN (DAIRY MALL TAXI RANK) - KOMATIPOORT KOMATIPOORTFROM DAIRY MALL CENTRE TURN LEFT INTO BOSMAN STREET AND RIGHT INTO SCHOEMAN STREET, PROCEED STRAIGHT INTO N4 PASS THE FOLLOWING TOWNS BROKONSPRUIT, WITBANK, MIDDLEBURG, BELFAST, WATERVAL BOVEN, NELSPRUIT ,KWANYAMAZANE, MATSULU, MALELANE & HECTORSPRUIT INTO KOMATIPOORT TURN LEFT INTO THE TAXI RANK. RETURN TO PRETORIA ON THE SAME ROUTE.
- 7.1.1.3. BOSMAN STREET/ DAIRY MALL TAXI RANK (Origin), DAVEYTON MAIN TAXI RANK (Destination) -GPTSH(PMPTA)2909(1001XR1001K010141489)BOSMAN (DAIRY MALL TAXI RANK)DAVEYTON START AT DAIRY MALL CENTRE SITUATED ON C/O BOSMAN STREET AND JACOB MARE STREET. DRIVE INTO BOSMAN STREET TURN RIGHT INTO JACOB MARE STREET THEN TURN RIGHT AGAIN INTO ANDRIES STREET. TURN RIGHT INTO VAN BOESHOTEN AVENUE, PROCEED INTO R21 (JAN SMUTS HIGHWAY). OFF-RAMP INTO R23 (OLIFANTSFORNTEIN ROAD), TURN INTO ELMA STREET, BIRCH ROAD, M32 ZESFONTEIN ROAD, PRETORIA ROAD, GERDENHUIS ROAD, KERK STREET, LURIE ROAD, TUNTON ROAD, EISLEN STREET INTO DAVEYTON TAXI RANK. BACK TO PRETORIA ON THE SAME ROUTE INTO V/D WALT ST INTO BLOED ST TURN LEFT INTO ANDRIES ST. TURN RIGHT INTO SCHEIDING ST THEN RIGHT INTO BOSMAN ST & LEFT INTO DAIRY MALL TAXI RANK.
- 7.1.1.4. MABOPANE STATION MAIN TAXI RANK (Origin), Rustenburg Taxi Rank(Rustenburg) (Destination) -GPTSH(PMPTA)2722(1001T96000YJ10141490)FROM MABOPANE STATION INTO M17 TURN LEFT INTO HOSPITAL ROAD THEN RIGHT INTO R566. TURN LEFT INTO R512 THEN RIGHT INTO N4 FREEWAY TO THE WEST, OFFRAMP ON R24 TO THE RIGHT THEN TURNS LEFT INTO NELSON MANDELA DRIVE. DRIVE THROUGH THE TOWN ON THAT STREET TURN RIGHT INTO BETHLEHEM DRIVE THEN TURN LEFT INTO THE RANK AND OFFLOAD.

RETURN TO MABOPANE: - TURN LEFT INTO BETHLEHEM DRIVE THEN RIGHT INTO OLIVER TAMBO DRIVE. TURN RIGHT INTO BOSCH STREET, TURN LEFT INTO FATIMA BAYAT DRIVE AND TURN RIGHT INTO R24 TO KRUGERSDORP. TURN LEFT INTO N4 TO THE EASTERN DIRECTION. OFFRAMP TO R512 THEN TURN RIGHT INTO 566. TURN LEFT INTO HOSPITAL ROAD THEN RIGHT INTO M17 TO MABOPANE STATION TAXI RANK.

7.1.1.5. MABOPANE STATION MAIN TAXI RANK (Origin), polokwane pick `n pay taxi rank (Pietersburg) (Destination) -GPTSH(PMPTA)2721(1001T9520AJX10141809)MABOPANE PIETERSBURG FROM MABOPANE TO HAMMANSKRAAL TURN LEFT INTO R101 TO PIENAARSRIVIER TO JOIN N1 TO THE NORTH & PRCEED STRAIGHT, TURN LEFT INTO NABOOMSPRUIT, DRIVE THROUGH N1 TO MOKOPANE (POTGIETERSRUS). PASS MOKOPANE TOWN TO POLOKWANE [VEHICLE MAY USE N1 FREEWAY PENDING ON PASENGERS OFFLOADING]. INTO GROBELAAR STREET, TURN LEFT INTO DAHL ST & RIGHT INTO EXCELSIOR ST, OFFLOAD & PROCEED ON THE SAME STREET, TURN RIGHT INTO

PRESIDENT KRUGER ST TO THE RANK TO OFFLOAD. BACK ON THE SAME ROUTE TO MABOPANE STATION .

7.1.1.6. BOSMAN STATION TAXI RANK (Origin), Makhado (Louis Trichardt Rural) (Destination) -GPTSH(PMPTA)2719(1001PF5209EZ10141813)FROM DAIRYMALL CENTRE TURN LEFT INTO BOSMAN STREETAND RIGHT INTO SCHOEMAN STREET, TURN LEFT INTO N1 NORTH FREE WAY AND PROCEED STRAIGHT, TURN LEFT INTO NABOOMSPRUIT, DRIVE THROUGH N1 TO MOKOPANE PREVIOUSLY CALLED POTGIETERSRUS. PASS MOKOPANE TOWN INTO POLOKWANE THROUGH N1 AND INTO GROBELAAR STREET, TURN LEFT INTO LANDROS MAREE STREET AND REJOINT N1 TO THE NORTH, PASS MATOKS INTO MAKHADO.

TURN RIGHT INTO KINGFISHER STREET ANED LEFT INTO BONGENI TAXI RANK OFFLOADAND LOAD BACK THE SAME ROUTE TO TSHEWANE AND RIGHT INTO M8 STORMVOEL ROAD, LEFT INTO C.R SWART HIGHWAY AND TURN RIGHT INTO M5 SOUTPANSBURG, PROCEED STRAIGHT INTO DR SAVAGE STREET AND RIGHT INTO BLOED STREET, TURN LEFT INTO ANDREIES STREET AND RIGHT INTO SCHEIDING STREET, TURN RIGHT INTO BOSMAN STREET ANS LEFT INTO BOSMAN TAXI RANK.

7.1.1.7. Dairy Mall (Bosmam Str) (Origin), RANDFONTEIN MAIN TAXI RANK (Destination) -

GPTSH(PMPTA)2702(1000L01001G510141960)FROM DAIRY MALL CENTRE INTO BOSMAN ST TURN LEFT INTO JACOB MARE ST LEFT AGAIN INTO SCHUBART (R101). IT WILL AUTOMATICALLY TURN INTO BEN SCHOEMAN HIGHWAY (R28), OFF RAMP INTO N14 TO THE WEST. INTO R28 PAARDEKRAAL DR. TURN LEFT INTO VOORTREKKER RD THEN RIGHT INTO FREDERICK COOPER DR, PROCEED INTO CHAMDOR RD THEN RIGHT INTO ERASMUS ST & INTO LEOPARDVLEI TAXI RANK TO OFFLOAD. BACK ON THE SAME ROUTE INTO R28 PAARDEKRAAL DR. PROCEED INTO CHAMDOR RD THEN RIGHT INTO ERASMUS ST & INTO LEOPARDVLEI TAXI RANK TO OFFLOAD. BACK ON THE SAME ROUTE INTO R28 PAARDEKRAAL DR. PROCEED INTO MARKET ST & TURN RIGHT INTO KRUGERSDORP TAXI RANK TO OFFLOAD. BACK ON MARKET ST TURN RIGHT INTOMAIN REEF RD. TURN RIGHT INTO CEMETERY ROAD THEN TURN LEFT INTO RAILWAY ST RIGHT INTO 6TH ST THEN RIGHT INTO STATION ST AND TURN RIGHT INTO SUTHERLAND AVE INTO THE RANDFONTEIN TAXI RANK. RETURN BACK TO PRETORIA ON THE SAME ROUTE, ENTER THE TOWN WITH R101 POTGIETER ST. TURN RIGHT INTO BOOM ST INTO BLOED ST TURN LEFT INTO ANDRIES ST. TURN RIGHT INTO SCHEIDING ST THEN RIGHT INTO BOSMAN ST & LEFT INTO DAIRY MALL TAXI RANK.

- 7.1.1.8. Dairy Mall (Bosmam Str) (Origin), BENONI STATION TAXI RANK (Destination) -GPTSH(PMPTA)2704(1000L01000P110141961)FROM DAIRY MALL CENTRE INTO BOSMAN ST TURN RIGHT INTO JACOB MARE ST RIGHT INTO ANDRIES ST TURN RIGHT INTO VAN BOESHOTENST AVE, PROCEED INTO R21 JAN SMUTS HIGHWAY. OFF RAMP INTO R25 THEN HIGH RD, GREAT NORTH RD BUNYANE ST, ST HARPUR AVE, LIVERPOOL ST LUTTON RD, INTO BENONI TAXI RANK. BACK TO PTA ON THE SAME ROUTE INTO V/D WALT ST INTO BLOED ST TURN LEFT INTO ANDRIES ST. TURN RIGHT INTO SCHEIDING ST THEN RIGHT INTO BOSMAN ST & LEFT INTO DAIRY MALL TAXI RANK.
- 7.1.1.9. Dairy Mall (Bosmam Str) (Origin), Ellisras (Ellisras) (Destination) -GPTSH(PMPTA)2706(1000L05201KK10141968)FROM DAIRY MALL CENTRE INTO BOSMAN ST & RIGHT INTO SCHOEMAN ST, TURN LEFT TO N1 NORTH TURN LEFT INTO R33 INTO MODIMOLLE ON POTGIETER ST & PROCEED R33 TO VAALWATER PROCEED AGAIN ON R33 TO ELLISRUS TURN RIGHT INTO R517 LEFT INTO ELLISRUS LONG DIST TAXI RANK. BACK ON THE SAME ROUTE TO PRETORIA & RIGHT INTO STORMVOEL RD (M8). LEFT INTO C.R. SWART HIGHWAY & TURN RIGHT INTO MS SOUTPANBURG RD, PROCEED STRAIGHT INTO BLOED ST, TURN LEFT INTO ANDRIES ST & RJGHT INTO SCHEIDING ST, TURN RIGHT INTO BOSMAN ST & LEFT INTO THE DAIRY MALL CENTRE TAXI RANK. THE PURPOSE FOR DRIVING THROUGH THE STREETS IS TO OFFLOAD.
- 7.1.1.1 Dairy Mall (Bosmam Str) (Origin), Vryburg (Vryburg) (Destination) -GPTSH(PMPTA)2708(1000L062015Y10141969)START AT DAIRY MALL CENTRE SITUATED ON C/O BOSMAN STREET AND JACOB MARE STREET. DRIVE INTO BOSMAN STREET TURN LEFT INTO JACOB MARE STREET THEN TURN LEFT AGAIN INTO R101 SCHUBART STREET. IT WILL AUTOMATICALLY TURN INTO R28 – BEN SCHOEMAN HIGHWAY OFFRAMP TO JOIN N14 TO THE EASTERN DIRECTION TILL YOU TURN RIGHT ON N14 TO VENTERSDORPL PASS THE FOLLOWING TOWNS ON THE SAME ROUTE: COLIGNY, BESIESVLEI, SANNIESHOF, AND DELAREYVILLE. STILL ON THE SAME ROUTE UNTIL YOU REACH A T-JUNCTION TURN RIGHT INTO R34 INTO VRYBURG. TURN LEFT INTO MOLOPE ROAD THEN RIGHT INTO THE TAXI RANK. PASSENGERS MAY BE OFFLOADED ONT ROUTE AND NO PASSENGERS MAY BE LOADED ON THE ROUTE. LOAD AND RETURN ON THE SAME ROUTE BACK TO PRETORIA, ENTER THE TOWN WITH R101- POTGIETER STREET. TURN RIGHT ON BOOM STREET TO THE EAST, TURN RIGHT INTO BLOED STREET. DRIVE INTO THE RANK. TO OFF-LOAD AND BACK INTO BLOED STREET TURN LEFT INTO ANDRIES STREET. TURN RIGHT INTO SCHEIDING STREET THEN TURN RIGHT INTO JACOB MARE STREET. BOSMAN STREET AND LEFT INTO THE RANK.

ALTERNATIVE ROUTE TO VRYBURG

START AT DAIRY MALL CENTRE SITUATED ON THE C/O BOSMAN STREET AND JACOB MARE STREET. DRIVE INTO BOSMAN STREET TURN LEFT ON R104-CHURCH STREET TO THE EAST. PROCEED STRAIGHT ON THE SAME ROUTE INTO R27. TURN LEFT INTO R560. TURN LEFT ON R24 INTO MAGALIES TURN RIGHT INTO P47-2 TO DERBY AND PROCEED STRAIGHT THROUGH P47-2 TO KOSTER. TURN LEFT INTO R52 TO LITCHENBURG. TURN LEFT INTO R505 AND RIGHT BACK TO R52 PROCEED TO BESIESVLEI. TURN RIGHT INTO N14 PASSING THE SANNIESHOF & DELAREYVILLE ON THAT ROUTE. STILL ON THE SAME ROUTE UNTIL YOU REACH A T-JUNCTION TURN RIGHT INTO R34 INTO VRYBURG. TURN LEFT INTO MOLOPE ROAD THEN RIGHT INTO THE

TAXI RANK. LOAD AND RETURN ON THE SAME ROUTE BACK TO PRETORIA, ENTER THE TOWN WITH R104 -CHURCH STREET TURN LEFT INTO DF MALAN DRIVE . TURN RIGHT ON BOOM STREET TURN LEFT INTO DF MALAN DRIVE. TURN RIGHT ON BOOM STREET TO THE EAST, TURN RIGHT INTO BLOED STREET. DRIVE INTO THE RANK TO OFF-LOAD AND BACK INTO BLOED STREET TURN LEFT INTO ANDRIES STREET. TURN RIGHT INTO SCHEIDING STREET THEN TURN RIGHT BOSMAN STREET AND LEFT INTO THE RANK.

7.1.1.1 Dairy Mall (Bosmam Str) (Origin), Fetakgomo Rural (Destination) -GPTSH(PMPTA)2709(1000L051005L10141971)BOSMAN (DAIRY MALL TAXI RANK) APPEL/GA-NKOANA DAIRY MALL CENTRE INTO BOSMAN ST & RIGHT INTO SCHOEMAN ST, TURN LEFT TO N1 NORTH RIGHT TO ZAMBEZI DR LEFT TO MOLOTO RD (R573) PASS MOLOTO ,KWA-MHLANGA, KWAGGAFONTEIN,SIYABUSWA. PROCEED STRAIGHT THROUGH MARBLE HALL PROCEED INTO 1ST ST TURN RIGHT FICUSS ST PROCEED STRAIGHT ON THE GRAVEL ROAD TO APEL (GA-NKOANA) VILLAGE TAXI RANK. BACK ON THE SAME ROUTE TO PRETORIA & RIGHT INTO STORMVOEL RD (M8). LEFT INTO C.R. SWART HIGHWAY & TURN RIGHT INTO M5 SOUTPANBURG RD, PROCEED STRAIGHT INTO BLOED ST, TURN LEFT INTO ANDRIES ST & RJGHT INTO SCHEIDING ST, TURN RIGHT INTO BOSMAN ST & LEFT INTO THE DAIRY MALL CENTRE TAXI RANK. THE

- 7.1.1.1 Dairy Mall (Bosmam Str) (Origin), Kimberley Taxi Rank (Destination) -GPTSH(PMPTA)2710(1000L090011V10141972)FROM DAIRY MALL CENTRE INTO BOSMAN ST TURN LEFT INTO JACOB MARE ST LEFT AGAIN INTO SCHUBART (R101). IT WILL AUTOMATICALLY TURN INTO BEN SCHOEMAN HIGHWAY (R28), OFF RAMP INTO N14 TO THE WEST. INTO R28 PAARDEKRAAL DR. THEN TURN RIGHT INTO MAIN REEF ROAD TTHROUGH RANDFONTEIN TURN RIGHT INTO N12 PASSING THROUGH POTCHESTROOM, KLERKSDORP WOLMARANSSTAD, BLOEMHOF, CHRISTIANA, WARRENTON INTO KIMBERLY USING THE EASIEST STREETS TO THE LONG DISTANCE TAXI RANK. BACK ON THE SAME ROUTE TO PRETORIA.
- 7.1.1.1 Dairy Mall (Bosmam Str) (Origin), Tzaneen (Tzaneen) (Destination) -

PURPOSE FOR DRIVING THROUGH THE STREETS IS TO OFFLOAD.

GPTSH(PMPTA)2711(1000L05208Q010141973)FROM DAIRY MALL CENTRE TURN LEFT INTO BOSMAN STREET AND RIGHT INTO SCHOEMAN STREET, TURN LEFT INTO N1 TO MOKOPANE (POTGIETERSRUS), PASS MAKOPANE TOWN INTO POLOKWANE THROUHG N1, PROCEED INTO GROBLER STREET, PROCEED INTO R71, PROCEED INTO BOYNE, OFF LOAD AND PROCEED TO HANNEBURG OFFLOAD AND PROCEED INTO MAKGOBASKLOOF, PROCEEED STRAIGHT THROUGH R71 TO TZANEEN AND TURN LEFT INTO AGATTA STREET, TURN RIHGT INTO CLAUDE WEATLEY STREET, TURN RIHGT INTO PICK N' PAY PUSELA TAXI RANK, OFF LOAD AND RETURN BACK THE SAME UNTIL TURN RIHGT INTO M8 STORMVOEL ROAD PRETORIA, TURN LEFT INTO CR SWART HIGH WAY AND TURN RIHGT INTO M5 SOUTPANSBURG, PROCEED STRAIHGT INTO DR. SAVAGE STREET AND RIGHT INTO BLOED STREET, TURN LEFT INTO ANDRIES STREET AND TURN RIGHT INTO SCHEIDING STREET, TURN RIGHT INTO BOSMAN AND LEFT INTO BOSMAN TAXI RANK

ALTERNATIVE ROUTE

FROM DAIRY MALL CENTER TURN LEFT INTO BOSMAN STREET AND RIGHT INTO SCHOEMAN STREET, TURN LEFT INTO N1 NORTH FREE WAY AND PROCEED STRAIGHT, TURN LEFT INTO NABOOMSPRUIT, DRIVE THROUGH N1 TO MOKOPANE PREVIOUSLY CALLED POTGIETERSRUS. PASS MOKOPANE TOWN INTO POLOKWANE THROUGH N1 AND INTO GLOBERLAAR STREET, PROCEED STRAIGHT INTO R56, PROCEED STRAIGHT AND DROP OFF AT GA-SEKGOPO VILLAGE, PROCEED STRAIGHT INTO MOEKETSI VILLAGE, PROCEED STRAIGHT AND TURN LEFT INTO MODJADJI'S KRILL ROUTE, PROCEED AND TURN LEFT INTO GAKGAPANE VILLAGE, DROP OFF, RETURN TO MODJADJI'S KRAAL ROUTE AND PROCEED TO TURN LEFT INTO R526, PROCEED SOUTH WARDS INTO MODJADJI'S KLOOF, PROCEED STRAIGHT AND TURN LEFT INTO DANNIE JOUBERT STREET IN TZANEEN, TURN LEFT INTO AGATHA STREET PROCEED NORTHWARDS, AND TURN RIGHT INTO CLAUDE WHEATLEY STREET, AND TURN INTO PICK N PAY PUSELA TAXI RANK, OFF LOAD AND RETURN BACK THE SAME ROUTE TO PRETORIA AND TURN RIGHT INTO M8 STORMVOEL ROAD, LEFT INTO C.R SWART HIGH WAY AND TURN RIGHT INTO M5 SOUTPANSBURG, PROCEED STRAIGHT INTO DR. SAVAGE STREET AND RIGHT INTO BLOED STREET. TURN LEFT INTO ANDRIES STREET AND RIGHT INTO SCHEIDING STREET, TURN RIGHT INTO BOSMAN STREET AND TURN LEFT INTO BOSMAN TAXI RANK. THE PURPOSE OF DRIVING THROUGH THE ABOVE

7.1.1.1 Dairy Mall (Bosmam Str) (Origin), Bushbuckridge (Bushbuckridge Rural) (Destination) -

GPTSH(PMPTA)2712(1000L0820AMP10141974)FROM DAIRY MALL CENTRE TURN LEFT INTO BOSMAN STREET AND RIGHT INTO SCHOEMAN STREET. PROCEED STRAIGHT AND PASS THE FOLLOWING TOWNS BROKONSPRUIT, WITBANK, MIDDLEBURG, BELFAST, WATERVAL BOVEN, INTO NELSPRUIT THROUGH N4 AND TURN LEFT INTO GENERAL DAN PIENAAR(R40) AND TURN RIGHT INTO ANDREW STREET AND INTO HERSHAL STREET AND PROCEED INTO ANDREW STREET AND RIGHT INTO GENERAL DAN PIENAAR (R40) INTO WHITE RIVER PROCEED INTO KRUGER PARK STREET AND TURN RIGHT INTO THEO KLEINHANS STREET AND RIGHT INTO THE TAXI RANK. OFFLOAD AND BACK TO THEO KLEINHANS STREET (R538) PROCEED STRAIGHT INTO HAZYVIEW AND THE ROAD TURNS TO R40 AND PROCEED STRAIGHT WITH R40 PASS MARITI ON THE SAME ROUTE INTO BUSHBUCKRIDGE ON THAT ROUTE AND TURN LEFT INTO MAHIA TAXI RANK. PROCEED THROUGH R40 TO ACKON HOEK OFFLOAD AND LOAD BACK.

FROM

FROM BUSHBUCKRIDGE

INTO R40 VIA THE SAME ROUTE INTO WHITE RIVER TIL MIDDLEBURG TURN RIGHT TO FONTEIN ROAD. TURN LEFT INTO R555 AND OFFLOAD. TURN LEFT INTO KERK STREET AND PROCEED ON MIDDLEBURG ROAD R555 THEN INTO VOORTREKKER ROAD TURN RIGHT INTO MAIN STREET TURN RIGHT INTO EADIE STREET INTO THE TAXI RANK. BACK ON EADIE STREET AND PROCEED ON R555 INTO N4 TO THE WEST OF PRETORIA. OFFRAM ON R25 TO THE RIGHT. TURN LEFT INTO R104 –CHRUCH STREET AND OFFLOAD INSIDE THE TAXI RANK. PROCEED WITH R104 (CHURCH STREET) THEN TURN LEFT TO N4 INTO PRETORIUS STREET. TURN RIGHT INTO VAN DER WALT STREET OFFLOAD ON THE CORNER OF BLOED STREET AND TURN LEFT INTO BLOED STREET. TURN LEFT INTO BLOED STREET. TURN LEFT INTO SCHUBART STREET AND LEFT INTO JACOB MARE, RIGHT INTO DAIRY MALL TAXI RANK.

ALTERNATIVE ROUTE

FROM BUSHBUCKRIDGE ON R533 AND INTO GRASKOP AND ROCKY RAPID STREET OUT ON R533. TURN LEFT INTO R36 LYDENBURG WITH VILJOEN STREET BACK INTO R36 LYDENBURG WITH VILJOEN STREET BACK INTO R36 LYDENBURG WITH VILJOEN STREET BACK INTO R36 TURN RIGHT R540 TO DULLSTROOM AND ON THE SAME ROUTE TO BELFAST IN VOORTREKKER STREET AND TURN LEFT INTO VERMOOTER STREET (R33) AND RIGHT INTO N4.

- 7.1.1.1 Dairy Mall (Bosmam Str) (Origin), Lebowakgomo (Lepelle-Nkumpi Rural) (Destination) -GPTSH(PMPTA)2713(1000L052097V10141976)FROM DAIRY MALL CENTRE INTO BOSMAN ST TURN RIGHT INTO SCHOEMAN ST, TURN LEFT INTO N1 NORTH & PROCEED STRAIGHT TURN RIGHT R55 TO CONDRINGTON PASSING SETTLERS, TUINPLAAS, ROEDTAN, OFFLOAD ZEBIDIELA TAXI RANK. PROCEED TO LEBOWAKGOMO[ZONE F] TAXI RANK OFFLOAD & PROCEED TO[ZONEO A] TAXI RANK. BACK ON THE SAME ROUTE TO PRETORIA & RIGHT INTO STORMVOEL RD (M8). LEFT INTO C.R. SWART HIGHWAY & TURN RIGHT INTO M5 SOUTPANBURG RD, PROCEED STRAIGHTINTO BLOED ST, TURN LEFT INTO ANDRIES ST & RJGHT INTO SCHEIDING ST, TURN RIGHT INTO BOSMAN ST & LEFT INTO THE DAIRY MALL CENTRE TAXI RANK. THE PURPOSE FOR DRIVING THROUGH THE STREETS IS TO OFFLOAD.
- 7.1.1.1 Dairy Mall (Bosmam Str) (Origin), Giyani Taxi Rank (Destination) -GPTSH(PMPTA)2715(1000L05001EP10141977)FROM DAIRY MALL CENTRE TURN INTO BOSMAN STREET & RIGHT INTO SCHOEMAN STREET , TURN LEFT INTO N1 NORTH FREEWAY & PRCEED STRAIGHT, TURN LEFT INTO NABOOMSPRUIT, DRIVE THROUGH N1 TO MOKOPANE (POTGIETERSRUS). PASS MOKOPANE TOWN TO POLOKWANE ON N1 STILL. INTO GROBELAAR STREET, TURN LEFT INTO R81 PROCEED STRAIGHT INTO THABAMOOPO, TURN RIGHT TO R36 & LEFT TO R81. STRAIGHT TO GIYANI TOWN TURN RIGHT INTO MAIN STREET RIGHT INTO THE GIYANI TAXI RANK. BACK ON THE SAME ROUTE TO PRETORIA & RIGHT INTO STORMVOEL RD (M8). LEFT INTO C.R. SWART HIGHWAY & TURN RIGHT INTO M5 SOUTPANBURG RD, PROCEED STRAIGHTINTO BLOED ST, TURN LEFT INTO ANDRIES ST & RJGHT INTO SCHEIDING ST, TURN RIGHT INTO BOSMAN ST & LEFT INTO THE DAIRY MALL CENTRE TAXI RANK. THE PURPOSE FOR DRIVING THROUGH THE STREETS IS TO OFFLOAD.
- 7.1.1.1 Dairy Mall (Bosmam Str) (Origin), Ladybrand (Ladybrand) (Destination) -GPTSH(PMPTA)2716(1000L072012T10141978)BOSMAN (DAIRY MALL TAXI RANK)- FICKSBURG START AT DAIRY MALL CENTRE SITUATED ON C/O BOSMAN STREET AND JACOB MARE STREET. DRIVE INTO BOSMAN STREET TURN LEFT INTO JACOB MARE STREET THEN TURN LEFT AGAIN INTO R101 0 SCHUBART STREET. IT WILL AUTOMATICALLY TURN INTO R28 – BEN SCHOEMAN HIGHWAY TURN LEFT INTO N3 AND TURN RIGHT INTO N12 AND TURN LEFT INTO R59 PROCEED STRAIGHT PASS VEREENIGING AND TURN LEFT INTO R716, TURN RIGHT INTO R82, THEN LEFT INTO R57 PASS HEILBRON TO PIETERSTEIN AND RIGHT INTO R707 PASS LENDLEY AND ARLINGTON INTO N5 AND RIGHT INTO R70 TO ROSENDAAL TAOWN RIGHT INTO R26 AND TURN LEFT INTO EINDE STREET AND LEFT INTO FICKSBURG TAXI RANK. OFFLOAD AND LOADBACK ON THE SAME ROUTE BACK TO PRETORIA, ENTER THE TOWN WITH R101 – POTGIETER STREET. TURN RIGHT INTO BOOM STREET TO THE EAST, TURN RIGHT INTO BLOED STREET. DRIVE INTO THE RANK TO OFFLOAD AND BACK INTO BLOED STREET TURN LEFT INTO ANDRIES STREET. TURN RIGHT INTO SCHEDING STREET THEN TURN RIGHT INTO BOSMAN STREET AND LEFT INTO THE TAXI RANK.

ALTERNATIVE ROUTE

FROM PETURS STEYN PROCEED ON R57 REITZ AND TURN RIGHT INTO R26 TO BETHLEHAEM THEN PROCEED THROUGH KLOOF ROAD TO R26 INTO FOURIESBURG. PASS FOURISBURG THROUGH R26 TO FICKSBURG. ALTERNATIVE:

START AT DAIRY MALL CENTER SITUATED ON BOSMAN STREET AND JACOB MARE STREET. DRIVE INTO BOSMAN STREET TURN LEFT INTO JACOB MARE STREET AND TURN LEFT AGAIN INTO R101 SCHUBART STREET.

IT WILL AUTOMATICALLY TURN INTO R28-BEN SCHOEMAN HIGH WAY THEN TURN LEFT INTO N3 AND TURN RIGHT INTO N12 AND TURN LEFT INTO R59 PROCEED STRAIGHT AND PASS VEREENIGING AND TURN LEFT INTO R716, TURN RIGHT INTO R82, THEN LEFT INTO R57 PASS HEILBRON TO PIETER STEIN AND RIGHT INTO R707 PASS LENDLEY AND ARLINGTON INTO N5 AND RIGHT INTO R70 TO ROSENDAAL TOWN AND TURN RIGHT INTO R26 AND TURN LEFT INTO EINDE STREET AND LEFT INTO FICKSBURG TAXI RANK. OFF LOAD AND LOAD BACK ON THE SAME ROUTE BACK TO PRETORIA, ENTER THE TOWN WITH THE R101 POTGIETER STREET. TURN RIGHT ON BOOM STREET TO THE EAST, TURN RIGHT INTO BLOED STREET. DRIVE INTO THE RANK TO OFF LOAD AND BACK TO BLOED STREET TURN LEFT INTO ANDRIES STREET. TURN RIGHT INTO SCHEINDING STREET THEN TURN RIGHT INTO BOSMAN STREET AND LEFT INTO THE RANK.

ALTERNATIVE:

FROM PETRUS STEYN PROCEED ONR57 REITZ AND TURN RIGHT INTO R26 TO BETHLEHEM THEN PROCEED THROUGH KLOOF ROAD TO R26 INTO FOURIESBURG. PASS FOURIESBURG THROUGH R26 TO FICKSBURG.

7.1.1.1 Dairy Mall (Bosmam Str) (Origin), GERMISTON STATION MAIN TAXI RANK (Destination) -GPTSH(PMPTA)2703(1000L01001N310141980)FROM DAIRY MALL CENTRE INTO BOSMAN ST TURN LEFT INTO JACOB MARE ST LEFT AGAIN INTO SCHUBART (R101). IT WILL AUTOMATICALLY TURN INTO BEN SCHOEMAN HIGHWAY (R28), OFF RAMP INTO N3 & OFFRAMP TO M2. TURN RIGHT INTO REFINERY RD TURN LEFT INTO JACK ST & WILL PROCEED INTO PARK AVE & TURN RIGHT INTO RAILWAY ST & LEFT INTO GERMISTON TAXI RANK. RETURN BACK TO PRETORIA. INTO 1ST AVE TURN RIGHT INTO LELLPOIDT ST TURN LEFT INTO PARK PROCEED INTO JACK ST INTO M2 THEN INTO N3 NORTH. JOIN N1 NORHT INTO R28(BEN SCHOEMAN HIGHWAY) INTO R101 POTGIETER ST,

TURN RIGHT INTO BOOM ST INTO BLOED ST TURN LEFT INTO ANDRIES ST. TURN RIGHT INTO SCHEIDING ST THEN RIGHT INTO BOSMAN ST & LEFT INTO DAIRY MALL TAXI RANK.

1) AOGPGP0127926 2) BF NTANJANA 4909185523089		 262 BLOCK DD, SOSHANGUVE, PRETORIA, 0152		
7		Pretoria Mabopane Pietersburg Taxi Association		
 4) not available 6) 	New OL	5) 1 x 21 (Seating) Gazette Number: GPGTSHW925 (22 Aug 2019)		

7.1.) Proposed List of Routes

7.1.1.) Minibus taxi-type service

7.1.1.1. Dairy Mall (Bosmam Str) (Origin), GERMISTON STATION MAIN TAXI RANK (Destination) -GPTSH(PMPTA)2703(1000L01001N310141980)FROM DAIRY MALL CENTRE INTO BOSMAN ST TURN LEFT INTO JACOB MARE ST LEFT AGAIN INTO SCHUBART (R101). IT WILL AUTOMATICALLY TURN INTO BEN SCHOEMAN HIGHWAY (R28), OFF RAMP INTO N3 & OFFRAMP TO M2. TURN RIGHT INTO REFINERY RD TURN LEFT INTO JACK ST & WILL PROCEED INTO PARK AVE & TURN RIGHT INTO RAILWAY ST & LEFT INTO GERMISTON TAXI RANK. RETURN BACK TO PRETORIA. INTO 1ST AVE TURN RIGHT INTO LELLPOIDT ST TURN LEFT INTO PARK PROCEED INTO JACK ST INTO M2 THEN INTO N3 NORTH. JOIN N1 NORHT INTO R28(BEN SCHOEMAN HIGHWAY) INTO R101 POTGIETER ST, TURN RIGHT INTO BOOM ST INTO BLOED ST TURN LEFT INTO ANDRIES ST. TURN RIGHT INTO SCHEIDING ST

TURN RIGHT INTO BOOM STINTO BLOED STITURN LEFTINTO ANDRIES ST. TURN RIGHT INTO SCHEIDING ST THEN RIGHT INTO BOSMAN ST & LEFT INTO DAIRY MALL TAXI RANK.

- 7.1.1.2. Dairy Mall (Bosmam Str) (Origin), Pietersburg Industrial (Pietersburg) (Destination) -GPTSH(PMPTA)2701(1000L052083S10138202)FROM DAIRY MALL CENTRE TURN INTO BOSMAN STREET & RIGHT INTO SCHOEMAN STREET, TURN LEFT INTO N1 NORTH FREEWAY & PRCEED STRAIGHT, TURN LEFT INTO NABOOMSPRUIT, DRIVE THROUGH N1 TO MOKOPANE (POTGIETERSRUS). PASS MOKOPANE TOWN TO POLOKWANE ON N1 STILL. INTO GROBELAAR STREET, TURN LEFT INTO DAHL ST & RIGHT INTO EXCELSIOR ST, OFFLOAD & PROCEED ON THE SAME STREET, TURN RIGHT INTO PRESIDENT KRUGER ST TO THE RANK TO OFFLOAD. BACK ON THE SAME ROUTE TO PRETORIA & RIGHT INTO STORMVOEL RD (M8). LEFT INTO C.R. SWART HIGHWAY & TURN RIGHT INTO M5 SOUTPANBURG RD, PROCEED STRAIGHT INTO BLOED ST, TURN LEFT INTO ANDRIES ST & RJGHT INTO SCHEIDING ST, TURN RIGHT INTO BOSMAN ST & LEFT INTO THE DAIRY MALL CENTRE TAXI RANK. THE PURPOSE FOR DRIVING THROUGH THE STREETS IS TO OFFLOAD.
- 7.1.1.3. Dairy Mall (Bosmam Str) (Origin), Giyani Taxi Rank (Destination) -GPTSH(PMPTA)2715(1000L05001EP10141977)FROM DAIRY MALL CENTRE TURN INTO BOSMAN STREET & RIGHT INTO SCHOEMAN STREET , TURN LEFT INTO N1 NORTH FREEWAY & PRCEED STRAIGHT, TURN LEFT INTO NABOOMSPRUIT, DRIVE THROUGH N1 TO MOKOPANE (POTGIETERSRUS). PASS MOKOPANE TOWN TO POLOKWANE ON N1 STILL. INTO GROBELAAR STREET, TURN LEFT INTO R81 PROCEED STRAIGHT INTO THABAMOOPO, TURN RIGHT TO R36 & LEFT TO R81. STRAIGHT TO GIYANI TOWN TURN RIGHT INTO MAIN STREET RIGHT INTO THE GIYANI TAXI RANK. BACK ON THE SAME ROUTE TO PRETORIA & RIGHT INTO STORMVOEL RD (M8). LEFT INTO C.R. SWART HIGHWAY & TURN RIGHT INTO M5 SOUTPANBURG RD, PROCEED STRAIGHTINTO BLOED ST, TURN LEFT INTO ANDRIES ST & RJGHT INTO SCHEIDING ST, TURN RIGHT INTO BOSMAN ST & LEFT INTO THE DAIRY MALL CENTRE TAXI RANK. THE PURPOSE FOR DRIVING THROUGH THE STREETS IS TO OFFLOAD.
- 7.1.1.4. Dairy Mall (Bosmam Str) (Origin), Ladybrand (Ladybrand) (Destination) -GPTSH(PMPTA)2716(1000L072012T10141978)BOSMAN (DAIRY MALL TAXI RANK)- FICKSBURG START AT DAIRY

MALL CENTRE SITUATED ON C/O BOSMAN STREET AND JACOB MARE STREET. DRIVE INTO BOSMAN STREET TURN LEFT INTO JACOB MARE STREET THEN TURN LEFT AGAIN INTO R101 0 SCHUBART STREET. IT WILL AUTOMATICALLY TURN INTO R28 – BEN SCHOEMAN HIGHWAY TURN LEFT INTO N3 AND TURN RIGHT INTO N12 AND TURN LEFT INTO R59 PROCEED STRAIGHT PASS VEREENIGING AND TURN LEFT INTO R716, TURN RIGHT INTO R82, THEN LEFT INTO R57 PASS HEILBRON TO PIETERSTEIN AND RIGHT INTO R707 PASS LENDLEY AND ARLINGTON INTO N5 AND RIGHT INTO R70 TO ROSENDAAL TAOWN RIGHT INTO R26 AND TURN LEFT INTO EINDE STREET AND LEFT INTO FICKSBURG TAXI RANK. OFFLOAD AND LOADBACK ON THE SAME ROUTE BACK TO PRETORIA, ENTER THE TOWN WITH R101 – POTGIETER STREET. TURN RIGHT INTO BOOM STREET TO THE EAST, TURN RIGHT INTO BLOED STREET. DRIVE INTO THE RANK TO OFFLOAD AND BACK INTO BLOED STREET TURN LEFT INTO ANDRIES STREET. TURN RIGHT INTO SCHEDING STREET THEN TURN RIGHT INTO BOSMAN STREET AND LEFT INTO THE TAXI RANK.

ALTERNATIVE ROUTE

FROM PETURS STEYN PROCEED ON R57 REITZ AND TURN RIGHT INTO R26 TO BETHLEHAEM THEN PROCEED THROUGH KLOOF ROAD TO R26 INTO FOURIESBURG. PASS FOURISBURG THROUGH R26 TO FICKSBURG. ALTERNATIVE:

START AT DAIRY MALL CENTER SITUATED ON BOSMAN STREET AND JACOB MARE STREET. DRIVE INTO BOSMAN STREET TURN LEFT INTO JACOB MARE STREET AND TURN LEFT AGAIN INTO R101 SCHUBART STREET.

IT WILL AUTOMATICALLY TURN INTO R28-BEN SCHOEMAN HIGH WAY THEN TURN LEFT INTO N3 AND TURN RIGHT INTO N12 AND TURN LEFT INTO R59 PROCEED STRAIGHT AND PASS VEREENIGING AND TURN LEFT INTO R716, TURN RIGHT INTO R82, THEN LEFT INTO R57 PASS HEILBRON TO PIETER STEIN AND RIGHT INTO R707 PASS LENDLEY AND ARLINGTON INTO N5 AND RIGHT INTO R70 TO ROSENDAAL TOWN AND TURN RIGHT INTO R26 AND TURN LEFT INTO EINDE STREET AND LEFT INTO FICKSBURG TAXI RANK. OFF LOAD AND LOAD BACK ON THE SAME ROUTE BACK TO PRETORIA, ENTER THE TOWN WITH THE R101 POTGIETER STREET. TURN RIGHT ON BOOM STREET TO THE EAST, TURN RIGHT INTO BLOED STREET. DRIVE INTO OFF LOAD AND BACK TO BLOED STREET TURN LEFT INTO ANDRIES STREET. TURN RIGHT INTO SCHEINDING STREET THEN TURN RIGHT INTO BOSMAN STREET AND LEFT INTO THE RANK.

ALTERNATIVE:

FROM PETRUS STEYN PROCEED ONR57 REITZ AND TURN RIGHT INTO R26 TO BETHLEHEM THEN PROCEED THROUGH KLOOF ROAD TO R26 INTO FOURIESBURG. PASS FOURIESBURG THROUGH R26 TO FICKSBURG.

7.1.1.5. Dairy Mall (Bosmam Str) (Origin), Bushbuckridge (Bushbuckridge Rural) (Destination) -

GPTSH(PMPTA)2712(1000L0820AMP10141974)FROM DAIRY MALL CENTRE TURN LEFT INTO BOSMAN STREET AND RIGHT INTO SCHOEMAN STREET, PROCEED STRAIGHT AND PASS THE FOLLOWING TOWNS BROKONSPRUIT, WITBANK, MIDDLEBURG, BELFAST, WATERVAL BOVEN, INTO NELSPRUIT THROUGH N4 AND TURN LEFT INTO GENERAL DAN PIENAAR(R40) AND TURN RIGHT INTO ANDREW STREET AND INTO HERSHAL STREET AND PROCEED INTO ANDREW STREET AND RIGHT INTO GENERAL DAN PIENAAR (R40) INTO WHITE RIVER PROCEED INTO KRUGER PARK STREET AND TURN RIGHT INTO THEO KLEINHANS STREET AND RIGHT INTO THE TAXI RANK. OFFLOAD AND BACK TO THEO KLEINHANS STREET (R538) PROCEED STRAIGHT INTO HAZYVIEW AND THE ROAD TURNS TO R40 AND PROCEED STRAIGHT WITH R40 PASS MARITI ON THE SAME ROUTE INTO BUSHBUCKRIDGE ON THAT ROUTE AND TURN LEFT INTO MAHIA TAXI RANK. PROCEED THROUGH R40 TO ACKON HOEK OFFLOAD AND LOAD BACK.

FROM BUSHBUCKRIDGE

INTO R40 VIA THE SAME ROUTE INTO WHITE RIVER TIL MIDDLEBURG TURN RIGHT TO FONTEIN ROAD. TURN LEFT INTO R555 AND OFFLOAD. TURN LEFT INTO KERK STREET AND PROCEED ON MIDDLEBURG ROAD R555 THEN INTO VOORTREKKER ROAD TURN RIGHT INTO MAIN STREET TURN RIGHT INTO EADIE STREET INTO THE TAXI RANK. BACK ON EADIE STREET AND PROCEED ON R555 INTO N4 TO THE WEST OF PRETORIA. OFFRAM ON R25 TO THE RIGHT. TURN LEFT INTO R104 –CHRUCH STREET AND OFFLOAD INSIDE THE TAXI RANK. PROCEED WITH R104 (CHURCH STREET) THEN TURN LEFT TO N4 INTO PRETORIUS STREET. TURN RIGHT INTO VAN DER WALT STREET OFFLOAD ON THE CORNER OF BLOED STREET AND TURN LEFT INTO BOOM STREET RIGHT INTO SCHUBART STREET AND LEFT INTO JACOB MARE, RIGHT INTO DAIRY MALL TAXI RANK.

ALTERNATIVE ROUTE

FROM BUSHBUCKRIDGE ON R533 AND INTO GRASKOP AND ROCKY RAPID STREET OUT ON R533. TURN LEFT INTO R36 LYDENBURG WITH VILJOEN STREET BACK INTO R36 LYDENBURG WITH VILJOEN STREET BACK INTO R36 LYDENBURG WITH VILJOEN STREET BACK INTO R36 TURN RIGHT R540 TO DULLSTROOM AND ON THE SAME ROUTE TO BELFAST IN VOORTREKKER STREET AND TURN LEFT INTO VERMOOTER STREET (R33) AND RIGHT INTO N4.

7.1.1.6. Dairy Mall (Bosmam Str) (Origin), Lebowakgomo (Lepelle-Nkumpi Rural) (Destination) -

GPTSH(PMPTA)2713(1000L052097V10141976)ÈROM DAIRY MALL CENTRE INTO BOSMAN ST TURN RIGHT INTO SCHOEMAN ST, TURN LEFT INTO N1 NORTH & PROCEED STRAIGHT TURN RIGHT R55 TO CONDRINGTON PASSING SETTLERS, TUINPLAAS, ROEDTAN, OFFLOAD ZEBIDIELA TAXI RANK. PROCEED TO LEBOWAKGOMO[ZONE F] TAXI RANK OFFLOAD & PROCEED TO[ZONEO A] TAXI RANK. BACK ON THE SAME ROUTE TO PRETORIA & RIGHT INTO STORMVOEL RD (M8). LEFT INTO C.R. SWART HIGHWAY & TURN RIGHT INTO M5 SOUTPANBURG RD, PROCEED STRAIGHTINTO BLOED ST, TURN LEFT INTO ANDRIES ST & RJGHT INTO SCHEIDING ST, TURN RIGHT INTO BOSMAN ST & LEFT INTO THE DAIRY MALL CENTRE TAXI RANK. THE PURPOSE FOR DRIVING THROUGH THE STREETS IS TO OFFLOAD.

7.1.1.7. Dairy Mall (Bosmam Str) (Origin), Kimberley Taxi Rank (Destination) -GPTSH(PMPTA)2710(1000L090011V10141972)FROM DAIRY MALL CENTRE INTO BOSMAN ST TURN LEFT INTO JACOB MARE ST LEFT AGAIN INTO SCHUBART (R101). IT WILL AUTOMATICALLY TURN INTO BEN SCHOEMAN HIGHWAY (R28), OFF RAMP INTO N14 TO THE WEST. INTO R28 PAARDEKRAAL DR. THEN TURN RIGHT INTO MAIN REEF ROAD TTHROUGH RANDFONTEIN TURN RIGHT INTO N12 PASSING THROUGH POTCHESTROOM,KLERKSDORP, WOLMARANSSTAD,BLOEMHOF,CHRISTIANA, WARRENTON INTO KIMBERLY USING THE EASIEST STREETS TO THE LONG DISTANCE TAXI RANK. BACK ON THE SAME ROUTE TO PRETORIA.

7.1.1.8. Dairy Mall (Bosmam Str) (Origin), Tzaneen (Tzaneen) (Destination) -GPTSH(PMPTA)2711(1000L05208Q010141973)FROM DAIRY MALL CENTRE TURN LEFT INTO BOSMAN STREET AND RIGHT INTO SCHOEMAN STREET, TURN LEFT INTO N1 TO MOKOPANE (POTGIETERSRUS), PASS MAKOPANE TOWN INTO POLOKWANE THROUHG N1, PROCEED INTO GROBLER STREET, PROCEED INTO R71, PROCEED INTO BOYNE, OFF LOAD AND PROCEED TO HANNEBURG OFFLOAD AND PROCEED INTO MAKGOBASKLOOF, PROCEEED STRAIGHT THROUGH R71 TO TZANEEN AND TURN LEFT INTO AGATTA STREET, TURN RIHGT INTO CLAUDE WEATLEY STREET, TURN RIHGT INTO PICK N' PAY PUSELA TAXI RANK, OFF LOAD AND RETURN BACK THE SAME UNTIL TURN RIHGT INTO M8 STORMVOEL ROAD PRETORIA, TURN LEFT INTO CR SWART HIGH WAY AND TURN RIHGT INTO M5 SOUTPANSBURG, PROCEED STRAIHGT INTO DR. SAVAGE STREET AND RIGHT INTO BLOED STREET, TURN LEFT INTO ANDRIES STREET AND TURN RIGHT INTO SCHEIDING STREET, TURN RIGHT INTO BOSMAN AND LEFT INTO BOSMAN TAXI RANK

ALTERNATIVE ROUTE

FROM DAIRY MALL CENTER TURN LEFT INTO BOSMAN STREET AND RIGHT INTO SCHOEMAN STREET, TURN LEFT INTO N1 NORTH FREE WAY AND PROCEED STRAIGHT, TURN LEFT INTO NABOOMSPRUIT, DRIVE THROUGH N1 TO MOKOPANE PREVIOUSLY CALLED POTGIETERSRUS. PASS MOKOPANE TOWN INTO POLOKWANE THROUGH N1 AND INTO GLOBERLAAR STREET, PROCEED STRAIGHT INTO R56, PROCEED STRAIGHT AND DROP OFF AT GA-SEKGOPO VILLAGE, PROCEED STRAIGHT INTO MOEKETSI VILLAGE, PROCEED STRAIGHT AND DROP OFF AT GA-SEKGOPO VILLAGE, PROCEED STRAIGHT INTO MOEKETSI VILLAGE, PROCEED STRAIGHT AND TURN LEFT INTO MODJADJI'S KRILL ROUTE, PROCEED AND TURN LEFT INTO GAKGAPANE VILLAGE, DROP OFF, RETURN TO MODJADJI'S KRILL ROUTE, PROCEED AND TURN LEFT INTO GAKGAPANE VILLAGE, DROP OFF, RETURN TO MODJADJI'S KLOOF, PROCEED STRAIGHT AND TURN LEFT INTO MODJADJI'S KLOOF, PROCEED STRAIGHT AND TURN LEFT INTO DANNIE JOUBERT STREET IN TZANEEN, TURN LEFT INTO AGATHA STREET PROCEED NORTHWARDS, AND TURN RIGHT INTO CLAUDE WHEATLEY STREET, AND TURN INTO PICK N PAY PUSELA TAXI RANK, OFF LOAD AND RETURN BACK THE SAME ROUTE TO PRETORIA AND TURN RIGHT INTO M8 STORMVOEL ROAD, LEFT INTO C.R SWART HIGH WAY AND TURN RIGHT INTO MS SOUTPANSBURG, PROCEED STRAIGHT INTO DR. SAVAGE STREET AND RIGHT INTO BOSMAN STREET, TURN LEFT INTO BOSMAN TAXI RANK. THE PURPOSE OF DRIVING THROUGH THE ABOVE

7.1.1.9. Dairy Mall (Bosmam Str) (Origin), Vryburg (Vryburg) (Destination) -

GPTSH(PMPTA)2708(1000L062015Y10141969)START AT DAIRY MALL CENTRE SITUATED ON C/O BOSMAN STREET AND JACOB MARE STREET. DRIVE INTO BOSMAN STREET TURN LEFT INTO JACOB MARE STREET THEN TURN LEFT AGAIN INTO R101 SCHUBART STREET. IT WILL AUTOMATICALLY TURN INTO R28 – BEN SCHOEMAN HIGHWAY OFFRAMP TO JOIN N14 TO THE EASTERN DIRECTION TILL YOU TURN RIGHT ON N14 TO VENTERSDORPL PASS THE FOLLOWING TOWNS ON THE SAME ROUTE: COLIGNY, BESIESVLEI, SANNIESHOF, AND DELAREYVILLE. STILL ON THE SAME ROUTE UNTIL YOU REACH A T-JUNCTION TURN RIGHT INTO R34 INTO VRYBURG. TURN LEFT INTO MOLOPE ROAD THEN RIGHT INTO THE TAXI RANK. PASSENGERS MAY BE OFFLOADED ONT ROUTE AND NO PASSENGERS MAY BE LOADED ON THE ROUTE. LOAD AND RETURN ON THE SAME ROUTE BACK TO PRETORIA, ENTER THE TOWN WITH R101- POTGIETER STREET. TURN RIGHT ON BOOM STREET TO THE EAST, TURN RIGHT INTO BLOED STREET. DRIVE INTO THE RANK TO OFF-LOAD AND BACK INTO BLOED STREET TURN LEFT INTO ANDRIES STREET. TURN RIGHT INTO SCHEIDING STREET THEN TURN RIGHT INTO JACOB MARE STREET. BOSMAN STREET AND LEFT INTO THE RANK.

ALTERNATIVE ROUTE TO VRYBURG

START AT DAIRY MALL CENTRE SITUATED ON THE C/O BOSMAN STREET AND JACOB MARE STREET. DRIVE INTO BOSMAN STREET TURN LEFT ON R104-CHURCH STREET TO THE EAST. PROCEED STRAIGHT ON THE SAME ROUTE INTO R27. TURN LEFT INTO R560. TURN LEFT ON R24 INTO MAGALIES TURN RIGHT INTO P47-2 TO DERBY AND PROCEED STRAIGHT THROUGH P47-2 TO KOSTER. TURN LEFT INTO R52 TO LITCHENBURG. TURN LEFT INTO R505 AND RIGHT BACK TO R52 PROCEED TO BESIESVLEI. TURN RIGHT INTO N14 PASSING

THE SANNIESHOF & DELAREYVILLE ON THAT ROUTE. STILL ON THE SAME ROUTE UNTIL YOU REACH A T-JUNCTION TURN RIGHT INTO R34 INTO VRYBURG. TURN LEFT INTO MOLOPE ROAD THEN RIGHT INTO THE TAXI RANK. LOAD AND RETURN ON THE SAME ROUTE BACK TO PRETORIA, ENTER THE TOWN WITH R104 – CHURCH STREET TURN LEFT INTO DF MALAN DRIVE. TURN RIGHT ON BOOM STREET TURN LEFT INTO DF MALAN DRIVE. TURN RIGHT ON BOOM STREET TO THE EAST, TURN RIGHT INTO BLOED STREET. DRIVE INTO THE RANK TO OFF-LOAD AND BACK INTO BLOED STREET TURN LEFT INTO ANDRIES STREET. TURN RIGHT INTO SCHEIDING STREET THEN TURN RIGHT BOSMAN STREET AND LEFT INTO THE RANK.

- 7.1.1.1 Dairy Mall (Bosmam Str) (Origin), Fetakgomo Rural (Destination) -GPTSH(PMPTA)2709(1000L051005L10141971)BOSMAN (DAIRY MALL TAXI RANK) APPEL/GA-NKOANA FROM DAIRY MALL CENTRE INTO BOSMAN ST & RIGHT INTO SCHOEMAN ST, TURN LEFT TO N1 NORTH RIGHT TO ZAMBEZI DR LEFT TO MOLOTO RD (R573) PASS MOLOTO ,KWA-MHLANGA, KWAGGAFONTEIN,SIYABUSWA. PROCEED STRAIGHT THROUGH MARBLE HALL PROCEED INTO 1ST ST TURN RIGHT FICUSS ST PROCEED STRAIGHT ON THE GRAVEL ROAD TO APEL (GA-NKOANA) VILLAGE TAXI RANK. BACK ON THE SAME ROUTE TO PRETORIA & RIGHT INTO STORMVOEL RD (M8). LEFT INTO C.R. SWART HIGHWAY & TURN RIGHT INTO M5 SOUTPANBURG RD, PROCEED STRAIGHT INTO BLOED ST, TURN LEFT INTO ANDRIES ST & RJGHT INTO SCHEIDING ST, TURN RIGHT INTO BOSMAN ST & LEFT INTO THE DAIRY MALL CENTRE TAXI RANK. THE PURPOSE FOR DRIVING THROUGH THE STREETS IS TO OFFLOAD.
- 7.1.1.1 Dairy Mall (Bosmam Str) (Origin), BENONI STATION TAXI RANK (Destination) -GPTSH(PMPTA)2704(1000L01000P110141961)FROM DAIRY MALL CENTRE INTO BOSMAN ST TURN RIGHT INTO JACOB MARE ST RIGHT INTO ANDRIES ST TURN RIGHT INTO VAN BOESHOTENST AVE, PROCEED INTO R21 JAN SMUTS HIGHWAY. OFF RAMP INTO R25 THEN HIGH RD, GREAT NORTH RD BUNYANE ST, ST HARPUR AVE, LIVERPOOL ST LUTTON RD, INTO BENONI TAXI RANK. BACK TO PTA ON THE SAME ROUTE INTO V/D WALT ST INTO BLOED ST TURN LEFT INTO ANDRIES ST. TURN RIGHT INTO SCHEIDING ST THEN RIGHT INTO BOSMAN ST & LEFT INTO DAIRY MALL TAXI RANK.
- 7.1.1.1 Dairy Mall (Bosmam Str) (Origin), Ellisras (Ellisras) (Destination) -GPTSH(PMPTA)2706(1000L05201KK10141968)FROM DAIRY MALL CENTRE INTO BOSMAN ST & RIGHT INTO SCHOEMAN ST, TURN LEFT TO N1 NORTH TURN LEFT INTO R33 INTO MODIMOLLE ON POTGIETER ST & PROCEED R33 TO VAALWATER PROCEED AGAIN ON R33 TO ELLISRUS TURN RIGHT INTO R517 LEFT INTO ELLISRUS LONG DIST TAXI RANK. BACK ON THE SAME ROUTE TO PRETORIA & RIGHT INTO STORMVOEL RD (M8). LEFT INTO C.R. SWART HIGHWAY & TURN RIGHT INTO M5 SOUTPANBURG RD, PROCEED STRAIGHT INTO BLOED ST, TURN LEFT INTO ANDRIES ST & RJGHT INTO SCHEIDING ST, TURN RIGHT INTO BOSMAN ST & LEFT INTO THE DAIRY MALL CENTRE TAXI RANK. THE PURPOSE FOR DRIVING THROUGH THE STREETS IS TO OFFLOAD.
- 7.1.1.1 BOSMAN STATION TAXI RANK (Origin), Makhado (Louis Trichardt Rural) (Destination) -GPTSH(PMPTA)2719(1001PF5209EZ10141813)FROM DAIRYMALL CENTRE TURN LEFT INTO BOSMAN STREETAND RIGHT INTO SCHOEMAN STREET, TURN LEFT INTO N1 NORTH FREE WAY AND PROCEED STRAIGHT, TURN LEFT INTO NABOOMSPRUIT, DRIVE THROUGH N1 TO MOKOPANE PREVIOUSLY CALLED POTGIETERSRUS. PASS MOKOPANE TOWN INTO POLOKWANE THROUGH N1 AND INTO GROBELAAR STREET, TURN LEFT INTO LANDROS MAREE STREET AND REJOINT N1 TO THE NORTH, PASS MATOKS INTO MAKHADO.

TURN RIGHT INTO KINGFISHER STREET ANED LEFT INTO BONGENI TAXI RANK OFFLOADAND LOAD BACK THE SAME ROUTE TO TSHEWANE AND RIGHT INTO M8 STORMVOEL ROAD, LEFT INTO C.R SWART HIGHWAY AND TURN RIGHT INTO M5 SOUTPANSBURG, PROCEED STRAIGHT INTO DR SAVAGE STREET AND RIGHT INTO BLOED STREET, TURN LEFT INTO ANDREIES STREET AND RIGHT INTO SCHEIDING STREET, TURN RIGHT INTO BOSMAN STREET ANS LEFT INTO BOSMAN TAXI RANK.

- 7.1.1.1 Dairy Mall (Bosmam Str) (Origin), RANDFONTEIN MAIN TAXI RANK (Destination) -GPTSH(PMPTA)2702(1000L01001G510141960)FROM DAIRY MALL CENTRE INTO BOSMAN ST TURN LEFT INTO JACOB MARE ST LEFT AGAIN INTO SCHUBART (R101). IT WILL AUTOMATICALLY TURN INTO BEN SCHOEMAN HIGHWAY (R28), OFF RAMP INTO N14 TO THE WEST. INTO R28 PAARDEKRAAL DR. TURN LEFT INTO VOORTREKKER RD THEN RIGHT INTO FREDERICK COOPER DR, PROCEED INTO CHAMDOR RD THEN RIGHT INTO ERASMUS ST & INTO LEOPARDVLEI TAXI RANK TO OFFLOAD. BACK ON THE SAME ROUTE INTO R28 PAARDEKRAAL DR. PROCEED INTO MARKET ST & TURN RIGHT INTO KRUGERSDORP TAXI RANK TO OFFLOAD. BACK ON MARKET ST TURN RIGHT INTOMAIN REEF RD. TURN RIGHT INTO CEMETERY ROAD THEN TURN LEFT INTO RAILWAY ST RIGHT INTO 6TH ST THEN RIGHT INTO STATION ST AND TURN RIGHT INTO SUTHERLAND AVE INTO THE RANDFONTEIN TAXI RANK. RETURN BACK TO PRETORIA ON THE SAME ROUTE, ENTER THE TOWN WITH R101 POTGIETER ST. TURN RIGHT INTO BOOM ST INTO BLOED ST TURN LEFT INTO ANDRIES ST. TURN RIGHT INTO SCHEIDING ST THEN RIGHT INTO BOSMAN ST & LEFT INTO DAIRY MALL TAXI RANK.
- 7.1.1.1 MABOPANE STATION MAIN TAXI RANK (Origin), Rustenburg Taxi Rank(Rustenburg) (Destination) -GPTSH(PMPTA)2722(1001T96000YJ10141490)FROM MABOPANE STATION INTO M17 TURN LEFT INTO HOSPITAL ROAD THEN RIGHT INTO R566. TURN LEFT INTO R512 THEN RIGHT INTO N4 FREEWAY TO THE WEST,

OFFRAMP ON R24 TO THE RIGHT THEN TURNS LEFT INTO NELSON MANDELA DRIVE. DRIVE THROUGH THE TOWN ON THAT STREET TURN RIGHT INTO BETHLEHEM DRIVE THEN TURN LEFT INTO THE RANK AND OFFLOAD.

RETURN TO MABOPANE: - TURN LEFT INTO BETHLEHEM DRIVE THEN RIGHT INTO OLIVER TAMBO DRIVE. TURN RIGHT INTO BOSCH STREET, TURN LEFT INTO FATIMA BAYAT DRIVE AND TURN RIGHT INTO R24 TO KRUGERSDORP. TURN LEFT INTO N4 TO THE EASTERN DIRECTION. OFFRAMP TO R512 THEN TURN RIGHT INTO 566. TURN LEFT INTO HOSPITAL ROAD THEN RIGHT INTO M17 TO MABOPANE STATION TAXI RANK.

7.1.1.1 MABOPANE STATION MAIN TAXI RANK (Origin), polokwane pick 'n pay taxi rank (Pietersburg) (Destination) -GPTSH(PMPTA)2721(1001T9520AJX10141809)MABOPANE PIETERSBURG FROM MABOPANE TO HAMMANSKRAAL TURN LEFT INTO R101 TO PIENAARSRIVIER TO JOIN N1 TO THE NORTH & PRCEED STRAIGHT, TURN LEFT INTO NABOOMSPRUIT, DRIVE THROUGH N1 TO MOKOPANE (POTGIETERSRUS). PASS MOKOPANE TOWN TO POLOKWANE [VEHICLE MAY USE N1 FREEWAY PENDING ON PASENGERS OFFLOADING] . INTO GROBELAAR STREET, TURN LEFT INTO DAHL ST & RIGHT INTO EXCELSIOR ST, OFFLOAD & PROCEED ON THE SAME STREET, TURN RIGHT INTO PRESIDENT KRUGER ST TO THE RANK TO OFFLOAD. BACK ON THE SAME ROUTE TO MABOPANE STATION .

- 7.1.1.1 BOSMAN STREET/ DAIRY MALL TAXI RANK (Origin), Komatipoort (Komatiepoort) (Destination) -GPTSH(PMPTA)2723(1001XR8201E110141488)BOSMAN (DAIRY MALL TAXI RANK) - KOMATIPOORT KOMATIPOORTFROM DAIRY MALL CENTRE TURN LEFT INTO BOSMAN STREET AND RIGHT INTO SCHOEMAN STREET, PROCEED STRAIGHT INTO N4 PASS THE FOLLOWING TOWNS BROKONSPRUIT, WITBANK, MIDDLEBURG, BELFAST, WATERVAL BOVEN, NELSPRUIT, KWANYAMAZANE, MATSULU, MALELANE & HECTORSPRUIT INTO KOMATIPOORT TURN LEFT INTO THE TAXI RANK. RETURN TO PRETORIA ON THE SAME ROUTE.
- 7.1.1.1 BOSMAN STREET/ DAIRY MALL TAXI RANK (Origin), DAVEYTON MAIN TAXI RANK (Destination) -GPTSH(PMPTA)2909(1001XR1001K010141489)BOSMAN (DAIRY MALL TAXI RANK)DAVEYTON START AT DAIRY MALL CENTRE SITUATED ON C/O BOSMAN STREET AND JACOB MARE STREET. DRIVE INTO BOSMAN STREET TURN RIGHT INTO JACOB MARE STREET THEN TURN RIGHT AGAIN INTO ANDRIES STREET. TURN RIGHT INTO VAN BOESHOTEN AVENUE, PROCEED INTO R21 (JAN SMUTS HIGHWAY). OFF-RAMP INTO R23 (OLIFANTSFORNTEIN ROAD), TURN INTO ELMA STREET, BIRCH ROAD, M32 ZESFONTEIN ROAD, PRETORIA ROAD, GERDENHUIS ROAD, KERK STREET, LURIE ROAD, TUNTON ROAD, EISLEN STREET INTO DAVEYTON TAXI RANK. BACK TO PRETORIA ON THE SAME ROUTE INTO V/D WALT ST INTO BLOED ST TURN LEFT INTO ANDRIES ST. TURN RIGHT INTO SCHEIDING ST THEN RIGHT INTO BOSMAN ST & LEFT INTO DAIRY MALL TAXI RANK.

1) AOGPGP0127928 2) AR MASHEGO 7403255662081 3	3) P O BOX 755, REFILWE, CULLINAN, 1000 REFILWE CULLINAN TAXI ASSOCIATION		
4) not available New OL	5) 1 x 15 (Seating)		
6)	Gazette Number: GPGTSHW925 (22 Aug 2019)		

7.1.) Proposed List of Routes

7.1.1.) Minibus taxi-type service

7.1.1.1. REFILWE MAIN TAXI RANK (Origin), PREMIER MINE HOSTEL INFORMAL TAXI RANK (Destination) -GPTSHRECUTA3201(1001SQ1001SR00054053)FROM REFILWE MAIN TAXI RANK, LOAD, TURN RIGHT INTO RUMO DRIVE, TURN LEFT INTO R513, PROCEED AND TURN RIGHT INTO BRANDWACHT ROAD, PROCEED TURN LEFT INTO ONVERWAGHT, OFF LOAD AND LOAD, PROCEED AND TURN RIGHT INTO BRANDWACHT ROAD, PROCEED AND TURN LEFT INTO R513 SOUTH, PROCEED TO FOURWAYS MOTORS GERAGE, OFF LOAD AND LOAD, PROCEED AND TURN RIGHT INTO R513 WEST, PROCEED TO CULLINAN SHOPPING CENTRE, OFF LOAD AND LOAD, PROCEED BACK ONTO R513 WEST, PROCEED TO PREMIER MINE HOSTEL, OFF LOAD AND LOAD.

RETURN BACK TO REFILWE TAXI RANK USING THE SAME ROUTE.

7.1.1.2. REFILWE MAIN TAXI RANK (Origin), RAYTON SHOPPING CENTRE INFORMAL TAXI RANK (Destination) -GPTSHRECUTA3202(1001SQ1001SS00054054)FROM REFILWE MAIN TAXI RANK, LOAD, RIGHT INTO RUMO DRIVE, PROCEED AND TURN RIGHT INTO R513 SOUTH, PROCEED TO FOURWAYS MOTOR GERAGE, OFF LOAD AND LOAD, PROCEED STRAIGHT INTO R515 SOUTH, TURN LEFT INTO MAGALIESOORD ROAD, OFFLOAD AND LOAD, PROCEED INTO MAGALIESOORD REHABILITATION CENTER, OFF LOAD AND LOAD, PROCEED TO R515 SOUTH, TURN LEFT INTO ZONDERWATER COLLEGE, OFF LOAD AND LOAD, PROCEED BACK ONTO R515 SOUTH, PROCEED AND TURN LEFT INTO RAYTON PICK N PAY, OFFLOAD AND LOAD, PROCEED BACK AND TURN RIGHT ONTO R515, PROCEED AND INTO RAYTON SHOPPING CENTRE, OFF LOAD AND LOAD, BACK USING THE SAME ROUTE.

7.1.1.3. REFILWE MAIN TAXI RANK (Origin), ZONDERWATER HOSPITAL INFORMAL TAXI RANK (Destination) -GPTSHRECUTA3203(1001SQ1001ST00054055)FROM REFILWE MAIN TAXI RANK , LOAD, TURN RIGHT INTO RUMO DRIVE, PROCEED AND TURN LEFT INTO R513 NORTH, TURN LEFT INTO TWEEFONTEIN ROAD, OFFLOAD AND LOAD, PROCEED AND TURN LEFT INTO M10 SOUTH, OFF LOAD AND LOAD, PROCEED TO BYNESPOORT, OFF LOAD AND LOAD, PROCEED AND TURN LEFT INTO R513 EAST, OFF LOAD AND LOAD, PROCEED TO PREMIER MINE HOSTEL OFF LOAD AND LOAD, PROCEED AND TURN RIGHT INTO SHOPPING CENTRE, OFF LOAD AND LOAD, PROCEED AND TURN RIGHT INTO R513, EAST, PROCEED TO FOURWAYS MOTORS GERAGE, OFF LOAD AND LOAD, TURN RIGHT INTO R515 SOUTH, OFFLOAD AND LOAD AND TURN RIGHT INTO ZONDERWATER HOSPITAL INFORMAIL TAXI RANK, OFF LOAD AND LOAD

BACK TO REFILWE USING THE SAME ROUTE.

- 7.1.1.4. REFILWE MAIN TAXI RANK (Origin), RETHABISENG INFORMAL TAXI RANK (Destination) -GPTSHRECUTA3204(1001SQ1001SU00054057)FROM REFILWE MAIN TAXI RANK, LOAD, TURN RIGHT INTO RUMO DRIVE, PROCEED AND TURN RIGHT INTO R513 SOUTH, PROCEED FOURWAYS MOTORS, OFFLOAD AND LOAD, TURN LEFT INTO R513 EAST, PROCEED STAIGHT AND CROSS OVER R568, PROCEED TO RETHABISENG INFORMAL TAXI RANK, OFF LOAD AND LOAD, AND BACK USING THE SAME ROUTE.
- 7.1.1.5. REFILWE MAIN TAXI RANK (Origin), DENNEBOOM STATION MAIN TAXI RANK (Destination) -GPTSHRECUTA3205(1001SQ1001MY00054058)FROM REFILWE MAIN TAXI RANK, LOAD, TURN RIGHT INTO RUMO DRIVE, PROCEED AND TURN RIGHT INTO R513 SOUTH, PROCEED TO FOURWAY MOTORS, OFFLOAD AND LOAD, TURN RIGHT INTO R513 WEST, PROCEED AND TURN LEFT INTO M10 SOUTH, OFF LOAD AND LOAD, PROCEED AND TURN RIGHT INTO M8 (TSAMAYA ROAD), PROCEED AND OFFLOAD ONLY, PROCEED TURN LEFT INTO DENNEBOOM STATION MAIN TAXI RANK, OFF LOAD AND LOAD.

BACK USING THE SAME ROUTE.

7.1.1.6. CULLINAN SHOPPING CENTRE INFORMAL TAXI RANK (Origin), DENNEBOOM STATION MAIN TAXI RANK (Destination) - GPTSHRECUTA3206 (1001SV1001MY00054059)FROM CULLINAN SHOPPING CENTRE INFORMAL TAXI RANK, LOAD, TURN RIGHT INTO R513 EAST, PROCEED TO FOURWAYS MOTOR, LOAD AND OFFLOAD, TURN BACK INTO R513 WEST, PROCEED TO PREMIER MINE HOSTEL, OFF LOAD AND LOAD, PROCEED AND TURN LEFT INTO M10 SOUTH, OFF LOAD AND LOAD, PROCEED AND TURN RIGHT INTO M8 WEST (TSAMAYA ROAD), OFF LOAD ONLY, PROCEED AND TURN LEFT INTO DENNEBOOM STATION MAIN TAXI RANK, OFF LOAD AND LOAD

RETURN BACK USING THE SAME ROUTE.

7.1.1.7. PREMIER MINE HOSTEL INFORMAL TAXI RANK (Origin), DENNEBOOM STATION MAIN TAXI RANK (Destination) -GPTSHRECUTA3207(1001SR1001MY00054060)FROM PREMIER MINE HOSTEL INFORMAL TAXI RANK, LOAD, TURN RIGHT INTO R513 WEST, PROCEED AND TURN LEFT INTO M10 SOUTH, OFF LOAD AND LOAD, PROCEED AND TURN RIGHT INTO M8 WEST (TSAMAYA ROAD), OFF LOAD ONLY, PROCEED AND TURN LEFT INTO DENNEBOOM STATION MAIN TAXI RANK, OFF LOAD AND LOAD,

RETURN BACK USING THE SAME ROUTE.

- 7.1.1.8. CULLINAN SHOPPING CENTRE INFORMAL TAXI RANK (Origin), BRONKHORSPRUIT MAIN TAXI RANK (Destination) - GPTSHRECUTA3209(1001SV1001QQ10054061)FROM CULLINAN SHOPPING CENTER INFORMAL TAXI RANK, LOAD, TURN RIGHT INTO R513 EAST, PROCEED AND TURN RIGHT INTO R568 SOUTH, LOAD AND OFFLOAD, PROCEED TURN RIGHT INTO BRONKHORSPRUIT MAIN TAXI RANK, OFF LOAD AND LOAD AND USE THE SAME ROUTE BACK
- 7.1.1.9. CULLINAN/ZONDERWATER INFORMAL TAXI RANK (Origin), SPRINGS MAIN TAXI RANK (Destination) -GPTSHRECUTA3210(1001SW1001OG10054062)FROM CULLINAN/ZONDERWATER COLLEGE INFORMAL TAXI RANK, LOAD, TURN LEFT INTO R515 SOUTH, PROCEED AND TURN RIGHT INTO R51, PROCEED ACROSS BAPSFONTEIN CROSSING, PROCEED AND PASS PETTIT TOWN, OFFLOAD, PROCEED TO SPRINGS AND TURN LEFT INTO R29, PROCEED UNDER RAILWAY BRIDGE AND TURN RIGHT INTO SPRINGS MAIN TAXI RANK, OFF LOAD AND LOAD.

RETURN BACK USING THE SAME ROUTE.

7.1.1.1 CULLINAN/ZONDERWATER INFORMAL TAXI RANK (Origin), BENONI STATION-LAKESIDE MAIN TAXI RANK (Destination) - GPTSHRECUTA3211(1001SW1001SY10054063)FROM CULLINAN/ZONDERWATER COLLEGE INFORMAL TAXI RANK, LOAD, TURN LEFT INTO R515 SOUTH, PROCEED AND TURN RIGHT INTO R51, PROCEED ACROSS BAPSFONTEIN CROSSING, PROCEED AND PASS PETTIT TOWN, OFFLOAD, PROCEED TO RYNFIELD, OFFLOAD, PROCEED INTO HEILDLEBURG ROAD, PROCEED AND TURN RIGHT TO BENONI CENTRAL STREET, OFFLOAD, TURN RIGHT INTO VOORTREKKER STREET, OFFLOAD, PROCEED AND TURN RIGHT INTO BENONI STATION-LAKE SIDE MAIN TAXI RANK, OFF LOAD AND LOAD.

RETURN BACK USING THE SAME ROUTE.

7.1.1.1 CULLINAN/ZONDERWATER INFORMAL TAXI RANK (Origin), PRETORIA BOSMAN STATION MAIN TAXI RANK (Destination) - GPTSHRECUTA3213(1001SW1001SX00054064)FROM CULLINAN/ZONDERWATER INFORMAL TAXI RANK, LOAD, TURN LEFT INTO R515 SOUTH, PROCEED AND PASS RAYTON, PROCEED AND TURN RIGHT INTO N4 WEST, PROCEED INTO PRETORIUS STREET, TURN LEFT INTO PAULKRUGER STREET, PROCEED INTO PRETORIA BOSMAN STATION MAIN TAXI RANK, OFF LOAD AND LOAD.

AND RETURN BACK USING PAULKRUGER STREET, TURN RIGHT INTO SCHOEMAN STREET, PROCEED INTO N4 EAST, PROCEED AND OFFRAMP LEFT INTO R515 NORTH PROCEED TO CULLINAN TAXI RANK.

7.1.1.1 CULLINAN/ZONDERWATER INFORMAL TAXI RANK (Origin), PRETORIA BOSMAN STATION MAIN TAXI RANK (Destination) - GPTSHRECUTA3213A1(1001SW1001SX00054065)ALTERNATIVE ROUTE: A1 FROM CULLINAN/ZONDERWATER INFORMAL TAXI RANK, LOAD, TURN LEFT INTO R515 SOUTH, PROCEED AND TURN RIGHT INTO R104 WEST, OFFLOAD AND LOAD, PROCEED TO DONKERHOEK SHOPPING CENTER, OFFLOAD AND LOAD, PROCEED AND CROSS HANS STRIJDOM ROAD, PROCEED TO SILVERTON, OFFLOAD ONLY, PROCEED AND TURN LEFT INTO PRINSLOE STREET, OFFLOAD ONLY, PROCEED AND TURN RIGHT INTO PRETORIUS STREET, OFFLOAD ONLY, TURN LEFT INTO PAUL KRUGER STREET, TURN RIGHT INTO SCHEIDING STREE, OFFLOAD ONLY, PROCEED INTO BOSMAN STATION MAIN TAXI RANK, OFFLOAD AND LOAD.

RETURN ROUTE:

FROM PRETORIA BOSMAN STREET MAIN TAXI RANK, LOAD, TURN RIGHT INTO JACOB MARE STREET, PROCEED AND TURN LEFT INTO PAUL KRUGER STREET, TURN RIGHT INTO SKINNER STREET, PROCEED AND TURN RIGHT INTO CHURCH STREET, PROCEED AND PASS SILVERTON, PROCEED TO AND CROSS HANS STRIJDOM, OFFLOAD AND LOAD, TURN LEFT INTO R515, PROCEED UNTIL CULLINAN/ZONDERWATER INFORMAL TAXI RANK.

OFFLOAD AND LOAD

1) AOGPGP0127928 6	3 2) JN MANALA 7601085625083		831, Rosslyn, Rosslyn, 0200 nited Taxi Association
4) LNWN/A15182	Transfer of OL	5) 1 x 13 (Seating)	
6	5)		Gazette Number:	GPGTSHW925 (22 Aug 2019)
	7.1.) Proposed List c 7.1.1.) Minibus taxi-t			
7	BRCNWGU Rosslyn, PT Park Town,(St,Vermeule	a NU (Brits Rural) (Origin), BLOED (Pretor TA02(6201FP136V3N10047272)from Gara A North,Wonderboom, Capital Park DF Malan,Orchards, Chantelle en, et,Bloed Street Taxi Rank and Back.	ankuwa Taxi Rank to	Pretoria in Bloed Street Taxi Rank through
1) AOGPGP0127929 6	9 2) MJ MAHLANGU 6501195285086	,	, SOSHANGUVE, PRETORIA, 0152 Local and Long Distance Taxi
4) LGPGP01122912	Transfer of OL	5) 1 x 15 (Seating))
6	5)		Gazette Number:	GPGTSHW925 (22 Aug 2019)
	7.1.) Proposed List c 7.1.1.) Minibus taxi-t			
7	.1.1.1. MARABAST	AD MAIN TAXI RANK (Origin), Marble Hal	l (Marblehall) (Via Po	int 1), Marble Hall (Marblehall) (Destination) -
				20

GPTSH(BPLALDTA)0303.INP(1001IF8201N610058112)0304 FROM MARABASTAD TAXI RANK, LOAD TURN LEFT INTO BOOM STREET, TURN LEFT INTO SOUTPAN ROAD, PROCEED AND ENTER THE CIRCLE, TURN LEFT INTO BAVIANSPOORT ROAD, PROCEED INTO MOLOTO ROAD, PROCEED INTO R573 IN MHLANGA, TURN LEFT INTO 15 BATALION ROAD, TURN RIGHT INTO VALBANK ROAD, PROCEED AND TURN LEFT INTO R573, PROCEED AND TURN LEFT INTO MARBLE HALL TAXI RANK.

RETURN USING SAME ROUTE

7.1.1.2. MARABASTAD MAIN TAXI RANK (Origin), Brits Taxi Rank (Destination) -

GPTSH(BPLALDTA)0303a.INP(1001IF6000Z810058114)0303 FROM PRETORIA MARABASTAD TAXI RANK, LOAD, TURN LEFT INTO COWIE STREET, PROCEED AND PASS BOOM STREET, TURN RIGHT INTO DF MALAN, OFFRAMP INTO VAN DER HOF ROAD, PROCEED STRAIGHT PASS SWARTSPRUIT, PROCEED AND PASS BOKENHOUTKLOOF ROAD, PROCEED AND PASS R511, PROCEED STRAIGHT INTO N4, PROCEED PASS R566, TURN RIGHT INTO CROCODILE STREET, PROCEED STRAIGHT INTO BRITS TAXI RANK. DROP OFF AND LOAD.

RETURN BACK USING THE SAME ROUTE.

ON RETURN: FROM VAN DER HOF ROAD, TURN LEFT INTO BAZAAR STREET, TURN RIGHT INTO COWIE STREET, PROCEED AND ENTER PRETORIA MARABASTAD TAXI RANK.

1) AOGPGP0127930 2) MATOME MACK RAPHOHLE 5 5810205538082	3) STAND NO 10101, KEKANA GARDENS, HAMMANSKRAAL, 0000 SIMUNYE TAXI ASSOCIATION
4) not available New OL6)	5) 1 x 15 (Seating) Gazette Number: GPGTSHW925 (22 Aug 2019)

7.1.) Proposed List of Routes

7.1.1.) Minibus taxi-type service

- 7.1.1.1. HAMMANSKRAAL/KOPANONG MAIN TAXI RANK (Origin), Marapyane (Dr J S Moroka Rural) (Destination) -GPTSH(SITA)3304(1001Q08201M610195969)FROM HAMMANSKRAAL TAXI RANK TURN LEFT INTO MAMAKARA ROAD. TURN LEFT INTO RUSTE IWTER ROAD, TURN RIGHT INTO PANKOP ROAD, OFFLOAD AND PROCEED AND OFFLOAD IN PHAKE, PROCEED TO MAMETHLAKE AND OFFLOAD, PROCEED TO NOKENG AND OFFLOAD, TURN LEFT TOWARDS GA-SEABE AND OFFLOAD, TURN RIGHT TOWARDS GREENSIDE OFFLOAD AND PROCEED TO MARAPYANE, TURN RIGHT INTO MARAPYANE TAXI RANK OOFLOAD AND LOAD. RETURN THE SAME WAY BACK TO HAMMANSKRAAL TAXI RANK.
- 7.1.1.2. BELLE OMBRE MAIN TAXI RANK (Origin), Giyani Taxi Rank (Destination) -GPTSH(SITA)3305(1001R95001EP10195971)FROM BELLE OMBRE TAXI RANK LOAD, TURN RIGHT INTO SCHUBART STREET, TURN LEFT INTO SCHOEMAN STREET, PROCEED STRAIGHT AND JOIN N1 NORTH, PROCEED STRAIGHT INTO BAKWENA PLAZA TOLL GATE, PROCEED STAIGHT INTO CAROUSEL PLAZA, TURNLEFT INMTO R101, IN VAN RENSBURG, PROCEED STRAIGHT INTO PHIPHIRUST, PROCEED STRAIGHT ON N1 THROUGH PIETERSBURG, OFF RAMP INTO GROBLERS STREET, TURTNNLEFT INTO MARKET STREET, PROCEED STAIGHT AND JOIN N1, TO MATOKS DROP OFF, AT MASUBELELE TAXI RANK, PROCEED STRAIGHT WITH RAMPOKGOPA ROAD.OFF RAMP INTO MOEKETSI ROAD PROCEED STRAIGHT AND JOIN R81, PROCEED STRAIGHT INTO GIYANE SHELL GARAGE DROP OFF, PROCEED STRAIGHT INTO GIYANE TAXI RANK DROP OFF AND LOAD. RETURN ROUTE: RETURN BACK SAME ROUTE UNTIL N1, PROCEED STRAIGHT AND JOIN N1, PROCEED STRAIGHT AND JOIN TO BELLE NM2 NORTH, NORTH PRETORIA STREET, TURN LEFT INTYO NELSON MANDELA DRUME TAXIDA DOUTENTED ON THE DETETT WITO MAND LEFT INTYO NELSON MANDELA

DRIVE, TURN RIGHT INTO SKINNERT STREET, TURN LEFT INTO ANDRIES STREET, TURN RIGHT INTO SCHEIDING STREET, TURN RIGHT INTO BOSMAN STREET, DROP OFF, TURN LEFT INTO PRETOIUS STREET, TURN RIGHT INTO POT GIETER STREET, DROP OFF AT BELLE OMBRE TAXI RANK.
 7.1.1.3. BELLE OMBRE MAIN TAXI RANK (Origin), Hoedspruit (Drakensberg Rural) (Destination) - GPTSH(SITA)3302(1001R95209C510195973)FROM BELLE OMBRE TAXI RANK LOAD, TURN LEFT INTO BOOM STREET, PROCEED AND JOIN EDMOND STREET, TURN RIGHT INTO MANDELA DRIVE, TURN LEFT INTO SCHOEMAN STREET, DIAN JOIN EDMOND STREET, TURN RIGHT INTO MANDELA DRIVE, TURN LEFT INTO SCHOEMAN STREET AND RIME HAVE TOWARDES WITRANK AND TURN LEFT INTO BELLEAST AND RIMET.

SCHOEMAN STREET AD JOIN N14 HIGH WAY TOWARDS WITBANK AND TURN LEFT INTO BELLFAST AND RIHGT INTO DULLSTROOM ROAD AND PROCEED LYDENBURG, PROCEED TO OHRIGSTAD, PROCEED AND PASS THROUGH JG STRYDOM TUNNEL AND LEFT INTO TZANEEN ROAD, TURN LEFT INTO THE OAKS TAXI RANK FOOLOAD AND LOAD, RETURN THE SAME ROUTE UNTIL N4 AND JOIN PRETORIA STREET, TURN LEFT INTO PRISLOO STREET, TURN RIHGT NITO READ STREET, TURN RIGHT INTO WALKER STREET STREET THEN PROCEED INTO AND RIGHT INTO SCHEDING STREET, PROCEED INTO BOSMAN STREET, OFFLOAD AND TURN LEFT INTOBLOED STREET AND RIGHT INTO JERUSALEM STREET, OFFLOAD AND TURN RIGHT INTO BOOM STREET, TURN LEFT INTO POTGIETER STREET AND STRAIGHT INTO BELLE OMBRE TAXI RANK OFFLOAD AND LOAD.

- 7.1.1.4. HAMMANSKRAAL/KOPANONG MAIN TAXI RANK (Origin), Marapyane (Dr J S Moroka Rural) (Destination) -GPTSH(SITA)3304A(1001Q08201M610196053)FROM HAMMANSKRAAL TAXI RANK TURN LEFT INTO MAMAKARA ROAD. TURN RIGHT INTO R101, PROCEED STRAIGHT AND JOIN PIENAARS, TURN RIGHT INTO RUST DE WINTER ROAD, TURN LEFT INTO PANKOP ROAD, PROCEED STRAIGHT OFF LOADING AND LOAD ALL THE WAY UNTIL MARAPYANE TAXI RANK OFF-LOAD AND LOAD AND BACK THE SAME ROUTE.
- 7.1.1.5. BLOED STREET TAXI RANK (Origin), NATALSPRUIT HOSPITAL TAXI RANK (Destination) -GTSH(SITA)3306(10010510024510197754)FROM BLOED MALL TAXI RANK TURN RIGHT INTO BLOED STR, AND TURN LEFT INTO THABO SEHUME (ANDRIES) STR. PROCEED INTO NELSON MANDELA DRIVE, JOIN M3, JOIN N14 AT THE TRAFFIC LIGHTS TURN RIGHT, IMMEDIATELY TURN LEFT INTO N14. PROCEED INTO N1(JHB) PROCEED ALONG N1 (JHB) INTO N3, TURN LEFT INTO OLD HEIDELBURG RD, AND TURN RIGHT INTO BLACK REEF RD. TURN RIGHT, PROCEED WITH BLACK REEF RD. JOIN KGOTSO STR, PROCEED INTO NATALSPRUIT TAXI RANK DROP –OFF AND LOAD. RETURN THE SAME ROUTE.

ALTERNATIVE ROUTE: FROM BLOED MALL TAXI RANK TURN RIGHT INTO BLOED STR, AND LEFT INTO THABO SEHUME (ANDRIES) STR. PROCEED INTO NELSON MANDELA DRIVE, JOIN R21. PROCEED AND JOIN R24 (JHB) JOIN N3. TURN LEFT INTO OLD HEIDELBURG RD, AND TURN RIGHT INTO BLACK REEF RD, TURN RIGHT . PROCEED WITH BLACK REEF RD. JOIN KGOTSO STR, PROCEED INTO NATALSPRUIT TAXI RANK DROP-OFF AND LOAD.

7.1.1.6. BLOED STREET TAXI RANK (Origin), Esangweni (Esangweni) (Destination) -GTSH(SITA)3307(1001051000JB10197755)FROM BLOED MALL TAXI RANK TURN RIGHT INTO BLOED STR, AND TURN LEFT INTO SCHUBART STR. PROCEED TO CORRECTIONAL SERVICES. PROCEED WITH BEN SCHOEMAN HIGHWAY. JOIN N14, PROCEED INTO N1(JHB) OFF –RAMP INTO ALLAN ROAD. PROCEED INTO MODDERFONTEIN RD. PROCEED AND TURN LEFT INTO E.T MDAKA AVENUE, TURN LEFT INTO MADUNA DRIVE. TURN LEFT INTO NYATHI STR. TURN LEFT INTO ANDREW MAPHETO DRIVE. TURN RIGHT INTO BENDI STR. TURN LEFT INTO THITENG / ESANGWENI TAXI RANK. DROP-OFF AND LOAD.RETURN THE SAME ROUTE.

FROM BLOED TAXI RANK TURN RIGHT INTO BLOED STR, TURN LEFT INTO ANDRIES STR. PROCEED AND TURN RIGHT INTO NELSON MANDELA DRIVE. PROCEED INTO M18 (CENTURION). TURN RIGHT INTO EUFEES RD (M7) IMMEDIATELY TURN LEFT INTO M14. PROCEED INTO N1 (JHB) OFF-RAMP INTO ERASMUS (OLD JHB RD). PROCEED AND TURN RIGHT INTO BRAKFONTEIN RD. (R562). PROCEED AND TURN RIGHT INTO MODDERFONTEIN RD. PROCEED AND TURN LEFT INTO E.T MDAKA AVENUE. TURN LEFT INTO MADUNA DRIVE . TURN LEFT INTO NYATHI STR. TURN LEFT INTO ANDREW MAPHETO DRIVE . TURN RIGHT INTO BENDI STR. TURN LEFT INTO THITENG / ESANGWENI TAXI RANK DROP –OFF AND LOAD.

ALTERNATIVE ROUTE: FROM BLOED MALL TAXI RANK TURN RIGHT INTO BLOED STR, TURN LEFT INTO THABO SEHUME (ANDRIES) STR. PROCEED TO M18 (OLIFANTSFONTEIN RD) TURN RIGHT INTO R562 (MIDRAND). PROCEED AND TURN LEFT INTO INDUSTRIAL RD. PROCEED INTO RTJ NAMANE DR. PROCEED AND RIGHT INTO ANDREW MAPHETO DR. PROCEED AND TURN LEFT INTO BENJAMIN STR. PROCEED AND TURN LEFT INTO THITENG TAXI RANK DROP-OFF AND LOAD.

7.1.1.7. BELLE OMBRE MAIN TAXI RANK (Origin), Burgersfort Taxi Rank (Destination) -

GPTSH(SITA)3401(1001R95000ZA10120851)FROM BELLE OMBRE RANK LOAD, TURN RIGHT INTO SHUBART STREET, TURN LEFT INTO SCHOEMAN STREET AND JOIN N4, PROCEED STRAIGHTAND OFF RAMP IN MIDDLEBURG R35, TURN RIGHT INTO ROSENEKAL OFF LOAD, PROCEED STRAIGHT ON R555, TO STEEL POORT OFF LOAD, TURN RIGHT INTO R37, PROCEED STRAIGHT AND TURN LEFT INTO BURGERSFORT TAXI RANK DROP OFF AND LOAD AND RETURN BACK SAME ROUTE STRAIGHT INTO PRETORUIS STREET TURN LEFT INTO MANDELA STREET AND TURN RIGHT INTO SKINNER STREET , AND TURN RIGHT INTO ANDRIES STREET, TURN RIGHT INTO SCHEIDING STREET, AND TURN RIGHT INTO BOSMAN STREET, OFF LOAD AND TURN LEFT INTO PRETORIUS STREET, TURN RIGHT INTO POTGIETER STREET AND PROCEED STRAIGHT INTO POTGIETER STREET AND PROCEED STRAIGHT INTO BELLE OMBRE TAXI RANK

7.1.1.8. BELLE OMBRE MAIN TAXI RANK (Origin), Giyani Taxi Rank (Destination) -GPTSH(SITA)3402(1001R95001EP10120852)FROM GIYANE TAXI RANK LOAD, TURN RIGHT INTO SHIRBART STREET, TURN LEFT INTO SCHOEMAN STREET, JOIN N1 NORTH, PROCEED STRAIGHT INTO BAKWENA PLAZA TOLL GATE, PROCEED STRAIGHT INTO CAROUSEL PLAZA, TURN LEFT INTO R101 IN VAN RENSBURG, PROCEED STRAIGHT INTO PHIPHIRUST, PROCEED ON N1 THROUGH PIETERSBURG, OFF RAMP INTO GROBLERS STREET TURN LEFT INTO MARKET STEET, JOIN N1 STREET TO MATOKS, OFF LOAD AT MASUBELELE TAXI RANK PROCEED STRAIGHT INTO RAMOKGOPA ROAD, OFF RAMP INTO MOEKETSI ROAD, JOIN R81, PROCEED STRAIGHT INTO GIYANE SHELL GARAGE AND PROCEED STRAIGHT INTO GIYANE TAXI RANK OFF LOAD AND LOAD AND RETURN BACK SAME ROUTE UNTIL N1, JOIN N2 NORTH PRETORIA STREET AND TURN LEFT INTO NELSON MANDELA DRIVE, TURN RIGHT INTO SKINNER STREET, TURN LEFT INTO ANDRIES STREET, TURN RIGHT INTO SCHEIDING STREET, TURN RIGH INTO BOSMAN STREET OFF LOAD, TURN LEFT INTO PRETIORIUS STREET, TURN RIGHT INTO POTGIETER STREET, OFF LOAD AT BELLE OMBRE

TAXI RANK.

7.1.1.9. PRETORIA BLOED STREET MAIN TAXI RANK (Origin), Marapyane (Dr J S Moroka Rural) (Destination) -GPTSH(SITA)3403(10010L8201M610120853)FROM PRETORIA BLOED WEST TAXI RANK LOAD, TURN LEFT INTO VAN DER WALT AND TURN RIGHT INTO BOOM STREET, TURN LEFT INTO DR SALVAGE, PROCEED STRAIGHT INTO SOUTPAN ROAD, TURN LEFT INTO C.R. SWART AVENUE, TURN RIGHT INTO STORMVOEL, TURN LEFT INTO N1 NORTH, OFF RAMP INTO PIENAARS RIVER TURN RIGHT INTO RUST DER VENTER, TURN LEFT INTO N1 NORTH, OFF LOAD, PROCEED STRAIGHT UNTIL PHAKE VILLAGE, OFF LOAD PROCEED STRAIGHT UNTIL MAMEHLAKE VILLAGE, OFF LOAD PROCEED STRAIGHT UNTIL NOKANENG VILLAGE OFF LOAD, PROCEED UNTIL SIABE VILLAGE OFF LOAD PROCEED STRAIGHT AND TURN RIGHT INTO MARAPIYANE TAXI RANK, OFF LOAD AND LAOD AND RETURN BACK THE SAME ROUT UNTIL PRINSLOO STREET. TURN RIGHT INTO BLOED STREET TURN RIGHT INTO RIET STREET, TURN RIGHTI INTO WALKER STREET TURN INTO SCHEIDING STREET AND PROCEED STRAIGHT INTO BOSMAN STREET OFF LOAD AND TURN LEFT INTO BLOED STREET PROCEED STRAIGHT AND TURN RIGHT INTO JERUSALEM STREET OFF LOAD AND TURN RIGHT INTO BOOM STRRET TURN LEFT INTO POTGIETER STREET, PROCEED INTO BELL OMBRE STREET OFF LOAD AND RETURN TO BOOM STREET TURN RIGHT INTO BLOEDWEST TAXI RANK.

> 3) 1884 EXT 9B, Soshanguve, Soshanguve, 0152 Ga-Rankuwa United Taxi Association

> Gazette Number: GPGTSHW925 (22 Aug 2019)

1) AOGPGP0127933 2) TP Molete 5910085538085

6)

- 7.1.1.) Minibus taxi-type service
- 7.1.1.1. GA-RANKUWA MAIN TAXI RANK (Origin), Bloed Street Taxi Rank(Pretoria) (Destination) -GPTSH(GUTA)4013(10021A10010O00202146)From Ga-rankuwa taxi rank to Pretoria Bloed Street Taxi rank via Rosslyn, Orchards, Chantelle, WonderPark, Tereza Park, PTA North, Wonderboom, Park town, DF Malan, Capital Park, Paul Kruger St, Andries St, Vermeulen St, Du Toit St, Bloed Street Taxi Rank and Back.

5) 1 x 15 (Seating)


- 7.1.1.2. Ga-Rankuwa Taxi Rank(Ga-Rankuwa) (Origin), Van Der Waldt & Bloed (Van Der Waldt & Bloed) (Destination) -GPTSH(GUTA)4014(1000ZJ1000LF00202147)From Ga-Rankuwa taxi Rank to Pretoria Taxi Rank (Van der Walt Street) via Rosslyn, Orchards, WonderPark via R80, VanderHoff St, Marabastad to Pretoria Taxi Rank-Van Der Walt Street and return.ALTERNATIVE 1. From Ga-Rankuwa taxi Rank through Klersroord, Wonderboom, D.F. Malan drive, Boom Street, Schubart street, Paul Kruger, Andries street, into Vermeulen Street, Beatrix Street, Du Toit street into Bloed Street to Bloede Street Taxi Rank and Back.
- 7.1.1.3. Ga-Rankuwa Zone1 (Ga Rankuwa) (Origin), Soshanguve (Northern Pretoria) (Destination) -GPTSH(GUTA)4006(12062012055T00202094)GARANKUWA TAXI RANK TO SOSHANGUVE:FROM GARANKUWA TAXI RANK AND GEORGE MUKHARI HOSPITAL LOAD AND TURN LEFT PASS MEDUNSA AND MEDUNSA STATION.PROCEED AND TURN LEFT INTO (M17) DROP OFF/LOAD.PROCEED INTO EXTENSION 10 AND 11 DROP OFF/LOAD. PROCEED INTO T.T EXTENSION DROP OFF/LOAD. PROCEED INTO SOSHANGUVE EXT UU AND WW DROP OFF/LOAD. PROCEED TURN LEFT INTO BUITEKANT ROAD (LEBALENG) DROP OFF/LOAD PROCEED, TURN LEFT INTO SOSHANGUVE BLUE MAIN TAXI RANK DROP OFF/LOAD TURN BACK SAME ROUTE TO GARANKUWA TAXI RANK AND GEORGE MUKHARI HOSPITAL.
- 7.1.1.4. Ga-Rankuwa NU (Brits Rural) (Origin), Mahikeng Taxi Rank (Destination) -GPTSH(GUTA)4001(1201FP6000YX10152885)FROM GA-RANKUWA TAXI RANK TURN LEFT INTO PILANE STREET. PROCEED STRAIHGT AND TURN LEFT INTO KGWARE ROAD (M21), TURN RIGHT INTO (OLD N4) ROAD, PROCEED TO SPOORWEG R566,TURN RIGHT HERWOED(R511),TURN LEFT PIENAAR STREET,TURN LEFT DEWITS STREET INTO BRITS TAXI RANK OFFLOAD/LOAD BACK INTO RUGTER STREET, TURN RIGHT INTO(N4) PROCEEDTHROUGH SHELL ULTRA CITY MARIKANA TOLL PLAZA OFF RAMP(R30), NELSON MANDELA DRIVE,TURN RIGHT BOSCH STREET,PROCEED TURN LEFT.PRESS MBEKI STREET STRAIGHT INTO RUSTERNBURG TAXI RANK OFFLOAD /LOAD AND BACK INTO WATSONIA STREET, BACK INTO RUSTERNBURG KLOOF(N4), PROCEED STRAIGHT MOGWASE (R566)HIGHWAY LOST CITY (R566) PROCEED STRAIGHT INTO SWARTRUGENS (N4), TURN INTO (R509) PROCEED STRAIGHT TO TAXI RANK OFFLOAD, PROCEED STRAIGHT INTO (N4) HIGHWAY MAIN STREET TO MAFIKENG TURN LEFT GERRIT MARITS , TURN LEFT TO SHIPPART STREET (R49) TURN RIGHT INTO RISSIK STREET INTO MAFIKENG TAXI RANK AND RETURN THE SAME THE SAME ROUTE.
- 7.1.1.5. Ga-Rankuwa NU (Brits Rural) (Origin), Mahikeng Taxi Rank (Destination) -GPTSH(GUTA)4001A1(1201FP6000YX10152886)FROM GARANKUWA TAXI RANK THROUGH PILANE STREET TURN LEFT KGWARE ROAD ,JUMP OLD (N4) HIGHWAY ,DE WILD (R566) ROAD PROCEED STRAIGHT BRITS (R512) ROAD PROCEED STRAIGHT MARIKANA TOLL PLAZA ,PROCEED STRAIGHT RUSTERNBURG (R513) TURN LEFT KOSTER ROAD (R52) PROCEED STRAIGHT LICHTENBURG(R503) TURN RIGHT RISSIK STREET TURN

⁴⁾ not available New OL

^{7.1.)} Proposed List of Routes

CONTINUES ON PAGE 130 - PART 2

This gazette is also available free online at www.gpwonline.co.za



RIGHT GERRIT MARITS(R18) DRIVE PROCEED STRAIGHT TURN LEFT ROOIGROUND (ITSOSENG)DRIVE TURN RIGHT BAKERVILLE (505) ROAD TURN RIGHT INTO SHIPPORT (R49) TURN LEFT INTO SLURRY ROAD INTO MAFIKENG TAXI RANK OFFLOAD/LOAD BACK INTO MOFOLO STREET LEFT INTO VALLEY STRAIGHT PROCEED TO MMABATHO TAXI RANK OFFLOAD/LOAD RETURN THE SAME ROUTE.

- 7.1.1.6. Ga-Rankuwa NU (Brits Rural) (Origin), Rustenburg Taxi Rank(Rustenburg) (Destination) -GPTSH(GUTA)4002(1201FP6000YJ10152887)FROM GARANKUWA TAXI RANK TURN LEFT INTO PILANE STREET TURN LEFT INTO KGWARI ROAD (M21),TURN RIGHT INTO DE WILD (R566) ROAD PROCEED STRAIGHT BOKFONTEIN STREET TURN LEFT(R30) ROAD TURN RIGHT INTO (N4) FREEWAY NEXT TO SHELL GARAGE POROCEED STRAIGHT MOOI NOOI TOLL PLAZA,PROCEED INTO (N4) HIGHWAY INTO (R30) ROAD TURN LEFT ENGINE GARAGE ,LEFT INTO NELSON MANDELA DRIVE, STRAIGHT BETWEEN TWO BP GARAGE TURN LEFT,INTO MALAN STREET LEFT INTO RUSTERNBURG TAXI RANK OFFLOAD/LOAD AND RETURN THE SAME ROUTE.
- 7.1.1.7. Ga-Rankuwa NU (Brits Rural) (Origin), Rustenburg Taxi Rank(Rustenburg) (Destination) -GPTSH(GUTA)4002A1(1201FP6000YJ10152888)FROM GARANKUWA TAXI RANK MOLOTLE STREET TURN LEFT PILANE STREET, TURN LEFT INTO KWARI ROAD(M21) PROCEED UP TO SKIETFONTEIN BUTCHERY TURN RIGHT INTO SILKAATSNEK STREET TURN LEFT XANADU ROAD(R512) PELINDABA TOLL PLAZA BROEDESTROOM ROAD(R512) TURN LEFT INTO (R512) TUNNEL PROCEED STRAIGHT NEXT TO IFAFA MALL TURN LEFT ECO-PARK STREET TURN RIGHT WESTLAKE STREET PROCEED STRAIGHT NEXT TO IFAFA MALL TURN LEFT ECO-PARK STREET) TURN RIGHT INTO BYEKOS STREET (R514) BEETHOVEN STREET (R511) TURN LEFT RUSTERNBURG ROAD THEN INTO SCOTT STREET HAKUNA MATATA TUNNEL NEXT TO ENGINE GARAGE PROCEED STRAIGHT(R512) ROAD TYHEN INTO MOOI NOOI ROAD(R104),BUFFELSFONTEIN STREET INTO MAJAKANENI STREET STRAIGHT INTO ELANDSDRIF ROAD (R104) AND PROCEED ALONG (R104) INTO (N4) FREEWAY OFFRAMP.TURN INTO VALENCIA STREET(R24) TURN RIGHT WATERVAL ROAD (R30) TURN LEFT MOLEM STREET INTO NELSON MANDELA DRIVE TURN RIGHT MALAN STREET LEFT INTO RUSTERNBURG TAXI RANK OFFLOAD/LOAD RETURN THE SAME ROUTE.
- 7.1.1.8. Ga-Rankuwa NU (Brits Rural) (Origin), Brits Taxi Rank (Destination) -GPTSH(GUTA)4004(1201FP1000Z800152889)FROM GOERGE MUKHARI HOSPITAL TAXI RANK LOAD,TURN RIGHT INTO PILANE STREET AND LEFT PROCEED STRAIGHT AND TURN LEFT INTO KGWARE ROAD PROCEED AND TURN RIGHT INTO (R566) PROCEED STRAIGHT INTO INDUSTRIAL SITE TURN RIGHT INTO KROKODIL DRIFT AVENUE PROCEED AND TURN RIGHT INTO PIET-PRETORIUS STREET PROCEED AND TURN LEFT INTO TARF STREET PROCEED AND TURN LEFT INTO MARTHINUS RUS STREET DROP OFF PROCEED TURN RIGHT INTO BRITS HENDRICK VERWOED AVENUE PROCEED STRAIGHT AND TURN RIGHT INTO BRITS MAIN TAXI RANK DROP OFF GO BACK AND JOIN CROCODILE,TURN RIGHT PROCEED,TURN LEFT INTO PIENAAR STREET BRITS C.B.D DROP OFF PROCEED AND TURN LEFT INTO BEHRENSSTREET PROCEED TURN RIGHT INTO BEHRENS GARAGE ,TAXI RANK DROP OFF/LOAD TURN RIGHT INTO BEHRENS STREET TURN LEFT INTO RAILWAY STREET PROCEED AND TURN RIGHT INTO RAILWAY LINE,TURN LEFT INTO MSTREET PROCEED,STOP SIGN TURN INTO CAREL STREET PROCEED AND TURN LEFT INTO CROCODILE STREET PROCEED,ROBOT TURN RIGHT INTO HENDRIK VERWOED AVENUE GO BACK TO GARANKUWA USING THE SAME ROUTE.
- 7.1.1.9. Ga-Rankuwa NU (Brits Rural) (Origin), Mabopane railway Station Taxi Rank(Brits) (Destination) -GPTSH(GUTA)4005(1201FP1000ZC00152890)FROM GARANKUWA TAXI RANK, LOAD, TURN LEFT INTO MOLOTLEGI STREET, TURN RIGHT INTO GARANKUWA SHOPPING COMPLEX. DROPOFF/LOAD, TURN INTO Various ZONES (1,2,3,4,5,6,7,8,15RDP,16 & 20) TURN BACK INTO MOLOTLEGI STREET PROCEED AND TURN RIGHT INTO LUCAS MANGOPE DRIVE (M21) DROP OFF/LOAD PROCEED THROUGH TSUNAMI VILLAGE.DROP OFF/LOAD PROCEED INTO UNIT 17 DROP OFF/LOAD PROCEED INTO GARANKUWA INDUSTRIAL SITE DOP OFF/LOAD.PROCEED INTO HEBRON DROP OFF/LOAD PROCEED INTO ODI HOSPITAL DROP OFF/LOAD. PROCEED STRAIGHT WITH ODINBURG ROAD, PROCEED TO KLIPGAT TAXI RAK OFFLOAD, BACK TO ODINBURG ROAD TURN LEFT TO ODI PRESON STREET, TURN BACK INTO LUCAS MANGOPE DRIVE PROCEED INTO MORULA SUN DROP OFF/LOAD, PROCEED INTO MABOPANE TOWNSHIP DROP OFF/LOAD PROCEED TURN LEFT INTO LUCAS MANGOPE ROAD DROP OFF/LOAD PROCEED TO LEBANON STREET. TURN RIGHT INTO NGAKA MASEKO HIGH SCHOOL, DROP OFF/LOAD PROCEED TURN RIGHT MATHLENG STREET ,DROP OFF/LOAD PROCEED INTO SIAMISANG PRIMARY SCHOOL DROP OFF/LOAD. PROCEED AND TURN RIGHT AND LEFT DROP OFF/LOAD PROCEED INTO MABOPANE SHOPPING COMPLEX DROP OFF. PROCEED AND TURN RIGHT INTO MABOPANE STATION TAXI RANK.DROP OFF/LOAD TURN BACK THE SAME ROUTE TO GARANKUWA.
- 7.1.1.1 Ga-Rankuwa NU (Brits Rural) (Origin), BLOED STREET TAXI RANK (Destination) -GPTSH(GUTA)4007(1201FP1001O510152891)FROM GARANKUWA HOSPITAL TAXI RANK INTO PILANE PILANE STREET, TURN RIGHT INTO MOLOTLEGI, TURN RIGHT INTO(R566)ROSSLYN ROAD PROCEED STRAIGHT, TURN RIGHT INTO DOREEN ROAD(M20) SPAR COMPLEX.TURN LEFT TO DAAN DE WET NEL DRIVE INTO FIRST STREET TO PRETORIA NORTH INTO GERRIT MARITZ, TURN RIGHT KOOS DE LANEY DROP OFF/LOAD TURN LEFT PRESIDENT STEYN, TURN RIGHT TO RACHEL DE BEER STREET DROP OFF/LOAD, PAUL KRUGER TO WONDERBOOM DROP OFF/LOAD, DF MALAN(M1) DRIVE.TURN LEFT TO LAVENDER DRIVE, MAKRO TO LOUIS TRIECHARTT STREET, TO FRED NICHOLSON STREET, FRANCINAHSTREET, VOORTREKKER STREET, Y-JUNCTION, HF VERWOED STREET TO VOORTREKKER STREET(M5), DR SAVAGE STREET, SOUTPANSBERG STREET, BOOM STREET DROP OFF/LOAD AND TURN RIGHT INTO PRINSLOO STREET, TURN LEFT TO VAN DER

WALDT STREET AND TO BLOED STREET TAXI RANK.

7.1.1.1 Ga-Rankuwa NU (Brits Rural) (Origin), Mothutlung Taxi Rank(Brits) (Destination) -GPTSH(GUTA)4003(1201FP10010C00152892)FROM GARANKUWA OK TAXI RANK,LOAD,TURN RIGHT AND LEFT INTO KGWARE ROAD PROCEED STRAIGHT INTO ZONE 16,JEALOUS DOWN TURN RIGHT PROCEED-STRAIGHT INTO MMAKAU DROP OFF AND LOAD,PROCEED STRAIGHT TO MOUMONG DROP OFF/LOAD TURN RIGHT INTO MOTHUTLUNG DROPOFF/LOAD,PROCEED TO ENGEN GARAGE TURN LEFT DROP OFF/LOAD. PROCEED STRAIGHT AND TURN RIGHT DROP OFF/ LOAD,PROCEED STRAIGHT TO STOP SIGN,TURN RIGHT DROP OFF/LOAD.PROCEED STRAIGHT BACK TO GARANKUWA SAME ROUTE.

1) AOGPGP0127933 2) C MASILELA 5811105667088	 BLOCK A ROOM17, MAMELODI, PRETORIA, 0122		
4	Mamelodi Local Long Distance Taxi Association		
4) not available New OL6)	5) 1 x 15 (Seating) Gazette Number: GPGTSHW925 (22 Aug 2019)		

7.1.) Proposed List of Routes

- 7.1.1.) Minibus taxi-type service
- 7.1.1.1. MAHUBE VALLEY (MAMELODI EAST) (Origin), CENTURION CBD MAIN TAXI RANK (Destination) -

GPTSH(MALLDTA)2114(1000PR1001U900195631)From Mahube Maxcity Taxi Rank turn left to Hans Strydjom Road proceed turn left into Hector Peterson Avenue proceed to Lusaka at Trafic Circle on Konyane Street offload and load and get back to Hector Peterson Road proceed into Hector Peterson Avenue proceed past Kgarara Avenue on the left proceed past Tepanyeko Avenue on the right proceed pick - up at corner at Tshukudu street next to Victory General Dealer proceed past Meetsee - A - Bophelo Primary School on the right proceed past Benjamin Seema street proceed past Maswanganye street proceed past Benjamin Seema street on the right proceed Shubane Street on the left past Napasadi Street on the right proceed past the clinic on the left past Ndwandwa Street on the right past Rev. Smith Street on the right turn left into Hans Strydjom proceed past Shilovane Street proceed past Mohwelere street / Hintercand Avenue and Vista University Campus on the right proceed past Hartherland Landfill Road on the left proceed past Nellmapuis on the right proceed past Alwyn street on the right proceed past Pretoria road (104) proceed and turn right into the N4 Pretoria highway past Gateway industrial park on the right proceed to Simon Vermooten drive off- ramp on the left past Rousseau road off - ramp on the left past Watermeyer street off -ramp on the left proceed past CSIR on the left and turn left into the (N1) Johannesburg proceed past the King highway bridge proceed past Meiring Nause (M6) off – ramp on the laft proceed past Lynnwood road off- ramp on the left past Garsfontein road bridge (M10) proceed past Rigel Avenue off-ramp on the left proceed past OR Tambo International Airport (21) proceed at (M18) Botha Avenue. From (N1) Johannesburg South proceed on (M18) Botha Avenue and turn right into Alexandra roads proceed past Jean Avenue proceed past Agri company offices on the right offload and load proceed and turn left into john Vooster Drive (M17) proceed past the engine garage on the right proceed past the highveld Spar shopping centre on the right offload and load proceed past Golf Estate on the left offload and load proceed past Golf Estate on the left offload and load past Damelin College on the right on the right and proceed past Nellmapius Raod and turn right into South downs Mall drop off and load proceed and back with John Vooster Drive (M17) to the CBD Taxi Rank, Centurion Drop Off. RETURN JOURNEY

Pick- up from the CBD Taxi Rank in Centurion turn right into Lechen Avenue and turn right into South Street past Continental Tyres and Tiger Wheel and tyre and turn right into Heuwel Street proceed and turn left into John Vooster Drive 0(M17) proceed past the Centurion gate Mall and turn left into (N1) Polokwane Highway and proceed in the same route in reverse and drop – off Lusaka at the Traffic Circle on Kenyana street.

7.1.1.2. MAHUBE VALLEY (MAMELODI EAST) (Origin), Akasia (Northern Pretoria) (Destination) -

GPTSH(MALLDTA)2012A1(1000PR1201GG00195633)From Mamelodi East Taxi Rank (Mahube) turn left into Tsamaya Drive proceed at Balebogeng turn right into Cross Street proceed turn left into Ledwaba street proceed turn left into Sibande street proceed turn left into Tsomo Street proceed at the Traffic Circle turn left into Shabangu Street proceed at Maseko temporary allocated Taxi Rank load and turn right into Pitje Street proceed at Traffic Circle turn left into Sekhukhune Street proceed at Traffic Circle turn left into Maphalla Street proceed at Traffic Circle load and turn right into Denneboom Drive proceed turn right at Stormvoel Road proceed turn right Jan Cotzee Street proceed at Spar Shopping Centre offload proceed at Baviaan Road turn right proceed turn left into Zambezi Drive using our original Road to Akasia and back.

7.1.1.3. DENNEBOOM/MAMELODI EAST TAXI RANK (Origin), DENNEBOOM/MAMELODI MAIN TAXI RANK (Destination) -GPTSH(MALLDTA)2115(1001QA1001P900195634)Dennboom into Tsamaya road and turn left and proceed into Stormvoel road proceed and pass Eersterus load and offload and proceed straight to East Lynn load and offload and proceed into Traffic Circle turn right into Fry Street proceed and turn left into Benswart Street proceed into Cordonia street offload and load proceed into Waverley Mall load and offload turn left into Heritzog proceed into Frates road and turn left load and offload proceed into Benswart Street turn right load and offload proceed into Voortrekker road load and offload proceed into Lavender road pass Wonderboom Junction load and offload proceed into Fred Nicholson Street load and offload proceed pass Eugen Marais Hospital load and offload proceed cross Voortrekker road load and offload turn right into Hendrick Verwoed Drive proceed and turn left into Benswart road load and offload turn right into Hendrick Verwoed Drive proceed and turn left into Benswart road load and offload proceed and turn left into Stormvoel road load and offload proceed pass EastLynn load and offload pass Eersterus load and offload proceed into

Denneboom.

7.1.1.4. Eerste Fabrieke (Eerste Fabrieke Station) (Origin), NELLMAPIUS MAIN TAXI RANK (Destination) -GPTSH(MALLDTA)2116(1000PP1001Q900195635)EERSTE FABRIEKE TAXI RANK TO LUSAKA VIA NELLMAPUIS From Eerste Fabrieke Taxi rank proceed turn left into Alwyn Street load and offload proceed into Traffic circle load and offload turn left into Hanstrydom road load and offload proceed turn right into Hatherley road load and offload proceed into Hatherley Cemetry and surrounding sections (Areas) load and offload turn and return back to Hanstrydom turn right proceed load and offload proceed turn right into Mohwelere Street load and offload proceed turn right to Hanstrydom proceed load and offload into Mahube Valley Maxcity proceed to StoffelPark load and offload return using the same route to Eerste Fabrieke Station.

7.1.1.5. MAMELODI DENNEBOOM TAXI RANK (Origin), Daveyton Square (Daveyton Square) (Destination) -GPTSH(MALLDTA) 2113(1001KB1000P610195630)From Mahube Maxcity Taxi Rank turn left into M8 proceed to Hans Strydom (Solomon Mahlangu) M10 road load and offload, pass Vista University load and offload proceed to Nellmaphius load and offload proceed to Trade Centre Six Fountains load and offload , proceed turn left into Graham road M6 (Onbekend), proceed pass Silverlakes offload and turn into R25 load and offload , proceed pass Wellbekend Police Station load and offload, turn left into R50 Delmas road proceed and turn right into Hollfontein road proceed into Ethwathwa proceed into Esselen street load and offload, proceed into the Circle turn left and proceed into SquareTaxi Rank load and offload using the same route back to Mamelodi Maxcity Taxi Rank.

On return: From Square Mall Taxi Rank turn right into Esselen street straight to the Circle Jan Heald street proceed straight to Kingsway road and turn right into Pretoria R51, proceed straight into M44 Bronkhorspruit road and turn left into Pamona M32, proceed straight into R24 and turn right, proceed into R21 to N1 North, proceed into N4 East ramp, proceed into Watermeyer off ramp North, proceed straight into Watloo road over Masakhane Bridge into Tsamaya turn right into Denneboom Taxi Rank load and offload, proceed into Tsamaya turn right and proceed to Mahube Maxcity Taxi Rank, turn back using the same route to Daveyton Square Taxi Rank.

From Square Mall Taxi Rank turn right into Esselen street straight to the Circle Jan Heald street proceed straight to Kingsway road and turn right straight to Springs road R51 turn right into M44 Bronkhorspruit road, turn left into M32 Pamona road, proceed into R23 and proceed into R21 to N1 North, proceed into Stormvoel offramp, proceed and turn right into Stormvoel road, proceed into baviaanspoort and turn left and proceed turn right into Eastlynn Satelite Taxi rank load and offload, proceed into Stormvoel road proceed load and offload pass Eersterust load and offload, proceed into Denlyn Satelite Taxi Rank load and offload, proceed into Tsamaya road turn right into Denneboom Taxi Rank load and offload, proceed to Mahube Maxcity Taxi Rank.

7.1.1.6. DENNEBOOM STATION MAIN TAXI RANK (Origin), CENTURION CBD MAIN TAXI RANK (Destination) -GPTSH(MALLDTA)2117(1001MY1001U900195637)From DenneboomTaxi rank turn left into Tsamaya Road proceed at Masakhane Bridge ¡V turn left into Watloo road proceed and join Watermeyer road, turn right into N4 highway proceed and turn left into N1 Johannesburg highway ¡V proceed until John Vorster Drive offramp ¡V proceed until Lenchen Avenue North ¡V turn right and turn left into Centurion Taxi Rank and return (Back to Denneboom) turn into South street and turn left into Hendrick Verwoed (R25)street change into John Vorster drive Witbank and proceed / turn left into Watermeyer road ¡V change into Watloo road and turn left into Zasm road into Denneboom Taxi Rank. fæ ALTENATIVE ROAD FROM DENNEBOOM TO CENTURION TAXI RANK

From Denneboom Taxi rank turn left to Tsamaya road, proceed straight to Sternvoort Road ¡V turn left into Petrolium road, proceed, turn right to Watloo Road, turn left into Pretoria Road proceed and turn right into Hans Strydjom road ¡V proceed straight and join Delmas road join Littleton road ¡V turn right into Centurion Taxi rank ¡V offload and load turn right into Botha street, again go back to Denneboom Taxi Rank in Mamelodi using the same route.

Turn left into Botha Ave, proceed turn right into M10, left into Sunderland Ridge, proceed to M10 Garsfontein, proceed pass R21, proceed pass M29 proceed pass M57, proceed pass M50 Delmas Road, proceed pass M33 into Lynwood Ridge, proceed pass M30 into Menlyn proceed pass Gildah Street proceed pass S. T. Barnard Road proceed pass M11 Atterbury Road proceed pass M6 Onbekend Road, proceed pass Silverlake, proceed to Circle pass over N4 Witbank Highway turn into Pretoria Road, proceed turn left into Simon Vermoeten Road ¡V proceed into Watlooo Road and turn into right into Tsamaya Road into Denneboom Taxi Rank.

7.1.1.7. DENNEBOOM STATION MAIN TAXI RANK (Origin), BRONKHORSPRUIT MAIN TAXI RANK (Destination) -GPTSH(MALLDTA)2010.INP(1001MY10020800056761)FROM DENNEBOOM STATION MAIN TAXI RANK, LOAD, TURN LEFT INTO MASAKHANE ROAD, PROCEED STRAIGHT INTO WATLOO ROAD, TURN LEFT INTO CHURCH STREET, PROCEED SILVERTON, PROCEED INTO PRETORIA STREET, LOAD, PROCEED AND TURN LEFT INTO KRUGER STREET, PROCEED AND TURN RIGHT INTO BRONKHOSPRUIT MAIN TAXI RANK, OFFLAOD AND LOAD,

RETURN USING THE SAME ROUTE.

7.1.1.8. DENNEBOOM STATION MAIN TAXI RANK (Origin), Pretorius & Van Der Waldt (Pretorius & Van Der Waldt) (Destination) - GPTSH(MALLDTA)2002(1001MY1000L800056748)FROM DENNEBOOM STATION MAIN TAXI RANK, LOAD, TURN LEFT INTO MASAKHANE ROAD, PROCEED STRAIGHT INTO WATLOO ROAD, TURN RIGHT INTO PRETORIA STREET, PROCEED TO SILVERTON, OFFLOAD AND LOAD, PROCEED STRAIGHT INTO CHURCH STREET, OFFLOAD AND LOAD, PROCEED AND TURN RIGHT INTO VAN DER WALT STREET, OFFLOAD AND LOAD. **RETURN ROUTE:**

FROM PRETORIA VAN DER WALT STREET INFORMAL TAXI, LOAD, TURN RIGHT INTO BOOM STREET, TURN RIGHT INTO PRINSLOO STREET, PROCEED AND TURN LEFT INTO CHURCH STREET,...PROCEED USING THE SAME ROUTE BACK TO DENNEBOOM STATION MAIN TAXI RANK.

7.1.1.9. DENNEBOOM STATION MAIN TAXI RANK (Origin), MAMELODI DENNEBOOM TAXI RANK (Destination) -GPTSH(MALLDTA)2003(1001MY1001KB00056749)FROM DENNEBOOM TAXI RANK LOAD AND PROCEED AND TURN RIGHT INTO TSAMAYA, PROCEED AND TURN RIGHT INTO BUFFERZONE SECTION, OFFLOAD AND LOAD, PROCEED TO IKAGENG SECTION, OFFLOAD AND LOAD, PROCEED TO EXTENTION 6, OFFLOAD AND LOAD ALL THE WAY, PROCEED TO EXTENTION 5, OFFLOAD AND LOAD.

RETURN ROUTE, FROM EXTENTION 5 TO DENNEBOOOM, FROM EXTENTION FIVE LOAD, RETURN USING THE SAME ROUTE, LOADING AND OFFLOADNG ALL THE WAY.

7.1.1.1 DENNEBOOM STATION MAIN TAXI RANK (Origin), MAMELODI DENNEBOOM TAXI RANK (Destination) -GPTSH(MALLDTA)2004(1001MY1001KB00056750)FROM DENNEBOOM TAXI RANK , LOAD AND TURN RIGHT INTO TSAMAYA ROAD , OFFLOAD AND LOAD , PROCEED TO MAHUBE VALLEY , TURN RIGHT INTO BOKAMOSO ROAD , OFFLOAD AND LOAD , PROCEED AND TURN RIGHT INTO HECTOR PETERSON STREET , OFFLOAD AND LOAD , PROCEED AND TURN LEFT INTO TSAMAYA ROAD , OFFLOADN AND LOAD ALONG THE WAY ,AND TURN LEFT INTO DENNEBOOM TAXI RANK , OFFLOAD AND LOAD.

RETURN USING SAME ROUTE

- 7.1.1.1 DENNEBOOM STATION MAIN TAXI RANK (Origin), MAMELODI DENNEBOOM TAXI RANK (Destination) -GPTSH(MALLDTA)2005(1001MY1001KB00056751)FROM DENNEBOOM TAXI RANK TURN RIGHT INTO TSAMAYA ROAD, PROCEED AND TURN RIGHT INTO SHILOVANE STREET, PROCEED AND TURN LEFT INTO HANS STRYDOM STREET, PROCEED AND TURN RIGHT INTO HECTOR PETERSON, PROCEED AND PASS PHASE 5 SECTION, PROCEED TO SECTION 11, OFFLOAD AND LOAD, PROCEED TO SECTION EXTENTION 22, OFFLOAD AND LOAD AFTER TRAFFIC CIRCLE MAKE A U-TURN INTO HECTOR PETERSON AND RETURN USING THE SAME ROUTE.
- 7.1.1.1 DENNEBOOM STATION MAIN TAXI RANK (Origin), MACHIDING MAIN TAXI RANK* (Destination) -GPTSH(MALLDTA)2006.INP(1001MY10021Q00056755)FROM DENNEBOOM STATION MAIN TAXI RANK, LOAD, TURN RIGHT INTO TSAMAYA ROAD, TURN LEFT INTO HANS STRYDOM ROAD, PROCEED STRAIGHT INTO R573, PROCEED AND TURN RIGHT INTO MOLOTO ROAD, PROCEED AND PASS KWA MHLANGA, PROCEED AND TURN RIGHT INTO DENILTON TAXI RANK, OFFLOAD ONLY, PROCEED AND TURN RIGHT INTO MOLOTO ROAD, PROCEED AND TURN LEFT INTO MACHIDING ROAD, PROCEED AND TURN RIGHT INTO MOLOTO ROAD, RIGHT INTO DENILTON TAXI RANK, OFFLOAD ONLY, PROCEED AND TURN RIGHT INTO MACHIDING MAIN TAXI RANK, OFFLOAD AND LOAD.

RETURN BACK USING SAME ROUTE:

7.1.1.1 DENNEBOOM STATION MAIN TAXI RANK (Origin), KWANDEBELE – KWA MHLANGA MAIN TAXI RANK* (Destination) - GPTSH(MALLDTA)2007.INP(1001MY10021R00056758)FROM DENNEBOOM STATION MAIN TAXI RANK, LOAD, TURN RIGHT INTO TSAMAYA ROAD, PROCEED AND TURN LEFT INTO HANS STRYDOM ROAD, PROCEED STRAIGHT R573, PROCEED AND TURN RIGHT INTO MOLOTO ROAD, PROCEED AND TURN LEFT INTO KWA MHLANGA TAXI RANK, OFFLOAD AND LOAD.

RETURN BACK USING SAME ROUTE.

7.1.1.1 DENNEBOOM STATION MAIN TAXI RANK (Origin), FALBANK MAIN TAXI RANK* (Destination) -GPTSH(MALLDTA)2008.INP(1001MY10021S00056759)FROM DENNEBOOM STATION MAIN TAXI RANK, LOAD, TURN RIGHT INTO TSAMAYA ROAD, PROCEED AND TURN LEFT INTO HANS STRYDOM STREET, PROCEED STRAIGHT INTO R573, PROCEED AND TURN RIGHT INTO MOLOTO ROAD, PROCEED TO MOLOTO VILLAGE, OFFLOAD, PROCEED AND TURN INTO R568, PROCEED AND TURN LEFT INTO VALBANK ROAD, PROCEED AND TURN RIGHT INTO VALBANK MAIN TAXI RANK. OFFLOAD AND LOAD.

RETURN BACK USING SAME ROUTE

7.1.1.1 DENNEBOOM STATION MAIN TAXI RANK (Origin), BELLE OMBRE MAIN TAXI RANK (Destination) -GPTSH(MALLDTA)2001.A1(1001MY1001R900056746)FROM DENNEBOOM STATION MAIN TAXI RANK, LOAD, TURN LEFT INTO TSAMAYA ROAD, PROCEED INTO STORMVOEL ROAD, PROCEED TO WATLOO STATION

OFFLOAD AND LOAD, PROCEED TO EERSTERUS STATION, OFFLOAD AND LOAD, PROCEED TO EASTLY SHOPPING CENTER, OFFLOAD AND LOAD, PROCEED AND TURN LEFT INTO C.R SWART AVENUE, PROCEED INTO MICHEAL BRINK STREET, PROCEED TO VILLERIA, DROP OFF AN DLOAD, PROCEED TO GEZINA, DROP OFF AND LOAD, PROCEED AND TURN LEFT INTO HF VERWOERD 9TH AVENUE, DROP OFF AND LOAD, TURN RIGHT INTO DOCTOR SAVAGE ROAD, PROCEED TO HF VERWOERD HOSPITAL, DROP OFF AND LOAD, PROCEED AND TURN RIGHT INTO BLOED STREET, PROCEED TO PRINSLOO TAXI RANK, OFFLOA, PROCEED AND TURN RIGHT INTO JERUSALEM STREET, PROCEED AND TURN RIGHT INTO BOOM STREET, OFFLOAD, PROCEED TO MARABASTAD/BELLE OMBRE MAIN TAXI RANK, OFFLOAD AND LOAD,

RETURN ROUTE:

FROM MARABASTAD/BELLE OMBRE MAIN TAXI RANK, LOAD, TURN LEFT INTO BOOM STREET, TURN LEFT INTO VOORTEKKER ROAD, PROCEED AND TURN RIGHT INTO FREDERIKA STREET, OFFLOAD AND LOAD, TURN RIGHT INTO FRATES STRET, PROCEED AND TURN LEFT INTO MICHAEL BRINK STREET, OFFLOAD AND LOAD,...CONTINUE USING SAME ROUTE AS TAKEN WHEN COMING TO BELLE OMBRE, ALL THE WAY BACK TO DENNEBOOM STATIO MAIN TAXI RANK.

- 7.1.1.1 DENNEBOOM STATION MAIN TAXI RANK (Origin), Monsterloos (Greater Groblersdal Rural) (Destination) -GPTSH(MALLDTA)2011(1001MY520B5S10170127)FROM DENNEBOOM TAXI RANK VIA TSAMAYA ROAD, TURN LEFT AT HANS STRYDJOM ROAD, PROCEED AND JOIN R573 ROAD, TURN RIGHT AT MOLOTO ROAD, PROCEED STRAIGHT PAST KWAMHLANGA, TURN RIGHT AT MOTETI ROAD PAST PHILADELPHIA HOSPITAL. TURN LEFT AT R25 ROAD, PROCEED RIGHT AT R33 ROAD AND PROCEED PAST GROBLERSOAL THROUGH JAN VAN RIEBECK STREET, TURN LEFT AT MOTETEMA ROAD, PROCEED PAST MOTETEMA, PROCEED PAST TAFELKOP, TURN RIGHT AT R759 ROAD PROCEED AND GET INTO MONSERLUS TAXI RANK, OFFLOAD AND LOAD RETURN BACK TO DENNEBOOM TAXI RANK USING THE SAME ROUTE.
- 7.1.1.1 MAMELODI DENNEBOOM TAXI RANK (Origin), Akasia (Northern Pretoria) (Destination) -GPTSH(MALLDTA)2012(1001KB1201GG00170129)MAMELODI TO WONDERPARK FROM MAMELODI EAST TAXI RANK(MAHUBE) TURN RIGHT INTO HANS STRYDJOM, TURN LEFT INTO BAVIAANSPOORT WEG, PROCEED INTO ZAMBESI DRIVE, PROCEED PASS KOLONADE SHOPPING COMPLEX OFFLOADING, PROCEED PASS SINOVILLE. OFFLOAD AND PROCEED PASS WONDERBOOM STATION, OFFLOAD AND TURN LEFT INTO GERITZ MARITZ STREET, PROCEED AND TURN LEFT INTO BRITS ROAD, PROCEED AND TURN RIGHT INTO WONDERPARK SHOPPING CENTRE. OFFLOAD AND LOAD, RETURN BACK TO MAMELODI EAST (MAHUBE) TAXI RANK USING THE SAME ROUTE.
- 7.1.1.1 DENNEBOOM STATION MAIN TAXI RANK (Origin), BELLE OMBRE MAIN TAXI RANK (Destination) -GPTSH(MALLDTA)2001(1001MY1001R900056743)FROM DENNEBOOM STATION MAIN TAXI RANK, LOAD, TURN LEFT INTO TSAMAYA ROAD, PROCEED INTO STORMVOEL ROAD, PROCEED TO WATLOO STATION, OFFLOAD AND LOAD, PROCEED TO EERSTERUS STATION, OFFLOAD AND LOAD, PROCEED TO EASTLY SHOPPING CENTER, OFFLOAD AND LOAD, PROCEED AND TURN LEFT INTO C.R SWART AVENUE, PROCEED TO KILNER PARK SHOPPING CENTER, OFFLOAD AND LOAD, PROCEED AND TURN RIGHT INTO SOUTPANSBERG ROAD, OFFLOAD AND LOAD, PROCEED TO QUEENSWOOD SHOPPING CENTER, OFFLOAD AND LOAD, PROCEED TO RIETEN DALE OLD AGE HOSPITAL, OFFLOAD AND LOAD, PROCEED STRAIGHT INTO DOCTOR SAVAGE ROAD, TURN RIGHT INTO BLOED STREET, PROCEED TO BLOED STREET TAXI RANK, OFFLOAD, PROCEED AND TURN RIGHT INTO JERUSALEM STREET, OFFLOAD, TURN RIGHT INTO BOOM STREET, OFFLOAD, PROCEED TO MARABASTAD/BELLE OMBRE MAIN TAXI RANK, OFFLOAD AND LOAD, RETURN BACK USING THE SAME ROUTE.

1) AOGPGP0127935 4	5 2) ISAAC MUSAWENKOSI MAHLANGU 8401016377089	 40662 MAMELODI EAST X20, MAMELODI, TSHWANE, 0122 Mamelodi Local Long Distance Taxi Association
not available	New OL	5) 1 x 15 (Seating)
6)		Gazette Number: GPGTSHW925 (22 Aug 2019)
71) Dramaged Lists	f Deutee	

7.1.) Proposed List of Routes

7.1.1.) Minibus taxi-type service

7.1.1.1. DENNEBOOM STATION MAIN TAXI RANK (Origin), BELLE OMBRE MAIN TAXI RANK (Destination) -GPTSH(MALLDTA)2001(1001MY1001R900056743)FROM DENNEBOOM STATION MAIN TAXI RANK, LOAD, TURN LEFT INTO TSAMAYA ROAD, PROCEED INTO STORMVOEL ROAD, PROCEED TO WATLOO STATION, OFFLOAD AND LOAD, PROCEED TO EERSTERUS STATION, OFFLOAD AND LOAD, PROCEED TO EASTLY SHOPPING CENTER, OFFLOAD AND LOAD, PROCEED AND TURN LEFT INTO C.R SWART AVENUE, PROCEED TO KILNER PARK SHOPPING CENTER, OFFLOAD AND LOAD, PROCEED AND TURN RIGHT INTO SOUTPANSBERG ROAD, OFFLOAD AND LOAD, PROCEED TO QUEENSWOOD SHOPPING CENTER, OFFLOAD AND LOAD, PROCEED TO RIETEN DALE OLD AGE HOSPITAL, OFFLOAD AND LOAD, PROCEED STRAIGHT INTO DOCTOR SAVAGE ROAD,

TURN RIGHT INTO BLOED STREET, PROCEED TO BLOED STREET TAXI RANK, OFFLOAD, PROCEED AND TURN RIGHT INTO JERUSALEM STREET, OFFLOAD, TURN RIGHT INTO BOOM STREET, OFFLOAD, PROCEED TO MARABASTAD/BELLE OMBRE MAIN TAXI RANK, OFFLOAD AND LOAD, RETURN BACK USING THE SAME ROUTE.

- 7.1.1.2. DENNEBOOM STATION MAIN TAXI RANK (Origin), Monsterloos (Greater Groblersdal Rural) (Destination) -GPTSH(MALLDTA)2011(1001MY520B5S10170127)FROM DENNEBOOM TAXI RANK VIA TSAMAYA ROAD, TURN LEFT AT HANS STRYDJOM ROAD, PROCEED AND JOIN R573 ROAD, TURN RIGHT AT MOLOTO ROAD, PROCEED STRAIGHT PAST KWAMHLANGA, TURN RIGHT AT MOTETI ROAD PAST PHILADELPHIA HOSPITAL. TURN LEFT AT R25 ROAD, PROCEED RIGHT AT R33 ROAD AND PROCEED PAST GROBLERSOAL THROUGH JAN VAN RIEBECK STREET, TURN LEFT AT MOTETEMA ROAD, PROCEED PAST MOTETEMA, PROCEED PAST TAFELKOP, TURN RIGHT AT R759 ROAD PROCEED AND GET INTO MONSERLUS TAXI RANK, OFFLOAD AND LOAD RETURN BACK TO DENNEBOOM TAXI RANK USING THE SAME ROUTE.
- 7.1.1.3. MAMELODI DENNEBOOM TAXI RANK (Origin), Akasia (Northern Pretoria) (Destination) -GPTSH(MALLDTA)2012(1001KB1201GG00170129)MAMELODI TO WONDERPARK FROM MAMELODI EAST TAXI RANK(MAHUBE) TURN RIGHT INTO HANS STRYDJOM, TURN LEFT INTO BAVIAANSPOORT WEG, PROCEED INTO ZAMBESI DRIVE, PROCEED PASS KOLONADE SHOPPING COMPLEX OFFLOADING, PROCEED PASS SINOVILLE. OFFLOAD AND PROCEED PASS WONDERBOOM STATION, OFFLOAD AND TURN LEFT INTO GERITZ MARITZ STREET, PROCEED AND TURN LEFT INTO BRITS ROAD, PROCEED AND TURN RIGHT INTO WONDERPARK SHOPPING CENTRE. OFFLOAD AND LOAD, RETURN BACK TO MAMELODI EAST (MAHUBE) TAXI RANK USING THE SAME ROUTE.
- 7.1.1.4. DENNEBOOM STATION MAIN TAXI RANK (Origin), BELLE OMBRE MAIN TAXI RANK (Destination) -GPTSH(MALLDTA)2001.A1(1001MY1001R900056746)FROM DENNEBOOM STATION MAIN TAXI RANK, LOAD, TURN LEFT INTO TSAMAYA ROAD, PROCEED INTO STORMVOEL ROAD, PROCEED TO WATLOO STATION, OFFLOAD AND LOAD, PROCEED TO EERSTERUS STATION, OFFLOAD AND LOAD, PROCEED TO EASTLY SHOPPING CENTER, OFFLOAD AND LOAD, PROCEED AND TURN LEFT INTO C.R SWART AVENUE, PROCEED INTO MICHEAL BRINK STREET, PROCEED TO VILLERIA, DROP OFF AN DLOAD, PROCEED TO GEZINA, DROP OFF AND LOAD, PROCEED AND TURN LEFT INTO HVERWOERD 9TH AVENUE, DROP OFF AND LOAD, PROCEED RIGHT INTO DOCTOR SAVAGE ROAD, PROCEED TO HF VERWOERD HOSPITAL, DROP OFF AND LOAD, PROCEED AND TURN RIGHT INTO BLOED STREET, PROCEED TO PRINSLOO TAXI RANK, OFFLOAD, AND TURN RIGHT INTO JERUSALEM STREET, PROCEED AND TURN RIGHT INTO BOOM STREET, OFFLOAD, PROCEED TO MARABASTAD/BELLE OMBRE MAIN TAXI RANK, OFFLOAD AND LOAD,

RETURN ROUTE:

FROM MARABASTAD/BELLE OMBRE MAIN TAXI RANK, LOAD, TURN LEFT INTO BOOM STREET, TURN LEFT INTO VOORTEKKER ROAD, PROCEED AND TURN RIGHT INTO FREDERIKA STREET, OFFLOAD AND LOAD, TURN RIGHT INTO FRATES STRET, PROCEED AND TURN LEFT INTO MICHAEL BRINK STREET, OFFLOAD AND LOAD,...CONTINUE USING SAME ROUTE AS TAKEN WHEN COMING TO BELLE OMBRE, ALL THE WAY BACK TO DENNEBOOM STATIO MAIN TAXI RANK.

7.1.1.5. DENNEBOOM STATION MAIN TAXI RANK (Origin), FALBANK MAIN TAXI RANK* (Destination) -GPTSH(MALLDTA)2008.INP(1001MY10021S00056759)FROM DENNEBOOM STATION MAIN TAXI RANK, LOAD, TURN RIGHT INTO TSAMAYA ROAD, PROCEED AND TURN LEFT INTO HANS STRYDOM STREET, PROCEED STRAIGHT INTO R573, PROCEED AND TURN RIGHT INTO MOLOTO ROAD, PROCEED TO MOLOTO VILLAGE, OFFLOAD, PROCEED AND TURN INTO R568, PROCEED AND TURN LEFT INTO VALBANK ROAD, PROCEED AND TURN RIGHT INTO VALBANK MAIN TAXI RANK. OFFLOAD AND LOAD.

RETURN BACK USING SAME ROUTE

7.1.1.6. DENNEBOOM STATION MAIN TAXI RANK (Origin), BRONKHORSPRUIT MAIN TAXI RANK (Destination) -GPTSH(MALLDTA)2010.INP(1001MY10020800056761)FROM DENNEBOOM STATION MAIN TAXI RANK, LOAD, TURN LEFT INTO MASAKHANE ROAD, PROCEED STRAIGHT INTO WATLOO ROAD, TURN LEFT INTO CHURCH STREET, PROCEED SILVERTON, PROCEED INTO PRETORIA STREET, LOAD, PROCEED AND TURN LEFT INTO KRUGER STREET, PROCEED AND TURN RIGHT INTO BRONKHOSPRUIT MAIN TAXI RANK, OFFLAOD AND LOAD,

RETURN USING THE SAME ROUTE.

7.1.1.7. DENNEBOOM STATION MAIN TAXI RANK (Origin), MACHIDING MAIN TAXI RANK* (Destination) -GPTSH(MALLDTA)2006.INP(1001MY10021Q00056755)FROM DENNEBOOM STATION MAIN TAXI RANK, LOAD, TURN RIGHT INTO TSAMAYA ROAD, TURN LEFT INTO HANS STRYDOM ROAD, PROCEED STRAIGHT INTO R573, PROCEED AND TURN RIGHT INTO MOLOTO ROAD, PROCEED AND PASS KWA MHLANGA, PROCEED AND TURN RIGHT INTO DENILTON TAXI RANK, OFFLOAD ONLY, PROCEED AND TURN RIGHT INTO MOLOTO ROAD,

PROCEED AND TURN LEFT INTO MACHIDING ROAD, PROCEED AND TURN RIGHT INTO MACHIDING MAIN TAXI RANK, OFFLOAD AND LOAD.

RETURN BACK USING SAME ROUTE:

7.1.1.8. DENNEBOOM STATION MAIN TAXI RANK (Origin), KWANDEBELE – KWA MHLANGA MAIN TAXI RANK* (Destination) - GPTSH(MALLDTA)2007.INP(1001MY10021R00056758)FROM DENNEBOOM STATION MAIN TAXI RANK, LOAD, TURN RIGHT INTO TSAMAYA ROAD, PROCEED AND TURN LEFT INTO HANS STRYDOM ROAD, PROCEED STRAIGHT R573, PROCEED AND TURN RIGHT INTO MOLOTO ROAD, PROCEED AND TURN LEFT INTO KWA MHLANGA TAXI RANK, OFFLOAD AND LOAD.

RETURN BACK USING SAME ROUTE.

7.1.1.9. DENNEBOOM STATION MAIN TAXI RANK (Origin), MAMELODI DENNEBOOM TAXI RANK (Destination) -GPTSH(MALLDTA)2004(1001MY1001KB00056750)FROM DENNEBOOM TAXI RANK , LOAD AND TURN RIGHT INTO TSAMAYA ROAD , OFFLOAD AND LOAD , PROCEED TO MAHUBE VALLEY , TURN RIGHT INTO BOKAMOSO ROAD , OFFLOAD AND LOAD , PROCEED AND TURN RIGHT INTO HECTOR PETERSON STREET , OFFLOAD AND LOAD , PROCEED AND TURN LEFT INTO TSAMAYA ROAD , OFFLOADN AND LOAD ALONG THE WAY ,AND TURN LEFT INTO DENNEBOOM TAXI RANK , OFFLOAD AND LOAD.

RETURN USING SAME ROUTE

- 7.1.1.1 DENNEBOOM STATION MAIN TAXI RANK (Origin), MAMELODI DENNEBOOM TAXI RANK (Destination) -GPTSH(MALLDTA)2005(1001MY1001KB00056751)FROM DENNEBOOM TAXI RANK TURN RIGHT INTO TSAMAYA ROAD, PROCEED AND TURN RIGHT INTO SHILOVANE STREET, PROCEED AND TURN LEFT INTO HANS STRYDOM STREET, PROCEED AND TURN RIGHT INTO HECTOR PETERSON, PROCEED AND PASS PHASE 5 SECTION, PROCEED TO SECTION 11, OFFLOAD AND LOAD, PROCEED TO SECTION EXTENTION 22, OFFLOAD AND LOAD AFTER TRAFFIC CIRCLE MAKE A U-TURN INTO HECTOR PETERSON AND RETURN USING THE SAME ROUTE.
- 7.1.1.1 DENNEBOOM STATION MAIN TAXI RANK (Origin), Pretorius & Van Der Waldt (Pretorius & Van Der Waldt) (Destination) - GPTSH(MALLDTA)2002(1001MY1000L800056748)FROM DENNEBOOM STATION MAIN TAXI RANK, LOAD, TURN LEFT INTO MASAKHANE ROAD, PROCEED STRAIGHT INTO WATLOO ROAD, TURN RIGHT INTO PRETORIA STREET, PROCEED TO SILVERTON, OFFLOAD AND LOAD, PROCEED STRAIGHT INTO CHURCH STREET, OFFLOAD AND LOAD, PROCEED AND TURN RIGHT INTO VAN DER WALT STREET, OFFLOAD AND LOAD.

RETURN ROUTE:

FROM PRETORIA VAN DER WALT STREET INFORMAL TAXI, LOAD, TURN RIGHT INTO BOOM STREET, TURN RIGHT INTO PRINSLOO STREET, PROCEED AND TURN LEFT INTO CHURCH STREET,...PROCEED USING THE SAME ROUTE BACK TO DENNEBOOM STATION MAIN TAXI RANK.

7.1.1.1 DENNEBOOM STATION MAIN TAXI RANK (Origin), MAMELODI DENNEBOOM TAXI RANK (Destination) -GPTSH(MALLDTA)2003(1001MY1001KB00056749)FROM DENNEBOOM TAXI RANK LOAD AND PROCEED AND TURN RIGHT INTO TSAMAYA, PROCEED AND TURN RIGHT INTO BUFFERZONE SECTION, OFFLOAD AND LOAD, PROCEED TO IKAGENG SECTION, OFFLOAD AND LOAD, PROCEED TO EXTENTION 6, OFFLOAD AND LOAD ALL THE WAY, PROCEED TO EXTENTION 5, OFFLOAD AND LOAD.

RETURN ROUTE, FROM EXTENTION 5 TO DENNEBOOOM, FROM EXTENTION FIVE LOAD, RETURN USING THE SAME ROUTE, LOADING AND OFFLOADNG ALL THE WAY.

7.1.1.1 MAMELODI DENNEBOOM TAXI RANK (Origin), Daveyton Square (Daveyton Square) (Destination) -GPTSH(MALLDTA) 2113(1001KB1000P610195630)From Mahube Maxcity Taxi Rank turn left into M8 proceed to Hans Strydom (Solomon Mahlangu) M10 road load and offload, pass Vista University load and offload proceed to Nellmaphius load and offload proceed to Trade Centre Six Fountains load and offload , proceed turn left into Graham road M6 (Onbekend), proceed pass Silverlakes offload and turn into R25 load and offload , proceed pass Wellbekend Police Station load and offload, turn left into R50 Delmas road proceed and turn right into Hollfontein road proceed into Ethwathwa proceed into Esselen street load and offload, proceed into the Circle turn left and proceed into SquareTaxi Rank load and offload using the same route back to Mamelodi Maxcity Taxi Rank. On return:From Square Mall Taxi Rank turn right into Esselen street straight to the Circle Jan Heald street proceed straight to Kingsway road and turn right into Pretoria R51, proceed straight into M44 Bronkhorspruit road and turn left into Pamona M32, proceed straight into R24 and turn right, proceed into R21 to N1 North, proceed into N4 East ramp, proceed into Watermeyer off ramp North, proceed straight into Watloo road over Masakhane Bridge into Tsamaya turn

right into Denneboom Taxi Rank load and offload, proceed into Tsamaya turn right and proceed to Mahube Maxcity Taxi Rank, turn back using the same route to Daveyton Square Taxi Rank. Alternative Route

From Square Mall Taxi Rank turn right into Esselen street straight to the Circle Jan Heald street proceed straight to Kingsway road and turn right straight to Springs road R51 turn right into M44 Bronkhorspruit road, turn left into M32 Pamona road, proceed into R23 and proceed into R21 to N1 North, proceed into Stormvoel offramp, proceed and turn right into Stormvoel road, proceed into baviaanspoort and turn left and proceed turn right into Eastlynn Satelite Taxi rank load and offload, proceed into Stormvoel road proceed load and offload pass Eersterust load and offload, proceed into Denlyn Satelite Taxi Rank load and offload, proceed into Tsamaya road turn right into Denneboom Taxi Rank load and offload, proceed to Mahube Maxcity Taxi Rank.

7.1.1.1 MAHUBE VALLEY (MAMELODI EAST) (Origin), CENTURION CBD MAIN TAXI RANK (Destination) -GPTSH(MALLDTA)2114(1000PR1001U900195631)From Mahube Maxcity Taxi Rank turn left to Hans Strydjom Road proceed turn left into Hector Peterson Avenue proceed to Lusaka at Trafic Circle on Konyane Street offload and load and get back to Hector Peterson Road proceed into Hector Peterson Avenue proceed past Kgarara Avenue on the left proceed past Tepanyeko Avenue on the right proceed pick - up at corner at Tshukudu street next to Victory General Dealer proceed past Meetsee – A – Bophelo Primary School on the right proceed past Benjamin Seema street proceed past Maswanganye street proceed past Benjamin Seema street on the right proceed Shubane Street on the left past Napasadi Street on the right proceed past the clinic on the left past Ndwandwa Street on the right past Rev. Smith Street on the right turn left into Hans Strydjom proceed past Shilovane Street proceed past Mohwelere street / Hintercand Avenue and Vista University Campus on the right proceed past Hartherland Landfill Road on the left proceed past Nellmapuis on the right proceed past Alwyn street on the right proceed past Pretoria road (104) proceed and turn right into the N4 Pretoria highway past Gateway industrial park on the right proceed to Simon Vermooten drive off- ramp on the left past Rousseau road off - ramp on the left past Watermeyer street off -ramp on the left proceed past CSIR on the left and turn left into the (N1) Johannesburg proceed past the King highway bridge proceed past Meiring Nause (M6) off - ramp on the laft proceed past Lynnwood road off- ramp on the left past Garsfontein road bridge (M10) proceed past Rigel Avenue off-ramp on the left proceed past OR Tambo International Airport (21) proceed at (M18) Botha Avenue. From (N1) Johannesburg South proceed on (M18) Botha Avenue and turn right into Alexandra roads proceed past Jean Avenue proceed past Agri company offices on the right offload and load proceed and turn left into john Vooster Drive (M17) proceed past the engine garage on the right proceed past the highveld Spar shopping centre on the right offload and load proceed past Golf Estate on the left offload and load proceed past Golf Estate on the left offload and load past Damelin College on the right on the right and proceed past Nellmapius Raod and turn right into South downs Mall drop off and load proceed and back with John Vooster Drive (M17) to the CBD Taxi Rank, Centurion Drop Off. RETURN JOURNEY

Pick- up from the CBD Taxi Rank in Centurion turn right into Lechen Avenue and turn right into South Street past Continental Tyres and Tiger Wheel and tyre and turn right into Heuwel Street proceed and turn left into John Vooster Drive 0(M17) proceed past the Centurion gate Mall and turn left into (N1) Polokwane Highway and proceed in the same route in reverse and drop – off Lusaka at the Traffic Circle on Kenyana street.

7.1.1.1 Eerste Fabrieke (Eerste Fabrieke Station) (Origin), NELLMAPIUS MAIN TAXI RANK (Destination) -GPTSH(MALLDTA)2116(1000PP1001Q900195635)EERSTE FABRIEKE TAXI RANK TO LUSAKA VIA NELLMAPUIS From Eerste Fabrieke Taxi rank proceed turn left into Alwyn Street load and offload proceed into Traffic circle load and offload turn left into Hanstrydom road load and offload proceed turn right into Hatherley road load and offload proceed into Hatherley Cemetry and surrounding sections (Areas) load and offload turn and return back to Hanstrydom turn right proceed load and offload proceed turn right into Mohwelere Street load and offload proceed turn right to Hanstrydom proceed load and offload into Mahube Valley Maxcity proceed to StoffelPark load and offload return using the same route to Eerste Fabrieke Station.

7.1.1.1 DENNEBOOM STATION MAIN TAXI RANK (Origin), CENTURION CBD MAIN TAXI RANK (Destination) -GPTSH(MALLDTA)2117(1001MY1001U900195637)From DenneboomTaxi rank turn left into Tsamaya Road proceed at Masakhane Bridge ¡V turn left into Watloo road proceed and join Watermeyer road, turn right into N4 highway proceed and turn left into N1 Johannesburg highway ¡V proceed until John Vorster Drive offramp ¡V proceed until Lenchen Avenue North ¡V turn right and turn left into Centurion Taxi Rank and return (Back to Denneboom) turn into South street and turn left into Hendrick Verwoed (R25)street change into John Vorster drive Witbank and proceed / turn left into Watermeyer road ¡V change into Watloo road and turn left into Zasm road into Denneboom Taxi Rank. fæ ALTENATIVE ROAD FROM DENNEBOOM TO CENTURION TAXI RANK

From Denneboom Taxi rank turn left to Tsamaya road, proceed straight to Sternvoort Road _iV turn left into Petrolium road, proceed, turn right to Watloo Road, turn left into Pretoria Road proceed and turn right into Hans Strydjom road _iV proceed straight and join Delmas road join Littleton road _iV turn right into Centurion Taxi rank _iV offload and load turn right into Botha street, again go back to Denneboom Taxi Rank in Mamelodi using the same route.

Turn left into Botha Ave, proceed turn right into M10, left into Sunderland Ridge, proceed to M10 Garsfontein, proceed pass R21, proceed pass M29 proceed pass M57, proceed pass M50 Delmas Road, proceed pass M33 into Lynwood Ridge, proceed pass M30 into Menlyn proceed pass Gildah Street proceed pass S. T. Barnard Road proceed pass M11 Atterbury Road proceed pass M6 Onbekend Road, proceed pass Silverlake, proceed to Circle pass over N4 Witbank Highway turn into Pretoria Road, proceed turn left into Simon Vermoeten Road ¡V proceed into Watlooo Road and turn into right into Tsamaya Road into Denneboom Taxi Rank.

7.1.1.1 MAHUBE VALLEY (MAMELODI EAST) (Origin), Akasia (Northern Pretoria) (Destination) -

GPTSH(MALLDTA)2012A1(1000PR1201GG00195633)From Mamelodi East Taxi Rank (Mahube) turn left into Tsamaya Drive proceed at Balebogeng turn right into Cross Street proceed turn left into Ledwaba street proceed turn left into Sibande street proceed turn left into Tsomo Street proceed at the Traffic Circle turn left into Shabangu Street proceed at Maseko temporary allocated Taxi Rank load and turn right into Pitje Street proceed at Traffic Circle turn left into Sekhukhune Street proceed at Traffic Circle turn right into Kubone Street proceed at Traffic Circle turn left into Maphalla Street proceed at Traffic Circle load and turn left into Denneboom Drive proceed turn right at Stormvoel Road proceed turn right Jan Cotzee Street proceed at Spar Shopping Centre offload proceed at Baviaan Road turn right proceed turn left into Zambezi Drive using our original Road to Akasia and back.

7.1.1.1 DENNEBOOM/MAMELODI EAST TAXI RANK (Origin), DENNEBOOM/MAMELODI MAIN TAXI RANK (Destination) -GPTSH(MALLDTA)2115(1001QA1001P900195634)Dennboom into Tsamaya road and turn left and proceed into Stormvoel road proceed and pass Eersterus load and offload and proceed straight to East Lynn load and offload and proceed into Traffic Circle turn right into Fry Street proceed and turn left into Benswart Street proceed into Cordonia street offload and load proceed into Waverley Mall load and offload turn left into Heritzog proceed into Frates road and turn left load and offload proceed into Benswart Street turn right load and offload proceed into D. F. Malan Drive proceed into Mayville mall load and offload using Van Rensberg road turn right Mansfield Ave proceed into Fred Nicholson Street load and offload proceed pass Eugen Marais Hospital load and offload proceed cross Voortrekker road load and offload turn right into Hendrick Verwoed Drive proceed and turn left into Benswart road load and offload proceed and turn left into Stormvoel road load and offload proceed pass EastLynn load and offload pass Eersterus load and offload proceed into Treed into Denneboom.

1) AOGPGP012793	36 2) MAKGOHLA JACOBUS TSHEHLA	3) 234 SECTION A, MAMELODI WEST, TSHWANE, 0122
7	5404185469086	MAMELODI AMALGAMATED TAXI ASSOCIATION
4) not available 6)	New OL	5) 1 x 15 (Seating) Gazette Number: GPGTSHW925 (22 Aug 2019)

7.1.) Proposed List of Routes

7.1.1.) Minibus taxi-type service

7.1.1.1. DENNEBOOM STATION MAIN TAXI RANK (Origin), PRETORIA BLOED STREET MAIN TAXI RANK (Destination) -GPTSHMATA1901(1001MY1001OL00052037)FROM DENNEBOOM/MAMELODI EAST TAXI RANK, LOAD, TURN LEFT INTO TSAMAYA ROAD,PROCEED TO WATLOO ROAD, TURN RIGHT INTO OLD PRETORIA ROAD, PROCEED INTO CHURCH STREET, PROCEED AND TURN LEFT INTO PRINSLOO STREET,TURN RIGHT INTO PRETORIUS STREET, TURN RIGHT INTO VANDER WALT STREET, PROCEED AND TURN RIGHT INTO BLOED STREET TAXI RANK, OFFLOAD AND LOAD. OFFLOAD AND LOAD ALL THE WAY.

RETURN ROUTE:

FROM BLOED STREET MAIN TAXI RANK, LOAD, TURN RIGHT INTO PRINSLOO STREET, PROCEED AND TURN LEFT INTO VERMELEUN STREET, PROCEED INTO CHURCH STREET, PROCEED TO OLD PRETORIA ROAD, PROCEED AND TURN LEFT INTO WATLOO ROAD, TURN INTO ZASM STREET, TURN INTO MASAKHANE ROAD, PROCEED AND ENTER DENNEBOOM/ MAMELODI EAST TAXI RANK, OFFLOAD AND LOAD ALL THE WAY.

7.1.1.2. DENNEBOOM\MAMELODI MAIN TAXI RANK (Origin), PRETORIA CBD (Destination) -

GPTSHMATA1901A1(1001MY1001OL00052038)ALTERNATIVE 1. FROM DENNEBOOM STATION MAIN TAXI RANK, PROCEED AND JOIN PRETORIUS STREET, COLBAYN, PROCEED AND TURN LEFT INTO HEMILTON ROAD, TURN RIGHT IN EASLYN STREET, PROCEED TO SUNNYSIDE, JOIN SKINNER STREET, TURN RIGHT VAN DER WALT STRET, PROCEED INTO BLOED STREET, PROCEED TO BLOED STREET MAIN TAXI RANK, OFFLOAD ONLY,

RETURN ROUTE:

FROM BLOED STREET MAIN TAXI RANK, TURN RIGHT INTO BOOM STREET, TURN RIGHT INTO PRINSLOO STREET, LOAD, PROCEED AND TURN LEFT INTO SCHOEMAN STREET, PROCEED STRAIGHT INTO N4 EAST, TURN LEFT INTO WATERMEYER STREET, PROCEED STRAIGHT INTO WATLOO ROAD, PROCEED AND TURN LEFT INTO ZASM STREET, PROCEED AND TURN RIGHT INTO MASAKHANE STREET, PROCEED AND ENTER DENNEBOOM STATION MAIN TAXI RANK. OFFLOAD AND LOAD.

7.1.1.3. DENNEBOOM STATION MAIN TAXI RANK (Origin), BOSMAN STATION TAXI RANK (Destination) -GPTSHMATA1902(1001MY1001K100052041)FROM DENNEBOOM STATION MAIN TAXI RANK, LOAD, PROCEED STRAIGHT INTO MASAKHANE ROAD, PROCEED STRAIGHT INTO WATLOO ROAD, PROCEED STRAIGHT INTO WATERMEYER ROAD, PROCEED AND TURN RIGHT INTO N4 WEST, PROCEED STRAIGHT INTO PRETORIUS STREET, PROCEED AND TURN LEFT INTO GORDON ROAD, LOAD AND OFFLOAD, PROCEED AND TURN RIGHT INTO DUNCAN STREET, OFFLOAD ONLY, PROCEED AND TURN RIGHT INTO LYNWOOD ROAD, LOAD AND OFFLOAD, PROCEED AND TURN RIGHT INTO PARK STREET, OFFLOAD, PROCEED AND PASS LOFTUS STADIUM, PROCEED AND TURN LEFT INTO ANDRIES STREET OFFLOAD PROCEED AND TURN RIGHT INTO BOSMAN STATION MAIN TAXI RANK, LOAD AND OFFLOAD. RETURN USING SAME ROUTE:

7.1.1.4. DENNEBOOM/MAMELODI EAST TAXI RANK (Origin), MARABASTAD VIA GEZINA/SOUTPAN/CHAMBELIN (Destination) - GPTSHMATA1903(1001MY1001IF00052042)(A)

FROM DENNEBOOM TAXI RANK, LOAD, TURN LEFT INTO TSAMAYA ROAD, PROCEED TO STORMVEOL ROAD, PROCEED TO MICHAEL BRINK STREET, TURN LEFT INTO D.F. MALAN, TURN RIGHT INTO H.F VERWOED DRIVE, PROCEED AND TURN RIGHT INTO DR SALVAGE ROAD, PROCEED TURN LEFT INTO BLOED STREET, PROCEED TURN RIGHT INTO JERUSALEM STREET, PROCEED AND ENTER JERUSALEM TAXI RANK, OFFLOAD AND LOAD ALL THE WAY.

RETURN ROUTE:

FROM JERUSALEM TAXI RANK, LOAD, PROCEED TO BOOM STREET, PROCEED AND TURN LEFT INTO DR SALVAGE STREET, PROCEED AND TURN LEFT INTO VOORTREKKER ROAD, PROCEED TURN RIGHT INTO FREDERIKA STREET, PROCEED AND STURN RIGHT INTO FRATES STREET, PROCED AND TURN LEFT INTO MICHAEL BRIK, PROCEED TO STORMVOEL ROAD, PROCEED AND TURN RIGHT INTO MASAKHANE ROAD, PROCEED AND TURN RIGHT INTO ZASM STREET, TURN RIGHT INTO MASAKHANE STREET, PROCEED AND ENTER DENNEBOOM TAXI RANK, OFFLOAD AND LOAD ALL THE WAY.

7.1.1.5. DENNEBOOM/MAMELODI EAST TAXI RANK (Origin), MARABASTAD VIA GEZINA/SOUTPAN/CHAMBELIN (Destination) - GPTSHMATA1903A1(1001MY1001IF00052044)FROM DENNEBOOM TAXI RANK, LOAD, TURN LEFT INTO TSAMAYA ROAD, PROCEED TO STORMVOEL, PROCEED AND TURN LEFT INTO SOUTPAN ROAD, PROCEED TO BLOED STREET, OFFLOAD ONLY, TURN RIGHT INTO JERUSALEM STREET, PROCEED AND ENTER JERUSALEM TAXI RANK, OFFLOAD AND LOAD ALL THE WAY.

RETURN ROUTE:

FROM JERUSALEM TAXI RANK, LOAD, TURN RIGHT INTO BOOM STREET, PROCEED TO DR SALVAGE, PROCEED TO SOUTPAN ROAD, PROCEED AND TURN LEFT INTO SOUTPAN, PROCEED INTO MICHAEL BRINK, PROCEED TO STORMVOEL, PROCEED TO MASAKHANE ROAD, PROCEED AND TURN RIGHT INTO ZASM STREET, TURN RIGHT INTO MASAKHANE STREET, PROCEED AND ENTER DENNEBOOM TAXI RANK, OFFLOAD AND LOAD ALL THE WAY.

7.1.1.6. DENNEBOOM/MAMELODI EAST TAXI RANK (Origin), MARABASTAD VIA GEZINA/SOUTPAN/CHAMBELIN (Destination) - GPTSHMATA1903A2(1001MY1001IF00052045)FROM DENNEBOOM TAXI RANK, TURN RIGHT INTO TSAMAYA ROAD, PROCEED TO STORMVOEL ROAD,PROCEED TO MICHAEL BRINK, TURN LEFT INTO CHAMBERLIAN ROAD, PROCEED TURN RIGHT INTO SOUTPAN ROAD,PROCEED TO BLOED STREET, OFFLOAD ONLY, TURN RIGHT INTO JERUSALEM STREET, PROCEED AND ENTER JERUSALEM TAXI RANK, OFFLOAD AND LOAD ALL THE WAY.

RETURN ROUTE:

FROM JERUSALEM TAXI RANK, LOAD, TURN RIGHT INTO BOOM STREET, PROCEED TO DR SALVAGE, PROCEED TO SOUTPAN ROAD, PROCEED AND TURN LEFT INTO SOUTPAN, PROCEED TO STORMVOEL, PROCEED TO MASAKHANE ROAD, PROCEED AND TURN RIGHT INTO ZASM STREET, TURN RIGHT INTO MASAKHANE STREET, PROCEED AND ENTER DENNEBOOM TAXI RANK, OFFLOAD AND LOAD ALL THE WAY

7.1.1.7. DENNEBOOM/MAMELODI EAST TAXI RANK (Origin), MARABASTAD VIA GEZINA/SOUTPAN/CHAMBELIN (Destination) - GPTSHMATA1903A3(1001MY1001IF00052051)FROM MAMELODI EAST TAXI RANK, LOAD, TURN LEFT INTO TSAMAYA ROAD, TURN RIGHT INTO CROSS ROAD, PROCEED INTO LEDWABA STREET, PROCEED INTO SIBANDA STREET, TURN RIGHT INTO TSAMAYA ROAD, PASS DENNEBOOM TAXI RANK, PROCEED TO STORMVEOL ROAD, PROCEED TO MICHAEL BRINK STREET, TURN LEFT INTO D.F. MALAN, TURN RIGHT INTO H.F VERWOED DRIVE, PROCEED AND TURN RIGHT INTO DR SALVAGE ROAD, PROCEED TURN LEFT INTO BLOED STREET, PROCEED TURN RIGHT INTO JERUSALEM STREET, PROCEED AND ENTER JERUSALEM TAXI RANK, OFFLOAD AND LOAD ALL THE WAY.

RETURN ROUTE:

FROM JERUSALEM TAXI RANK, LOAD, PROCEED TO BOOM STREET, PROCEED AND TURN LEFT INTO DR SALVAGE STREET, PROCEED AND TURN LEFT INTO VOORTREKKER ROAD, PROCEED TURN RIGHT INTO FREDERIKA STREET, PROCEED AND TURN RIGHT INTO FRATES STREET, PROCEED AND TURN LEFT INTO MICHAEL BRINK, PROCEED TO STORMVOEL ROAD, PROCEED AND TURN RIGHT INTO MASAKHANE ROAD, PROCEED INTO TSAMAYA ROAD, TURN LEFT INTO SIBANDA STREET, TURN RIGHT INTO LEDWABA STREET, PROCEED INTO CROSS ROAD, PROCEED AND TURN LEFT INTO TSAMAYA ROAD, PROCEED AND ENTER MAMELODI EAST TAXI RANK, OFFLOAD AND ALL THE WAY.

7.1.1.8. DENNEBOOM/MAMELODI EAST TAXI RANK (Origin), MARABASTAD VIA GEZINA/SOUTPAN/CHAMBELIN (Destination) - GPTSHMATA1903A4(1001MY1001IF00052052)FROM MAMELODI EAST TAXI RANK, LOAD, TURN LEFT INTO TSAMAYA ROAD, TURN RIGHT INTO CROSS ROAD, PROCEED INTO LEDWABA STREET, PROCEED INTO SIBANDA STREET, TURN RIGHT INTO TSAMAYA ROAD, PASS DENNEBOOM TAXI RANK, PROCEED TO STORMVEOL ROAD, TURN LEFT INTO SOUTPAN ROAD, PROCEED TO DR SALVAGE ROAD, PROCEED STRAIGHT INTO BLOED STREET, OFFLOAD AND LOAD, PROCEED AND TURN RIGHT INTO JERUSALEM STREET, PROCEED AND ENTER MARABASTAD MAIN TAXI RANK, OFFLOAD AND LOAD.

RETURN USING SAME ROUTE

7.1.1.9. NELLMAPIUS TAXI RANK (Origin), MARABASTAD\JERUSELEM TAXI RANK (Destination) -GPTSHMATA1904(1000PO1001IF00052069)FROM NELLMAPIUS TOWNSHIP MAIN TAXI RANK, LOAD, PROCEED TO ALWYN STREET, TURN RIGHT INTO OLD PRETORIA STREET,TURN RIGHT INTO HANS STRYDOM, TURN RIGHT INTO N4 WEST,PROCEED TO PRETORIUS STREET, PROCEED AND TURN RIGHT INTO BOSMAN STREET,PROCEED TURN LEFT INTO BLOEDSTREET, PROCEED TURN RIGHT INTO JERUSALEM STREET, PROCEED AND ENTER JERUSALEM TAXI RANK, OFFLOAD AND LOAD.

RETURN ROUTE:

FROM JERUSALEM TAXI RANK, LOAD, PROCEED TO BOOM STREET, PROCEED AND TURN RIGHTY INTO ANDRIES STREET, PROCEED AND TUR NLEFT INTO SCHOEMAN STREET, PROCEED TO N2 EAST, PROCEED, TURN HANS STRYDOM STREET, PROCEED AND TURN LEFT INTO OLD PRETORIA ROAD, PROCEED AND TURN ALWYN STREET, PROCEED AND ENTER NELLMAPIUS TOWN, OFFLAOD AND LOAD ALL THE WAY.

7.1.1.1 NELLMAPIUS MAIN TAXI RANK (Origin), PRINSLOO TEMPORARY ALLOCATED TAXI RANK (Destination) -GPTSHMATA1905(1000PN1000LT00052070)FROM NELLMAPIUS MAIN TAXI RANK, LOAD, PROCEED TO ALWYN STREET, TURN RIGHT INTO OLD PRETORIA ROAD, PROCEED TO CHURCH STREET, PROCEED AND TUR NLEFT IJNTO PRINSLOO STREET, TURN RIGHT INTO PRETORIA STREET, PROCEED AND TURN RIGHT INTO VANDERWALT STREET, PROCEED TO BLOED TAXI RANK, OFFLOAD, PROCEED AND TURN RIGHT INTO BOOM STREET, PROCEED INTO PRINSLOO STREET, AND ENTER PRINSLOO STREET TEMPORARY RANK, OFFLOAD AND LOAD ALL THE WAY.

RETURN ROUTE:

FROM PRINSLOO STREET TEMPORARY TAXI RANK, LOAD, PROCEED AND TURN LEFT INTO CHURCH STREET, PROCEED TO OLD PRETORIA ROAD, PROCEED AND TURN LEFT INTO ALWYN STREET, AND ENTER NELLMAPIUS TAXI RANK, OFFLOAD AND LOAD ALL THE WAY.

7.1.1.1 NELLMAPIUS MAIN TAXI RANK (Origin), BOSMAN STATION TAXI RANK (Destination) -GPTSHMATA1906(1000PN10012J00052071)FROM NELLMAPIUS TAXI RANK, LOAD, PROCEED TO ALWYN STREET, TURN LEFT INTO LESEDI STREET, PROCEED TO OLD PRETORIA ROAD, TURN LEFT INTO SIMON VERMOTEN, PROCEED AND TURN RIGHT INTO N4, PROCEED TO PRETORIUS STREET, TURN LEFT INTO PAUL KRUGER STREET,TURN RIGHT INTO SCHIDING STREET,PROCEED TO BOSMAN STATION, OFFLOAD,

RETURN BY TURNING RIGHT INTO JACOB MAREE STREET, TURN RIGHT INTO SCHOEMAN STREET, BACK INTO N4 EAST, PROCEED TURN LEFT INTO SIMON VERMOTEN, PROCEED AND TURN RIGHT INTO OLD PRETORIA ROAD, PROCEED AND ENTER NELLMAPIUS TAXI RANK, OFFLOAD AND LOAD ALL THE WAY.

7.1.1.1 NELLMAPIUS MAIN TAXI RANK (Origin), PRETORIA BLOED STREET MAIN TAXI RANK (Destination) -GPTSHMATA1907(1000PN10010L00052072)FROM NELLMIPIUS TAXI RANK, LOAD, PROCEED INTO ALWYN STREET, TURN RIGHT INTO OLD PRETORIA ROAD, PROCEED AND TURN LEFT INTO WATERMEYER ROAD, PROCEED AND TURN RIGHT INTO N4 WEST, PROCEED TO PRETORIA STREET, PROCEED AND TURN RIGHT INTO BEATRICE STREET, PROCEEDAND TURN LEFT INTO DR SALVAGE ROAD, PROCEED TO BLOED STREET, OFFLOAD AND LOAD ALL THE WAY.

RETURN ROUTE:

FROM BLOED STREET, LOAD, TURN RIGHT INTO BOOM STREET, PROCEED AND TURN RIGHT INTO PRINSLOO STREET, PROCEED AND TURN RIGHT INOT PRINSLOO STREET, PROCEED AND TURN LEFT INTO WATERMEYER ROAD, PROCEED AND TURN RIGHT INTO PRETORIA ROAD, PROCEED AND TURN LEFT INTO ALWYN STREET, PROCEED AND ENTER NELLMAPIUS TAXI RANK, OFFLOAD AND LOAD ALL THE WAY.

7.1.1.1 NELLMAPIUS MAIN TAXI RANK (Origin), PRETORIA BLOED STREET MAIN TAXI RANK (Destination) -GPTSHMATA1907A1(1000PN10010L00052073)FROM NELLMIPIUS TAXI RANK, LOAD, PROCEED ALWYN STREET, TURN RIGHT INTO OLD PRETORIA ROAD, PROCEED TRURN RIGHT INTO SILVERTON OAKLAND ROAD, PROCEED TO STORMVOEL ROAD, PROCEED TO MICHAEL BRINK ROAD, PROCEED AND TURN LEFT INTO H.F. VERWOED DRIVE, PROCEED AND TURN RIGHT INTO DOCTOR SAVAGE ROAD, PROCEDD TO BLOED STREET RANK OFFLOAD AND LOAD ALL THE WAY.

RETURN ROUTE: FROM BLOED STREET TAXI RANK, TURN RIGHT INTO BOOM STREET, PROCEED TO DR SALVAGE ROAD, TURN LEFT INOT VOORTREKKER ROAD, PROCEED TURN RIGHT INTO FREDERIKA STREET, PROCEED AND TURN RIGHT INTO FRATES DRIVE, TURN LEFT INTO MICHAEL BRINK STREET, PROCEED TO STORMVOEL ROAD, PROCEED AND TURN RIGHT INTO SILVERTON AUCKLAND ROAD, PROCEED AND TURN RIGHT INTO PRETORIA ROAD, PROCEED AND TURN LEFT INTO ALWYN ROAD, PROCEED AND ENTER NELLMAPIUS TAXI RANK, OFFLOAD AND LOAD ALL THE WAY.

7.1.1.1 DENNEBOOM STATION MAIN TAXI RANK (Origin), BUFFERZONE/IKAGENG/PHOMOLONG/MAMELODI EXTENSION 6 TEMPORARY ALLOCATED TAXI RANK (Destination) -GPTSHMATA1908(1001MY1000GX00052074)FROM DENNEBOOM STATION MAIN TAXI RANK, LOAD, TURN RIGHT INTO TSAMAYA ROAD PROCEED INTO SERAPENG STREET, PASS MAMELODI DAY HOSPITAL PROCEED ,TURN LEFT INTO MOTIMALENYORA STREET, DROP OFF AND LOAD,PROCEED AND TURN RIGHT INTO POLOMETSI STREET, DROP OFF AND LOAD,TURN RIGHT INTO MOLOKOLOKO STREET DROP OFF AND LOAD,PROCEED TURN RIGHT INTO HINTER LAND DRIVE,PROCEED AND PASS HANS STRYDOM ROAD, DROP OFF AND LOAD,PROCEED AND CHANGE INTO MOHWELERENG STREET PROCEED UP TO HANS STRYDOM ROAD DROP OFF AND LOAD.

RETURN BACK USING THE SAME ROUTES LOAD.

7.1.1.1 DENNEBOOM STATION MAIN TAXI RANK (Origin), SHELL GARAGE\PHOMOLONG\EXT 6 TEMPORARY ALLOCATED TAXI RANK (Destination) - GPTSHMATA1909(1001MY1000GX00052075)FROM DENNEBOOM STATION MAIN TAXI RANK, LOAD, TURN RIGHT INTO TSAMAYA ROAD PROCEED AND TURN RIGHT INTO HINTER LAND DRIVE PROCEED AND PASS HANS STRYDOM ROAD, DROP OFF AND LOAD,PROCEED AND CHANGE INTO MOHWELERENG STREET PROCEED UP TO HANS STRYDOM ROAD DROP OFF AND LOAD.

RETURN1:

FROM MAHWELERENG TURN LEFT INTO HANS STRYDOM ROAD, PROCEED TURN RIGHT INTO HINTER LAND DRIVE, PROCEED TURN LEFT INTO TSAMAYA ROAD PROCEED TURN LEFT INTO DENNEBOOM MAIN TAXI RANK, DROP OFF AND LOAD.

- 7.1.1.1 DENNEBOOM STATION MAIN TAXI RANK (Origin), LION BRIDGE\MOTIMALENYORA\EXT 4 TEMPORARY ALLOCATED TAXI RANK (Destination) - GPTSHMATA1910(1001MY1001MY00052076)FROM DENNEBOOM STATION MAIN TAXI RANK .TURN RIGHT INTO TSAMAYA ROAD PROCEED AND TURN RIGHT INTO PHIRI STREET PROCEED TURN LEFT INTO HINTER LAND DRIVE PROCEED AND TURN LEFT INTO BROADWAY DRIVE ,PROCEED AND JOIN PHATUDI STREET,PROCEED TURN LEFT INTO TSAMAYA ROAD ,PROCEED NAD TURN LEFT INTO THE DENNEBOOM MAIN TAXI RANK.DROP OFF AND LOAD.
- 7.1.1.1 DENNEBOOM STATION MAIN TAXI RANK (Origin), PHASE 5\RDP\LUSAKA\EXT1\EXT 5 TEMPORARY ALLOACTED TAXI RANK (Destination) - GPTSHMATA1911(1001MY1205RN00052079)FROM DENNEBOOM STATION MAIN TAXI RANK .TURN RIGHT INTO TSAMAYA ROAD PROCEED AND TURN RIGHT INTO SHILOBANE STREET DROP OFF AND LOAD,PROCEED TURN LEFT INTO HANS STRYDOM ROAD,PROCEED AND TURN RIGHT INTO HECTOR PIETERSON DRIVE DROP OFF AND LOAD.

RETURN BACK USING THE SAME ROUTES.

- 7.1.1.1 DENNEBOOM STATION MAIN TAXI RANK (Origin), MAHUBE\EXT10\EXT17 TEMPORARY ALLOCATED TAXI RANK (Destination) - GPTSHMATA1912(1001MY1000NP00052081)FROM DENNEBOOM STATION MAIN TAXI RANK .TURN RIGHT INTO TSAMAYA ROAD PROCEED AND TURN RIGHT INTO MALULEKE STREET, JOIN HANS STRYDOM,TURN LEFT IN TSAMAYA ROAD PROCEED AND TURN LEFT INTO DENNEBOOM STATION MAIN TAXI RANK.
- 7.1.1.1 DENNEBOOM STATION MAIN TAXI RANK (Origin), SANDS\MASEKO TEMPORARY ALLOCATED TAXI RANK (Destination) - GPTSHMATA1913(1001MY138EEQ00052086)FROM DENNEBOOM STATION MAIN TAXI RANK .TURN RIGHT INTO TSAMAYA ROAD PROCEED AND TURN LEFT INTO DR REBEIRO DRIVE, TURN RIGHT INTO SHABANGU STREET, AND PROCEED PASS MASEKO SHOPPING CENTRE, PROCEED AND JOIN TSOMO STREET, TURN LEFT INTO SIBANDA STREET, DROP OFF AND LOAD PROCEED TO WATERKLOOF STREET.THEN JOIN TSAMAYA ROAD, DROP OFF AND LOAD, THE PROCEED TO DENNEBOOM STATION MAIN TAXI RANK,

RETURN BACK USING THE SAME ROUTES.

7.1.1.2 DENNEBOOM STATION MAIN TAXI RANK (Origin), SANDS\KUBONE TEMPORARY ALLOCATED TAXI RANK (Destination) - GPTSHMATA1914(1001MY138AP600052094)FROM DENNEBOOM STATION MAIN TAXI RANK .TURN LEFT INTO TSAMAYA ROAD ,TURN RIGHT INTO MAKHUBELA STREET,DROP OFF AND LOAD ,JOIN KUBONE

STREET, PROCEED INTO H.M PITJE STREET, TURN LEFT INTO TSOMO STREET DROP OFF AND LOAD, PROCEED TO BALEBOGENG CENTRE, DROP OFF AND LOAD.

RETURN BACK USING THE SAME ROUTES.

7.1.1.2 DENNEBOOM/MAMELODI EAST TAXI RANK (Origin), WATERKLOOF VIA LYNWOOD ROAD (BROOKLYN SHOPPING CENTRE) (Destination) - GPTSHMATA1918(1001MY1205O400052098)FROM DENNEBOOM/MAMELODI EAST TAXI RANK LOAD, PROCEED INTO MASAKHANE ROAD, PROCEED AND JOIN WATLOO ROAD, PROCEED AND JOIN WATER MEYER ROAD DROP OFF AND LOAD, PROCEED AND JOIN LYNBURG STREET DROP OFF AND LOAD, PROCEED AND TURN LEFT INTO GLENWOOD ROAD DROP OFF AND LOAD, TURN RIGHT INTO LYNWOOD ROAD DROP OFF AND LOAD, PROCEED STRAIGHT AND TURN LEFT INTO DUNCAN ROAD DROP OFF AND LOAD, TURN LEFT INTO CROWN STREET DROP OFF AND LOAD, PROCEED AND TURN RIGHT INTO BROOKLYN SHOPPING CENTRE DROP OFF AND LOAD.

RETURN BACK THE SAME ROUTE, DROP OFF AND LOAD.

7.1.1.2 DENNEBOOM/MAMELODI EAST TAXI RANK (Origin), ERASMUS KLOOF TAXI RANK (Destination) -GPTSHMATA1919(1001MY10011Q00052099)FROM DENNEBOOM/MAMELODI EAST TAXI RANK LOAD, PROCEED INTO MASAKHANE ROAD, TURN LEFT INTO SIMON VER MOOTEN ROAD DROP OFF AND LOAD, PROCEED STRAIGHT AND TURN LEFT INTO LYNWOOD ROAD DROP OFF AND LOAD, TURN RIGHT INTO HANS STRYDOM ROAD DROP OFF AND LOAD, PROCEED AND TURN LEFT INTO DELFY STREET DROP OFF AND LOAD, PROCEED AND TURN RIGHT INTO RUBEN STEIN ROAD DROP OFF AND LOAD, PROCEED STRAIGHT INTO ERASMUS KLOOF TAXI RANK DROP OFF AND LOAD.

RETURN BACK THE SAME ROUTE, AND DROPPING OFF AND LOAD.

7.1.1.2 DENNEBOOM STATION MAIN TAXI RANK (Origin), NEW ROAD\B3 TEMPORARY ALLOCATED TAXI RANK (Destination) - GPTSHMATA1915(1001MY13743Y00052095)FROM DENNEBOOM STATION MAIN TAXI RANK LOAD, TURN LEFT INTO TSAMAYA ROAD ,TURN RIGHT INTO MAKHUBELA STREET, DROP OFF AND LOAD,TURN LEFT INTO SHABANGU STREET, DROP OFF AND LOAD, TURN RIGHT INTO SIBANDA STREET, DROP OFF AND LOAD, PROCEED AND TURN RIGHT INTO MASEHLE STREET, DROP OFF AND LOAD, TURN RIGHT INTO KUBONE STREET, DROP OFF AND LOAD,

RETURN

FROM KUBONE STREET, PROCEED INTO MAKHUBELA STREET, DROP OFF AND LOAD, PROCEED AND TURN LEFT INTO TSAMAYA ROAD, DROP OFF AND LOAD, TURN RIGHT INTO DENNEBOOM STATION MAIN TAXI RANK.DROP OFF AND LOAD.

7.1.1.2 DENNEBOOM/MAMELODI EAST TAXI RANK (Origin), WATERKLOOF VIA HYPERAMA (INFORMALTAXI RANK) (Destination) - GPTSHMATA1917(1001MY1205O400052097)FROM DENNEBOOM/MAMELODI EAST TAXI RANK LOAD, PROCEED INTO MASAKHANE ROAD, DROP OFF AND LOAD PROCEED AND JOIN WATLOO ROAD, DROP OFF AND LOAD, PROCEED AND JOIN WATER MEYER STREET, DROP OFF AND LOAD, TURN LEFT INTO GLENWOOD ROAD, DROP OFF AND LOAD PROCEED AND TURN RIGHT INTO INGERSOL ROAD DROP OFF AND LOAD, PROCEED AND JOIN LOIS AVENUE DROP OFF AND LOAD, PROCEED STRAIGHT AND TURN RIGHT INTO HYPERAMA SHOPPING CENTRE DROP OFF AND LOAD.

RETURN BACK THE SAME ROUTE TO DENNEBOOM/ MAMELODI EAST TAXI RANK DROP OFF AND LOAD.

7.1.1.2 DENNEBOOM/MAMELODI EAST TAXI RANK (Origin), SILVERLAKE TEMORARY ALLOCATED TAXI RANK (Destination) - GPTSHMATA1920(1001MY1000MM00052112)FROM DENNEBOOM/MAMELODI EAST TAXI RANK LOAD, PROCEED AND JOIN MASAKHANE ROAD, PROCEED AND JOIN SIMON VER MOOTEN ROAD DROP OFF AND LOAD, PROCEED AND TURN LEFT INTO LYNWOOD ROAD DROP OFF AND LOAD, PROCEED AND PASS HANSDRIJDOM ROAD, PROCEED STRAIGHT INTO SILVERLAKE TEMPORARY ALLOCATED TAXI RANK DROP OFF AND LOAD.

RETURN

FROM SILVERLAKE TEMPORARY ALLOCATED TAXI RANK LOAD, PROCEED AND JOIN LYNWOOD ROAD, PROCEED STRAIGHT AND TURN RIGHT INTO SIMON VER MOOTEN ROAD DROP OFF AND LOAD, PROCEED AND JOIN ZASAM STREET DROP OFF AND LOAD, PROCEED AND TURN RIGHT INTO MASAKHANE ROAD, PROCEED INTO DENNEBOOM/MAMELODI EAST TAXI RANK.

7.1.1.2 DENNEBOOM/MAMELODI EAST TAXI RANK (Origin), SILVERLAKE TEMORARY ALLOCATED TAXI RANK (Destination) - GPTSHMATA1920A1(1001MY1000MM00052113)FROM DENNEBOOM/MAMELODI EAST TAXI RANK

LOAD, PROCEED INTO MASAKHANE ROAD, PROCEED AND JOIN SIMON VER MOOTEN ROAD DROP OFF AND LOAD, PROCEED AND TURN LEFT INTO OLD PRETORIA ROAD DROP OFF AND LOAD, PROCEED AND TURN RIGHT INTO LIBERTAS ROAD DROP OFF AND LOAD, PROCEED AND TURN LEFT INTO STELLENBERG ROAD DROP OFF AND LOAD, PROCEED AND PASS HANSDRIJDOM ROAD, PROCEED INTO TRADE CENTRE DROP OFF AND LOAD.

RETURN BACK THE SAME ROUTE, DROP OFF AND LOAD.

7.1.1.2 DENNEBOOM/MAMELODI EAST TAXI RANK (Origin), CONSTANTIA PARK TEMPORARY ALLOCATED TAXI RANK (Destination) - GPTSHMATA1921(1001MY1205OE00052114)FROM DENNEBOOM/MAMELODI EAST TAXI RANK LOAD, PROCEED AND JOIN MASAKHANE ROAD, PROCEED AND JOIN SIMON VER MOOTEN ROAD DROP OFF AND LOAD, PROCEED AND TURN RIGHT INTO LYNWOOD ROAD DROP OFF AND LOAD, PROCEED AND TURN LEFT INTO GENERAL LOUIS BOTHA AVENUE DROP OFF AND LOAD, PROCEED STRAIGHT AND TURN LEFT INTO ATTER BURY ROAD DROP OFF AND LOAD, PROCEED TURN RIGHT INTO WINDSOR DRIVE DROP OFF AND LOAD, PROCEED AND TURN RIGHT INTO JAQUELINE STREET DROP OFF AND LOAD, PROCEED TURN LEFT INTO SERENE STREET DROP OFF AND LOAD, PROCEED AND TURN LEFT INTO SERENE STREET DROP OFF AND LOAD, PROCEED AND TURN LEFT INTO ISIE SMUTS STREET DROP OFF AND LOAD, PROCEED AND TURN LEFT INTO DUVERNOY STREET DROP OFF AND LOAD, PROCEED STRAIGHT INTO CONSTANTIA PARK TEMPORARY ALLOCATED TAXI RANK DROP OFF AND LOAD.

RETURN BACK THE SAME ROUTE, DROP OFF AND LOAD.

7.1.1.2 DENNEBOOM/MAMELODI EAST TAXI RANK (Origin), ELARDUSPARK VIA MORELETA PARK TEMPORARY ALLOCATED TAXI RANK (Destination) - GPTSHMATA1922(1001MY1205MT00052115)FROM DENNEBOOM/MAMELODI EAST TAXI RANK LOAD, PROCEED AND JOIN MASAKHANE ROAD, PROCEED AND JOIN WATLOO ROAD, PROCEED AND JOIN WATER MEYER STREET DROP OFF AND LOAD, PROCEED AND TURN RIGHT INTO CUSSONIA STREET DROP OFF AND LOAD, PROCEED AND TURN LEFT INTO MEIRING NAUDE STREET DROP OFF AND LOAD, PROCEED AND CROSS LYNWOOD ROAD, PROCEED STRAIGHT INTO N1 SOUTH, PROCEED STRIAGHT AND TURN LEFT INTO DELMAS OFF RAMP, TURN RIGHT INTO ELARDUS PARK SHOPPING CENTRE DROP OFF AND LOAD.

RETURN BACK THE SAME ROUTE, DROP OFF AND LOAD.

7.1.1.2 DENNEBOOM/MAMELODI EAST TAXI RANK (Origin), WOODLOANDS/MORELETA EAST TEMPORARY ALLOCATED TAXI RANK (Destination) - GPTSHMATA1923(1001MY1205MW00052116)FROM DENNEBOOM/MAMELODI EAST TAXI RANK LOAD, PROCEED AND JOIN MASAKHANE ROAD, TURN LEFT INTO SIMON VER MOOTEN ROAD DROP OFF AND LOAD, PROCEED AND TURN LEFT INTO OLD PRETORIA ROAD DROP OFF AND LOAD, PROCEED TURN RIGHT INTO LIBERTAS ROAD DROP OFF AND LOAD, PROCEED TURN LEFT INTO STELLENBERG AVENUE DROP OFF AND LOAD, PROCEED AND TURN RIGHT INTO HANS STRYDOM ROAD DROP OFF AND LOAD, PROCEED AND TURN LEFT INTO OLYMPUS DRIVE DROP OFF AND LOAD, PROCEED AND JOIN DEVILLE BOIS MARVIL DRIVE DROP OFF AND LOAD, PROCEED STRAIGHT UPTO OLIVEWOOD CENTRE DROP OFF AND LOAD, PROCEED STRAIGHT UPTO ELARDUS PARK SHOPPING CENTRE DROP OFF AND LOAD.

RETURN BACK THE SAME ROUTE, DROP OFF AND LOAD.

7.1.1.3 DENNEBOOM/MAMELODI EAST TAXI RANK (Origin), ONBEKEND/WELBEKEND TEMPORARY ALLOCATED TAXI RANK (Destination) - GPTSHMATA1924(1001MY1205UD00052118)FROM DENNEBOOM/MAMELODI EAST TAXI RANK LOAD, PROCEED AND JOIN MASAKHANE ROAD, PROCEED AND JOIN SIMON VER MOOTEN ROAD DROP OFF AND LOAD, PROCEED AND TURN LEFT INTO LYWOOD ROAD DROP OFF AND LOAD, PROCEED AND TURN RIGHT INTO HANS STRYDOM ROAD DROP OFF AND LOAD, PROCEED AND TURN LEFT INTO GARSFONTEIN ROAD DROP OFF AND LOAD, PROCEED AND PASS PRETORIA EAST HOSPITAL DROP OFF AND LOAD, PASS WOODLANDS BOULEVARD, MOOIKLOOF, RIETFONTIEN, GROOTFONTEIN, TIERPOORT, PROCEED AND TURN LEFT INTO R25 TO BRONKHORSPRUIT, PROCEED AND TURN LEFT INTO M6(LYNWOOD ROAD) DROP OFF AND LOAD.

RETURN BACK THE SAME ROUTE, DROP OFF AND LOAD.

7.1.1.3 DENNEBOOM/MAMELODI EAST TAXI RANK (Origin), BROOKLYN TAXI RANK (Destination) -GPTSHMATA1925(1001MY1000L300052119)FROM DENNEBOOM/MAMELODI EAST TAXI RANK LOAD, PROCEED AND JOIN MASAKHANE ROAD, PROCEED AND JOIN SIMON VER MOOTEN ROAD DROP OFF AND LOAD, PROCEED AND TURN RIGHT INTO N4, TO PRETORIA, PROCEED AND TURN LEFT INTO GORDON ROAD DROP OFF AND LOAD, PROCEED AND JOIN DUNCAN ROAD DROP OFF AND LOAD, PROCEED UPTO BROOKLYN SHOPPING CENTRE TAXI RANK DROP OFF AND LOAD.

RETURN ROUTE: FROM BROOKLYN SHOPPING CENTRE TAXI RANK LOAD, PROCEED INTO DUNCAN STREET, PROCEED AND

TURN RIGHT INTO LYNWOOD ROAD DROP OFF AND LOAD, PROCEED AND TURN LEFT INTO LYNBURN ROAD DROP OFF AND LOAD, PROCEED TURN RIGHT INTO WATER MEYER STREET DROP OFF AND LOAD, PROCEED AND JOIN WATLOO ROAD, TURN LEFT INTO ZASM ROAD, PROCEED STRAIGHT INTO DENNEBOOM/MAMELODI EAST TAXI RANK.

7.1.1.3 DENNEBOOM/MAMELODI EAST TAXI RANK (Origin), CENTURION TAXI RANK (Destination) -

GPTSHMATA1926(1001MY1001KT00052120) FROM DENNEBOOM/MAMELODI EAST MAIN TAXI RANK, LOAD, PROCEED INTO MASAKHANE ROAD, PROCEED INTO WATLOO ROAD, PROCEED INTO WATERMEYER ROAD, PROCEED AND TURN RIGHT INTO N4 WEST, PROCEED ANDD TURN LEFT INTO N1 SOUTH, PROCEED AND OFFRAMP LEFT INTO JOHN VOSTER DRIVE, PROCEED AND TURN RIGHT INTO LENCHEN AVENUE, TURN LEFT INTO SOUTH STREET, TURN LEFT INTO CENTURION MAIN TAXI RANK, OFFLOAD AND LOAD.

RETURN TRIP.

FROM CENTURION MAIN TAXI RANK, LOAD, TURN RIGHT INTO SOUTH STREET, PROCEED AND TURN RIGHT INTO HEUEEL STREET, PROCEED AND TURN LEFT INTO JOHN VOSTER DRIVE, PROCEED AND TURN LEFT INTO N1 NORTH, PROCEED AND TURN LEFT INTO N4 EAST, PROCEED AND TURN LEFT INTO WATERMEYER ROAD, PROCEED AINTO WATLOO ROAD, TURN LEFT INTO ZASM STREET, PROCEED AND TURN RIGHT INTO MASAKHANE ROAD, PROCEED AND ENTER DENNEBOOM STATION MAIN TAXI RANK, OFFLOAD AND LOAD,

7.1.1.3 DENNEBOOM/MAMELODI EAST TAXI RANK (Origin), SOSHANGUVE (SOSHANGUVE) (Destination) -GPTSH(MATA)1936A(1001QA1000MW00170899)From Denneboom Taxi Rank in Mamelodi via Stormvoel Road into N1 High way join to Bakwena Platinum Road- join Mabopane High Way (R80) – join Commissioner Street- proceed and turn right into Buitekant Street – proceed and turn left into Rietgat Taxi Rank and back to Mamelodi using the same route off loading only.

From Rietgat Taxi rank in Soshanguve- turn right into Buitekant Street- proceed into Commissioner Street – join Mabopane High Way (R80) join Bakwena Platinum Road join N1 High Way into Stormvoel Road turn right into Denneboom Taxi rank off loading only and return back to Soshanguve using the same route. ALTERNATIVE ROUTE

From Denneboom Taxi Rank in Mamelodi turn left into Stormvoel road, proceed with Stormvoel road, turn right into N1 Pietersburg High Way proceed and turn left into Walmanstal R163 road proceed and turn right into Hammanskraal R101 road, turn right into Rooival R101 road proceed and turn right into Soutpans M35 road, proceed and turn left into Soshanguve road and turn right into Commissioner road proceed and turn right into Buitekant Street proceed and turn left into Rietgat Taxi Rank in Soshanguve and return using the same route(back to denneboom taxi rank) in Mamelodi.

- 7.1.1.3 MAMELODI EAST TEMPORARY ALLOCATED TAXI RANK (Origin), ROSSLYN MAIN TAXI RANK (Destination) -GPTSH(MATA)1931A1(10024D1001Q600170903)From Mamelodi East informal Taxi Rank join Baviaan Road proceed and turn left into Zambezi/ cullinan Road proceed, drop and load at Baviaanspoort, kameeldrift, Zambezi Shopping mall, kolonade, Sinoville proceed and turn right into Lavender road, turn left into Onderstepoort, proceed and pass Akasia proceed and join Brits Road proceed and join Rosslyn road proceed and turn left into Rosslyn Shopping Centre proceed and turn left into Rosslyn Taxi Rank drop and load all the way.
- 7.1.1.3 DENNEBOOM STATION MAIN TAXI RANK (Origin), Ga-Kgapane (Duiwelskloof) (Destination) -GPTSH(MATA)1939(1001MY1208Q810278267)DENNEBOOM /MAMELODI EAST TAXI RANK. GA-KGAPANE MAIN TAXI RANK FROM DENNEBOOM/MAMELODI EAST TAXI RANK, LOAD, TURN LEFT INTO TSAMAYA ROAD, PROCEED STRAIGHT AND JOIN STORMVOEL ROAD, TURN RIGHT INTO N1 NORTH, OFFRAMP INTO TZANEEN ROAD, PROCEED AND PASS PIETERSBURG, TURN RIGHT INTO SOLOMON DALE ROAD, PROCEED AND PASS MOEKETSI RAILWAY STATION, JOIN DUIWELKLOOF ROAD, TURN LEFT INTO MODJADJI DRIVE , TURN LEFT INTO GA-KGAPANE MAIN TAXI RANK. OFF-LOAD AND LOAD. RETURN BACK SAME ROUTE TO DENNEBOOM /MAMELODI EAST TAXI RANK.
- 7.1.1.3 DENNEBOOM STATION MAIN TAXI RANK (Origin), DENNILTON MAIN TAXI RANK* (Destination) -GPSTH(MATA)1933 (1001MY10020G00170533)FROM DENNEBOOM/ MAMELODI EAST TAXI RANK LOAD, TURN RIGHT INTO TSAMAYA ROAD, PROCEED AND TURN LEFT INTO BAVIAAN ROAD, PROCEED STRAIGHT AND JOIN MOLOTO, PROCEED AND PASS MOLOTO VILLAGE, PROCEED AND TURN LEFT INTO KWAMHLANGA TAXI RANK, OFF LOAD AND RETURN BACK TO MOLOTO ROAD, PROCEED AND TURN RIGHT INTO DENNILTON ROAD, PROCEED AND OFFF LOAD AT MOTHETSI SHOPPING CENTER, PHILADELPHIA HOSPITAL, TURN RIGHT INTO VERINA ROAD, TURN LEFT INTO DENNILTON TAXI RANK, OFFLOAD AND LOAD.

RETURN BACK SAME ROUTE TO DENNEBOOM /MAMELODI EAST TAXI RANK.

7.1.1.3 DENNEBOOM\MAMELODI MAIN TAXI RANK (Origin), CENTURION TAXI RANK (Destination) -GPTSH(MATA)1935(1001P91001KT00170561)ALTERNATIVE: From N1 turn left into Rigel Avenue, turn right into Rigel Avenue proceed straight and turn left into Nepture street proceed and turn left into Orion street and turn right into Muskejaad street proceed turn right into Cliff street proceed into Skilpal street proceed and turn left into Elephant street proceed and turn left into Cliff street.

Proceed and off rand into Delmas Road turn right into Hans strydom proceed and join M10 Sunderland Ridge turn left

into Kruger Avenue turn right into Hofmeyer turn left into Botha Avenue proceed and turn right into M19 Cantonment Road.

Proceed and join Rabie proceed and turn left into Jean Avenue proceed and turn right into Hendrick Verwoed Avenue. Proceed and turn left into Embarkment road proceed and turn right into Gordon Hood and turn left into Heuwel Avenue proceed and turn right into Mike Crawford street proceed into Centurion taxi rank. RETURN ROUTE FROM CENTURION TO MAMELODI

Nellmanius to John Vester

Nellmapius to John Voster.

From Centurion main taxi rank proceed and turn right into South street proceed and turn right into Heuwel street proceed and turn left into John Voster proceed and turn left into Nellmapius road proceed straight pass R21 proceed and turn left into Delmas Road proceed and turn right into N1 north proceed and join N4 proceed and turn left into Water Meyer proceed and join Watloo Road proceed and turn right into Tsamaya Road, proceed and turn right into Denneboom main taxi rank.

7.1.1.3 Silverton (Old Pretoria Rd) (Origin), EASTLYN PLAZA MAIN TAXI RANK (Destination) -

GPTSH(MATA)1936(1000PH1001TZ00170565)From Silverton station on Moreleta street proceed straight towards west turn right into Dykor street proceed straight, turn left into Stormvoel street proceed straight turn right into Malgas road and turn left into East Lynn taxi rank. Drop off and load all the way.

B. From Silverton station on Moreleta street towards west proceed straight turn right into Cresswell street proceed turn left into koedoespoort street proceed straight into Baviaanspoort road and turn left into Malgas street and turn left into East Lynn taxi tank. Drop off and load all the way.

7.1.1.3 Silverton (Old Pretoria Rd) (Origin), Silverton (Old Pretoria Rd) (Destination) -

GPTSH(MATA)1937(1000PH1000PH00170570)FROM SILVERTON RAILWAY STATION TO AROUND SILVERTON AREA

From Silverton station on Moreleta street towards west proceed straight turn left into Cresswell street proceed turn right into Pretoria Road proceed straight turn left into Cussonia street proceed straight turn left into Onida street proceed join Fakkel street proceed straight turn left into Moreleta street to Silverton station load and off load. Drop off and load all the way.

B. From Silverton station on Moreleta street toward west into Dykor street proceed straight turn left into Pretoria street proceed and turn right into Fakkel street proceed and turn left into President street proceed straight turn left into Van wyk street proceed straight turn left into Jansmyn street proceed and turn right into Fountain street proceed turn left into Moreleta street. Proceed up to Silverton station informal taxi rank, drop off and load all the way.

7.1.1.4 DENNEBOOM\MAMELODI MAIN TAXI RANK (Origin), DE LA REY (Lyttleton Manor) (Destination) -

GPTSH(MATA)1938(1001P91372YD00170574)ALTERNATIVE

From Denneboom – Simon Ver Mooten turn left proceed – drop and load on corner Hans Strydom (M10) and R104 (Bronkhorstpruit) proceed straight drop and load into Mooiplaas A.H. proceed into Pienaarspoort A.H. area drop and load proceed and turn right on R515 (R25) Kempton park.

Proceed into Bapsfontein A.H. Road. Proceed drop & load in Donkerhoek A.H. area proceed drop/load in Boschkop A.H. area proceed drop/load in Kanana informal settlement area.

Proceed and turn left into R25 drop/load on Rietfontein A.H. area proceed drop/load in Dorstfontein A.H. area proceed drop/load in Vaalbank A.H. area. Proceed and turn left into Dela Ray street proceed turn right into Lamhan street informal taxi rank.

Return the same route drop off and load all the way.

RETURN ROUTE

From Onbekend informal taxi rank proceed straight on R25 Bronkhorstpruit Road proceed and pass corner M6 and R25 informal taxi rank proceed on R25 north and turn left into R515 (R25) proceed and turn left into R104 proceed and turn right into Hans Strydom proceed into Mamelodi East taxi rank drop off and load all the way.

- 7.1.1.4 DENNEBOOM/MAMELODI EAST TAXI RANK (Origin), Cullinan (Oak Ave & R513) (Destination) -GPTSH(MATA)1930(1001QA1000Q210120460)FROM DENNEBOOM/ MAMELODI EAST TAXI RANK LOAD, TURN RIGHT INTO TSAMAYA ROAD, PROCEED AND TURN LEFT INTO BAVIAAN ROAD, PROCEED AND RIGHT INTO CULLINAN ROAD, PROCEED STRAIGHT INTO CULLINAN SHOPPING CENTRE DROP OFF AND LOAD, AND RETURN BACK SAME ROUTE TO DENNEBOOM /MAMELODI EAST TAXI RANK.
- 7.1.1.4 DENNEBOOM/MAMELODI EAST TAXI RANK (Origin), MIDRAND/ALEXANDRA/SANDTON CITY (Destination) -GPTSHMATA1927(1001MY1001KO10052121)FROM DENNEBOOM/MAMELODI EAST MAIN TAXI RANK, LOAD, PROCEED INTO MASAKHANE ROAD, PROCEED INTO WATLOO ROAD, PROCEED STRAIGHT INTO WATERMEYER ROAD, PROCEED AND TURN RIGHT INTO N4 WEST, PROCEED AND TURN LEFT N1 SOUTH, PROCEED AND PASS CENTURION, PROCEED TURN LEFT INTO OLD JOHANNESBURG ROAD, PROCEED AND TURN RIGHT INTO BRAKFONTEIN ROAD, PROCEED AND TURN LEFT INTO OLD JOHANNESBURG ROAD, PROCEED AND TURN RIGHT INTO R562 WEST, TURN LEFT INTO NOORDWYK LEYER ROAD, PLROCEED AND TURN LEFT INTO VODACOM BOULEVARD, OFFLOAD ONLY, TURN BACK INTO BOULEVARD ROAD, PROCEED AND TURN LEFT INTO NOORDWYK LEYER ROAD, PROCEED AND TURN LEFT INTO NEW ROAD AVENUE, PROCEED AND TURN RIGHT INTO OLD PRETORIA MAIN ROAD, PROCEED AND TURN LEFT INTO SUID STREET, PROCEED INTO MIDRAND TAXI RANK, OFFLOAD ONLY, TURN RIGHT INTO SUID STREET, TURN LEFT INTO OLD PRETORIA MAIN ROAD, PROCEED AND TURN RIGHT INTO ALLENDALE ROAD, TURN LEFT INTO SUID STREET, PROCEED AND OFFRAMP LEFT INTO WOODMEAD ROAD, PROCEED AND TURN LEFT INTO WOODMEAD DRIVE, PROCEED AND TURN RIGHT INTO PRETORIA MAIN ROAD, PROCEED AND TURN LEFT INTO WOODMEAD DRIVE, PROCEED AND TURN RIGHT INTO PRETORIA MAIN ROAD, PROCEED AND TURN LEFT INTO WOODMEAD DRIVE, PROCEED AND TURN RIGHT INTO PRETORIA MAIN ROAD, PROCEED AND TURN LEFT INTO WOODMEAD DRIVE, PROCEED AND TURN RIGHT INTO PRETORIA MAIN ROAD, PROCEED AND TURN LEFT INTO WOODMEAD DRIVE, PROCEED AND TURN RIGHT INTO PRETORIA MAIN ROAD, PROCEED AND TURN LEFT INTO WOODMEAD DRIVE, PROCEED AND TURN RIGHT INTO PRETORIA MAIN ROAD, PROCEED AND TURN LEFT INTO WOODMEAD DRIVE, PROCEED AND TURN RIGHT INTO PRETORIA MAIN ROAD, PROCEED AND TURN LEFT INTO WATT AVENUE,

PROCEED AND TURN LEFT INTO THIRD AVENUE, PROCEED INTO ALEXANDER MAIN TAXI RANK, OFFLOAD ONLY, PROCEED AND TURN RIGHT INTO THIRD AVENUE, PROCEED AND TURN LEFT INTO OLD PRETORIA MAIN ROAD, PROCEED AND TURN RIGHT INTO M85 (ARTRIGHT DRIVE), PROCEED AND TURN LEFT INTO KATHERINE AVENUE, TURN RIGHT SANDTON CITY MAIN TAXI RANK, OFFLOAD AND LOAD.

RETURN BACK USING SAME ROUTE.

7.1.1.4 DENNEBOOM/MAMELODI EAST TAXI RANK (Origin), HAMMANSKRAAL/KOPANONG MAIN TAXI RANK (Destination) - GPTSHMATA1928(1001MY1001N100052122)FROM DENNEBOOM STATION MAIN TAXI RANK, LOAD, TURN LEFT INTO TSAMAYA ROAD, PROCEED STRAIGHT INTO STORMVOEL STREET, PROCEED AND TURN RIGHT INTO N1 NORTH, PROCEED TURN LEFT AT WALLMANSTHAL OFF RAMP, TURN RIGHT INTO R101 NORTH, PROCEED AND CROSS DOUGLAS ROAD, PROCEED AND TURN LEFT INTO HAMMANSKRAAL/KOPANONG MAIN TAXI RANK.

FROM HAMMANSKRAAL KOPANONG MAIN TAXI RANK, LOAD, TURN RIGHT INTO HERMAN STREET, TURN RIGHT INTO R101, TURN LEFT TOWARDS WALLMANSTHAL ROAD, PROCEED AND TURN RIGHT INTO N1 SOUTH, PROCEED AND TURN LEFT INTO STORMVOEL/MAMELODI OFF RAMP, PROCEED AND TURN LEFT STORMVOEL ROAD, PROCEED AND TURN RIGHT INTO MASAKHANE ROAD, TURN RIGHT INTO ZASM STREET, PROCEE INTO DENNEBOOM MAIN TAXI RANK. OFFLOAD AND LOAD

7.1.1.4 DENNEBOOM STATION MAIN TAXI RANK (Origin), EKANGALA TEMPORARY ALLOCATED TAXI RANK (Destination) - GPTSHMATA1929(1001MY1201D410052123)FROM DENNEBOOM STATION LOAD, TURN RIGHT INTO TSAMAYA ROAD, PROCEED AND TURN LEFT INTO BAVIAAN ROAD,PROCEED AND RIGHT INTO CULLINAN ROAD, PROCEED AND PASS CULLINAN SHOPPING CENTRE, PROCEED AND TURN LEFT INTO BRONKORSPRUIT ROAD, PROCEED AND TURN RIGHT INTO EKANGALA TAXI RANK, OFFLOAD AND LOAD.

RETURN SAME ROUTE

7.1.1.4 DENNEBOOM/MAMELODI EAST TAXI RANK (Origin), WONDERBOOM STATION/WONDERPARK/ROSSLYN (Destination) - GPTSHMATA1931(1001MY1000N800052124)FROM DENNEBOOM/MAMELODI EAST TAXI RANK LOAD, INTO TSAMAYA ROAD PROCEED AND JOIN STORMVOEL PROCEED TURN RIGHT INTO N1 TO PIETERSBURG PROCEED TURN LEFT INTO ZAMBESI DRIVE PROCEED PASS KOLONADE, SINOVILLE PROCEED AND TURN RIGHT INTO LAVENDER ROAD, TURN LEFT INTO ONDERSTEPOORT ROAD TURN LEFT INTO M1 TO PRETORIA PROCEED UPTO WONDERBOOM STATION DROP OFF AND LOAD, TURN RIGHT INTO RACHEL DE BEER STREET PROCEED PASS THERESA PARK DROP OFF, PROCEED ON RACHEL DE BEER, PROCEED AND JOIN BRITS ROAD, CROSS OVER (R80) MABOPANE HIGHWAY TURN RIGHT INTO HEINRICH AVENUE TURN RIGHT INTO WONDERPARK SHOPPING CENTRE DROP OFF AND LOAD, FROM WONDERPARK SHOPPING CENTRE TURN LEFT INTO HEINRICH AVENUE TURN LEFT INTO BRITS ROAD PROCEED AND TURN LEFT INTO R80 MABOPANE HIGHWAY PROCEED UNTIL AT ROSSLYN OFF RAMP TURN LEFT INTO BRITS ROAD PROCEED AND JOIN ROSSLYN ROAD INTO ROSSLYN SHOPPING CENTRE DROP OFF AND LOAD,

RETURN BACK SAME ROUTE TO WONDERBOOM STATION, TURN RIGHT INTO ONDERSTEPOORT ROAD PROCEED AND TURN RIGHT INTO LAVENDER ROAD PROCEED AND TURN LEFT INTO ZAMBESI ROAD PROCEED, PASS SINOVILLE, PASS KOLONADE PROCEED AND TURN RIGHT INTO N1 SOUTH PROCEED AND TURN LEFT INTO STORNVOEL / MAMELODI OFF RAMP PROCEED AND TURN LEFT STORMVOEL ROAD TURN RIGHT INTO MASAKHANE ROAD TURN RIGHT INTO ZASM STREET, TURN RIGHT INTO DENNEBOOM STATION DROP OFF.

7.1.1.4 DENNEBOOM/MAMELODI EAST TAXI RANK (Origin), WONDERBOOM STATION/WONDERPARK/ROSSLYN (Destination) - GPTSHMATA1931A1(1001MY1000N900052125)FROM DENNEBOOM/MAMELODI EAST TAXI RANK LOAD, INTO TSAMAYA ROAD PROCEED AND JOIN STORMVOEL PROCEED TURN RIGHT INTO N1 TO PIETERSBURG PROCEED TURN LEFT INTO ZAMBESI DRIVE PROCEED PASS KOLONADE, SINOVILLE PROCEED AND TURN RIGHT INTO LAVENDER ROAD, TURN LEFT INTO ONDERSTEPOORT, PROCEED AND PASS AKASIA, PROCEED AND JOIN BRITS ROAD PROCEED AND JOIN ROSSELYN ROAD, PROCEED STRAIGHT INTO ROSSLYN TAXI RANK DROP OFF AND LOAD.

RETURN BACK THE SAME ROUTE. DROP OFF AND LOAD.

7.1.1.4 DENNEBOOM/MAMELODI EAST TAXI RANK (Origin), TEMBISA OAKMOOR TAXI RANK (Destination) -GPTSHMATA1932(1001MY1001MK10052126)FROM DENNEBOOM/MAMELODI EAST TAXI RANK LOAD, PROCEED AND JOIN MASAKHANE ROAD, PROCEED AND JOIN WATLOO ROAD, PROCEED AND JOIN WATER MEYER ROAD, TURN RIGHT INTO N4 WEST, PROCEED AND TURN LEFT INTO N1 SOUTH, PROCEED TURN LEFT INTO JAN SMUTS OFF RAMP (R21) PROCEED AND TURN LEFT INTO OLIFANTSFONTEIN OFF RAMP, TURN RIGHT OLD KEMPTON PARK ROAD DROP OFF, PROCEED STRAIGHT AND TURN LEFT INTO OLD KEMPTON PARK DROP OFF ROAD, TURN RIGHT INTO TEMBISA SOUTH ROAD DROP OFF, PROCEED AND TURN LEFT INTO 40 BRIAN MAZIBUKO STREET DROP OFF, PROCEED STRAIGHT INTO TEMBISA OAKMOOR TAXI RANK DROP OFF AND LOAD.

RETURN BACK THE SAME ROUTE.

7.1.1.4 DENNEBOOM/MAMELODI EAST TAXI RANK (Origin), TEMBISA OAKMOOR TAXI RANK (Destination) -GPTSHMATA1932A1(1001MY1001MK10052127)FROM DENNEBOOM/MAMELODI EAST TAXI RANK LOAD, PROCEED AND JOIN MASAKHANE ROAD, PROCEED AND JOIN WATLOO ROAD, PROCEED AND JOIN WATER MEYER ROAD, TURN RIGHT INTO N4 WEST, PROCEED AND TURN LEFT INTO N1 SOUTH, PROCEED TURN LEFT INTO BOTHA AVENUE, DROP OFF AT IRENE STATION, PROCEED AND JOIN IRENE ROAD, PROCEED STRAIGHT UNTIL AT OLIFANTS FONTEIN ROAD DROP OFF, PROCEED AND PASS TEMBISA HOSPITAL DROP OFF, PROCEED AND JOIN BRIAN MAZIBUKO STREET, PROCEED STRAIGHT INTO TEMBISA OAKMOOR TAXI RANK DROP OFF AND LOAD.

RETURN BACK THE SAME ROUTE.

7.1.1.4 DENNEBOOM STATION MAIN TAXI RANK (Origin), NELLMAPIUS\EXT1,2,3,4 (Destination) -GPTSHMATA1916(1001MY1001PO00052312)FROM DENNEBOOM STATION MAIN TAXI RANK .TURN LEFT INTO MASAKHANE ROAD,JOIN SIMON VERMOOTEN ROAD,DROP OFF AND LOAD,TURN LEFT INTO PRETORIA ROAD,TURN LEFT INTO LOV DRIVE AVENUE INTO NELLMAPIUS. DROP OFF AND LOAD.

RETURN BACK THE SAME ROUTES.

1) AOGPGP0127939 2) SS Ramongana 5102025916080	 8249 Zone 4, Ga-Rankuwa, Ga-Rankuwa, 0208
3	Ga-Rankuwa United Taxi Association
4) not available New OL6)	5) 1 x 15 (Seating) Gazette Number: GPGTSHW925 (22 Aug 2019)

7.1.) Proposed List of Routes

- 7.1.1.) Minibus taxi-type service
- 7.1.1.1. Ga-Rankuwa Zone1 (Ga Rankuwa) (Origin), Soshanguve (Northern Pretoria) (Destination) -GPTSH(GUTA)4006(12062012055T00202094)GARANKUWA TAXI RANK TO SOSHANGUVE:FROM GARANKUWA TAXI RANK AND GEORGE MUKHARI HOSPITAL LOAD AND TURN LEFT PASS MEDUNSA AND MEDUNSA STATION.PROCEED AND TURN LEFT INTO (M17) DROP OFF/LOAD.PROCEED INTO EXTENSION 10 AND 11 DROP OFF/LOAD. PROCEED INTO T.T EXTENSION DROP OFF/LOAD. PROCEED INTO SOSHANGUVE EXT UU AND WW DROP OFF/LOAD. PROCEED TURN LEFT INTO BUITEKANT ROAD (LEBALENG) DROP OFF/LOAD PROCEED, TURN LEFT INTO SOSHANGUVE BLUE MAIN TAXI RANK DROP OFF/LOAD TURN BACK SAME ROUTE TO GARANKUWA TAXI RANK AND GEORGE MUKHARI HOSPITAL.
- 7.1.1.2. GA-RANKUWA MAIN TAXI RANK (Origin), Bloed Street Taxi Rank(Pretoria) (Destination) -GPTSH(GUTA)4013(10021A10010O00202146)From Ga-rankuwa taxi rank to Pretoria Bloed Street Taxi rank via Rosslyn, Orchards,Chantelle,WonderPark,Tereza Park,PTA North, Wonderboom, Park town, DF Malan,Capital Park, Paul Kruger St, Andries St, Vermeulen St, Du Toit St, Bloed Street Taxi Rank and Back.
- 7.1.1.3. Ga-Rankuwa Taxi Rank(Ga-Rankuwa) (Origin), Van Der Waldt & Bloed (Van Der Waldt & Bloed) (Destination) -GPTSH(GUTA)4014(1000ZJ1000LF00202147)From Ga-Rankuwa taxi Rank to Pretoria Taxi Rank (Van der Walt Street) via Rosslyn, Orchards, WonderPark via R80, VanderHoff St, Marabastad to Pretoria Taxi Rank-Van Der Walt Street and return.ALTERNATIVE 1. From Ga-Rankuwa taxi Rank through Klersroord, Wonderboom, D.F. Malan drive, Boom Street, Schubart street, Paul Kruger, Andries street, into Vermeulen Street, Beatrix Street, Du Toit street into Bloed Street to Bloede Street Taxi Rank and Back.
- 7.1.1.4. Ga-Rankuwa NU (Brits Rural) (Origin), Mothutlung Taxi Rank(Brits) (Destination) -GPTSH(GUTA)4003(1201FP10010C00152892)FROM GARANKUWA OK TAXI RANK,LOAD,TURN RIGHT AND LEFT INTO KGWARE ROAD PROCEED STRAIGHT INTO ZONE 16,JEALOUS DOWN TURN RIGHT PROCEED-STRAIGHT INTO MMAKAU DROP OFF AND LOAD,PROCEED STRAIGHT TO MOUMONG DROP OFF/LOAD TURN RIGHT INTO MOTHUTLUNG DROPOFF/LOAD,PROCEED TO ENGEN GARAGE TURN LEFT DROP OFF/LOAD. PROCEED STRAIGHT AND TURN RIGHT DROP OFF/ LOAD,PROCEED STRAIGHT TO STOP SIGN,TURN RIGHT DROP OFF/LOAD.PROCEED STRAIGHT BACK TO GARANKUWA SAME ROUTE.
- 7.1.1.5. Ga-Rankuwa NU (Brits Rural) (Origin), Mabopane railway Station Taxi Rank(Brits) (Destination) -GPTSH(GUTA)4005(1201FP1000ZC00152890)FROM GARANKUWA TAXI RANK, LOAD,TURN LEFT INTO MOLOTLEGI STREET, TURN RIGHT INTO GARANKUWA SHOPPING COMPLEX. DROPOFF/LOAD, TURN INTO

Various ZONES (1,2,3,4,5,6,7,8,15RDP,16 & 20) TURN BACK INTO MOLOTLEGI STREET PROCEED AND TURN RIGHT INTO LUCAS MANGOPE DRIVE (M21) DROP OFF/LOAD PROCEED THROUGH TSUNAMI VILLAGE.DROP OFF/LOAD PROCEED INTO UNIT 17 DROP OFF/LOAD PROCEED INTO GARANKUWA INDUSTRIAL SITE DOP OFF/LOAD.PROCEED INTO HEBRON DROP OFF/LOAD PROCEED INTO ODI HOSPITAL DROP OFF/LOAD. PROCEED STRAIGHT WITH ODINBURG ROAD, PROCEED TO KLIPGAT TAXI RAK OFFLOAD, BACK TO ODINBURG ROAD TURN LEFT TO ODI PRESON STREET, TURN BACK INTO LUCAS MANGOPE DRIVE PROCEED INTO MORULA SUN DROP OFF/LOAD,PROCEED INTO MABOPANE TOWNSHIP DROP OFF/LOAD PROCEED TURN LEFT INTO LUCAS MANGOPE ROAD DROP OFF/LOAD PROCEED TO LEBANON STREET. TURN RIGHT INTO NGAKA MASEKO HIGH SCHOOL, DROP OFF/LOAD PROCEED TURN RIGHT MATHLENG STREET ,DROP OFF/LOAD PROCEED INTO SIAMISANG PRIMARY SCHOOL DROP OFF/LOAD. PROCEED AND TURN RIGHT AND LEFT DROP OFF/LOAD PROCEED INTO MABOPANE SHOPPING COMPLEX DROP OFF. PROCEED AND TURN RIGHT INTO MABOPANE STATION TAXI RANK.DROP OFF/LOAD TURN BACK THE SAME ROUTE TO GARANKUWA.

- 7.1.1.6. Ga-Rankuwa NU (Brits Rural) (Origin), BLOED STREET TAXI RANK (Destination) -GPTSH(GUTA)4007(1201FP1001O510152891)FROM GARANKUWA HOSPITAL TAXI RANK INTO PILANE PILANE STREET,TURN RIGHT INTO MOLOTLEGI,TURN RIGHT INTO(R566)ROSSLYN ROAD PROCEED STRAIGHT,TURN RIGHT INTO DOREEN ROAD(M20) SPAR COMPLEX.TURN LEFT TO DAAN DE WET NEL DRIVE INTO FIRST STREET TO PRETORIA NORTH INTO GERRIT MARITZ, TURN RIGHT KOOS DE LANEY DROP OFF/LOAD TURN LEFT PRESIDENT STEYN,TURN RIGHT TO RACHEL DE BEER STREET DROP OFF/LOAD,PAUL KRUGER TO WONDERBOOM DROP OFF/LOAD, DF MALAN(M1) DRIVE.TURN LEFT TO LAVENDER DRIVE,MAKRO TO LOUIS TRIECHARTT STREET, TO FRED NICHOLSON STREET, FRANCINAHSTREET, VOORTREKKER STREET, Y-JUNCTION,HF VERWOED STREET TO VOORTREKKER STREET(M5), DR SAVAGE STREET,SOUTPANSBERG STREET,BOOM STREET DROP OFF/LOAD AND TURN RIGHT INTO PRINSLOO STREET,TURN LEFT TO VAN DER WALDT STREET AND TO BLOED STREET TAXI RANK.
- 7.1.1.7. Ga-Rankuwa NU (Brits Rural) (Origin), Rustenburg Taxi Rank(Rustenburg) (Destination) -GPTSH(GUTA)4002A1(1201FP6000YJ10152888)FROM GARANKUWA TAXI RANK MOLOTLE STREET TURN LEFT PILANE STREET, TURN LEFT INTO KWARI ROAD(M21) PROCEED UP TO SKIETFONTEIN BUTCHERY TURN RIGHT INTO SILKAATSNEK STREET TURN LEFT XANADU ROAD(R512) PELINDABA TOLL PLAZA BROEDESTROOM ROAD(R512) TURN LEFT INTO (R512) TUNNEL PROCEED STRAIGHT NEXT TO IFAFA MALL TURN LEFT ECO-PARK STREET TURN RIGHT WESTLAKE STREET PROCEED STRAIGHT NEXT TO IFAFA MALL TURN LEFT ECO-PARK STREET) TURN RIGHT INTO BYEKOS STREET (R514) BEETHOVEN STREET (R511) TURN LEFT RUSTERNBURG ROAD THEN INTO SCOTT STREET HAKUNA MATATA TUNNEL NEXT TO ENGINE GARAGE PROCEED STRAIGHT(R512) ROAD TYHEN INTO MOOI NOOI ROAD(R104),BUFFELSFONTEIN STREET INTO MAJAKANENI STREET STRAIGHT INTO ELANDSDRIF ROAD (R104) AND PROCEED ALONG (R104) INTO (N4) FREEWAY OFFRAMP.TURN INTO VALENCIA STREET(R24) TURN RIGHT WATERVAL ROAD (R30) TURN LEFT MOLEM STREET INTO NELSON MANDELA DRIVE TURN RIGHT MALAN STREET LEFT INTO RUSTERNBURG TAXI RANK OFFLOAD/LOAD RETURN THE SAME ROUTE.
- 7.1.1.8. Ga-Rankuwa NU (Brits Rural) (Origin), Brits Taxi Rank (Destination) -GPTSH(GUTA)4004(1201FP1000Z800152889)FROM GOERGE MUKHARI HOSPITAL TAXI RANK LOAD,TURN RIGHT INTO PILANE STREET AND LEFT PROCEED STRAIGHT AND TURN LEFT INTO KGWARE ROAD PROCEED AND TURN RIGHT INTO (R566) PROCEED STRAIGHT INTO INDUSTRIAL SITE TURN RIGHT INTO KROKODIL DRIFT AVENUE PROCEED AND TURN RIGHT INTO PIET-PRETORIUS STREET PROCEED AND TURN LEFT INTO TARF STREET PROCEED AND TURN LEFT INTO MARTHINUS RUS STREET DROP OFF PROCEED TURN RIGHT INTO BRITS HENDRICK VERWOED AVENUE PROCEED STRAIGHT AND TURN RIGHT INTO BRITS MAIN TAXI RANK DROP OFF GO BACK AND JOIN CROCODILE,TURN RIGHT PROCEED,TURN LEFT INTO PIENAAR STREET BRITS C.B.D DROP OFF PROCEED AND TURN LEFT INTO BEHRENSSTREET PROCEED TURN RIGHT INTO BEHRENS GARAGE ,TAXI RANK DROP OFF/LOAD TURN RIGHT INTO BEHRENS STREET TURN LEFT INTO RAILWAY STREET PROCEED AND TURN RIGHT INTO RAILWAY LINE,TURN LEFT INTO TOM STREET PROCEED,STOP SIGN TURN INTO CAREL STREET PROCEED AND TURN LEFT INTO CROCODILE STREET PROCEED,ROBOT TURN RIGHT INTO HENDRIK VERWOED AVENUE GO BACK TO GARANKUWA USING THE SAME ROUTE.
- 7.1.1.9. Ga-Rankuwa NU (Brits Rural) (Origin), Mahikeng Taxi Rank (Destination) -GPTSH(GUTA)4001A1(1201FP6000YX10152886)FROM GARANKUWA TAXI RANK THROUGH PILANE STREET TURN LEFT KGWARE ROAD ,JUMP OLD (N4) HIGHWAY ,DE WILD (R566) ROAD PROCEED STRAIGHT BRITS (R512) ROAD PROCEED STRAIGHT MARIKANA TOLL PLAZA ,PROCEED STRAIGHT RUSTERNBURG (R513) TURN LEFT KOSTER ROAD (R52) PROCEED STRAIGHT LICHTENBURG(R503) TURN RIGHT RISSIK STREET TURN RIGHT GERRIT MARITS(R18) DRIVE PROCEED STRAIGHT TURN LEFT ROOIGROUND (ITSOSENG)DRIVE TURN RIGHT BAKERVILLE (505) ROAD TURN RIGHT INTO SHIPPORT (R49) TURN LEFT INTO SLURRY ROAD INTO MAFIKENG TAXI RANK OFFLOAD/LOAD BACK INTO MOFOLO STREET LEFT INTO VALLEY STRAIGHT PROCEED TO MMABATHO TAXI RANK OFFLOAD/LOAD RETURN THE SAME ROUTE.
- 7.1.1.1 Ga-Rankuwa NU (Brits Rural) (Origin), Rustenburg Taxi Rank(Rustenburg) (Destination) -GPTSH(GUTA)4002(1201FP6000YJ10152887)FROM GARANKUWA TAXI RANK TURN LEFT INTO PILANE STREET TURN LEFT INTO KGWARI ROAD (M21),TURN RIGHT INTO DE WILD (R566) ROAD PROCEED STRAIGHT BOKFONTEIN STREET TURN LEFT(R30) ROAD TURN RIGHT INTO (N4) FREEWAY NEXT TO SHELL GARAGE POROCEED STRAIGHT MOOI NOOI TOLL PLAZA,PROCEED INTO (N4) HIGHWAY INTO (R30) ROAD TURN LEFT

ENGINE GARAGE ,LEFT INTO NELSON MANDELA DRIVE, STRAIGHT BETWEEN TWO BP GARAGE TURN LEFT,INTO MALAN STREET LEFT INTO RUSTERNBURG TAXI RANK OFFLOAD/LOAD AND RETURN THE SAME ROUTE.

- 7.1.1.1 Ga-Rankuwa NU (Brits Rural) (Origin), Mahikeng Taxi Rank (Destination) -GPTSH(GUTA)4001(1201FP6000YX10152885)FROM GA-RANKUWA TAXI RANK TURN LEFT INTO PILANE STREET. PROCEED STRAIHGT AND TURN LEFT INTO KGWARE ROAD (M21), TURN RIGHT INTO (OLD N4) ROAD, PROCEED TO SPOORWEG R566,TURN RIGHT HERWOED(R511),TURN LEFT PIENAAR STREET,TURN LEFT DEWITS STREET INTO BRITS TAXI RANK OFFLOAD/LOAD BACK INTO RUGTER STREET, TURN RIGHT INTO(N4) PROCEEDTHROUGH SHELL ULTRA CITY MARIKANA TOLL PLAZA OFF RAMP(R30), NELSON MANDELA DRIVE,TURN RIGHT BOSCH STREET,PROCEED TURN LEFT.PRESS MBEKI STREET STRAIGHT INTO RUSTERNBURG TAXI RANK OFFLOAD /LOAD AND BACK INTO WATSONIA STREET, BACK INTO RUSTERNBURG KLOOF(N4), PROCEED STRAIGHT MOGWASE (R566)HIGHWAY LOST CITY (R566) PROCEED STRAIGHT INTO SWARTRUGENS (N4), TURN INTO (R509) PROCEED STRAIGHT TO TAXI RANK OFFLOAD, PROCEED STRAIGHT INTO (N4) HIGHWAY MAIN STREET TO MAFIKENG TURN LEFT GERRIT MARITS , TURN LEFT TO SHIPPART STREET (R49) TURN RIGHT INTO RISSIK STREET INTO MAFIKENG TAXI RANK AND RETURN THE SAME THE SAME ROUTE.
- 1) AOGPGP0127939 2) SS Ramongana 5102025916080
53) 8249 Zone 4, Ga-Rankuwa, Ga-Rankuwa, 0208
Ga-Rankuwa United Taxi Association4) not availableNew OL5) 1 x 15 (Seating)6)GPGTSHW925 (22 Aug 2019)
- 7.1.) Proposed List of Routes
- 7.1.1.) Minibus taxi-type service
- 7.1.1.1. Ga-Rankuwa NU (Brits Rural) (Origin), Mahikeng Taxi Rank (Destination) -

GPTSH(GUTA)4001(1201FP6000YX10152885)FROM GA-RANKUWA TAXI RANK TURN LEFT INTO PILANE STREET. PROCEED STRAIHGT AND TURN LEFT INTO KGWARE ROAD (M21), TURN RIGHT INTO (OLD N4) ROAD, PROCEED TO SPOORWEG R566,TURN RIGHT HERWOED(R511),TURN LEFT PIENAAR STREET,TURN LEFT DEWITS STREET INTO BRITS TAXI RANK OFFLOAD/LOAD BACK INTO RUGTER STREET, TURN RIGHT INTO(N4) PROCEEDTHROUGH SHELL ULTRA CITY MARIKANA TOLL PLAZA OFF RAMP(R30), NELSON MANDELA DRIVE,TURN RIGHT BOSCH STREET,PROCEED TURN LEFT.PRESS MBEKI STREET STRAIGHT INTO RUSTERNBURG TAXI RANK OFFLOAD /LOAD AND BACK INTO WATSONIA STREET, BACK INTO RUSTERNBURG KLOOF(N4), PROCEED STRAIGHT MOGWASE (R566)HIGHWAY LOST CITY (R566) PROCEED STRAIGHT INTO SWARTRUGENS (N4), TURN INTO (R509) PROCEED STRAIGHT TO TAXI RANK OFFLOAD, PROCEED STRAIGHT INTO (N4) HIGHWAY MAIN STREET TO MAFIKENG TURN LEFT GERRIT MARITS , TURN LEFT TO SHIPPART STREET (R49) TURN RIGHT INTO RISSIK STREET INTO MAFIKENG TAXI RANK AND RETURN THE SAME THE SAME ROUTE.

- 7.1.1.2. Ga-Rankuwa NU (Brits Rural) (Origin), Mahikeng Taxi Rank (Destination) -GPTSH(GUTA)4001A1(1201FP6000YX10152886)FROM GARANKUWA TAXI RANK THROUGH PILANE STREET TURN LEFT KGWARE ROAD ,JUMP OLD (N4) HIGHWAY ,DE WILD (R566) ROAD PROCEED STRAIGHT BRITS (R512) ROAD PROCEED STRAIGHT MARIKANA TOLL PLAZA ,PROCEED STRAIGHT RUSTERNBURG (R513) TURN LEFT KOSTER ROAD (R52) PROCEED STRAIGHT LICHTENBURG(R503) TURN RIGHT RISSIK STREET TURN RIGHT GERRIT MARITS(R18) DRIVE PROCEED STRAIGHT TURN LEFT ROOIGROUND (ITSOSENG)DRIVE TURN RIGHT BAKERVILLE (505) ROAD TURN RIGHT INTO SHIPPORT (R49) TURN LEFT INTO SLURRY ROAD INTO MAFIKENG TAXI RANK OFFLOAD/LOAD BACK INTO MOFOLO STREET LEFT INTO VALLEY STRAIGHT PROCEED TO MMABATHO TAXI RANK OFFLOAD/LOAD RETURN THE SAME ROUTE.
- 7.1.1.3. Ga-Rankuwa NU (Brits Rural) (Origin), Rustenburg Taxi Rank(Rustenburg) (Destination) -GPTSH(GUTA)4002(1201FP6000YJ10152887)FROM GARANKUWA TAXI RANK TURN LEFT INTO PILANE STREET TURN LEFT INTO KGWARI ROAD (M21),TURN RIGHT INTO DE WILD (R566) ROAD PROCEED STRAIGHT BOKFONTEIN STREET TURN LEFT(R30) ROAD TURN RIGHT INTO (N4) FREEWAY NEXT TO SHELL GARAGE POROCEED STRAIGHT MOOI NOOI TOLL PLAZA,PROCEED INTO (N4) HIGHWAY INTO (R30) ROAD TURN LEFT ENGINE GARAGE ,LEFT INTO NELSON MANDELA DRIVE, STRAIGHT BETWEEN TWO BP GARAGE TURN LEFT,INTO MALAN STREET LEFT INTO RUSTERNBURG TAXI RANK OFFLOAD/LOAD AND RETURN THE SAME ROUTE.
- 7.1.1.4. Ga-Rankuwa NU (Brits Rural) (Origin), Rustenburg Taxi Rank(Rustenburg) (Destination) -GPTSH(GUTA)4002A1(1201FP6000YJ10152888)FROM GARANKUWA TAXI RANK MOLOTLE STREET TURN LEFT PILANE STREET,TURN LEFT INTO KWARI ROAD(M21) PROCEED UP TO SKIETFONTEIN BUTCHERY TURN RIGHT INTO SILKAATSNEK STREET TURN LEFT XANADU ROAD(R512) PELINDABA TOLL PLAZA BROEDESTROOM ROAD(R512) TURN LEFT INTO (R512) TUNNEL PROCEED STRAIGHT NEXT TO IFAFA MALL TURN LEFT ECO-PARK STREET TURN RIGHT WESTLAKE STREET PROCEED STRAIGHT INTO RIETFONTEIN(CHARLES STREET) TURN RIGHT INTO BYEKOS STREET (R514) BEETHOVEN STREET (R511)

TURN LEFT RUSTERNBURG ROAD THEN INTO SCOTT STREET HAKUNA MATATA TUNNEL NEXT TO ENGINE GARAGE PROCEED STRAIGHT(R512) ROAD TYHEN INTO MOOI NOOI ROAD(R104),BUFFELSFONTEIN STREET INTO MAJAKANENI STREET STRAIGHT INTO ELANDSDRIF ROAD (R104) AND PROCEED ALONG (R104) INTO (N4) FREEWAY OFFRAMP.TURN INTO VALENCIA STREET(R24) TURN RIGHT WATERVAL ROAD (R30) TURN LEFT MOLEM STREET INTO NELSON MANDELA DRIVE TURN RIGHT MALAN STREET LEFT INTO RUSTERNBURG TAXI RANK OFFLOAD/LOAD RETURN THE SAME ROUTE.

7.1.1.5. Ga-Rankuwa NU (Brits Rural) (Origin), Brits Taxi Rank (Destination) -

- GPTSH(GUTA)4004(1201FP1000Z800152889)FROM GOERGE MUKHARI HOSPITAL TAXI RANK LOAD,TURN RIGHT INTO PILANE STREET AND LEFT PROCEED STRAIGHT AND TURN LEFT INTO KGWARE ROAD PROCEED AND TURN RIGHT INTO (R566) PROCEED STRAIGHT INTO INDUSTRIAL SITE TURN RIGHT INTO KROKODIL DRIFT AVENUE PROCEED AND TURN RIGHT INTO PIET-PRETORIUS STREET PROCEED AND TURN LEFT INTO TARF STREET PROCEED AND TURN LEFT INTO MARTHINUS RUS STREET DROP OFF PROCEED TURN RIGHT INTO BRITS HENDRICK VERWOED AVENUE PROCEED STRAIGHT AND TURN RIGHT INTO BRITS MAIN TAXI RANK DROP OFF GO BACK AND JOIN CROCODILE,TURN RIGHT PROCEED,TURN LEFT INTO PIENAAR STREET BRITS C.B.D DROP OFF PROCEED AND TURN LEFT INTO BEHRENSSTREET PROCEED TURN RIGHT INTO BEHRENS GARAGE ,TAXI RANK DROP OFF/LOAD TURN RIGHT INTO BEHRENS STREET TURN LEFT INTO RAILWAY STREET PROCEED AND TURN RIGHT INTO RAILWAY LINE,TURN LEFT INTO TOM STREET PROCEED,STOP SIGN TURN INTO CAREL STREET PROCEED AND TURN LEFT INTO CROCODILE STREET PROCEED,ROBOT TURN RIGHT INTO HENDRIK VERWOED AVENUE GO BACK TO GARANKUWA USING THE SAME ROUTE.
- 7.1.1.6. Ga-Rankuwa NU (Brits Rural) (Origin), Mabopane railway Station Taxi Rank(Brits) (Destination) -GPTSH(GUTA)4005(1201FP1000ZC00152890)FROM GARANKUWA TAXI RANK, LOAD, TURN LEFT INTO MOLOTLEGI STREET, TURN RIGHT INTO GARANKUWA SHOPPING COMPLEX. DROPOFF/LOAD, TURN INTO Various ZONES (1,2,3,4,5,6,7,8,15RDP,16 & 20) TURN BACK INTO MOLOTLEGI STREET PROCEED AND TURN RIGHT INTO LUCAS MANGOPE DRIVE (M21) DROP OFF/LOAD PROCEED THROUGH TSUNAMI VILLAGE.DROP OFF/LOAD PROCEED INTO UNIT 17 DROP OFF/LOAD PROCEED INTO GARANKUWA INDUSTRIAL SITE DOP OFF/LOAD.PROCEED INTO HEBRON DROP OFF/LOAD PROCEED INTO ODI HOSPITAL DROP OFF/LOAD. PROCEED STRAIGHT WITH ODINBURG ROAD, PROCEED TO KLIPGAT TAXI RAK OFFLOAD, BACK TO ODINBURG ROAD TURN LEFT TO ODI PRESON STREET, TURN BACK INTO LUCAS MANGOPE DRIVE PROCEED INTO MORULA SUN DROP OFF/LOAD,PROCEED INTO MABOPANE TOWNSHIP DROP OFF/LOAD PROCEED TURN LEFT INTO LUCAS MANGOPE ROAD DROP OFF/LOAD PROCEED TO LEBANON STREET. TURN RIGHT INTO NGAKA MASEKO HIGH SCHOOL, DROP OFF/LOAD PROCEED TURN RIGHT MATHLENG STREET ,DROP OFF/LOAD PROCEED INTO SIAMISANG PRIMARY SCHOOL DROP OFF/LOAD. PROCEED AND TURN RIGHT AND LEFT DROP OFF/LOAD PROCEED INTO MABOPANE SHOPPING COMPLEX DROP OFF. PROCEED AND TURN RIGHT INTO MABOPANE STATION TAXI RANK.DROP OFF/LOAD TURN BACK THE SAME ROUTE TO GARANKUWA.
- 7.1.1.7. Ga-Rankuwa NU (Brits Rural) (Origin), BLOED STREET TAXI RANK (Destination) -GPTSH(GUTA)4007(1201FP1001O510152891)FROM GARANKUWA HOSPITAL TAXI RANK INTO PILANE PILANE STREET,TURN RIGHT INTO MOLOTLEGI,TURN RIGHT INTO(R566)ROSSLYN ROAD PROCEED STRAIGHT,TURN RIGHT INTO DOREEN ROAD(M20) SPAR COMPLEX.TURN LEFT TO DAAN DE WET NEL DRIVE INTO FIRST STREET TO PRETORIA NORTH INTO GERRIT MARITZ, TURN RIGHT KOOS DE LANEY DROP OFF/LOAD TURN LEFT PRESIDENT STEYN,TURN RIGHT TO RACHEL DE BEER STREET DROP OFF/LOAD,PAUL KRUGER TO WONDERBOOM DROP OFF/LOAD, DF MALAN(M1) DRIVE.TURN LEFT TO LAVENDER DRIVE,MAKRO TO LOUIS TRIECHARTT STREET, TO FRED NICHOLSON STREET, FRANCINAHSTREET, VOORTREKKER STREET, Y-JUNCTION,HF VERWOED STREET TO VOORTREKKER STREET(M5), DR SAVAGE STREET,SOUTPANSBERG STREET,BOOM STREET DROP OFF/LOAD AND TURN RIGHT INTO PRINSLOO STREET,TURN LEFT TO VAN DER WALDT STREET AND TO BLOED STREET TAXI RANK.
- 7.1.1.8. Ga-Rankuwa NU (Brits Rural) (Origin), Mothutlung Taxi Rank(Brits) (Destination) -GPTSH(GUTA)4003(1201FP10010C00152892)FROM GARANKUWA OK TAXI RANK,LOAD,TURN RIGHT AND LEFT INTO KGWARE ROAD PROCEED STRAIGHT INTO ZONE 16,JEALOUS DOWN TURN RIGHT PROCEED-STRAIGHT INTO MMAKAU DROP OFF AND LOAD,PROCEED STRAIGHT TO MOUMONG DROP OFF/LOAD TURN RIGHT INTO MOTHUTLUNG DROPOFF/LOAD,PROCEED TO ENGEN GARAGE TURN LEFT DROP OFF/LOAD. PROCEED STRAIGHT AND TURN RIGHT DROP OFF/ LOAD,PROCEED STRAIGHT TO STOP SIGN,TURN RIGHT DROP OFF/LOAD.PROCEED STRAIGHT BACK TO GARANKUWA SAME ROUTE.
- 7.1.1.9. GA-RANKUWA MAIN TAXI RANK (Origin), Bloed Street Taxi Rank(Pretoria) (Destination) -GPTSH(GUTA)4013(10021A10010O00202146)From Ga-rankuwa taxi rank to Pretoria Bloed Street Taxi rank via Rosslyn, Orchards, Chantelle, WonderPark, Tereza Park, PTA North, Wonderboom, Park town, DF Malan, Capital Park, Paul Kruger St, Andries St, Vermeulen St, Du Toit St, Bloed Street Taxi Rank and Back.
- 7.1.1.1 Ga-Rankuwa Taxi Rank(Ga-Rankuwa) (Origin), Van Der Waldt & Bloed (Van Der Waldt & Bloed) (Destination) -GPTSH(GUTA)4014(1000ZJ1000LF00202147)From Ga-Rankuwa taxi Rank to Pretoria Taxi Rank (Van der Walt Street) via Rosslyn, Orchards, WonderPark via R80, VanderHoff St, Marabastad to Pretoria Taxi Rank-Van Der Walt Street and return.ALTERNATIVE 1. From Ga-Rankuwa taxi Rank through Klersroord, Wonderboom, D.F. Malan drive, Boom Street, Schubart street, Paul Kruger, Andries street, into Vermeulen Street, Beatrix Street, Du Toit street into Bloed Street to

Bloede Street Taxi Rank and Back.

7.1.1.1 Ga-Rankuwa Zone1 (Ga Rankuwa) (Origin), Soshanguve (Northern Pretoria) (Destination) -GPTSH(GUTA)4006(12062012055T00202094)GARANKUWA TAXI RANK TO SOSHANGUVE:FROM GARANKUWA TAXI RANK AND GEORGE MUKHARI HOSPITAL LOAD AND TURN LEFT PASS MEDUNSA AND MEDUNSA STATION.PROCEED AND TURN LEFT INTO (M17) DROP OFF/LOAD.PROCEED INTO EXTENSION 10 AND 11 DROP OFF/LOAD. PROCEED INTO T.T EXTENSION DROP OFF/LOAD. PROCEED INTO SOSHANGUVE EXT UU AND WW DROP OFF/LOAD. PROCEED TURN LEFT INTO BUITEKANT ROAD (LEBALENG) DROP OFF/LOAD PROCEED, TURN LEFT INTO SOSHANGUVE BLUE MAIN TAXI RANK DROP OFF/LOAD TURN BACK SAME ROUTE TO GARANKUWA TAXI RANK AND GEORGE MUKHARI HOSPITAL.

1) AOGPGP0127941 2) NELSON MASEKO 8611225660089 8	3) 198 EXT 15 MAHUBE VALLEY, MAMELODI EAST, PRETORIA, 0122 MAMELODI AMALGAMATED TAXI
	ASSOCIATION
4) not available New OL	5) 1 x 15 (Seating)
6)	Gazette Number: GPGTSHW925 (22 Aug 2019)

7.1.) Proposed List of Routes

7.1.1.) Minibus taxi-type service

7.1.1.1. DENNEBOOM/MAMELODI EAST TAXI RANK (Origin), CENTURION TAXI RANK (Destination) -GPTSHMATA1926(1001MY1001KT00052120)FROM DENNEBOOM/MAMELODI EAST MAIN TAXI RANK, LOAD, PROCEED INTO MASAKHANE ROAD, PROCEED INTO WATLOO ROAD, PROCEED INTO WATERMEYER ROAD, PROCEED AND TURN RIGHT INTO N4 WEST, PROCEED ANDD TURN LEFT INTO N1 SOUTH, PROCEED AND OFFRAMP LEFT INTO JOHN VOSTER DRIVE, PROCEED AND TURN RIGHT INTO LENCHEN AVENUE, TURN LEFT INTO SOUTH STREET, TURN LEFT INTO CENTURION MAIN TAXI RANK, OFFLOAD AND LOAD.

RETURN TRIP.

FROM CENTURION MAIN TAXI RANK, LOAD, TURN RIGHT INTO SOUTH STREET, PROCEED AND TURN RIGHT INTO HEUEEL STREET, PROCEED AND TURN LEFT INTO JOHN VOSTER DRIVE, PROCEED AND TURN LEFT INTO N1 NORTH, PROCEED AND TURN LEFT INTO N4 EAST, PROCEED AND TURN LEFT INTO WATERMEYER ROAD, PROCEED AINTO WATLOO ROAD, TURN LEFT INTO ZASM STREET, PROCEED AND TURN RIGHT INTO MASAKHANE ROAD, PROCEED AND ENTER DENNEBOOM STATION MAIN TAXI RANK, OFFLOAD AND LOAD,

7.1.1.2. DENNEBOOM/MAMELODI EAST TAXI RANK (Origin), BROOKLYN TAXI RANK (Destination) -GPTSHMATA1925(1001MY1000L300052119)FROM DENNEBOOM/MAMELODI EAST TAXI RANK LOAD, PROCEED AND JOIN MASAKHANE ROAD, PROCEED AND JOIN SIMON VER MOOTEN ROAD DROP OFF AND LOAD, PROCEED AND TURN RIGHT INTO N4, TO PRETORIA, PROCEED AND TURN LEFT INTO GORDON ROAD DROP OFF AND LOAD, PROCEED AND JOIN DUNCAN ROAD DROP OFF AND LOAD, PROCEED UPTO BROOKLYN SHOPPING CENTRE TAXI RANK DROP OFF AND LOAD.

RETURN ROUTE:

FROM BROOKLYN SHOPPING CENTRE TAXI RANK LOAD, PROCEED INTO DUNCAN STREET, PROCEED AND TURN RIGHT INTO LYNWOOD ROAD DROP OFF AND LOAD, PROCEED AND TURN LEFT INTO LYNBURN ROAD DROP OFF AND LOAD, PROCEED TURN RIGHT INTO WATER MEYER STREET DROP OFF AND LOAD, PROCEED AND JOIN WATLOO ROAD, TURN LEFT INTO ZASM ROAD, PROCEED STRAIGHT INTO DENNEBOOM/MAMELODI EAST TAXI RANK.

7.1.1.3. DENNEBOOM/MAMELODI EAST TAXI RANK (Origin), ONBEKEND/WELBEKEND TEMPORARY ALLOCATED TAXI RANK (Destination) - GPTSHMATA1924(1001MY1205UD00052118)FROM DENNEBOOM/MAMELODI EAST TAXI RANK LOAD, PROCEED AND JOIN MASAKHANE ROAD, PROCEED AND JOIN SIMON VER MOOTEN ROAD DROP OFF AND LOAD, PROCEED AND TURN LEFT INTO LYWOOD ROAD DROP OFF AND LOAD, PROCEED AND TURN RIGHT INTO HANS STRYDOM ROAD DROP OFF AND LOAD, PROCEED AND TURN LEFT INTO GARSFONTEIN ROAD DROP OFF AND LOAD, PROCEED AND PASS PRETORIA EAST HOSPITAL DROP OFF AND LOAD, PASS WOODLANDS BOULEVARD, MOOIKLOOF, RIETFONTIEN, GROOTFONTEIN, TIERPOORT, PROCEED AND TURN LEFT INTO R25 TO BRONKHORSPRUIT, PROCEED AND TURN LEFT INTO M6(LYNWOOD ROAD) DROP OFF AND LOAD.

RETURN BACK THE SAME ROUTE, DROP OFF AND LOAD.

7.1.1.4. DENNEBOOM/MAMELODI EAST TAXI RANK (Origin), WOODLOANDS/MORELETA EAST TEMPORARY ALLOCATED TAXI RANK (Destination) - GPTSHMATA1923(1001MY1205MW00052116)FROM DENNEBOOM/MAMELODI EAST TAXI RANK LOAD, PROCEED AND JOIN MASAKHANE ROAD, TURN LEFT INTO SIMON VER MOOTEN ROAD DROP OFF AND LOAD, PROCEED AND TURN LEFT INTO OLD PRETORIA ROAD DROP OFF AND LOAD,

PROCEED TURN RIGHT INTO LIBERTAS ROAD DROP OFF AND LOAD, PROCEED TURN LEFT INTO STELLENBERG AVENUE DROP OFF AND LOAD, PROCEED AND TURN RIGHT INTO HANS STRYDOM ROAD DROP OFF AND LOAD, PROCEED AND TURN LEFT INTO OLYMPUS DRIVE DROP OFF AND LOAD, PROCEED AND JOIN DEVILLE BOIS MARVIL DRIVE DROP OFF AND LOAD, PROCEED AND PASS WOOD LANDS BOULEVARD AND GOLF COURT DROP OFF AND LOAD, PROCEED STRAIGHT UPTO OLIVEWOOD CENTRE DROP OFF AND LOAD, PROCEED STRAIGHT UPTO ELARDUS PARK SHOPPING CENTRE DROP OFF AND LOAD.

RETURN BACK THE SAME ROUTE, DROP OFF AND LOAD.

7.1.1.5. DENNEBOOM/MAMELODI EAST TAXI RANK (Origin), ELARDUSPARK VIA MORELETA PARK TEMPORARY ALLOCATED TAXI RANK (Destination) - GPTSHMATA1922(1001MY1205MT00052115)FROM DENNEBOOM/MAMELODI EAST TAXI RANK LOAD, PROCEED AND JOIN MASAKHANE ROAD, PROCEED AND JOIN WATLOO ROAD, PROCEED AND JOIN WATER MEYER STREET DROP OFF AND LOAD, PROCEED AND TURN RIGHT INTO CUSSONIA STREET DROP OFF AND LOAD, PROCEED AND TURN LEFT INTO MEIRING NAUDE STREET DROP OFF AND LOAD, PROCEED AND CROSS LYNWOOD ROAD, PROCEED STRAIGHT INTO N1 SOUTH, PROCEED STRIAGHT AND TURN LEFT INTO DELMAS OFF RAMP, TURN RIGHT INTO ELARDUS PARK SHOPPING CENTRE DROP OFF AND LOAD.

RETURN BACK THE SAME ROUTE, DROP OFF AND LOAD.

7.1.1.6. DENNEBOOM/MAMELODI EAST TAXI RANK (Origin), CONSTANTIA PARK TEMPORARY ALLOCATED TAXI RANK (Destination) - GPTSHMATA1921(1001MY1205OE00052114)FROM DENNEBOOM/MAMELODI EAST TAXI RANK LOAD, PROCEED AND JOIN MASAKHANE ROAD, PROCEED AND JOIN SIMON VER MOOTEN ROAD DROP OFF AND LOAD, PROCEED AND TURN RIGHT INTO LYNWOOD ROAD DROP OFF AND LOAD, PROCEED AND TURN LEFT INTO GENERAL LOUIS BOTHA AVENUE DROP OFF AND LOAD, PROCEED STRAIGHT AND TURN LEFT INTO ATTER BURY ROAD DROP OFF AND LOAD, PROCEED TURN RIGHT INTO WINDSOR DRIVE DROP OFF AND LOAD, PROCEED AND TURN RIGHT INTO JAQUELINE STREET DROP OFF AND LOAD, PROCEED TURN LEFT INTO SERENE STREET DROP OFF AND LOAD, PROCEED AND TURN LEFT INTO SERENE STREET DROP OFF AND LOAD, PROCEED AND TURN LEFT INTO ISIE SMUTS STREET DROP OFF AND LOAD, PROCEED AND TURN LEFT INTO DUVERNOY STREET DROP OFF AND LOAD, PROCEED STRAIGHT INTO CONSTANTIA PARK TEMPORARY ALLOCATED TAXI RANK DROP OFF AND LOAD.

RETURN BACK THE SAME ROUTE, DROP OFF AND LOAD.

7.1.1.7. DENNEBOOM/MAMELODI EAST TAXI RANK (Origin), SILVERLAKE TEMORARY ALLOCATED TAXI RANK (Destination) - GPTSHMATA1920A1(1001MY1000MM00052113)FROM DENNEBOOM/MAMELODI EAST TAXI RANK LOAD, PROCEED INTO MASAKHANE ROAD, PROCEED AND JOIN SIMON VER MOOTEN ROAD DROP OFF AND LOAD, PROCEED AND TURN LEFT INTO OLD PRETORIA ROAD DROP OFF AND LOAD, PROCEED AND TURN RIGHT INTO LIBERTAS ROAD DROP OFF AND LOAD, PROCEED AND TURN LEFT INTO STELLENBERG ROAD DROP OFF AND LOAD, PROCEED AND PASS HANSDRIJDOM ROAD, PROCEED INTO TRADE CENTRE DROP OFF AND LOAD.

RETURN BACK THE SAME ROUTE, DROP OFF AND LOAD.

7.1.1.8. DENNEBOOM/MAMELODI EAST TAXI RANK (Origin), SILVERLAKE TEMORARY ALLOCATED TAXI RANK (Destination) - GPTSHMATA1920(1001MY1000MM00052112)FROM DENNEBOOM/MAMELODI EAST TAXI RANK LOAD, PROCEED AND JOIN MASAKHANE ROAD, PROCEED AND JOIN SIMON VER MOOTEN ROAD DROP OFF AND LOAD, PROCEED AND TURN LEFT INTO LYNWOOD ROAD DROP OFF AND LOAD, PROCEED AND PASS HANSDRIJDOM ROAD, PROCEED STRAIGHT INTO SILVERLAKE TEMPORARY ALLOCATED TAXI RANK DROP OFF AND LOAD.

RETURN

FROM SILVERLAKE TEMPORARY ALLOCATED TAXI RANK LOAD, PROCEED AND JOIN LYNWOOD ROAD, PROCEED STRAIGHT AND TURN RIGHT INTO SIMON VER MOOTEN ROAD DROP OFF AND LOAD, PROCEED AND JOIN ZASAM STREET DROP OFF AND LOAD, PROCEED AND TURN RIGHT INTO MASAKHANE ROAD, PROCEED INTO DENNEBOOM/MAMELODI EAST TAXI RANK.

7.1.1.9. DENNEBOOM/MAMELODI EAST TAXI RANK (Origin), WATERKLOOF VIA HYPERAMA (INFORMALTAXI RANK) (Destination) - GPTSHMATA1917(1001MY1205O400052097)FROM DENNEBOOM/MAMELODI EAST TAXI RANK LOAD, PROCEED INTO MASAKHANE ROAD, DROP OFF AND LOAD PROCEED AND JOIN WATLOO ROAD, DROP OFF AND LOAD, PROCEED AND JOIN WATER MEYER STREET, DROP OFF AND LOAD, TURN LEFT INTO GLENWOOD ROAD, DROP OFF AND LOAD PROCEED AND TURN RIGHT INTO INGERSOL ROAD DROP OFF AND LOAD, PROCEED AND JOIN LOIS AVENUE DROP OFF AND LOAD, PROCEED STRAIGHT AND TURN RIGHT INTO HYPERAMA SHOPPING CENTRE DROP OFF AND LOAD.

RETURN BACK THE SAME ROUTE TO DENNEBOOM/ MAMELODI EAST TAXI RANK DROP OFF AND LOAD.

7.1.1.1 DENNEBOOM/MAMELODI EAST TAXI RANK (Origin), WATERKLOOF VIA LYNWOOD ROAD (BROOKLYN SHOPPING CENTRE) (Destination) - GPTSHMATA1918(1001MY1205O400052098)FROM DENNEBOOM/MAMELODI EAST TAXI RANK LOAD, PROCEED INTO MASAKHANE ROAD, PROCEED AND JOIN WATLOO ROAD, PROCEED AND JOIN WATER MEYER ROAD DROP OFF AND LOAD, PROCEED AND JOIN LYNBURG STREET DROP OFF AND LOAD, PROCEED AND TURN LEFT INTO GLENWOOD ROAD DROP OFF AND LOAD, TURN RIGHT INTO LYNWOOD ROAD DROP OFF AND LOAD, PROCEED STRAIGHT AND TURN LEFT INTO DUNCAN ROAD DROP OFF AND LOAD, TURN LEFT INTO CROWN STREET DROP OFF AND LOAD, PROCEED AND TURN RIGHT INTO BROOKLYN SHOPPING CENTRE DROP OFF AND LOAD.

RETURN BACK THE SAME ROUTE, DROP OFF AND LOAD.

7.1.1.1 DENNEBOOM/MAMELODI EAST TAXI RANK (Origin), ERASMUS KLOOF TAXI RANK (Destination) -GPTSHMATA1919(1001MY10011Q00052099)FROM DENNEBOOM/MAMELODI EAST TAXI RANK LOAD, PROCEED INTO MASAKHANE ROAD, TURN LEFT INTO SIMON VER MOOTEN ROAD DROP OFF AND LOAD, PROCEED STRAIGHT AND TURN LEFT INTO LYNWOOD ROAD DROP OFF AND LOAD, TURN RIGHT INTO HANS STRYDOM ROAD DROP OFF AND LOAD, PROCEED AND TURN LEFT INTO DELFY STREET DROP OFF AND LOAD, PROCEED AND TURN RIGHT INTO RUBEN STEIN ROAD DROP OFF AND LOAD, PROCEED STRAIGHT INTO ERASMUS KLOOF TAXI RANK DROP OFF AND LOAD.

RETURN BACK THE SAME ROUTE, AND DROPPING OFF AND LOAD.

7.1.1.1 DENNEBOOM STATION MAIN TAXI RANK (Origin), SANDS\KUBONE TEMPORARY ALLOCATED TAXI RANK (Destination) - GPTSHMATA1914(1001MY138AP600052094)FROM DENNEBOOM STATION MAIN TAXI RANK .TURN LEFT INTO TSAMAYA ROAD ,TURN RIGHT INTO MAKHUBELA STREET,DROP OFF AND LOAD ,JOIN KUBONE STREET,PROCEED INTO H.M PITJE STREET,TURN LEFT INTO TSOMO STREET DROP OFF AND LOAD,PROCEED TO BALEBOGENG CENTRE,DROP OFF AND LOAD.

RETURN BACK USING THE SAME ROUTES.

7.1.1.1 DENNEBOOM STATION MAIN TAXI RANK (Origin), SANDS\MASEKO TEMPORARY ALLOCATED TAXI RANK (Destination) - GPTSHMATA1913(1001MY138EEQ00052086)FROM DENNEBOOM STATION MAIN TAXI RANK .TURN RIGHT INTO TSAMAYA ROAD PROCEED AND TURN LEFT INTO DR REBEIRO DRIVE, TURN RIGHT INTO SHABANGU STREET, AND PROCEED PASS MASEKO SHOPPING CENTRE, PROCEED AND JOIN TSOMO STREET, TURN LEFT INTO SIBANDA STREET, DROP OFF AND LOAD PROCEED TO WATERKLOOF STREET.THEN JOIN TSAMAYA ROAD, DROP OFF AND LOAD, THE PROCEED TO DENNEBOOM STATION MAIN TAXI RANK,

RETURN BACK USING THE SAME ROUTES.

7.1.1.1 DENNEBOOM STATION MAIN TAXI RANK (Origin), NEW ROAD\B3 TEMPORARY ALLOCATED TAXI RANK (Destination) - GPTSHMATA1915(1001MY13743Y00052095)FROM DENNEBOOM STATION MAIN TAXI RANK LOAD, TURN LEFT INTO TSAMAYA ROAD ,TURN RIGHT INTO MAKHUBELA STREET, DROP OFF AND LOAD,TURN LEFT INTO SHABANGU STREET, DROP OFF AND LOAD, TURN RIGHT INTO SIBANDA STREET, DROP OFF AND LOAD, PROCEED AND TURN RIGHT INTO MASEHLE STREET, DROP OFF AND LOAD, TURN RIGHT INTO KUBONE STREET, DROP OFF AND LOAD,

RETURN

FROM KUBONE STREET, PROCEED INTO MAKHUBELA STREET, DROP OFF AND LOAD, PROCEED AND TURN LEFT INTO TSAMAYA ROAD, DROP OFF AND LOAD, TURN RIGHT INTO DENNEBOOM STATION MAIN TAXI RANK.DROP OFF AND LOAD.

- 7.1.1.1 DENNEBOOM STATION MAIN TAXI RANK (Origin), MAHUBE\EXT10\EXT17 TEMPORARY ALLOCATED TAXI RANK (Destination) - GPTSHMATA1912(1001MY1000NP00052081)FROM DENNEBOOM STATION MAIN TAXI RANK .TURN RIGHT INTO TSAMAYA ROAD PROCEED AND TURN RIGHT INTO MALULEKE STREET, JOIN HANS STRYDOM,TURN LEFT IN TSAMAYA ROAD PROCEED AND TURN LEFT INTO DENNEBOOM STATION MAIN TAXI RANK.
- 7.1.1.1 DENNEBOOM STATION MAIN TAXI RANK (Origin), PHASE 5\RDP\LUSAKA\EXT1\EXT 5 TEMPORARY ALLOACTED TAXI RANK (Destination) - GPTSHMATA1911(1001MY1205RN00052079)FROM DENNEBOOM STATION MAIN TAXI RANK .TURN RIGHT INTO TSAMAYA ROAD PROCEED AND TURN RIGHT INTO SHILOBANE STREET DROP OFF AND LOAD,PROCEED TURN LEFT INTO HANS STRYDOM ROAD,PROCEED AND TURN RIGHT INTO HECTOR

PIETERSON DRIVE DROP OFF AND LOAD.

RETURN BACK USING THE SAME ROUTES.

- 7.1.1.1 DENNEBOOM STATION MAIN TAXI RANK (Origin), LION BRIDGE\MOTIMALENYORA\EXT 4 TEMPORARY ALLOCATED TAXI RANK (Destination) - GPTSHMATA1910(1001MY1001MY00052076)FROM DENNEBOOM STATION MAIN TAXI RANK .TURN RIGHT INTO TSAMAYA ROAD PROCEED AND TURN RIGHT INTO PHIRI STREET PROCEED TURN LEFT INTO HINTER LAND DRIVE PROCEED AND TURN LEFT INTO BROADWAY DRIVE ,PROCEED AND JOIN PHATUDI STREET,PROCEED TURN LEFT INTO TSAMAYA ROAD ,PROCEED NAD TURN LEFT INTO THE DENNEBOOM MAIN TAXI RANK.DROP OFF AND LOAD.
- 7.1.1.1 DENNEBOOM STATION MAIN TAXI RANK (Origin), SHELL GARAGE\PHOMOLONG\EXT 6 TEMPORARY ALLOCATED TAXI RANK (Destination) - GPTSHMATA1909(1001MY1000GX00052075)FROM DENNEBOOM STATION MAIN TAXI RANK, LOAD, TURN RIGHT INTO TSAMAYA ROAD PROCEED AND TURN RIGHT INTO HINTER LAND DRIVE PROCEED AND PASS HANS STRYDOM ROAD, DROP OFF AND LOAD,PROCEED AND CHANGE INTO MOHWELERENG STREET PROCEED UP TO HANS STRYDOM ROAD DROP OFF AND LOAD.

RETURN1:

FROM MAHWELERENG TURN LEFT INTO HANS STRYDOM ROAD, PROCEED TURN RIGHT INTO HINTER LAND DRIVE, PROCEED TURN LEFT INTO TSAMAYA ROAD PROCEED TURN LEFT INTO DENNEBOOM MAIN TAXI RANK, DROP OFF AND LOAD.

7.1.1.1 DENNEBOOM STATION MAIN TAXI RANK (Origin), BUFFERZONE/IKAGENG/PHOMOLONG/MAMELODI EXTENSION 6 TEMPORARY ALLOCATED TAXI RANK (Destination) -GPTSHMATA1908(1001MY1000GX00052074)FROM DENNEBOOM STATION MAIN TAXI RANK, LOAD, TURN RIGHT INTO TSAMAYA ROAD PROCEED INTO SERAPENG STREET, PASS MAMELODI DAY HOSPITAL PROCEED ,TURN LEFT INTO MOTIMALENYORA STREET, DROP OFF AND LOAD,PROCEED AND TURN RIGHT INTO POLOMETSI STREET, DROP OFF AND LOAD,TURN RIGHT INTO MOLOKOLOKO STREET DROP OFF AND LOAD,PROCEED TURN RIGHT INTO HINTER LAND DRIVE,PROCEED AND PASS HANS STRYDOM ROAD, DROP OFF AND LOAD,PROCEED AND CHANGE INTO MOHWELERENG STREET PROCEED UP TO HANS STRYDOM ROAD DROP OFF AND LOAD.

RETURN BACK USING THE SAME ROUTES LOAD.

7.1.1.2 NELLMAPIUS MAIN TAXI RANK (Origin), BOSMAN STATION TAXI RANK (Destination) -GPTSHMATA1906(1000PN10012J00052071)FROM NELLMAPIUS TAXI RANK, LOAD, PROCEED TO ALWYN STREET, TURN LEFT INTO LESEDI STREET, PROCEED TO OLD PRETORIA ROAD, TURN LEFT INTO SIMON VERMOTEN, PROCEED AND TURN RIGHT INTO N4, PROCEED TO PRETORIUS STREET, TURN LEFT INTO PAUL KRUGER STREET,TURN RIGHT INTO SCHIDING STREET,PROCEED TO BOSMAN STATION, OFFLOAD,

RETURN BY TURNING RIGHT INTO JACOB MAREE STREET, TURN RIGHT INTO SCHOEMAN STREET, BACK INTO N4 EAST, PROCEED TURN LEFT INTO SIMON VERMOTEN, PROCEED AND TURN RIGHT INTO OLD PRETORIA ROAD, PROCEED AND ENTER NELLMAPIUS TAXI RANK, OFFLOAD AND LOAD ALL THE WAY.

7.1.1.2 NELLMAPIUS MAIN TAXI RANK (Origin), PRETORIA BLOED STREET MAIN TAXI RANK (Destination) -GPTSHMATA1907A1(1000PN10010L00052073)FROM NELLMIPIUS TAXI RANK, LOAD, PROCEED ALWYN STREET, TURN RIGHT INTO OLD PRETORIA ROAD, PROCEED TRURN RIGHT INTO SILVERTON OAKLAND ROAD, PROCEED TO STORMVOEL ROAD, PROCEED TO MICHAEL BRINK ROAD, PROCEED AND TURN LEFT INTO H.F. VERWOED DRIVE, PROCEED AND TURN RIGHT INTO DOCTOR SAVAGE ROAD, PROCEDD TO BLOED STREET RANK OFFLOAD AND LOAD ALL THE WAY.

RETURN ROUTE:

FROM BLOED STREET TAXI RANK, TURN RIGHT INTO BOOM STREET, PROCEED TO DR SALVAGE ROAD, TURN LEFT INOT VOORTREKKER ROAD, PROCEED TURN RIGHT INTO FREDERIKA STREET, PROCEED AND TURN RIGHT INTO FRATES DRIVE, TURN LEFT INTO MICHAEL BRINK STREET, PROCEED TO STORMVOEL ROAD, PROCEED AND TURN RIGHT INTO SILVERTON AUCKLAND ROAD, PROCEED AND TURN RIGHT INTO PRETORIA ROAD, PROCEED AND TURN LEFT INTO ALWYN ROAD, PROCEED AND ENTER NELLMAPIUS TAXI RANK, OFFLOAD AND LOAD ALL THE WAY.

7.1.1.2 NELLMAPIUS MAIN TAXI RANK (Origin), PRETORIA BLOED STREET MAIN TAXI RANK (Destination) -GPTSHMATA1907(1000PN10010L00052072)FROM NELLMIPIUS TAXI RANK, LOAD, PROCEED INTO ALWYN STREET, TURN RIGHT INTO OLD PRETORIA ROAD, PROCEED AND TURN LEFT INTO WATERMEYER ROAD, PROCEED AND TURN RIGHT INTO N4 WEST, PROCEED TO PRETORIA STREET, PROCEED AND TURN RIGHT INTO BEATRICE STREET, PROCEEDAND TURN LEFT INTO DR SALVAGE ROAD, PROCEED TO BLOED STREET,

OFFLOAD AND LOAD ALL THE WAY.

RETURN ROUTE:

FROM BLOED STREET, LOAD, TURN RIGHT INTO BOOM STREET, PROCEED AND TURN RIGHT INTO PRINSLOO STREET, PROCEED AND TURN RIGHT INOT PRINSLOO STREET, PROCEED AND TURN LEFT INTO WATERMEYER ROAD, PROCEED AND TURN RIGHT INTO PRETORIA ROAD, PROCEED AND TURN LEFT INTO ALWYN STREET, PROCEED AND ENTER NELLMAPIUS TAXI RANK, OFFLOAD AND LOAD ALL THE WAY.

7.1.1.2 NELLMAPIUS TAXI RANK (Origin), MARABASTAD\JERUSELEM TAXI RANK (Destination) -GPTSHMATA1904(1000PO1001IF00052069)FROM NELLMAPIUS TOWNSHIP MAIN TAXI RANK, LOAD, PROCEED TO ALWYN STREET, TURN RIGHT INTO OLD PRETORIA STREET,TURN RIGHT INTO HANS STRYDOM, TURN RIGHT INTO N4 WEST, PROCEED TO PRETORIUS STREET, PROCEED AND TURN RIGHT INTO BOSMAN STREET,PROCEED TURN LEFT INTO BLOEDSTREET, PROCEED TURN RIGHT INTO JERUSALEM STREET, PROCEED AND ENTER JERUSALEM TAXI RANK, OFFLOAD AND LOAD.

RETURN ROUTE:

FROM JERUSALEM TAXI RANK, LOAD, PROCEED TO BOOM STREET, PROCEED AND TURN RIGHTY INTO ANDRIES STREET, PROCEED AND TUR NLEFT INTO SCHOEMAN STREET, PROCEED TO N2 EAST, PROCEED, TURN HANS STRYDOM STREET, PROCEED AND TURN LEFT INTO OLD PRETORIA ROAD, PROCEED AND TURN ALWYN STREET, PROCEED AND ENTER NELLMAPIUS TOWN, OFFLAOD AND LOAD ALL THE WAY.

7.1.1.2 NELLMAPIUS MAIN TAXI RANK (Origin), PRINSLOO TEMPORARY ALLOCATED TAXI RANK (Destination) -GPTSHMATA1905(1000PN1000LT00052070)FROM NELLMAPIUS MAIN TAXI RANK, LOAD, PROCEED TO ALWYN STREET, TURN RIGHT INTO OLD PRETORIA ROAD, PROCEED TO CHURCH STREET, PROCEED AND TUR NLEFT IJNTO PRINSLOO STREET, TURN RIGHT INTO PRETORIA STREET, PROCEED AND TURN RIGHT INTO VANDERWALT STREET, PROCEED TO BLOED TAXI RANK, OFFLOAD, PROCEED AND TURN RIGHT INTO BOOM STREET, PROCEED INTO PRINSLOO STREET, AND ENTER PRINSLOO STREET TEMPORARY RANK, OFFLOAD AND LOAD ALL THE WAY.

RETURN ROUTE:

FROM PRINSLOO STREET TEMPORARY TAXI RANK, LOAD, PROCEED AND TURN LEFT INTO CHURCH STREET, PROCEED TO OLD PRETORIA ROAD, PROCEED AND TURN LEFT INTO ALWYN STREET, AND ENTER NELLMAPIUS TAXI RANK, OFFLOAD AND LOAD ALL THE WAY.

7.1.1.2 DENNEBOOM/MAMELODI EAST TAXI RANK (Origin), MARABASTAD VIA GEZINA/SOUTPAN/CHAMBELIN (Destination) - GPTSHMATA1903A3(1001MY1001IF00052051)FROM MAMELODI EAST TAXI RANK, LOAD, TURN LEFT INTO TSAMAYA ROAD, TURN RIGHT INTO CROSS ROAD, PROCEED INTO LEDWABA STREET, PROCEED INTO SIBANDA STREET, TURN RIGHT INTO TSAMAYA ROAD, PASS DENNEBOOM TAXI RANK, PROCEED TO STORMVEOL ROAD, PROCEED TO MICHAEL BRINK STREET, TURN LEFT INTO D.F. MALAN, TURN RIGHT INTO H.F VERWOED DRIVE, PROCEED AND TURN RIGHT INTO DR SALVAGE ROAD, PROCEED TURN LEFT INTO BLOED STREET, PROCEED TURN RIGHT INTO JERUSALEM STREET, PROCEED AND ENTER JERUSALEM TAXI RANK, OFFLOAD AND LOAD ALL THE WAY.

RETURN ROUTE:

FROM JERUSALEM TAXI RANK, LOAD, PROCEED TO BOOM STREET, PROCEED AND TURN LEFT INTO DR SALVAGE STREET, PROCEED AND TURN LEFT INTO VOORTREKKER ROAD, PROCEED TURN RIGHT INTO FREDERIKA STREET, PROCEED AND TURN RIGHT INTO FRATES STREET, PROCEED AND TURN LEFT INTO MICHAEL BRINK, PROCEED TO STORMVOEL ROAD, PROCEED AND TURN RIGHT INTO MASAKHANE ROAD, PROCEED INTO TSAMAYA ROAD, TURN LEFT INTO SIBANDA STREET, TURN RIGHT INTO LEDWABA STREET, PROCEED INTO CROSS ROAD, PROCEED AND TURN LEFT INTO TSAMAYA ROAD, PROCEED AND ENTER MAMELODI EAST TAXI RANK, OFFLOAD AND ALL THE WAY.

7.1.1.2 DENNEBOOM/MAMELODI EAST TAXI RANK (Origin), MARABASTAD VIA GEZINA/SOUTPAN/CHAMBELIN (Destination) - GPTSHMATA1903A4(1001MY1001IF00052052)FROM MAMELODI EAST TAXI RANK, LOAD, TURN LEFT INTO TSAMAYA ROAD, TURN RIGHT INTO CROSS ROAD, PROCEED INTO LEDWABA STREET, PROCEED INTO SIBANDA STREET, TURN RIGHT INTO TSAMAYA ROAD, PASS DENNEBOOM TAXI RANK, PROCEED TO STORMVEOL ROAD, TURN LEFT INTO SOUTPAN ROAD, PROCEED TO DR SALVAGE ROAD, PROCEED STRAIGHT INTO BLOED STREET, OFFLOAD AND LOAD, PROCEED AND TURN RIGHT INTO JERUSALEM STREET, PROCEED AND ENTER MARABASTAD MAIN TAXI RANK, OFFLOAD AND LOAD.

RETURN USING SAME ROUTE

7.1.1.2 DENNEBOOM/MAMELODI EAST TAXI RANK (Origin), MARABASTAD VIA GEZINA/SOUTPAN/CHAMBELIN (Destination) - GPTSHMATA1903A1(1001MY1001IF00052044)FROM DENNEBOOM TAXI RANK, LOAD, TURN LEFT

INTO TSAMAYA ROAD, PROCEED TO STORMVOEL, PROCEED AND TURN LEFT INTO SOUTPAN ROAD, PROCEED TO BLOED STREET, OFFLOAD ONLY, TURN RIGHT INTO JERUSALEM STREET, PROCEED AND ENTER JERUSALEM TAXI RANK, OFFLOAD AND LOAD ALL THE WAY.

RETURN ROUTE:

FROM JERUSALEM TAXI RANK, LOAD, TURN RIGHT INTO BOOM STREET, PROCEED TO DR SALVAGE, PROCEED TO SOUTPAN ROAD, PROCEED AND TURN LEFT INTO SOUTPAN, PROCEED INTO MICHAEL BRINK, PROCEED TO STORMVOEL, PROCEED TO MASAKHANE ROAD, PROCEED AND TURN RIGHT INTO ZASM STREET, TURN RIGHT INTO MASAKHANE STREET, PROCEED AND ENTER DENNEBOOM TAXI RANK, OFFLOAD AND LOAD ALL THE WAY.

7.1.1.2 DENNEBOOM/MAMELODI EAST TAXI RANK (Origin), MARABASTAD VIA GEZINA/SOUTPAN/CHAMBELIN (Destination) - GPTSHMATA1903A2(1001MY1001IF00052045)FROM DENNEBOOM TAXI RANK, TURN RIGHT INTO TSAMAYA ROAD, PROCEED TO STORMVOEL ROAD,PROCEED TO MICHAEL BRINK, TURN LEFT INTO CHAMBERLIAN ROAD, PROCEED TURN RIGHT INTO SOUTPAN ROAD,PROCEED TO BLOED STREET, OFFLOAD ONLY, TURN RIGHT INTO JERUSALEM STREET, PROCEED AND ENTER JERUSALEM TAXI RANK, OFFLOAD AND LOAD ALL THE WAY.

RETURN ROUTE:

FROM JERUSALEM TAXI RANK, LOAD, TURN RIGHT INTO BOOM STREET, PROCEED TO DR SALVAGE, PROCEED TO SOUTPAN ROAD, PROCEED AND TURN LEFT INTO SOUTPAN, PROCEED TO STORMVOEL, PROCEED TO MASAKHANE ROAD, PROCEED AND TURN RIGHT INTO ZASM STREET, TURN RIGHT INTO MASAKHANE STREET, PROCEED AND ENTER DENNEBOOM TAXI RANK, OFFLOAD AND LOAD ALL THE WAY

7.1.1.2 DENNEBOOM STATION MAIN TAXI RANK (Origin), BOSMAN STATION TAXI RANK (Destination) -GPTSHMATA1902(1001MY1001K100052041)FROM DENNEBOOM STATION MAIN TAXI RANK, LOAD, PROCEED STRAIGHT INTO MASAKHANE ROAD, PROCEED STRAIGHT INTO WATLOO ROAD, PROCEED STRAIGHT INTO WATERMEYER ROAD, PROCEED AND TURN RIGHT INTO N4 WEST, PROCEED STRAIGHT INTO PRETORIUS STREET, PROCEED AND TURN LEFT INTO GORDON ROAD, LOAD AND OFFLOAD, PROCEED AND TURN RIGHT INTO DUNCAN STREET, OFFLOAD ONLY, PROCEED AND TURN RIGHT INTO LYNWOOD ROAD, LOAD AND OFFLOAD, PROCEED AND TURN RIGHT INTO PARK STREET, OFFLOAD, PROCEED AND PASS LOFTUS STADIUM, PROCEED AND TURN LEFT INTO ANDRIES STREET OFFLOAD PROCEED AND TURN RIGHT INTO BOSMAN STATION MAIN TAXI RANK, LOAD AND OFFLOAD.

RETURN USING SAME ROUTE:

7.1.1.3 DENNEBOOM/MAMELODI EAST TAXI RANK (Origin), MARABASTAD VIA GEZINA/SOUTPAN/CHAMBELIN (Destination) - GPTSHMATA1903(1001MY1001IF00052042)(A) FROM DENNEBOOM TAXI RANK, LOAD, TURN LEFT INTO TSAMAYA ROAD, PROCEED TO STORMVEOL ROAD, PROCEED TO MICHAEL BRINK STREET, TURN LEFT INTO D.F. MALAN, TURN RIGHT INTO H.F VERWOED DRIVE, PROCEED AND TURN RIGHT INTO DR SALVAGE ROAD, PROCEED TURN LEFT INTO BLOED STREET, PROCEED TURN RIGHT INTO JERUSALEM STREET, PROCEED AND ENTER JERUSALEM TAXI RANK, OFFLOAD AND LOAD ALL THE WAY.

RETURN ROUTE:

FROM JERUSALEM TAXI RANK, LOAD, PROCEED TO BOOM STREET, PROCEED AND TURN LEFT INTO DR SALVAGE STREET, PROCEED AND TURN LEFT INTO VOORTREKKER ROAD, PROCEED TURN RIGHT INTO FREDERIKA STREET, PROCEED AND STURN RIGHT INTO FRATES STREET, PROCED AND TURN LEFT INTO MICHAEL BRIK, PROCEED TO STORMVOEL ROAD, PROCEED AND TURN RIGHT INTO MASAKHANE ROAD, PROCEED AND TURN RIGHT INTO ZASM STREET, TURN RIGHT INTO MASAKHANE STREET, PROCEED AND ENTER DENNEBOOM TAXI RANK, OFFLOAD AND LOAD ALL THE WAY.

7.1.1.3 DENNEBOOM\MAMELODI MAIN TAXI RANK (Origin), PRETORIA CBD (Destination) -GPTSHMATA1901A1(1001MY1001OL00052038)ALTERNATIVE 1. FROM DENNEBOOM STATION MAIN TAXI RANK, PROCEED AND JOIN PRETORIUS STREET, COLBAYN, PROCEED AND TURN LEFT INTO HEMILTON ROAD, TURN RIGHT IN EASLYN STREET, PROCEED TO SUNNYSIDE, JOIN SKINNER STREET, TURN RIGHT VAN DER WALT STRET, PROCEED INTO BLOED STREET, PROCEED TO BLOED STREET MAIN TAXI RANK, OFFLOAD ONLY,

RETURN ROUTE:

FROM BLOED STREET MAIN TAXI RANK, TURN RIGHT INTO BOOM STREET, TURN RIGHT INTO PRINSLOO STREET, LOAD, PROCEED AND TURN LEFT INTO SCHOEMAN STREET, PROCEED STRAIGHT INTO N4 EAST, TURN LEFT INTO WATERMEYER STREET, PROCEED STRAIGHT INTO WATLOO ROAD, PROCEED AND TURN LEFT INTO ZASM STREET, PROCEED AND TURN RIGHT INTO MASAKHANE STREET, PROCEED AND ENTER DENNEBOOM STATION MAIN TAXI RANK. OFFLOAD AND LOAD.

7.1.1.3 DENNEBOOM STATION MAIN TAXI RANK (Origin), PRETORIA BLOED STREET MAIN TAXI RANK (Destination) -

GPTSHMATA1901(1001MY10010L00052037)FROM DENNEBOOM/MAMELODI EAST TAXI RANK, LOAD, TURN LEFT INTO TSAMAYA ROAD,PROCEED TO WATLOO ROAD, TURN RIGHT INTO OLD PRETORIA ROAD, PROCEED INTO CHURCH STREET, PROCEED AND TURN LEFT INTO PRINSLOO STREET,TURN RIGHT INTO PRETORIUS STREET, TURN RIGHT INTO VANDER WALT STREET, PROCEED AND TURN RIGHT INTO BLOED STREET TAXI RANK, OFFLOAD AND LOAD. OFFLOAD AND LOAD ALL THE WAY.

RETURN ROUTE:

FROM BLOED STREET MAIN TAXI RANK, LOAD, TURN RIGHT INTO PRINSLOO STREET, PROCEED AND TURN LEFT INTO VERMELEUN STREET, PROCEED INTO CHURCH STREET, PROCEED TO OLD PRETORIA ROAD, PROCEED AND TURN LEFT INTO WATLOO ROAD, TURN INTO ZASM STREET, TURN INTO MASAKHANE ROAD, PROCEED AND ENTER DENNEBOOM/ MAMELODI EAST TAXI RANK, OFFLOAD AND LOAD ALL THE WAY.

- 7.1.1.3 DENNEBOOM STATION MAIN TAXI RANK (Origin), Ga-Kgapane (Duiwelskloof) (Destination) -GPTSH(MATA)1939(1001MY1208Q810278267)DENNEBOOM /MAMELODI EAST TAXI RANK. GA-KGAPANE MAIN TAXI RANK FROM DENNEBOOM/MAMELODI EAST TAXI RANK, LOAD, TURN LEFT INTO TSAMAYA ROAD, PROCEED STRAIGHT AND JOIN STORMVOEL ROAD, TURN RIGHT INTO N1 NORTH, OFFRAMP INTO TZANEEN ROAD, PROCEED AND PASS PIETERSBURG, TURN RIGHT INTO SOLOMON DALE ROAD, PROCEED AND PASS MOEKETSI RAILWAY STATION, JOIN DUIWELKLOOF ROAD, TURN LEFT INTO MODJADJI DRIVE , TURN LEFT INTO GA-KGAPANE MAIN TAXI RANK. OFF-LOAD AND LOAD. RETURN BACK SAME ROUTE TO DENNEBOOM /MAMELODI EAST TAXI RANK.
- 7.1.1.3 MAMELODI EAST TEMPORARY ALLOCATED TAXI RANK (Origin), ROSSLYN MAIN TAXI RANK (Destination) -GPTSH(MATA)1931A1(10024D1001Q600170903)From Mamelodi East informal Taxi Rank join Baviaan Road proceed and turn left into Zambezi/ cullinan Road proceed, drop and load at Baviaanspoort, kameeldrift, Zambezi Shopping mall, kolonade, Sinoville proceed and turn right into Lavender road, turn left into Onderstepoort, proceed and pass Akasia proceed and join Brits Road proceed and join Rosslyn road proceed and turn left into Rosslyn Shopping Centre proceed and turn left into Rosslyn Taxi Rank drop and load all the way.

7.1.1.3 Silverton (Old Pretoria Rd) (Origin), Silverton (Old Pretoria Rd) (Destination) -GPTSH(MATA)1937(1000PH1000PH00170570)FROM SILVERTON RAILWAY STATION TO AROUND SILVERTON

ARFA

From Silverton station on Moreleta street towards west proceed straight turn left into Cresswell street proceed turn right into Pretoria Road proceed straight turn left into Cussonia street proceed straight turn left into Onida street proceed join Fakkel street proceed straight turn left into Moreleta street to Silverton station load and off load. Drop off and load all the way.

B. From Silverton station on Moreleta street toward west into Dykor street proceed straight turn left into Pretoria street proceed and turn right into Fakkel street proceed and turn left into President street proceed straight turn left into Van wyk street proceed straight turn left into Jansmyn street proceed and turn right into Fountain street proceed turn left into Moreleta street. Proceed up to Silverton station informal taxi rank, drop off and load all the way.

7.1.1.3 DENNEBOOM/MAMELODI EAST TAXI RANK (Origin), SOSHANGUVE (SOSHANGUVE) (Destination) -GPTSH(MATA)1936A(1001QA1000MW00170899)From Denneboom Taxi Rank in Mamelodi via Stormvoel Road into N1 High way join to Bakwena Platinum Road- join Mabopane High Way (R80) – join Commissioner Street- proceed and turn right into Buitekant Street – proceed and turn left into Rietgat Taxi Rank and back to Mamelodi using the same route off loading only.

From Rietgat Taxi rank in Soshanguve- turn right into Buitekant Street- proceed into Commissioner Street – join Mabopane High Way (R80) join Bakwena Platinum Road join N1 High Way into Stormvoel Road turn right into Denneboom Taxi rank off loading only and return back to Soshanguve using the same route. ALTERNATIVE ROUTE

From Denneboom Taxi Rank in Mamelodi turn left into Stormvoel road, proceed with Stormvoel road, turn right into N1 Pietersburg High Way proceed and turn left into Walmanstal R163 road proceed and turn right into Hammanskraal R101 road, turn right into Rooival R101 road proceed and turn right into Soutpans M35 road, proceed and turn left into Soshanguve road and turn right into Commissioner road proceed and turn right into Buitekant Street proceed and turn left into Rietgat Taxi Rank in Soshanguve and return using the same route(back to denneboom taxi rank) in Mamelodi.

7.1.1.3 DENNEBOOM STATION MAIN TAXI RANK (Origin), NELLMAPIUS\EXT1,2,3,4 (Destination) -GPTSHMATA1916(1001MY1001PO00052312)FROM DENNEBOOM STATION MAIN TAXI RANK .TURN LEFT INTO MASAKHANE ROAD,JOIN SIMON VERMOOTEN ROAD,DROP OFF AND LOAD,TURN LEFT INTO PRETORIA ROAD,TURN LEFT INTO LOV DRIVE AVENUE INTO NELLMAPIUS. DROP OFF AND LOAD.

RETURN BACK THE SAME ROUTES.

7.1.1.3 DENNEBOOM/MAMELODI EAST TAXI RANK (Origin), TEMBISA OAKMOOR TAXI RANK (Destination) -GPTSHMATA1932(1001MY1001MK10052126)FROM DENNEBOOM/MAMELODI EAST TAXI RANK LOAD, PROCEED AND JOIN MASAKHANE ROAD, PROCEED AND JOIN WATLOO ROAD, PROCEED AND JOIN WATER MEYER ROAD, TURN RIGHT INTO N4 WEST, PROCEED AND TURN LEFT INTO N1 SOUTH, PROCEED TURN LEFT INTO JAN SMUTS OFF RAMP (R21) PROCEED AND TURN LEFT INTO OLIFANTSFONTEIN OFF RAMP, TURN RIGHT OLD KEMPTON PARK ROAD DROP OFF, PROCEED STRAIGHT AND TURN LEFT INTO OLD KEMPTON PARK

DROP OFF ROAD, TURN RIGHT INTO TEMBISA SOUTH ROAD DROP OFF, PROCEED AND TURN LEFT INTO BRIAN MAZIBUKO STREET DROP OFF, PROCEED STRAIGHT INTO TEMBISA OAKMOOR TAXI RANK DROP OFF AND LOAD.

RETURN BACK THE SAME ROUTE.

7.1.1.3 DENNEBOOM STATION MAIN TAXI RANK (Origin), EKANGALA TEMPORARY ALLOCATED TAXI RANK (Destination) - GPTSHMATA1929(1001MY1201D410052123)FROM DENNEBOOM STATION LOAD, TURN RIGHT INTO TSAMAYA ROAD, PROCEED AND TURN LEFT INTO BAVIAAN ROAD,PROCEED AND RIGHT INTO CULLINAN ROAD, PROCEED AND PASS CULLINAN SHOPPING CENTRE, PROCEED AND TURN LEFT INTO BRONKORSPRUIT ROAD, PROCEED AND TURN RIGHT INTO EKANGALA TAXI RANK, OFFLOAD AND LOAD.

RETURN SAME ROUTE

7.1.1.4 DENNEBOOM/MAMELODI EAST TAXI RANK (Origin), WONDERBOOM STATION/WONDERPARK/ROSSLYN (Destination) - GPTSHMATA1931A1(1001MY1000N900052125)FROM DENNEBOOM/MAMELODI EAST TAXI RANK LOAD, INTO TSAMAYA ROAD PROCEED AND JOIN STORMVOEL PROCEED TURN RIGHT INTO N1 TO PIETERSBURG PROCEED TURN LEFT INTO ZAMBESI DRIVE PROCEED PASS KOLONADE, SINOVILLE PROCEED AND TURN RIGHT INTO LAVENDER ROAD, TURN LEFT INTO ONDERSTEPOORT, PROCEED AND PASS AKASIA, PROCEED AND JOIN BRITS ROAD PROCEED AND JOIN ROSSELYN ROAD, PROCEED STRAIGHT INTO ROSSLYN TAXI RANK DROP OFF AND LOAD.

RETURN BACK THE SAME ROUTE. DROP OFF AND LOAD.

7.1.1.4 DENNEBOOM/MAMELODI EAST TAXI RANK (Origin), TEMBISA OAKMOOR TAXI RANK (Destination) -GPTSHMATA1932A1(1001MY1001MK10052127)FROM DENNEBOOM/MAMELODI EAST TAXI RANK LOAD, PROCEED AND JOIN MASAKHANE ROAD, PROCEED AND JOIN WATLOO ROAD, PROCEED AND JOIN WATER MEYER ROAD, TURN RIGHT INTO N4 WEST, PROCEED AND TURN LEFT INTO N1 SOUTH, PROCEED TURN LEFT INTO BOTHA AVENUE, DROP OFF AT IRENE STATION, PROCEED AND JOIN IRENE ROAD, PROCEED STRAIGHT UNTIL AT OLIFANTS FONTEIN ROAD DROP OFF, PROCEED AND PASS TEMBISA HOSPITAL DROP OFF, PROCEED AND JOIN BRIAN MAZIBUKO STREET, PROCEED STRAIGHT INTO TEMBISA OAKMOOR TAXI RANK DROP OFF AND LOAD.

RETURN BACK THE SAME ROUTE.

7.1.1.4 DENNEBOOM/MAMELODI EAST TAXI RANK (Origin), WONDERBOOM STATION/WONDERPARK/ROSSLYN (Destination) - GPTSHMATA1931(1001MY1000N800052124)FROM DENNEBOOM/MAMELODI EAST TAXI RANK LOAD, INTO TSAMAYA ROAD PROCEED AND JOIN STORMVOEL PROCEED TURN RIGHT INTO N1 TO PIETERSBURG PROCEED TURN LEFT INTO ZAMBESI DRIVE PROCEED PASS KOLONADE, SINOVILLE PROCEED AND TURN RIGHT INTO LAVENDER ROAD, TURN LEFT INTO ONDERSTEPOORT ROAD TURN LEFT INTO M1 TO PRETORIA PROCEED UPTO WONDERBOOM STATION DROP OFF AND LOAD, TURN RIGHT INTO RACHEL DE BEER STREET PROCEED PASS THERESA PARK DROP OFF, PROCEED ON RACHEL DE BEER, PROCEED AND JOIN BRITS ROAD, CROSS OVER (R80) MABOPANE HIGHWAY TURN RIGHT INTO HEINRICH AVENUE TURN RIGHT INTO WONDERPARK SHOPPING CENTRE DROP OFF AND LOAD, FROM WONDERPARK SHOPPING CENTRE TURN LEFT INTO HEINRICH AVENUE TURN LEFT INTO BRITS ROAD PROCEED AND TURN LEFT INTO R80 MABOPANE HIGHWAY PROCEED UNTIL AT ROSSLYN OFF RAMP TURN LEFT INTO BRITS ROAD PROCEED AND JOIN ROSSLYN ROAD INTO ROSSLYN SHOPPING CENTRE DROP OFF AND LOAD,

RETURN BACK SAME ROUTE TO WONDERBOOM STATION, TURN RIGHT INTO ONDERSTEPOORT ROAD PROCEED AND TURN RIGHT INTO LAVENDER ROAD PROCEED AND TURN LEFT INTO ZAMBESI ROAD PROCEED, PASS SINOVILLE, PASS KOLONADE PROCEED AND TURN RIGHT INTO N1 SOUTH PROCEED AND TURN LEFT INTO STORNVOEL / MAMELODI OFF RAMP PROCEED AND TURN LEFT STORMVOEL ROAD TURN RIGHT INTO MASAKHANE ROAD TURN RIGHT INTO ZASM STREET, TURN RIGHT INTO DENNEBOOM STATION DROP OFF.

7.1.1.4 DENNEBOOM/MAMELODI EAST TAXI RANK (Origin), MIDRAND/ALEXANDRA/SANDTON CITY (Destination) -GPTSHMATA1927(1001MY1001KO10052121)FROM DENNEBOOM/MAMELODI EAST MAIN TAXI RANK, LOAD, PROCEED INTO MASAKHANE ROAD, PROCEED INTO WATLOO ROAD, PROCEED STRAIGHT INTO WATERMEYER ROAD, PROCEED AND TURN RIGHT INTO N4 WEST, PROCEED AND TURN LEFT N1 SOUTH, PROCEED AND PASS CENTURION, PROCEED TURN LEFT INTO OLD JOHANNESBURG ROAD, PROCEED AND TURN RIGHT INTO BRAKFONTEIN ROAD, PROCEED AND TURN LEFT INTO OLD JOHANNESBURG ROAD, PROCEED AND TURN RIGHT INTO R562 WEST, TURN LEFT INTO NOORDWYK LEYER ROAD, PLROCEED AND TURN LEFT INTO VODACOM BOULEVARD, OFFLOAD ONLY, TURN BACK INTO BOULEVARD ROAD, PROCEED AND TURN LEFT INTO NOORDWYK LEYER ROAD, PROCEED AND TURN LEFT INTO NEW ROAD AVENUE,

PROCEED AND TURN RIGHT INTO OLD PRETORIA MAIN ROAD, PROCEED AND TURN LEFT INTO SUID STREET, PROCEED INTO MIDRAND TAXI RANK, OFFLOAD ONLY, TURN RIGHT INTO SUID STREET, TURN LEFT INTO OLD PRETORIA MAIN ROAD, PROCEED AND TURN RIGHT INTO ALLENDALE ROAD, TURN LEFT MI SOUTH, PROCEED AND OFFRAMP LEFT INTO WOODMEAD ROAD, PROCEED AND TURN LEFT INTO WOODMEAD DRIVE, PROCEED AND TURN RIGHT INTO PRETORIA MAIN ROAD, PROCEED AND TURN LEFT INTO WATT AVENUE, PROCEED AND TURN LEFT INTO THIRD AVENUE, PROCEED INTO ALEXANDER MAIN TAXI RANK, OFFLOAD ONLY, PROCEED AND TURN RIGHT INTO THIRD AVENUE, PROCEED AND TURN LEFT INTO OLD PRETORIA MAIN ROAD, PROCEED AND TURN RIGHT INTO THIRD AVENUE, PROCEED AND TURN LEFT INTO OLD PRETORIA MAIN ROAD, PROCEED AND TURN RIGHT INTO M85 (ARTRIGHT DRIVE), PROCEED AND TURN LEFT INTO KATHERINE AVENUE, TURN RIGHT SANDTON CITY MAIN TAXI RANK, OFFLOAD AND LOAD.

RETURN BACK USING SAME ROUTE.

7.1.1.4 DENNEBOOM/MAMELODI EAST TAXI RANK (Origin), HAMMANSKRAAL/KOPANONG MAIN TAXI RANK (Destination) - GPTSHMATA1928(1001MY1001N100052122)FROM DENNEBOOM STATION MAIN TAXI RANK, LOAD, TURN LEFT INTO TSAMAYA ROAD, PROCEED STRAIGHT INTO STORMVOEL STREET, PROCEED AND TURN RIGHT INTO N1 NORTH, PROCEED TURN LEFT AT WALLMANSTHAL OFF RAMP, TURN RIGHT INTO R101 NORTH, PROCEED AND CROSS DOUGLAS ROAD, PROCEED AND TURN LEFT INTO HAMMANSKRAAL/KOPANONG MAIN TAXI RANK.

FROM HAMMANSKRAAL KOPANONG MAIN TAXI RANK, LOAD, TURN RIGHT INTO HERMAN STREET, TURN RIGHT INTO R101, TURN LEFT TOWARDS WALLMANSTHAL ROAD, PROCEED AND TURN RIGHT INTO N1 SOUTH, PROCEED AND TURN LEFT INTO STORMVOEL/MAMELODI OFF RAMP, PROCEED AND TURN LEFT STORMVOEL ROAD, PROCEED AND TURN RIGHT INTO MASAKHANE ROAD, TURN RIGHT INTO ZASM STREET, PROCEE INTO DENNEBOOM MAIN TAXI RANK. OFFLOAD AND LOAD

7.1.1.4 DENNEBOOM\MAMELODI MAIN TAXI RANK (Origin), DE LA REY (Lyttleton Manor) (Destination) -GPTSH(MATA)1938(1001P91372YD00170574)ALTERNATIVE

From Denneboom – Simon Ver Mooten turn left proceed – drop and load on corner Hans Strydom (M10) and R104 (Bronkhorstpruit) proceed straight drop and load into Mooiplaas A.H. proceed into Pienaarspoort A.H. area drop and load proceed and turn right on R515 (R25) Kempton park.

Proceed into Bapsfontein A.H. Road. Proceed drop & load in Donkerhoek A.H. area proceed drop/load in Boschkop A.H. area proceed drop/load in Kanana informal settlement area.

Proceed and turn left into R25 drop/load on Rietfontein A.H. area proceed drop/load in Dorstfontein A.H. area proceed drop/load in Vaalbank A.H. area. Proceed and turn left into Dela Ray street proceed turn right into Lamhan street informal taxi rank.

Return the same route drop off and load all the way.

RETURN ROUTE

From Onbekend informal taxi rank proceed straight on R25 Bronkhorstpruit Road proceed and pass corner M6 and R25 informal taxi rank proceed on R25 north and turn left into R515 (R25) proceed and turn left into R104 proceed and turn right into Hans Strydom proceed into Mamelodi East taxi rank drop off and load all the way.

7.1.1.4 DENNEBOOM\MAMELODI MAIN TAXI RANK (Origin), CENTURION TAXI RANK (Destination) -

GPTSH(MATA)1935(1001P91001KT00170561)ALTERNATIVE: From N1 turn left into Rigel Avenue, turn right into Rigel Avenue proceed straight and turn left into Nepture street proceed and turn left into Orion street and turn right into Muskejaad street proceed turn right into Cliff street proceed into Skilpal street proceed and turn left into Elephant street proceed and turn left into Cliff street.

Proceed and off rand into Delmas Road turn right into Hans strydom proceed and join M10 Sunderland Ridge turn left into Kruger Avenue turn right into Hofmeyer turn left into Botha Avenue proceed and turn right into M19 Cantonment Road.

Proceed and join Rabie proceed and turn left into Jean Avenue proceed and turn right into Hendrick Verwoed Avenue. Proceed and turn left into Embarkment road proceed and turn right into Gordon Hood and turn left into Heuwel Avenue proceed and turn right into Mike Crawford street proceed into Centurion taxi rank. RETURN ROUTE FROM CENTURION TO MAMELODI

Nellmapius to John Voster.

From Centurion main taxi rank proceed and turn right into South street proceed and turn right into Heuwel street proceed and turn left into John Voster proceed and turn left into Nellmapius road proceed straight pass R21 proceed and turn left into Delmas Road proceed and turn right into N1 north proceed and join N4 proceed and turn left into Water Meyer proceed and join Watloo Road proceed and turn right into Tsamaya Road, proceed and turn right into Denneboom main taxi rank.

7.1.1.4 Silverton (Old Pretoria Rd) (Origin), EASTLYN PLAZA MAIN TAXI RANK (Destination) -

GPTSH(MATA)1936(1000PH1001TZ00170565)From Silverton station on Moreleta street proceed straight towards west turn right into Dykor street proceed straight, turn left into Stormvoel street proceed straight turn right into Malgas road and turn left into East Lynn taxi rank. Drop off and load all the way.

B. From Silverton station on Moreleta street towards west proceed straight turn right into Cresswell street proceed turn left into koedoespoort street proceed straight into Baviaanspoort road and turn left into Malgas street and turn left into East Lynn taxi tank. Drop off and load all the way.

7.1.1.4 DENNEBOOM STATION MAIN TAXI RANK (Origin), DENNILTON MAIN TAXI RANK* (Destination) -GPSTH(MATA)1933 (1001MY10020G00170533)FROM DENNEBOOM/ MAMELODI EAST TAXI RANK LOAD, TURN RIGHT INTO TSAMAYA ROAD, PROCEED AND TURN LEFT INTO BAVIAAN ROAD, PROCEED STRAIGHT AND JOIN MOLOTO, PROCEED AND PASS MOLOTO VILLAGE, PROCEED AND TURN LEFT INTO KWAMHLANGA TAXI RANK, OFF LOAD AND RETURN BACK TO MOLOTO ROAD, PROCEED AND TURN RIGHT INTO DENNILTON ROAD, PROCEED AND OFFF LOAD AT MOTHETSI SHOPPING CENTER, PHILADELPHIA HOSPITAL, TURN RIGHT INTO VERINA ROAD, TURN LEFT INTO DENNILTON TAXI RANK, OFFLOAD AND LOAD.

RETURN BACK SAME ROUTE TO DENNEBOOM /MAMELODI EAST TAXI RANK.

7.1.1.4 DENNEBOOM/MAMELODI EAST TAXI RANK (Origin), Cullinan (Oak Ave & R513) (Destination) -GPTSH(MATA)1930(1001QA1000Q210120460)FROM DENNEBOOM/ MAMELODI EAST TAXI RANK LOAD, TURN RIGHT INTO TSAMAYA ROAD, PROCEED AND TURN LEFT INTO BAVIAAN ROAD, PROCEED AND RIGHT INTO CULLINAN ROAD, PROCEED STRAIGHT INTO CULLINAN SHOPPING CENTRE DROP OFF AND LOAD,AND RETURN BACK SAME ROUTE TO DENNEBOOM /MAMELODI EAST TAXI RANK.

1) AOGPGP0127942 2) TJ MASOMBUKA 5812105405081 1	3) 20327 BUFFER ZONE, MAMELODI EAST, PRETORIA, 0122 MAMELODI AMALGAMATED TAXI
	ASSOCIATION
4) not available New OL	5) 1 x 14 (Seating)
6)	Gazette Number: GPGTSHW925 (22 Aug 2019)

7.1.) Proposed List of Routes

- 7.1.1.) Minibus taxi-type service
- 7.1.1.1. DENNEBOOM STATION MAIN TAXI RANK (Origin), PRETORIA BLOED STREET MAIN TAXI RANK (Destination) -GPTSHMATA1901(1001MY1001OL00052037)FROM DENNEBOOM/MAMELODI EAST TAXI RANK, LOAD, TURN LEFT INTO TSAMAYA ROAD,PROCEED TO WATLOO ROAD, TURN RIGHT INTO OLD PRETORIA ROAD, PROCEED INTO CHURCH STREET, PROCEED AND TURN LEFT INTO PRINSLOO STREET,TURN RIGHT INTO PRETORIUS STREET, TURN RIGHT INTO VANDER WALT STREET, PROCEED AND TURN RIGHT INTO BLOED STREET TAXI RANK, OFFLOAD AND LOAD. OFFLOAD AND LOAD ALL THE WAY.

RETURN ROUTE:

FROM BLOED STREET MAIN TAXI RANK, LOAD, TURN RIGHT INTO PRINSLOO STREET, PROCEED AND TURN LEFT INTO VERMELEUN STREET, PROCEED INTO CHURCH STREET, PROCEED TO OLD PRETORIA ROAD, PROCEED AND TURN LEFT INTO WATLOO ROAD, TURN INTO ZASM STREET, TURN INTO MASAKHANE ROAD, PROCEED AND ENTER DENNEBOOM/ MAMELODI EAST TAXI RANK, OFFLOAD AND LOAD ALL THE WAY.

7.1.1.2. DENNEBOOM\MAMELODI MAIN TAXI RANK (Origin), PRETORIA CBD (Destination) -GPTSHMATA1901A1(1001MY1001OL00052038)ALTERNATIVE 1. FROM DENNEBOOM STATION MAIN TAXI RANK, PROCEED AND JOIN PRETORIUS STREET, COLBAYN, PROCEED AND TURN LEFT INTO HEMILTON ROAD, TURN RIGHT IN EASLYN STREET, PROCEED TO SUNNYSIDE, JOIN SKINNER STREET, TURN RIGHT VAN DER WALT STRET, PROCEED INTO BLOED STREET, PROCEED TO BLOED STREET MAIN TAXI RANK, OFFLOAD ONLY,

RETURN ROUTE:

FROM BLOED STREET MAIN TAXI RANK, TURN RIGHT INTO BOOM STREET, TURN RIGHT INTO PRINSLOO STREET, LOAD, PROCEED AND TURN LEFT INTO SCHOEMAN STREET, PROCEED STRAIGHT INTO N4 EAST, TURN LEFT INTO WATERMEYER STREET, PROCEED STRAIGHT INTO WATLOO ROAD, PROCEED AND TURN LEFT INTO ZASM STREET, PROCEED AND TURN RIGHT INTO MASAKHANE STREET, PROCEED AND ENTER DENNEBOOM STATION MAIN TAXI RANK. OFFLOAD AND LOAD.

7.1.1.3. DENNEBOOM/MAMELODI EAST TAXI RANK (Origin), MARABASTAD VIA GEZINA/SOUTPAN/CHAMBELIN (Destination) - GPTSHMATA1903(1001MY1001IF00052042)(A) FROM DENNEBOOM TAXI RANK, LOAD, TURN LEFT INTO TSAMAYA ROAD, PROCEED TO STORMVEOL ROAD, PROCEED TO MICHAEL BRINK STREET, TURN LEFT INTO D.F. MALAN, TURN RIGHT INTO H.F VERWOED DRIVE, PROCEED AND TURN RIGHT INTO DR SALVAGE ROAD, PROCEED TURN LEFT INTO BLOED STREET, PROCEED TURN RIGHT INTO JERUSALEM STREET, PROCEED AND ENTER JERUSALEM TAXI RANK, OFFLOAD AND LOAD ALL THE WAY.

RETURN ROUTE:

FROM JERUSALEM TAXI RANK, LOAD, PROCEED TO BOOM STREET, PROCEED AND TURN LEFT INTO DR SALVAGE STREET, PROCEED AND TURN LEFT INTO VOORTREKKER ROAD, PROCEED TURN RIGHT INTO FREDERIKA STREET, PROCEED AND STURN RIGHT INTO FRATES STREET, PROCED AND TURN LEFT INTO MICHAEL BRIK, PROCEED TO STORMVOEL ROAD, PROCEED AND TURN RIGHT INTO MASAKHANE ROAD, PROCEED AND TURN RIGHT INTO ZASM STREET, TURN RIGHT INTO MASAKHANE STREET, PROCEED AND

ENTER DENNEBOOM TAXI RANK, OFFLOAD AND LOAD ALL THE WAY.

7.1.1.4. DENNEBOOM STATION MAIN TAXI RANK (Origin), BOSMAN STATION TAXI RANK (Destination) -GPTSHMATA1902(1001MY1001K100052041)FROM DENNEBOOM STATION MAIN TAXI RANK, LOAD, PROCEED STRAIGHT INTO MASAKHANE ROAD, PROCEED STRAIGHT INTO WATLOO ROAD, PROCEED STRAIGHT INTO WATERMEYER ROAD, PROCEED AND TURN RIGHT INTO N4 WEST, PROCEED STRAIGHT INTO PRETORIUS STREET, PROCEED AND TURN LEFT INTO GORDON ROAD, LOAD AND OFFLOAD, PROCEED AND TURN RIGHT INTO DUNCAN STREET, OFFLOAD ONLY, PROCEED AND TURN RIGHT INTO LYNWOOD ROAD, LOAD AND OFFLOAD, PROCEED AND TURN RIGHT INTO PARK STREET, OFFLOAD, PROCEED AND PASS LOFTUS STADIUM, PROCEED AND TURN LEFT INTO ANDRIES STREET OFFLOAD PROCEED AND TURN RIGHT INTO BOSMAN STATION MAIN TAXI RANK, LOAD AND OFFLOAD.

RETURN USING SAME ROUTE:

7.1.1.5. DENNEBOOM/MAMELODI EAST TAXI RANK (Origin), MARABASTAD VIA GEZINA/SOUTPAN/CHAMBELIN (Destination) - GPTSHMATA1903A2(1001MY1001IF00052045)FROM DENNEBOOM TAXI RANK, TURN RIGHT INTO TSAMAYA ROAD, PROCEED TO STORMVOEL ROAD,PROCEED TO MICHAEL BRINK, TURN LEFT INTO CHAMBERLIAN ROAD, PROCEED TURN RIGHT INTO SOUTPAN ROAD,PROCEED TO BLOED STREET, OFFLOAD ONLY, TURN RIGHT INTO JERUSALEM STREET, PROCEED AND ENTER JERUSALEM TAXI RANK, OFFLOAD AND LOAD ALL THE WAY.

RETURN ROUTE:

FROM JERUSALEM TAXI RANK, LOAD, TURN RIGHT INTO BOOM STREET, PROCEED TO DR SALVAGE, PROCEED TO SOUTPAN ROAD, PROCEED AND TURN LEFT INTO SOUTPAN, PROCEED TO STORMVOEL, PROCEED TO MASAKHANE ROAD, PROCEED AND TURN RIGHT INTO ZASM STREET, TURN RIGHT INTO MASAKHANE STREET, PROCEED AND ENTER DENNEBOOM TAXI RANK, OFFLOAD AND LOAD ALL THE WAY

7.1.1.6. DENNEBOOM/MAMELODI EAST TAXI RANK (Origin), MARABASTAD VIA GEZINA/SOUTPAN/CHAMBELIN (Destination) - GPTSHMATA1903A1(1001MY1001IF00052044)FROM DENNEBOOM TAXI RANK, LOAD, TURN LEFT INTO TSAMAYA ROAD, PROCEED TO STORMVOEL, PROCEED AND TURN LEFT INTO SOUTPAN ROAD, PROCEED TO BLOED STREET, OFFLOAD ONLY, TURN RIGHT INTO JERUSALEM STREET, PROCEED AND ENTER JERUSALEM TAXI RANK, OFFLOAD AND LOAD ALL THE WAY.

RETURN ROUTE:

FROM JERUSALEM TAXI RANK, LOAD, TURN RIGHT INTO BOOM STREET, PROCEED TO DR SALVAGE, PROCEED TO SOUTPAN ROAD, PROCEED AND TURN LEFT INTO SOUTPAN, PROCEED INTO MICHAEL BRINK, PROCEED TO STORMVOEL, PROCEED TO MASAKHANE ROAD, PROCEED AND TURN RIGHT INTO ZASM STREET, TURN RIGHT INTO MASAKHANE STREET, PROCEED AND ENTER DENNEBOOM TAXI RANK, OFFLOAD AND LOAD ALL THE WAY.

7.1.1.7. DENNEBOOM/MAMELODI EAST TAXI RANK (Origin), MARABASTAD VIA GEZINA/SOUTPAN/CHAMBELIN (Destination) - GPTSHMATA1903A3(1001MY1001IF00052051)FROM MAMELODI EAST TAXI RANK, LOAD, TURN LEFT INTO TSAMAYA ROAD, TURN RIGHT INTO CROSS ROAD, PROCEED INTO LEDWABA STREET, PROCEED INTO SIBANDA STREET, TURN RIGHT INTO TSAMAYA ROAD, PASS DENNEBOOM TAXI RANK, PROCEED TO STORMVEOL ROAD, PROCEED TO MICHAEL BRINK STREET, TURN LEFT INTO D.F. MALAN, TURN RIGHT INTO H.F VERWOED DRIVE, PROCEED AND TURN RIGHT INTO DR SALVAGE ROAD, PROCEED TURN LEFT INTO BLOED STREET, PROCEED TURN RIGHT INTO JERUSALEM STREET, PROCEED AND ENTER JERUSALEM TAXI RANK, OFFLOAD AND LOAD ALL THE WAY.

RETURN ROUTE:

FROM JERUSALEM TAXI RANK, LOAD, PROCEED TO BOOM STREET, PROCEED AND TURN LEFT INTO DR SALVAGE STREET, PROCEED AND TURN LEFT INTO VOORTREKKER ROAD, PROCEED TURN RIGHT INTO FREDERIKA STREET, PROCEED AND TURN RIGHT INTO FRATES STREET, PROCEED AND TURN LEFT INTO MICHAEL BRINK, PROCEED TO STORMVOEL ROAD, PROCEED AND TURN RIGHT INTO MASAKHANE ROAD, PROCEED INTO TSAMAYA ROAD, TURN LEFT INTO SIBANDA STREET, TURN RIGHT INTO LEDWABA STREET, PROCEED INTO CROSS ROAD, PROCEED AND TURN LEFT INTO TSAMAYA ROAD, PROCEED AND ENTER MAMELODI EAST TAXI RANK, OFFLOAD AND ALL THE WAY.

7.1.1.8. DENNEBOOM/MAMELODI EAST TAXI RANK (Origin), MARABASTAD VIA GEZINA/SOUTPAN/CHAMBELIN (Destination) - GPTSHMATA1903A4(1001MY1001IF00052052)FROM MAMELODI EAST TAXI RANK, LOAD, TURN LEFT INTO TSAMAYA ROAD, TURN RIGHT INTO CROSS ROAD, PROCEED INTO LEDWABA STREET, PROCEED INTO SIBANDA STREET, TURN RIGHT INTO TSAMAYA ROAD, PASS DENNEBOOM TAXI RANK, PROCEED TO STORMVEOL ROAD, TURN LEFT INTO SOUTPAN ROAD, PROCEED TO DR SALVAGE ROAD, PROCEED STRAIGHT INTO BLOED STREET, OFFLOAD AND LOAD, PROCEED AND TURN RIGHT INTO JERUSALEM STREET, PROCEED AND ENTER MARABASTAD MAIN TAXI RANK, OFFLOAD AND LOAD.

RETURN USING SAME ROUTE

7.1.1.9. NELLMAPIUS MAIN TAXI RANK (Origin), PRINSLOO TEMPORARY ALLOCATED TAXI RANK (Destination) -GPTSHMATA1905(1000PN1000LT00052070)FROM NELLMAPIUS MAIN TAXI RANK, LOAD, PROCEED TO ALWYN STREET, TURN RIGHT INTO OLD PRETORIA ROAD, PROCEED TO CHURCH STREET, PROCEED AND TUR NLEFT IJNTO PRINSLOO STREET, TURN RIGHT INTO PRETORIA STREET, PROCEED AND TURN RIGHT INTO VANDERWALT STREET, PROCEED TO BLOED TAXI RANK, OFFLOAD, PROCEED AND TURN RIGHT INTO BOOM STREET, PROCEED INTO PRINSLOO STREET, AND ENTER PRINSLOO STREET TEMPORARY RANK, OFFLOAD AND LOAD ALL THE WAY.

RETURN ROUTE:

FROM PRINSLOO STREET TEMPORARY TAXI RANK, LOAD, PROCEED AND TURN LEFT INTO CHURCH STREET, PROCEED TO OLD PRETORIA ROAD, PROCEED AND TURN LEFT INTO ALWYN STREET, AND ENTER NELLMAPIUS TAXI RANK, OFFLOAD AND LOAD ALL THE WAY.

7.1.1.1 NELLMAPIUS TAXI RANK (Origin), MARABASTAD\JERUSELEM TAXI RANK (Destination) -GPTSHMATA1904(1000PO1001IF00052069)FROM NELLMAPIUS TOWNSHIP MAIN TAXI RANK, LOAD, PROCEED TO ALWYN STREET, TURN RIGHT INTO OLD PRETORIA STREET,TURN RIGHT INTO HANS STRYDOM, TURN RIGHT INTO N4 WEST,PROCEED TO PRETORIUS STREET, PROCEED AND TURN RIGHT INTO BOSMAN STREET,PROCEED TURN LEFT INTO BLOEDSTREET, PROCEED TURN RIGHT INTO JERUSALEM STREET, PROCEED AND ENTER JERUSALEM TAXI RANK, OFFLOAD AND LOAD.

RETURN ROUTE:

FROM JERUSALEM TAXI RANK, LOAD, PROCEED TO BOOM STREET, PROCEED AND TURN RIGHTY INTO ANDRIES STREET, PROCEED AND TUR NLEFT INTO SCHOEMAN STREET, PROCEED TO N2 EAST, PROCEED, TURN HANS STRYDOM STREET, PROCEED AND TURN LEFT INTO OLD PRETORIA ROAD, PROCEED AND TURN ALWYN STREET, PROCEED AND ENTER NELLMAPIUS TOWN, OFFLAOD AND LOAD ALL THE WAY.

7.1.1.1 NELLMAPIUS MAIN TAXI RANK (Origin), BOSMAN STATION TAXI RANK (Destination) -GPTSHMATA1906(1000PN10012J00052071)FROM NELLMAPIUS TAXI RANK, LOAD, PROCEED TO ALWYN STREET, TURN LEFT INTO LESEDI STREET, PROCEED TO OLD PRETORIA ROAD, TURN LEFT INTO SIMON VERMOTEN, PROCEED AND TURN RIGHT INTO N4, PROCEED TO PRETORIUS STREET, TURN LEFT INTO PAUL KRUGER STREET,TURN RIGHT INTO SCHIDING STREET,PROCEED TO BOSMAN STATION, OFFLOAD,

RETURN BY TURNING RIGHT INTO JACOB MAREE STREET, TURN RIGHT INTO SCHOEMAN STREET, BACK INTO N4 EAST, PROCEED TURN LEFT INTO SIMON VERMOTEN, PROCEED AND TURN RIGHT INTO OLD PRETORIA ROAD, PROCEED AND ENTER NELLMAPIUS TAXI RANK, OFFLOAD AND LOAD ALL THE WAY.

7.1.1.1 NELLMAPIUS MAIN TAXI RANK (Origin), PRETORIA BLOED STREET MAIN TAXI RANK (Destination) -GPTSHMATA1907(1000PN1001OL00052072)FROM NELLMIPIUS TAXI RANK, LOAD, PROCEED INTO ALWYN STREET, TURN RIGHT INTO OLD PRETORIA ROAD, PROCEED AND TURN LEFT INTO WATERMEYER ROAD, PROCEED AND TURN RIGHT INTO N4 WEST, PROCEED TO PRETORIA STREET, PROCEED AND TURN RIGHT INTO BEATRICE STREET, PROCEEDAND TURN LEFT INTO DR SALVAGE ROAD, PROCEED TO BLOED STREET, OFFLOAD AND LOAD ALL THE WAY.

RETURN ROUTE:

FROM BLOED STREET, LOAD, TURN RIGHT INTO BOOM STREET, PROCEED AND TURN RIGHT INTO PRINSLOO STREET, PROCEED AND TURN RIGHT INOT PRINSLOO STREET, PROCEED AND TURN LEFT INTO WATERMEYER ROAD, PROCEED AND TURN RIGHT INTO PRETORIA ROAD, PROCEED AND TURN LEFT INTO ALWYN STREET, PROCEED AND ENTER NELLMAPIUS TAXI RANK, OFFLOAD AND LOAD ALL THE WAY.

7.1.1.1 NELLMAPIUS MAIN TAXI RANK (Origin), PRETORIA BLOED STREET MAIN TAXI RANK (Destination) -GPTSHMATA1907A1(1000PN10010L00052073)FROM NELLMIPIUS TAXI RANK, LOAD, PROCEED ALWYN STREET, TURN RIGHT INTO OLD PRETORIA ROAD, PROCEED TRURN RIGHT INTO SILVERTON OAKLAND ROAD, PROCEED TO STORMVOEL ROAD, PROCEED TO MICHAEL BRINK ROAD, PROCEED AND TURN LEFT INTO H.F. VERWOED DRIVE, PROCEED AND TURN RIGHT INTO DOCTOR SAVAGE ROAD, PROCEDD TO BLOED STREET RANK OFFLOAD AND LOAD ALL THE WAY.

RETURN ROUTE:

FROM BLOED STREET TAXI RANK, TURN RIGHT INTO BOOM STREET, PROCEED TO DR SALVAGE ROAD, TURN LEFT INOT VOORTREKKER ROAD, PROCEED TURN RIGHT INTO FREDERIKA STREET, PROCEED AND TURN RIGHT INTO FRATES DRIVE, TURN LEFT INTO MICHAEL BRINK STREET, PROCEED TO STORMVOEL ROAD, PROCEED AND TURN RIGHT INTO SILVERTON AUCKLAND ROAD, PROCEED AND TURN RIGHT INTO PRETORIA ROAD, PROCEED AND TURN LEFT INTO ALWYN ROAD, PROCEED AND ENTER NELLMAPIUS TAXI RANK,

OFFLOAD AND LOAD ALL THE WAY.

7.1.1.1 DENNEBOOM STATION MAIN TAXI RANK (Origin), BUFFERZONE/IKAGENG/PHOMOLONG/MAMELODI EXTENSION 6 TEMPORARY ALLOCATED TAXI RANK (Destination) -GPTSHMATA1908(1001MY1000GX00052074)FROM DENNEBOOM STATION MAIN TAXI RANK, LOAD, TURN RIGHT INTO TSAMAYA ROAD PROCEED INTO SERAPENG STREET, PASS MAMELODI DAY HOSPITAL PROCEED ,TURN LEFT INTO MOTIMALENYORA STREET, DROP OFF AND LOAD,PROCEED AND TURN RIGHT INTO POLOMETSI STREET, DROP OFF AND LOAD,TURN RIGHT INTO MOLOKOLOKO STREET DROP OFF AND LOAD ,PROCEED TURN RIGHT INTO HINTER LAND DRIVE,PROCEED AND PASS HANS STRYDOM ROAD, DROP OFF AND LOAD,PROCEED AND CHANGE INTO MOHWELERENG STREET PROCEED UP TO HANS STRYDOM ROAD DROP OFF AND LOAD.

RETURN BACK USING THE SAME ROUTES LOAD.

7.1.1.1 DENNEBOOM STATION MAIN TAXI RANK (Origin), SHELL GARAGE\PHOMOLONG\EXT 6 TEMPORARY ALLOCATED TAXI RANK (Destination) - GPTSHMATA1909(1001MY1000GX00052075)FROM DENNEBOOM STATION MAIN TAXI RANK, LOAD, TURN RIGHT INTO TSAMAYA ROAD PROCEED AND TURN RIGHT INTO HINTER LAND DRIVE PROCEED AND PASS HANS STRYDOM ROAD, DROP OFF AND LOAD,PROCEED AND CHANGE INTO MOHWELERENG STREET PROCEED UP TO HANS STRYDOM ROAD DROP OFF AND LOAD.

RETURN1:

FROM MAHWELERENG TURN LEFT INTO HANS STRYDOM ROAD, PROCEED TURN RIGHT INTO HINTER LAND DRIVE, PROCEED TURN LEFT INTO TSAMAYA ROAD PROCEED TURN LEFT INTO DENNEBOOM MAIN TAXI RANK, DROP OFF AND LOAD.

- 7.1.1.1 DENNEBOOM STATION MAIN TAXI RANK (Origin), LION BRIDGE\MOTIMALENYORA\EXT 4 TEMPORARY ALLOCATED TAXI RANK (Destination) - GPTSHMATA1910(1001MY1001MY00052076)FROM DENNEBOOM STATION MAIN TAXI RANK .TURN RIGHT INTO TSAMAYA ROAD PROCEED AND TURN RIGHT INTO PHIRI STREET PROCEED TURN LEFT INTO HINTER LAND DRIVE PROCEED AND TURN LEFT INTO BROADWAY DRIVE ,PROCEED AND JOIN PHATUDI STREET,PROCEED TURN LEFT INTO TSAMAYA ROAD ,PROCEED NAD TURN LEFT INTO THE DENNEBOOM MAIN TAXI RANK.DROP OFF AND LOAD.
- 7.1.1.1 DENNEBOOM STATION MAIN TAXI RANK (Origin), PHASE 5\RDP\LUSAKA\EXT1\EXT 5 TEMPORARY ALLOACTED TAXI RANK (Destination) - GPTSHMATA1911(1001MY1205RN00052079)FROM DENNEBOOM STATION MAIN TAXI RANK .TURN RIGHT INTO TSAMAYA ROAD PROCEED AND TURN RIGHT INTO SHILOBANE STREET DROP OFF AND LOAD,PROCEED TURN LEFT INTO HANS STRYDOM ROAD,PROCEED AND TURN RIGHT INTO HECTOR PIETERSON DRIVE DROP OFF AND LOAD.

RETURN BACK USING THE SAME ROUTES.

7.1.1.1 DENNEBOOM STATION MAIN TAXI RANK (Origin), SANDS\MASEKO TEMPORARY ALLOCATED TAXI RANK (Destination) - GPTSHMATA1913(1001MY138EEQ00052086)FROM DENNEBOOM STATION MAIN TAXI RANK .TURN RIGHT INTO TSAMAYA ROAD PROCEED AND TURN LEFT INTO DR REBEIRO DRIVE, TURN RIGHT INTO SHABANGU STREET, AND PROCEED PASS MASEKO SHOPPING CENTRE, PROCEED AND JOIN TSOMO STREET, TURN LEFT INTO SIBANDA STREET, DROP OFF AND LOAD PROCEED TO WATERKLOOF STREET.THEN JOIN TSAMAYA ROAD, DROP OFF AND LOAD, THE PROCEED TO DENNEBOOM STATION MAIN TAXI RANK,

RETURN BACK USING THE SAME ROUTES.

- 7.1.1.1 DENNEBOOM STATION MAIN TAXI RANK (Origin), MAHUBE\EXT10\EXT17 TEMPORARY ALLOCATED TAXI RANK (Destination) - GPTSHMATA1912(1001MY1000NP00052081)FROM DENNEBOOM STATION MAIN TAXI RANK .TURN RIGHT INTO TSAMAYA ROAD PROCEED AND TURN RIGHT INTO MALULEKE STREET, JOIN HANS STRYDOM,TURN LEFT IN TSAMAYA ROAD PROCEED AND TURN LEFT INTO DENNEBOOM STATION MAIN TAXI RANK.
- 7.1.1.2 DENNEBOOM STATION MAIN TAXI RANK (Origin), NEW ROAD\B3 TEMPORARY ALLOCATED TAXI RANK (Destination) - GPTSHMATA1915(1001MY13743Y00052095)FROM DENNEBOOM STATION MAIN TAXI RANK LOAD, TURN LEFT INTO TSAMAYA ROAD, TURN RIGHT INTO MAKHUBELA STREET, DROP OFF AND LOAD, TURN LEFT INTO SHABANGU STREET, DROP OFF AND LOAD, TURN RIGHT INTO SIBANDA STREET, DROP OFF AND LOAD, PROCEED AND TURN RIGHT INTO MASEHLE STREET, DROP OFF AND LOAD, TURN RIGHT INTO KUBONE STREET, DROP OFF AND LOAD,

RETURN

FROM KUBONE STREET, PROCEED INTO MAKHUBELA STREET, DROP OFF AND LOAD, PROCEED AND TURN LEFT INTO TSAMAYA ROAD, DROP OFF AND LOAD, TURN RIGHT INTO DENNEBOOM STATION MAIN TAXI RANK.DROP OFF AND LOAD.

7.1.1.2 DENNEBOOM STATION MAIN TAXI RANK (Origin), SANDS\KUBONE TEMPORARY ALLOCATED TAXI RANK (Destination) - GPTSHMATA1914(1001MY138AP600052094)FROM DENNEBOOM STATION MAIN TAXI RANK .TURN LEFT INTO TSAMAYA ROAD ,TURN RIGHT INTO MAKHUBELA STREET,DROP OFF AND LOAD ,JOIN KUBONE STREET,PROCEED INTO H.M PITJE STREET,TURN LEFT INTO TSOMO STREET DROP OFF AND LOAD,PROCEED TO BALEBOGENG CENTRE,DROP OFF AND LOAD.

RETURN BACK USING THE SAME ROUTES.

7.1.1.2 DENNEBOOM/MAMELODI EAST TAXI RANK (Origin), ERASMUS KLOOF TAXI RANK (Destination) -GPTSHMATA1919(1001MY10011Q00052099)FROM DENNEBOOM/MAMELODI EAST TAXI RANK LOAD, PROCEED INTO MASAKHANE ROAD, TURN LEFT INTO SIMON VER MOOTEN ROAD DROP OFF AND LOAD, PROCEED STRAIGHT AND TURN LEFT INTO LYNWOOD ROAD DROP OFF AND LOAD, TURN RIGHT INTO HANS STRYDOM ROAD DROP OFF AND LOAD, PROCEED AND TURN LEFT INTO DELFY STREET DROP OFF AND LOAD, PROCEED AND TURN RIGHT INTO RUBEN STEIN ROAD DROP OFF AND LOAD, PROCEED STRAIGHT INTO ERASMUS KLOOF TAXI RANK DROP OFF AND LOAD.

RETURN BACK THE SAME ROUTE, AND DROPPING OFF AND LOAD.

7.1.1.2 DENNEBOOM/MAMELODI EAST TAXI RANK (Origin), WATERKLOOF VIA LYNWOOD ROAD (BROOKLYN SHOPPING CENTRE) (Destination) - GPTSHMATA1918(1001MY1205O400052098)FROM DENNEBOOM/MAMELODI EAST TAXI RANK LOAD, PROCEED INTO MASAKHANE ROAD, PROCEED AND JOIN WATLOO ROAD, PROCEED AND JOIN WATER MEYER ROAD DROP OFF AND LOAD, PROCEED AND JOIN LYNBURG STREET DROP OFF AND LOAD, PROCEED AND TURN LEFT INTO GLENWOOD ROAD DROP OFF AND LOAD, TURN RIGHT INTO LYNWOOD ROAD DROP OFF AND LOAD, PROCEED STRAIGHT AND TURN LEFT INTO DUNCAN ROAD DROP OFF AND LOAD, TURN LEFT INTO CROWN STREET DROP OFF AND LOAD, PROCEED AND TURN RIGHT INTO BROOKLYN SHOPPING CENTRE DROP OFF AND LOAD.

RETURN BACK THE SAME ROUTE, DROP OFF AND LOAD.

7.1.1.2 DENNEBOOM/MAMELODI EAST TAXI RANK (Origin), WATERKLOOF VIA HYPERAMA (INFORMALTAXI RANK) (Destination) - GPTSHMATA1917(1001MY1205O400052097)FROM DENNEBOOM/MAMELODI EAST TAXI RANK LOAD, PROCEED INTO MASAKHANE ROAD, DROP OFF AND LOAD PROCEED AND JOIN WATLOO ROAD, DROP OFF AND LOAD, PROCEED AND JOIN WATER MEYER STREET, DROP OFF AND LOAD, TURN LEFT INTO GLENWOOD ROAD, DROP OFF AND LOAD PROCEED AND TURN RIGHT INTO INGERSOL ROAD DROP OFF AND LOAD, PROCEED AND JOIN LOIS AVENUE DROP OFF AND LOAD, PROCEED STRAIGHT AND TURN RIGHT INTO HYPERAMA SHOPPING CENTRE DROP OFF AND LOAD.

RETURN BACK THE SAME ROUTE TO DENNEBOOM/ MAMELODI EAST TAXI RANK DROP OFF AND LOAD.

7.1.1.2 DENNEBOOM/MAMELODI EAST TAXI RANK (Origin), SILVERLAKE TEMORARY ALLOCATED TAXI RANK (Destination) - GPTSHMATA1920(1001MY1000MM00052112)FROM DENNEBOOM/MAMELODI EAST TAXI RANK LOAD, PROCEED AND JOIN MASAKHANE ROAD, PROCEED AND JOIN SIMON VER MOOTEN ROAD DROP OFF AND LOAD, PROCEED AND TURN LEFT INTO LYNWOOD ROAD DROP OFF AND LOAD, PROCEED AND PASS HANSDRIJDOM ROAD, PROCEED STRAIGHT INTO SILVERLAKE TEMPORARY ALLOCATED TAXI RANK DROP OFF AND LOAD.

RETURN

FROM SILVERLAKE TEMPORARY ALLOCATED TAXI RANK LOAD, PROCEED AND JOIN LYNWOOD ROAD, PROCEED STRAIGHT AND TURN RIGHT INTO SIMON VER MOOTEN ROAD DROP OFF AND LOAD, PROCEED AND JOIN ZASAM STREET DROP OFF AND LOAD, PROCEED AND TURN RIGHT INTO MASAKHANE ROAD, PROCEED INTO DENNEBOOM/MAMELODI EAST TAXI RANK.

7.1.1.2 DENNEBOOM/MAMELODI EAST TAXI RANK (Origin), SILVERLAKE TEMORARY ALLOCATED TAXI RANK (Destination) - GPTSHMATA1920A1(1001MY1000MM00052113)FROM DENNEBOOM/MAMELODI EAST TAXI RANK LOAD, PROCEED INTO MASAKHANE ROAD, PROCEED AND JOIN SIMON VER MOOTEN ROAD DROP OFF AND LOAD, PROCEED AND TURN LEFT INTO OLD PRETORIA ROAD DROP OFF AND LOAD, PROCEED AND TURN RIGHT INTO LIBERTAS ROAD DROP OFF AND LOAD, PROCEED AND TURN LEFT INTO STELLENBERG ROAD DROP OFF AND LOAD, PROCEED AND PASS HANSDRIJDOM ROAD, PROCEED INTO TRADE CENTRE DROP

OFF AND LOAD.

RETURN BACK THE SAME ROUTE, DROP OFF AND LOAD.

7.1.1.2 DENNEBOOM/MAMELODI EAST TAXI RANK (Origin), CONSTANTIA PARK TEMPORARY ALLOCATED TAXI RANK (Destination) - GPTSHMATA1921(1001MY1205OE00052114)FROM DENNEBOOM/MAMELODI EAST TAXI RANK LOAD, PROCEED AND JOIN MASAKHANE ROAD, PROCEED AND JOIN SIMON VER MOOTEN ROAD DROP OFF AND LOAD, PROCEED AND TURN RIGHT INTO LYNWOOD ROAD DROP OFF AND LOAD, PROCEED AND TURN LEFT INTO GENERAL LOUIS BOTHA AVENUE DROP OFF AND LOAD, PROCEED STRAIGHT AND TURN LEFT INTO ATTER BURY ROAD DROP OFF AND LOAD, PROCEED TURN RIGHT INTO WINDSOR DRIVE DROP OFF AND LOAD, PROCEED AND TURN RIGHT INTO JAQUELINE STREET DROP OFF AND LOAD, PROCEED TURN LEFT INTO SERENE STREET DROP OFF AND LOAD, PROCEED AND TURN LEFT INTO SERENE STREET DROP OFF AND LOAD, PROCEED AND TURN LEFT INTO ISIE SMUTS STREET DROP OFF AND LOAD, PROCEED AND TURN LEFT INTO DUVERNOY STREET DROP OFF AND LOAD, PROCEED STRAIGHT INTO CONSTANTIA PARK TEMPORARY ALLOCATED TAXI RANK DROP OFF AND LOAD.

RETURN BACK THE SAME ROUTE, DROP OFF AND LOAD.

7.1.1.2 DENNEBOOM/MAMELODI EAST TAXI RANK (Origin), ELARDUSPARK VIA MORELETA PARK TEMPORARY ALLOCATED TAXI RANK (Destination) - GPTSHMATA1922(1001MY1205MT00052115)FROM DENNEBOOM/MAMELODI EAST TAXI RANK LOAD, PROCEED AND JOIN MASAKHANE ROAD, PROCEED AND JOIN WATLOO ROAD, PROCEED AND JOIN WATER MEYER STREET DROP OFF AND LOAD, PROCEED AND TURN RIGHT INTO CUSSONIA STREET DROP OFF AND LOAD, PROCEED AND TURN LEFT INTO MEIRING NAUDE STREET DROP OFF AND LOAD, PROCEED AND CROSS LYNWOOD ROAD, PROCEED STRAIGHT INTO N1 SOUTH, PROCEED STRIAGHT AND TURN LEFT INTO DELMAS OFF RAMP, TURN RIGHT INTO ELARDUS PARK SHOPPING CENTRE DROP OFF AND LOAD.

RETURN BACK THE SAME ROUTE, DROP OFF AND LOAD.

7.1.1.2 DENNEBOOM/MAMELODI EAST TAXI RANK (Origin), WOODLOANDS/MORELETA EAST TEMPORARY ALLOCATED TAXI RANK (Destination) - GPTSHMATA1923(1001MY1205MW00052116)FROM DENNEBOOM/MAMELODI EAST TAXI RANK LOAD, PROCEED AND JOIN MASAKHANE ROAD, TURN LEFT INTO SIMON VER MOOTEN ROAD DROP OFF AND LOAD, PROCEED AND TURN LEFT INTO OLD PRETORIA ROAD DROP OFF AND LOAD, PROCEED TURN RIGHT INTO LIBERTAS ROAD DROP OFF AND LOAD, PROCEED TURN LEFT INTO STELLENBERG AVENUE DROP OFF AND LOAD, PROCEED AND TURN RIGHT INTO HANS STRYDOM ROAD DROP OFF AND LOAD, PROCEED AND TURN LEFT INTO OLYMPUS DRIVE DROP OFF AND LOAD, PROCEED AND JOIN DEVILLE BOIS MARVIL DRIVE DROP OFF AND LOAD, PROCEED AND PASS WOOD LANDS BOULEVARD AND GOLF COURT DROP OFF AND LOAD, PROCEED STRAIGHT UPTO OLIVEWOOD CENTRE DROP OFF AND LOAD, PROCEED STRAIGHT UPTO ELARDUS PARK SHOPPING CENTRE DROP OFF AND LOAD.

RETURN BACK THE SAME ROUTE, DROP OFF AND LOAD.

7.1.1.3 DENNEBOOM/MAMELODI EAST TAXI RANK (Origin), ONBEKEND/WELBEKEND TEMPORARY ALLOCATED TAXI RANK (Destination) - GPTSHMATA1924(1001MY1205UD00052118)FROM DENNEBOOM/MAMELODI EAST TAXI RANK LOAD, PROCEED AND JOIN MASAKHANE ROAD, PROCEED AND JOIN SIMON VER MOOTEN ROAD DROP OFF AND LOAD, PROCEED AND TURN LEFT INTO LYWOOD ROAD DROP OFF AND LOAD, PROCEED AND TURN RIGHT INTO HANS STRYDOM ROAD DROP OFF AND LOAD, PROCEED AND TURN LEFT INTO GARSFONTEIN ROAD DROP OFF AND LOAD, PROCEED AND PASS PRETORIA EAST HOSPITAL DROP OFF AND LOAD, PASS WOODLANDS BOULEVARD, MOOIKLOOF, RIETFONTIEN, GROOTFONTEIN, TIERPOORT, PROCEED AND TURN LEFT INTO R25 TO BRONKHORSPRUIT, PROCEED AND TURN LEFT INTO M6(LYNWOOD ROAD) DROP OFF AND LOAD.

RETURN BACK THE SAME ROUTE, DROP OFF AND LOAD.

7.1.1.3 DENNEBOOM/MAMELODI EAST TAXI RANK (Origin), BROOKLYN TAXI RANK (Destination) -GPTSHMATA1925(1001MY1000L300052119)FROM DENNEBOOM/MAMELODI EAST TAXI RANK LOAD, PROCEED AND JOIN MASAKHANE ROAD, PROCEED AND JOIN SIMON VER MOOTEN ROAD DROP OFF AND LOAD, PROCEED AND TURN RIGHT INTO N4, TO PRETORIA, PROCEED AND TURN LEFT INTO GORDON ROAD DROP OFF AND LOAD, PROCEED AND JOIN DUNCAN ROAD DROP OFF AND LOAD, PROCEED UPTO BROOKLYN SHOPPING CENTRE TAXI RANK DROP OFF AND LOAD.

RETURN ROUTE:

FROM BROOKLYN SHOPPING CENTRE TAXI RANK LOAD, PROCEED INTO DUNCAN STREET, PROCEED AND TURN RIGHT INTO LYNWOOD ROAD DROP OFF AND LOAD, PROCEED AND TURN LEFT INTO LYNBURN ROAD DROP OFF AND LOAD, PROCEED TURN RIGHT INTO WATER MEYER STREET DROP OFF AND LOAD, PROCEED AND JOIN WATLOO ROAD, TURN LEFT INTO ZASM ROAD, PROCEED STRAIGHT INTO DENNEBOOM/MAMELODI EAST TAXI RANK. 7.1.1.3 DENNEBOOM/MAMELODI EAST TAXI RANK (Origin), CENTURION TAXI RANK (Destination) -

GPTSHMATA1926(1001MY1001KT00052120)FROM DENNEBOOM/MAMELODI EAST MAIN TAXI RANK, LOAD, PROCEED INTO MASAKHANE ROAD, PROCEED INTO WATLOO ROAD, PROCEED INTO WATERMEYER ROAD, PROCEED AND TURN RIGHT INTO N4 WEST, PROCEED ANDD TURN LEFT INTO N1 SOUTH, PROCEED AND OFFRAMP LEFT INTO JOHN VOSTER DRIVE, PROCEED AND TURN RIGHT INTO LENCHEN AVENUE, TURN LEFT INTO SOUTH STREET, TURN LEFT INTO CENTURION MAIN TAXI RANK, OFFLOAD AND LOAD.

RETURN TRIP.

FROM CENTURION MAIN TAXI RANK, LOAD, TURN RIGHT INTO SOUTH STREET, PROCEED AND TURN RIGHT INTO HEUEEL STREET, PROCEED AND TURN LEFT INTO JOHN VOSTER DRIVE, PROCEED AND TURN LEFT INTO N1 NORTH, PROCEED AND TURN LEFT INTO N4 EAST, PROCEED AND TURN LEFT INTO WATERMEYER ROAD, PROCEED AINTO WATLOO ROAD, TURN LEFT INTO ZASM STREET, PROCEED AND TURN RIGHT INTO MASAKHANE ROAD, PROCEED AND ENTER DENNEBOOM STATION MAIN TAXI RANK, OFFLOAD AND LOAD,

7.1.1.3 DENNEBOOM/MAMELODI EAST TAXI RANK (Origin), Cullinan (Oak Ave & R513) (Destination) -GPTSH(MATA)1930(1001QA1000Q210120460)FROM DENNEBOOM/ MAMELODI EAST TAXI RANK LOAD, TURN RIGHT INTO TSAMAYA ROAD, PROCEED AND TURN LEFT INTO BAVIAAN ROAD, PROCEED AND RIGHT INTO CULLINAN ROAD, PROCEED STRAIGHT INTO CULLINAN SHOPPING CENTRE DROP OFF AND LOAD,AND RETURN BACK SAME ROUTE TO DENNEBOOM /MAMELODI EAST TAXI RANK.

7.1.1.3 DENNEBOOM STATION MAIN TAXI RANK (Origin), DENNILTON MAIN TAXI RANK* (Destination) -GPSTH(MATA)1933 (1001MY10020G00170533)FROM DENNEBOOM/ MAMELODI EAST TAXI RANK LOAD, TURN RIGHT INTO TSAMAYA ROAD, PROCEED AND TURN LEFT INTO BAVIAAN ROAD, PROCEED STRAIGHT AND JOIN MOLOTO, PROCEED AND PASS MOLOTO VILLAGE, PROCEED AND TURN LEFT INTO KWAMHLANGA TAXI RANK, OFF LOAD AND RETURN BACK TO MOLOTO ROAD, PROCEED AND TURN RIGHT INTO DENNILTON ROAD, PROCEED AND OFFF LOAD AT MOTHETSI SHOPPING CENTER, PHILADELPHIA HOSPITAL, TURN RIGHT INTO VERINA ROAD, TURN LEFT INTO DENNILTON TAXI RANK, OFFLOAD AND LOAD.

RETURN BACK SAME ROUTE TO DENNEBOOM /MAMELODI EAST TAXI RANK.

7.1.1.3 Silverton (Old Pretoria Rd) (Origin), EASTLYN PLAZA MAIN TAXI RANK (Destination) -GPTSH(MATA)1936(1000PH1001TZ00170565)From Silverton station on Moreleta street proceed straight towards west turn right into Dykor street proceed straight, turn left into Stormvoel street proceed straight turn right into Malgas road and turn left into East Lynn taxi rank. Drop off and load all the way.
B. From Silverton station on Moreleta street towards west proceed straight turn right into Cresswell street proceed turn left into koedoespoort street proceed straight into Baviaanspoort road and turn left into Malgas street and turn left into East Lynn taxi tank. Drop off and load all the way.

7.1.1.3 DENNEBOOM/MAMELODI MAIN TAXI RANK (Origin), CENTURION TAXI RANK (Destination) -

GPTSH(MATA)1935(1001P91001KT00170561)ALTERNATIVE: From N1 turn left into Rigel Avenue, turn right into Rigel Avenue proceed straight and turn left into Nepture street proceed and turn left into Orion street and turn right into Muskejaad street proceed turn right into Cliff street proceed into Skilpal street proceed and turn left into Elephant street proceed and turn left into Cliff street.

Proceed and off rand into Delmas Road turn right into Hans strydom proceed and join M10 Sunderland Ridge turn left into Kruger Avenue turn right into Hofmeyer turn left into Botha Avenue proceed and turn right into M19 Cantonment Road.

Proceed and join Rabie proceed and turn left into Jean Avenue proceed and turn right into Hendrick Verwoed Avenue. Proceed and turn left into Embarkment road proceed and turn right into Gordon Hood and turn left into Heuwel Avenue proceed and turn right into Mike Crawford street proceed into Centurion taxi rank.

RETURN ROUTE FROM CENTURION TO MAMELODI

Nellmapius to John Voster.

From Centurion main taxi rank proceed and turn right into South street proceed and turn right into Heuwel street proceed and turn left into John Voster proceed and turn left into Nellmapius road proceed straight pass R21 proceed and turn left into Delmas Road proceed and turn right into N1 north proceed and join N4 proceed and turn left into Water Meyer proceed and join Watloo Road proceed and turn right into Tsamaya Road, proceed and turn right into Denneboom main taxi rank.

7.1.1.3 Silverton (Old Pretoria Rd) (Origin), Silverton (Old Pretoria Rd) (Destination) -

GPTSH(MATA)1937(1000PH1000PH00170570)FROM SILVERTON RAILWAY STATION TO AROUND SILVERTON AREA

From Silverton station on Moreleta street towards west proceed straight turn left into Cresswell street proceed turn right into Pretoria Road proceed straight turn left into Cussonia street proceed straight turn left into Onida street proceed join Fakkel street proceed straight turn left into Moreleta street to Silverton station load and off load. Drop off and load all the way.

B. From Silverton station on Moreleta street toward west into Dykor street proceed straight turn left into Pretoria street proceed and turn right into Fakkel street proceed and turn left into President street proceed straight turn left into Van wyk street proceed straight turn left into Jansmyn street proceed and turn right into Fountain street proceed turn left into Moreleta street. Proceed up to Silverton station informal taxi rank, drop off and load all the way.

7.1.1.3 DENNEBOOM\MAMELODI MAIN TAXI RANK (Origin), DE LA REY (Lyttleton Manor) (Destination) -

GPTSH(MATA)1938(1001P91372YD00170574)ALTERNATIVE

From Denneboom – Simon Ver Mooten turn left proceed – drop and load on corner Hans Strydom (M10) and R104 (Bronkhorstpruit) proceed straight drop and load into Mooiplaas A.H. proceed into Pienaarspoort A.H. area drop and load proceed and turn right on R515 (R25) Kempton park.

Proceed into Bapsfontein A.H. Road. Proceed drop & load in Donkerhoek A.H. area proceed drop/load in Boschkop A.H. area proceed drop/load in Kanana informal settlement area.

Proceed and turn left into R25 drop/load on Rietfontein A.H. area proceed drop/load in Dorstfontein A.H. area proceed drop/load in Vaalbank A.H. area. Proceed and turn left into Dela Ray street proceed turn right into Lamhan street informal taxi rank.

Return the same route drop off and load all the way.

RETURN ROUTE

From Onbekend informal taxi rank proceed straight on R25 Bronkhorstpruit Road proceed and pass corner M6 and R25 informal taxi rank proceed on R25 north and turn left into R515 (R25) proceed and turn left into R104 proceed and turn right into Hans Strydom proceed into Mamelodi East taxi rank drop off and load all the way.

7.1.1.3 DENNEBOOM/MAMELODI EAST TAXI RANK (Origin), HAMMANSKRAAL/KOPANONG MAIN TAXI RANK (Destination) - GPTSHMATA1928(1001MY1001N100052122)FROM DENNEBOOM STATION MAIN TAXI RANK, LOAD, TURN LEFT INTO TSAMAYA ROAD, PROCEED STRAIGHT INTO STORMVOEL STREET, PROCEED AND TURN RIGHT INTO N1 NORTH, PROCEED TURN LEFT AT WALLMANSTHAL OFF RAMP, TURN RIGHT INTO R101 NORTH, PROCEED AND CROSS DOUGLAS ROAD, PROCEED AND TURN LEFT INTO HAMMANSKRAAL/KOPANONG MAIN TAXI RANK.

FROM HAMMANSKRAAL KOPANONG MAIN TAXI RANK, LOAD, TURN RIGHT INTO HERMAN STREET, TURN RIGHT INTO R101, TURN LEFT TOWARDS WALLMANSTHAL ROAD, PROCEED AND TURN RIGHT INTO N1 SOUTH, PROCEED AND TURN LEFT INTO STORMVOEL/MAMELODI OFF RAMP, PROCEED AND TURN LEFT STORMVOEL ROAD, PROCEED AND TURN RIGHT INTO MASAKHANE ROAD, TURN RIGHT INTO ZASM STREET, PROCEE INTO DENNEBOOM MAIN TAXI RANK. OFFLOAD AND LOAD

7.1.1.4 DENNEBOOM/MAMELODI EAST TAXI RANK (Origin), MIDRAND/ALEXANDRA/SANDTON CITY (Destination) GPTSHMATA1927(1001MY1001KO10052121)FROM DENNEBOOM/MAMELODI EAST MAIN TAXI RANK, LOAD, PROCEED INTO MASAKHANE ROAD, PROCEED INTO WATLOO ROAD, PROCEED STRAIGHT INTO WATERMEYER ROAD, PROCEED AND TURN RIGHT INTO N4 WEST, PROCEED AND TURN LEFT N1 SOUTH, PROCEED AND PASS CENTURION, PROCEED TURN LEFT INTO OLD JOHANNESBURG ROAD, PROCEED AND TURN RIGHT INTO BRAKFONTEIN ROAD, PROCEED AND TURN LEFT INTO OLD JOHANNESBURG ROAD. PROCEED AND TURN RIGHT INTO R562 WEST, TURN LEFT INTO NOORDWYK LEYER ROAD, PLROCEED AND TURN LEFT INTO VODACOM BOULEVARD, OFFLOAD ONLY, TURN BACK INTO BOULEVARD ROAD, PROCEED AND TURN LEFT INTO NOORDWYK LEYER ROAD, PROCEED AND TURN LEFT INTO NEW ROAD AVENUE, PROCEED AND TURN RIGHT INTO OLD PRETORIA MAIN ROAD, PROCEED AND TURN LEFT INTO SUID STREET, PROCEED INTO MIDRAND TAXI RANK, OFFLOAD ONLY, TURN RIGHT INTO SUID STREET, TURN LEFT INTO OLD PRETORIA MAIN ROAD, PROCEED AND TURN RIGHT INTO ALLENDALE ROAD, TURN LEFT MI SOUTH. PROCEED AND OFFRAMP LEFT INTO WOODMEAD ROAD, PROCEED AND TURN LEFT INTO WOODMEAD DRIVE, PROCEED AND TURN RIGHT INTO PRETORIA MAIN ROAD, PROCEED AND TURN LEFT INTO WATT AVENUE, PROCEED AND TURN LEFT INTO THIRD AVENUE, PROCEED INTO ALEXANDER MAIN TAXI RANK, OFFLOAD ONLY, PROCEED AND TURN RIGHT INTO THIRD AVENUE, PROCEED AND TURN LEFT INTO OLD PRETORIA MAIN ROAD, PROCEED AND TURN RIGHT INTO M85 (ARTRIGHT DRIVE), PROCEED AND TURN LEFT INTO KATHERINE AVENUE, TURN RIGHT SANDTON CITY MAIN TAXI RANK, OFFLOAD AND LOAD.

RETURN BACK USING SAME ROUTE.

7.1.1.4 DENNEBOOM/MAMELODI EAST TAXI RANK (Origin), WONDERBOOM STATION/WONDERPARK/ROSSLYN (Destination) - GPTSHMATA1931(1001MY1000N800052124)FROM DENNEBOOM/MAMELODI EAST TAXI RANK LOAD, INTO TSAMAYA ROAD PROCEED AND JOIN STORMVOEL PROCEED TURN RIGHT INTO N1 TO PIETERSBURG PROCEED TURN LEFT INTO ZAMBESI DRIVE PROCEED PASS KOLONADE, SINOVILLE PROCEED AND TURN RIGHT INTO LAVENDER ROAD, TURN LEFT INTO ONDERSTEPOORT ROAD TURN LEFT INTO M1 TO PRETORIA PROCEED UPTO WONDERBOOM STATION DROP OFF AND LOAD, TURN RIGHT INTO RACHEL DE BEER STREET PROCEED PASS THERESA PARK DROP OFF, PROCEED ON RACHEL DE BEER, PROCEED AND JOIN BRITS ROAD, CROSS OVER (R80) MABOPANE HIGHWAY TURN RIGHT INTO HEINRICH AVENUE TURN RIGHT INTO WONDERPARK SHOPPING CENTRE DROP OFF AND LOAD, FROM WONDERPARK SHOPPING CENTRE TURN LEFT INTO HEINRICH AVENUE TURN LEFT INTO BRITS ROAD PROCEED AND TURN LEFT INTO R80 MABOPANE HIGHWAY PROCEED UNTIL AT ROSSLYN OFF RAMP TURN LEFT INTO BRITS ROAD PROCEED AND JOIN ROSSLYN ROAD INTO ROSSLYN SHOPPING CENTRE DROP OFF AND LOAD, RETURN BACK SAME ROUTE TO WONDERBOOM STATION, TURN RIGHT INTO ONDERSTEPOORT ROAD PROCEED AND TURN RIGHT INTO LAVENDER ROAD PROCEED AND TURN LEFT INTO ZAMBESI ROAD PROCEED, PASS SINOVILLE, PASS KOLONADE PROCEED AND TURN RIGHT INTO N1 SOUTH PROCEED AND TURN LEFT INTO STORNVOEL / MAMELODI OFF RAMP PROCEED AND TURN LEFT STORMVOEL ROAD TURN RIGHT INTO MASAKHANE ROAD TURN RIGHT INTO ZASM STREET, TURN RIGHT INTO DENNEBOOM STATION DROP OFF.

7.1.1.4 DENNEBOOM/MAMELODI EAST TAXI RANK (Origin), TEMBISA OAKMOOR TAXI RANK (Destination) -GPTSHMATA1932A1(1001MY1001MK10052127)FROM DENNEBOOM/MAMELODI EAST TAXI RANK LOAD, PROCEED AND JOIN MASAKHANE ROAD, PROCEED AND JOIN WATLOO ROAD, PROCEED AND JOIN WATER MEYER ROAD, TURN RIGHT INTO N4 WEST, PROCEED AND TURN LEFT INTO N1 SOUTH, PROCEED TURN LEFT INTO BOTHA AVENUE, DROP OFF AT IRENE STATION, PROCEED AND JOIN IRENE ROAD, PROCEED STRAIGHT UNTIL AT OLIFANTS FONTEIN ROAD DROP OFF, PROCEED AND PASS TEMBISA HOSPITAL DROP OFF, PROCEED AND JOIN BRIAN MAZIBUKO STREET, PROCEED STRAIGHT INTO TEMBISA OAKMOOR TAXI RANK DROP OFF AND LOAD.

RETURN BACK THE SAME ROUTE.

7.1.1.4 DENNEBOOM/MAMELODI EAST TAXI RANK (Origin), WONDERBOOM STATION/WONDERPARK/ROSSLYN (Destination) - GPTSHMATA1931A1(1001MY1000N900052125)FROM DENNEBOOM/MAMELODI EAST TAXI RANK LOAD, INTO TSAMAYA ROAD PROCEED AND JOIN STORMVOEL PROCEED TURN RIGHT INTO N1 TO PIETERSBURG PROCEED TURN LEFT INTO ZAMBESI DRIVE PROCEED PASS KOLONADE, SINOVILLE PROCEED AND TURN RIGHT INTO LAVENDER ROAD, TURN LEFT INTO ONDERSTEPOORT, PROCEED AND PASS AKASIA, PROCEED AND JOIN BRITS ROAD PROCEED AND JOIN ROSSELYN ROAD, PROCEED STRAIGHT INTO ROSSLYN TAXI RANK DROP OFF AND LOAD.

RETURN BACK THE SAME ROUTE. DROP OFF AND LOAD.

7.1.1.4 DENNEBOOM STATION MAIN TAXI RANK (Origin), EKANGALA TEMPORARY ALLOCATED TAXI RANK (Destination) - GPTSHMATA1929(1001MY1201D410052123)FROM DENNEBOOM STATION LOAD, TURN RIGHT INTO TSAMAYA ROAD, PROCEED AND TURN LEFT INTO BAVIAAN ROAD,PROCEED AND RIGHT INTO CULLINAN ROAD, PROCEED AND PASS CULLINAN SHOPPING CENTRE, PROCEED AND TURN LEFT INTO BRONKORSPRUIT ROAD, PROCEED AND TURN RIGHT INTO EKANGALA TAXI RANK, OFFLOAD AND LOAD.

RETURN SAME ROUTE

7.1.1.4 DENNEBOOM/MAMELODI EAST TAXI RANK (Origin), TEMBISA OAKMOOR TAXI RANK (Destination) -GPTSHMATA1932(1001MY1001MK10052126)FROM DENNEBOOM/MAMELODI EAST TAXI RANK LOAD, PROCEED AND JOIN MASAKHANE ROAD, PROCEED AND JOIN WATLOO ROAD, PROCEED AND JOIN WATER MEYER ROAD, TURN RIGHT INTO N4 WEST, PROCEED AND TURN LEFT INTO N1 SOUTH, PROCEED TURN LEFT INTO JAN SMUTS OFF RAMP (R21) PROCEED AND TURN LEFT INTO OLIFANTSFONTEIN OFF RAMP, TURN RIGHT OLD KEMPTON PARK ROAD DROP OFF, PROCEED STRAIGHT AND TURN LEFT INTO OLD KEMPTON PARK DROP OFF ROAD, TURN RIGHT INTO TEMBISA SOUTH ROAD DROP OFF, PROCEED AND TURN LEFT INTO BRIAN MAZIBUKO STREET DROP OFF, PROCEED STRAIGHT INTO TEMBISA OAKMOOR TAXI RANK DROP OFF AND LOAD.

RETURN BACK THE SAME ROUTE.

7.1.1.4 DENNEBOOM STATION MAIN TAXI RANK (Origin), NELLMAPIUS\EXT1,2,3,4 (Destination) -GPTSHMATA1916(1001MY1001PO00052312)FROM DENNEBOOM STATION MAIN TAXI RANK .TURN LEFT INTO MASAKHANE ROAD,JOIN SIMON VERMOOTEN ROAD,DROP OFF AND LOAD,TURN LEFT INTO PRETORIA ROAD,TURN LEFT INTO LOV DRIVE AVENUE INTO NELLMAPIUS. DROP OFF AND LOAD.

RETURN BACK THE SAME ROUTES.

 7.1.1.4 DENNEBOOM/MAMELODI EAST TAXI RANK (Origin), SOSHANGUVE (SOSHANGUVE) (Destination) -GPTSH(MATA)1936A(1001QA1000MW00170899)From Denneboom Taxi Rank in Mamelodi via Stormvoel Road into N1 High way join to Bakwena Platinum Road- join Mabopane High Way (R80) – join Commissioner Street- proceed and turn right into Buitekant Street – proceed and turn left into Rietgat Taxi Rank and back to Mamelodi using the same route off loading only.
 From Rietgat Taxi rank in Soshanguve- turn right into Buitekant Street- proceed into Commissioner Street – join Mabopane High Way (R80) join Bakwena Platinum Road join N1 High Way into Stormvoel Road turn right into

Denneboom Taxi rank off loading only and return back to Soshanguve using the same route.

ALTERNATIVE ROUTE

From Denneboom Taxi Rank in Mamelodi turn left into Stormvoel road, proceed with Stormvoel road, turn right into N1 Pietersburg High Way proceed and turn left into Walmanstal R163 road proceed and turn right into Hammanskraal R101 road, turn right into Rooival R101 road proceed and turn right into Soutpans M35 road, proceed and turn left into Soshanguve road and turn right into Commissioner road proceed and turn right into Buitekant Street proceed and turn left into Rietgat Taxi Rank in Soshanguve and return using the same route(back to denneboom taxi rank) in Mamelodi.

- 7.1.1.4 MAMELODI EAST TEMPORARY ALLOCATED TAXI RANK (Origin), ROSSLYN MAIN TAXI RANK (Destination) -GPTSH(MATA)1931A1(10024D1001Q600170903)From Mamelodi East informal Taxi Rank join Baviaan Road proceed and turn left into Zambezi/ cullinan Road proceed, drop and load at Baviaanspoort, kameeldrift, Zambezi Shopping mall, kolonade, Sinoville proceed and turn right into Lavender road, turn left into Onderstepoort, proceed and pass Akasia proceed and join Brits Road proceed and join Rosslyn road proceed and turn left into Rosslyn Shopping Centre proceed and turn left into Rosslyn Taxi Rank drop and load all the way.
- 7.1.1.4 DENNEBOOM STATION MAIN TAXI RANK (Origin), Ga-Kgapane (Duiwelskloof) (Destination) -GPTSH(MATA)1939(1001MY1208Q810278267)DENNEBOOM /MAMELODI EAST TAXI RANK. GA-KGAPANE MAIN TAXI RANK FROM DENNEBOOM/MAMELODI EAST TAXI RANK, LOAD, TURN LEFT INTO TSAMAYA ROAD, PROCEED STRAIGHT AND JOIN STORMVOEL ROAD, TURN RIGHT INTO N1 NORTH, OFFRAMP INTO TZANEEN ROAD, PROCEED AND PASS PIETERSBURG, TURN RIGHT INTO SOLOMON DALE ROAD, PROCEED AND PASS MOEKETSI RAILWAY STATION, JOIN DUIWELKLOOF ROAD, TURN LEFT INTO MODJADJI DRIVE , TURN LEFT INTO GA-KGAPANE MAIN TAXI RANK. OFF-LOAD AND LOAD. RETURN BACK SAME ROUTE TO DENNEBOOM /MAMELODI EAST TAXI RANK.

1) AOGPGP0127942 2) MZAMANE PIET BALOYI 731105	,
3	BRONKHORSTSPRUIT, TSHWANE, 1026 GREATER
	BRONKHORSTSPRUIT TAXI ASSOCIATION
4) not available New OL	5) 1 x 15 (Seating)
6)	Gazette Number: GPGTSHW925 (22 Aug 2019)
•	

7.1.) Proposed List of Routes

7.1.1.) Minibus taxi-type service

7.1.1.1. BRONKHORSPRUIT MAIN TAXI RANK (Origin), Benoni Taxi Rank (Destination) -GPTSH(GBTA)0101(1002081000XP10056562)FROM BRONKHORSPRUIT MAIN TAXI RANK, LOAD, TURN LEFT INTO CHURCH STREET, TURN RIGHT INTO R25, PROCEED STRAIGHT INTO R51, PROCEED INTO SNAKE ROAD, TURN RIGHT INTO VOORTREKKER ROAD, TURN LEFT INTO HARPER STREET, TURN LEFT INTO LIVEPOOL STREET, TURN RIGHT INTO LOTON STREET, TURN RIGHT INTO BENONI STATION ALONG THE ROUTE DROP OFF,

RETURN BACK USING THE SAME ROUTE.

- 7.1.1.2. BRONKHORSPRUIT MAIN TAXI RANK (Origin), KAALFONTEIN MAIN TAXI RANK (Destination) -GPTSH(GBTA)0102(10020810020700056563)FROM BRONKHORSPRUIT MAIN TAXI RANK, LOAD, TURN LEFT INTO CHURCH STREET,TURN RIGHT INTO R25,PROCEED STRAIGHT TOBABSFONTEIN FOR-WAY STOP,TURN RIGHT INTO R50,TURN LEFT INTO R25,PROCEED STRAIGHT INTO OLD PRETORIA ROAD,TURN RIGHT INTO KAALKFONTEIN STATION,DROP OFF AND LOAD. RETURN BACK USING THE SAME ROUTE.
- 7.1.1.3. RETHABISENG MAIN TAXI RANK (Origin), BRONKHORSPRUIT MAIN TAXI RANK (Destination) -GPTSH(GBTA)0103(10020910020800056564)FROM RETHABISENG MAIN TAXI RANK, LOAD, TURN LEFT JOIN R568 DROP OFF AND LOAD,PROCEED STRAIGHT,TURN LEFT JOIN R104,DROP OFF AND LOAD,PROCEED STRAIGHT INTO CATHY STREET,DROP OFF AND LOAD TURN LEFT INTO DELAREY STREET,DROP OFF AND LOAD,TURN LEFT INTO LANHAM STREET,DROP OFF AND LOAD,TURN LEFT INTO SHORT STREET,TURN RIGHT ENTER BRONKHORSPRUIT MAIN TAXI RANK.

RETURN:

FROMBRONKHORSPRUIT MAIN TAXI RANK, LOAD, TURN LEFT JOIN LANHAM STREET, PROCEED STRAIGHT JOIN R513, TURN RIGHT JOIN R568, DROP OFF AND LOAD, PROCEED STRAIGHT AND TURN RIGHT INTO RETHABISENG STREE, PROCEED AND ENTER RETHABISENG MAIN TAXI RANK, DROP OFF AND LOAD.

7.1.1.4. ZITHOBENI MAIN TAXI RANK (Origin), BRONKHORSPRUIT MAIN TAXI RANK (Destination) -GPTSH(GBTA)0104(10020A10020800056566)FROM ZITHOBENI MAIN TAXI RANK, LOAD, TURN LEFT INTO NDALA STREET, TURN RIGHT INTO R2442 TURN RIGHT INTOR513,PROCEED TO LANHAM STREET,DROP OFF AND LOAD, TURN RIGHT INTO CHARLES STREET,TURN LEFT INTO GRUGER STREET DROP OFF AND LOAD,TURN LEFT INTO BOTHA STREET, TURN RIGHT INTO LANHAM DROP OFF AND LOAD, TURN RIGHT INTO DELAREY STREET, DROP OFF AND LOAD, TURN RIGHT INTO CATHY STREET,DROP OFF AND LOAD,TURN LEFT INTO

GENERAL LOUISE BOTHA STREET, TURN RIGHT INTO CHURCH STREET, TURN LEFT INTO STORM STREET, DROP OFF AND LOAD, TURN RIGHT INTO OVBRO STREET, DROP OFF AND LOAD, TURN LEFT INTO CHURCH STREET, TURN LEFT INTO KRUGER STREET, TURN RIGHT INTO SHORT STREET, TURN LEFT ENTER BRONKHORSPRUIT MAIN TAXI RANK, DROP OFF AND LOAD,

RETURN:

FROM BRONKHORSPRUIT MAIN TAXI RANK, LOAD, TURN LEFT INTO LANHAM STREET, PROCEED STRAIGHT TURN LEFT INTO R2442, TURN RIGHT INTO MOTHIBE STREET, DROP OFF AND LOAD, RETURN BACK INTO MOTHIBE STREET, TURN RIGHT INTO MBONGANI STREET, TURN LEFT INTO MOLOTO STREET, DROP OFF AND LOAD, TURN LEFT INTO MOTHIBE DRIVE, DROP OFF AND LOAD, TURN RIGHT INTO NDALA STREET, DROP OFF AND LOAD, TURN LEFT INTO ZITHOBENI MAIN TAXI RANK.

7.1.1.5. BRONKHORSPRUIT MAIN TAXI RANK (Origin), CULLINAN MAIN TAXI RANK* (Destination) -GPTSH(GBTA)0105(10020810020F00056567)FROM BRONHORSPRUIT MAIN TAXI RANK, LOAD, TURN RIGHT INTO CHURCH STREET, TURN RIGHT INTO R25, TURN RIGHT INTO R50 DROP OFF AND LOAD, TURN LEFT INTO R25, TURN LEFT INTO OLD PRETORIA ROAD, TURN RIGHT INTO KAALFONTEIN STATION,DROP OFF AND LOAD,

RETURN BACK USING THE SAME ROUTE

7.1.1.6. BRONKHORSPRUIT MAIN TAXI RANK (Origin), PRETORIA MAIN TAXI (Destination) -GPTSH(GBTA)0106(10020810020E00056568)FROM BRONKHORSPRUIT MAIN TAXI RANK, LOAD, TURN RIGHT INTO CHURCH STREET, TURN LEFT INTO KRUGE STREET, TURN RIGHT INTO CHURCH STREETTURN RIGHT INTO BETRIX STREET, TURN LEFT INTO SOUTPAN ROAD, TURN RIGHT INTO PRETORIA DOCTOR SAVAGE MAIN TAXI RANK, DROP OFF AND LOAD.

RETURN:

FROM PRETORIA DOCTOR SAVAGE MAIN TAXI RANK, LOAD, TURN LEFT INTO BLOED STREET, TURN RIGHT INTO NELSON MANDELA DRIVE, TURN LEFT INTO CHURCH STREET, TURN LEFT INTO KRUGER STREET, AND TURN RIGHT INTO SHORT STREET, TURN LEFT ENTER BRONKHORSPRUIT MAIN TAXI TANK.

7.1.1.7. BRONKHORSPRUIT (Origin), GROBLERSDAL TAXI RANK* (Destination) -GPTSH(GBTA)0107(10020C10020D00056569)FROM BRONKHORSPRUIT MAIN TAXI RANK, LOAD, TURN LEFT INTO CHURCH STREET, TURN LEFT INTO R25 PROCEED STRAIGHT, TURN RIGHT INTO R54, JOIN VOORTREKKER STREET, TURN RIGHT INTO KLIP STREET, TURN RIGHT AND ENTER GROBLERSDAL MAIN TAXI RANK, DROP OFF AND LOAD, RETURN

BACK USING THE SAME ROUTE.

7.1.1.8. BRONKHORSPRUIT MAIN TAXI RANK (Origin), DELMAS MAIN TAXI RANK* (Destination) -GPTSH(GBTA)0108(10020810020B00056570)FROM BRONKHORSPRUIT MAIN TAXI RANK LOAD TURN LEFT INTO CHURCH STREET,TURN RIGHT INTO R25,TURN LEFT INTO R42,TURN LEFT INTO VANDER-WALT STREET,TURN LEFT INTO FIRST AVENUE STREET,TURN RIGHT INTO SAREL SELAS STREET,TURN RIGHT INTO DELAMS MAIN TAXI RANK, DROP OFF AND LOAD,

RETURN BACK THE SAME ROUTE.

7.1.1.9. BRONKHORSPRUIT MAIN TAXI RANK (Origin), DENNILTON MAIN TAXI RANK* (Destination) -GPTSH(GBTA)0109(10020810020G00056576)FROM BRONKHORSPRUIT MAIN TAXI RANK, LOAD, TURN LEFT INTO CHURCH STREET, TURN LEFT INTO R25, PROCEED TO SOKHULUMI DROP OFF AND LOAD, PROCEED STRAIGHT INTO VERINA TAXI RANK, DROP OFF ONLY, TURN RIGHT AND ENTER DENNILTON, LOAD AND OFFLOAD.

RETURN BACK THE SAME ROUTE.

7.1.1.1 BRONKHORSPRUIT MAIN TAXI RANK (Origin), KWAMHLANGA MAIN TAXI RANK* (Destination) -GPTSH(GBTA)0110(10020810020H00056577)FROM BRONKHORSPRUITT MAIN TAXI RANK,LOAD TUN LEFT INTO R513,PROCEED STRAIGHT AND TURN RIGHT INTO R568 PROCEED STRAIGHT INTO KWAMHLANGA MAIN TAXI RANK DROP OFF AND LOAD

RETURN BACK USING THE SAME ROUTE.

7.1.1.1 BRONKHORSPRUIT MAIN TAXI RANK (Origin), WITBANK MAIN TAXI RANK* (Destination) -

GPTSH(GBTA)0111(10020810020100056578)FROM BRONKHORSPRUIT MAIN TAXI RANK, LOAD, TURN LEFT INTO CHURCH STREET, TURN RIGHT INTO R25, TURN LEFT JOIN N4 PROCEED STRAIGHT, TURN LEFT INTO EDDIE STREET, TURN RIGHT ENTER WITBANK MAIN TAXI RANK, DROP OFF AND LOAD

RETURN BACK THE SAME ROUTE

1) AOGPGP0127942 2) SG NGWASE 7303135442086	3) 54 MPHO SECTION, TEMBISA, EKURHULENI, 1628
6	PRETORIA LONG DISTANCE TAXI ASSOCIATION
4) not available New OL6)	5) 1 x 21 (Seating) Gazette Number: GPGTSHW925 (22 Aug 2019)

7.1.) Proposed List of Routes

7.1.1.) Minibus taxi-type service

7.1.1.1. DENNEBOOM STATION MAIN TAXI RANK (Origin), polokwane (Destination) -GPTSH(PLDTA)2602(1001MY5100P710153032)FROM DENNEBOOM TAXI RANK TURN LEFT INTO TSAMAYA ROAD, PROCEED AND JOIN STORMVOEL, TURN RIGHT INTO N1, PROCEED STRAIGHT AND TURN LEFT INTO NABOOMSPRUIT R101, OFF LOAD ONLY, PROCEED INTO MOKOPANE, OFF LOAD ONLY, PROCEED STRAIGHT AND ENTER GROBBLER STREET, TURN LEFT INTO CHURCH STREET, OFF LOAD AT DEVINISH STREET, PROCEED AND TURN LEFT INTO ELXESIOR STREET, TURN LEFT INTO PRES. KRUGER STREET, AND PROCEED AND TURN RIGHT INTO PICK N PAY TAXI RANK, OFF LOAD AND LOAD. RETURN BACK THE SAME WAY.

7.1.1.2. BOSMAN STATION TAXI RANK (Origin), polokwane (Destination) -GPTSH(PLDTA)2603(1001PF5100P710153034)FROM BOSMAN STATION TAXI RANK LOAD, TURN RIGHT INTO JACOB MARE STREET, TURN LEFT INTO BOSMAN STREET, TURN RIGHT INTO SCHOEMAN STREET, TURN LEFT AND PROCEED STRAIGHT INTO N4 AND TURN LEFT INTO N1 NORTH, OFF RAMP R102 INTO MOKGOPONG, PROCEED STRAIGHT INTO MOKOPANE, PROCEED STRAIGHT INTO N1 NORTH , OFF RAMP INTO R71, PASS BOYNE TO HANNESBURG, PROCEED STRAIGHT INTO MAKGOBASKLOOF, PROCEED STRAIGHT INTO TZANEEN AND TURN LEFT INTO AGATTA STREET, TURN RIGHT INTO CLAUDE WHEATLEY STREET, TURN RIGHT INTO PICK'N PAY PUSELA TAXI RANK OFF LOAD AND LOAD AND RETURN BACK SAME ROUTE THROUGH GEORGES VALLEY AND RETURN BACK TO BOSMAN STATION TAXI RANK.

7.1.1.3. PRETORIA STATION MAIN TAXI RANK (Origin), polokwane (Destination) -

GPTSH(PLDTA)2601(1001RO5100P710153036)FROM PRETORIA STATION/DAIRY MALL TAXI RANK, LOAD, PROCEED INTO BOSMAN STREET, TURN RIGHT INTO SCHOEMAN STREET, PROCEED STRAIGHT AND ENTER INTO N4, TURN LEFT INTO N1, PROCEED STRAIGHT AND TURN LEFT INTO NABOOMSPRUIT R101, OFF LOAD ONLY, PROCEED INTO MOKOPANE, OFF LOAD ONLY, PROCEED STRAIGHT AND ENTER GROBBLER STREET, TURN LEFT INTO CHURCH STREET, OFF LOAD AT DEVINISH STREET, PROCEED AND TURN LEFT INTO ELXESIOR STREET, TURN LEFT INTO PRES. KRUGER STREET, AND PROCEED AND TURN RIGHT INTO PICK N PAY TAXI RANK, OFF LOAD AND LOAD. RETURN BACK THE SAME WAY.

ALTERNATIVE A:

FROM PRETORIA STATION/DAIRY MALL TAXI RANK, LOAD, PROCEED INTO BOSMAN STREET, TURN RIGHT INTO SCHOEMAN STREET, PROCEED STRAIGHT AND ENTER INTO N4, TURN LEFT INTO N1, PROCEED STRAIGHT AND ENTER GROBBLER STREET, TURN LEFT INTO CHURCH STREET, OFF LOAD AT DEVINISH STREET, PROCEED AND TURN LEFT INTO ELXESIOR STREET, TURN LEFT INTO PRES. KRUGER STREET, AND PROCEED AND TURN RIGHT INTO PICK N PAY TAXI RANK, OFF LOAD AND LOAD. RETURNS BACK THE SAME WAY. RETURN ROUTE : FROM PICK'N' PAY TAXI RANK IN KRUGER STREET TURN RIGHT INTO MBEKI STREET PROCEED STRAIGHT INTO N1, TURN LEFT INTI R101, PASS MOKOPANE, PASS MOKGOPONG, TURN RIGHT INTO N1 SOUTH, OFF RAMP AT EAST LYN ,OFF LOAD, TURN RIGHT INTO STORMVOEL TURN LEFT INTO C.R.SWART TURN RIGHT INTO SOUTPAN STREET, PROCEED STRAIGHT INTO BLOED STREET OFF LOAD, TURN LEFT INTO ANDRIES STREET TURN LEFT INTO SCHEIDING STREET, TURN RIGHT INTO BOSMAN STREET ANDTURN LEFT INTO DAIRY MALL TAXI RANK OFF LOAD AND LOAD.

7.1.1.4. BOSMAN STATION TAXI RANK (Origin), Tzaneen (Tzaneen) (Destination) - GPTSH (PLDTA)2604(1001PF5208Q010153037)FROM BOSMAN STATION TAXI RANK LOAD, TURN RIGHT INTO JACOB MARE STREET, TURN LEFT INTO BOSMAN STREET, TURN RIGHT INTO SCHOEMAN STREET, TURN LEFT AND PROCEED STRAIGHT INTO N4 AND TURN LEFT INTO N1 NORTH, OFF RAMP R102 INTO MOKGOPONG, PROCEED STRAIGHT INTO MOKOPANE, PROCEED STRAIGHT INTO N1 NORTH , OFF RAMP INTO R71, PASS BOYNE TO HANNESBURG, PROCEED STRAIGHT INTO MAKGOBASKLOOF, PROCEED STRAIGHT INTO TZANEEN AND TURN LEFT INTO AGATTA STREET, TURN RIGHT INTO CLAUDE WHEATLEY STREET, TURN RIGHT INTO PICK'N PAY PUSELA TAXI RANK OFF LOAD AND LOAD AND RETURN BACK SAME ROUTE THROUGH GEORGES VALLEY AND RETURN BACK TO BOSMAN STATION TAXI RANK.

7.1.1.5. BOSMAN STATION TAXI RANK (Origin), Apel (Fetakgomo Rural) (Destination) -

GPTSH(PLDTA)2605(1001PF5208YE10153115)2602 FROM BOSMAN STATION TAXI RANK LOAD, TURN LEFT INTO BOSMAN STREET TURN RIGHT INTO SCHOEMA STREET PTOCEED STRAIGHT AND ENTER N4, TURN LEFT INTO N1,OFF RAMP AT ZAMBEZI TOLL PLAZA , TURN RIGHT INTO ZAMBEZI , TURN LEFT INTO MOLOTO ROAD,R573, PROCEED STRAIGHT INTO MARBLE HALL, PASS ARABIRE DAM INTO TOMPIE SELEKA STREET OFF LOAD TURN LEFT INTO APEL CROSS, PROCEED STRAIGHT INTO TSWAING OFF LOAD, PROCEED STRAIGHT BINTO APEL TAXI RANK OFF LOAD AND LOAD AND RETURN BACK SAME ROUTE TO BOSMAN TAXI RANK.

1) AOGPGP0127943 2) PL KABINI 531226540508	8 3) P O BOX 6288, PRETORIA, TSHWANE, 0001
6	PADNATO LOCAL TAXI ASSOCIATION
4) not available New OL6)	5) 1 x 15 (Seating) Gazette Number: GPGTSHW925 (22 Aug 2019)

7.1.) Proposed List of Routes

7.1.1.) Minibus taxi-type service

7.1.1.1. MARABASTAD MAIN TAXI RANK (Origin), DIE BEINES TEMPORARY ALLOCATED RANK (Destination) -GPTSH(PLTA)2401(1001IF1001UH00055103)FROM MARABASTAD TAXI RANK,LOAD, PROCEED AND TURN RIGHT INTO BLOED STREET, TURN RIGHT INTO DF MALAN ROAD, TURN LEFT INTO VAN DER HOF STREET, TURN RIGHT INTO BANADES STREET, DROP OFF AND LOAD, TURN RIGHT INTO VAN DER HOF ROAD, TURN RIGHT INTO HENDRECKS STREET, PROCEED TO SAREL STREET, PROCEED STRAIGHT TO BEVERLY STREET, OFLOAD AND LOAD, PROCEED AND TURN RIGHT INTO ALFRED BOEYES AND HALTMANN AVENUE, PROCEED AND TURN RIGHT INTO KENNETH STREET, PROCEED STRAIGHT INTO RIETFONTEIN ROAD,OFFLOAD AND LAOD, TURN LEFT INTO SWARTSPRUIT STREET, OFFLOAD AND LOAD, PROCEED TO VAN DER HOFF ROAD, PROCEED AND TURN RIGHT INTO DE BEINES, OFFLOAD AND LOAD.

RETURN BACK TO MARABASTAD MAIN TAXI RANK WITH THE SAME ROUTE.

- 7.1.1.2. PRETORIA BLOED STREET RETAIL PARK MAIN TAXI RANK (Origin), DIE BEINES TEMPORARY ALLOCATED RANK (Destination) - GPTSH(PLTA)2402(1001MX1001UH00055104)FROM PRETORIA BLOED MAIN TAXI RANK, TURN RIGHT INTO POTGITER STREET, DROP OFF AND LOAD, JOIN MOGUL STREET, TURN LEFT INTO JERUSALEM STREET, TURN RIGHT INTO BLOED STREET, PROCEED STRAIGHT INTO DF MALAN ROAD, TURN LEFT INTO STAATSARTILLIERE STREET, TURN RIGHT INTO TECHNIKON STREET, DROP OFF AND LOAD, TURN LEFT INTO STYTZE WIERDER STREET, TURN RIGHT INTO MOKEL STREET, JOIN JAN HEUIKELMANN ROAD, DROP OFF AND LOAD, TURN RIGHT INTO BREMER STREET,TURN LEFT INTO VANDERHOFF STREET,TURN RIGHT INTO HORSNEK ROAD,TURN LEFT INTO RIEDFONTEIN ROAD,TURN LEFT INTO SWARTSPRIUT ROAD,TURN LEFT INTO VANDERHOFF ROAD,ENTER DIE BEINES TEMPORARY ALLOCATED RANK ,DROP OFF AND LOAD, RETURN BACK USING THE SAME ROUTE.
- 7.1.1.3. PRETORIA BLOED STREET RETAIL PARK MAIN TAXI RANK (Origin), PRETORIA STATION MAIN TAXI RANK (Destination) GPTSH(PLTA)2403(1001MX1001RO00055105)FROM PRETORIA BLOED MAIN TAXI RANK, TURN LEFT INTO ANDRIES STREET, TURN RIGHT INTO SCHEIDEN STREET, DROP OFF, TURN RIGHT INTO BOSMAN STREET, PROCEED AND ENTER PRETORIA STATION MAIN TAXI RANK, DROP OFF ONLY,

RETURN

FROM PRETORIA STATION MAIN TAXI RANK, PROCEED INTO BOSMAN STREETJOIN BOOM STREET, TURN RIGHT INTO BLOED STREET AND ENTER BLOED STREET, RETURN BACK TO THE PRETORIA BLOED RETAIL PARK MAIN TAXI RANK.

 AOGPGP01279 	44 2) MJ MNGUNI 5703285749085	3) 796 BL
3		Soshar
4) not available	New OL	5) 1 x 15 (
6)		Gazette N

 3) 796 BLOCK DD, SOSHANGUVE, PRETORIA, 0152 Soshanguve Taxi Owners Association
 5) 1 x 15 (Seating)

Gazette Number: GPGTSHW925 (22 Aug 2019)

7.1.) Proposed List of Routes

7.1.1.) Minibus taxi-type service

7.1.1.1. SOSHANGUVE TRANSFER TEMPORARY TAXI RANK (Origin), WINTERVELD CHECKERS SHOPPING CENTRE (Destination) - GPTSHSOTOA3602(10010M12056F00052053)FROM SOSHANGUVE TRANSFER TEMPORARY TAXI RANK, LOAD, PROCEED STRAIGHT INTO COMMISSIONER STREET, OFFLOAD AND LOAD, PROCEED TO WALTER, OFFLOAD AND LOAD,PROCEED ALONG BLOCK E AND LEWATE POLICE STATION, OFFLOAD AND LOAD, PROCEED TO MAGATOE, OFFLOAD AND LOAD, PROCEED INTO CHECKERS SHOPPING CENTRE,

OFFLOAD AND LOAD.

RETURN BACK USING THE SAME ROUTE.

7.1.1.2. SOSHANGUVE RIETGAT MAIN TAXI RANK (Origin), GA-RANKUWA GEORGE MUKHARI HOSPITAL TAXI RANK (Destination) - GPTSHSOTOA3603(1000MW1000MP00051941)FROM SOSHANGUVE TRANSFER TAXI RANK, LOAD, PROCEED INTO COMMISSIONER STREET, PASS BUITEKANT STREET, PROCEED AND TURN LEFT AT WALTER'S GARAGE, LOAD AND OFFLOAD ALL THE WAY, TURN LEFT INTO LOVEDAY STREET, TURN RIGHT IN BETWEEN BLOCK C AND UX, PROCEED AND TURN LEFT INTO LUCAS MANGOPE HIGHWAY, PROCEED STRAIGHT INTO ZONE 16, PROCEED AND TURN LEFT INTO ZONE 1, TURN LEFT INTO GA-RANKUWA GEORGE MUKHARI HOSPITAL TAXI RANK, OFFLOAD AND LOAD.

RETURN BACK USING THE SAME ROUTE.....UP UNTIL SOSHANGUVE TRANSFER TEMPORARY TAXI RANK.

7.1.1.3. SOSHANGUVE RIETGAT MAIN TAXI RANK (Origin), GA-RANKUWA GEORGE MUKHARI HOSPITAL TAXI RANK (Destination) - GPTSHSOTOA3604(1000MW1000MP00051942)FROM SOSHANGUVE TRANSFER TAXI RANK, LOAD, TURN RIGHT INTO BUITEKANT STREET,TURN RIGHT INTO RUTH FIRST STREET, LEFT INTO M17, PROCEED STRAIGHT BETWEEN BLOCK TT AND EXT 1, PASS M20, PROCEED STRAIGHT BETWEEN EXT 8 AND 11, AND FUTURE EXT 15, OFFLOAD AND LOAD ALL THE WAY, TURN RIGHT INTO GA-RANKUWA/ GEORGE MUKHARI HOSPITAL TAXI RANK, OFFLOAD AND LOAD.

RETURN BACK THE SAME ROUTE ... UP UNTIL SOSHANGUVE RIETGAT MAIN TAXI RANK.

7.1.1.4. SOSHANGUVE RIETGAT MAIN TAXI RANK (Origin), PRETORIA BLOED STREET MAIN TAXI RANK (Destination) -GPTSHSOTOA3601(1000MW1001FJ00051943)FROM SOSHANGUVE RIETGART MAIN TAXI RANK, LOAD, TURN RIGHT INTO BUITEKANT STREET, PROCEED AND TURN LEFT INTO COMMISSIONER STREET, LOAD, PROCEED INTO R80, PROCEED AND WONDERPARK SHOPPING COMPLEX, PROCEED AND TURN RIGHT INTO D.F MALAN ROAD, LOAD AND OFFLOD, TURN LEFT INTO BOOM STREET, LOAD AND OFFLOAD, PROCEED AND TURN RIGHT INTO SCHUBBART STREET, LOAD AND OFFLOAD, TURN LEFT INTO VERMUELEN STREET, OFFLOAD AND LOAD, TURN LEFT INTO DU TOIT STREET, OFFLOAD AND LOAD, TURN RIGHT INTO BLOED STREET MAIN TAXI RANK. DROP OFF AND LOAD.

RETURN ROUTE

FROM PRETORIA BLOED STREET MAIN TAXI RANK, LOAD, TURN RIGHT INTO BLOED STREET, RIGHT INTO D.F. MALAN, PROCEED ON THE SAME ROUTE AS TAKEN ON FORWARD JOURNEY.

7.1.1.5. SOSHANGUVE RIETGAT MAIN TAXI RANK (Origin), PRETORIA BLOED STREET MAIN TAXI RANK (Destination) GPTSHSOTOA3601A4(1000MW1001MX00051945)FROM SOSHANGUVE REIGART MAIN TAXI RANK, LOAD, TURN LEFT INTO BUITEKANT STREET, PROCEED TO BLOCK BB, OFF LOAD AND LOAD, PROCEED TO BLOCK FF, LOAD AND OFF LOAD, PROCEED TO BLOCK NN, OFFLOAD AND LOAD, PROCEED TO BLOCK GG AND LL, OFFLOAD AND LOAD, PROCEED AND PASS MANGOPE HIGHWAY, PROCEED TO BLOCK JJ AND HH, LOAD AND OFFLOAD, PROCEED STRAIGHT BETWEEN APLA AND BLOCK HH, OFFLOAD AND LOAD, PROCEED STRAIGHT ALONGSIDE BLOCK HH AND ACA JOE, OFFLOAD AND LOAD, PROCEED TO KOPANONG POLICE STATION, OFFLOAD AND LOAD, PROCEED STRAIGHT ALONG BLOCK GG, OFFLOAD AND LOAD, PROCEED ALONG BLOCK FF, OFFLOAD AND LOAD, PROCEED ALONG BLOCK BB AND BLOCK DD, OFFLOAD AND LOAD, PROCEED STRAIGHT BETWEEN BLOCK AA AND CC, OFFLOAD AND LOAD, PROCEED TO BLOCK G AND F, OFFLOAD AND LOAD, PROCEED BETWEEN BLOCK F ND H, OFFLOAD AND LOAD, TURN LEFT INTO TOTAL GARAGE, OFF LOAD AND LOAD, TURN LEFT INTO COMMISSIONER STREET, OFFLOAD AND LOAD, PROCEED TO TRANSFER TAXI RANK, OFFLOAD AND LOAD, TURN RIGHT INTO R80, PROCEED AND PASS WONDERPARK SHOPPING COMPLEX, PROCEED AND TURN RIGHT INTO D.F MALAN ROAD, LOAD AND OFFLOD, TURN LEFT INTO BOOM STREET, LOAD AND OFFLOAD. PROCEED AND TURN RIGHT INTO SCHUBBART STREET, LOAD AND OFFLOAD. TURN LEFT INTO VERMUELEN STREET, OFFLOAD AND LOAD, PROCEED STRAIGHT AND TURN LEFT INTO BEATRICE STREET, OFFLOAD AND LOAD, TURN LEFT INTO SOUTSPANBERG ROAD, OFFLOAD AND LOAD, PROCEED INTO DR SALVAGE ROAD, TURN RIGHT INTO BLOED STREET, PROCEED AND TURN RIGHT INTO PRETORIA BLOED STREET MAIN TAXI RANK OFF LOAD AND LOAD.

RETURN ROUTE:

FROM PRETORIA BLOED STREETMAIN TAXI RANK, LOAD, TURN RIGHT INTO BLOED STREET, PROCEED AND TURN RIGHT INTO DF MALAN DRIVE, PROCEED ON SAME ROUTE AS TAKEN WHEN COMING, UP TO RIETGAT TAXI RANK.

7.1.1.6. SOSHANGUVE RIETGAT MAIN TAXI RANK (Origin), PRETORIA BLOED STREET MAIN TAXI RANK (Destination) -GPTSHSOTOA3601A1(1000MW1001MX00051946)ALTERNATIVE ROUTE:A1 FROM MABOPANE STATION REITGART TAXI RANK, LOAD, TURN LEFT INTO BUITEKANT STREET, TURN RIGHT INTO MASHAMAITE FOURWAY STOP, PROCEED TO BLOCK BB AND FF, LOAD AND OFFLOAD, PROCEED TO BLOCK KK, LOAD AND OFFLOAD, TURN LEFT INTO SOUTPAN ROAD,LOAD AND OFFLOAD, PROCEED AND TURN RIGHT INTO SOSHANGUVE BLOCK T, LOAD AND OFFLOAD, PROCEED TO BLOCK V, LOAD AND

OFFLOAD, TURN RIGHT INTO LUCAS MANGOPE HIGHWAY, TURN LEFT INTO BLOCK W AND BLOCK S, PROCEED STRAIGHT BETWEEN BLOCK X AND BLOCK R, LOAD AND OFFLOAD, PROCEED TO BLOCK Y AND BLOCK P, LOAD AND OFFLOAD, TURN RIGHT BETWEEN BLOCK MM AND BLOCK P, LOAD AND OFFLOAD, TURN LEFT INTO M35 (SOUTPAN ROAD), LOAD AND OFFLOAD, PROCEED AND TURN LEFT INTO R566, LOAD AND OFFLOAD, TURN RIGHT INTO LAVENDER STREET, LOAD AND OFFLOAD, TURN LEFT INTO VOORTREKKER STREET, LOAD AND OFFLOAD, TURN RIGHT INTO DOCTOR SAVAGE ROAD, OFFLOAD AND LOAD, TURN RIGHT INTO PRETORIA BLOED STREET MAIN TAXI RANK. LOAD AND OFFLOAD.

RETURN ROUTE

FROM BLOED STREET MAIN TAXI RANK. LOAD, TURN RIGHT INTO BLOED STREET, TURN RIGHT INTO VAN DER WALT STREET, TURN RIGHT INTO BOOM STREET, TURN LEFT INTO DOCTOR SAVAGE STREET, CONTINUE ON SAME ROUTE AS TAKEN WHEN COMING LOADING AND OFFLOADING FROM THIS POINT.

7.1.1.7. SOSHANGUVE RIETGAT MAIN TAXI RANK (Origin), PRETORIA BLOED STREET MAIN TAXI RANK (Destination) -GPTSHSOTOA3601A3(1000MW1001MX00051947)ALTERNATIVE ROUTE: A3 FROM SOSHANGUVE RIETGAT MAIN TAXI RANK, LOAD, TURN RIGHT INTO BUITEKANT STREET, PROCEED AND PASS COMMISSIONER STREET, TURN RIGHT INTO RUTH FIRST STREET, OFFLOAD AND LOAD, TURN LEFT INTO M17, OFFLOAD AND LOAD, PROCEED AND TURN LEFT INTO M20, PROCEED TO BLOCK XX, LOAD AND OFFLOAD, AND TURN LEFT INTO R80, PROCEED AND TURN LEFT INTO BREMMER STREET, OFFLOAD ONLY, TURN LEFT INTO WILHELEM STREET, OFFLOAD ONLY, TURN LEFT INTO CLEREMONT STREET, OFFLOAD ONLY, TURN RIGHT INTO MOET STREET, OFFLOAD, TURN RIGHT INTO D.F MALAN STREET, OFFLOAD, TURN LEFT INTO BOOM STREET, OFFLOAD AND LOAD, PROCEED AND TURN RIGHT INTO BLOE STREET, PROCEED AND TURN RIGHT INTO BLOED STREET MAIN TAXI RANK, OFFLOAD AND LOAD.

RETURN ROUTE:

FORM PRETORIA BLOED STREET MAIN TAXI RANK, LOAD, TURN RIGHT INTO BLOED STREET, TURN RIGHT INTO D.F MALAN STREET,.....PROCEED ON THE SOME ROUTE AS TAKEN WHEN COMING, UP UNTIL SOSHANGUVE REITGAT MAIN TAXI RANK,

7.1.1.8. SOSHANGUVE RIETGAT MAIN TAXI RANK (Origin), PRETORIA BLOED STREET MAIN TAXI RANK (Destination) -GPTSHSOTOA3601A2(1000MW1001MX00051948)ALTERNATIVE ROUTE A2: FROM SOSHANGUVE RIETGAT MAIN TAXI RANK, LOAD, TURN RIGHT INTO BUITEKANT STREET, PROCEED AND PASS COMMISSIONER STREET, PROCEED ALONG SIDE BLOCK M, OFFLOAD AND LOAD, TURN RIGHT INTO RUTH FIRST, OFFLOAD AND LOAD, TURN LEFT INTO M17 CENTRAL HOUSE ROAD, OFF LOAD AND LOAD, PROCEEDAND TURN LEFT INTO M20 BETWEEN EXT.8 AND 3, PROCEED AND TURN RIGHT INTO M20, BETWEEN EXT.4,5, AND 9, PROCEED STRAIGHT INTO ROSSLYN, PASS R566 INTO DOREEN STREET, OFFLOAD AND LOAD, TURN LEFT INTO FIRST ROAD, TURN RIGHT INTO HENDRICH STREET, PROCEED AND ENTER WONERPARK SHOPPING COMPLEX, OFFLOAD AND LOAD, TURN LEFT INTO HENDRICH STREET, PROCEED AND TURN LEFT INTO R513. PROCEED STRAIGHT INTO PRETORIA NORTH. OFFLOAD AND LOAD. TURN LEFT DAN DE WIT NEL, OFFLOAD AND LOAD, TURN RIGHT INTO GERT MARITZ STREET, LOAD AND OFFLOAD, TURN LEFT INTO EMILY HOPHOUSE STREET, TURN RIGHT PRETORIA NORTH SHOPRITE CHECKERS TEMPORARY ALLOCATED TAXI RANK, OFFLOAD AND LOAD, TURN LEFT INTO FERT MARITZ STREET, TURN RIGHT INTO KOOS DE LA REY STREET, OFFLOAD AND LOAD, TURN LEFT INTO RACHEL DE BEER, PROCEED STRAIGHT INTO WONDERBOOM INFORMAL TAXI RANK, DROP OFF AND LOAD, PROCEED INTO PAUL KRUGER STREET, TURN LEFT INTO BOOM STREET, OFFLOAD ONLY, TURN RIGHT INTO ADRIES STREET, OFFLOAD ONLY, LEFT INTO VERMUELEN, OFFFLOAD ONLY, TURN LEFT INTO VAN DER WALT STREET, OFFLOAD ONLY, TURN RIGHT INTO BOOM STREET, OFFLOAD ONLY, TURN RIGHT INTO BLOED STREET, PROCEED AND TURN RIGHT INTO BLOED STREET TAXI RANK, OFFLOAD AND LOAD,

RETURN ROUTE:

FROM BLOED STREET MAIN TAXI RANK, LOAD, TURN RIGHT INTO BLOED STREET, TURN RIGHT INTO PAUL KRUGER STREET, PROCEED ON SAME ROUTE AS TAKEN WHEN COMING, UP UNTIL SOSHANGUVE REITGAT MAIN TAXI RANK.

7.1.1.9. SOSHANGUVE RIETGAT MAIN TAXI RANK (Origin), WONDERPARK SHOPPING COMPLEX TAXI RANK (Destination) - GPTSH(SOTOA)3607.A1(10010K1001UM00055570)FROM SOSHANGUVE RIETGAT MAIN TAXI RANK, LOAD, TURN RIGHT INTO BUITEKANT STREET, PROCEED AND PASS COMMISSIONER STREET, PROCEED ALONG SIDE BLOCK M, OFFLOAD AND LOAD, PROCEED STAIGHT BETWENN BLOCK UU AND WW, OFFLOAD AND LOAD. TURN LEFT INTO M20, TURN RIGHT INTO BLOCK XX, PROCEED INTO BLOCK XX INFORMAL TAXI RANK, LOAD AND OFFLOAD, PROCEED AND TURN LEFT INTO M20, TURN LEFT INTO M20 BETWEEN EXT.4,5, AND 9, PROCEED STRAIGHT INTO TURN RIGHT INTO PIET PRETORIUS STREET, TURN RIGHT INTO ROSSLYN TAXI RANK, LOAD AND OFFLOAD, PROCEED AND TURN RIGHT INTO PIET PRETORIUS STREET, TURN LEFT INTO R566, TURN RIGHT INTO DOREEN STREET, OFFLOAD AND LOAD, TURN LEFT INTO FIRST ROAD, TURN RIGHT INTO HENDRICH STREET, PROCEED AND ENTER WONERPARK SHOPPING COMPLEX INFORMAL TAXI RANK. OFFLOAD AND LOAD.

RETURN USING SAME ROUTE

7.1.1.1 SOSHANGUVE RIETGAT MAIN TAXI RANK (Origin), ALL LOCAL OPERATIONS (Destination) -GPTSH(SOTOA)3608(1001OK1001UN00055571)FROM ALL SECTIONS OF SOSHNGUVE i.e. BLOCKS AA, BB, CC, DD, FF, GG, HH, JJ, KK, MM, NN, SS, TT, XX, UU, YY, WW, F, G, L, M, N, P, R, S, T, U, V, W, X, Y AND EXTENSIONS 1 – 13 AND ALL FUTURE EXTENSIONS AND RETURN.

1) AOGPGP0127945 2) BT MAREDI 5608015761088 8	3) 19319 SECTION L, MAMELODI WEST, PRETORIA, 0122 MAMELODI AMALGAMATED TAXI ASSOCIATION
4) not available New OL6)	5) 1 x 15 (Seating) Gazette Number: GPGTSHW925 (22 Aug 2019)

7.1.) Proposed List of Routes

7.1.1.) Minibus taxi-type service

7.1.1.1. DENNEBOOM STATION MAIN TAXI RANK (Origin), PRETORIA BLOED STREET MAIN TAXI RANK (Destination) -GPTSHMATA1901(1001MY1001OL00052037)FROM DENNEBOOM/MAMELODI EAST TAXI RANK, LOAD, TURN LEFT INTO TSAMAYA ROAD,PROCEED TO WATLOO ROAD, TURN RIGHT INTO OLD PRETORIA ROAD, PROCEED INTO CHURCH STREET, PROCEED AND TURN LEFT INTO PRINSLOO STREET,TURN RIGHT INTO PRETORIUS STREET, TURN RIGHT INTO VANDER WALT STREET, PROCEED AND TURN RIGHT INTO BLOED STREET TAXI RANK, OFFLOAD AND LOAD. OFFLOAD AND LOAD ALL THE WAY.

RETURN ROUTE:

FROM BLOED STREET MAIN TAXI RANK, LOAD, TURN RIGHT INTO PRINSLOO STREET, PROCEED AND TURN LEFT INTO VERMELEUN STREET, PROCEED INTO CHURCH STREET, PROCEED TO OLD PRETORIA ROAD, PROCEED AND TURN LEFT INTO WATLOO ROAD, TURN INTO ZASM STREET, TURN INTO MASAKHANE ROAD, PROCEED AND ENTER DENNEBOOM/ MAMELODI EAST TAXI RANK, OFFLOAD AND LOAD ALL THE WAY.

7.1.1.2. DENNEBOOM/MAMELODI EAST TAXI RANK (Origin), MARABASTAD VIA GEZINA/SOUTPAN/CHAMBELIN (Destination) - GPTSHMATA1903A2(1001MY1001IF00052045)FROM DENNEBOOM TAXI RANK, TURN RIGHT INTO TSAMAYA ROAD, PROCEED TO STORMVOEL ROAD,PROCEED TO MICHAEL BRINK, TURN LEFT INTO CHAMBERLIAN ROAD, PROCEED TURN RIGHT INTO SOUTPAN ROAD,PROCEED TO BLOED STREET, OFFLOAD ONLY, TURN RIGHT INTO JERUSALEM STREET, PROCEED AND ENTER JERUSALEM TAXI RANK, OFFLOAD AND LOAD ALL THE WAY.

RETURN ROUTE: FROM JERUSALEM TAXI RANK, LOAD, TURN RIGHT INTO BOOM STREET, PROCEED TO DR SALVAGE, PROCEED TO SOUTPAN ROAD, PROCEED AND TURN LEFT INTO SOUTPAN, PROCEED TO STORMVOEL, PROCEED TO MASAKHANE ROAD, PROCEED AND TURN RIGHT INTO ZASM STREET, TURN RIGHT INTO MASAKHANE STREET, PROCEED AND ENTER DENNEBOOM TAXI RANK, OFFLOAD AND LOAD ALL THE WAY

7.1.1.3. DENNEBOOM STATION MAIN TAXI RANK (Origin), BOSMAN STATION TAXI RANK (Destination) -GPTSHMATA1902(1001MY1001K100052041)FROM DENNEBOOM STATION MAIN TAXI RANK, LOAD, PROCEED STRAIGHT INTO MASAKHANE ROAD, PROCEED STRAIGHT INTO WATLOO ROAD, PROCEED STRAIGHT INTO WATERMEYER ROAD, PROCEED AND TURN RIGHT INTO N4 WEST, PROCEED STRAIGHT INTO PRETORIUS STREET, PROCEED AND TURN LEFT INTO GORDON ROAD, LOAD AND OFFLOAD, PROCEED AND TURN RIGHT INTO DUNCAN STREET, OFFLOAD ONLY, PROCEED AND TURN RIGHT INTO LYNWOOD ROAD, LOAD AND OFFLOAD, PROCEED AND TURN RIGHT INTO PARK STREET, OFFLOAD, PROCEED AND PASS LOFTUS STADIUM, PROCEED AND TURN LEFT INTO ANDRIES STREET OFFLOAD PROCEED AND TURN RIGHT INTO BOSMAN STATION MAIN TAXI RANK, LOAD AND OFFLOAD.

RETURN USING SAME ROUTE:

7.1.1.4. DENNEBOOM/MAMELODI EAST TAXI RANK (Origin), MARABASTAD VIA GEZINA/SOUTPAN/CHAMBELIN (Destination) - GPTSHMATA1903A1(1001MY1001IF00052044)FROM DENNEBOOM TAXI RANK, LOAD, TURN LEFT INTO TSAMAYA ROAD, PROCEED TO STORMVOEL, PROCEED AND TURN LEFT INTO SOUTPAN ROAD, PROCEED TO BLOED STREET, OFFLOAD ONLY, TURN RIGHT INTO JERUSALEM STREET, PROCEED AND ENTER JERUSALEM TAXI RANK, OFFLOAD AND LOAD ALL THE WAY.

RETURN ROUTE:

FROM JERUSALEM TAXI RANK, LOAD, TURN RIGHT INTO BOOM STREET, PROCEED TO DR SALVAGE, PROCEED TO SOUTPAN ROAD, PROCEED AND TURN LEFT INTO SOUTPAN, PROCEED INTO MICHAEL BRINK, PROCEED TO STORMVOEL, PROCEED TO MASAKHANE ROAD, PROCEED AND TURN RIGHT INTO ZASM STREET, TURN RIGHT INTO MASAKHANE STREET, PROCEED AND ENTER DENNEBOOM TAXI RANK, OFFLOAD

AND LOAD ALL THE WAY.

7.1.1.5. DENNEBOOM/MAMELODI EAST TAXI RANK (Origin), MARABASTAD VIA GEZINA/SOUTPAN/CHAMBELIN (Destination) - GPTSHMATA1903(1001MY1001IF00052042)(A) FROM DENNEBOOM TAXI RANK, LOAD, TURN LEFT INTO TSAMAYA ROAD, PROCEED TO STORMVEOL ROAD, PROCEED TO MICHAEL BRINK STREET, TURN LEFT INTO D.F. MALAN, TURN RIGHT INTO H.F VERWOED DRIVE, PROCEED AND TURN RIGHT INTO DR SALVAGE ROAD, PROCEED TURN LEFT INTO BLOED STREET, PROCEED TURN RIGHT INTO JERUSALEM STREET, PROCEED AND ENTER JERUSALEM TAXI RANK, OFFLOAD AND LOAD ALL THE WAY.

RETURN ROUTE:

FROM JERUSALEM TAXI RANK, LOAD, PROCEED TO BOOM STREET, PROCEED AND TURN LEFT INTO DR SALVAGE STREET, PROCEED AND TURN LEFT INTO VOORTREKKER ROAD, PROCEED TURN RIGHT INTO FREDERIKA STREET, PROCEED AND STURN RIGHT INTO FRATES STREET, PROCED AND TURN LEFT INTO MICHAEL BRIK, PROCEED TO STORMVOEL ROAD, PROCEED AND TURN RIGHT INTO MASAKHANE ROAD, PROCEED AND TURN RIGHT INTO ZASM STREET, TURN RIGHT INTO MASAKHANE STREET, PROCEED AND ENTER DENNEBOOM TAXI RANK, OFFLOAD AND LOAD ALL THE WAY.

7.1.1.6. DENNEBOOM\MAMELODI MAIN TAXI RANK (Origin), PRETORIA CBD (Destination) -GPTSHMATA1901A1(1001MY1001OL00052038)ALTERNATIVE 1.

FROM DENNEBOOM STATION MAIN TAXI RANK, PROCEED AND JOIN PRETORIUS STREET, COLBAYN, PROCEED AND TURN LEFT INTO HEMILTON ROAD, TURN RIGHT IN EASLYN STREET, PROCEED TO SUNNYSIDE, JOIN SKINNER STREET, TURN RIGHT VAN DER WALT STRET, PROCEED INTO BLOED STREET, PROCEED TO BLOED STREET MAIN TAXI RANK, OFFLOAD ONLY,

RETURN ROUTE:

FROM BLOED STREET MAIN TAXI RANK, TURN RIGHT INTO BOOM STREET, TURN RIGHT INTO PRINSLOO STREET, LOAD, PROCEED AND TURN LEFT INTO SCHOEMAN STREET, PROCEED STRAIGHT INTO N4 EAST, TURN LEFT INTO WATERMEYER STREET, PROCEED STRAIGHT INTO WATLOO ROAD, PROCEED AND TURN LEFT INTO ZASM STREET, PROCEED AND TURN RIGHT INTO MASAKHANE STREET, PROCEED AND ENTER DENNEBOOM STATION MAIN TAXI RANK. OFFLOAD AND LOAD.

7.1.1.7. NELLMAPIUS TAXI RANK (Origin), MARABASTAD\JERUSELEM TAXI RANK (Destination) -GPTSHMATA1904(1000PO1001IF00052069)FROM NELLMAPIUS TOWNSHIP MAIN TAXI RANK, LOAD, PROCEED TO ALWYN STREET, TURN RIGHT INTO OLD PRETORIA STREET,TURN RIGHT INTO HANS STRYDOM, TURN RIGHT INTO N4 WEST,PROCEED TO PRETORIUS STREET, PROCEED AND TURN RIGHT INTO BOSMAN STREET,PROCEED TURN LEFT INTO BLOEDSTREET, PROCEED TURN RIGHT INTO JERUSALEM STREET, PROCEED AND ENTER JERUSALEM TAXI RANK, OFFLOAD AND LOAD.

RETURN ROUTE:

FROM JERUSALEM TAXI RANK, LOAD, PROCEED TO BOOM STREET, PROCEED AND TURN RIGHTY INTO ANDRIES STREET, PROCEED AND TUR NLEFT INTO SCHOEMAN STREET, PROCEED TO N2 EAST, PROCEED, TURN HANS STRYDOM STREET, PROCEED AND TURN LEFT INTO OLD PRETORIA ROAD, PROCEED AND TURN ALWYN STREET, PROCEED AND ENTER NELLMAPIUS TOWN, OFFLAOD AND LOAD ALL THE WAY.

7.1.1.8. NELLMAPIUS MAIN TAXI RANK (Origin), PRINSLOO TEMPORARY ALLOCATED TAXI RANK (Destination) -GPTSHMATA1905(1000PN1000LT00052070)FROM NELLMAPIUS MAIN TAXI RANK, LOAD, PROCEED TO ALWYN STREET, TURN RIGHT INTO OLD PRETORIA ROAD, PROCEED TO CHURCH STREET, PROCEED AND TUR NLEFT IJNTO PRINSLOO STREET, TURN RIGHT INTO PRETORIA STREET, PROCEED AND TURN RIGHT INTO VANDERWALT STREET, PROCEED TO BLOED TAXI RANK, OFFLOAD, PROCEED AND TURN RIGHT INTO BOOM STREET, PROCEED INTO PRINSLOO STREET, AND ENTER PRINSLOO STREET TEMPORARY RANK, OFFLOAD AND LOAD ALL THE WAY.

RETURN ROUTE:

FROM PRINSLOO STREET TEMPORARY TAXI RANK, LOAD, PROCEED AND TURN LEFT INTO CHURCH STREET, PROCEED TO OLD PRETORIA ROAD, PROCEED AND TURN LEFT INTO ALWYN STREET, AND ENTER NELLMAPIUS TAXI RANK, OFFLOAD AND LOAD ALL THE WAY.

7.1.1.9. DENNEBOOM/MAMELODI EAST TAXI RANK (Origin), MARABASTAD VIA GEZINA/SOUTPAN/CHAMBELIN (Destination) - GPTSHMATA1903A4(1001MY1001IF00052052)FROM MAMELODI EAST TAXI RANK, LOAD, TURN LEFT INTO TSAMAYA ROAD, TURN RIGHT INTO CROSS ROAD, PROCEED INTO LEDWABA STREET, PROCEED INTO SIBANDA STREET, TURN RIGHT INTO TSAMAYA ROAD, PASS DENNEBOOM TAXI RANK, PROCEED TO STORMVEOL ROAD, TURN LEFT INTO SOUTPAN ROAD, PROCEED TO DR SALVAGE ROAD, PROCEED STRAIGHT INTO BLOED STREET, OFFLOAD AND LOAD, PROCEED AND TURN RIGHT INTO JERUSALEM STREET, PROCEED AND ENTER MARABASTAD MAIN TAXI RANK, OFFLOAD AND LOAD.

RETURN USING SAME ROUTE

7.1.1.1 DENNEBOOM/MAMELODI EAST TAXI RANK (Origin), MARABASTAD VIA GEZINA/SOUTPAN/CHAMBELIN (Destination) - GPTSHMATA1903A3(1001MY1001IF00052051)FROM MAMELODI EAST TAXI RANK, LOAD, TURN LEFT INTO TSAMAYA ROAD, TURN RIGHT INTO CROSS ROAD, PROCEED INTO LEDWABA STREET, PROCEED INTO SIBANDA STREET, TURN RIGHT INTO TSAMAYA ROAD, PASS DENNEBOOM TAXI RANK, PROCEED TO STORMVEOL ROAD, PROCEED TO MICHAEL BRINK STREET, TURN LEFT INTO D.F. MALAN, TURN RIGHT INTO H.F VERWOED DRIVE, PROCEED AND TURN RIGHT INTO DR SALVAGE ROAD, PROCEED TURN LEFT INTO BLOED STREET, PROCEED TURN RIGHT INTO JERUSALEM STREET, PROCEED AND ENTER JERUSALEM TAXI RANK, OFFLOAD AND LOAD ALL THE WAY.

RETURN ROUTE:

FROM JERUSALEM TAXI RANK, LOAD, PROCEED TO BOOM STREET, PROCEED AND TURN LEFT INTO DR SALVAGE STREET, PROCEED AND TURN LEFT INTO VOORTREKKER ROAD, PROCEED TURN RIGHT INTO FREDERIKA STREET, PROCEED AND TURN RIGHT INTO FRATES STREET, PROCEED AND TURN LEFT INTO MICHAEL BRINK, PROCEED TO STORMVOEL ROAD, PROCEED AND TURN RIGHT INTO MASAKHANE ROAD, PROCEED INTO TSAMAYA ROAD, TURN LEFT INTO SIBANDA STREET, TURN RIGHT INTO LEDWABA STREET, PROCEED INTO CROSS ROAD, PROCEED AND TURN LEFT INTO TSAMAYA ROAD, PROCEED AND ENTER MAMELODI EAST TAXI RANK, OFFLOAD AND ALL THE WAY.

7.1.1.1 DENNEBOOM STATION MAIN TAXI RANK (Origin), BUFFERZONE/IKAGENG/PHOMOLONG/MAMELODI EXTENSION 6 TEMPORARY ALLOCATED TAXI RANK (Destination) -GPTSHMATA1908(1001MY1000GX00052074)FROM DENNEBOOM STATION MAIN TAXI RANK, LOAD, TURN RIGHT INTO TSAMAYA ROAD PROCEED INTO SERAPENG STREET, PASS MAMELODI DAY HOSPITAL PROCEED ,TURN LEFT INTO MOTIMALENYORA STREET, DROP OFF AND LOAD,PROCEED AND TURN RIGHT INTO POLOMETSI STREET, DROP OFF AND LOAD,TURN RIGHT INTO MOLOKOLOKO STREET DROP OFF AND LOAD ,PROCEED TURN RIGHT INTO HINTER LAND DRIVE,PROCEED AND PASS HANS STRYDOM ROAD, DROP OFF AND LOAD,PROCEED AND CHANGE INTO MOHWELERENG STREET PROCEED UP TO HANS STRYDOM ROAD DROP OFF AND LOAD.

RETURN BACK USING THE SAME ROUTES LOAD.

7.1.1.1 NELLMAPIUS MAIN TAXI RANK (Origin), PRETORIA BLOED STREET MAIN TAXI RANK (Destination) -GPTSHMATA1907A1(1000PN10010L00052073)FROM NELLMIPIUS TAXI RANK, LOAD, PROCEED ALWYN STREET, TURN RIGHT INTO OLD PRETORIA ROAD, PROCEED TRURN RIGHT INTO SILVERTON OAKLAND ROAD, PROCEED TO STORMVOEL ROAD, PROCEED TO MICHAEL BRINK ROAD, PROCEED AND TURN LEFT INTO H.F. VERWOED DRIVE, PROCEED AND TURN RIGHT INTO DOCTOR SAVAGE ROAD, PROCEDD TO BLOED STREET RANK OFFLOAD AND LOAD ALL THE WAY.

RETURN ROUTE:

FROM BLOED STREET TAXI RANK, TURN RIGHT INTO BOOM STREET, PROCEED TO DR SALVAGE ROAD, TURN LEFT INOT VOORTREKKER ROAD, PROCEED TURN RIGHT INTO FREDERIKA STREET, PROCEED AND TURN RIGHT INTO FRATES DRIVE, TURN LEFT INTO MICHAEL BRINK STREET, PROCEED TO STORMVOEL ROAD, PROCEED AND TURN RIGHT INTO SILVERTON AUCKLAND ROAD, PROCEED AND TURN RIGHT INTO PRETORIA ROAD, PROCEED AND TURN LEFT INTO ALWYN ROAD, PROCEED AND ENTER NELLMAPIUS TAXI RANK, OFFLOAD AND LOAD ALL THE WAY.

7.1.1.1 NELLMAPIUS MAIN TAXI RANK (Origin), PRETORIA BLOED STREET MAIN TAXI RANK (Destination) -GPTSHMATA1907(1000PN1001OL00052072)FROM NELLMIPIUS TAXI RANK, LOAD, PROCEED INTO ALWYN STREET, TURN RIGHT INTO OLD PRETORIA ROAD, PROCEED AND TURN LEFT INTO WATERMEYER ROAD, PROCEED AND TURN RIGHT INTO N4 WEST, PROCEED TO PRETORIA STREET, PROCEED AND TURN RIGHT INTO BEATRICE STREET, PROCEEDAND TURN LEFT INTO DR SALVAGE ROAD, PROCEED TO BLOED STREET, OFFLOAD AND LOAD ALL THE WAY.

RETURN ROUTE:

FROM BLOED STREET, LOAD, TURN RIGHT INTO BOOM STREET, PROCEED AND TURN RIGHT INTO PRINSLOO STREET, PROCEED AND TURN RIGHT INOT PRINSLOO STREET, PROCEED AND TURN LEFT INTO WATERMEYER ROAD, PROCEED AND TURN RIGHT INTO PRETORIA ROAD, PROCEED AND TURN LEFT INTO ALWYN STREET, PROCEED AND ENTER NELLMAPIUS TAXI RANK, OFFLOAD AND LOAD ALL THE WAY.

7.1.1.1 NELLMAPIUS MAIN TAXI RANK (Origin), BOSMAN STATION TAXI RANK (Destination) -GPTSHMATA1906(1000PN10012J00052071)FROM NELLMAPIUS TAXI RANK, LOAD, PROCEED TO ALWYN STREET, TURN LEFT INTO LESEDI STREET, PROCEED TO OLD PRETORIA ROAD, TURN LEFT INTO SIMON VERMOTEN, PROCEED AND TURN RIGHT INTO N4, PROCEED TO PRETORIUS STREET, TURN LEFT INTO PAUL

KRUGER STREET, TURN RIGHT INTO SCHIDING STREET, PROCEED TO BOSMAN STATION, OFFLOAD,

RETURN BY TURNING RIGHT INTO JACOB MAREE STREET, TURN RIGHT INTO SCHOEMAN STREET, BACK INTO N4 EAST, PROCEED TURN LEFT INTO SIMON VERMOTEN, PROCEED AND TURN RIGHT INTO OLD PRETORIA ROAD, PROCEED AND ENTER NELLMAPIUS TAXI RANK, OFFLOAD AND LOAD ALL THE WAY.

7.1.1.1 DENNEBOOM/MAMELODI EAST TAXI RANK (Origin), ERASMUS KLOOF TAXI RANK (Destination) -GPTSHMATA1919(1001MY10011Q00052099)FROM DENNEBOOM/MAMELODI EAST TAXI RANK LOAD, PROCEED INTO MASAKHANE ROAD, TURN LEFT INTO SIMON VER MOOTEN ROAD DROP OFF AND LOAD, PROCEED STRAIGHT AND TURN LEFT INTO LYNWOOD ROAD DROP OFF AND LOAD, TURN RIGHT INTO HANS STRYDOM ROAD DROP OFF AND LOAD, PROCEED AND TURN LEFT INTO DELFY STREET DROP OFF AND LOAD, PROCEED AND TURN RIGHT INTO RUBEN STEIN ROAD DROP OFF AND LOAD, PROCEED STRAIGHT INTO ERASMUS KLOOF TAXI RANK DROP OFF AND LOAD.

RETURN BACK THE SAME ROUTE, AND DROPPING OFF AND LOAD.

7.1.1.1 DENNEBOOM STATION MAIN TAXI RANK (Origin), SANDS\KUBONE TEMPORARY ALLOCATED TAXI RANK (Destination) - GPTSHMATA1914(1001MY138AP600052094)FROM DENNEBOOM STATION MAIN TAXI RANK .TURN LEFT INTO TSAMAYA ROAD ,TURN RIGHT INTO MAKHUBELA STREET,DROP OFF AND LOAD ,JOIN KUBONE STREET,PROCEED INTO H.M PITJE STREET,TURN LEFT INTO TSOMO STREET DROP OFF AND LOAD,PROCEED TO BALEBOGENG CENTRE,DROP OFF AND LOAD.

RETURN BACK USING THE SAME ROUTES.

7.1.1.1 DENNEBOOM STATION MAIN TAXI RANK (Origin), NEW ROAD\B3 TEMPORARY ALLOCATED TAXI RANK (Destination) - GPTSHMATA1915(1001MY13743Y00052095)FROM DENNEBOOM STATION MAIN TAXI RANK LOAD, TURN LEFT INTO TSAMAYA ROAD ,TURN RIGHT INTO MAKHUBELA STREET, DROP OFF AND LOAD,TURN LEFT INTO SHABANGU STREET, DROP OFF AND LOAD, TURN RIGHT INTO SIBANDA STREET, DROP OFF AND LOAD, PROCEED AND TURN RIGHT INTO MASEHLE STREET, DROP OFF AND LOAD, TURN RIGHT INTO KUBONE STREET, DROP OFF AND LOAD,

RETURN

FROM KUBONE STREET, PROCEED INTO MAKHUBELA STREET, DROP OFF AND LOAD, PROCEED AND TURN LEFT INTO TSAMAYA ROAD, DROP OFF AND LOAD, TURN RIGHT INTO DENNEBOOM STATION MAIN TAXI RANK.DROP OFF AND LOAD.

- 7.1.1.1 DENNEBOOM STATION MAIN TAXI RANK (Origin), MAHUBE\EXT10\EXT17 TEMPORARY ALLOCATED TAXI RANK (Destination) - GPTSHMATA1912(1001MY1000NP00052081)FROM DENNEBOOM STATION MAIN TAXI RANK .TURN RIGHT INTO TSAMAYA ROAD PROCEED AND TURN RIGHT INTO MALULEKE STREET, JOIN HANS STRYDOM,TURN LEFT IN TSAMAYA ROAD PROCEED AND TURN LEFT INTO DENNEBOOM STATION MAIN TAXI RANK.
- 7.1.1.1 DENNEBOOM STATION MAIN TAXI RANK (Origin), SANDS\MASEKO TEMPORARY ALLOCATED TAXI RANK (Destination) - GPTSHMATA1913(1001MY138EEQ00052086)FROM DENNEBOOM STATION MAIN TAXI RANK .TURN RIGHT INTO TSAMAYA ROAD PROCEED AND TURN LEFT INTO DR REBEIRO DRIVE, TURN RIGHT INTO SHABANGU STREET, AND PROCEED PASS MASEKO SHOPPING CENTRE, PROCEED AND JOIN TSOMO STREET, TURN LEFT INTO SIBANDA STREET, DROP OFF AND LOAD PROCEED TO WATERKLOOF STREET.THEN JOIN TSAMAYA ROAD, DROP OFF AND LOAD, THE PROCEED TO DENNEBOOM STATION MAIN TAXI RANK,

RETURN BACK USING THE SAME ROUTES.

- 7.1.1.2 DENNEBOOM STATION MAIN TAXI RANK (Origin), LION BRIDGE\MOTIMALENYORA\EXT 4 TEMPORARY ALLOCATED TAXI RANK (Destination) - GPTSHMATA1910(1001MY1001MY00052076)FROM DENNEBOOM STATION MAIN TAXI RANK .TURN RIGHT INTO TSAMAYA ROAD PROCEED AND TURN RIGHT INTO PHIRI STREET PROCEED TURN LEFT INTO HINTER LAND DRIVE PROCEED AND TURN LEFT INTO BROADWAY DRIVE ,PROCEED AND JOIN PHATUDI STREET,PROCEED TURN LEFT INTO TSAMAYA ROAD ,PROCEED NAD TURN LEFT INTO THE DENNEBOOM MAIN TAXI RANK.DROP OFF AND LOAD.
- 7.1.1.2 DENNEBOOM STATION MAIN TAXI RANK (Origin), SHELL GARAGE\PHOMOLONG\EXT 6 TEMPORARY ALLOCATED TAXI RANK (Destination) - GPTSHMATA1909(1001MY1000GX00052075)FROM DENNEBOOM STATION MAIN TAXI RANK, LOAD, TURN RIGHT INTO TSAMAYA ROAD PROCEED AND TURN RIGHT INTO HINTER LAND

DRIVE PROCEED AND PASS HANS STRYDOM ROAD, DROP OFF AND LOAD, PROCEED AND CHANGE INTO MOHWELERENG STREET PROCEED UP TO HANS STRYDOM ROAD DROP OFF AND LOAD.

RETURN1:

FROM MAHWELERENG TURN LEFT INTO HANS STRYDOM ROAD, PROCEED TURN RIGHT INTO HINTER LAND DRIVE, PROCEED TURN LEFT INTO TSAMAYA ROAD PROCEED TURN LEFT INTO DENNEBOOM MAIN TAXI RANK, DROP OFF AND LOAD.

7.1.1.2 DENNEBOOM STATION MAIN TAXI RANK (Origin), PHASE 5\RDP\LUSAKA\EXT1\EXT 5 TEMPORARY ALLOACTED TAXI RANK (Destination) - GPTSHMATA1911(1001MY1205RN00052079)FROM DENNEBOOM STATION MAIN TAXI RANK .TURN RIGHT INTO TSAMAYA ROAD PROCEED AND TURN RIGHT INTO SHILOBANE STREET DROP OFF AND LOAD,PROCEED TURN LEFT INTO HANS STRYDOM ROAD,PROCEED AND TURN RIGHT INTO HECTOR PIETERSON DRIVE DROP OFF AND LOAD.

RETURN BACK USING THE SAME ROUTES.

7.1.1.2 DENNEBOOM/MAMELODI EAST TAXI RANK (Origin), SILVERLAKE TEMORARY ALLOCATED TAXI RANK (Destination) - GPTSHMATA1920A1(1001MY1000MM00052113)FROM DENNEBOOM/MAMELODI EAST TAXI RANK LOAD, PROCEED INTO MASAKHANE ROAD, PROCEED AND JOIN SIMON VER MOOTEN ROAD DROP OFF AND LOAD, PROCEED AND TURN LEFT INTO OLD PRETORIA ROAD DROP OFF AND LOAD, PROCEED AND TURN RIGHT INTO LIBERTAS ROAD DROP OFF AND LOAD, PROCEED AND TURN LEFT INTO STELLENBERG ROAD DROP OFF AND LOAD, PROCEED AND PASS HANSDRIJDOM ROAD, PROCEED INTO TRADE CENTRE DROP OFF AND LOAD.

RETURN BACK THE SAME ROUTE, DROP OFF AND LOAD.

7.1.1.2 DENNEBOOM/MAMELODI EAST TAXI RANK (Origin), WATERKLOOF VIA HYPERAMA (INFORMALTAXI RANK) (Destination) - GPTSHMATA1917(1001MY1205O400052097)FROM DENNEBOOM/MAMELODI EAST TAXI RANK LOAD, PROCEED INTO MASAKHANE ROAD, DROP OFF AND LOAD PROCEED AND JOIN WATLOO ROAD, DROP OFF AND LOAD, PROCEED AND JOIN WATER MEYER STREET, DROP OFF AND LOAD, TURN LEFT INTO GLENWOOD ROAD, DROP OFF AND LOAD PROCEED AND TURN RIGHT INTO INGERSOL ROAD DROP OFF AND LOAD, PROCEED AND JOIN LOIS AVENUE DROP OFF AND LOAD, PROCEED STRAIGHT AND TURN RIGHT INTO HYPERAMA SHOPPING CENTRE DROP OFF AND LOAD.

RETURN BACK THE SAME ROUTE TO DENNEBOOM/ MAMELODI EAST TAXI RANK DROP OFF AND LOAD.

7.1.1.2 DENNEBOOM/MAMELODI EAST TAXI RANK (Origin), WATERKLOOF VIA LYNWOOD ROAD (BROOKLYN SHOPPING CENTRE) (Destination) - GPTSHMATA1918(1001MY1205O400052098)FROM DENNEBOOM/MAMELODI EAST TAXI RANK LOAD, PROCEED INTO MASAKHANE ROAD, PROCEED AND JOIN WATLOO ROAD, PROCEED AND JOIN WATER MEYER ROAD DROP OFF AND LOAD, PROCEED AND JOIN LYNBURG STREET DROP OFF AND LOAD, PROCEED AND TURN LEFT INTO GLENWOOD ROAD DROP OFF AND LOAD, TURN RIGHT INTO LYNWOOD ROAD DROP OFF AND LOAD, PROCEED STRAIGHT AND TURN LEFT INTO DUNCAN ROAD DROP OFF AND LOAD, TURN LEFT INTO CROWN STREET DROP OFF AND LOAD, PROCEED AND TURN RIGHT INTO BROOKLYN SHOPPING CENTRE DROP OFF AND LOAD.

RETURN BACK THE SAME ROUTE, DROP OFF AND LOAD.

7.1.1.2 DENNEBOOM/MAMELODI EAST TAXI RANK (Origin), SILVERLAKE TEMORARY ALLOCATED TAXI RANK (Destination) - GPTSHMATA1920(1001MY1000MM00052112)FROM DENNEBOOM/MAMELODI EAST TAXI RANK LOAD, PROCEED AND JOIN MASAKHANE ROAD, PROCEED AND JOIN SIMON VER MOOTEN ROAD DROP OFF AND LOAD, PROCEED AND TURN LEFT INTO LYNWOOD ROAD DROP OFF AND LOAD, PROCEED AND PASS HANSDRIJDOM ROAD, PROCEED STRAIGHT INTO SILVERLAKE TEMPORARY ALLOCATED TAXI RANK DROP OFF AND LOAD.

RETURN

FROM SILVERLAKE TEMPORARY ALLOCATED TAXI RANK LOAD, PROCEED AND JOIN LYNWOOD ROAD, PROCEED STRAIGHT AND TURN RIGHT INTO SIMON VER MOOTEN ROAD DROP OFF AND LOAD, PROCEED AND JOIN ZASAM STREET DROP OFF AND LOAD, PROCEED AND TURN RIGHT INTO MASAKHANE ROAD, PROCEED INTO DENNEBOOM/MAMELODI EAST TAXI RANK.

7.1.1.2 DENNEBOOM/MAMELODI EAST TAXI RANK (Origin), CONSTANTIA PARK TEMPORARY ALLOCATED TAXI RANK (Destination) - GPTSHMATA1921(1001MY1205OE00052114)FROM DENNEBOOM/MAMELODI EAST TAXI RANK LOAD, PROCEED AND JOIN MASAKHANE ROAD, PROCEED AND JOIN SIMON VER MOOTEN ROAD DROP OFF AND LOAD, PROCEED AND TURN RIGHT INTO LYNWOOD ROAD DROP OFF AND LOAD, PROCEED AND TURN

LEFT INTO GENERAL LOUIS BOTHA AVENUE DROP OFF AND LOAD, PROCEED STRAIGHT AND TURN LEFT INTO ATTER BURY ROAD DROP OFF AND LOAD, PROCEED TURN RIGHT INTO WINDSOR DRIVE DROP OFF AND LOAD, PROCEED AND TURN RIGHT INTO JAQUELINE STREET DROP OFF AND LOAD, PROCEED TURN LEFT INTO SERENE STREET DROP OFF AND LOAD, PROCEED AND TURN LEFT INTO ISIE SMUTS STREET DROP OFF AND LOAD, PROCEED AND TURN LEFT INTO DUVERNOY STREET DROP OFF AND LOAD, PROCEED STRAIGHT INTO CONSTANTIA PARK TEMPORARY ALLOCATED TAXI RANK DROP OFF AND LOAD.

RETURN BACK THE SAME ROUTE, DROP OFF AND LOAD.

7.1.1.2 DENNEBOOM/MAMELODI EAST TAXI RANK (Origin), ONBEKEND/WELBEKEND TEMPORARY ALLOCATED TAXI RANK (Destination) - GPTSHMATA1924(1001MY1205UD00052118)FROM DENNEBOOM/MAMELODI EAST TAXI RANK LOAD, PROCEED AND JOIN MASAKHANE ROAD, PROCEED AND JOIN SIMON VER MOOTEN ROAD DROP OFF AND LOAD, PROCEED AND TURN LEFT INTO LYWOOD ROAD DROP OFF AND LOAD, PROCEED AND TURN RIGHT INTO HANS STRYDOM ROAD DROP OFF AND LOAD, PROCEED AND TURN LEFT INTO GARSFONTEIN ROAD DROP OFF AND LOAD, PROCEED AND PASS PRETORIA EAST HOSPITAL DROP OFF AND LOAD, PASS WOODLANDS BOULEVARD, MOOIKLOOF, RIETFONTIEN, GROOTFONTEIN, TIERPOORT, PROCEED AND TURN LEFT INTO R25 TO BRONKHORSPRUIT, PROCEED AND TURN LEFT INTO M6(LYNWOOD ROAD) DROP OFF AND LOAD.

RETURN BACK THE SAME ROUTE, DROP OFF AND LOAD.

7.1.1.2 DENNEBOOM/MAMELODI EAST TAXI RANK (Origin), BROOKLYN TAXI RANK (Destination) -GPTSHMATA1925(1001MY1000L300052119)FROM DENNEBOOM/MAMELODI EAST TAXI RANK LOAD, PROCEED AND JOIN MASAKHANE ROAD, PROCEED AND JOIN SIMON VER MOOTEN ROAD DROP OFF AND LOAD, PROCEED AND TURN RIGHT INTO N4, TO PRETORIA, PROCEED AND TURN LEFT INTO GORDON ROAD DROP OFF AND LOAD, PROCEED AND JOIN DUNCAN ROAD DROP OFF AND LOAD, PROCEED UPTO BROOKLYN SHOPPING CENTRE TAXI RANK DROP OFF AND LOAD.

RETURN ROUTE:

FROM BROOKLYN SHOPPING CENTRE TAXI RANK LOAD, PROCEED INTO DUNCAN STREET, PROCEED AND TURN RIGHT INTO LYNWOOD ROAD DROP OFF AND LOAD, PROCEED AND TURN LEFT INTO LYNBURN ROAD DROP OFF AND LOAD, PROCEED TURN RIGHT INTO WATER MEYER STREET DROP OFF AND LOAD, PROCEED AND JOIN WATLOO ROAD, TURN LEFT INTO ZASM ROAD, PROCEED STRAIGHT INTO DENNEBOOM/MAMELODI EAST TAXI RANK.

7.1.1.3 DENNEBOOM/MAMELODI EAST TAXI RANK (Origin), WOODLOANDS/MORELETA EAST TEMPORARY ALLOCATED TAXI RANK (Destination) - GPTSHMATA1923(1001MY1205MW00052116)FROM DENNEBOOM/MAMELODI EAST TAXI RANK LOAD, PROCEED AND JOIN MASAKHANE ROAD, TURN LEFT INTO SIMON VER MOOTEN ROAD DROP OFF AND LOAD, PROCEED AND TURN LEFT INTO OLD PRETORIA ROAD DROP OFF AND LOAD, PROCEED TURN RIGHT INTO LIBERTAS ROAD DROP OFF AND LOAD, PROCEED TURN LEFT INTO STELLENBERG AVENUE DROP OFF AND LOAD, PROCEED AND TURN RIGHT INTO HANS STRYDOM ROAD DROP OFF AND LOAD, PROCEED AND TURN LEFT INTO OLYMPUS DRIVE DROP OFF AND LOAD, PROCEED AND JOIN DEVILLE BOIS MARVIL DRIVE DROP OFF AND LOAD, PROCEED AND PROCEED AND PROCEED BOULEVARD AND GOLF COURT DROP OFF AND LOAD, PROCEED STRAIGHT UPTO OLIVEWOOD CENTRE DROP OFF AND LOAD, PROCEED STRAIGHT UPTO ELARDUS PARK SHOPPING CENTRE DROP OFF AND LOAD.

RETURN BACK THE SAME ROUTE, DROP OFF AND LOAD.

7.1.1.3 DENNEBOOM/MAMELODI EAST TAXI RANK (Origin), ELARDUSPARK VIA MORELETA PARK TEMPORARY ALLOCATED TAXI RANK (Destination) - GPTSHMATA1922(1001MY1205MT00052115)FROM DENNEBOOM/MAMELODI EAST TAXI RANK LOAD, PROCEED AND JOIN MASAKHANE ROAD, PROCEED AND JOIN WATLOO ROAD, PROCEED AND JOIN WATER MEYER STREET DROP OFF AND LOAD, PROCEED AND TURN RIGHT INTO CUSSONIA STREET DROP OFF AND LOAD, PROCEED AND TURN LEFT INTO MEIRING NAUDE STREET DROP OFF AND LOAD, PROCEED AND CROSS LYNWOOD ROAD, PROCEED STRAIGHT INTO N1 SOUTH, PROCEED STRIAGHT AND TURN LEFT INTO DELMAS OFF RAMP, TURN RIGHT INTO ELARDUS PARK SHOPPING CENTRE DROP OFF AND LOAD.

RETURN BACK THE SAME ROUTE, DROP OFF AND LOAD.

7.1.1.3 DENNEBOOM/MAMELODI EAST TAXI RANK (Origin), CENTURION TAXI RANK (Destination) -GPTSHMATA1926(1001MY1001KT00052120)FROM DENNEBOOM/MAMELODI EAST MAIN TAXI RANK, LOAD, PROCEED INTO MASAKHANE ROAD, PROCEED INTO WATLOO ROAD, PROCEED INTO WATERMEYER ROAD, PROCEED AND TURN RIGHT INTO N4 WEST, PROCEED ANDD TURN LEFT INTO N1 SOUTH, PROCEED AND OFFRAMP LEFT INTO JOHN VOSTER DRIVE, PROCEED AND TURN RIGHT INTO LENCHEN AVENUE, TURN LEFT INTO SOUTH STREET, TURN LEFT INTO CENTURION MAIN TAXI RANK, OFFLOAD AND LOAD.

RETURN TRIP.

FROM CENTURION MAIN TAXI RANK, LOAD, TURN RIGHT INTO SOUTH STREET, PROCEED AND TURN RIGHT INTO HEUEEL STREET, PROCEED AND TURN LEFT INTO JOHN VOSTER DRIVE, PROCEED AND TURN LEFT INTO N1 NORTH, PROCEED AND TURN LEFT INTO N4 EAST, PROCEED AND TURN LEFT INTO WATERMEYER ROAD, PROCEED AINTO WATLOO ROAD, TURN LEFT INTO ZASM STREET, PROCEED AND TURN RIGHT INTO MASAKHANE ROAD, PROCEED AND ENTER DENNEBOOM STATION MAIN TAXI RANK, OFFLOAD AND LOAD,

- 7.1.1.3 DENNEBOOM/MAMELODI EAST TAXI RANK (Origin), Cullinan (Oak Ave & R513) (Destination) -GPTSH(MATA)1930(1001QA1000Q210120460)FROM DENNEBOOM/ MAMELODI EAST TAXI RANK LOAD, TURN RIGHT INTO TSAMAYA ROAD, PROCEED AND TURN LEFT INTO BAVIAAN ROAD, PROCEED AND RIGHT INTO CULLINAN ROAD, PROCEED STRAIGHT INTO CULLINAN SHOPPING CENTRE DROP OFF AND LOAD,AND RETURN BACK SAME ROUTE TO DENNEBOOM /MAMELODI EAST TAXI RANK.
- 7.1.1.3 DENNEBOOM\MAMELODI MAIN TAXI RANK (Origin), DE LA REY (Lyttleton Manor) (Destination) -GPTSH(MATA)1938(1001P91372YD00170574)ALTERNATIVE

From Denneboom – Simon Ver Mooten turn left proceed – drop and load on corner Hans Strydom (M10) and R104 (Bronkhorstpruit) proceed straight drop and load into Mooiplaas A.H. proceed into Pienaarspoort A.H. area drop and load proceed and turn right on R515 (R25) Kempton park.

Proceed into Bapsfontein A.H. Road. Proceed drop & load in Donkerhoek A.H. area proceed drop/load in Boschkop A.H. area proceed drop/load in Kanana informal settlement area.

Proceed and turn left into R25 drop/load on Rietfontein A.H. area proceed drop/load in Dorstfontein A.H. area proceed drop/load in Vaalbank A.H. area. Proceed and turn left into Dela Ray street proceed turn right into Lamhan street informal taxi rank.

Return the same route drop off and load all the way.

RETURN ROUTE

From Onbekend informal taxi rank proceed straight on R25 Bronkhorstpruit Road proceed and pass corner M6 and R25 informal taxi rank proceed on R25 north and turn left into R515 (R25) proceed and turn left into R104 proceed and turn right into Hans Strydom proceed into Mamelodi East taxi rank drop off and load all the way.

7.1.1.3 DENNEBOOM/MAMELODI EAST TAXI RANK (Origin), SOSHANGUVE (SOSHANGUVE) (Destination) -

GPTSH(MATA)1936A(1001QA1000MW00170899)From Denneboom Taxi Rank in Mamelodi via Stormvoel Road into N1 High way join to Bakwena Platinum Road- join Mabopane High Way (R80) – join Commissioner Street- proceed and turn right into Buitekant Street – proceed and turn left into Rietgat Taxi Rank and back to Mamelodi using the same route off loading only.

From Rietgat Taxi rank in Soshanguve- turn right into Buitekant Street- proceed into Commissioner Street – join Mabopane High Way (R80) join Bakwena Platinum Road join N1 High Way into Stormvoel Road turn right into Denneboom Taxi rank off loading only and return back to Soshanguve using the same route. ALTERNATIVE ROUTE

From Denneboom Taxi Rank in Mamelodi turn left into Stormvoel road, proceed with Stormvoel road, turn right into N1 Pietersburg High Way proceed and turn left into Walmanstal R163 road proceed and turn right into Hammanskraal R101 road, turn right into Rooival R101 road proceed and turn right into Soutpans M35 road, proceed and turn left into Soshanguve road and turn right into Commissioner road proceed and turn right into Buitekant Street proceed and turn left into Rietgat Taxi Rank in Soshanguve and return using the same route(back to denneboom taxi rank) in Mamelodi.

7.1.1.3 Silverton (Old Pretoria Rd) (Origin), EASTLYN PLAZA MAIN TAXI RANK (Destination) -

GPTSH(MATA)1936(1000PH1001TZ00170565)From Silverton station on Moreleta street proceed straight towards west turn right into Dykor street proceed straight, turn left into Stormvoel street proceed straight turn right into Malgas road and turn left into East Lynn taxi rank. Drop off and load all the way.

B. From Silverton station on Moreleta street towards west proceed straight turn right into Cresswell street proceed turn left into koedoespoort street proceed straight into Baviaanspoort road and turn left into Malgas street and turn left into East Lynn taxi tank. Drop off and load all the way.

7.1.1.3 Silverton (Old Pretoria Rd) (Origin), Silverton (Old Pretoria Rd) (Destination) -GPTSH(MATA)1937(1000PH1000PH00170570)FROM SILVERTON RAILWAY STATION TO AROUND SILVERTON AREA

From Silverton station on Moreleta street towards west proceed straight turn left into Cresswell street proceed turn right into Pretoria Road proceed straight turn left into Cussonia street proceed straight turn left into Onida street proceed join Fakkel street proceed straight turn left into Moreleta street to Silverton station load and off load. Drop off and load all the way.

B. From Silverton station on Moreleta street toward west into Dykor street proceed straight turn left into Pretoria street proceed and turn right into Fakkel street proceed and turn left into President street proceed straight turn left into Van wyk street proceed straight turn left into Jansmyn street proceed and turn right into Fountain street proceed turn left into Moreleta street. Proceed up to Silverton station informal taxi rank, drop off and load all the way.

7.1.1.3 DENNEBOOM STATION MAIN TAXI RANK (Origin), DENNILTON MAIN TAXI RANK* (Destination) -

GPSTH(MATA)1933 (1001MY10020G00170533)FROM DENNEBOOM/ MAMELODI EAST TAXI RANK LOAD, TURN 75 RIGHT INTO TSAMAYA ROAD, PROCEED AND TURN LEFT INTO BAVIAAN ROAD, PROCEED STRAIGHT AND JOIN MOLOTO, PROCEED AND PASS MOLOTO VILLAGE, PROCEED AND TURN LEFT INTO KWAMHLANGA TAXI RANK, OFF LOAD AND RETURN BACK TO MOLOTO ROAD, PROCEED AND TURN RIGHT INTO DENNILTON ROAD, PROCEED AND OFFF LOAD AT MOTHETSI SHOPPING CENTER, PHILADELPHIA HOSPITAL, TURN RIGHT INTO VERINA ROAD, TURN LEFT INTO DENNILTON TAXI RANK, OFFLOAD AND LOAD.

RETURN BACK SAME ROUTE TO DENNEBOOM /MAMELODI EAST TAXI RANK.

7.1.1.3 DENNEBOOM\MAMELODI MAIN TAXI RANK (Origin), CENTURION TAXI RANK (Destination) -

GPTSH(MATA)1935(1001P91001KT00170561)ALTERNATIVE: From N1 turn left into Rigel Avenue, turn right into Rigel Avenue proceed straight and turn left into Nepture street proceed and turn left into Orion street and turn right into Muskejaad street proceed turn right into Cliff street proceed into Skilpal street proceed and turn left into Elephant street proceed and turn left into Cliff street.

Proceed and off rand into Delmas Road turn right into Hans strydom proceed and join M10 Sunderland Ridge turn left into Kruger Avenue turn right into Hofmeyer turn left into Botha Avenue proceed and turn right into M19 Cantonment Road.

Proceed and join Rabie proceed and turn left into Jean Avenue proceed and turn right into Hendrick Verwoed Avenue. Proceed and turn left into Embarkment road proceed and turn right into Gordon Hood and turn left into Heuwel Avenue proceed and turn right into Mike Crawford street proceed into Centurion taxi rank.

RETURN ROUTE FROM CENTURION TO MAMELODI

Nellmapius to John Voster.

From Centurion main taxi rank proceed and turn right into South street proceed and turn right into Heuwel street proceed and turn left into John Voster proceed and turn left into Nellmapius road proceed straight pass R21 proceed and turn left into Delmas Road proceed and turn right into N1 north proceed and join N4 proceed and turn left into Water Meyer proceed and join Watloo Road proceed and turn right into Tsamaya Road, proceed and turn right into Denneboom main taxi rank.

7.1.1.4 DENNEBOOM STATION MAIN TAXI RANK (Origin), NELLMAPIUS\EXT1,2,3,4 (Destination) -GPTSHMATA1916(1001MY1001PO00052312)FROM DENNEBOOM STATION MAIN TAXI RANK .TURN LEFT INTO MASAKHANE ROAD,JOIN SIMON VERMOOTEN ROAD,DROP OFF AND LOAD,TURN LEFT INTO PRETORIA ROAD,TURN LEFT INTO LOV DRIVE AVENUE INTO NELLMAPIUS. DROP OFF AND LOAD.

RETURN BACK THE SAME ROUTES.

7.1.1.4 DENNEBOOM/MAMELODI EAST TAXI RANK (Origin), TEMBISA OAKMOOR TAXI RANK (Destination) -GPTSHMATA1932(1001MY1001MK10052126)FROM DENNEBOOM/MAMELODI EAST TAXI RANK LOAD, PROCEED AND JOIN MASAKHANE ROAD, PROCEED AND JOIN WATLOO ROAD, PROCEED AND JOIN WATER MEYER ROAD, TURN RIGHT INTO N4 WEST, PROCEED AND TURN LEFT INTO N1 SOUTH, PROCEED TURN LEFT INTO JAN SMUTS OFF RAMP (R21) PROCEED AND TURN LEFT INTO OLIFANTSFONTEIN OFF RAMP, TURN RIGHT OLD KEMPTON PARK ROAD DROP OFF, PROCEED STRAIGHT AND TURN LEFT INTO OLD KEMPTON PARK DROP OFF ROAD, TURN RIGHT INTO TEMBISA SOUTH ROAD DROP OFF, PROCEED AND TURN LEFT INTO BRIAN MAZIBUKO STREET DROP OFF, PROCEED STRAIGHT INTO TEMBISA OAKMOOR TAXI RANK DROP OFF AND LOAD.

RETURN BACK THE SAME ROUTE.

7.1.1.4 DENNEBOOM/MAMELODI EAST TAXI RANK (Origin), WONDERBOOM STATION/WONDERPARK/ROSSLYN (Destination) - GPTSHMATA1931A1(1001MY1000N900052125)FROM DENNEBOOM/MAMELODI EAST TAXI RANK LOAD, INTO TSAMAYA ROAD PROCEED AND JOIN STORMVOEL PROCEED TURN RIGHT INTO N1 TO PIETERSBURG PROCEED TURN LEFT INTO ZAMBESI DRIVE PROCEED PASS KOLONADE, SINOVILLE PROCEED AND TURN RIGHT INTO LAVENDER ROAD, TURN LEFT INTO ONDERSTEPOORT, PROCEED AND PASS AKASIA, PROCEED AND JOIN BRITS ROAD PROCEED AND JOIN ROSSELYN ROAD, PROCEED STRAIGHT INTO ROSSLYN TAXI RANK DROP OFF AND LOAD.

RETURN BACK THE SAME ROUTE. DROP OFF AND LOAD.

7.1.1.4 DENNEBOOM/MAMELODI EAST TAXI RANK (Origin), TEMBISA OAKMOOR TAXI RANK (Destination) -GPTSHMATA1932A1(1001MY1001MK10052127)FROM DENNEBOOM/MAMELODI EAST TAXI RANK LOAD, PROCEED AND JOIN MASAKHANE ROAD, PROCEED AND JOIN WATLOO ROAD, PROCEED AND JOIN WATER MEYER ROAD, TURN RIGHT INTO N4 WEST, PROCEED AND TURN LEFT INTO N1 SOUTH, PROCEED TURN LEFT INTO BOTHA AVENUE, DROP OFF AT IRENE STATION, PROCEED AND JOIN IRENE ROAD, PROCEED STRAIGHT UNTIL AT OLIFANTS FONTEIN ROAD DROP OFF, PROCEED AND PASS TEMBISA HOSPITAL DROP OFF, PROCEED AND JOIN BRIAN MAZIBUKO STREET, PROCEED STRAIGHT INTO TEMBISA OAKMOOR TAXI RANK DROP OFF AND LOAD.

RETURN BACK THE SAME ROUTE.

7.1.1.4 DENNEBOOM/MAMELODI EAST TAXI RANK (Origin), WONDERBOOM STATION/WONDERPARK/ROSSLYN (Destination) - GPTSHMATA1931(1001MY1000N800052124)FROM DENNEBOOM/MAMELODI EAST TAXI RANK LOAD, INTO TSAMAYA ROAD PROCEED AND JOIN STORMVOEL PROCEED TURN RIGHT INTO N1 TO PIETERSBURG PROCEED TURN LEFT INTO ZAMBESI DRIVE PROCEED PASS KOLONADE, SINOVILLE PROCEED AND TURN RIGHT INTO LAVENDER ROAD, TURN LEFT INTO ONDERSTEPOORT ROAD TURN LEFT INTO M1 TO PRETORIA PROCEED UPTO WONDERBOOM STATION DROP OFF AND LOAD, TURN RIGHT INTO RACHEL DE BEER STREET PROCEED PASS THERESA PARK DROP OFF, PROCEED ON RACHEL DE BEER, PROCEED AND JOIN BRITS ROAD, CROSS OVER (R80) MABOPANE HIGHWAY TURN RIGHT INTO HEINRICH AVENUE TURN RIGHT INTO WONDERPARK SHOPPING CENTRE DROP OFF AND LOAD, FROM WONDERPARK SHOPPING CENTRE TURN LEFT INTO HEINRICH AVENUE TURN LEFT INTO BRITS ROAD PROCEED AND TURN LEFT INTO R80 MABOPANE HIGHWAY PROCEED UNTIL AT ROSSLYN OFF RAMP TURN LEFT INTO BRITS ROAD PROCEED AND JOIN ROSSLYN ROAD INTO ROSSLYN SHOPPING CENTRE DROP OFF AND LOAD,

RETURN BACK SAME ROUTE TO WONDERBOOM STATION, TURN RIGHT INTO ONDERSTEPOORT ROAD PROCEED AND TURN RIGHT INTO LAVENDER ROAD PROCEED AND TURN LEFT INTO ZAMBESI ROAD PROCEED, PASS SINOVILLE, PASS KOLONADE PROCEED AND TURN RIGHT INTO N1 SOUTH PROCEED AND TURN LEFT INTO STORNVOEL / MAMELODI OFF RAMP PROCEED AND TURN LEFT STORMVOEL ROAD TURN RIGHT INTO MASAKHANE ROAD TURN RIGHT INTO ZASM STREET, TURN RIGHT INTO DENNEBOOM STATION DROP OFF.

7.1.1.4 DENNEBOOM STATION MAIN TAXI RANK (Origin), EKANGALA TEMPORARY ALLOCATED TAXI RANK (Destination) - GPTSHMATA1929(1001MY1201D410052123)FROM DENNEBOOM STATION LOAD, TURN RIGHT INTO TSAMAYA ROAD, PROCEED AND TURN LEFT INTO BAVIAAN ROAD,PROCEED AND RIGHT INTO CULLINAN ROAD, PROCEED AND PASS CULLINAN SHOPPING CENTRE, PROCEED AND TURN LEFT INTO BRONKORSPRUIT ROAD, PROCEED AND TURN RIGHT INTO EKANGALA TAXI RANK, OFFLOAD AND LOAD.

RETURN SAME ROUTE

7.1.1.4 DENNEBOOM/MAMELODI EAST TAXI RANK (Origin), MIDRAND/ALEXANDRA/SANDTON CITY (Destination) -GPTSHMATA1927(1001MY1001KO10052121)FROM DENNEBOOM/MAMELODI EAST MAIN TAXI RANK, LOAD, PROCEED INTO MASAKHANE ROAD, PROCEED INTO WATLOO ROAD, PROCEED STRAIGHT INTO WATERMEYER ROAD, PROCEED AND TURN RIGHT INTO N4 WEST, PROCEED AND TURN LEFT N1 SOUTH, PROCEED AND PASS CENTURION, PROCEED TURN LEFT INTO OLD JOHANNESBURG ROAD, PROCEED AND TURN RIGHT INTO BRAKFONTEIN ROAD, PROCEED AND TURN LEFT INTO OLD JOHANNESBURG ROAD, PROCEED AND TURN RIGHT INTO R562 WEST, TURN LEFT INTO NOORDWYK LEYER ROAD, PLROCEED AND TURN LEFT INTO VODACOM BOULEVARD, OFFLOAD ONLY, TURN BACK INTO BOULEVARD ROAD, PROCEED AND TURN LEFT INTO NOORDWYK LEYER ROAD, PROCEED AND TURN LEFT INTO NEW ROAD AVENUE PROCEED AND TURN RIGHT INTO OLD PRETORIA MAIN ROAD, PROCEED AND TURN LEFT INTO SUID STREET, PROCEED INTO MIDRAND TAXI RANK, OFFLOAD ONLY, TURN RIGHT INTO SUID STREET, TURN LEFT INTO OLD PRETORIA MAIN ROAD, PROCEED AND TURN RIGHT INTO ALLENDALE ROAD, TURN LEFT MI SOUTH, PROCEED AND OFFRAMP LEFT INTO WOODMEAD ROAD, PROCEED AND TURN LEFT INTO WOODMEAD DRIVE, PROCEED AND TURN RIGHT INTO PRETORIA MAIN ROAD, PROCEED AND TURN LEFT INTO WATT AVENUE, PROCEED AND TURN LEFT INTO THIRD AVENUE, PROCEED INTO ALEXANDER MAIN TAXI RANK, OFFLOAD ONLY, PROCEED AND TURN RIGHT INTO THIRD AVENUE, PROCEED AND TURN LEFT INTO OLD PRETORIA MAIN ROAD, PROCEED AND TURN RIGHT INTO M85 (ARTRIGHT DRIVE), PROCEED AND TURN LEFT INTO KATHERINE AVENUE, TURN RIGHT SANDTON CITY MAIN TAXI RANK, OFFLOAD AND LOAD.

RETURN BACK USING SAME ROUTE.

7.1.1.4 DENNEBOOM/MAMELODI EAST TAXI RANK (Origin), HAMMANSKRAAL/KOPANONG MAIN TAXI RANK (Destination) - GPTSHMATA1928(1001MY1001N100052122)FROM DENNEBOOM STATION MAIN TAXI RANK, LOAD, TURN LEFT INTO TSAMAYA ROAD, PROCEED STRAIGHT INTO STORMVOEL STREET, PROCEED AND TURN RIGHT INTO N1 NORTH, PROCEED TURN LEFT AT WALLMANSTHAL OFF RAMP, TURN RIGHT INTO R101 NORTH, PROCEED AND CROSS DOUGLAS ROAD, PROCEED AND TURN LEFT INTO HAMMANSKRAAL/KOPANONG MAIN TAXI RANK.

FROM HAMMANSKRAAL KOPANONG MAIN TAXI RANK, LOAD, TURN RIGHT INTO HERMAN STREET, TURN RIGHT INTO R101, TURN LEFT TOWARDS WALLMANSTHAL ROAD, PROCEED AND TURN RIGHT INTO N1 SOUTH, PROCEED AND TURN LEFT INTO STORMVOEL/MAMELODI OFF RAMP, PROCEED AND TURN LEFT STORMVOEL ROAD, PROCEED AND TURN RIGHT INTO MASAKHANE ROAD, TURN RIGHT INTO ZASM STREET, PROCEE INTO DENNEBOOM MAIN TAXI RANK. OFFLOAD AND LOAD

7.1.1.4 DENNEBOOM STATION MAIN TAXI RANK (Origin), Ga-Kgapane (Duiwelskloof) (Destination) -GPTSH(MATA)1939(1001MY1208Q810278267)DENNEBOOM /MAMELODI EAST TAXI RANK. GA-KGAPANE MAIN

TAXI RANK FROM DENNEBOOM/MAMELODI EAST TAXI RANK, LOAD, TURN LEFT INTO TSAMAYA ROAD, PROCEED STRAIGHT AND JOIN STORMVOEL ROAD, TURN RIGHT INTO N1 NORTH, OFFRAMP INTO TZANEEN ROAD, PROCEED AND PASS PIETERSBURG, TURN RIGHT INTO SOLOMON DALE ROAD, PROCEED AND PASS MOEKETSI RAILWAY STATION, JOIN DUIWELKLOOF ROAD, TURN LEFT INTO MODJADJI DRIVE, TURN LEFT INTO GA-KGAPANE MAIN TAXI RANK. OFF-LOAD AND LOAD. RETURN BACK SAME ROUTE TO DENNEBOOM /MAMELODI EAST TAXI RANK.

7.1.1.4 MAMELODI EAST TEMPORARY ALLOCATED TAXI RANK (Origin), ROSSLYN MAIN TAXI RANK (Destination) -GPTSH(MATA)1931A1(10024D1001Q600170903)From Mamelodi East informal Taxi Rank join Baviaan Road proceed and turn left into Zambezi/ cullinan Road proceed, drop and load at Baviaanspoort, kameeldrift, Zambezi Shopping mall, kolonade, Sinoville proceed and turn right into Lavender road, turn left into Onderstepoort, proceed and pass Akasia proceed and join Brits Road proceed and join Rosslyn road proceed and turn left into Rosslyn Shopping Centre proceed and turn left into Rosslyn Taxi Rank drop and load all the way.

1) AOGPGP0127949 2) SS NTULI 7002035944080	 450 DF MALAN BOOM STR, PRETORIA, PRETORIA,
6	0142 PADNATO LOCAL TAXI ASSOCIATION
4) not available New OL6)	5) 1 x 15 (Seating) Gazette Number: GPGTSHW925 (22 Aug 2019)

- 7.1.) Proposed List of Routes
- 7.1.1.) Minibus taxi-type service
- 7.1.1.1. PRETORIA BLOED STREET RETAIL PARK MAIN TAXI RANK (Origin), DIE BEINES TEMPORARY ALLOCATED RANK (Destination) - GPTSH(PLTA)2402(1001MX1001UH00055104)FROM PRETORIA BLOED MAIN TAXI RANK, TURN RIGHT INTO POTGITER STREET, DROP OFF AND LOAD, JOIN MOGUL STREET, TURN LEFT INTO JERUSALEM STREET, TURN RIGHT INTO BLOED STREET, PROCEED STRAIGHT INTO DF MALAN ROAD, TURN LEFT INTO STAATSARTILLIERE STREET, TURN RIGHT INTO TECHNIKON STREET, DROP OFF AND LOAD, TURN LEFT INTO STYTZE WIERDER STREET, TURN RIGHT INTO MOKEL STREET, JOIN JAN HEUIKELMANN ROAD, DROP OFF AND LOAD, TURN RIGHT INTO BEMER STREET,TURN LEFT INTO VANDERHOFF STREET,TURN RIGHT INTO HORSNEK ROAD,TURN LEFT INTO RIEDFONTEIN ROAD,TURN LEFT INTO SWARTSPRIUT ROAD,TURN LEFT INTO VANDERHOFF ROAD,ENTER DIE BEINES TEMPORARY ALLOCATED RANK ,DROP OFF AND LOAD, RETURN BACK USING THE SAME ROUTE.
- 7.1.1.2. PRETORIA BLOED STREET RETAIL PARK MAIN TAXI RANK (Origin), PRETORIA STATION MAIN TAXI RANK (Destination) - GPTSH(PLTA)2403(1001MX1001RO00055105)FROM PRETORIA BLOED MAIN TAXI RANK, TURN LEFT INTO ANDRIES STREET, TURN RIGHT INTO SCHEIDEN STREET, DROP OFF, TURN RIGHT INTO BOSMAN STREET, PROCEED AND ENTER PRETORIA STATION MAIN TAXI RANK, DROP OFF ONLY,

RETURN

7.1.) Proposed List of Routes

FROM PRETORIA STATION MAIN TAXI RANK, PROCEED INTO BOSMAN STREETJOIN BOOM STREET, TURN RIGHT INTO BLOED STREET AND ENTER BLOED STREET, RETURN BACK TO THE PRETORIA BLOED RETAIL PARK MAIN TAXI RANK.

7.1.1.3. MARABASTAD MAIN TAXI RANK (Origin), DIE BEINES TEMPORARY ALLOCATED RANK (Destination) -GPTSH(PLTA)2401(1001IF1001UH00055103)FROM MARABASTAD TAXI RANK,LOAD, PROCEED AND TURN RIGHT INTO BLOED STREET, TURN RIGHT INTO DF MALAN ROAD, TURN LEFT INTO VAN DER HOF STREET, TURN RIGHT INTO BANADES STREET, DROP OFF AND LOAD, TURN RIGHT INTO VAN DER HOF ROAD, TURN RIGHT INTO HENDRECKS STREET, PROCEED TO SAREL STREET, PROCEED STRAIGHT TO BEVERLY STREET, OFLOAD AND LOAD, PROCEED AND TURN RIGHT INTO ALFRED BOEYES AND HALTMANN AVENUE, PROCEED AND TURN RIGHT INTO KENNETH STREET, PROCEED STRAIGHT INTO RIETFONTEIN ROAD,OFFLOAD AND LAOD, TURN LEFT INTO SWARTSPRUIT STREET, OFFLOAD AND LOAD, PROCEED TO VAN DER HOFF ROAD, PROCEED AND TURN RIGHT INTO DE BEINES, OFFLOAD AND LOAD.

RETURN BACK TO MARABASTAD MAIN TAXI RANK WITH THE SAME ROUTE.

1) AOGPGP012794	9 2) NCHUBI LINAH MOLEKOA	,	DLE BOWEN ST, PHILLIP NEL PARK,
7	4112070177083		AR, 0183 Atteridgeville Saulsville Taxi
4) not available 6)	New OL	Owners Associa 5) 1 x 15 (Seating)	ation

7.1.1.) Minibus taxi-type service

7.1.1.1. MPHALANE MAIN TAXI RANK (Origin), BLOED STREET RETAIL PARK MAIN TAXI RANK (Destination) -GPTSHASTOA0201(1000K01001Q500052573)FROM MPHALANE MAIN TAXI RANK,LOAD,TURN INTO RIGHT INTO MAUNDE STREET,TURN LEFT INTO HLAHLA STREET,TURN RIGHT INTO MAREKA STREET,JOIN SEISO STREET,TURN RIGHT INTO R104, PROCEED ,DROP OFF AND LOAD,TURN LEFT INTO BOOM STREET,TURN LEFT INTO ANDRIES STREET,TURN RIGHT INTO VERMEULIN STREET,TURN LEFT INTO DU-TOIT STREET, ENTER BLOED STREET RETAIL PARK MAIN TAXI RANK.

RETURN:

FROM PRETORIA RETAIL PARK MAIN TAXI RANK,LOAD,TURN LEFT INTO BLOED STREET,TURN LEFT INTO DF MALAN ROAD,TURN RIGHT INTO R104, DROP OFF AND LOAD,PROCEED STRAIGHT,TURN LEFT INTO SEISO STREET,JOIN MAREKA STREET,TURN LEFT INTO HLAHLA STREET, TURN RIGHT MAUNDE STREET,DROP OFF AND LOAD,PROCEED INTO EXTENTION 6,7,17 DROP OFF ONLY,RETURN BACK TO MPHALANE MAIN TAXI RANK.

7.1.1.2. MPHALANE MAIN TAXI RANK (Origin), BLOED STREET RETAIL PARK MAIN TAXI RANK (Destination) -GPTSHASTOA0201A1(1000K01001Q500052574)ALTERNATIVE:A1

FROM MPHALANE MAIN TAXI RANK,LOAD,TURN RIGHT INTO R104,TURN LEFT INTO PAND ROAD,DROP OFF AND LOAD,PROCEED TO LUITUS TURN RIGHT INTO ARCADIAN,OFFRAMP INTO N4 TO KWAGAA PLAZA,JOIN VOM HAGEN STREET,TURN RIGHT DF MALN ,TURN LEFT INTO STRUBEN STREET,TURN RIGHT INTO SHURBAT STREET,TURN LEFT INTO VERMEULIN STREET,TURN LEFT INTO DU-TOIT STREET,ENTER BLOED STREET RETAIL PARK MAIN TAXI RANK.

RETURN:

FROM PRETORIA RETAIL PARK MAIN TAXI RANK,LOAD,TURN LEFT INTO BLOED STREET,TURN LEFT INTO DF MALAN ROAD,TURN LEFT INTO VOM-HAGEN STREET,JOIN N4,OFF-RAMP JOIN ARCADIAN STREET,PROCEED TURN LEFT INTO LAUTUS STREET,PASS LUITUS SECTION JOIN R104,DROP OFF,TURN LEFT INTO MASUPA STREET,ENTRE MPHALANE MAIN TAXI RANK.

7.1.1.3. MPHALANE MAIN TAXI RANK (Origin), VANDERWALT STREET TAXI RANK (Destination) -GPTSHASTOA0202(1000K01000LC00052575)FROM MPHALANE MAIN TAXI RANK,LOAD,TURN RIGHT INTO MAUNDE STREET,TURN LEFT INTO KWAGGA ROAD,TURN RIGHT INTO SOUTER STREET,DROP OFF AND LOAD,JOIN SCHUMAN STREET,DROP OFF ONLY,PROCEED ,TURN LEFT INTO DU-TOIT STREET,DROP OFF,TURN LEFT INTO PRETORIUS STREET,TURN RIGHT INTO WANDER-WALT STREET, WANDER WALT TAXI RANK.

RETURN:

FROM WANDER- WALT MAIN TAXI RANK,LOAD,TURN LEFT INTO PROES STREET,TURN LEFT INTO SCHURBAT STREET,TURN RIGHT INTO SKINNNER STREET, JOIN MICHEL STREET,DROP OFF AND LOAD,TURN LEFT INTO KWAGGA ROAD,DROP OFF AND LOAD,TURN RIHGT INTO MAUNDE STREET,ENTER MPHALANE MAIN TAXI RANK.

ALTERNATIVE RETURN:

FROM WANDER- WALT MAIN TAXI RANK,LOAD,TURN LEFT INTO PROES STREET,RIGHT INTO DF MALAN ROAD TURN LEFT INTO VOM-HAGEN STREET,JOIN N4 PROCEED INTO KWAGGA PLAZAAR,OFF-RAMP AND JOIN ACADIAN STREET,PROCEED INTO KALAFONG HOSPITAL ,DROP OFF ONLY,TURN RIGHT INTO MORWE STREET,TURN LEFT INTO KOMANE STREET,TURN RIGHT INTO RAMUSHU STREET,DROP OFF ONLY,TURN LEFT INTO SEKHU STREET,TURN RIGHT INTO RAMOKGOPA STREET,ENTER MPHALANE MAIN TAXI RANK.

7.1.1.4. ATTERIDGEVILLE MPHALANE MAIN TAXI RANK (Origin), LAUDIUM MAIN TAXI RANK (Destination) -GPTSHASTOA0203(1000JT1001QF00052576)FROM MPHALANE MAIN TAXI RANK,LOAD,TURN RIGHT INTO MAUNDE STREET,PROCEED STRAIGHT INTO ISCOR TAXI RANK DROP ONLY,ALONG THE ROUTE OF DROP OFF AND LOAD,TURN LEFT INTO KWAGA ROAD,TURN RIGHT INTO TRANSORANGE STREET,DROP OFF AND LOAD,TURN LEFT INTO KWAGA ROAD,TURN RIGHT INTO JEWEL STREET,TURN RIGHT INTO TANGERINE STREET,PROCEED STRAIGHT TO 9TH STREET,ENTER LAUDIUM MAIN TAXI RANK.

RETURN:

FROM LAUDIUM MAIN TAXI RANK,LOAD,TURN LEFT INTO JEWEL STREET,PROCEED AND TURN LEFT INTO KWAGA ROAD,TURN LEFT INTO ISCOR TAXI RANK DROP OFF AND LOAD,TURN RIGHT INTO MAUNDE STREET,DROP OFF ONLY,PROCEED AND DROP OFF INTO BRAZAVILLE,EXTENTION 6,DROP OFF ONLY,EXTERNTION 17, PHOMOLONG DROP OFF ONLY,JOIN MAUNDE STREET, ENTER MPHALANE MAIN TAXI RANK.

7.1.1.5. MPHALANE MAIN TAXI RANK (Origin), ISCOR MAIN TAXI RANK (Destination) -GPTSHASTOA0204(1000K01000K900052581)FROM MPHALANE MAIN TAXI RANK,TURN RIGHT INTO MAUNDE STREET,PROCEED STRAIGHT TURN LEFT INTO SEKHU STREET,TURN RIGHT INTO MORWE STREET,TURN LEFT INTO TLOU STREET,TURN RIGHT INTO R104,TURN LEFT INTO CITRON STREET,TURN LEFT INTO

MAKHOSONKE STREET, TURN LEFT INTO RUTH FIRST, JOIN CITRON STREET, TURN LEFT INTO TLOU STREET, TURN RIGHT INTO MORWE STREET, TURN LEFT INTO SEKHU STREET, TUNR LEFT INTO MAUNDE STREET, PROCEED STRAIGHT INTO ISCOR MAIN TAXI RANK, RETURN SAME ROUTE

- 7.1.1.6. ATTERIDGEVILLE MPHALANE MAIN TAXI RANK (Origin), SAUSVILLE STATION MAIN TAXI RANK (Destination) -GPTSHASTOA0205(1000JT1000K100052583)FROM ATTRIDGEVILLE MAIN TAXI RANK,LOAD,TURN LEFT INTO MAUNDE STREET,TURN RIGHT INTO MASUPA STREET,PROCEED STRAIGHT,PASS SAULSVILLE STATION,DROP OFF AND LOAD,TURN RIGHT INTO SEKHU STREET,DROP OFF AND LOAD,TURN RIGHT INTO MAUNDE STREET,ENTRE MPHALANE MAIN TAXI RANK.RETURN BACK USING THE SAME ROUTE
- 7.1.1.7. ATTERIDGEVILLE MPHALANE MAIN TAXI RANK (Origin), SAUSVILLE STATION MAIN TAXI RANK (Destination) -GPSHASTOA0205A1(1000JS1000K100052586)ALTERNATIVE:A1 FROM MPHALANE MAIN TAXI RANK ,LOAD,TURN LEFT INTO MAUNDE STREET,PROCEED STRAIGHT INTO PHOMOLONG SECTION,DROP OFF AND LOAD ,BRAZAVILLE, DROP OFF AND LOAD MABUNDA SECTION,DROP OFF AND LOAD,EXTENTION 17,DROP OFF AND LOAD,SUPERMAKET DROP OFF AND LOAD,TURN LEFT INTO MOJAJI STREET,TURN LEFT INTO TLHAKOLE STREET,TURN RIGHT INTO CHAUKE STREET, PROCEED TURN LEFT INTO MASUPA STREET,PROCEED STRAIGHT INTO SAUSVILLE STATION.RETUN BACK SAME ROUTE. BACK TO MPHALANE MAIN TAXI RANK.
- 7.1.1.8. MPHALANE MAIN TAXI RANK (Origin), KALAFONG HOSPITAL TAXI RANK (Destination) -GPTSHASTOA0206(1000K01000K300052588)FROM MPHALANE MAIN TAXI RANK, ,TURN LEFT INTO MAUNDE STREET,TURN LEFT INTO KHOZA STREET,DROP OFF AND LOAD,PROCEED STRAIGHT TO TECHNICAL,DROP OFF AND LOAD,TURN RIGHT INTO KALAFONG MAIN TAXI RANK,RETURN BACK SAME ROUTE TO MPHALANE MAIN TAXI RANK
- 7.1.1.9. MPHALANE MAIN TAXI RANK (Origin), KALAFONG HOSPITAL TAXI RANK (Destination) -GPTSHASTOA0206A1(1000K01000K300052589)ALTERNATIVE A1: FROM MPHALANE MAIN TAXI RANK,LOAD,TURN RIGHT INTO MAUNDE STREET,DROP OFF AND LOAD,TURN LEFT INTO HLAHLA STREET,TURN RIGHT INTO MAREKA STREET,JOIN SEEISO STREET,DFROP OFF AND LOAD,TURN RIGHT INTO KALAFONG HOSPITAL,DROP OFF AND LOAD,RETURN BACK SAME ROUTE TO MPHALANE MAIN TAXI RANK
- 7.1.1.1 MPHALANE MAIN TAXI RANK (Origin), LAUDIUM MAIN TAXI RANK (Destination) -GPTSHASTOA0207(1000K01001QF00052590)FROM MPHALANE MAIN TAXI RANK,LOAD,TURN INTO RIGHT INTO MAUNDE STREET,DROP OFF AND LOAD,TURN RIGHT INTO KWAGA ROAD,TURN RIGHT INTO SCHURINEBERG STREET,ENTRE LADIUM MAIN TAXI RANK

RETURN:

FROM LAUDIUM MAIN TAXI RANK,LOAD,TURN RIGHT INTO SCHURINEBERG STREET,TURN LEFT INTO KWAGA ROAD,TURN LEFT INTO MAUNDE STREET,DROP OFF AND LOAD,PROCEED INTO EXTENTION 6,7,17,DROP OFF AND LOAD,RETURN BACK TO MPHALANE MAIN TAXI RANK.

- 7.1.1.1 MPHALANE MAIN TAXI RANK (Origin), ATTERIDGEVILLE STATION TAXI RANK (Destination) -GPTSHASTOA0208(1000K01000JT00052592)FROM MPHALANE MAIN TAXI RANK,TURN RIGHT INTO MAUNDE STREET,TURN RIGHT INTO HLAHLA STREER,PROCEED STRAIGHT TURN LEFT INTO LETSWALO STREET,TURN LEFT INTO MADIBA STREET,DROP OFF AND LOAD,TURN RIGHT INTO MAGOMBANE STREET,TURN LEFT INTO MAUNDE STREET,TURN RIGHT INTO HLAHLA STREET,PROCEED STRIAGHT INTO MORWE STREET,TURN LEFT INTO RIGHT ENTER ATTRIDGEVILLE STATION,DROP OFF AND LOAD,RETURN BACK SAME ROUTE BACK TO MPHALANE MAIN TAXI RANK.
- 7.1.1.1 MPHALANE MAIN TAXI RANK (Origin), EXTENSION 6,7&17;RAZAVILLE;PHOMOLONG (Destination) -GPTSHASTOA0209(1000K01000GX00052593)FROM MPHALANE MAIN TAXI RANK,TURN LEFT INTO MAUNDE STREET,PROCEED,PASS PHOMOLONG SECTION,DROP OFF AND LOAD,BRAZAVILLE,SUPERMARKET DROP OFF AND LOAD,TURN LEFT INTO MASUPA STREET,TURN RIGHT INTO RAMOKGOPA STREET DROP OFF AND LOAD,TURN LEFT INTO KOMANE STREET,TURN RIGHT INTO MORWE STREET,RETURN BACK SAME ROUTE TO MPHALANE MAIN TAXI RANK.
- 7.1.1.1 MPHALANE MAIN TAXI RANK (Origin), PRETORIA RETAIL PARK MAIN TAXI RANK (Destination) -GPTSHASTOA0210(1000K01001MX00052594)FROM MPHALANE MAIN TAXI RANK,TURN LEFT INTO MASUPA STREET,TURN RIGHT INTO CHURCH STREET (R104),TURN LEFT INTO DF MALAN ROAD,TURN RIGHT INTO BOOM STREET,TURN LEFT INTO MARABASTARD MAIN TAXI RANK,DROP OFF ONLY,TURN RIGHT INTO ANDRIES STREET,TURN LEFT INTO VERMEULIN STREET,TURN LEFT INTO VANDER-WALT MAIN TAXI RANK.

RETURN:

FROM WANDER- WALT MAIN TAXI RANK, LOAD, TURN LEFT INTO PROED STREET, RIGHT INTO DF MALAN

ROAD,OFF-RAMP INTO T.U.T,TURN LEFT INTO VAN-DEMBERG STREET,TURN RIGHT INTO STAATSARTILLERIE STREET,TURN LEFT INTO DUPLESSI STREET,TURN LEFT INTO ALBERTINO STREET,TURN RIGHT INTO MOKEL STREET,TURN LEFT INTO SECHARACHANG STREET,TURN RIGHT INTO N4,OFFRAMP INTO ARCADIAN STREET,TURN LEFT INTO LAUTUS STREET,PROCEED TO LAUTUAS EXTENTION,TURN RIGHT JOIN R104,TURN LEFT INTO MASUPA STREET,TURN RIGHT INTO MAUNDE STREET,JOIN R511,TURN LEFT INTO R512,TURN LEFT INTO R104, PROCEED INTO BROEDERSTROOM TAXI RANK,DROP OFF AND LOAD,PROCEED AND TURN RIGHT INTO MPHALANE MAIN TAXI RANK.

1) AOGPGP0127949	2) MORONGOA PHILLIPINE PH	ALAFALA 3) 16 DE PERS STREET, NELLMAPIUS, MAMELODI
9	6911250376086	EAST, 0161 MAMELODI AMALGAMATED TAXI
		ASSOCIATION
4) LGPGP0136985	Amendment of Route	5) 1 x 14 (Seating)
6)		Gazette Number: GPGTSHW925 (22 Aug 2019)

7.1.) Proposed List of Routes

7.1.1.) Minibus taxi-type service

7.1.1.1. DENNEBOOM STATION MAIN TAXI RANK (Origin), PRETORIA BLOED STREET MAIN TAXI RANK (Destination) -GPTSHMATA1901(1001MY1001OL00052037)FROM DENNEBOOM/MAMELODI EAST TAXI RANK, LOAD, TURN LEFT INTO TSAMAYA ROAD,PROCEED TO WATLOO ROAD, TURN RIGHT INTO OLD PRETORIA ROAD, PROCEED INTO CHURCH STREET, PROCEED AND TURN LEFT INTO PRINSLOO STREET,TURN RIGHT INTO PRETORIUS STREET, TURN RIGHT INTO VANDER WALT STREET, PROCEED AND TURN RIGHT INTO BLOED STREET TAXI RANK, OFFLOAD AND LOAD. OFFLOAD AND LOAD ALL THE WAY.

RETURN ROUTE:

FROM BLOED STREET MAIN TAXI RANK, LOAD, TURN RIGHT INTO PRINSLOO STREET, PROCEED AND TURN LEFT INTO VERMELEUN STREET, PROCEED INTO CHURCH STREET, PROCEED TO OLD PRETORIA ROAD, PROCEED AND TURN LEFT INTO WATLOO ROAD, TURN INTO ZASM STREET, TURN INTO MASAKHANE ROAD, PROCEED AND ENTER DENNEBOOM/ MAMELODI EAST TAXI RANK, OFFLOAD AND LOAD ALL THE WAY.

7.1.1.2. DENNEBOOM\MAMELODI MAIN TAXI RANK (Origin), PRETORIA CBD (Destination) -GPTSHMATA1901A1(1001MY1001OL00052038)ALTERNATIVE 1. FROM DENNEBOOM STATION MAIN TAXI RANK, PROCEED AND JOIN PRETORIUS STREET, COLBAYN, PROCEED AND TURN LEFT INTO HEMILTON ROAD, TURN RIGHT IN EASLYN STREET, PROCEED TO SUNNYSIDE, JOIN SKINNER STREET, TURN RIGHT VAN DER WALT STRET, PROCEED INTO BLOED STREET, PROCEED TO BLOED STREET MAIN TAXI RANK, OFFLOAD ONLY,

RETURN ROUTE:

FROM BLOED STREET MAIN TAXI RANK, TURN RIGHT INTO BOOM STREET, TURN RIGHT INTO PRINSLOO STREET, LOAD, PROCEED AND TURN LEFT INTO SCHOEMAN STREET, PROCEED STRAIGHT INTO N4 EAST, TURN LEFT INTO WATERMEYER STREET, PROCEED STRAIGHT INTO WATLOO ROAD, PROCEED AND TURN LEFT INTO ZASM STREET, PROCEED AND TURN RIGHT INTO MASAKHANE STREET, PROCEED AND ENTER DENNEBOOM STATION MAIN TAXI RANK. OFFLOAD AND LOAD.

7.1.1.3. DENNEBOOM STATION MAIN TAXI RANK (Origin), BOSMAN STATION TAXI RANK (Destination) -GPTSHMATA1902(1001MY1001K100052041)FROM DENNEBOOM STATION MAIN TAXI RANK, LOAD, PROCEED STRAIGHT INTO MASAKHANE ROAD, PROCEED STRAIGHT INTO WATLOO ROAD, PROCEED STRAIGHT INTO WATERMEYER ROAD, PROCEED AND TURN RIGHT INTO N4 WEST, PROCEED STRAIGHT INTO PRETORIUS STREET, PROCEED AND TURN LEFT INTO GORDON ROAD, LOAD AND OFFLOAD, PROCEED AND TURN RIGHT INTO DUNCAN STREET, OFFLOAD ONLY, PROCEED AND TURN RIGHT INTO LYNWOOD ROAD, LOAD AND OFFLOAD, PROCEED AND TURN RIGHT INTO PARK STREET, OFFLOAD, PROCEED AND PASS LOFTUS STADIUM, PROCEED AND TURN LEFT INTO ANDRIES STREET OFFLOAD PROCEED AND TURN RIGHT INTO BOSMAN STATION MAIN TAXI RANK, LOAD AND OFFLOAD.

RETURN USING SAME ROUTE:

7.1.1.4. DENNEBOOM/MAMELODI EAST TAXI RANK (Origin), MARABASTAD VIA GEZINA/SOUTPAN/CHAMBELIN (Destination) - GPTSHMATA1903(1001MY1001IF00052042)(A) FROM DENNEBOOM TAXI RANK, LOAD, TURN LEFT INTO TSAMAYA ROAD, PROCEED TO STORMVEOL ROAD, PROCEED TO MICHAEL BRINK STREET, TURN LEFT INTO D.F. MALAN, TURN RIGHT INTO H.F VERWOED DRIVE, PROCEED AND TURN RIGHT INTO DR SALVAGE ROAD, PROCEED TURN LEFT INTO BLOED STREET, PROCEED TURN RIGHT INTO JERUSALEM STREET, PROCEED AND ENTER JERUSALEM TAXI RANK, OFFLOAD AND LOAD ALL THE WAY.

RETURN ROUTE: FROM JERUSALEM TAXI RANK, LOAD, PROCEED TO BOOM STREET, PROCEED AND TURN LEFT INTO DR

SALVAGE STREET, PROCEED AND TURN LEFT INTO VOORTREKKER ROAD, PROCEED TURN RIGHT INTO FREDERIKA STREET, PROCEED AND STURN RIGHT INTO FRATES STREET, PROCED AND TURN LEFT INTO MICHAEL BRIK, PROCEED TO STORMVOEL ROAD, PROCEED AND TURN RIGHT INTO MASAKHANE ROAD, PROCEED AND TURN RIGHT INTO ZASM STREET, TURN RIGHT INTO MASAKHANE STREET, PROCEED AND ENTER DENNEBOOM TAXI RANK, OFFLOAD AND LOAD ALL THE WAY.

7.1.1.5. DENNEBOOM/MAMELODI EAST TAXI RANK (Origin), MARABASTAD VIA GEZINA/SOUTPAN/CHAMBELIN (Destination) - GPTSHMATA1903A1(1001MY1001IF00052044)FROM DENNEBOOM TAXI RANK, LOAD, TURN LEFT INTO TSAMAYA ROAD, PROCEED TO STORMVOEL, PROCEED AND TURN LEFT INTO SOUTPAN ROAD, PROCEED TO BLOED STREET, OFFLOAD ONLY, TURN RIGHT INTO JERUSALEM STREET, PROCEED AND ENTER JERUSALEM TAXI RANK, OFFLOAD AND LOAD ALL THE WAY.

RETURN ROUTE:

FROM JERUSALEM TAXI RANK, LOAD, TURN RIGHT INTO BOOM STREET, PROCEED TO DR SALVAGE, PROCEED TO SOUTPAN ROAD, PROCEED AND TURN LEFT INTO SOUTPAN, PROCEED INTO MICHAEL BRINK, PROCEED TO STORMVOEL, PROCEED TO MASAKHANE ROAD, PROCEED AND TURN RIGHT INTO ZASM STREET, TURN RIGHT INTO MASAKHANE STREET, PROCEED AND ENTER DENNEBOOM TAXI RANK, OFFLOAD AND LOAD ALL THE WAY.

7.1.1.6. DENNEBOOM/MAMELODI EAST TAXI RANK (Origin), MARABASTAD VIA GEZINA/SOUTPAN/CHAMBELIN (Destination) - GPTSHMATA1903A2(1001MY1001IF00052045)FROM DENNEBOOM TAXI RANK, TURN RIGHT INTO TSAMAYA ROAD, PROCEED TO STORMVOEL ROAD,PROCEED TO MICHAEL BRINK, TURN LEFT INTO CHAMBERLIAN ROAD, PROCEED TURN RIGHT INTO SOUTPAN ROAD,PROCEED TO BLOED STREET, OFFLOAD ONLY, TURN RIGHT INTO JERUSALEM STREET, PROCEED AND ENTER JERUSALEM TAXI RANK, OFFLOAD AND LOAD ALL THE WAY.

RETURN ROUTE:

FROM JERUSALEM TAXI RANK, LOAD, TURN RIGHT INTO BOOM STREET, PROCEED TO DR SALVAGE, PROCEED TO SOUTPAN ROAD, PROCEED AND TURN LEFT INTO SOUTPAN, PROCEED TO STORMVOEL, PROCEED TO MASAKHANE ROAD, PROCEED AND TURN RIGHT INTO ZASM STREET, TURN RIGHT INTO MASAKHANE STREET, PROCEED AND ENTER DENNEBOOM TAXI RANK, OFFLOAD AND LOAD ALL THE WAY

7.1.1.7. DENNEBOOM/MAMELODI EAST TAXI RANK (Origin), MARABASTAD VIA GEZINA/SOUTPAN/CHAMBELIN (Destination) - GPTSHMATA1903A3(1001MY1001IF00052051)FROM MAMELODI EAST TAXI RANK, LOAD, TURN LEFT INTO TSAMAYA ROAD, TURN RIGHT INTO CROSS ROAD, PROCEED INTO LEDWABA STREET, PROCEED INTO SIBANDA STREET, TURN RIGHT INTO TSAMAYA ROAD, PASS DENNEBOOM TAXI RANK, PROCEED TO STORMVEOL ROAD, PROCEED TO MICHAEL BRINK STREET, TURN LEFT INTO D.F. MALAN, TURN RIGHT INTO H.F VERWOED DRIVE, PROCEED AND TURN RIGHT INTO DR SALVAGE ROAD, PROCEED TURN LEFT INTO BLOED STREET, PROCEED TURN RIGHT INTO JERUSALEM STREET, PROCEED AND ENTER JERUSALEM TAXI RANK, OFFLOAD AND LOAD ALL THE WAY.

RETURN ROUTE:

FROM JERUSALEM TAXI RANK, LOAD, PROCEED TO BOOM STREET, PROCEED AND TURN LEFT INTO DR SALVAGE STREET, PROCEED AND TURN LEFT INTO VOORTREKKER ROAD, PROCEED TURN RIGHT INTO FREDERIKA STREET, PROCEED AND TURN RIGHT INTO FRATES STREET, PROCEED AND TURN LEFT INTO MICHAEL BRINK, PROCEED TO STORMVOEL ROAD, PROCEED AND TURN RIGHT INTO MASAKHANE ROAD, PROCEED INTO TSAMAYA ROAD, TURN LEFT INTO SIBANDA STREET, TURN RIGHT INTO LEDWABA STREET, PROCEED INTO CROSS ROAD, PROCEED AND TURN LEFT INTO TSAMAYA ROAD, PROCEED AND ENTER MAMELODI EAST TAXI RANK, OFFLOAD AND ALL THE WAY.

7.1.1.8. DENNEBOOM/MAMELODI EAST TAXI RANK (Origin), MARABASTAD VIA GEZINA/SOUTPAN/CHAMBELIN (Destination) - GPTSHMATA1903A4(1001MY1001IF00052052)FROM MAMELODI EAST TAXI RANK, LOAD, TURN LEFT INTO TSAMAYA ROAD, TURN RIGHT INTO CROSS ROAD, PROCEED INTO LEDWABA STREET, PROCEED INTO SIBANDA STREET, TURN RIGHT INTO TSAMAYA ROAD, PASS DENNEBOOM TAXI RANK, PROCEED TO STORMVEOL ROAD, TURN LEFT INTO SOUTPAN ROAD, PROCEED TO DR SALVAGE ROAD, PROCEED STRAIGHT INTO BLOED STREET, OFFLOAD AND LOAD, PROCEED AND TURN RIGHT INTO JERUSALEM STREET, PROCEED AND ENTER MARABASTAD MAIN TAXI RANK, OFFLOAD AND LOAD.

RETURN USING SAME ROUTE

7.1.1.9. NELLMAPIUS TAXI RANK (Origin), MARABASTAD\JERUSELEM TAXI RANK (Destination) -GPTSHMATA1904(1000PO1001IF00052069)FROM NELLMAPIUS TOWNSHIP MAIN TAXI RANK, LOAD, PROCEED TO ALWYN STREET, TURN RIGHT INTO OLD PRETORIA STREET,TURN RIGHT INTO HANS STRYDOM , TURN RIGHT INTO N4 WEST ,PROCEED TO PRETORIUS STREET, PROCEED AND TURN RIGHT INTO BOSMAN

STREET, PROCEED TURN LEFT INTO BLOEDSTREET, PROCEED TURN RIGHT INTO JERUSALEM STREET, PROCEED AND ENTER JERUSALEM TAXI RANK, OFFLOAD AND LOAD.

RETURN ROUTE:

FROM JERUSALEM TAXI RANK, LOAD, PROCEED TO BOOM STREET, PROCEED AND TURN RIGHTY INTO ANDRIES STREET, PROCEED AND TUR NLEFT INTO SCHOEMAN STREET, PROCEED TO N2 EAST, PROCEED, TURN HANS STRYDOM STREET, PROCEED AND TURN LEFT INTO OLD PRETORIA ROAD, PROCEED AND TURN ALWYN STREET, PROCEED AND ENTER NELLMAPIUS TOWN, OFFLAOD AND LOAD ALL THE WAY.

7.1.1.1 NELLMAPIUS MAIN TAXI RANK (Origin), PRINSLOO TEMPORARY ALLOCATED TAXI RANK (Destination) -GPTSHMATA1905(1000PN1000LT00052070)FROM NELLMAPIUS MAIN TAXI RANK, LOAD, PROCEED TO ALWYN STREET, TURN RIGHT INTO OLD PRETORIA ROAD, PROCEED TO CHURCH STREET, PROCEED AND TUR NLEFT IJNTO PRINSLOO STREET, TURN RIGHT INTO PRETORIA STREET, PROCEED AND TURN RIGHT INTO VANDERWALT STREET, PROCEED TO BLOED TAXI RANK, OFFLOAD, PROCEED AND TURN RIGHT INTO BOOM STREET, PROCEED INTO PRINSLOO STREET, AND ENTER PRINSLOO STREET TEMPORARY RANK, OFFLOAD AND LOAD ALL THE WAY.

RETURN ROUTE:

FROM PRINSLOO STREET TEMPORARY TAXI RANK, LOAD, PROCEED AND TURN LEFT INTO CHURCH STREET, PROCEED TO OLD PRETORIA ROAD, PROCEED AND TURN LEFT INTO ALWYN STREET, AND ENTER NELLMAPIUS TAXI RANK, OFFLOAD AND LOAD ALL THE WAY.

7.1.1.1 NELLMAPIUS MAIN TAXI RANK (Origin), BOSMAN STATION TAXI RANK (Destination) -GPTSHMATA1906(1000PN10012J00052071)FROM NELLMAPIUS TAXI RANK, LOAD, PROCEED TO ALWYN STREET, TURN LEFT INTO LESEDI STREET, PROCEED TO OLD PRETORIA ROAD, TURN LEFT INTO SIMON VERMOTEN, PROCEED AND TURN RIGHT INTO N4, PROCEED TO PRETORIUS STREET, TURN LEFT INTO PAUL KRUGER STREET,TURN RIGHT INTO SCHIDING STREET,PROCEED TO BOSMAN STATION, OFFLOAD,

RETURN BY TURNING RIGHT INTO JACOB MAREE STREET, TURN RIGHT INTO SCHOEMAN STREET, BACK INTO N4 EAST, PROCEED TURN LEFT INTO SIMON VERMOTEN, PROCEED AND TURN RIGHT INTO OLD PRETORIA ROAD, PROCEED AND ENTER NELLMAPIUS TAXI RANK, OFFLOAD AND LOAD ALL THE WAY.

7.1.1.1 NELLMAPIUS MAIN TAXI RANK (Origin), PRETORIA BLOED STREET MAIN TAXI RANK (Destination) -GPTSHMATA1907(1000PN1001OL00052072)FROM NELLMIPIUS TAXI RANK, LOAD, PROCEED INTO ALWYN STREET, TURN RIGHT INTO OLD PRETORIA ROAD, PROCEED AND TURN LEFT INTO WATERMEYER ROAD, PROCEED AND TURN RIGHT INTO N4 WEST, PROCEED TO PRETORIA STREET, PROCEED AND TURN RIGHT INTO BEATRICE STREET, PROCEEDAND TURN LEFT INTO DR SALVAGE ROAD, PROCEED TO BLOED STREET, OFFLOAD AND LOAD ALL THE WAY.

RETURN ROUTE:

FROM BLOED STREET, LOAD, TURN RIGHT INTO BOOM STREET, PROCEED AND TURN RIGHT INTO PRINSLOO STREET, PROCEED AND TURN RIGHT INOT PRINSLOO STREET, PROCEED AND TURN LEFT INTO WATERMEYER ROAD, PROCEED AND TURN RIGHT INTO PRETORIA ROAD, PROCEED AND TURN LEFT INTO ALWYN STREET, PROCEED AND ENTER NELLMAPIUS TAXI RANK, OFFLOAD AND LOAD ALL THE WAY.

7.1.1.1 NELLMAPIUS MAIN TAXI RANK (Origin), PRETORIA BLOED STREET MAIN TAXI RANK (Destination) -GPTSHMATA1907A1(1000PN10010L00052073)FROM NELLMIPIUS TAXI RANK, LOAD, PROCEED ALWYN STREET, TURN RIGHT INTO OLD PRETORIA ROAD, PROCEED TRURN RIGHT INTO SILVERTON OAKLAND ROAD, PROCEED TO STORMVOEL ROAD, PROCEED TO MICHAEL BRINK ROAD, PROCEED AND TURN LEFT INTO H.F. VERWOED DRIVE, PROCEED AND TURN RIGHT INTO DOCTOR SAVAGE ROAD, PROCEDD TO BLOED STREET RANK OFFLOAD AND LOAD ALL THE WAY.

RETURN ROUTE:

FROM BLOED STREET TAXI RANK, TURN RIGHT INTO BOOM STREET, PROCEED TO DR SALVAGE ROAD, TURN LEFT INOT VOORTREKKER ROAD, PROCEED TURN RIGHT INTO FREDERIKA STREET, PROCEED AND TURN RIGHT INTO FRATES DRIVE, TURN LEFT INTO MICHAEL BRINK STREET, PROCEED TO STORMVOEL ROAD, PROCEED AND TURN RIGHT INTO SILVERTON AUCKLAND ROAD, PROCEED AND TURN RIGHT INTO PRETORIA ROAD, PROCEED AND TURN LEFT INTO ALWYN ROAD, PROCEED AND ENTER NELLMAPIUS TAXI RANK, OFFLOAD AND LOAD ALL THE WAY.

7.1.1.1 DENNEBOOM STATION MAIN TAXI RANK (Origin), BUFFERZONE/IKAGENG/PHOMOLONG/MAMELODI EXTENSION 6 TEMPORARY ALLOCATED TAXI RANK (Destination) -GPTSHMATA1908(1001MY1000GX00052074)FROM DENNEBOOM STATION MAIN TAXI RANK, LOAD, TURN RIGHT INTO TSAMAYA ROAD PROCEED INTO SERAPENG STREET, PASS MAMELODI DAY HOSPITAL PROCEED ,TURN LEFT INTO MOTIMALENYORA STREET, DROP OFF AND LOAD,PROCEED AND TURN RIGHT INTO POLOMETSI

STREET, DROP OFF AND LOAD, TURN RIGHT INTO MOLOKOLOKO STREET DROP OFF AND LOAD, PROCEED TURN RIGHT INTO HINTER LAND DRIVE, PROCEED AND PASS HANS STRYDOM ROAD, DROP OFF AND LOAD, PROCEED AND CHANGE INTO MOHWELERENG STREET PROCEED UP TO HANS STRYDOM ROAD DROP OFF AND LOAD.

RETURN BACK USING THE SAME ROUTES LOAD.

7.1.1.1 DENNEBOOM STATION MAIN TAXI RANK (Origin), SHELL GARAGE\PHOMOLONG\EXT 6 TEMPORARY ALLOCATED TAXI RANK (Destination) - GPTSHMATA1909(1001MY1000GX00052075)FROM DENNEBOOM STATION MAIN TAXI RANK, LOAD, TURN RIGHT INTO TSAMAYA ROAD PROCEED AND TURN RIGHT INTO HINTER LAND DRIVE PROCEED AND PASS HANS STRYDOM ROAD, DROP OFF AND LOAD,PROCEED AND CHANGE INTO MOHWELERENG STREET PROCEED UP TO HANS STRYDOM ROAD DROP OFF AND LOAD.

RETURN1:

FROM MAHWELERENG TURN LEFT INTO HANS STRYDOM ROAD, PROCEED TURN RIGHT INTO HINTER LAND DRIVE, PROCEED TURN LEFT INTO TSAMAYA ROAD PROCEED TURN LEFT INTO DENNEBOOM MAIN TAXI RANK, DROP OFF AND LOAD.

- 7.1.1.1 DENNEBOOM STATION MAIN TAXI RANK (Origin), LION BRIDGE\MOTIMALENYORA\EXT 4 TEMPORARY ALLOCATED TAXI RANK (Destination) - GPTSHMATA1910(1001MY1001MY00052076)FROM DENNEBOOM STATION MAIN TAXI RANK .TURN RIGHT INTO TSAMAYA ROAD PROCEED AND TURN RIGHT INTO PHIRI STREET PROCEED TURN LEFT INTO HINTER LAND DRIVE PROCEED AND TURN LEFT INTO BROADWAY DRIVE ,PROCEED AND JOIN PHATUDI STREET,PROCEED TURN LEFT INTO TSAMAYA ROAD ,PROCEED NAD TURN LEFT INTO THE DENNEBOOM MAIN TAXI RANK.DROP OFF AND LOAD.
- 7.1.1.1 DENNEBOOM STATION MAIN TAXI RANK (Origin), PHASE 5\RDP\LUSAKA\EXT1\EXT 5 TEMPORARY ALLOACTED TAXI RANK (Destination) - GPTSHMATA1911(1001MY1205RN00052079)FROM DENNEBOOM STATION MAIN TAXI RANK .TURN RIGHT INTO TSAMAYA ROAD PROCEED AND TURN RIGHT INTO SHILOBANE STREET DROP OFF AND LOAD,PROCEED TURN LEFT INTO HANS STRYDOM ROAD,PROCEED AND TURN RIGHT INTO HECTOR PIETERSON DRIVE DROP OFF AND LOAD.

RETURN BACK USING THE SAME ROUTES.

- 7.1.1.1 DENNEBOOM STATION MAIN TAXI RANK (Origin), MAHUBE\EXT10\EXT17 TEMPORARY ALLOCATED TAXI RANK (Destination) - GPTSHMATA1912(1001MY1000NP00052081)FROM DENNEBOOM STATION MAIN TAXI RANK .TURN RIGHT INTO TSAMAYA ROAD PROCEED AND TURN RIGHT INTO MALULEKE STREET, JOIN HANS STRYDOM,TURN LEFT IN TSAMAYA ROAD PROCEED AND TURN LEFT INTO DENNEBOOM STATION MAIN TAXI RANK.
- 7.1.1.1 DENNEBOOM STATION MAIN TAXI RANK (Origin), SANDS\MASEKO TEMPORARY ALLOCATED TAXI RANK (Destination) - GPTSHMATA1913(1001MY138EEQ00052086)FROM DENNEBOOM STATION MAIN TAXI RANK .TURN RIGHT INTO TSAMAYA ROAD PROCEED AND TURN LEFT INTO DR REBEIRO DRIVE, TURN RIGHT INTO SHABANGU STREET, AND PROCEED PASS MASEKO SHOPPING CENTRE, PROCEED AND JOIN TSOMO STREET, TURN LEFT INTO SIBANDA STREET, DROP OFF AND LOAD PROCEED TO WATERKLOOF STREET.THEN JOIN TSAMAYA ROAD, DROP OFF AND LOAD, THE PROCEED TO DENNEBOOM STATION MAIN TAXI RANK,

RETURN BACK USING THE SAME ROUTES.

7.1.1.2 DENNEBOOM STATION MAIN TAXI RANK (Origin), SANDS\KUBONE TEMPORARY ALLOCATED TAXI RANK (Destination) - GPTSHMATA1914(1001MY138AP600052094)FROM DENNEBOOM STATION MAIN TAXI RANK .TURN LEFT INTO TSAMAYA ROAD ,TURN RIGHT INTO MAKHUBELA STREET,DROP OFF AND LOAD ,JOIN KUBONE STREET,PROCEED INTO H.M PITJE STREET,TURN LEFT INTO TSOMO STREET DROP OFF AND LOAD,PROCEED TO BALEBOGENG CENTRE,DROP OFF AND LOAD.

RETURN BACK USING THE SAME ROUTES.

7.1.1.2 DENNEBOOM STATION MAIN TAXI RANK (Origin), NEW ROAD\B3 TEMPORARY ALLOCATED TAXI RANK (Destination) - GPTSHMATA1915(1001MY13743Y00052095)FROM DENNEBOOM STATION MAIN TAXI RANK LOAD, TURN LEFT INTO TSAMAYA ROAD, TURN RIGHT INTO MAKHUBELA STREET, DROP OFF AND LOAD, TURN LEFT INTO SHABANGU STREET, DROP OFF AND LOAD, TURN RIGHT INTO SIBANDA STREET, DROP OFF AND LOAD, PROCEED AND TURN RIGHT INTO MASEHLE STREET, DROP OFF AND LOAD, TURN RIGHT INTO KUBONE STREET, DROP OFF AND LOAD,

RETURN

FROM KUBONE STREET, PROCEED INTO MAKHUBELA STREET, DROP OFF AND LOAD, PROCEED AND TURN LEFT INTO TSAMAYA ROAD, DROP OFF AND LOAD, TURN RIGHT INTO DENNEBOOM STATION MAIN TAXI RANK.DROP OFF AND LOAD.

7.1.1.2 DENNEBOOM/MAMELODI EAST TAXI RANK (Origin), WATERKLOOF VIA HYPERAMA (INFORMALTAXI RANK) (Destination) - GPTSHMATA1917(1001MY1205O400052097)FROM DENNEBOOM/MAMELODI EAST TAXI RANK LOAD, PROCEED INTO MASAKHANE ROAD, DROP OFF AND LOAD PROCEED AND JOIN WATLOO ROAD, DROP OFF AND LOAD, PROCEED AND JOIN WATER MEYER STREET, DROP OFF AND LOAD, TURN LEFT INTO GLENWOOD ROAD, DROP OFF AND LOAD PROCEED AND TURN RIGHT INTO INGERSOL ROAD DROP OFF AND LOAD, PROCEED AND JOIN LOIS AVENUE DROP OFF AND LOAD, PROCEED STRAIGHT AND TURN RIGHT INTO HYPERAMA SHOPPING CENTRE DROP OFF AND LOAD.

RETURN BACK THE SAME ROUTE TO DENNEBOOM/ MAMELODI EAST TAXI RANK DROP OFF AND LOAD.

7.1.1.2 DENNEBOOM/MAMELODI EAST TAXI RANK (Origin), WATERKLOOF VIA LYNWOOD ROAD (BROOKLYN SHOPPING CENTRE) (Destination) - GPTSHMATA1918(1001MY1205O400052098)FROM DENNEBOOM/MAMELODI EAST TAXI RANK LOAD, PROCEED INTO MASAKHANE ROAD, PROCEED AND JOIN WATLOO ROAD, PROCEED AND JOIN WATER MEYER ROAD DROP OFF AND LOAD, PROCEED AND JOIN LYNBURG STREET DROP OFF AND LOAD, PROCEED AND TURN LEFT INTO GLENWOOD ROAD DROP OFF AND LOAD, TURN RIGHT INTO LYNWOOD ROAD DROP OFF AND LOAD, PROCEED STRAIGHT AND TURN LEFT INTO DUNCAN ROAD DROP OFF AND LOAD, TURN LEFT INTO CROWN STREET DROP OFF AND LOAD, PROCEED AND TURN RIGHT INTO BROOKLYN SHOPPING CENTRE DROP OFF AND LOAD.

RETURN BACK THE SAME ROUTE, DROP OFF AND LOAD.

7.1.1.2 DENNEBOOM/MAMELODI EAST TAXI RANK (Origin), ERASMUS KLOOF TAXI RANK (Destination) -GPTSHMATA1919(1001MY10011Q00052099)FROM DENNEBOOM/MAMELODI EAST TAXI RANK LOAD, PROCEED INTO MASAKHANE ROAD, TURN LEFT INTO SIMON VER MOOTEN ROAD DROP OFF AND LOAD, PROCEED STRAIGHT AND TURN LEFT INTO LYNWOOD ROAD DROP OFF AND LOAD, TURN RIGHT INTO HANS STRYDOM ROAD DROP OFF AND LOAD, PROCEED AND TURN LEFT INTO DELFY STREET DROP OFF AND LOAD, PROCEED AND TURN RIGHT INTO RUBEN STEIN ROAD DROP OFF AND LOAD, PROCEED STRAIGHT INTO ERASMUS KLOOF TAXI RANK DROP OFF AND LOAD.

RETURN BACK THE SAME ROUTE, AND DROPPING OFF AND LOAD.

7.1.1.2 DENNEBOOM/MAMELODI EAST TAXI RANK (Origin), SILVERLAKE TEMORARY ALLOCATED TAXI RANK (Destination) - GPTSHMATA1920(1001MY1000MM00052112)FROM DENNEBOOM/MAMELODI EAST TAXI RANK LOAD, PROCEED AND JOIN MASAKHANE ROAD, PROCEED AND JOIN SIMON VER MOOTEN ROAD DROP OFF AND LOAD, PROCEED AND TURN LEFT INTO LYNWOOD ROAD DROP OFF AND LOAD, PROCEED AND PASS HANSDRIJDOM ROAD, PROCEED STRAIGHT INTO SILVERLAKE TEMPORARY ALLOCATED TAXI RANK DROP OFF AND LOAD.

RETURN

FROM SILVERLAKE TEMPORARY ALLOCATED TAXI RANK LOAD, PROCEED AND JOIN LYNWOOD ROAD, PROCEED STRAIGHT AND TURN RIGHT INTO SIMON VER MOOTEN ROAD DROP OFF AND LOAD, PROCEED AND JOIN ZASAM STREET DROP OFF AND LOAD, PROCEED AND TURN RIGHT INTO MASAKHANE ROAD, PROCEED INTO DENNEBOOM/MAMELODI EAST TAXI RANK.

7.1.1.2 DENNEBOOM/MAMELODI EAST TAXI RANK (Origin), SILVERLAKE TEMORARY ALLOCATED TAXI RANK (Destination) - GPTSHMATA1920A1(1001MY1000MM00052113)FROM DENNEBOOM/MAMELODI EAST TAXI RANK LOAD, PROCEED INTO MASAKHANE ROAD, PROCEED AND JOIN SIMON VER MOOTEN ROAD DROP OFF AND LOAD, PROCEED AND TURN LEFT INTO OLD PRETORIA ROAD DROP OFF AND LOAD, PROCEED AND TURN RIGHT INTO LIBERTAS ROAD DROP OFF AND LOAD, PROCEED AND TURN LEFT INTO STELLENBERG ROAD DROP OFF AND LOAD, PROCEED AND PASS HANSDRIJDOM ROAD, PROCEED INTO TRADE CENTRE DROP OFF AND LOAD.

RETURN BACK THE SAME ROUTE, DROP OFF AND LOAD.

7.1.1.2 DENNEBOOM/MAMELODI EAST TAXI RANK (Origin), CONSTANTIA PARK TEMPORARY ALLOCATED TAXI RANK (Destination) - GPTSHMATA1921(1001MY1205OE00052114)FROM DENNEBOOM/MAMELODI EAST TAXI RANK LOAD, PROCEED AND JOIN MASAKHANE ROAD, PROCEED AND JOIN SIMON VER MOOTEN ROAD DROP OFF

AND LOAD, PROCEED AND TURN RIGHT INTO LYNWOOD ROAD DROP OFF AND LOAD, PROCEED AND TURN LEFT INTO GENERAL LOUIS BOTHA AVENUE DROP OFF AND LOAD, PROCEED STRAIGHT AND TURN LEFT INTO ATTER BURY ROAD DROP OFF AND LOAD, PROCEED TURN RIGHT INTO WINDSOR DRIVE DROP OFF AND LOAD, PROCEED AND TURN RIGHT INTO JAQUELINE STREET DROP OFF AND LOAD, PROCEED TURN LEFT INTO SERENE STREET DROP OFF AND LOAD, PROCEED AND TURN LEFT INTO ISIE SMUTS STREET DROP OFF AND LOAD, PROCEED AND TURN LEFT INTO DUVERNOY STREET DROP OFF AND LOAD, PROCEED STRAIGHT INTO CONSTANTIA PARK TEMPORARY ALLOCATED TAXI RANK DROP OFF AND LOAD.

RETURN BACK THE SAME ROUTE, DROP OFF AND LOAD.

7.1.1.2 DENNEBOOM/MAMELODI EAST TAXI RANK (Origin), ELARDUSPARK VIA MORELETA PARK TEMPORARY ALLOCATED TAXI RANK (Destination) - GPTSHMATA1922(1001MY1205MT00052115)FROM DENNEBOOM/MAMELODI EAST TAXI RANK LOAD, PROCEED AND JOIN MASAKHANE ROAD, PROCEED AND JOIN WATLOO ROAD, PROCEED AND JOIN WATER MEYER STREET DROP OFF AND LOAD, PROCEED AND TURN RIGHT INTO CUSSONIA STREET DROP OFF AND LOAD, PROCEED AND TURN LEFT INTO MEIRING NAUDE STREET DROP OFF AND LOAD, PROCEED AND CROSS LYNWOOD ROAD, PROCEED STRAIGHT INTO N1 SOUTH, PROCEED STRIAGHT AND TURN LEFT INTO DELMAS OFF RAMP, TURN RIGHT INTO ELARDUS PARK SHOPPING CENTRE DROP OFF AND LOAD.

RETURN BACK THE SAME ROUTE, DROP OFF AND LOAD.

7.1.1.2 DENNEBOOM/MAMELODI EAST TAXI RANK (Origin), WOODLOANDS/MORELETA EAST TEMPORARY ALLOCATED TAXI RANK (Destination) - GPTSHMATA1923(1001MY1205MW00052116)FROM DENNEBOOM/MAMELODI EAST TAXI RANK LOAD, PROCEED AND JOIN MASAKHANE ROAD, TURN LEFT INTO SIMON VER MOOTEN ROAD DROP OFF AND LOAD, PROCEED AND TURN LEFT INTO OLD PRETORIA ROAD DROP OFF AND LOAD, PROCEED TURN RIGHT INTO LIBERTAS ROAD DROP OFF AND LOAD, PROCEED TURN LEFT INTO STELLENBERG AVENUE DROP OFF AND LOAD, PROCEED AND TURN RIGHT INTO HANS STRYDOM ROAD DROP OFF AND LOAD, PROCEED AND TURN LEFT INTO OLYMPUS DRIVE DROP OFF AND LOAD, PROCEED AND JOIN DEVILLE BOIS MARVIL DRIVE DROP OFF AND LOAD, PROCEED AND PROCEED AND TURN RIGHT UPTO OLIVEWOOD CENTRE DROP OFF AND LOAD, PROCEED STRAIGHT UPTO ELARDUS PARK SHOPPING CENTRE DROP OFF AND LOAD.

RETURN BACK THE SAME ROUTE, DROP OFF AND LOAD.

7.1.1.3 DENNEBOOM/MAMELODI EAST TAXI RANK (Origin), ONBEKEND/WELBEKEND TEMPORARY ALLOCATED TAXI RANK (Destination) - GPTSHMATA1924(1001MY1205UD00052118)FROM DENNEBOOM/MAMELODI EAST TAXI RANK LOAD, PROCEED AND JOIN MASAKHANE ROAD, PROCEED AND JOIN SIMON VER MOOTEN ROAD DROP OFF AND LOAD, PROCEED AND TURN LEFT INTO LYWOOD ROAD DROP OFF AND LOAD, PROCEED AND TURN RIGHT INTO HANS STRYDOM ROAD DROP OFF AND LOAD, PROCEED AND TURN LEFT INTO GARSFONTEIN ROAD DROP OFF AND LOAD, PROCEED AND PASS PRETORIA EAST HOSPITAL DROP OFF AND LOAD, PASS WOODLANDS BOULEVARD, MOOIKLOOF, RIETFONTIEN, GROOTFONTEIN, TIERPOORT, PROCEED AND TURN LEFT INTO R25 TO BRONKHORSPRUIT, PROCEED AND TURN LEFT INTO M6(LYNWOOD ROAD) DROP OFF AND LOAD.

RETURN BACK THE SAME ROUTE, DROP OFF AND LOAD.

7.1.1.3 DENNEBOOM/MAMELODI EAST TAXI RANK (Origin), BROOKLYN TAXI RANK (Destination) -GPTSHMATA1925(1001MY1000L300052119)FROM DENNEBOOM/MAMELODI EAST TAXI RANK LOAD, PROCEED AND JOIN MASAKHANE ROAD, PROCEED AND JOIN SIMON VER MOOTEN ROAD DROP OFF AND LOAD, PROCEED AND TURN RIGHT INTO N4, TO PRETORIA, PROCEED AND TURN LEFT INTO GORDON ROAD DROP OFF AND LOAD, PROCEED AND JOIN DUNCAN ROAD DROP OFF AND LOAD, PROCEED UPTO BROOKLYN SHOPPING CENTRE TAXI RANK DROP OFF AND LOAD.

RETURN ROUTE:

FROM BROOKLYN SHOPPING CENTRE TAXI RANK LOAD, PROCEED INTO DUNCAN STREET, PROCEED AND TURN RIGHT INTO LYNWOOD ROAD DROP OFF AND LOAD, PROCEED AND TURN LEFT INTO LYNBURN ROAD DROP OFF AND LOAD, PROCEED TURN RIGHT INTO WATER MEYER STREET DROP OFF AND LOAD, PROCEED AND JOIN WATLOO ROAD, TURN LEFT INTO ZASM ROAD, PROCEED STRAIGHT INTO DENNEBOOM/MAMELODI EAST TAXI RANK.

7.1.1.3 DENNEBOOM/MAMELODI EAST TAXI RANK (Origin), CENTURION TAXI RANK (Destination) -GPTSHMATA1926(1001MY1001KT00052120)FROM DENNEBOOM/MAMELODI EAST MAIN TAXI RANK, LOAD, PROCEED INTO MASAKHANE ROAD, PROCEED INTO WATLOO ROAD, PROCEED INTO WATERMEYER ROAD, PROCEED AND TURN RIGHT INTO N4 WEST, PROCEED ANDD TURN LEFT INTO N1 SOUTH, PROCEED AND OFFRAMP LEFT INTO JOHN VOSTER DRIVE, PROCEED AND TURN RIGHT INTO LENCHEN AVENUE, TURN LEFT INTO SOUTH STREET, TURN LEFT INTO CENTURION MAIN TAXI RANK, OFFLOAD AND LOAD.

RETURN TRIP.

FROM CENTURION MAIN TAXI RANK, LOAD, TURN RIGHT INTO SOUTH STREET, PROCEED AND TURN RIGHT INTO HEUEEL STREET, PROCEED AND TURN LEFT INTO JOHN VOSTER DRIVE, PROCEED AND TURN LEFT INTO N1 NORTH, PROCEED AND TURN LEFT INTO N4 EAST, PROCEED AND TURN LEFT INTO WATERMEYER ROAD, PROCEED AINTO WATLOO ROAD, TURN LEFT INTO ZASM STREET, PROCEED AND TURN RIGHT INTO MASAKHANE ROAD, PROCEED AND ENTER DENNEBOOM STATION MAIN TAXI RANK, OFFLOAD AND LOAD,

7.1.1.3 DENNEBOOM/MAMELODI EAST TAXI RANK (Origin), MIDRAND/ALEXANDRA/SANDTON CITY (Destination) GPTSHMATA1927(1001MY1001KO10052121)FROM DENNEBOOM/MAMELODI EAST MAIN TAXI RANK, LOAD, PROCEED INTO MASAKHANE ROAD, PROCEED INTO WATLOO ROAD, PROCEED STRAIGHT INTO WATERMEYER ROAD, PROCEED AND TURN RIGHT INTO N4 WEST, PROCEED AND TURN LEFT N1 SOUTH, PROCEED AND PASS CENTURION, PROCEED TURN LEFT INTO OLD JOHANNESBURG ROAD, PROCEED AND TURN RIGHT INTO BRAKFONTEIN ROAD, PROCEED AND TURN LEFT INTO OLD JOHANNESBURG ROAD, PROCEED AND TURN RIGHT INTO R562 WEST, TURN LEFT INTO NOORDWYK LEYER ROAD, PLROCEED AND TURN LEFT INTO VODACOM BOULEVARD, OFFLOAD ONLY, TURN BACK INTO BOULEVARD ROAD, PROCEED AND TURN LEFT INTO NOORDWYK LEYER ROAD, PROCEED AND TURN LEFT INTO NEW ROAD AVENUE, PROCEED AND TURN RIGHT INTO OLD PRETORIA MAIN ROAD, PROCEED AND TURN LEFT INTO SUID STREET, PROCEED INTO MIDRAND TAXI RANK, OFFLOAD ONLY, TURN RIGHT INTO SUID STREET, TURN LEFT INTO OLD PRETORIA MAIN ROAD, PROCEED AND TURN RIGHT INTO ALLENDALE ROAD, TURN LEFT MI SOUTH, PROCEED AND OFFRAMP LEFT INTO WOODMEAD ROAD, PROCEED AND TURN LEFT INTO WOODMEAD DRIVE, PROCEED AND TURN RIGHT INTO PRETORIA MAIN ROAD, PROCEED AND TURN LEFT INTO WATT AVENUE, PROCEED AND TURN LEFT INTO THIRD AVENUE, PROCEED INTO ALEXANDER MAIN TAXI RANK, OFFLOAD ONLY, PROCEED AND TURN RIGHT INTO THIRD AVENUE, PROCEED AND TURN LEFT INTO OLD PRETORIA MAIN ROAD, PROCEED AND TURN RIGHT INTO M85 (ARTRIGHT DRIVE), PROCEED AND TURN LEFT INTO KATHERINE AVENUE, TURN RIGHT SANDTON CITY MAIN TAXI RANK, OFFLOAD AND LOAD.

RETURN BACK USING SAME ROUTE.

7.1.1.3 DENNEBOOM/MAMELODI EAST TAXI RANK (Origin), HAMMANSKRAAL/KOPANONG MAIN TAXI RANK (Destination) - GPTSHMATA1928(1001MY1001N100052122)FROM DENNEBOOM STATION MAIN TAXI RANK, LOAD, TURN LEFT INTO TSAMAYA ROAD, PROCEED STRAIGHT INTO STORMVOEL STREET, PROCEED AND TURN RIGHT INTO N1 NORTH, PROCEED TURN LEFT AT WALLMANSTHAL OFF RAMP, TURN RIGHT INTO R101 NORTH, PROCEED AND CROSS DOUGLAS ROAD, PROCEED AND TURN LEFT INTO HAMMANSKRAAL/KOPANONG MAIN TAXI RANK.

FROM HAMMANSKRAAL KOPANONG MAIN TAXI RANK, LOAD, TURN RIGHT INTO HERMAN STREET, TURN RIGHT INTO R101, TURN LEFT TOWARDS WALLMANSTHAL ROAD, PROCEED AND TURN RIGHT INTO N1 SOUTH, PROCEED AND TURN LEFT INTO STORMVOEL/MAMELODI OFF RAMP, PROCEED AND TURN LEFT STORMVOEL ROAD, PROCEED AND TURN RIGHT INTO MASAKHANE ROAD, TURN RIGHT INTO ZASM STREET, PROCEE INTO DENNEBOOM MAIN TAXI RANK. OFFLOAD AND LOAD

7.1.1.3 DENNEBOOM STATION MAIN TAXI RANK (Origin), EKANGALA TEMPORARY ALLOCATED TAXI RANK (Destination) - GPTSHMATA1929(1001MY1201D410052123)FROM DENNEBOOM STATION LOAD, TURN RIGHT INTO TSAMAYA ROAD, PROCEED AND TURN LEFT INTO BAVIAAN ROAD,PROCEED AND RIGHT INTO CULLINAN ROAD, PROCEED AND PASS CULLINAN SHOPPING CENTRE, PROCEED AND TURN LEFT INTO BRONKORSPRUIT ROAD, PROCEED AND TURN RIGHT INTO EKANGALA TAXI RANK, OFFLOAD AND LOAD.

RETURN SAME ROUTE

7.1.1.3 DENNEBOOM/MAMELODI EAST TAXI RANK (Origin), WONDERBOOM STATION/WONDERPARK/ROSSLYN (Destination) - GPTSHMATA1931(1001MY1000N800052124)FROM DENNEBOOM/MAMELODI EAST TAXI RANK LOAD, INTO TSAMAYA ROAD PROCEED AND JOIN STORMVOEL PROCEED TURN RIGHT INTO N1 TO PIETERSBURG PROCEED TURN LEFT INTO ZAMBESI DRIVE PROCEED PASS KOLONADE, SINOVILLE PROCEED AND TURN RIGHT INTO LAVENDER ROAD, TURN LEFT INTO ONDERSTEPOORT ROAD TURN LEFT INTO M1 TO PRETORIA PROCEED UPTO WONDERBOOM STATION DROP OFF AND LOAD, TURN RIGHT INTO RACHEL DE BEER STREET PROCEED PASS THERESA PARK DROP OFF, PROCEED ON RACHEL DE BEER, PROCEED AND JOIN BRITS ROAD, CROSS OVER (R80) MABOPANE HIGHWAY TURN RIGHT INTO HEINRICH AVENUE TURN RIGHT INTO WONDERPARK SHOPPING CENTRE DROP OFF AND LOAD, FROM WONDERPARK SHOPPING CENTRE TURN LEFT INTO HEINRICH AVENUE TURN LEFT INTO BRITS ROAD PROCEED AND TURN LEFT INTO R80 MABOPANE HIGHWAY PROCEED UNTIL AT ROSSLYN OFF RAMP TURN LEFT INTO BRITS ROAD PROCEED AND JOIN ROSSLYN ROAD INTO ROSSLYN SHOPPING CENTRE DROP OFF AND LOAD,

RETURN BACK SAME ROUTE TO WONDERBOOM STATION, TURN RIGHT INTO ONDERSTEPOORT ROAD

PROCEED AND TURN RIGHT INTO LAVENDER ROAD PROCEED AND TURN LEFT INTO ZAMBESI ROAD PROCEED, PASS SINOVILLE, PASS KOLONADE PROCEED AND TURN RIGHT INTO N1 SOUTH PROCEED AND TURN LEFT INTO STORNVOEL / MAMELODI OFF RAMP PROCEED AND TURN LEFT STORMVOEL ROAD TURN RIGHT INTO MASAKHANE ROAD TURN RIGHT INTO ZASM STREET, TURN RIGHT INTO DENNEBOOM STATION DROP OFF.

7.1.1.3 DENNEBOOM/MAMELODI EAST TAXI RANK (Origin), WONDERBOOM STATION/WONDERPARK/ROSSLYN (Destination) - GPTSHMATA1931A1(1001MY1000N900052125)FROM DENNEBOOM/MAMELODI EAST TAXI RANK LOAD, INTO TSAMAYA ROAD PROCEED AND JOIN STORMVOEL PROCEED TURN RIGHT INTO N1 TO PIETERSBURG PROCEED TURN LEFT INTO ZAMBESI DRIVE PROCEED PASS KOLONADE, SINOVILLE PROCEED AND TURN RIGHT INTO LAVENDER ROAD, TURN LEFT INTO ONDERSTEPOORT, PROCEED AND PASS AKASIA, PROCEED AND JOIN BRITS ROAD PROCEED AND JOIN ROSSELYN ROAD, PROCEED STRAIGHT INTO ROSSLYN TAXI RANK DROP OFF AND LOAD.

RETURN BACK THE SAME ROUTE. DROP OFF AND LOAD.

7.1.1.3 DENNEBOOM/MAMELODI EAST TAXI RANK (Origin), TEMBISA OAKMOOR TAXI RANK (Destination) -GPTSHMATA1932(1001MY1001MK10052126)FROM DENNEBOOM/MAMELODI EAST TAXI RANK LOAD, PROCEED AND JOIN MASAKHANE ROAD, PROCEED AND JOIN WATLOO ROAD, PROCEED AND JOIN WATER MEYER ROAD, TURN RIGHT INTO N4 WEST, PROCEED AND TURN LEFT INTO N1 SOUTH, PROCEED TURN LEFT INTO JAN SMUTS OFF RAMP (R21) PROCEED AND TURN LEFT INTO OLIFANTSFONTEIN OFF RAMP, TURN RIGHT OLD KEMPTON PARK ROAD DROP OFF, PROCEED STRAIGHT AND TURN LEFT INTO OLD KEMPTON PARK DROP OFF ROAD, TURN RIGHT INTO TEMBISA SOUTH ROAD DROP OFF, PROCEED AND TURN LEFT INTO BRIAN MAZIBUKO STREET DROP OFF, PROCEED STRAIGHT INTO TEMBISA OAKMOOR TAXI RANK DROP OFF AND LOAD.

RETURN BACK THE SAME ROUTE.

7.1.1.3 DENNEBOOM/MAMELODI EAST TAXI RANK (Origin), TEMBISA OAKMOOR TAXI RANK (Destination) -GPTSHMATA1932A1(1001MY1001MK10052127)FROM DENNEBOOM/MAMELODI EAST TAXI RANK LOAD, PROCEED AND JOIN MASAKHANE ROAD, PROCEED AND JOIN WATLOO ROAD, PROCEED AND JOIN WATER MEYER ROAD, TURN RIGHT INTO N4 WEST, PROCEED AND TURN LEFT INTO N1 SOUTH, PROCEED TURN LEFT INTO BOTHA AVENUE, DROP OFF AT IRENE STATION, PROCEED AND JOIN IRENE ROAD, PROCEED STRAIGHT UNTIL AT OLIFANTS FONTEIN ROAD DROP OFF, PROCEED AND PASS TEMBISA HOSPITAL DROP OFF, PROCEED AND JOIN BRIAN MAZIBUKO STREET, PROCEED STRAIGHT INTO TEMBISA OAKMOOR TAXI RANK DROP OFF AND LOAD.

RETURN BACK THE SAME ROUTE.

7.1.1.4 DENNEBOOM STATION MAIN TAXI RANK (Origin), NELLMAPIUS\EXT1,2,3,4 (Destination) -GPTSHMATA1916(1001MY1001PO00052312)FROM DENNEBOOM STATION MAIN TAXI RANK .TURN LEFT INTO MASAKHANE ROAD,JOIN SIMON VERMOOTEN ROAD,DROP OFF AND LOAD,TURN LEFT INTO PRETORIA ROAD,TURN LEFT INTO LOV DRIVE AVENUE INTO NELLMAPIUS. DROP OFF AND LOAD.

RETURN BACK THE SAME ROUTES.

- 7.1.1.4 DENNEBOOM/MAMELODI EAST TAXI RANK (Origin), Cullinan (Oak Ave & R513) (Destination) -GPTSH(MATA)1930(1001QA1000Q210120460)FROM DENNEBOOM/ MAMELODI EAST TAXI RANK LOAD, TURN RIGHT INTO TSAMAYA ROAD, PROCEED AND TURN LEFT INTO BAVIAAN ROAD, PROCEED AND RIGHT INTO CULLINAN ROAD, PROCEED STRAIGHT INTO CULLINAN SHOPPING CENTRE DROP OFF AND LOAD, AND RETURN BACK SAME ROUTE TO DENNEBOOM /MAMELODI EAST TAXI RANK.
- 7.1.1.4 DENNEBOOM STATION MAIN TAXI RANK (Origin), DENNILTON MAIN TAXI RANK* (Destination) -GPSTH(MATA)1933 (1001MY10020G00170533)FROM DENNEBOOM/ MAMELODI EAST TAXI RANK LOAD, TURN RIGHT INTO TSAMAYA ROAD, PROCEED AND TURN LEFT INTO BAVIAAN ROAD, PROCEED STRAIGHT AND JOIN MOLOTO, PROCEED AND PASS MOLOTO VILLAGE, PROCEED AND TURN LEFT INTO KWAMHLANGA TAXI RANK, OFF LOAD AND RETURN BACK TO MOLOTO ROAD, PROCEED AND TURN RIGHT INTO DENNILTON ROAD, PROCEED AND OFFF LOAD AT MOTHETSI SHOPPING CENTER, PHILADELPHIA HOSPITAL, TURN RIGHT INTO VERINA ROAD, TURN LEFT INTO DENNILTON TAXI RANK, OFFLOAD AND LOAD. RETURN BACK SAME ROUTE TO DENNEBOOM /MAMELODI EAST TAXI RANK.

7.1.1.4 DENNEBOOM\MAMELODI MAIN TAXI RANK (Origin), CENTURION TAXI RANK (Destination) -

GPTSH(MATA)1935(1001P91001KT00170561)ALTERNATIVE: From N1 turn left into Rigel Avenue, turn right into Rigel Avenue proceed straight and turn left into Nepture street proceed and turn left into Orion street and turn right into Muskejaad street proceed turn right into Cliff street proceed into Skilpal street proceed and turn left into Elephant street proceed and turn left into Cliff street.

Proceed and off rand into Delmas Road turn right into Hans strydom proceed and join M10 Sunderland Ridge turn left into Kruger Avenue turn right into Hofmeyer turn left into Botha Avenue proceed and turn right into M19 Cantonment Road.

Proceed and join Rabie proceed and turn left into Jean Avenue proceed and turn right into Hendrick Verwoed Avenue. Proceed and turn left into Embarkment road proceed and turn right into Gordon Hood and turn left into Heuwel Avenue proceed and turn right into Mike Crawford street proceed into Centurion taxi rank.

RETURN ROUTE FROM CENTURION TO MAMELODI

Nellmapius to John Voster.

From Centurion main taxi rank proceed and turn right into South street proceed and turn right into Heuwel street proceed and turn left into John Voster proceed and turn left into Nellmapius road proceed straight pass R21 proceed and turn left into Delmas Road proceed and turn right into N1 north proceed and join N4 proceed and turn left into Water Meyer proceed and join Watloo Road proceed and turn right into Tsamaya Road, proceed and turn right into Denneboom main taxi rank.

7.1.1.4 Silverton (Old Pretoria Rd) (Origin), EASTLYN PLAZA MAIN TAXI RANK (Destination) -

GPTSH(MATA)1936(1000PH1001TZ00170565)From Silverton station on Moreleta street proceed straight towards west turn right into Dykor street proceed straight, turn left into Stormvoel street proceed straight turn right into Malgas road and turn left into East Lynn taxi rank. Drop off and load all the way.

B. From Silverton station on Moreleta street towards west proceed straight turn right into Cresswell street proceed turn left into koedoespoort street proceed straight into Baviaanspoort road and turn left into Malgas street and turn left into East Lynn taxi tank. Drop off and load all the way.

7.1.1.4 Silverton (Old Pretoria Rd) (Origin), Silverton (Old Pretoria Rd) (Destination) -

GPTSH(MATA)1937(1000PH1000PH00170570)FROM SILVERTON RAILWAY STATION TO AROUND SILVERTON AREA

From Silverton station on Moreleta street towards west proceed straight turn left into Cresswell street proceed turn right into Pretoria Road proceed straight turn left into Cussonia street proceed straight turn left into Onida street proceed join Fakkel street proceed straight turn left into Moreleta street to Silverton station load and off load. Drop off and load all the way.

B. From Silverton station on Moreleta street toward west into Dykor street proceed straight turn left into Pretoria street proceed and turn right into Fakkel street proceed and turn left into President street proceed straight turn left into Van wyk street proceed straight turn left into Jansmyn street proceed and turn right into Fountain street proceed turn left into Moreleta street. Proceed up to Silverton station informal taxi rank, drop off and load all the way.

7.1.1.4 DENNEBOOM\MAMELODI MAIN TAXI RANK (Origin), DE LA REY (Lyttleton Manor) (Destination) -

GPTSH(MATA)1938(1001P91372YD00170574)ALTERNATIVE

From Denneboom – Simon Ver Mooten turn left proceed – drop and load on corner Hans Strydom (M10) and R104 (Bronkhorstpruit) proceed straight drop and load into Mooiplaas A.H. proceed into Pienaarspoort A.H. area drop and load proceed and turn right on R515 (R25) Kempton park.

Proceed into Bapsfontein A.H. Road. Proceed drop & load in Donkerhoek A.H. area proceed drop/load in Boschkop A.H. area proceed drop/load in Kanana informal settlement area.

Proceed and turn left into R25 drop/load on Rietfontein A.H. area proceed drop/load in Dorstfontein A.H. area proceed drop/load in Vaalbank A.H. area. Proceed and turn left into Dela Ray street proceed turn right into Lamhan street informal taxi rank.

Return the same route drop off and load all the way.

RETURN ROUTE

From Onbekend informal taxi rank proceed straight on R25 Bronkhorstpruit Road proceed and pass corner M6 and R25 informal taxi rank proceed on R25 north and turn left into R515 (R25) proceed and turn left into R104 proceed and turn right into Hans Strydom proceed into Mamelodi East taxi rank drop off and load all the way.

7.1.1.4 DENNEBOOM/MAMELODI EAST TAXI RANK (Origin), SOSHANGUVE (SOSHANGUVE) (Destination) -

GPTSH(MATA)1936A(1001QA1000MW00170899)From Denneboom Taxi Rank in Mamelodi via Stormvoel Road into N1 High way join to Bakwena Platinum Road- join Mabopane High Way (R80) – join Commissioner Street- proceed and turn right into Buitekant Street – proceed and turn left into Rietgat Taxi Rank and back to Mamelodi using the same route off loading only.

From Rietgat Taxi rank in Soshanguve- turn right into Buitekant Street- proceed into Commissioner Street – join Mabopane High Way (R80) join Bakwena Platinum Road join N1 High Way into Stormvoel Road turn right into Denneboom Taxi rank off loading only and return back to Soshanguve using the same route. ALTERNATIVE ROUTE

From Denneboom Taxi Rank in Mamelodi turn left into Stormvoel road, proceed with Stormvoel road, turn right into N1 Pietersburg High Way proceed and turn left into Walmanstal R163 road proceed and turn right into Hammanskraal R101 road, turn right into Rooival R101 road proceed and turn right into Soutpans M35 road, proceed and turn left into Soshanguve road and turn right into Commissioner road proceed and turn right into Buitekant Street proceed and turn left into Rietgat Taxi Rank in Soshanguve and return using the same route(back to denneboom taxi rank) in Mamelodi.

7.1.1.4 MAMELODI EAST TEMPORARY ALLOCATED TAXI RANK (Origin), ROSSLYN MAIN TAXI RANK (Destination) -

GPTSH(MATA)1931A1(10024D1001Q600170903)From Mamelodi East informal Taxi Rank join Baviaan Road proceed and turn left into Zambezi/ cullinan Road proceed, drop and load at Baviaanspoort, kameeldrift, Zambezi Shopping mall, kolonade, Sinoville proceed and turn right into Lavender road, turn left into Onderstepoort, proceed and pass Akasia proceed and join Brits Road proceed and join Rosslyn road proceed and turn left into Rosslyn Shopping Centre proceed and turn left into Rosslyn Taxi Rank drop and load all the way.

- 7.1.1.4 DENNEBOOM STATION MAIN TAXI RANK (Origin), Ga-Kgapane (Duiwelskloof) (Destination) -GPTSH(MATA)1939(1001MY1208Q810278267)DENNEBOOM /MAMELODI EAST TAXI RANK. GA-KGAPANE MAIN TAXI RANK FROM DENNEBOOM/MAMELODI EAST TAXI RANK, LOAD, TURN LEFT INTO TSAMAYA ROAD, PROCEED STRAIGHT AND JOIN STORMVOEL ROAD, TURN RIGHT INTO N1 NORTH, OFFRAMP INTO TZANEEN ROAD, PROCEED AND PASS PIETERSBURG, TURN RIGHT INTO SOLOMON DALE ROAD, PROCEED AND PASS MOEKETSI RAILWAY STATION, JOIN DUIWELKLOOF ROAD, TURN LEFT INTO MODJADJI DRIVE , TURN LEFT INTO GA-KGAPANE MAIN TAXI RANK. OFF-LOAD AND LOAD. RETURN BACK SAME ROUTE TO DENNEBOOM /MAMELODI EAST TAXI RANK.
- 7.2.) Current List of Routes
- 7.2.1.) Minibus taxi-type service
- 7.2.1.1. DENNEBOOM/MAMELODI EAST TAXI RANK (Origin), ELARDUSPARK VIA MORELETA PARK TEMPORARY ALLOCATED TAXI RANK (Destination) - GPTSHMATA1922(1001MY1205MT00052115)FROM DENNEBOOM/MAMELODI EAST TAXI RANK LOAD, PROCEED AND JOIN MASAKHANE ROAD, PROCEED AND JOIN WATLOO ROAD, PROCEED AND JOIN WATER MEYER STREET DROP OFF AND LOAD, PROCEED AND TURN RIGHT INTO CUSSONIA STREET DROP OFF AND LOAD, PROCEED AND TURN LEFT INTO MEIRING NAUDE STREET DROP OFF AND LOAD, PROCEED AND CROSS LYNWOOD ROAD, PROCEED STRAIGHT INTO N1 SOUTH, PROCEED STRIAGHT AND TURN LEFT INTO DELMAS OFF RAMP, TURN RIGHT INTO ELARDUS PARK SHOPPING CENTRE DROP OFF AND LOAD.

RETURN BACK THE SAME ROUTE, DROP OFF AND LOAD.

7.2.1.2. DENNEBOOM/MAMELODI EAST TAXI RANK (Origin), WOODLOANDS/MORELETA EAST TEMPORARY ALLOCATED TAXI RANK (Destination) - GPTSHMATA1923(1001MY1205MW00052116)FROM DENNEBOOM/MAMELODI EAST TAXI RANK LOAD, PROCEED AND JOIN MASAKHANE ROAD, TURN LEFT INTO SIMON VER MOOTEN ROAD DROP OFF AND LOAD, PROCEED AND TURN LEFT INTO OLD PRETORIA ROAD DROP OFF AND LOAD, PROCEED TURN RIGHT INTO LIBERTAS ROAD DROP OFF AND LOAD, PROCEED TURN LEFT INTO STELLENBERG AVENUE DROP OFF AND LOAD, PROCEED AND TURN RIGHT INTO HANS STRYDOM ROAD DROP OFF AND LOAD, PROCEED AND TURN LEFT INTO OLYMPUS DRIVE DROP OFF AND LOAD, PROCEED AND JOIN DEVILLE BOIS MARVIL DRIVE DROP OFF AND LOAD, PROCEED AND PASS WOOD LANDS BOULEVARD AND GOLF COURT DROP OFF AND LOAD, PROCEED STRAIGHT UPTO OLIVEWOOD CENTRE DROP OFF AND LOAD, PROCEED STRAIGHT UPTO ELARDUS PARK SHOPPING CENTRE DROP OFF AND LOAD.

RETURN BACK THE SAME ROUTE, DROP OFF AND LOAD.

7.2.1.3. DENNEBOOM/MAMELODI EAST TAXI RANK (Origin), ONBEKEND/WELBEKEND TEMPORARY ALLOCATED TAXI RANK (Destination) - GPTSHMATA1924(1001MY1205UD00052118)FROM DENNEBOOM/MAMELODI EAST TAXI RANK LOAD, PROCEED AND JOIN MASAKHANE ROAD, PROCEED AND JOIN SIMON VER MOOTEN ROAD DROP OFF AND LOAD, PROCEED AND TURN LEFT INTO LYWOOD ROAD DROP OFF AND LOAD, PROCEED AND TURN RIGHT INTO HANS STRYDOM ROAD DROP OFF AND LOAD, PROCEED AND TURN LEFT INTO GARSFONTEIN ROAD DROP OFF AND LOAD, PROCEED AND PASS PRETORIA EAST HOSPITAL DROP OFF AND LOAD, PASS WOODLANDS BOULEVARD, MOOIKLOOF, RIETFONTIEN, GROOTFONTEIN, TIERPOORT, PROCEED AND TURN LEFT INTO R25 TO BRONKHORSPRUIT, PROCEED AND TURN LEFT INTO M6(LYNWOOD ROAD) DROP OFF AND LOAD.

RETURN BACK THE SAME ROUTE, DROP OFF AND LOAD.

7.2.1.4. DENNEBOOM/MAMELODI EAST TAXI RANK (Origin), BROOKLYN TAXI RANK (Destination) -GPTSHMATA1925(1001MY1000L300052119)FROM DENNEBOOM/MAMELODI EAST TAXI RANK LOAD, PROCEED AND JOIN MASAKHANE ROAD, PROCEED AND JOIN SIMON VER MOOTEN ROAD DROP OFF AND LOAD, PROCEED AND TURN RIGHT INTO N4, TO PRETORIA, PROCEED AND TURN LEFT INTO GORDON ROAD DROP OFF AND LOAD, PROCEED AND JOIN DUNCAN ROAD DROP OFF AND LOAD, PROCEED UPTO BROOKLYN SHOPPING CENTRE TAXI RANK DROP OFF AND LOAD.

RETURN ROUTE:

FROM BROOKLYN SHOPPING CENTRE TAXI RANK LOAD, PROCEED INTO DUNCAN STREET, PROCEED AND TURN RIGHT INTO LYNWOOD ROAD DROP OFF AND LOAD, PROCEED AND TURN LEFT INTO LYNBURN ROAD DROP OFF AND LOAD, PROCEED TURN RIGHT INTO WATER MEYER STREET DROP OFF AND LOAD, PROCEED AND JOIN WATLOO ROAD, TURN LEFT INTO ZASM ROAD, PROCEED STRAIGHT INTO DENNEBOOM/MAMELODI EAST TAXI RANK.

7.2.1.5. DENNEBOOM/MAMELODI EAST TAXI RANK (Origin), WATERKLOOF VIA HYPERAMA (INFORMALTAXI RANK) (Destination) - GPTSHMATA1917(1001MY1205O400052097)FROM DENNEBOOM/MAMELODI EAST TAXI RANK LOAD, PROCEED INTO MASAKHANE ROAD, DROP OFF AND LOAD PROCEED AND JOIN WATLOO ROAD, DROP OFF AND LOAD, PROCEED AND JOIN WATER MEYER STREET, DROP OFF AND LOAD, TURN LEFT INTO GLENWOOD ROAD, DROP OFF AND LOAD PROCEED AND TURN RIGHT INTO INGERSOL ROAD DROP OFF AND LOAD, PROCEED AND JOIN LOIS AVENUE DROP OFF AND LOAD, PROCEED STRAIGHT AND TURN RIGHT INTO HYPERAMA SHOPPING CENTRE DROP OFF AND LOAD.

RETURN BACK THE SAME ROUTE TO DENNEBOOM/ MAMELODI EAST TAXI RANK DROP OFF AND LOAD.

7.2.1.6. DENNEBOOM/MAMELODI EAST TAXI RANK (Origin), WATERKLOOF VIA LYNWOOD ROAD (BROOKLYN SHOPPING CENTRE) (Destination) - GPTSHMATA1918(1001MY1205O400052098)FROM DENNEBOOM/MAMELODI EAST TAXI RANK LOAD, PROCEED INTO MASAKHANE ROAD, PROCEED AND JOIN WATLOO ROAD, PROCEED AND JOIN WATER MEYER ROAD DROP OFF AND LOAD, PROCEED AND JOIN LYNBURG STREET DROP OFF AND LOAD, PROCEED AND TURN LEFT INTO GLENWOOD ROAD DROP OFF AND LOAD, TURN RIGHT INTO LYNWOOD ROAD DROP OFF AND LOAD, PROCEED STRAIGHT AND TURN LEFT INTO DUNCAN ROAD DROP OFF AND LOAD, TURN LEFT INTO CROWN STREET DROP OFF AND LOAD, PROCEED AND TURN RIGHT INTO BROOKLYN SHOPPING CENTRE DROP OFF AND LOAD.

RETURN BACK THE SAME ROUTE, DROP OFF AND LOAD.

7.2.1.7. DENNEBOOM/MAMELODI EAST TAXI RANK (Origin), SILVERLAKE TEMORARY ALLOCATED TAXI RANK (Destination) - GPTSHMATA1920A1(1001MY1000MM00052113)FROM DENNEBOOM/MAMELODI EAST TAXI RANK LOAD, PROCEED INTO MASAKHANE ROAD, PROCEED AND JOIN SIMON VER MOOTEN ROAD DROP OFF AND LOAD, PROCEED AND TURN LEFT INTO OLD PRETORIA ROAD DROP OFF AND LOAD, PROCEED AND TURN RIGHT INTO LIBERTAS ROAD DROP OFF AND LOAD, PROCEED AND TURN LEFT INTO STELLENBERG ROAD DROP OFF AND LOAD, PROCEED AND PASS HANSDRIJDOM ROAD, PROCEED INTO TRADE CENTRE DROP OFF AND LOAD.

RETURN BACK THE SAME ROUTE, DROP OFF AND LOAD.

7.2.1.8. DENNEBOOM/MAMELODI EAST TAXI RANK (Origin), CONSTANTIA PARK TEMPORARY ALLOCATED TAXI RANK (Destination) - GPTSHMATA1921(1001MY1205OE00052114)FROM DENNEBOOM/MAMELODI EAST TAXI RANK LOAD, PROCEED AND JOIN MASAKHANE ROAD, PROCEED AND JOIN SIMON VER MOOTEN ROAD DROP OFF AND LOAD, PROCEED AND TURN RIGHT INTO LYNWOOD ROAD DROP OFF AND LOAD, PROCEED AND TURN LEFT INTO GENERAL LOUIS BOTHA AVENUE DROP OFF AND LOAD, PROCEED STRAIGHT AND TURN LEFT INTO ATTER BURY ROAD DROP OFF AND LOAD, PROCEED TURN RIGHT INTO WINDSOR DRIVE DROP OFF AND LOAD, PROCEED AND TURN RIGHT INTO JAQUELINE STREET DROP OFF AND LOAD, PROCEED TURN LEFT INTO SERENE STREET DROP OFF AND LOAD, PROCEED AND TURN LEFT INTO SERENE STREET DROP OFF AND LOAD, PROCEED AND TURN LEFT INTO SILE SMUTS STREET DROP OFF AND LOAD, PROCEED AND TURN LEFT INTO DUVERNOY STREET DROP OFF AND LOAD, PROCEED STRAIGHT INTO CONSTANTIA PARK TEMPORARY ALLOCATED TAXI RANK DROP OFF AND LOAD.

RETURN BACK THE SAME ROUTE, DROP OFF AND LOAD.

- 7.2.1.9. DENNEBOOM STATION MAIN TAXI RANK (Origin), LION BRIDGE\MOTIMALENYORA\EXT 4 TEMPORARY ALLOCATED TAXI RANK (Destination) - GPTSHMATA1910(1001MY1001MY00052076)FROM DENNEBOOM STATION MAIN TAXI RANK .TURN RIGHT INTO TSAMAYA ROAD PROCEED AND TURN RIGHT INTO PHIRI STREET PROCEED TURN LEFT INTO HINTER LAND DRIVE PROCEED AND TURN LEFT INTO BROADWAY DRIVE ,PROCEED AND JOIN PHATUDI STREET,PROCEED TURN LEFT INTO TSAMAYA ROAD ,PROCEED NAD TURN LEFT INTO THE DENNEBOOM MAIN TAXI RANK.DROP OFF AND LOAD.
- 7.2.1.1 DENNEBOOM STATION MAIN TAXI RANK (Origin), PHASE 5\RDP\LUSAKA\EXT1\EXT 5 TEMPORARY ALLOACTED TAXI RANK (Destination) - GPTSHMATA1911(1001MY1205RN00052079)FROM DENNEBOOM STATION MAIN TAXI RANK .TURN RIGHT INTO TSAMAYA ROAD PROCEED AND TURN RIGHT INTO SHILOBANE STREET DROP OFF AND LOAD,PROCEED TURN LEFT INTO HANS STRYDOM ROAD,PROCEED AND TURN RIGHT INTO HECTOR PIETERSON DRIVE DROP OFF AND LOAD.

RETURN BACK USING THE SAME ROUTES.

7.2.1.1 DENNEBOOM STATION MAIN TAXI RANK (Origin), MAHUBE\EXT10\EXT17 TEMPORARY ALLOCATED TAXI RANK (Destination) - GPTSHMATA1912(1001MY1000NP00052081)FROM DENNEBOOM STATION MAIN TAXI RANK .TURN

RIGHT INTO TSAMAYA ROAD PROCEED AND TURN RIGHT INTO MALULEKE STREET, JOIN HANS STRYDOM, TURN LEFT IN TSAMAYA ROAD PROCEED AND TURN LEFT INTO DENNEBOOM STATION MAIN TAXI RANK.

7.2.1.1 DENNEBOOM STATION MAIN TAXI RANK (Origin), SANDS\MASEKO TEMPORARY ALLOCATED TAXI RANK (Destination) - GPTSHMATA1913(1001MY138EEQ00052086)FROM DENNEBOOM STATION MAIN TAXI RANK .TURN RIGHT INTO TSAMAYA ROAD PROCEED AND TURN LEFT INTO DR REBEIRO DRIVE, TURN RIGHT INTO SHABANGU STREET, AND PROCEED PASS MASEKO SHOPPING CENTRE, PROCEED AND JOIN TSOMO STREET, TURN LEFT INTO SIBANDA STREET, DROP OFF AND LOAD PROCEED TO WATERKLOOF STREET.THEN JOIN TSAMAYA ROAD, DROP OFF AND LOAD, THE PROCEED TO DENNEBOOM STATION MAIN TAXI RANK,

RETURN BACK USING THE SAME ROUTES.

7.2.1.1 DENNEBOOM STATION MAIN TAXI RANK (Origin), SANDS\KUBONE TEMPORARY ALLOCATED TAXI RANK (Destination) - GPTSHMATA1914(1001MY138AP600052094)FROM DENNEBOOM STATION MAIN TAXI RANK .TURN LEFT INTO TSAMAYA ROAD ,TURN RIGHT INTO MAKHUBELA STREET,DROP OFF AND LOAD ,JOIN KUBONE STREET,PROCEED INTO H.M PITJE STREET,TURN LEFT INTO TSOMO STREET DROP OFF AND LOAD,PROCEED TO BALEBOGENG CENTRE,DROP OFF AND LOAD.

RETURN BACK USING THE SAME ROUTES.

7.2.1.1 DENNEBOOM STATION MAIN TAXI RANK (Origin), NEW ROAD\B3 TEMPORARY ALLOCATED TAXI RANK (Destination) - GPTSHMATA1915(1001MY13743Y00052095)FROM DENNEBOOM STATION MAIN TAXI RANK LOAD, TURN LEFT INTO TSAMAYA ROAD ,TURN RIGHT INTO MAKHUBELA STREET, DROP OFF AND LOAD,TURN LEFT INTO SHABANGU STREET, DROP OFF AND LOAD, TURN RIGHT INTO SIBANDA STREET, DROP OFF AND LOAD, PROCEED AND TURN RIGHT INTO MASEHLE STREET, DROP OFF AND LOAD, TURN RIGHT INTO KUBONE STREET, DROP OFF AND LOAD,

RETURN

FROM KUBONE STREET, PROCEED INTO MAKHUBELA STREET, DROP OFF AND LOAD, PROCEED AND TURN LEFT INTO TSAMAYA ROAD, DROP OFF AND LOAD, TURN RIGHT INTO DENNEBOOM STATION MAIN TAXI RANK.DROP OFF AND LOAD.

7.2.1.1 DENNEBOOM/MAMELODI EAST TAXI RANK (Origin), ERASMUS KLOOF TAXI RANK (Destination) -GPTSHMATA1919(1001MY10011Q00052099)FROM DENNEBOOM/MAMELODI EAST TAXI RANK LOAD, PROCEED INTO MASAKHANE ROAD, TURN LEFT INTO SIMON VER MOOTEN ROAD DROP OFF AND LOAD, PROCEED STRAIGHT AND TURN LEFT INTO LYNWOOD ROAD DROP OFF AND LOAD, TURN RIGHT INTO HANS STRYDOM ROAD DROP OFF AND LOAD, PROCEED AND TURN LEFT INTO DELFY STREET DROP OFF AND LOAD, PROCEED AND TURN RIGHT INTO RUBEN STEIN ROAD DROP OFF AND LOAD, PROCEED STRAIGHT INTO ERASMUS KLOOF TAXI RANK DROP OFF AND LOAD.

RETURN BACK THE SAME ROUTE, AND DROPPING OFF AND LOAD.

7.2.1.1 DENNEBOOM/MAMELODI EAST TAXI RANK (Origin), SILVERLAKE TEMORARY ALLOCATED TAXI RANK (Destination) - GPTSHMATA1920(1001MY1000MM00052112)FROM DENNEBOOM/MAMELODI EAST TAXI RANK LOAD, PROCEED AND JOIN MASAKHANE ROAD, PROCEED AND JOIN SIMON VER MOOTEN ROAD DROP OFF AND LOAD, PROCEED AND TURN LEFT INTO LYNWOOD ROAD DROP OFF AND LOAD, PROCEED AND PASS HANSDRIJDOM ROAD, PROCEED STRAIGHT INTO SILVERLAKE TEMPORARY ALLOCATED TAXI RANK DROP OFF AND LOAD.

RETURN

FROM SILVERLAKE TEMPORARY ALLOCATED TAXI RANK LOAD, PROCEED AND JOIN LYNWOOD ROAD, PROCEED STRAIGHT AND TURN RIGHT INTO SIMON VER MOOTEN ROAD DROP OFF AND LOAD, PROCEED AND JOIN ZASAM STREET DROP OFF AND LOAD, PROCEED AND TURN RIGHT INTO MASAKHANE ROAD, PROCEED INTO DENNEBOOM/MAMELODI EAST TAXI RANK.

7.2.1.1 NELLMAPIUS MAIN TAXI RANK (Origin), PRETORIA BLOED STREET MAIN TAXI RANK (Destination) -GPTSHMATA1907(1000PN1001OL00052072)FROM NELLMIPIUS TAXI RANK, LOAD, PROCEED INTO ALWYN STREET, TURN RIGHT INTO OLD PRETORIA ROAD, PROCEED AND TURN LEFT INTO WATERMEYER ROAD, PROCEED AND TURN RIGHT INTO N4 WEST, PROCEED TO PRETORIA STREET, PROCEED AND TURN RIGHT INTO BEATRICE STREET, PROCEEDAND TURN LEFT INTO DR SALVAGE ROAD, PROCEED TO BLOED STREET, OFFLOAD AND LOAD ALL THE WAY. RETURN ROUTE:

FROM BLOED STREET, LOAD, TURN RIGHT INTO BOOM STREET, PROCEED AND TURN RIGHT INTO PRINSLOO STREET, PROCEED AND TURN RIGHT INOT PRINSLOO STREET, PROCEED AND TURN LEFT INTO WATERMEYER ROAD, PROCEED AND TURN RIGHT INTO PRETORIA ROAD, PROCEED AND TURN LEFT INTO ALWYN STREET, PROCEED AND ENTER NELLMAPIUS TAXI RANK, OFFLOAD AND LOAD ALL THE WAY.

7.2.1.1 NELLMAPIUS MAIN TAXI RANK (Origin), PRETORIA BLOED STREET MAIN TAXI RANK (Destination) -GPTSHMATA1907A1(1000PN10010L00052073)FROM NELLMIPIUS TAXI RANK, LOAD, PROCEED ALWYN STREET, TURN RIGHT INTO OLD PRETORIA ROAD, PROCEED TRURN RIGHT INTO SILVERTON OAKLAND ROAD, PROCEED TO STORMVOEL ROAD, PROCEED TO MICHAEL BRINK ROAD, PROCEED AND TURN LEFT INTO H.F. VERWOED DRIVE, PROCEED AND TURN RIGHT INTO DOCTOR SAVAGE ROAD, PROCEDD TO BLOED STREET RANK OFFLOAD AND LOAD ALL THE WAY.

RETURN ROUTE:

FROM BLOED STREET TAXI RANK, TURN RIGHT INTO BOOM STREET, PROCEED TO DR SALVAGE ROAD, TURN LEFT INOT VOORTREKKER ROAD, PROCEED TURN RIGHT INTO FREDERIKA STREET, PROCEED AND TURN RIGHT INTO FRATES DRIVE, TURN LEFT INTO MICHAEL BRINK STREET, PROCEED TO STORMVOEL ROAD, PROCEED AND TURN RIGHT INTO SILVERTON AUCKLAND ROAD, PROCEED AND TURN RIGHT INTO PRETORIA ROAD, PROCEED AND TURN LEFT INTO ALWYN ROAD, PROCEED AND ENTER NELLMAPIUS TAXI RANK, OFFLOAD AND LOAD ALL THE WAY.

7.2.1.1 DENNEBOOM STATION MAIN TAXI RANK (Origin), BUFFERZONE/IKAGENG/PHOMOLONG/MAMELODI EXTENSION 6 TEMPORARY ALLOCATED TAXI RANK (Destination) -GPTSHMATA1908(1001MY1000GX00052074)FROM DENNEBOOM STATION MAIN TAXI RANK, LOAD, TURN RIGHT INTO TSAMAYA ROAD PROCEED INTO SERAPENG STREET, PASS MAMELODI DAY HOSPITAL PROCEED ,TURN LEFT INTO MOTIMALENYORA STREET, DROP OFF AND LOAD,PROCEED AND TURN RIGHT INTO POLOMETSI STREET, DROP OFF AND LOAD,TURN RIGHT INTO MOLOKOLOKO STREET DROP OFF AND LOAD,PROCEED TURN RIGHT INTO HINTER LAND DRIVE,PROCEED AND PASS HANS STRYDOM ROAD, DROP OFF AND LOAD,PROCEED AND CHANGE INTO MOHWELERENG STREET PROCEED UP TO HANS STRYDOM ROAD DROP OFF AND LOAD.

RETURN BACK USING THE SAME ROUTES LOAD.

7.2.1.2 DENNEBOOM STATION MAIN TAXI RANK (Origin), SHELL GARAGE\PHOMOLONG\EXT 6 TEMPORARY ALLOCATED TAXI RANK (Destination) - GPTSHMATA1909(1001MY1000GX00052075)FROM DENNEBOOM STATION MAIN TAXI RANK, LOAD, TURN RIGHT INTO TSAMAYA ROAD PROCEED AND TURN RIGHT INTO HINTER LAND DRIVE PROCEED AND PASS HANS STRYDOM ROAD, DROP OFF AND LOAD,PROCEED AND CHANGE INTO MOHWELERENG STREET PROCEED UP TO HANS STRYDOM ROAD DROP OFF AND LOAD.

RETURN1:

FROM MAHWELERENG TURN LEFT INTO HANS STRYDOM ROAD, PROCEED TURN RIGHT INTO HINTER LAND DRIVE, PROCEED TURN LEFT INTO TSAMAYA ROAD PROCEED TURN LEFT INTO DENNEBOOM MAIN TAXI RANK, DROP OFF AND LOAD.

7.2.1.2 DENNEBOOM/MAMELODI EAST TAXI RANK (Origin), MARABASTAD VIA GEZINA/SOUTPAN/CHAMBELIN (Destination) - GPTSHMATA1903A4(1001MY1001IF00052052)FROM MAMELODI EAST TAXI RANK, LOAD, TURN LEFT INTO TSAMAYA ROAD, TURN RIGHT INTO CROSS ROAD, PROCEED INTO LEDWABA STREET, PROCEED INTO SIBANDA STREET, TURN RIGHT INTO TSAMAYA ROAD, PASS DENNEBOOM TAXI RANK, PROCEED TO STORMVEOL ROAD, TURN LEFT INTO SOUTPAN ROAD, PROCEED TO DR SALVAGE ROAD, PROCEED STRAIGHT INTO BLOED STREET, OFFLOAD AND LOAD, PROCEED AND TURN RIGHT INTO JERUSALEM STREET, PROCEED AND ENTER MARABASTAD MAIN TAXI RANK, OFFLOAD AND LOAD.

RETURN USING SAME ROUTE

7.2.1.2 NELLMAPIUS MAIN TAXI RANK (Origin), PRINSLOO TEMPORARY ALLOCATED TAXI RANK (Destination) -GPTSHMATA1905(1000PN1000LT00052070)FROM NELLMAPIUS MAIN TAXI RANK, LOAD, PROCEED TO ALWYN STREET, TURN RIGHT INTO OLD PRETORIA ROAD, PROCEED TO CHURCH STREET, PROCEED AND TUR NLEFT IJNTO PRINSLOO STREET, TURN RIGHT INTO PRETORIA STREET, PROCEED AND TURN RIGHT INTO VANDERWALT STREET, PROCEED TO BLOED TAXI RANK, OFFLOAD, PROCEED AND TURN RIGHT INTO BOOM STREET, PROCEED INTO PRINSLOO STREET, AND ENTER PRINSLOO STREET TEMPORARY RANK, OFFLOAD AND LOAD ALL THE WAY.

RETURN ROUTE: FROM PRINSLOO STREET TEMPORARY TAXI RANK, LOAD, PROCEED AND TURN LEFT INTO CHURCH

STREET, PROCEED TO OLD PRETORIA ROAD, PROCEED AND TURN LEFT INTO ALWYN STREET, AND ENTER NELLMAPIUS TAXI RANK, OFFLOAD AND LOAD ALL THE WAY.

7.2.1.2 NELLMAPIUS MAIN TAXI RANK (Origin), BOSMAN STATION TAXI RANK (Destination) -GPTSHMATA1906(1000PN10012J00052071)FROM NELLMAPIUS TAXI RANK, LOAD, PROCEED TO ALWYN STREET, TURN LEFT INTO LESEDI STREET, PROCEED TO OLD PRETORIA ROAD, TURN LEFT INTO SIMON VERMOTEN, PROCEED AND TURN RIGHT INTO N4, PROCEED TO PRETORIUS STREET, TURN LEFT INTO PAUL KRUGER STREET,TURN RIGHT INTO SCHIDING STREET,PROCEED TO BOSMAN STATION, OFFLOAD,

RETURN BY TURNING RIGHT INTO JACOB MAREE STREET, TURN RIGHT INTO SCHOEMAN STREET, BACK INTO N4 EAST, PROCEED TURN LEFT INTO SIMON VERMOTEN, PROCEED AND TURN RIGHT INTO OLD PRETORIA ROAD, PROCEED AND ENTER NELLMAPIUS TAXI RANK, OFFLOAD AND LOAD ALL THE WAY.

7.2.1.2 NELLMAPIUS TAXI RANK (Origin), MARABASTAD\JERUSELEM TAXI RANK (Destination) -

GPTSHMATA1904(1000PO1001IF00052069)FROM NELLMAPIUS TOWNSHIP MAIN TAXI RANK, LOAD, PROCEED TO ALWYN STREET, TURN RIGHT INTO OLD PRETORIA STREET, TURN RIGHT INTO HANS STRYDOM, TURN RIGHT INTO N4 WEST, PROCEED TO PRETORIUS STREET, PROCEED AND TURN RIGHT INTO BOSMAN STREET, PROCEED TURN LEFT INTO BLOEDSTREET, PROCEED TURN RIGHT INTO JERUSALEM STREET, PROCEED AND ENTER JERUSALEM TAXI RANK, OFFLOAD AND LOAD.

RETURN ROUTE:

FROM JERUSALEM TAXI RANK, LOAD, PROCEED TO BOOM STREET, PROCEED AND TURN RIGHTY INTO ANDRIES STREET, PROCEED AND TUR NLEFT INTO SCHOEMAN STREET, PROCEED TO N2 EAST, PROCEED, TURN HANS STRYDOM STREET, PROCEED AN D TURN LEFT INTO OLD PRETORIA ROAD, PROCEED AND TURN ALWYN STREET, PROCEED AND ENTER NELLMAPIUS TOWN, OFFLAOD AND LOAD ALL THE WAY.

7.2.1.2 DENNEBOOM\MAMELODI MAIN TAXI RANK (Origin), PRETORIA CBD (Destination) -GPTSHMATA1901A1(1001MY1001OL00052038)ALTERNATIVE 1. FROM DENNEBOOM STATION MAIN TAXI RANK, PROCEED AND JOIN PRETORIUS STREET, COLBAYN, PROCEED AND TURN LEFT INTO HEMILTON ROAD, TURN RIGHT IN EASLYN STREET, PROCEED TO SUNNYSIDE, JOIN SKINNER STREET, TURN RIGHT VAN DER WALT STRET, PROCEED INTO BLOED STREET, PROCEED TO BLOED STREET MAIN TAXI RANK, OFFLOAD ONLY,

RETURN ROUTE:

FROM BLOED STREET MAIN TAXI RANK, TURN RIGHT INTO BOOM STREET, TURN RIGHT INTO PRINSLOO STREET, LOAD, PROCEED AND TURN LEFT INTO SCHOEMAN STREET, PROCEED STRAIGHT INTO N4 EAST, TURN LEFT INTO WATERMEYER STREET, PROCEED STRAIGHT INTO WATLOO ROAD, PROCEED AND TURN LEFT INTO ZASM STREET, PROCEED AND TURN RIGHT INTO MASAKHANE STREET, PROCEED AND ENTER DENNEBOOM STATION MAIN TAXI RANK. OFFLOAD AND LOAD.

7.2.1.2 DENNEBOOM STATION MAIN TAXI RANK (Origin), BOSMAN STATION TAXI RANK (Destination) -GPTSHMATA1902(1001MY1001K100052041)FROM DENNEBOOM STATION MAIN TAXI RANK, LOAD, PROCEED STRAIGHT INTO MASAKHANE ROAD, PROCEED STRAIGHT INTO WATLOO ROAD, PROCEED STRAIGHT INTO WATERMEYER ROAD, PROCEED AND TURN RIGHT INTO N4 WEST, PROCEED STRAIGHT INTO PRETORIUS STREET, PROCEED AND TURN LEFT INTO GORDON ROAD, LOAD AND OFFLOAD, PROCEED AND TURN RIGHT INTO DUNCAN STREET, OFFLOAD ONLY, PROCEED AND TURN RIGHT INTO LYNWOOD ROAD, LOAD AND OFFLOAD, PROCEED AND TURN RIGHT INTO PARK STREET, OFFLOAD, PROCEED AND PASS LOFTUS STADIUM, PROCEED AND TURN LEFT INTO ANDRIES STREET OFFLOAD PROCEED AND TURN RIGHT INTO BOSMAN STATION MAIN TAXI RANK, LOAD AND OFFLOAD.

RETURN USING SAME ROUTE:

7.2.1.2 DENNEBOOM/MAMELODI EAST TAXI RANK (Origin), MARABASTAD VIA GEZINA/SOUTPAN/CHAMBELIN (Destination) - GPTSHMATA1903(1001MY1001IF00052042)(A) FROM DENNEBOOM TAXI RANK, LOAD, TURN LEFT INTO TSAMAYA ROAD, PROCEED TO STORMVEOL ROAD, PROCEED TO MICHAEL BRINK STREET, TURN LEFT INTO D.F. MALAN, TURN RIGHT INTO H.F VERWOED DRIVE, PROCEED AND TURN RIGHT INTO DR SALVAGE ROAD, PROCEED TURN LEFT INTO BLOED STREET, PROCEED TURN RIGHT INTO JERUSALEM STREET, PROCEED AND ENTER JERUSALEM TAXI RANK, OFFLOAD AND LOAD ALL THE WAY.

RETURN ROUTE:

FROM JERUSALEM TAXI RANK, LOAD, PROCEED TO BOOM STREET, PROCEED AND TURN LEFT INTO DR SALVAGE STREET, PROCEED AND TURN LEFT INTO VOORTREKKER ROAD, PROCEED TURN RIGHT INTO FREDERIKA STREET, PROCEED AND STURN RIGHT INTO FRATES STREET, PROCED AND TURN LEFT INTO MICHAEL BRIK, PROCEED TO STORMVOEL ROAD, PROCEED AND TURN RIGHT INTO MASAKHANE ROAD, PROCEED AND TURN RIGHT INTO ZASM STREET, TURN RIGHT INTO MASAKHANE STREET, PROCEED AND ENTER DENNEBOOM TAXI RANK, OFFLOAD AND LOAD ALL THE WAY.

7.2.1.2 DENNEBOOM/MAMELODI EAST TAXI RANK (Origin), MARABASTAD VIA GEZINA/SOUTPAN/CHAMBELIN (Destination) - GPTSHMATA1903A1(1001MY1001IF00052044)FROM DENNEBOOM TAXI RANK, LOAD, TURN LEFT INTO TSAMAYA ROAD, PROCEED TO STORMVOEL, PROCEED AND TURN LEFT INTO SOUTPAN ROAD, PROCEED TO BLOED STREET, OFFLOAD ONLY, TURN RIGHT INTO JERUSALEM STREET, PROCEED AND ENTER JERUSALEM TAXI RANK, OFFLOAD AND LOAD ALL THE WAY.

RETURN ROUTE:

FROM JERUSALEM TAXI RANK, LOAD, TURN RIGHT INTO BOOM STREET, PROCEED TO DR SALVAGE, PROCEED TO SOUTPAN ROAD, PROCEED AND TURN LEFT INTO SOUTPAN, PROCEED INTO MICHAEL BRINK, PROCEED TO STORMVOEL, PROCEED TO MASAKHANE ROAD, PROCEED AND TURN RIGHT INTO ZASM STREET, TURN RIGHT INTO MASAKHANE STREET, PROCEED AND ENTER DENNEBOOM TAXI RANK, OFFLOAD AND LOAD ALL THE WAY.

7.2.1.2 DENNEBOOM/MAMELODI EAST TAXI RANK (Origin), MARABASTAD VIA GEZINA/SOUTPAN/CHAMBELIN (Destination) - GPTSHMATA1903A2(1001MY1001IF00052045)FROM DENNEBOOM TAXI RANK, TURN RIGHT INTO TSAMAYA ROAD, PROCEED TO STORMVOEL ROAD,PROCEED TO MICHAEL BRINK, TURN LEFT INTO CHAMBERLIAN ROAD, PROCEED TURN RIGHT INTO SOUTPAN ROAD,PROCEED TO BLOED STREET, OFFLOAD ONLY, TURN RIGHT INTO JERUSALEM STREET, PROCEED AND ENTER JERUSALEM TAXI RANK, OFFLOAD AND LOAD ALL THE WAY.

RETURN ROUTE:

FROM JERUSALEM TAXI RANK, LOAD, TURN RIGHT INTO BOOM STREET, PROCEED TO DR SALVAGE, PROCEED TO SOUTPAN ROAD, PROCEED AND TURN LEFT INTO SOUTPAN, PROCEED TO STORMVOEL, PROCEED TO MASAKHANE ROAD, PROCEED AND TURN RIGHT INTO ZASM STREET, TURN RIGHT INTO MASAKHANE STREET, PROCEED AND ENTER DENNEBOOM TAXI RANK, OFFLOAD AND LOAD ALL THE WAY

7.2.1.3 DENNEBOOM/MAMELODI EAST TAXI RANK (Origin), MARABASTAD VIA GEZINA/SOUTPAN/CHAMBELIN (Destination) - GPTSHMATA1903A3(1001MY1001IF00052051)FROM MAMELODI EAST TAXI RANK, LOAD, TURN LEFT INTO TSAMAYA ROAD, TURN RIGHT INTO CROSS ROAD, PROCEED INTO LEDWABA STREET, PROCEED INTO SIBANDA STREET, TURN RIGHT INTO TSAMAYA ROAD, PASS DENNEBOOM TAXI RANK, PROCEED TO STORMVEOL ROAD, PROCEED TO MICHAEL BRINK STREET, TURN LEFT INTO D.F. MALAN, TURN RIGHT INTO H.F VERWOED DRIVE, PROCEED AND TURN RIGHT INTO DR SALVAGE ROAD, PROCEED TURN LEFT INTO BLOED STREET, PROCEED TURN RIGHT INTO JERUSALEM STREET, PROCEED AND ENTER JERUSALEM TAXI RANK, OFFLOAD AND LOAD ALL THE WAY.

RETURN ROUTE:

FROM JERUSALEM TAXI RANK, LOAD, PROCEED TO BOOM STREET, PROCEED AND TURN LEFT INTO DR SALVAGE STREET, PROCEED AND TURN LEFT INTO VOORTREKKER ROAD, PROCEED TURN RIGHT INTO FREDERIKA STREET, PROCEED AND TURN RIGHT INTO FRATES STREET, PROCEED AND TURN LEFT INTO MICHAEL BRINK, PROCEED TO STORMVOEL ROAD, PROCEED AND TURN RIGHT INTO MASAKHANE ROAD, PROCEED INTO TSAMAYA ROAD, TURN LEFT INTO SIBANDA STREET, TURN RIGHT INTO LEDWABA STREET, PROCEED INTO CROSS ROAD, PROCEED AND TURN LEFT INTO TSAMAYA ROAD, PROCEED AND ENTER MAMELODI EAST TAXI RANK, OFFLOAD AND ALL THE WAY.

7.2.1.3 DENNEBOOM STATION MAIN TAXI RANK (Origin), PRETORIA BLOED STREET MAIN TAXI RANK (Destination) -GPTSHMATA1901(1001MY1001OL00052037)FROM DENNEBOOM/MAMELODI EAST TAXI RANK, LOAD, TURN LEFT INTO TSAMAYA ROAD,PROCEED TO WATLOO ROAD, TURN RIGHT INTO OLD PRETORIA ROAD, PROCEED INTO CHURCH STREET, PROCEED AND TURN LEFT INTO PRINSLOO STREET,TURN RIGHT INTO PRETORIUS STREET, TURN RIGHT INTO VANDER WALT STREET, PROCEED AND TURN RIGHT INTO BLOED STREET TAXI RANK, OFFLOAD AND LOAD. OFFLOAD AND LOAD ALL THE WAY.

RETURN ROUTE:

FROM BLOED STREET MAIN TAXI RANK, LOAD, TURN RIGHT INTO PRINSLOO STREET, PROCEED AND TURN LEFT INTO VERMELEUN STREET, PROCEED INTO CHURCH STREET, PROCEED TO OLD PRETORIA ROAD, PROCEED AND TURN LEFT INTO WATLOO ROAD, TURN INTO ZASM STREET, TURN INTO MASAKHANE ROAD, PROCEED AND ENTER DENNEBOOM/ MAMELODI EAST TAXI RANK, OFFLOAD AND LOAD ALL THE WAY.

7.2.1.3 DENNEBOOM/MAMELODI EAST TAXI RANK (Origin), CENTURION TAXI RANK (Destination) -GPTSHMATA1926(1001MY1001KT00052120)FROM DENNEBOOM/MAMELODI EAST MAIN TAXI RANK, LOAD, PROCEED INTO MASAKHANE ROAD, PROCEED INTO WATLOO ROAD, PROCEED INTO WATERMEYER ROAD, PROCEED AND TURN RIGHT INTO N4 WEST, PROCEED ANDD TURN LEFT INTO N1 SOUTH, PROCEED AND OFFRAMP LEFT INTO JOHN VOSTER DRIVE, PROCEED AND TURN RIGHT INTO LENCHEN AVENUE, TURN LEFT INTO SOUTH STREET, TURN LEFT INTO CENTURION MAIN TAXI RANK, OFFLOAD AND LOAD.

RETURN TRIP.

FROM CENTURION MAIN TAXI RANK, LOAD, TURN RIGHT INTO SOUTH STREET, PROCEED AND TURN RIGHT INTO HEUEEL STREET, PROCEED AND TURN LEFT INTO JOHN VOSTER DRIVE, PROCEED AND TURN LEFT INTO N1 NORTH, PROCEED AND TURN LEFT INTO N4 EAST, PROCEED AND TURN LEFT INTO WATERMEYER ROAD, PROCEED AINTO WATLOO ROAD, TURN LEFT INTO ZASM STREET, PROCEED AND TURN RIGHT INTO MASAKHANE ROAD, PROCEED AND ENTER DENNEBOOM STATION MAIN TAXI RANK, OFFLOAD AND LOAD,

7.2.1.3 DENNEBOOM/MAMELODI EAST TAXI RANK (Origin), MIDRAND/ALEXANDRA/SANDTON CITY (Destination) -GPTSHMATA1927(1001MY1001KO10052121)FROM DENNEBOOM/MAMELODI EAST MAIN TAXI RANK, LOAD, PROCEED INTO MASAKHANE ROAD, PROCEED INTO WATLOO ROAD, PROCEED STRAIGHT INTO WATERMEYER ROAD, PROCEED AND TURN RIGHT INTO N4 WEST, PROCEED AND TURN LEFT N1 SOUTH, PROCEED AND PASS CENTURION, PROCEED TURN LEFT INTO OLD JOHANNESBURG ROAD, PROCEED AND TURN RIGHT INTO BRAKFONTEIN ROAD, PROCEED AND TURN LEFT INTO OLD JOHANNESBURG ROAD, PROCEED AND TURN RIGHT INTO R562 WEST, TURN LEFT INTO NOORDWYK LEYER ROAD, PLROCEED AND TURN LEFT INTO VODACOM BOULEVARD, OFFLOAD ONLY, TURN BACK INTO BOULEVARD ROAD, PROCEED AND TURN LEFT INTO NOORDWYK LEYER ROAD, PROCEED AND TURN LEFT INTO NEW ROAD AVENUE, PROCEED AND TURN RIGHT INTO OLD PRETORIA MAIN ROAD, PROCEED AND TURN LEFT INTO SUID STREET, PROCEED INTO MIDRAND TAXI RANK, OFFLOAD ONLY, TURN RIGHT INTO SUID STREET, TURN LEFT INTO OLD PRETORIA MAIN ROAD, PROCEED AND TURN RIGHT INTO ALLENDALE ROAD, TURN LEFT MI SOUTH, PROCEED AND OFFRAMP LEFT INTO WOODMEAD ROAD, PROCEED AND TURN LEFT INTO WOODMEAD DRIVE, PROCEED AND TURN RIGHT INTO PRETORIA MAIN ROAD, PROCEED AND TURN LEFT INTO WATT AVENUE, PROCEED AND TURN LEFT INTO THIRD AVENUE, PROCEED INTO ALEXANDER MAIN TAXI RANK. OFFLOAD ONLY, PROCEED AND TURN RIGHT INTO THIRD AVENUE, PROCEED AND TURN LEFT INTO OLD PRETORIA MAIN ROAD, PROCEED AND TURN RIGHT INTO M85 (ARTRIGHT DRIVE), PROCEED AND TURN LEFT INTO KATHERINE AVENUE, TURN RIGHT SANDTON CITY MAIN TAXI RANK, OFFLOAD AND LOAD.

RETURN BACK USING SAME ROUTE.

7.2.1.3 DENNEBOOM/MAMELODI EAST TAXI RANK (Origin), HAMMANSKRAAL/KOPANONG MAIN TAXI RANK (Destination) - GPTSHMATA1928(1001MY1001N100052122)FROM DENNEBOOM STATION MAIN TAXI RANK, LOAD, TURN LEFT INTO TSAMAYA ROAD, PROCEED STRAIGHT INTO STORMVOEL STREET, PROCEED AND TURN RIGHT INTO N1 NORTH, PROCEED TURN LEFT AT WALLMANSTHAL OFF RAMP, TURN RIGHT INTO R101 NORTH, PROCEED AND CROSS DOUGLAS ROAD, PROCEED AND TURN LEFT INTO HAMMANSKRAAL/KOPANONG MAIN TAXI RANK.

FROM HAMMANSKRAAL KOPANONG MAIN TAXI RANK, LOAD, TURN RIGHT INTO HERMAN STREET, TURN RIGHT INTO R101, TURN LEFT TOWARDS WALLMANSTHAL ROAD, PROCEED AND TURN RIGHT INTO N1 SOUTH, PROCEED AND TURN LEFT INTO STORMVOEL/MAMELODI OFF RAMP, PROCEED AND TURN LEFT STORMVOEL ROAD, PROCEED AND TURN RIGHT INTO MASAKHANE ROAD, TURN RIGHT INTO ZASM STREET, PROCEE INTO DENNEBOOM MAIN TAXI RANK. OFFLOAD AND LOAD

7.2.1.3 DENNEBOOM STATION MAIN TAXI RANK (Origin), EKANGALA TEMPORARY ALLOCATED TAXI RANK (Destination) - GPTSHMATA1929(1001MY1201D410052123)FROM DENNEBOOM STATION LOAD, TURN RIGHT INTO TSAMAYA ROAD, PROCEED AND TURN LEFT INTO BAVIAAN ROAD,PROCEED AND RIGHT INTO CULLINAN ROAD, PROCEED AND PASS CULLINAN SHOPPING CENTRE, PROCEED AND TURN LEFT INTO BRONKORSPRUIT ROAD, PROCEED AND TURN RIGHT INTO EKANGALA TAXI RANK, OFFLOAD AND LOAD.

RETURN SAME ROUTE

7.2.1.3 DENNEBOOM/MAMELODI EAST TAXI RANK (Origin), TEMBISA OAKMOOR TAXI RANK (Destination) -GPTSHMATA1932(1001MY1001MK10052126)FROM DENNEBOOM/MAMELODI EAST TAXI RANK LOAD, PROCEED AND JOIN MASAKHANE ROAD, PROCEED AND JOIN WATLOO ROAD, PROCEED AND JOIN WATER MEYER ROAD, TURN RIGHT INTO N4 WEST, PROCEED AND TURN LEFT INTO N1 SOUTH, PROCEED TURN LEFT INTO JAN SMUTS OFF RAMP (R21) PROCEED AND TURN LEFT INTO OLIFANTSFONTEIN OFF RAMP, TURN RIGHT OLD KEMPTON PARK ROAD DROP OFF, PROCEED STRAIGHT AND TURN LEFT INTO OLD KEMPTON PARK DROP OFF ROAD, TURN RIGHT INTO TEMBISA SOUTH ROAD DROP OFF, PROCEED AND TURN LEFT INTO BRIAN MAZIBUKO STREET DROP OFF, PROCEED STRAIGHT INTO TEMBISA OAKMOOR TAXI RANK DROP OFF AND LOAD.

RETURN BACK THE SAME ROUTE.

7.2.1.3 DENNEBOOM/MAMELODI EAST TAXI RANK (Origin), TEMBISA OAKMOOR TAXI RANK (Destination) -GPTSHMATA1932A1(1001MY1001MK10052127)FROM DENNEBOOM/MAMELODI EAST TAXI RANK LOAD, PROCEED AND JOIN MASAKHANE ROAD, PROCEED AND JOIN WATLOO ROAD, PROCEED AND JOIN WATER MEYER ROAD, TURN RIGHT INTO N4 WEST, PROCEED AND TURN LEFT INTO N1 SOUTH, PROCEED TURN LEFT INTO BOTHA AVENUE, DROP OFF AT IRENE STATION, PROCEED AND JOIN IRENE ROAD, PROCEED STRAIGHT UNTIL AT OLIFANTS FONTEIN ROAD DROP OFF, PROCEED AND PASS TEMBISA HOSPITAL DROP OFF, PROCEED AND JOIN BRIAN MAZIBUKO STREET, PROCEED STRAIGHT INTO TEMBISA OAKMOOR TAXI RANK DROP OFF AND LOAD.

RETURN BACK THE SAME ROUTE.

7.2.1.3 DENNEBOOM/MAMELODI EAST TAXI RANK (Origin), WONDERBOOM STATION/WONDERPARK/ROSSLYN (Destination) - GPTSHMATA1931(1001MY1000N800052124)FROM DENNEBOOM/MAMELODI EAST TAXI RANK LOAD, INTO TSAMAYA ROAD PROCEED AND JOIN STORMVOEL PROCEED TURN RIGHT INTO N1 TO PIETERSBURG PROCEED TURN LEFT INTO ZAMBESI DRIVE PROCEED PASS KOLONADE, SINOVILLE PROCEED AND TURN RIGHT INTO LAVENDER ROAD, TURN LEFT INTO ONDERSTEPOORT ROAD TURN LEFT INTO M1 TO PRETORIA PROCEED UPTO WONDERBOOM STATION DROP OFF AND LOAD, TURN RIGHT INTO RACHEL DE BEER STREET PROCEED PASS THERESA PARK DROP OFF, PROCEED ON RACHEL DE BEER, PROCEED AND JOIN BRITS ROAD, CROSS OVER (R80) MABOPANE HIGHWAY TURN RIGHT INTO HEINRICH AVENUE TURN RIGHT INTO WONDERPARK SHOPPING CENTRE DROP OFF AND LOAD, FROM WONDERPARK SHOPPING CENTRE TURN LEFT INTO HEINRICH AVENUE TURN LEFT INTO BRITS ROAD PROCEED AND TURN LEFT INTO R80 MABOPANE HIGHWAY PROCEED UNTIL AT ROSSLYN OFF RAMP TURN LEFT INTO BRITS ROAD PROCEED AND JOIN ROSSLYN ROAD INTO ROSSLYN SHOPPING CENTRE DROP OFF AND LOAD,

RETURN BACK SAME ROUTE TO WONDERBOOM STATION, TURN RIGHT INTO ONDERSTEPOORT ROAD PROCEED AND TURN RIGHT INTO LAVENDER ROAD PROCEED AND TURN LEFT INTO ZAMBESI ROAD PROCEED, PASS SINOVILLE, PASS KOLONADE PROCEED AND TURN RIGHT INTO N1 SOUTH PROCEED AND TURN LEFT INTO STORNVOEL / MAMELODI OFF RAMP PROCEED AND TURN LEFT STORMVOEL ROAD TURN RIGHT INTO MASAKHANE ROAD TURN RIGHT INTO ZASM STREET, TURN RIGHT INTO DENNEBOOM STATION DROP OFF.

7.2.1.3 DENNEBOOM/MAMELODI EAST TAXI RANK (Origin), WONDERBOOM STATION/WONDERPARK/ROSSLYN (Destination) - GPTSHMATA1931A1(1001MY1000N900052125)FROM DENNEBOOM/MAMELODI EAST TAXI RANK LOAD, INTO TSAMAYA ROAD PROCEED AND JOIN STORMVOEL PROCEED TURN RIGHT INTO N1 TO PIETERSBURG PROCEED TURN LEFT INTO ZAMBESI DRIVE PROCEED PASS KOLONADE, SINOVILLE PROCEED AND TURN RIGHT INTO LAVENDER ROAD, TURN LEFT INTO ONDERSTEPOORT, PROCEED AND PASS AKASIA, PROCEED AND JOIN BRITS ROAD PROCEED AND JOIN ROSSELYN ROAD, PROCEED STRAIGHT INTO ROSSLYN TAXI RANK DROP OFF AND LOAD.

RETURN BACK THE SAME ROUTE. DROP OFF AND LOAD.

- 7.2.1.4 DENNEBOOM/MAMELODI EAST TAXI RANK (Origin), Cullinan (Oak Ave & R513) (Destination) -GPTSH(MATA)1930(1001QA1000Q210120460)FROM DENNEBOOM/ MAMELODI EAST TAXI RANK LOAD, TURN RIGHT INTO TSAMAYA ROAD, PROCEED AND TURN LEFT INTO BAVIAAN ROAD, PROCEED AND RIGHT INTO CULLINAN ROAD, PROCEED STRAIGHT INTO CULLINAN SHOPPING CENTRE DROP OFF AND LOAD,AND RETURN BACK SAME ROUTE TO DENNEBOOM /MAMELODI EAST TAXI RANK.
- 7.2.1.4 DENNEBOOM STATION MAIN TAXI RANK (Origin), NELLMAPIUS\EXT1,2,3,4 (Destination) -GPTSHMATA1916(1001MY1001PO00052312)FROM DENNEBOOM STATION MAIN TAXI RANK .TURN LEFT INTO MASAKHANE ROAD,JOIN SIMON VERMOOTEN ROAD,DROP OFF AND LOAD,TURN LEFT INTO PRETORIA ROAD,TURN LEFT INTO LOV DRIVE AVENUE INTO NELLMAPIUS. DROP OFF AND LOAD.

RETURN BACK THE SAME ROUTES.

1) AOGPGP01279	50 2) MORONGOA PHILLIPINE PHALAF	ALA 3) 16 DE PERS STREET, NELLMAPIUS, MAMELODI
3	6911250376086	EAST, 0161 MAMELODI AMALGAMATED TAXI
		ASSOCIATION
not available	New OL	5) 1 x 15 (Seating)
6)		Gazette Number: GPGTSHW925 (22 Aug 2019)

7.1.) Proposed List of Routes

7.1.1.) Minibus taxi-type service

- 7.1.1.1. DENNEBOOM/MAMELODI EAST TAXI RANK (Origin), Cullinan (Oak Ave & R513) (Destination) -GPTSH(MATA)1930(1001QA1000Q210120460)FROM DENNEBOOM/ MAMELODI EAST TAXI RANK LOAD, TURN RIGHT INTO TSAMAYA ROAD, PROCEED AND TURN LEFT INTO BAVIAAN ROAD, PROCEED AND RIGHT INTO CULLINAN ROAD, PROCEED STRAIGHT INTO CULLINAN SHOPPING CENTRE DROP OFF AND LOAD,AND RETURN BACK SAME ROUTE TO DENNEBOOM /MAMELODI EAST TAXI RANK.
- 7.1.1.2. DENNEBOOM/MAMELODI EAST TAXI RANK (Origin), SILVERLAKE TEMORARY ALLOCATED TAXI RANK (Destination) - GPTSHMATA1920(1001MY1000MM00052112)FROM DENNEBOOM/MAMELODI EAST TAXI RANK LOAD, PROCEED AND JOIN MASAKHANE ROAD, PROCEED AND JOIN SIMON VER MOOTEN ROAD DROP OFF AND LOAD, PROCEED AND TURN LEFT INTO LYNWOOD ROAD DROP OFF AND LOAD, PROCEED AND PASS HANSDRIJDOM ROAD, PROCEED STRAIGHT INTO SILVERLAKE TEMPORARY ALLOCATED TAXI RANK DROP OFF AND LOAD.

RETURN

FROM SILVERLAKE TEMPORARY ALLOCATED TAXI RANK LOAD, PROCEED AND JOIN LYNWOOD ROAD, PROCEED STRAIGHT AND TURN RIGHT INTO SIMON VER MOOTEN ROAD DROP OFF AND LOAD, PROCEED AND JOIN ZASAM STREET DROP OFF AND LOAD, PROCEED AND TURN RIGHT INTO MASAKHANE ROAD, PROCEED INTO DENNEBOOM/MAMELODI EAST TAXI RANK.

7.1.1.3. DENNEBOOM/MAMELODI EAST TAXI RANK (Origin), SILVERLAKE TEMORARY ALLOCATED TAXI RANK (Destination) - GPTSHMATA1920A1(1001MY1000MM00052113)FROM DENNEBOOM/MAMELODI EAST TAXI RANK LOAD, PROCEED INTO MASAKHANE ROAD, PROCEED AND JOIN SIMON VER MOOTEN ROAD DROP OFF AND LOAD, PROCEED AND TURN LEFT INTO OLD PRETORIA ROAD DROP OFF AND LOAD, PROCEED AND TURN RIGHT INTO LIBERTAS ROAD DROP OFF AND LOAD, PROCEED AND TURN LEFT INTO STELLENBERG ROAD DROP OFF AND LOAD, PROCEED AND PASS HANSDRIJDOM ROAD, PROCEED INTO TRADE CENTRE DROP OFF AND LOAD.

RETURN BACK THE SAME ROUTE, DROP OFF AND LOAD.

7.1.1.4. DENNEBOOM/MAMELODI EAST TAXI RANK (Origin), CONSTANTIA PARK TEMPORARY ALLOCATED TAXI RANK (Destination) - GPTSHMATA1921(1001MY1205OE00052114)FROM DENNEBOOM/MAMELODI EAST TAXI RANK LOAD, PROCEED AND JOIN MASAKHANE ROAD, PROCEED AND JOIN SIMON VER MOOTEN ROAD DROP OFF AND LOAD, PROCEED AND TURN RIGHT INTO LYNWOOD ROAD DROP OFF AND LOAD, PROCEED AND TURN LEFT INTO GENERAL LOUIS BOTHA AVENUE DROP OFF AND LOAD, PROCEED STRAIGHT AND TURN LEFT INTO ATTER BURY ROAD DROP OFF AND LOAD, PROCEED TURN RIGHT INTO WINDSOR DRIVE DROP OFF AND LOAD, PROCEED AND TURN RIGHT INTO JAQUELINE STREET DROP OFF AND LOAD, PROCEED TURN LEFT INTO SERENE STREET DROP OFF AND LOAD, PROCEED AND TURN LEFT INTO SERENE STREET DROP OFF AND LOAD, PROCEED AND TURN LEFT INTO SERENE STREET DROP OFF AND LOAD, PROCEED AND TURN LEFT INTO DUVERNOY STREET DROP OFF AND LOAD, PROCEED STRAIGHT INTO CONSTANTIA PARK TEMPORARY ALLOCATED TAXI RANK DROP OFF AND LOAD.

RETURN BACK THE SAME ROUTE, DROP OFF AND LOAD.

7.1.1.5. DENNEBOOM/MAMELODI EAST TAXI RANK (Origin), ELARDUSPARK VIA MORELETA PARK TEMPORARY ALLOCATED TAXI RANK (Destination) - GPTSHMATA1922(1001MY1205MT00052115)FROM DENNEBOOM/MAMELODI EAST TAXI RANK LOAD, PROCEED AND JOIN MASAKHANE ROAD, PROCEED AND JOIN WATLOO ROAD, PROCEED AND JOIN WATER MEYER STREET DROP OFF AND LOAD, PROCEED AND TURN RIGHT INTO CUSSONIA STREET DROP OFF AND LOAD, PROCEED AND TURN LEFT INTO MEIRING NAUDE STREET DROP OFF AND LOAD, PROCEED AND CROSS LYNWOOD ROAD, PROCEED STRAIGHT INTO N1 SOUTH, PROCEED STRIAGHT AND TURN LEFT INTO DELMAS OFF RAMP, TURN RIGHT INTO ELARDUS PARK SHOPPING CENTRE DROP OFF AND LOAD.

RETURN BACK THE SAME ROUTE, DROP OFF AND LOAD.

7.1.1.6. DENNEBOOM/MAMELODI EAST TAXI RANK (Origin), WOODLOANDS/MORELETA EAST TEMPORARY ALLOCATED TAXI RANK (Destination) - GPTSHMATA1923(1001MY1205MW00052116)FROM DENNEBOOM/MAMELODI EAST TAXI RANK LOAD, PROCEED AND JOIN MASAKHANE ROAD, TURN LEFT INTO SIMON VER MOOTEN ROAD DROP OFF AND LOAD, PROCEED AND TURN LEFT INTO OLD PRETORIA ROAD DROP OFF AND LOAD, PROCEED TURN RIGHT INTO LIBERTAS ROAD DROP OFF AND LOAD, PROCEED TURN LEFT INTO STELLENBERG AVENUE DROP OFF AND LOAD, PROCEED AND TURN RIGHT INTO HANS STRYDOM ROAD DROP OFF AND LOAD, PROCEED AND TURN LEFT INTO OLYMPUS DRIVE DROP OFF AND LOAD, PROCEED AND JOIN DEVILLE BOIS MARVIL DRIVE DROP OFF AND LOAD, PROCEED STRAIGHT UPTO OLIVEWOOD CENTRE DROP OFF AND LOAD, PROCEED STRAIGHT UPTO ELARDUS PARK SHOPPING CENTRE DROP OFF AND LOAD.

RETURN BACK THE SAME ROUTE, DROP OFF AND LOAD.

7.1.1.7. DENNEBOOM/MAMELODI EAST TAXI RANK (Origin), ONBEKEND/WELBEKEND TEMPORARY ALLOCATED TAXI RANK (Destination) - GPTSHMATA1924(1001MY1205UD00052118)FROM DENNEBOOM/MAMELODI EAST TAXI RANK LOAD, PROCEED AND JOIN MASAKHANE ROAD, PROCEED AND JOIN SIMON VER MOOTEN ROAD DROP OFF AND LOAD, PROCEED AND TURN LEFT INTO LYWOOD ROAD DROP OFF AND LOAD, PROCEED AND TURN RIGHT INTO HANS STRYDOM ROAD DROP OFF AND LOAD, PROCEED AND TURN LEFT INTO GARSFONTEIN ROAD DROP OFF AND LOAD, PROCEED AND PASS PRETORIA EAST HOSPITAL DROP OFF AND LOAD, PASS WOODLANDS BOULEVARD, MOOIKLOOF, RIETFONTIEN, GROOTFONTEIN, TIERPOORT, PROCEED AND TURN LEFT INTO R25 TO BRONKHORSPRUIT, PROCEED AND TURN LEFT INTO M6(LYNWOOD ROAD) DROP OFF AND LOAD.

RETURN BACK THE SAME ROUTE, DROP OFF AND LOAD.

7.1.1.8. DENNEBOOM/MAMELODI EAST TAXI RANK (Origin), BROOKLYN TAXI RANK (Destination) -GPTSHMATA1925(1001MY1000L300052119)FROM DENNEBOOM/MAMELODI EAST TAXI RANK LOAD, PROCEED AND JOIN MASAKHANE ROAD, PROCEED AND JOIN SIMON VER MOOTEN ROAD DROP OFF AND LOAD, PROCEED AND TURN RIGHT INTO N4, TO PRETORIA, PROCEED AND TURN LEFT INTO GORDON ROAD DROP OFF AND LOAD, PROCEED AND JOIN DUNCAN ROAD DROP OFF AND LOAD, PROCEED UPTO BROOKLYN SHOPPING CENTRE TAXI RANK DROP OFF AND LOAD.

RETURN ROUTE:

FROM BROOKLYN SHOPPING CENTRE TAXI RANK LOAD, PROCEED INTO DUNCAN STREET, PROCEED AND TURN RIGHT INTO LYNWOOD ROAD DROP OFF AND LOAD, PROCEED AND TURN LEFT INTO LYNBURN ROAD DROP OFF AND LOAD, PROCEED TURN RIGHT INTO WATER MEYER STREET DROP OFF AND LOAD, PROCEED AND JOIN WATLOO ROAD, TURN LEFT INTO ZASM ROAD, PROCEED STRAIGHT INTO DENNEBOOM/MAMELODI EAST TAXI RANK.

7.1.1.9. DENNEBOOM/MAMELODI EAST TAXI RANK (Origin), ERASMUS KLOOF TAXI RANK (Destination) -GPTSHMATA1919(1001MY10011Q00052099)FROM DENNEBOOM/MAMELODI EAST TAXI RANK LOAD, PROCEED INTO MASAKHANE ROAD, TURN LEFT INTO SIMON VER MOOTEN ROAD DROP OFF AND LOAD, PROCEED STRAIGHT AND TURN LEFT INTO LYNWOOD ROAD DROP OFF AND LOAD, TURN RIGHT INTO HANS STRYDOM ROAD DROP OFF AND LOAD, PROCEED AND TURN LEFT INTO DELFY STREET DROP OFF AND LOAD, PROCEED AND TURN RIGHT INTO RUBEN STEIN ROAD DROP OFF AND LOAD, PROCEED STRAIGHT INTO ERASMUS KLOOF TAXI RANK DROP OFF AND LOAD.

RETURN BACK THE SAME ROUTE, AND DROPPING OFF AND LOAD.

7.1.1.1 DENNEBOOM/MAMELODI EAST TAXI RANK (Origin), WATERKLOOF VIA LYNWOOD ROAD (BROOKLYN SHOPPING CENTRE) (Destination) - GPTSHMATA1918(1001MY1205O400052098)FROM DENNEBOOM/MAMELODI EAST TAXI RANK LOAD, PROCEED INTO MASAKHANE ROAD, PROCEED AND JOIN WATLOO ROAD, PROCEED AND JOIN WATER MEYER ROAD DROP OFF AND LOAD, PROCEED AND JOIN LYNBURG STREET DROP OFF AND LOAD, PROCEED AND TURN LEFT INTO GLENWOOD ROAD DROP OFF AND LOAD, TURN RIGHT INTO LYNWOOD ROAD DROP OFF AND LOAD, PROCEED STRAIGHT AND TURN LEFT INTO DUNCAN ROAD DROP OFF AND LOAD, TURN LEFT INTO CROWN STREET DROP OFF AND LOAD, PROCEED AND TURN RIGHT INTO BROOKLYN SHOPPING CENTRE DROP OFF AND LOAD.

RETURN BACK THE SAME ROUTE, DROP OFF AND LOAD.

7.1.1.1 DENNEBOOM/MAMELODI EAST TAXI RANK (Origin), WATERKLOOF VIA HYPERAMA (INFORMALTAXI RANK) (Destination) - GPTSHMATA1917(1001MY1205O400052097)FROM DENNEBOOM/MAMELODI EAST TAXI RANK LOAD, PROCEED INTO MASAKHANE ROAD, DROP OFF AND LOAD PROCEED AND JOIN WATLOO ROAD, DROP OFF AND LOAD, PROCEED AND JOIN WATER MEYER STREET, DROP OFF AND LOAD, TURN LEFT INTO GLENWOOD ROAD, DROP OFF AND LOAD PROCEED AND TURN RIGHT INTO INGERSOL ROAD DROP OFF AND LOAD, PROCEED AND JOIN LOIS AVENUE DROP OFF AND LOAD, PROCEED STRAIGHT AND TURN RIGHT INTO HYPERAMA SHOPPING CENTRE DROP OFF AND LOAD.

RETURN BACK THE SAME ROUTE TO DENNEBOOM/ MAMELODI EAST TAXI RANK DROP OFF AND LOAD.

7.1.1.1 DENNEBOOM STATION MAIN TAXI RANK (Origin), NEW ROAD\B3 TEMPORARY ALLOCATED TAXI RANK (Destination) - GPTSHMATA1915(1001MY13743Y00052095)FROM DENNEBOOM STATION MAIN TAXI RANK LOAD, TURN LEFT INTO TSAMAYA ROAD, TURN RIGHT INTO MAKHUBELA STREET, DROP OFF AND LOAD, TURN LEFT INTO SHABANGU STREET, DROP OFF AND LOAD, TURN RIGHT INTO SIBANDA STREET, DROP OFF AND LOAD, PROCEED AND TURN RIGHT INTO MASEHLE STREET, DROP OFF AND LOAD, TURN RIGHT INTO KUBONE STREET, DROP OFF AND LOAD,

RETURN

FROM KUBONE STREET, PROCEED INTO MAKHUBELA STREET, DROP OFF AND LOAD, PROCEED AND TURN LEFT INTO TSAMAYA ROAD, DROP OFF AND LOAD, TURN RIGHT INTO DENNEBOOM STATION MAIN TAXI RANK.DROP OFF AND LOAD.

7.1.1.1 DENNEBOOM STATION MAIN TAXI RANK (Origin), SANDS\KUBONE TEMPORARY ALLOCATED TAXI RANK (Destination) - GPTSHMATA1914(1001MY138AP600052094)FROM DENNEBOOM STATION MAIN TAXI RANK .TURN LEFT INTO TSAMAYA ROAD ,TURN RIGHT INTO MAKHUBELA STREET,DROP OFF AND LOAD ,JOIN KUBONE STREET,PROCEED INTO H.M PITJE STREET,TURN LEFT INTO TSOMO STREET DROP OFF AND LOAD,PROCEED TO BALEBOGENG CENTRE,DROP OFF AND LOAD.

RETURN BACK USING THE SAME ROUTES.

7.1.1.1 DENNEBOOM/MAMELODI EAST TAXI RANK (Origin), MARABASTAD VIA GEZINA/SOUTPAN/CHAMBELIN (Destination) - GPTSHMATA1903A4(1001MY1001IF00052052)FROM MAMELODI EAST TAXI RANK, LOAD, TURN LEFT INTO TSAMAYA ROAD, TURN RIGHT INTO CROSS ROAD, PROCEED INTO LEDWABA STREET, PROCEED INTO SIBANDA STREET, TURN RIGHT INTO TSAMAYA ROAD, PASS DENNEBOOM TAXI RANK, PROCEED TO STORMVEOL ROAD, TURN LEFT INTO SOUTPAN ROAD, PROCEED TO DR SALVAGE ROAD, PROCEED STRAIGHT INTO BLOED STREET, OFFLOAD AND LOAD, PROCEED AND TURN RIGHT INTO JERUSALEM STREET, PROCEED AND ENTER MARABASTAD MAIN TAXI RANK, OFFLOAD AND LOAD.

RETURN USING SAME ROUTE

7.1.1.1 DENNEBOOM/MAMELODI EAST TAXI RANK (Origin), MARABASTAD VIA GEZINA/SOUTPAN/CHAMBELIN (Destination) - GPTSHMATA1903A3(1001MY1001IF00052051)FROM MAMELODI EAST TAXI RANK, LOAD, TURN LEFT INTO TSAMAYA ROAD, TURN RIGHT INTO CROSS ROAD, PROCEED INTO LEDWABA STREET, PROCEED INTO SIBANDA STREET, TURN RIGHT INTO TSAMAYA ROAD, PASS DENNEBOOM TAXI RANK, PROCEED TO STORMVEOL ROAD, PROCEED TO MICHAEL BRINK STREET, TURN LEFT INTO D.F. MALAN, TURN RIGHT INTO H.F VERWOED DRIVE, PROCEED AND TURN RIGHT INTO DR SALVAGE ROAD, PROCEED TURN LEFT INTO BLOED STREET, PROCEED TURN RIGHT INTO JERUSALEM STREET, PROCEED AND ENTER JERUSALEM TAXI RANK, OFFLOAD AND LOAD ALL THE WAY.

RETURN ROUTE:

FROM JERUSALEM TAXI RANK, LOAD, PROCEED TO BOOM STREET, PROCEED AND TURN LEFT INTO DR SALVAGE STREET, PROCEED AND TURN LEFT INTO VOORTREKKER ROAD, PROCEED TURN RIGHT INTO FREDERIKA STREET, PROCEED AND TURN RIGHT INTO FRATES STREET, PROCEED AND TURN LEFT INTO MICHAEL BRINK, PROCEED TO STORMVOEL ROAD, PROCEED AND TURN RIGHT INTO MASAKHANE ROAD, PROCEED INTO TSAMAYA ROAD, TURN LEFT INTO SIBANDA STREET, TURN RIGHT INTO LEDWABA STREET, PROCEED INTO CROSS ROAD, PROCEED AND TURN LEFT INTO TSAMAYA ROAD, PROCEED AND ENTER MAMELODI EAST TAXI RANK, OFFLOAD AND ALL THE WAY.

7.1.1.1 DENNEBOOM STATION MAIN TAXI RANK (Origin), NELLMAPIUS\EXT1,2,3,4 (Destination) -GPTSHMATA1916(1001MY1001PO00052312)FROM DENNEBOOM STATION MAIN TAXI RANK .TURN LEFT INTO MASAKHANE ROAD,JOIN SIMON VERMOOTEN ROAD,DROP OFF AND LOAD,TURN LEFT INTO PRETORIA ROAD,TURN LEFT INTO LOV DRIVE AVENUE INTO NELLMAPIUS. DROP OFF AND LOAD.

RETURN BACK THE SAME ROUTES.

7.1.1.1 DENNEBOOM STATION MAIN TAXI RANK (Origin), DENNILTON MAIN TAXI RANK* (Destination) -GPSTH(MATA)1933 (1001MY10020G00170533)FROM DENNEBOOM/ MAMELODI EAST TAXI RANK LOAD, TURN RIGHT INTO TSAMAYA ROAD, PROCEED AND TURN LEFT INTO BAVIAAN ROAD, PROCEED STRAIGHT AND JOIN MOLOTO, PROCEED AND PASS MOLOTO VILLAGE, PROCEED AND TURN LEFT INTO KWAMHLANGA TAXI RANK, OFF LOAD AND RETURN BACK TO MOLOTO ROAD, PROCEED AND TURN RIGHT INTO DENNILTON ROAD, PROCEED AND OFFF LOAD AT MOTHETSI SHOPPING CENTER, PHILADELPHIA HOSPITAL, TURN RIGHT INTO VERINA ROAD, TURN LEFT INTO DENNILTON TAXI RANK, OFFLOAD AND LOAD.

RETURN BACK SAME ROUTE TO DENNEBOOM /MAMELODI EAST TAXI RANK.

7.1.1.1 DENNEBOOM STATION MAIN TAXI RANK (Origin), Ga-Kgapane (Duiwelskloof) (Destination) -GPTSH(MATA)1939(1001MY1208Q810278267)DENNEBOOM /MAMELODI EAST TAXI RANK. GA-KGAPANE MAIN TAXI RANK FROM DENNEBOOM/MAMELODI EAST TAXI RANK, LOAD, TURN LEFT INTO TSAMAYA ROAD, PROCEED STRAIGHT AND JOIN STORMVOEL ROAD, TURN RIGHT INTO N1 NORTH, OFFRAMP INTO TZANEEN ROAD, PROCEED AND PASS PIETERSBURG, TURN RIGHT INTO SOLOMON DALE ROAD, PROCEED

AND PASS MOEKETSI RAILWAY STATION, JOIN DUIWELKLOOF ROAD, TURN LEFT INTO MODJADJI DRIVE, TURN LEFT INTO GA-KGAPANE MAIN TAXI RANK. OFF-LOAD AND LOAD. RETURN BACK SAME ROUTE TO DENNEBOOM /MAMELODI EAST TAXI RANK.

- 7.1.1.1 DENNEBOOM/MAMELODI MAIN TAXI RANK (Origin), CENTURION TAXI RANK (Destination) -
 - GPTSH(MATA)1935(1001P91001KT00170561)ALTERNATIVE: From N1 turn left into Rigel Avenue, turn right into Rigel Avenue proceed straight and turn left into Nepture street proceed and turn left into Orion street and turn right into Muskejaad street proceed turn right into Cliff street proceed into Skilpal street proceed and turn left into Elephant street proceed and turn left into Cliff street.

Proceed and off rand into Delmas Road turn right into Hans strydom proceed and join M10 Sunderland Ridge turn left into Kruger Avenue turn right into Hofmeyer turn left into Botha Avenue proceed and turn right into M19 Cantonment Road.

Proceed and join Rabie proceed and turn left into Jean Avenue proceed and turn right into Hendrick Verwoed Avenue. Proceed and turn left into Embarkment road proceed and turn right into Gordon Hood and turn left into Heuwel Avenue proceed and turn right into Mike Crawford street proceed into Centurion taxi rank. RETURN ROUTE FROM CENTURION TO MAMELODI

Nellmapius to John Voster.

From Centurion main taxi rank proceed and turn right into South street proceed and turn right into Heuwel street proceed and turn left into John Voster proceed and turn left into Nellmapius road proceed straight pass R21 proceed and turn left into Delmas Road proceed and turn right into N1 north proceed and join N4 proceed and turn left into Water Meyer proceed and join Watloo Road proceed and turn right into Tsamaya Road, proceed and turn right into Denneboom main taxi rank.

7.1.1.2 Silverton (Old Pretoria Rd) (Origin), EASTLYN PLAZA MAIN TAXI RANK (Destination) -

GPTSH(MATA)1936(1000PH1001TZ00170565)From Silverton station on Moreleta street proceed straight towards west turn right into Dykor street proceed straight, turn left into Stormvoel street proceed straight turn right into Malgas road and turn left into East Lynn taxi rank. Drop off and load all the way.

B. From Silverton station on Moreleta street towards west proceed straight turn right into Cresswell street proceed turn left into koedoespoort street proceed straight into Baviaanspoort road and turn left into Malgas street and turn left into East Lynn taxi tank. Drop off and load all the way.

7.1.1.2 Silverton (Old Pretoria Rd) (Origin), Silverton (Old Pretoria Rd) (Destination) -

GPTSH(MATA)1937(1000PH1000PH00170570)FROM SILVERTON RAILWAY STATION TO AROUND SILVERTON AREA

From Silverton station on Moreleta street towards west proceed straight turn left into Cresswell street proceed turn right into Pretoria Road proceed straight turn left into Cussonia street proceed straight turn left into Onida street proceed join Fakkel street proceed straight turn left into Moreleta street to Silverton station load and off load. Drop off and load all the way.

B. From Silverton station on Moreleta street toward west into Dykor street proceed straight turn left into Pretoria street proceed and turn right into Fakkel street proceed and turn left into President street proceed straight turn left into Van wyk street proceed straight turn left into Jansmyn street proceed and turn right into Fountain street proceed turn left into Moreleta street. Proceed up to Silverton station informal taxi rank, drop off and load all the way.

7.1.1.2 DENNEBOOM\MAMELODI MAIN TAXI RANK (Origin), DE LA REY (Lyttleton Manor) (Destination) -

GPTSH(MATA)1938(1001P91372YD00170574)ALTERNATIVE

From Denneboom – Simon Ver Mooten turn left proceed – drop and load on corner Hans Strydom (M10) and R104 (Bronkhorstpruit) proceed straight drop and load into Mooiplaas A.H. proceed into Pienaarspoort A.H. area drop and load proceed and turn right on R515 (R25) Kempton park.

Proceed into Bapsfontein A.H. Road. Proceed drop & load in Donkerhoek A.H. area proceed drop/load in Boschkop A.H. area proceed drop/load in Kanana informal settlement area.

Proceed and turn left into R25 drop/load on Rietfontein A.H. area proceed drop/load in Dorstfontein A.H. area proceed drop/load in Vaalbank A.H. area. Proceed and turn left into Dela Ray street proceed turn right into Lamhan street informal taxi rank.

Return the same route drop off and load all the way.

RETURN ROUTE

From Onbekend informal taxi rank proceed straight on R25 Bronkhorstpruit Road proceed and pass corner M6 and R25 informal taxi rank proceed on R25 north and turn left into R515 (R25) proceed and turn left into R104 proceed and turn right into Hans Strydom proceed into Mamelodi East taxi rank drop off and load all the way.

- 7.1.1.2 MAMELODI EAST TEMPORARY ALLOCATED TAXI RANK (Origin), ROSSLYN MAIN TAXI RANK (Destination) -GPTSH(MATA)1931A1(10024D1001Q600170903)From Mamelodi East informal Taxi Rank join Baviaan Road proceed and turn left into Zambezi/ cullinan Road proceed, drop and load at Baviaanspoort, kameeldrift, Zambezi Shopping mall, kolonade, Sinoville proceed and turn right into Lavender road, turn left into Onderstepoort, proceed and pass Akasia proceed and join Brits Road proceed and join Rosslyn road proceed and turn left into Rosslyn Shopping Centre proceed and turn left into Rosslyn Taxi Rank drop and load all the way.
- 7.1.1.2 NELLMAPIUS MAIN TAXI RANK (Origin), PRINSLOO TEMPORARY ALLOCATED TAXI RANK (Destination) -GPTSHMATA1905(1000PN1000LT00052070)FROM NELLMAPIUS MAIN TAXI RANK, LOAD, PROCEED TO ALWYN STREET, TURN RIGHT INTO OLD PRETORIA ROAD, PROCEED TO CHURCH STREET, PROCEED AND TUR NLEFT IJNTO PRINSLOO STREET, TURN RIGHT INTO PRETORIA STREET, PROCEED AND TURN RIGHT INTO

VANDERWALT STREET, PROCEED TO BLOED TAXI RANK, OFFLOAD, PROCEED AND TURN RIGHT INTO BOOM STREET, PROCEED INTO PRINSLOO STREET, AND ENTER PRINSLOO STREET TEMPORARY RANK, OFFLOAD AND LOAD ALL THE WAY.

RETURN ROUTE:

FROM PRINSLOO STREET TEMPORARY TAXI RANK, LOAD, PROCEED AND TURN LEFT INTO CHURCH STREET, PROCEED TO OLD PRETORIA ROAD, PROCEED AND TURN LEFT INTO ALWYN STREET, AND ENTER NELLMAPIUS TAXI RANK, OFFLOAD AND LOAD ALL THE WAY.

7.1.1.2 NELLMAPIUS TAXI RANK (Origin), MARABASTAD\JERUSELEM TAXI RANK (Destination) -GPTSHMATA1904(1000PO1001IF00052069)FROM NELLMAPIUS TOWNSHIP MAIN TAXI RANK, LOAD, PROCEED TO ALWYN STREET, TURN RIGHT INTO OLD PRETORIA STREET,TURN RIGHT INTO HANS STRYDOM, TURN RIGHT INTO N4 WEST,PROCEED TO PRETORIUS STREET, PROCEED AND TURN RIGHT INTO BOSMAN STREET,PROCEED TURN LEFT INTO BLOEDSTREET, PROCEED TURN RIGHT INTO JERUSALEM STREET, PROCEED AND ENTER JERUSALEM TAXI RANK, OFFLOAD AND LOAD.

RETURN ROUTE:

FROM JERUSALEM TAXI RANK, LOAD, PROCEED TO BOOM STREET, PROCEED AND TURN RIGHTY INTO ANDRIES STREET, PROCEED AND TUR NLEFT INTO SCHOEMAN STREET, PROCEED TO N2 EAST, PROCEED, TURN HANS STRYDOM STREET, PROCEED AND TURN LEFT INTO OLD PRETORIA ROAD, PROCEED AND TURN ALWYN STREET, PROCEED AND ENTER NELLMAPIUS TOWN, OFFLAOD AND LOAD ALL THE WAY.

7.1.1.2 DENNEBOOM/MAMELODI EAST TAXI RANK (Origin), MARABASTAD VIA GEZINA/SOUTPAN/CHAMBELIN (Destination) - GPTSHMATA1903A2(1001MY1001IF00052045)FROM DENNEBOOM TAXI RANK, TURN RIGHT INTO TSAMAYA ROAD, PROCEED TO STORMVOEL ROAD,PROCEED TO MICHAEL BRINK, TURN LEFT INTO CHAMBERLIAN ROAD, PROCEED TURN RIGHT INTO SOUTPAN ROAD,PROCEED TO BLOED STREET, OFFLOAD ONLY, TURN RIGHT INTO JERUSALEM STREET, PROCEED AND ENTER JERUSALEM TAXI RANK, OFFLOAD AND LOAD ALL THE WAY.

RETURN ROUTE:

FROM JERUSALEM TAXI RANK, LOAD, TURN RIGHT INTO BOOM STREET, PROCEED TO DR SALVAGE, PROCEED TO SOUTPAN ROAD, PROCEED AND TURN LEFT INTO SOUTPAN, PROCEED TO STORMVOEL, PROCEED TO MASAKHANE ROAD, PROCEED AND TURN RIGHT INTO ZASM STREET, TURN RIGHT INTO MASAKHANE STREET, PROCEED AND ENTER DENNEBOOM TAXI RANK, OFFLOAD AND LOAD ALL THE WAY

7.1.1.2 DENNEBOOM/MAMELODI EAST TAXI RANK (Origin), MARABASTAD VIA GEZINA/SOUTPAN/CHAMBELIN (Destination) - GPTSHMATA1903A1(1001MY1001IF00052044)FROM DENNEBOOM TAXI RANK, LOAD, TURN LEFT INTO TSAMAYA ROAD, PROCEED TO STORMVOEL, PROCEED AND TURN LEFT INTO SOUTPAN ROAD, PROCEED TO BLOED STREET, OFFLOAD ONLY, TURN RIGHT INTO JERUSALEM STREET, PROCEED AND ENTER JERUSALEM TAXI RANK, OFFLOAD AND LOAD ALL THE WAY.

RETURN ROUTE:

FROM JERUSALEM TAXI RANK, LOAD, TURN RIGHT INTO BOOM STREET, PROCEED TO DR SALVAGE, PROCEED TO SOUTPAN ROAD, PROCEED AND TURN LEFT INTO SOUTPAN, PROCEED INTO MICHAEL BRINK, PROCEED TO STORMVOEL, PROCEED TO MASAKHANE ROAD, PROCEED AND TURN RIGHT INTO ZASM STREET, TURN RIGHT INTO MASAKHANE STREET, PROCEED AND ENTER DENNEBOOM TAXI RANK, OFFLOAD AND LOAD ALL THE WAY.

7.1.1.2 DENNEBOOM/MAMELODI EAST TAXI RANK (Origin), MARABASTAD VIA GEZINA/SOUTPAN/CHAMBELIN (Destination) - GPTSHMATA1903(1001MY1001IF00052042)(A) FROM DENNEBOOM TAXI RANK, LOAD, TURN LEFT INTO TSAMAYA ROAD, PROCEED TO STORMVEOL ROAD, PROCEED TO MICHAEL BRINK STREET, TURN LEFT INTO D.F. MALAN, TURN RIGHT INTO H.F VERWOED DRIVE, PROCEED AND TURN RIGHT INTO DR SALVAGE ROAD, PROCEED TURN LEFT INTO BLOED STREET, PROCEED TURN RIGHT INTO JERUSALEM STREET, PROCEED AND ENTER JERUSALEM TAXI RANK, OFFLOAD AND LOAD ALL THE WAY.

RETURN ROUTE:

FROM JERUSALEM TAXI RANK, LOAD, PROCEED TO BOOM STREET, PROCEED AND TURN LEFT INTO DR SALVAGE STREET, PROCEED AND TURN LEFT INTO VOORTREKKER ROAD, PROCEED TURN RIGHT INTO FREDERIKA STREET, PROCEED AND STURN RIGHT INTO FRATES STREET, PROCED AND TURN LEFT INTO MICHAEL BRIK, PROCEED TO STORMVOEL ROAD, PROCEED AND TURN RIGHT INTO MASAKHANE ROAD, PROCEED AND TURN RIGHT INTO ZASM STREET, TURN RIGHT INTO MASAKHANE STREET, PROCEED AND ENTER DENNEBOOM TAXI RANK, OFFLOAD AND LOAD ALL THE WAY.

7.1.1.2 DENNEBOOM STATION MAIN TAXI RANK (Origin), BOSMAN STATION TAXI RANK (Destination) -

GPTSHMATA1902(1001MY1001K100052041)FROM DENNEBOOM STATION MAIN TAXI RANK, LOAD, PROCEED STRAIGHT INTO MASAKHANE ROAD, PROCEED STRAIGHT INTO WATLOO ROAD, PROCEED STRAIGHT INTO WATERMEYER ROAD, PROCEED AND TURN RIGHT INTO N4 WEST, PROCEED STRAIGHT INTO PRETORIUS STREET, PROCEED AND TURN LEFT INTO GORDON ROAD, LOAD AND OFFLOAD, PROCEED AND TURN RIGHT INTO DUNCAN STREET, OFFLOAD ONLY, PROCEED AND TURN RIGHT INTO LYNWOOD ROAD, LOAD AND OFFLOAD, PROCEED AND TURN RIGHT INTO PARK STREET, OFFLOAD, PROCEED AND TURN RIGHT INTO STADIUM, PROCEED AND TURN RIGHT INTO ANDRIES STREET OFFLOAD PROCEED AND TURN RIGHT INTO BOSMAN STATION MAIN TAXI RANK, LOAD AND OFFLOAD.

RETURN USING SAME ROUTE:

7.1.1.3 DENNEBOOM\MAMELODI MAIN TAXI RANK (Origin), PRETORIA CBD (Destination) -GPTSHMATA1901A1(1001MY1001OL00052038)ALTERNATIVE 1. FROM DENNEBOOM STATION MAIN TAXI RANK, PROCEED AND JOIN PRETORIUS STREET, COLBAYN, PROCEED AND TURN LEFT INTO HEMILTON ROAD, TURN RIGHT IN EASLYN STREET, PROCEED TO SUNNYSIDE, JOIN SKINNER STREET, TURN RIGHT VAN DER WALT STRET, PROCEED INTO BLOED STREET, PROCEED TO BLOED STREET MAIN TAXI RANK, OFFLOAD ONLY,

RETURN ROUTE:

FROM BLOED STREET MAIN TAXI RANK, TURN RIGHT INTO BOOM STREET, TURN RIGHT INTO PRINSLOO STREET, LOAD, PROCEED AND TURN LEFT INTO SCHOEMAN STREET, PROCEED STRAIGHT INTO N4 EAST, TURN LEFT INTO WATERMEYER STREET, PROCEED STRAIGHT INTO WATLOO ROAD, PROCEED AND TURN LEFT INTO ZASM STREET, PROCEED AND TURN RIGHT INTO MASAKHANE STREET, PROCEED AND ENTER DENNEBOOM STATION MAIN TAXI RANK. OFFLOAD AND LOAD.

7.1.1.3 DENNEBOOM STATION MAIN TAXI RANK (Origin), PRETORIA BLOED STREET MAIN TAXI RANK (Destination) -GPTSHMATA1901(1001MY1001OL00052037)FROM DENNEBOOM/MAMELODI EAST TAXI RANK, LOAD, TURN LEFT INTO TSAMAYA ROAD,PROCEED TO WATLOO ROAD, TURN RIGHT INTO OLD PRETORIA ROAD, PROCEED INTO CHURCH STREET, PROCEED AND TURN LEFT INTO PRINSLOO STREET,TURN RIGHT INTO PRETORIUS STREET, TURN RIGHT INTO VANDER WALT STREET, PROCEED AND TURN RIGHT INTO BLOED STREET TAXI RANK, OFFLOAD AND LOAD. OFFLOAD AND LOAD ALL THE WAY.

RETURN ROUTE:

FROM BLOED STREET MAIN TAXI RANK, LOAD, TURN RIGHT INTO PRINSLOO STREET, PROCEED AND TURN LEFT INTO VERMELEUN STREET, PROCEED INTO CHURCH STREET, PROCEED TO OLD PRETORIA ROAD, PROCEED AND TURN LEFT INTO WATLOO ROAD, TURN INTO ZASM STREET, TURN INTO MASAKHANE ROAD, PROCEED AND ENTER DENNEBOOM/ MAMELODI EAST TAXI RANK, OFFLOAD AND LOAD ALL THE WAY.

7.1.1.3 DENNEBOOM/MAMELODI EAST TAXI RANK (Origin), TEMBISA OAKMOOR TAXI RANK (Destination) -GPTSHMATA1932A1(1001MY1001MK10052127)FROM DENNEBOOM/MAMELODI EAST TAXI RANK LOAD, PROCEED AND JOIN MASAKHANE ROAD, PROCEED AND JOIN WATLOO ROAD, PROCEED AND JOIN WATER MEYER ROAD, TURN RIGHT INTO N4 WEST, PROCEED AND TURN LEFT INTO N1 SOUTH, PROCEED TURN LEFT INTO BOTHA AVENUE, DROP OFF AT IRENE STATION, PROCEED AND JOIN IRENE ROAD, PROCEED STRAIGHT UNTIL AT OLIFANTS FONTEIN ROAD DROP OFF, PROCEED AND PASS TEMBISA HOSPITAL DROP OFF, PROCEED AND JOIN BRIAN MAZIBUKO STREET, PROCEED STRAIGHT INTO TEMBISA OAKMOOR TAXI RANK DROP OFF AND LOAD.

RETURN BACK THE SAME ROUTE.

7.1.1.3 DENNEBOOM/MAMELODI EAST TAXI RANK (Origin), TEMBISA OAKMOOR TAXI RANK (Destination) -GPTSHMATA1932(1001MY1001MK10052126)FROM DENNEBOOM/MAMELODI EAST TAXI RANK LOAD, PROCEED AND JOIN MASAKHANE ROAD, PROCEED AND JOIN WATLOO ROAD, PROCEED AND JOIN WATER MEYER ROAD, TURN RIGHT INTO N4 WEST, PROCEED AND TURN LEFT INTO N1 SOUTH, PROCEED TURN LEFT INTO JAN SMUTS OFF RAMP (R21) PROCEED AND TURN LEFT INTO OLIFANTSFONTEIN OFF RAMP, TURN RIGHT OLD KEMPTON PARK ROAD DROP OFF, PROCEED STRAIGHT AND TURN LEFT INTO OLD KEMPTON PARK DROP OFF ROAD, TURN RIGHT INTO TEMBISA SOUTH ROAD DROP OFF, PROCEED AND TURN LEFT INTO BRIAN MAZIBUKO STREET DROP OFF, PROCEED STRAIGHT INTO TEMBISA OAKMOOR TAXI RANK DROP OFF AND LOAD.

RETURN BACK THE SAME ROUTE.

7.1.1.3 DENNEBOOM/MAMELODI EAST TAXI RANK (Origin), WONDERBOOM STATION/WONDERPARK/ROSSLYN (Destination) - GPTSHMATA1931A1(1001MY1000N900052125)FROM DENNEBOOM/MAMELODI EAST TAXI RANK LOAD, INTO TSAMAYA ROAD PROCEED AND JOIN STORMVOEL PROCEED TURN RIGHT INTO N1 TO PIETERSBURG PROCEED TURN LEFT INTO ZAMBESI DRIVE PROCEED PASS KOLONADE, SINOVILLE PROCEED AND TURN RIGHT INTO LAVENDER ROAD, TURN LEFT INTO ONDERSTEPOORT, PROCEED AND PASS AKASIA, 102 PROCEED AND JOIN BRITS ROAD PROCEED AND JOIN ROSSELYN ROAD, PROCEED STRAIGHT INTO ROSSLYN TAXI RANK DROP OFF AND LOAD.

RETURN BACK THE SAME ROUTE. DROP OFF AND LOAD.

7.1.1.3 DENNEBOOM/MAMELODI EAST TAXI RANK (Origin), WONDERBOOM STATION/WONDERPARK/ROSSLYN (Destination) - GPTSHMATA1931(1001MY1000N800052124)FROM DENNEBOOM/MAMELODI EAST TAXI RANK LOAD, INTO TSAMAYA ROAD PROCEED AND JOIN STORMVOEL PROCEED TURN RIGHT INTO N1 TO PIETERSBURG PROCEED TURN LEFT INTO ZAMBESI DRIVE PROCEED PASS KOLONADE, SINOVILLE PROCEED AND TURN RIGHT INTO LAVENDER ROAD, TURN LEFT INTO ONDERSTEPOORT ROAD TURN LEFT INTO M1 TO PRETORIA PROCEED UPTO WONDERBOOM STATION DROP OFF AND LOAD, TURN RIGHT INTO RACHEL DE BEER STREET PROCEED PASS THERESA PARK DROP OFF, PROCEED ON RACHEL DE BEER, PROCEED AND JOIN BRITS ROAD, CROSS OVER (R80) MABOPANE HIGHWAY TURN RIGHT INTO HEINRICH AVENUE TURN RIGHT INTO WONDERPARK SHOPPING CENTRE DROP OFF AND LOAD, FROM WONDERPARK SHOPPING CENTRE TURN LEFT INTO HEINRICH AVENUE TURN LEFT INTO BRITS ROAD PROCEED AND TURN LEFT INTO R80 MABOPANE HIGHWAY PROCEED UNTIL AT ROSSLYN OFF RAMP TURN LEFT INTO BRITS ROAD PROCEED AND JOIN ROSSLYN ROAD INTO ROSSLYN SHOPPING CENTRE DROP OFF AND LOAD,

RETURN BACK SAME ROUTE TO WONDERBOOM STATION, TURN RIGHT INTO ONDERSTEPOORT ROAD PROCEED AND TURN RIGHT INTO LAVENDER ROAD PROCEED AND TURN LEFT INTO ZAMBESI ROAD PROCEED, PASS SINOVILLE, PASS KOLONADE PROCEED AND TURN RIGHT INTO N1 SOUTH PROCEED AND TURN LEFT INTO STORNVOEL / MAMELODI OFF RAMP PROCEED AND TURN LEFT STORMVOEL ROAD TURN RIGHT INTO MASAKHANE ROAD TURN RIGHT INTO ZASM STREET, TURN RIGHT INTO DENNEBOOM STATION DROP OFF.

7.1.1.3 DENNEBOOM STATION MAIN TAXI RANK (Origin), EKANGALA TEMPORARY ALLOCATED TAXI RANK (Destination) - GPTSHMATA1929(1001MY1201D410052123)FROM DENNEBOOM STATION LOAD, TURN RIGHT INTO TSAMAYA ROAD, PROCEED AND TURN LEFT INTO BAVIAAN ROAD,PROCEED AND RIGHT INTO CULLINAN ROAD, PROCEED AND PASS CULLINAN SHOPPING CENTRE, PROCEED AND TURN LEFT INTO BRONKORSPRUIT ROAD, PROCEED AND TURN RIGHT INTO EKANGALA TAXI RANK, OFFLOAD AND LOAD.

RETURN SAME ROUTE

7.1.1.3 DENNEBOOM/MAMELODI EAST TAXI RANK (Origin), HAMMANSKRAAL/KOPANONG MAIN TAXI RANK (Destination) - GPTSHMATA1928(1001MY1001N100052122)FROM DENNEBOOM STATION MAIN TAXI RANK, LOAD, TURN LEFT INTO TSAMAYA ROAD, PROCEED STRAIGHT INTO STORMVOEL STREET, PROCEED AND TURN RIGHT INTO N1 NORTH, PROCEED TURN LEFT AT WALLMANSTHAL OFF RAMP, TURN RIGHT INTO R101 NORTH, PROCEED AND CROSS DOUGLAS ROAD, PROCEED AND TURN LEFT INTO HAMMANSKRAAL/KOPANONG MAIN TAXI RANK.

FROM HAMMANSKRAAL KOPANONG MAIN TAXI RANK, LOAD, TURN RIGHT INTO HERMAN STREET, TURN RIGHT INTO R101, TURN LEFT TOWARDS WALLMANSTHAL ROAD, PROCEED AND TURN RIGHT INTO N1 SOUTH, PROCEED AND TURN LEFT INTO STORMVOEL/MAMELODI OFF RAMP, PROCEED AND TURN LEFT STORMVOEL ROAD, PROCEED AND TURN RIGHT INTO MASAKHANE ROAD, TURN RIGHT INTO ZASM STREET, PROCEE INTO DENNEBOOM MAIN TAXI RANK. OFFLOAD AND LOAD

7.1.1.3 DENNEBOOM/MAMELODI EAST TAXI RANK (Origin), MIDRAND/ALEXANDRA/SANDTON CITY (Destination) -GPTSHMATA1927(1001MY1001KO10052121)FROM DENNEBOOM/MAMELODI EAST MAIN TAXI RANK, LOAD, PROCEED INTO MASAKHANE ROAD, PROCEED INTO WATLOO ROAD, PROCEED STRAIGHT INTO WATERMEYER ROAD, PROCEED AND TURN RIGHT INTO N4 WEST, PROCEED AND TURN LEFT N1 SOUTH, PROCEED AND PASS CENTURION, PROCEED TURN LEFT INTO OLD JOHANNESBURG ROAD, PROCEED AND TURN RIGHT INTO BRAKFONTEIN ROAD, PROCEED AND TURN LEFT INTO OLD JOHANNESBURG ROAD. PROCEED AND TURN RIGHT INTO R562 WEST, TURN LEFT INTO NOORDWYK LEYER ROAD, PLROCEED AND TURN LEFT INTO VODACOM BOULEVARD, OFFLOAD ONLY, TURN BACK INTO BOULEVARD ROAD, PROCEED AND TURN LEFT INTO NOORDWYK LEYER ROAD, PROCEED AND TURN LEFT INTO NEW ROAD AVENUE. PROCEED AND TURN RIGHT INTO OLD PRETORIA MAIN ROAD, PROCEED AND TURN LEFT INTO SUID STREET, PROCEED INTO MIDRAND TAXI RANK, OFFLOAD ONLY, TURN RIGHT INTO SUID STREET, TURN LEFT INTO OLD PRETORIA MAIN ROAD, PROCEED AND TURN RIGHT INTO ALLENDALE ROAD, TURN LEFT MI SOUTH. PROCEED AND OFFRAMP LEFT INTO WOODMEAD ROAD, PROCEED AND TURN LEFT INTO WOODMEAD DRIVE, PROCEED AND TURN RIGHT INTO PRETORIA MAIN ROAD, PROCEED AND TURN LEFT INTO WATT AVENUE, PROCEED AND TURN LEFT INTO THIRD AVENUE, PROCEED INTO ALEXANDER MAIN TAXI RANK, OFFLOAD ONLY, PROCEED AND TURN RIGHT INTO THIRD AVENUE, PROCEED AND TURN LEFT INTO OLD PRETORIA MAIN ROAD, PROCEED AND TURN RIGHT INTO M85 (ARTRIGHT DRIVE), PROCEED AND TURN LEFT INTO KATHERINE AVENUE, TURN RIGHT SANDTON CITY MAIN TAXI RANK, OFFLOAD AND LOAD.

RETURN BACK USING SAME ROUTE.

7.1.1.3 DENNEBOOM/MAMELODI EAST TAXI RANK (Origin), CENTURION TAXI RANK (Destination) -GPTSHMATA1926(1001MY1001KT00052120)FROM DENNEBOOM/MAMELODI EAST MAIN TAXI RANK, LOAD, PROCEED INTO MASAKHANE ROAD, PROCEED INTO WATLOO ROAD, PROCEED INTO WATERMEYER ROAD, PROCEED AND TURN RIGHT INTO N4 WEST, PROCEED ANDD TURN LEFT INTO N1 SOUTH, PROCEED AND OFFRAMP LEFT INTO JOHN VOSTER DRIVE, PROCEED AND TURN RIGHT INTO LENCHEN AVENUE, TURN LEFT INTO SOUTH STREET, TURN LEFT INTO CENTURION MAIN TAXI RANK, OFFLOAD AND LOAD.

RETURN TRIP.

FROM CENTURION MAIN TAXI RANK, LOAD, TURN RIGHT INTO SOUTH STREET, PROCEED AND TURN RIGHT INTO HEUEEL STREET, PROCEED AND TURN LEFT INTO JOHN VOSTER DRIVE, PROCEED AND TURN LEFT INTO N1 NORTH, PROCEED AND TURN LEFT INTO N4 EAST, PROCEED AND TURN LEFT INTO WATERMEYER ROAD, PROCEED AINTO WATLOO ROAD, TURN LEFT INTO ZASM STREET, PROCEED AND TURN RIGHT INTO MASAKHANE ROAD, PROCEED AND ENTER DENNEBOOM STATION MAIN TAXI RANK, OFFLOAD AND LOAD,

7.1.1.4 DENNEBOOM STATION MAIN TAXI RANK (Origin), SANDS\MASEKO TEMPORARY ALLOCATED TAXI RANK (Destination) - GPTSHMATA1913(1001MY138EEQ00052086)FROM DENNEBOOM STATION MAIN TAXI RANK .TURN RIGHT INTO TSAMAYA ROAD PROCEED AND TURN LEFT INTO DR REBEIRO DRIVE, TURN RIGHT INTO SHABANGU STREET, AND PROCEED PASS MASEKO SHOPPING CENTRE, PROCEED AND JOIN TSOMO STREET, TURN LEFT INTO SIBANDA STREET, DROP OFF AND LOAD PROCEED TO WATERKLOOF STREET.THEN JOIN TSAMAYA ROAD, DROP OFF AND LOAD, THE PROCEED TO DENNEBOOM STATION MAIN TAXI RANK,

RETURN BACK USING THE SAME ROUTES.

- 7.1.1.4 DENNEBOOM STATION MAIN TAXI RANK (Origin), MAHUBE\EXT10\EXT17 TEMPORARY ALLOCATED TAXI RANK (Destination) - GPTSHMATA1912(1001MY1000NP00052081)FROM DENNEBOOM STATION MAIN TAXI RANK .TURN RIGHT INTO TSAMAYA ROAD PROCEED AND TURN RIGHT INTO MALULEKE STREET, JOIN HANS STRYDOM,TURN LEFT IN TSAMAYA ROAD PROCEED AND TURN LEFT INTO DENNEBOOM STATION MAIN TAXI RANK.
- 7.1.1.4 DENNEBOOM STATION MAIN TAXI RANK (Origin), PHASE 5\RDP\LUSAKA\EXT1\EXT 5 TEMPORARY ALLOACTED TAXI RANK (Destination) - GPTSHMATA1911(1001MY1205RN00052079)FROM DENNEBOOM STATION MAIN TAXI RANK .TURN RIGHT INTO TSAMAYA ROAD PROCEED AND TURN RIGHT INTO SHILOBANE STREET DROP OFF AND LOAD,PROCEED TURN LEFT INTO HANS STRYDOM ROAD,PROCEED AND TURN RIGHT INTO HECTOR PIETERSON DRIVE DROP OFF AND LOAD.

RETURN BACK USING THE SAME ROUTES.

- 7.1.1.4 DENNEBOOM STATION MAIN TAXI RANK (Origin), LION BRIDGE\MOTIMALENYORA\EXT 4 TEMPORARY ALLOCATED TAXI RANK (Destination) - GPTSHMATA1910(1001MY1001MY00052076)FROM DENNEBOOM STATION MAIN TAXI RANK .TURN RIGHT INTO TSAMAYA ROAD PROCEED AND TURN RIGHT INTO PHIRI STREET PROCEED TURN LEFT INTO HINTER LAND DRIVE PROCEED AND TURN LEFT INTO BROADWAY DRIVE ,PROCEED AND JOIN PHATUDI STREET,PROCEED TURN LEFT INTO TSAMAYA ROAD ,PROCEED NAD TURN LEFT INTO THE DENNEBOOM MAIN TAXI RANK.DROP OFF AND LOAD.
- 7.1.1.4 DENNEBOOM STATION MAIN TAXI RANK (Origin), SHELL GARAGE\PHOMOLONG\EXT 6 TEMPORARY ALLOCATED TAXI RANK (Destination) - GPTSHMATA1909(1001MY1000GX00052075)FROM DENNEBOOM STATION MAIN TAXI RANK, LOAD, TURN RIGHT INTO TSAMAYA ROAD PROCEED AND TURN RIGHT INTO HINTER LAND DRIVE PROCEED AND PASS HANS STRYDOM ROAD, DROP OFF AND LOAD,PROCEED AND CHANGE INTO MOHWELERENG STREET PROCEED UP TO HANS STRYDOM ROAD DROP OFF AND LOAD.

RETURN1:

FROM MAHWELERENG TURN LEFT INTO HANS STRYDOM ROAD, PROCEED TURN RIGHT INTO HINTER LAND DRIVE, PROCEED TURN LEFT INTO TSAMAYA ROAD PROCEED TURN LEFT INTO DENNEBOOM MAIN TAXI RANK, DROP OFF AND LOAD.

7.1.1.4 DENNEBOOM STATION MAIN TAXI RANK (Origin), BUFFERZONE/IKAGENG/PHOMOLONG/MAMELODI EXTENSION 6 TEMPORARY ALLOCATED TAXI RANK (Destination) -GPTSHMATA1908(1001MY1000GX00052074)FROM DENNEBOOM STATION MAIN TAXI RANK, LOAD, TURN RIGHT INTO TSAMAYA ROAD PROCEED INTO SERAPENG STREET, PASS MAMELODI DAY HOSPITAL PROCEED ,TURN

LEFT INTO MOTIMALENYORA STREET, DROP OFF AND LOAD, PROCEED AND TURN RIGHT INTO POLOMETSI STREET, DROP OFF AND LOAD, TURN RIGHT INTO MOLOKOLOKO STREET DROP OFF AND LOAD, PROCEED TURN RIGHT INTO HINTER LAND DRIVE, PROCEED AND PASS HANS STRYDOM ROAD, DROP OFF AND LOAD, PROCEED AND CHANGE INTO MOHWELERENG STREET PROCEED UP TO HANS STRYDOM ROAD DROP OFF AND LOAD.

RETURN BACK USING THE SAME ROUTES LOAD.

7.1.1.4 NELLMAPIUS MAIN TAXI RANK (Origin), PRETORIA BLOED STREET MAIN TAXI RANK (Destination) -GPTSHMATA1907A1(1000PN10010L00052073)FROM NELLMIPIUS TAXI RANK, LOAD, PROCEED ALWYN STREET, TURN RIGHT INTO OLD PRETORIA ROAD, PROCEED TRURN RIGHT INTO SILVERTON OAKLAND ROAD, PROCEED TO STORMVOEL ROAD, PROCEED TO MICHAEL BRINK ROAD, PROCEED AND TURN LEFT INTO H.F. VERWOED DRIVE, PROCEED AND TURN RIGHT INTO DOCTOR SAVAGE ROAD, PROCEDD TO BLOED STREET RANK OFFLOAD AND LOAD ALL THE WAY.

RETURN ROUTE:

FROM BLOED STREET TAXI RANK, TURN RIGHT INTO BOOM STREET, PROCEED TO DR SALVAGE ROAD, TURN LEFT INOT VOORTREKKER ROAD, PROCEED TURN RIGHT INTO FREDERIKA STREET, PROCEED AND TURN RIGHT INTO FRATES DRIVE, TURN LEFT INTO MICHAEL BRINK STREET, PROCEED TO STORMVOEL ROAD, PROCEED AND TURN RIGHT INTO SILVERTON AUCKLAND ROAD, PROCEED AND TURN RIGHT INTO PRETORIA ROAD, PROCEED AND TURN LEFT INTO ALWYN ROAD, PROCEED AND ENTER NELLMAPIUS TAXI RANK, OFFLOAD AND LOAD ALL THE WAY.

7.1.1.4 NELLMAPIUS MAIN TAXI RANK (Origin), PRETORIA BLOED STREET MAIN TAXI RANK (Destination) -GPTSHMATA1907(1000PN10010L00052072)FROM NELLMIPIUS TAXI RANK, LOAD, PROCEED INTO ALWYN STREET, TURN RIGHT INTO OLD PRETORIA ROAD, PROCEED AND TURN LEFT INTO WATERMEYER ROAD, PROCEED AND TURN RIGHT INTO N4 WEST, PROCEED TO PRETORIA STREET, PROCEED AND TURN RIGHT INTO BEATRICE STREET, PROCEEDAND TURN LEFT INTO DR SALVAGE ROAD, PROCEED TO BLOED STREET, OFFLOAD AND LOAD ALL THE WAY.

RETURN ROUTE:

FROM BLOED STREET, LOAD, TURN RIGHT INTO BOOM STREET, PROCEED AND TURN RIGHT INTO PRINSLOO STREET, PROCEED AND TURN RIGHT INOT PRINSLOO STREET, PROCEED AND TURN LEFT INTO WATERMEYER ROAD, PROCEED AND TURN RIGHT INTO PRETORIA ROAD, PROCEED AND TURN LEFT INTO ALWYN STREET, PROCEED AND ENTER NELLMAPIUS TAXI RANK, OFFLOAD AND LOAD ALL THE WAY.

7.1.1.4 NELLMAPIUS MAIN TAXI RANK (Origin), BOSMAN STATION TAXI RANK (Destination) -GPTSHMATA1906(1000PN10012J00052071)FROM NELLMAPIUS TAXI RANK, LOAD, PROCEED TO ALWYN STREET, TURN LEFT INTO LESEDI STREET, PROCEED TO OLD PRETORIA ROAD, TURN LEFT INTO SIMON VERMOTEN, PROCEED AND TURN RIGHT INTO N4, PROCEED TO PRETORIUS STREET, TURN LEFT INTO PAUL KRUGER STREET,TURN RIGHT INTO SCHIDING STREET,PROCEED TO BOSMAN STATION, OFFLOAD,

RETURN BY TURNING RIGHT INTO JACOB MAREE STREET, TURN RIGHT INTO SCHOEMAN STREET, BACK INTO N4 EAST, PROCEED TURN LEFT INTO SIMON VERMOTEN, PROCEED AND TURN RIGHT INTO OLD PRETORIA ROAD, PROCEED AND ENTER NELLMAPIUS TAXI RANK, OFFLOAD AND LOAD ALL THE WAY.

7.1.1.4 DENNEBOOM/MAMELODI EAST TAXI RANK (Origin), SOSHANGUVE (SOSHANGUVE) (Destination) -GPTSH(MATA)1936A(1001QA1000MW00170899)From Denneboom Taxi Rank in Mamelodi via Stormvoel Road into N1 High way join to Bakwena Platinum Road- join Mabopane High Way (R80) – join Commissioner Street- proceed and turn right into Buitekant Street – proceed and turn left into Rietgat Taxi Rank and back to Mamelodi using the same route off loading only.

From Rietgat Taxi rank in Soshanguve- turn right into Buitekant Street- proceed into Commissioner Street – join Mabopane High Way (R80) join Bakwena Platinum Road join N1 High Way into Stormvoel Road turn right into Denneboom Taxi rank off loading only and return back to Soshanguve using the same route. ALTERNATIVE ROUTE

From Denneboom Taxi Rank in Mamelodi turn left into Stormvoel road, proceed with Stormvoel road, turn right into N1 Pietersburg High Way proceed and turn left into Walmanstal R163 road proceed and turn right into Hammanskraal R101 road, turn right into Rooival R101 road proceed and turn right into Soutpans M35 road, proceed and turn left into Soshanguve road and turn right into Commissioner road proceed and turn right into Buitekant Street proceed and turn left into Rietgat Taxi Rank in Soshanguve and return using the same route(back to denneboom taxi rank) in Mamelodi.

- 1) AOGPGP0127950 2) T MOKGETLE 8409305356086
- 3) 13 ZONE 7, GARANKUWA, PRETORIA, 0208 Ga-Rankuwa United Taxi Association

5) 1 x 21 (Seating)

106

4) not available New OL

Gazette Number: GPGTSHW925 (22 Aug 2019)

7.1.) Proposed List of Routes

7.1.1.) Minibus taxi-type service

- 7.1.1.1. GA-RANKUWA MAIN TAXI RANK (Origin), Bloed Street Taxi Rank(Pretoria) (Destination) -GPTSH(GUTA)4013(10021A10010O00202146)From Ga-rankuwa taxi rank to Pretoria Bloed Street Taxi rank via Rosslyn, Orchards,Chantelle,WonderPark,Tereza Park,PTA North, Wonderboom, Park town, DF Malan,Capital Park, Paul Kruger St, Andries St, Vermeulen St, Du Toit St, Bloed Street Taxi Rank and Back.
- 7.1.1.2. Ga-Rankuwa Taxi Rank(Ga-Rankuwa) (Origin), Van Der Waldt & Bloed (Van Der Waldt & Bloed) (Destination) -GPTSH(GUTA)4014(1000ZJ1000LF00202147)From Ga-Rankuwa taxi Rank to Pretoria Taxi Rank (Van der Walt Street) via Rosslyn, Orchards, WonderPark via R80, VanderHoff St, Marabastad to Pretoria Taxi Rank-Van Der Walt Street and return.ALTERNATIVE 1. From Ga-Rankuwa taxi Rank through Klersroord, Wonderboom, D.F. Malan drive, Boom Street, Schubart street, Paul Kruger, Andries street, into Vermeulen Street, Beatrix Street, Du Toit street into Bloed Street to Bloede Street Taxi Rank and Back.
- 7.1.1.3. Ga-Rankuwa Zone1 (Ga Rankuwa) (Origin), Soshanguve (Northern Pretoria) (Destination) -GPTSH(GUTA)4006(12062012055T00202094)GARANKUWA TAXI RANK TO SOSHANGUVE:FROM GARANKUWA TAXI RANK AND GEORGE MUKHARI HOSPITAL LOAD AND TURN LEFT PASS MEDUNSA AND MEDUNSA STATION.PROCEED AND TURN LEFT INTO (M17) DROP OFF/LOAD.PROCEED INTO EXTENSION 10 AND 11 DROP OFF/LOAD. PROCEED INTO T.T EXTENSION DROP OFF/LOAD. PROCEED INTO SOSHANGUVE EXT UU AND WW DROP OFF/LOAD. PROCEED TURN LEFT INTO BUITEKANT ROAD (LEBALENG) DROP OFF/LOAD PROCEED, TURN LEFT INTO SOSHANGUVE BLUE MAIN TAXI RANK DROP OFF/LOAD TURN BACK SAME ROUTE TO GARANKUWA TAXI RANK AND GEORGE MUKHARI HOSPITAL.
- 7.1.1.4. Ga-Rankuwa NU (Brits Rural) (Origin), Mahikeng Taxi Rank (Destination) -GPTSH(GUTA)4001(1201FP6000YX10152885)FROM GA-RANKUWA TAXI RANK TURN LEFT INTO PILANE STREET. PROCEED STRAIHGT AND TURN LEFT INTO KGWARE ROAD (M21), TURN RIGHT INTO (OLD N4) ROAD, PROCEED TO SPOORWEG R566,TURN RIGHT HERWOED(R511),TURN LEFT PIENAAR STREET,TURN LEFT DEWITS STREET INTO BRITS TAXI RANK OFFLOAD/LOAD BACK INTO RUGTER STREET, TURN RIGHT INTO(N4) PROCEEDTHROUGH SHELL ULTRA CITY MARIKANA TOLL PLAZA OFF RAMP(R30), NELSON MANDELA DRIVE,TURN RIGHT BOSCH STREET,PROCEED TURN LEFT.PRESS MBEKI STREET STRAIGHT INTO RUSTERNBURG TAXI RANK OFFLOAD /LOAD AND BACK INTO WATSONIA STREET, BACK INTO RUSTERNBURG KLOOF(N4), PROCEED STRAIGHT MOGWASE (R566)HIGHWAY LOST CITY (R566) PROCEED STRAIGHT INTO SWARTRUGENS (N4), TURN INTO (R509) PROCEED STRAIGHT TO TAXI RANK OFFLOAD, PROCEED STRAIGHT INTO (N4) HIGHWAY MAIN STREET TO MAFIKENG TURN LEFT GERRIT MARITS , TURN LEFT TO SHIPPART STREET (R49) TURN RIGHT INTO RISSIK STREET INTO MAFIKENG TAXI RANK AND RETURN THE SAME THE SAME ROUTE.
- 7.1.1.5. Ga-Rankuwa NU (Brits Rural) (Origin), Mahikeng Taxi Rank (Destination) -GPTSH(GUTA)4001A1(1201FP6000YX10152886)FROM GARANKUWA TAXI RANK THROUGH PILANE STREET TURN LEFT KGWARE ROAD ,JUMP OLD (N4) HIGHWAY ,DE WILD (R566) ROAD PROCEED STRAIGHT BRITS (R512) ROAD PROCEED STRAIGHT MARIKANA TOLL PLAZA ,PROCEED STRAIGHT RUSTERNBURG (R513) TURN LEFT KOSTER ROAD (R52) PROCEED STRAIGHT LICHTENBURG(R503) TURN RIGHT RISSIK STREET TURN RIGHT GERRIT MARITS(R18) DRIVE PROCEED STRAIGHT TURN LEFT ROOIGROUND (ITSOSENG)DRIVE TURN RIGHT BAKERVILLE (505) ROAD TURN RIGHT INTO SHIPPORT (R49) TURN LEFT INTO SLURRY ROAD INTO MAFIKENG TAXI RANK OFFLOAD/LOAD BACK INTO MOFOLO STREET LEFT INTO VALLEY STRAIGHT PROCEED TO MMABATHO TAXI RANK OFFLOAD/LOAD RETURN THE SAME ROUTE.
- 7.1.1.6. Ga-Rankuwa NU (Brits Rural) (Origin), Rustenburg Taxi Rank(Rustenburg) (Destination) -GPTSH(GUTA)4002(1201FP6000YJ10152887)FROM GARANKUWA TAXI RANK TURN LEFT INTO PILANE STREET TURN LEFT INTO KGWARI ROAD (M21),TURN RIGHT INTO DE WILD (R566) ROAD PROCEED STRAIGHT BOKFONTEIN STREET TURN LEFT(R30) ROAD TURN RIGHT INTO (N4) FREEWAY NEXT TO SHELL GARAGE POROCEED STRAIGHT MOOI NOOI TOLL PLAZA,PROCEED INTO (N4) HIGHWAY INTO (R30) ROAD TURN LEFT ENGINE GARAGE ,LEFT INTO NELSON MANDELA DRIVE, STRAIGHT BETWEEN TWO BP GARAGE TURN LEFT,INTO MALAN STREET LEFT INTO RUSTERNBURG TAXI RANK OFFLOAD/LOAD AND RETURN THE SAME ROUTE.
- 7.1.1.7. Ga-Rankuwa NU (Brits Rural) (Origin), Rustenburg Taxi Rank(Rustenburg) (Destination) -GPTSH(GUTA)4002A1(1201FP6000YJ10152888)FROM GARANKUWA TAXI RANK MOLOTLE STREET TURN LEFT PILANE STREET, TURN LEFT INTO KWARI ROAD(M21) PROCEED UP TO SKIETFONTEIN BUTCHERY TURN RIGHT INTO SILKAATSNEK STREET TURN LEFT XANADU ROAD(R512) PELINDABA TOLL PLAZA BROEDESTROOM ROAD(R512) TURN LEFT INTO (R512) TUNNEL PROCEED STRAIGHT NEXT TO IFAFA MALL TURN LEFT ECO-PARK STREET TURN RIGHT WESTLAKE STREET PROCEED STRAIGHT INTO RIETFONTEIN(CHARLES STREET) TURN RIGHT INTO BYEKOS STREET (R514) BEETHOVEN STREET (R511) TURN LEFT RUSTERNBURG ROAD THEN INTO SCOTT STREET HAKUNA MATATA TUNNEL NEXT TO ENGINE GARAGE PROCEED STRAIGHT(R512) ROAD TYHEN INTO MOOI NOOI ROAD(R104),BUFFELSFONTEIN STREET INTO MAJAKANENI STREET STRAIGHT INTO ELANDSDRIF ROAD (R104) AND PROCEED ALONG (R104) INTO

107

6)

(N4) FREEWAY OFFRAMP.TURN INTO VALENCIA STREET(R24) TURN RIGHT WATERVAL ROAD (R30) TURN LEFT MOLEM STREET INTO NELSON MANDELA DRIVE TURN RIGHT MALAN STREET LEFT INTO RUSTERNBURG TAXI RANK OFFLOAD/LOAD RETURN THE SAME ROUTE.

- 7.1.1.8. Ga-Rankuwa NU (Brits Rural) (Origin), Brits Taxi Rank (Destination) -GPTSH(GUTA)4004(1201FP1000Z800152889)FROM GOERGE MUKHARI HOSPITAL TAXI RANK LOAD TURN RIGHT INTO PILANE STREET AND LEFT PROCEED STRAIGHT AND TURN LEFT INTO KGWARE ROAD PROCEED AND TURN RIGHT INTO (R566) PROCEED STRAIGHT INTO INDUSTRIAL SITE TURN RIGHT INTO KROKODIL DRIFT AVENUE PROCEED AND TURN RIGHT INTO PIET-PRETORIUS STREET PROCEED AND TURN LEFT INTO TARF STREET PROCEED AND TURN LEFT INTO MARTHINUS RUS STREET DROP OFF PROCEED TURN RIGHT INTO BRITS HENDRICK VERWOED AVENUE PROCEED STRAIGHT AND TURN RIGHT INTO BRITS MAIN TAXI RANK DROP OFF GO BACK AND JOIN CROCODILE, TURN RIGHT PROCEED, TURN LEFT INTO PIENAAR STREET BRITS C.B.D DROP OFF PROCEED AND TURN LEFT INTO BEHRENSSTREET PROCEED TURN RRIGHT INTO BEHRENS GARAGE , TAXI RANK DROP OFF/LOAD TURN RIGHT INTO BEHRENS STREET TURN LEFT INTO RAILWAY STREET PROCEED AND TURN RIGHT INTO RAILWAY LINE, TURN LEFT INTO TOM STREET PROCEED, STOP SIGN TURN INTO CAREL STREET PROCEED AND TURN LEFT INTO CROCODILE STREET PROCEED, ROBOT TURN RIGHT INTO HENDRIK VERWOED AVENUE GO BACK TO GARANKUWA USING THE SAME ROUTE.
- 7.1.1.9. Ga-Rankuwa NU (Brits Rural) (Origin), Mabopane railway Station Taxi Rank(Brits) (Destination) -GPTSH(GUTA)4005(1201FP1000ZC00152890)FROM GARANKUWA TAXI RANK, LOAD, TURN LEFT INTO MOLOTLEGI STREET. TURN RIGHT INTO GARANKUWA SHOPPING COMPLEX. DROPOFF/LOAD. TURN INTO Various ZONES (1,2,3,4,5,6,7,8,15RDP,16 & 20) TURN BACK INTO MOLOTLEGI STREET PROCEED AND TURN RIGHT INTO LUCAS MANGOPE DRIVE (M21) DROP OFF/LOAD PROCEED THROUGH TSUNAMI VILLAGE.DROP OFF/LOAD PROCEED INTO UNIT 17 DROP OFF/LOAD PROCEED INTO GARANKUWA INDUSTRIAL SITE DOP OFF/LOAD.PROCEED INTO HEBRON DROP OFF/LOAD PROCEED INTO ODI HOSPITAL DROP OFF/LOAD. PROCEED STRAIGHT WITH ODINBURG ROAD, PROCEED TO KLIPGAT TAXI RAK OFFLOAD, BACK TO ODINBURG ROAD TURN LEFT TO ODI PRESON STREET, TURN BACK INTO LUCAS MANGOPE DRIVE PROCEED INTO MORULA SUN DROP OFF/LOAD PROCEED INTO MABOPANE TOWNSHIP DROP OFF/LOAD PROCEED TURN LEFT INTO LUCAS MANGOPE ROAD DROP OFF/LOAD PROCEED TO LEBANON STREET. TURN RIGHT INTO NGAKA MASEKO HIGH SCHOOL, DROP OFF/LOAD PROCEED TURN RIGHT MATHLENG STREET ,DROP OFF/LOAD PROCEED INTO SIAMISANG PRIMARY SCHOOL DROP OFF/LOAD. PROCEED AND TURN RIGHT AND LEFT DROP OFF/LOAD PROCEED INTO MABOPANE SHOPPING COMPLEX DROP OFF. PROCEED AND TURN RIGHT INTO MABOPANE STATION TAXI RANK.DROP OFF/LOAD TURN BACK THE SAME ROUTE TO GARANKUWA.
- 7.1.1.1 Ga-Rankuwa NU (Brits Rural) (Origin), BLOED STREET TAXI RANK (Destination) -GPTSH(GUTA)4007(1201FP10010510152891)FROM GARANKUWA HOSPITAL TAXI RANK INTO PILANE PILANE STREET, TURN RIGHT INTO MOLOTLEGI, TURN RIGHT INTO (R566) ROSSLYN ROAD PROCEED STRAIGHT, TURN RIGHT INTO DOREEN ROAD(M20) SPAR COMPLEX TURN LEFT TO DAAN DE WET NEL DRIVE INTO FIRST STREET TO PRETORIA NORTH INTO GERRIT MARITZ, TURN RIGHT KOOS DE LANEY DROP OFF/LOAD TURN LEFT PRESIDENT STEYN, TURN RIGHT TO RACHEL DE BEER STREET DROP OFF/LOAD, PAUL KRUGER TO WONDERBOOM DROP OFF/LOAD, DF MALAN(M1) DRIVE TURN LEFT TO LAVENDER DRIVE, MAKRO TO LOUIS TRIECHARTT STREET, TO FRED NICHOLSON STREET, FRANCINAHSTREET, VOORTREKKER STREET, Y-JUNCTION, HF VERWOED STREET TO VOORTREKKER STREET (M5), DR SAVAGE STREET, SOUTPANSBERG STREET, BOOM STREET DROP OFF/LOAD AND TURN RIGHT INTO PRINSLOO STREET, TURN LEFT TO VAN DER WALDT STREET AND TO BLOED STREET TAXI RANK.
- 7.1.1.1 Ga-Rankuwa NU (Brits Rural) (Origin), Mothutlung Taxi Rank(Brits) (Destination) -GPTSH(GUTA)4003(1201FP10010C00152892)FROM GARANKUWA OK TAXI RANK,LOAD,TURN RIGHT AND LEFT INTO KGWARE ROAD PROCEED STRAIGHT INTO ZONE 16, JEALOUS DOWN TURN RIGHT PROCEED-STRAIGHT INTO MMAKAU DROP OFF AND LOAD, PROCEED STRAIGHT TO MOUMONG DROP OFF/LOAD TURN RIGHT INTO MOTHUTLUNG DROPOFF/LOAD PROCEED TO ENGEN GARAGE TURN LEFT DROP OFF/LOAD. PROCEED STRAIGHT AND TURN RIGHT DROP OFF/ LOAD, PROCEED STRAIGHT TO STOP SIGN, TURN RIGHT DROP OFF/LOAD.PROCEED STRAIGHT BACK TO GARANKUWA SAME ROUTE.

1) AOGPGP01279	950 2) AARON CLIFF ITUME	LENG MONAGEN STAND 372, MABOPANE-D, TSHWANE, 0190
9	8606245608084	Soshanguve Taxi Owners Association
not available	New OL	5) 1 x 15 (Seating)

4) not available 6)

5) 1 x 15 (Seating) Gazette Number: GPGTSHW925 (22 Aug 2019)

7.1.) Proposed List of Routes

7.1.1.) Minibus taxi-type service

7.1.1.1. SOSHANGUVE RIETGAT MAIN TAXI RANK (Origin), PRETORIA BLOED STREET MAIN TAXI RANK (Destination) -GPTSHSOTOA3601A2(1000MW1001MX00051948)ALTERNATIVE ROUTE A2: FROM SOSHANGUVE RIETGAT MAIN TAXI RANK, LOAD, TURN RIGHT INTO BUITEKANT STREET, PROCEED

AND PASS COMMISSIONER STREET, PROCEED ALONG SIDE BLOCK M, OFFLOAD AND LOAD, TURN RIGHT INTO RUTH FIRST, OFFLOAD AND LOAD, TURN LEFT INTO M17 CENTRAL HOUSE ROAD, OFF LOAD AND LOAD, PROCEEDAND TURN LEFT INTO M20 BETWEEN EXT.8 AND 3, PROCEED AND TURN RIGHT INTO M20, BETWEEN EXT.4,5, AND 9, PROCEED STRAIGHT INTO ROSSLYN, PASS R566 INTO DOREEN STREET, OFFLOAD AND LOAD, TURN LEFT INTO FIRST ROAD, TURN RIGHT INTO HENDRICH STREET, PROCEED AND ENTER WONERPARK SHOPPING COMPLEX , OFFLOAD AND LOAD, TURN LEFT INTO HENDRICH STREET, PROCEED AND TURN LEFT INTO R513, PROCEED STRAIGHT INTO PRETORIA NORTH, OFFLOAD AND LOAD, TURN LEFT DAN DE WIT NEL, OFFLOAD AND LOAD, TURN RIGHT INTO PRETORIA NORTH, OFFLOAD AND LOAD, TURN LEFT DAN DE WIT NEL, OFFLOAD AND LOAD, TURN RIGHT PRETORIA NORTH SHOPPITE CHECKERS TEMPORARY ALLOCATED TAXI RANK, OFFLOAD AND LOAD, TURN LEFT INTO FERT MARITZ STREET, TURN RIGHT INTO KOOS DE LA REY STREET, OFFLOAD AND LOAD, TURN LEFT INTO FRAT MARITZ STREET, TURN RIGHT INTO KOOS DE LA REY STREET, OFFLOAD AND LOAD, TURN LEFT INTO FRAT MARITZ STREET, TURN RIGHT INTO KOOS DE LA REY STREET, OFFLOAD AND LOAD, TURN LEFT INTO FRAT MARITZ STREET, TURN RIGHT INTO KOOS DE LA REY STREET, OFFLOAD AND LOAD, TURN LEFT INTO FRAT MARITZ STREET, TURN RIGHT INTO KOOS DE LA REY STREET, OFFLOAD AND LOAD, TURN LEFT INTO FRAT MARITZ STREET, TURN RIGHT INTO KOOS DE LA REY STREET, OFFLOAD ONLY, TURN LEFT INTO ADAL KRUGER STREET, TURN LEFT INTO BOOM INFORMAL TAXI RANK, DROP OFF AND LOAD, PROCEED INTO PAUL KRUGER STREET, TURN LEFT INTO BOOM STREET, OFFLOAD ONLY, TURN RIGHT INTO ADRIES STREET, OFFLOAD ONLY, LEFT INTO VERMUELEN, OFFLOAD ONLY, TURN LEFT INTO VAN DER WALT STREET, OFFLOAD ONLY, TURN RIGHT INTO BOOM STREET, OFFLOAD ONLY, TURN RIGHT INTO BLOED STREET, PROCEED AND TURN RIGHT INTO BLOED STREET TAXI RANK, OFFLOAD AND LOAD,

RETURN ROUTE:

FROM BLOED STREET MAIN TAXI RANK, LOAD, TURN RIGHT INTO BLOED STREET, TURN RIGHT INTO PAUL KRUGER STREET, PROCEED ON SAME ROUTE AS TAKEN WHEN COMING, UP UNTIL SOSHANGUVE REITGAT MAIN TAXI RANK.

7.1.1.2. SOSHANGUVE RIETGAT MAIN TAXI RANK (Origin), PRETORIA BLOED STREET MAIN TAXI RANK (Destination) -GPTSHSOTOA3601A3(1000MW1001MX00051947)ALTERNATIVE ROUTE: A3 FROM SOSHANGUVE RIETGAT MAIN TAXI RANK, LOAD, TURN RIGHT INTO BUITEKANT STREET, PROCEED AND PASS COMMISSIONER STREET, TURN RIGHT INTO RUTH FIRST STREET, OFFLOAD AND LOAD, TURN LEFT INTO M17, OFFLOAD AND LOAD, PROCEED AND TURN LEFT INTO M20, PROCEED TO BLOCK XX, LOAD AND OFFLOAD, AND TURN LEFT INTO R80, PROCEED AND TURN LEFT INTO BREMMER STREET, OFFLOAD ONLY, TURN LEFT INTO WILHELEM STREET, OFFLOAD ONLY, TURN LEFT INTO CLEREMONT STREET, OFFLOAD ONLY, TURN RIGHT INTO MOET STREET, OFFLOAD, TURN RIGHT INTO D.F MALAN STREET, OFFLOAD, TURN LEFT INTO BOOM STREET, OFFLOAD AND LOAD, PROCEED AND TURN RIGHT INTO BLOE STREET, PROCEED AND TURN RIGHT INTO BLOED STREET MAIN TAXI RANK, OFFLOAD AND LOAD.

RETURN ROUTE:

FORM PRETORIA BLOED STREET MAIN TAXI RANK, LOAD, TURN RIGHT INTO BLOED STREET, TURN RIGHT INTO D.F MALAN STREET,.....PROCEED ON THE SOME ROUTE AS TAKEN WHEN COMING, UP UNTIL SOSHANGUVE REITGAT MAIN TAXI RANK,

7.1.1.3. SOSHANGUVE RIETGAT MAIN TAXI RANK (Origin), PRETORIA BLOED STREET MAIN TAXI RANK (Destination) -GPTSHSOTOA3601A1(1000MW1001MX00051946)ALTERNATIVE ROUTE:A1 FROM MABOPANE STATION REITGART TAXI RANK, LOAD, TURN LEFT INTO BUITEKANT STREET, TURN RIGHT INTO MASHAMAITE FOURWAY STOP, PROCEED TO BLOCK BB AND FF, LOAD AND OFFLOAD, PROCEED TO BLOCK KK, LOAD AND OFFLOAD, TURN LEFT INTO SOUTPAN ROAD,LOAD AND OFFLOAD, PROCEED AND TURN RIGHT INTO SOSHANGUVE BLOCK T, LOAD AND OFFLOAD, PROCEED TO BLOCK V, LOAD AND OFFLOAD, TURN RIGHT INTO LUCAS MANGOPE HIGHWAY, TURN LEFT INTO BLOCK V, LOAD AND OFFLOAD, TURN RIGHT INTO LUCAS MANGOPE HIGHWAY, TURN LEFT INTO BLOCK V, LOAD AND BLOCK P, LOAD AND OFFLOAD, TURN RIGHT BETWEEN BLOCK R, LOAD AND OFFLOAD, PROCEED TO BLOCK Y AND BLOCK P, LOAD AND OFFLOAD, TURN RIGHT BETWEEN BLOCK MM AND BLOCK P, LOAD AND OFFLOAD, TURN LEFT INTO M35 (SOUTPAN ROAD), LOAD AND OFFLOAD, PROCEED AND TURN LEFT INTO ROET, LOAD AND OFFLOAD, TURN RIGHT INTO LAVENDER STREET, LOAD AND OFFLOAD, TURN LEFT INTO VOORTREKKER STREET, LOAD AND OFFLOAD, TURN RIGHT INTO DOCTOR SAVAGE ROAD, OFFLOAD AND LOAD, TURN RIGHT INTO PRETORIA BLOED STREET MAIN TAXI RANK. LOAD AND OFFLOAD.

RETURN ROUTE

FROM BLOED STREET MAIN TAXI RANK. LOAD, TURN RIGHT INTO BLOED STREET, TURN RIGHT INTO VAN DER WALT STREET, TURN RIGHT INTO BOOM STREET, TURN LEFT INTO DOCTOR SAVAGE STREET, CONTINUE ON SAME ROUTE AS TAKEN WHEN COMING LOADING AND OFFLOADING FROM THIS POINT.

7.1.1.4. SOSHANGUVE RIETGAT MAIN TAXI RANK (Origin), PRETORIA BLOED STREET MAIN TAXI RANK (Destination) -GPTSHSOTOA3601A4(1000MW1001MX00051945)FROM SOSHANGUVE REIGART MAIN TAXI RANK, LOAD, TURN LEFT INTO BUITEKANT STREET,PROCEED TO BLOCK BB, OFF LOAD AND LOAD, PROCEED TO BLOCK FF,LOAD AND OFF LOAD, PROCEED TO BLOCK NN, OFFLOAD AND LOAD, PROCEED TO BLOCK GG AND LL, OFFLOAD AND LOAD, PROCEED AND PASS MANGOPE HIGHWAY, PROCEED TO BLOCK JJ AND HH, LOAD AND OFFLOAD, PROCEED STRAIGHT BETWEEN APLA AND BLOCK HH,OFFLOAD AND LOAD, PROCEED STRAIGHT ALONGSIDE BLOCK HH AND ACA JOE, OFFLOAD AND LOAD, PROCEED TO KOPANONG POLICE STATION, OFFLOAD AND LOAD, PROCEED STRAIGHT ALONG BLOCK GG, OFFLOAD AND LOAD, PROCEED ALONG BLOCK FF, OFFLOAD AND LOAD, PROCEED ALONG BLOCK BB AND BLOCK DD, OFFLOAD AND LOAD, PROCEED STRAIGHT BETWEEN BLOCK AA AND CC, OFFLOAD AND LOAD, PROCEED TO BLOCK G AND F, OFFLOAD AND LOAD, PROCEED STRAIGHT

PROCEED BETWEEN BLOCK F ND H, OFFLOAD AND LOAD, TURN LEFT INTO TOTAL GARAGE, OFF LOAD AND LOAD, TURN LEFT INTO COMMISSIONER STREET, OFFLOAD AND LOAD, PROCEED TO TRANSFER TAXI RANK, OFFLOAD AND LOAD, TURN RIGHT INTO R80, PROCEED AND PASS WONDERPARK SHOPPING COMPLEX, PROCEED AND TURN RIGHT INTO D.F MALAN ROAD, LOAD AND OFFLOD, TURN LEFT INTO BOOM STREET, LOAD AND OFFLOAD, PROCEED AND TURN RIGHT INTO D.F MALAN ROAD, LOAD AND OFFLOD, TURN LEFT INTO BOOM STREET, LOAD AND OFFLOAD, PROCEED AND TURN RIGHT INTO SCHUBBART STREET, LOAD AND OFFLOAD, TURN LEFT INTO VERMUELEN STREET, OFFLOAD AND LOAD, PROCEED STRAIGHT AND TURN LEFT INTO BEATRICE STREET, OFFLOAD AND LOAD, TURN LEFT INTO SOUTSPANBERG ROAD, OFFLOAD AND LOAD, PROCEED INTO DR SALVAGE ROAD,TURN RIGHT INTO BLOED STREET, PROCEED AND TURN RIGHT INTO PRETORIA BLOED STREET MAIN TAXI RANK OFF LOAD AND LOAD.

RETURN ROUTE:

FROM PRETORIA BLOED STREETMAIN TAXI RANK, LOAD, TURN RIGHT INTO BLOED STREET, PROCEED AND TURN RIGHT INTO DF MALAN DRIVE, PROCEED ON SAME ROUTE AS TAKEN WHEN COMING, UP TO RIETGAT TAXI RANK.

7.1.1.5. SOSHANGUVE RIETGAT MAIN TAXI RANK (Origin), GA-RANKUWA GEORGE MUKHARI HOSPITAL TAXI RANK (Destination) - GPTSHSOTOA3603(1000MW1000MP00051941)FROM SOSHANGUVE TRANSFER TAXI RANK, LOAD, PROCEED INTO COMMISSIONER STREET, PASS BUITEKANT STREET, PROCEED AND TURN LEFT AT WALTER'S GARAGE, LOAD AND OFFLOAD ALL THE WAY, TURN LEFT INTO LOVEDAY STREET, TURN RIGHT IN BETWEEN BLOCK C AND UX, PROCEED AND TURN LEFT INTO LUCAS MANGOPE HIGHWAY, PROCEED STRAIGHT INTO ZONE 16, PROCEED AND TURN LEFT INTO ZONE 1, TURN LEFT INTO GA-RANKUWA GEORGE MUKHARI HOSPITAL TAXI RANK, OFFLOAD AND LOAD.

RETURN BACK USING THE SAME ROUTE......UP UNTIL SOSHANGUVE TRANSFER TEMPORARY TAXI RANK.

7.1.1.6. SOSHANGUVE RIETGAT MAIN TAXI RANK (Origin), GA-RANKUWA GEORGE MUKHARI HOSPITAL TAXI RANK (Destination) - GPTSHSOTOA3604(1000MW1000MP00051942)FROM SOSHANGUVE TRANSFER TAXI RANK, LOAD, TURN RIGHT INTO BUITEKANT STREET,TURN RIGHT INTO RUTH FIRST STREET, LEFT INTO M17, PROCEED STRAIGHT BETWEEN BLOCK TT AND EXT 1, PASS M20, PROCEED STRAIGHT BETWEEN EXT 8 AND 11, AND FUTURE EXT 15, OFFLOAD AND LOAD ALL THE WAY, TURN RIGHT INTO GA-RANKUWA/ GEORGE MUKHARI HOSPITAL TAXI RANK, OFFLOAD AND LOAD.

RETURN BACK THE SAME ROUTE ... UP UNTIL SOSHANGUVE RIETGAT MAIN TAXI RANK.

7.1.1.7. SOSHANGUVE RIETGAT MAIN TAXI RANK (Origin), PRETORIA BLOED STREET MAIN TAXI RANK (Destination) -GPTSHSOTOA3601(1000MW1001FJ00051943)FROM SOSHANGUVE RIETGART MAIN TAXI RANK, LOAD, TURN RIGHT INTO BUITEKANT STREET, PROCEED AND TURN LEFT INTO COMMISSIONER STREET, LOAD, PROCEED INTO R80, PROCEED AND WONDERPARK SHOPPING COMPLEX, PROCEED AND TURN RIGHT INTO D.F MALAN ROAD, LOAD AND OFFLOD, TURN LEFT INTO BOOM STREET, LOAD AND OFFLOAD, PROCEED AND TURN RIGHT INTO SCHUBBART STREET, LOAD AND OFFLOAD, TURN LEFT INTO VERMUELEN STREET, OFFLOAD AND LOAD, TURN LEFT INTO DU TOIT STREET, OFFLOAD AND LOAD, TURN RIGHT INTO BLOED STREET MAIN TAXI RANK. DROP OFF AND LOAD.

RETURN ROUTE

FROM PRETORIA BLOED STREET MAIN TAXI RANK, LOAD, TURN RIGHT INTO BLOED STREET, RIGHT INTO D.F. MALAN, PROCEED ON THE SAME ROUTE AS TAKEN ON FORWARD JOURNEY.

7.1.1.8. SOSHANGUVE TRANSFER TEMPORARY TAXI RANK (Origin), WINTERVELD CHECKERS SHOPPING CENTRE (Destination) - GPTSHSOTOA3602(10010M12056F00052053)FROM SOSHANGUVE TRANSFER TEMPORARY TAXI RANK, LOAD, PROCEED STRAIGHT INTO COMMISSIONER STREET, OFFLOAD AND LOAD, PROCEED TO WALTER, OFFLOAD AND LOAD, PROCEED ALONG BLOCK E AND LEWATE POLICE STATION, OFFLOAD AND LOAD, PROCEED TO MAGATOE, OFFLOAD AND LOAD, PROCEED INTO CHECKERS SHOPPING CENTRE, OFFLOAD AND LOAD.

RETURN BACK USING THE SAME ROUTE.

7.1.1.9. SOSHANGUVE RIETGAT MAIN TAXI RANK (Origin), WONDERPARK SHOPPING COMPLEX TAXI RANK (Destination) - GPTSH(SOTOA)3607.A1(1001OK1001UM00055570)FROM SOSHANGUVE RIETGAT MAIN TAXI RANK, LOAD, TURN RIGHT INTO BUITEKANT STREET, PROCEED AND PASS COMMISSIONER STREET, PROCEED ALONG SIDE BLOCK M, OFFLOAD AND LOAD, PROCEED STAIGHT BETWENN BLOCK UU AND WW, OFFLOAD AND LOAD. TURN LEFT INTO M20, TURN RIGHT INTO BLOCK XX, PROCEED INTO BLOCK XX INFORMAL TAXI RANK, LOAD AND OFFLOAD, PROCEED AND TURN LEFT INTO M20, TURN LEFT INTO M20 BETWEEN EXT.4,5, AND 9, PROCEED STRAIGHT INTO TURN RIGHT INTO PIET PRETORIUS STREET, TURN RIGHT INTO ROSSLYN TAXI RANK, LOAD AND OFFLOAD, PROCEED AND TURN RIGHT INTO PIET PRETORIUS STREET, TURN RIGHT INTO ROSSLYN TAXI RANK, LOAD AND OFFLOAD, PROCEED AND TURN RIGHT INTO PIET PRETORIUS STREET, TURN LEFT INTO R566, TURN RIGHT INTO DOREEN STREET, OFFLOAD AND LOAD, TURN LEFT INTO FIRST ROAD, TURN RIGHT INTO HENDRICH STREET, PROCEED AND ENTER WONERPARK SHOPPING COMPLEX INFORMAL TAXI RANK. OFFLOAD AND LOAD.

RETURN USING SAME ROUTE

7.1.1.1 SOSHANGUVE RIETGAT MAIN TAXI RANK (Origin), ALL LOCAL OPERATIONS (Destination) -GPTSH(SOTOA)3608(1001OK1001UN00055571)FROM ALL SECTIONS OF SOSHNGUVE i.e. BLOCKS AA, BB, CC, DD, FF, GG, HH, JJ, KK, MM, NN, SS, TT, XX, UU, YY, WW, F, G, L, M, N, P, R, S, T, U, V, W, X, Y AND EXTENSIONS 1 – 13 AND ALL FUTURE EXTENSIONS AND RETURN.

1) AOGPGP0127956 2) DAVID MBONGISENI BUTHELEZI	3) P.O BOX 16296, PRETORIA NORTH, PRETORIA,
1 7406085967083	0116 SIMUNYE TAXI ASSOCIATION
4) not available New OL	5) 1 x 21 (Seating)
6)	Gazette Number: GPGTSHW925 (22 Aug 2019)

7.1.) Proposed List of Routes

7.1.1.) Minibus taxi-type service

7.1.1.1. BELLE OMBRE MAIN TAXI RANK (Origin), Burgersfort Taxi Rank (Destination) -GPTSH(SITA)3401(1001R95000ZA10120851)FROM BELLE OMBRE RANK LOAD, TURN RIGHT INTO SHUBART STREET, TURN LEFT INTO SCHOEMAN STREET AND JOIN N4, PROCEED STRAIGHTAND OFF RAMP IN MIDDLEBURG R35, TURN RIGHT INTO ROSENEKAL OFF LOAD, PROCEED STRAIGHT ON R555, TO STEEL POORT OFF LOAD, TURN RIGHT INTO R37, PROCEED STRAIGHT AND TURN LEFT INTO BURGERSFORT TAXI RANK DROP OFF AND LOAD AND RETURN BACK SAME ROUTE STRAIGHT INTO PRETORUIS STREET TURN LEFT INTO MANDELA STREET AND TURN RIGHT INTO SKINNER STREET, AND TURN RIGHT INTO ANDRIES STREET, TURN RIGHT INTO SCHEIDING STREET,AND TURN RIGHT INTO BOSMAN STREET, OFF LOAD AND TURN LEFT INTO PRETORIUS STREET, TURN RIGHT INTO POTGIETER STREET AND PROCEED STRAIGHT INTO POTGIETER STREET AND PROCEED STRAIGHT INTO BELLE OMBRE TAXI RANK

- 7.1.1.2. BELLE OMBRE MAIN TAXI RANK (Origin), Giyani Taxi Rank (Destination) -GPTSH(SITA)3402(1001R95001EP10120852)FROM GIYANE TAXI RANK LOAD, TURN RIGHT INTO SHIRBART STREET, TURN LEFT INTO SCHOEMAN STREET, JOIN N1 NORTH, PROCEED STRAIGHT INTO BAKWENA PLAZA TOLL GATE, PROCEED STRAIGHT INTO CAROUSEL PLAZA, TURN LEFT INTO R101 IN VAN RENSBURG, PROCEED STRAIGHT INTO PHIPHIRUST, PROCEED ON N1 THROUGH PIETERSBURG, OFF RAMP INTO GROBLERS STREET TURN LEFT INTO MARKET STEET, JOIN N1 STREET TO MATOKS, OFF LOAD AT MASUBELELE TAXI RANK PROCEED STRAIGHT INTO RAMOKGOPA ROAD, OFF RAMP INTO MOEKETSI ROAD, JOIN R81, PROCEED STRAIGHT INTO GIYANE SHELL GARAGE AND PROCEED STRAIGHT INTO GIYANE TAXI RANK OFF LOAD AND LOAD AND RETURN BACK SAME ROUTE UNTIL N1, JOIN N2 NORTH PRETORIA STREET AND TURN LEFT INTO NELSON MANDELA DRIVE, TURN RIGHT INTO SKINNER STREET, TURN LEFT INTO ANDRIES STREET, TURN RIGHT INTO SCHEIDING STREET, TURN RIGH INTO BOSMAN STREET OFF LOAD, TURN LEFT INTO PRETIORIUS STREET, TURN RIGHT INTO POTGIETER STREET, OFF LOAD AT BELLE OMBRE TAXI RANK.
- 7.1.1.3. PRETORIA BLOED STREET MAIN TAXI RANK (Origin), Marapyane (Dr J S Moroka Rural) (Destination) -GPTSH(SITA)3403(10010L8201M610120853)FROM PRETORIA BLOED WEST TAXI RANK LOAD, TURN LEFT INTO VAN DER WALT AND TURN RIGHT INTO BOOM STREET, TURN LEFT INTO DR SALVAGE, PROCEED STRAIGHT INTO SOUTPAN ROAD, TURN LEFT INTO C.R. SWART AVENUE, TURN RIGHT INTO STORMVOEL, TURN LEFT INTO N1 NORTH, OFF RAMP INTO PIENAARS RIVER TURN RIGHT INTO RUST DER VENTER, TURN LEFT INTO PANKOP VILLAGE, OFF LOAD, PROCEED STRAIGHT UNTIL PHAKE VILLAGE, OFF LOAD PROCEED STRAIGHT UNTIL MAMEHLAKE VILLAGE, OFF LOAD PROCEED STRAIGHT UNTIL NOKANENG VILLAGE OFF LOAD, PROCEED UNTIL SIABE VILLAGE OFF LOAD PROCEED STRAIGHT AND TURN RIGHT INTO MARAPIYANE TAXI RANK, OFF LOAD AND LAOD AND RETURN BACK THE SAME ROUT UNTIL PRINSLOO STREET. TURN RIGHT INTO BLOED STREET TURN RIGHT INTO RIET STREET, TURN RIGHTI INTO WALKER STREET TURN INTO SCHEIDING STREET AND PROCEED STRAIGHT INTO BOSMAN STREET OFF LOAD AND TURN LEFT INTO BLOED STREET PROCEED STRAIGHT AND TURN RIGHT INTO BLOED AND TURN LEFT INTO BLOED STREET TURN LEFT INTO POTGIETER STREET, PROCEED INTO BELL OMBRE STREET OFF LOAD AND RETURN LEFT INTO POTGIETER STREET, PROCEED INTO BELL OMBRE STREET OFF LOAD AND RETURN TO BOOM STREET TURN RIGHT INTO BLOED MARK.
- 7.1.1.4. HAMMANSKRAAL/KOPANONG MAIN TAXI RANK (Origin), Marapyane (Dr J S Moroka Rural) (Destination) -GPTSH(SITA)3304(1001Q08201M610195969)FROM HAMMANSKRAAL TAXI RANK TURN LEFT INTO MAMAKARA ROAD. TURN LEFT INTO RUSTE IWTER ROAD, TURN RIGHT INTO PANKOP ROAD, OFFLOAD AND PROCEED AND OFFLOAD IN PHAKE, PROCEED TO MAMETHLAKE AND OFFLOAD, PROCEED TO NOKENG AND OFFLOAD, TURN LEFT TOWARDS GA-SEABE AND OFFLOAD, TURN RIGHT TOWARDS GREENSIDE OFFLOAD AND PROCEED TO MARAPYANE, TURN RIGHT INTO MARAPYANE TAXI RANK OOFLOAD AND LOAD. RETURN THE SAME WAY BACK TO HAMMANSKRAAL TAXI RANK.

- 7.1.1.5. BELLE OMBRE MAIN TAXI RANK (Origin), Giyani Taxi Rank (Destination) -
 - GPTSH(SITA)3305(1001R95001EP10195971)FROM BELLE OMBRE TAXI RANK LOAD, TURN RIGHT INTO SCHUBART STREET, TURN LEFT INTO SCHOEMAN STREET, PROCEED STRAIGHT AND JOIN N1 NORTH, PROCEED STRAIGHT INTO BAKWENA PLAZA TOLL GATE, PROCEED STAIGHT INTO CAROUSEL PLAZA, TURNLEFT INMTO R101, IN VAN RENSBURG, PROCEED STRAIGHT INTO PHIPHIRUST, PROCEED STRAIGHT ON N1 THROUGH PIETERSBURG, OFF RAMP INTO GROBLERS STREET, TURTNNLEFT INTO MARKET STREET, PROCEED STAIGHT AND JOIN N1, TO MATOKS DROP OFF, AT MASUBELELE TAXI RANK, PROCEED STRAIGHT WITH RAMPOKGOPA ROAD. OFF RAMP INTO MOEKETSI ROAD PROCEED STRAIGHT AND JOIN R81, PROCEED STRAIGHT INTO GIYANE SHELL GARAGE DROP OFF, PROCEED STRAIGHT INTO GIYANE TAXI RANK DROP OFF AND LOAD. RETURN ROUTE: RETURN BACK SAME ROUTE UNTIL N1, PROCEED STRAIGHT AND JOIN N1, PROCEED STRAIGHT AND JOIN TO BELLE NM2 NORTH, NORTH PRETORIA STREET, TURN LEFT INTYO NELSON MANDELA DRIVE, TURN RIGHT INTO SKINNERT STREET, TURN LEFT INTO ANDRIES STREET, TURN RIGHT INTO SCHEIDING STREET, TURN RIGHT INTO BOSMAN STREET, DROP OFF, TURN LEFT INTO PRETOIUS
- 7.1.1.6. BELLE OMBRE MAIN TAXI RANK (Origin), Hoedspruit (Drakensberg Rural) (Destination) -GPTSH(SITA)3302(1001R95209C510195973)FROM BELLE OMBRE TAXI RANK LOAD,TURN LEFT INTO BOOM STREET, PROCEED AND JOIN EDMOND STREET, TURN RIGHT INTO MANDELA DRIVE, TURN LEFT INTO SCHOEMAN STREET AD JOIN N14 HIGH WAY TOWARDS WITBANK AND TURN LEFT INTO BELLFAST AND RIHGT INTO DULLSTROOM ROAD AND PROCEED LYDENBURG, PROCEED TO OHRIGSTAD, PROCEED AND PASS THROUGH JG STRYDOM TUNNEL AND LEFT INTO TZANEEN ROAD, TURN LEFT INTO THE OAKS TAXI RANK FOOLOAD AND LOAD, RETURN THE SAME ROUTE UNTIL N4 AND JOIN PRETORIA STREET, TURN LEFT INTO PRISLOO STREET, TURN RIHGT NITO READ STREET, TURN RIGHT INTO WALKER STREET STREET THEN PROCEED INTO AND RIGHT INTO SCHEDING STREET, PROCEED INTO BOSMAN STREET, OFFLOAD AND TURN LEFT INTOBLOED STREET AND RIGHT INTO JERUSALEM STREET, OFFLOAD AND TURN RIGHT INTO BOOM STREET, TURN LEFT INTO POTGIETER STREET AND STRAIGHT INTO BELLE OMBRE TAXI RANK OFFLOAD AND LOAD.

STREET, TURN RIGHT INTO POT GIETER STREET, DROP OFF AT BELLE OMBRE TAXI RANK.

- 7.1.1.7. HAMMANSKRAAL/KOPANONG MAIN TAXI RANK (Origin), Marapyane (Dr J S Moroka Rural) (Destination) -GPTSH(SITA)3304A(1001Q08201M610196053)FROM HAMMANSKRAAL TAXI RANK TURN LEFT INTO MAMAKARA ROAD. TURN RIGHT INTO R101, PROCEED STRAIGHT AND JOIN PIENAARS, TURN RIGHT INTO RUST DE WINTER ROAD, TURN LEFT INTO PANKOP ROAD, PROCEED STRAIGHT OFF LOADING AND LOAD ALL THE WAY UNTIL MARAPYANE TAXI RANK OFF-LOAD AND LOAD AND BACK THE SAME ROUTE.
- 7.1.1.8. BLOED STREET TAXI RANK (Origin), NATALSPRUIT HOSPITAL TAXI RANK (Destination) -GTSH(SITA)3306(10010510024510197754)FROM BLOED MALL TAXI RANK TURN RIGHT INTO BLOED STR, AND TURN LEFT INTO THABO SEHUME (ANDRIES) STR. PROCEED INTO NELSON MANDELA DRIVE, JOIN M3, JOIN N14 AT THE TRAFFIC LIGHTS TURN RIGHT, IMMEDIATELY TURN LEFT INTO N14. PROCEED INTO N1(JHB) PROCEED ALONG N1 (JHB) INTO N3, TURN LEFT INTO OLD HEIDELBURG RD, AND TURN RIGHT INTO BLACK REEF RD. TURN RIGHT, PROCEED WITH BLACK REEF RD. JOIN KGOTSO STR, PROCEED INTO NATALSPRUIT TAXI RANK DROP –OFF AND LOAD. RETURN THE SAME ROUTE.

ALTERNATIVE ROUTE: FROM BLOED MALL TAXI RANK TURN RIGHT INTO BLOED STR, AND LEFT INTO THABO SEHUME (ANDRIES) STR. PROCEED INTO NELSON MANDELA DRIVE, JOIN R21. PROCEED AND JOIN R24 (JHB) JOIN N3. TURN LEFT INTO OLD HEIDELBURG RD, AND TURN RIGHT INTO BLACK REEF RD, TURN RIGHT . PROCEED WITH BLACK REEF RD. JOIN KGOTSO STR, PROCEED INTO NATALSPRUIT TAXI RANK DROP-OFF AND LOAD.

7.1.1.9. BLOED STREET TAXI RANK (Origin), Esangweni (Esangweni) (Destination) -GTSH(SITA)3307(1001051000JB10197755)FROM BLOED MALL TAXI RANK TURN RIGHT INTO BLOED STR, AND TURN LEFT INTO SCHUBART STR. PROCEED TO CORRECTIONAL SERVICES. PROCEED WITH BEN SCHOEMAN HIGHWAY. JOIN N14, PROCEED INTO N1(JHB) OFF –RAMP INTO ALLAN ROAD. PROCEED INTO MODDERFONTEIN RD. PROCEED AND TURN LEFT INTO E.T MDAKA AVENUE, TURN LEFT INTO MADUNA DRIVE. TURN LEFT INTO NYATHI STR. TURN LEFT INTO ANDREW MAPHETO DRIVE. TURN RIGHT INTO BENDI STR. TURN LEFT INTO THITENG / ESANGWENI TAXI RANK. DROP-OFF AND LOAD.RETURN THE SAME ROUTE.

FROM BLOED TAXI RANK TURN RIGHT INTO BLOED STR, TURN LEFT INTO ANDRIES STR. PROCEED AND TURN RIGHT INTO NELSON MANDELA DRIVE. PROCEED INTO M18 (CENTURION). TURN RIGHT INTO EUFEES RD (M7) IMMEDIATELY TURN LEFT INTO M14. PROCEED INTO N1 (JHB) OFF-RAMP INTO ERASMUS (OLD JHB RD). PROCEED AND TURN RIGHT INTO BRAKFONTEIN RD. (R562). PROCEED AND TURN RIGHT INTO MODDERFONTEIN RD. PROCEED AND TURN LEFT INTO E.T MDAKA AVENUE. TURN LEFT INTO MADUNA DRIVE . TURN LEFT INTO NYATHI STR. TURN LEFT INTO ANDREW MAPHETO DRIVE . TURN RIGHT INTO BENDI STR. TURN LEFT INTO THITENG / ESANGWENI TAXI RANK DROP –OFF AND LOAD.

ALTERNATIVE ROUTE: FROM BLOED MALL TAXI RANK TURN RIGHT INTO BLOED STR, TURN LEFT INTO THABO SEHUME (ANDRIES) STR. PROCEED TO M18 (OLIFANTSFONTEIN RD) TURN RIGHT INTO R562 (MIDRAND). PROCEED AND TURN LEFT INTO INDUSTRIAL RD. PROCEED INTO RTJ NAMANE DR. PROCEED AND RIGHT INTO ANDREW MAPHETO DR. PROCEED AND TURN LEFT INTO BENJAMIN STR. PROCEED AND TURN LEFT INTO THITENG TAXI RANK DROP-OFF AND LOAD.

1) AOGPGP0127960 2) MOYAGABO FRANS MALESA	3) 44 BOIKETLO SECTION, MORETELE DISTRICT,
6 8110245583082	TSHWANE, 0417 SIMUNYE TAXI ASSOCIATION
4) not available New OL	5) 1 x 15 (Seating)
6)	Gazette Number: GPGTSHW925 (22 Aug 2019)

7.1.) Proposed List of Routes

7.1.1.) Minibus taxi-type service

7.1.1.1. HAMMANSKRAAL/KOPANONG MAIN TAXI RANK (Origin), Marapyane (Dr J S Moroka Rural) (Destination) -GPTSH(SITA)3304A(1001Q08201M610196053)FROM HAMMANSKRAAL TAXI RANK TURN LEFT INTO MAMAKARA ROAD. TURN RIGHT INTO R101, PROCEED STRAIGHT AND JOIN PIENAARS, TURN RIGHT INTO RUST DE WINTER ROAD, TURN LEFT INTO PANKOP ROAD, PROCEED STRAIGHT OFF LOADING AND LOAD ALL THE WAY UNTIL MARAPYANE TAXI RANK OFF-LOAD AND LOAD AND BACK THE SAME ROUTE.

7.1.1.2. BLOED STREET TAXI RANK (Origin), NATALSPRUIT HOSPITAL TAXI RANK (Destination) -GTSH(SITA)3306(10010510024510197754)FROM BLOED MALL TAXI RANK TURN RIGHT INTO BLOED STR, AND TURN LEFT INTO THABO SEHUME (ANDRIES) STR. PROCEED INTO NELSON MANDELA DRIVE, JOIN M3, JOIN N14 AT THE TRAFFIC LIGHTS TURN RIGHT, IMMEDIATELY TURN LEFT INTO N14. PROCEED INTO N1(JHB) PROCEED ALONG N1 (JHB) INTO N3, TURN LEFT INTO OLD HEIDELBURG RD, AND TURN RIGHT INTO BLACK REEF RD. TURN RIGHT, PROCEED WITH BLACK REEF RD. JOIN KGOTSO STR, PROCEED INTO NATALSPRUIT TAXI RANK DROP –OFF AND LOAD. RETURN THE SAME ROUTE.

ALTERNATIVE ROUTE: FROM BLOED MALL TAXI RANK TURN RIGHT INTO BLOED STR, AND LEFT INTO THABO SEHUME (ANDRIES) STR. PROCEED INTO NELSON MANDELA DRIVE, JOIN R21. PROCEED AND JOIN R24 (JHB) JOIN N3. TURN LEFT INTO OLD HEIDELBURG RD, AND TURN RIGHT INTO BLACK REEF RD, TURN RIGHT . PROCEED WITH BLACK REEF RD. JOIN KGOTSO STR, PROCEED INTO NATALSPRUIT TAXI RANK DROP-OFF AND LOAD.

7.1.1.3. BLOED STREET TAXI RANK (Origin), Esangweni (Esangweni) (Destination) -

GTSH(SITA)3307(1001051000)JB10197755)FROM BLOED MALL TAXI RANK TURN RIGHT INTO BLOED STR, AND TURN LEFT INTO SCHUBART STR. PROCEED TO CORRECTIONAL SERVICES. PROCEED WITH BEN SCHOEMAN HIGHWAY. JOIN N14, PROCEED INTO N1(JHB) OFF –RAMP INTO ALLAN ROAD. PROCEED INTO MODDERFONTEIN RD. PROCEED AND TURN LEFT INTO E.T MDAKA AVENUE, TURN LEFT INTO MADUNA DRIVE. TURN LEFT INTO NYATHI STR. TURN LEFT INTO ANDREW MAPHETO DRIVE. TURN RIGHT INTO BENDI STR. TURN LEFT INTO THITENG / ESANGWENI TAXI RANK. DROP-OFF AND LOAD.RETURN THE SAME ROUTE.

FROM BLOED TAXI RANK TURN RIGHT INTO BLOED STR, TURN LEFT INTO ANDRIES STR. PROCEED AND TURN RIGHT INTO NELSON MANDELA DRIVE. PROCEED INTO M18 (CENTURION). TURN RIGHT INTO EUFEES RD (M7) IMMEDIATELY TURN LEFT INTO M14. PROCEED INTO N1 (JHB) OFF-RAMP INTO ERASMUS (OLD JHB RD). PROCEED AND TURN RIGHT INTO BRAKFONTEIN RD. (R562). PROCEED AND TURN RIGHT INTO MODDERFONTEIN RD. PROCEED AND TURN LEFT INTO E.T MDAKA AVENUE. TURN LEFT INTO MADUNA DRIVE . TURN LEFT INTO NYATHI STR. TURN LEFT INTO ANDREW MAPHETO DRIVE . TURN RIGHT INTO BENDI STR. TURN LEFT INTO THITENG / ESANGWENI TAXI RANK DROP –OFF AND LOAD.

ALTERNATIVE ROUTE: FROM BLOED MALL TAXI RANK TURN RIGHT INTO BLOED STR, TURN LEFT INTO THABO SEHUME (ANDRIES) STR. PROCEED TO M18 (OLIFANTSFONTEIN RD) TURN RIGHT INTO R562 (MIDRAND). PROCEED AND TURN LEFT INTO INDUSTRIAL RD. PROCEED INTO RTJ NAMANE DR. PROCEED AND RIGHT INTO ANDREW MAPHETO DR. PROCEED AND TURN LEFT INTO BENJAMIN STR. PROCEED AND TURN LEFT INTO THITENG TAXI RANK DROP-OFF AND LOAD.

7.1.1.4. BELLE OMBRE MAIN TAXI RANK (Origin), Giyani Taxi Rank (Destination) -GPTSH(SITA)3305(1001R95001EP10195971)FROM BELLE OMBRE TAXI RANK LOAD, TURN RIGHT INTO SCHUBART STREET, TURN LEFT INTO SCHOEMAN STREET, PROCEED STRAIGHT AND JOIN N1 NORTH, PROCEED STRAIGHT INTO BAKWENA PLAZA TOLL GATE, PROCEED STAIGHT INTO CAROUSEL PLAZA, TURNLEFT INMTO R101, IN VAN RENSBURG, PROCEED STRAIGHT INTO PHIPHIRUST, PROCEED STRAIGHT ON N1 THROUGH PIETERSBURG, OFF RAMP INTO GROBLERS STREET, TURTNNLEFT INTO MARKET STREET, PROCEED STAIGHT AND JOIN N1, TO MATOKS DROP OFF, AT MASUBELELE TAXI RANK, PROCEED STRAIGHT WITH RAMPOKGOPA ROAD.OFF RAMP INTO MOEKETSI ROAD PROCEED STRAIGHT AND JOIN

R81,PROCEED STRAIGHT INTO GIYANE SHELL GARAGE DROP OFF,PROCEED STRAIGHT INTO GIYANE TAXI RANK DROP OFF AND LOAD.

RETURN ROUTE: RETURN BACK SAME ROUTE UNTIL N1, PROCEED STRAIGHT AND JOIN N1, PROCEED STRAIGHT AND JOIN TO BELLE NM2 NORTH, NORTH PRETORIA STREET, TURN LEFT INTYO NELSON MANDELA DRIVE, TURN RIGHT INTO SKINNERT STREET, TURN LEFT INTO ANDRIES STREET, TURN RIGHT INTO SCHEIDING STREET, TURN RIGHT INTO BOSMAN STREET, DROP OFF, TURN LEFT INTO PRETOIUS STREET, TURN RIGHT INTO POT GIETER STREET, DROP OFF AT BELLE OMBRE TAXI RANK.

- 7.1.1.5. BELLE OMBRE MAIN TAXI RANK (Origin), Hoedspruit (Drakensberg Rural) (Destination) -GPTSH(SITA)3302(1001R95209C510195973)FROM BELLE OMBRE TAXI RANK LOAD,TURN LEFT INTO BOOM STREET, PROCEED AND JOIN EDMOND STREET, TURN RIGHT INTO MANDELA DRIVE, TURN LEFT INTO SCHOEMAN STREET AD JOIN N14 HIGH WAY TOWARDS WITBANK AND TURN LEFT INTO BELLFAST AND RIHGT INTO DULLSTROOM ROAD AND PROCEED LYDENBURG, PROCEED TO OHRIGSTAD, PROCEED AND PASS THROUGH JG STRYDOM TUNNEL AND LEFT INTO TZANEEN ROAD, TURN LEFT INTO THE OAKS TAXI RANK FOOLOAD AND LOAD, RETURN THE SAME ROUTE UNTIL N4 AND JOIN PRETORIA STREET, TURN LEFT INTO PRISLOO STREET, TURN RIHGT NITO READ STREET, TURN RIGHT INTO WALKER STREET STREET THEN PROCEED INTO AND RIGHT INTO SCHEDING STREET, PROCEED INTO BOSMAN STREET, OFFLOAD AND TURN LEFT INTOBLOED STREET AND RIGHT INTO JERUSALEM STREET, OFFLOAD AND TURN RIGHT INTO BOOM STREET, TURN LEFT INTO POTGIETER STREET AND STRAIGHT INTO BELLE OMBRE TAXI RANK OFFLOAD AND LOAD.
- 7.1.1.6. HAMMANSKRAAL/KOPANONG MAIN TAXI RANK (Origin), Marapyane (Dr J S Moroka Rural) (Destination) -GPTSH(SITA)3304(1001Q08201M610195969)FROM HAMMANSKRAAL TAXI RANK TURN LEFT INTO MAMAKARA ROAD. TURN LEFT INTO RUSTE IWTER ROAD, TURN RIGHT INTO PANKOP ROAD, OFFLOAD AND PROCEED AND OFFLOAD IN PHAKE, PROCEED TO MAMETHLAKE AND OFFLOAD, PROCEED TO NOKENG AND OFFLOAD, TURN LEFT TOWARDS GA-SEABE AND OFFLOAD, TURN RIGHT TOWARDS GREENSIDE OFFLOAD AND PROCEED TO MARAPYANE, TURN RIGHT INTO MARAPYANE TAXI RANK OOFLOAD AND LOAD. RETURN THE SAME WAY BACK TO HAMMANSKRAAL TAXI RANK.
- 7.1.1.7. BELLE OMBRE MAIN TAXI RANK (Origin), Burgersfort Taxi Rank (Destination) -GPTSH(SITA)3401(1001R95000ZA10120851)FROM BELLE OMBRE RANK LOAD, TURN RIGHT INTO SHUBART STREET, TURN LEFT INTO SCHOEMAN STREET AND JOIN N4, PROCEED STRAIGHTAND OFF RAMP IN MIDDLEBURG R35, TURN RIGHT INTO ROSENEKAL OFF LOAD, PROCEED STRAIGHT ON R555, TO STEEL POORT OFF LOAD, TURN RIGHT INTO R37, PROCEED STRAIGHT AND TURN LEFT INTO BURGERSFORT TAXI RANK DROP OFF AND LOAD AND RETURN BACK SAME ROUTE STRAIGHT INTO PRETORUIS STREET TURN LEFT INTO MANDELA STREET AND TURN RIGHT INTO SKINNER STREET, AND TURN RIGHT INTO ANDRIES STREET, TURN RIGHT INTO SCHEIDING STREET,AND TURN RIGHT INTO BOSMAN STREET, OFF LOAD AND TURN LEFT INTO PRETORIUS STREET, TURN RIGHT INTO POTGIETER STREET AND PROCEED STRAIGHT INTO POTGIETER STREET AND PROCEED STRAIGHT INTO BELLE OMBRE TAXI RANK
- 7.1.1.8. BELLE OMBRE MAIN TAXI RANK (Origin), Giyani Taxi Rank (Destination) -GPTSH(SITA)3402(1001R95001EP10120852)FROM GIYANE TAXI RANK LOAD, TURN RIGHT INTO SHIRBART STREET, TURN LEFT INTO SCHOEMAN STREET, JOIN N1 NORTH, PROCEED STRAIGHT INTO BAKWENA PLAZA TOLL GATE, PROCEED STRAIGHT INTO CAROUSEL PLAZA, TURN LEFT INTO R101 IN VAN RENSBURG, PROCEED STRAIGHT INTO PHIPHIRUST, PROCEED ON N1 THROUGH PIETERSBURG, OFF RAMP INTO GROBLERS STREET TURN LEFT INTO MARKET STEET, JOIN N1 STREET TO MATOKS, OFF LOAD AT MASUBELELE TAXI RANK PROCEED STRAIGHT INTO RAMOKGOPA ROAD, OFF RAMP INTO MOEKETSI ROAD, JOIN R81, PROCEED STRAIGHT INTO GIYANE SHELL GARAGE AND PROCEED STRAIGHT INTO GIYANE TAXI RANK OFF LOAD AND LOAD AND RETURN BACK SAME ROUTE UNTIL N1, JOIN N2 NORTH PRETORIA STREET AND TURN LEFT INTO NELSON MANDELA DRIVE, TURN RIGHT INTO SKINNER STREET, TURN LEFT INTO ANDRIES STREET, TURN RIGHT INTO SCHEIDING STREET, TURN RIGH INTO BOSMAN STREET OFF LOAD, TURN LEFT INTO PRETIORIUS STREET, TURN RIGHT INTO POTGIETER STREET, OFF LOAD AT BELLE OMBRE TAXI RANK.
- 7.1.1.9. PRETORIA BLOED STREET MAIN TAXI RANK (Origin), Marapyane (Dr J S Moroka Rural) (Destination) -GPTSH(SITA)3403(10010L8201M610120853)FROM PRETORIA BLOED WEST TAXI RANK LOAD, TURN LEFT INTO VAN DER WALT AND TURN RIGHT INTO BOOM STREET, TURN LEFT INTO DR SALVAGE, PROCEED STRAIGHT INTO SOUTPAN ROAD, TURN LEFT INTO C.R. SWART AVENUE, TURN RIGHT INTO STORMVOEL, TURN LEFT INTO N1 NORTH, OFF RAMP INTO PIENAARS RIVER TURN RIGHT INTO RUST DER VENTER, TURN LEFT INTO PANKOP VILLAGE, OFF LOAD, PROCEED STRAIGHT UNTIL PHAKE VILLAGE, OFF LOAD PROCEED STRAIGHT UNTIL MAMEHLAKE VILLAGE, OFF LOAD PROCEED STRAIGHT UNTIL NOKANENG VILLAGE OFF LOAD, PROCEED UNTIL SIABE VILLAGE OFF LOAD PROCEED STRAIGHT AND TURN RIGHT INTO MARAPIYANE TAXI RANK, OFF LOAD AND RETURN BACK THE SAME ROUT UNTIL PRINSLOO STREET. TURN RIGHT INTO BLOED STREET TURN RIGHT INTO RIET STREET, TURN RIGHTI INTO WALKER STREET TURN INTO SCHEIDING STREET AND PROCEED STRAIGHT INTO BOSMAN STREET OFF LOAD AND TURN LEFT INTO BLOED STREET TURN RIGHT AND TURN RIGHT INTO JERUSALEM STREET OFF LOAD AND TURN RIGHT INTO BOOM STRRET TURN LEFT INTO POTGIETER STREET, PROCEED INTO BELL OMBRE STREET OFF LOAD AND RETURN TO BOOM STREET TURN RIGHT INTO BLOEDWEST TAXI RANK.

5) 1 x 15 (Seating)

3) 44 BOIKETLO SECTION, MORETELE DISTRICT,

Gazette Number: GPGTSHW925 (22 Aug 2019)

TSHWANE, 0417 SIMUNYE TAXI ASSOCIATION

1) AOGPGP0127960 2) MOYAGABO FRANS MALESA 9 8110245583082

4) not available New OL

6)

- 7.1.) Proposed List of Routes7.1.1.) Minibus taxi-type service
- 7.1.1.1. BELLE OMBRE MAIN TAXI RANK (Origin), Giyani Taxi Rank (Destination) -
- GPTSH(SITA)3402(1001R95001EP10120852)FROM GIYANE TAXI RANK LOAD, TURN RIGHT INTO SHIRBART STREET, TURN LEFT INTO SCHOEMAN STREET, JOIN N1 NORTH, PROCEED STRAIGHT INTO BAKWENA PLAZA TOLL GATE, PROCEED STRAIGHT INTO CAROUSEL PLAZA, TURN LEFT INTO R101 IN VAN RENSBURG, PROCEED STRAIGHT INTO PHIPHIRUST, PROCEED ON N1 THROUGH PIETERSBURG, OFF RAMP INTO GROBLERS STREET TURN LEFT INTO MARKET STEET, JOIN N1 STREET TO MATOKS, OFF LOAD AT MASUBELELE TAXI RANK PROCEED STRAIGHT INTO RAMOKGOPA ROAD, OFF RAMP INTO MOEKETSI ROAD, JOIN R81, PROCEED STRAIGHT INTO GIYANE SHELL GARAGE AND PROCEED STRAIGHT INTO GIYANE TAXI RANK OFF LOAD AND LOAD AND RETURN BACK SAME ROUTE UNTIL N1, JOIN N2 NORTH PRETORIA STREET AND TURN LEFT INTO NELSON MANDELA DRIVE, TURN RIGHT INTO SKINNER STREET, TURN LEFT INTO ANDRIES STREET, TURN RIGHT INTO SCHEIDING STREET, TURN RIGH INTO BOSMAN STREET OFF LOAD TURN LEFT INTO PRETIORIUS STREET, TURN RIGHT INTO POTGIETER STREET, OFF LOAD AT BELLE OMBRE TAXI RANK.
- 7.1.1.2. BELLE OMBRE MAIN TAXI RANK (Origin), Burgersfort Taxi Rank (Destination) -GPTSH(SITA)3401(1001R95000ZA10120851)FROM BELLE OMBRE RANK LOAD, TURN RIGHT INTO SHUBART STREET, TURN LEFT INTO SCHOEMAN STREET AND JOIN N4, PROCEED STRAIGHTAND OFF RAMP IN MIDDLEBURG R35, TURN RIGHT INTO ROSENEKAL OFF LOAD, PROCEED STRAIGHT ON R555, TO STEEL POORT OFF LOAD, TURN RIGHT INTO R37, PROCEED STRAIGHT AND TURN LEFT INTO BURGERSFORT TAXI RANK DROP OFF AND LOAD AND RETURN BACK SAME ROUTE STRAIGHT INTO PRETORUIS STREET TURN LEFT INTO MANDELA STREET AND TURN RIGHT INTO SKINNER STREET, AND TURN RIGHT INTO ANDRIES STREET, TURN RIGHT INTO SCHEIDING STREET,AND TURN RIGHT INTO BOSMAN STREET, OFF LOAD AND TURN LEFT INTO PRETORIUS STREET, TURN RIGHT INTO POTGIETER STREET AND PROCEED STRAIGHT INTO POTGIETER STREET AND PROCEED STRAIGHT INTO BELLE OMBRE TAXI RANK
- 7.1.1.3. HAMMANSKRAAL/KOPANONG MAIN TAXI RANK (Origin), Marapyane (Dr J S Moroka Rural) (Destination) -GPTSH(SITA)3304(1001Q08201M610195969)FROM HAMMANSKRAAL TAXI RANK TURN LEFT INTO MAMAKARA ROAD. TURN LEFT INTO RUSTE IWTER ROAD, TURN RIGHT INTO PANKOP ROAD, OFFLOAD AND PROCEED AND OFFLOAD IN PHAKE, PROCEED TO MAMETHLAKE AND OFFLOAD, PROCEED TO NOKENG AND OFFLOAD, TURN LEFT TOWARDS GA-SEABE AND OFFLOAD, TURN RIGHT TOWARDS GREENSIDE OFFLOAD AND PROCEED TO MARAPYANE, TURN RIGHT INTO MARAPYANE TAXI RANK OOFLOAD AND LOAD. RETURN THE SAME WAY BACK TO HAMMANSKRAAL TAXI RANK.

7.1.1.4. BELLE OMBRE MAIN TAXI RANK (Origin), Giyani Taxi Rank (Destination) -GPTSH(SITA)3305(1001R95001EP10195971)FROM BELLE OMBRE TAXI RANK LOAD, TURN RIGHT INTO SCHUBART STREET, TURN LEFT INTO SCHOEMAN STREET, PROCEED STRAIGHT AND JOIN N1 NORTH, PROCEED STRAIGHT INTO BAKWENA PLAZA TOLL GATE, PROCEED STAIGHT INTO CAROUSEL PLAZA, TURNLEFT INMTO R101, IN VAN RENSBURG, PROCEED STRAIGHT INTO PHIPHIRUST, PROCEED STRAIGHT ON N1 THROUGH PIETERSBURG, OFF RAMP INTO GROBLERS STREET, TURTNNLEFT INTO MARKET STREET, PROCEED STAIGHT AND JOIN N1, TO MATOKS DROP OFF, AT MASUBELELE TAXI RANK, PROCEED STRAIGHT WITH RAMPOKGOPA ROAD.OFF RAMP INTO MOEKETSI ROAD PROCEED STRAIGHT AND JOIN R81, PROCEED STRAIGHT INTO GIYANE SHELL GARAGE DROP OFF, PROCEED STRAIGHT INTO GIYANE TAXI RANK DROP OFF AND LOAD. RETURN ROUTE: RETURN BACK SAME ROUTE UNTIL N1, PROCEED STRAIGHT AND JOIN N1, PROCEED STRAIGHT AND JOIN TO BELLE NM2 NORTH, NORTH PRETORIA STREET, TURN LEFT INTYO NELSON MANDELA DRIVE, TURN RIGHT INTO SKINNERT STREET, TURN LEFT INTO ANDRIES STREET, TURN RIGHT INTO SCHEIDING STREET, TURN RIGHT INTO BOSMAN STREET, DROP OFF, AT BELLE OMBRE TAXI RANK.

7.1.1.5. BELLE OMBRE MAIN TAXI RANK (Origin), Hoedspruit (Drakensberg Rural) (Destination) -GPTSH(SITA)3302(1001R95209C510195973)FROM BELLE OMBRE TAXI RANK LOAD,TURN LEFT INTO BOOM STREET, PROCEED AND JOIN EDMOND STREET, TURN RIGHT INTO MANDELA DRIVE, TURN LEFT INTO SCHOEMAN STREET AD JOIN N14 HIGH WAY TOWARDS WITBANK AND TURN LEFT INTO BELLFAST AND RIHGT INTO DULLSTROOM ROAD AND PROCEED LYDENBURG, PROCEED TO OHRIGSTAD, PROCEED AND PASS THROUGH JG STRYDOM TUNNEL AND LEFT INTO TZANEEN ROAD , TURN LEFT INTO THE OAKS TAXI RANK FOOLOAD AND LOAD, RETURN THE SAME ROUTE UNTIL N4 AND JOIN PRETORIA STREET, TURN LEFT INTO

PRISLOO STREET, TURN RIHGT NITO READ STREET, TURN RIGHT INTO WALKER STREET STREET THEN PROCEED INTO AND RIGHT INTO SCHEDING STREET, PROCEED INTO BOSMAN STREET, OFFLOAD AND TURN LEFT INTOBLOED STREET AND RIGHT INTO JERUSALEM STREET, OFFLOAD AND TURN RIGHT INTO BOOM STREET, TURN LEFT INTO POTGIETER STREET AND STRAIGHT INTO BELLE OMBRE TAXI RANK OFFLOAD AND LOAD.

- 7.1.1.6. HAMMANSKRAAL/KOPANONG MAIN TAXI RANK (Origin), Marapyane (Dr J S Moroka Rural) (Destination) -GPTSH(SITA)3304A(1001Q08201M610196053)FROM HAMMANSKRAAL TAXI RANK TURN LEFT INTO MAMAKARA ROAD. TURN RIGHT INTO R101, PROCEED STRAIGHT AND JOIN PIENAARS, TURN RIGHT INTO RUST DE WINTER ROAD, TURN LEFT INTO PANKOP ROAD, PROCEED STRAIGHT OFF LOADING AND LOAD ALL THE WAY UNTIL MARAPYANE TAXI RANK OFF-LOAD AND LOAD AND BACK THE SAME ROUTE.
- 7.1.1.7. PRETORIA BLOED STREET MAIN TAXI RANK (Origin), Marapyane (Dr J S Moroka Rural) (Destination) -GPTSH(SITA)3403(10010L8201M610120853)FROM PRETORIA BLOED WEST TAXI RANK LOAD, TURN LEFT INTO VAN DER WALT AND TURN RIGHT INTO BOOM STREET, TURN LEFT INTO DR SALVAGE, PROCEED STRAIGHT INTO SOUTPAN ROAD, TURN LEFT INTO C.R. SWART AVENUE, TURN RIGHT INTO STORMVOEL, TURN LEFT INTO N1 NORTH, OFF RAMP INTO PIENAARS RIVER TURN RIGHT INTO RUST DER VENTER, TURN LEFT INTO PANKOP VILLAGE, OFF LOAD, PROCEED STRAIGHT UNTIL PHAKE VILLAGE, OFF LOAD PROCEED STRAIGHT UNTIL MAMEHLAKE VILLAGE, OFF LOAD PROCEED STRAIGHT UNTIL NOKANENG VILLAGE OFF LOAD, PROCEED UNTIL SIABE VILLAGE OFF LOAD PROCEED STRAIGHT AND TURN RIGHT INTO MARAPIYANE TAXI RANK, OFF LOAD AND LAOD AND RETURN BACK THE SAME ROUT UNTIL PRINSLOO STREET. TURN RIGHT INTO BLOED STREET TURN RIGHT INTO RIET STREET, TURN RIGHT INTO WALKER STREET TURN INTO SCHEIDING STREET AND PROCEED STRAIGHT INTO BOSMAN STREET OFF LOAD AND TURN LEFT INTO BLOED STREET PROCEED STRAIGHT INTO BOSMAN STREET OFF LOAD AND TURN LEFT INTO BLOED STREET PROCEED STRAIGHT INTO POTGIETER STREET, PROCEED INTO BELL OMBRE STREET OFF LOAD AND RETURN TO BOOM STREET TURN RIGHT INTO BLOEDWEST TAXI RANK.
- 7.1.1.8. BLOED STREET TAXI RANK (Origin), NATALSPRUIT HOSPITAL TAXI RANK (Destination) -GTSH(SITA)3306(10010510024510197754)FROM BLOED MALL TAXI RANK TURN RIGHT INTO BLOED STR, AND TURN LEFT INTO THABO SEHUME (ANDRIES) STR. PROCEED INTO NELSON MANDELA DRIVE, JOIN M3, JOIN N14 AT THE TRAFFIC LIGHTS TURN RIGHT, IMMEDIATELY TURN LEFT INTO N14. PROCEED INTO N1(JHB) PROCEED ALONG N1 (JHB) INTO N3, TURN LEFT INTO OLD HEIDELBURG RD, AND TURN RIGHT INTO BLACK REEF RD. TURN RIGHT, PROCEED WITH BLACK REEF RD. JOIN KGOTSO STR, PROCEED INTO NATALSPRUIT TAXI RANK DROP –OFF AND LOAD. RETURN THE SAME ROUTE.

ALTERNATIVE ROUTE: FROM BLOED MALL TAXI RANK TURN RIGHT INTO BLOED STR, AND LEFT INTO THABO SEHUME (ANDRIES) STR. PROCEED INTO NELSON MANDELA DRIVE, JOIN R21. PROCEED AND JOIN R24 (JHB) JOIN N3. TURN LEFT INTO OLD HEIDELBURG RD, AND TURN RIGHT INTO BLACK REEF RD, TURN RIGHT . PROCEED WITH BLACK REEF RD. JOIN KGOTSO STR, PROCEED INTO NATALSPRUIT TAXI RANK DROP-OFF AND LOAD.

7.1.1.9. BLOED STREET TAXI RANK (Origin), Esangweni (Esangweni) (Destination) -GTSH(SITA)3307(1001051000JB10197755)FROM BLOED MALL TAXI RANK TURN RIGHT INTO BLOED STR, AND TURN LEFT INTO SCHUBART STR. PROCEED TO CORRECTIONAL SERVICES. PROCEED WITH BEN SCHOEMAN HIGHWAY. JOIN N14, PROCEED INTO N1(JHB) OFF –RAMP INTO ALLAN ROAD. PROCEED INTO MODDERFONTEIN RD. PROCEED AND TURN LEFT INTO E.T MDAKA AVENUE, TURN LEFT INTO MADUNA DRIVE. TURN LEFT INTO NYATHI STR. TURN LEFT INTO ANDREW MAPHETO DRIVE. TURN RIGHT INTO BENDI STR. TURN LEFT INTO THITENG / ESANGWENI TAXI RANK. DROP-OFF AND LOAD.RETURN THE SAME ROUTE.

FROM BLOED TAXI RANK TURN RIGHT INTO BLOED STR, TURN LEFT INTO ANDRIES STR. PROCEED AND TURN RIGHT INTO NELSON MANDELA DRIVE. PROCEED INTO M18 (CENTURION). TURN RIGHT INTO EUFEES RD (M7) IMMEDIATELY TURN LEFT INTO M14. PROCEED INTO N1 (JHB) OFF-RAMP INTO ERASMUS (OLD JHB RD). PROCEED AND TURN RIGHT INTO BRAKFONTEIN RD. (R562). PROCEED AND TURN RIGHT INTO MODDERFONTEIN RD. PROCEED AND TURN LEFT INTO E.T MDAKA AVENUE. TURN LEFT INTO MADUNA DRIVE . TURN LEFT INTO NYATHI STR. TURN LEFT INTO ANDREW MAPHETO DRIVE . TURN RIGHT INTO BENDI STR. TURN LEFT INTO THITENG / ESANGWENI TAXI RANK DROP –OFF AND LOAD.

ALTERNATIVE ROUTE: FROM BLOED MALL TAXI RANK TURN RIGHT INTO BLOED STR, TURN LEFT INTO THABO SEHUME (ANDRIES) STR. PROCEED TO M18 (OLIFANTSFONTEIN RD) TURN RIGHT INTO R562 (MIDRAND). PROCEED AND TURN LEFT INTO INDUSTRIAL RD. PROCEED INTO RTJ NAMANE DR. PROCEED AND RIGHT INTO ANDREW MAPHETO DR. PROCEED AND TURN LEFT INTO BENJAMIN STR. PROCEED AND TURN LEFT INTO THITENG TAXI RANK DROP-OFF AND LOAD. 5) 1 x 21 (Seating)

- 1) AOGPGP0127962 2) BT MAREDI 5608015761088 7
- 3) 19319 SECTION L, MAMELODI WEST, PRETORIA, 0122 MAMELODI AMALGAMATED TAXI ASSOCIATION

Gazette Number: GPGTSHW925 (22 Aug 2019)

- 4) not available New OL
- 6)
- 7.1.) Proposed List of Routes
- 7.1.1.) Minibus taxi-type service
- 7.1.1.1. DENNEBOOM/MAMELODI EAST TAXI RANK (Origin), MARABASTAD VIA GEZINA/SOUTPAN/CHAMBELIN (Destination) - GPTSHMATA1903(1001MY1001IF00052042)(A) FROM DENNEBOOM TAXI RANK, LOAD, TURN LEFT INTO TSAMAYA ROAD, PROCEED TO STORMVEOL ROAD, PROCEED TO MICHAEL BRINK STREET TURN LEFT INTO D.E. MALAN, TURN RIGHT INTO H.E. VERWOED

PROCEED TO MICHAEL BRINK STREET, TURN LEFT INTO D.F. MALAN, TURN RIGHT INTO H.F VERWOED DRIVE, PROCEED AND TURN RIGHT INTO DR SALVAGE ROAD, PROCEED TURN LEFT INTO BLOED STREET, PROCEED TURN RIGHT INTO JERUSALEM STREET, PROCEED AND ENTER JERUSALEM TAXI RANK, OFFLOAD AND LOAD ALL THE WAY.

RETURN ROUTE:

FROM JERUSALEM TAXI RANK, LOAD, PROCEED TO BOOM STREET, PROCEED AND TURN LEFT INTO DR SALVAGE STREET, PROCEED AND TURN LEFT INTO VOORTREKKER ROAD, PROCEED TURN RIGHT INTO FREDERIKA STREET, PROCEED AND STURN RIGHT INTO FRATES STREET, PROCED AND TURN LEFT INTO MICHAEL BRIK, PROCEED TO STORMVOEL ROAD, PROCEED AND TURN RIGHT INTO MASAKHANE ROAD, PROCEED AND TURN RIGHT INTO ZASM STREET, TURN RIGHT INTO MASAKHANE STREET, PROCEED AND ENTER DENNEBOOM TAXI RANK, OFFLOAD AND LOAD ALL THE WAY.

7.1.1.2. DENNEBOOM/MAMELODI EAST TAXI RANK (Origin), MARABASTAD VIA GEZINA/SOUTPAN/CHAMBELIN (Destination) - GPTSHMATA1903A1(1001MY1001IF00052044)FROM DENNEBOOM TAXI RANK, LOAD, TURN LEFT INTO TSAMAYA ROAD, PROCEED TO STORMVOEL, PROCEED AND TURN LEFT INTO SOUTPAN ROAD, PROCEED TO BLOED STREET, OFFLOAD ONLY, TURN RIGHT INTO JERUSALEM STREET, PROCEED AND ENTER JERUSALEM TAXI RANK, OFFLOAD AND LOAD ALL THE WAY.

RETURN ROUTE:

FROM JERUSALEM TAXI RANK, LOAD, TURN RIGHT INTO BOOM STREET, PROCEED TO DR SALVAGE, PROCEED TO SOUTPAN ROAD, PROCEED AND TURN LEFT INTO SOUTPAN, PROCEED INTO MICHAEL BRINK, PROCEED TO STORMVOEL, PROCEED TO MASAKHANE ROAD, PROCEED AND TURN RIGHT INTO ZASM STREET, TURN RIGHT INTO MASAKHANE STREET, PROCEED AND ENTER DENNEBOOM TAXI RANK, OFFLOAD AND LOAD ALL THE WAY.

7.1.1.3. DENNEBOOM/MAMELODI EAST TAXI RANK (Origin), MARABASTAD VIA GEZINA/SOUTPAN/CHAMBELIN (Destination) - GPTSHMATA1903A2(1001MY1001IF00052045)FROM DENNEBOOM TAXI RANK, TURN RIGHT INTO TSAMAYA ROAD, PROCEED TO STORMVOEL ROAD,PROCEED TO MICHAEL BRINK, TURN LEFT INTO CHAMBERLIAN ROAD, PROCEED TURN RIGHT INTO SOUTPAN ROAD,PROCEED TO BLOED STREET, OFFLOAD ONLY, TURN RIGHT INTO JERUSALEM STREET, PROCEED AND ENTER JERUSALEM TAXI RANK, OFFLOAD AND LOAD ALL THE WAY.

RETURN ROUTE:

FROM JERUSALEM TAXI RANK, LOAD, TURN RIGHT INTO BOOM STREET, PROCEED TO DR SALVAGE, PROCEED TO SOUTPAN ROAD, PROCEED AND TURN LEFT INTO SOUTPAN, PROCEED TO STORMVOEL, PROCEED TO MASAKHANE ROAD, PROCEED AND TURN RIGHT INTO ZASM STREET, TURN RIGHT INTO MASAKHANE STREET, PROCEED AND ENTER DENNEBOOM TAXI RANK, OFFLOAD AND LOAD ALL THE WAY

7.1.1.4. DENNEBOOM/MAMELODI EAST TAXI RANK (Origin), MARABASTAD VIA GEZINA/SOUTPAN/CHAMBELIN (Destination) - GPTSHMATA1903A3(1001MY1001IF00052051)FROM MAMELODI EAST TAXI RANK, LOAD, TURN LEFT INTO TSAMAYA ROAD, TURN RIGHT INTO CROSS ROAD, PROCEED INTO LEDWABA STREET, PROCEED INTO SIBANDA STREET, TURN RIGHT INTO TSAMAYA ROAD, PASS DENNEBOOM TAXI RANK, PROCEED TO STORMVEOL ROAD, PROCEED TO MICHAEL BRINK STREET, TURN LEFT INTO D.F. MALAN, TURN RIGHT INTO H.F VERWOED DRIVE, PROCEED AND TURN RIGHT INTO DR SALVAGE ROAD, PROCEED TURN LEFT INTO BLOED STREET, PROCEED TURN RIGHT INTO JERUSALEM STREET, PROCEED AND ENTER JERUSALEM TAXI RANK, OFFLOAD AND LOAD ALL THE WAY.

RETURN ROUTE:

FROM JERUSALEM TAXI RANK, LOAD, PROCEED TO BOOM STREET, PROCEED AND TURN LEFT INTO DR SALVAGE STREET, PROCEED AND TURN LEFT INTO VOORTREKKER ROAD, PROCEED TURN RIGHT INTO FREDERIKA STREET, PROCEED AND TURN RIGHT INTO FRATES STREET, PROCEED AND TURN LEFT INTO MICHAEL BRINK, PROCEED TO STORMVOEL ROAD, PROCEED AND TURN RIGHT INTO MASAKHANE ROAD, PROCEED INTO TSAMAYA ROAD, TURN LEFT INTO SIBANDA STREET, TURN RIGHT INTO LEDWABA STREET,

PROCEED INTO CROSS ROAD, PROCEED AND TURN LEFT INTO TSAMAYA ROAD, PROCEED AND ENTER MAMELODI EAST TAXI RANK, OFFLOAD AND ALL THE WAY.

7.1.1.5. DENNEBOOM/MAMELODI EAST TAXI RANK (Origin), MARABASTAD VIA GEZINA/SOUTPAN/CHAMBELIN (Destination) - GPTSHMATA1903A4(1001MY1001IF00052052)FROM MAMELODI EAST TAXI RANK, LOAD, TURN LEFT INTO TSAMAYA ROAD, TURN RIGHT INTO CROSS ROAD, PROCEED INTO LEDWABA STREET, PROCEED INTO SIBANDA STREET, TURN RIGHT INTO TSAMAYA ROAD, PASS DENNEBOOM TAXI RANK, PROCEED TO STORMVEOL ROAD, TURN LEFT INTO SOUTPAN ROAD, PROCEED TO DR SALVAGE ROAD, PROCEED STRAIGHT INTO BLOED STREET, OFFLOAD AND LOAD, PROCEED AND TURN RIGHT INTO JERUSALEM STREET, PROCEED AND ENTER MARABASTAD MAIN TAXI RANK, OFFLOAD AND LOAD.

RETURN USING SAME ROUTE

7.1.1.6. NELLMAPIUS TAXI RANK (Origin), MARABASTAD\JERUSELEM TAXI RANK (Destination) -GPTSHMATA1904(1000PO1001IF00052069)FROM NELLMAPIUS TOWNSHIP MAIN TAXI RANK, LOAD, PROCEED TO ALWYN STREET, TURN RIGHT INTO OLD PRETORIA STREET,TURN RIGHT INTO HANS STRYDOM, TURN RIGHT INTO N4 WEST,PROCEED TO PRETORIUS STREET, PROCEED AND TURN RIGHT INTO BOSMAN STREET,PROCEED TURN LEFT INTO BLOEDSTREET, PROCEED TURN RIGHT INTO JERUSALEM STREET, PROCEED AND ENTER JERUSALEM TAXI RANK, OFFLOAD AND LOAD.

RETURN ROUTE:

FROM JERUSALEM TAXI RANK, LOAD, PROCEED TO BOOM STREET, PROCEED AND TURN RIGHTY INTO ANDRIES STREET, PROCEED AND TUR NLEFT INTO SCHOEMAN STREET, PROCEED TO N2 EAST, PROCEED, TURN HANS STRYDOM STREET, PROCEED AN D TURN LEFT INTO OLD PRETORIA ROAD, PROCEED AND TURN ALWYN STREET, PROCEED AND ENTER NELLMAPIUS TOWN, OFFLAOD AND LOAD ALL THE WAY.

7.1.1.7. NELLMAPIUS MAIN TAXI RANK (Origin), PRINSLOO TEMPORARY ALLOCATED TAXI RANK (Destination) -GPTSHMATA1905(1000PN1000LT00052070)FROM NELLMAPIUS MAIN TAXI RANK, LOAD, PROCEED TO ALWYN STREET, TURN RIGHT INTO OLD PRETORIA ROAD, PROCEED TO CHURCH STREET, PROCEED AND TUR NLEFT IJNTO PRINSLOO STREET, TURN RIGHT INTO PRETORIA STREET, PROCEED AND TURN RIGHT INTO VANDERWALT STREET, PROCEED TO BLOED TAXI RANK, OFFLOAD, PROCEED AND TURN RIGHT INTO BOOM STREET, PROCEED INTO PRINSLOO STREET, AND ENTER PRINSLOO STREET TEMPORARY RANK, OFFLOAD AND LOAD ALL THE WAY.

RETURN ROUTE:

FROM PRINSLOO STREET TEMPORARY TAXI RANK, LOAD, PROCEED AND TURN LEFT INTO CHURCH STREET, PROCEED TO OLD PRETORIA ROAD, PROCEED AND TURN LEFT INTO ALWYN STREET, AND ENTER NELLMAPIUS TAXI RANK, OFFLOAD AND LOAD ALL THE WAY.

7.1.1.8. NELLMAPIUS MAIN TAXI RANK (Origin), BOSMAN STATION TAXI RANK (Destination) -GPTSHMATA1906(1000PN10012J00052071)FROM NELLMAPIUS TAXI RANK, LOAD, PROCEED TO ALWYN STREET, TURN LEFT INTO LESEDI STREET, PROCEED TO OLD PRETORIA ROAD, TURN LEFT INTO SIMON VERMOTEN, PROCEED AND TURN RIGHT INTO N4, PROCEED TO PRETORIUS STREET, TURN LEFT INTO PAUL KRUGER STREET,TURN RIGHT INTO SCHIDING STREET,PROCEED TO BOSMAN STATION, OFFLOAD,

RETURN BY TURNING RIGHT INTO JACOB MAREE STREET, TURN RIGHT INTO SCHOEMAN STREET, BACK INTO N4 EAST, PROCEED TURN LEFT INTO SIMON VERMOTEN, PROCEED AND TURN RIGHT INTO OLD PRETORIA ROAD, PROCEED AND ENTER NELLMAPIUS TAXI RANK, OFFLOAD AND LOAD ALL THE WAY.

7.1.1.9. NELLMAPIUS MAIN TAXI RANK (Origin), PRETORIA BLOED STREET MAIN TAXI RANK (Destination) -GPTSHMATA1907(1000PN1001OL00052072)FROM NELLMIPIUS TAXI RANK, LOAD, PROCEED INTO ALWYN STREET, TURN RIGHT INTO OLD PRETORIA ROAD, PROCEED AND TURN LEFT INTO WATERMEYER ROAD, PROCEED AND TURN RIGHT INTO N4 WEST, PROCEED TO PRETORIA STREET, PROCEED AND TURN RIGHT INTO BEATRICE STREET, PROCEEDAND TURN LEFT INTO DR SALVAGE ROAD, PROCEED TO BLOED STREET, OFFLOAD AND LOAD ALL THE WAY.

RETURN ROUTE:

FROM BLOED STREET, LOAD, TURN RIGHT INTO BOOM STREET, PROCEED AND TURN RIGHT INTO PRINSLOO STREET, PROCEED AND TURN RIGHT INOT PRINSLOO STREET, PROCEED AND TURN LEFT INTO WATERMEYER ROAD, PROCEED AND TURN RIGHT INTO PRETORIA ROAD, PROCEED AND TURN LEFT INTO ALWYN STREET, PROCEED AND ENTER NELLMAPIUS TAXI RANK, OFFLOAD AND LOAD ALL THE WAY.

7.1.1.1 NELLMAPIUS MAIN TAXI RANK (Origin), PRETORIA BLOED STREET MAIN TAXI RANK (Destination) -GPTSHMATA1907A1(1000PN10010L00052073)FROM NELLMIPIUS TAXI RANK, LOAD, PROCEED ALWYN STREET,

TURN RIGHT INTO OLD PRETORIA ROAD, PROCEED TRURN RIGHT INTO SILVERTON OAKLAND ROAD, PROCEED TO STORMVOEL ROAD, PROCEED TO MICHAEL BRINK ROAD, PROCEED AND TURN LEFT INTO H.F. VERWOED DRIVE, PROCEED AND TURN RIGHT INTO DOCTOR SAVAGE ROAD, PROCEDD TO BLOED STREET RANK OFFLOAD AND LOAD ALL THE WAY.

RETURN ROUTE:

FROM BLOED STREET TAXI RANK, TURN RIGHT INTO BOOM STREET, PROCEED TO DR SALVAGE ROAD, TURN LEFT INOT VOORTREKKER ROAD, PROCEED TURN RIGHT INTO FREDERIKA STREET, PROCEED AND TURN RIGHT INTO FRATES DRIVE, TURN LEFT INTO MICHAEL BRINK STREET, PROCEED TO STORMVOEL ROAD, PROCEED AND TURN RIGHT INTO SILVERTON AUCKLAND ROAD, PROCEED AND TURN RIGHT INTO PRETORIA ROAD, PROCEED AND TURN LEFT INTO ALWYN ROAD, PROCEED AND ENTER NELLMAPIUS TAXI RANK, OFFLOAD AND LOAD ALL THE WAY.

7.1.1.1 DENNEBOOM STATION MAIN TAXI RANK (Origin), BUFFERZONE/IKAGENG/PHOMOLONG/MAMELODI EXTENSION 6 TEMPORARY ALLOCATED TAXI RANK (Destination) -GPTSHMATA1908(1001MY1000GX00052074)FROM DENNEBOOM STATION MAIN TAXI RANK, LOAD, TURN RIGHT INTO TSAMAYA ROAD PROCEED INTO SERAPENG STREET, PASS MAMELODI DAY HOSPITAL PROCEED ,TURN LEFT INTO MOTIMALENYORA STREET, DROP OFF AND LOAD,PROCEED AND TURN RIGHT INTO POLOMETSI STREET, DROP OFF AND LOAD,TURN RIGHT INTO MOLOKOLOKO STREET DROP OFF AND LOAD ,PROCEED TURN RIGHT INTO HINTER LAND DRIVE,PROCEED AND PASS HANS STRYDOM ROAD, DROP OFF AND LOAD,PROCEED AND CHANGE INTO MOHWELERENG STREET PROCEED UP TO HANS STRYDOM ROAD DROP OFF AND LOAD.

RETURN BACK USING THE SAME ROUTES LOAD.

7.1.1.1 DENNEBOOM STATION MAIN TAXI RANK (Origin), SHELL GARAGE\PHOMOLONG\EXT 6 TEMPORARY ALLOCATED TAXI RANK (Destination) - GPTSHMATA1909(1001MY1000GX00052075)FROM DENNEBOOM STATION MAIN TAXI RANK, LOAD, TURN RIGHT INTO TSAMAYA ROAD PROCEED AND TURN RIGHT INTO HINTER LAND DRIVE PROCEED AND PASS HANS STRYDOM ROAD, DROP OFF AND LOAD,PROCEED AND CHANGE INTO MOHWELERENG STREET PROCEED UP TO HANS STRYDOM ROAD DROP OFF AND LOAD.

RETURN1:

FROM MAHWELERENG TURN LEFT INTO HANS STRYDOM ROAD, PROCEED TURN RIGHT INTO HINTER LAND DRIVE, PROCEED TURN LEFT INTO TSAMAYA ROAD PROCEED TURN LEFT INTO DENNEBOOM MAIN TAXI RANK, DROP OFF AND LOAD.

- 7.1.1.1 DENNEBOOM STATION MAIN TAXI RANK (Origin), LION BRIDGE\MOTIMALENYORA\EXT 4 TEMPORARY ALLOCATED TAXI RANK (Destination) - GPTSHMATA1910(1001MY1001MY00052076)FROM DENNEBOOM STATION MAIN TAXI RANK .TURN RIGHT INTO TSAMAYA ROAD PROCEED AND TURN RIGHT INTO PHIRI STREET PROCEED TURN LEFT INTO HINTER LAND DRIVE PROCEED AND TURN LEFT INTO BROADWAY DRIVE ,PROCEED AND JOIN PHATUDI STREET,PROCEED TURN LEFT INTO TSAMAYA ROAD ,PROCEED NAD TURN LEFT INTO THE DENNEBOOM MAIN TAXI RANK.DROP OFF AND LOAD.
- 7.1.1.1 DENNEBOOM STATION MAIN TAXI RANK (Origin), PHASE 5\RDP\LUSAKA\EXT1\EXT 5 TEMPORARY ALLOACTED TAXI RANK (Destination) - GPTSHMATA1911(1001MY1205RN00052079)FROM DENNEBOOM STATION MAIN TAXI RANK .TURN RIGHT INTO TSAMAYA ROAD PROCEED AND TURN RIGHT INTO SHILOBANE STREET DROP OFF AND LOAD,PROCEED TURN LEFT INTO HANS STRYDOM ROAD,PROCEED AND TURN RIGHT INTO HECTOR PIETERSON DRIVE DROP OFF AND LOAD.

RETURN BACK USING THE SAME ROUTES.

- 7.1.1.1 DENNEBOOM STATION MAIN TAXI RANK (Origin), MAHUBE\EXT10\EXT17 TEMPORARY ALLOCATED TAXI RANK (Destination) - GPTSHMATA1912(1001MY1000NP00052081)FROM DENNEBOOM STATION MAIN TAXI RANK .TURN RIGHT INTO TSAMAYA ROAD PROCEED AND TURN RIGHT INTO MALULEKE STREET, JOIN HANS STRYDOM,TURN LEFT IN TSAMAYA ROAD PROCEED AND TURN LEFT INTO DENNEBOOM STATION MAIN TAXI RANK.
- 7.1.1.1 DENNEBOOM STATION MAIN TAXI RANK (Origin), SANDS\KUBONE TEMPORARY ALLOCATED TAXI RANK (Destination) - GPTSHMATA1914(1001MY138AP600052094)FROM DENNEBOOM STATION MAIN TAXI RANK .TURN LEFT INTO TSAMAYA ROAD ,TURN RIGHT INTO MAKHUBELA STREET,DROP OFF AND LOAD ,JOIN KUBONE STREET,PROCEED INTO H.M PITJE STREET,TURN LEFT INTO TSOMO STREET DROP OFF AND LOAD,PROCEED TO BALEBOGENG CENTRE,DROP OFF AND LOAD.

RETURN BACK USING THE SAME ROUTES.

7.1.1.1 DENNEBOOM STATION MAIN TAXI RANK (Origin), NEW ROAD\B3 TEMPORARY ALLOCATED TAXI RANK (Destination) - GPTSHMATA1915(1001MY13743Y00052095)FROM DENNEBOOM STATION MAIN TAXI RANK LOAD, TURN LEFT INTO TSAMAYA ROAD, TURN RIGHT INTO MAKHUBELA STREET, DROP OFF AND LOAD, TURN LEFT INTO SHABANGU STREET, DROP OFF AND LOAD, TURN RIGHT INTO SIBANDA STREET, DROP OFF AND LOAD, PROCEED AND TURN RIGHT INTO MASEHLE STREET, DROP OFF AND LOAD, TURN RIGHT INTO KUBONE STREET, DROP OFF AND LOAD,

RETURN

FROM KUBONE STREET, PROCEED INTO MAKHUBELA STREET, DROP OFF AND LOAD, PROCEED AND TURN LEFT INTO TSAMAYA ROAD, DROP OFF AND LOAD, TURN RIGHT INTO DENNEBOOM STATION MAIN TAXI RANK.DROP OFF AND LOAD.

7.1.1.1 DENNEBOOM/MAMELODI EAST TAXI RANK (Origin), WATERKLOOF VIA HYPERAMA (INFORMALTAXI RANK) (Destination) - GPTSHMATA1917(1001MY1205O400052097)FROM DENNEBOOM/MAMELODI EAST TAXI RANK LOAD, PROCEED INTO MASAKHANE ROAD, DROP OFF AND LOAD PROCEED AND JOIN WATLOO ROAD, DROP OFF AND LOAD, PROCEED AND JOIN WATER MEYER STREET, DROP OFF AND LOAD, TURN LEFT INTO GLENWOOD ROAD, DROP OFF AND LOAD PROCEED AND TURN RIGHT INTO INGERSOL ROAD DROP OFF AND LOAD, PROCEED AND JOIN LOIS AVENUE DROP OFF AND LOAD, PROCEED STRAIGHT AND TURN RIGHT INTO HYPERAMA SHOPPING CENTRE DROP OFF AND LOAD.

RETURN BACK THE SAME ROUTE TO DENNEBOOM/ MAMELODI EAST TAXI RANK DROP OFF AND LOAD.

7.1.1.1 DENNEBOOM/MAMELODI EAST TAXI RANK (Origin), WATERKLOOF VIA LYNWOOD ROAD (BROOKLYN SHOPPING CENTRE) (Destination) - GPTSHMATA1918(1001MY1205O400052098)FROM DENNEBOOM/MAMELODI EAST TAXI RANK LOAD, PROCEED INTO MASAKHANE ROAD, PROCEED AND JOIN WATLOO ROAD, PROCEED AND JOIN WATER MEYER ROAD DROP OFF AND LOAD, PROCEED AND JOIN LYNBURG STREET DROP OFF AND LOAD, PROCEED AND TURN LEFT INTO GLENWOOD ROAD DROP OFF AND LOAD, TURN RIGHT INTO LYNWOOD ROAD DROP OFF AND LOAD, PROCEED STRAIGHT AND TURN LEFT INTO DUNCAN ROAD DROP OFF AND LOAD, TURN LEFT INTO CROWN STREET DROP OFF AND LOAD, PROCEED AND TURN RIGHT INTO BROOKLYN SHOPPING CENTRE DROP OFF AND LOAD.

RETURN BACK THE SAME ROUTE, DROP OFF AND LOAD.

7.1.1.2 DENNEBOOM/MAMELODI EAST TAXI RANK (Origin), ERASMUS KLOOF TAXI RANK (Destination) -GPTSHMATA1919(1001MY10011Q00052099)FROM DENNEBOOM/MAMELODI EAST TAXI RANK LOAD, PROCEED INTO MASAKHANE ROAD, TURN LEFT INTO SIMON VER MOOTEN ROAD DROP OFF AND LOAD, PROCEED STRAIGHT AND TURN LEFT INTO LYNWOOD ROAD DROP OFF AND LOAD, TURN RIGHT INTO HANS STRYDOM ROAD DROP OFF AND LOAD, PROCEED AND TURN LEFT INTO DELFY STREET DROP OFF AND LOAD, PROCEED AND TURN RIGHT INTO RUBEN STEIN ROAD DROP OFF AND LOAD, PROCEED STRAIGHT INTO ERASMUS KLOOF TAXI RANK DROP OFF AND LOAD.

RETURN BACK THE SAME ROUTE, AND DROPPING OFF AND LOAD.

7.1.1.2 DENNEBOOM/MAMELODI EAST TAXI RANK (Origin), SILVERLAKE TEMORARY ALLOCATED TAXI RANK (Destination) - GPTSHMATA1920(1001MY1000MM00052112)FROM DENNEBOOM/MAMELODI EAST TAXI RANK LOAD, PROCEED AND JOIN MASAKHANE ROAD, PROCEED AND JOIN SIMON VER MOOTEN ROAD DROP OFF AND LOAD, PROCEED AND TURN LEFT INTO LYNWOOD ROAD DROP OFF AND LOAD, PROCEED AND PASS HANSDRIJDOM ROAD, PROCEED STRAIGHT INTO SILVERLAKE TEMPORARY ALLOCATED TAXI RANK DROP OFF AND LOAD.

RETURN

FROM SILVERLAKE TEMPORARY ALLOCATED TAXI RANK LOAD, PROCEED AND JOIN LYNWOOD ROAD, PROCEED STRAIGHT AND TURN RIGHT INTO SIMON VER MOOTEN ROAD DROP OFF AND LOAD, PROCEED AND JOIN ZASAM STREET DROP OFF AND LOAD, PROCEED AND TURN RIGHT INTO MASAKHANE ROAD, PROCEED INTO DENNEBOOM/MAMELODI EAST TAXI RANK.

7.1.1.2 DENNEBOOM/MAMELODI EAST TAXI RANK (Origin), SILVERLAKE TEMORARY ALLOCATED TAXI RANK (Destination) - GPTSHMATA1920A1(1001MY1000MM00052113)FROM DENNEBOOM/MAMELODI EAST TAXI RANK LOAD, PROCEED INTO MASAKHANE ROAD, PROCEED AND JOIN SIMON VER MOOTEN ROAD DROP OFF AND LOAD, PROCEED AND TURN LEFT INTO OLD PRETORIA ROAD DROP OFF AND LOAD, PROCEED AND TURN RIGHT INTO LIBERTAS ROAD DROP OFF AND LOAD, PROCEED AND TURN LEFT INTO STELLENBERG ROAD DROP OFF AND LOAD, PROCEED AND PASS HANSDRIJDOM ROAD, PROCEED INTO TRADE CENTRE DROP

OFF AND LOAD.

RETURN BACK THE SAME ROUTE, DROP OFF AND LOAD.

7.1.1.2 DENNEBOOM/MAMELODI EAST TAXI RANK (Origin), CONSTANTIA PARK TEMPORARY ALLOCATED TAXI RANK (Destination) - GPTSHMATA1921(1001MY1205OE00052114)FROM DENNEBOOM/MAMELODI EAST TAXI RANK LOAD, PROCEED AND JOIN MASAKHANE ROAD, PROCEED AND JOIN SIMON VER MOOTEN ROAD DROP OFF AND LOAD, PROCEED AND TURN RIGHT INTO LYNWOOD ROAD DROP OFF AND LOAD, PROCEED AND TURN LEFT INTO GENERAL LOUIS BOTHA AVENUE DROP OFF AND LOAD, PROCEED STRAIGHT AND TURN LEFT INTO ATTER BURY ROAD DROP OFF AND LOAD, PROCEED TURN RIGHT INTO WINDSOR DRIVE DROP OFF AND LOAD, PROCEED AND TURN RIGHT INTO JAQUELINE STREET DROP OFF AND LOAD, PROCEED TURN LEFT INTO SERENE STREET DROP OFF AND LOAD, PROCEED AND TURN LEFT INTO SERENE STREET DROP OFF AND LOAD, PROCEED AND TURN LEFT INTO SERENE STREET DROP OFF AND LOAD, PROCEED AND TURN LEFT INTO ISIE SMUTS STREET DROP OFF AND LOAD, PROCEED AND TURN LEFT INTO DUVERNOY STREET DROP OFF AND LOAD, PROCEED STRAIGHT INTO CONSTANTIA PARK TEMPORARY ALLOCATED TAXI RANK DROP OFF AND LOAD.

RETURN BACK THE SAME ROUTE, DROP OFF AND LOAD.

- 7.1.1.2 DENNEBOOM/MAMELODI EAST TAXI RANK (Origin), Cullinan (Oak Ave & R513) (Destination) -GPTSH(MATA)1930(1001QA1000Q210120460)FROM DENNEBOOM/ MAMELODI EAST TAXI RANK LOAD, TURN RIGHT INTO TSAMAYA ROAD, PROCEED AND TURN LEFT INTO BAVIAAN ROAD, PROCEED AND RIGHT INTO CULLINAN ROAD, PROCEED STRAIGHT INTO CULLINAN SHOPPING CENTRE DROP OFF AND LOAD, AND RETURN BACK SAME ROUTE TO DENNEBOOM /MAMELODI EAST TAXI RANK.
- 7.1.1.2 DENNEBOOM STATION MAIN TAXI RANK (Origin), NELLMAPIUS\EXT1,2,3,4 (Destination) -GPTSHMATA1916(1001MY1001PO00052312)FROM DENNEBOOM STATION MAIN TAXI RANK .TURN LEFT INTO MASAKHANE ROAD,JOIN SIMON VERMOOTEN ROAD,DROP OFF AND LOAD,TURN LEFT INTO PRETORIA ROAD,TURN LEFT INTO LOV DRIVE AVENUE INTO NELLMAPIUS. DROP OFF AND LOAD.

RETURN BACK THE SAME ROUTES.

7.1.1.2 DENNEBOOM/MAMELODI EAST TAXI RANK (Origin), ELARDUSPARK VIA MORELETA PARK TEMPORARY ALLOCATED TAXI RANK (Destination) - GPTSHMATA1922(1001MY1205MT00052115)FROM DENNEBOOM/MAMELODI EAST TAXI RANK LOAD, PROCEED AND JOIN MASAKHANE ROAD, PROCEED AND JOIN WATLOO ROAD, PROCEED AND JOIN WATER MEYER STREET DROP OFF AND LOAD, PROCEED AND TURN RIGHT INTO CUSSONIA STREET DROP OFF AND LOAD, PROCEED AND TURN LEFT INTO MEIRING NAUDE STREET DROP OFF AND LOAD, PROCEED AND CROSS LYNWOOD ROAD, PROCEED STRAIGHT INTO N1 SOUTH, PROCEED STRIAGHT AND TURN LEFT INTO DELMAS OFF RAMP, TURN RIGHT INTO ELARDUS PARK SHOPPING CENTRE DROP OFF AND LOAD.

RETURN BACK THE SAME ROUTE, DROP OFF AND LOAD.

7.1.1.2 DENNEBOOM/MAMELODI EAST TAXI RANK (Origin), WOODLOANDS/MORELETA EAST TEMPORARY ALLOCATED TAXI RANK (Destination) - GPTSHMATA1923(1001MY1205MW00052116)FROM DENNEBOOM/MAMELODI EAST TAXI RANK LOAD, PROCEED AND JOIN MASAKHANE ROAD, TURN LEFT INTO SIMON VER MOOTEN ROAD DROP OFF AND LOAD, PROCEED AND TURN LEFT INTO OLD PRETORIA ROAD DROP OFF AND LOAD, PROCEED TURN RIGHT INTO LIBERTAS ROAD DROP OFF AND LOAD, PROCEED TURN LEFT INTO STELLENBERG AVENUE DROP OFF AND LOAD, PROCEED AND TURN RIGHT INTO HANS STRYDOM ROAD DROP OFF AND LOAD, PROCEED AND TURN LEFT INTO OLYMPUS DRIVE DROP OFF AND LOAD, PROCEED AND JOIN DEVILLE BOIS MARVIL DRIVE DROP OFF AND LOAD, PROCEED STRAIGHT UPTO OLIVEWOOD CENTRE DROP OFF AND LOAD, PROCEED STRAIGHT UPTO ELARDUS PARK SHOPPING CENTRE DROP OFF AND LOAD.

RETURN BACK THE SAME ROUTE, DROP OFF AND LOAD.

7.1.1.2 DENNEBOOM/MAMELODI EAST TAXI RANK (Origin), ONBEKEND/WELBEKEND TEMPORARY ALLOCATED TAXI RANK (Destination) - GPTSHMATA1924(1001MY1205UD00052118)FROM DENNEBOOM/MAMELODI EAST TAXI RANK LOAD, PROCEED AND JOIN MASAKHANE ROAD, PROCEED AND JOIN SIMON VER MOOTEN ROAD DROP OFF AND LOAD, PROCEED AND TURN LEFT INTO LYWOOD ROAD DROP OFF AND LOAD, PROCEED AND TURN RIGHT INTO HANS STRYDOM ROAD DROP OFF AND LOAD, PROCEED AND TURN LEFT INTO GARSFONTEIN ROAD DROP OFF AND LOAD, PROCEED AND PASS PRETORIA EAST HOSPITAL DROP OFF AND LOAD, PASS WOODLANDS BOULEVARD, MOOIKLOOF, RIETFONTIEN, GROOTFONTEIN, TIERPOORT, PROCEED AND TURN LEFT INTO R25 TO BRONKHORSPRUIT, PROCEED AND TURN LEFT INTO M6(LYNWOOD ROAD) DROP OFF AND LOAD.

RETURN BACK THE SAME ROUTE, DROP OFF AND LOAD.

7.1.1.2 DENNEBOOM/MAMELODI EAST TAXI RANK (Origin), BROOKLYN TAXI RANK (Destination) -GPTSHMATA1925(1001MY1000L300052119)FROM DENNEBOOM/MAMELODI EAST TAXI RANK LOAD, PROCEED AND JOIN MASAKHANE ROAD, PROCEED AND JOIN SIMON VER MOOTEN ROAD DROP OFF AND LOAD, PROCEED AND TURN RIGHT INTO N4, TO PRETORIA, PROCEED AND TURN LEFT INTO GORDON ROAD DROP OFF AND LOAD, PROCEED AND JOIN DUNCAN ROAD DROP OFF AND LOAD, PROCEED UPTO BROOKLYN SHOPPING CENTRE TAXI RANK DROP OFF AND LOAD.

RETURN ROUTE:

FROM BROOKLYN SHOPPING CENTRE TAXI RANK LOAD, PROCEED INTO DUNCAN STREET, PROCEED AND TURN RIGHT INTO LYNWOOD ROAD DROP OFF AND LOAD, PROCEED AND TURN LEFT INTO LYNBURN ROAD DROP OFF AND LOAD, PROCEED TURN RIGHT INTO WATER MEYER STREET DROP OFF AND LOAD, PROCEED AND JOIN WATLOO ROAD, TURN LEFT INTO ZASM ROAD, PROCEED STRAIGHT INTO DENNEBOOM/MAMELODI EAST TAXI RANK.

7.1.1.3 DENNEBOOM/MAMELODI EAST TAXI RANK (Origin), CENTURION TAXI RANK (Destination) -

GPTSHMATA1926(1001MY1001KT00052120)FROM DENNEBOOM/MAMELODI EAST MAIN TAXI RANK, LOAD, PROCEED INTO MASAKHANE ROAD, PROCEED INTO WATLOO ROAD, PROCEED INTO WATERMEYER ROAD, PROCEED AND TURN RIGHT INTO N4 WEST, PROCEED ANDD TURN LEFT INTO N1 SOUTH, PROCEED AND OFFRAMP LEFT INTO JOHN VOSTER DRIVE, PROCEED AND TURN RIGHT INTO LENCHEN AVENUE, TURN LEFT INTO SOUTH STREET, TURN LEFT INTO CENTURION MAIN TAXI RANK, OFFLOAD AND LOAD.

RETURN TRIP.

FROM CENTURION MAIN TAXI RANK, LOAD, TURN RIGHT INTO SOUTH STREET, PROCEED AND TURN RIGHT INTO HEUEEL STREET, PROCEED AND TURN LEFT INTO JOHN VOSTER DRIVE, PROCEED AND TURN LEFT INTO N1 NORTH, PROCEED AND TURN LEFT INTO N4 EAST, PROCEED AND TURN LEFT INTO WATERMEYER ROAD, PROCEED AINTO WATLOO ROAD, TURN LEFT INTO ZASM STREET, PROCEED AND TURN RIGHT INTO MASAKHANE ROAD, PROCEED AND ENTER DENNEBOOM STATION MAIN TAXI RANK, OFFLOAD AND LOAD,

7.1.1.3 DENNEBOOM/MAMELODI EAST TAXI RANK (Origin), MIDRAND/ALEXANDRA/SANDTON CITY (Destination) -GPTSHMATA1927(1001MY1001KO10052121)FROM DENNEBOOM/MAMELODI EAST MAIN TAXI RANK, LOAD, PROCEED INTO MASAKHANE ROAD, PROCEED INTO WATLOO ROAD, PROCEED STRAIGHT INTO WATERMEYER ROAD, PROCEED AND TURN RIGHT INTO N4 WEST, PROCEED AND TURN LEFT N1 SOUTH, PROCEED AND PASS CENTURION, PROCEED TURN LEFT INTO OLD JOHANNESBURG ROAD, PROCEED AND TURN RIGHT INTO BRAKFONTEIN ROAD, PROCEED AND TURN LEFT INTO OLD JOHANNESBURG ROAD, PROCEED AND TURN RIGHT INTO R562 WEST, TURN LEFT INTO NOORDWYK LEYER ROAD, PLROCEED AND TURN LEFT INTO VODACOM BOULEVARD, OFFLOAD ONLY, TURN BACK INTO BOULEVARD ROAD, PROCEED AND TURN LEFT INTO NOORDWYK LEYER ROAD, PROCEED AND TURN LEFT INTO NEW ROAD AVENUE. PROCEED AND TURN RIGHT INTO OLD PRETORIA MAIN ROAD, PROCEED AND TURN LEFT INTO SUID STREET, PROCEED INTO MIDRAND TAXI RANK, OFFLOAD ONLY, TURN RIGHT INTO SUID STREET, TURN LEFT INTO OLD PRETORIA MAIN ROAD, PROCEED AND TURN RIGHT INTO ALLENDALE ROAD, TURN LEFT MI SOUTH, PROCEED AND OFFRAMP LEFT INTO WOODMEAD ROAD, PROCEED AND TURN LEFT INTO WOODMEAD DRIVE, PROCEED AND TURN RIGHT INTO PRETORIA MAIN ROAD, PROCEED AND TURN LEFT INTO WATT AVENUE, PROCEED AND TURN LEFT INTO THIRD AVENUE, PROCEED INTO ALEXANDER MAIN TAXI RANK, OFFLOAD ONLY, PROCEED AND TURN RIGHT INTO THIRD AVENUE, PROCEED AND TURN LEFT INTO OLD PRETORIA MAIN ROAD, PROCEED AND TURN RIGHT INTO M85 (ARTRIGHT DRIVE), PROCEED AND TURN LEFT INTO KATHERINE AVENUE, TURN RIGHT SANDTON CITY MAIN TAXI RANK, OFFLOAD AND LOAD.

RETURN BACK USING SAME ROUTE.

7.1.1.3 DENNEBOOM/MAMELODI EAST TAXI RANK (Origin), HAMMANSKRAAL/KOPANONG MAIN TAXI RANK (Destination) - GPTSHMATA1928(1001MY1001N100052122)FROM DENNEBOOM STATION MAIN TAXI RANK, LOAD, TURN LEFT INTO TSAMAYA ROAD, PROCEED STRAIGHT INTO STORMVOEL STREET, PROCEED AND TURN RIGHT INTO N1 NORTH, PROCEED TURN LEFT AT WALLMANSTHAL OFF RAMP, TURN RIGHT INTO R101 NORTH, PROCEED AND CROSS DOUGLAS ROAD, PROCEED AND TURN LEFT INTO HAMMANSKRAAL/KOPANONG MAIN TAXI RANK.

FROM HAMMANSKRAAL KOPANONG MAIN TAXI RANK, LOAD, TURN RIGHT INTO HERMAN STREET, TURN RIGHT INTO R101, TURN LEFT TOWARDS WALLMANSTHAL ROAD, PROCEED AND TURN RIGHT INTO N1 SOUTH, PROCEED AND TURN LEFT INTO STORMVOEL/MAMELODI OFF RAMP, PROCEED AND TURN LEFT STORMVOEL ROAD, PROCEED AND TURN RIGHT INTO MASAKHANE ROAD, TURN RIGHT INTO ZASM STREET, PROCEE INTO DENNEBOOM MAIN TAXI RANK. OFFLOAD AND LOAD 7.1.1.3 DENNEBOOM STATION MAIN TAXI RANK (Origin), EKANGALA TEMPORARY ALLOCATED TAXI RANK (Destination) - GPTSHMATA1929(1001MY1201D410052123)FROM DENNEBOOM STATION LOAD, TURN RIGHT INTO TSAMAYA ROAD, PROCEED AND TURN LEFT INTO BAVIAAN ROAD,PROCEED AND RIGHT INTO CULLINAN ROAD, PROCEED AND PASS CULLINAN SHOPPING CENTRE, PROCEED AND TURN LEFT INTO BRONKORSPRUIT ROAD, PROCEED AND TURN RIGHT INTO EKANGALA TAXI RANK, OFFLOAD AND LOAD.

RETURN SAME ROUTE

7.1.1.3 DENNEBOOM/MAMELODI EAST TAXI RANK (Origin), WONDERBOOM STATION/WONDERPARK/ROSSLYN (Destination) - GPTSHMATA1931(1001MY1000N800052124)FROM DENNEBOOM/MAMELODI EAST TAXI RANK LOAD, INTO TSAMAYA ROAD PROCEED AND JOIN STORMVOEL PROCEED TURN RIGHT INTO N1 TO PIETERSBURG PROCEED TURN LEFT INTO ZAMBESI DRIVE PROCEED PASS KOLONADE, SINOVILLE PROCEED AND TURN RIGHT INTO LAVENDER ROAD, TURN LEFT INTO ONDERSTEPOORT ROAD TURN LEFT INTO M1 TO PRETORIA PROCEED UPTO WONDERBOOM STATION DROP OFF AND LOAD, TURN RIGHT INTO RACHEL DE BEER STREET PROCEED PASS THERESA PARK DROP OFF, PROCEED ON RACHEL DE BEER, PROCEED AND JOIN BRITS ROAD, CROSS OVER (R80) MABOPANE HIGHWAY TURN RIGHT INTO HEINRICH AVENUE TURN RIGHT INTO WONDERPARK SHOPPING CENTRE DROP OFF AND LOAD, FROM WONDERPARK SHOPPING CENTRE TURN LEFT INTO HEINRICH AVENUE TURN LEFT INTO R80 MABOPANE HIGHWAY PROCEED UNTIL AT ROSSLYN OFF RAMP TURN LEFT INTO BRITS ROAD PROCEED AND JOIN ROSSLYN ROAD INTO ROSSLYN SHOPPING CENTRE DROP OFF AND LOAD,

RETURN BACK SAME ROUTE TO WONDERBOOM STATION, TURN RIGHT INTO ONDERSTEPOORT ROAD PROCEED AND TURN RIGHT INTO LAVENDER ROAD PROCEED AND TURN LEFT INTO ZAMBESI ROAD PROCEED, PASS SINOVILLE, PASS KOLONADE PROCEED AND TURN RIGHT INTO N1 SOUTH PROCEED AND TURN LEFT INTO STORNVOEL / MAMELODI OFF RAMP PROCEED AND TURN LEFT STORMVOEL ROAD TURN RIGHT INTO MASAKHANE ROAD TURN RIGHT INTO ZASM STREET, TURN RIGHT INTO DENNEBOOM STATION DROP OFF.

7.1.1.3 DENNEBOOM/MAMELODI EAST TAXI RANK (Origin), WONDERBOOM STATION/WONDERPARK/ROSSLYN (Destination) - GPTSHMATA1931A1(1001MY1000N900052125)FROM DENNEBOOM/MAMELODI EAST TAXI RANK LOAD, INTO TSAMAYA ROAD PROCEED AND JOIN STORMVOEL PROCEED TURN RIGHT INTO N1 TO PIETERSBURG PROCEED TURN LEFT INTO ZAMBESI DRIVE PROCEED PASS KOLONADE, SINOVILLE PROCEED AND TURN RIGHT INTO LAVENDER ROAD, TURN LEFT INTO ONDERSTEPOORT, PROCEED AND PASS AKASIA, PROCEED AND JOIN BRITS ROAD PROCEED AND JOIN ROSSELYN ROAD, PROCEED STRAIGHT INTO ROSSLYN TAXI RANK DROP OFF AND LOAD.

RETURN BACK THE SAME ROUTE. DROP OFF AND LOAD.

7.1.1.3 DENNEBOOM/MAMELODI EAST TAXI RANK (Origin), TEMBISA OAKMOOR TAXI RANK (Destination) -GPTSHMATA1932(1001MY1001MK10052126)FROM DENNEBOOM/MAMELODI EAST TAXI RANK LOAD, PROCEED AND JOIN MASAKHANE ROAD, PROCEED AND JOIN WATLOO ROAD, PROCEED AND JOIN WATER MEYER ROAD, TURN RIGHT INTO N4 WEST, PROCEED AND TURN LEFT INTO N1 SOUTH, PROCEED TURN LEFT INTO JAN SMUTS OFF RAMP (R21) PROCEED AND TURN LEFT INTO OLIFANTSFONTEIN OFF RAMP, TURN RIGHT OLD KEMPTON PARK ROAD DROP OFF, PROCEED STRAIGHT AND TURN LEFT INTO OLD KEMPTON PARK DROP OFF ROAD, TURN RIGHT INTO TEMBISA SOUTH ROAD DROP OFF, PROCEED AND TURN LEFT INTO BRIAN MAZIBUKO STREET DROP OFF, PROCEED STRAIGHT INTO TEMBISA OAKMOOR TAXI RANK DROP OFF AND LOAD.

RETURN BACK THE SAME ROUTE.

7.1.1.3 DENNEBOOM/MAMELODI EAST TAXI RANK (Origin), TEMBISA OAKMOOR TAXI RANK (Destination) -GPTSHMATA1932A1(1001MY1001MK10052127)FROM DENNEBOOM/MAMELODI EAST TAXI RANK LOAD, PROCEED AND JOIN MASAKHANE ROAD, PROCEED AND JOIN WATLOO ROAD, PROCEED AND JOIN WATER MEYER ROAD, TURN RIGHT INTO N4 WEST, PROCEED AND TURN LEFT INTO N1 SOUTH, PROCEED TURN LEFT INTO BOTHA AVENUE, DROP OFF AT IRENE STATION, PROCEED AND JOIN IRENE ROAD, PROCEED STRAIGHT UNTIL AT OLIFANTS FONTEIN ROAD DROP OFF, PROCEED AND PASS TEMBISA HOSPITAL DROP OFF, PROCEED AND JOIN BRIAN MAZIBUKO STREET, PROCEED STRAIGHT INTO TEMBISA OAKMOOR TAXI RANK DROP OFF AND LOAD.

RETURN BACK THE SAME ROUTE.

7.1.1.3 DENNEBOOM STATION MAIN TAXI RANK (Origin), PRETORIA BLOED STREET MAIN TAXI RANK (Destination) -GPTSHMATA1901(1001MY1001OL00052037)FROM DENNEBOOM/MAMELODI EAST TAXI RANK, LOAD, TURN LEFT INTO TSAMAYA ROAD, PROCEED TO WATLOO ROAD, TURN RIGHT INTO OLD PRETORIA ROAD,

PROCEED INTO CHURCH STREET, PROCEED AND TURN LEFT INTO PRINSLOO STREET, TURN RIGHT INTO PRETORIUS STREET, TURN RIGHT INTO VANDER WALT STREET, PROCEED AND TURN RIGHT INTO BLOED STREET TAXI RANK, OFFLOAD AND LOAD. OFFLOAD AND LOAD ALL THE WAY.

RETURN ROUTE:

FROM BLOED STREET MAIN TAXI RANK, LOAD, TURN RIGHT INTO PRINSLOO STREET, PROCEED AND TURN LEFT INTO VERMELEUN STREET, PROCEED INTO CHURCH STREET, PROCEED TO OLD PRETORIA ROAD, PROCEED AND TURN LEFT INTO WATLOO ROAD, TURN INTO ZASM STREET, TURN INTO MASAKHANE ROAD, PROCEED AND ENTER DENNEBOOM/ MAMELODI EAST TAXI RANK, OFFLOAD AND LOAD ALL THE WAY.

7.1.1.3 DENNEBOOM\MAMELODI MAIN TAXI RANK (Origin), PRETORIA CBD (Destination) -GPTSHMATA1901A1(1001MY1001OL00052038)ALTERNATIVE 1. FROM DENNEBOOM STATION MAIN TAXI RANK, PROCEED AND JOIN PRETORIUS STREET, COLBAYN, PROCEED AND TURN LEFT INTO HEMILTON ROAD, TURN RIGHT IN EASLYN STREET, PROCEED TO SUNNYSIDE, JOIN SKINNER STREET, TURN RIGHT VAN DER WALT STRET, PROCEED INTO BLOED STREET, PROCEED TO BLOED STREET MAIN TAXI RANK, OFFLOAD ONLY,

RETURN ROUTE:

FROM BLOED STREET MAIN TAXI RANK, TURN RIGHT INTO BOOM STREET, TURN RIGHT INTO PRINSLOO STREET, LOAD, PROCEED AND TURN LEFT INTO SCHOEMAN STREET, PROCEED STRAIGHT INTO N4 EAST, TURN LEFT INTO WATERMEYER STREET, PROCEED STRAIGHT INTO WATLOO ROAD, PROCEED AND TURN LEFT INTO ZASM STREET, PROCEED AND TURN RIGHT INTO MASAKHANE STREET, PROCEED AND ENTER DENNEBOOM STATION MAIN TAXI RANK. OFFLOAD AND LOAD.

7.1.1.4 DENNEBOOM STATION MAIN TAXI RANK (Origin), BOSMAN STATION TAXI RANK (Destination) -GPTSHMATA1902(1001MY1001K100052041)FROM DENNEBOOM STATION MAIN TAXI RANK, LOAD, PROCEED STRAIGHT INTO MASAKHANE ROAD, PROCEED STRAIGHT INTO WATLOO ROAD, PROCEED STRAIGHT INTO WATERMEYER ROAD, PROCEED AND TURN RIGHT INTO N4 WEST, PROCEED STRAIGHT INTO PRETORIUS STREET, PROCEED AND TURN LEFT INTO GORDON ROAD, LOAD AND OFFLOAD, PROCEED AND TURN RIGHT INTO DUNCAN STREET, OFFLOAD ONLY, PROCEED AND TURN RIGHT INTO LYNWOOD ROAD, LOAD AND OFFLOAD, PROCEED AND TURN RIGHT INTO PARK STREET, OFFLOAD, PROCEED AND PASS LOFTUS STADIUM, PROCEED AND TURN LEFT INTO ANDRIES STREET OFFLOAD PROCEED AND TURN RIGHT INTO BOSMAN STATION MAIN TAXI RANK, LOAD AND OFFLOAD.

RETURN USING SAME ROUTE:

- 7.1.1.4 DENNEBOOM STATION MAIN TAXI RANK (Origin), Ga-Kgapane (Duiwelskloof) (Destination) -GPTSH(MATA)1939(1001MY1208Q810278267)DENNEBOOM /MAMELODI EAST TAXI RANK. GA-KGAPANE MAIN TAXI RANK FROM DENNEBOOM/MAMELODI EAST TAXI RANK, LOAD, TURN LEFT INTO TSAMAYA ROAD, PROCEED STRAIGHT AND JOIN STORMVOEL ROAD, TURN RIGHT INTO N1 NORTH, OFFRAMP INTO TZANEEN ROAD, PROCEED AND PASS PIETERSBURG, TURN RIGHT INTO SOLOMON DALE ROAD, PROCEED AND PASS MOEKETSI RAILWAY STATION, JOIN DUIWELKLOOF ROAD, TURN LEFT INTO MODJADJI DRIVE , TURN LEFT INTO GA-KGAPANE MAIN TAXI RANK. OFF-LOAD AND LOAD. RETURN BACK SAME ROUTE TO DENNEBOOM /MAMELODI EAST TAXI RANK.
- 7.1.1.4 DENNEBOOM STATION MAIN TAXI RANK (Origin), DENNILTON MAIN TAXI RANK* (Destination) -GPSTH(MATA)1933 (1001MY10020G00170533)FROM DENNEBOOM/ MAMELODI EAST TAXI RANK LOAD, TURN RIGHT INTO TSAMAYA ROAD, PROCEED AND TURN LEFT INTO BAVIAAN ROAD, PROCEED STRAIGHT AND JOIN MOLOTO, PROCEED AND PASS MOLOTO VILLAGE, PROCEED AND TURN LEFT INTO KWAMHLANGA TAXI RANK, OFF LOAD AND RETURN BACK TO MOLOTO ROAD, PROCEED AND TURN RIGHT INTO DENNILTON ROAD, PROCEED AND OFFF LOAD AT MOTHETSI SHOPPING CENTER, PHILADELPHIA HOSPITAL, TURN RIGHT INTO VERINA ROAD, TURN LEFT INTO DENNILTON TAXI RANK, OFFLOAD AND LOAD.

RETURN BACK SAME ROUTE TO DENNEBOOM /MAMELODI EAST TAXI RANK.

7.1.1.4 DENNEBOOM\MAMELODI MAIN TAXI RANK (Origin), CENTURION TAXI RANK (Destination) -GPTSH(MATA)1935(1001P91001KT00170561)ALTERNATIVE: From N1 turn left into Rigel Avenue, turn right into Rigel Avenue proceed straight and turn left into Nepture street proceed and turn left into Orion street and turn right into Muskejaad street proceed turn right into Cliff street proceed into Skilpal street proceed and turn left into Elephant street proceed and turn left into Cliff street. Proceed and off rand into Delmas Road turn right into Hans strydom proceed and join M10 Sunderland Ridge turn left

Proceed and off rand into Delmas Road turn right into Hans strydom proceed and join M10 Sunderland Ridge turn left into Kruger Avenue turn right into Hofmeyer turn left into Botha Avenue proceed and turn right into M19 Cantonment Road.

Proceed and join Rabie proceed and turn left into Jean Avenue proceed and turn right into Hendrick Verwoed Avenue. Proceed and turn left into Embarkment road proceed and turn right into Gordon Hood and turn left into Heuwel Avenue proceed and turn right into Mike Crawford street proceed into Centurion taxi rank. RETURN ROUTE FROM CENTURION TO MAMELODI

Nellmapius to John Voster.

From Centurion main taxi rank proceed and turn right into South street proceed and turn right into Heuwel street proceed

and turn left into John Voster proceed and turn left into Nellmapius road proceed straight pass R21 proceed and turn left into Delmas Road proceed and turn right into N1 north proceed and join N4 proceed and turn left into Water Meyer proceed and join Watloo Road proceed and turn right into Tsamaya Road, proceed and turn right into Denneboom main taxi rank.

7.1.1.4 Silverton (Old Pretoria Rd) (Origin), EASTLYN PLAZA MAIN TAXI RANK (Destination) -

GPTSH(MATA)1936(1000PH1001TZ00170565)From Silverton station on Moreleta street proceed straight towards west turn right into Dykor street proceed straight, turn left into Stormvoel street proceed straight turn right into Malgas road and turn left into East Lynn taxi rank. Drop off and load all the way.

B. From Silverton station on Moreleta street towards west proceed straight turn right into Cresswell street proceed turn left into koedoespoort street proceed straight into Baviaanspoort road and turn left into Malgas street and turn left into East Lynn taxi tank. Drop off and load all the way.

7.1.1.4 Silverton (Old Pretoria Rd) (Origin), Silverton (Old Pretoria Rd) (Destination) -GPTSH(MATA)1937(1000PH1000PH00170570)FROM SILVERTON RAILWAY STATION TO AROUND SILVERTON AREA

From Silverton station on Moreleta street towards west proceed straight turn left into Cresswell street proceed turn right into Pretoria Road proceed straight turn left into Cussonia street proceed straight turn left into Onida street proceed join Fakkel street proceed straight turn left into Moreleta street to Silverton station load and off load. Drop off and load all the way.

B. From Silverton station on Moreleta street toward west into Dykor street proceed straight turn left into Pretoria street proceed and turn right into Fakkel street proceed and turn left into President street proceed straight turn left into Van wyk street proceed straight turn left into Jansmyn street proceed and turn right into Fountain street proceed turn left into Moreleta street. Proceed up to Silverton station informal taxi rank, drop off and load all the way.

7.1.1.4 DENNEBOOM\MAMELODI MAIN TAXI RANK (Origin), DE LA REY (Lyttleton Manor) (Destination) -GPTSH(MATA)1938(1001P91372YD00170574)ALTERNATIVE

From Denneboom – Simon Ver Mooten turn left proceed – drop and load on corner Hans Strydom (M10) and R104 (Bronkhorstpruit) proceed straight drop and load into Mooiplaas A.H. proceed into Pienaarspoort A.H. area drop and load proceed and turn right on R515 (R25) Kempton park.

Proceed into Bapsfontein A.H. Road. Proceed drop & load in Donkerhoek A.H. area proceed drop/load in Boschkop A.H. area proceed drop/load in Kanana informal settlement area.

Proceed and turn left into R25 drop/load on Rietfontein A.H. area proceed drop/load in Dorstfontein A.H. area proceed drop/load in Vaalbank A.H. area. Proceed and turn left into Dela Ray street proceed turn right into Lamhan street informal taxi rank.

Return the same route drop off and load all the way.

RETURN ROUTE

From Onbekend informal taxi rank proceed straight on R25 Bronkhorstpruit Road proceed and pass corner M6 and R25 informal taxi rank proceed on R25 north and turn left into R515 (R25) proceed and turn left into R104 proceed and turn right into Hans Strydom proceed into Mamelodi East taxi rank drop off and load all the way.

7.1.1.4 MAMELODI EAST TEMPORARY ALLOCATED TAXI RANK (Origin), ROSSLYN MAIN TAXI RANK (Destination) -GPTSH(MATA)1931A1(10024D1001Q600170903)From Mamelodi East informal Taxi Rank join Baviaan Road proceed and turn left into Zambezi/ cullinan Road proceed, drop and load at Baviaanspoort, kameeldrift, Zambezi Shopping mall, kolonade, Sinoville proceed and turn right into Lavender road, turn left into Onderstepoort, proceed and pass Akasia proceed and join Brits Road proceed and join Rosslyn road proceed and turn left into Rosslyn Shopping Centre proceed and turn left into Rosslyn Taxi Rank drop and load all the way.

7.1.1.4 DENNEBOOM/MAMELODI EAST TAXI RANK (Origin), SOSHANGUVE (SOSHANGUVE) (Destination) -

GPTSH(MATA)1936A(1001QA1000MW00170899)From Denneboom Taxi Rank in Mamelodi via Stormvoel Road into N1 High way join to Bakwena Platinum Road- join Mabopane High Way (R80) – join Commissioner Street- proceed and turn right into Buitekant Street – proceed and turn left into Rietgat Taxi Rank and back to Mamelodi using the same route off loading only.

From Rietgat Taxi rank in Soshanguve- turn right into Buitekant Street- proceed into Commissioner Street – join Mabopane High Way (R80) join Bakwena Platinum Road join N1 High Way into Stormvoel Road turn right into Denneboom Taxi rank off loading only and return back to Soshanguve using the same route. ALTERNATIVE ROUTE

From Denneboom Taxi Rank in Mamelodi turn left into Stormvoel road, proceed with Stormvoel road, turn right into N1 Pietersburg High Way proceed and turn left into Walmanstal R163 road proceed and turn right into Hammanskraal R101 road, turn right into Rooival R101 road proceed and turn right into Soutpans M35 road, proceed and turn left into Soshanguve road and turn right into Commissioner road proceed and turn right into Buitekant Street proceed and turn left into Rietgat Taxi Rank in Soshanguve and return using the same route(back to denneboom taxi rank) in Mamelodi.

1) AOGPGP0127964	2) ZENHLE ZONKE TRADING AND	3)	804 STAND, SC	SHANGUVE A,	TSHWANE, 0152
4	PROJECTS (PTY) LTD 2013/116352/0	7	Soshanguve Ta	xi Owners Assoc	ciation
not available	New OL	5)	1 x 15 (Seating)		
6)		Ga	zette Number:	GPGTSHW928	5 (22 Aug 2019)

- 7.1.) Proposed List of Routes
- 7.1.1.) Minibus taxi-type service
- 7.1.1.1. SOSHANGUVE TRANSFER TEMPORARY TAXI RANK (Origin), WINTERVELD CHECKERS SHOPPING CENTRE (Destination) - GPTSHSOTOA3602(10010M12056F00052053)FROM SOSHANGUVE TRANSFER TEMPORARY TAXI RANK, LOAD, PROCEED STRAIGHT INTO COMMISSIONER STREET, OFFLOAD AND LOAD, PROCEED TO WALTER, OFFLOAD AND LOAD,PROCEED ALONG BLOCK E AND LEWATE POLICE STATION, OFFLOAD AND LOAD, PROCEED TO MAGATOE, OFFLOAD AND LOAD, PROCEED INTO CHECKERS SHOPPING CENTRE, OFFLOAD AND LOAD.

RETURN BACK USING THE SAME ROUTE.

7.1.1.2. SOSHANGUVE RIETGAT MAIN TAXI RANK (Origin), GA-RANKUWA GEORGE MUKHARI HOSPITAL TAXI RANK (Destination) - GPTSHSOTOA3603(1000MW1000MP00051941)FROM SOSHANGUVE TRANSFER TAXI RANK, LOAD, PROCEED INTO COMMISSIONER STREET, PASS BUITEKANT STREET, PROCEED AND TURN LEFT AT WALTER'S GARAGE, LOAD AND OFFLOAD ALL THE WAY, TURN LEFT INTO LOVEDAY STREET, TURN RIGHT IN BETWEEN BLOCK C AND UX, PROCEED AND TURN LEFT INTO LUCAS MANGOPE HIGHWAY, PROCEED STRAIGHT INTO ZONE 16, PROCEED AND TURN LEFT INTO ZONE 1, TURN LEFT INTO GA-RANKUWA GEORGE MUKHARI HOSPITAL TAXI RANK, OFFLOAD AND LOAD.

RETURN BACK USING THE SAME ROUTE.....UP UNTIL SOSHANGUVE TRANSFER TEMPORARY TAXI RANK.

7.1.1.3. SOSHANGUVE RIETGAT MAIN TAXI RANK (Origin), GA-RANKUWA GEORGE MUKHARI HOSPITAL TAXI RANK (Destination) - GPTSHSOTOA3604(1000MW1000MP00051942)FROM SOSHANGUVE TRANSFER TAXI RANK, LOAD, TURN RIGHT INTO BUITEKANT STREET,TURN RIGHT INTO RUTH FIRST STREET, LEFT INTO M17, PROCEED STRAIGHT BETWEEN BLOCK TT AND EXT 1, PASS M20, PROCEED STRAIGHT BETWEEN EXT 8 AND 11, AND FUTURE EXT 15, OFFLOAD AND LOAD ALL THE WAY, TURN RIGHT INTO GA-RANKUWA/ GEORGE MUKHARI HOSPITAL TAXI RANK, OFFLOAD AND LOAD.

RETURN BACK THE SAME ROUTE ... UP UNTIL SOSHANGUVE RIETGAT MAIN TAXI RANK.

7.1.1.4. SOSHANGUVE RIETGAT MAIN TAXI RANK (Origin), PRETORIA BLOED STREET MAIN TAXI RANK (Destination) -GPTSHSOTOA3601(1000MW1001FJ00051943)FROM SOSHANGUVE RIETGART MAIN TAXI RANK, LOAD, TURN RIGHT INTO BUITEKANT STREET, PROCEED AND TURN LEFT INTO COMMISSIONER STREET, LOAD, PROCEED INTO R80, PROCEED AND WONDERPARK SHOPPING COMPLEX, PROCEED AND TURN RIGHT INTO D.F MALAN ROAD, LOAD AND OFFLOD, TURN LEFT INTO BOOM STREET, LOAD AND OFFLOAD, PROCEED AND TURN RIGHT INTO SCHUBBART STREET, LOAD AND OFFLOAD, TURN LEFT INTO VERMUELEN STREET, OFFLOAD AND LOAD, TURN LEFT INTO DU TOIT STREET, OFFLOAD AND LOAD, TURN RIGHT INTO BLOED STREET MAIN TAXI RANK. DROP OFF AND LOAD.

RETURN ROUTE

FROM PRETORIA BLOED STREET MAIN TAXI RANK, LOAD, TURN RIGHT INTO BLOED STREET, RIGHT INTO D.F. MALAN, PROCEED ON THE SAME ROUTE AS TAKEN ON FORWARD JOURNEY.

7.1.1.5. SOSHANGUVE RIETGAT MAIN TAXI RANK (Origin), PRETORIA BLOED STREET MAIN TAXI RANK (Destination) -GPTSHSOTOA3601A4(1000MW1001MX00051945)FROM SOSHANGUVE REIGART MAIN TAXI RANK, LOAD, TURN LEFT INTO BUITEKANT STREET, PROCEED TO BLOCK BB, OFF LOAD AND LOAD, PROCEED TO BLOCK FF, LOAD AND OFF LOAD, PROCEED TO BLOCK NN, OFFLOAD AND LOAD, PROCEED TO BLOCK GG AND LL, OFFLOAD AND LOAD, PROCEED AND PASS MANGOPE HIGHWAY, PROCEED TO BLOCK JJ AND HH, LOAD AND OFFLOAD, PROCEED STRAIGHT BETWEEN APLA AND BLOCK HH, OFFLOAD AND LOAD, PROCEED STRAIGHT ALONGSIDE BLOCK HH AND ACA JOE, OFFLOAD AND LOAD, PROCEED TO KOPANONG POLICE STATION, OFFLOAD AND LOAD, PROCEED STRAIGHT ALONG BLOCK GG, OFFLOAD AND LOAD, PROCEED ALONG BLOCK FF, OFFLOAD AND LOAD, PROCEED ALONG BLOCK BB AND BLOCK DD, OFFLOAD AND LOAD, PROCEED STRAIGHT BETWEEN BLOCK AA AND CC, OFFLOAD AND LOAD, PROCEED TO BLOCK G AND F, OFFLOAD AND LOAD, PROCEED BETWEEN BLOCK F ND H, OFFLOAD AND LOAD, TURN LEFT INTO TOTAL GARAGE, OFF LOAD AND LOAD, TURN LEFT INTO COMMISSIONER STREET, OFFLOAD AND LOAD, PROCEED TO TRANSFER TAXI RANK . OFFLOAD AND LOAD, TURN RIGHT INTO R80, PROCEED AND PASS WONDERPARK SHOPPING COMPLEX, PROCEED AND TURN RIGHT INTO D.F MALAN ROAD, LOAD AND OFFLOD, TURN LEFT INTO BOOM STREET, LOAD AND OFFLOAD, PROCEED AND TURN RIGHT INTO SCHUBBART STREET, LOAD AND OFFLOAD, TURN LEFT INTO VERMUELEN STREET, OFFLOAD AND LOAD, PROCEED STRAIGHT AND TURN LEFT INTO BEATRICE STREET, OFFLOAD AND LOAD, TURN LEFT INTO SOUTSPANBERG ROAD, OFFLOAD AND LOAD, PROCEED INTO DR SALVAGE ROAD, TURN RIGHT INTO BLOED STREET, PROCEED AND TURN RIGHT INTO PRETORIA BLOED STREET MAIN TAXI RANK OFF LOAD AND LOAD.

RETURN ROUTE:

FROM PRETORIA BLOED STREETMAIN TAXI RANK, LOAD, TURN RIGHT INTO BLOED STREET, PROCEED AND TURN RIGHT INTO DF MALAN DRIVE, PROCEED ON SAME ROUTE AS TAKEN WHEN COMING, UP TO RIETGAT TAXI RANK.

7.1.1.6. SOSHANGUVE RIETGAT MAIN TAXI RANK (Origin), PRETORIA BLOED STREET MAIN TAXI RANK (Destination) -GPTSHSOTOA3601A1(1000MW1001MX00051946)ALTERNATIVE ROUTE:A1

FROM MABOPANE STATION REITGART TAXI RANK, LOAD, TURN LEFT INTO BUITEKANT STREET, TURN RIGHT INTO MASHAMAITE FOURWAY STOP, PROCEED TO BLOCK BB AND FF, LOAD AND OFFLOAD, PROCEED TO BLOCK KK, LOAD AND OFFLOAD, TURN LEFT INTO SOUTPAN ROAD,LOAD AND OFFLOAD, PROCEED AND TURN RIGHT INTO SOSHANGUVE BLOCK T, LOAD AND OFFLOAD, PROCEED TO BLOCK V, LOAD AND OFFLOAD, TURN RIGHT INTO LUCAS MANGOPE HIGHWAY, TURN LEFT INTO BLOCK V AND BLOCK S, PROCEED STRAIGHT BETWEEN BLOCK X AND BLOCK R, LOAD AND OFFLOAD, PROCEED TO BLOCK Y AND BLOCK P, LOAD AND OFFLOAD, TURN RIGHT BETWEEN BLOCK R, LOAD AND OFFLOAD, PROCEED TO BLOCK Y AND BLOCK P, LOAD AND OFFLOAD, TURN RIGHT BETWEEN BLOCK MM AND BLOCK P, LOAD AND OFFLOAD, TURN LEFT INTO M35 (SOUTPAN ROAD), LOAD AND OFFLOAD, PROCEED AND TURN LEFT INTO R566, LOAD AND OFFLOAD, TURN RIGHT INTO LAVENDER STREET, LOAD AND OFFLOAD, TURN LEFT INTO VOORTREKKER STREET, LOAD AND OFFLOAD, TURN RIGHT INTO DOCTOR SAVAGE ROAD, OFFLOAD AND LOAD, TURN RIGHT INTO PRETORIA BLOED STREET MAIN TAXI RANK. LOAD AND OFFLOAD.

RETURN ROUTE

FROM BLOED STREET MAIN TAXI RANK. LOAD, TURN RIGHT INTO BLOED STREET, TURN RIGHT INTO VAN DER WALT STREET, TURN RIGHT INTO BOOM STREET, TURN LEFT INTO DOCTOR SAVAGE STREET, CONTINUE ON SAME ROUTE AS TAKEN WHEN COMING LOADING AND OFFLOADING FROM THIS POINT.

7.1.1.7. SOSHANGUVE RIETGAT MAIN TAXI RANK (Origin), PRETORIA BLOED STREET MAIN TAXI RANK (Destination) -GPTSHSOTOA3601A3(1000MW1001MX00051947)ALTERNATIVE ROUTE: A3 FROM SOSHANGUVE RIETGAT MAIN TAXI RANK, LOAD, TURN RIGHT INTO BUITEKANT STREET, PROCEED AND PASS COMMISSIONER STREET, TURN RIGHT INTO RUTH FIRST STREET, OFFLOAD AND LOAD, TURN LEFT INTO M17, OFFLOAD AND LOAD, PROCEED AND TURN LEFT INTO M20, PROCEED TO BLOCK XX, LOAD AND OFFLOAD, AND TURN LEFT INTO R80, PROCEED AND TURN LEFT INTO BREMMER STREET, OFFLOAD ONLY, TURN LEFT INTO WILHELEM STREET, OFFLOAD ONLY, TURN LEFT INTO CLEREMONT STREET, OFFLOAD ONLY, TURN RIGHT INTO MOET STREET, OFFLOAD, TURN RIGHT INTO D.F MALAN STREET, OFFLOAD, TURN LEFT INTO BOOM STREET, OFFLOAD AND LOAD, PROCEED AND TURN RIGHT INTO BLOE STREET, PROCEED AND TURN RIGHT INTO BLOED STREET MAIN TAXI RANK, OFFLOAD AND LOAD.

RETURN ROUTE:

FORM PRETORIA BLOED STREET MAIN TAXI RANK, LOAD, TURN RIGHT INTO BLOED STREET, TURN RIGHT INTO D.F MALAN STREET,.....PROCEED ON THE SOME ROUTE AS TAKEN WHEN COMING, UP UNTIL SOSHANGUVE REITGAT MAIN TAXI RANK,

7.1.1.8. SOSHANGUVE RIETGAT MAIN TAXI RANK (Origin), PRETORIA BLOED STREET MAIN TAXI RANK (Destination) -GPTSHSOTOA3601A2(1000MW1001MX00051948)ALTERNATIVE ROUTE A2: FROM SOSHANGUVE RIETGAT MAIN TAXI RANK, LOAD, TURN RIGHT INTO BUITEKANT STREET, PROCEED AND PASS COMMISSIONER STREET, PROCEED ALONG SIDE BLOCK M, OFFLOAD AND LOAD, TURN RIGHT INTO RUTH FIRST, OFFLOAD AND LOAD, TURN LEFT INTO M17 CENTRAL HOUSE ROAD, OFF LOAD AND LOAD, PROCEEDAND TURN LEFT INTO M20 BETWEEN EXT.8 AND 3, PROCEED AND TURN RIGHT INTO M20, BETWEEN EXT.4,5, AND 9, PROCEED STRAIGHT INTO ROSSLYN, PASS R566 INTO DOREEN STREET, OFFLOAD AND LOAD, TURN LEFT INTO FIRST ROAD, TURN RIGHT INTO HENDRICH STREET, PROCEED AND ENTER WONERPARK SHOPPING COMPLEX, OFFLOAD AND LOAD, TURN LEFT INTO HENDRICH STREET, PROCEED AND TURN LEFT INTO R513, PROCEED STRAIGHT INTO PRETORIA NORTH, OFFLOAD AND LOAD, TURN LEFT DAN DE WIT NEL, OFFLOAD AND LOAD, TURN RIGHT INTO GERT MARITZ STREET, LOAD AND OFFLOAD, TURN LEFT INTO EMILY HOPHOUSE STREET, TURN RIGHT PRETORIA NORTH SHOPRITE CHECKERS TEMPORARY ALLOCATED TAXI RANK, OFFLOAD AND LOAD, TURN LEFT INTO FERT MARITZ STREET, TURN RIGHT INTO KOOS DE LA REY STREET, OFFLOAD AND LOAD, TURN LEFT INTO RACHEL DE BEER, PROCEED STRAIGHT INTO WONDERBOOM INFORMAL TAXI RANK, DROP OFF AND LOAD, PROCEED INTO PAUL KRUGER STREET, TURN LEFT INTO BOOM STREET, OFFLOAD ONLY, TURN RIGHT INTO ADRIES STREET, OFFLOAD ONLY, LEFT INTO VERMUELEN, OFFFLOAD ONLY, TURN LEFT INTO VAN DER WALT STREET, OFFLOAD ONLY, TURN RIGHT INTO BOOM STREET, OFFLOAD ONLY, TURN RIGHT INTO BLOED STREET, PROCEED AND TURN RIGHT INTO BLOED STREET TAXI RANK, OFFLOAD AND LOAD,

RETURN ROUTE:

FROM BLOED STREET MAIN TAXI RANK, LOAD, TURN RIGHT INTO BLOED STREET, TURN RIGHT INTO PAUL KRUGER STREET, PROCEED ON SAME ROUTE AS TAKEN WHEN COMING, UP UNTIL SOSHANGUVE REITGAT MAIN TAXI RANK.

7.1.1.9. SOSHANGUVE RIETGAT MAIN TAXI RANK (Origin), WONDERPARK SHOPPING COMPLEX TAXI RANK (Destination) - GPTSH(SOTOA)3607.A1(1001OK1001UM00055570)FROM SOSHANGUVE RIETGAT MAIN TAXI RANK, LOAD, TURN RIGHT INTO BUITEKANT STREET, PROCEED AND PASS COMMISSIONER STREET, PROCEED ALONG SIDE BLOCK M, OFFLOAD AND LOAD, PROCEED STAIGHT BETWENN BLOCK UU AND WW, OFFLOAD AND LOAD. TURN LEFT INTO M20, TURN RIGHT INTO BLOCK XX, PROCEED INTO BLOCK XX INFORMAL TAXI RANK, 107

LOAD AND OFFLOAD, PROCEED AND TURN LEFT INTO M20, TURN LEFT INTO M20 BETWEEN EXT.4,5, AND 9, PROCEED STRAIGHT INTO TURN RIGHT INTO PIET PRETORIUS STREET, TURN RIGHT INTO ROSSLYN TAXI RANK, LOAD AND OFFLOAD, PROCEED AND TURN RIGHT INTO PIET PRETORIUS STREET, TURN LEFT INTO R566, TURN RIGHT INTO DOREEN STREET, OFFLOAD AND LOAD, TURN LEFT INTO FIRST ROAD, TURN RIGHT INTO HENDRICH STREET, PROCEED AND ENTER WONERPARK SHOPPING COMPLEX INFORMAL TAXI RANK. OFFLOAD AND LOAD.

RETURN USING SAME ROUTE

7.1.1.1 SOSHANGUVE RIETGAT MAIN TAXI RANK (Origin), ALL LOCAL OPERATIONS (Destination) -GPTSH(SOTOA)3608(1001OK1001UN00055571)FROM ALL SECTIONS OF SOSHNGUVE i.e. BLOCKS AA, BB, CC, DD, FF, GG, HH, JJ, KK, MM, NN, SS, TT, XX, UU, YY, WW, F, G, L, M, N, P, R, S, T, U, V, W, X, Y AND EXTENSIONS 1 – 13 AND ALL FUTURE EXTENSIONS AND RETURN.

1) AOGPGP0127965 2) THEMBIZE DAVID MAMABOLO 6 7903105576084	3) 6750 KITLANO CRESCENT, SOSHANGUVE V, TSHWANE, 0152 SOSHANGUVE LOCAL & LONG DISTANCE TAXI ASSOCIATION
 not available New OL 6) 	5) 1 x 15 (Seating) Gazette Number: GPGTSHW925 (22 Aug 2019)

- 7.1.) Proposed List of Routes
- 7.1.1.) Minibus taxi-type service
- 7.1.1.1. SOSHANGUVE RIETGAT MAIN TAXI RANK (Origin), polokwane pick `n pay taxi rank (Pietersburg) (Destination) -GPTSH(SOLLDTA)3525.INP(1001OK520AJX10119560)FROM RIETGAT TAXI RANK LOAD, TURN LEFT INTO BUITEKANT STREET, TURN RIGHT INTO MASHMAID STREET, PROCEED STRAIGHT AND TURN LEFT INTO OUTLINE ROAD, PROCEED AND TURN RIGHT INTO LUCAS MANGOPE ROAD, PROCEED STRAIGHT UNTIL HAMMANSKRAAL AND TURN RIGHT INTO SAPS COLLEGE ROAD AND TURN RIGHT INTO R101, TURN LEFT INTO SECOND ROBOTS, PROCEED STRAIGHT AND TURN LEFT INTO N1 NORTH, PROCEED STRAIGHT AND PASS MANZOLE, MANTSOLE, OFF RAMP INTO MOKGOPONG, ON R101, PROCEED STRAIGHT ON MOKOPANE ON THABO MBEKI ROAD, PROCEED STRAIGHT ON R101 UNTIL POLOKWANE TURN LEFT INTO BOK STREET PROCEED STRAIGHT AND TURN RIGHT INTO RISSIK STREET,TURN RIGHT INTO PAUL KRUGER STREET UNTIL POLOKWANE PICK'N PAY TAXI RANK DROP OFF AND LOAD AND RETURN BACK SAME ROUTE TO RIETGAT TAXI RANK.
- 7.1.1.2. SOSHANGUVE RIETGAT MAIN TAXI RANK (Origin), polokwane pick `n pay taxi rank (Pietersburg) (Destination) -GPTSH(SOLLDTA)3525.A1.INP(10010K520AJX10119561)FROM RIETGAT TAXI RANK LOAD, TURN LEFT INTO BUITEKANT STREET, TURN RIGHT INTO MASHMAID STREET, PROCEED STRAIGHT AND TURN LEFT INTO OUTLINE ROAD, PROCEED AND TURN RIGHT INTO LUCAS MANGOPE ROAD, PROCEED STRAIGHT UNTIL HAMMANSKRAAL, PROCEED STRAIGHT ON LUCAS MANGOPE TURN RIGHT INTO TEMBA SHOPPING COMPLEX AND TURN RIGHT AN DPROCEED STRAIGHT SND TURN LEFT INTO R101, PASS MOKOPONG, PROCEED STRAIGHT ON MOKOPANE ON THABO MBEKI ROAD, PROCEED STRAIGHT ON R101 UNTIL POLOKWANE TURN LEFT INTO BOK STREET PROCEED STRAIGHT AND TURN RIGHT INTO RISSIK STREET, TURN RIGHT INTO PAUL KRUGER STREET UNTIL POLOKWANE PICK'N PAY TAXI RANK DROP OFF AND LOAD AND RETURN BACK SAME ROUTE TO RIETGAT TAXI RANK.
- 7.1.1.3. SOSHANGUVE RIETGAT MAIN TAXI RANK (Origin), polokwane pick 'n pay taxi rank (Pietersburg) (Destination) -GPTSH(SOLLDTA)3525.A2.INP(1001OK520AJX10119562)FROM RIETGAT TAXI RANK LOAD, TURN LEFT INTO BUITEKANT STREET, TURN LEFT INTO COMMISIONER STREET, TURN LEFT INTI MOPANE STREET TUTN LEFT INTO ROOIVAAL ROAD, TURN LEFT INTO BUILT ROAD, TURN LEFT INTO LESHOF ROAD, TURN LEFT INTO WARMBATH ROAD TURN LEFT INTO MARRY HILL ROAD, TURN LEFT INTO N1 NORTH, PROCEED STRAIGHT INTO POLOKWANE PICK'N PAY TAXI RANK AND RETURN BACK SAME ROUTE TO RIETGAT TAXI RANK.
- 7.1.1.4. SOSHANGUVE RIETGAT MAIN TAXI RANK (Origin), Giyani Taxi Rank (Destination) -GPTSH(SOLLDTA)3526.INP(10010K520AJX10119563)FROM RIETGAT TAXI RANK LOAD, TURN TURN LEFT INTO BUITEKANT STREET, TURN RIGHT INTO MASHMAID STREET, PROCEED STRAIGHT AND TURN LEFT INTO OUTLINE ROAD, PROCEED AND TURN RIGHT INTO LUCAS MANGOPE ROAD, PROCEED STRAIGHT UNTIL HAMMANSKRAAL AND TURN RIGHT INTO SAPS COLLEGE ROAD AND TURN RIGHT INTO R101, TURN LEFT INTO SECOND ROBOTS, PROCEED STRAIGHT AND TURN LEFT INTO N1 NORTH, PROCEED STRAIGHT AND PASS MANZOLE, MANTSOLE, OFF RAMP INTO MOKGOPONG, ON R101, PROCEED STRAIGHT ON MOKOPANE ON THABO MBEKI ROAD,PROCEED STRAIGHT ON R101 UNTIL POLOKWANE, PROCEED STRAIGHT IN GROBLER STREET, TURN LEFT INTO MOEKETSI ROAD, PROCEED STRIGHT INTO MAPALOLE AND PROCEED STRAIGHT INTO MAPAPATI VILLAGE, TURN RIGHT INTO GIYANE TAXI RANK LOFF LOAD AND LOAD AND RETURN BACK SAME ROUTE TO RIETGAT TAXI RANK.

- 7.1.1.5. SOSHANGUVE RIETGAT MAIN TAXI RANK (Origin), Kwamhlanga NU (Kwamahlanga) (Destination) -GPTSH(SOLLDTA)3527(1001OK8201D510119564)3527 FROM RIETGAT TAXI RANK LOAD TURN RIGHT INTO BUITEKANT STREET TURN LEFT INTO COMMISIONER TURNLEFT INTO MOPANE ROAD, TURN RIGHT INTO M35 SOUTPAN ROAD, TRUN LEFT INTO ROOIVAAL ROAD, TURN LEFT INTI WARMBATH ROAD, TURN LEFT INTO VAALMASDAL ROAD AND PASS VAALMANSDAL MILITARY BASE, PROCEED STRAIGHT AND TURN RIGHT INTO 573 ROAD MOLOTO ROAD, PROCEED STRAIGHT AND PASS MOLOTO PROCEED AND TURN INTO KWAMHLANGA TAXI RANK FROP OFF AND LOAD AND RETURN BACK SAME ROUTE TO RIETGAT TAXI RANK.
- 7.1.1.6. RIET-GAT TAXI RANK (MABOPANE) (Origin), PRETORIA BLOED STREET RETAIL PARK MAIN TAXI RANK (Destination) - GPTSH(SOLLDTA)3505.A1(1001KJ1001MX00056690)A1 ALTERNATIVE:A1 FROM RIETGAT MAIN TAXI RANK, LOAD, TURN RIGHT INTO BUITERKANT STREET, PROCEED AND TURN LEFT INTO COMMISIONER STREET, PROCEED STRAIGHT INTO R80, PROCEED STRAIGHT AND TURN RIGHT INTO DF MALAN ROAD, TURN LEFT INTO BOOM STREET, OFFLOAD, TURN RIGHT INTO SCHUBARD STREET, OFFLOAD, TURN LEFT INTO VERMEULEN STREET, OFFLOAD, TURN LEFT INTO DU TOIT STREET, OFFLOAD, PROCEED AND TURN LEFT INTO BLOED STREET, OFFLOAD, PROCEED AND TURN RIGHT INTO BLOED STREET RETAIL PARK MAIN TAXI RANK, DROP OFF AND LOAD.

RETURN :

FROM BLOED MAIN TAXI RANK, LOAD, TURN RIGHT INTO BLOED STREET, TURN RIGHT INTO DF MALAN ROAD, TURN LEFT INTO R80, PROCEED STRAIGHT INTO COMMISSIONER STREET, PROCEED AND TURN RIGHT INTO BUITERKANT STREET, PROCEED AND TURN LEFT IINTO RIETGAT MAIN TAXI RANK. DROP OFF.

7.1.1.7. RIET-GAT TAXI RANK (MABOPANE) (Origin), WONDERPARK SHOPPING COMPLEX TAXI RANK (Destination) -GPTSH(SOLLDTA)3504(1001KJ1001UM00056697)FROM RIETGAT MAIN TAXI RANK, LOAD, TURN RIGHT INTO BUITEKANT STREET, PROCEED AND PASS COMMISIONER STREET, TURN RIGHT INTO RUTH FIRST STREET, TURN LEFT INTO M17, TURN LEFT INTO M20 (HEBRON ROAD), PROCEED AND TURN RIGHT INTO M20 (ROSSLYN ROAD), TURN RIGHT INTO PIET PRETORIUS STREET, PROCEED AND TURN LEFT INTO DE-WAAL STREET, TURN RIGHT INTO DOREEN LAAN STREEET, TURN LEFT INTO FIRST AVENUE, TURN RIGHT INTO REGINALD LAAN STREET, TURN LEFT INTO DALE LAAN, DROP OFF AND LOAD, PROCEED TO AKASIA MUNICIPALITY OFFICES, OFFLOAD AND LOAD, TURN RIGHT INTO HENDRICK STREET, TURN LEFT INTO WONDERPARK SHOPPING COMPLEX, OFFLOAD AND LOAD.

RETURN BACK USING THE SAME ROUTE.

7.1.1.8. RIET-GAT TAXI RANK (MABOPANE) (Origin), PRETORIA BLOED STREET RETAIL PARK MAIN TAXI RANK (Destination) - GPTSH(SOLLDTA)3505.A4(1001KJ1001MX00056702)ALTERNATIVE:A4 FROM RIETGAT MAIN TAXI RANK, LOAD, TURN RIGHT INTO BUITERKANT STREET, PROCEED AND TURN LEFT INTO COMMISIONER STREET, PROCEED STRAIGHT INTO R80, PROCEED AND TURN RIGHT INTO DF MALAN ROAD, TURN LEFT INTO BOOM STREET, OFFLOAD, PROCEED AND TURN RIGHT INTO PAUL KRUGER, OFFOAD, TURNLEFT INTO VERMEULIN STREET, OFFLOAD, TURN LEFT INTO VANDER WALT STREET, OFFLOAD, TURN RIGHT INTO BOOM STREET, OFFLOAD, TURN RIGHT INTO PRINSLO STREET, PROCEED AND TURN RIGHT INTO BLOED STREET RATEIL PARK MAIN TAXI RANK.

RETURN :

FROM BLOED MAIN TAXI RANK, LOAD, TURN RIGHT INTO BLOED STREET, TURN RIGHT INTO DF MALAN ROAD, TURN LEFT INTO R80, PROCEED STRAIGHT INTO COMMISSIONER STREET, PROCEED AND TURN RIGHT INTO BUITERKANT STREET, PROCEED AND TURN LEFT IINTO RIETGAT MAIN TAXI RANK. DROP OFF.

7.1.1.9. RIET-GAT TAXI RANK (MABOPANE) (Origin), PRETORIA BLOED STREET RETAIL PARK MAIN TAXI RANK (Destination) - GPTSH(SOLLDTA)3505.A5(1001KJ1001MX00056709)ALTERNATIVE :A5 FROM RIETGAT MAIN TAXI RANK, LOAD, TURN RIGHT INTO BUITERKANT STREET, PROCEED AND TURN LEFT INTO COMMISIONER STREET, PROCEED STRAIGHT INTO R80, PROCEED AND OFF-RAMP LEFT INTO BREMMER STREET, OFFLOAD, PROCEED AND TURN LEFT INTO MOOT STREET, OFFLOAD, TURN RIGHT INTO DF MALAN ROAD, OFFLOAD, PROCEED AND TURN LEFT INTO BOOM STREET, OFFLOAD, PROCEED AND TURN RIGHT INTO PRINSLO STREET, OFFLOAD, TURN RIGHT INTO BLOED STREET, PROCEED AND TURN RIGHT INTO BLOED STREET MAIN TAXI RANK.

RETURN :

FROM BLOED MAIN TAXI RANK, LOAD, TURN RIGHT INTO BLOED STREET, TURN RIGHT INTO DF MALAN ROAD, TURN LEFT INTO R80, PROCEED STRAIGHT INTO COMMISSIONER STREET, PROCEED AND TURN RIGHT INTO BUITERKANT STREET, PROCEED AND TURN LEFT IINTO RIETGAT MAIN TAXI RANK. DROP OFF. 7.1.1.1 RIET-GAT TAXI RANK (MABOPANE) (Origin), SOSHANGUVE BLOCK HH (Destination) -

GPTSH(SOLLDTA)3510(1001KJ10021100056710)FROM RIETGAT MAIN TAXI RANK, LOAD, TURN LEFT INTO BUITEKANT STREET, PROCEED TO BLOCK IA TO FF, DROP OFF AND LOAD, PROCEED TO BLOCK LL AND GG, OFFLOAD AND LOAD, PROCEED TO BLOCK JJ AND HH, DROP OFF AND LOAD, TURN RIGHT INTO BLOCK HH, DROP OFF AND LOAD,

RETURN:

FROM SOSHANGUVE BLOCK HH, LOAD, PROCEED AND TURN LEFT INTO LERATO BOTTLE STORE ROAD, OFFLOAD AND LOAD, TURN LEFT INTO BUITEKANT STREET, LOAD AND OFFLOAD, PROCEED AND TURN RIGHT INTO RIETGAT MAIN TAXI RANK.

7.1.1.1 SOSHANGUVE RIETGAT MAIN TAXI RANK (Origin), SOSHANGUVE BLOCK F, G AND H. (TRANSFER) (Destination) -GPTSH(SOLLDTA)3501.A2(10010K10020W00056711)ALTERNATIVE : FROM REITGAT MAIN TAXI RANK, LOAD, TURN RIGHT INTO BUITEKANT STREET, TURN LEFT AT GARDEN CENTRE, PROCEED STRAIGHT AND TURN LEFT INTO TOTAL GARAGE ROAD, PROCEED AND TURN RIGHT INTO HALALA ROAD, TURN RIGHT INTO COLLEGE ROAD. PROCEED STRAIGHT UNTIL TRANSFER, DROP OFF AND LOAD ALONG THE ROUTE.

RETURN BACK THE SAME ROUTE TO RIETGAT MAIN TAXI RANK.

7.1.1.1 RIET-GAT TAXI RANK (MABOPANE) (Origin), PRETORIA BLOED STREET RETAIL PARK MAIN TAXI RANK (Destination) - GPTSH(SOLLDTA)3505.A2(1001KJ1001MX00056712)ALTERNATIVE: FROM RIETGAT MAIN TAXI RANK, LOAD, TURN RIGHT INTO BUITERKANT STREET, PROCEED AND TURN LEFT INTO COMMISIONER STREET, PROCEED STRAIGHT INTO R80, PROCEED STRAIGHT AND TURN RIGHT INTO DF MALAN, TURN LEFT INTO BOOM STREET, DROP OFF, TURN RIGH INTO SCHURBAT STREET, DROP OFF ONLY, TURN LEFT INTO VERMEULEN STREET, DROP OFF, PROCEED STRAIGHT AND TURN LEFT INTO BEATRIX STREET, DROP OFF, TURN RIGHT INTO DR SAVAGE ROAD, DROP OFF, PROCEED AND TURN RIGHT INTO BLOED STREET, DROP OFF, PROCEED AND TURN RIGHT INTO BLOED STREET MAIN TAXI RANK, DROP OFF AND LOAD.

RETURN :

FROM BLOED MAIN TAXI RANK, LOAD, TURN RIGHT INTO BLOED STREET, TURN RIGHT INTO DF MALAN ROAD, TURN LEFT INTO R80, PROCEED STRAIGHT INTO COMMISSIONER STREET, PROCEED AND TURN RIGHT INTO BUITERKANT STREET, PROCEED AND TURN LEFT IINTO RIETGAT MAIN TAXI RANK. DROP OFF.

7.1.1.1 RIET-GAT TAXI RANK (MABOPANE) (Origin), PRETORIA BLOED STREET RETAIL PARK MAIN TAXI RANK (Destination) - GPTSH(SOLLDTA)3505.A3(1001KJ1001MX00056713)ALTERNATIVE : FROM RIETGAT MAIN TAXI RANK, LOAD, TURN RIGHT INTO BUITERKANT STREET, PROCEED AND TURN LEFT INTO COMMISIONER STREET, PROCEED UNTIL R80, PROCEED STRAIGHT AND TURN RIGHT INTO DF MALAN ROAD, TURN LEFT INTO BOOM STREET, OFFLOAD, TURN RIGHT INTO SCHURBAT STREET, DROP OFF ONLY, TURN LEFT INTO VERMEULEN STREET, OFFLOAD, PROCEED AND TURN LEFT INTO BEATRIX STREET, OFFLOAD, PROCEED AND TURN LEFT INTO PROES STREET, OFFLOAD, TURN RIGHT INTO DU TOIT STREET, OFFLOAD, PROCEED STRAIGHT AND JOIN BLOED STREET, TURN RIGHT INTO BLOED STREET MAIN TAXI RANK. DROP OFF AND LOAD.

RETURN :

FROM BLOED MAIN TAXI RANK, LOAD, TURN RIGHT INTO BLOED STREET, TURN RIGHT INTO DF MALAN ROAD, TURN LEFT INTO R80, PROCEED STRAIGHT INTO COMMISSIONER STREET, PROCEED AND TURN RIGHT INTO BUITERKANT STREET, PROCEED AND TURN LEFT IINTO RIETGAT MAIN TAXI RANK. DROP OFF.

7.1.1.1 RIET-GAT TAXI RANK (MABOPANE) (Origin), PRETORIA BELLE OMBRE MAIN TAXI RANK (Destination) -GPTSH(SOLLDTA)3506(1001KJ1001R800056714)FROM RIETGAT MAIN TAXI RANK, LOAD, TURN RIGHT INTO BUITERKANT STREET, PROCEED AND TURN LEFT INTO COMMISIONER STREET, PROCEED STRAIGHT INTO R80, OFF RAMP AND TURN LEFT INTO BREMMER STREET, OFFLOAD, PROCEED AND TURN LEFT INTO MOOT STREET, OFFLOAD, TURN RIGHT INTO DF MALAN ROAD, OFFLOAD, PROCEED AND TURN LEFT INTO BOOM STREET, OFFLOAD, PROCEED AND TURN LEFT INTO PORTGITER STREET, OFFLOAD, PROCEED AND TURN RIGHT INTO BELLE OMBRE PLAZA MAIN TAXI RANK, DROP OFF AND LOAD.

RETURN :

FROM BELLE OMBRE PLAZA MAIN TAXI RANK, LOAD, PROCEED STRAIGHT INTO SCHUBARD STREET, TURN RIGHT INTO BLOED STREET, PROCEED AND TURN RIGHT INTO DF MALAN ROAD, PROCEED AND TURN LEFT INTO R80, PROCEED STRAIGHT INTO COMMISSIONER STREET, OFFLOAD, PROCEED AND TURN RIGHT INTO BUITERKANT STREET, OFFLOAD, PROCEED AND TURN LEFT INTO RIETGAT MAIN TAXI RANK.

7.1.1.1 RIET-GAT TAXI RANK (MABOPANE) (Origin), BELLE OMBRE STATION MAIN TAXI RANK (Destination) - GPTSH(SOLLDTA)3506.A1(1001KJ1001RA00056715)ALTERNATIVE:

FROM RIETGAT MAIN TAXI RANK, LOAD, TURN RIGHT INTO BUITERKANT STREET, PROCEED AND TURN LEFT INTO COMMISIONER STREET, PROCEED STAIGHT INTO R80, OFF RAMP AND TURN LEFT INTO BREMMER STREET, OFFLOAD, PROCEED AND TURN LEFT INTO MOOT STREET, OFFLOAD, TURN RIGHT INTO DF MALAN ROAD, OFFLOAD, PROCEED AND TURN LEFT INTO BOOM STREET, OFFLOAD, PROCEED AND TURN LEFT INTO COWIE STREET, PROCEED AND TURN RIGHT INTO BELLE OMBRE STATION MAIN TAXI RANK, DROP OFF AND LOAD.

RETURN:

FROM BELLE OMBRE MAIN TAXI RANK, LOAD, TURN LEFT INTO COWIE STREET, TURN RIGHT INTO BLOED STREET, PROCEED AND TURN RIGHT INTO DF MALAN ROAD, TURN LEFT INTO MABOPANE HIGH-WAY (R80), PROCEED STAIGHT INTO COMMISIONER STREET, OFFLOAD, PROCEED AND TURN RIGHT INTO BUITERKANT STREET, OFFLOAD, PROCEED AND TURN LEFT INTO RIETGAT MAIN TAXI RANK, DROP OFF AND LOAD.

7.1.1.1 RIET-GAT TAXI RANK (MABOPANE) (Origin), PRETORIA BLOED STREET RETAIL PARK MAIN TAXI RANK (Destination) - GPTSH(SOLLDTA)3507(1001KJ1001MX00056716)FROM RIETGAT MAIN TAXI RANK, LOAD, TURN RIGHT INTO BUITERKANT STREET, PROCEEED AND TURN LEFT INTO COMMISIONER STREET, PROCEED STRAIGHT INTO R80, TURN LEFT INTO MOPANE ROAD, TURN RIGHT INTO SOUTPAN ROAD (M35), OFFLOAD, PROCEEED TO ONDERSTERPOORT HOSPITAL, OFFLOAD, TURN LEFT INTO R566, PROCEED AND TURN RIGHT INTO M1 SOUTH, PROCEED TO PRETORIA ROAD, DROP OFF AND LOAD, PROCEED AND TURN RIGHT INTO PAUL KRUGER STREET, OFFLOAD AND LOAD, TURN LEFT INTO BOOM STREET, OFFLOAD, TURN RIGHT INTO PRINSLOO STREET, OFFLOAD, TURN RIGHT INTO BLOED STREET, PROCEED AND TURN RIGHT INTO STREET MAIN TAXI RANK, DROP OFF AND LOAD.

RETURN:

FROM BLOED STREET MAIN TAXI RANK, LOAD, TURN RIGHT INTO BLOED STREET, TURN RIGHT INTO PAUL KRUGER STREET, PROCEED STRAIGHT INTO MANSFIELD ROAD OR PAULKRUGER STREET, OFFLOAD, PROCEED AND STRAIGHT INTO DF MALAN ROAD, TURN LEFT INTO R566, TURN RIGHT INTO M35 (SOUTPAN ROAD), OFFLOAD, TURN LEFT INTO MOPANE ROAD, OFFLOAD, TURN RIGHT INTO COMMISIONER STREET, OFFLOAD, PROCEED AND TURN RIGHT INTO BUITERKANT STREET, OFFLOAD, PROCEED AND TURN LEFT INTO RIETGAT MAIN TAXI RANK.

7.1.1.1 RIET-GAT TAXI RANK (MABOPANE) (Origin), PRETORIA BLOED STREET RETAIL PARK MAIN TAXI RANK (Destination) - GPTSH(SOLLDTA)3507.A1(1001KJ1001MX00056717)ALTERNATIVE: FROM RIETGAT MAIN TAXI RANK, LOAD, TURN RIGHT INTO BUITERKANT STREET, PROCEEED, TURN LEFT INTO COMMISIONER STREET, PROCEED STRAIGHT INTO R80, TURN LEFT INTO MOPANE ROAD, TURN RIGHT INTO SOUTPAN ROAD (M35), OFFLOAD, PROCEED TO ONDERSTERPOORT HOSPITAL, OFFLOAD, TURN LEFT INTO R556, PROCEED AND TURN RIGHT INTO M1, PROCEED AND PASS PRETORIA ROAD, DROP OFF AND LOAD, PROCEED AND TURN RIGHT INTO PAUL KRUGER STREET, DROP OFF AND LOAD, PROCEED AND TURN LEFT INTO VERMEULIN STREET, OFFLOAD, TURN LEFT INTO VAN DER WALT STREET, OFFLOAD, TURN RIGHT INTO BOOM STREET, OFFLOAD, TURN RIGHT INTO PRINSLOO STREET, OFFLOAD, PROCEED AND TURN RIGHT INTO BLOED STREET RETAIL PARK MAIN TAXI RANK, DROP OFF AND LOAD.

RETURN:

FROM BLOED STREET MAIN TAXI RANK, LOAD, TURN RIGHT INTO BLOED STREET, TURN RIGHT INTO PAUL KRUGER STREET, PROCEED STRAIGHT INTO MANSFIELD ROAD OR PAUL KRUGER STREET, PROCEED STRAIGHT INTO DF MALAN ROAD, TURN LEFT INTO R566, TURN RIGHT INTO M35 SOUTPAN ROAD, OFFLOAD, TURN LEFT INTO MOPANE ROAD, OFFLOAD, TURN RIGHT INTO COMMISIONER STREET, OFFLOAD, PROCEED AND TURN RIGHT INTO BUITERKANT STREET OFFLOAD, PROCEED AND TURN LEFT INTO RIETGAT MAIN TAXI RANK.

ALTERNATIVE RETURN:

FROM BLOED STREET MAIN TAXI RANK, LOAD, TURN RIGHT INTO BLOED STREET, TURN RIGHT INTO PAUL KRUGER STREET, PROCEED STRAIGHT INTO MANSFIELD ROAD OR PAULKRUGER STREET, PROCEED STRAIGHT INTO DF MALAN ROAD, TURN LEFT INTO R566, PROCEED STRAIGHT AND TURN LEFT INTO R80, PROCEED STRAIGHT INTO COMMISINER STREET, OFFLOAD, TURN RIGHT INTO BUITERKANT STREET, OFFLOAD, PROCEED AND TURN LEFT INTO RIETGAT MAIN TAXI RANK.

7.1.1.1 RIET-GAT TAXI RANK (MABOPANE) (Origin), PRETORIA BLOED STREET RETAIL PARK MAIN TAXI RANK

(Destination) - GPTSH(SOLLDTA)3507.A3(1001KJ1001MX00056719)ALTERNATIVE: FROM RIETGAT MAIN TAXI RANK, LOAD, TURN RIGHT INTO BUITEKANT STREET, PROCEED AND TURN LEFT INTO RUTH FIRST ROAD, PROCEED TO BLOCK UU, WW, LKK, LOAD, PROCEED AND TURN LEFT INTO M20, LOAD, TURN RIGHT INTO BLOCK XX, LOAD, TURN RIGHT INTO THAPELO KHUNGWANA FUNERAL PARLOUR, LOAD, TURN RIGHT WITHIN BLOCK XX AND PROCEED TO WHITE HOUSE, LOAD, PROCEED TO BIG TIME CELL C, LOAD, TURN RIGHT INTO LETLAPENG PASSAGE, LOAD, TURN LEFT NEXT TO MASHIPISANE SHOP, LOAD, TURN RIGHT INTO UMPHOKO STREET, LAOD, TURN RIGHT INTO UMPHAFA STREET, LAOD, TURN LEFT INTO RETHUSASECHABA TUCK SHOP, LOAD, PROCEED TO THANDABANTU TUCK SHOP, LOAD, TURN AT PAULINE

TACK SHOP, LOAD, TURN RIGHT INTO M20, TURN LEFT INTO R80, PROCEED AND TURN RIGHT INTO DF MALAN ROAD, TURN LEFT INTO BOOM STREET, OFFLOAD, TURN RIGHT INTO PRINSLOO STREET, OFFLOAD, TURN RIGHT INTO BLOED STREET, OFFLOAD, PROCEED AND TURN RIGHT INTO BLOED STREET MAIN TAXI RANK. OFFLOAD AND LOAD.

RETURN:

FROM BLOED STREET MAIN TAXI RANK, LOAD, TURN RIGHT INTO BLOED STREET, TURN RIGHT INTO DF MALAN ROAD, TURN LEFT INTO R80, PROCEED AND TURN LEFT INTO M20 (HEBRON ROAD), TURN LEFT INTO BLOCK XX, OFFLOAD, TURN RIGHT INTO THAPELO KHUNGWANA FUNERAL PARLOUR, OFFLOAD, TURN RIGHT AND PROCEED STRAIGHT TO WHITE HOUSE, OFFLOAD, PROCEED TO BIG TIME CELL C, OFFLOAD, TURN RIGHT AND TURN LEFT INTO LETLAPENG, OFFLOAD, TURN LEFT NEXT TO MASHIPISANE SHOP, OFFLOAD, TURN RIGHT INTO UMPHOKO STREET, OFFLOAD, TURN RIGHT INTO UMPHAFA STREET, OFFLOAD, TURN LEFT AND RIGHT INTO RETHUSASECHABA TUCK SHOP, OFFLOAD, PROCEED TO THANDABANTU TUCK SHOP OFFLOAD, MAKE A U-TURN TURN AT PAULINE TACK SHOP, TURN LEFT INTO M20, PROCEED AND TURN RIGHT INTO BLCKS UU AND WW, PROCEED STRAIGHT INTO BUITEKANT STREET, PROCEED AND CROSS COMMISSIONER STREET, PROCEED AND TURN LEFT INTO RIETGAT MAIN TAXI RANK. OFFLOAD AND LOAD.

7.1.1.1 SOSHANGUVE RIETGAT MAIN TAXI RANK (Origin), SOSHANGUVE BLOCK NN (Destination) -GPTSH(SOLLDTA)3508(1001OK10020Z00056720)FROM SOSHANGUVE RIETGAT MAIN TAXI RANK, LOAD, TURN LEFT INTO BUITEKANT STREET, PROCEED AND TURN LEFT INTO MASHAMAITE ROAD, TURN RIGHT INTO BUS DEPOT ROAD, TURN LEFT INTO BLOCK NN, DROP OFF AND LOAD,

RETURN

FROM SOSHANGUVE BLOCK NN, LOAD, TURN RIGHT INTO LUCAS MANGOPE HIGH-WAY, DROP OFF AND LOAD, TURN RIGHT INTO BUITEKANT STREET, TURN RIGHT INTO SOSHANGUVE RIETGAT MAIN TAXI RANK.

7.1.1.2 SOSHANGUVE RIETGAT MAIN TAXI RANK (Origin), SOSHANGUVE APLA SECTION (Destination) -GPTSH(SOLLDTA)3509(10010K10021000056721)FROM RIETGAT MAIN TAXI RANK, LOAD, TURN LEFT INTO BUITEKANT STREET, PROCEED STRAIGHT TO BLOCK IA AND FF, DROP OFF AND LOAD, PROCEED TO BLOCK LL AND GG, DROP OFF AND LOAD, PROCEED TO BLOCK JJ AND HH, DROP OFF AND LOAD, TURN LEFT INTO BLOCK JJ, PROCEED STRAIGHT UNTIL SOSHANGUVE APLA SECTION, DROP OFF AND LOAD,

RETURN BACK USING THE SAME ROUTE

7.1.1.2 RIET-GAT TAXI RANK (MABOPANE) (Origin), SOSHANGUVE BLOCK F, G AND H. (TRANSFER) (Destination) -GPTSH(SOLLDTA)3511(1001KJ10020W00056722)3511 FROM REITGAT MAIN TAXI RANK, LOAD, TURN RIGHT INTO BUITERKANT STREET, DROP OFF AND LOAD, TURN LEFT INTO GARDEN CENTER ROAD, OFFLOAD AND LOAD, PROCEED BETWEEN BLOCK AA AND F, OFFLOAD AND LOAD, TURN LEFT INTO TOTAL GARAGE ROAD, OFFLOAD AND LOAD, TURN RIGHT INTO HALALA ROAD, DROP OFF AND LOAD, PROCEED AND TURN RIGHT INTO COLLEGE ROAD, PROCEED UNTIL TRANSFER, OFFLOAD AND LOAD.

RETURN BACK THE SAME ROUTE

7.1.1.2 RIET-GAT TAXI RANK (MABOPANE) (Origin), SOSHANGUVE BLOCK F, G AND H. (TRANSFER) (Destination) -GPTSH(SOLLDTA)3512(1001KJ10020W00056726)FROM SOSHANGUVE REITGAT MAIN TAXI RANK, LOAD, PROCEED STRAIGHT INTO CARAVAN ROAD, TURN LEFT INTO SOSHANGUVE BLOCK BB, PROCEED ACROSS FOURWAY STOP, PROCEED INTO BLOCK DD, OFFLOAD AND OFFLOAD, PROCEED AND MAKE A U-TURN AT CIRCLE, OFFLOAD AND LOAD.

RETURN USING SAME ROUTE:

3512.A1 ALTERNATIVE:A1

FROM SOSHANGUVE RIETGAT MAIN TAXI RANK, LOAD, PROCEED STRAIGHT INTO CARAVAN ROAD, OFFLOAD AND LOAD, TURN LEFT BETWEEN BLOCK BB AND DD, OFFLOAD AND LOAD, TURN RIGHT INTO BLOCK DD, OFFLOAD AND LOAD, PROCEED AND MAKE AU-TURN AT END OF ROAD CIRCLE, DROP OFF AND LOAD,

RETURN

FROM BLOCK DD END OF ROAD CIRCLE, PROCEED AND TURN RIGHT BETWEEN BLOCK DD AND BB, OFFLOAD AND LOAD, PROCEED AND TURN LEFT INTO MASHAMAITE GARAGE ROAD, OFFLOAD AND LOAD, PROCEED AND TURN LEFT INTO BUITERKANT STREET, PROCEED AND TURN RIGHT INTO RIETGAT MAIN TAXI RANK, OFFLOAD AND LOAD.

7.1.1.2 RIET-GAT TAXI RANK (MABOPANE) (Origin), SOSHANGUVE BLOCK P AND Y (Destination) -GPTSH(SOLLDTA)3513(1001KJ10021200056728)FROM SOSHANGUVE RETGAT MAIN TAXI RANK, LOAD, TURN LEFT INTO BUITEKANT STREET, PROCEED AND TURN RIGHT IN TO MASHAMAITE GARAGE ROAD, OFFLOAD AND LOAD, PROCEED AND TURN RIGHT INTO BLOCK SS, OFFLOAD AND LOAD, PROCEED STRAIGHT AND

TURN LEFT INTO BLOCK P, OFFLOAD AND LOAD, PROCEED STRAIGHT INTO BLOCK Y, DROP OFF AND LOAD, TURN LEFT WITHIN BLOCK Y, OFFLOAD AND LOAD,

RETURN

FROM SOSHANGUVE BLOCK Y, LOAD, PROCEED INTO BLOCK P, TURN LEFT INTO MASHAMAITE ROAD, OFFLOAD AND LOAD, TURN LEFT INTO BUITERKANT STREET, OFFLOAD AND LOAD, PROCEED AND TURN RIGHT INTO RIETGAT MAIN TAXI RANK, DROP OFF AND LOAD.

7.1.1.2 RIET-GAT TAXI RANK (MABOPANE) (Origin), SOSHANGUVE BLOCK MM (Destination) -GPTSH(SOLLDTA)3514(1001KJ10021300056729)FROM SOSHANGUVE RETGAT MAIN TAXI RANK, LOAD, TURN LEFT INTO BUITEKANT STREET, PROCEED AND TURN RIGHT IN TO MASHAMAITE GARAGE ROAD, OFFLOAD AND LOAD, PROCEED AND TURN RIGHT INTO BLOCK SS, OFFLOAD AND LOAD, PROCEED STRAIGHT AND TURN LEFT INTO BLOCK P, OFFLOAD AND LOAD, PROCEED STRAIGHT INTO BLOCK Y, DROP OFF AND LOAD, TURN LEFT WITHIN BLOCK Y, OFFLOAD AND LOAD, PROCEED STRAIGHT AND TURN LEFT AT INTERSECTION, TURN LEFT INTO BLOCK MM, DROP OFF AND LOAD WITHIN BLOCK MM.

RETURN USING SAME ROUTE (OFFLOAD AND LOAD ALL THE WAY)

- 7.1.1.2 RIET-GAT TAXI RANK (MABOPANE) (Origin), SOSHANGUVE BLOCK KK, R, S, X AND P (Destination) -GPTSH(SOLLDTA)3515(1001KJ10021400056731)FROM RIETGAT MAIN TAXI RANK, LOAD, PROCEED AND TURN LEFT INTO BUITEKANT STREET, TURN RIGHT INTO MASHAMAITE ROAD, PROCEED TO BLOCK KK, OFFLOAD AND LOAD, TURN LEFT INTO BLOCK KK, TURN LEFT INTO SOUTPAN ROAD, PROCEED AND TURN RIGHT BETWEEEN BLOCK S AND R, OFFLOAD AND LOAD, PROCEED AND TURN RIGHT BETWEEEN BLOCK R AND X, OFFLOAD AND LOAD, PROCEED AND TURN RIGHT BETWEEEN BLOCK R AND LOAD, PROCEED AND CROSS SOUTPAN ROAD, PROCEED STRAIGHT INTO MASHAMAITE ROAD, TURN LEFT INTO BUITEKANT STREET, OFFLOAD AND LOAD, PROCEED AND TURN RIGHT INTO RIETGAT MAIN TAXI RANK.
- 7.1.1.2 RIET-GAT TAXI RANK (MABOPANE) (Origin), SOSHANGUVE BLOCK X (Destination) -GPTSH(SOLLDTA)3516(1001KJ10021500056733)FROM RIETGAT MAIN TAXI RANK, LOAD, TURN LEFT INTO BUITEKANT STREET, TURN RIGHT INTO MASHAMAITE ROAD, OFFLOAD AND LOAD, PROCEED TO BLOCK KK, OFFLAOD AND LOAD, PROCEED AND TURN LEFT INTO M35, PROCEED AND TURN RIGHT BETWEEN BLOCK S AND R, PROCEED STRAIGHT AND ENTER SOSHANGUVE BLOLCK X, PROCEED AND CIRCULATE WITHIN BLOCK X, OFFLOAD AND LOAD,

RETURN WITH THE SAME ROUTE BACK TO RIETGAT TAXI RANK, OFFLOADING AND LOAD ALL THE WAY.

7.1.1.2 RIET-GAT TAXI RANK (MABOPANE) (Origin), SOSHANGUVE BLOCK S AND W (Destination) -GPTSH(SOLLDTA)3517(1001KJ10021600056734)FROM RIETGAT MAIN TAXI RANK, LOAD, PROCEED AND TURN LEFT INTO BUITEKANT STREET, TURN RIGHT INTO MASHAMAITE ROAD, PROCEED TO KK, OFFLOAD AND LOAD, PROCEED AND TURN LEFT INTO SOUTPAN ROAD (M35), OFFLOAD AND LOAD, TURN RIGHT AND PROCEED BETWEEN BLOCK S AND R, OFFLOAD AND LOAD, TURN LEFT BETWEEN BLOCK S AND W, PROCEED AND TURN RIGHT INTO BLOCK W, OFFLOAD AND LOAD,

RETURN

FROM SOSHANGUVE BLOCK S AND W, LOAD, PROCEED AND TURN RIGHT BETWEEN S AND R, OFFLOAD AND LOAD, PROCEED AND TURN LEFT INTO SOUTPAN ROAD, OFFLOAD AND LOAD, TURN RIGHT INTO MASHAMAITE ROAD, OFFLOAD AND LOAD, TURN RIGHT INTO BUITEKANT ROAD, OFFLOAD AND LOAD, PROCEED AND TURN RIGHT INTO RIETGAT MAIN TAXI RANK, OFFLOAD AND LOAD

7.1.1.2 RIET-GAT TAXI RANK (MABOPANE) (Origin), SOSHANGUVE BLOCK FF, GG AND PP (Destination) -GPTSH(SOLLDTA)3518(1001KJ10021700056735)FROM RIETGAT MAIN TAXI RANK, LOAD, PROCEED AND TURN LEFT INTO BUITEKANT STREET, PROCEED AND TURN RIGHT INTO MASHAMAITE STREET, OFFLOAD AND LOAD, TURN LEFT INTO BLOCK FF, OFFLOAD AND LOAD, PROCEED AND TURN LEFT BETWEEN BLOCK FF AND GG, OFFLOAD AND LAOD, TURN RIGHT INTO BLOCK GG, OFFLOAD AND LOAD, PROCEED AND TURN RIGHT MANGOPE HIGHWAY, PROCEED AND TURN LEFT BETWEEN BLOCK HH AND CHRIS- HANI, OFFLOAD AND LOAD, PROCEED AND TURN RIGHT INTO BLOCK PP, OFFLOAD AND LOAD,

RETURN

FROM SOSHANGUVE CHRIS HANI (BLOCK PP), LOAD, PROCEED TO BLOCK HH, OFFLOAD AND LOAD, TURN LEFT BETWEEN BLOCK HH AND JJ, OFFLOAD AND LOAD, PROCEED STRAIGHT INTO BUITEKANT STREET, OFFLOAD AND LOAD, PROCEED AND TURN RIGHT INTO RIETGAT MAIN TAXI RANK, OFFLOAD AND LOAD.

7.1.1.2 RIET-GAT TAXI RANK (MABOPANE) (Origin), SOSHANGUVE BLOCK T AND V (Destination) -GPTSH(SOLLDTA)3519(1001KJ10021800056736)FROM RIETGAT MAIN TAXI RANK, LOAD, PROCEED AND TURN

LEFT INTO BUITEKANT STREET, PROCEED AND TURN RIGHT INTO MASHAMAITE STREET, PROCEED AND TURN LEFT INTO SOUTPAN ROAD, PROCEED STRAIGHT UNTIL STOOTSKOOL, OFFLOAD AND LOAD, TURN RIGHT INTO HAMMANSKRAAL ROAD, TURN LEFT INTO BLOCK T, OFFLOAD AND LOAD, PROCEED AND TURN RIGHT INTO BLOCK V, OFFLOAD AND LOAD,

RETURN

FROM SOSHANGUVE BLOCK V, PROCEED AND TURN RIGHT INTO HAMMANSKRAAL ROAD, PROCEED AND TURN LEFT INTO BLOCKS W, R, X, Y, P, S, MM, OFFLOAD AND LOD, TURN RIGHT INTO SOUTPAN ROAD, TURN LEFT INTO MASHAMAITE ROAD, PROCEED STRAIGHT AND TURN RIGHT INTO RIETGAT MAIN TAXI RANK, OFFLOAD AND LOAD, ALL THE WAY.

7.1.1.3 RIET-GAT TAXI RANK (MABOPANE) (Origin), SOSHANGUVE BLOCK T AND V (Destination) -GPTSH(SOLLDTA)3520(1001KJ10021800056737)FROM RIETGAT MAIN TAXI RANK, LOAD, TURN LEFT INTO BUITEKANT STREET, PROCEED AND TURN RIGHT INTO MASHAMAITE ROAD, PROCEED STRAIGHT UNTIL BLOCK DD CROSSROAD, TURN LEFT INTO BLOCK FF OUTLINE, PROCEED AND TURN RIGHT INTO HAMMANSKRAL ROAD, PROCEED AND TURN LEFT INTO BLOCK T, OFFLOAD AND LOAD, PROCEED AND TURN RIGHT INTO BLOCK V, PROCEED AND TURN RIGHT INTO HAMMANSKRAAL ROAD,

RETURN

ROM SOSHANGUVE BLOCK V, PROCEED AND TURN RIGHT INTO HAMMANSKRAAL ROAD, PROCEED AND TURN LEFT INTO BLOCKS W, R, X, Y, P, S , MM, OFFLOAD AND LOD, TURN RIGHT INTO SOUTPAN ROAD, TURN LEFT INTO MASHAMAITE ROAD, PROCEED STRAIGHT AND TURN RIGHT INTO RIETGAT MAIN TAXI RANK, OFFLOAD AND LOAD, ALL THE WAY.

- 7.1.1.3 RIET-GAT TAXI RANK (MABOPANE) (Origin), SOUTPAN TEMPORARY ALLOCATED TAXI RANK (Destination) -GPTSH(SOLLDTA)3521(1001KJ10021900056738)FROM RIETGAT MAIN TAXI RANK, LOAD, PROCEED AND TURN LEFT INTO BUITEKANT STREET, PROCEED AND TURN RIGHT INTO MASHAMAITE ROAD, PROCEED STRAIGHT UNTIL BLOCK DD CROSSROAD, TURN LEFT INTO BLOCK FF OUTLINE, PROCEED AND TURN RIGHT INTO HAMMANSKRAL ROAD, TURN LEFT INTO M35, PROCEED STRAIGHT UNTIL SOUTPAN TRADING STORE, OFFLOAD AND LOAD, TURN RIGHT INTO SOSHANGUVE SOUTPAN SECTION, PROCEED TO SOUTPAN TEMPORARY ALLOCATED TAXI RANK, DROP OFF AND LOAD. RETURN USING SAME ROUTE:
- 7.1.1.3 RIET-GAT TAXI RANK (MABOPANE) (Origin), GA-RANKUWA MAIN TAXI RANK (Destination) -GPTSH(SOLLDTA)3522(1001KJ10021A00056739)FROM RIETGAT MAIN TAXI RANK, LOAD, TURN RIGHT INTO BUITERKANT STREET, PROCEED AND TURN RIGHT INTO COMMISIONER STREET, PROCEED UNTIL WALTER GARAGE, TURN LEFT BETWEEN BLOCK A AND B, DROP OFF ONLY, PROCEED INTO GARANKUWA ZONE 16, PROCEED TO RAMOGODU SECTION, OFFLOAD, TURN LEFT INTO TAILUS STATION, OFFLOAD, PROCEED AND TURN RIGHT INTO HOSPITAL ROAD, OFFLOAD, PROCEED AND TURN LEFT INTO GEORGE MOKHARI HOSPITAL MAIN TAXI RANK, DROP OFF AND LOAD.

RETURN BACK THE SAME ROUTE.

7.1.1.3 RIET-GAT TAXI RANK (MABOPANE) (Origin), GA-RANKUWA GEORGE MUKHARI HOSPITAL TAXI RANK (Destination) - GPTSH(SOLLDTA)3522.A1(1001KJ1001ON00056740)ALTERNATIVE: FROM RIETGAT MAIN TAXI RANK, LOAD, TURN RIGHT INTO BUITERKANT STREET, PROCEED AND TURN RIGHT INTO COMMISIONER STREET, PROCEED UNTIL WALTER GARAGE, TURN LEFT BETWEEN BLOCK A AND B, PROCEED UNTIL OLD BUS TERMINUS, TURN LEFT AND PROCEED AND PROCEED AND TURN RIGHT INTO LOVEDAY STREET AT TRAFFIC CIRCLE, TURN LEFT INTO MORULA SUN ROAD, PROCEED TO HEBRON ROAD, DROP OFF ONLY, PROCEED AND TURN LEFT INTO OK SHOPPING CENTRE, DROP OFF ONLY, PROCEED STRAIGHT AND JOIN GEORGE MOKHARI ROAD, PROCEED STRAIGHT AND TURN LEFT INTO GEORGE MOKHARI HOSPITAL MAIN TAXI RANK. DROP OFF AND LOAD, RETURN BACK USING SAME ROUTE.

7.1.1.3 RIET-GAT TAXI RANK (MABOPANE) (Origin), Ga-Rankuwa Hospital (Ga-Rankuwa) (Destination) -GPTSH(SOLLDTA)3522.A2(1001KJ1000MP00056741)ALTERNATIVE: FROM REITGAT MAIN TAXI RANK, LOAD, TURN RIGHT INTO BUITERKANT STREET, TURN RIGHT INTO RUTH FIRST ROAD, TURN LEFT INTO M17, PROCEED STRAIGHT AND TURN RIGHT INTO GEORGE MOKHARI ROAD, PROCEED AND TURN RIGHT INTO GEORGE MOKHARI MAIN TAXI RANK ENTER MAIN TAXI RANK, DROP OFF AND LOAD,

RETURN BACK USING THE SAME ROUTE.

7.1.1.3 RIET-GAT TAXI RANK (MABOPANE) (Origin), SOSHANGUVE EXTENSION 10 (Destination) -GPTSH(SOLLDTA)3523(1001KJ10021B00056742)FROM REITGAT MAIN TAXI RANK, LOAD, TURN RIGHT INTO BUITEKANT STREET, TURN RIGHT INTO RUTH FIRST ROAD, TURN LEFT INTO M17, TURN LEFT INTO BLOCK TT

SHOPPING COMPLEX, PROCEED TO REFITLHILEPELE PRIMARY SCHOOL, OFFLOAD AND LOAD, TURN RIGHT INTO COLLEN TAVERN, OFFLOAD AND LOAD, TURN LEFT INTO MADIBA PRIMARY SCHOOL, OFFLOAD AND LOAD, PROCEED AND PASS DITAUNG SECTION NEXT TO ZCC CHURCH, TURN RIGHT INTO EXTENTION 3, OFFLOAD AND LOAD, PROCEED STRAIGHT UNTIL M20 CROSS ROAD, TURN RIGHT INTO KOPANONG RAILWAY STATION, DROP OFF AND LOAD, TURN RIGHT INTO SOSHANGUVE EXTENTION 4, DROP OFF AND LOAD, PROCEED TO PHOMOLONG STATION, OFFLOAD AND LOAD, TURN LEFT INTO M20, PROCEED UNTIL SOSHANGUVE EXTENTION 5, DROP OFF AND LOAD, TURN LEFT INTO SOSHANGUVE EXTENTION 9, DROP OFF AND LOAD, TURN RIGHT INTO EXTENTION 10, DROP OFF AND LOAD, PROCEED STRAIGHT AND PASS TUMISANG DAY CARE CENTRE, PROCEED TO BOIPELO DAY CARE CENTRE, DROP OFF AND LOAD, PROCEED TO KGETHEGO DAY CARE CENTRE, DROP OFF AND LOAD, PROCEED TO AYANDA PRIMARY SCHOOL, OFFLOAD AND LOAD, PROCEED TO NEW SOUTH AFRICA HARDWARE, OFFLOAD AND LOAD, TURN LEFT INTO SOSHANGUVE EXTENTION 2, OFFLOAD AND LOAD, PROCEED AND TURN RIGHT INTO ITUMELENG PRIMARY SCHOOL ROAD, DROP OFF AND LOAD, TURN LEFT INTO SEKHIKHUNI STREET, PROCEED STRAIGHT AND JOIN M17, DROP OFF AND LOAD, TURN LEFT INTO SEKHIKHUNI STREET, PROCEED STRAIGHT AND JOIN

RETURN BACK THE SAME ROUTE

- 7.1.1.3 RIET-GAT TAXI RANK (MABOPANE) (Origin), SOSHANGUVE EXTENTION 10, 12 AND 13 (Destination) -GPTSH(SOLLDTA)3523.A1(1001KJ10021C00056744)ALTERNATIVE: FROM RIETGAT MAIN TAXI RANK, LOAD, TURN RIGHT INTO BUITERKANT STREET, TURN RIGHT INTO RUTH FIRST STREET, OFFLOAD AND LOAD, TURN LEFT INTO M17, OFFLOAD AND LOAD, PROCEED STRAIGHT BETWEEN BLOCK TT AND EXTENTION 1, OFFLOAD AND LOAD, PROCEED AND TURN LEFT IKNTO HEBRON ROAD, OFFLOAD AND LOAD, TURN LEFT INTO EXTENTION 13 AND 12, DROP OFF AND LOAD, PROCEED AND TURN LEFT INTO EXTENTION 10, DROP OFF AND LOAD, PROCEED AND TURN RIGHT INTO KGETHEGO DAY CARE CENTRE ROAD, OFFLOAD AND LOAD, PROCEED TO AYANDA DAY CARE CENTRE, OFFLOAD AND LOAD, RETURN BACK USING THE SAME ROUTE.
- 7.1.1.3 RIET-GAT TAXI RANK (MABOPANE) (Origin), SOSHANGUVE EXTENTION 1 (Destination) -GPTSH(SOLLDTA)3523.A2(1001KJ10021D00056745)ALTERNATIVE: FROM RIETGAT MAIN TAXI RANK, LOAD, TURN RIGHT INTO BUITERKANT STREET, TURN RIGHT INTO RUTH FIRST ROAD, TURN LEFT INTO M17, TURN RIGHT AT FOURWAY STOP, PROCEED AND ENTER EXTENTION 1, DROP OFF AND LOAD, RETURN.

FROM SOSHANGUVE EXTENSION 1, LOAD, PROCEED STRAIGHT INTO HEBRON ROAD, OFFLOAD AND LOAD, PROCEED AND TURN LEFT INTO M17, PROCEED AND TURN RIGHT INTO RUTH FIRST ROAD, PROCEED AND TURN LEFT INTO BUITEKANT STREET, PROCEED AND TURN LEFT INTO RIETGAT MAIN TAXI RANK,

7.1.1.3 RIET-GAT TAXI RANK (MABOPANE) (Origin), WONDERBOOM STATION MAIN TAXI RANK (Destination) -GPTSH(SOLLDTA)3524(1001KJ1001U300056747)FROM RIETGAT MAIN TAXI RANK, LOAD, TURN RIGHT INTO BUITERKANT STREET, TURN LEFT INTO COMMISIONER STREET, OFF- RAMP INTO R566 (ROSSLYN ROAD), TURN RIGHT INTO WILLEM KRUYWAGEL ROAD, DROP OFF AND LOAD, PROCEED AND TURN LEFT INTO DAAN DEWAT NEL ROAD, OFFLOAD AND LOAD, PROCEED AND TURN LEFT INTO GERRIET MARITZ STREET, OFFLOAD AND LOAD, PROCEED AND TO OK SHOPPING COMPLEX, OFFLOAD AND LOAD, PROCEED INTO GERITZ MARITZ STREET, OFFLOAD AND LOAD, TURN RIGHT INTO KOOS DELAREY STREET, OFFLAOD AND LOAD, TURN LEFT INTO RACHEL- DE BEER STREET, DROP OFF AND LOAD, PROCEED UNTIL WONDERBOOOM STATION MAIN TAXI RANK, DROP OFF AND LOAD.

RETURN:

FROM WONERBOOM MAIN TAXI RANK, LOAD, TURN RIGHT INTO RACHEL DE-BEER STREET, TURN LEFT INTO KOOS DELAREY ROAD, PROCEED AND TURN RIGHT INTO DAAN DE-WET NEL SREET, TURN LEFT INTO WILLEM KRYWAGEL ROAD, TURN RIGHT AND JOIN R566, PROCEED AND ON RAMP LEFT ONTO R80, PROCED INTO COMMISSIONER STREET, OFFLOAD, TURN RIGHT INTO BUITERKANT STREET, OFFLOAD, PROCEED AND TURN LEFT INTO RIETGAT MAIN TAXI RANK, OFFLOAD AND LAOD,

7.1.1.3 RIET-GAT TAXI RANK (MABOPANE) (Origin), SOSHANGUVE BLOCK NN (Destination) -GPTSH(SOLLDTA)3512.A1(1001KJ10020200057152)ALTERNATIVE:A1 FROM SOSHANGUVE RIETGAT MAIN TAXI RANK, LOAD, PROCEED STRAIGHT INTO CARAVAN ROAD, OFFLOAD AND LOAD, TURN LEFT BETWEEN BLOCK BB AND DD, OFFLOAD AND LOAD, TURN RIGHT INTO BLOCK DD, OFFLOAD AND LOAD, PROCEED AND MAKE A U-TURN AT END OF ROAD CIRCLE, DROP OFF AND LOAD,

RETURN

FROM BLOCK DD END OF ROAD CIRCLE, PROCEED AND TURN RIGHT BETWEEN BLOCK DD AND BB, OFFLOAD AND LOAD, PROCEED AND TURN LEFT INTO MASHAMAITE GARAGE ROAD, OFFLOAD AND LOAD, PROCEED AND TURN LEFT INTO BUITERKANT STREET, PROCEED AND TURN RIGHT INTO RIETGAT MAIN TAXI RANK, OFFLOAD AND LOAD.

7.1.1.4 SOSHANGUVE RIETGAT MAIN TAXI RANK (Origin), SOSHANGUVE BLOCK F, G AND H. (TRANSFER) (Destination) -GPTSH(SOLLDTA)3501(1001OK10020W00056661)FROM RIETGAT MAIN TAXI RANK, LOAD, TURN RIGHT INTO BUITEKANT STREET, TURN LEFT INTO F WEST ROUTE, PROCEED STRAIGHT, TURN LEFT INTO OLD OFFICE ROAD, AT 3 WAY STOP TURN LEFT INTO TOTAL GARAGE ROAD BLOCK F, PROCEED STRAIGHT BETWEEN BLOCK F AND H, PROCEED STRAIGHT PASS FALALA UNTIL ENGEN GARAGE, BLOCK CC. RETURN BACK LOADING AND OFFLOADING, TURN LEFT INTO VILAKAZI ROAD, PROCEED STRAIGHT AND TURN RIGHT INTO COLLEGE ROAD PROCEED STRAIGHT UNTIL TRANSFER, DROP OFF AND LOAD ALONG THE ROUTE.

RETURN BACK THE SAME ROUTE TO RIETGAT MAIN TAXI RANK.

7.1.1.4 SOSHANGUVE RIETGAT MAIN TAXI RANK (Origin), SOSHANGUVE BLOCK F, G AND H. (TRANSFER) (Destination) - GPTSH(SOLLDTA)3501.A1(1001OK10020W00056663)ALTERNATIVE :A1

FROM RIETGAT MAIN TAXI RANK, LOAD, PROCEED STRAIGHT INTO CARAVAN ROAD, TURN RIGHT INTO BLOCK AA, DROP OFF AND LOAD, PROCEED INTO NYATHIKAZI ROAD. DROP OFF AND LOAD, PROCEED AND TURN LEFT INTO BUITEKANT STREET, DROP OFF AND LOAD, TURN LEFT INTO F WEST ROAD, DROP OFF AND LOAD, PROCEED STRAIGHT AND TURN LEFT INTO OLD OFFICE ROAD, AT 3 WAY STOP TURN LEFT INTO TOTAL GARAGE ROAD BLOCK F, PROCEED STRAIGHT BETWEEN BLOCK F AND H, PROCEED STRAIGHT PASS FALALA UNTIL ENGEN GARAGE, BLOCK CC. RETURN BACK LOADING AND OFFLOADING, TURN LEFT INTO VILAKAZI ROAD, PROCEED STRAIGHT AND TURN RIGHT INTO COLLEGE ROAD PROCEED STRAIGHT UNTIL TRANSFER, DROP OFF AND LOAD ALONG THE ROUTE.

 7.1.1.4 RIET-GAT TAXI RANK (MABOPANE) (Origin), SOSHANGUVE BLOCK K, L AND M ENDING AT CIRCUIT OFFICE (Destination) - GPTSH(SOLLDTA)3501.A3(1001KJ10020X00056672)ALTERNATIVE:3 FROM RIETGAT MAIN TAXI RANK, LOAD, TURN RIGHT INTO BUITERKANT STREET, PROCEED AND TURN RIGHT INTO BLOCK K, DROP OFF AND LOAD, PROCEED STRAIGHT INTO BLOCK M, DROP OFF AND LOAD, PROCEED UNTIL SOSHANGUVE TSHWANE UNIVERSITY OF TECHNOLOGY, DROP OFF AND LOAD, TURN RIGHT INTO T.U.T ROAD, PROCEED UNTIL CIRCUIT OFFICE, DROP OFF AND LOAD.

RETURN:

FROM CIRUIT OFFICE, LOAD, PROCEED STRAIGHT UNTIL T.U.T MAIN GATE, DROP OFF AND LOAD, PROCEED AND TURN RIGHT INTO PHILLIP ROAD, TURN RIGHT INTO BLOCK V V, PROCEED WITHIN BLOCK V V, TURN RIGHT INTO PHILLIP ROAD, PROCEED UNTIL TRANSFER ROAD, DROP OFF AND LOAD, PROCEED STRAIGHT AND RETURN BACK TO RIERGAT MAIN TAXI RANK.

7.1.1.4 RIET-GAT TAXI RANK (MABOPANE) (Origin), SOSHANGUVE BLOCK K, L AND M ENDING AT CIRCUIT OFFICE (Destination) - GPTSH(SOLLDTA)3501.A4(1001KJ10020X00056674)ALTERNATIVE:A4 FROM RIETGAT MAIN TAXI RANK, LOAD, TURN RIGHT INTO BUITERKANT STREET, PROCEED AND TURN RIGHT UNTIL BLOCK K (POWER STATION) PROCEED WITHIN BLOCK K, PROCEED AND PASS MASHIGO FUNERAL UNDERTAKER, PROCEED TURN RIGHT AT KALALA SHOPPING CENTRE (HILTOP), PROCEED STRAIGHT UNTIL T.JUNCTION AND TURN LEFT INTO T.U.T ROAD, TURN RIGHT AND PROCEED TOWARDS T.U.T MAIN GATE, PROCEED AND TURN LEFT INTO PHILLIP ROAD, DROP OFF AND LOAD, TURN RIGHT INTO BLOCK V V, PROCEED WITHIN BLOCK V V, TURN RIGHT INTO PHILLIP ROAD, PROCEED UNTIL TRANSFER ROAD, DROP OFF AND LOAD,

PROCEED STRAIGHT AND RETURN BACK TO RIERGAT MAIN TAXI RANK.

7.1.1.4 RIET-GAT TAXI RANK (MABOPANE) (Origin), ROSSLYN MAIN TAXI RANK (Destination) -

GPTSH(SOLLDTA)3502(1001KJ1001Q600056680)NO INFORMATION ON ARTA FORM FROM REITGAT MAIN TAXI RANK, LOAD, TURN RIGHT INTO BUITERKANT STREET, PROCEED AND PASS COMMISIONER STREET, TURN RIGHT INTO RUTH FIRST STREET, TURN LEFT INTO M17, TURN LEFT INTO M20 (HEBRON ROAD), PROCEED AND TURN RIGHT INTO M20 (ROSSLYN ROAD), TURN RIGHT INTO KITSHOFF STREET, DROP OFF ONLY, TURN LEFT INTO PIET RAUTERNBACH STREET, DROP OFF ONLY, TURN LEFT INTO R566, DROP OFF, TURN RIGHT INTO HARDIE MULLER STREET, DROP OFF, PROCEED AND TURN RIGHT INTO FRANCE DU TOIT STREET, DROP OFF, PROCEED UNTIL BMW FACTORY, DROP OFF, TURN RIGHT INTO COR DELFOS STREET, DROP OFF, TURN RIGHT INTO HENDRIC VAN ECK STREET, DROP OFF, PROCEED AND TURN RIGHT INTO ERNEST OPPENHEIMER STREET, DROP OFF, PROCEED AND TURN LEFT INTO HILIUM STREET, DROP OFF, PROCEED AND TURN RIGHT INTO M20 (ROSSLYN ROAD), PROCEED AND TURN RIGHT INTO PIET PRETORIUS STREET, PROCEED AND TURN RIGHT INTO ROSSLYN MAIN TAXI RANK, DROP OFF AND LOAD. RETURN

FROM ROSSLYN MAIN TAXI RANK, TURN LEFT INTO PIET PRETORIUS STREET, TURN LEFT INTO M20 ROSSLYN ROAD, PROCEED AND TURN LEFT M20 (HEBRON ROAD), TURN RIGHT INTO M17, PROCEED AND TURN RIGHT INTO RUTH FIRST ROAD, TURN LEFT INTO BUITEKANT STREET, PROCEED STRAIGHT TO RIETGAT MAIN TAXI RANK DROP OFF AND LOAD. 7.1.1.4 RIET-GAT TAXI RANK (MABOPANE) (Origin), AKASIA STATION MAIN TAXI RANK (Destination) -GPTSH(SOLLDTA)3503(1001KJ10020Y00056685)FROM RIETGAT MAIN TAXI RANK, LOAD, TURN RIGHT INTO BUITEKANT STREET, PROCEED AND PASS COMMISIONER STREET, TURN RIGHT INTO RUTH FIRST STREET, TURN LEFT INTO M17, TURN LEFT INTO M20 (HEBRON ROAD), PROCEED AND TURN RIGHT INTO M20 (ROSSLYN ROAD), TURN RIGHT INTO PIET PRETORIUS STREET, PROCEED AND TURN LEFT INTO DE-WAAL STREET, TURN RIGHT INTO DOREEN LAAN STREEET, PROCEED AND TURN LEFT INTO FRED OTTO STREET, PROCEED AND ENTER AKASIA STATION MAIN TAXI RANK, DROP OFF AND LOAD.

RETURN USING SAME ROUTE

7.1.1.4 RIET-GAT TAXI RANK (MABOPANE) (Origin), PRETORIA BLOED STREET RETAIL PARK MAIN TAXI RANK (Destination) - GPTSH(SOLLDTA)3505(1001KJ1001MX00056687)FROM RIETGAT MAIN TAXI RANK, LOAD, TURN RIGHT INTO BUITERKANT STREET, PROCEED AND TURN LEFT INTO COMMISIONER STREET, PROCEED STRAIGHT INTO R80, PROCEED STRAIGHT AND TURN RIGHT INTO DF MALAN ROAD, TURN LEFT INTO BOOM STREET, OFFLOAD, TURN RIGH INTO SCHURBAT STREET, DROP OFF ONLY, TURN LEFT INTO VERMEULEN STREET, DROP OFF, TURN LEFT INTO VAN DER- WALT STREET, DROP OFF ONLY, TURN RIGHT INTO BOOM STREET, DROP OFF, TURN RIGHT INTO PRINSLO STREET, TURN RIGHT INTO BLOED STREET, PROCEED AND TURN RIGHT INTO BLOED STREET RETAIL PARK MAIN TAXI RANK. DROP OFF AND LOAD.

RETURN :

FROM BLOED MAIN TAXI RANK, LOAD, TURN RIGHT INTO BLOED STREET, TURN RIGHT INTO DF MALAN ROAD, TURN LEFT INTO R80, PROCEED STRAIGHT INTO COMMISSIONER STREET, PROCEED AND TURN RIGHT INTO BUITERKANT STREET, PROCEED AND TURN LEFT IINTO RIETGAT MAIN TAXI RANK. DROP OFF.

1) AOGPGP0127969 2) MPHO DAVID BALOYI 830621	5491088 3) 6893 PADDINGTON CRESCENT, HEATHERVIEW
3	X38, TSHWANE, 0001 GAMOKONE STINKWATER
	HAMMANSKRAAL TAXI ASSOCIATION.
4) not available New OL	5) 1 x 21 (Seating)
6)	Gazette Number: GPGTSHW925 (22 Aug 2019)

- 7.1.) Proposed List of Routes
- 7.1.1.) Minibus taxi-type service
- 7.1.1.1. BLOED STREET TAXI RANK (Origin), STINKWATER (Destination) -
 - GPTSHGSHTA1203(1001051001T500054683)FROM BLOED STREET MAIN TAXI RANK,LOAD, PROCEED AND TURN RIGHT INTO PAUL KRUGER STREET, OFFLOAD AND LOAD, PROCEED TO WONDERBOOM, OFFLOAD AND LOAD, PROCEED INTO ONDERSTEPOORT, INTO LEFT INTO ROSSLYN ROAD, TURN RIGHT INTO ROSSLYN ROAD ,OFFLOAD AND LOAD, TURN RIGHT INTO SOUTPAN ROAD,PROCEED TO BLOCK R, OFFLOAD AND LOAD, TURN RIGHT INTO KUDUBE ROAD, OFFLOAD AND LOAD, PROCEED TO BLOCK T, OFFLOAD AND LOAD, PROCEED TO F4, PROCEED TO EERSTERUS, OFFLOAD AND LOAD, PROCEED TO MOGOGELO, OFFLOAD AND LOAD, PROCEED TO STINKWATER, OFFLOAD AND LOAD, PROCEED TO REFENTSE RDP SETLEMENT, OFFLOAD AND LOAD, PROCEED TO DILOPYE SUURMAN SKAMPANENG, OFF LOAD AND LOAD, PROCEED TO KANANA OFFLAOD AND LAOD.

RETURN BACK THE SAME WAY TO BLOED STREET MAIN TAXI I RANK.

7.1.1.2. MARABASTAD MAIN TAXI RANK (Origin), HAMMANSKRAAL/(TEMBA CITY) MAIN TAXI RANK (Destination) -GPTSHGSHTA1201(1001IF1001MW00052375)FROM MARABASTAD TAXI RANK, LOAD, PROCEED TO SEVENTH STREET, TURN RIGHT INTO BLOED STREET, TURN RIGHTI INTO D.F. MALAN STREET, PROCEED AND TURN LEFT INTO PAULKRUGER STREET TURN RIGHT INTO (ROSSLYN ROAD) R101, PROCEED AND TURN LEFT TO HAMMANSKRAAL ROAD, OFFLOAD, , , PROCEED AND TURN LEFT INTO KUDUBE ROAD, PROCEED AND TURN RIGHT INTO JUBILEE ROAD, OFFLOAD, PROCEED TO TEMBA CITY SHOPPING CENTRE TEMPORARY ALLOCATED RANK, OFFLOAD, RETURN BACK TO JUBILEE ROAD AND TURN LEFT INTO KUDUBE ROAD PROCEED AND TURN RIGHT INTO R101, PASS HAMMANSKRAAL TAXI RANK, PROCEED WITH R101 UNTIL ROSSLYN ROAD, OFFLOAD AND LOAD, PROCEED AND TURN LEFT INTO PAUL KRUGER STREET, OFFLOAD AND LOAD, PROCEED TO WONDERBOOM OFFLOAD AND LOAD, PROCEED AND TURN RIGHT INTO D.F MALAN STREET, OFFLOAD AND LAOD, TURN LEFT INTO BOOM STREET, OFFLOAD, PROCEED AND TURN RIGHT INTO SCHURBART STREET, OFFLAOD, PROCEED AND TURN LEFT INTO VERMULEN STREET, OFFLOAD, PROCEED AND TURN LEFT INTO BEATRIX STREET, OFFLOAD, TURN LEFT INTO PROES STREET, PROCEED AND TURN RIGHT INTO DU TOIT STREET, PROCEED AND TURN LEFT INTO BLOED STREET, PROCEED AND TURN RIGHT INTO VADERWALDT STREET, PROCEED AND ENTER BLOED STREET TAXI RANK, OFFLOAD AND LOAD. NO LOADING OF PASSENGERS ON RETURN TRIP AT HAMMANSKRAAL TAXI RANK AND ON THE ROUTE IN HAMMANSKRAAL.

7.1.1.3. BAZAAR MAIN TAXI RANK (Origin), MAKAPANSTAD MAIN TAXI RANK (Destination) -

GPTSH(GSHTA)1202(1001TA1001T400054323)FROM BAZAAR TAXI RANK,LOAD, PROCEED TO SEVENTH STREET,PROCEED AND TURN LEFT INTO BOOM STREET,PROCEED AND TURN LEFT INTO PAUL KRUGER STREET, PROCEED TO WONDERBOOM, OFFLOAD

AND LOAD, PROCEED AND TURN LEFT INTO ROSSLYN ROAD, TURN RIGHT INTO SOUTPAN ROAD,OFFLOAD AND LOAD, PROCEED TO BLOCK R,OFFLOAD AND LOAD,PROCEED TO BLOCK V,OFFLOAD AND LOAD, PROCEED TO MOTLE, OFFLOAD AND LOAD, PROCEED TO SWARTDAM, OFFLOAD AND LOAD, PROCEED TO MAKAPANSTAD TAXI RANK, OFFLOAD AND LOAD.

RETURN BACK THE SAME ROUTE TO BAZAAR.

- 7.1.1.4. KOPANONG TAXI RANK (Origin), MABOPANE STATION MAIN TAXI RANK (Destination) -GPTSH(GSHTA)1205(1001T81001T900054324)FROM KOPANONG TAXI RANK, LOAD, PROCEED AND TURN LEFT INTO R101, TURN LEFT INTO KUDUBE ROAD, PROCEED TO KANAKA, OFFLOAD AND LOAD, PROCEED TO SEKAMPANENG, DROP OFF AND LOAD, PROCEED TO SUURMAN, DROP OFF AND LOAD, PROCEED TO DILOPYE DROP OFF AND LOAD, PROCEED TO STINKWATER ,DROP OFF AND LOAD, PROCEED TO EESTERUS DROP OFF AND LOAD, PROCEED TO F4 DROP OFF AND LOAD PROCEED TO MABOPANE TAXI RANK DROP OFF AND LOAD RETURN BACK THE SAME ROUTE
- 7.1.1.5. SOUTPAN MAIN TAXI RANK (Origin), TEMBA MAGISTRATE COURT TAXI RANK (Destination) -GPTSH(GSHTA)1204(1001T71001T600054325)FROM SOUTPAN TAXI RANK,LOAD, PROCEED TO SOUTPAN ROAD, PROCEED STRAIGHT TO MOTLE,OFFLOAD AND LOAD, PROCEED TO MOGOGELE,OFFLOAD AND LOAD, PROCEEDAND TURN LEFT INTO STINKWATER,OFFLOAD AND LAOD, PROCEED TO DILOPYE,OFFLOAD AND LAOD, PROCEED TO SUURMAN,OFFLOAD AND LOAD, PROCEED TO SEKAMPANENG,OFFLOAD AND LOAD, PROCEED TO TEMBA MAGISTRATE COURT, OFFLOAD AND LOAD.

RETURN THE SAME ROUTE.

- 7.1.1.6. MARABASTAD MAIN TAXI RANK (Origin), Newcastle Taxi Rank (Destination) -GPTSH(GSHTA)1206-INP(1001IF20018Z10175862)FROM MARABASTAD BAZAAR TAXI RANK LOAD, TURN LEFT TO SEVENTH STREET, TURN LEFT INTO BOOM STREET, TURN RIGHT TO SCHUBART STREET, TURN LEFT TO SKINNER STREET, TURN RIGHT TO PAUL KRUGER STREET, TURN RIGHT TO SCHEIDING STREET, PROCEED TO BOSMAN STREET, TURN LEFT TO JACOB MARIE LOAD AT BOSMAN STATION TAXI RANK, PROCEED ON JACOB MARIE AND TURN LEFT TO N1, PROCEED TO M1 SOUTH AND PROCEED TO N1, ,TURN LEFT INTO M2 EAST,TURN LEFT INTO N3, PROCEED AND TURN LEFT INTO R26 IN VILLIERS,TURN RIGHT INTO R103,PROCEED AND TURN LEFT INTO R543,TURN RIGHT INTO NEWCASTLE ROAD,PROCEED AND TURN RIGHT INTO VOLKRUST ROAD,TURN RIGHT INTO MURCHISON STREET,TURN RIGHT INTO VOORTREKKER ROAD, PROCEED AND ENTER NEWCASTLE MAIN TAXI RANK,DROP OFF AND LOAD, RETURN BACK USING THE SAME ROUTE
- 7.1.1.7. MARABASTAD MAIN TAXI RANK (Origin), Umtata Main Rank (Destination) -GPTSH(GSHTA)1207-INP(1001IF30014B10175863)FROM MARABASTAD BAZAAR TAXI RANK LOAD, TURN LEFT TO SEVENTH STREET, TURN LEFT INTO BOOM STREET, TURN RIGHT TO SCHUBART STREET, TURN LEFT TO SKINNER STREET, TURN RIGHT TO PAUL KRUGER STREET, TURN RIGHT TO SCHUBART STREET, PROCEED TO BOSMAN STREET, TURN LEFT TO JACOB MARIE LOAD AT BOSMAN STATION TAXI RANK, PROCEED ON JACOB MARIE AND TURN LEFT TO N1, PROCEED TO M1 SOUTH AND PROCEED TO JOIN N1. TOWARDS JOHANNESBURG, TAKE THE EXIT TOWARDS EASTERN BYPASS/N3, KEEP LEFT TOWARDS N3 EAST AND JOIN N3 EAST TOWARDS HEIDELBURG/DURBAN/ N17 SPRINGS, PROCEED STRAIGHT AND PASS HEIDELBERG, VILLIERS, WARDEN, HARRISMITH, ESCOURT, MOOI RIVER, HOWICK, PROCEED STRAIGHT AND TURN RIGHT INTO CITY STREET AT PETERMARITZBURG, PROCEED AND TURN LEFT INTO CHURCH STREET, PROCEED AND TURN RIGHT INTO R56, PROCEED STRAIGHT PASS RICHMOND, IXOPO,UMZIMKHULU DROP OFF AND PROCEED STRAIGHT TO KOKSATAD DROP OFF, PROCEED TO MATATIELE DROP OFF, AND RETURN TO KOKSTAD PROCEED AND JOIN N2 TOWARDS MT AYLIFF DROP OFF, MT FRERE DROP OFF, QUMBU DROP OFF, TSOLO DROP OFF PROCEED STRAIGHT INTO MADEIRA STREET, TURN LEFT INTO EAGLE STREET TEMPORALY ALLOCATED TAXI RANK, LOAD AND RETURN THE SAME ROUTE.
- 7.1.1.8. HAMMANSKRAAL MAIN TAXI RANK (Origin), Thabazimbi (Thabazimbi) (Destination) -GPTSH(GSHTA)1208-INP(1001N15201JO10175864)FROM HAMMANSKRAAL TAXI RANK TO R101, PROCEED TURN LEFT AT BONACORD, PROCEED TURN RIGHT TO N4 ROAD PROCEED, TURN LEFT TO ROSLYN R566, TURN LEFT AGAIN, PROCEED ROSLYN, PROCEED STRAIGHT TO DE WILDT SETTLEMENT LOAD AND OFF LOAD, PROCEED TO BRITS AND TURN RIGHT AT R512, HENDRICVERVOED AVENUE, TURN RIGHT AT CROCODILE STREET TO BRITS TAXI RANK, LOAD AND OFF LOAD, RETURN SAME ROAD TO R566 PROCEED, TURN LEFT TO N4 ROAD PROCEED, OFF RAMP AT SUN CITY ROAD, PROCEED, TURN RIGHT TO MAJAKANENG ROAD, PROCEED AND TURN RIGHT AT FOUR WAY STOP, JOIN NORTHEM ROAD, PROCEED TILL NORTHEM TAXI RANK, LOAD AND OFF LOAD, RETURN SAME ROADS LOAD AND OFF LOAD, PROCEED TO THABAZIMBI TAXI RANK, LOAD AND OFF LOAD. RETURN SAME ROADS LOAD AND OFF LOAD.

7.1.1.9. MARABASTAD MAIN TAXI RANK (Origin), Umtata Main Rank (Destination) -GPTSH(GSHTA)1207A(1001IF30014B10178613)FROM MARABASTAD BAZAAR TAXI RANK LOAD, TURN LEFT TO SEVENTH STREET, TURN LEFT INTO BOOM STREET, TURN RIGHT TO SCHUBART STREET, TURN LEFT TO SKINNER STREET, TURN RIGHT TO PAUL KRUGER STREET, TURN RIGHT TO SCHEIDING STREET, PROCEED TO BOSMAN STREET, TURN LEFT TO JACOB MARIE LOAD AT BOSMAN STATION TAXI RANK, PROCEED ON JACOB MARIE AND TURN LEFT TO N1, PROCEED TO M1 SOUTH AND PROCEED TO JOIN N1. PROCEED AND PASS KROONSTAD, VENTERSBURG, WELKOM, PROCCED TO WYNBURG, PROCEED TO BLOEMFONTEIN, OFFRAMP AND JOIN N6, PROCEED TO RIEDERSBURG DROP OFF, PROCEED AND PASS SMITHFIELD, ROUXVILLE, ALIWAL NORTH DROP OFF ALL THE WAY, PROCEED AND TURN LEFT INTO R56, PROCEED TO LADYGREY, BARKLEY EAST PROCEED TO ELLIOT OFF RAMP ALL THE WAY, PROCEED TO ENGCOBO, TURN LEFT INTO R61, TURN RIGHT INTO MADEIRA STREET, TURN LEFT INTO EAGLE STREET TEMPORARY ALLOCATED TAXI RANK, OFFLOAD AND LOAD. RETURN BACK THE SAME ROUTE.

7.1.1.1 MARABASTAD MAIN TAXI RANK (Origin), Moria City (Polokwane Rural) (Destination) -GPTSH(GSHTA)1208A(1001IF520AI810178617)FROM MARABASTAD TAXI RANK LOAD, PROCEED AND TURN LEFT INTO SENTH STREET, TURN LEFT TO BOOM STREET, PROCEED AND TURN LEFT INTO PAUL KRUGER STREET, TURN RIGHT INTO ROSSLYN ROAD, TURN LEFT INTO R101, PROCEED AND TURN LEFT INTO HAMMANSKRAAL TAXI RANK, LOAD AND OFFLOAD, PROCEED TO JOIN N1 NORTH, PROCEED TO MOKOPANE TAXI RANK OFFLOAD, PROCEED AND JOIN N1 AGAIN TO POLOKWANE, OFFRAMP INTO GROBLER STREET, PROCEED STRAIGHT TO MORIA CITY AND RETURN BACK THE SAME ROUTE

7.1.1.1 MARABASTAD MAIN TAXI RANK (Origin), Postmasburg Taxi Rank (Destination) -GPTSH(GSHTA)1289INP(1001IF9001DM10181013)FROM MARABASTAD TAXI RANK, LOAD, PROCEED TO SEVENTH STREET, TURN RIGHT INTO BLOED
STREET, TURN RIGHTI INTO N1, TURN LEFT INTO N14 PROCEED STRAIGHT AND TURN RIGHT INTO KRUGERSDORP TO VENTERSDORP (N.WEST)PROCEED WITH N14 TO OLIFANTSHOEK, PROCEED STRAGHT TO POSTMASBURG TAXI RANK.
ALTINATIVE ROUTE: FROM N1 TURN LEFT INTO N12, PROCEED AND OFFRAMP INTO R54, PROCEED TO BLOEMHOFF, PROCEED STRAIGHT TO WARRENTON, PROCEED AND TURN RIGHT INTO R374 TO BAKLY WEST, TURN RIGHT INTO R31 TO KURUMAN, PROCEED TO POSTMASBURG TAXI RANK
OFF-LOAD AND LOAD, RETURN BACK THE SAME ROUTE. No. Route Description Route Name National Route Code Board Route Code Route Nodes Printed

1) AOGPGP0127969 2) PJ MTHIMONYE 5606185441085 4	 1325 BLOCK P, SOSHANGUVE, PRETORIA, 0152 Bazaar Pretoria Local and Long Distance Taxi Association
4) not available New OL	5) 1 x 15 (Seating)
6)	Gazette Number: GPGTSHW925 (22 Aug 2019)
7.1.) Proposed List of Routes	

7.1.1.) Minibus taxi-type service

7.1.1.1. MARABASTAD MAIN TAXI RANK (Origin), MABOPANE STATION MAIN TAXI RANK (Destination) -GPTSH(BPLLDTA)0304(1001IF1001T900058456)FROM MARABASTAD MAIN TAXI RANK, LOAD, TURN LEFT INTO MABOPANE HIGHWAY,PROCEED STRAIGHT INTO COMMISSIONER STREET, PROCEED AND TURN RIGHT INTO BUITEKANT STREET, PROCEED AND TURN LEFT INTO MABOPANE STATION, OFFLOAD AND LOAD.

RETURN BACK THE SAME ROUTE

- 7.1.1.2. BELLE OMBRE MAIN TAXI RANK (Origin), Northam (Thabazimbi Rural) (Destination) -GPTSH(BPLALDTA)0307A(1001R91201J810278344)FROM BELLE-OMBRE TAXI RANK IN PRETORIA, PROCEED INTO N4, PROCEED TO R511 THROUGH HARTEBEESPOORT TO MAJAKANENG, TURN RIGHT INTO PILANESBERG R566 ROAD THROUGH BAPONG, DROP OFF AND LOAD, PROCEED ON R566 PASS SEGWAILANE PASS WONDERKOP, PASS MOLOKWANE VILLAGE, BARSEBE, RANKELENYANE, MODIKWEW, LESUNG AT TSITSING TURN AT TSITSING TURN RIGHT INTO R510, PROCEED PASSING FONTEIN, MOGWASE, GA-RAMOKOKA, PROCEED AND TURN RIGHT INTO NORTHAM TAXI RANK TO DROP OFF AND LOAD. RETURN THE SAME ROUTE TO BELLE-OMBRE TAXI RANK IN PRETORIA.
- 7.1.1.3. MARABASTAD MAIN TAXI RANK (Origin), Marblehall (Destination) -GPTSH(BPLALDTA)0303.A(1001IF1100CX10318831)FROM MARABASTAD TAXI RANK, LOAD TURN LEFT INTO BOOM STREET, TURN LEFT INTO SOUTPAN ROAD, PROCEED AND ENTER THE CIRCLE, TURN LEFT INTO BAVIANSPOORT ROAD, PROCEED INTO MOLOTO ROAD, PROCEED INTO R573 IN MHLANGA, TURN LEFT INTO 115 BATALION ROAD, TURN RIGHT INTO R573, PROCEED STRAIGHT AND TURN LEFT INTO MARBLE HALL TAXI RANK. RETURN BACK THE SAME ROUTE. ALTERNATIVE: FROM MARABASTAD TAXI RANK, LOAD TURN LEFT INTO BOOM STREET, TURN LEFT INTO

SOUTPAN ROAD, PROCEED AND ENTER THE CIRCLE, TURN LEFT INTO BAVIANSPOORT ROAD, PROCEED INTO MOLOTO ROAD, PROCEED INTO R573 IN MHLANGA, PROCEED ON R573 TURN LEFT INTO MARBLE HALL TAXI RANK AND BACK THE SAME ROUTE.

7.1.1.4. MARABASTAD MAIN TAXI RANK (Origin), Brits Taxi Rank (Destination) -

GPTSH(BPLALDTA)0303(1001IF6000Z810198844)FROM PRETORIA MARABASTAD TAXI RANK, LOAD, TURN LEFT INTO COWIE STREET, PROCEED

AND PASS BOOM STREET, TURN RIGHT INTO DF MALAN, OFFRAMP INTO VAN DER HOF ROAD, PROCEED STRAIGHT PASS SWARTSPRUIT, PROCEED AND PASS BOKENHOUTKLOOF ROAD DROP OFF AND LOAD AND PASS R566, TURN RIGHT INTO CROCODILE STREET, PROCEED STRAIGHT INTO BRITS TAXI RANK DROP OFF AND RETURN INTO, TURN R511, TURN LEFT INTO PIENAAR STREET, PROCEED INTO HYPER TRUNK TAXI RANK DROP OFF AND LOAD.

ON RETURN: FROM VAN DER HOF ROAD, TURN LEFT INTO BAZAAR STREET, TURN RIGHT INTO COWIE STREET, PROCEED AND ENTER PRETORIA MARABASTAD TAXI RANK.

7.1.1.5. MARABASTAD MAIN TAXI RANK (Origin), modimolle (Nylstroom) (Destination) -GPTSH(BPLALDTA)0301(1001IF520ANG10198845)FROM MARABASTAD TAXI RANK, LOAD TURN LEFT INTO BOOM STREET, TURN LEFT INTO SOUTPAN ROAD, PROCEED AND ENTER THE CIRCLE, TURN RIGHT INTO N1. PROCEED STRAIGHT AND OFF RAMP INTO MARBLE HALL ROAD R33, PROCEED STRAIGHT INTO MODIMOLLE PLAZA TAXI RANK OFFLOAD AND LOAD AND RETURN BACK THE SAME ROUTE.

ALTINATIVE:MODIMOLLE B ROUTE: FROM MARABASTAD TAXI RANK, LOAD AND TURN LEFT INTO COWIE STREET, PROCEED STRAIGHT AND TURN RIHGT INTO BLOED STREET, TURN RIGHT INTO DF MALAN, PROCEED TO WONDERBOOM ROAD AND TURN RIGHT INTO R566, PRCEED AND TURN LEFT INTO R101 AND THEN RIGHT INTO MODIMOLLE TAXI RANK OFFLOAD AND LOAD, RETURN BACK THE SAME ROUTE

- 7.1.1.6. MARABASTAD MAIN TAXI RANK (Origin), JANE FURSE MAIN TAXI RANK* (Destination) -GPTSH(BPLALDTA)0305(1001IF1001ZA10198846)FROM PRETORIA MARABASTAD TAXI RANK LOAD, TURN LEFT INTO BOOM STREET, TURN RIGHT INTO SCHUBERT STREET, PROCEED AND TURN LEFT INTO SCHOEMAN STREET, PROCEED STRAIGHT AND JOIN N4 TO BRONKORSTPRUIT, PROCEED AND JOIN R25 PROCEED STRAIGHT AND TURN RIGHT INTO R25, AT THE FOURWAYS STOP TURN LEFT TO BRONKONSPRUIT, PROCEED STRAIGHT ON R25, PASS BRONKONSPRUIT, VERENA, DENNILTON UP TO GROBLERSDAL DROP OFF, PROCEED STRAIGHT ON R25, PROCEED AND TURN LEFT AND DROP OFF AT THE FOLLOWING TOWNS: MOTETEMA, TAFELKOP, EENSGEVONDEN, ZUIKERBOSCPLAAS, LUCKAU, VRISCHGEWAAS, GEMSOBOKSPRUIT, KLIPSPRUIT, VIERFONTEIN, VLEESCHBOOM, NEBO, RIETFONTEIN, UITKYK, GLENCOWIE, OUDE STAD, MASELEROEM STAD, VERGELEGEN, PROCEED STRAIGHT AND TURN RIGHT INTO JANE FURSE TAXI RANK DROP OFF AND LOAD, RETURN BACK THE SAME ROUTE TO PRETORIA MARABASTAD TAXI RANK.
- 7.1.1.7. MARABASTAD MAIN TAXI RANK (Origin), WONDERKOP TAXI RANK (Destination) -GPTSH(BPLALDTA)0306(1001IF10024N00198849)FROM BAZAAR TAXI RANK LOADTURN LEFT INTO COWIE STREET, RIGHT INTO BLOED STREET, PROCEED AND TURN RIGHT INTO DF MALAN, PROCEED AND JOIN R511, PROCEED THROUGH HARTEBEES TO MAJAKANENG, TURN RIGHT NITO PILANES R566 THROUGH TO BAPONG, TURN LEFT INTO SEGWAILANE TO WONDERKOP TAXI RANK OFFLOAD AND LOAD, RETURN BACK THE SAME ROUTE TO BAZAAR TAXI RANK. ALTINATIVE: FROM BAZAAR TAXI RANK LOADTURN LEFT INTO COWIE STREET, RIGHT INTO BLOED STREET,

ALTINATIVE: FROM BAZAAR TAXI RANK LOADTURN LEFT INTO COWIE STREET, RIGHT INTO BLOED STREET, PROCEED AND TURN RIGHT INTO DF MALAN, PROCEED AND JOIN R511, PROCEED THROUGH HARTEBEES ROAD TURN LEFT INTO R104, PROCEED TO DAMDORAIN OFFLOAD AND PROCEED TO MAJAKANENG, TURN RIGHT INTO PILANES R566 THROUGH TO BAPONG, TURN LEFT INTO BOP MINE OFFLOAD AND RETURN TO WONDERKOP ROAD, PROCEED AND TURN LEFT INTO SEGWAILANE OFFLOAD AND LOAD AND PROCEED TO WONDERKOP TAXI RANK OFFLOD AND LOAD AND RETURN BACK THE SAME ROUTE.

7.1.1.8. BELLE OMBRE MAIN TAXI RANK (Origin), Northam (Thabazimbi Rural) (Destination) -

GPTSH(BPLADTA)0307(1001R91201J810278341)FROM PRETORIA BELLE-OMBRE TAXI RANK, LOAD TURN LEFT INTO COWIE STREET, PROCEED AND PASS BOOM STREET, TURN RIGHT INTO BLOED STREET, TURN RIGHT INTO DF MALAN ROAD, OFF RAMP INTO VAN DER HOF ROAD, PROCEED STRAIGHT PASS SWARTSPRUIT, PROCEED INTO BOKENHOUTKLOOF ROAD DROP OFF AND LOAD, PROCEED AND PASS R55, TURN RIGHT INTO CROCODILE STREET, PROCEED STRAIGHT INTO BRITS TAXI RANK, DROP OFF AND LOAD. RETURN TO R511 PROCEED AND PASS WOLWELKRANS ROAD, PASS BETHABIE ROAD, PROCEED TO KLIPOP OFF LOAD AND LOAD, PROCEED IN R511 TO SANDDRIFT OFF AND LOAD, PROCEED PASS KAMEEL DRIFT ROAD, KLIP PLAAT ROAD, PASS R530, PASS LEEUPORT ROAD, TURN LEFT INTO BOTHA STREET PROCEED AND PASS BESTERKRAAL ROAD, PASS KOEDOESKOPP ROAD TURN LEFT INTO BOTHA STREET PROCEED AND TURN LEFT INTO NORTHAM TAXI RANK, DROP OFF AND LOAD. RETURN THE SAME ROUTE TO BELLE-OMBRE TAXI RANK IN PRETORIA.

7.1.1.9. MARABASTAD MAIN TAXI RANK (Origin), Brits Taxi Rank (Destination) -GPTSH(BPLALDTA)0303a.INP(1001IF6000Z810058114)0303 FROM PRETORIA MARABASTAD TAXI RANK, LOAD, TURN LEFT INTO COWIE STREET, PROCEED AND PASS BOOM STREET, TURN RIGHT INTO DF MALAN, OFFRAMP INTO VAN DER HOF ROAD, PROCEED STRAIGHT PASS SWARTSPRUIT, PROCEED AND PASS

BOKENHOUTKLOOF ROAD, PROCEED AND PASS R511, PROCEED STRAIGHT INTO N4, PROCEED PASS R566, TURN RIGHT INTO CROCODILE STREET, PROCEED STRAIGHT INTO BRITS TAXI RANK. DROP OFF AND LOAD.

RETURN BACK USING THE SAME ROUTE.

ON RETURN: FROM VAN DER HOF ROAD, TURN LEFT INTO BAZAAR STREET, TURN RIGHT INTO COWIE STREET, PROCEED AND ENTER PRETORIA MARABASTAD TAXI RANK.

7.1.1.1 MARABASTAD MAIN TAXI RANK (Origin), SOSHANGUVE BLOCK T AND V (Destination) -GPTSH(BPLLDTA)0302(1001IF10021800058454)FROM PRETORIA MARABASTAD TAXI RANK, LOAD, TURN LEFT INTO COWIE STREET, PROCEED AND PASS BOOM STREET, TURN RIGHT INTO DF MALAN, PROCEED AND TURN LEFT INTO PAUL KRUGER STREET, PROCEED TO WONDERBOOM ROAD, TURN LEFT INTO R566, AT THE ROBBOT TURN RIGHT INTO ONDERSTEPOORT RD, PROCEED AND ENTER SOSHANGUVE BLOCK MM, ENTER BLOCK P, ENTER BLOCK Y, R, X, W, S, T, V AND BLOCK KK, DROP OFF ONLY, TURN AT BLOCK T, DROP OFF AND LOAD AND RETURN BACK THE SAME ROUTE TO PRETORIA MARABASTAD TAXI RANK. PICK UP ALL THE WAY UP TO PRETORIA MARABASTAD TAXI RANK

ALTERNATIVELY:

FROM DF MALAN TURN LEFT INTO MABOPANE HIGHWAY, PROCEED AND PASS BLOCK XX, PROCEED AND PASS BLOCK L, TURN RIGHT AT TOTAL GARAGE, PROCEED STRAIGHT INTO BLOCK H, G, F, BB, GG. DROP OFF, PROCEED UNTIL BLOCK JJ DROP OFF AND LOAD. RETURN BACK THE SAME ROUTE

7.1.1.1 MARABASTAD MAIN TAXI RANK (Origin), Marble Hall (Marblehall) (Via Point 1), Marble Hall (Marblehall) (Destination) -GPTSH(BPLALDTA)0303.INP(1001IF8201N610058112)0304 FROM MARABASTAD TAXI RANK, LOAD TURN LEFT INTO BOOM STREET, TURN LEFT INTO SOUTPAN ROAD, PROCEED AND ENTER THE CIRCLE, TURN LEFT INTO BAVIANSPOORT ROAD, PROCEED INTO MOLOTO ROAD, PROCEED INTO R573 IN MHLANGA, TURN LEFT INTO 15 BATALION ROAD, TURN RIGHT INTO VALBANK ROAD, PROCEED AND TURN LEFT INTO R573, PROCEED AND TURN LEFT INTO MARBLE HALL TAXI RANK.

RETURN USING SAME ROUTE

1) AOGPGP0127969 2) PJ MTHIMONYE 5606185441085 5	 1325 BLOCK P, SOSHANGUVE, PRETORIA, 0152 Bazaar Pretoria Local and Long Distance Taxi Association
4) not available New OL6)	5) 1 x 15 (Seating) Gazette Number: GPGTSHW925 (22 Aug 2019)

7.1.) Proposed List of Routes

7.1.1.) Minibus taxi-type service

7.1.1.1. MARABASTAD MAIN TAXI RANK (Origin), Marble Hall (Marblehall) (Via Point 1), Marble Hall (Marblehall) (Destination) -GPTSH(BPLALDTA)0303.INP(1001IF8201N610058112)0304 FROM MARABASTAD TAXI RANK, LOAD TURN LEFT INTO BOOM STREET, TURN LEFT INTO SOUTPAN ROAD, PROCEED AND ENTER THE CIRCLE, TURN LEFT INTO BAVIANSPOORT ROAD, PROCEED INTO MOLOTO ROAD, PROCEED INTO R573 IN MHLANGA, TURN LEFT INTO 15 BATALION ROAD, TURN RIGHT INTO VALBANK ROAD, PROCEED AND TURN LEFT INTO R573, PROCEED AND TURN LEFT INTO MARBLE HALL TAXI RANK.

RETURN USING SAME ROUTE

7.1.1.2. MARABASTAD MAIN TAXI RANK (Origin), Brits Taxi Rank (Destination) -

GPTSH(BPLALDTA)0303a.INP(1001IF6000Z810058114)0303 FROM PRETORIA MARABASTAD TAXI RANK, LOAD, TURN LEFT INTO COWIE STREET, PROCEED AND PASS BOOM STREET, TURN RIGHT INTO DF MALAN, OFFRAMP INTO VAN DER HOF ROAD, PROCEED STRAIGHT PASS SWARTSPRUIT, PROCEED AND PASS BOKENHOUTKLOOF ROAD, PROCEED AND PASS R511, PROCEED STRAIGHT INTO N4, PROCEED PASS R566, TURN RIGHT INTO CROCODILE STREET, PROCEED STRAIGHT INTO BRITS TAXI RANK. DROP OFF AND LOAD.

RETURN BACK USING THE SAME ROUTE.

ON RETURN: FROM VAN DER HOF ROAD, TURN LEFT INTO BAZAAR STREET, TURN RIGHT INTO COWIE STREET, PROCEED AND ENTER PRETORIA MARABASTAD TAXI RANK.

7.1.1.3. MARABASTAD MAIN TAXI RANK (Origin), SOSHANGUVE BLOCK T AND V (Destination) -GPTSH(BPLLDTA)0302(1001IF10021800058454)FROM PRETORIA MARABASTAD TAXI RANK, LOAD, TURN LEFT

INTO COWIE STREET, PROCEED AND PASS BOOM STREET, TURN RIGHT INTO DF MALAN, PROCEED AND TURN LEFT INTO PAUL KRUGER STREET, PROCEED TO WONDERBOOM ROAD, TURN LEFT INTO R566, AT THE ROBBOT TURN RIGHT INTO ONDERSTEPOORT RD, PROCEED AND ENTER SOSHANGUVE BLOCK MM, ENTER BLOCK P, ENTER BLOCK Y, R, X, W, S, T, V AND BLOCK KK, DROP OFF ONLY, TURN AT BLOCK T, DROP OFF AND LOAD AND RETURN BACK THE SAME ROUTE TO PRETORIA MARABASTAD TAXI RANK. PICK UP ALL THE WAY UP TO PRETORIA MARABASTAD TAXI RANK

ALTERNATIVELY:

FROM DF MALAN TURN LEFT INTO MABOPANE HIGHWAY, PROCEED AND PASS BLOCK XX, PROCEED AND PASS BLOCK L, TURN RIGHT AT TOTAL GARAGE, PROCEED STRAIGHT INTO BLOCK H, G, F, BB, GG. DROP OFF, PROCEED UNTIL BLOCK JJ DROP OFF AND LOAD. RETURN BACK THE SAME ROUTE

7.1.1.4. MARABASTAD MAIN TAXI RANK (Origin), MABOPANE STATION MAIN TAXI RANK (Destination) -GPTSH(BPLLDTA)0304(1001IF1001T900058456)FROM MARABASTAD MAIN TAXI RANK, LOAD, TURN LEFT INTO MABOPANE HIGHWAY,PROCEED STRAIGHT INTO COMMISSIONER STREET, PROCEED AND TURN RIGHT INTO BUITEKANT STREET, PROCEED AND TURN LEFT INTO MABOPANE STATION, OFFLOAD AND LOAD.

RETURN BACK THE SAME ROUTE

- 7.1.1.5. BELLE OMBRE MAIN TAXI RANK (Origin), Northam (Thabazimbi Rural) (Destination) -GPTSH(BPLADTA)0307(1001R91201J810278341)FROM PRETORIA BELLE-OMBRE TAXI RANK, LOAD TURN LEFT INTO COWIE STREET, PROCEED AND PASS BOOM STREET, TURN RIGHT INTO BLOED STREET, TURN RIGHT INTO DF MALAN ROAD, OFF RAMP INTO VAN DER HOF ROAD, PROCEED STRAIGHT PASS SWARTSPRUIT, PROCEED INTO BOKENHOUTKLOOF ROAD DROP OFF AND LOAD, PROCEED AND PASS R55, TURN RIGHT INTO CROCODILE STREET, PROCEED STRAIGHT INTO BRITS TAXI RANK, DROP OFF AND LOAD. RETURN TO R511 PROCEED AND PASS WOLWELKRANS ROAD, PASS BETHABIE ROAD, PROCEED TO KLIPOP OFF LOAD AND LOAD, PROCEED IN R511 TO SANDDRIFT OFF AND LOAD, PROCEED PASS KAMEEL DRIFT ROAD, KLIP PLAAT ROAD, PASS R530, PASS LEEUPORT ROAD, TURN LEFT INTO R510 PROCEED PASS PYLKOP ROAD PASS BESTERKRAAL ROAD, PASS KOEDOESKOPP ROAD TURN LEFT INTO BOTHA STREET PROCEED AND TURN LEFT INTO NORTHAM TAXI RANK, DROP OFF AND LOAD. RETURN THE SAME ROUTE TO BELLE-OMBRE TAXI RANK IN PRETORIA.
- 7.1.1.6. BELLE OMBRE MAIN TAXI RANK (Origin), Northam (Thabazimbi Rural) (Destination) -GPTSH(BPLALDTA)0307A(1001R91201J810278344)FROM BELLE-OMBRE TAXI RANK IN PRETORIA, PROCEED INTO N4, PROCEED TO R511 THROUGH HARTEBEESPOORT TO MAJAKANENG, TURN RIGHT INTO PILANESBERG R566 ROAD THROUGH BAPONG, DROP OFF AND LOAD, PROCEED ON R566 PASS SEGWAILANE PASS WONDERKOP, PASS MOLOKWANE VILLAGE, BARSEBE, RANKELENYANE, MODIKWEW, LESUNG AT TSITSING TURN AT TSITSING TURN RIGHT INTO R510, PROCEED PASSING FONTEIN, MOGWASE, GA-RAMOKOKA, PROCEED AND TURN RIGHT INTO NORTHAM TAXI RANK TO DROP OFF AND LOAD. RETURN THE SAME ROUTE TO BELLE-OMBRE TAXI RANK IN PRETORIA.
- 7.1.1.7. MARABASTAD MAIN TAXI RANK (Origin), JANE FURSE MAIN TAXI RANK* (Destination) -GPTSH(BPLALDTA)0305(1001IF1001ZA10198846)FROM PRETORIA MARABASTAD TAXI RANK LOAD, TURN LEFT INTO BOOM STREET, TURN RIGHT INTO SCHUBERT STREET, PROCEED AND TURN LEFT INTO SCHOEMAN STREET, PROCEED STRAIGHT AND JOIN N4 TO BRONKORSTPRUIT, PROCEED AND JOIN R25 PROCEED STRAIGHT AND TURN RIGHT INTO R25, AT THE FOURWAYS STOP TURN LEFT TO BRONKONSPRUIT, PROCEED STRAIGHT ON R25, PASS BRONKONSPRUIT, VERENA, DENNILTON UP TO GROBLERSDAL DROP OFF, PROCEED STRAIGHT ON R25, PROCEED AND TURN LEFT AND DROP OFF AT THE FOLLOWING TOWNS: MOTETEMA, TAFELKOP, EENSGEVONDEN, ZUIKERBOSCPLAAS, LUCKAU, VRISCHGEWAAS, GEMSOBOKSPRUIT, KLIPSPRUIT, VIERFONTEIN, VLEESCHBOOM, NEBO, RIETFONTEIN, UITKYK, GLENCOWIE, OUDE STAD, MASELEROEM STAD, VERGELEGEN, PROCEED STRAIGHT AND TURN RIGHT INTO JANE FURSE TAXI RANK DROP OFF AND LOAD, RETURN BACK THE SAME ROUTE TO PRETORIA MARABASTAD TAXI RANK.
- 7.1.1.8. MARABASTAD MAIN TAXI RANK (Origin), WONDERKOP TAXI RANK (Destination) -GPTSH(BPLALDTA)0306(1001IF10024N00198849)FROM BAZAAR TAXI RANK LOADTURN LEFT INTO COWIE STREET, RIGHT INTO BLOED STREET, PROCEED AND TURN RIGHT INTO DF MALAN, PROCEED AND JOIN R511, PROCEED THROUGH HARTEBEES TO MAJAKANENG, TURN RIGHT NITO PILANES R566 THROUGH TO BAPONG, TURN LEFT INTO SEGWAILANE TO WONDERKOP TAXI RANK OFFLOAD AND LOAD, RETURN BACK THE SAME ROUTE TO BAZAAR TAXI RANK. ALTINATIVE: FROM BAZAAR TAXI RANK LOADTURN LEFT INTO COWIE STREET, RIGHT INTO BLOED STREET,

ALTINATIVE: FROM BAZAAR TAXI RANK LOADTURN LEFT INTO COWIE STREET, RIGHT INTO BLOED STREET, PROCEED AND TURN RIGHT INTO DF MALAN, PROCEED AND JOIN R511, PROCEED THROUGH HARTEBEES ROAD TURN LEFT INTO R104, PROCEED TO DAMDORAIN OFFLOAD AND PROCEED TO MAJAKANENG, TURN RIGHT INTO PILANES R566 THROUGH TO BAPONG, TURN LEFT INTO BOP MINE OFFLOAD AND RETURN TO WONDERKOP ROAD, PROCEED AND TURN LEFT INTO SEGWAILANE OFFLOAD AND LOAD AND PROCEED TO WONDERKOP TAXI RANK OFFLOD AND LOAD AND RETURN BACK THE SAME ROUTE.

7.1.1.9. MARABASTAD MAIN TAXI RANK (Origin), Brits Taxi Rank (Destination) -

GPTSH(BPLALDTA)0303(1001IF6000Z810198844)FROM PRETORIA MARABASTAD TAXI RANK, LOAD, TURN LEFT INTO COWIE STREET, PROCEED

AND PASS BOOM STREET, TURN RIGHT INTO DF MALAN, OFFRAMP INTO VAN DER HOF ROAD, PROCEED STRAIGHT PASS SWARTSPRUIT, PROCEED AND PASS BOKENHOUTKLOOF ROAD DROP OFF AND LOAD AND PASS R566, TURN RIGHT INTO CROCODILE STREET, PROCEED STRAIGHT INTO BRITS TAXI RANK DROP OFF AND RETURN INTO, TURN R511, TURN LEFT INTO PIENAAR STREET, PROCEED INTO HYPER TRUNK TAXI RANK DROP OFF AND LOAD.

ON RETURN: FROM VAN DER HOF ROAD, TURN LEFT INTO BAZAAR STREET, TURN RIGHT INTO COWIE STREET, PROCEED AND ENTER PRETORIA MARABASTAD TAXI RANK.

7.1.1.1 MARABASTAD MAIN TAXI RANK (Origin), modimolle (Nylstroom) (Destination) -GPTSH(BPLALDTA)0301(1001IF520ANG10198845)FROM MARABASTAD TAXI RANK, LOAD TURN LEFT INTO BOOM STREET, TURN LEFT INTO SOUTPAN ROAD, PROCEED AND ENTER THE CIRCLE, TURN RIGHT INTO N1. PROCEED STRAIGHT AND OFF RAMP INTO MARBLE HALL ROAD R33, PROCEED STRAIGHT INTO MODIMOLLE PLAZA TAXI RANK OFFLOAD AND LOAD AND RETURN BACK THE SAME ROUTE.

ALTINATIVE:MODIMOLLE B ROUTE: FROM MARABASTAD TAXI RANK, LOAD AND TURN LEFT INTO COWIE STREET, PROCEED STRAIGHT AND TURN RIHGT INTO BLOED STREET, TURN RIGHT INTO DF MALAN, PROCEED TO WONDERBOOM ROAD AND TURN RIGHT INTO R566, PRCEED AND TURN LEFT INTO R101 AND THEN RIGHT INTO MODIMOLLE TAXI RANK OFFLOAD AND LOAD, RETURN BACK THE SAME ROUTE

7.1.1.1 MARABASTAD MAIN TAXI RANK (Origin), Marblehall (Destination) -GPTSH(BPLALDTA)0303.A(1001IF1100CX10318831)FROM MARABASTAD TAXI RANK, LOAD TURN LEFT INTO BOOM STREET, TURN LEFT INTO SOUTPAN ROAD, PROCEED AND ENTER THE CIRCLE, TURN LEFT INTO BAVIANSPOORT ROAD, PROCEED INTO MOLOTO ROAD, PROCEED INTO R573 IN MHLANGA, TURN LEFT INTO 115 BATALION ROAD, TURN RIGHT INTO R573, PROCEED STRAIGHT AND TURN LEFT INTO MARBLE HALL TAXI RANK. RETURN BACK THE SAME ROUTE. ALTERNATIVE: FROM MARABASTAD TAXI RANK, LOAD TURN LEFT INTO BOOM STREET, TURN LEFT INTO SOUTPAN ROAD, PROCEED AND ENTER THE CIRCLE, TURN LEFT INTO BAVIANSPOORT ROAD, PROCEED INTO MOLOTO ROAD, PROCEED INTO R573 IN MHLANGA, PROCEED ON R573 TURN LEFT INTO MARBLE HALL TAXI RANK AND BACK THE SAME ROUTE.

1) AOGPGP0127972 2) THABO KOOS TSOTETSI 1 6810165637089

4) not available New OL

3) STAND 2288, ROSSLYN X44, TSHWANE, 0200 ERASMUS AKASIA TAXI ASSOCIATION
5) 1 x 15 (Seating)

Gazette Number: GPGTSHW925 (22 Aug 2019)

6)

- 7.1.) Proposed List of Routes
- 7.1.1.) Minibus taxi-type service
- 7.1.1.1. ERASMUS MAIN TAXI RANK (Origin), Central City(ok) (Central City(ok)) (Destination) -GPTSH(EATA)1106(1001QJ1000N000168192)FROM ERASMUS TAXI RANK TURN LEFT INTO M20, PROCEED AND TURN LEFT INTO M17, PROCEED STRAIGHT AND TURN LEFT INTO CENTRAL CITY TAXI RANK, ALTERNATIVELY PROCEED FROM M20 TO MANGOPE HIGH-WAY, PROCEED STRAIGHT AND TURN RIGHT AT IPELENG TRAFFIC DEPARTMENT, TURN RIGHT INTO M17, TURN RIGHT INTO CENTRAL CITY TAXI RANK, RETURN BACK THE SAME ROUTE.
- 7.1.1.2. ERASMUS MAIN TAXI RANK (Origin), Brits Taxi Rank (Destination) -GPTSH(EATA)1105(1001QJ6000Z810169663)FROM ERASMUS TAXI RANK TURN LEFT INTO M20, PROCEED AND TURN RIGHT INTO M17, TURN RIGHT INTO R566, PROCEED AND TURN LEFT INTO BEHRENS AVENUE, PROCEED STRAIGHT AND TURN LEFT INTO BEHRENS TAXI RANK BRITS

ALTERNATIVE RETURN ROUTE:A1

FROM ERASMUS TAXI RANK TURN LEFT INTO M20, PROCEED STRAIGHT TO MANGOPE, HEBRON, KGABALATSANE, RABOKALA, OSKRAAL, CENTREVILLE TO LETLHABILE, TURN LEFT INTO LETLHABILE NEW ROAD, TURN RIGHT INTO R566, RIGHT INTO R511 AND LEFT INTO PIENAAR STREET, TURN LEFT INTO BEHRENS AVENUE TO BEHRENS TAXI RANK, RETURN BACK THE SAME ROUTE.

7.1.1.3. ERASMUS MAIN TAXI RANK (Origin), PRETORIA MARABASTAD STATION MAIN TAXI RANK (Destination) -GPTSH(EATA)1102(1001QJ1001QC00168184)FROM ERASMUS MAIN TAXI RANK, LOAD, TURN RIGHT INTO M20, TURN LEFT INTO SEKOKO ROAD, PROCEED AND TURN LEFT INTO M17, TURN LEFT INTO BLOCK TT, PROCEED THROUGH EXTENTIONS 2,3 & 4, TURN LEFT INTO M20, PROCEED STRAIGHT AND CROSS R566 INTERSECTION, PROCEED AND INTO DOREEN AVENUE, TURN LEFT INTO DAN DE WET NEL ROAD, TURN LEFT INTO GERT MARITZ STREET, PROCEED AND TURN RIGHT KOOS DE LA REY STREET, TURN LEFT INTO RACHEL DE BEER STREET, TURN RIGHT INTO PAUL KRUGER STREET, PROCEED AND TURN RIGHT INTO DF MALAN ROAD, TURN LEFT INOT BOOM STREET, TURN LEFT INTO POTGITER STREET, PROCEED AND ENTER PRETORIA MARABASTAD MAIN TAXI RANK.DROP OFF AND LOAD.

PASSENGERS TO BE LOADED AND OFFLOADED ALONG THE ROUTE.

RETURN ROUTE:

FROM PRETORIA MARABASTAD MAIN TAXI RANK, LOAD, TURN LEFT INTO BOOM STREET, TURN LEFT INTO PAUL KRUGER STREET, PROCEED AND TURN LEFT INTO RACHEL DE BEER STREET, TURN LEFT INTO BRITS ROAD, TURN RIGHT INTO DOREEN AVENUE, PROCEED STRAIGHT INTO M20, PROCEED AND CROSS M35, PROCEED INTO EXTENTIONS 2 AND 4, PROCEED INTO BLOCK TT, TURN LEFT INTO M17, TURN RIGHT INTO M20, PROCEED AND TURN LEFT INTO ERASMUS MAIN TAXI RANK. DROP OFF AND LOAD PASSENGERS WILL BE PICKED UP ALONG THE ROUTE:

ALTERNATIVE A1

FROM ERASMUS MAIN TAXI RANK, LOAD, TURN RIGHT INTO M20, PROCEED TO ROSSLYN, TURN LEFT INTO R566, TURN RIGHT INTO PAUL KRUGER STREET, TURN LEFT INTO VERMOELEN STREET, TURN LEFT INTO BETRIX STREET, TURN LEFT INTO SOUTPANSBERG STREET, TURN LEFT INTO DOCTOR SAVAGE STREET, TURN RIGHT INTO BLOED STREET, PROCEED AND TURN RIGHT INTO POTGITER, PROCEED AND ENTER INTO PRETORIA MARABASTAD MAIN TAXI RANK. DROP OFF AND LOAD PASSENGERS WILL BE PICKED UP AND DROPPED OFF ALONG THE ROUTE.

RETURN ROUTE:

7.1.1.4. ERASMUS MAIN TAXI RANK (Origin), PRETORIA BLOED STREET MAIN TAXI RANK (Destination) -GPTSH(EATA)1104(1001QJ1001OL00168185)

FROM ERASMUS MAIN TAXI RANK, LOAD, TURN RIGHT INTO M20, PROCEED AND CROSS M17 INTERSECTION, TURN RIGHT INTO AYANDA SCHOOL ROAD, PROCEED INTO EXTENTIONS 8, 9 AND 10, PROCEED AND TURN RIGHT INTO M20, TURN LEFT INTO R566, TURN LEFT INTO R80, PROCEED AND TURN LEFT INTO R55, TURN LEFT INTO WILLEM STREET, TURN LEFT INTO CLEREMONT STREET, TURN LEFT INTO MOOT STREET, TURN RIGHT INTO DF MALAN ROAD, TURN LEFT INTO BOOM STREET, TURN RIGHT INTO SCHUBBAT STREET TURN LEFT INTO VERMOELEN STREET, TURN LEFT INTO DU TOIT STREET, TURN LEFT INTO BLOED STREET, PROCEED AND TURN RIGHT INTO PRETORIA BLOED STREET MAIN TAXI RANK. DROP OFF AND LOAD

PASSENGERS WILL BE PICKED UP AND DROPPED OFF ALONG THIS ROUTE EXCEPT ON R80 AND R55 ROADS.

RETURN ROUTE:

FROM PRETORIA BLOED STREET MAIN TAXI RANK, LOAD, TURN RIGHT INTO BLOED STREET, TURN RIGHT INTO PAUL KRUGER STREET, TURN LEFT INTO R566, TURN RIGHT INTO M20, TURN LEFT INTO AYANDA SCHOOL ROAD, TURN LEFT INTO M20, PROCEED AND TURN LEFT INTO ERASMUS MAIN TAXI RANK.

PASSENGERS WILL BE PICKED UP AND DROPPED OFF ALONG THIS ROUTE EXCEPT ON R80 AND R55 ROADS.

ALTERNATIVE RETURN ROUTE:A1

FROM PRETORIA BLOED STREET MAIN TAXI RANK, LOAD, TURN RIGHT INTO BLOED STREET, PROCEED AND TURN RIGHT INTO DF MALAN, TURN LEFT INTO R80, TURN LEFT INTO HEBRON ROAD, PROCEED AND TURN LEFT INTO ERASMUS MAIN TAXI RANK. DROP OFF AND LOAD.

PASSENGERS WILL BE PICKED UP AND DROPPED OFF ALONG THIS ROUTE EXCEPT ON R80 AND R55 ROADS.

7.1.1.5. ERASMUS MAIN TAXI RANK (Origin), WONDERBOOM STATION MAIN TAXI RANK (Destination) -GPTSH(EATA)1109(1001QJ1001U300168187)FROM ERASMUS TAXI RANK TURN LEFT INTO M20, PROCEED AND JOIN DOREEN AVENUE IN ROSSLYN AND TURN LEFT INTO R566, TURN RIGHT INTO PAUL KRUGER STREET, TURN LEFT INTO LAVENDER ROAD, PROCEED AND TURN LEFT INTO WONDERBOOM JUNCTION MALL. ALTERNATIVE1: FROM ERASMUS TAXI RANK TURN LEFT INTO M20, PROCEED AND JOIN DOREEN AVENUE, TURN LEFT INTO R566, TURN LEFT INTO LAVENDER ROAD, PROCEED AND TURN RIGHT INTO WONDERBOOM JUNCTION MALL.

RETURN ROUTE: FROM WONDERBOOM JUNCTION TURN RIGHT INTO LAVENDER ROAD, TURN RIGHT INTO PAUL KRUGER STREET, PROCEED STRAIGHT AND TURN LEFT INTO R566, TURN RIGHT INTO DOREEN AVENUE, PROCEED STRAIGHT AND TURN LEFT INTO M20 AND LEFT INTO ERASMUS TAXI RANK / FROM WONDERBOOM JUNCTION TURN RIGHT INTO LAVENDER ROAD AND LEFT INTO R566, TURN LEFT INTO DOREEN AVENUE, PROCEED STRAIGHT AND TURN LEFT INTO M20 AND LEFT INTO R566, TURN LEFT INTO DOREEN AVENUE, PROCEED STRAIGHT AND TURN LEFT INTO M20 AND LEFT INTO R566, TURN LEFT INTO DOREEN AVENUE, PROCEED STRAIGHT AND TURN LEFT INTO M20 AND LEFT INTO R566, TURN LEFT INTO DOREEN AVENUE, PROCEED STRAIGHT AND TURN LEFT INTO M20 AND LEFT INTO R566, TURN LEFT INTO DOREEN AVENUE, PROCEED STRAIGHT AND TURN LEFT INTO M20 AND LEFT INTO R566, TURN LEFT INTO DOREEN AVENUE, PROCEED STRAIGHT AND TURN LEFT INTO M20 AND LEFT INTO R566, TURN LEFT INTO DOREEN AVENUE, PROCEED STRAIGHT AND TURN LEFT INTO M20 AND LEFT INTO R566, TURN LEFT INTO DOREEN AVENUE, PROCEED STRAIGHT AND TURN LEFT INTO M20 AND LEFT INTO R566, TURN LEFT INTO DOREEN AVENUE, PROCEED STRAIGHT AND TURN LEFT INTO M20 AND LEFT INTO R566, TURN LEFT INTO DOREEN AVENUE, PROCEED STRAIGHT AND TURN LEFT INTO M20 AND LEFT INTO R566, TURN LEFT INTO DOREEN AVENUE, PROCEED STRAIGHT AND TURN LEFT INTO M20 AND LEFT INTO R566, TURN LEFT INTO M20 AND LEFT INTO R566, TURN R500 AND LEFT INTO R560, TURN R500 AND LEFT R500 AND R500 AND LEFT R500 AND R500 AND

7.1.1.6. ERASMUS MAIN TAXI RANK (Origin), PRETORIA NORTH SHOPPING CENTRE MAIN TAXI RANK (Destination) -GPTSH(EATA)1108(1001QJ1001Q700168188)FROM ERASMUS TAXI RANK TURN LEFT INTO M20, TURN RIGHT INTO DOREEN AVENUE, TURN RIGHT INTO DAN DE WET NEL ROAD, PROCEED AND JOIN ORCHARDS STREET, TURN RIGHT INTO MISPEL AVENUE, PROCEED AND JOIN RAILWAY AVENUE THROUGH EXTENTION 21,22,23,42,43,46,47 AND 48 INTO LONGMORE STREET, TURN LEFT INTO HULTON STREET, TURN RIGHT INTO DOREEN ROAD, TURN LEFT INTO FIRST AVENUERIGHT INTO HEINRICK AVENUE, LEFT INTO R513, PROCEED TO RACHEL DE BEER THROUGH TO KAREN PARK, THERESA PARK TO FLORAUNA INTO PRETORIA NORTH,

TURN LEFT INTO KOOS DE LA REY STREET AND LEFT INTO GERRIT MARITZ STREET, PROCEED INTO DAN DE WET NEL ROAD AND RIGHT INTO DOREEN AVENUE, PROCEED INTO M20 AND TURN LEFT INTO ERASMUS TAXI RANK

7.1.1.7. ERASMUS MAIN TAXI RANK (Origin), STEVE BIKO HOSPITAL TAXI RANK (Destination) -GPTSH(EATA)1107(1001QJ10024B00168191)FROM ERASMUS TAXI RANK TURN LEFT INTO M20, PROCEED AND TURN LEFT INTO M17, PROCEED STRAIGHT AND TURN LEFT INTO GA-RANKUWA ROAD, PROCEED STRAIGHT AND TURN RIGHT INTO R566, PROCEED AND TURN LEFT INTO M17, TURN LEFT VAN DER HOFF STREET, TURN RIGHT INTO DF MALAN DRIVE, TURN LEFT INTO BOOM STREET, TURN LEFT INTO DR. SAVAGE DRIVE, TURN LEFT INTO VOORTREKKER ROAD, PROCEED INTO STEVE BIKO ACADEMIC HOSPITAL, RETURN BACK THE SAME ROUTE.

ALTERNATIVE1: FROM ERASMUS TAXI RANK TURN LEFT INTO M20, PROCEED AND TURN LEFT INTO R556, TURN RIGHT INTO PAUL KRUGER STREET, TURN LEFT INTO LOUIS TRICHARDT STREET, TURN RIGHT INTO VOORTREKKER STREET AND PROCEED STRAIGHT AND TURN RIGHT INTO STEVE BIKO ACADEMIC HOSPITAL. RETURN ROUTE: FROM STEVE BIKO LOAD, TURN LEFT INTO VOORTREKKER STREET, TURN LEFT INTO LOUIS TRICHARDT STREET, TURN RIGHT INTO PAUL KRUGER, TURN RIGHT INTO R566, TURN RIGHT INTO DOREEN AVENUE AND LEFT INTO M20, LEFT INTO ERASMUS TAXI RANK

7.1.1.8. ERASMUS MAIN TAXI RANK (Origin), ROSSLYN MAIN TAXI RANK (Destination) -

GPTSHEATA1103(10011Q1001Q600052226)FROM ERASMUS TAXI RANK, LOAD, TURN RIGHT INTO M20, PROCEED AND CROSS M17, PROCEED AND TURN RIGHT INTO KITSHOF STREET, TURN LEFT INTO PIET RAUTEMBACH STREET, TURN LEFT INTO R566, TURN RIGHT INTO HAARDE MULLER STREET, TURN RIGHT INTO WILLIAM HOY STREET, TURN LEFT INTO HENDRIEK VAN DER BIJL STREET, TURN LEFT INTO HENDRIEK VAN ECK STREET, TURN RIGHT INTO HAARDE MULLER STREET, MAKE A U-TURN AT ROSSLYN STATION, BACK ONTO HAARDE MULLER STREET, TURN LEFT INTO HENDRIEK VAN ECK STREET, PROCEED STRAIGHT AND TURN RIGHT INTO ERNEST OPPENHEIMER STREET, TURN RIGHT INTO R566, PROCEED AND TURN LEFT INTO M20, TURN RIGHT INTO FRED OTTO STREET, MAKE A U-TURN AT AKASIA STATION AND REJOIN FRED OTTO STREET, TURN LEFT INTO DEVAAL STREET, PROCEED UNTIL YOU ENTER ROSSLYN TAXI RANK. DROP OFF AND LOAD

PICK UP AND DROP OFF ALONG THE ROUTE

RETURN ROUTE: FROM ROSSLYN TAXI RANK, LOAD, TURN LEFT INTO PIET PRETORIUS STREET, PROCEED AND TURN LEFT INTO M20, PROCEED AND CROSS M17, PROCEED AND TURN LEFT INTO ERUSMUS MAIN TAXI RANK. PICK UP AND DROP OFF PICK UP AND DROP OFF ALONG THE ROUTE

7.1.1.9. ROSSLYN MAIN TAXI RANK (Origin), ERASMUS MAIN TAXI RANK (Destination) -GPTSHEATA1101(1001Q610011Q00052225)FROM ROSSLYN TAXI RANK, LOAD TURN LEFT INTO PIET PRETORIUS STREET, PROCEED AND TURN LEFT INTO M20, PROCEED AND CROSS M17, PROCEED AND TURN LEFT INTO ERUSMUS TAXI RANK. DROP OFF AND LOAD PICK UP AND DROP OFF ALONG THE ROUTE.

RETURN ROUTE:

FROM ERASMUS TAXI RANK, LOAD, TIRN RIGHT INTO M20, PROCEED AND CROSS M17, PROCEED AND TURN RIGHT INTO KITSHOF STREET, TURN LEFT INTO PIET RAUTEMBACH STREET, TURN LEFT INTO R566, TURN RIGHT INTO HAARDE MULLER STREET, TURN RIGHT INTO WILLIAM HOY STREET, TURN LEFT INTO HENDRIEK VAN DER BIJL STREET, TURN LEFT INTO HENDRIEK VAN ECK STREET, TURN RIGHT INTO HAARDE MULLER STREET, MAKE A U-TURN AT ROSSLYN STATION, BACK ONTO HAARDE MULLER STREET, TURN LEFT INTO HENDRIEK VAN ECK STREET, TURN EFT INTO HENDRIEK VAN ECK STREET, TURN LEFT INTO HENDRIEK VAN ECK STREET, TURN RIGHT INTO R566, PROCEED STRAIGHT AND TURN RIGHT INTO ERNEST OPPENHEIMER STREET, TURN RIGHT INTO R566, PROCEED AND TURN LEFT INTO M20, TURN RIGHT INTO FRED OTTO STREET, MAKE A U-TURN AT AKASIA STATION AND REJOIN FRED OTTO STREET, TURN LEFT INTO DEVAAL STREET, PROCEED UNTIL YOU ENTER ROSSLYN TAXI RANK. DROP OFF AND LOAD PICK UP AND DROP OFF ALONG THE ROUTE

1) AOGPGP0127972 2) THABO KOOS TSOTETSI	3) STAND 2288, ROSSLYN X44, TSHWANE, 0200
2 6810165637089	ERASMUS AKASIA TAXI ASSOCIATION
4) not available New OL	5) 1 x 15 (Seating)
6)	Gazette Number: GPGTSHW925 (22 Aug 2019)

7.1.) Proposed List of Routes

7.1.1.) Minibus taxi-type service

7.1.1.1. ROSSLYN MAIN TAXI RANK (Origin), ERASMUS MAIN TAXI RANK (Destination) -GPTSHEATA1101(1001Q610011Q00052225)FROM ROSSLYN TAXI RANK, LOAD TURN LEFT INTO PIET

PRETORIUS STREET, PROCEED AND TURN LEFT INTO M20, PROCEED AND CROSS M17, PROCEED AND TURN LEFT INTO ERUSMUS TAXI RANK. DROP OFF AND LOAD PICK UP AND DROP OFF ALONG THE ROUTE.

RETURN ROUTE:

FROM ERASMUS TAXI RANK, LOAD, TIRN RIGHT INTO M20, PROCEED AND CROSS M17, PROCEED AND TURN RIGHT INTO KITSHOF STREET, TURN LEFT INTO PIET RAUTEMBACH STREET, TURN LEFT INTO R566, TURN RIGHT INTO HAARDE MULLER STREET, TURN RIGHT INTO WILLIAM HOY STREET, TURN LEFT INTO HENDRIEK VAN DER BIJL STREET, TURN LEFT INTO HENDRIEK VAN ECK STREET, TURN RIGHT INTO HAARDE MULLER STREET, MAKE A U-TURN AT ROSSLYN STATION, BACK ONTO HAARDE MULLER STREET, TURN LEFT INTO HENDRIEK VAN ECK STREET, TURN RIGHT INTO HEARDE STREET, TURN LEFT INTO HENDRIEK VAN ECK STREET, TURN RIGHT INTO HEARDE MULLER STREET, TURN AT ROSSLYN STATION, BACK ONTO HAARDE MULLER STREET, TURN LEFT INTO HENDRIEK VAN ECK STREET, TURN RIGHT INTO FRED STREET, TURN RIGHT INTO FRED OTTO STREET, TURN RIGHT INTO FRED OTTO STREET, TURN RIGHT INTO FRED OTTO STREET, MAKE A U-TURN AT AKASIA STATION AND REJOIN FRED OTTO STREET, TURN LEFT INTO DEVAAL STREET, PROCEED UNTIL YOU ENTER ROSSLYN TAXI RANK. DROP OFF AND LOAD PICK UP AND DROP OFF ALONG THE ROUTE

7.1.1.2. ERASMUS MAIN TAXI RANK (Origin), ROSSLYN MAIN TAXI RANK (Destination) -

GPTSHEATA1103(10011Q1001Q600052226)FROM ERASMUS TAXÌ RANK, LOAD, TURN RIGHT INTO M20, PROCEED AND CROSS M17, PROCEED AND TURN RIGHT INTO KITSHOF STREET, TURN LEFT INTO PIET RAUTEMBACH STREET, TURN LEFT INTO R566, TURN RIGHT INTO HAARDE MULLER STREET, TURN RIGHT INTO WILLIAM HOY STREET, TURN LEFT INTO HENDRIEK VAN DER BIJL STREET, TURN LEFT INTO HENDRIEK VAN ECK STREET, TURN RIGHT INTO HAARDE MULLER STREET, MAKE A U-TURN AT ROSSLYN STATION, BACK ONTO HAARDE MULLER STREET, TURN LEFT INTO HENDRIEK VAN ECK STREET, PROCEED STRAIGHT AND TURN RIGHT INTO ERNEST OPPENHEIMER STREET, TURN RIGHT INTO R566, PROCEED AND TURN LEFT INTO M20, TURN RIGHT INTO FRED OTTO STREET, MAKE A U-TURN AT AKASIA STATION AND REJOIN FRED OTTO STREET, TURN LEFT INTO DEVAAL STREET, PROCEED UNTIL YOU ENTER ROSSLYN TAXI RANK. DROP OFF AND LOAD

PICK UP AND DROP OFF ALONG THE ROUTE

RETURN ROUTE:

FROM ROSSLYN TAXI RANK, LOAD, TURN LEFT INTO PIET PRETORIUS STREET, PROCEED AND TURN LEFT INTO M20, PROCEED AND CROSS M17, PROCEED AND TURN LEFT INTO ERUSMUS MAIN TAXI RANK. PICK UP AND DROP OFF

PICK UP AND DROP OFF ALONG THE ROUTE

7.1.1.3. ERASMUS MAIN TAXI RANK (Origin), STEVE BIKO HOSPITAL TAXI RANK (Destination) -GPTSH(EATA)1107(1001QJ10024B00168191)FROM ERASMUS TAXI RANK TURN LEFT INTO M20, PROCEED AND TURN LEFT INTO M17, PROCEED STRAIGHT AND TURN LEFT INTO GA-RANKUWA ROAD, PROCEED STRAIGHT AND TURN RIGHT INTO R566, PROCEED AND TURN LEFT INTO M17, TURN LEFT VAN DER HOFF STREET, TURN RIGHT INTO DF MALAN DRIVE, TURN LEFT INTO BOOM STREET, TURN LEFT INTO DR. SAVAGE DRIVE, TURN LEFT INTO VOORTREKKER ROAD, PROCEED INTO STEVE BIKO ACADEMIC HOSPITAL, RETURN BACK THE SAME ROUTE.

ALTERNATIVE1: FROM ERASMUS TAXI RANK TURN LEFT INTO M20, PROCEED AND TURN LEFT INTO R556, TURN RIGHT INTO PAUL KRUGER STREET, TURN LEFT INTO LOUIS TRICHARDT STREET, TURN RIGHT INTO VOORTREKKER STREET AND PROCEED STRAIGHT AND TURN RIGHT INTO STEVE BIKO ACADEMIC HOSPITAL. RETURN ROUTE: FROM STEVE BIKO LOAD, TURN LEFT INTO VOORTREKKER STREET, TURN LEFT INTO LOUIS TRICHARDT STREET, TURN RIGHT INTO PAUL KRUGER, TURN RIGHT INTO R566, TURN RIGHT INTO DOREEN AVENUE AND LEFT INTO M20, LEFT INTO ERASMUS TAXI RANK

- 7.1.1.4. ERASMUS MAIN TAXI RANK (Origin), Central City(ok) (Central City(ok)) (Destination) -GPTSH(EATA)1106(1001QJ1000N000168192)FROM ERASMUS TAXI RANK TURN LEFT INTO M20, PROCEED AND TURN LEFT INTO M17, PROCEED STRAIGHT AND TURN LEFT INTO CENTRAL CITY TAXI RANK, ALTERNATIVELY PROCEED FROM M20 TO MANGOPE HIGH-WAY, PROCEED STRAIGHT AND TURN RIGHT AT IPELENG TRAFFIC DEPARTMENT, TURN RIGHT INTO M17, TURN RIGHT INTO CENTRAL CITY TAXI RANK, RETURN BACK THE SAME ROUTE.
- 7.1.1.5. ERASMUS MAIN TAXI RANK (Origin), WONDERBOOM STATION MAIN TAXI RANK (Destination) -GPTSH(EATA)1109(1001QJ1001U300168187)FROM ERASMUS TAXI RANK TURN LEFT INTO M20, PROCEED AND JOIN DOREEN AVENUE IN ROSSLYN AND TURN LEFT INTO R566, TURN RIGHT INTO PAUL KRUGER STREET, TURN LEFT INTO LAVENDER ROAD, PROCEED AND TURN LEFT INTO WONDERBOOM JUNCTION MALL. ALTERNATIVE1: FROM ERASMUS TAXI RANK TURN LEFT INTO M20, PROCEED AND JOIN DOREEN AVENUE, TURN LEFT INTO R566, TURN LEFT INTO LAVENDER ROAD, PROCEED AND TURN RIGHT INTO WONDERBOOM JUNCTION MALL.

RETURN ROUTE: FROM WONDERBOOM JUNCTION TURN RIGHT INTO LAVENDER ROAD, TURN RIGHT INTO PAUL KRUGER STREET, PROCEED STRAIGHT AND TURN LEFT INTO R566, TURN RIGHT INTO DOREEN AVENUE, PROCEED STRAIGHT AND TURN LEFT INTO M20 AND LEFT INTO ERASMUS TAXI RANK / FROM WONDERBOOM JUNCTION TURN RIGHT INTO LAVENDER ROAD AND LEFT INTO R566, TURN LEFT INTO

DOREEN AVENUE, PROCEED STRAIGHT AND TURN LEFT INTO M20 AND LEFT INTO ERASMUS TAXI RANK

- 7.1.1.6. ERASMUS MAIN TAXI RANK (Origin), PRETORIA NORTH SHOPPING CENTRE MAIN TAXI RANK (Destination) -GPTSH(EATA)1108(1001QJ1001Q700168188)FROM ERASMUS TAXI RANK TURN LEFT INTO M20, TURN RIGHT INTO DOREEN AVENUE, TURN RIGHT INTO DAN DE WET NEL ROAD, PROCEED AND JOIN ORCHARDS STREET, TURN RIGHT INTO MISPEL AVENUE, PROCEED AND JOIN RAILWAY AVENUE THROUGH EXTENTION 21,22,23,42,43,46,47 AND 48 INTO LONGMORE STREET, TURN LEFT INTO HULTON STREET, TURN RIGHT INTO DOREEN ROAD, TURN LEFT INTO FIRST AVENUERIGHT INTO HEINRICK AVENUE, LEFT INTO R513, PROCEED TO RACHEL DE BEER THROUGH TO KAREN PARK, THERESA PARK TO FLORAUNA INTO PRETORIA NORTH, TURN LEFT INTO KOOS DE LA REY STREET AND LEFT INTO GERRIT MARITZ STREET, PROCEED INTO DAN DE WET NEL ROAD AND RIGHT INTO DOREEN AVENUE, PROCEED INTO M20 AND TURN LEFT INTO ERASMUS TAXI RANK
- 7.1.1.7. ERASMUS MAIN TAXI RANK (Origin), PRETORIA MARABASTAD STATION MAIN TAXI RANK (Destination) -GPTSH(EATA)1102(1001QJ1001QC00168184)FROM ERASMUS MAIN TAXI RANK, LOAD, TURN RIGHT INTO M20, TURN LEFT INTO SEKOKO ROAD, PROCEED AND TURN LEFT INTO M17, TURN LEFT INTO BLOCK TT, PROCEED THROUGH EXTENTIONS 2,3 & 4, TURN LEFT INTO M20. PROCEED STRAIGHT AND CROSS R566 INTERSECTION, PROCEED AND INTO DOREEN AVENUE, TURN LEFT INTO DAN DE WET NEL ROAD, TURN LEFT INTO GERT MARITZ STREET, PROCEED AND TURN RIGHT KOOS DE LA REY STREET, TURN LEFT INTO RACHEL DE BEER STREET, TURN RIGHT INTO PAUL KRUGER STREET, PROCEED AND TURN RIGHT INTO DF MALAN ROAD, TURN LEFT INOT BOOM STREET, TURN LEFT INTO POTGITER STREET, PROCEED AND ENTER PRETORIA MARABASTAD MAIN TAXI RANK.DROP OFF AND LOAD. PASSENGERS TO BE LOADED AND OFFLOADED ALONG THE ROUTE.

RETURN ROUTE:

FROM PRETORIA MARABASTAD MAIN TAXI RANK, LOAD, TURN LEFT INTO BOOM STREET, TURN LEFT INTO PAUL KRUGER STREET, PROCEED AND TURN LEFT INTO RACHEL DE BEER STREET, TURN LEFT INTO BRITS ROAD, TURN RIGHT INTO DOREEN AVENUE, PROCEED STRAIGHT INTO M20, PROCEED AND CROSS M35, PROCEED INTO EXTENTIONS 2 AND 4, PROCEED INTO BLOCK TT, TURN LEFT INTO M17, TURN RIGHT INTO M20, PROCEED AND TURN LEFT INTO ERASMUS MAIN TAXI RANK. DROP OFF AND LOAD PASSENGERS WILL BE PICKED UP ALONG THE ROUTE:

ALTERNATIVE A1

FROM ERASMUS MAIN TAXI RANK, LOAD, TURN RIGHT INTO M20, PROCEED TO ROSSLYN, TURN LEFT INTO R566, TURN RIGHT INTO PAUL KRUGER STREET, TURN LEFT INTO VERMOELEN STREET, TURN LEFT INTO BETRIX STREET, TURN LEFT INTO SOUTPANSBERG STREET, TURN LEFT INTO DOCTOR SAVAGE STREET, TURN RIGHT INTO BLOED STREET, PROCEED AND TURN RIGHT INTO POTGITER, PROCEED AND ENTER INTO PRETORIA MARABASTAD MAIN TAXI RANK. DROP OFF AND LOAD PASSENGERS WILL BE PICKED UP AND DROPPED OFF ALONG THE ROUTE.

RETURN ROUTE:

7.1.1.8. ERASMUS MAIN TAXI RANK (Origin), PRETORIA BLOED STREET MAIN TAXI RANK (Destination) - GPTSH(EATA)1104(1001QJ10010L00168185)

FROM ERASMUS MAIN TAXI RANK, LOAD, TURN RIGHT INTO M20, PROCEED AND CROSS M17 INTERSECTION, TURN RIGHT INTO AYANDA SCHOOL ROAD, PROCEED INTO EXTENTIONS 8, 9 AND 10, PROCEED AND TURN RIGHT INTO M20, TURN LEFT INTO R566, TURN LEFT INTO R80, PROCEED AND TURN LEFT INTO R55, TURN LEFT INTO WILLEM STREET, TURN LEFT INTO CLEREMONT STREET, TURN LEFT INTO MOOT STREET, TURN RIGHT INTO DF MALAN ROAD, TURN LEFT INTO BOOM STREET, TURN RIGHT INTO SCHUBBAT STREET TURN LEFT INTO VERMOELEN STREET, TURN LEFT INTO DU TOIT STREET, TURN LEFT INTO BLOED STREET, PROCEED AND TURN RIGHT INTO PRETORIA BLOED STREET MAIN TAXI RANK. DROP OFF AND LOAD

PASSENGERS WILL BE PICKED UP AND DROPPED OFF ALONG THIS ROUTE EXCEPT ON R80 AND R55 ROADS.

RETURN ROUTE:

FROM PRETORIA BLOED STREET MAIN TAXI RANK, LOAD, TURN RIGHT INTO BLOED STREET, TURN RIGHT INTO PAUL KRUGER STREET, TURN LEFT INTO R566, TURN RIGHT INTO M20, TURN LEFT INTO AYANDA SCHOOL ROAD, TURN LEFT INTO M20, PROCEED AND TURN LEFT INTO ERASMUS MAIN TAXI RANK.

PASSENGERS WILL BE PICKED UP AND DROPPED OFF ALONG THIS ROUTE EXCEPT ON R80 AND R55 ROADS.

ALTERNATIVE RETURN ROUTE:A1

FROM PRETORIA BLOED STREET MAIN TAXI RANK, LOAD, TURN RIGHT INTO BLOED STREET, PROCEED AND TURN RIGHT INTO DF MALAN, TURN LEFT INTO R80, TURN LEFT INTO HEBRON ROAD, PROCEED AND TURN LEFT INTO ERASMUS MAIN TAXI RANK. DROP OFF AND LOAD.

PASSENGERS WILL BE PICKED UP AND DROPPED OFF ALONG THIS ROUTE EXCEPT ON R80 AND R55 ROADS.

7.1.1.9. ERASMUS MAIN TAXI RANK (Origin), Brits Taxi Rank (Destination) -

GPTSH(EATA)1105(1001QJ6000Z810169663)FROM ERASMUS TAXI RANK TURN LEFT INTO M20, PROCEED AND TURN RIGHT INTO M17, TURN RIGHT INTO R566, PROCEED AND TURN LEFT INTO BEHRENS AVENUE, PROCEED STRAIGHT AND TURN LEFT INTO BEHRENS TAXI RANK BRITS

ALTERNATIVE RETURN ROUTE:A1

FROM ERASMUS TAXI RANK TURN LEFT INTO M20, PROCEED STRAIGHT TO MANGOPE, HEBRON, KGABALATSANE, RABOKALA, OSKRAAL, CENTREVILLE TO LETLHABILE, TURN LEFT INTO LETLHABILE NEW ROAD, TURN RIGHT INTO R566, RIGHT INTO R511 AND LEFT INTO PIENAAR STREET, TURN LEFT INTO BEHRENS AVENUE TO BEHRENS TAXI RANK, RETURN BACK THE SAME ROUTE.

1) AOGPGP0127977 2) M S NTULI 7404105798083	 P O BOX 3989, EMPUMALANGA, EMPUMALANGA, 458 Mamelodi Local Long Distance Taxi Association
4) not available New OL6)	5) 1 x 15 (Seating) Gazette Number: GPGTSHW925 (22 Aug 2019)

- 7.1.) Proposed List of Routes
- 7.1.1.) Minibus taxi-type service
- 7.1.1.1. DENNEBOOM STATION MAIN TAXI RANK (Origin), BELLE OMBRE MAIN TAXI RANK (Destination) -GPTSH(MALLDTA)2001(1001MY1001R900056743)FROM DENNEBOOM STATION MAIN TAXI RANK, LOAD, TURN LEFT INTO TSAMAYA ROAD, PROCEED INTO STORMVOEL ROAD, PROCEED TO WATLOO STATION, OFFLOAD AND LOAD, PROCEED TO EERSTERUS STATION, OFFLOAD AND LOAD, PROCEED TO EASTLY SHOPPING CENTER, OFFLOAD AND LOAD, PROCEED AND TURN LEFT INTO C.R SWART AVENUE, PROCEED TO KILNER PARK SHOPPING CENTER, OFFLOAD AND LOAD, PROCEED AND TURN RIGHT INTO SOUTPANSBERG ROAD, OFFLOAD AND LOAD, PROCEED TO QUEENSWOOD SHOPPING CENTER, OFFLOAD AND LOAD, PROCEED TO RIETEN DALE OLD AGE HOSPITAL, OFFLOAD AND LOAD, PROCEED STRAIGHT INTO DOCTOR SAVAGE ROAD, TURN RIGHT INTO BLOED STREET, PROCEED TO BLOED STREET TAXI RANK, OFFLOAD, PROCEED AND TURN RIGHT INTO JERUSALEM STREET, OFFLOAD, TURN RIGHT INTO BOOM STREET, OFFLOAD, PROCEED TO MARABASTAD/BELLE OMBRE MAIN TAXI RANK, OFFLOAD AND LOAD, RETURN BACK USING THE SAME ROUTE.
- 7.1.1.2. DENNEBOOM STATION MAIN TAXI RANK (Origin), BELLE OMBRE MAIN TAXI RANK (Destination) -GPTSH(MALLDTA)2001.A1(1001MY1001R900056746)FROM DENNEBOOM STATION MAIN TAXI RANK, LOAD, TURN LEFT INTO TSAMAYA ROAD, PROCEED INTO STORMVOEL ROAD, PROCEED TO WATLOO STATION, OFFLOAD AND LOAD, PROCEED TO EERSTERUS STATION, OFFLOAD AND LOAD, PROCEED TO EASTLY SHOPPING CENTER, OFFLOAD AND LOAD, PROCEED AND TURN LEFT INTO C.R SWART AVENUE, PROCEED INTO MICHEAL BRINK STREET, PROCEED TO VILLERIA, DROP OFF AN DLOAD, PROCEED TO GEZINA, DROP OFF AND LOAD, PROCEED AND TURN LEFT INTO HVERWOERD 9TH AVENUE, DROP OFF AND LOAD, TURN RIGHT INTO DOCTOR SAVAGE ROAD, PROCEED TO HF VERWOERD HOSPITAL, DROP OFF AND LOAD, PROCEED AND TURN RIGHT INTO BLOED STREET, PROCEED TO PRINSLOO TAXI RANK, OFFLOA, PROCEED AND TURN RIGHT INTO JERUSALEM STREET, PROCEED AND TURN RIGHT INTO BOOM STREET, OFFLOAD, PROCEED TO MARABASTAD/BELLE OMBRE MAIN TAXI RANK, OFFLOAD AND LOAD,

RETURN ROUTE:

FROM MARABASTAD/BELLE OMBRE MAIN TAXI RANK, LOAD, TURN LEFT INTO BOOM STREET, TURN LEFT INTO VOORTEKKER ROAD, PROCEED AND TURN RIGHT INTO FREDERIKA STREET, OFFLOAD AND LOAD, TURN RIGHT INTO FRATES STRET, PROCEED AND TURN LEFT INTO MICHAEL BRINK STREET, OFFLOAD AND LOAD,...CONTINUE USING SAME ROUTE AS TAKEN WHEN COMING TO BELLE OMBRE, ALL THE WAY BACK TO DENNEBOOM STATIO MAIN TAXI RANK.

7.1.1.3. DENNEBOOM STATION MAIN TAXI RANK (Origin), Pretorius & Van Der Waldt (Pretorius & Van Der Waldt) (Destination) - GPTSH(MALLDTA)2002(1001MY1000L800056748)FROM DENNEBOOM STATION MAIN TAXI RANK, LOAD, TURN LEFT INTO MASAKHANE ROAD, PROCEED STRAIGHT INTO WATLOO ROAD, TURN RIGHT INTO PRETORIA STREET, PROCEED TO SILVERTON, OFFLOAD AND LOAD, PROCEED STRAIGHT INTO CHURCH STREET, OFFLOAD AND LOAD, PROCEED AND TURN RIGHT INTO VAN DER WALT STREET, OFFLOAD AND LOAD.

RETURN ROUTE:

FROM PRETORIA VAN DER WALT STREET INFORMAL TAXI, LOAD, TURN RIGHT INTO BOOM STREET, TURN RIGHT INTO PRINSLOO STREET, PROCEED AND TURN LEFT INTO CHURCH STREET,...PROCEED USING THE SAME ROUTE BACK TO DENNEBOOM STATION MAIN TAXI RANK.

7.1.1.4. DENNEBOOM STATION MAIN TAXI RANK (Origin), MAMELODI DENNEBOOM TAXI RANK (Destination) -GPTSH(MALLDTA)2003(1001MY1001KB00056749)FROM DENNEBOOM TAXI RANK LOAD AND PROCEED AND TURN RIGHT INTO TSAMAYA, PROCEED AND TURN RIGHT INTO BUFFERZONE SECTION, OFFLOAD AND LOAD, PROCEED TO IKAGENG SECTION, OFFLOAD AND LOAD, PROCEED TO EXTENTION 6, OFFLOAD AND LOAD ALL THE WAY, PROCEED TO EXTENTION 5, OFFLOAD AND LOAD.

RETURN ROUTE, FROM EXTENTION 5 TO DENNEBOOOM, FROM EXTENTION FIVE LOAD, RETURN USING THE SAME ROUTE, LOADING AND OFFLOADNG ALL THE WAY.

7.1.1.5. DENNEBOOM STATION MAIN TAXI RANK (Origin), MAMELODI DENNEBOOM TAXI RANK (Destination) -GPTSH(MALLDTA)2004(1001MY1001KB00056750)FROM DENNEBOOM TAXI RANK , LOAD AND TURN RIGHT INTO TSAMAYA ROAD , OFFLOAD AND LOAD , PROCEED TO MAHUBE VALLEY , TURN RIGHT INTO BOKAMOSO ROAD , OFFLOAD AND LOAD , PROCEED AND TURN RIGHT INTO HECTOR PETERSON STREET , OFFLOAD AND LOAD , PROCEED AND TURN LEFT INTO TSAMAYA ROAD , OFFLOADN AND LOAD ALONG THE WAY ,AND TURN LEFT INTO DENNEBOOM TAXI RANK , OFFLOAD AND LOAD.

RETURN USING SAME ROUTE

- 7.1.1.6. DENNEBOOM STATION MAIN TAXI RANK (Origin), MAMELODI DENNEBOOM TAXI RANK (Destination) -GPTSH(MALLDTA)2005(1001MY1001KB00056751)FROM DENNEBOOM TAXI RANK TURN RIGHT INTO TSAMAYA ROAD, PROCEED AND TURN RIGHT INTO SHILOVANE STREET, PROCEED AND TURN LEFT INTO HANS STRYDOM STREET, PROCEED AND TURN RIGHT INTO HECTOR PETERSON, PROCEED AND PASS PHASE 5 SECTION, PROCEED TO SECTION 11, OFFLOAD AND LOAD, PROCEED TO SECTION EXTENTION 22, OFFLOAD AND LOAD AFTER TRAFFIC CIRCLE MAKE A U-TURN INTO HECTOR PETERSON AND RETURN USING THE SAME ROUTE.
- 7.1.1.7. DENNEBOOM STATION MAIN TAXI RANK (Origin), MACHIDING MAIN TAXI RANK* (Destination) -GPTSH(MALLDTA)2006.INP(1001MY10021Q00056755)FROM DENNEBOOM STATION MAIN TAXI RANK, LOAD, TURN RIGHT INTO TSAMAYA ROAD, TURN LEFT INTO HANS STRYDOM ROAD, PROCEED STRAIGHT INTO R573, PROCEED AND TURN RIGHT INTO MOLOTO ROAD, PROCEED AND PASS KWA MHLANGA, PROCEED AND TURN RIGHT INTO DENILTON TAXI RANK, OFFLOAD ONLY, PROCEED AND TURN RIGHT INTO MOLOTO ROAD, PROCEED AND TURN LEFT INTO MACHIDING ROAD, PROCEED AND TURN RIGHT INTO MOLOTO ROAD, RIGHT INTO DENILTON TAXI RANK, OFFLOAD ONLY, PROCEED AND TURN RIGHT INTO MACHIDING MAIN TAXI RANK, OFFLOAD AND LOAD.

RETURN BACK USING SAME ROUTE:

7.1.1.8. DENNEBOOM STATION MAIN TAXI RANK (Origin), KWANDEBELE – KWA MHLANGA MAIN TAXI RANK* (Destination) - GPTSH(MALLDTA)2007.INP(1001MY10021R00056758)FROM DENNEBOOM STATION MAIN TAXI RANK, LOAD, TURN RIGHT INTO TSAMAYA ROAD, PROCEED AND TURN LEFT INTO HANS STRYDOM ROAD, PROCEED STRAIGHT R573, PROCEED AND TURN RIGHT INTO MOLOTO ROAD, PROCEED AND TURN LEFT INTO KWA MHLANGA TAXI RANK, OFFLOAD AND LOAD.

RETURN BACK USING SAME ROUTE.

7.1.1.9. DENNEBOOM STATION MAIN TAXI RANK (Origin), FALBANK MAIN TAXI RANK* (Destination) -GPTSH(MALLDTA)2008.INP(1001MY10021S00056759)FROM DENNEBOOM STATION MAIN TAXI RANK, LOAD, TURN RIGHT INTO TSAMAYA ROAD, PROCEED AND TURN LEFT INTO HANS STRYDOM STREET, PROCEED STRAIGHT INTO R573, PROCEED AND TURN RIGHT INTO MOLOTO ROAD, PROCEED TO MOLOTO VILLAGE, OFFLOAD, PROCEED AND TURN INTO R568, PROCEED AND TURN LEFT INTO VALBANK ROAD, PROCEED AND TURN RIGHT INTO VALBANK MAIN TAXI RANK. OFFLOAD AND LOAD.

RETURN BACK USING SAME ROUTE


7.1.1.1 DENNEBOOM STATION MAIN TAXI RANK (Origin), BRONKHORSPRUIT MAIN TAXI RANK (Destination) -GPTSH(MALLDTA)2010.INP(1001MY10020800056761)FROM DENNEBOOM STATION MAIN TAXI RANK, LOAD, TURN LEFT INTO MASAKHANE ROAD, PROCEED STRAIGHT INTO WATLOO ROAD, TURN LEFT INTO CHURCH STREET, PROCEED SILVERTON, PROCEED INTO PRETORIA STREET, LOAD, PROCEED AND TURN LEFT INTO KRUGER STREET, PROCEED AND TURN RIGHT INTO BRONKHOSPRUIT MAIN TAXI RANK, OFFLAOD AND LOAD,

RETURN USING THE SAME ROUTE.

7.1.1.1 MAMELODI DENNEBOOM TAXI RANK (Origin), Daveyton Square (Daveyton Square) (Destination) -

CONTINUES ON PAGE 258 - PART 3

This gazette is also available free online at www.gpwonline.co.za



GPTSH(MALLDTA) 2113(1001KB1000P610195630)From Mahube Maxcity Taxi Rank turn left into M8 proceed to Hans Strydom (Solomon Mahlangu) M10 road load and offload, pass Vista University load and offload proceed to Nellmaphius load and offload proceed to Trade Centre Six Fountains load and offload , proceed turn left into Graham road M6 (Onbekend), proceed pass Silverlakes offload and turn into R25 load and offload , proceed pass Wellbekend Police Station load and offload, turn left into R50 Delmas road proceed and turn right into Hollfontein road proceed into Ethwathwa proceed into Esselen street load and offload, proceed into the Circle turn left and proceed into SquareTaxi Rank load and offload using the same route back to Mamelodi Maxcity Taxi Rank.

On return:From Square Mall Taxi Rank turn right into Esselen street straight to the Circle Jan Heald street proceed straight to Kingsway road and turn right into Pretoria R51, proceed straight into M44 Bronkhorspruit road and turn left into Pamona M32, proceed straight into R24 and turn right, proceed into R21 to N1 North, proceed into N4 East ramp, proceed into Watermeyer off ramp North, proceed straight into Watloo road over Masakhane Bridge into Tsamaya turn right into Denneboom Taxi Rank load and offload, proceed into Tsamaya turn right and proceed to Mahube Maxcity Taxi Rank, turn back using the same route to Daveyton Square Taxi Rank.

From Square Mall Taxi Rank turn right into Esselen street straight to the Circle Jan Heald street proceed straight to Kingsway road and turn right straight to Springs road R51 turn right into M44 Bronkhorspruit road, turn left into M32 Pamona road, proceed into R23 and proceed into R21 to N1 North, proceed into Stormvoel offramp, proceed and turn right into Stormvoel road, proceed into baviaanspoort and turn left and proceed turn right into Eastlynn Satelite Taxi rank load and offload, proceed into Stormvoel road proceed load and offload pass Eersterust load and offload, proceed into Denlyn Satelite Taxi Rank load and offload, proceed into Tsamaya road turn right into Denneboom Taxi Rank load and offload, proceed to Mahube Maxcity Taxi Rank.

7.1.1.1 MAHUBE VALLEY (MAMELODI EAST) (Origin), CENTURION CBD MAIN TAXI RANK (Destination) -

GPTSH(MALLDTA)2114(1000PR1001U900195631)From Mahube Maxcity Taxi Rank turn left to Hans Strydjom Road proceed turn left into Hector Peterson Avenue proceed to Lusaka at Trafic Circle on Konyane Street offload and load and get back to Hector Peterson Road proceed into Hector Peterson Avenue proceed past Kgarara Avenue on the left proceed past Tepanyeko Avenue on the right proceed pick - up at corner at Tshukudu street next to Victory General Dealer proceed past Meetsee – A – Bophelo Primary School on the right proceed past Benjamin Seema street proceed past Maswanganye street proceed past Benjamin Seema street on the right proceed Shubane Street on the left past Napasadi Street on the right proceed past the clinic on the left past Ndwandwa Street on the right past Rev. Smith Street on the right turn left into Hans Strydjom proceed past Shilovane Street proceed past Mohwelere street / Hintercand Avenue and Vista University Campus on the right proceed past Hartherland Landfill Road on the left proceed past Nellmapuis on the right proceed past Alwyn street on the right proceed past Pretoria road (104) proceed and turn right into the N4 Pretoria highway past Gateway industrial park on the right proceed to Simon Vermooten drive off- ramp on the left past Rousseau road off - ramp on the left past Watermeyer street off -ramp on the left proceed past CSIR on the left and turn left into the (N1) Johannesburg proceed past the King highway bridge proceed past Meiring Nause (M6) off - ramp on the laft proceed past Lynnwood road off- ramp on the left past Garsfontein road bridge (M10) proceed past Rigel Avenue off-ramp on the left proceed past OR Tambo International Airport (21) proceed at (M18) Botha Avenue. From (N1) Johannesburg South proceed on (M18) Botha Avenue and turn right into Alexandra roads proceed past Jean Avenue proceed past Agri company offices on the right offload and load proceed and turn left into john Vooster Drive (M17) proceed past the engine garage on the right proceed past the highveld Spar shopping centre on the right offload and load proceed past Golf Estate on the left offload and load proceed past Golf Estate on the left offload and load past Damelin College on the right on the right and proceed past Nellmapius Raod and turn right into South downs Mall drop off and load proceed and back with John Vooster Drive (M17) to the CBD Taxi Rank, Centurion Drop Off. **RETURN JOURNEY**

Pick- up from the CBD Taxi Rank in Centurion turn right into Lechen Avenue and turn right into South Street past Continental Tyres and Tiger Wheel and tyre and turn right into Heuwel Street proceed and turn left into John Vooster Drive 0(M17) proceed past the Centurion gate Mall and turn left into (N1) Polokwane Highway and proceed in the same route in reverse and drop – off Lusaka at the Traffic Circle on Kenyana street.

7.1.1.1 MAHUBE VALLEY (MAMELODI EAST) (Origin), Akasia (Northern Pretoria) (Destination) -

GPTSH(MALLDTA)2012A1(1000PR1201GG00195633)From Mamelodi East Taxi Rank (Mahube) turn left into Tsamaya Drive proceed at Balebogeng turn right into Cross Street proceed turn left into Ledwaba street proceed turn left into Sibande street proceed turn left into Tsomo Street proceed at the Traffic Circle turn left into Shabangu Street proceed at Maseko temporary allocated Taxi Rank load and turn right into Pitje Street proceed at Traffic Circle turn left into Sekhukhune Street proceed at Traffic Circle turn right into Kubone Street proceed at Traffic Circle turn left into Maphalla Street proceed at Traffic Circle load and turn left into Denneboom Drive proceed turn right at Stormvoel Road proceed turn right Jan Cotzee Street proceed at Spar Shopping Centre offload proceed at Baviaan Road turn right proceed turn left into Zambezi Drive using our original Road to Akasia and back.

7.1.1.1 DENNEBOOM/MAMELODI EAST TAXI RANK (Origin), DENNEBOOM\MAMELODI MAIN TAXI RANK (Destination) -GPTSH(MALLDTA)2115(1001QA1001P900195634)Dennboom into Tsamaya road and turn left and proceed into Stormvoel road proceed and pass Eersterus load and offload and proceed straight to East Lynn load and offload and proceed into Traffic Circle turn right into Fry Street proceed and turn left into Benswart Street proceed into Cordonia street offload and load proceed into Waverley Mall load and offload turn left into Heritzog proceed into Frates road and turn left load and offload proceed into Benswart Street turn right load and offload proceed into Voortrekker road load and offload proceed into Lavender road pass Wonderboom Junction load and offload proceed into D. F. Malan Drive proceed into Mayville mall load and offload using Van Rensberg road turn right Mansfield Ave proceed into Fred Nicholson Street load and offload proceed pass Eugen Marais Hospital load and offload proceed cross Voortrekker road load and offload turn right into Hendrick Verwoed Drive proceed and turn left into Benswart road load and offload proceed and turn left into

Stormvoel road load and offload proceed pass EastLynn load and offload pass Eersterus load and offload proceed into Denneboom.

- 7.1.1.1 Eerste Fabrieke (Eerste Fabrieke Station) (Origin), NELLMAPIUS MAIN TAXI RANK (Destination) -GPTSH(MALLDTA)2116(1000PP1001Q900195635)EERSTE FABRIEKE TAXI RANK TO LUSAKA VIA NELLMAPUIS From Eerste Fabrieke Taxi rank proceed turn left into Alwyn Street load and offload proceed into Traffic circle load and offload turn left into Hanstrydom road load and offload proceed turn right into Hatherley road load and offload proceed into Hatherley Cemetry and surrounding sections (Areas) load and offload turn and return back to Hanstrydom turn right proceed load and offload proceed turn right into Mohwelere Street load and offload proceed turn right to Hanstrydom proceed load and offload into Mahube Valley Maxcity proceed to StoffelPark load and offload return using the same route to Eerste Fabrieke Station.
- 7.1.1.1 MAMELODI DENNEBOOM TAXI RANK (Origin), Akasia (Northern Pretoria) (Destination) -GPTSH(MALLDTA)2012(1001KB1201GG00170129)MAMELODI TO WONDERPARK FROM MAMELODI EAST TAXI RANK(MAHUBE) TURN RIGHT INTO HANS STRYDJOM, TURN LEFT INTO BAVIAANSPOORT WEG, PROCEED INTO ZAMBESI DRIVE, PROCEED PASS KOLONADE SHOPPING COMPLEX OFFLOADING, PROCEED PASS SINOVILLE. OFFLOAD AND PROCEED PASS WONDERBOOM STATION, OFFLOAD AND TURN LEFT INTO GERITZ MARITZ STREET, PROCEED AND TURN LEFT INTO BRITS ROAD, PROCEED AND TURN RIGHT INTO WONDERPARK SHOPPING CENTRE. OFFLOAD AND LOAD, RETURN BACK TO MAMELODI EAST (MAHUBE) TAXI RANK USING THE SAME ROUTE.
- 7.1.1.1 DENNEBOOM STATION MAIN TAXI RANK (Origin), Monsterloos (Greater Groblersdal Rural) (Destination) -GPTSH(MALLDTA)2011(1001MY520B5S10170127)FROM DENNEBOOM TAXI RANK VIA TSAMAYA ROAD, TURN LEFT AT HANS STRYDJOM ROAD, PROCEED AND JOIN R573 ROAD, TURN RIGHT AT MOLOTO ROAD, PROCEED STRAIGHT PAST KWAMHLANGA, TURN RIGHT AT MOTETI ROAD PAST PHILADELPHIA HOSPITAL. TURN LEFT AT R25 ROAD, PROCEED RIGHT AT R33 ROAD AND PROCEED PAST GROBLERSOAL THROUGH JAN VAN RIEBECK STREET, TURN LEFT AT MOTETEMA ROAD, PROCEED PAST MOTETEMA, PROCEED PAST TAFELKOP, TURN RIGHT AT R759 ROAD PROCEED AND GET INTO MONSERLUS TAXI RANK, OFFLOAD AND LOAD RETURN BACK TO DENNEBOOM TAXI RANK USING THE SAME ROUTE.
- 7.1.1.1 DENNEBOOM STATION MAIN TAXI RANK (Origin), CENTURION CBD MAIN TAXI RANK (Destination) -GPTSH(MALLDTA)2117(1001MY1001U900195637)From DenneboomTaxi rank turn left into Tsamaya Road proceed at Masakhane Bridge ¡V turn left into Watloo road proceed and join Watermeyer road, turn right into N4 highway proceed and turn left into N1 Johannesburg highway ¡V proceed until John Vorster Drive offramp ¡V proceed until Lenchen Avenue North ¡V turn right and turn left into Centurion Taxi Rank and return (Back to Denneboom) turn into South street and turn left into Hendrick Verwoed (R25)street change into John Vorster drive Witbank and proceed / turn left into Watermeyer road ¡V change into Watloo road and turn left into Zasm road into Denneboom Taxi Rank. fæ ALTENATIVE ROAD FROM DENNEBOOM TO CENTURION TAXI RANK

From Denneboom Taxi rank turn left to Tsamaya road, proceed straight to Sternvoort Road ¡V turn left into Petrolium road, proceed, turn right to Watloo Road, turn left into Pretoria Road proceed and turn right into Hans Strydjom road ¡V proceed straight and join Delmas road join Littleton road ¡V turn right into Centurion Taxi rank ¡V offload and load turn right into Botha street, again go back to Denneboom Taxi Rank in Mamelodi using the same route. fæ ALTENATIVE ROAD FROM CENTURION TO DENNEBOOM TAXI RANK

Turn left into Botha Ave, proceed turn right into M10, left into Sunderland Ridge, proceed to M10 Garsfontein, proceed pass R21, proceed pass M29 proceed pass M57, proceed pass M50 Delmas Road, proceed pass M33 into Lynwood Ridge, proceed pass M30 into Menlyn proceed pass Gildah Street proceed pass S. T. Barnard Road proceed pass M11 Atterbury Road proceed pass M6 Onbekend Road, proceed pass Silverlake, proceed to Circle pass over N4 Witbank Highway turn into Pretoria Road, proceed turn left into Simon Vermoeten Road ¡V proceed into Watlooo Road and turn into right into Tsamaya Road into Denneboom Taxi Rank.

1) AOGPGP012797 3	8 2) TEBOGO JEFFREY BALOYI 8003315381083	3) 1365 BLOCK W, SOSHANGUVE, TSHWANE, 0152 SOSHANGUVE LOCAL & LONG DISTANCE TAXI ASSOCIATION
4) not available	New OL	5) 1 x 15 (Seating)
6)		Gazette Number: GPGTSHW925 (22 Aug 2019)
7.1.) Proposed List	of Routes	

7.1.1.) Minibus taxi-type service

7.1.1.1. RIET-GAT TAXI RANK (MABOPANE) (Origin), SOSHANGUVE BLOCK NN (Destination) -GPTSH(SOLLDTA)3512.A1(1001KJ10020200057152)ALTERNATIVE:A1 FROM SOSHANGUVE RIETGAT MAIN TAXI RANK, LOAD, PROCEED STRAIGHT INTO CARAVAN ROAD, OFFLOAD AND LOAD, TURN LEFT BETWEEN BLOCK BB AND DD, OFFLOAD AND LOAD, TURN RIGHT INTO BLOCK DD, OFFLOAD AND LOAD, PROCEED AND MAKE A U-TURN AT END OF ROAD CIRCLE, DROP OFF AND LOAD,

RETURN

FROM BLOCK DD END OF ROAD CIRCLE, PROCEED AND TURN RIGHT BETWEEN BLOCK DD AND BB, OFFLOAD AND LOAD, PROCEED AND TURN LEFT INTO MASHAMAITE GARAGE ROAD, OFFLOAD AND LOAD, PROCEED AND TURN LEFT INTO BUITERKANT STREET, PROCEED AND TURN RIGHT INTO RIETGAT MAIN TAXI RANK, OFFLOAD AND LOAD.

- 7.1.1.2. SOSHANGUVE RIETGAT MAIN TAXI RANK (Origin), polokwane pick 'n pay taxi rank (Pietersburg) (Destination) -GPTSH(SOLLDTA)3525.INP(10010K520AJX10119560)FROM RIETGAT TAXI RANK LOAD, TURN LEFT INTO BUITEKANT STREET, TURN RIGHT INTO MASHMAID STREET, PROCEED STRAIGHT AND TURN LEFT INTO OUTLINE ROAD, PROCEED AND TURN RIGHT INTO LUCAS MANGOPE ROAD, PROCEED STRAIGHT UNTIL HAMMANSKRAAL AND TURN RIGHT INTO SAPS COLLEGE ROAD AND TURN RIGHT INTO R101, TURN LEFT INTO SECOND ROBOTS, PROCEED STRAIGHT AND TURN LEFT INTO N1 NORTH, PROCEED STRAIGHT AND PASS MANZOLE, MANTSOLE, OFF RAMP INTO MOKGOPONG, ON R101, PROCEED STRAIGHT ON MOKOPANE ON THABO MBEKI ROAD, PROCEED STRAIGHT ON R101 UNTIL POLOKWANE TURN LEFT INTO BOK STREET PROCEED STRAIGHT AND TURN RIGHT INTO RISSIK STREET,TURN RIGHT INTO PAUL KRUGER STREET UNTIL POLOKWANE PICK'N PAY TAXI RANK DROP OFF AND LOAD AND RETURN BACK SAME ROUTE TO RIETGAT TAXI RANK.
- 7.1.1.3. SOSHANGUVE RIETGAT MAIN TAXI RANK (Origin), polokwane pick 'n pay taxi rank (Pietersburg) (Destination) -GPTSH(SOLLDTA)3525.A1.INP(1001OK520AJX10119561)FROM RIETGAT TAXI RANK LOAD, TURN LEFT INTO BUITEKANT STREET, TURN RIGHT INTO MASHMAID STREET, PROCEED STRAIGHT AND TURN LEFT INTO OUTLINE ROAD, PROCEED AND TURN RIGHT INTO LUCAS MANGOPE ROAD, PROCEED STRAIGHT UNTIL HAMMANSKRAAL, PROCEED STRAIGHT ON LUCAS MANGOPE TURN RIGHT INTO TEMBA SHOPPING COMPLEX AND TURN RIGHT AN DPROCEED STRAIGHT SND TURN LEFT INTO R101, PASS MOKOPONG, PROCEED STRAIGHT ON MOKOPANE ON THABO MBEKI ROAD, PROCEED STRAIGHT ON R101 UNTIL POLOKWANE TURN LEFT INTO BOK STREET PROCEED STRAIGHT AND TURN RIGHT INTO RISSIK STREET, TURN RIGHT INTO PAUL KRUGER STREET UNTIL POLOKWANE PICK'N PAY TAXI RANK DROP OFF AND LOAD AND RETURN BACK SAME ROUTE TO RIETGAT TAXI RANK.
- 7.1.1.4. SOSHANGUVE RIETGAT MAIN TAXI RANK (Origin), polokwane pick `n pay taxi rank (Pietersburg) (Destination) -GPTSH(SOLLDTA)3525.A2.INP(1001OK520AJX10119562)FROM RIETGAT TAXI RANK LOAD, TURN LEFT INTO BUITEKANT STREET, TURN LEFT INTO COMMISIONER STREET, TURN LEFT INTI MOPANE STREET TUTN LEFT INTO ROOIVAAL ROAD, TURN LEFT INTO BUILT ROAD, TURN LEFT INTO LESHOF ROAD, TURN LEFT INTO WARMBATH ROAD TURN LEFT INTO MARRY HILL ROAD, TURN LEFT INTO N1 NORTH, PROCEED STRAIGHT INTO POLOKWANE PICK'N PAY TAXI RANK AND RETURN BACK SAME ROUTE TO RIETGAT TAXI RANK.
- 7.1.1.5. SOSHANGUVE RIETGAT MAIN TAXI RANK (Origin), Giyani Taxi Rank (Destination) -GPTSH(SOLLDTA)3526.INP(1001OK520AJX10119563)FROM RIETGAT TAXI RANK LOAD, TURN TURN LEFT INTO BUITEKANT STREET, TURN RIGHT INTO MASHMAID STREET, PROCEED STRAIGHT AND TURN LEFT INTO OUTLINE ROAD, PROCEED AND TURN RIGHT INTO LUCAS MANGOPE ROAD, PROCEED STRAIGHT UNTIL HAMMANSKRAAL AND TURN RIGHT INTO SAPS COLLEGE ROAD AND TURN RIGHT INTO R101, TURN LEFT INTO SECOND ROBOTS, PROCEED STRAIGHT AND TURN LEFT INTO N1 NORTH, PROCEED STRAIGHT AND PASS MANZOLE, MANTSOLE, OFF RAMP INTO MOKGOPONG, ON R101, PROCEED STRAIGHT ON MOKOPANE ON THABO MBEKI ROAD,PROCEED STRAIGHT ON R101 UNTIL POLOKWANE, PROCEED STRAIGHT IN GROBLER STREET, TURN LEFT INTO MOEKETSI ROAD, PROCEED STRIGHT INTO MAPALOLE AND PROCEED STRAIGHT INTO MAPAPATI VILLAGE, TURN RIGHT INTO GIYANE TAXI RANK LOFF LOAD AND LOAD AND RETURN BACK SAME ROUTE TO RIETGAT TAXI RANK.
- 7.1.1.6. SOSHANGUVE RIETGAT MAIN TAXI RANK (Origin), Kwamhlanga NU (Kwamahlanga) (Destination) -GPTSH(SOLLDTA)3527(10010K8201D510119564)3527 FROM RIETGAT TAXI RANK LOAD TURN RIGHT INTO BUITEKANT STREET TURN LEFT INTO COMMISIONER TURNLEFT INTO MOPANE ROAD, TURN RIGHT INTO M35 SOUTPAN ROAD, TRUN LEFT INTO ROOIVAAL ROAD, TURN LEFT INTI WARMBATH ROAD, TURN LEFT INTO VAALMASDAL ROAD AND PASS VAALMANSDAL MILITARY BASE, PROCEED STRAIGHT AND TURN RIGHT INTO 573 ROAD MOLOTO ROAD, PROCEED STRAIGHT AND PASS MOLOTO PROCEED AND TURN INTO KWAMHLANGA TAXI RANK FROP OFF AND LOAD AND RETURN BACK SAME ROUTE TO RIETGAT TAXI RANK.
- 7.1.1.7. RIET-GAT TAXI RANK (MABOPANE) (Origin), WONDERBOOM STATION MAIN TAXI RANK (Destination) -GPTSH(SOLLDTA)3524(1001KJ1001U300056747)FROM RIETGAT MAIN TAXI RANK, LOAD, TURN RIGHT INTO BUITERKANT STREET, TURN LEFT INTO COMMISIONER STREET, OFF- RAMP INTO R566 (ROSSLYN ROAD), TURN RIGHT INTO WILLEM KRUYWAGEL ROAD, DROP OFF AND LOAD, PROCEED AND TURN LEFT INTO DAAN DEWAT NEL ROAD, OFFLOAD AND LOAD, PROCEED AND TURN LEFT INTO GERRIET MARITZ STREET, OFFLOAD AND LOAD, PROCEED AND TO OK SHOPPING COMPLEX, OFFLOAD AND LOAD, PROCEED INTO GERITZ MARITZ STREET, OFFLOAD AND LOAD, TURN RIGHT INTO KOOS DELAREY STREET, OFFLAOD AND LOAD, TURN LEFT INTO RACHEL- DE BEER STREET, DROP OFF AND LOAD, PROCEED UNTIL WONDERBOOOM STATION MAIN TAXI RANK, DROP OFF AND LOAD.

RETURN:

FROM WONERBOOM MAIN TAXI RANK, LOAD, TURN RIGHT INTO RACHEL DE-BEER STREET, TURN LEFT INTO KOOS DELAREY ROAD, PROCEED AND TURN RIGHT INTO DAAN DE-WET NEL SREET, TURN LEFT INTO WILLEM KRYWAGEL ROAD, TURN RIGHT AND JOIN R566, PROCEED AND ON RAMP LEFT ONTO R80, PROCED INTO COMMISSIONER STREET, OFFLOAD, TURN RIGHT INTO BUITERKANT STREET, OFFLOAD, PROCEED AND TURN LEFT INTO RIETGAT MAIN TAXI RANK, OFFLOAD AND LAOD,

7.1.1.8. RIET-GAT TAXI RANK (MABOPANE) (Origin), SOSHANGUVE EXTENTION 10, 12 AND 13 (Destination) -GPTSH(SOLLDTA)3523.A1(1001KJ10021C00056744)ALTERNATIVE: FROM RIETGAT MAIN TAXI RANK, LOAD, TURN RIGHT INTO BUITERKANT STREET, TURN RIGHT INTO RUTH FIRST STREET, OFFLOAD AND LOAD, TURN LEFT INTO M17, OFFLOAD AND LOAD, PROCEED STRAIGHT BETWEEN BLOCK TT AND EXTENTION 1, OFFLOAD AND LOAD, PROCEED AND TURN LEFT IKNTO HEBRON ROAD, OFFLOAD AND LOAD, TURN LEFT INTO EXTENTION 13 AND 12, DROP OFF AND LOAD, PROCEED AND TURN LEFT INTO EXTENTION 10, DROP OFF AND LOAD, PROCEED AND TURN RIGHT INTO KGETHEGO DAY CARE CENTRE ROAD, OFFLOAD AND LOAD, PROCEED TO AYANDA DAY CARE CENTRE, OFFLOAD AND LOAD, RETURN BACK USING THE SAME ROUTE.

7.1.1.9. RIET-GAT TAXI RANK (MABOPANE) (Origin), SOSHANGUVE EXTENTION 1 (Destination) -GPTSH(SOLLDTA)3523.A2(1001KJ10021D00056745)ALTERNATIVE: FROM RIETGAT MAIN TAXI RANK, LOAD, TURN RIGHT INTO BUITERKANT STREET, TURN RIGHT INTO RUTH FIRST ROAD, TURN LEFT INTO M17, TURN RIGHT AT FOURWAY STOP, PROCEED AND ENTER EXTENTION 1, DROP OFF AND LOAD, RETURN:
FROM SOSHANGUVE EXTENSION 1, LOAD, PROCEED STRAIGHT INTO HEBRON ROAD, OFFLOAD AND LOAD, PROCEED AND TURN LEFT INTO M17, PROCEED AND TURN RIGHT INTO RUTH FIRST ROAD, PROCEED AND TURN LEFT INTO BUITEKANT STREET, PROCEED AND TURN LEFT INTO RIETGAT MAIN TAXI RANK,

7.1.1.1 SOSHANGUVE RIETGAT MAIN TAXI RANK (Origin), SOSHANGUVE BLOCK F, G AND H. (TRANSFER) (Destination) -GPTSH(SOLLDTA)3501(1001OK10020W00056661)FROM RIETGAT MAIN TAXI RANK, LOAD, TURN RIGHT INTO BUITEKANT STREET, TURN LEFT INTO F WEST ROUTE, PROCEED STRAIGHT, TURN LEFT INTO OLD OFFICE ROAD, AT 3 WAY STOP TURN LEFT INTO TOTAL GARAGE ROAD BLOCK F, PROCEED STRAIGHT BETWEEN BLOCK F AND H, PROCEED STRAIGHT PASS FALALA UNTIL ENGEN GARAGE, BLOCK CC. RETURN BACK LOADING AND OFFLOADING, TURN LEFT INTO VILAKAZI ROAD, PROCEED STRAIGHT AND TURN RIGHT INTO COLLEGE ROAD PROCEED STRAIGHT UNTIL TRANSFER, DROP OFF AND LOAD ALONG THE ROUTE.

RETURN BACK THE SAME ROUTE TO RIETGAT MAIN TAXI RANK.

7.1.1.1 SOSHANGUVE RIETGAT MAIN TAXI RANK (Origin), SOSHANGUVE BLOCK F, G AND H. (TRANSFER) (Destination) -GPTSH(SOLLDTA)3501.A1(1001OK10020W00056663)ALTERNATIVE :A1

FROM RIETGAT MAIN TAXI RANK, LOAD, PROCEED STRAIGHT INTO CARAVAN ROAD, TURN RIGHT INTO BLOCK AA, DROP OFF AND LOAD, PROCEED INTO NYATHIKAZI ROAD. DROP OFF AND LOAD, PROCEED AND TURN LEFT INTO BUITEKANT STREET, DROP OFF AND LOAD, TURN LEFT INTO F WEST ROAD, DROP OFF AND LOAD, PROCEED STRAIGHT AND TURN LEFT INTO OLD OFFICE ROAD, AT 3 WAY STOP TURN LEFT INTO TOTAL GARAGE ROAD BLOCK F, PROCEED STRAIGHT BETWEEN BLOCK F AND H, PROCEED STRAIGHT PASS FALALA UNTIL ENGEN GARAGE, BLOCK CC. RETURN BACK LOADING AND OFFLOADING, TURN LEFT INTO VILAKAZI ROAD, PROCEED STRAIGHT AND TURN RIGHT INTO COLLEGE ROAD PROCEED STRAIGHT UNTIL TRANSFER, DROP OFF AND LOAD ALONG THE ROUTE.

7.1.1.1 RIET-GAT TAXI RANK (MABOPANE) (Origin), SOSHANGUVE BLOCK K, L AND M ENDING AT CIRCUIT OFFICE (Destination) - GPTSH(SOLLDTA)3501.A3(1001KJ10020X00056672)ALTERNATIVE:3 FROM RIETGAT MAIN TAXI RANK, LOAD, TURN RIGHT INTO BUITERKANT STREET, PROCEED AND TURN RIGHT INTO BLOCK K, DROP OFF AND LOAD, PROCEED STRAIGHT INTO BLOCK M, DROP OFF AND LOAD, PROCEED UNTIL SOSHANGUVE TSHWANE UNIVERSITY OF TECHNOLOGY, DROP OFF AND LOAD, TURN RIGHT INTO T.U.T ROAD, PROCEED UNTIL CIRCUIT OFFICE, DROP OFF AND LOAD.

RETURN:

FROM CIRUIT OFFICE, LOAD, PROCEED STRAIGHT UNTIL T.U.T MAIN GATE, DROP OFF AND LOAD, PROCEED AND TURN RIGHT INTO PHILLIP ROAD, TURN RIGHT INTO BLOCK V V, PROCEED WITHIN BLOCK V V, TURN RIGHT INTO PHILLIP ROAD, PROCEED UNTIL TRANSFER ROAD, DROP OFF AND LOAD, PROCEED STRAIGHT AND RETURN BACK TO RIERGAT MAIN TAXI RANK.

7.1.1.1 RIET-GAT TAXI RANK (MABOPANE) (Origin), SOSHANGUVE BLOCK K, L AND M ENDING AT CIRCUIT OFFICE (Destination) - GPTSH(SOLLDTA)3501.A4(1001KJ10020X00056674)ALTERNATIVE:A4

FROM RIETGAT MAIN TAXI RANK, LOAD, TURN RIGHT INTO BUITERKANT STREET, PROCEED AND TURN RIGHT UNTIL BLOCK K (POWER STATION) PROCEED WITHIN BLOCK K, PROCEED AND PASS MASHIGO FUNERAL UNDERTAKER, PROCEED TURN RIGHT AT KALALA SHOPPING CENTRE (HILTOP), PROCEED STRAIGHT UNTIL T.JUNCTION AND TURN LEFT INTO T.U.T ROAD, TURN RIGHT AND PROCEED TOWARDS T.U.T MAIN GATE, PROCEED AND TURN LEFT INTO PHILLIP ROAD, DROP OFF AND LOAD, TURN RIGHT INTO BLOCK V V, PROCEED WITHIN BLOCK V V, TURN RIGHT INTO PHILLIP ROAD, PROCEED UNTIL TRANSFER ROAD, DROP OFF AND LOAD,

PROCEED STRAIGHT AND RETURN BACK TO RIERGAT MAIN TAXI RANK.

7.1.1.1 RIET-GAT TAXI RANK (MABOPANE) (Origin), ROSSLYN MAIN TAXI RANK (Destination) -GPTSH(SOLLDTA)3502(1001KJ1001Q600056680)NO INFORMATION ON ARTA FORM FROM REITGAT MAIN TAXI RANK, LOAD, TURN RIGHT INTO BUITERKANT STREET, PROCEED AND PASS COMMISIONER STREET, TURN RIGHT INTO RUTH FIRST STREET, TURN LEFT INTO M17, TURN LEFT INTO M20 (HEBRON ROAD), PROCEED AND TURN RIGHT INTO M20 (ROSSLYN ROAD), TURN RIGHT INTO KITSHOFF STREET, DROP OFF ONLY, TURN LEFT INTO PIET RAUTERNBACH STREET, DROP OFF ONLY, TURN LEFT INTO R566, DROP OFF, TURN RIGHT INTO HARDIE MULLER STREET, DROP OFF, PROCEED AND TURN RIGHT INTO FRANCE DU TOIT STREET, DROP OFF, PROCEED UNTIL BMW FACTORY, DROP OFF, TURN RIGHT INTO COR DELFOS STREET, DROP OFF, TURN RIGHT INTO HENDRIC VAN ECK STREET, DROP OFF, PROCEED AND TURN RIGHT INTO ERNEST OPPENHEIMER STREET, DROP OFF, PROCEED AND TURN RIGHT INTO COR DROP OFF, PROCEED AND TURN RIGHT INTO M20 (ROSSLYN ROAD), PROCEED AND TURN RIGHT INTO PIET PRETORIUS STREET, DROP OFF, TURN RIGHT INTO M20 (ROSSLYN ROAD), PROCEED AND TURN RIGHT INTO PIET PRETORIUS STREET, PROCEED AND TURN RIGHT INTO ROSSLYN MAIN TAXI RANK, DROP OFF AND LOAD. RETURN
FROM ROSSLYN MAIN TAXI RANK, TURN LEFT INTO PIET PRETORIUS STREET, TURN LEFT INTO M20 ROSSLYN ROAD, PROCEED AND TURN LEFT M20 (HEBRON ROAD), TURN RIGHT INTO M17, PROCEED AND TURN RIGHT INTO RUTH FIRST ROAD, TURN LEFT INTO BUITEKANT STREET, PROCEED STRAIGHT TO

7.1.1.1 RIET-GAT TAXI RANK (MABOPANE) (Origin), AKASIA STATION MAIN TAXI RANK (Destination) -GPTSH(SOLLDTA)3503(1001KJ10020Y00056685)FROM RIETGAT MAIN TAXI RANK, LOAD, TURN RIGHT INTO DUITE (SOLLDTA)3503(1001KJ10020Y00056685)FROM RIETGAT MAIN TAXI RANK, LOAD, TURN RIGHT INTO

GPTSH(SOLLDTA)3503(1001KJ10020Y00056685)FROM RIETGAT MAIN TAXI RANK, LOAD, TURN RIGHT INTO BUITEKANT STREET, PROCEED AND PASS COMMISIONER STREET, TURN RIGHT INTO RUTH FIRST STREET, TURN LEFT INTO M17, TURN LEFT INTO M20 (HEBRON ROAD), PROCEED AND TURN RIGHT INTO M20 (ROSSLYN ROAD), TURN RIGHT INTO PIET PRETORIUS STREET, PROCEED AND TURN LEFT INTO DE-WAAL STREET, TURN RIGHT INTO DOREEN LAAN STREET, PROCEED AND TURN LEFT INTO FRED OTTO STREET, PROCEED AND ENTER AKASIA STATION MAIN TAXI RANK, DROP OFF AND LOAD.

RETURN USING SAME ROUTE

7.1.1.1 RIET-GAT TAXI RANK (MABOPANE) (Origin), PRETORIA BLOED STREET RETAIL PARK MAIN TAXI RANK (Destination) - GPTSH(SOLLDTA)3505(1001KJ1001MX00056687)FROM RIETGAT MAIN TAXI RANK, LOAD, TURN RIGHT INTO BUITERKANT STREET, PROCEED AND TURN LEFT INTO COMMISIONER STREET, PROCEED STRAIGHT INTO R80, PROCEED STRAIGHT AND TURN RIGHT INTO DF MALAN ROAD, TURN LEFT INTO BOOM STREET, OFFLOAD, TURN RIGH INTO SCHURBAT STREET, DROP OFF ONLY, TURN LEFT INTO VERMEULEN STREET, DROP OFF, TURN LEFT INTO VAN DER- WALT STREET, DROP OFF ONLY, TURN RIGHT INTO BOOM STREET, DROP OFF, TURN RIGHT INTO PRINSLO STREET, TURN RIGHT INTO BLOED STREET, PROCEED AND TURN RIGHT INTO BLOED STREET RETAIL PARK MAIN TAXI RANK. DROP OFF AND LOAD.

RETURN :

FROM BLOED MAIN TAXI RANK, LOAD, TURN RIGHT INTO BLOED STREET, TURN RIGHT INTO DF MALAN ROAD, TURN LEFT INTO R80, PROCEED STRAIGHT INTO COMMISSIONER STREET, PROCEED AND TURN RIGHT INTO BUITERKANT STREET, PROCEED AND TURN LEFT IINTO RIETGAT MAIN TAXI RANK. DROP OFF.

7.1.1.1 RIET-GAT TAXI RANK (MABOPANE) (Origin), PRETORIA BLOED STREET RETAIL PARK MAIN TAXI RANK (Destination) - GPTSH(SOLLDTA)3505.A1(1001KJ1001MX00056690)A1 ALTERNATIVE:A1 FROM RIETGAT MAIN TAXI RANK, LOAD, TURN RIGHT INTO BUITERKANT STREET, PROCEED AND TURN LEFT INTO COMMISIONER STREET, PROCEED STRAIGHT INTO R80, PROCEED STRAIGHT AND TURN RIGHT INTO DF MALAN ROAD, TURN LEFT INTO BOOM STREET, OFFLOAD, TURN RIGHT INTO SCHUBARD STREET, OFFLOAD, TURN LEFT INTO VERMEULEN STREET, OFFLOAD, TURN LEFT INTO DU TOIT STREET, OFFLOAD, PROCEED AND TURN LEFT INTO BLOED STREET, OFFLOAD, PROCEED AND TURN RIGHT INTO BLOED STREET RETAIL PARK MAIN TAXI RANK, DROP OFF AND LOAD.

RETURN :

FROM BLOED MAIN TAXI RANK, LOAD, TURN RIGHT INTO BLOED STREET, TURN RIGHT INTO DF MALAN ROAD, TURN LEFT INTO R80, PROCEED STRAIGHT INTO COMMISSIONER STREET, PROCEED AND TURN RIGHT INTO BUITERKANT STREET, PROCEED AND TURN LEFT IINTO RIETGAT MAIN TAXI RANK. DROP OFF. 7.1.1.1 RIET-GAT TAXI RANK (MABOPANE) (Origin), WONDERPARK SHOPPING COMPLEX TAXI RANK (Destination) -GPTSH(SOLLDTA)3504(1001KJ1001UM00056697)FROM RIETGAT MAIN TAXI RANK, LOAD, TURN RIGHT INTO BUITEKANT STREET, PROCEED AND PASS COMMISIONER STREET, TURN RIGHT INTO RUTH FIRST STREET, TURN LEFT INTO M17, TURN LEFT INTO M20 (HEBRON ROAD), PROCEED AND TURN RIGHT INTO M20 (ROSSLYN ROAD), TURN RIGHT INTO PIET PRETORIUS STREET, PROCEED AND TURN LEFT INTO DE-WAAL STREET, TURN RIGHT INTO DOREEN LAAN STREEET, TURN LEFT INTO FIRST AVENUE, TURN RIGHT INTO REGINALD LAAN STREET, TURN LEFT INTO DALE LAAN, DROP OFF AND LOAD, PROCEED TO AKASIA MUNICIPALITY OFFICES, OFFLOAD AND LOAD, TURN RIGHT INTO HENDRICK STREET, TURN LEFT INTO WONDERPARK SHOPPING COMPLEX, OFFLOAD AND LOAD.

RETURN BACK USING THE SAME ROUTE.

7.1.1.1 RIET-GAT TAXI RANK (MABOPANE) (Origin), PRETORIA BLOED STREET RETAIL PARK MAIN TAXI RANK (Destination) - GPTSH(SOLLDTA)3505.A4(1001KJ1001MX00056702)ALTERNATIVE:A4 FROM RIETGAT MAIN TAXI RANK, LOAD, TURN RIGHT INTO BUITERKANT STREET, PROCEED AND TURN LEFT INTO COMMISIONER STREET, PROCEED STRAIGHT INTO R80, PROCEED AND TURN RIGHT INTO DF MALAN ROAD, TURN LEFT INTO BOOM STREET, OFFLOAD, PROCEED AND TURN RIGHT INTO PAUL KRUGER, OFFOAD, TURNLEFT INTO VERMEULIN STREET, OFFLOAD, TURN LEFT INTO VANDER WALT STREET, OFFLOAD, TURN RIGHT INTO BOOM STREET, OFFLOAD, TURN RIGHT INTO PRINSLO STREET, PROCEED AND TURN RIGHT INTO BLOED STREET RATEIL PARK MAIN TAXI RANK.

RETURN :

FROM BLOED MAIN TAXI RANK, LOAD, TURN RIGHT INTO BLOED STREET, TURN RIGHT INTO DF MALAN ROAD, TURN LEFT INTO R80, PROCEED STRAIGHT INTO COMMISSIONER STREET, PROCEED AND TURN RIGHT INTO BUITERKANT STREET, PROCEED AND TURN LEFT IINTO RIETGAT MAIN TAXI RANK. DROP OFF.

7.1.1.2 RIET-GAT TAXI RANK (MABOPANE) (Origin), PRETORIA BLOED STREET RETAIL PARK MAIN TAXI RANK (Destination) - GPTSH(SOLLDTA)3505.A5(1001KJ1001MX00056709)ALTERNATIVE :A5 FROM RIETGAT MAIN TAXI RANK, LOAD, TURN RIGHT INTO BUITERKANT STREET, PROCEED AND TURN LEFT INTO COMMISIONER STREET, PROCEED STRAIGHT INTO R80, PROCEED AND OFF-RAMP LEFT INTO BREMMER STREET, OFFLOAD, PROCEED AND TURN LEFT INTO MOOT STREET, OFFLOAD, TURN RIGHT INTO DF MALAN ROAD, OFFLOAD, PROCEED AND TURN LEFT INTO BOOM STREET, OFFLOAD, PROCEED AND TURN RIGHT INTO PRINSLO STREET, OFFLOAD, TURN RIGHT INTO BLOED STREET, PROCEED AND TURN RIGHT INTO BLOED STREET MAIN TAXI RANK.

RETURN :

FROM BLOED MAIN TAXI RANK, LOAD, TURN RIGHT INTO BLOED STREET, TURN RIGHT INTO DF MALAN ROAD, TURN LEFT INTO R80, PROCEED STRAIGHT INTO COMMISSIONER STREET, PROCEED AND TURN RIGHT INTO BUITERKANT STREET, PROCEED AND TURN LEFT IINTO RIETGAT MAIN TAXI RANK. DROP OFF.

7.1.1.2 RIET-GAT TAXI RANK (MABOPANE) (Origin), SOSHANGUVE BLOCK HH (Destination) -GPTSH(SOLLDTA)3510(1001KJ10021100056710)FROM RIETGAT MAIN TAXI RANK, LOAD, TURN LEFT INTO BUITEKANT STREET, PROCEED TO BLOCK IA TO FF, DROP OFF AND LOAD, PROCEED TO BLOCK LL AND GG, OFFLOAD AND LOAD, PROCEED TO BLOCK JJ AND HH, DROP OFF AND LOAD, TURN RIGHT INTO BLOCK HH, DROP OFF AND LOAD,

RETURN:

FROM SOSHANGUVE BLOCK HH, LOAD, PROCEED AND TURN LEFT INTO LERATO BOTTLE STORE ROAD, OFFLOAD AND LOAD, TURN LEFT INTO BUITEKANT STREET, LOAD AND OFFLOAD, PROCEED AND TURN RIGHT INTO RIETGAT MAIN TAXI RANK.

7.1.1.2 SOSHANGUVE RIETGAT MAIN TAXI RANK (Origin), SOSHANGUVE BLOCK F, G AND H. (TRANSFER) (Destination) -GPTSH(SOLLDTA)3501.A2(10010K10020W00056711)ALTERNATIVE : FROM REITGAT MAIN TAXI RANK, LOAD, TURN RIGHT INTO BUITEKANT STREET, TURN LEFT AT GARDEN CENTRE, PROCEED STRAIGHT AND TURN LEFT INTO TOTAL GARAGE ROAD, PROCEED AND TURN RIGHT INTO HALALA ROAD, TURN RIGHT INTO COLLEGE ROAD. PROCEED STRAIGHT UNTIL TRANSFER, DROP OFF AND LOAD ALONG THE ROUTE.

RETURN BACK THE SAME ROUTE TO RIETGAT MAIN TAXI RANK.

7.1.1.2 RIET-GAT TAXI RANK (MABOPANE) (Origin), PRETORIA BLOED STREET RETAIL PARK MAIN TAXI RANK (Destination) - GPTSH(SOLLDTA)3505.A2(1001KJ1001MX00056712)ALTERNATIVE: FROM RIETGAT MAIN TAXI RANK, LOAD, TURN RIGHT INTO BUITERKANT STREET, PROCEED AND TURN LEFT

INTO COMMISIONER STREET, PROCEED STRAIGHT INTO R80, PROCEED STRAIGHT AND TURN RIGHT INTO DF MALAN, TURN LEFT INTO BOOM STREET, DROP OFF, TURN RIGH INTO SCHURBAT STREET, DROP OFF ONLY, TURN LEFT INTO VERMEULEN STREET, DROP OFF, PROCEED STRAIGHT AND TURN LEFT INTO BEATRIX STREET, DROP OFF, TURN RIGHT INTO DR SAVAGE ROAD, DROP OFF, PROCEED AND TURN RIGHT INTO BLOED STREET, DROP OFF, PROCEED AND TURN RIGHT INTO BLOED STREET MAIN TAXI RANK, DROP OFF AND LOAD.

RETURN :

FROM BLOED MAIN TAXI RANK, LOAD, TURN RIGHT INTO BLOED STREET, TURN RIGHT INTO DF MALAN ROAD, TURN LEFT INTO R80, PROCEED STRAIGHT INTO COMMISSIONER STREET, PROCEED AND TURN RIGHT INTO BUITERKANT STREET, PROCEED AND TURN LEFT IINTO RIETGAT MAIN TAXI RANK. DROP OFF.

7.1.1.2 RIET-GAT TAXI RANK (MABOPANE) (Origin), PRETORIA BLOED STREET RETAIL PARK MAIN TAXI RANK (Destination) - GPTSH(SOLLDTA)3505.A3(1001KJ1001MX00056713)ALTERNATIVE : FROM RIETGAT MAIN TAXI RANK, LOAD, TURN RIGHT INTO BUITERKANT STREET, PROCEED AND TURN LEFT INTO COMMISIONER STREET, PROCEED UNTIL R80, PROCEED STRAIGHT AND TURN RIGHT INTO DF MALAN ROAD, TURN LEFT INTO BOOM STREET, OFFLOAD, TURN RIGHT INTO SCHURBAT STREET, DROP OFF ONLY, TURN LEFT INTO VERMEULEN STREET, OFFLOAD, PROCEED AND TURN LEFT INTO BEATRIX STREET, OFFLOAD, PROCEED AND TURN LEFT INTO PROES STREET, OFFLOAD, TURN RIGHT INTO DU TOIT STREET, OFFLOAD, PROCEED STRAIGHT AND JOIN BLOED STREET, TURN RIGHT INTO BLOED STREET MAIN TAXI RANK. DROP OFF AND LOAD.

RETURN :

FROM BLOED MAIN TAXI RANK, LOAD, TURN RIGHT INTO BLOED STREET, TURN RIGHT INTO DF MALAN ROAD, TURN LEFT INTO R80, PROCEED STRAIGHT INTO COMMISSIONER STREET, PROCEED AND TURN RIGHT INTO BUITERKANT STREET, PROCEED AND TURN LEFT IINTO RIETGAT MAIN TAXI RANK. DROP OFF.

7.1.1.2 RIET-GAT TAXI RANK (MABOPANE) (Origin), PRETORIA BELLE OMBRE MAIN TAXI RANK (Destination) -GPTSH(SOLLDTA)3506(1001KJ1001R800056714)FROM RIETGAT MAIN TAXI RANK, LOAD, TURN RIGHT INTO BUITERKANT STREET, PROCEED AND TURN LEFT INTO COMMISIONER STREET, PROCEED STRAIGHT INTO R80, OFF RAMP AND TURN LEFT INTO BREMMER STREET, OFFLOAD, PROCEED AND TURN LEFT INTO MOOT STREET, OFFLOAD, TURN RIGHT INTO DF MALAN ROAD, OFFLOAD, PROCEED AND TURN LEFT INTO BOOM STREET, OFFLOAD, PROCEED AND TURN LEFT INTO PORTGITER STREET, OFFLOAD, PROCEED AND TURN RIGHT INTO BELLE OMBRE PLAZA MAIN TAXI RANK, DROP OFF AND LOAD.

RETURN :

FROM BELLE OMBRE PLAZA MAIN TAXI RANK, LOAD, PROCEED STRAIGHT INTO SCHUBARD STREET, TURN RIGHT INTO BLOED STREET, PROCEED AND TURN RIGHT INTO DF MALAN ROAD, PROCEED AND TURN LEFT INTO R80, PROCEED STRAIGHT INTO COMMISSIONER STREET, OFFLOAD, PROCEED AND TURN RIGHT INTO BUITERKANT STREET, OFFLOAD, PROCEED AND TURN LEFT INTO RIETGAT MAIN TAXI RANK.

7.1.1.2 RIET-GAT TAXI RANK (MABOPANE) (Origin), BELLE OMBRE STATION MAIN TAXI RANK (Destination) -GPTSH(SOLLDTA)3506.A1(1001KJ1001RA00056715)ALTERNATIVE: FROM RIETGAT MAIN TAXI RANK, LOAD, TURN RIGHT INTO BUITERKANT STREET, PROCEED AND TURN LEFT INTO COMMISIONER STREET, PROCEED STAIGHT INTO R80, OFF RAMP AND TURN LEFT INTO BREMMER STREET, OFFLOAD, PROCEED AND TURN LEFT INTO MOOT STREET, OFFLOAD, TURN RIGHT INTO DF MALAN ROAD, OFFLOAD, PROCEED AND TURN LEFT INTO BOOM STREET, OFFLOAD, PROCEED AND TURN LEFT INTO COWIE STREET, PROCEED AND TURN RIGHT INTO BELLE OMBRE STATION MAIN TAXI RANK, DROP OFF AND LOAD.

RETURN:

FROM BELLE OMBRE MAIN TAXI RANK, LOAD, TURN LEFT INTO COWIE STREET, TURN RIGHT INTO BLOED STREET, PROCEED AND TURN RIGHT INTO DF MALAN ROAD, TURN LEFT INTO MABOPANE HIGH-WAY (R80), PROCEED STAIGHT INTO COMMISIONER STREET, OFFLOAD, PROCEED AND TURN RIGHT INTO BUITERKANT STREET, OFFLOAD, PROCEED AND TURN LEFT INTO RIETGAT MAIN TAXI RANK, DROP OFF AND LOAD.

7.1.1.2 RIET-GAT TAXI RANK (MABOPANE) (Origin), PRETORIA BLOED STREET RETAIL PARK MAIN TAXI RANK (Destination) - GPTSH(SOLLDTA)3507(1001KJ1001MX00056716)FROM RIETGAT MAIN TAXI RANK, LOAD, TURN RIGHT INTO BUITERKANT STREET, PROCEEED AND TURN LEFT INTO COMMISIONER STREET, PROCEED STRAIGHT INTO R80, TURN LEFT INTO MOPANE ROAD, TURN RIGHT INTO SOUTPAN ROAD (M35), OFFLOAD, PROCEEED TO ONDERSTERPOORT HOSPITAL, OFFLOAD, TURN LEFT INTO R566, PROCEED AND TURN RIGHT INTO M1 SOUTH, PROCEED TO PRETORIA ROAD, DROP OFF AND LOAD, PROCEEED AND TURN RIGHT INTO PAUL KRUGER STREET, OFFLOAD AND LOAD, TURN LEFT INTO BOOM STREET, OFFLOAD, TURN RIGHT INTO PRINSLOO STREET, OFFLOAD, TURN RIGHT INTO BLOED STREET, PROCEED AND TURN RIGHT INTO STREET MAIN TAXI RANK, DROP OFF AND LOAD.

RETURN:

FROM BLOED STREET MAIN TAXI RANK, LOAD, TURN RIGHT INTO BLOED STREET, TURN RIGHT INTO PAUL KRUGER STREET, PROCEED STRAIGHT INTO MANSFIELD ROAD OR PAULKRUGER STREET, OFFLOAD, PROCEED AND STRAIGHT INTO DF MALAN ROAD, TURN LEFT INTO R566, TURN RIGHT INTO M35 (SOUTPAN ROAD), OFFLOAD, TURN LEFT INTO MOPANE ROAD, OFFLOAD, TURN RIGHT INTO COMMISIONER STREET, OFFLOAD, PROCEED AND TURN RIGHT INTO BUITERKANT STREET, OFFLOAD, PROCEED AND TURN LEFT INTO RIETGAT MAIN TAXI RANK.

7.1.1.2 RIET-GAT TAXI RANK (MABOPANE) (Origin), PRETORIA BLOED STREET RETAIL PARK MAIN TAXI RANK (Destination) - GPTSH(SOLLDTA)3507.A1(1001KJ1001MX00056717)ALTERNATIVE: FROM RIETGAT MAIN TAXI RANK, LOAD, TURN RIGHT INTO BUITERKANT STREET, PROCEEED, TURN LEFT INTO COMMISIONER STREET, PROCEED STRAIGHT INTO R80, TURN LEFT INTO MOPANE ROAD, TURN RIGHT INTO SOUTPAN ROAD (M35), OFFLOAD, PROCEED TO ONDERSTERPOORT HOSPITAL, OFFLOAD, TURN LEFT INTO R556, PROCEED AND TURN RIGHT INTO M1, PROCEED AND PASS PRETORIA ROAD, DROP OFF AND LOAD, PROCEED AND TURN RIGHT INTO PAUL KRUGER STREET, DROP OFF AND LOAD, PROCEED AND TURN LEFT INTO VERMEULIN STREET, OFFLOAD, TURN LEFT INTO VAN DER WALT STREET, OFFLOAD, TURN RIGHT INTO BOOM STREET, OFFLOAD, TURN RIGHT INTO PRINSLOO STREET, OFFLOAD, PROCEED AND TURN RIGHT INTO BLOED STREET RETAIL PARK MAIN TAXI RANK, DROP OFF AND LOAD.

RETURN:

FROM BLOED STREET MAIN TAXI RANK, LOAD, TURN RIGHT INTO BLOED STREET, TURN RIGHT INTO PAUL KRUGER STREET, PROCEED STRAIGHT INTO MANSFIELD ROAD OR PAUL KRUGER STREET, PROCEED STRAIGHT INTO DF MALAN ROAD, TURN LEFT INTO R566, TURN RIGHT INTO M35 SOUTPAN ROAD, OFFLOAD, TURN LEFT INTO MOPANE ROAD, OFFLOAD, TURN RIGHT INTO COMMISIONER STREET, OFFLOAD, PROCEED AND TURN RIGHT INTO BUITERKANT STREET OFFLOAD, PROCEED AND TURN LEFT INTO RIETGAT MAIN TAXI RANK.

ALTERNATIVE RETURN:

FROM BLOED STREET MAIN TAXI RANK, LOAD, TURN RIGHT INTO BLOED STREET, TURN RIGHT INTO PAUL KRUGER STREET, PROCEED STRAIGHT INTO MANSFIELD ROAD OR PAULKRUGER STREET, PROCEED STRAIGHT INTO DF MALAN ROAD, TURN LEFT INTO R566, PROCEED STRAIGHT AND TURN LEFT INTO R80, PROCEED STRAIGHT INTO COMMISINER STREET, OFFLOAD, TURN RIGHT INTO BUITERKANT STREET, OFFLOAD, PROCEED AND TURN LEFT INTO RIETGAT MAIN TAXI RANK.

7.1.1.2 RIET-GAT TAXI RANK (MABOPANE) (Origin), PRETORIA BLOED STREET RETAIL PARK MAIN TAXI RANK (Destination) - GPTSH(SOLLDTA)3507.A3(1001KJ1001MX00056719)ALTERNATIVE: FROM RIETGAT MAIN TAXI RANK, LOAD, TURN RIGHT INTO BUITEKANT STREET, PROCEED AND TURN LEFT INTO RUTH FIRST ROAD, PROCEED TO BLOCK UU, WW, LKK, LOAD, PROCEED AND TURN LEFT INTO MUTH FIRST ROAD, PROCEED TO BLOCK UU, WW, LKK, LOAD, PROCEED AND TURN LEFT INTO MALAN, LOAD, TURN RIGHT INTO BLOCK XX, LOAD, TURN RIGHT INTO THAPELO KHUNGWANA FUNERAL PARLOUR, LOAD, TURN RIGHT WITHIN BLOCK XX, AND PROCEED TO WHITE HOUSE, LOAD, PROCEED TO BIG TIME CELL C, LOAD, TURN RIGHT INTO LETLAPENG PASSAGE, LOAD, TURN LEFT NEXT TO MASHIPISANE SHOP, LOAD, TURN RIGHT INTO LETLAPENG PASSAGE, LOAD, TURN LEFT NEXT TO MASHIPISANE SHOP, LOAD, TURN RIGHT INTO UMPHOKO STREET, LAOD, TURN RIGHT INTO UMPHAFA STREET, LAOD, TURN LEFT INTO RETHUSASECHABA TUCK SHOP, LOAD, PROCEED TO THANDABANTU TUCK SHOP, LOAD, TURN AT PAULINE TACK SHOP, LOAD, TURN RIGHT INTO M20, TURN LEFT INTO R80, PROCEED AND TURN RIGHT INTO DF MALAN ROAD, TURN RIGHT INTO BOOM STREET, OFFLOAD, TURN RIGHT INTO BLOED STREET, OFFLOAD, PROCEED AND TURN RIGHT INTO BLOED STREET MAIN TAXI RANK. OFFLOAD AND LOAD.

RETURN:

FROM BLOED STREET MAIN TAXI RANK, LOAD, TURN RIGHT INTO BLOED STREET, TURN RIGHT INTO DF MALAN ROAD, TURN LEFT INTO R80, PROCEED AND TURN LEFT INTO M20 (HEBRON ROAD), TURN LEFT INTO BLOCK XX, OFFLOAD, TURN RIGHT INTO THAPELO KHUNGWANA FUNERAL PARLOUR, OFFLOAD, TURN RIGHT AND PROCEED STRAIGHT TO WHITE HOUSE, OFFLOAD, PROCEED TO BIG TIME CELL C, OFFLOAD, TURN RIGHT AND TURN LEFT INTO LETLAPENG, OFFLOAD, TURN LEFT NEXT TO MASHIPISANE SHOP, OFFLOAD, TURN RIGHT INTO UMPHOKO STREET, OFFLOAD, TURN RIGHT INTO UMPHAFA STREET, OFFLOAD, TURN LEFT AND RIGHT INTO RETHUSASECHABA TUCK SHOP, OFFLOAD, PROCEED TO THANDABANTU TUCK SHOP OFFLOAD, MAKE A U-TURN TURN AT PAULINE TACK SHOP, TURN LEFT INTO M20, PROCEED AND TURN RIGHT INTO BLCKS UU AND WW, PROCEED STRAIGHT INTO BUITEKANT STREET, PROCEED AND CROSS COMMISSIONER STREET, PROCEED AND TURN LEFT INTO RIETGAT MAIN TAXI RANK. OFFLOAD AND LOAD.

7.1.1.3 SOSHANGUVE RIETGAT MAIN TAXI RANK (Origin), SOSHANGUVE BLOCK NN (Destination) -GPTSH(SOLLDTA)3508(1001OK10020Z00056720)FROM SOSHANGUVE RIETGAT MAIN TAXI RANK, LOAD, TURN LEFT INTO BUITEKANT STREET, PROCEED AND TURN LEFT INTO MASHAMAITE ROAD, TURN RIGHT INTO BUS DEPOT ROAD, TURN LEFT INTO BLOCK NN, DROP OFF AND LOAD,

RETURN

FROM SOSHANGUVE BLOCK NN, LOAD, TURN RIGHT INTO LUCAS MANGOPE HIGH-WAY, DROP OFF AND LOAD, TURN RIGHT INTO BUITEKANT STREET, TURN RIGHT INTO SOSHANGUVE RIETGAT MAIN TAXI RANK.

7.1.1.3 SOSHANGUVE RIETGAT MAIN TAXI RANK (Origin), SOSHANGUVE APLA SECTION (Destination) -GPTSH(SOLLDTA)3509(10010K10021000056721)FROM RIETGAT MAIN TAXI RANK, LOAD, TURN LEFT INTO BUITEKANT STREET, PROCEED STRAIGHT TO BLOCK IA AND FF, DROP OFF AND LOAD, PROCEED TO BLOCK LL AND GG, DROP OFF AND LOAD, PROCEED TO BLOCK JJ AND HH, DROP OFF AND LOAD, TURN LEFT INTO BLOCK JJ, PROCEED STRAIGHT UNTIL SOSHANGUVE APLA SECTION, DROP OFF AND LOAD,

RETURN BACK USING THE SAME ROUTE

7.1.1.3 RIET-GAT TAXI RANK (MABOPANE) (Origin), SOSHANGUVE BLOCK F, G AND H. (TRANSFER) (Destination) -GPTSH(SOLLDTA)3511(1001KJ10020W00056722)3511 FROM REITGAT MAIN TAXI RANK, LOAD, TURN RIGHT INTO BUITERKANT STREET, DROP OFF AND LOAD, TURN LEFT INTO GARDEN CENTER ROAD, OFFLOAD AND LOAD, PROCEED BETWEEN BLOCK AA AND F, OFFLOAD AND LOAD, TURN LEFT INTO TOTAL GARAGE ROAD, OFFLOAD AND LOAD, TURN RIGHT INTO HALALA ROAD, DROP OFF AND LOAD, PROCEED AND TURN RIGHT INTO COLLEGE ROAD, PROCEED UNTIL TRANSFER, OFFLOAD AND LOAD.

RETURN BACK THE SAME ROUTE

7.1.1.3 RIET-GAT TAXI RANK (MABOPANE) (Origin), SOSHANGUVE BLOCK F, G AND H. (TRANSFER) (Destination) -GPTSH(SOLLDTA)3512(1001KJ10020W00056726)FROM SOSHANGUVE REITGAT MAIN TAXI RANK, LOAD, PROCEED STRAIGHT INTO CARAVAN ROAD, TURN LEFT INTO SOSHANGUVE BLOCK BB, PROCEED ACROSS FOURWAY STOP, PROCEED INTO BLOCK DD, OFFLOAD AND OFFLOAD, PROCEED AND MAKE A U-TURN AT CIRCLE, OFFLOAD AND LOAD.

RETURN USING SAME ROUTE:

3512.A1 ALTERNATIVE:A1

FROM SOSHANGUVE RIETGAT MAIN TAXI RANK, LOAD, PROCEED STRAIGHT INTO CARAVAN ROAD, OFFLOAD AND LOAD, TURN LEFT BETWEEN BLOCK BB AND DD, OFFLOAD AND LOAD, TURN RIGHT INTO BLOCK DD, OFFLOAD AND LOAD, PROCEED AND MAKE AU-TURN AT END OF ROAD CIRCLE, DROP OFF AND LOAD,

RETURN

FROM BLOCK DD END OF ROAD CIRCLE, PROCEED AND TURN RIGHT BETWEEN BLOCK DD AND BB, OFFLOAD AND LOAD, PROCEED AND TURN LEFT INTO MASHAMAITE GARAGE ROAD, OFFLOAD AND LOAD, PROCEED AND TURN LEFT INTO BUITERKANT STREET, PROCEED AND TURN RIGHT INTO RIETGAT MAIN TAXI RANK, OFFLOAD AND LOAD.

7.1.1.3 RIET-GAT TAXI RANK (MABOPANE) (Origin), SOSHANGUVE BLOCK P AND Y (Destination) -GPTSH(SOLLDTA)3513(1001KJ10021200056728)FROM SOSHANGUVE RETGAT MAIN TAXI RANK, LOAD, TURN LEFT INTO BUITEKANT STREET, PROCEED AND TURN RIGHT IN TO MASHAMAITE GARAGE ROAD, OFFLOAD AND LOAD, PROCEED AND TURN RIGHT INTO BLOCK SS, OFFLOAD AND LOAD, PROCEED STRAIGHT AND TURN LEFT INTO BLOCK P, OFFLOAD AND LOAD, PROCEED STRAIGHT INTO BLOCK Y, DROP OFF AND LOAD, TURN LEFT WITHIN BLOCK Y, OFFLOAD AND LOAD,

RETURN

FROM SOSHANGUVE BLOCK Y, LOAD, PROCEED INTO BLOCK P, TURN LEFT INTO MASHAMAITE ROAD, OFFLOAD AND LOAD, TURN LEFT INTO BUITERKANT STREET, OFFLOAD AND LOAD, PROCEED AND TURN RIGHT INTO RIETGAT MAIN TAXI RANK, DROP OFF AND LOAD.

7.1.1.3 RIET-GAT TAXI RANK (MABOPANE) (Origin), SOSHANGUVE BLOCK MM (Destination) -GPTSH(SOLLDTA)3514(1001KJ10021300056729)FROM SOSHANGUVE RETGAT MAIN TAXI RANK, LOAD, TURN LEFT INTO BUITEKANT STREET, PROCEED AND TURN RIGHT IN TO MASHAMAITE GARAGE ROAD, OFFLOAD AND LOAD, PROCEED AND TURN RIGHT INTO BLOCK SS, OFFLOAD AND LOAD, PROCEED STRAIGHT AND TURN LEFT INTO BLOCK P, OFFLOAD AND LOAD, PROCEED STRAIGHT INTO BLOCK Y, DROP OFF AND LOAD, TURN LEFT WITHIN BLOCK Y, OFFLOAD AND LOAD, PROCEED STRAIGHT AND TURN LEFT AT INTERSECTION, TURN LEFT INTO BLOCK MM, DROP OFF AND LOAD WITHIN BLOCK MM.

RETURN USING SAME ROUTE (OFFLOAD AND LOAD ALL THE WAY)

7.1.1.3 RIET-GAT TAXI RANK (MABOPANE) (Origin), SOSHANGUVE BLOCK KK, R, S, X AND P (Destination) -GPTSH(SOLLDTA)3515(1001KJ10021400056731)FROM RIETGAT MAIN TAXI RANK, LOAD, PROCEED AND TURN LEFT INTO BUITEKANT STREET, TURN RIGHT INTO MASHAMAITE ROAD, PROCEED TO BLOCK KK, OFFLOAD AND LOAD, TURN LEFT INTO BLOCK KK, TURN LEFT INTO SOUTPAN ROAD, PROCEED AND TURN RIGHT

BETWEEEN BLOCK S AND R, OFFLOAD AND LOAD, PROCEED AND TURN RIGHT BETWEEN BLOCK R AND X, OFFLOAD AND LOAD, PROCEED AND TURN RIGHT BETWEEEN BLOCK R AND P, OFFLOAD AND LOAD, PROCEED AND CROSS SOUTPAN ROAD, PROCEED STRAIGHT INTO MASHAMAITE ROAD, TURN LEFT INTO BUITEKANT STREET, OFFLOAD AND LOAD, PROCEED AND TURN RIGHT INTO RIETGAT MAIN TAXI RANK.

7.1.1.3 RIET-GAT TAXI RANK (MABOPANE) (Origin), SOSHANGUVE BLOCK X (Destination) -GPTSH(SOLLDTA)3516(1001KJ10021500056733)FROM RIETGAT MAIN TAXI RANK, LOAD, TURN LEFT INTO BUITEKANT STREET, TURN RIGHT INTO MASHAMAITE ROAD, OFFLOAD AND LOAD, PROCEED TO BLOCK KK, OFFLAOD AND LOAD, PROCEED AND TURN LEFT INTO M35, PROCEED AND TURN RIGHT BETWEEN BLOCK S AND R, PROCEED STRAIGHT AND ENTER SOSHANGUVE BLOLCK X, PROCEED AND CIRCULATE WITHIN BLOCK X, OFFLOAD AND LOAD,

RETURN WITH THE SAME ROUTE BACK TO RIETGAT TAXI RANK, OFFLOADING AND LOAD ALL THE WAY.

7.1.1.3 RIET-GAT TAXI RANK (MABOPANE) (Origin), SOSHANGUVE BLOCK S AND W (Destination) -GPTSH(SOLLDTA)3517(1001KJ10021600056734)FROM RIETGAT MAIN TAXI RANK, LOAD, PROCEED AND TURN LEFT INTO BUITEKANT STREET, TURN RIGHT INTO MASHAMAITE ROAD, PROCEED TO KK, OFFLOAD AND LOAD, PROCEED AND TURN LEFT INTO SOUTPAN ROAD (M35), OFFLOAD AND LOAD, TURN RIGHT AND PROCEED BETWEEN BLOCK S AND R, OFFLOAD AND LOAD, TURN LEFT BETWEEN BLOCK S AND W, PROCEED AND TURN RIGHT INTO BLOCK W, OFFLOAD AND LOAD,

RETURN

FROM SOSHANGUVE BLOCK S AND W, LOAD, PROCEED AND TURN RIGHT BETWEEN S AND R, OFFLOAD AND LOAD, PROCEED AND TURN LEFT INTO SOUTPAN ROAD, OFFLOAD AND LOAD, TURN RIGHT INTO MASHAMAITE ROAD, OFFLOAD AND LOAD, TURN RIGHT INTO BUITEKANT ROAD, OFFLOAD AND LOAD, PROCEED AND TURN RIGHT INTO RIETGAT MAIN TAXI RANK, OFFLOAD AND LOAD

7.1.1.3 RIET-GAT TAXI RANK (MABOPANE) (Origin), SOSHANGUVE BLOCK FF, GG AND PP (Destination) -GPTSH(SOLLDTA)3518(1001KJ10021700056735)FROM RIETGAT MAIN TAXI RANK, LOAD, PROCEED AND TURN LEFT INTO BUITEKANT STREET, PROCEED AND TURN RIGHT INTO MASHAMAITE STREET, OFFLOAD AND LOAD, TURN LEFT INTO BLOCK FF, OFFLOAD AND LOAD, PROCEED AND TURN LEFT BETWEEN BLOCK FF AND GG, OFFLOAD AND LAOD, TURN RIGHT INTO BLOCK GG, OFFLOAD AND LOAD, PROCEED AND TURN RIGHT MANGOPE HIGHWAY, PROCEED AND TURN LEFT BETWEEN BLOCK HH AND CHRIS- HANI, OFFLOAD AND LOAD, PROCEED AND TURN RIGHT INTO BLOCK PP, OFFLOAD AND LOAD,

RETURN

FROM SOSHANGUVE CHRIS HANI (BLOCK PP), LOAD, PROCEED TO BLOCK HH, OFFLOAD AND LOAD, TURN LEFT BETWEEN BLOCK HH AND JJ, OFFLOAD AND LOAD, PROCEED STRAIGHT INTO BUITEKANT STREET, OFFLOAD AND LOAD, PROCEED AND TURN RIGHT INTO RIETGAT MAIN TAXI RANK, OFFLOAD AND LOAD.

7.1.1.4 RIET-GAT TAXI RANK (MABOPANE) (Origin), SOSHANGUVE BLOCK T AND V (Destination) -GPTSH(SOLLDTA)3519(1001KJ10021800056736)FROM RIETGAT MAIN TAXI RANK, LOAD, PROCEED AND TURN LEFT INTO BUITEKANT STREET, PROCEED AND TURN RIGHT INTO MASHAMAITE STREET, PROCEED AND TURN LEFT INTO SOUTPAN ROAD, PROCEED STRAIGHT UNTIL STOOTSKOOL, OFFLOAD AND LOAD, TURN RIGHT INTO HAMMANSKRAAL ROAD, TURN LEFT INTO BLOCK T, OFFLOAD AND LOAD, PROCEED AND TURN RIGHT INTO BLOCK V, OFFLOAD AND LOAD,

RETURN

FROM SOSHANGUVE BLOCK V, PROCEED AND TURN RIGHT INTO HAMMANSKRAAL ROAD, PROCEED AND TURN LEFT INTO BLOCKS W, R, X, Y, P, S, MM, OFFLOAD AND LOD, TURN RIGHT INTO SOUTPAN ROAD, TURN LEFT INTO MASHAMAITE ROAD, PROCEED STRAIGHT AND TURN RIGHT INTO RIETGAT MAIN TAXI RANK, OFFLOAD AND LOAD, ALL THE WAY.

7.1.1.4 RIET-GAT TAXI RANK (MABOPANE) (Origin), SOSHANGUVE BLOCK T AND V (Destination) -GPTSH(SOLLDTA)3520(1001KJ10021800056737)FROM RIETGAT MAIN TAXI RANK, LOAD, TURN LEFT INTO BUITEKANT STREET, PROCEED AND TURN RIGHT INTO MASHAMAITE ROAD, PROCEED STRAIGHT UNTIL BLOCK DD CROSSROAD, TURN LEFT INTO BLOCK FF OUTLINE, PROCEED AND TURN RIGHT INTO HAMMANSKRAL ROAD, PROCEED AND TURN LEFT INTO BLOCK T, OFFLOAD AND LOAD, PROCEED AND TURN RIGHT INTO BLOCK V, PROCEED AND TURN RIGHT INTO HAMMANSKRAAL ROAD,

RETURN

ROM SOSHANGUVE BLOCK V, PROCEED AND TURN RIGHT INTO HAMMANSKRAAL ROAD, PROCEED AND TURN LEFT INTO BLOCKS W, R, X, Y, P, S, MM, OFFLOAD AND LOD, TURN RIGHT INTO SOUTPAN ROAD, TURN LEFT INTO MASHAMAITE ROAD, PROCEED STRAIGHT AND TURN RIGHT INTO RIETGAT MAIN TAXI RANK, OFFLOAD AND LOAD, ALL THE WAY.

- 7.1.1.4 RIET-GAT TAXI RANK (MABOPANE) (Origin), SOUTPAN TEMPORARY ALLOCATED TAXI RANK (Destination) -GPTSH(SOLLDTA)3521(1001KJ10021900056738)FROM RIETGAT MAIN TAXI RANK, LOAD, PROCEED AND TURN LEFT INTO BUITEKANT STREET, PROCEED AND TURN RIGHT INTO MASHAMAITE ROAD, PROCEED STRAIGHT UNTIL BLOCK DD CROSSROAD, TURN LEFT INTO BLOCK FF OUTLINE, PROCEED AND TURN RIGHT INTO HAMMANSKRAL ROAD, TURN LEFT INTO M35, PROCEED STRAIGHT UNTIL SOUTPAN TRADING STORE, OFFLOAD AND LOAD, TURN RIGHT INTO SOSHANGUVE SOUTPAN SECTION, PROCEED TO SOUTPAN TEMPORARY ALLOCATED TAXI RANK, DROP OFF AND LOAD. RETURN USING SAME ROUTE:
- 7.1.1.4 RIET-GAT TAXI RANK (MABOPANE) (Origin), GA-RANKUWA MAIN TAXI RANK (Destination) -GPTSH(SOLLDTA)3522(1001KJ10021A00056739)FROM RIETGAT MAIN TAXI RANK, LOAD, TURN RIGHT INTO BUITERKANT STREET, PROCEED AND TURN RIGHT INTO COMMISIONER STREET, PROCEED UNTIL WALTER GARAGE, TURN LEFT BETWEEN BLOCK A AND B, DROP OFF ONLY, PROCEED INTO GARANKUWA ZONE 16, PROCEED TO RAMOGODU SECTION, OFFLOAD, TURN LEFT INTO TAILUS STATION, OFFLOAD, PROCEED AND TURN RIGHT INTO HOSPITAL ROAD, OFFLOAD, PROCEED AND TURN LEFT INTO GEORGE MOKHARI HOSPITAL MAIN TAXI RANK, DROP OFF AND LOAD.

RETURN BACK THE SAME ROUTE.

- 7.1.1.4 RIET-GAT TAXI RANK (MABOPANE) (Origin), GA-RANKUWA GEORGE MUKHARI HOSPITAL TAXI RANK (Destination) - GPTSH(SOLLDTA)3522.A1(1001KJ1001ON00056740)ALTERNATIVE: FROM RIETGAT MAIN TAXI RANK, LOAD, TURN RIGHT INTO BUITERKANT STREET, PROCEED AND TURN RIGHT INTO COMMISIONER STREET, PROCEED UNTIL WALTER GARAGE, TURN LEFT BETWEEN BLOCK A AND B, PROCEED UNTIL OLD BUS TERMINUS, TURN LEFT AND PROCEED AND PROCEED AND TURN RIGHT INTO LOVEDAY STREET AT TRAFFIC CIRCLE, TURN LEFT INTO MORULA SUN ROAD, PROCEED TO HEBRON ROAD, DROP OFF ONLY, PROCEED AND TURN LEFT INTO OK SHOPPING CENTRE, DROP OFF ONLY, PROCEED STRAIGHT AND JOIN GEORGE MOKHARI ROAD, PROCEED STRAIGHT AND TURN LEFT INTO GEORGE MOKHARI HOSPITAL MAIN TAXI RANK. DROP OFF AND LOAD, RETURN BACK USING SAME ROUTE.
- 7.1.1.4 RIET-GAT TAXI RANK (MABOPANE) (Origin), Ga-Rankuwa Hospital (Ga-Rankuwa) (Destination) -GPTSH(SOLLDTA)3522.A2(1001KJ1000MP00056741)ALTERNATIVE: FROM REITGAT MAIN TAXI RANK, LOAD, TURN RIGHT INTO BUITERKANT STREET, TURN RIGHT INTO RUTH FIRST ROAD, TURN LEFT INTO M17, PROCEED STRAIGHT AND TURN RIGHT INTO GEORGE MOKHARI ROAD, PROCEED AND TURN RIGHT INTO GEORGE MOKHARI MAIN TAXI RANK ENTER MAIN TAXI RANK, DROP OFF AND LOAD,

RETURN BACK USING THE SAME ROUTE.

7.1.1.4 RIET-GAT TAXI RANK (MABOPANE) (Origin), SOSHANGUVE EXTENSION 10 (Destination) -GPTSH(SOLLDTA)3523(1001KJ10021B00056742)FROM REITGAT MAIN TAXI RANK, LOAD, TURN RIGHT INTO BUITEKANT STREET, TURN RIGHT INTO RUTH FIRST ROAD, TURN LEFT INTO M17, TURN LEFT INTO BLOCK TT SHOPPING COMPLEX, PROCEED TO REFITLHILEPELE PRIMARY SCHOOL, OFFLOAD AND LOAD, TURN RIGHT INTO COLLEN TAVERN, OFFLOAD AND LOAD, TURN LEFT INTO MADIBA PRIMARY SCHOOL, OFFLOAD AND LOAD, PROCEED AND PASS DITAUNG SECTION NEXT TO ZCC CHURCH, TURN RIGHT INTO EXTENTION 3. OFFLOAD AND LOAD, PROCEED STRAIGHT UNTIL M20 CROSS ROAD, TURN RIGHT INTO KOPANONG RAILWAY STATION, DROP OFF AND LOAD, TURN RIGHT INTO SOSHANGUVE EXTENTION 4, DROP OFF AND LOAD, PROCEED TO PHOMOLONG STATION, OFFLOAD AND LOAD, TURN LEFT INTO M20, PROCEED UNTIL SOSHANGUVE EXTENTION 5, DROP OFF AND LOAD, TURN LEFT INTO SOSHANGUVE EXTENTION 9, DROP OFF AND LOAD, TURN RIGHT INTO EXTENTION 10, DROP OFF AND LOAD, PROCEED STRAIGHT AND PASS TUMISANG DAY CARE CENTRE, PROCEED TO BOIPELO DAY CARE CENTRE, DROP OFF AND LOAD, PROCEED TO KGETHEGO DAY CARE CENTRE, DROP OFF AND LOAD, PROCEED TO AYANDA PRIMARY SCHOOL, OFFLOAD AND LOAD, PROCEED TO NEW SOUTH AFRICA HARDWARE, OFFLOAD AND LOAD, TURN LEFT INTO SOSHANGUVE EXTENTION 2, OFFLOAD AND LOAD, PROCEED AND TURN RIGHT INTO ITUMELENG PRIMARY SCHOOL ROAD, DROP OFF AND LOAD, TURN LEFT INTO SEKHIKHUNI STREET, PROCEED STRAIGHT AND JOIN M17, DROP OFF AND LOAD,

RETURN BACK THE SAME ROUTE

1) AOGPGP0127983	2) MOLEPANE WILLIAM THOKWANE	3) 669 SEDIBENG	, TEMBISA, TSHWANE, 1833
7	8508225723083	Mamelodi Local	Long Distance Taxi Association
4) not available	New OL	5) 1 x 15 (Seating)	
6)		Gazette Number:	GPGTSHW925 (22 Aua 2019)

∼,

Galoko Hambol. Gi Gi Gi Gi Hitolo (LL / kg L0 i 0)

7.1.) Proposed List of Routes

7.1.1.) Minibus taxi-type service

7.1.1.1. DENNEBOOM STATION MAIN TAXI RANK (Origin), BELLE OMBRE MAIN TAXI RANK (Destination) -GPTSH(MALLDTA)2001.A1(1001MY1001R900056746)FROM DENNEBOOM STATION MAIN TAXI RANK, LOAD, TURN LEFT INTO TSAMAYA ROAD, PROCEED INTO STORMVOEL ROAD, PROCEED TO WATLOO STATION, OFFLOAD AND LOAD, PROCEED TO EERSTERUS STATION, OFFLOAD AND LOAD, PROCEED TO EASTLY SHOPPING CENTER, OFFLOAD AND LOAD, PROCEED AND TURN LEFT INTO C.R SWART AVENUE, PROCEED INTO MICHEAL BRINK STREET, PROCEED TO VILLERIA, DROP OFF AN DLOAD, PROCEED TO GEZINA, DROP OFF AND LOAD, PROCEED AND TURN LEFT INTO HF VERWOERD 9TH AVENUE, DROP OFF AND LOAD, TURN RIGHT INTO DOCTOR SAVAGE ROAD, PROCEED TO HF VERWOERD HOSPITAL, DROP OFF AND LOAD, PROCEED AND TURN RIGHT INTO BLOED STREET, PROCEED TO PRINSLOO TAXI RANK, OFFLOA, PROCEED AND TURN RIGHT INTO JERUSALEM STREET, PROCEED AND TURN RIGHT INTO BOOM STREET, OFFLOAD, PROCEED TO MARABASTAD/BELLE OMBRE MAIN TAXI RANK, OFFLOAD AND LOAD,

RETURN ROUTE:

FROM MARABASTAD/BELLE OMBRE MAIN TAXI RANK, LOAD, TURN LEFT INTO BOOM STREET, TURN LEFT INTO VOORTEKKER ROAD, PROCEED AND TURN RIGHT INTO FREDERIKA STREET, OFFLOAD AND LOAD, TURN RIGHT INTO FRATES STRET, PROCEED AND TURN LEFT INTO MICHAEL BRINK STREET, OFFLOAD AND LOAD,...CONTINUE USING SAME ROUTE AS TAKEN WHEN COMING TO BELLE OMBRE, ALL THE WAY BACK TO DENNEBOOM STATIO MAIN TAXI RANK.

- 7.1.1.2. DENNEBOOM STATION MAIN TAXI RANK (Origin), BELLE OMBRE MAIN TAXI RANK (Destination) -GPTSH(MALLDTA)2001(1001MY1001R900056743)FROM DENNEBOOM STATION MAIN TAXI RANK, LOAD, TURN LEFT INTO TSAMAYA ROAD, PROCEED INTO STORMVOEL ROAD, PROCEED TO WATLOO STATION, OFFLOAD AND LOAD, PROCEED TO EERSTERUS STATION, OFFLOAD AND LOAD, PROCEED TO EASTLY SHOPPING CENTER, OFFLOAD AND LOAD, PROCEED AND TURN LEFT INTO C.R SWART AVENUE, PROCEED TO KILNER PARK SHOPPING CENTER, OFFLOAD AND LOAD, PROCEED AND TURN RIGHT INTO SOUTPANSBERG ROAD, OFFLOAD AND LOAD, PROCEED TO QUEENSWOOD SHOPPING CENTER, OFFLOAD AND LOAD, PROCEED TO RIETEN DALE OLD AGE HOSPITAL, OFFLOAD AND LOAD, PROCEED STRAIGHT INTO DOCTOR SAVAGE ROAD, TURN RIGHT INTO BLOED STREET, PROCEED TO BLOED STREET TAXI RANK, OFFLOAD, PROCEED AND TURN RIGHT INTO JERUSALEM STREET, OFFLOAD, TURN RIGHT INTO BOOM STREET, OFFLOAD, PROCEED TO MARABASTAD/BELLE OMBRE MAIN TAXI RANK, OFFLOAD AND LOAD, RETURN BACK USING THE SAME ROUTE.
- 7.1.1.3. DENNEBOOM STATION MAIN TAXI RANK (Origin), Pretorius & Van Der Waldt (Pretorius & Van Der Waldt) (Destination) - GPTSH(MALLDTA)2002(1001MY1000L800056748)FROM DENNEBOOM STATION MAIN TAXI RANK, LOAD, TURN LEFT INTO MASAKHANE ROAD, PROCEED STRAIGHT INTO WATLOO ROAD, TURN RIGHT INTO PRETORIA STREET, PROCEED TO SILVERTON, OFFLOAD AND LOAD, PROCEED STRAIGHT INTO CHURCH STREET, OFFLOAD AND LOAD, PROCEED AND TURN RIGHT INTO VAN DER WALT STREET, OFFLOAD AND LOAD.

RETURN ROUTE:

FROM PRETORIA VAN DER WALT STREET INFORMAL TAXI, LOAD, TURN RIGHT INTO BOOM STREET, TURN RIGHT INTO PRINSLOO STREET, PROCEED AND TURN LEFT INTO CHURCH STREET,...PROCEED USING THE SAME ROUTE BACK TO DENNEBOOM STATION MAIN TAXI RANK.

7.1.1.4. DENNEBOOM STATION MAIN TAXI RANK (Origin), MAMELODI DENNEBOOM TAXI RANK (Destination) -GPTSH(MALLDTA)2003(1001MY1001KB00056749)FROM DENNEBOOM TAXI RANK LOAD AND PROCEED AND TURN RIGHT INTO TSAMAYA, PROCEED AND TURN RIGHT INTO BUFFERZONE SECTION, OFFLOAD AND LOAD, PROCEED TO IKAGENG SECTION, OFFLOAD AND LOAD, PROCEED TO EXTENTION 6, OFFLOAD AND LOAD ALL THE WAY, PROCEED TO EXTENTION 5, OFFLOAD AND LOAD.

RETURN ROUTE, FROM EXTENTION 5 TO DENNEBOOOM, FROM EXTENTION FIVE LOAD, RETURN USING THE SAME ROUTE, LOADING AND OFFLOADNG ALL THE WAY.

7.1.1.5. DENNEBOOM STATION MAIN TAXI RANK (Origin), MACHIDING MAIN TAXI RANK* (Destination) -GPTSH(MALLDTA)2006.INP(1001MY10021Q00056755)FROM DENNEBOOM STATION MAIN TAXI RANK, LOAD, TURN RIGHT INTO TSAMAYA ROAD, TURN LEFT INTO HANS STRYDOM ROAD, PROCEED STRAIGHT INTO R573, PROCEED AND TURN RIGHT INTO MOLOTO ROAD, PROCEED AND PASS KWA MHLANGA, PROCEED AND TURN RIGHT INTO DENILTON TAXI RANK, OFFLOAD ONLY, PROCEED AND TURN RIGHT INTO MOLOTO ROAD, PROCEED AND TURN LEFT INTO MACHIDING ROAD, PROCEED AND TURN RIGHT INTO MOLOTO ROAD, RIGHT INTO DENILTON TAXI RANK, OFFLOAD ONLY, PROCEED AND TURN RIGHT INTO MACHIDING MAIN TAXI RANK, OFFLOAD AND LOAD.

RETURN BACK USING SAME ROUTE:

7.1.1.6. DENNEBOOM STATION MAIN TAXI RANK (Origin), KWANDEBELE – KWA MHLANGA MAIN TAXI RANK* (Destination) - GPTSH(MALLDTA)2007.INP(1001MY10021R00056758)FROM DENNEBOOM STATION MAIN TAXI RANK, LOAD, TURN RIGHT INTO TSAMAYA ROAD, PROCEED AND TURN LEFT INTO HANS STRYDOM ROAD, PROCEED STRAIGHT R573, PROCEED AND TURN RIGHT INTO MOLOTO ROAD, PROCEED AND TURN LEFT INTO KWA MHLANGA TAXI RANK, OFFLOAD AND LOAD.

RETURN BACK USING SAME ROUTE.

7.1.1.7. DENNEBOOM STATION MAIN TAXI RANK (Origin), MAMELODI DENNEBOOM TAXI RANK (Destination) -GPTSH(MALLDTA)2004(1001MY1001KB00056750)FROM DENNEBOOM TAXI RANK, LOAD AND TURN RIGHT INTO TSAMAYA ROAD, OFFLOAD AND LOAD, PROCEED TO MAHUBE VALLEY, TURN RIGHT INTO BOKAMOSO ROAD, OFFLOAD AND LOAD, PROCEED AND TURN RIGHT INTO HECTOR PETERSON STREET, OFFLOAD AND LOAD, PROCEED AND TURN LEFT INTO TSAMAYA ROAD, OFFLOADN AND LOAD ALONG THE WAY, AND TURN LEFT INTO DENNEBOOM TAXI RANK, OFFLOAD AND LOAD.

RETURN USING SAME ROUTE

- 7.1.1.8. DENNEBOOM STATION MAIN TAXI RANK (Origin), MAMELODI DENNEBOOM TAXI RANK (Destination) -GPTSH(MALLDTA)2005(1001MY1001KB00056751)FROM DENNEBOOM TAXI RANK TURN RIGHT INTO TSAMAYA ROAD , PROCEED AND TURN RIGHT INTO SHILOVANE STREET , PROCEED AND TURN LEFT INTO HANS STRYDOM STREET , PROCEED AND TURN RIGHT INTO HECTOR PETERSON , PROCEED AND PASS PHASE 5 SECTION , PROCEED TO SECTION 11 ,OFFLOAD AND LOAD , PROCEED TO SECTION EXTENTION 22 , OFFLOAD AND LOAD AFTER TRAFFIC CIRCLE MAKE A U-TURN INTO HECTOR PETERSON AND RETURN USING THE SAME ROUTE.
- 7.1.1.9. DENNEBOOM STATION MAIN TAXI RANK (Origin), FALBANK MAIN TAXI RANK* (Destination) -GPTSH(MALLDTA)2008.INP(1001MY10021S00056759)FROM DENNEBOOM STATION MAIN TAXI RANK, LOAD, TURN RIGHT INTO TSAMAYA ROAD, PROCEED AND TURN LEFT INTO HANS STRYDOM STREET, PROCEED STRAIGHT INTO R573, PROCEED AND TURN RIGHT INTO MOLOTO ROAD, PROCEED TO MOLOTO VILLAGE, OFFLOAD, PROCEED AND TURN INTO R568, PROCEED AND TURN LEFT INTO VALBANK ROAD, PROCEED AND TURN RIGHT INTO VALBANK MAIN TAXI RANK. OFFLOAD AND LOAD.

RETURN BACK USING SAME ROUTE

7.1.1.1 DENNEBOOM STATION MAIN TAXI RANK (Origin), BRONKHORSPRUIT MAIN TAXI RANK (Destination) -GPTSH(MALLDTA)2010.INP(1001MY10020800056761)FROM DENNEBOOM STATION MAIN TAXI RANK, LOAD, TURN LEFT INTO MASAKHANE ROAD, PROCEED STRAIGHT INTO WATLOO ROAD, TURN LEFT INTO CHURCH STREET, PROCEED SILVERTON, PROCEED INTO PRETORIA STREET, LOAD, PROCEED AND TURN LEFT INTO KRUGER STREET, PROCEED AND TURN RIGHT INTO BRONKHOSPRUIT MAIN TAXI RANK, OFFLAOD AND LOAD,

RETURN USING THE SAME ROUTE.

- 7.1.1.1 DENNEBOOM STATION MAIN TAXI RANK (Origin), Monsterloos (Greater Groblersdal Rural) (Destination) -GPTSH(MALLDTA)2011(1001MY520B5S10170127)FROM DENNEBOOM TAXI RANK VIA TSAMAYA ROAD, TURN LEFT AT HANS STRYDJOM ROAD, PROCEED AND JOIN R573 ROAD, TURN RIGHT AT MOLOTO ROAD, PROCEED STRAIGHT PAST KWAMHLANGA, TURN RIGHT AT MOTETI ROAD PAST PHILADELPHIA HOSPITAL. TURN LEFT AT R25 ROAD, PROCEED RIGHT AT R33 ROAD AND PROCEED PAST GROBLERSOAL THROUGH JAN VAN RIEBECK STREET, TURN LEFT AT MOTETEMA ROAD, PROCEED PAST MOTETEMA, PROCEED PAST TAFELKOP, TURN RIGHT AT R759 ROAD PROCEED AND GET INTO MONSERLUS TAXI RANK, OFFLOAD AND LOAD RETURN BACK TO DENNEBOOM TAXI RANK USING THE SAME ROUTE.
- 7.1.1.1 MAMELODI DENNEBOOM TAXI RANK (Origin), Akasia (Northern Pretoria) (Destination) -GPTSH(MALLDTA)2012(1001KB1201GG00170129)MAMELODI TO WONDERPARK FROM MAMELODI EAST TAXI RANK(MAHUBE) TURN RIGHT INTO HANS STRYDJOM, TURN LEFT INTO BAVIAANSPOORT WEG, PROCEED INTO ZAMBESI DRIVE, PROCEED PASS KOLONADE SHOPPING COMPLEX OFFLOADING, PROCEED PASS SINOVILLE. OFFLOAD AND PROCEED PASS WONDERBOOM STATION, OFFLOAD AND TURN LEFT INTO GERITZ MARITZ STREET, PROCEED AND TURN LEFT INTO BRITS ROAD, PROCEED AND TURN RIGHT INTO WONDERPARK SHOPPING CENTRE. OFFLOAD AND LOAD, RETURN BACK TO MAMELODI EAST (MAHUBE) TAXI RANK USING THE SAME ROUTE.

- 7.1.1.1 Eerste Fabrieke (Eerste Fabrieke Station) (Origin), NELLMAPIUS MAIN TAXI RANK (Destination) -GPTSH(MALLDTA)2116(1000PP1001Q900195635)EERSTE FABRIEKE TAXI RANK TO LUSAKA VIA NELLMAPUIS From Eerste Fabrieke Taxi rank proceed turn left into Alwyn Street load and offload proceed into Traffic circle load and offload turn left into Hanstrydom road load and offload proceed turn right into Hatherley road load and offload proceed into Hatherley Cemetry and surrounding sections (Areas) load and offload turn and return back to Hanstrydom turn right proceed load and offload proceed turn right into Mohwelere Street load and offload proceed turn right to Hanstrydom proceed load and offload into Mahube Valley Maxcity proceed to StoffelPark load and offload return using the same route to Eerste Fabrieke Station.
- 7.1.1.1 DENNEBOOM STATION MAIN TAXI RANK (Origin), CENTURION CBD MAIN TAXI RANK (Destination) -GPTSH(MALLDTA)2117(1001MY1001U900195637)From DenneboomTaxi rank turn left into Tsamaya Road proceed at Masakhane Bridge ¡V turn left into Watloo road proceed and join Watermeyer road, turn right into N4 highway proceed and turn left into N1 Johannesburg highway ¡V proceed until John Vorster Drive offramp ¡V proceed until Lenchen Avenue North ¡V turn right and turn left into Centurion Taxi Rank and return (Back to Denneboom) turn into South street and turn left into Hendrick Verwoed (R25)street change into John Vorster drive Witbank and proceed / turn left into Watermeyer road ¡V change into Watloo road and turn left into Zasm road into Denneboom Taxi Rank. fæ ALTENATIVE ROAD FROM DENNEBOOM TO CENTURION TAXI RANK

From Denneboom Taxi rank turn left to Tsamaya road, proceed straight to Sternvoort Road _iV turn left into Petrolium road, proceed, turn right to Watloo Road, turn left into Pretoria Road proceed and turn right into Hans Strydjom road _iV proceed straight and join Delmas road join Littleton road _iV turn right into Centurion Taxi rank _iV offload and load turn right into Botha street, again go back to Denneboom Taxi Rank in Mamelodi using the same route.

Turn left into Botha Ave, proceed turn right into M10, left into Sunderland Ridge, proceed to M10 Garsfontein, proceed pass R21, proceed pass M29 proceed pass M57, proceed pass M50 Delmas Road, proceed pass M33 into Lynwood Ridge, proceed pass M30 into Menlyn proceed pass Gildah Street proceed pass S. T. Barnard Road proceed pass M11 Atterbury Road proceed pass M6 Onbekend Road, proceed pass Silverlake, proceed to Circle pass over N4 Witbank Highway turn into Pretoria Road, proceed turn left into Simon Vermoeten Road ¡V proceed into Watlooo Road and turn into right into Tsamaya Road into Denneboom Taxi Rank.

7.1.1.1 MAHUBE VALLEY (MAMELODI EAST) (Origin), Akasia (Northern Pretoria) (Destination) -

GPTSH(MALLDTA)2012A1(1000PR1201GG00195633)From Mamelodi East Taxi Rank (Mahube) turn left into Tsamaya Drive proceed at Balebogeng turn right into Cross Street proceed turn left into Ledwaba street proceed turn left into Sibande street proceed turn left into Tsomo Street proceed at the Traffic Circle turn left into Shabangu Street proceed at Maseko temporary allocated Taxi Rank load and turn right into Pitje Street proceed at Traffic Circle turn left into Sekhukhune Street proceed at Traffic Circle turn left into Maphalla Street proceed at Traffic Circle load and turn left into Denneboom Drive proceed turn right at Stormvoel Road proceed turn right Jan Cotzee Street proceed at Spar Shopping Centre offload proceed at Baviaan Road turn right proceed turn left into Zambezi Drive using our original Road to Akasia and back.

7.1.1.1 DENNEBOOM/MAMELODI EAST TAXI RANK (Origin), DENNEBOOM/MAMELODI MAIN TAXI RANK (Destination) -GPTSH(MALLDTA)2115(1001QA1001P900195634)Dennboom into Tsamaya road and turn left and proceed into Stormvoel road proceed and pass Eersterus load and offload and proceed straight to East Lynn load and offload and proceed into Traffic Circle turn right into Fry Street proceed and turn left into Benswart Street proceed into Cordonia street offload and load proceed into Waverley Mall load and offload turn left into Heritzog proceed into Frates road and turn left load and offload proceed into Benswart Street turn right load and offload proceed into Voortrekker road load and offload proceed into Lavender road pass Wonderboom Junction load and offload proceed into Fred Nicholson Street load and offload proceed pass Eugen Marais Hospital load and offload proceed cross Voortrekker road load and offload turn right into Hendrick Verwoed Drive proceed and turn left into Benswart road load and offload proceed and turn left into Stormvoel road load and offload proceed pass EastLynn load and offload pass Eersterus load and offload proceed into Traffic Arew proceed into Denneboom.

7.1.1.1 MAMELODI DENNEBOOM TAXI RANK (Origin), Daveyton Square (Daveyton Square) (Destination) -GPTSH(MALLDTA) 2113(1001KB1000P610195630)From Mahube Maxcity Taxi Rank turn left into M8 proceed to Hans Strydom (Solomon Mahlangu) M10 road load and offload, pass Vista University load and offload proceed to Nellmaphius load and offload proceed to Trade Centre Six Fountains load and offload , proceed turn left into Graham road M6 (Onbekend), proceed pass Silverlakes offload and turn into R25 load and offload , proceed pass Wellbekend Police Station load and offload, turn left into R50 Delmas road proceed and turn right into Hollfontein road proceed into Ethwathwa proceed into Esselen street load and offload, proceed into the Circle turn left and proceed into SquareTaxi Rank load and offload using the same route back to Mamelodi Maxcity Taxi Rank.

On return:From Square Mall Taxi Rank turn right into Esselen street straight to the Circle Jan Heald street proceed straight to Kingsway road and turn right into Pretoria R51, proceed straight into M44 Bronkhorspruit road and turn left into Pamona M32, proceed straight into R24 and turn right, proceed into R21 to N1 North, proceed into N4 East ramp, proceed into Watermeyer off ramp North, proceed straight into Watloo road over Masakhane Bridge into Tsamaya turn right into Denneboom Taxi Rank load and offload, proceed into Tsamaya turn right and proceed to Mahube Maxcity Taxi Rank, turn back using the same route to Daveyton Square Taxi Rank.

From Square Mall Taxi Rank turn right into Esselen street straight to the Circle Jan Heald street proceed straight to Kingsway road and turn right straight to Springs road R51 turn right into M44 Bronkhorspruit road, turn left into M32

Pamona road, proceed into R23 and proceed into R21 to N1 North, proceed into Stormvoel offramp, proceed and turn right into Stormvoel road, proceed into baviaanspoort and turn left and proceed turn right into Eastlynn Satelite Taxi rank load and offload, proceed into Stormvoel road proceed load and offload pass Eersterust load and offload, proceed into Denlyn Satelite Taxi Rank load and offload, proceed into Tsamaya road turn right into Denneboom Taxi Rank load and offload, proceed to Mahube Maxcity Taxi Rank.

7.1.1.1 MAHUBE VALLEY (MAMELODI EAST) (Origin), CENTURION CBD MAIN TAXI RANK (Destination) -

GPTSH(MALLDTA)2114(1000PR1001U900195631)From Mahube Maxcity Taxi Rank turn left to Hans Strydjom Road proceed turn left into Hector Peterson Avenue proceed to Lusaka at Trafic Circle on Konyane Street offload and load and get back to Hector Peterson Road proceed into Hector Peterson Avenue proceed past Kgarara Avenue on the left proceed past Tepanyeko Avenue on the right proceed pick - up at corner at Tshukudu street next to Victory General Dealer proceed past Meetsee – A – Bophelo Primary School on the right proceed past Benjamin Seema street proceed past Maswanganye street proceed past Benjamin Seema street on the right proceed Shubane Street on the left past Napasadi Street on the right proceed past the clinic on the left past Ndwandwa Street on the right past Rev. Smith Street on the right turn left into Hans Strydjom proceed past Shilovane Street proceed past Mohwelere street / Hintercand Avenue and Vista University Campus on the right proceed past Hartherland Landfill Road on the left proceed past Nellmapuis on the right proceed past Alwyn street on the right proceed past Pretoria road (104) proceed and turn right into the N4 Pretoria highway past Gateway industrial park on the right proceed to Simon Vermooten drive off- ramp on the left past Rousseau road off - ramp on the left past Watermeyer street off -ramp on the left proceed past CSIR on the left and turn left into the (N1) Johannesburg proceed past the King highway bridge proceed past Meiring Nause (M6) off - ramp on the laft proceed past Lynnwood road off- ramp on the left past Garsfontein road bridge (M10) proceed past Rigel Avenue off-ramp on the left proceed past OR Tambo International Airport (21) proceed at (M18) Botha Avenue. From (N1) Johannesburg South proceed on (M18) Botha Avenue and turn right into Alexandra roads proceed past Jean Avenue proceed past Agri company offices on the right offload and load proceed and turn left into john Vooster Drive (M17) proceed past the engine garage on the right proceed past the highveld Spar shopping centre on the right offload and load proceed past Golf Estate on the left offload and load proceed past Golf Estate on the left offload and load past Damelin College on the right on the right and proceed past Nellmapius Raod and turn right into South downs Mall drop off and load proceed and back with John Vooster Drive (M17) to the CBD Taxi Rank, Centurion Drop Off. RETURN JOURNEY

Pick- up from the CBD Taxi Rank in Centurion turn right into Lechen Avenue and turn right into South Street past Continental Tyres and Tiger Wheel and tyre and turn right into Heuwel Street proceed and turn left into John Vooster Drive 0(M17) proceed past the Centurion gate Mall and turn left into (N1) Polokwane Highway and proceed in the same route in reverse and drop – off Lusaka at the Traffic Circle on Kenyana street.

1) AOGPGP0127987 2) AD SHIKO 6805265767083 4	3) TSEBE C 3147 BLOCK B1, MABOPANE, TSHWANE, 0190 MABOPANE WINTERVELDT KLIPGAT TAXI ASSOCIATION
4) not available New OL 6)	5) 1 x 15 (Seating) Gazette Number: GPGTSHW925 (22 Aug 2019)
0)	Gazette Nulliber. GFGTSHW925 (22 Aug 2019)

7.1.) Proposed List of Routes

7.1.1.) Minibus taxi-type service

7.1.1.1. Mabopane railway Station Taxi Rank(Brits) (Origin), Klipgat (Brits Rural) (Destination) -GPTSH(MAWIKTA)4503(1000ZC12062N00152893)Mabopane railway Station taxi rank(Brits) Klipgat(Brits rural) From Mabopane railway station taxi rank through Odi prison to klipgat and back. ALTERNATIVE

From Mabopane railway station taxi rank through Ipeleng Multipurpose centre Morula sun turn right into Odi hospital to klipgat and back

- 7.1.1.2. Mabopane railway Station Taxi Rank(Brits) (Origin), Winterveldt Ward11 (Winterveld) (Destination) -GPTSH(MAWIKTA)4505(1000ZC12056F10153016)From Mabopane railway taxi rank through Makgatho,Flats,Nkuna, Checkers to Makaunyane and back.
 - ALTERNATIVE 1

From Mabopane railway taxi rank through Manamelong School,Pinkies,Seloane,Mabitsela,Phalane,Slovo and back ALTERNATIVE 2

From Mabopane railway station taxi rank through Jakalas, Maloka, Nonyane and back ALTERNATIVE 3 $\,$

From Mabopane railway station taxi rank through Cosmos,Boekenhout office,turn right at Anglican church straight to winterveldt,Beirut,Slovo,Lebanon,Block U through malathleng to Terminus and back.

7.1.1.3. MABOPANE STATION MAIN TAXI RANK (Origin), BLOED STREET TAXI RANK (Destination) -

GPTSH(MAWIKTA)4506(1001T91001O500279076)Mabopane railway Station Taxi Rank(Brits) Bloed Street Taxi Rank(Pretoria)From various parts of Winterveldt and Mabopane through Sun valley,M17 into Ruth First into R80 Mabopane Highway joinWellen street,Claremont street to Moot street, DF Malan street,Schubart street,Vermuelen street.DU Toit street,Beatrix street,Bloed street to Bloed street taxi rank and back. ALTERNATIVE 1

From Mabopane to Pretoria through Sun valley,M17 into Ruth First join Bremmer street into Wellen street connecting

Claremont street to Moot street, DF Malan street into Bloed street to Bloed street Taxi Rank and back. ALTERNATIVE 2

From mabopane through onderstepoort Pretoria north into DF Malan, Boom street, and ries street, du toit street into bloed street to bloed street taxi rank.

ALTERNATIVE 3

From Mabopane through onderstepoort into DF Malan,Boom street, paul kruger street,andries street,du doit street into bloed street to bloed street taxi rank and back.

7.1.1.4. MABOPANE STATION MAIN TAXI RANK (Origin), Brits Taxi Rank (Destination) -

GPTSH(PSTA)4502(1001T91000Z810152754)From Mabopane Railway Station taxi rank through M17 Turn left into Rosslyn road turn right into Brits road to Brits taxi rank.

ALTERNATIVE ROUTE

From Mabopane railway station through Morula Sun, Hebron, Garankuwa through zone 16 Ramogodi turn right into Brits road to Brits Taxi rank and back.

7.1.1.5. MABOPANE STATION MAIN TAXI RANK (Origin), Mahikeng Taxi Rank (Destination) -

GPTSH(MAWIKTA)4504(1001T96000YX10152755)From Mabopane railway station through M17,turn left into Rosslyn road at Garankuwa T junction, turn right into brits road, turn left into haartebees road turn right into Bakwena Platinum Mine highway through Rusternburg,Swartruggens,Zeerust to Mafikeng taxi Rank and Back. ALTERNATIVE ROUTE

From Mabopane railway station through M17 turn left into rosslyn road at Garankuwa T junction,turn right into Brits road,hartebeest road,bakwena Platinum highway,turn left into old rusternburg road,rex road,turn left into derby road,right into koster road through lichternburg,rooigrond to Mafikeng taxi rank and back.

1) AOGPGP0127987 2) ROBSON KHOSA 7809275369087	3) 15 PIENAARSPOORT, RAYTON, TSHWANE, 1001
8	MAMELODI AMALGAMATED TAXI ASSOCIATION
 4) not available New OL 6) 	5) 1 x 15 (Seating) Gazette Number: GPGTSHW925 (22 Aug 2019)

7.1.) Proposed List of Routes

7.1.1.) Minibus taxi-type service

- 7.1.1.1. DENNEBOOM/MAMELODI EAST TAXI RANK (Origin), Cullinan (Oak Ave & R513) (Destination) -GPTSH(MATA)1930(1001QA1000Q210120460)FROM DENNEBOOM/ MAMELODI EAST TAXI RANK LOAD, TURN RIGHT INTO TSAMAYA ROAD, PROCEED AND TURN LEFT INTO BAVIAAN ROAD, PROCEED AND RIGHT INTO CULLINAN ROAD, PROCEED STRAIGHT INTO CULLINAN SHOPPING CENTRE DROP OFF AND LOAD, AND RETURN BACK SAME ROUTE TO DENNEBOOM /MAMELODI EAST TAXI RANK.
- 7.1.1.2. DENNEBOOM/MAMELODI EAST TAXI RANK (Origin), TEMBISA OAKMOOR TAXI RANK (Destination) -GPTSHMATA1932A1(1001MY1001MK10052127)FROM DENNEBOOM/MAMELODI EAST TAXI RANK LOAD, PROCEED AND JOIN MASAKHANE ROAD, PROCEED AND JOIN WATLOO ROAD, PROCEED AND JOIN WATER MEYER ROAD, TURN RIGHT INTO N4 WEST, PROCEED AND TURN LEFT INTO N1 SOUTH, PROCEED TURN LEFT INTO BOTHA AVENUE, DROP OFF AT IRENE STATION, PROCEED AND JOIN IRENE ROAD, PROCEED STRAIGHT UNTIL AT OLIFANTS FONTEIN ROAD DROP OFF, PROCEED AND PASS TEMBISA HOSPITAL DROP OFF, PROCEED AND JOIN BRIAN MAZIBUKO STREET, PROCEED STRAIGHT INTO TEMBISA OAKMOOR TAXI RANK DROP OFF AND LOAD.

RETURN BACK THE SAME ROUTE.

7.1.1.3. DENNEBOOM/MAMELODI EAST TAXI RANK (Origin), HAMMANSKRAAL/KOPANONG MAIN TAXI RANK (Destination) - GPTSHMATA1928(1001MY1001N100052122)FROM DENNEBOOM STATION MAIN TAXI RANK, LOAD, TURN LEFT INTO TSAMAYA ROAD, PROCEED STRAIGHT INTO STORMVOEL STREET, PROCEED AND TURN RIGHT INTO N1 NORTH, PROCEED TURN LEFT AT WALLMANSTHAL OFF RAMP, TURN RIGHT INTO R101 NORTH, PROCEED AND CROSS DOUGLAS ROAD, PROCEED AND TURN LEFT INTO HAMMANSKRAAL/KOPANONG MAIN TAXI RANK.

FROM HAMMANSKRAAL KOPANONG MAIN TAXI RANK, LOAD, TURN RIGHT INTO HERMAN STREET, TURN RIGHT INTO R101, TURN LEFT TOWARDS WALLMANSTHAL ROAD, PROCEED AND TURN RIGHT INTO N1 SOUTH, PROCEED AND TURN LEFT INTO STORMVOEL/MAMELODI OFF RAMP, PROCEED AND TURN LEFT STORMVOEL ROAD, PROCEED AND TURN RIGHT INTO MASAKHANE ROAD, TURN RIGHT INTO ZASM STREET, PROCEE INTO DENNEBOOM MAIN TAXI RANK. OFFLOAD AND LOAD

7.1.1.4. DENNEBOOM/MAMELODI EAST TAXI RANK (Origin), WONDERBOOM STATION/WONDERPARK/ROSSLYN (Destination) - GPTSHMATA1931(1001MY1000N800052124)FROM DENNEBOOM/MAMELODI EAST TAXI RANK LOAD, INTO TSAMAYA ROAD PROCEED AND JOIN STORMVOEL PROCEED TURN RIGHT INTO N1 TO

PIETERSBURG PROCEED TURN LEFT INTO ZAMBESI DRIVE PROCEED PASS KOLONADE, SINOVILLE PROCEED AND TURN RIGHT INTO LAVENDER ROAD, TURN LEFT INTO ONDERSTEPOORT ROAD TURN LEFT INTO M1 TO PRETORIA PROCEED UPTO WONDERBOOM STATION DROP OFF AND LOAD, TURN RIGHT INTO RACHEL DE BEER STREET PROCEED PASS THERESA PARK DROP OFF, PROCEED ON RACHEL DE BEER, PROCEED AND JOIN BRITS ROAD, CROSS OVER (R80) MABOPANE HIGHWAY TURN RIGHT INTO HEINRICH AVENUE TURN RIGHT INTO WONDERPARK SHOPPING CENTRE DROP OFF AND LOAD, FROM WONDERPARK SHOPPING CENTRE TURN LEFT INTO HEINRICH AVENUE TURN LEFT INTO BRITS ROAD PROCEED AND TURN LEFT INTO R80 MABOPANE HIGHWAY PROCEED UNTIL AT ROSSLYN OFF RAMP TURN LEFT INTO BRITS ROAD PROCEED AND JOIN ROSSLYN ROAD INTO ROSSLYN SHOPPING CENTRE DROP OFF AND LOAD,

RETURN BACK SAME ROUTE TO WONDERBOOM STATION, TURN RIGHT INTO ONDERSTEPOORT ROAD PROCEED AND TURN RIGHT INTO LAVENDER ROAD PROCEED AND TURN LEFT INTO ZAMBESI ROAD PROCEED, PASS SINOVILLE, PASS KOLONADE PROCEED AND TURN RIGHT INTO N1 SOUTH PROCEED AND TURN LEFT INTO STORNVOEL / MAMELODI OFF RAMP PROCEED AND TURN LEFT STORMVOEL ROAD TURN RIGHT INTO MASAKHANE ROAD TURN RIGHT INTO ZASM STREET, TURN RIGHT INTO DENNEBOOM STATION DROP OFF.

7.1.1.5. DENNEBOOM/MAMELODI EAST TAXI RANK (Origin), TEMBISA OAKMOOR TAXI RANK (Destination) -GPTSHMATA1932(1001MY1001MK10052126)FROM DENNEBOOM/MAMELODI EAST TAXI RANK LOAD, PROCEED AND JOIN MASAKHANE ROAD, PROCEED AND JOIN WATLOO ROAD, PROCEED AND JOIN WATER MEYER ROAD, TURN RIGHT INTO N4 WEST, PROCEED AND TURN LEFT INTO N1 SOUTH, PROCEED TURN LEFT INTO JAN SMUTS OFF RAMP (R21) PROCEED AND TURN LEFT INTO OLIFANTSFONTEIN OFF RAMP, TURN RIGHT OLD KEMPTON PARK ROAD DROP OFF, PROCEED STRAIGHT AND TURN LEFT INTO OLD KEMPTON PARK DROP OFF ROAD, TURN RIGHT INTO TEMBISA SOUTH ROAD DROP OFF, PROCEED AND TURN LEFT INTO BRIAN MAZIBUKO STREET DROP OFF, PROCEED STRAIGHT INTO TEMBISA OAKMOOR TAXI RANK DROP OFF AND LOAD.

RETURN BACK THE SAME ROUTE.

7.1.1.6. DENNEBOOM STATION MAIN TAXI RANK (Origin), NELLMAPIUS\EXT1,2,3,4 (Destination) -GPTSHMATA1916(1001MY1001PO00052312)FROM DENNEBOOM STATION MAIN TAXI RANK .TURN LEFT INTO MASAKHANE ROAD,JOIN SIMON VERMOOTEN ROAD,DROP OFF AND LOAD,TURN LEFT INTO PRETORIA ROAD,TURN LEFT INTO LOV DRIVE AVENUE INTO NELLMAPIUS. DROP OFF AND LOAD.

RETURN BACK THE SAME ROUTES.

7.1.1.7. DENNEBOOM/MAMELODI EAST TAXI RANK (Origin), WONDERBOOM STATION/WONDERPARK/ROSSLYN (Destination) - GPTSHMATA1931A1(1001MY1000N900052125)FROM DENNEBOOM/MAMELODI EAST TAXI RANK LOAD, INTO TSAMAYA ROAD PROCEED AND JOIN STORMVOEL PROCEED TURN RIGHT INTO N1 TO PIETERSBURG PROCEED TURN LEFT INTO ZAMBESI DRIVE PROCEED PASS KOLONADE, SINOVILLE PROCEED AND TURN RIGHT INTO LAVENDER ROAD, TURN LEFT INTO ONDERSTEPOORT, PROCEED AND PASS AKASIA, PROCEED AND JOIN BRITS ROAD PROCEED AND JOIN ROSSELYN ROAD, PROCEED STRAIGHT INTO ROSSLYN TAXI RANK DROP OFF AND LOAD.

RETURN BACK THE SAME ROUTE. DROP OFF AND LOAD.

7.1.1.8. DENNEBOOM STATION MAIN TAXI RANK (Origin), EKANGALA TEMPORARY ALLOCATED TAXI RANK (Destination) - GPTSHMATA1929(1001MY1201D410052123)FROM DENNEBOOM STATION LOAD, TURN RIGHT INTO TSAMAYA ROAD, PROCEED AND TURN LEFT INTO BAVIAAN ROAD,PROCEED AND RIGHT INTO CULLINAN ROAD, PROCEED AND PASS CULLINAN SHOPPING CENTRE, PROCEED AND TURN LEFT INTO BRONKORSPRUIT ROAD, PROCEED AND TURN RIGHT INTO EKANGALA TAXI RANK, OFFLOAD AND LOAD.

RETURN SAME ROUTE

7.1.1.9. DENNEBOOM/MAMELODI EAST TAXI RANK (Origin), MIDRAND/ALEXANDRA/SANDTON CITY (Destination) -GPTSHMATA1927(1001MY1001KO10052121)FROM DENNEBOOM/MAMELODI EAST MAIN TAXI RANK, LOAD, PROCEED INTO MASAKHANE ROAD, PROCEED INTO WATLOO ROAD, PROCEED STRAIGHT INTO WATERMEYER ROAD, PROCEED AND TURN RIGHT INTO N4 WEST, PROCEED AND TURN LEFT N1 SOUTH, PROCEED AND PASS CENTURION, PROCEED TURN LEFT INTO OLD JOHANNESBURG ROAD, PROCEED AND TURN RIGHT INTO BRAKFONTEIN ROAD, PROCEED AND TURN LEFT INTO OLD JOHANNESBURG ROAD, PROCEED AND TURN RIGHT INTO R562 WEST, TURN LEFT INTO NOORDWYK LEYER ROAD, PROCEED AND TURN LEFT INTO VODACOM BOULEVARD, OFFLOAD ONLY, TURN BACK INTO BOULEVARD ROAD, PROCEED AND TURN LEFT INTO NOORDWYK LEYER ROAD, PROCEED AND TURN LEFT INTO NEW ROAD AVENUE, PROCEED AND TURN RIGHT INTO OLD PRETORIA MAIN ROAD, PROCEED AND TURN LEFT INTO SUID STREET,

PROCEED INTO MIDRAND TAXI RANK, OFFLOAD ONLY, TURN RIGHT INTO SUID STREET, TURN LEFT INTO OLD PRETORIA MAIN ROAD, PROCEED AND TURN RIGHT INTO ALLENDALE ROAD, TURN LEFT MI SOUTH, PROCEED AND OFFRAMP LEFT INTO WOODMEAD ROAD, PROCEED AND TURN LEFT INTO WOODMEAD DRIVE, PROCEED AND TURN RIGHT INTO PRETORIA MAIN ROAD, PROCEED AND TURN LEFT INTO WATT AVENUE, PROCEED AND TURN LEFT INTO THIRD AVENUE, PROCEED INTO ALEXANDER MAIN TAXI RANK, OFFLOAD ONLY, PROCEED AND TURN RIGHT INTO THIRD AVENUE, PROCEED AND TURN LEFT INTO OLD PRETORIA MAIN ROAD, PROCEED AND TURN RIGHT INTO THIRD AVENUE, PROCEED AND TURN LEFT INTO OLD PRETORIA MAIN ROAD, PROCEED AND TURN RIGHT INTO M85 (ARTRIGHT DRIVE), PROCEED AND TURN LEFT INTO KATHERINE AVENUE, TURN RIGHT SANDTON CITY MAIN TAXI RANK, OFFLOAD AND LOAD.

RETURN BACK USING SAME ROUTE.

7.1.1.1 DENNEBOOM/MAMELODI EAST TAXI RANK (Origin), SILVERLAKE TEMORARY ALLOCATED TAXI RANK (Destination) - GPTSHMATA1920A1(1001MY1000MM00052113)FROM DENNEBOOM/MAMELODI EAST TAXI RANK LOAD, PROCEED INTO MASAKHANE ROAD, PROCEED AND JOIN SIMON VER MOOTEN ROAD DROP OFF AND LOAD, PROCEED AND TURN LEFT INTO OLD PRETORIA ROAD DROP OFF AND LOAD, PROCEED AND TURN RIGHT INTO LIBERTAS ROAD DROP OFF AND LOAD, PROCEED AND TURN LEFT INTO STELLENBERG ROAD DROP OFF AND LOAD, PROCEED AND PASS HANSDRIJDOM ROAD, PROCEED INTO TRADE CENTRE DROP OFF AND LOAD.

RETURN BACK THE SAME ROUTE, DROP OFF AND LOAD.

7.1.1.1 DENNEBOOM/MAMELODI EAST TAXI RANK (Origin), ELARDUSPARK VIA MORELETA PARK TEMPORARY ALLOCATED TAXI RANK (Destination) - GPTSHMATA1922(1001MY1205MT00052115)FROM DENNEBOOM/MAMELODI EAST TAXI RANK LOAD, PROCEED AND JOIN MASAKHANE ROAD, PROCEED AND JOIN WATLOO ROAD, PROCEED AND JOIN WATER MEYER STREET DROP OFF AND LOAD, PROCEED AND TURN RIGHT INTO CUSSONIA STREET DROP OFF AND LOAD, PROCEED AND TURN LEFT INTO MEIRING NAUDE STREET DROP OFF AND LOAD, PROCEED AND CROSS LYNWOOD ROAD, PROCEED STRAIGHT INTO N1 SOUTH, PROCEED STRIAGHT AND TURN LEFT INTO DELMAS OFF RAMP, TURN RIGHT INTO ELARDUS PARK SHOPPING CENTRE DROP OFF AND LOAD.

RETURN BACK THE SAME ROUTE, DROP OFF AND LOAD.

7.1.1.1 DENNEBOOM/MAMELODI EAST TAXI RANK (Origin), ONBEKEND/WELBEKEND TEMPORARY ALLOCATED TAXI RANK (Destination) - GPTSHMATA1924(1001MY1205UD00052118)FROM DENNEBOOM/MAMELODI EAST TAXI RANK LOAD, PROCEED AND JOIN MASAKHANE ROAD, PROCEED AND JOIN SIMON VER MOOTEN ROAD DROP OFF AND LOAD, PROCEED AND TURN LEFT INTO LYWOOD ROAD DROP OFF AND LOAD, PROCEED AND TURN RIGHT INTO HANS STRYDOM ROAD DROP OFF AND LOAD, PROCEED AND TURN LEFT INTO GARSFONTEIN ROAD DROP OFF AND LOAD, PROCEED AND PASS PRETORIA EAST HOSPITAL DROP OFF AND LOAD, PASS WOODLANDS BOULEVARD, MOOIKLOOF, RIETFONTIEN, GROOTFONTEIN, TIERPOORT, PROCEED AND TURN LEFT INTO R25 TO BRONKHORSPRUIT, PROCEED AND TURN LEFT INTO M6(LYNWOOD ROAD) DROP OFF AND LOAD.

RETURN BACK THE SAME ROUTE, DROP OFF AND LOAD.

7.1.1.1 DENNEBOOM/MAMELODI EAST TAXI RANK (Origin), CENTURION TAXI RANK (Destination) -GPTSHMATA1926(1001MY1001KT00052120)FROM DENNEBOOM/MAMELODI EAST MAIN TAXI RANK, LOAD, PROCEED INTO MASAKHANE ROAD, PROCEED INTO WATLOO ROAD, PROCEED INTO WATERMEYER ROAD, PROCEED AND TURN RIGHT INTO N4 WEST, PROCEED ANDD TURN LEFT INTO N1 SOUTH, PROCEED AND OFFRAMP LEFT INTO JOHN VOSTER DRIVE, PROCEED AND TURN RIGHT INTO LENCHEN AVENUE, TURN LEFT INTO SOUTH STREET, TURN LEFT INTO CENTURION MAIN TAXI RANK, OFFLOAD AND LOAD.

RETURN TRIP.

FROM CENTURION MAIN TAXI RANK, LOAD, TURN RIGHT INTO SOUTH STREET, PROCEED AND TURN RIGHT INTO HEUEEL STREET, PROCEED AND TURN LEFT INTO JOHN VOSTER DRIVE, PROCEED AND TURN LEFT INTO N1 NORTH, PROCEED AND TURN LEFT INTO N4 EAST, PROCEED AND TURN LEFT INTO WATERMEYER ROAD, PROCEED AINTO WATLOO ROAD, TURN LEFT INTO ZASM STREET, PROCEED AND TURN RIGHT INTO MASAKHANE ROAD, PROCEED AND ENTER DENNEBOOM STATION MAIN TAXI RANK, OFFLOAD AND LOAD,

7.1.1.1 DENNEBOOM/MAMELODI EAST TAXI RANK (Origin), BROOKLYN TAXI RANK (Destination) -GPTSHMATA1925(1001MY1000L300052119)FROM DENNEBOOM/MAMELODI EAST TAXI RANK LOAD, PROCEED AND JOIN MASAKHANE ROAD, PROCEED AND JOIN SIMON VER MOOTEN ROAD DROP OFF AND LOAD, PROCEED AND TURN RIGHT INTO N4, TO PRETORIA, PROCEED AND TURN LEFT INTO GORDON ROAD DROP OFF AND LOAD, PROCEED AND JOIN DUNCAN ROAD DROP OFF AND LOAD, PROCEED UPTO BROOKLYN SHOPPING CENTRE TAXI RANK DROP OFF AND LOAD.

RETURN ROUTE:

FROM BROOKLYN SHOPPING CENTRE TAXI RANK LOAD, PROCEED INTO DUNCAN STREET, PROCEED AND TURN RIGHT INTO LYNWOOD ROAD DROP OFF AND LOAD, PROCEED AND TURN LEFT INTO LYNBURN ROAD DROP OFF AND LOAD, PROCEED TURN RIGHT INTO WATER MEYER STREET DROP OFF AND LOAD, PROCEED AND JOIN WATLOO ROAD, TURN LEFT INTO ZASM ROAD, PROCEED STRAIGHT INTO DENNEBOOM/MAMELODI EAST TAXI RANK.

7.1.1.1 DENNEBOOM/MAMELODI EAST TAXI RANK (Origin), WOODLOANDS/MORELETA EAST TEMPORARY ALLOCATED TAXI RANK (Destination) - GPTSHMATA1923(1001MY1205MW00052116)FROM DENNEBOOM/MAMELODI EAST TAXI RANK LOAD, PROCEED AND JOIN MASAKHANE ROAD, TURN LEFT INTO SIMON VER MOOTEN ROAD DROP OFF AND LOAD, PROCEED AND TURN LEFT INTO OLD PRETORIA ROAD DROP OFF AND LOAD, PROCEED TURN RIGHT INTO LIBERTAS ROAD DROP OFF AND LOAD, PROCEED TURN LEFT INTO STELLENBERG AVENUE DROP OFF AND LOAD, PROCEED AND TURN RIGHT INTO HANS STRYDOM ROAD DROP OFF AND LOAD, PROCEED AND TURN LEFT INTO OLYMPUS DRIVE DROP OFF AND LOAD, PROCEED AND JOIN DEVILLE BOIS MARVIL DRIVE DROP OFF AND LOAD, PROCEED AND PASS WOOD LANDS BOULEVARD AND GOLF COURT DROP OFF AND LOAD, PROCEED STRAIGHT UPTO OLIVEWOOD CENTRE DROP OFF AND LOAD, PROCEED STRAIGHT UPTO ELARDUS PARK SHOPPING CENTRE DROP OFF AND LOAD.

RETURN BACK THE SAME ROUTE, DROP OFF AND LOAD.

7.1.1.1 DENNEBOOM STATION MAIN TAXI RANK (Origin), PRETORIA BLOED STREET MAIN TAXI RANK (Destination) -GPTSHMATA1901(1001MY10010L00052037)FROM DENNEBOOM/MAMELODI EAST TAXI RANK, LOAD, TURN LEFT INTO TSAMAYA ROAD,PROCEED TO WATLOO ROAD, TURN RIGHT INTO OLD PRETORIA ROAD, PROCEED INTO CHURCH STREET, PROCEED AND TURN LEFT INTO PRINSLOO STREET,TURN RIGHT INTO PRETORIUS STREET, TURN RIGHT INTO VANDER WALT STREET, PROCEED AND TURN RIGHT INTO BLOED STREET TAXI RANK, OFFLOAD AND LOAD. OFFLOAD AND LOAD ALL THE WAY.

RETURN ROUTE:

FROM BLOED STREET MAIN TAXI RANK, LOAD, TURN RIGHT INTO PRINSLOO STREET, PROCEED AND TURN LEFT INTO VERMELEUN STREET, PROCEED INTO CHURCH STREET, PROCEED TO OLD PRETORIA ROAD, PROCEED AND TURN LEFT INTO WATLOO ROAD, TURN INTO ZASM STREET, TURN INTO MASAKHANE ROAD, PROCEED AND ENTER DENNEBOOM/ MAMELODI EAST TAXI RANK, OFFLOAD AND LOAD ALL THE WAY.

7.1.1.1 DENNEBOOM\MAMELODI MAIN TAXI RANK (Origin), PRETORIA CBD (Destination) -GPTSHMATA1901A1(1001MY1001OL00052038)ALTERNATIVE 1. FROM DENNEBOOM STATION MAIN TAXI RANK, PROCEED AND JOIN PRETORIUS STREET, COLBAYN, PROCEED AND TURN LEFT INTO HEMILTON ROAD, TURN RIGHT IN EASLYN STREET, PROCEED TO SUNNYSIDE, JOIN SKINNER STREET, TURN RIGHT VAN DER WALT STRET, PROCEED INTO BLOED STREET, PROCEED TO BLOED STREET MAIN TAXI RANK, OFFLOAD ONLY,

RETURN ROUTE:

FROM BLOED STREET MAIN TAXI RANK, TURN RIGHT INTO BOOM STREET, TURN RIGHT INTO PRINSLOO STREET, LOAD, PROCEED AND TURN LEFT INTO SCHOEMAN STREET, PROCEED STRAIGHT INTO N4 EAST, TURN LEFT INTO WATERMEYER STREET, PROCEED STRAIGHT INTO WATLOO ROAD, PROCEED AND TURN LEFT INTO ZASM STREET, PROCEED AND TURN RIGHT INTO MASAKHANE STREET, PROCEED AND ENTER DENNEBOOM STATION MAIN TAXI RANK. OFFLOAD AND LOAD.

7.1.1.1 DENNEBOOM STATION MAIN TAXI RANK (Origin), BOSMAN STATION TAXI RANK (Destination) -GPTSHMATA1902(1001MY1001K100052041)FROM DENNEBOOM STATION MAIN TAXI RANK, LOAD, PROCEED STRAIGHT INTO MASAKHANE ROAD, PROCEED STRAIGHT INTO WATLOO ROAD, PROCEED STRAIGHT INTO WATERMEYER ROAD, PROCEED AND TURN RIGHT INTO N4 WEST, PROCEED STRAIGHT INTO PRETORIUS STREET, PROCEED AND TURN LEFT INTO GORDON ROAD, LOAD AND OFFLOAD, PROCEED AND TURN RIGHT INTO DUNCAN STREET, OFFLOAD ONLY, PROCEED AND TURN RIGHT INTO LYNWOOD ROAD, LOAD AND OFFLOAD, PROCEED AND TURN RIGHT INTO PARK STREET, OFFLOAD, PROCEED AND TURN RIGHT INTO STADIUM, PROCEED AND TURN LEFT INTO ANDRIES STREET OFFLOAD PROCEED AND TURN RIGHT INTO BOSMAN STATION MAIN TAXI RANK, LOAD AND OFFLOAD.

RETURN USING SAME ROUTE:

7.1.1.1 DENNEBOOM/MAMELODI EAST TAXI RANK (Origin), MARABASTAD VIA GEZINA/SOUTPAN/CHAMBELIN (Destination) - GPTSHMATA1903(1001MY1001IF00052042)(A) FROM DENNEBOOM TAXI RANK, LOAD, TURN LEFT INTO TSAMAYA ROAD, PROCEED TO STORMVEOL ROAD, PROCEED TO MICHAEL BRINK STREET, TURN LEFT INTO D.F. MALAN, TURN RIGHT INTO H.F VERWOED DRIVE, PROCEED AND TURN RIGHT INTO DR SALVAGE ROAD, PROCEED TURN LEFT INTO BLOED STREET, PROCEED TURN RIGHT INTO JERUSALEM STREET, PROCEED AND ENTER JERUSALEM TAXI RANK, OFFLOAD AND LOAD ALL THE WAY. RETURN ROUTE:

FROM JERUSALEM TAXI RANK, LOAD, PROCEED TO BOOM STREET, PROCEED AND TURN LEFT INTO DR SALVAGE STREET, PROCEED AND TURN LEFT INTO VOORTREKKER ROAD, PROCEED TURN RIGHT INTO FREDERIKA STREET, PROCEED AND STURN RIGHT INTO FRATES STREET, PROCED AND TURN LEFT INTO MICHAEL BRIK, PROCEED TO STORMVOEL ROAD, PROCEED AND TURN RIGHT INTO MASAKHANE ROAD, PROCEED AND TURN RIGHT INTO ZASM STREET, TURN RIGHT INTO MASAKHANE STREET, PROCEED AND ENTER DENNEBOOM TAXI RANK, OFFLOAD AND LOAD ALL THE WAY.

7.1.1.2 DENNEBOOM/MAMELODI EAST TAXI RANK (Origin), MARABASTAD VIA GEZINA/SOUTPAN/CHAMBELIN (Destination) - GPTSHMATA1903A1(1001MY1001IF00052044)FROM DENNEBOOM TAXI RANK, LOAD, TURN LEFT INTO TSAMAYA ROAD, PROCEED TO STORMVOEL, PROCEED AND TURN LEFT INTO SOUTPAN ROAD, PROCEED TO BLOED STREET, OFFLOAD ONLY, TURN RIGHT INTO JERUSALEM STREET, PROCEED AND ENTER JERUSALEM TAXI RANK, OFFLOAD AND LOAD ALL THE WAY.

RETURN ROUTE:

FROM JERUSALEM TAXI RANK, LOAD, TURN RIGHT INTO BOOM STREET, PROCEED TO DR SALVAGE, PROCEED TO SOUTPAN ROAD, PROCEED AND TURN LEFT INTO SOUTPAN, PROCEED INTO MICHAEL BRINK, PROCEED TO STORMVOEL, PROCEED TO MASAKHANE ROAD, PROCEED AND TURN RIGHT INTO ZASM STREET, TURN RIGHT INTO MASAKHANE STREET, PROCEED AND ENTER DENNEBOOM TAXI RANK, OFFLOAD AND LOAD ALL THE WAY.

7.1.1.2 DENNEBOOM/MAMELODI EAST TAXI RANK (Origin), CONSTANTIA PARK TEMPORARY ALLOCATED TAXI RANK (Destination) - GPTSHMATA1921(1001MY1205OE00052114)FROM DENNEBOOM/MAMELODI EAST TAXI RANK LOAD, PROCEED AND JOIN MASAKHANE ROAD, PROCEED AND JOIN SIMON VER MOOTEN ROAD DROP OFF AND LOAD, PROCEED AND TURN RIGHT INTO LYNWOOD ROAD DROP OFF AND LOAD, PROCEED AND TURN LEFT INTO GENERAL LOUIS BOTHA AVENUE DROP OFF AND LOAD, PROCEED STRAIGHT AND TURN LEFT INTO ATTER BURY ROAD DROP OFF AND LOAD, PROCEED TURN RIGHT INTO WINDSOR DRIVE DROP OFF AND LOAD, PROCEED AND TURN RIGHT INTO JAQUELINE STREET DROP OFF AND LOAD, PROCEED TURN LEFT INTO SERENE STREET DROP OFF AND LOAD, PROCEED AND TURN LEFT INTO SERENE STREET DROP OFF AND LOAD, PROCEED AND TURN LEFT INTO ISIE SMUTS STREET DROP OFF AND LOAD, PROCEED AND TURN LEFT INTO DUVERNOY STREET DROP OFF AND LOAD, PROCEED STRAIGHT INTO CONSTANTIA PARK TEMPORARY ALLOCATED TAXI RANK DROP OFF AND LOAD.

RETURN BACK THE SAME ROUTE, DROP OFF AND LOAD.

7.1.1.2 DENNEBOOM/MAMELODI EAST TAXI RANK (Origin), SILVERLAKE TEMORARY ALLOCATED TAXI RANK (Destination) - GPTSHMATA1920(1001MY1000MM00052112)FROM DENNEBOOM/MAMELODI EAST TAXI RANK LOAD, PROCEED AND JOIN MASAKHANE ROAD, PROCEED AND JOIN SIMON VER MOOTEN ROAD DROP OFF AND LOAD, PROCEED AND TURN LEFT INTO LYNWOOD ROAD DROP OFF AND LOAD, PROCEED AND PASS HANSDRIJDOM ROAD, PROCEED STRAIGHT INTO SILVERLAKE TEMPORARY ALLOCATED TAXI RANK DROP OFF AND LOAD.

RETURN

FROM SILVERLAKE TEMPORARY ALLOCATED TAXI RANK LOAD, PROCEED AND JOIN LYNWOOD ROAD, PROCEED STRAIGHT AND TURN RIGHT INTO SIMON VER MOOTEN ROAD DROP OFF AND LOAD, PROCEED AND JOIN ZASAM STREET DROP OFF AND LOAD, PROCEED AND TURN RIGHT INTO MASAKHANE ROAD, PROCEED INTO DENNEBOOM/MAMELODI EAST TAXI RANK.

7.1.1.2 DENNEBOOM/MAMELODI EAST TAXI RANK (Origin), WATERKLOOF VIA LYNWOOD ROAD (BROOKLYN SHOPPING CENTRE) (Destination) - GPTSHMATA1918(1001MY1205O400052098)FROM DENNEBOOM/MAMELODI EAST TAXI RANK LOAD, PROCEED INTO MASAKHANE ROAD, PROCEED AND JOIN WATLOO ROAD, PROCEED AND JOIN WATER MEYER ROAD DROP OFF AND LOAD, PROCEED AND JOIN LYNBURG STREET DROP OFF AND LOAD, PROCEED AND TURN LEFT INTO GLENWOOD ROAD DROP OFF AND LOAD, TURN RIGHT INTO LYNWOOD ROAD DROP OFF AND LOAD, PROCEED STRAIGHT AND TURN LEFT INTO DUNCAN ROAD DROP OFF AND LOAD, TURN LEFT INTO CROWN STREET DROP OFF AND LOAD, PROCEED AND TURN RIGHT INTO BROOKLYN SHOPPING CENTRE DROP OFF AND LOAD.

RETURN BACK THE SAME ROUTE, DROP OFF AND LOAD.

7.1.1.2 DENNEBOOM/MAMELODI EAST TAXI RANK (Origin), WATERKLOOF VIA HYPERAMA (INFORMALTAXI RANK) (Destination) - GPTSHMATA1917(1001MY1205O400052097)FROM DENNEBOOM/MAMELODI EAST TAXI RANK LOAD, PROCEED INTO MASAKHANE ROAD, DROP OFF AND LOAD PROCEED AND JOIN WATLOO ROAD, DROP OFF AND LOAD, PROCEED AND JOIN WATER MEYER STREET, DROP OFF AND LOAD, TURN LEFT INTO GLENWOOD ROAD, DROP OFF AND LOAD PROCEED AND TURN RIGHT INTO INGERSOL ROAD DROP OFF AND LOAD, PROCEED AND JOIN LOIS AVENUE DROP OFF AND LOAD, PROCEED STRAIGHT AND TURN RIGHT INTO 100 HYPERAMA SHOPPING CENTRE DROP OFF AND LOAD.

RETURN BACK THE SAME ROUTE TO DENNEBOOM/ MAMELODI EAST TAXI RANK DROP OFF AND LOAD.

7.1.1.2 DENNEBOOM/MAMELODI EAST TAXI RANK (Origin), ERASMUS KLOOF TAXI RANK (Destination) -GPTSHMATA1919(1001MY10011Q00052099)FROM DENNEBOOM/MAMELODI EAST TAXI RANK LOAD, PROCEED INTO MASAKHANE ROAD, TURN LEFT INTO SIMON VER MOOTEN ROAD DROP OFF AND LOAD, PROCEED STRAIGHT AND TURN LEFT INTO LYNWOOD ROAD DROP OFF AND LOAD, TURN RIGHT INTO HANS STRYDOM ROAD DROP OFF AND LOAD, PROCEED AND TURN LEFT INTO DELFY STREET DROP OFF AND LOAD, PROCEED AND TURN RIGHT INTO RUBEN STEIN ROAD DROP OFF AND LOAD, PROCEED STRAIGHT INTO ERASMUS KLOOF TAXI RANK DROP OFF AND LOAD.

RETURN BACK THE SAME ROUTE, AND DROPPING OFF AND LOAD.

7.1.1.2 DENNEBOOM STATION MAIN TAXI RANK (Origin), NEW ROAD\B3 TEMPORARY ALLOCATED TAXI RANK (Destination) - GPTSHMATA1915(1001MY13743Y00052095)FROM DENNEBOOM STATION MAIN TAXI RANK LOAD, TURN LEFT INTO TSAMAYA ROAD, TURN RIGHT INTO MAKHUBELA STREET, DROP OFF AND LOAD, TURN LEFT INTO SHABANGU STREET, DROP OFF AND LOAD, TURN RIGHT INTO SIBANDA STREET, DROP OFF AND LOAD, PROCEED AND TURN RIGHT INTO MASEHLE STREET, DROP OFF AND LOAD, TURN RIGHT INTO KUBONE STREET, DROP OFF AND LOAD,

RETURN

FROM KUBONE STREET, PROCEED INTO MAKHUBELA STREET, DROP OFF AND LOAD, PROCEED AND TURN LEFT INTO TSAMAYA ROAD, DROP OFF AND LOAD, TURN RIGHT INTO DENNEBOOM STATION MAIN TAXI RANK.DROP OFF AND LOAD.

- 7.1.1.2 DENNEBOOM STATION MAIN TAXI RANK (Origin), MAHUBE\EXT10\EXT17 TEMPORARY ALLOCATED TAXI RANK (Destination) - GPTSHMATA1912(1001MY1000NP00052081)FROM DENNEBOOM STATION MAIN TAXI RANK .TURN RIGHT INTO TSAMAYA ROAD PROCEED AND TURN RIGHT INTO MALULEKE STREET, JOIN HANS STRYDOM,TURN LEFT IN TSAMAYA ROAD PROCEED AND TURN LEFT INTO DENNEBOOM STATION MAIN TAXI RANK.
- 7.1.1.2 DENNEBOOM STATION MAIN TAXI RANK (Origin), SANDS\KUBONE TEMPORARY ALLOCATED TAXI RANK (Destination) - GPTSHMATA1914(1001MY138AP600052094)FROM DENNEBOOM STATION MAIN TAXI RANK .TURN LEFT INTO TSAMAYA ROAD ,TURN RIGHT INTO MAKHUBELA STREET,DROP OFF AND LOAD ,JOIN KUBONE STREET,PROCEED INTO H.M PITJE STREET,TURN LEFT INTO TSOMO STREET DROP OFF AND LOAD,PROCEED TO BALEBOGENG CENTRE.DROP OFF AND LOAD.

RETURN BACK USING THE SAME ROUTES.

7.1.1.2 DENNEBOOM STATION MAIN TAXI RANK (Origin), SANDS\MASEKO TEMPORARY ALLOCATED TAXI RANK (Destination) - GPTSHMATA1913(1001MY138EEQ00052086)FROM DENNEBOOM STATION MAIN TAXI RANK .TURN RIGHT INTO TSAMAYA ROAD PROCEED AND TURN LEFT INTO DR REBEIRO DRIVE, TURN RIGHT INTO SHABANGU STREET, AND PROCEED PASS MASEKO SHOPPING CENTRE, PROCEED AND JOIN TSOMO STREET, TURN LEFT INTO SIBANDA STREET, DROP OFF AND LOAD PROCEED TO WATERKLOOF STREET.THEN JOIN TSAMAYA ROAD, DROP OFF AND LOAD, THE PROCEED TO DENNEBOOM STATION MAIN TAXI RANK,

RETURN BACK USING THE SAME ROUTES.

7.1.1.3 DENNEBOOM STATION MAIN TAXI RANK (Origin), PHASE 5\RDP\LUSAKA\EXT1\EXT 5 TEMPORARY ALLOACTED TAXI RANK (Destination) - GPTSHMATA1911(1001MY1205RN00052079)FROM DENNEBOOM STATION MAIN TAXI RANK .TURN RIGHT INTO TSAMAYA ROAD PROCEED AND TURN RIGHT INTO SHILOBANE STREET DROP OFF AND LOAD,PROCEED TURN LEFT INTO HANS STRYDOM ROAD,PROCEED AND TURN RIGHT INTO HECTOR PIETERSON DRIVE DROP OFF AND LOAD.

RETURN BACK USING THE SAME ROUTES.

7.1.1.3 DENNEBOOM STATION MAIN TAXI RANK (Origin), SHELL GARAGE\PHOMOLONG\EXT 6 TEMPORARY ALLOCATED TAXI RANK (Destination) - GPTSHMATA1909(1001MY1000GX00052075)FROM DENNEBOOM STATION MAIN TAXI RANK, LOAD, TURN RIGHT INTO TSAMAYA ROAD PROCEED AND TURN RIGHT INTO HINTER LAND DRIVE PROCEED AND PASS HANS STRYDOM ROAD, DROP OFF AND LOAD,PROCEED AND CHANGE INTO

MOHWELERENG STREET PROCEED UP TO HANS STRYDOM ROAD DROP OFF AND LOAD.

RETURN1:

FROM MAHWELERENG TURN LEFT INTO HANS STRYDOM ROAD, PROCEED TURN RIGHT INTO HINTER LAND DRIVE, PROCEED TURN LEFT INTO TSAMAYA ROAD PROCEED TURN LEFT INTO DENNEBOOM MAIN TAXI RANK, DROP OFF AND LOAD.

7.1.1.3 DENNEBOOM STATION MAIN TAXI RANK (Origin), BUFFERZONE/IKAGENG/PHOMOLONG/MAMELODI EXTENSION 6 TEMPORARY ALLOCATED TAXI RANK (Destination) -GPTSHMATA1908(1001MY1000GX00052074)FROM DENNEBOOM STATION MAIN TAXI RANK, LOAD, TURN RIGHT INTO TSAMAYA ROAD PROCEED INTO SERAPENG STREET, PASS MAMELODI DAY HOSPITAL PROCEED ,TURN LEFT INTO MOTIMALENYORA STREET, DROP OFF AND LOAD,PROCEED AND TURN RIGHT INTO POLOMETSI STREET, DROP OFF AND LOAD,TURN RIGHT INTO MOLOKOLOKO STREET DROP OFF AND LOAD ,PROCEED TURN RIGHT INTO HINTER LAND DRIVE,PROCEED AND PASS HANS STRYDOM ROAD, DROP OFF AND LOAD,PROCEED AND CHANGE INTO MOHWELERENG STREET PROCEED UP TO HANS STRYDOM ROAD DROP OFF AND LOAD.

RETURN BACK USING THE SAME ROUTES LOAD.

- 7.1.1.3 DENNEBOOM STATION MAIN TAXI RANK (Origin), LION BRIDGE\MOTIMALENYORA\EXT 4 TEMPORARY ALLOCATED TAXI RANK (Destination) - GPTSHMATA1910(1001MY1001MY00052076)FROM DENNEBOOM STATION MAIN TAXI RANK .TURN RIGHT INTO TSAMAYA ROAD PROCEED AND TURN RIGHT INTO PHIRI STREET PROCEED TURN LEFT INTO HINTER LAND DRIVE PROCEED AND TURN LEFT INTO BROADWAY DRIVE ,PROCEED AND JOIN PHATUDI STREET,PROCEED TURN LEFT INTO TSAMAYA ROAD ,PROCEED NAD TURN LEFT INTO THE DENNEBOOM MAIN TAXI RANK.DROP OFF AND LOAD.
- 7.1.1.3 NELLMAPIUS MAIN TAXI RANK (Origin), PRETORIA BLOED STREET MAIN TAXI RANK (Destination) -GPTSHMATA1907A1(1000PN1001OL00052073)FROM NELLMIPIUS TAXI RANK, LOAD, PROCEED ALWYN STREET, TURN RIGHT INTO OLD PRETORIA ROAD, PROCEED TRURN RIGHT INTO SILVERTON OAKLAND ROAD, PROCEED TO STORMVOEL ROAD, PROCEED TO MICHAEL BRINK ROAD, PROCEED AND TURN LEFT INTO H.F. VERWOED DRIVE, PROCEED AND TURN RIGHT INTO DOCTOR SAVAGE ROAD, PROCEDD TO BLOED STREET RANK OFFLOAD AND LOAD ALL THE WAY.

RETURN ROUTE:

FROM BLOED STREET TAXI RANK, TURN RIGHT INTO BOOM STREET, PROCEED TO DR SALVAGE ROAD, TURN LEFT INOT VOORTREKKER ROAD, PROCEED TURN RIGHT INTO FREDERIKA STREET, PROCEED AND TURN RIGHT INTO FRATES DRIVE, TURN LEFT INTO MICHAEL BRINK STREET, PROCEED TO STORMVOEL ROAD, PROCEED AND TURN RIGHT INTO SILVERTON AUCKLAND ROAD, PROCEED AND TURN RIGHT INTO PRETORIA ROAD, PROCEED AND TURN LEFT INTO ALWYN ROAD, PROCEED AND ENTER NELLMAPIUS TAXI RANK, OFFLOAD AND LOAD ALL THE WAY.

7.1.1.3 NELLMAPIUS MAIN TAXI RANK (Origin), PRINSLOO TEMPORARY ALLOCATED TAXI RANK (Destination) -GPTSHMATA1905(1000PN1000LT00052070)FROM NELLMAPIUS MAIN TAXI RANK, LOAD, PROCEED TO ALWYN STREET, TURN RIGHT INTO OLD PRETORIA ROAD, PROCEED TO CHURCH STREET, PROCEED AND TUR NLEFT IJNTO PRINSLOO STREET, TURN RIGHT INTO PRETORIA STREET, PROCEED AND TURN RIGHT INTO VANDERWALT STREET, PROCEED TO BLOED TAXI RANK, OFFLOAD, PROCEED AND TURN RIGHT INTO BOOM STREET, PROCEED INTO PRINSLOO STREET, AND ENTER PRINSLOO STREET TEMPORARY RANK, OFFLOAD AND LOAD ALL THE WAY.

RETURN ROUTE:

FROM PRINSLOO STREET TEMPORARY TAXI RANK, LOAD, PROCEED AND TURN LEFT INTO CHURCH STREET, PROCEED TO OLD PRETORIA ROAD, PROCEED AND TURN LEFT INTO ALWYN STREET, AND ENTER NELLMAPIUS TAXI RANK, OFFLOAD AND LOAD ALL THE WAY.

7.1.1.3 NELLMAPIUS MAIN TAXI RANK (Origin), PRETORIA BLOED STREET MAIN TAXI RANK (Destination) -GPTSHMATA1907(1000PN1001OL00052072)FROM NELLMIPIUS TAXI RANK, LOAD, PROCEED INTO ALWYN STREET, TURN RIGHT INTO OLD PRETORIA ROAD, PROCEED AND TURN LEFT INTO WATERMEYER ROAD, PROCEED AND TURN RIGHT INTO N4 WEST, PROCEED TO PRETORIA STREET, PROCEED AND TURN RIGHT INTO BEATRICE STREET, PROCEEDAND TURN LEFT INTO DR SALVAGE ROAD, PROCEED TO BLOED STREET, OFFLOAD AND LOAD ALL THE WAY.

RETURN ROUTE:

FROM BLOED STREET, LOAD, TURN RIGHT INTO BOOM STREET, PROCEED AND TURN RIGHT INTO PRINSLOO STREET, PROCEED AND TURN RIGHT INOT PRINSLOO STREET, PROCEED AND TURN LEFT INTO WATERMEYER ROAD, PROCEED AND TURN RIGHT INTO PRETORIA ROAD, PROCEED AND TURN LEFT INTO

ALWYN STREET, PROCEED AND ENTER NELLMAPIUS TAXI RANK, OFFLOAD AND LOAD ALL THE WAY.

7.1.1.3 NELLMAPIUS MAIN TAXI RANK (Origin), BOSMAN STATION TAXI RANK (Destination) -

GPTSHMATA1906(1000PN10012J00052071)FROM NELLMAPIUS TAXI RANK, LOAD, PROCEED TO ALWYN STREET, TURN LEFT INTO LESEDI STREET, PROCEED TO OLD PRETORIA ROAD, TURN LEFT INTO SIMON VERMOTEN, PROCEED AND TURN RIGHT INTO N4, PROCEED TO PRETORIUS STREET, TURN LEFT INTO PAUL KRUGER STREET,TURN RIGHT INTO SCHIDING STREET,PROCEED TO BOSMAN STATION, OFFLOAD,

RETURN BY TURNING RIGHT INTO JACOB MAREE STREET, TURN RIGHT INTO SCHOEMAN STREET, BACK INTO N4 EAST, PROCEED TURN LEFT INTO SIMON VERMOTEN, PROCEED AND TURN RIGHT INTO OLD PRETORIA ROAD, PROCEED AND ENTER NELLMAPIUS TAXI RANK, OFFLOAD AND LOAD ALL THE WAY.

7.1.1.3 NELLMAPIUS TAXI RANK (Origin), MARABASTAD\JERUSELEM TAXI RANK (Destination) -

GPTSHMATA1904(1000PO1001IF00052069)FROM NELLMAPIUS TOWNSHIP MAIN TAXI RANK, LOAD, PROCEED TO ALWYN STREET, TURN RIGHT INTO OLD PRETORIA STREET,TURN RIGHT INTO HANS STRYDOM, TURN RIGHT INTO N4 WEST,PROCEED TO PRETORIUS STREET, PROCEED AND TURN RIGHT INTO BOSMAN STREET,PROCEED TURN LEFT INTO BLOEDSTREET, PROCEED TURN RIGHT INTO JERUSALEM STREET, PROCEED AND ENTER JERUSALEM TAXI RANK, OFFLOAD AND LOAD.

RETURN ROUTE:

FROM JERUSALEM TAXI RANK, LOAD, PROCEED TO BOOM STREET, PROCEED AND TURN RIGHTY INTO ANDRIES STREET, PROCEED AND TUR NLEFT INTO SCHOEMAN STREET, PROCEED TO N2 EAST, PROCEED, TURN HANS STRYDOM STREET, PROCEED AND TURN LEFT INTO OLD PRETORIA ROAD, PROCEED AND TURN ALWYN STREET, PROCEED AND ENTER NELLMAPIUS TOWN, OFFLAOD AND LOAD ALL THE WAY.

7.1.1.3 DENNEBOOM/MAMELODI EAST TAXI RANK (Origin), MARABASTAD VIA GEZINA/SOUTPAN/CHAMBELIN (Destination) - GPTSHMATA1903A3(1001MY1001IF00052051)FROM MAMELODI EAST TAXI RANK, LOAD, TURN LEFT INTO TSAMAYA ROAD, TURN RIGHT INTO CROSS ROAD, PROCEED INTO LEDWABA STREET, PROCEED INTO SIBANDA STREET, TURN RIGHT INTO TSAMAYA ROAD, PASS DENNEBOOM TAXI RANK, PROCEED TO STORMVEOL ROAD, PROCEED TO MICHAEL BRINK STREET, TURN LEFT INTO D.F. MALAN, TURN RIGHT INTO H.F VERWOED DRIVE, PROCEED AND TURN RIGHT INTO DR SALVAGE ROAD, PROCEED TURN LEFT INTO BLOED STREET, PROCEED TURN RIGHT INTO JERUSALEM STREET, PROCEED AND ENTER JERUSALEM TAXI RANK, OFFLOAD AND LOAD ALL THE WAY.

RETURN ROUTE:

FROM JERUSALEM TAXI RANK, LOAD, PROCEED TO BOOM STREET, PROCEED AND TURN LEFT INTO DR SALVAGE STREET, PROCEED AND TURN LEFT INTO VOORTREKKER ROAD, PROCEED TURN RIGHT INTO FREDERIKA STREET, PROCEED AND TURN RIGHT INTO FRATES STREET, PROCEED AND TURN LEFT INTO MICHAEL BRINK, PROCEED TO STORMVOEL ROAD, PROCEED AND TURN RIGHT INTO MASAKHANE ROAD, PROCEED INTO TSAMAYA ROAD, TURN LEFT INTO SIBANDA STREET, TURN RIGHT INTO LEDWABA STREET, PROCEED INTO CROSS ROAD, PROCEED AND TURN LEFT INTO TSAMAYA ROAD, PROCEED AND ENTER MAMELODI EAST TAXI RANK, OFFLOAD AND ALL THE WAY.

7.1.1.4 DENNEBOOM/MAMELODI EAST TAXI RANK (Origin), MARABASTAD VIA GEZINA/SOUTPAN/CHAMBELIN (Destination) - GPTSHMATA1903A2(1001MY1001IF00052045)FROM DENNEBOOM TAXI RANK, TURN RIGHT INTO TSAMAYA ROAD, PROCEED TO STORMVOEL ROAD,PROCEED TO MICHAEL BRINK, TURN LEFT INTO CHAMBERLIAN ROAD, PROCEED TURN RIGHT INTO SOUTPAN ROAD,PROCEED TO BLOED STREET, OFFLOAD ONLY, TURN RIGHT INTO JERUSALEM STREET, PROCEED AND ENTER JERUSALEM TAXI RANK, OFFLOAD AND LOAD ALL THE WAY.

RETURN ROUTE:

FROM JERUSALEM TAXI RANK, LOAD, TURN RIGHT INTO BOOM STREET, PROCEED TO DR SALVAGE, PROCEED TO SOUTPAN ROAD, PROCEED AND TURN LEFT INTO SOUTPAN, PROCEED TO STORMVOEL, PROCEED TO MASAKHANE ROAD, PROCEED AND TURN RIGHT INTO ZASM STREET, TURN RIGHT INTO MASAKHANE STREET, PROCEED AND ENTER DENNEBOOM TAXI RANK, OFFLOAD AND LOAD ALL THE WAY

7.1.1.4 DENNEBOOM/MAMELODI EAST TAXI RANK (Origin), MARABASTAD VIA GEZINA/SOUTPAN/CHAMBELIN (Destination) - GPTSHMATA1903A4(1001MY1001IF00052052)FROM MAMELODI EAST TAXI RANK, LOAD, TURN LEFT INTO TSAMAYA ROAD, TURN RIGHT INTO CROSS ROAD, PROCEED INTO LEDWABA STREET, PROCEED INTO SIBANDA STREET, TURN RIGHT INTO TSAMAYA ROAD, PASS DENNEBOOM TAXI RANK, PROCEED TO STORMVEOL ROAD, TURN LEFT INTO SOUTPAN ROAD, PROCEED TO DR SALVAGE ROAD, PROCEED STRAIGHT INTO BLOED STREET, OFFLOAD AND LOAD, PROCEED AND TURN RIGHT INTO JERUSALEM STREET, PROCEED AND ENTER MARABASTAD MAIN TAXI RANK, OFFLOAD AND LOAD. RETURN USING SAME ROUTE

7.1.1.4 DENNEBOOM STATION MAIN TAXI RANK (Origin), Ga-Kgapane (Duiwelskloof) (Destination) -GPTSH(MATA)1939(1001MY1208Q810278267)DENNEBOOM /MAMELODI EAST TAXI RANK. GA-KGAPANE MAIN TAXI RANK FROM DENNEBOOM/MAMELODI EAST TAXI RANK, LOAD, TURN LEFT INTO TSAMAYA ROAD, PROCEED STRAIGHT AND JOIN STORMVOEL ROAD, TURN RIGHT INTO N1 NORTH, OFFRAMP INTO TZANEEN ROAD, PROCEED AND PASS PIETERSBURG, TURN RIGHT INTO SOLOMON DALE ROAD, PROCEED AND PASS MOEKETSI RAILWAY STATION, JOIN DUIWELKLOOF ROAD, TURN LEFT INTO MODJADJI DRIVE , TURN LEFT INTO GA-KGAPANE MAIN TAXI RANK. OFF-LOAD AND LOAD. RETURN BACK SAME ROUTE TO DENNEBOOM /MAMELODI EAST TAXI RANK.

7.1.1.4 DENNEBOOM STATION MAIN TAXI RANK (Origin), DENNILTON MAIN TAXI RANK* (Destination) -GPSTH(MATA)1933 (1001MY10020G00170533)FROM DENNEBOOM/ MAMELODI EAST TAXI RANK LOAD, TURN RIGHT INTO TSAMAYA ROAD, PROCEED AND TURN LEFT INTO BAVIAAN ROAD, PROCEED STRAIGHT AND JOIN MOLOTO, PROCEED AND PASS MOLOTO VILLAGE, PROCEED AND TURN LEFT INTO KWAMHLANGA TAXI RANK, OFF LOAD AND RETURN BACK TO MOLOTO ROAD, PROCEED AND TURN RIGHT INTO DENNILTON ROAD, PROCEED AND OFFF LOAD AT MOTHETSI SHOPPING CENTER, PHILADELPHIA HOSPITAL, TURN RIGHT INTO VERINA ROAD, TURN LEFT INTO DENNILTON TAXI RANK, OFFLOAD AND LOAD.

RETURN BACK SAME ROUTE TO DENNEBOOM /MAMELODI EAST TAXI RANK.

7.1.1.4 Silverton (Old Pretoria Rd) (Origin), Silverton (Old Pretoria Rd) (Destination) -

GPTSH(MATA)1937(1000PH1000PH00170570)FROM SILVERTON RAILWAY STATION TO AROUND SILVERTON AREA

From Silverton station on Moreleta street towards west proceed straight turn left into Cresswell street proceed turn right into Pretoria Road proceed straight turn left into Cussonia street proceed straight turn left into Onida street proceed join Fakkel street proceed straight turn left into Moreleta street to Silverton station load and off load. Drop off and load all the way.

B. From Silverton station on Moreleta street toward west into Dykor street proceed straight turn left into Pretoria street proceed and turn right into Fakkel street proceed and turn left into President street proceed straight turn left into Van wyk street proceed straight turn left into Jansmyn street proceed and turn right into Fountain street proceed turn left into Moreleta street. Proceed up to Silverton station informal taxi rank, drop off and load all the way.

7.1.1.4 DENNEBOOM\MAMELODI MAIN TAXI RANK (Origin), DE LA REY (Lyttleton Manor) (Destination) -GPTSH(MATA)1938(1001P91372YD00170574)ALTERNATIVE

From Denneboom – Simon Ver Mooten turn left proceed – drop and load on corner Hans Strydom (M10) and R104 (Bronkhorstpruit) proceed straight drop and load into Mooiplaas A.H. proceed into Pienaarspoort A.H. area drop and load proceed and turn right on R515 (R25) Kempton park.

Proceed into Bapsfontein A.H. Road. Proceed drop & load in Donkerhoek A.H. area proceed drop/load in Boschkop A.H. area proceed drop/load in Kanana informal settlement area.

Proceed and turn left into R25 drop/load on Rietfontein A.H. area proceed drop/load in Dorstfontein A.H. area proceed drop/load in Vaalbank A.H. area. Proceed and turn left into Dela Ray street proceed turn right into Lamhan street informal taxi rank.

Return the same route drop off and load all the way.

RETURN ROUTE

From Onbekend informal taxi rank proceed straight on R25 Bronkhorstpruit Road proceed and pass corner M6 and R25 informal taxi rank proceed on R25 north and turn left into R515 (R25) proceed and turn left into R104 proceed and turn right into Hans Strydom proceed into Mamelodi East taxi rank drop off and load all the way.

7.1.1.4 DENNEBOOM\MAMELODI MAIN TAXI RANK (Origin), CENTURION TAXI RANK (Destination) -

GPTSH(MATA)1935(1001P91001KT00170561)ALTERNATIVE: From N1 turn left into Rigel Avenue, turn right into Rigel Avenue proceed straight and turn left into Nepture street proceed and turn left into Orion street and turn right into Muskejaad street proceed turn right into Cliff street proceed into Skilpal street proceed and turn left into Elephant street proceed and turn left into Cliff street.

Proceed and off rand into Delmas Road turn right into Hans strydom proceed and join M10 Sunderland Ridge turn left into Kruger Avenue turn right into Hofmeyer turn left into Botha Avenue proceed and turn right into M19 Cantonment Road.

Proceed and join Rabie proceed and turn left into Jean Avenue proceed and turn right into Hendrick Verwoed Avenue. Proceed and turn left into Embarkment road proceed and turn right into Gordon Hood and turn left into Heuwel Avenue proceed and turn right into Mike Crawford street proceed into Centurion taxi rank.

RETURN ROUTE FROM CENTURION TO MAMELODI

Nellmapius to John Voster.

From Centurion main taxi rank proceed and turn right into South street proceed and turn right into Heuwel street proceed and turn left into John Voster proceed and turn left into Nellmapius road proceed straight pass R21 proceed and turn left into Delmas Road proceed and turn right into N1 north proceed and join N4 proceed and turn left into Water Meyer proceed and join Watloo Road proceed and turn right into Tsamaya Road, proceed and turn right into Denneboom main taxi rank.

7.1.1.4 Silverton (Old Pretoria Rd) (Origin), EASTLYN PLAZA MAIN TAXI RANK (Destination) -

GPTSH(MATA)1936(1000PH1001TZ00170565)From Silverton station on Moreleta street proceed straight towards west turn right into Dykor street proceed straight, turn left into Stormvoel street proceed straight turn right into Malgas road and turn left into East Lynn taxi rank. Drop off and load all the way.

B. From Silverton station on Moreleta street towards west proceed straight turn right into Cresswell street proceed turn left into koedoespoort street proceed straight into Baviaanspoort road and turn left into Malgas street and turn left into East Lynn taxi tank. Drop off and load all the way.

7.1.1.4 DENNEBOOM/MAMELODI EAST TAXI RANK (Origin), SOSHANGUVE (SOSHANGUVE) (Destination) -GPTSH(MATA)1936A(1001QA1000MW00170899)From Denneboom Taxi Rank in Mamelodi via Stormvoel Road into N1 High way join to Bakwena Platinum Road- join Mabopane High Way (R80) – join Commissioner Street- proceed and turn right into Buitekant Street – proceed and turn left into Rietgat Taxi Rank and back to Mamelodi using the same route off loading only.

From Rietgat Taxi rank in Soshanguve- turn right into Buitekant Street- proceed into Commissioner Street – join Mabopane High Way (R80) join Bakwena Platinum Road join N1 High Way into Stormvoel Road turn right into Denneboom Taxi rank off loading only and return back to Soshanguve using the same route. ALTERNATIVE ROUTE

From Denneboom Taxi Rank in Mamelodi turn left into Stormvoel road, proceed with Stormvoel road, turn right into N1 Pietersburg High Way proceed and turn left into Walmanstal R163 road proceed and turn right into Hammanskraal R101 road, turn right into Rooival R101 road proceed and turn right into Soutpans M35 road, proceed and turn left into Soshanguve road and turn right into Commissioner road proceed and turn right into Buitekant Street proceed and turn left into Rietgat Taxi Rank in Soshanguve and return using the same route(back to denneboom taxi rank) in Mamelodi.

7.1.1.4 MAMELODI EAST TEMPORARY ALLOCATED TAXI RANK (Origin), ROSSLYN MAIN TAXI RANK (Destination) -GPTSH(MATA)1931A1(10024D1001Q600170903)From Mamelodi East informal Taxi Rank join Baviaan Road proceed and turn left into Zambezi/ cullinan Road proceed, drop and load at Baviaanspoort, kameeldrift, Zambezi Shopping mall, kolonade, Sinoville proceed and turn right into Lavender road, turn left into Onderstepoort, proceed and pass Akasia proceed and join Brits Road proceed and join Rosslyn road proceed and turn left into Rosslyn Shopping Centre proceed and turn left into Rosslyn Taxi Rank drop and load all the way.

1) AOGPGP0128000 2) BONGANI CHARLES SIBIYA 6 8609266797083	 27 PENKOP CRESCENT, DERDERPOORT PARK, TSHWANE, 0035 Zwanani Marabastad Taxi Association
4) not available New OL6)	5) 1 x 15 (Seating) Gazette Number: GPGTSHW925 (22 Aug 2019)

7.1.) Proposed List of Routes

- 7.1.1.) Minibus taxi-type service
- 7.1.1.1. OLIVENHOUTBOSCH TAXI RANK (Origin), PRETORIA(MARABASTAD/BELLE OMBRE) MAIN TAXI RANK (Destination) - GPTSHZMTA3801(1000JQ1001N400052233)FROM OLIVENHOUTBOSCH TEMPORARY TAXI RANK,LOAD, PROCEED TO BOHLALE STREET, TURN RIGHT INTO NALEDI STREET, TURN LEFT INTO LEGONG STREET, TURN RIGHT INTO NALEDI, TURN LEFT INTO BOHLALE STREET, PROCEED BACK TO OLIVENHOUTBOSCH TEMPORARY TAXI RANK, TURN RIGHT INTO R55, OFFLOAD AND LOAD, PROCEED STRAIGHT AND TURN LEFT INTO LOGNER STREET, TURN RIGHT INTO JOHAN, AVENUE, TURN RIGHT INTO MIMOSA STREET, LOAD AND OFF LOAD, PROCEED AND TURN RIGHT INTO R55, OFFLOAD AND LOAD, PROCEED STRAIGHT AND PASS LADIUM, TURN RIGHT INTO M2 EAST, TURN LEFT INTO BUITEKANT STREET, RIGHT INTO SOUTER STREET,PROCEED STRAIGHT INTO SCHOEMAN STREET, OFFLOAD AND LOAD, TURN LEFT INTO VANDERWALT STREET, TURN LEFT INTO BLOED STREET, OFFLOAD AND LOAD, TURN RIGHT INTO JERUSALEM STREET, OFF LOAD AND LOAD, TURN RIGHT INTO BOOM STREET, TURN LEFT INTO POTGOITER AND PRCOCEED INTO BELLE OMBRE/MARABASTAD TAXI RANK, OFF LOAD AND LOAD.

RETURN TRIP:

FROM BELLE OMBRE/MAARABATAD TAXI RANK, LOAD, PROCEED STRAIGH INTO SCHURBERT STREET, TURN RIGHT INTO M2 WEST, PROCEED AND TURN LEFT INTO MITCHELL STREET, OFFLOAD AND LOAD, PROCEED AND TURN LEFT INTO R55, PROCEED AND TURN RIGHT INTO MIMOSA STREET, TURN LEFT JOHAN AVENUE, OFF LOAD AND LOAD, TURN LEFT INTO LOCHNER STREET, OFFLOAD AND LOAD, AND TURN RIGHT INTO R55, OFFLOAD AND LOAD, PROCEED AND TURN RIGHT INTO SAAMRAND STREET, PROCEED AND ENTER OLIVENHOUTBOSCH TEMPORARY TAXI RANK.

7.1.1.2. PRETORIA(MARABASTAD/BELLE OMBRE) MAIN TAXI RANK (Origin), WIERDAPARK MAIN TAXI RANK (Destination) - GPTSHZMTA3802(1001N41000JZ00052234)FROM BELLE OMBRE /MARABASTAD TAXI RANK, LOAD, PROCEED INTO SCHUBERT STREET, PROCED AND TURN LEFT INTO R101, OFFLOAD AND LOAD, PROCEED AND TURN RIGHT INTO R114, LOAD AND OFF LOAD, TURN LEFT INTO WILLEM BOTHA STREET, TURN INTO RUIMTE STREET, OFF LOAD ONLY, TURN LEFT INTO CHRIS HOUGAARD STREET, TRUN RIGHT SUSAN STREET, TURN LEFT INTO THUINS VAN NIEKERK STREET, PROCEED STRAIGHT LOAD AND OFF LOAD, TURN RIGHT INTO ROOIHUISKRAAL ROAD, OFF LOAD AND LOAD, TURN LEFT INTO REDDENBURG STREET, OFF LOAD AND LOAD, PROCEED STRAIGHT INTO LENCHEN STREET, TURN LEFT INTO ROOIHUISKRAAL ROAD, TURN RIGHT

INTO RUIMTE STREET, PROCEED STRAIGHT AND ENTER WIEDAPARK MAIN TAXI RANK, OFF LOAD AND LOAD.

RETURN TRIP:

FROM WIERDAPARK MAIN TAXI RANK, LOAD, TURN RIGHT INTO RUIMTE STREET, LEFT INTO WILLEM BOTHA STREET, TURN RIGHT INTO R114, TURN LEFT R101, OFFLOAD AND LOAD, PROCEED STRAIGHTAND TURN LEFT INTO GULFOSS STREET, RIGHT INTO WIENDELA STREET, LEFT INTO BERENITIA STREET, TURN RIGHT INTO F. JORD STREET, PROCEED AND TURN RIGHT INTO M24, PROCEED AND TURN LEFT INTO R101, PROCEED INTO POTGITER STREET, TURN RIGHT INTO JACOB MAER STREET, TURN LEFT INTO WANDERWALT STREET, OFF LOAD ONLY, TURN LEFT INTO BLOED STREET, PROCEED STRAIGHT AND TURN RIGHT INTO JERUSALEM STREET, TURN RIGHT INTO BOOM STREET, TURN LEFT INTO POTGIETER STREET, PROCEED AND ENTER BELLE OMBRE/MARABASTAD TAXI RANK, OFF LOAD AND LOAD.

7.1.1.3. PRETORIA(MARABASTAD/BELLE OMBRE) MAIN TAXI RANK (Origin), ROOIHUISKRAAL TEMPORARY RANK (Destination) - GPTSHZMTA3803(1001N41205MA00052235)FROM BELLE OMBRE TAXI RANK, LOAD, PROCEED AND ENTER INTO SCHUBERT STREET, PROCEED AND TURN RIGHT INTO N14, PROCEED STRAIGHT AND TURN RIGHT INTO LITTLETEN ROAD,LOAD AND OFF LOAD, TURN LEFT INTO R101, PROCEED LOAD AND OFF LOAD, TURN RIGHT INTO UITSIG STREET, TURN LEFT INTO MARABOE STREET, TURN RIGHT INTO HOFSANGER STREET, TURN RIGHT INTO KESTREN STREET, TURN LEFT INTO UITSIG STREET, TURN LEFT INTO ROOIHUISKRAAL ROAD, TURN RIGHT INTO BOTHRILL STREET, TURN LEFT INTO SEDRICK STREET, TURN RIGHT INTO BRADLEY STREET, TURN INTO CROSSLEY STREET, TURN LEFT KATZ STREET, LEFT INTO PORTER STREET, TURN RIGHT INTO BECKER STREET, TURN RIGHT INTO BEDFORD STREET, TURN RIGHT INTO PANORAMA STREET, LOAD AND OFF LOAD , PROCEED STRAIGHT BACK TO ROOIHUISKRAAL TEMPORAY RANK OFF LOAD AND LOAD.

RETURN TRIP:

FROM ROOIHUISKRAALTEMPORAY RANK, TURN RIGHT INTO KESTREL STREET, TURN LEFT INTO HOFSANGER STREET, TURN LEFT INTO MARABOE STREET, TURN RIGHT INTO UITSIG STREET, TURN LEFT INTO R101, LOAD AND OFF LOAD, PROCEED STRAIGHTAND TURN RIGHT INTO LITTLETEN ROAD, TURN LEFT INTO N14, PROCEED INTO POTGIETER STREET, PROCEED AND TURGHT RIGHT INTO STRUBEN STREET, TURN LEFT INTO VANDERWLT STREET, OFF LOAD AND LOAD, TURN LEFT INTO BLOED STREET, TURN RIGHT INTO JERUSALEM STREET, TURN RIGHT INTO BOOM STREET, TURN LEFT INO POTGIETER STREET, PROCEED AND ENTER BELLE OMBRE/ MARABASTAD TAXI RANK OFF LOAD AND LOAD.

7.1.1.4. OLIVENHOUTBOSCH TAXI RANK (Origin), CENTURION MAIN TAXI RANK (Destination) -GPTSHZMTA3804(1000JQ1001PY00052236)FROM OLIVENHOUTBOSCH TEMPORARY TAXI RANK, LOAD, TURN RIGHT INTO R55, TURN RIGHT INTO N14, PROCEED STRAIGHT AND TURN LEFT INTO JOHN VORSTER DRIVE OFF LOAD AND LOAD, TURN RIGHT INTO LENCHEN STREET, TURN LEFT INTO SOUTH STREET, PROCEED AND ENTER CENTURION TAXI RANK, OFF LOAD AND LOAD.

RETURN TRIP:

FROM CENTURION TAXI RANK, LOAD AND TURN RIGHT INTO SOUTH STREET, TURN RIGHT INTO AKERBOOM STREET, TURN LEFT INTO JOHN VOSTER STREET, TURN RIGHT INTO KRUGERSDORP HIGHWAY, PROCEED AND TURN LEFT INTO R55, TURN LEFT INTO SAAMRAAND STREET, PROCEED AND ENTER OLIVENHOUTBOSCH TEMPORAY TAXI RANK, OFF LOAD AND LOAD.

7.1.1.5. OLIVENHOUTBOSCH TAXI RANK (Origin), CENTURION MAIN TAXI RANK (Destination) -

GPTSHZMTA3804A1(1000JQ1001PY00052237)ALTERNATIVE ROUTE: FROM OLIVENHOUTBOSCH TEMPORARY TAXI RANK, LOAD, TURN RIGHT INTO R55, TURN RIGHT INTO LOCHNER STREET, TURN RIGHT INTO BARD STREET, LEFT R114, RIGHT INTO CHRIS HOGAARD STREET, LEFT INTO RUIMTE STREET, LOAD AND OFF LOAD, TURN RIGHT INTO WILLEM BOTHA STREET, TURN LEFT INTO HENDRIEK VERWOED STREET, PROCEED AND TURN RIGHT INTO JOHN VOSTER DRIVE, TURN LESFT INTO LENCHEN STREET, TURN LEFT INTO SOUTH STREET AND ENTER THE CENTURION TAXI RANK, LOAD AND OFF LOAD.

RETURN ROUTE:

FROM CENTURION MAIN TAXI RANK, LOAD, TURN LEFT INTO LANCHEN STREET, TURN LEFT INTO SOUTH STREET, TURN LEFT INTO HENDRIEK VERWOERD STREET, OFFLOAD AND LOAD, TURN RIGTH INTO WILLEM BOTHA STREET, OFFLOAD AND LOAD, TURN LEFT INTO RUIMTE STREET, OFFLOAD AND LOAD, TURN RIGHT INTO CHRIS HOUGARD STREET, TURN LEFT INTO R114, OFFLOAD AND LOAD, TURN LEFT INTO R55, OFFLOAD AND LOAD, TURN LET INTO SAAMRAND STREET, PROCEED AND TURN LEFT INTO OLIVENHOUTSBOSCH MAIN TAXI RANK.

7.1.1.6. PRETORIA(MARABASTAD/BELLE OMBRE) MAIN TAXI RANK (Origin), KNOEPIESLANGTE K52 TEMPORARY RANK (Destination) - GPTSHZMTA3805(1001N41001PA00052238)FROM BELLE OMBRE TAXI RANK, LOAD, PROCEED

AND ENTER INTO SCHUBERT STREET, PROCEED AND ENTER R101, PROCEED AND TURN RIGHT INTO M10, TURN LEFT INTO R55, TURN RIGHT INTO MIMOSA, PROCEED STRAIGHT AND TURN RIGHT INTO K52, OFF LOAD AND LOAD. RETURN USING THE SAME ROUTE

- 7.1.1.7. PRETORIA(MARABASTAD/BELLE OMBRE) MAIN TAXI RANK (Origin), VOORTREKKERHOOGTE TEMPORARY TAXI RANK (Destination) - GPTSHZMTA3806(1001N41000K800052239)FROM BELLE OMBRE TAXI RANK, LOAD, TURN LEFT INTO BOOM STREET, TURN RIGHT INTO PRINSLOO STREET, TURN RIGHT INTO PRETORIUS STREET,LOAD AND OFF LOAD, TURN LEFT INTO SCHUBERT STREET, PROCEED INTO R101, TURN RIGHT INTO ROGER DYASON STREET, PROCEED INTO VOORTREKKER ROAD, TURN RIGHT INTO HENDRICK POTGITIER STREET, TURN LEFT INTO ALBERT STREET, TURN RIGHT INTO TOBIAS STREET, TURN LEFT INTO JAN WOLMARANS STREET, TURN RIGHT INTO TOBIAS STREET, TURN RIGHT INTO ALBERT STREET, TURN RIGHT INTO ALBERT STREET, TURN LEFT INTO ANDRIES PIETORIOUS STREET, TURN RIGHT INTO VOORTREKKER ROAD, OFFLOAD AND LOAD, TURN LEFT INTO M24, PROCEED STRAIGHT AND ENTER VOORTREKKERHOOGTE TEMPORARY TAXI RANK, OFF LOAD AND LOAD. RETURN USING THE SAME ROUTE.
- 7.1.1.8. PRETORIA(MARABASTAD/BELLE OMBRE) MAIN TAXI RANK (Origin), THE REEDS INFORMAL TAXI RANK (Destination) GPTSHZMTA3807(1001N41001KL00052240)FROM BELLE OMBER MAIN TAXI RANK, LOAD, PROCEED AND TURN RIGHT INTO MOGAL STREET, TURN LEFT INTO COWIE STREET, TURN LEFT INTO STREUBEN STREET, TURN RIGHT INTO SCHUBART STREET, PROCEED INTO R101, OFFLOAD AND LOAD, TURN RIGHT INTO M10, OFFLOAD AND LOAD, TURN LEFT INTO WILLEM BOTHA STREET, OFFLOAD AND LOAD, TURN RIGHT INTO R114, OFFLOAD AND LOAD, TURN LEFT INTO ROOIHUISKRAAL ROAD, PROCEED STRAIGHT AND TURN LEFT INTO HENDRIEK VERWOERD STREET, TURN RIGHT INTO THEUNS VAN NIEKERK, OFFLOAD AND LOAD, TURN RIGHT INTO R101, OFFLOAD AND LOAD, TURN RIGHT INTO R101, OFFLOAD AND LOAD, TURN RIGHT INTO R101, OFFLOAD AND LOAD, TURN RIGHT INTO PANORAMA STREET, OFFLOAD AND LOAD, TURN RIGHT INTO R101, OFFLOAD AND LOAD, TURN RIGHT INTO PANORAMA STREET, OFFLOAD AND LOAD, TURN LEFT INTO ROOIHUIKRAAL ROAD, OFFLOAD AND LOAD, TURN RIGHT INTO PANORAMA STREET, OFFLOAD AND LOAD, TURN LEFT INTO ROOIHUIKRAAL ROAD, OFFLOAD AND LOAD, TURN RIGHT INTO PANORAMA STREET, OFFLOAD AND LOAD, TURN LEFT INTO NAIL STREET, TURN RIGHT INTO JAN ELLIS STREET, OFFLOAD AND LOAD, TURN LEFT INTO NAIL STREET, TURN RIGHT INTO JAN ELLIS STREET, OFFLOAD AND LOAD, TURN LEFT INTO PANORAMA STREET, PROCEED AND TURN LEFT INTO PANORAMA STREET, PROCEED AND TURN LEFT INTO PANORAMA STREET, PROCEED AND TURN LEFT INTO PANORAMA STREET, PROCEED TO THE REEDS INFORMAL TAXI RANK, OFFLOAD AND LOAD.

RETURN ROUTE:

PROCEED WITH THE SAME ROUTE ON RETURN UNTIL R101, FROM THERE PROCEED STRAIGHT INTO POTGIETER STREET, PROCEED STRAIGHT AND ENTER BELLE OMBRE MAIN TAXI RANK, OFFLOAD AND LOAD.

1) AOGPGP0128003 2) LJ MASOMBUKA 6308035828087	3) P.O BOX 11303, TIERPOORT, PRETORIA, 0056
9	MAMELODI AMALGAMATED TAXI ASSOCIATION
4) not available New OL	5) 1 x 15 (Seating)
6)	Gazette Number: GPGTSHW925 (22 Aug 2019)

7.1.) Proposed List of Routes

7.1.1.) Minibus taxi-type service

- 7.1.1.1. MAMELODI EAST TEMPORARY ALLOCATED TAXI RANK (Origin), ROSSLYN MAIN TAXI RANK (Destination) -GPTSH(MATA)1931A1(10024D1001Q600170903)From Mamelodi East informal Taxi Rank join Baviaan Road proceed and turn left into Zambezi/ cullinan Road proceed, drop and load at Baviaanspoort, kameeldrift, Zambezi Shopping mall, kolonade, Sinoville proceed and turn right into Lavender road, turn left into Onderstepoort, proceed and pass Akasia proceed and join Brits Road proceed and join Rosslyn road proceed and turn left into Rosslyn Shopping Centre proceed and turn left into Rosslyn Taxi Rank drop and load all the way.
- 7.1.1.2. Silverton (Old Pretoria Rd) (Origin), EASTLYN PLAZA MAIN TAXI RANK (Destination) -GPTSH(MATA)1936(1000PH1001TZ00170565)From Silverton station on Moreleta street proceed straight towards west turn right into Dykor street proceed straight, turn left into Stormvoel street proceed straight turn right into Malgas road and turn left into East Lynn taxi rank. Drop off and load all the way.
 B. From Silverton station on Moreleta street towards west proceed straight turn right into Cresswell street proceed turn left into koedoespoort street proceed straight into Baviaanspoort road and turn left into Malgas street and turn left into East Lynn taxi tank. Drop off and load all the way.

7.1.1.3. Silverton (Old Pretoria Rd) (Origin), Silverton (Old Pretoria Rd) (Destination) -GPTSH(MATA)1937(1000PH1000PH00170570)FROM SILVERTON RAILWAY STATION TO AROUND SILVERTON

AREA

From Silverton station on Moreleta street towards west proceed straight turn left into Cresswell street proceed turn right into Pretoria Road proceed straight turn left into Cussonia street proceed straight turn left into Onida street proceed join Fakkel street proceed straight turn left into Moreleta street to Silverton station load and off load. Drop off and load all the way.

B. From Silverton station on Moreleta street toward west into Dykor street proceed straight turn left into Pretoria street proceed and turn right into Fakkel street proceed and turn left into President street proceed straight turn left into Van wyk street proceed straight turn left into Jansmyn street proceed and turn right into Fountain street proceed turn left into

Moreleta street. Proceed up to Silverton station informal taxi rank, drop off and load all the way.

7.1.1.4. DENNEBOOM\MAMELODI MAIN TAXI RANK (Origin), DE LA REY (Lyttleton Manor) (Destination) -GPTSH(MATA)1938(1001P91372YD00170574)ALTERNATIVE

From Denneboom - Simon Ver Mooten turn left proceed - drop and load on corner Hans Strydom (M10) and R104 (Bronkhorstpruit) proceed straight drop and load into Mooiplaas A.H. proceed into Pienaarspoort A.H. area drop and load proceed and turn right on R515 (R25) Kempton park. Proceed into Bapsfontein A.H. Road. Proceed drop & load in Donkerhoek A.H. area proceed drop/load in Boschkop A.H.

area proceed drop/load in Kanana informal settlement area.

Proceed and turn left into R25 drop/load on Rietfontein A.H. area proceed drop/load in Dorstfontein A.H. area proceed drop/load in Vaalbank A.H. area. Proceed and turn left into Dela Ray street proceed turn right into Lamhan street informal taxi rank.

Return the same route drop off and load all the way.

RETURN ROUTE

From Onbekend informal taxi rank proceed straight on R25 Bronkhorstpruit Road proceed and pass corner M6 and R25 informal taxi rank proceed on R25 north and turn left into R515 (R25) proceed and turn left into R104 proceed and turn right into Hans Strydom proceed into Mamelodi East taxi rank drop off and load all the way.

7.1.1.5. DENNEBOOM/MAMELODI EAST TAXI RANK (Origin), SOSHANGUVE (SOSHANGUVE) (Destination) -

GPTSH(MATA)1936A(1001QA1000MW00170899)From Denneboom Taxi Rank in Mamelodi via Stormvoel Road into N1 High way join to Bakwena Platinum Road- join Mabopane High Way (R80) - join Commissioner Street- proceed and turn right into Buitekant Street - proceed and turn left into Rietgat Taxi Rank and back to Mamelodi using the same route off loading only.

From Rietgat Taxi rank in Soshanguve- turn right into Buitekant Street- proceed into Commissioner Street - join Mabopane High Way (R80) join Bakwena Platinum Road join N1 High Way into Stormvoel Road turn right into Denneboom Taxi rank off loading only and return back to Soshanguve using the same route. ALTERNATIVE ROUTE

From Denneboom Taxi Rank in Mamelodi turn left into Stormvoel road, proceed with Stormvoel road, turn right into N1 Pietersburg High Way proceed and turn left into Walmanstal R163 road proceed and turn right into Hammanskraal R101 road, turn right into Rooival R101 road proceed and turn right into Soutpans M35 road, proceed and turn left into Soshanguve road and turn right into Commissioner road proceed and turn right into Buitekant Street proceed and turn left into Rietgat Taxi Rank in Soshanguve and return using the same route(back to denneboom taxi rank) in Mamelodi.

7.1.1.6. DENNEBOOM STATION MAIN TAXI RANK (Origin), DENNILTON MAIN TAXI RANK* (Destination) -

GPSTH(MATA)1933 (1001MY10020G00170533) FROM DENNEBOOM/ MAMELODI EAST TAXI RANK LOAD, TURN RIGHT INTO TSAMAYA ROAD, PROCEED AND TURN LEFT INTO BAVIAAN ROAD, PROCEED STRAIGHT AND JOIN MOLOTO , PROCEED AND PASS MOLOTO VILLAGE, PROCEED AND TURN LEFT INTO KWAMHLANGA TAXI RANK, OFF LOAD AND RETURN BACK TO MOLOTO ROAD, PROCEED AND TURN RIGHT INTO DENNILTON ROAD, PROCEED AND OFFF LOAD AT MOTHETSI SHOPPING CENTER, PHILADELPHIA HOSPITAL, TURN RIGHT INTO VERINA ROAD, TURN LEFT INTO DENNILTON TAXI RANK, OFFLOAD AND

RETURN BACK SAME ROUTE TO DENNEBOOM /MAMELODI EAST TAXI RANK.

7.1.1.7. DENNEBOOM/MAMELODI MAIN TAXI RANK (Origin), CENTURION TAXI RANK (Destination) -GPTSH(MATA)1935(1001P91001KT00170561)ALTERNATIVE: From N1 turn left into Rigel Avenue, turn right into Rigel Avenue proceed straight and turn left into Nepture street proceed and turn left into Orion street and turn right into Muskejaad street proceed turn right into Cliff street proceed into Skilpal street proceed and turn left into Elephant street proceed and turn left into Cliff street.

Proceed and off rand into Delmas Road turn right into Hans strydom proceed and join M10 Sunderland Ridge turn left into Kruger Avenue turn right into Hofmeyer turn left into Botha Avenue proceed and turn right into M19 Cantonment Road.

Proceed and join Rabie proceed and turn left into Jean Avenue proceed and turn right into Hendrick Verwoed Avenue. Proceed and turn left into Embarkment road proceed and turn right into Gordon Hood and turn left into Heuwel Avenue proceed and turn right into Mike Crawford street proceed into Centurion taxi rank. RETURN ROUTE FROM CENTURION TO MAMELODI

Nellmapius to John Voster.

From Centurion main taxi rank proceed and turn right into South street proceed and turn right into Heuwel street proceed and turn left into John Voster proceed and turn left into Nellmapius road proceed straight pass R21 proceed and turn left into Delmas Road proceed and turn right into N1 north proceed and join N4 proceed and turn left into Water Meyer proceed and join Watloo Road proceed and turn right into Tsamaya Road, proceed and turn right into Denneboom main taxi rank.

7.1.1.8. DENNEBOOM STATION MAIN TAXI RANK (Origin), Ga-Kgapane (Duiwelskloof) (Destination) -

GPTSH(MATA)1939(1001MY1208Q810278267)DENNEBOOM /MAMELODI EAST TAXI RANK. GA-KGAPANE MAIN TAXI RANK FROM DENNEBOOM/MAMELODI EAST TAXI RANK, LOAD, TURN LEFT INTO TSAMAYA ROAD, PROCEED STRAIGHT AND JOIN STORMVOEL ROAD, TURN RIGHT INTO N1 NORTH, OFFRAMP INTO TZANEEN ROAD, PROCEED AND PASS PIETERSBURG, TURN RIGHT INTO SOLOMON DALE ROAD, PROCEED AND PASS MOEKETSI RAILWAY STATION, JOIN DUIWELKLOOF ROAD, TURN LEFT INTO MODJADJI DRIVE TURN LEFT INTO GA-KGAPANE MAIN TAXI RANK. OFF-LOAD AND LOAD. RETURN BACK SAME ROUTE TO DENNEBOOM /MAMELODI EAST TAXI RANK.

7.1.1.9. DENNEBOOM/MAMELODI EAST TAXI RANK (Origin), MARABASTAD VIA GEZINA/SOUTPAN/CHAMBELIN (Destination) - GPTSHMATA1903A4(1001MY1001IF00052052)FROM MAMELODI EAST TAXI RANK, LOAD, TURN LEFT INTO TSAMAYA ROAD, TURN RIGHT INTO CROSS ROAD, PROCEED INTO LEDWABA STREET, PROCEED INTO SIBANDA STREET, TURN RIGHT INTO TSAMAYA ROAD, PASS DENNEBOOM TAXI RANK, PROCEED TO STORMVEOL ROAD, TURN LEFT INTO SOUTPAN ROAD, PROCEED TO DR SALVAGE ROAD, PROCEED STRAIGHT INTO BLOED STREET, OFFLOAD AND LOAD, PROCEED AND TURN RIGHT INTO JERUSALEM STREET, PROCEED AND ENTER MARABASTAD MAIN TAXI RANK, OFFLOAD AND LOAD.

RETURN USING SAME ROUTE

7.1.1.1 DENNEBOOM/MAMELODI EAST TAXI RANK (Origin), MARABASTAD VIA GEZINA/SOUTPAN/CHAMBELIN (Destination) - GPTSHMATA1903A2(1001MY1001IF00052045)FROM DENNEBOOM TAXI RANK, TURN RIGHT INTO TSAMAYA ROAD, PROCEED TO STORMVOEL ROAD,PROCEED TO MICHAEL BRINK, TURN LEFT INTO CHAMBERLIAN ROAD, PROCEED TURN RIGHT INTO SOUTPAN ROAD,PROCEED TO BLOED STREET, OFFLOAD ONLY, TURN RIGHT INTO JERUSALEM STREET, PROCEED AND ENTER JERUSALEM TAXI RANK, OFFLOAD AND LOAD ALL THE WAY.

RETURN ROUTE:

FROM JERUSALEM TAXI RANK, LOAD, TURN RIGHT INTO BOOM STREET, PROCEED TO DR SALVAGE, PROCEED TO SOUTPAN ROAD, PROCEED AND TURN LEFT INTO SOUTPAN, PROCEED TO STORMVOEL, PROCEED TO MASAKHANE ROAD, PROCEED AND TURN RIGHT INTO ZASM STREET, TURN RIGHT INTO MASAKHANE STREET, PROCEED AND ENTER DENNEBOOM TAXI RANK, OFFLOAD AND LOAD ALL THE WAY

7.1.1.1 DENNEBOOM/MAMELODI EAST TAXI RANK (Origin), MARABASTAD VIA GEZINA/SOUTPAN/CHAMBELIN (Destination) - GPTSHMATA1903A3(1001MY1001IF00052051)FROM MAMELODI EAST TAXI RANK, LOAD, TURN LEFT INTO TSAMAYA ROAD, TURN RIGHT INTO CROSS ROAD, PROCEED INTO LEDWABA STREET, PROCEED INTO SIBANDA STREET, TURN RIGHT INTO TSAMAYA ROAD, PASS DENNEBOOM TAXI RANK, PROCEED TO STORMVEOL ROAD, PROCEED TO MICHAEL BRINK STREET, TURN LEFT INTO D.F. MALAN, TURN RIGHT INTO H.F VERWOED DRIVE, PROCEED AND TURN RIGHT INTO DR SALVAGE ROAD, PROCEED TURN LEFT INTO BLOED STREET, PROCEED TURN RIGHT INTO JERUSALEM STREET, PROCEED AND ENTER JERUSALEM TAXI RANK, OFFLOAD AND LOAD ALL THE WAY.

RETURN ROUTE:

FROM JERUSALEM TAXI RANK, LOAD, PROCEED TO BOOM STREET, PROCEED AND TURN LEFT INTO DR SALVAGE STREET, PROCEED AND TURN LEFT INTO VOORTREKKER ROAD, PROCEED TURN RIGHT INTO FREDERIKA STREET, PROCEED AND TURN RIGHT INTO FRATES STREET, PROCEED AND TURN LEFT INTO MICHAEL BRINK, PROCEED TO STORMVOEL ROAD, PROCEED AND TURN RIGHT INTO MASAKHANE ROAD, PROCEED INTO TSAMAYA ROAD, TURN LEFT INTO SIBANDA STREET, TURN RIGHT INTO LEDWABA STREET, PROCEED INTO CROSS ROAD, PROCEED AND TURN LEFT INTO TSAMAYA ROAD, PROCEED AND ENTER MAMELODI EAST TAXI RANK, OFFLOAD AND ALL THE WAY.

7.1.1.1 NELLMAPIUS TAXI RANK (Origin), MARABASTAD\JERUSELEM TAXI RANK (Destination) -GPTSHMATA1904(1000PO1001IF00052069)FROM NELLMAPIUS TOWNSHIP MAIN TAXI RANK, LOAD, PROCEED TO ALWYN STREET, TURN RIGHT INTO OLD PRETORIA STREET,TURN RIGHT INTO HANS STRYDOM, TURN RIGHT INTO N4 WEST,PROCEED TO PRETORIUS STREET, PROCEED AND TURN RIGHT INTO BOSMAN STREET,PROCEED TURN LEFT INTO BLOEDSTREET, PROCEED TURN RIGHT INTO JERUSALEM STREET, PROCEED AND ENTER JERUSALEM TAXI RANK, OFFLOAD AND LOAD.

RETURN ROUTE:

FROM JERUSALEM TAXI RANK, LOAD, PROCEED TO BOOM STREET, PROCEED AND TURN RIGHTY INTO ANDRIES STREET, PROCEED AND TUR NLEFT INTO SCHOEMAN STREET, PROCEED TO N2 EAST, PROCEED, TURN HANS STRYDOM STREET, PROCEED AN D TURN LEFT INTO OLD PRETORIA ROAD, PROCEED AND TURN ALWYN STREET, PROCEED AND ENTER NELLMAPIUS TOWN, OFFLAOD AND LOAD ALL THE WAY.

7.1.1.1 NELLMAPIUS MAIN TAXI RANK (Origin), BOSMAN STATION TAXI RANK (Destination) -

GPTSHMATA1906(1000PN10012)00052071)FROM NELLMAPIUS TAXI RANK, LOAD, PROCEED TO ALWYN STREET, TURN LEFT INTO LESEDI STREET, PROCEED TO OLD PRETORIA ROAD, TURN LEFT INTO SIMON VERMOTEN, PROCEED AND TURN RIGHT INTO N4, PROCEED TO PRETORIUS STREET, TURN LEFT INTO PAUL KRUGER STREET,TURN RIGHT INTO SCHIDING STREET,PROCEED TO BOSMAN STATION, OFFLOAD,

RETURN BY TURNING RIGHT INTO JACOB MAREE STREET, TURN RIGHT INTO SCHOEMAN STREET, BACK INTO N4 EAST, PROCEED TURN LEFT INTO SIMON VERMOTEN, PROCEED AND TURN RIGHT INTO OLD PRETORIA ROAD, PROCEED AND ENTER NELLMAPIUS TAXI RANK, OFFLOAD AND LOAD ALL THE WAY. 7.1.1.1 NELLMAPIUS MAIN TAXI RANK (Origin), PRETORIA BLOED STREET MAIN TAXI RANK (Destination) -GPTSHMATA1907(1000PN10010L00052072)FROM NELLMIPIUS TAXI RANK, LOAD, PROCEED INTO ALWYN STREET, TURN RIGHT INTO OLD PRETORIA ROAD, PROCEED AND TURN LEFT INTO WATERMEYER ROAD, PROCEED AND TURN RIGHT INTO N4 WEST, PROCEED TO PRETORIA STREET, PROCEED AND TURN RIGHT INTO BEATRICE STREET, PROCEEDAND TURN LEFT INTO DR SALVAGE ROAD, PROCEED TO BLOED STREET, OFFLOAD AND LOAD ALL THE WAY.

RETURN ROUTE:

FROM BLOED STREET, LOAD, TURN RIGHT INTO BOOM STREET, PROCEED AND TURN RIGHT INTO PRINSLOO STREET, PROCEED AND TURN RIGHT INOT PRINSLOO STREET, PROCEED AND TURN LEFT INTO WATERMEYER ROAD, PROCEED AND TURN RIGHT INTO PRETORIA ROAD, PROCEED AND TURN LEFT INTO ALWYN STREET, PROCEED AND ENTER NELLMAPIUS TAXI RANK, OFFLOAD AND LOAD ALL THE WAY.

7.1.1.1 NELLMAPIUS MAIN TAXI RANK (Origin), PRINSLOO TEMPORARY ALLOCATED TAXI RANK (Destination) -GPTSHMATA1905(1000PN1000LT00052070)FROM NELLMAPIUS MAIN TAXI RANK, LOAD, PROCEED TO ALWYN STREET, TURN RIGHT INTO OLD PRETORIA ROAD, PROCEED TO CHURCH STREET, PROCEED AND TUR NLEFT IJNTO PRINSLOO STREET, TURN RIGHT INTO PRETORIA STREET, PROCEED AND TURN RIGHT INTO VANDERWALT STREET, PROCEED TO BLOED TAXI RANK, OFFLOAD, PROCEED AND TURN RIGHT INTO BOOM STREET, PROCEED INTO PRINSLOO STREET, AND ENTER PRINSLOO STREET TEMPORARY RANK, OFFLOAD AND LOAD ALL THE WAY.

RETURN ROUTE:

FROM PRINSLOO STREET TEMPORARY TAXI RANK, LOAD, PROCEED AND TURN LEFT INTO CHURCH STREET, PROCEED TO OLD PRETORIA ROAD, PROCEED AND TURN LEFT INTO ALWYN STREET, AND ENTER NELLMAPIUS TAXI RANK, OFFLOAD AND LOAD ALL THE WAY.

7.1.1.1 NELLMAPIUS MAIN TAXI RANK (Origin), PRETORIA BLOED STREET MAIN TAXI RANK (Destination) -GPTSHMATA1907A1(1000PN10010L00052073)FROM NELLMIPIUS TAXI RANK, LOAD, PROCEED ALWYN STREET, TURN RIGHT INTO OLD PRETORIA ROAD, PROCEED TRURN RIGHT INTO SILVERTON OAKLAND ROAD, PROCEED TO STORMVOEL ROAD, PROCEED TO MICHAEL BRINK ROAD, PROCEED AND TURN LEFT INTO H.F. VERWOED DRIVE, PROCEED AND TURN RIGHT INTO DOCTOR SAVAGE ROAD, PROCEDD TO BLOED STREET RANK OFFLOAD AND LOAD ALL THE WAY.

RETURN ROUTE:

FROM BLOED STREET TAXI RANK, TURN RIGHT INTO BOOM STREET, PROCEED TO DR SALVAGE ROAD, TURN LEFT INOT VOORTREKKER ROAD, PROCEED TURN RIGHT INTO FREDERIKA STREET, PROCEED AND TURN RIGHT INTO FRATES DRIVE, TURN LEFT INTO MICHAEL BRINK STREET, PROCEED TO STORMVOEL ROAD, PROCEED AND TURN RIGHT INTO SILVERTON AUCKLAND ROAD, PROCEED AND TURN RIGHT INTO PRETORIA ROAD, PROCEED AND TURN LEFT INTO ALWYN ROAD, PROCEED AND ENTER NELLMAPIUS TAXI RANK, OFFLOAD AND LOAD ALL THE WAY.

- 7.1.1.1 DENNEBOOM STATION MAIN TAXI RANK (Origin), LION BRIDGE\MOTIMALENYORA\EXT 4 TEMPORARY ALLOCATED TAXI RANK (Destination) - GPTSHMATA1910(1001MY1001MY00052076)FROM DENNEBOOM STATION MAIN TAXI RANK .TURN RIGHT INTO TSAMAYA ROAD PROCEED AND TURN RIGHT INTO PHIRI STREET PROCEED TURN LEFT INTO HINTER LAND DRIVE PROCEED AND TURN LEFT INTO BROADWAY DRIVE ,PROCEED AND JOIN PHATUDI STREET,PROCEED TURN LEFT INTO TSAMAYA ROAD ,PROCEED NAD TURN LEFT INTO THE DENNEBOOM MAIN TAXI RANK.DROP OFF AND LOAD.
- 7.1.1.1 DENNEBOOM STATION MAIN TAXI RANK (Origin), BUFFERZONE/IKAGENG/PHOMOLONG/MAMELODI EXTENSION 6 TEMPORARY ALLOCATED TAXI RANK (Destination) -GPTSHMATA1908(1001MY1000GX00052074)FROM DENNEBOOM STATION MAIN TAXI RANK, LOAD, TURN RIGHT INTO TSAMAYA ROAD PROCEED INTO SERAPENG STREET, PASS MAMELODI DAY HOSPITAL PROCEED ,TURN LEFT INTO MOTIMALENYORA STREET, DROP OFF AND LOAD,PROCEED AND TURN RIGHT INTO POLOMETSI STREET, DROP OFF AND LOAD,TURN RIGHT INTO MOLOKOLOKO STREET DROP OFF AND LOAD ,PROCEED TURN RIGHT INTO HINTER LAND DRIVE,PROCEED AND PASS HANS STRYDOM ROAD, DROP OFF AND LOAD,PROCEED AND CHANGE INTO MOHWELERENG STREET PROCEED UP TO HANS STRYDOM ROAD DROP OFF AND LOAD.

RETURN BACK USING THE SAME ROUTES LOAD.

7.1.1.1 DENNEBOOM STATION MAIN TAXI RANK (Origin), SHELL GARAGE\PHOMOLONG\EXT 6 TEMPORARY ALLOCATED TAXI RANK (Destination) - GPTSHMATA1909(1001MY1000GX00052075)FROM DENNEBOOM STATION MAIN TAXI RANK, LOAD, TURN RIGHT INTO TSAMAYA ROAD PROCEED AND TURN RIGHT INTO HINTER LAND DRIVE PROCEED AND PASS HANS STRYDOM ROAD, DROP OFF AND LOAD,PROCEED AND CHANGE INTO

MOHWELERENG STREET PROCEED UP TO HANS STRYDOM ROAD DROP OFF AND LOAD.

RETURN1:

FROM MAHWELERENG TURN LEFT INTO HANS STRYDOM ROAD, PROCEED TURN RIGHT INTO HINTER LAND DRIVE, PROCEED TURN LEFT INTO TSAMAYA ROAD PROCEED TURN LEFT INTO DENNEBOOM MAIN TAXI RANK, DROP OFF AND LOAD.

7.1.1.2 DENNEBOOM STATION MAIN TAXI RANK (Origin), PHASE 5\RDP\LUSAKA\EXT1\EXT 5 TEMPORARY ALLOACTED TAXI RANK (Destination) - GPTSHMATA1911(1001MY1205RN00052079)FROM DENNEBOOM STATION MAIN TAXI RANK .TURN RIGHT INTO TSAMAYA ROAD PROCEED AND TURN RIGHT INTO SHILOBANE STREET DROP OFF AND LOAD,PROCEED TURN LEFT INTO HANS STRYDOM ROAD,PROCEED AND TURN RIGHT INTO HECTOR PIETERSON DRIVE DROP OFF AND LOAD.

RETURN BACK USING THE SAME ROUTES.

7.1.1.2 DENNEBOOM STATION MAIN TAXI RANK (Origin), SANDS\MASEKO TEMPORARY ALLOCATED TAXI RANK (Destination) - GPTSHMATA1913(1001MY138EEQ00052086)FROM DENNEBOOM STATION MAIN TAXI RANK .TURN RIGHT INTO TSAMAYA ROAD PROCEED AND TURN LEFT INTO DR REBEIRO DRIVE, TURN RIGHT INTO SHABANGU STREET, AND PROCEED PASS MASEKO SHOPPING CENTRE, PROCEED AND JOIN TSOMO STREET, TURN LEFT INTO SIBANDA STREET, DROP OFF AND LOAD PROCEED TO WATERKLOOF STREET.THEN JOIN TSAMAYA ROAD, DROP OFF AND LOAD, THE PROCEED TO DENNEBOOM STATION MAIN TAXI RANK,

RETURN BACK USING THE SAME ROUTES.

7.1.1.2 DENNEBOOM STATION MAIN TAXI RANK (Origin), SANDS\KUBONE TEMPORARY ALLOCATED TAXI RANK (Destination) - GPTSHMATA1914(1001MY138AP600052094)FROM DENNEBOOM STATION MAIN TAXI RANK .TURN LEFT INTO TSAMAYA ROAD ,TURN RIGHT INTO MAKHUBELA STREET,DROP OFF AND LOAD ,JOIN KUBONE STREET,PROCEED INTO H.M PITJE STREET,TURN LEFT INTO TSOMO STREET DROP OFF AND LOAD,PROCEED TO BALEBOGENG CENTRE,DROP OFF AND LOAD.

RETURN BACK USING THE SAME ROUTES.

- 7.1.1.2 DENNEBOOM STATION MAIN TAXI RANK (Origin), MAHUBE\EXT10\EXT17 TEMPORARY ALLOCATED TAXI RANK (Destination) - GPTSHMATA1912(1001MY1000NP00052081)FROM DENNEBOOM STATION MAIN TAXI RANK .TURN RIGHT INTO TSAMAYA ROAD PROCEED AND TURN RIGHT INTO MALULEKE STREET, JOIN HANS STRYDOM,TURN LEFT IN TSAMAYA ROAD PROCEED AND TURN LEFT INTO DENNEBOOM STATION MAIN TAXI RANK.
- 7.1.1.2 DENNEBOOM STATION MAIN TAXI RANK (Origin), NEW ROAD\B3 TEMPORARY ALLOCATED TAXI RANK (Destination) - GPTSHMATA1915(1001MY13743Y00052095)FROM DENNEBOOM STATION MAIN TAXI RANK LOAD, TURN LEFT INTO TSAMAYA ROAD, TURN RIGHT INTO MAKHUBELA STREET, DROP OFF AND LOAD, TURN LEFT INTO SHABANGU STREET, DROP OFF AND LOAD, TURN RIGHT INTO SIBANDA STREET, DROP OFF AND LOAD, PROCEED AND TURN RIGHT INTO MASEHLE STREET, DROP OFF AND LOAD, TURN RIGHT INTO KUBONE STREET, DROP OFF AND LOAD,

RETURN

FROM KUBONE STREET, PROCEED INTO MAKHUBELA STREET, DROP OFF AND LOAD, PROCEED AND TURN LEFT INTO TSAMAYA ROAD, DROP OFF AND LOAD, TURN RIGHT INTO DENNEBOOM STATION MAIN TAXI RANK.DROP OFF AND LOAD.

7.1.1.2 DENNEBOOM/MAMELODI EAST TAXI RANK (Origin), ERASMUS KLOOF TAXI RANK (Destination) -GPTSHMATA1919(1001MY10011Q00052099)FROM DENNEBOOM/MAMELODI EAST TAXI RANK LOAD, PROCEED INTO MASAKHANE ROAD, TURN LEFT INTO SIMON VER MOOTEN ROAD DROP OFF AND LOAD, PROCEED STRAIGHT AND TURN LEFT INTO LYNWOOD ROAD DROP OFF AND LOAD, TURN RIGHT INTO HANS STRYDOM ROAD DROP OFF AND LOAD, PROCEED AND TURN LEFT INTO DELFY STREET DROP OFF AND LOAD, PROCEED AND TURN RIGHT INTO RUBEN STEIN ROAD DROP OFF AND LOAD, PROCEED STRAIGHT INTO ERASMUS KLOOF TAXI RANK DROP OFF AND LOAD.

RETURN BACK THE SAME ROUTE, AND DROPPING OFF AND LOAD.

7.1.1.2 DENNEBOOM/MAMELODI EAST TAXI RANK (Origin), WATERKLOOF VIA HYPERAMA (INFORMALTAXI RANK) 180

(Destination) - GPTSHMATA1917(1001MY1205O400052097)FROM DENNEBOOM/MAMELODI EAST TAXI RANK LOAD, PROCEED INTO MASAKHANE ROAD, DROP OFF AND LOAD PROCEED AND JOIN WATLOO ROAD, DROP OFF AND LOAD, PROCEED AND JOIN WATER MEYER STREET, DROP OFF AND LOAD, TURN LEFT INTO GLENWOOD ROAD, DROP OFF AND LOAD PROCEED AND TURN RIGHT INTO INGERSOL ROAD DROP OFF AND LOAD, PROCEED AND JOIN LOIS AVENUE DROP OFF AND LOAD, PROCEED STRAIGHT AND TURN RIGHT INTO HYPERAMA SHOPPING CENTRE DROP OFF AND LOAD.

RETURN BACK THE SAME ROUTE TO DENNEBOOM/ MAMELODI EAST TAXI RANK DROP OFF AND LOAD.

7.1.1.2 DENNEBOOM/MAMELODI EAST TAXI RANK (Origin), WATERKLOOF VIA LYNWOOD ROAD (BROOKLYN SHOPPING CENTRE) (Destination) - GPTSHMATA1918(1001MY1205O400052098)FROM DENNEBOOM/MAMELODI EAST TAXI RANK LOAD, PROCEED INTO MASAKHANE ROAD, PROCEED AND JOIN WATLOO ROAD, PROCEED AND JOIN WATER MEYER ROAD DROP OFF AND LOAD, PROCEED AND JOIN LYNBURG STREET DROP OFF AND LOAD, PROCEED AND TURN LEFT INTO GLENWOOD ROAD DROP OFF AND LOAD, TURN RIGHT INTO LYNWOOD ROAD DROP OFF AND LOAD, PROCEED STRAIGHT AND TURN LEFT INTO DUNCAN ROAD DROP OFF AND LOAD, TURN LEFT INTO CROWN STREET DROP OFF AND LOAD, PROCEED AND TURN RIGHT INTO BROOKLYN SHOPPING CENTRE DROP OFF AND LOAD.

RETURN BACK THE SAME ROUTE, DROP OFF AND LOAD.

7.1.1.2 DENNEBOOM/MAMELODI EAST TAXI RANK (Origin), SILVERLAKE TEMORARY ALLOCATED TAXI RANK (Destination) - GPTSHMATA1920(1001MY1000MM00052112)FROM DENNEBOOM/MAMELODI EAST TAXI RANK LOAD, PROCEED AND JOIN MASAKHANE ROAD, PROCEED AND JOIN SIMON VER MOOTEN ROAD DROP OFF AND LOAD, PROCEED AND TURN LEFT INTO LYNWOOD ROAD DROP OFF AND LOAD, PROCEED AND PASS HANSDRIJDOM ROAD, PROCEED STRAIGHT INTO SILVERLAKE TEMPORARY ALLOCATED TAXI RANK DROP OFF AND LOAD.

RETURN

FROM SILVERLAKE TEMPORARY ALLOCATED TAXI RANK LOAD, PROCEED AND JOIN LYNWOOD ROAD, PROCEED STRAIGHT AND TURN RIGHT INTO SIMON VER MOOTEN ROAD DROP OFF AND LOAD, PROCEED AND JOIN ZASAM STREET DROP OFF AND LOAD, PROCEED AND TURN RIGHT INTO MASAKHANE ROAD, PROCEED INTO DENNEBOOM/MAMELODI EAST TAXI RANK.

7.1.1.2 DENNEBOOM/MAMELODI EAST TAXI RANK (Origin), SILVERLAKE TEMORARY ALLOCATED TAXI RANK (Destination) - GPTSHMATA1920A1(1001MY1000MM00052113)FROM DENNEBOOM/MAMELODI EAST TAXI RANK LOAD, PROCEED INTO MASAKHANE ROAD, PROCEED AND JOIN SIMON VER MOOTEN ROAD DROP OFF AND LOAD, PROCEED AND TURN LEFT INTO OLD PRETORIA ROAD DROP OFF AND LOAD, PROCEED AND TURN RIGHT INTO LIBERTAS ROAD DROP OFF AND LOAD, PROCEED AND TURN LEFT INTO STELLENBERG ROAD DROP OFF AND LOAD, PROCEED AND PASS HANSDRIJDOM ROAD, PROCEED INTO TRADE CENTRE DROP OFF AND LOAD.

RETURN BACK THE SAME ROUTE, DROP OFF AND LOAD.

7.1.1.3 DENNEBOOM/MAMELODI EAST TAXI RANK (Origin), CONSTANTIA PARK TEMPORARY ALLOCATED TAXI RANK (Destination) - GPTSHMATA1921(1001MY1205OE00052114)FROM DENNEBOOM/MAMELODI EAST TAXI RANK LOAD, PROCEED AND JOIN MASAKHANE ROAD, PROCEED AND JOIN SIMON VER MOOTEN ROAD DROP OFF AND LOAD, PROCEED AND TURN RIGHT INTO LYNWOOD ROAD DROP OFF AND LOAD, PROCEED AND TURN LEFT INTO GENERAL LOUIS BOTHA AVENUE DROP OFF AND LOAD, PROCEED STRAIGHT AND TURN LEFT INTO ATTER BURY ROAD DROP OFF AND LOAD, PROCEED TURN RIGHT INTO WINDSOR DRIVE DROP OFF AND LOAD, PROCEED AND TURN RIGHT INTO JAQUELINE STREET DROP OFF AND LOAD, PROCEED TURN LEFT INTO SERENE STREET DROP OFF AND LOAD, PROCEED AND TURN LEFT INTO SERENE STREET DROP OFF AND LOAD, PROCEED AND TURN LEFT INTO ISIE SMUTS STREET DROP OFF AND LOAD, PROCEED AND TURN LEFT INTO DUVERNOY STREET DROP OFF AND LOAD, PROCEED STRAIGHT INTO CONSTANTIA PARK TEMPORARY ALLOCATED TAXI RANK DROP OFF AND LOAD.

RETURN BACK THE SAME ROUTE, DROP OFF AND LOAD.

7.1.1.3 DENNEBOOM/MAMELODI EAST TAXI RANK (Origin), ELARDUSPARK VIA MORELETA PARK TEMPORARY ALLOCATED TAXI RANK (Destination) - GPTSHMATA1922(1001MY1205MT00052115)FROM DENNEBOOM/MAMELODI EAST TAXI RANK LOAD, PROCEED AND JOIN MASAKHANE ROAD, PROCEED AND JOIN WATLOO ROAD, PROCEED AND JOIN WATER MEYER STREET DROP OFF AND LOAD, PROCEED AND TURN RIGHT INTO CUSSONIA STREET DROP OFF AND LOAD, PROCEED AND TURN LEFT INTO MEIRING NAUDE STREET DROP OFF AND LOAD, PROCEED AND CROSS LYNWOOD ROAD, PROCEED STRAIGHT INTO N1 SOUTH, PROCEED STRIAGHT AND TURN LEFT INTO DELMAS OFF RAMP, TURN RIGHT INTO ELARDUS PARK SHOPPING CENTRE DROP OFF AND LOAD.

RETURN BACK THE SAME ROUTE, DROP OFF AND LOAD.

7.1.1.3 DENNEBOOM/MAMELODI EAST TAXI RANK (Origin), MARABASTAD VIA GEZINA/SOUTPAN/CHAMBELIN (Destination) - GPTSHMATA1903A1(1001MY1001IF00052044)FROM DENNEBOOM TAXI RANK, LOAD, TURN LEFT INTO TSAMAYA ROAD, PROCEED TO STORMVOEL, PROCEED AND TURN LEFT INTO SOUTPAN ROAD, PROCEED TO BLOED STREET, OFFLOAD ONLY, TURN RIGHT INTO JERUSALEM STREET, PROCEED AND ENTER JERUSALEM TAXI RANK, OFFLOAD AND LOAD ALL THE WAY.

RETURN ROUTE:

FROM JERUSALEM TAXI RANK, LOAD, TURN RIGHT INTO BOOM STREET, PROCEED TO DR SALVAGE, PROCEED TO SOUTPAN ROAD, PROCEED AND TURN LEFT INTO SOUTPAN, PROCEED INTO MICHAEL BRINK, PROCEED TO STORMVOEL, PROCEED TO MASAKHANE ROAD, PROCEED AND TURN RIGHT INTO ZASM STREET, TURN RIGHT INTO MASAKHANE STREET, PROCEED AND ENTER DENNEBOOM TAXI RANK, OFFLOAD AND LOAD ALL THE WAY.

7.1.1.3 DENNEBOOM/MAMELODI EAST TAXI RANK (Origin), MARABASTAD VIA GEZINA/SOUTPAN/CHAMBELIN (Destination) - GPTSHMATA1903(1001MY1001IF00052042)(A)

FROM DENNEBOOM TAXI RANK, LOAD, TURN LEFT INTO TSAMAYA ROAD, PROCEED TO STORMVEOL ROAD, PROCEED TO MICHAEL BRINK STREET, TURN LEFT INTO D.F. MALAN, TURN RIGHT INTO H.F VERWOED DRIVE, PROCEED AND TURN RIGHT INTO DR SALVAGE ROAD, PROCEED TURN LEFT INTO BLOED STREET, PROCEED TURN RIGHT INTO JERUSALEM STREET, PROCEED AND ENTER JERUSALEM TAXI RANK, OFFLOAD AND LOAD ALL THE WAY.

RETURN ROUTE:

FROM JERUSALEM TAXI RANK, LOAD, PROCEED TO BOOM STREET, PROCEED AND TURN LEFT INTO DR SALVAGE STREET, PROCEED AND TURN LEFT INTO VOORTREKKER ROAD, PROCEED TURN RIGHT INTO FREDERIKA STREET, PROCEED AND STURN RIGHT INTO FRATES STREET, PROCED AND TURN LEFT INTO MICHAEL BRIK, PROCEED TO STORMVOEL ROAD, PROCEED AND TURN RIGHT INTO MASAKHANE ROAD, PROCEED AND TURN RIGHT INTO ZASM STREET, TURN RIGHT INTO MASAKHANE STREET, PROCEED AND ENTER DENNEBOOM TAXI RANK, OFFLOAD AND LOAD ALL THE WAY.

7.1.1.3 DENNEBOOM\MAMELODI MAIN TAXI RANK (Origin), PRETORIA CBD (Destination) -GPTSHMATA1901A1(1001MY1001OL00052038)ALTERNATIVE 1. FROM DENNEBOOM STATION MAIN TAXI RANK, PROCEED AND JOIN PRETORIUS STREET, COLBAYN, PROCEED AND TURN LEFT INTO HEMILTON ROAD, TURN RIGHT IN EASLYN STREET, PROCEED TO SUNNYSIDE, JOIN SKINNER STREET, TURN RIGHT VAN DER WALT STRET, PROCEED INTO BLOED STREET, PROCEED TO BLOED STREET MAIN TAXI RANK, OFFLOAD ONLY,

RETURN ROUTE:

FROM BLOED STREET MAIN TAXI RANK, TURN RIGHT INTO BOOM STREET, TURN RIGHT INTO PRINSLOO STREET, LOAD, PROCEED AND TURN LEFT INTO SCHOEMAN STREET, PROCEED STRAIGHT INTO N4 EAST, TURN LEFT INTO WATERMEYER STREET, PROCEED STRAIGHT INTO WATLOO ROAD, PROCEED AND TURN LEFT INTO ZASM STREET, PROCEED AND TURN RIGHT INTO MASAKHANE STREET, PROCEED AND ENTER DENNEBOOM STATION MAIN TAXI RANK. OFFLOAD AND LOAD.

7.1.1.3 DENNEBOOM STATION MAIN TAXI RANK (Origin), BOSMAN STATION TAXI RANK (Destination) -GPTSHMATA1902(1001MY1001K100052041)FROM DENNEBOOM STATION MAIN TAXI RANK, LOAD, PROCEED STRAIGHT INTO MASAKHANE ROAD, PROCEED STRAIGHT INTO WATLOO ROAD, PROCEED STRAIGHT INTO WATERMEYER ROAD, PROCEED AND TURN RIGHT INTO N4 WEST, PROCEED STRAIGHT INTO PRETORIUS STREET, PROCEED AND TURN LEFT INTO GORDON ROAD, LOAD AND OFFLOAD, PROCEED AND TURN RIGHT INTO DUNCAN STREET, OFFLOAD ONLY, PROCEED AND TURN RIGHT INTO LYNWOOD ROAD, LOAD AND OFFLOAD, PROCEED AND TURN RIGHT INTO PARK STREET, OFFLOAD, PROCEED AND PASS LOFTUS STADIUM, PROCEED AND TURN LEFT INTO ANDRIES STREET OFFLOAD PROCEED AND TURN RIGHT INTO BOSMAN STATION MAIN TAXI RANK, LOAD AND OFFLOAD.

RETURN USING SAME ROUTE:

7.1.1.3 DENNEBOOM STATION MAIN TAXI RANK (Origin), PRETORIA BLOED STREET MAIN TAXI RANK (Destination) -GPTSHMATA1901(1001MY1001OL00052037)FROM DENNEBOOM/MAMELODI EAST TAXI RANK, LOAD, TURN LEFT INTO TSAMAYA ROAD,PROCEED TO WATLOO ROAD, TURN RIGHT INTO OLD PRETORIA ROAD, PROCEED INTO CHURCH STREET, PROCEED AND TURN LEFT INTO PRINSLOO STREET,TURN RIGHT INTO PRETORIUS STREET, TURN RIGHT INTO VANDER WALT STREET, PROCEED AND TURN RIGHT INTO BLOED STREET TAXI RANK, OFFLOAD AND LOAD. OFFLOAD AND LOAD ALL THE WAY.

RETURN ROUTE:

FROM BLOED STREET MAIN TAXI RANK, LOAD, TURN RIGHT INTO PRINSLOO STREET, PROCEED AND TURN LEFT INTO VERMELEUN STREET, PROCEED INTO CHURCH STREET, PROCEED TO OLD PRETORIA ROAD,

PROCEED AND TURN LEFT INTO WATLOO ROAD, TURN INTO ZASM STREET, TURN INTO MASAKHANE ROAD, PROCEED AND ENTER DENNEBOOM/ MAMELODI EAST TAXI RANK, OFFLOAD AND LOAD ALL THE WAY.

7.1.1.3 DENNEBOOM/MAMELODI EAST TAXI RANK (Origin), WOODLOANDS/MORELETA EAST TEMPORARY ALLOCATED TAXI RANK (Destination) - GPTSHMATA1923(1001MY1205MW00052116)FROM DENNEBOOM/MAMELODI EAST TAXI RANK LOAD, PROCEED AND JOIN MASAKHANE ROAD, TURN LEFT INTO SIMON VER MOOTEN ROAD DROP OFF AND LOAD, PROCEED AND TURN LEFT INTO OLD PRETORIA ROAD DROP OFF AND LOAD, PROCEED TURN RIGHT INTO LIBERTAS ROAD DROP OFF AND LOAD, PROCEED TURN LEFT INTO STELLENBERG AVENUE DROP OFF AND LOAD, PROCEED AND TURN LEFT INTO OLYMPUS DRIVE DROP OFF AND LOAD, PROCEED AND TURN LEFT INTO OLYMPUS DRIVE DROP OFF AND LOAD, PROCEED AND JOIN DEVILLE BOIS MARVIL DRIVE DROP OFF AND LOAD, PROCEED AND PROCEED AND TURN LEFT INTO OLYMPUS DRIVE DROP OFF AND LOAD, PROCEED AND JOIN DEVILLE BOIS MARVIL DRIVE DROP OFF AND LOAD, PROCEED STRAIGHT UPTO OLIVEWOOD CENTRE DROP OFF AND LOAD, PROCEED STRAIGHT UPTO OLIVEWOOD CENTRE DROP OFF AND LOAD, PROCEED STRAIGHT UPTO OLIVEWOOD CENTRE

RETURN BACK THE SAME ROUTE, DROP OFF AND LOAD.

7.1.1.3 DENNEBOOM/MAMELODI EAST TAXI RANK (Origin), ONBEKEND/WELBEKEND TEMPORARY ALLOCATED TAXI RANK (Destination) - GPTSHMATA1924(1001MY1205UD00052118)FROM DENNEBOOM/MAMELODI EAST TAXI RANK LOAD, PROCEED AND JOIN MASAKHANE ROAD, PROCEED AND JOIN SIMON VER MOOTEN ROAD DROP OFF AND LOAD, PROCEED AND TURN LEFT INTO LYWOOD ROAD DROP OFF AND LOAD, PROCEED AND TURN RIGHT INTO HANS STRYDOM ROAD DROP OFF AND LOAD, PROCEED AND TURN LEFT INTO GARSFONTEIN ROAD DROP OFF AND LOAD, PROCEED AND PASS PRETORIA EAST HOSPITAL DROP OFF AND LOAD, PASS WOODLANDS BOULEVARD, MOOIKLOOF, RIETFONTIEN, GROOTFONTEIN, TIERPOORT, PROCEED AND TURN LEFT INTO R25 TO BRONKHORSPRUIT, PROCEED AND TURN LEFT INTO M6(LYNWOOD ROAD) DROP OFF AND LOAD.

RETURN BACK THE SAME ROUTE, DROP OFF AND LOAD.

7.1.1.3 DENNEBOOM/MAMELODI EAST TAXI RANK (Origin), BROOKLYN TAXI RANK (Destination) -GPTSHMATA1925(1001MY1000L300052119)FROM DENNEBOOM/MAMELODI EAST TAXI RANK LOAD, PROCEED AND JOIN MASAKHANE ROAD, PROCEED AND JOIN SIMON VER MOOTEN ROAD DROP OFF AND LOAD, PROCEED AND TURN RIGHT INTO N4, TO PRETORIA, PROCEED AND TURN LEFT INTO GORDON ROAD DROP OFF AND LOAD, PROCEED AND JOIN DUNCAN ROAD DROP OFF AND LOAD, PROCEED UPTO BROOKLYN SHOPPING CENTRE TAXI RANK DROP OFF AND LOAD.

RETURN ROUTE:

FROM BROOKLYN SHOPPING CENTRE TAXI RANK LOAD, PROCEED INTO DUNCAN STREET, PROCEED AND TURN RIGHT INTO LYNWOOD ROAD DROP OFF AND LOAD, PROCEED AND TURN LEFT INTO LYNBURN ROAD DROP OFF AND LOAD, PROCEED TURN RIGHT INTO WATER MEYER STREET DROP OFF AND LOAD, PROCEED AND JOIN WATLOO ROAD, TURN LEFT INTO ZASM ROAD, PROCEED STRAIGHT INTO DENNEBOOM/MAMELODI EAST TAXI RANK.

7.1.1.4 DENNEBOOM/MAMELODI EAST TAXI RANK (Origin), CENTURION TAXI RANK (Destination) -GPTSHMATA1926(1001MY1001KT00052120)FROM DENNEBOOM/MAMELODI EAST MAIN TAXI RANK, LOAD, PROCEED INTO MASAKHANE ROAD, PROCEED INTO WATLOO ROAD, PROCEED INTO WATERMEYER ROAD, PROCEED AND TURN RIGHT INTO N4 WEST, PROCEED ANDD TURN LEFT INTO N1 SOUTH, PROCEED AND OFFRAMP LEFT INTO JOHN VOSTER DRIVE, PROCEED AND TURN RIGHT INTO LENCHEN AVENUE, TURN LEFT INTO SOUTH STREET, TURN LEFT INTO CENTURION MAIN TAXI RANK, OFFLOAD AND LOAD.

RETURN TRIP.

FROM CENTURION MAIN TAXI RANK, LOAD, TURN RIGHT INTO SOUTH STREET, PROCEED AND TURN RIGHT INTO HEUEEL STREET, PROCEED AND TURN LEFT INTO JOHN VOSTER DRIVE, PROCEED AND TURN LEFT INTO N1 NORTH, PROCEED AND TURN LEFT INTO N4 EAST, PROCEED AND TURN LEFT INTO WATERMEYER ROAD, PROCEED AINTO WATLOO ROAD, TURN LEFT INTO ZASM STREET, PROCEED AND TURN RIGHT INTO MASAKHANE ROAD, PROCEED AND ENTER DENNEBOOM STATION MAIN TAXI RANK, OFFLOAD AND LOAD,

7.1.1.4 DENNEBOOM/MAMELODI EAST TAXI RANK (Origin), MIDRAND/ALEXANDRA/SANDTON CITY (Destination) -GPTSHMATA1927(1001MY1001KO10052121)FROM DENNEBOOM/MAMELODI EAST MAIN TAXI RANK, LOAD, PROCEED INTO MASAKHANE ROAD, PROCEED INTO WATLOO ROAD, PROCEED STRAIGHT INTO WATERMEYER ROAD, PROCEED AND TURN RIGHT INTO N4 WEST, PROCEED AND TURN LEFT N1 SOUTH, PROCEED AND PASS CENTURION, PROCEED TURN LEFT INTO OLD JOHANNESBURG ROAD, PROCEED AND TURN RIGHT INTO BRAKFONTEIN ROAD, PROCEED AND TURN LEFT INTO OLD JOHANNESBURG ROAD, PROCEED AND TURN RIGHT INTO R562 WEST, TURN LEFT INTO NOORDWYK LEYER ROAD, PLROCEED AND TURN LEFT INTO VODACOM BOULEVARD, OFFLOAD ONLY, TURN BACK INTO BOULEVARD ROAD, PROCEED

AND TURN LEFT INTO NOORDWYK LEYER ROAD, PROCEED AND TURN LEFT INTO NEW ROAD AVENUE, PROCEED AND TURN RIGHT INTO OLD PRETORIA MAIN ROAD, PROCEED AND TURN LEFT INTO SUID STREET, PROCEED INTO MIDRAND TAXI RANK, OFFLOAD ONLY, TURN RIGHT INTO SUID STREET, TURN LEFT INTO OLD PRETORIA MAIN ROAD, PROCEED AND TURN RIGHT INTO ALLENDALE ROAD, TURN LEFT MI SOUTH, PROCEED AND OFFRAMP LEFT INTO WOODMEAD ROAD, PROCEED AND TURN LEFT INTO WOODMEAD DRIVE, PROCEED AND TURN RIGHT INTO PRETORIA MAIN ROAD, PROCEED AND TURN LEFT INTO WATT AVENUE, PROCEED AND TURN RIGHT INTO PRETORIA MAIN ROAD, PROCEED AND TURN LEFT INTO WATT AVENUE, PROCEED AND TURN LEFT INTO THIRD AVENUE, PROCEED INTO ALEXANDER MAIN TAXI RANK, OFFLOAD ONLY, PROCEED AND TURN RIGHT INTO THIRD AVENUE, PROCEED AND TURN LEFT INTO OLD PRETORIA MAIN ROAD, PROCEED AND TURN RIGHT INTO M85 (ARTRIGHT DRIVE), PROCEED AND TURN LEFT INTO KATHERINE AVENUE, TURN RIGHT SANDTON CITY MAIN TAXI RANK, OFFLOAD AND LOAD.

RETURN BACK USING SAME ROUTE.

7.1.1.4 DENNEBOOM/MAMELODI EAST TAXI RANK (Origin), HAMMANSKRAAL/KOPANONG MAIN TAXI RANK (Destination) - GPTSHMATA1928(1001MY1001N100052122)FROM DENNEBOOM STATION MAIN TAXI RANK, LOAD, TURN LEFT INTO TSAMAYA ROAD, PROCEED STRAIGHT INTO STORMVOEL STREET, PROCEED AND TURN RIGHT INTO N1 NORTH, PROCEED TURN LEFT AT WALLMANSTHAL OFF RAMP, TURN RIGHT INTO R101 NORTH, PROCEED AND CROSS DOUGLAS ROAD, PROCEED AND TURN LEFT INTO HAMMANSKRAAL/KOPANONG MAIN TAXI RANK.

FROM HAMMANSKRAAL KOPANONG MAIN TAXI RANK, LOAD, TURN RIGHT INTO HERMAN STREET, TURN RIGHT INTO R101, TURN LEFT TOWARDS WALLMANSTHAL ROAD, PROCEED AND TURN RIGHT INTO N1 SOUTH, PROCEED AND TURN LEFT INTO STORMVOEL/MAMELODI OFF RAMP, PROCEED AND TURN LEFT STORMVOEL ROAD, PROCEED AND TURN RIGHT INTO MASAKHANE ROAD, TURN RIGHT INTO ZASM STREET, PROCEE INTO DENNEBOOM MAIN TAXI RANK. OFFLOAD AND LOAD

7.1.1.4 DENNEBOOM STATION MAIN TAXI RANK (Origin), EKANGALA TEMPORARY ALLOCATED TAXI RANK (Destination) - GPTSHMATA1929(1001MY1201D410052123)FROM DENNEBOOM STATION LOAD, TURN RIGHT INTO TSAMAYA ROAD, PROCEED AND TURN LEFT INTO BAVIAAN ROAD,PROCEED AND RIGHT INTO CULLINAN ROAD, PROCEED AND PASS CULLINAN SHOPPING CENTRE, PROCEED AND TURN LEFT INTO BRONKORSPRUIT ROAD, PROCEED AND TURN RIGHT INTO EKANGALA TAXI RANK, OFFLOAD AND LOAD.

RETURN SAME ROUTE

7.1.1.4 DENNEBOOM/MAMELODI EAST TAXI RANK (Origin), WONDERBOOM STATION/WONDERPARK/ROSSLYN (Destination) - GPTSHMATA1931(1001MY1000N800052124)FROM DENNEBOOM/MAMELODI EAST TAXI RANK LOAD, INTO TSAMAYA ROAD PROCEED AND JOIN STORMVOEL PROCEED TURN RIGHT INTO N1 TO PIETERSBURG PROCEED TURN LEFT INTO ZAMBESI DRIVE PROCEED PASS KOLONADE, SINOVILLE PROCEED AND TURN RIGHT INTO LAVENDER ROAD, TURN LEFT INTO ONDERSTEPOORT ROAD TURN LEFT INTO M1 TO PRETORIA PROCEED UPTO WONDERBOOM STATION DROP OFF AND LOAD, TURN RIGHT INTO RACHEL DE BEER STREET PROCEED PASS THERESA PARK DROP OFF, PROCEED ON RACHEL DE BEER, PROCEED AND JOIN BRITS ROAD, CROSS OVER (R80) MABOPANE HIGHWAY TURN RIGHT INTO HEINRICH AVENUE TURN RIGHT INTO WONDERPARK SHOPPING CENTRE DROP OFF AND LOAD, FROM WONDERPARK SHOPPING CENTRE TURN LEFT INTO HEINRICH AVENUE TURN LEFT INTO BRITS ROAD PROCEED AND TURN LEFT INTO R80 MABOPANE HIGHWAY PROCEED UNTIL AT ROSSLYN OFF RAMP TURN LEFT INTO BRITS ROAD PROCEED AND JOIN ROSSLYN ROAD INTO ROSSLYN SHOPPING CENTRE DROP OFF AND LOAD,

RETURN BACK SAME ROUTE TO WONDERBOOM STATION, TURN RIGHT INTO ONDERSTEPOORT ROAD PROCEED AND TURN RIGHT INTO LAVENDER ROAD PROCEED AND TURN LEFT INTO ZAMBESI ROAD PROCEED, PASS SINOVILLE, PASS KOLONADE PROCEED AND TURN RIGHT INTO N1 SOUTH PROCEED AND TURN LEFT INTO STORNVOEL / MAMELODI OFF RAMP PROCEED AND TURN LEFT STORMVOEL ROAD TURN RIGHT INTO MASAKHANE ROAD TURN RIGHT INTO ZASM STREET, TURN RIGHT INTO DENNEBOOM STATION DROP OFF.

7.1.1.4 DENNEBOOM/MAMELODI EAST TAXI RANK (Origin), WONDERBOOM STATION/WONDERPARK/ROSSLYN (Destination) - GPTSHMATA1931A1(1001MY1000N900052125)FROM DENNEBOOM/MAMELODI EAST TAXI RANK LOAD, INTO TSAMAYA ROAD PROCEED AND JOIN STORMVOEL PROCEED TURN RIGHT INTO N1 TO PIETERSBURG PROCEED TURN LEFT INTO ZAMBESI DRIVE PROCEED PASS KOLONADE, SINOVILLE PROCEED AND TURN RIGHT INTO LAVENDER ROAD, TURN LEFT INTO ONDERSTEPOORT, PROCEED AND PASS AKASIA, PROCEED AND JOIN BRITS ROAD PROCEED AND JOIN ROSSELYN ROAD, PROCEED STRAIGHT INTO ROSSLYN TAXI RANK DROP OFF AND LOAD.

RETURN BACK THE SAME ROUTE. DROP OFF AND LOAD.

7.1.1.4 DENNEBOOM/MAMELODI EAST TAXI RANK (Origin), TEMBISA OAKMOOR TAXI RANK (Destination) -

GPTSHMATA1932(1001MY1001MK10052126)FROM DENNEBOOM/MAMELODI EAST TAXI RANK LOAD, PROCEED AND JOIN MASAKHANE ROAD, PROCEED AND JOIN WATLOO ROAD, PROCEED AND JOIN WATER MEYER ROAD, TURN RIGHT INTO N4 WEST, PROCEED AND TURN LEFT INTO N1 SOUTH, PROCEED TURN LEFT INTO JAN SMUTS OFF RAMP (R21) PROCEED AND TURN LEFT INTO OLIFANTSFONTEIN OFF RAMP, TURN RIGHT OLD KEMPTON PARK ROAD DROP OFF, PROCEED STRAIGHT AND TURN LEFT INTO OLD KEMPTON PARK DROP OFF ROAD, TURN RIGHT INTO TEMBISA SOUTH ROAD DROP OFF, PROCEED AND TURN LEFT INTO BRIAN MAZIBUKO STREET DROP OFF, PROCEED STRAIGHT INTO TEMBISA OAKMOOR TAXI RANK DROP OFF AND LOAD.

RETURN BACK THE SAME ROUTE.

7.1.1.4 DENNEBOOM/MAMELODI EAST TAXI RANK (Origin), TEMBISA OAKMOOR TAXI RANK (Destination) -GPTSHMATA1932A1(1001MY1001MK10052127)FROM DENNEBOOM/MAMELODI EAST TAXI RANK LOAD, PROCEED AND JOIN MASAKHANE ROAD, PROCEED AND JOIN WATLOO ROAD, PROCEED AND JOIN WATER MEYER ROAD, TURN RIGHT INTO N4 WEST, PROCEED AND TURN LEFT INTO N1 SOUTH, PROCEED TURN LEFT INTO BOTHA AVENUE, DROP OFF AT IRENE STATION, PROCEED AND JOIN IRENE ROAD, PROCEED STRAIGHT UNTIL AT OLIFANTS FONTEIN ROAD DROP OFF, PROCEED AND PASS TEMBISA HOSPITAL DROP OFF, PROCEED AND JOIN BRIAN MAZIBUKO STREET, PROCEED STRAIGHT INTO TEMBISA OAKMOOR TAXI RANK DROP OFF AND LOAD.

RETURN BACK THE SAME ROUTE.

7.1.1.4 DENNEBOOM STATION MAIN TAXI RANK (Origin), NELLMAPIUS\EXT1,2,3,4 (Destination) -GPTSHMATA1916(1001MY1001PO00052312)FROM DENNEBOOM STATION MAIN TAXI RANK .TURN LEFT INTO MASAKHANE ROAD,JOIN SIMON VERMOOTEN ROAD,DROP OFF AND LOAD,TURN LEFT INTO PRETORIA ROAD,TURN LEFT INTO LOV DRIVE AVENUE INTO NELLMAPIUS. DROP OFF AND LOAD.

RETURN BACK THE SAME ROUTES.

7.1.1.4 DENNEBOOM/MAMELODI EAST TAXI RANK (Origin), Cullinan (Oak Ave & R513) (Destination) -GPTSH(MATA)1930(1001QA1000Q210120460)FROM DENNEBOOM/ MAMELODI EAST TAXI RANK LOAD, TURN RIGHT INTO TSAMAYA ROAD, PROCEED AND TURN LEFT INTO BAVIAAN ROAD, PROCEED AND RIGHT INTO CULLINAN ROAD, PROCEED STRAIGHT INTO CULLINAN SHOPPING CENTRE DROP OFF AND LOAD, AND RETURN BACK SAME ROUTE TO DENNEBOOM /MAMELODI EAST TAXI RANK.

1) AOGPGP0128004 2) MFANA KLAAS DOLAMO 7805045296089 26 KANANA VILLAGE, BRONKHORSPRUIT,		
4		TSHWANE, 1020 MAMELODI AMALGAMATED TAXI
		ASSOCIATION
not available	New OL	5) 1 x 15 (Seating)
6)		Gazette Number: GPGTSHW925 (22 Aug 2019)

7.1.) Proposed List of Routes

7.1.1.) Minibus taxi-type service

7.1.1.1. DENNEBOOM/MAMELODI EAST TAXI RANK (Origin), BROOKLYN TAXI RANK (Destination) -GPTSHMATA1925(1001MY1000L300052119)FROM DENNEBOOM/MAMELODI EAST TAXI RANK LOAD, PROCEED AND JOIN MASAKHANE ROAD, PROCEED AND JOIN SIMON VER MOOTEN ROAD DROP OFF AND LOAD, PROCEED AND TURN RIGHT INTO N4, TO PRETORIA, PROCEED AND TURN LEFT INTO GORDON ROAD DROP OFF AND LOAD, PROCEED AND JOIN DUNCAN ROAD DROP OFF AND LOAD, PROCEED UPTO BROOKLYN SHOPPING CENTRE TAXI RANK DROP OFF AND LOAD.

RETURN ROUTE:

FROM BROOKLYN SHOPPING CENTRE TAXI RANK LOAD, PROCEED INTO DUNCAN STREET, PROCEED AND TURN RIGHT INTO LYNWOOD ROAD DROP OFF AND LOAD, PROCEED AND TURN LEFT INTO LYNBURN ROAD DROP OFF AND LOAD, PROCEED TURN RIGHT INTO WATER MEYER STREET DROP OFF AND LOAD, PROCEED AND JOIN WATLOO ROAD, TURN LEFT INTO ZASM ROAD, PROCEED STRAIGHT INTO DENNEBOOM/MAMELODI EAST TAXI RANK.

7.1.1.2. DENNEBOOM/MAMELODI EAST TAXI RANK (Origin), ONBEKEND/WELBEKEND TEMPORARY ALLOCATED TAXI RANK (Destination) - GPTSHMATA1924(1001MY1205UD00052118)FROM DENNEBOOM/MAMELODI EAST TAXI RANK LOAD, PROCEED AND JOIN MASAKHANE ROAD, PROCEED AND JOIN SIMON VER MOOTEN ROAD DROP OFF AND LOAD, PROCEED AND TURN LEFT INTO LYWOOD ROAD DROP OFF AND LOAD, PROCEED AND TURN

RIGHT INTO HANS STRYDOM ROAD DROP OFF AND LOAD, PROCEED AND TURN LEFT INTO GARSFONTEIN ROAD DROP OFF AND LOAD, PROCEED AND PASS PRETORIA EAST HOSPITAL DROP OFF AND LOAD, PASS WOODLANDS BOULEVARD, MOOIKLOOF, RIETFONTIEN, GROOTFONTEIN, TIERPOORT, PROCEED AND TURN LEFT INTO R25 TO BRONKHORSPRUIT, PROCEED AND TURN LEFT INTO M6(LYNWOOD ROAD) DROP OFF AND LOAD.

RETURN BACK THE SAME ROUTE, DROP OFF AND LOAD.

7.1.1.3. DENNEBOOM/MAMELODI EAST TAXI RANK (Origin), WOODLOANDS/MORELETA EAST TEMPORARY ALLOCATED TAXI RANK (Destination) - GPTSHMATA1923(1001MY1205MW00052116)FROM DENNEBOOM/MAMELODI EAST TAXI RANK LOAD, PROCEED AND JOIN MASAKHANE ROAD, TURN LEFT INTO SIMON VER MOOTEN ROAD DROP OFF AND LOAD, PROCEED AND TURN LEFT INTO OLD PRETORIA ROAD DROP OFF AND LOAD, PROCEED TURN RIGHT INTO LIBERTAS ROAD DROP OFF AND LOAD, PROCEED TURN RIGHT INTO LIBERTAS ROAD DROP OFF AND LOAD, PROCEED TURN RIGHT INTO LIBERTAS ROAD DROP OFF AND LOAD, PROCEED TURN RIGHT INTO STELLENBERG AVENUE DROP OFF AND LOAD, PROCEED AND TURN LEFT INTO OLYMPUS DRIVE DROP OFF AND LOAD, PROCEED AND JOIN DEVILLE BOIS MARVIL DRIVE DROP OFF AND LOAD, PROCEED AND PROCEED AND PROCEED AND SULLEVARD AND GOLF COURT DROP OFF AND LOAD, PROCEED STRAIGHT UPTO OLIVEWOOD CENTRE DROP OFF AND LOAD, PROCEED STRAIGHT UPTO ELARDUS PARK SHOPPING CENTRE DROP OFF AND LOAD.

RETURN BACK THE SAME ROUTE, DROP OFF AND LOAD.

7.1.1.4. DENNEBOOM/MAMELODI EAST TAXI RANK (Origin), ELARDUSPARK VIA MORELETA PARK TEMPORARY ALLOCATED TAXI RANK (Destination) - GPTSHMATA1922(1001MY1205MT00052115)FROM DENNEBOOM/MAMELODI EAST TAXI RANK LOAD, PROCEED AND JOIN MASAKHANE ROAD, PROCEED AND JOIN WATLOO ROAD, PROCEED AND JOIN WATER MEYER STREET DROP OFF AND LOAD, PROCEED AND TURN RIGHT INTO CUSSONIA STREET DROP OFF AND LOAD, PROCEED AND TURN LEFT INTO MEIRING NAUDE STREET DROP OFF AND LOAD, PROCEED AND CROSS LYNWOOD ROAD, PROCEED STRAIGHT INTO N1 SOUTH, PROCEED STRIAGHT AND TURN LEFT INTO DELMAS OFF RAMP, TURN RIGHT INTO ELARDUS PARK SHOPPING CENTRE DROP OFF AND LOAD.

RETURN BACK THE SAME ROUTE, DROP OFF AND LOAD.

7.1.1.5. DENNEBOOM STATION MAIN TAXI RANK (Origin), PRETORIA BLOED STREET MAIN TAXI RANK (Destination) -GPTSHMATA1901(1001MY1001OL00052037)FROM DENNEBOOM/MAMELODI EAST TAXI RANK, LOAD, TURN LEFT INTO TSAMAYA ROAD,PROCEED TO WATLOO ROAD, TURN RIGHT INTO OLD PRETORIA ROAD, PROCEED INTO CHURCH STREET, PROCEED AND TURN LEFT INTO PRINSLOO STREET,TURN RIGHT INTO PRETORIUS STREET, TURN RIGHT INTO VANDER WALT STREET, PROCEED AND TURN RIGHT INTO BLOED STREET TAXI RANK, OFFLOAD AND LOAD. OFFLOAD AND LOAD ALL THE WAY.

RETURN ROUTE:

FROM BLOED STREET MAIN TAXI RANK, LOAD, TURN RIGHT INTO PRINSLOO STREET, PROCEED AND TURN LEFT INTO VERMELEUN STREET, PROCEED INTO CHURCH STREET, PROCEED TO OLD PRETORIA ROAD, PROCEED AND TURN LEFT INTO WATLOO ROAD, TURN INTO ZASM STREET, TURN INTO MASAKHANE ROAD, PROCEED AND ENTER DENNEBOOM/ MAMELODI EAST TAXI RANK, OFFLOAD AND LOAD ALL THE WAY.

7.1.1.6. DENNEBOOM\MAMELODI MAIN TAXI RANK (Origin), PRETORIA CBD (Destination) -GPTSHMATA1901A1(1001MY1001OL00052038)ALTERNATIVE 1. FROM DENNEBOOM STATION MAIN TAXI RANK, PROCEED AND JOIN PRETORIUS STREET, COLBAYN, PROCEED AND TURN LEFT INTO HEMILTON ROAD, TURN RIGHT IN EASLYN STREET, PROCEED TO SUNNYSIDE, JOIN SKINNER STREET, TURN RIGHT VAN DER WALT STRET, PROCEED INTO BLOED STREET, PROCEED TO BLOED STREET MAIN TAXI RANK, OFFLOAD ONLY,

RETURN ROUTE:

FROM BLOED STREET MAIN TAXI RANK, TURN RIGHT INTO BOOM STREET, TURN RIGHT INTO PRINSLOO STREET, LOAD, PROCEED AND TURN LEFT INTO SCHOEMAN STREET, PROCEED STRAIGHT INTO N4 EAST, TURN LEFT INTO WATERMEYER STREET, PROCEED STRAIGHT INTO WATLOO ROAD, PROCEED AND TURN LEFT INTO ZASM STREET, PROCEED AND TURN RIGHT INTO MASAKHANE STREET, PROCEED AND ENTER DENNEBOOM STATION MAIN TAXI RANK. OFFLOAD AND LOAD.

7.1.1.7. DENNEBOOM STATION MAIN TAXI RANK (Origin), BOSMAN STATION TAXI RANK (Destination) -GPTSHMATA1902(1001MY1001K100052041)FROM DENNEBOOM STATION MAIN TAXI RANK, LOAD, PROCEED STRAIGHT INTO MASAKHANE ROAD, PROCEED STRAIGHT INTO WATLOO ROAD, PROCEED STRAIGHT INTO WATERMEYER ROAD, PROCEED AND TURN RIGHT INTO N4 WEST, PROCEED STRAIGHT INTO PRETORIUS STREET, PROCEED AND TURN LEFT INTO GORDON ROAD, LOAD AND OFFLOAD, PROCEED AND TURN RIGHT INTO DUNCAN STREET, OFFLOAD ONLY, PROCEED AND TURN RIGHT INTO LYNWOOD ROAD, LOAD AND OFFLOAD, PROCEED AND TURN RIGHT INTO PARK STREET, OFFLOAD, PROCEED AND PASS LOFTUS STADIUM, PROCEED AND TURN LEFT INTO ANDRIES STREET OFFLOAD PROCEED AND TURN RIGHT INTO

BOSMAN STATION MAIN TAXI RANK, LOAD AND OFFLOAD.

RETURN USING SAME ROUTE:

7.1.1.8. DENNEBOOM/MAMELODI EAST TAXI RANK (Origin), MARABASTAD VIA GEZINA/SOUTPAN/CHAMBELIN (Destination) - GPTSHMATA1903(1001MY1001IF00052042)(A) FROM DENNEBOOM TAXI RANK, LOAD, TURN LEFT INTO TSAMAYA ROAD, PROCEED TO STORMVEOL ROAD, PROCEED TO MICHAEL BRINK STREET, TURN LEFT INTO D.F. MALAN, TURN RIGHT INTO H.F VERWOED DRIVE, PROCEED AND TURN RIGHT INTO DR SALVAGE ROAD, PROCEED TURN LEFT INTO BLOED STREET, PROCEED TURN RIGHT INTO JERUSALEM STREET, PROCEED AND ENTER JERUSALEM TAXI RANK, OFFLOAD AND LOAD ALL THE WAY.

RETURN ROUTE:

FROM JERUSALEM TAXI RANK, LOAD, PROCEED TO BOOM STREET, PROCEED AND TURN LEFT INTO DR SALVAGE STREET, PROCEED AND TURN LEFT INTO VOORTREKKER ROAD, PROCEED TURN RIGHT INTO FREDERIKA STREET, PROCEED AND STURN RIGHT INTO FRATES STREET, PROCED AND TURN LEFT INTO MICHAEL BRIK, PROCEED TO STORMVOEL ROAD, PROCEED AND TURN RIGHT INTO MASAKHANE ROAD, PROCEED AND TURN RIGHT INTO ZASM STREET, TURN RIGHT INTO MASAKHANE STREET, PROCEED AND ENTER DENNEBOOM TAXI RANK, OFFLOAD AND LOAD ALL THE WAY.

7.1.1.9. DENNEBOOM/MAMELODI EAST TAXI RANK (Origin), MARABASTAD VIA GEZINA/SOUTPAN/CHAMBELIN (Destination) - GPTSHMATA1903A1(1001MY1001IF00052044)FROM DENNEBOOM TAXI RANK, LOAD, TURN LEFT INTO TSAMAYA ROAD, PROCEED TO STORMVOEL, PROCEED AND TURN LEFT INTO SOUTPAN ROAD, PROCEED TO BLOED STREET, OFFLOAD ONLY, TURN RIGHT INTO JERUSALEM STREET, PROCEED AND ENTER JERUSALEM TAXI RANK, OFFLOAD AND LOAD ALL THE WAY.

RETURN ROUTE:

FROM JERUSALEM TAXI RANK, LOAD, TURN RIGHT INTO BOOM STREET, PROCEED TO DR SALVAGE, PROCEED TO SOUTPAN ROAD, PROCEED AND TURN LEFT INTO SOUTPAN, PROCEED INTO MICHAEL BRINK, PROCEED TO STORMVOEL, PROCEED TO MASAKHANE ROAD, PROCEED AND TURN RIGHT INTO ZASM STREET, TURN RIGHT INTO MASAKHANE STREET, PROCEED AND ENTER DENNEBOOM TAXI RANK, OFFLOAD AND LOAD ALL THE WAY.

7.1.1.1 DENNEBOOM/MAMELODI EAST TAXI RANK (Origin), MARABASTAD VIA GEZINA/SOUTPAN/CHAMBELIN (Destination) - GPTSHMATA1903A2(1001MY1001IF00052045)FROM DENNEBOOM TAXI RANK, TURN RIGHT INTO TSAMAYA ROAD, PROCEED TO STORMVOEL ROAD,PROCEED TO MICHAEL BRINK, TURN LEFT INTO CHAMBERLIAN ROAD, PROCEED TURN RIGHT INTO SOUTPAN ROAD,PROCEED TO BLOED STREET, OFFLOAD ONLY, TURN RIGHT INTO JERUSALEM STREET, PROCEED AND ENTER JERUSALEM TAXI RANK, OFFLOAD AND LOAD ALL THE WAY.

RETURN ROUTE:

FROM JERUSALEM TAXI RANK, LOAD, TURN RIGHT INTO BOOM STREET, PROCEED TO DR SALVAGE, PROCEED TO SOUTPAN ROAD, PROCEED AND TURN LEFT INTO SOUTPAN, PROCEED TO STORMVOEL, PROCEED TO MASAKHANE ROAD, PROCEED AND TURN RIGHT INTO ZASM STREET, TURN RIGHT INTO MASAKHANE STREET, PROCEED AND ENTER DENNEBOOM TAXI RANK, OFFLOAD AND LOAD ALL THE WAY

7.1.1.1 DENNEBOOM/MAMELODI EAST TAXI RANK (Origin), WATERKLOOF VIA LYNWOOD ROAD (BROOKLYN SHOPPING CENTRE) (Destination) - GPTSHMATA1918(1001MY1205O400052098)FROM DENNEBOOM/MAMELODI EAST TAXI RANK LOAD, PROCEED INTO MASAKHANE ROAD, PROCEED AND JOIN WATLOO ROAD, PROCEED AND JOIN WATER MEYER ROAD DROP OFF AND LOAD, PROCEED AND JOIN LYNBURG STREET DROP OFF AND LOAD, PROCEED AND TURN LEFT INTO GLENWOOD ROAD DROP OFF AND LOAD, TURN RIGHT INTO LYNWOOD ROAD DROP OFF AND LOAD, PROCEED STRAIGHT AND TURN LEFT INTO DUNCAN ROAD DROP OFF AND LOAD, TURN LEFT INTO CROWN STREET DROP OFF AND LOAD, PROCEED AND TURN RIGHT INTO BROOKLYN SHOPPING CENTRE DROP OFF AND LOAD.

RETURN BACK THE SAME ROUTE, DROP OFF AND LOAD.

7.1.1.1 DENNEBOOM/MAMELODI EAST TAXI RANK (Origin), ERASMUS KLOOF TAXI RANK (Destination) -GPTSHMATA1919(1001MY10011Q00052099)FROM DENNEBOOM/MAMELODI EAST TAXI RANK LOAD, PROCEED INTO MASAKHANE ROAD, TURN LEFT INTO SIMON VER MOOTEN ROAD DROP OFF AND LOAD, PROCEED STRAIGHT AND TURN LEFT INTO LYNWOOD ROAD DROP OFF AND LOAD, TURN RIGHT INTO HANS STRYDOM ROAD DROP OFF AND LOAD, PROCEED AND TURN LEFT INTO DELFY STREET DROP OFF AND LOAD, PROCEED AND TURN RIGHT INTO RUBEN STEIN ROAD DROP OFF AND LOAD, PROCEED STRAIGHT INTO ERASMUS KLOOF TAXI RANK DROP OFF AND LOAD.

RETURN BACK THE SAME ROUTE, AND DROPPING OFF AND LOAD.

7.1.1.1 DENNEBOOM STATION MAIN TAXI RANK (Origin), NEW ROAD\B3 TEMPORARY ALLOCATED TAXI RANK (Destination) - GPTSHMATA1915(1001MY13743Y00052095)FROM DENNEBOOM STATION MAIN TAXI RANK LOAD, TURN LEFT INTO TSAMAYA ROAD, TURN RIGHT INTO MAKHUBELA STREET, DROP OFF AND LOAD, TURN LEFT INTO SHABANGU STREET, DROP OFF AND LOAD, TURN RIGHT INTO SIBANDA STREET, DROP OFF AND LOAD, PROCEED AND TURN RIGHT INTO MASEHLE STREET, DROP OFF AND LOAD, TURN RIGHT INTO KUBONE STREET, DROP OFF AND LOAD,

RETURN

FROM KUBONE STREET, PROCEED INTO MAKHUBELA STREET, DROP OFF AND LOAD, PROCEED AND TURN LEFT INTO TSAMAYA ROAD, DROP OFF AND LOAD, TURN RIGHT INTO DENNEBOOM STATION MAIN TAXI RANK.DROP OFF AND LOAD.

7.1.1.1 DENNEBOOM/MAMELODI EAST TAXI RANK (Origin), WATERKLOOF VIA HYPERAMA (INFORMALTAXI RANK) (Destination) - GPTSHMATA1917(1001MY1205O400052097)FROM DENNEBOOM/MAMELODI EAST TAXI RANK LOAD, PROCEED INTO MASAKHANE ROAD, DROP OFF AND LOAD PROCEED AND JOIN WATLOO ROAD, DROP OFF AND LOAD, PROCEED AND JOIN WATER MEYER STREET, DROP OFF AND LOAD, TURN LEFT INTO GLENWOOD ROAD, DROP OFF AND LOAD PROCEED AND TURN RIGHT INTO INGERSOL ROAD DROP OFF AND LOAD, PROCEED AND JOIN LOIS AVENUE DROP OFF AND LOAD, PROCEED STRAIGHT AND TURN RIGHT INTO HYPERAMA SHOPPING CENTRE DROP OFF AND LOAD.

RETURN BACK THE SAME ROUTE TO DENNEBOOM/ MAMELODI EAST TAXI RANK DROP OFF AND LOAD.

7.1.1.1 DENNEBOOM STATION MAIN TAXI RANK (Origin), SANDS\MASEKO TEMPORARY ALLOCATED TAXI RANK (Destination) - GPTSHMATA1913(1001MY138EEQ00052086)FROM DENNEBOOM STATION MAIN TAXI RANK .TURN RIGHT INTO TSAMAYA ROAD PROCEED AND TURN LEFT INTO DR REBEIRO DRIVE, TURN RIGHT INTO SHABANGU STREET, AND PROCEED PASS MASEKO SHOPPING CENTRE, PROCEED AND JOIN TSOMO STREET, TURN LEFT INTO SIBANDA STREET, DROP OFF AND LOAD PROCEED TO WATERKLOOF STREET.THEN JOIN TSAMAYA ROAD, DROP OFF AND LOAD, THE PROCEED TO DENNEBOOM STATION MAIN TAXI RANK,

RETURN BACK USING THE SAME ROUTES.

7.1.1.1 DENNEBOOM STATION MAIN TAXI RANK (Origin), SANDS\KUBONE TEMPORARY ALLOCATED TAXI RANK (Destination) - GPTSHMATA1914(1001MY138AP600052094)FROM DENNEBOOM STATION MAIN TAXI RANK .TURN LEFT INTO TSAMAYA ROAD ,TURN RIGHT INTO MAKHUBELA STREET,DROP OFF AND LOAD ,JOIN KUBONE STREET,PROCEED INTO H.M PITJE STREET,TURN LEFT INTO TSOMO STREET DROP OFF AND LOAD,PROCEED TO BALEBOGENG CENTRE,DROP OFF AND LOAD.

RETURN BACK USING THE SAME ROUTES.

7.1.1.1 DENNEBOOM STATION MAIN TAXI RANK (Origin), PHASE 5\RDP\LUSAKA\EXT1\EXT 5 TEMPORARY ALLOACTED TAXI RANK (Destination) - GPTSHMATA1911(1001MY1205RN00052079)FROM DENNEBOOM STATION MAIN TAXI RANK .TURN RIGHT INTO TSAMAYA ROAD PROCEED AND TURN RIGHT INTO SHILOBANE STREET DROP OFF AND LOAD,PROCEED TURN LEFT INTO HANS STRYDOM ROAD,PROCEED AND TURN RIGHT INTO HECTOR PIETERSON DRIVE DROP OFF AND LOAD.

RETURN BACK USING THE SAME ROUTES.

- 7.1.1.1 DENNEBOOM STATION MAIN TAXI RANK (Origin), MAHUBE\EXT10\EXT17 TEMPORARY ALLOCATED TAXI RANK (Destination) - GPTSHMATA1912(1001MY1000NP00052081)FROM DENNEBOOM STATION MAIN TAXI RANK .TURN RIGHT INTO TSAMAYA ROAD PROCEED AND TURN RIGHT INTO MALULEKE STREET, JOIN HANS STRYDOM,TURN LEFT IN TSAMAYA ROAD PROCEED AND TURN LEFT INTO DENNEBOOM STATION MAIN TAXI RANK.
- 7.1.1.1 DENNEBOOM STATION MAIN TAXI RANK (Origin), SHELL GARAGE\PHOMOLONG\EXT 6 TEMPORARY ALLOCATED TAXI RANK (Destination) - GPTSHMATA1909(1001MY1000GX00052075)FROM DENNEBOOM STATION MAIN TAXI RANK, LOAD, TURN RIGHT INTO TSAMAYA ROAD PROCEED AND TURN RIGHT INTO HINTER LAND DRIVE PROCEED AND PASS HANS STRYDOM ROAD, DROP OFF AND LOAD,PROCEED AND CHANGE INTO MOHWELERENG STREET PROCEED UP TO HANS STRYDOM ROAD DROP OFF AND LOAD.

RETURN1:

FROM MAHWELERENG TURN LEFT INTO HANS STRYDOM ROAD, PROCEED TURN RIGHT INTO HINTER LAND DRIVE, PROCEED TURN LEFT INTO TSAMAYA ROAD PROCEED TURN LEFT INTO DENNEBOOM MAIN TAXI RANK, DROP OFF AND LOAD.

- 7.1.1.2 DENNEBOOM STATION MAIN TAXI RANK (Origin), LION BRIDGE\MOTIMALENYORA\EXT 4 TEMPORARY ALLOCATED TAXI RANK (Destination) - GPTSHMATA1910(1001MY1001MY00052076)FROM DENNEBOOM STATION MAIN TAXI RANK .TURN RIGHT INTO TSAMAYA ROAD PROCEED AND TURN RIGHT INTO PHIRI STREET PROCEED TURN LEFT INTO HINTER LAND DRIVE PROCEED AND TURN LEFT INTO BROADWAY DRIVE ,PROCEED AND JOIN PHATUDI STREET,PROCEED TURN LEFT INTO TSAMAYA ROAD ,PROCEED NAD TURN LEFT INTO THE DENNEBOOM MAIN TAXI RANK.DROP OFF AND LOAD.
- 7.1.1.2 NELLMAPIUS MAIN TAXI RANK (Origin), PRETORIA BLOED STREET MAIN TAXI RANK (Destination) -GPTSHMATA1907A1(1000PN10010L00052073)FROM NELLMIPIUS TAXI RANK, LOAD, PROCEED ALWYN STREET, TURN RIGHT INTO OLD PRETORIA ROAD, PROCEED TRURN RIGHT INTO SILVERTON OAKLAND ROAD, PROCEED TO STORMVOEL ROAD, PROCEED TO MICHAEL BRINK ROAD, PROCEED AND TURN LEFT INTO H.F. VERWOED DRIVE, PROCEED AND TURN RIGHT INTO DOCTOR SAVAGE ROAD, PROCEDD TO BLOED STREET RANK OFFLOAD AND LOAD ALL THE WAY.

RETURN ROUTE:

FROM BLOED STREET TAXI RANK, TURN RIGHT INTO BOOM STREET, PROCEED TO DR SALVAGE ROAD, TURN LEFT INOT VOORTREKKER ROAD, PROCEED TURN RIGHT INTO FREDERIKA STREET, PROCEED AND TURN RIGHT INTO FRATES DRIVE, TURN LEFT INTO MICHAEL BRINK STREET, PROCEED TO STORMVOEL ROAD, PROCEED AND TURN RIGHT INTO SILVERTON AUCKLAND ROAD, PROCEED AND TURN RIGHT INTO PRETORIA ROAD, PROCEED AND TURN LEFT INTO ALWYN ROAD, PROCEED AND ENTER NELLMAPIUS TAXI RANK, OFFLOAD AND LOAD ALL THE WAY.

7.1.1.2 DENNEBOOM STATION MAIN TAXI RANK (Origin), BUFFERZONE/IKAGENG/PHOMOLONG/MAMELODI EXTENSION 6 TEMPORARY ALLOCATED TAXI RANK (Destination) -GPTSHMATA1908(1001MY1000GX00052074)FROM DENNEBOOM STATION MAIN TAXI RANK, LOAD, TURN RIGHT INTO TSAMAYA ROAD PROCEED INTO SERAPENG STREET, PASS MAMELODI DAY HOSPITAL PROCEED ,TURN LEFT INTO MOTIMALENYORA STREET, DROP OFF AND LOAD,PROCEED AND TURN RIGHT INTO POLOMETSI STREET, DROP OFF AND LOAD,TURN RIGHT INTO MOLOKOLOKO STREET DROP OFF AND LOAD ,PROCEED TURN RIGHT INTO HINTER LAND DRIVE,PROCEED AND PASS HANS STRYDOM ROAD, DROP OFF AND LOAD,PROCEED AND CHANGE INTO MOHWELERENG STREET PROCEED UP TO HANS STRYDOM ROAD DROP OFF AND LOAD.

RETURN BACK USING THE SAME ROUTES LOAD.

7.1.1.2 NELLMAPIUS MAIN TAXI RANK (Origin), BOSMAN STATION TAXI RANK (Destination) -GPTSHMATA1906(1000PN10012J00052071)FROM NELLMAPIUS TAXI RANK, LOAD, PROCEED TO ALWYN STREET, TURN LEFT INTO LESEDI STREET, PROCEED TO OLD PRETORIA ROAD, TURN LEFT INTO SIMON VERMOTEN, PROCEED AND TURN RIGHT INTO N4, PROCEED TO PRETORIUS STREET, TURN LEFT INTO PAUL KRUGER STREET,TURN RIGHT INTO SCHIDING STREET,PROCEED TO BOSMAN STATION, OFFLOAD,

RETURN BY TURNING RIGHT INTO JACOB MAREE STREET, TURN RIGHT INTO SCHOEMAN STREET, BACK INTO N4 EAST, PROCEED TURN LEFT INTO SIMON VERMOTEN, PROCEED AND TURN RIGHT INTO OLD PRETORIA ROAD, PROCEED AND ENTER NELLMAPIUS TAXI RANK, OFFLOAD AND LOAD ALL THE WAY.

7.1.1.2 NELLMAPIUS MAIN TAXI RANK (Origin), PRETORIA BLOED STREET MAIN TAXI RANK (Destination) -GPTSHMATA1907(1000PN1001OL00052072)FROM NELLMIPIUS TAXI RANK, LOAD, PROCEED INTO ALWYN STREET, TURN RIGHT INTO OLD PRETORIA ROAD, PROCEED AND TURN LEFT INTO WATERMEYER ROAD, PROCEED AND TURN RIGHT INTO N4 WEST, PROCEED TO PRETORIA STREET, PROCEED AND TURN RIGHT INTO BEATRICE STREET, PROCEEDAND TURN LEFT INTO DR SALVAGE ROAD, PROCEED TO BLOED STREET, OFFLOAD AND LOAD ALL THE WAY.

RETURN ROUTE:

FROM BLOED STREET, LOAD, TURN RIGHT INTO BOOM STREET, PROCEED AND TURN RIGHT INTO PRINSLOO STREET, PROCEED AND TURN RIGHT INOT PRINSLOO STREET, PROCEED AND TURN LEFT INTO WATERMEYER ROAD, PROCEED AND TURN RIGHT INTO PRETORIA ROAD, PROCEED AND TURN LEFT INTO ALWYN STREET, PROCEED AND ENTER NELLMAPIUS TAXI RANK, OFFLOAD AND LOAD ALL THE WAY.

7.1.1.2 NELLMAPIUS TAXI RANK (Origin), MARABASTAD\JERUSELEM TAXI RANK (Destination) -GPTSHMATA1904(1000PO1001IF00052069)FROM NELLMAPIUS TOWNSHIP MAIN TAXI RANK, LOAD, PROCEED TO ALWYN STREET, TURN RIGHT INTO OLD PRETORIA STREET,TURN RIGHT INTO HANS STRYDOM, TURN

RIGHT INTO N4 WEST ,PROCEED TO PRETORIUS STREET, PROCEED AND TURN RIGHT INTO BOSMAN STREET,PROCEED TURN LEFT INTO BLOEDSTREET, PROCEED TURN RIGHT INTO JERUSALEM STREET, PROCEED AND ENTER JERUSALEM TAXI RANK, OFFLOAD AND LOAD.

RETURN ROUTE:

FROM JERUSALEM TAXI RANK, LOAD, PROCEED TO BOOM STREET, PROCEED AND TURN RIGHTY INTO ANDRIES STREET, PROCEED AND TUR NLEFT INTO SCHOEMAN STREET, PROCEED TO N2 EAST, PROCEED, TURN HANS STRYDOM STREET, PROCEED AN D TURN LEFT INTO OLD PRETORIA ROAD, PROCEED AND TURN ALWYN STREET, PROCEED AND ENTER NELLMAPIUS TOWN, OFFLAOD AND LOAD ALL THE WAY.

7.1.1.2 NELLMAPIUS MAIN TAXI RANK (Origin), PRINSLOO TEMPORARY ALLOCATED TAXI RANK (Destination) -GPTSHMATA1905(1000PN1000LT00052070)FROM NELLMAPIUS MAIN TAXI RANK, LOAD, PROCEED TO ALWYN STREET, TURN RIGHT INTO OLD PRETORIA ROAD, PROCEED TO CHURCH STREET, PROCEED AND TUR NLEFT IJNTO PRINSLOO STREET, TURN RIGHT INTO PRETORIA STREET, PROCEED AND TURN RIGHT INTO VANDERWALT STREET, PROCEED TO BLOED TAXI RANK, OFFLOAD, PROCEED AND TURN RIGHT INTO BOOM STREET, PROCEED INTO PRINSLOO STREET, AND ENTER PRINSLOO STREET TEMPORARY RANK, OFFLOAD AND LOAD ALL THE WAY.

RETURN ROUTE: FROM PRINSLOO STREET TEMPORARY TAXI RANK, LOAD, PROCEED AND TURN LEFT INTO CHURCH STREET, PROCEED TO OLD PRETORIA ROAD, PROCEED AND TURN LEFT INTO ALWYN STREET, AND ENTER NELLMAPIUS TAXI RANK, OFFLOAD AND LOAD ALL THE WAY.

7.1.1.2 DENNEBOOM/MAMELODI EAST TAXI RANK (Origin), MARABASTAD VIA GEZINA/SOUTPAN/CHAMBELIN (Destination) - GPTSHMATA1903A3(1001MY1001IF00052051)FROM MAMELODI EAST TAXI RANK, LOAD, TURN LEFT INTO TSAMAYA ROAD, TURN RIGHT INTO CROSS ROAD, PROCEED INTO LEDWABA STREET, PROCEED INTO SIBANDA STREET, TURN RIGHT INTO TSAMAYA ROAD, PASS DENNEBOOM TAXI RANK, PROCEED TO STORMVEOL ROAD, PROCEED TO MICHAEL BRINK STREET, TURN LEFT INTO D.F. MALAN, TURN RIGHT INTO H.F VERWOED DRIVE, PROCEED AND TURN RIGHT INTO DR SALVAGE ROAD, PROCEED TURN LEFT INTO BLOED STREET, PROCEED TURN RIGHT INTO JERUSALEM STREET, PROCEED AND ENTER JERUSALEM TAXI RANK, OFFLOAD AND LOAD ALL THE WAY.

RETURN ROUTE:

FROM JERUSALEM TAXI RANK, LOAD, PROCEED TO BOOM STREET, PROCEED AND TURN LEFT INTO DR SALVAGE STREET, PROCEED AND TURN LEFT INTO VOORTREKKER ROAD, PROCEED TURN RIGHT INTO FREDERIKA STREET, PROCEED AND TURN RIGHT INTO FRATES STREET, PROCEED AND TURN LEFT INTO MICHAEL BRINK, PROCEED TO STORMVOEL ROAD, PROCEED AND TURN RIGHT INTO MASAKHANE ROAD, PROCEED INTO TSAMAYA ROAD, TURN LEFT INTO SIBANDA STREET, TURN RIGHT INTO LEDWABA STREET, PROCEED INTO CROSS ROAD, PROCEED AND TURN LEFT INTO TSAMAYA ROAD, PROCEED AND ENTER MAMELODI EAST TAXI RANK, OFFLOAD AND ALL THE WAY.

7.1.1.2 DENNEBOOM/MAMELODI EAST TAXI RANK (Origin), MARABASTAD VIA GEZINA/SOUTPAN/CHAMBELIN (Destination) - GPTSHMATA1903A4(1001MY1001IF00052052)FROM MAMELODI EAST TAXI RANK, LOAD, TURN LEFT INTO TSAMAYA ROAD, TURN RIGHT INTO CROSS ROAD, PROCEED INTO LEDWABA STREET, PROCEED INTO SIBANDA STREET, TURN RIGHT INTO TSAMAYA ROAD, PASS DENNEBOOM TAXI RANK, PROCEED TO STORMVEOL ROAD, TURN LEFT INTO SOUTPAN ROAD, PROCEED TO DR SALVAGE ROAD, PROCEED STRAIGHT INTO BLOED STREET, OFFLOAD AND LOAD, PROCEED AND TURN RIGHT INTO JERUSALEM STREET, PROCEED AND ENTER MARABASTAD MAIN TAXI RANK, OFFLOAD AND LOAD.

RETURN USING SAME ROUTE

7.1.1.2 DENNEBOOM/MAMELODI EAST TAXI RANK (Origin), SILVERLAKE TEMORARY ALLOCATED TAXI RANK (Destination) - GPTSHMATA1920(1001MY1000MM00052112)FROM DENNEBOOM/MAMELODI EAST TAXI RANK LOAD, PROCEED AND JOIN MASAKHANE ROAD, PROCEED AND JOIN SIMON VER MOOTEN ROAD DROP OFF AND LOAD, PROCEED AND TURN LEFT INTO LYNWOOD ROAD DROP OFF AND LOAD, PROCEED AND PASS HANSDRIJDOM ROAD, PROCEED STRAIGHT INTO SILVERLAKE TEMPORARY ALLOCATED TAXI RANK DROP OFF AND LOAD.

RETURN

FROM SILVERLAKE TEMPORARY ALLOCATED TAXI RANK LOAD, PROCEED AND JOIN LYNWOOD ROAD, PROCEED STRAIGHT AND TURN RIGHT INTO SIMON VER MOOTEN ROAD DROP OFF AND LOAD, PROCEED AND JOIN ZASAM STREET DROP OFF AND LOAD, PROCEED AND TURN RIGHT INTO MASAKHANE ROAD, PROCEED INTO DENNEBOOM/MAMELODI EAST TAXI RANK. 7.1.1.3 DENNEBOOM/MAMELODI EAST TAXI RANK (Origin), CONSTANTIA PARK TEMPORARY ALLOCATED TAXI RANK (Destination) - GPTSHMATA1921(1001MY1205OE00052114)FROM DENNEBOOM/MAMELODI EAST TAXI RANK LOAD, PROCEED AND JOIN MASAKHANE ROAD, PROCEED AND JOIN SIMON VER MOOTEN ROAD DROP OFF AND LOAD, PROCEED AND TURN RIGHT INTO LYNWOOD ROAD DROP OFF AND LOAD, PROCEED AND TURN LEFT INTO GENERAL LOUIS BOTHA AVENUE DROP OFF AND LOAD, PROCEED STRAIGHT AND TURN LEFT INTO ATTER BURY ROAD DROP OFF AND LOAD, PROCEED TURN RIGHT INTO WINDSOR DRIVE DROP OFF AND LOAD, PROCEED AND TURN RIGHT INTO JAQUELINE STREET DROP OFF AND LOAD, PROCEED TURN LEFT INTO SERENE STREET DROP OFF AND LOAD, PROCEED AND TURN LEFT INTO SERENE STREET DROP OFF AND LOAD, PROCEED AND TURN LEFT INTO ISIE SMUTS STREET DROP OFF AND LOAD, PROCEED AND TURN LEFT INTO DUVERNOY STREET DROP OFF AND LOAD, PROCEED STRAIGHT INTO CONSTANTIA PARK TEMPORARY ALLOCATED TAXI RANK DROP OFF AND LOAD.

RETURN BACK THE SAME ROUTE, DROP OFF AND LOAD.

7.1.1.3 DENNEBOOM/MAMELODI EAST TAXI RANK (Origin), SILVERLAKE TEMORARY ALLOCATED TAXI RANK (Destination) - GPTSHMATA1920A1(1001MY1000MM00052113)FROM DENNEBOOM/MAMELODI EAST TAXI RANK LOAD, PROCEED INTO MASAKHANE ROAD, PROCEED AND JOIN SIMON VER MOOTEN ROAD DROP OFF AND LOAD, PROCEED AND TURN LEFT INTO OLD PRETORIA ROAD DROP OFF AND LOAD, PROCEED AND TURN RIGHT INTO LIBERTAS ROAD DROP OFF AND LOAD, PROCEED AND TURN LEFT INTO STELLENBERG ROAD DROP OFF AND LOAD, PROCEED AND PASS HANSDRIJDOM ROAD, PROCEED INTO TRADE CENTRE DROP OFF AND LOAD.

RETURN BACK THE SAME ROUTE, DROP OFF AND LOAD.

7.1.1.3 DENNEBOOM/MAMELODI EAST TAXI RANK (Origin), CENTURION TAXI RANK (Destination) -GPTSHMATA1926(1001MY1001KT00052120)FROM DENNEBOOM/MAMELODI EAST MAIN TAXI RANK, LOAD, PROCEED INTO MASAKHANE ROAD, PROCEED INTO WATLOO ROAD, PROCEED INTO WATERMEYER ROAD, PROCEED AND TURN RIGHT INTO N4 WEST, PROCEED ANDD TURN LEFT INTO N1 SOUTH, PROCEED AND OFFRAMP LEFT INTO JOHN VOSTER DRIVE, PROCEED AND TURN RIGHT INTO LENCHEN AVENUE, TURN LEFT INTO SOUTH STREET, TURN LEFT INTO CENTURION MAIN TAXI RANK, OFFLOAD AND LOAD.

RETURN TRIP.

FROM CENTURION MAIN TAXI RANK, LOAD, TURN RIGHT INTO SOUTH STREET, PROCEED AND TURN RIGHT INTO HEUEEL STREET, PROCEED AND TURN LEFT INTO JOHN VOSTER DRIVE, PROCEED AND TURN LEFT INTO N1 NORTH, PROCEED AND TURN LEFT INTO N4 EAST, PROCEED AND TURN LEFT INTO WATERMEYER ROAD, PROCEED AINTO WATLOO ROAD, TURN LEFT INTO ZASM STREET, PROCEED AND TURN RIGHT INTO MASAKHANE ROAD, PROCEED AND ENTER DENNEBOOM STATION MAIN TAXI RANK, OFFLOAD AND LOAD,

7.1.1.3 DENNEBOOM STATION MAIN TAXI RANK (Origin), NELLMAPIUS\EXT1,2,3,4 (Destination) -GPTSHMATA1916(1001MY1001PO00052312)FROM DENNEBOOM STATION MAIN TAXI RANK .TURN LEFT INTO MASAKHANE ROAD,JOIN SIMON VERMOOTEN ROAD,DROP OFF AND LOAD,TURN LEFT INTO PRETORIA ROAD,TURN LEFT INTO LOV DRIVE AVENUE INTO NELLMAPIUS. DROP OFF AND LOAD.

RETURN BACK THE SAME ROUTES.

7.1.1.3 DENNEBOOM/MAMELODI EAST TAXI RANK (Origin), WONDERBOOM STATION/WONDERPARK/ROSSLYN (Destination) - GPTSHMATA1931A1(1001MY1000N900052125)FROM DENNEBOOM/MAMELODI EAST TAXI RANK LOAD, INTO TSAMAYA ROAD PROCEED AND JOIN STORMVOEL PROCEED TURN RIGHT INTO N1 TO PIETERSBURG PROCEED TURN LEFT INTO ZAMBESI DRIVE PROCEED PASS KOLONADE, SINOVILLE PROCEED AND TURN RIGHT INTO LAVENDER ROAD, TURN LEFT INTO ONDERSTEPOORT, PROCEED AND PASS AKASIA, PROCEED AND JOIN BRITS ROAD PROCEED AND JOIN ROSSELYN ROAD, PROCEED STRAIGHT INTO ROSSLYN TAXI RANK DROP OFF AND LOAD.

RETURN BACK THE SAME ROUTE. DROP OFF AND LOAD.

7.1.1.3 DENNEBOOM/MAMELODI EAST TAXI RANK (Origin), TEMBISA OAKMOOR TAXI RANK (Destination) -GPTSHMATA1932(1001MY1001MK10052126)FROM DENNEBOOM/MAMELODI EAST TAXI RANK LOAD, PROCEED AND JOIN MASAKHANE ROAD, PROCEED AND JOIN WATLOO ROAD, PROCEED AND JOIN WATER MEYER ROAD, TURN RIGHT INTO N4 WEST, PROCEED AND TURN LEFT INTO N1 SOUTH, PROCEED TURN LEFT INTO JAN SMUTS OFF RAMP (R21) PROCEED AND TURN LEFT INTO OLIFANTSFONTEIN OFF RAMP, TURN RIGHT OLD KEMPTON PARK ROAD DROP OFF, PROCEED STRAIGHT AND TURN LEFT INTO OLD KEMPTON PARK DROP OFF ROAD, TURN RIGHT INTO TEMBISA SOUTH ROAD DROP OFF, PROCEED AND TURN LEFT INTO BRIAN MAZIBUKO STREET DROP OFF, PROCEED STRAIGHT INTO TEMBISA OAKMOOR TAXI RANK DROP OFF AND LOAD.

RETURN BACK THE SAME ROUTE.

7.1.1.3 DENNEBOOM/MAMELODI EAST TAXI RANK (Origin), TEMBISA OAKMOOR TAXI RANK (Destination) -GPTSHMATA1932A1(1001MY1001MK10052127)FROM DENNEBOOM/MAMELODI EAST TAXI RANK LOAD, PROCEED AND JOIN MASAKHANE ROAD, PROCEED AND JOIN WATLOO ROAD, PROCEED AND JOIN WATER MEYER ROAD, TURN RIGHT INTO N4 WEST, PROCEED AND TURN LEFT INTO N1 SOUTH, PROCEED TURN LEFT INTO BOTHA AVENUE, DROP OFF AT IRENE STATION, PROCEED AND JOIN IRENE ROAD, PROCEED STRAIGHT UNTIL AT OLIFANTS FONTEIN ROAD DROP OFF, PROCEED AND PASS TEMBISA HOSPITAL DROP OFF, PROCEED AND JOIN BRIAN MAZIBUKO STREET, PROCEED STRAIGHT INTO TEMBISA OAKMOOR TAXI RANK DROP OFF AND LOAD.

RETURN BACK THE SAME ROUTE.

7.1.1.3 DENNEBOOM STATION MAIN TAXI RANK (Origin), EKANGALA TEMPORARY ALLOCATED TAXI RANK (Destination) - GPTSHMATA1929(1001MY1201D410052123)FROM DENNEBOOM STATION LOAD, TURN RIGHT INTO TSAMAYA ROAD, PROCEED AND TURN LEFT INTO BAVIAAN ROAD,PROCEED AND RIGHT INTO CULLINAN ROAD, PROCEED AND PASS CULLINAN SHOPPING CENTRE, PROCEED AND TURN LEFT INTO BRONKORSPRUIT ROAD, PROCEED AND TURN RIGHT INTO EKANGALA TAXI RANK, OFFLOAD AND LOAD.

RETURN SAME ROUTE

7.1.1.3 DENNEBOOM/MAMELODI EAST TAXI RANK (Origin), WONDERBOOM STATION/WONDERPARK/ROSSLYN (Destination) - GPTSHMATA1931(1001MY1000N800052124)FROM DENNEBOOM/MAMELODI EAST TAXI RANK LOAD, INTO TSAMAYA ROAD PROCEED AND JOIN STORMVOEL PROCEED TURN RIGHT INTO N1 TO PIETERSBURG PROCEED TURN LEFT INTO ZAMBESI DRIVE PROCEED PASS KOLONADE, SINOVILLE PROCEED AND TURN RIGHT INTO LAVENDER ROAD, TURN LEFT INTO ONDERSTEPOORT ROAD TURN LEFT INTO M1 TO PRETORIA PROCEED UPTO WONDERBOOM STATION DROP OFF AND LOAD, TURN RIGHT INTO RACHEL DE BEER STREET PROCEED PASS THERESA PARK DROP OFF, PROCEED ON RACHEL DE BEER, PROCEED AND JOIN BRITS ROAD, CROSS OVER (R80) MABOPANE HIGHWAY TURN RIGHT INTO HEINRICH AVENUE TURN RIGHT INTO WONDERPARK SHOPPING CENTRE DROP OFF AND LOAD, FROM WONDERPARK SHOPPING CENTRE TURN LEFT INTO HEINRICH AVENUE TURN LEFT INTO BRITS ROAD PROCEED AND TURN LEFT INTO R80 MABOPANE HIGHWAY PROCEED UNTIL AT ROSSLYN OFF RAMP TURN LEFT INTO BRITS ROAD PROCEED AND JOIN ROSSLYN ROAD INTO ROSSLYN SHOPPING CENTRE DROP OFF AND LOAD,

RETURN BACK SAME ROUTE TO WONDERBOOM STATION, TURN RIGHT INTO ONDERSTEPOORT ROAD PROCEED AND TURN RIGHT INTO LAVENDER ROAD PROCEED AND TURN LEFT INTO ZAMBESI ROAD PROCEED, PASS SINOVILLE, PASS KOLONADE PROCEED AND TURN RIGHT INTO N1 SOUTH PROCEED AND TURN LEFT INTO STORNVOEL / MAMELODI OFF RAMP PROCEED AND TURN LEFT STORMVOEL ROAD TURN RIGHT INTO MASAKHANE ROAD TURN RIGHT INTO ZASM STREET, TURN RIGHT INTO DENNEBOOM STATION DROP OFF.

7.1.1.3 DENNEBOOM/MAMELODI EAST TAXI RANK (Origin), MIDRAND/ALEXANDRA/SANDTON CITY (Destination) -GPTSHMATA1927(1001MY1001KO10052121)FROM DENNEBOOM/MAMELODI EAST MAIN TAXI RANK, LOAD, PROCEED INTO MASAKHANE ROAD, PROCEED INTO WATLOO ROAD, PROCEED STRAIGHT INTO WATERMEYER ROAD, PROCEED AND TURN RIGHT INTO N4 WEST, PROCEED AND TURN LEFT N1 SOUTH, PROCEED AND PASS CENTURION, PROCEED TURN LEFT INTO OLD JOHANNESBURG ROAD, PROCEED AND TURN RIGHT INTO BRAKFONTEIN ROAD, PROCEED AND TURN LEFT INTO OLD JOHANNESBURG ROAD, PROCEED AND TURN RIGHT INTO R562 WEST, TURN LEFT INTO NOORDWYK LEYER ROAD, PLROCEED AND TURN LEFT INTO VODACOM BOULEVARD, OFFLOAD ONLY, TURN BACK INTO BOULEVARD ROAD, PROCEED AND TURN LEFT INTO NOORDWYK LEYER ROAD, PROCEED AND TURN LEFT INTO NEW ROAD AVENUE, PROCEED AND TURN RIGHT INTO OLD PRETORIA MAIN ROAD, PROCEED AND TURN LEFT INTO SUID STREET, PROCEED INTO MIDRAND TAXI RANK, OFFLOAD ONLY, TURN RIGHT INTO SUID STREET, TURN LEFT INTO OLD PRETORIA MAIN ROAD, PROCEED AND TURN RIGHT INTO ALLENDALE ROAD, TURN LEFT MI SOUTH. PROCEED AND OFFRAMP LEFT INTO WOODMEAD ROAD, PROCEED AND TURN LEFT INTO WOODMEAD DRIVE, PROCEED AND TURN RIGHT INTO PRETORIA MAIN ROAD, PROCEED AND TURN LEFT INTO WATT AVENUE, PROCEED AND TURN LEFT INTO THIRD AVENUE, PROCEED INTO ALEXANDER MAIN TAXI RANK, OFFLOAD ONLY, PROCEED AND TURN RIGHT INTO THIRD AVENUE, PROCEED AND TURN LEFT INTO OLD PRETORIA MAIN ROAD, PROCEED AND TURN RIGHT INTO M85 (ARTRIGHT DRIVE), PROCEED AND TURN LEFT INTO KATHERINE AVENUE, TURN RIGHT SANDTON CITY MAIN TAXI RANK, OFFLOAD AND LOAD.

RETURN BACK USING SAME ROUTE.

7.1.1.4 DENNEBOOM/MAMELODI EAST TAXI RANK (Origin), HAMMANSKRAAL/KOPANONG MAIN TAXI RANK (Destination)

- GPTSHMATA1928(1001MY1001N100052122)FROM DENNEBOOM STATION MAIN TAXI RANK, LOAD, TURN LEFT INTO TSAMAYA ROAD, PROCEED STRAIGHT INTO STORMVOEL STREET, PROCEED AND TURN RIGHT INTO N1 NORTH, PROCEED TURN LEFT AT WALLMANSTHAL OFF RAMP, TURN RIGHT INTO R101 NORTH, PROCEED AND CROSS DOUGLAS ROAD, PROCEED AND TURN LEFT INTO HAMMANSKRAAL/KOPANONG MAIN TAXI RANK.

FROM HAMMANSKRAAL KOPANONG MAIN TAXI RANK, LOAD, TURN RIGHT INTO HERMAN STREET, TURN RIGHT INTO R101, TURN LEFT TOWARDS WALLMANSTHAL ROAD, PROCEED AND TURN RIGHT INTO N1 SOUTH, PROCEED AND TURN LEFT INTO STORMVOEL/MAMELODI OFF RAMP, PROCEED AND TURN LEFT STORMVOEL ROAD, PROCEED AND TURN RIGHT INTO MASAKHANE ROAD, TURN RIGHT INTO ZASM STREET, PROCEE INTO DENNEBOOM MAIN TAXI RANK. OFFLOAD AND LOAD

- 7.1.1.4 DENNEBOOM/MAMELODI EAST TAXI RANK (Origin), Cullinan (Oak Ave & R513) (Destination) -GPTSH(MATA)1930(1001QA1000Q210120460)FROM DENNEBOOM/ MAMELODI EAST TAXI RANK LOAD, TURN RIGHT INTO TSAMAYA ROAD, PROCEED AND TURN LEFT INTO BAVIAAN ROAD, PROCEED AND RIGHT INTO CULLINAN ROAD, PROCEED STRAIGHT INTO CULLINAN SHOPPING CENTRE DROP OFF AND LOAD, AND RETURN BACK SAME ROUTE TO DENNEBOOM /MAMELODI EAST TAXI RANK.
- 7.1.1.4 DENNEBOOM STATION MAIN TAXI RANK (Origin), DENNILTON MAIN TAXI RANK* (Destination) -GPSTH(MATA)1933 (1001MY10020G00170533)FROM DENNEBOOM/ MAMELODI EAST TAXI RANK LOAD, TURN RIGHT INTO TSAMAYA ROAD, PROCEED AND TURN LEFT INTO BAVIAAN ROAD, PROCEED STRAIGHT AND JOIN MOLOTO, PROCEED AND PASS MOLOTO VILLAGE, PROCEED AND TURN LEFT INTO KWAMHLANGA TAXI RANK, OFF LOAD AND RETURN BACK TO MOLOTO ROAD, PROCEED AND TURN RIGHT INTO DENNILTON ROAD, PROCEED AND OFFF LOAD AT MOTHETSI SHOPPING CENTER, PHILADELPHIA HOSPITAL, TURN RIGHT INTO VERINA ROAD, TURN LEFT INTO DENNILTON TAXI RANK, OFFLOAD AND LOAD.

RETURN BACK SAME ROUTE TO DENNEBOOM /MAMELODI EAST TAXI RANK.

7.1.1.4 DENNEBOOM\MAMELODI MAIN TAXI RANK (Origin), CENTURION TAXI RANK (Destination) -

GPTSH(MATA)1935(1001P91001KT00170561)ALTERNATIVE: From N1 turn left into Rigel Avenue, turn right into Rigel Avenue proceed straight and turn left into Nepture street proceed and turn left into Orion street and turn right into Muskejaad street proceed turn right into Cliff street proceed into Skilpal street proceed and turn left into Elephant street proceed and turn left into Cliff street.

Proceed and off rand into Delmas Road turn right into Hans strydom proceed and join M10 Sunderland Ridge turn left into Kruger Avenue turn right into Hofmeyer turn left into Botha Avenue proceed and turn right into M19 Cantonment Road.

Proceed and join Rabie proceed and turn left into Jean Avenue proceed and turn right into Hendrick Verwoed Avenue. Proceed and turn left into Embarkment road proceed and turn right into Gordon Hood and turn left into Heuwel Avenue proceed and turn right into Mike Crawford street proceed into Centurion taxi rank. RETURN ROUTE FROM CENTURION TO MAMELODI

Nellmapius to John Voster.

From Centurion main taxi rank proceed and turn right into South street proceed and turn right into Heuwel street proceed and turn left into John Voster proceed and turn left into Nellmapius road proceed straight pass R21 proceed and turn left into Delmas Road proceed and turn right into N1 north proceed and join N4 proceed and turn left into Water Meyer proceed and join Watloo Road proceed and turn right into Tsamaya Road, proceed and turn right into Denneboom main taxi rank.

7.1.1.4 Silverton (Old Pretoria Rd) (Origin), EASTLYN PLAZA MAIN TAXI RANK (Destination) -

GPTSH(MATA)1936(1000PH1001TZ00170565)From Silverton station on Moreleta street proceed straight towards west turn right into Dykor street proceed straight, turn left into Stormvoel street proceed straight turn right into Malgas road and turn left into East Lynn taxi rank. Drop off and load all the way.

B. From Silverton station on Moreleta street towards west proceed straight turn right into Cresswell street proceed turn left into koedoespoort street proceed straight into Baviaanspoort road and turn left into Malgas street and turn left into East Lynn taxi tank. Drop off and load all the way.

7.1.1.4 Silverton (Old Pretoria Rd) (Origin), Silverton (Old Pretoria Rd) (Destination) -

GPTSH(MATA)1937(1000PH1000PH00170570)FROM SILVERTON RAILWAY STATION TO AROUND SILVERTON AREA

From Silverton station on Moreleta street towards west proceed straight turn left into Cresswell street proceed turn right into Pretoria Road proceed straight turn left into Cussonia street proceed straight turn left into Onida street proceed join Fakkel street proceed straight turn left into Moreleta street to Silverton station load and off load. Drop off and load all the way.

B. From Silverton station on Moreleta street toward west into Dykor street proceed straight turn left into Pretoria street proceed and turn right into Fakkel street proceed and turn left into President street proceed straight turn left into Van wyk street proceed straight turn left into Jansmyn street proceed and turn right into Fountain street proceed turn left into Moreleta street. Proceed up to Silverton station informal taxi rank, drop off and load all the way.

7.1.1.4 DENNEBOOM\MAMELODI MAIN TAXI RANK (Origin), DE LA REY (Lyttleton Manor) (Destination) -

GPTSH(MATA)1938(1001P91372YD00170574)ALTERNATIVE

From Denneboom – Simon Ver Mooten turn left proceed – drop and load on corner Hans Strydom (M10) and R104 (Bronkhorstpruit) proceed straight drop and load into Mooiplaas A.H. proceed into Pienaarspoort A.H. area drop and load proceed and turn right on R515 (R25) Kempton park.

Proceed into Bapsfontein A.H. Road. Proceed drop & load in Donkerhoek A.H. area proceed drop/load in Boschkop A.H. area proceed drop/load in Kanana informal settlement area.

Proceed and turn left into R25 drop/load on Rietfontein A.H. area proceed drop/load in Dorstfontein A.H. area proceed drop/load in Vaalbank A.H. area. Proceed and turn left into Dela Ray street proceed turn right into Lamhan street informal taxi rank.

Return the same route drop off and load all the way.

RETURN ROUTE

From Onbekend informal taxi rank proceed straight on R25 Bronkhorstpruit Road proceed and pass corner M6 and R25 informal taxi rank proceed on R25 north and turn left into R515 (R25) proceed and turn left into R104 proceed and turn right into Hans Strydom proceed into Mamelodi East taxi rank drop off and load all the way.

7.1.1.4 DENNEBOOM STATION MAIN TAXI RANK (Origin), Ga-Kgapane (Duiwelskloof) (Destination) -

GPTSH(MATA)1939(1001MY1208Q810278267)DENNEBOOM /MAMELODI EAST TAXI RANK. GA-KGAPANE MAIN TAXI RANK FROM DENNEBOOM/MAMELODI EAST TAXI RANK, LOAD, TURN LEFT INTO TSAMAYA ROAD, PROCEED STRAIGHT AND JOIN STORMVOEL ROAD, TURN RIGHT INTO N1 NORTH, OFFRAMP INTO TZANEEN ROAD, PROCEED AND PASS PIETERSBURG, TURN RIGHT INTO SOLOMON DALE ROAD, PROCEED AND PASS MOEKETSI RAILWAY STATION, JOIN DUIWELKLOOF ROAD, TURN LEFT INTO MODJADJI DRIVE, TURN LEFT INTO GA-KGAPANE MAIN TAXI RANK. OFF-LOAD AND LOAD. RETURN BACK SAME ROUTE TO DENNEBOOM /MAMELODI EAST TAXI RANK.

7.1.1.4 DENNEBOOM/MAMELODI EAST TAXI RANK (Origin), SOSHANGUVE (SOSHANGUVE) (Destination) -GPTSH(MATA)1936A(1001QA1000MW00170899)From Denneboom Taxi Rank in Mamelodi via Stormvoel Road into N1 High way join to Bakwena Platinum Road- join Mabopane High Way (R80) – join Commissioner Street- proceed and turn right into Buitekant Street – proceed and turn left into Rietgat Taxi Rank and back to Mamelodi using the same route off loading only.

From Rietgat Taxi rank in Soshanguve- turn right into Buitekant Street- proceed into Commissioner Street – join Mabopane High Way (R80) join Bakwena Platinum Road join N1 High Way into Stormvoel Road turn right into Denneboom Taxi rank off loading only and return back to Soshanguve using the same route. ALTERNATIVE ROUTE

From Denneboom Taxi Rank in Mamelodi turn left into Stormvoel road, proceed with Stormvoel road, turn right into N1 Pietersburg High Way proceed and turn left into Walmanstal R163 road proceed and turn right into Hammanskraal R101 road, turn right into Rooival R101 road proceed and turn right into Soutpans M35 road, proceed and turn left into Soshanguve road and turn right into Commissioner road proceed and turn right into Buitekant Street proceed and turn left into Rietgat Taxi Rank in Soshanguve and return using the same route(back to denneboom taxi rank) in Mamelodi.

7.1.1.4 MAMELODI EAST TEMPORARY ALLOCATED TAXI RANK (Origin), ROSSLYN MAIN TAXI RANK (Destination) -GPTSH(MATA)1931A1(10024D1001Q600170903)From Mamelodi East informal Taxi Rank join Baviaan Road proceed and turn left into Zambezi/ cullinan Road proceed, drop and load at Baviaanspoort, kameeldrift, Zambezi Shopping mall, kolonade, Sinoville proceed and turn right into Lavender road, turn left into Onderstepoort, proceed and pass Akasia proceed and join Brits Road proceed and join Rosslyn road proceed and turn left into Rosslyn Shopping Centre proceed and turn left into Rosslyn Taxi Rank drop and load all the way.

1) AOGPGP0128008 2 2) MUKHACANI ELIAS CHAUKE 5801055857086	3) UNIT 241, SOS Taxi Association	HANGUVE, TSHWANE, 0152 Menlyn า
4) not available N	lew OL	5) 1 x 15 (Seating))
6)		Gazette Number:	GPGTSHW925 (22 Aug 2019)

- 7.1.) Proposed List of Routes
- 7.1.1.) Minibus taxi-type service
- 7.1.1.1. BELLE OMBRE MAIN TAXI RANK (Origin), WILLOWS SHOPPING COMPLEX INFORMAL TAXI RANK (Destination) -GPTSH(MEPTA)2301(1001R91001R300058565)FROM BELLE OMBRE STATION MAINTAXI RANK, LOAD; PROCEED INTO PRINSLOO STREET SUB-RANK, PROCEED WITH PRINSLOO STREET, TURN LEFT INTO SCHOEMAN STREET, JOIN PARK STREET, LOAD AND OFF-LOAD, PROCEED WITH PARK STREET INTO BURNETT STREET OR TURN RIGHT INTO KIRKNESS STREET, LOAD AND OFF-LOAD, TURN LEFT INTO LYNWOOD STREET, LOAD AND OFF-LOAD, PROCEED WITH LYNWOOD ROAD, TURN RIGHT INTO SIMON VERMOOTEN STREET, TURN RIGHT INTO ROSSOUW STREET OR PROCEED STRAIGHT WITH LYNWOOD ROAD TO WAPADRAND.

THE SAME ROUTE BACK TO BELLE-OMBRE. USING SKINNER STREET, TURN RIGHT INTO VAN DER WALT STREET. PROCEED AND TURN LEFT INTO BLOED STREET. PROCEED INTO JERUSALEM STREET. TURN RIGHT INTO BOOM STREET AND TURN LEFT INTO POTGIETER STREET; PROCEED INTO BELLE-OMBRE STATION MAIN TAXI RANK.

7.1.1.2. BELLE OMBRE STATION MAIN TAXI RANK (Origin), MORELETA PARK TAXI RANK (Destination) -

GPTSHMEPTA2305(1001RA1001UL00055456)FROM BELLE-OMBRE STATION MAIN TAXI RANK, LOAD, JOIN SCHUBART STREET, TURN LEFT INTO STRUBEN STREET, PROCEED AND TURN RIGHT INTO TO PRINSLOO STREET SUB-RANK, PROCEED AND TURN LEFT INTO RISSIK STREET, LOAD AND OFF-LOAD PROCEED TO WALKER STREET, LOAD AND OFF-LOAD, PROCEED TO CHARLES STREET, LOAD AND OFF-LOAD, TURN RIGHT INTO ATTERBURY ROAD, LOAD AND OFF-LOAD AT MENLYN CENTRE, TURN RIGHT INTO LOIS STREET, TURN LEFT INTO GARSFONTEIN ROAD, LOAD AND OFF-LOAD, TURN RIGHT INTO RUBENSTEIN ROAD, LOAD AND OFF-LOAD, TURN LEFT INTO WEKKER STREET, LOAD AND OFF-LOAD, TURN RIGHT INTO JACQUES STREET, TURN LEFT INTO RUBENSTEIN ROAD, LOAD AND OFF-LOAD, TURN LEFT INTO HANS STRYDOM STREET, TURN LEFT INTO GEN. LOUIS BOTHA AVENUE, LOAD AND OFF-LOAD, TURN LEFT INTO GARSFONTEIN ROAD, TURN RIGHT INTO LOIS STREET, PROCEED INTO GARSFONTEIN ROAD TO MOOIKLOOF RIDGE, LOAD AND OFF-LOAD.

7.1.1.3. LYNWOODRIDGE SHOPPING CENTRE TAXI RANK (TEMPORARY ALLOCATED RANK) (Origin), BELLE OMBRE MAIN TAXI RANK (Destination) - GPTSHBOTA0601(1000MH1001KK00052437)FROM LYNWOODRIDGE SHOPPING CENTRE MAIN TAXI RANK, LOAD, TURN LEFT INTO KERKNESS STREET, PROCEED AND TURN LEFT INTO FRESIA STREET, TURN LEFT INTO JACOSON DRIVE, TURN RIGHT INTO LYNWOOD ROAD, PROCEED STRAIGHT, OFFLOAD AND LOAD UNTIL EASTWOOD STREET, TURN RIGHT AND LEFT INTO PARK STREET, OFFLOAD AND LOAD, PROCEED AND TURN LEFT INTO NELSON MANDELA DRIVE, PROCEED UNTIL WALKER STREET, TURN RIGHT INTO VANDER WALT STREET,(EXCHANGE PASSENGERS), PROCEED STRAIGHT UNTIL BLOED STREET, OFFLOAD AND LOAD, OTHER PROCEED LEFT WITH VISAGIE STREET, AND TURN RIGHT INTO POTGIETER STREET, TURN LEFT INTO BLOED STREET, TUR NRIGHT INTO JERUSALEM STREET, OFFLOAD AND LOAD, TURN RIGHT INTO BOOM STREET, PROCEED STRAIGHT AND TURN LEFT INTO POTGIETER STREET, PROCEED AND ENTER BELLE OMBRE TAXI RANK,OFFLOAD AND LOAD.

RETURN ROUTE:

FROM BELLE OMBRE MAIN TAXI RANK, LOAD, TURN LEFT INTO BOOM STREET, PROCEED INTO SCHUBAART STREET, LEFT INTO STREUBEN STREET, LOAD, TURN RIGHT INTO DU TOIT STREET, TURN RIGHT INTO NELSON MANDELA DRIVE, PROCEED AND TURN LEFT INTO SCHOEMAN STREET, TURN RIGHT INTO PARK STREET, OFFLOAD AND LOAD, TURN RIGHT INTO BENNET STREET, OFFLOAD AND LOAD, PROCEED AND TURN RIGHT INTO DUNKELD STREET, OFFLOAD AND LOAD, TURN RIGHT INTO DUNKELD STREET, OFFLOAD AND LOAD, TURN RIGHT INTO DUNKELD STREET, OFFLOAD AND LOAD, PROCEED AND TURN RIGHT INTO LYNWOOD ROAD, OFFLOAD AND LOAD, PROCEED AND TURN RIGHT INTO M11, TURN LEFT INTO M10, TURN LEFT INTO M6 LYNWOOD ROAD, OFFLOAD AND LOAD, TURN RIGHT INTO JACOBSON DRIVE, TURN RIGHT INTO FRESSIA AND ENTER LYNWOOD SHOPPING CENTRE MAIN TAXI RANK. DROP OFF AND LOAD.

7.1.1.4. LYNWOODRIDGE SHOPPING CENTRE TAXI RANK (TEMPORARY ALLOCATED RANK) (Origin), BOSCHKOP TEMPORARY ALLOCATED TAXI RANK (Destination) - GPTSHBOTA0602(1000MH1000MI00052438)FROM LYNWOOD TEMPORARY ALLOCATED TAXI RANK, LOAD, TURN LEFT TO FREESIE STREET, TURN LEFT INTO JACKOBSON DRIVE, TURN LEFT INTO M6 (LYNNWOOD ROAD), PROCEED STRAIGHT TO ZWAVESPORT, OFFLOAD AND LOAD ALONG THE WAY, PROCEED STRAIGHT TO TIEGERPOORT PLOTS, OFFLOAD AND LOAD, PROCEED AND TURN RIGHT INTO R25, TURN LEFT INTO GTA SHOPPING CENTRE, OFFLOAD AND LOAD,

RETURN ROUTE.

FROM BOSCHKOP TEMPORARY ALLOCATED TAXI RANK, LOAD, PROCEED INTO R25, TURN LEFT TO R515, PROCEED AND TURN LEFT INTO R631, OFFLOAD AND LOAD, PROCEED TO TIERGERPOORT PLOTS, OFFLOAD AND LOAD, PROCEED STRAIGHT TO ZWAVESPORT, OFFLOAD AND LOAD, PROCEED STRAIGHT TO BOSCHKOP POLICE STATION, OFFLOAD AND LOAD, PROCEED STRAIGHT TO MOOIPLAAS, OFFLOAD AND LOAD, PROCEED STRAIGHT TO M6 WAPADRAND, OFFLOAD AND LOAD, PROCEED STRAIGHT TO LYNNWOOD SHOPPING CENTRE, OFFLOAD AND LOAD.

7.1.1.5. LYNWOODRIDGE SHOPPING CENTRE TAXI RANK (TEMPORARY ALLOCATED RANK) (Origin), SILVERLAKE TEMPORARY ALLOCATED TAXI RANK (Destination) - GPTSHBOTA0604(1000MH1001PS00052440)FROM LYNNWOOD SHOPPING CENTER TEMPORARY ALLOCATED TAXI RANK, LOAD, TURN LEFT INTO FRASIEER STREET, TURN LEFT INTO JACOBSON DRIVE, TURN LEFT INTO M6, OFFLOAD ONLY, TURN LEFT INTO SIMON VERMOOTEN, OFFLOAD AND LOAD, PROCEED AND TURN RIGHT INTO FURROW WEG, OFFLOAD AND LOAD, TURN LEFT VERGELEGEN, TURN RIGHT INTO STELLBURG WEG, OFFLOAD AND LAOD, TURN LEFT INTO HANS STRIJDOM, TURN RIGHT INTO VON BACKSTROM PROCEED AND ENTER SILVER LAKES SHOPPING CENTRE, OFFLOAD AND LOAD.

RETURN ROUTE

FROM SILVERLAKES TURN LEFT INTO M10 (HANS STRYDOM), TURN RIGHT INTO STELLEBURG WEG, TURN LEFT INTO VERGELEGEN, TURN RIGHT INTO FURROW WEG, TURN LEFT INTO SIMON VERMOTEN, TURN RIGHT INTO M6 LYNNWOOD ROAD, OFF-LOAD AND LOAD, PROCEED AND TURN RIGHT INTO JACOBSON ROAD, TURN RIGHT INTO FRASIEER STREET, PROCEED INTO LYNNWOOD SHOPPING CENTRE TEMPORARY ALLOCATED TAXI RANK, OFFLOAD AND LOAD.

7.1.1.6. LYNNWOOD TEMPORARY ALLOCATED RANK (Origin), MOOIKLOOF TEMPORARY ALLOCATED TAXI RANK (Destination) - GPTSHBOTA0603(1000MH1001MC00052439)FROM LYNNWOOD TEMPORARY ALLOCATED TAXI RANK, LOAD, TURN LEFT INTO FRASIEER STREET, TURN LEFT INTO JACKOBSON DRIVE, TURN LEFT INTO M6 LYNNWOOD ROAD, OFFLOAD AND LOAD, TURN RIGHT INTO M10 (HANS STRYDOM ROAD), OFFLOAD AND LOAD, PROCEED AND TURN LEFT INTO M11, OFFLOAD AND LOAD, PROCEED TO MOOIKLOOF, OFFLOAD AND LOAD. RETURN ROUTE

FROM MOOIKLOOF JOIN M11, PRECEDE STRAIGHT INTO M6 (LYNNWOOD ROAD), OFFLOAD AND ROAD, PROCEED AND TURN RIGHT INTO LYNNWOOD SHOPPING CENTRE.

7.1.1.7. BELLE OMBRE STATION MAIN TAXI RANK (Origin), GASFONTEIN MAIN TAXI RANK (Destination) -GPTSHMEPTA2302(1001RA1001UI00055451)FROM BELLE-OMBRE STATION MAIN TAXI RANK, LOAD, PROCEED INTO SCHUBART STREET, TURN LEFT INTO STRUBEN STREET, PROCEED AND TURN RIGHT INTO PRINSLOO STREET SUB-RANK, PROCEED WITH PRINSLOO STREET AND TURN LEFT INTO SCHOEMAN STREET, JOIN PARK STREET, LOAD AND OFF-LOAD, TURN RIGHT INTO KIRKNNESS STREET, LOAD AND OFF-LOAD, TURN LEFT INTO LYNWOOD ROAD, LOAD AND OFF-LOAD, PROCEED WITH LYNWOOD ROAD AND TURN RIGHT INTO GLENWOOD, ROAD LOAD AND OFF-LOAD, JOIN JACQUELINE ROAD AND PROCEED TO GARSFONTEIN EXTENSION 10 TAXI RANK, DROP OFF AND LOAD.

RETURN USING SAME ROUTE.

7.1.1.8. BELLE OMBRE STATION MAIN TAXI RANK (Origin), FARIE GLEN MAIN TAXI RANK (Destination) -GPTSHMEPTA2303(1001RA1001UJ00055453)FROM BELLE-OMBRE STATION MAIN TAXI RANK, LOAD, PROCEED INTO SCHUBART STREET, TURN LEFT INTO STRUBEN STREET, PROCEED AND TURN RIGHT INTO PRINSLOO STREET SUB-RANK, PROCEED WITH PRINSLOO STREET AND TURN LEFT INTO SCHOEMAN STREET, JOIN PARK STREET, LOAD AND OFF-LOAD, TURN RIGHT INTO KIRKNNESS STREET, LOAD AND OFF-LOAD, TURN LEFT INTO LYNWOOD ROAD, LOAD AND OFF-LOAD, PROCEED WITH LYNWOOD ROAD AND TURN RIGHT INTO ATTERBURY ROAD, OFFLOAD AND LOAD, TURN LEFT INTO CLIFFENDALE ROAD, PROCEED TO OLD FARM ROAD, TURN RIGHT INTO OBERON STREET, LOAD AND OFF-LOAD, TURN LEFT INTO ATTERBURY ROAD, LOAD AND OFF-LOAD, TURN RIGHT INTO HANS STRYDOM DRIVE. PROCEED AND TURN RIGHT INTO ATTEBURY ROAD. SAME ROUTE OPPOSITE TO BELLE-OMBRE USING THE SAME ROUTE UP TO SKINNER STREET. PROCEED WITH SKINNER STREET AND TURN RIGHT INTO VAN DER WALT STREET. PROCEED AND TURN LEFT INTO BLOED STREET. PROCEED AND TURN RIGHT INTO

VAN DER WALT STREET. PROCEED AND TURN LEFT INTO BLOED STREET. PROCEED AND TURN LEFT INTO JERUSALEM STREET. PROCEED AND TURN RIGHT INTO BOOM STREET. PROCEED AND TURN LEFT INTO BELLE-OMBRE STATION MAIN TAXI RANK.

7.1.1.9. BELLE OMBRE STATION MAIN TAXI RANK (Origin), CONSTANTIA PARK TAXI RANK (Destination) -GPTSHMEPTA2304(1001RA1001UK00055454)FROM BELLE-OMBRE STATION MAIN TAXI RANK, LOAD, PROCEED INTO SCHUBART STREET, TURN LEFT INTO STRUBEN STREET, PROCEED AND TURN RIGHT INTO TO PRINSLOO STREET SUB-RANK, PROCEED WITH PRINSLOO STREET, TURN LEFT INTO RISSIK STREET, LOAD AND OFF-LOAD, PROCEED WITH RISSIK STREET INTO WALKER STREET, LOAD AND OFF-LOAD, PROCEED TO CHARLES STREET, TURN RIGHT INTO FERHESEN STREET, LOAD AND OFF-LOAD AT BROOKLYN SQUARE, JOIN WATERKLOOF ROAD AND TURN LEFT INTO ALBERT STREET, TURN RIGHT INTO DELY ROAD, LOAD AND OFF-LOAD, PROCEED TO LOIS STREET AND TURN LEFT INTO ROSSLYN STREET, LOAD AND OFF-LOAD, TURN RIGHT AT GEN-LOUIS BOTHA DRIVE, TURN LEFT INTO ISSISMUTS STREET, LOAD AND OFF-LOAD, TURN LEFT INTO GARSFONTEIN ROAD, PROCEED TO DELY ROAD, ENTER CONSTANTIA PARK TAXI RANK, OFFLOAD AND LOAD,

FOLLOW THE SAME ROUTE BACK TO BELLE-OMBRE VIA VAN DER WALT STREET, TURN LEFT INTO BLOED STREET, PROCEED AND JOIN JERUSALEM STREET. PROCEED AND TURN RIGHT INTO BOOM STREET. TURN LEFT INTO POTGIETER STREET, PROCEED INTO BELLE OMBRE STATION MAIN TAXI RANK.

1) AOGPGP0128008 2) MUKHACANI ELIAS CHAUKE 3 5801055857086

4) not available New OL

6)

3) UNIT 241, SOSHANGUVE, TSHWANE, 0152 Menlyn Taxi Association
5) 1 x 15 (Seating)
Gazette Number: GPGTSHW925 (22 Aug 2019)

7.1.) Proposed List of Routes

- 7.1.1.) Minibus taxi-type service
- 7.1.1.1. BELLE OMBRE STATION MAIN TAXI RANK (Origin), CONSTANTIA PARK TAXI RANK (Destination) -GPTSHMEPTA2304(1001RA1001UK00055454)FROM BELLE-OMBRE STATION MAIN TAXI RANK, LOAD, PROCEED INTO SCHUBART STREET, TURN LEFT INTO STRUBEN STREET, PROCEED AND TURN RIGHT INTO TO PRINSLOO STREET SUB-RANK, PROCEED WITH PRINSLOO STREET, TURN LEFT INTO RISSIK STREET, LOAD AND OFF-LOAD, PROCEED WITH RISSIK STREET INTO WALKER STREET, LOAD AND OFF-LOAD, PROCEED TO CHARLES STREET, TURN RIGHT INTO FERHESEN STREET, LOAD AND OFF-LOAD AT BROOKLYN SQUARE, JOIN WATERKLOOF ROAD AND TURN LEFT INTO ALBERT STREET, TURN RIGHT INTO DELY ROAD, LOAD AND OFF-LOAD, PROCEED TO LOIS STREET AND TURN LEFT INTO ROSSLYN STREET, LOAD AND OFF-LOAD, TURN RIGHT AT GEN-LOUIS BOTHA DRIVE, TURN LEFT INTO ISSISMUTS STREET, LOAD AND OFF-LOAD, TURN LEFT INTO GARSFONTEIN ROAD, PROCEED TO DELY ROAD, ENTER CONSTANTIA PARK TAXI RANK, OFFLOAD AND LOAD,

FOLLOW THE SAME ROUTE BACK TO BELLE-OMBRE VIA VAN DER WALT STREET, TURN LEFT INTO BLOED STREET, PROCEED AND JOIN JERUSALEM STREET. PROCEED AND TURN RIGHT INTO BOOM STREET. TURN LEFT INTO POTGIETER STREET, PROCEED INTO BELLE OMBRE STATION MAIN TAXI RANK.

- 7.1.1.2. BELLE OMBRE STATION MAIN TAXI RANK (Origin), MORELETA PARK TAXI RANK (Destination) -GPTSHMEPTA2305(1001RA1001UL00055456)FROM BELLE-OMBRE STATION MAIN TAXI RANK, LOAD, JOIN SCHUBART STREET, TURN LEFT INTO STRUBEN STREET, PROCEED AND TURN RIGHT INTO TO PRINSLOO STREET SUB-RANK, PROCEED AND TURN LEFT INTO RISSIK STREET, LOAD AND OFF-LOAD PROCEED TO WALKER STREET, LOAD AND OFF-LOAD, PROCEED TO CHARLES STREET, LOAD AND OFF-LOAD, TURN RIGHT INTO ATTERBURY ROAD, LOAD AND OFF-LOAD AT MENLYN CENTRE, TURN RIGHT INTO LOIS STREET, TURN LEFT INTO GARSFONTEIN ROAD, LOAD AND OFF-LOAD, TURN RIGHT INTO RUBENSTEIN ROAD, LOAD AND OFF-LOAD, TURN LEFT INTO WEKKER STREET, LOAD AND OFF-LOAD, TURN RIGHT INTO JACQUES STREET, TURN LEFT INTO RUBENSTEIN ROAD, LOAD AND OFF-LOAD, TURN LEFT INTO HANS STRYDOM STREET, TURN LEFT INTO GEN. LOUIS BOTHA AVENUE, LOAD AND OFF-LOAD, TURN LEFT INTO GARSFONTEIN ROAD, TURN RIGHT INTO LOIS STREET, PROCEED INTO GARSFONTEIN ROAD TO MOOIKLOOF RIDGE, LOAD AND OFF-LOAD.
- 7.1.1.3. BELLE OMBRE STATION MAIN TAXI RANK (Origin), GASFONTEIN MAIN TAXI RANK (Destination) -GPTSHMEPTA2302(1001RA1001UI00055451)FROM BELLE-OMBRE STATION MAIN TAXI RANK, LOAD, PROCEED INTO SCHUBART STREET, TURN LEFT INTO STRUBEN STREET, PROCEED AND TURN RIGHT INTO PRINSLOO STREET SUB-RANK, PROCEED WITH PRINSLOO STREET AND TURN LEFT INTO SCHOEMAN STREET, JOIN PARK STREET, LOAD AND OFF-LOAD, TURN RIGHT INTO KIRKNNESS STREET, LOAD AND OFF-LOAD, TURN LEFT INTO LYNWOOD ROAD, LOAD AND OFF-LOAD, PROCEED WITH LYNWOOD ROAD AND TURN RIGHT INTO GLENWOOD, ROAD LOAD AND OFF-LOAD, JOIN JACQUELINE ROAD AND PROCEED TO GARSFONTEIN EXTENSION 10 TAXI RANK, DROP OFF AND LOAD.

RETURN USING SAME ROUTE.

7.1.1.4. BELLE OMBRE STATION MAIN TAXI RANK (Origin), FARIE GLEN MAIN TAXI RANK (Destination) -GPTSHMEPTA2303(1001RA1001UJ00055453)FROM BELLE-OMBRE STATION MAIN TAXI RANK, LOAD, PROCEED INTO SCHUBART STREET, TURN LEFT INTO STRUBEN STREET, PROCEED AND TURN RIGHT INTO PRINSLOO STREET SUB-RANK, PROCEED WITH PRINSLOO STREET AND TURN LEFT INTO SCHOEMAN STREET, JOIN PARK STREET, LOAD AND OFF-LOAD, TURN RIGHT INTO KIRKNNESS STREET, LOAD AND OFF-LOAD, TURN LEFT INTO LYNWOOD ROAD, LOAD AND OFF-LOAD, PROCEED WITH LYNWOOD ROAD AND TURN RIGHT INTO ATTERBURY ROAD, OFFLOAD AND LOAD, TURN LEFT INTO CLIFFENDALE ROAD, PROCEED TO OLD FARM ROAD, TURN RIGHT INTO OBERON STREET, LOAD AND OFF-LOAD, TURN LEFT INTO ATTERBURY ROAD, LOAD AND OFF-LOAD, TURN RIGHT INTO HANS STRYDOM DRIVE. PROCEED AND TURN RIGHT INTO ATTEBURY ROAD. SAME ROUTE OPPOSITE TO BELLE-OMBRE USING THE SAME ROUTE UP TO SKINNER STREET. PROCEED WITH SKINNER STREET AND TURN RIGHT INTO VAN DER WALT STREET. PROCEED AND TURN LEFT INTO BLOED STREET. PROCEED AND TURN RIGHT INTO

VAN DER WALT STREET. PROCEED AND TURN LEFT INTO BLOED STREET. PROCEED AND TURN LEFT INTO JERUSALEM STREET. PROCEED AND TURN RIGHT INTO BOOM STREET. PROCEED AND TURN LEFT INTO BELLE-OMBRE STATION MAIN TAXI RANK.

7.1.1.5. LYNNWOOD TEMPORARY ALLOCATED RANK (Origin), MOOIKLOOF TEMPORARY ALLOCATED TAXI RANK (Destination) - GPTSHBOTA0603(1000MH1001MC00052439)FROM LYNNWOOD TEMPORARY ALLOCATED TAXI RANK, LOAD, TURN LEFT INTO FRASIEER STREET, TURN LEFT INTO JACKOBSON DRIVE, TURN LEFT INTO M6 LYNNWOOD ROAD, OFFLOAD AND LOAD, TURN RIGHT INTO M10 (HANS STRYDOM ROAD), OFFLOAD AND LOAD, PROCEED AND TURN LEFT INTO M11, OFFLOAD AND LOAD, PROCEED TO MOOIKLOOF, OFFLOAD AND

LOAD.

RETURN ROUTE

FROM MOOIKLOOF JOIN M11, PRECEDE STRAIGHT INTO M6 (LYNNWOOD ROAD), OFFLOAD AND ROAD, PROCEED AND TURN RIGHT INTO LYNNWOOD SHOPPING CENTRE.

7.1.1.6. LYNWOODRIDGE SHOPPING CENTRE TAXI RANK (TEMPORARY ALLOCATED RANK) (Origin), SILVERLAKE TEMPORARY ALLOCATED TAXI RANK (Destination) - GPTSHBOTA0604(1000MH1001PS00052440)FROM LYNNWOOD SHOPPING CENTER TEMPORARY ALLOCATED TAXI RANK, LOAD, TURN LEFT INTO FRASIEER STREET, TURN LEFT INTO JACOBSON DRIVE, TURN LEFT INTO M6, OFFLOAD ONLY, TURN LEFT INTO SIMON VERMOOTEN, OFFLOAD AND LOAD, PROCEED AND TURN RIGHT INTO FURROW WEG, OFFLOAD AND LOAD, TURN LEFT VERGELEGEN, TURN RIGHT INTO STELLBURG WEG, OFFLOAD AND LAOD, TURN LEFT INTO HANS STRIJDOM, TURN RIGHT INTO VON BACKSTROM PROCEED AND ENTER SILVER LAKES SHOPPING CENTRE, OFFLOAD AND LOAD.

RETURN ROUTE

FROM SILVERLAKES TURN LEFT INTO M10 (HANS STRYDOM), TURN RIGHT INTO STELLEBURG WEG, TURN LEFT INTO VERGELEGEN, TURN RIGHT INTO FURROW WEG, TURN LEFT INTO SIMON VERMOTEN, TURN RIGHT INTO M6 LYNNWOOD ROAD, OFF-LOAD AND LOAD, PROCEED AND TURN RIGHT INTO JACOBSON ROAD, TURN RIGHT INTO FRASIEER STREET, PROCEED INTO LYNNWOOD SHOPPING CENTRE TEMPORARY ALLOCATED TAXI RANK, OFFLOAD AND LOAD.

7.1.1.7. LYNWOODRIDGE SHOPPING CENTRE TAXI RANK (TEMPORARY ALLOCATED RANK) (Origin), BELLE OMBRE MAIN TAXI RANK (Destination) - GPTSHBOTA0601(1000MH1001KK00052437)FROM LYNWOODRIDGE SHOPPING CENTRE MAIN TAXI RANK, LOAD, TURN LEFT INTO KERKNESS STREET, PROCEED AND TURN LEFT INTO FRESIA STREET, TURN LEFT INTO JACOSON DRIVE, TURN RIGHT INTO LYNWOOD ROAD, PROCEED STRAIGHT, OFFLOAD AND LOAD UNTIL EASTWOOD STREET, TURN RIGHT AND LEFT INTO PARK STREET, OFFLOAD AND LOAD, PROCEED AND TURN LEFT INTO NELSON MANDELA DRIVE, PROCEED UNTIL WALKER STREET, TURN RIGHT INTO VANDER WALT STREET,(EXCHANGE PASSENGERS), PROCEED STRAIGHT UNTIL BLOED STREET, OFFLOAD AND LOAD, OTHER PROCEED LEFT WITH VISAGIE STREET, AD TURN RIGHT INTO POTGIETER STREET, TURN LEFT INTO BLOED STREET, TUR NRIGHT INTO JERUSALEM STREET, OFFLOAD AND LOAD, TURN RIGHT INTO BOOM STREET, PROCEED STRAIGHT AND TURN LEFT INTO POTGIETER STREET, PROCEED AND ENTER BELLE OMBRE TAXI RANK,OFFLOAD AND LOAD.

RETURN ROUTE:

FROM BELLE OMBRE MAIN TAXI RANK, LOAD, TURN LEFT INTO BOOM STREET, PROCEED INTO SCHUBAART STREET, LEFT INTO STREUBEN STREET, LOAD, TURN RIGHT INTO DU TOIT STREET, TURN RIGHT INTO NELSON MANDELA DRIVE, PROCEED AND TURN LEFT INTO SCHOEMAN STREET, TURN RIGHT INTO PARK STREET, OFFLOAD AND LOAD, TURN RIGHT INTO BENNET STREET, OFFLOAD AND LOAD, PROCEED AND TURN RIGHT INTO DUNKELD STREET, OFFLOAD AND LOAD, TURN RIGHT INTO DUXBERRY STREET, OFFLOAD AND LOAD, PROCEED AND TURN RIGHT INTO DUNKELD STREET, OFFLOAD AND LOAD, TURN RIGHT INTO DUXBERRY STREET, OFFLOAD AND LOAD, PROCEED AND TURN LEFT INTO LYNWOOD ROAD, OFFLOAD AND LOAD, PROCEED AND TURN RIGHT INTO M11, TURN LEFT INTO M10, TURN LEFT INTO M6 LYNWOOD ROAD, OFFLOAD AND LOAD, TURN RIGHT INTO JACOBSON DRIVE, TURN RIGHT INTO FRESSIA AND ENTER LYNWOOD SHOPPING CENTRE MAIN TAXI RANK. DROP OFF AND LOAD.

7.1.1.8. LYNWOODRIDGE SHOPPING CENTRE TAXI RANK (TEMPORARY ALLOCATED RANK) (Origin), BOSCHKOP TEMPORARY ALLOCATED TAXI RANK (Destination) - GPTSHBOTA0602(1000MH1000MI00052438)FROM LYNWOOD TEMPORARY ALLOCATED TAXI RANK, LOAD, TURN LEFT TO FREESIE STREET, TURN LEFT INTO JACKOBSON DRIVE, TURN LEFT INTO M6 (LYNNWOOD ROAD), PROCEED STRAIGHT TO ZWAVESPORT, OFFLOAD AND LOAD ALONG THE WAY, PROCEED STRAIGHT TO TIEGERPOORT PLOTS, OFFLOAD AND LOAD, PROCEED AND TURN RIGHT INTO R25, TURN LEFT INTO GTA SHOPPING CENTRE, OFFLOAD AND LOAD,

RETURN ROUTE.

FROM BOSCHKOP TEMPORARY ALLOCATED TAXI RANK, LOAD, PROCEED INTO R25, TURN LEFT TO R515, PROCEED AND TURN LEFT INTO R631, OFFLOAD AND LOAD, PROCEED TO TIERGERPOORT PLOTS, OFFLOAD AND LOAD, PROCEED STRAIGHT TO ZWAVESPORT, OFFLOAD AND LOAD, PROCEED STRAIGHT TO BOSCHKOP POLICE STATION, OFFLOAD AND LOAD, PROCEED STRAIGHT TO MOOIPLAAS, OFFLOAD AND LOAD, PROCEED STRAIGHT TO M6 WAPADRAND, OFFLOAD AND LOAD, PROCEED STRAIGHT TO LYNNWOOD SHOPPING CENTRE, OFFLOAD AND LOAD.

7.1.1.9. BELLE OMBRE MAIN TAXI RANK (Origin), WILLOWS SHOPPING COMPLEX INFORMAL TAXI RANK (Destination) -GPTSH(MEPTA)2301(1001R91001R300058565)FROM BELLE OMBRE STATION MAINTAXI RANK, LOAD; PROCEED INTO PRINSLOO STREET SUB-RANK, PROCEED WITH PRINSLOO STREET, TURN LEFT INTO SCHOEMAN STREET, JOIN PARK STREET, LOAD AND OFF-LOAD, PROCEED WITH PARK STREET INTO BURNETT STREET OR TURN RIGHT INTO KIRKNESS STREET, LOAD AND OFF-LOAD, TURN LEFT INTO LYNWOOD STREET, LOAD AND OFF-LOAD, PROCEED WITH LYNWOOD ROAD, TURN RIGHT INTO SIMON VERMOOTEN STREET, TURN

RIGHT INTO ROSSOUW STREET OR PROCEED STRAIGHT WITH LYNWOOD ROAD TO WAPADRAND.

THE SAME ROUTE BACK TO BELLE-OMBRE. USING SKINNER STREET, TURN RIGHT INTO VAN DER WALT STREET. PROCEED AND TURN LEFT INTO BLOED STREET. PROCEED INTO JERUSALEM STREET. TURN RIGHT INTO BOOM STREET AND TURN LEFT INTO POTGIETER STREET; PROCEED INTO BELLE-OMBRE STATION MAIN TAXI RANK.

1) AOGPGP0128008	2) MUKHACANI ELIAS CHAUKE	 UNIT 241, SOSH	HANGUVE, TSHWANE, 0152 Menlyn
4	5801055857086	Taxi Association	
 4) not available 6) 	New OL	5) 1 x 15 (Seating) Gazette Number:	GPGTSHW925 (22 Aug 2019)

7.1.) Proposed List of Routes

7.1.1.) Minibus taxi-type service

7.1.1.1. BELLE OMBRE MAIN TAXI RANK (Origin), WILLOWS SHOPPING COMPLEX INFORMAL TAXI RANK (Destination) -GPTSH(MEPTA)2301(1001R91001R300058565)FROM BELLE OMBRE STATION MAINTAXI RANK, LOAD; PROCEED INTO PRINSLOO STREET SUB-RANK, PROCEED WITH PRINSLOO STREET, TURN LEFT INTO SCHOEMAN STREET, JOIN PARK STREET, LOAD AND OFF-LOAD, PROCEED WITH PARK STREET INTO BURNETT STREET OR TURN RIGHT INTO KIRKNESS STREET, LOAD AND OFF-LOAD, TURN LEFT INTO LYNWOOD STREET, LOAD AND OFF-LOAD, PROCEED WITH LYNWOOD ROAD, TURN RIGHT INTO SIMON VERMOOTEN STREET, TURN RIGHT INTO ROSSOUW STREET OR PROCEED STRAIGHT WITH LYNWOOD ROAD TO WAPADRAND.

THE SAME ROUTE BACK TO BELLE-OMBRE. USING SKINNER STREET, TURN RIGHT INTO VAN DER WALT STREET. PROCEED AND TURN LEFT INTO BLOED STREET. PROCEED INTO JERUSALEM STREET. TURN RIGHT INTO BOOM STREET AND TURN LEFT INTO POTGIETER STREET; PROCEED INTO BELLE-OMBRE STATION MAIN TAXI RANK.

7.1.1.2. LYNWOODRIDGE SHOPPING CENTRE TAXI RANK (TEMPORARY ALLOCATED RANK) (Origin), BOSCHKOP TEMPORARY ALLOCATED TAXI RANK (Destination) - GPTSHBOTA0602(1000MH1000MI00052438)FROM LYNWOOD TEMPORARY ALLOCATED TAXI RANK, LOAD, TURN LEFT TO FREESIE STREET, TURN LEFT INTO JACKOBSON DRIVE, TURN LEFT INTO M6 (LYNNWOOD ROAD), PROCEED STRAIGHT TO ZWAVESPORT, OFFLOAD AND LOAD ALONG THE WAY, PROCEED STRAIGHT TO TIEGERPOORT PLOTS, OFFLOAD AND LOAD, PROCEED AND TURN RIGHT INTO R25, TURN LEFT INTO GTA SHOPPING CENTRE, OFFLOAD AND LOAD,

RETURN ROUTE.

FROM BOSCHKOP TEMPORARY ALLOCATED TAXI RANK, LOAD, PROCEED INTO R25, TURN LEFT TO R515, PROCEED AND TURN LEFT INTO R631, OFFLOAD AND LOAD, PROCEED TO TIERGERPOORT PLOTS, OFFLOAD AND LOAD, PROCEED STRAIGHT TO ZWAVESPORT, OFFLOAD AND LOAD, PROCEED STRAIGHT TO BOSCHKOP POLICE STATION, OFFLOAD AND LOAD, PROCEED STRAIGHT TO MOOIPLAAS, OFFLOAD AND LOAD, PROCEED STRAIGHT TO M6 WAPADRAND, OFFLOAD AND LOAD, PROCEED STRAIGHT TO LYNNWOOD SHOPPING CENTRE, OFFLOAD AND LOAD.

7.1.1.3. LYNWOODRIDGE SHOPPING CENTRE TAXI RANK (TEMPORARY ALLOCATED RANK) (Origin), BELLE OMBRE MAIN TAXI RANK (Destination) - GPTSHBOTA0601(1000MH1001KK00052437)FROM LYNWOODRIDGE SHOPPING CENTRE MAIN TAXI RANK, LOAD, TURN LEFT INTO KERKNESS STREET, PROCEED AND TURN LEFT INTO FRESIA STREET, TURN LEFT INTO JACOSON DRIVE, TURN RIGHT INTO LYNWOOD ROAD, PROCEED STRAIGHT, OFFLOAD AND LOAD UNTIL EASTWOOD STREET, TURN RIGHT AND LEFT INTO PARK STREET, OFFLOAD AND LOAD, PROCEED AND TURN LEFT INTO NELSON MANDELA DRIVE, PROCEED UNTIL WALKER STREET, TURN RIGHT INTO VANDER WALT STREET,(EXCHANGE PASSENGERS), PROCEED STRAIGHT UNTIL BLOED STREET, OFFLOAD AND LOAD, OTHER PROCEED LEFT WITH VISAGIE STREET, AND TURN RIGHT INTO POTGIETER STREET, TURN LEFT INTO BLOED STREET, TUR NRIGHT INTO JERUSALEM STREET, OFFLOAD AND LOAD, TURN RIGHT INTO BOOM STREET, PROCEED STRAIGHT AND TURN LEFT INTO POTGIETER STREET, PROCEED AND ENTER BELLE OMBRE TAXI RANK,OFFLOAD AND LOAD.

RETURN ROUTE:

FROM BELLE OMBRE MAIN TAXI RANK, LOAD, TURN LEFT INTO BOOM STREET, PROCEED INTO SCHUBAART STREET, LEFT INTO STREUBEN STREET, LOAD, TURN RIGHT INTO DU TOIT STREET, TURN RIGHT INTO NELSON MANDELA DRIVE, PROCEED AND TURN LEFT INTO SCHOEMAN STREET, TURN RIGHT INTO PARK STREET, OFFLOAD AND LOAD, TURN RIGHT INTO BENNET STREET, OFFLOAD AND LOAD, PROCEED AND TURN RIGHT INTO DUNKELD STREET, OFFLOAD AND LOAD, TURN RIGHT INTO DUXBERRY STREET, OFFLOAD AND LOAD, PROCEED AND TURN RIGHT INTO DUNKELD STREET, OFFLOAD AND LOAD, TURN RIGHT INTO DUXBERRY STREET, OFFLOAD AND LOAD, PROCEED AND TURN RIGHT INTO MINN LEFT INTO LYNWOOD ROAD, OFFLOAD AND LOAD, PROCEED AND TURN RIGHT INTO M11, TURN LEFT INTO M10, TURN LEFT INTO M6 LYNWOOD ROAD, OFFLOAD AND LOAD, TURN RIGHT INTO JACOBSON DRIVE, TURN RIGHT INTO FRESSIA AND ENTER LYNWOOD SHOPPING CENTRE MAIN TAXI RANK. DROP OFF AND LOAD.

7.1.1.4. LYNWOODRIDGE SHOPPING CENTRE TAXI RANK (TEMPORARY ALLOCATED RANK) (Origin), SILVERLAKE TEMPORARY ALLOCATED TAXI RANK (Destination) - GPTSHBOTA0604(1000MH1001PS00052440)FROM LYNNWOOD SHOPPING CENTER TEMPORARY ALLOCATED TAXI RANK, LOAD, TURN LEFT INTO FRASIEER STREET, TURN LEFT INTO JACOBSON DRIVE, TURN LEFT INTO M6, OFFLOAD ONLY, TURN LEFT INTO SIMON VERMOOTEN, OFFLOAD AND LOAD, PROCEED AND TURN RIGHT INTO FURROW WEG, OFFLOAD AND LOAD, TURN LEFT VERGELEGEN, TURN RIGHT INTO STELLBURG WEG, OFFLOAD AND LAOD, TURN LEFT INTO HANS STRIJDOM, TURN RIGHT INTO VON BACKSTROM PROCEED AND ENTER SILVER LAKES SHOPPING CENTRE, OFFLOAD AND LOAD.

RETURN ROUTE

FROM SILVERLAKES TURN LEFT INTO M10 (HANS STRYDOM), TURN RIGHT INTO STELLEBURG WEG, TURN LEFT INTO VERGELEGEN, TURN RIGHT INTO FURROW WEG, TURN LEFT INTO SIMON VERMOTEN, TURN RIGHT INTO M6 LYNNWOOD ROAD, OFF-LOAD AND LOAD, PROCEED AND TURN RIGHT INTO JACOBSON ROAD, TURN RIGHT INTO FRASIEER STREET, PROCEED INTO LYNNWOOD SHOPPING CENTRE TEMPORARY ALLOCATED TAXI RANK, OFFLOAD AND LOAD.

7.1.1.5. LYNNWOOD TEMPORARY ALLOCATED RANK (Origin), MOOIKLOOF TEMPORARY ALLOCATED TAXI RANK (Destination) - GPTSHBOTA0603(1000MH1001MC00052439)FROM LYNNWOOD TEMPORARY ALLOCATED TAXI RANK, LOAD, TURN LEFT INTO FRASIEER STREET, TURN LEFT INTO JACKOBSON DRIVE, TURN LEFT INTO M6 LYNNWOOD ROAD, OFFLOAD AND LOAD, TURN RIGHT INTO M10 (HANS STRYDOM ROAD), OFFLOAD AND LOAD, PROCEED AND TURN LEFT INTO M11, OFFLOAD AND LOAD, PROCEED TO MOOIKLOOF, OFFLOAD AND LOAD. RETURN ROUTE

FROM MOOIKLOOF JOIN M11, PRECEDE STRAIGHT INTO M6 (LYNNWOOD ROAD), OFFLOAD AND ROAD, PROCEED AND TURN RIGHT INTO LYNNWOOD SHOPPING CENTRE.

- 7.1.1.6. BELLE OMBRE STATION MAIN TAXI RANK (Origin), FARIE GLEN MAIN TAXI RANK (Destination) -GPTSHMEPTA2303(1001RA1001UJ00055453)FROM BELLE-OMBRE STATION MAIN TAXI RANK, LOAD, PROCEED INTO SCHUBART STREET, TURN LEFT INTO STRUBEN STREET, PROCEED AND TURN RIGHT INTO PRINSLOO STREET SUB-RANK, PROCEED WITH PRINSLOO STREET AND TURN LEFT INTO SCHOEMAN STREET, JOIN PARK STREET, LOAD AND OFF-LOAD, TURN RIGHT INTO KIRKNNESS STREET, LOAD AND OFF-LOAD, TURN LEFT INTO LYNWOOD ROAD, LOAD AND OFF-LOAD, PROCEED WITH LYNWOOD ROAD AND TURN RIGHT INTO ATTERBURY ROAD, OFFLOAD AND LOAD, TURN LEFT INTO CLIFFENDALE ROAD, PROCEED TO OLD FARM ROAD, TURN RIGHT INTO OBERON STREET, LOAD AND OFF-LOAD, TURN LEFT INTO ATTERBURY ROAD, LOAD AND OFF-LOAD, TURN RIGHT INTO HANS STRYDOM DRIVE. PROCEED AND TURN RIGHT INTO ATTEBURY ROAD. SAME ROUTE OPPOSITE TO BELLE-OMBRE USING THE SAME ROUTE UP TO SKINNER STREET. PROCEED WITH SKINNER STREET AND TURN RIGHT INTO VAN DER WALT STREET. PROCEED AND TURN LEFT INTO BLOED STREET. PROCEED AND TURN LEFT INTO JERUSALEM STREET. PROCEED AND TURN RIGHT INTO BLOED STREET. PROCEED AND TURN LEFT INTO BELLE-OMBRE STATION MAIN TAXI RANK.
- 7.1.1.7. BELLE OMBRE STATION MAIN TAXI RANK (Origin), MORELETA PARK TAXI RANK (Destination) -GPTSHMEPTA2305(1001RA1001UL00055456)FROM BELLE-OMBRE STATION MAIN TAXI RANK, LOAD, JOIN SCHUBART STREET, TURN LEFT INTO STRUBEN STREET, PROCEED AND TURN RIGHT INTO TO PRINSLOO STREET SUB-RANK, PROCEED AND TURN LEFT INTO RISSIK STREET, LOAD AND OFF-LOAD PROCEED TO WALKER STREET, LOAD AND OFF-LOAD, PROCEED TO CHARLES STREET, LOAD AND OFF-LOAD, TURN RIGHT INTO ATTERBURY ROAD, LOAD AND OFF-LOAD AT MENLYN CENTRE, TURN RIGHT INTO LOIS STREET, TURN LEFT INTO GARSFONTEIN ROAD, LOAD AND OFF-LOAD, TURN RIGHT INTO RUBENSTEIN ROAD, LOAD AND OFF-LOAD, TURN LEFT INTO WEKKER STREET, LOAD AND OFF-LOAD, TURN RIGHT INTO JACQUES STREET, TURN LEFT INTO RUBENSTEIN ROAD, LOAD AND OFF-LOAD, TURN LEFT INTO HANS STRYDOM STREET, TURN LEFT INTO GEN. LOUIS BOTHA AVENUE, LOAD AND OFF-LOAD, TURN LEFT INTO GARSFONTEIN ROAD, TURN RIGHT INTO LOIS STREET, PROCEED INTO GARSFONTEIN ROAD TO MOOIKLOOF RIDGE, LOAD AND OFF-LOAD.
- 7.1.1.8. BELLE OMBRE STATION MAIN TAXI RANK (Origin), CONSTANTIA PARK TAXI RANK (Destination) -GPTSHMEPTA2304(1001RA1001UK00055454)FROM BELLE-OMBRE STATION MAIN TAXI RANK, LOAD, PROCEED INTO SCHUBART STREET, TURN LEFT INTO STRUBEN STREET, PROCEED AND TURN RIGHT INTO TO PRINSLOO STREET SUB-RANK, PROCEED WITH PRINSLOO STREET, TURN LEFT INTO RISSIK STREET, LOAD AND OFF-LOAD, PROCEED WITH RISSIK STREET INTO WALKER STREET, LOAD AND OFF-LOAD, PROCEED TO CHARLES STREET, TURN RIGHT INTO FERHESEN STREET, LOAD AND OFF-LOAD AT BROOKLYN SQUARE, JOIN WATERKLOOF ROAD AND TURN LEFT INTO ALBERT STREET, TURN RIGHT INTO DELY ROAD, LOAD AND OFF-LOAD, PROCEED TO LOIS STREET AND TURN LEFT INTO ROSSLYN STREET, LOAD AND OFF-LOAD, PROCEED TO D

RIGHT AT GEN-LOUIS BOTHA DRIVE, TURN LEFT INTO ISSISMUTS STREET, LOAD AND OFF-LOAD, TURN LEFT INTO GARSFONTEIN ROAD, PROCEED TO DELY ROAD, ENTER CONSTANTIA PARK TAXI RANK, OFFLOAD AND LOAD,

FOLLOW THE SAME ROUTE BACK TO BELLE-OMBRE VIA VAN DER WALT STREET, TURN LEFT INTO BLOED STREET, PROCEED AND JOIN JERUSALEM STREET. PROCEED AND TURN RIGHT INTO BOOM STREET. TURN LEFT INTO POTGIETER STREET, PROCEED INTO BELLE OMBRE STATION MAIN TAXI RANK.

7.1.1.9. BELLE OMBRE STATION MAIN TAXI RANK (Origin), GASFONTEIN MAIN TAXI RANK (Destination) -GPTSHMEPTA2302(1001RA1001UI00055451)FROM BELLE-OMBRE STATION MAIN TAXI RANK, LOAD, PROCEED INTO SCHUBART STREET, TURN LEFT INTO STRUBEN STREET, PROCEED AND TURN RIGHT INTO PRINSLOO STREET SUB-RANK, PROCEED WITH PRINSLOO STREET AND TURN LEFT INTO SCHOEMAN STREET, JOIN PARK STREET, LOAD AND OFF-LOAD, TURN RIGHT INTO KIRKNNESS STREET, LOAD AND OFF-LOAD, TURN LEFT INTO LYNWOOD ROAD, LOAD AND OFF-LOAD, PROCEED WITH LYNWOOD ROAD AND TURN RIGHT INTO GLENWOOD, ROAD LOAD AND OFF-LOAD, JOIN JACQUELINE ROAD AND PROCEED TO GARSFONTEIN EXTENSION 10 TAXI RANK, DROP OFF AND LOAD.

RETURN USING SAME ROUTE.

1) AOGPGP012800	08 2) MUKHACANI ELIAS CHAUKE	 UNIT 241, SOSHANGUVE, TSHWANE, 0152 Menlyn
5	5801055857086	Taxi Association
 4) not available 6) 	New OL	5) 1 x 15 (Seating) Gazette Number: GPGTSHW925 (22 Aug 2019)

7.1.) Proposed List of Routes

7.1.1.) Minibus taxi-type service

7.1.1.1. BELLE OMBRE STATION MAIN TAXI RANK (Origin), GASFONTEIN MAIN TAXI RANK (Destination) -GPTSHMEPTA2302(1001RA1001UI00055451)FROM BELLE-OMBRE STATION MAIN TAXI RANK, LOAD, PROCEED INTO SCHUBART STREET, TURN LEFT INTO STRUBEN STREET, PROCEED AND TURN RIGHT INTO PRINSLOO STREET SUB-RANK, PROCEED WITH PRINSLOO STREET AND TURN LEFT INTO SCHOEMAN STREET, JOIN PARK STREET, LOAD AND OFF-LOAD, TURN RIGHT INTO KIRKNNESS STREET, LOAD AND OFF-LOAD, TURN LEFT INTO LYNWOOD ROAD, LOAD AND OFF-LOAD, PROCEED WITH LYNWOOD ROAD AND TURN RIGHT INTO GLENWOOD, ROAD LOAD AND OFF-LOAD, JOIN JACQUELINE ROAD AND PROCEED TO GARSFONTEIN EXTENSION 10 TAXI RANK, DROP OFF AND LOAD.

RETURN USING SAME ROUTE.

7.1.1.2. BELLE OMBRE STATION MAIN TAXI RANK (Origin), FARIE GLEN MAIN TAXI RANK (Destination) -GPTSHMEPTA2303(1001RA1001UJ00055453)FROM BELLE-OMBRE STATION MAIN TAXI RANK, LOAD, PROCEED INTO SCHUBART STREET, TURN LEFT INTO STRUBEN STREET, PROCEED AND TURN RIGHT INTO PRINSLOO STREET SUB-RANK, PROCEED WITH PRINSLOO STREET AND TURN LEFT INTO SCHOEMAN STREET, JOIN PARK STREET, LOAD AND OFF-LOAD, TURN RIGHT INTO KIRKNNESS STREET, LOAD AND OFF-LOAD, TURN LEFT INTO LYNWOOD ROAD, LOAD AND OFF-LOAD, PROCEED WITH LYNWOOD ROAD AND TURN RIGHT INTO ATTERBURY ROAD, OFFLOAD AND LOAD, TURN LEFT INTO CLIFFENDALE ROAD, PROCEED TO OLD FARM ROAD, TURN RIGHT INTO OBERON STREET, LOAD AND OFF-LOAD, TURN LEFT INTO ATTERBURY ROAD, LOAD AND OFF-LOAD, TURN RIGHT INTO HANS STRYDOM DRIVE. PROCEED AND TURN RIGHT INTO ATTEBURY ROAD. SAME ROUTE OPPOSITE TO BELLE-OMBRE USING THE SAME ROUTE UP TO SKINNER STREET. PROCEED WITH SKINNER STREET AND TURN RIGHT INTO VAN DER WALT STREET. PROCEED AND TURN LEFT INTO BLOED STREET. PROCEED AND TURN RIGHT INTO JERUSALEM STREET. PROCEED AND TURN RIGHT INTO BOOM STREET. PROCEED AND TURN LEFT INTO BELLE-OMBRE STATION MAIN TAXI RANK.

7.1.1.3. BELLE OMBRE STATION MAIN TAXI RANK (Origin), CONSTANTIA PARK TAXI RANK (Destination) -GPTSHMEPTA2304(1001RA1001UK00055454)FROM BELLE-OMBRE STATION MAIN TAXI RANK, LOAD, PROCEED INTO SCHUBART STREET, TURN LEFT INTO STRUBEN STREET, PROCEED AND TURN RIGHT INTO TO PRINSLOO STREET SUB-RANK, PROCEED WITH PRINSLOO STREET, TURN LEFT INTO RISSIK STREET, LOAD AND OFF-LOAD, PROCEED WITH RISSIK STREET INTO WALKER STREET, LOAD AND OFF-LOAD, PROCEED TO CHARLES STREET, TURN RIGHT INTO FERHESEN STREET, LOAD AND OFF-LOAD AT BROOKLYN SQUARE, JOIN WATERKLOOF ROAD AND TURN LEFT INTO ALBERT STREET, TURN RIGHT INTO DELY ROAD, LOAD AND

OFF-LOAD, PROCEED TO LOIS STREET AND TURN LEFT INTO ROSSLYN STREET, LOAD AND OFF-LOAD, TURN RIGHT AT GEN-LOUIS BOTHA DRIVE, TURN LEFT INTO ISSISMUTS STREET, LOAD AND OFF-LOAD, TURN LEFT INTO GARSFONTEIN ROAD, PROCEED TO DELY ROAD, ENTER CONSTANTIA PARK TAXI RANK, OFFLOAD AND LOAD,

FOLLOW THE SAME ROUTE BACK TO BELLE-OMBRE VIA VAN DER WALT STREET, TURN LEFT INTO BLOED STREET, PROCEED AND JOIN JERUSALEM STREET. PROCEED AND TURN RIGHT INTO BOOM STREET. TURN LEFT INTO POTGIETER STREET, PROCEED INTO BELLE OMBRE STATION MAIN TAXI RANK.

7.1.1.4. LYNWOODRIDGE SHOPPING CENTRE TAXI RANK (TEMPORARY ALLOCATED RANK) (Origin), SILVERLAKE TEMPORARY ALLOCATED TAXI RANK (Destination) - GPTSHBOTA0604(1000MH1001PS00052440)FROM LYNNWOOD SHOPPING CENTER TEMPORARY ALLOCATED TAXI RANK, LOAD, TURN LEFT INTO FRASIEER STREET, TURN LEFT INTO JACOBSON DRIVE, TURN LEFT INTO M6, OFFLOAD ONLY, TURN LEFT INTO SIMON VERMOOTEN, OFFLOAD AND LOAD, PROCEED AND TURN RIGHT INTO FURROW WEG, OFFLOAD AND LOAD, TURN LEFT VERGELEGEN, TURN RIGHT INTO STELLBURG WEG, OFFLOAD AND LAOD, TURN LEFT INTO HANS STRIJDOM, TURN RIGHT INTO VON BACKSTROM PROCEED AND ENTER SILVER LAKES SHOPPING CENTRE, OFFLOAD AND LOAD.

RETURN ROUTE

FROM SILVERLAKES TURN LEFT INTO M10 (HANS STRYDOM), TURN RIGHT INTO STELLEBURG WEG, TURN LEFT INTO VERGELEGEN, TURN RIGHT INTO FURROW WEG, TURN LEFT INTO SIMON VERMOTEN, TURN RIGHT INTO M6 LYNNWOOD ROAD, OFF-LOAD AND LOAD, PROCEED AND TURN RIGHT INTO JACOBSON ROAD, TURN RIGHT INTO FRASIEER STREET, PROCEED INTO LYNNWOOD SHOPPING CENTRE TEMPORARY ALLOCATED TAXI RANK, OFFLOAD AND LOAD.

7.1.1.5. LYNWOODRIDGE SHOPPING CENTRE TAXI RANK (TEMPORARY ALLOCATED RANK) (Origin), BOSCHKOP TEMPORARY ALLOCATED TAXI RANK (Destination) - GPTSHBOTA0602(1000MH1000MI00052438)FROM LYNWOOD TEMPORARY ALLOCATED TAXI RANK, LOAD, TURN LEFT TO FREESIE STREET, TURN LEFT INTO JACKOBSON DRIVE, TURN LEFT INTO M6 (LYNNWOOD ROAD), PROCEED STRAIGHT TO ZWAVESPORT, OFFLOAD AND LOAD ALONG THE WAY, PROCEED STRAIGHT TO TIEGERPOORT PLOTS, OFFLOAD AND LOAD, PROCEED AND TURN RIGHT INTO R25, TURN LEFT INTO GTA SHOPPING CENTRE, OFFLOAD AND LOAD,

RETURN ROUTE.

FROM BOSCHKOP TEMPORARY ALLOCATED TAXI RANK, LOAD, PROCEED INTO R25, TURN LEFT TO R515, PROCEED AND TURN LEFT INTO R631, OFFLOAD AND LOAD, PROCEED TO TIERGERPOORT PLOTS, OFFLOAD AND LOAD, PROCEED STRAIGHT TO ZWAVESPORT, OFFLOAD AND LOAD, PROCEED STRAIGHT TO BOSCHKOP POLICE STATION, OFFLOAD AND LOAD, PROCEED STRAIGHT TO MOOIPLAAS, OFFLOAD AND LOAD, PROCEED STRAIGHT TO M6 WAPADRAND, OFFLOAD AND LOAD, PROCEED STRAIGHT TO LYNNWOOD SHOPPING CENTRE, OFFLOAD AND LOAD.

7.1.1.6. LYNNWOOD TEMPORARY ALLOCATED RANK (Origin), MOOIKLOOF TEMPORARY ALLOCATED TAXI RANK (Destination) - GPTSHBOTA0603(1000MH1001MC00052439)FROM LYNNWOOD TEMPORARY ALLOCATED TAXI RANK, LOAD, TURN LEFT INTO FRASIEER STREET, TURN LEFT INTO JACKOBSON DRIVE, TURN LEFT INTO M6 LYNNWOOD ROAD, OFFLOAD AND LOAD, TURN RIGHT INTO M10 (HANS STRYDOM ROAD), OFFLOAD AND LOAD, PROCEED AND TURN LEFT INTO M11, OFFLOAD AND LOAD, PROCEED TO MOOIKLOOF, OFFLOAD AND LOAD.

RETURN ROUTE

FROM MOOIKLOOF JOIN M11, PRECEDE STRAIGHT INTO M6 (LYNNWOOD ROAD), OFFLOAD AND ROAD, PROCEED AND TURN RIGHT INTO LYNNWOOD SHOPPING CENTRE.

7.1.1.7. LYNWOODRIDGE SHOPPING CENTRE TAXI RANK (TEMPORARY ALLOCATED RANK) (Origin), BELLE OMBRE MAIN TAXI RANK (Destination) - GPTSHBOTA0601(1000MH1001KK00052437)FROM LYNWOODRIDGE SHOPPING CENTRE MAIN TAXI RANK, LOAD, TURN LEFT INTO KERKNESS STREET, PROCEED AND TURN LEFT INTO FRESIA STREET, TURN LEFT INTO JACOSON DRIVE, TURN RIGHT INTO LYNWOOD ROAD, PROCEED STRAIGHT, OFFLOAD AND LOAD UNTIL EASTWOOD STREET, TURN RIGHT AND LEFT INTO PARK STREET, OFFLOAD AND LOAD, PROCEED AND TURN LEFT INTO NELSON MANDELA DRIVE, PROCEED UNTIL WALKER STREET, TURN RIGHT INTO VANDER WALT STREET,(EXCHANGE PASSENGERS), PROCEED STRAIGHT UNTIL BLOED STREET, OFFLOAD AND LOAD, OTHER PROCEED LEFT WITH VISAGIE STREET, AND TURN RIGHT INTO POTGIETER STREET, TURN LEFT INTO BLOED STREET, TUR NRIGHT INTO JERUSALEM STREET, OFFLOAD AND LOAD, TURN RIGHT INTO BOOM STREET, PROCEED STRAIGHT AND TURN LEFT INTO POTGIETER STREET, PROCEED AND ENTER BELLE OMBRE TAXI RANK,OFFLOAD AND LOAD.

RETURN ROUTE:

FROM BELLE OMBRE MAIN TAXI RANK, LOAD, TURN LEFT INTO BOOM STREET, PROCEED INTO SCHUBAART STREET, LEFT INTO STREUBEN STREET, LOAD, TURN RIGHT INTO DU TOIT STREET, TURN RIGHT INTO

NELSON MANDELA DRIVE, PROCEED AND TURN LEFT INTO SCHOEMAN STREET, TURN RIGHT INTO PARK STREET, OFFLOAD AND LOAD, TURN RIGHT INTO BENNET STREET, OFFLOAD AND LOAD, PROCEED AND TURN RIGHT INTO DUNKELD STREET, OFFLOAD AND LOAD, TURN RIGHT INTO DUXBERRY STREET, OFFLOAD AND LOAD, PROCEED AND TURN LEFT INTO LYNWOOD ROAD, OFFLOAD AND LOAD, PROCEED AND TURN RTIGHT INTO M11, TURN LEFT INTO M10, TURN LEFT INTO M6 LYNWOOD ROAD, OFFLOAD AND LOAD, TURN RIGHT INTO JACOBSON DRIVE, TURN RIGHT INTO FRESSIA AND ENTER LYNWOOD SHOPPING CENTRE MAIN TAXI RANK. DROP OFF AND LOAD.

7.1.1.8. BELLE OMBRE MAIN TAXI RANK (Origin), WILLOWS SHOPPING COMPLEX INFORMAL TAXI RANK (Destination) -GPTSH(MEPTA)2301(1001R91001R300058565)FROM BELLE OMBRE STATION MAINTAXI RANK, LOAD; PROCEED INTO PRINSLOO STREET SUB-RANK, PROCEED WITH PRINSLOO STREET, TURN LEFT INTO SCHOEMAN STREET, JOIN PARK STREET, LOAD AND OFF-LOAD, PROCEED WITH PARK STREET INTO BURNETT STREET OR TURN RIGHT INTO KIRKNESS STREET, LOAD AND OFF-LOAD, TURN LEFT INTO LYNWOOD STREET, LOAD AND OFF-LOAD, PROCEED WITH LYNWOOD ROAD, TURN RIGHT INTO SIMON VERMOOTEN STREET, TURN RIGHT INTO ROSSOUW STREET OR PROCEED STRAIGHT WITH LYNWOOD ROAD TO WAPADRAND.

THE SAME ROUTE BACK TO BELLE-OMBRE. USING SKINNER STREET, TURN RIGHT INTO VAN DER WALT STREET. PROCEED AND TURN LEFT INTO BLOED STREET. PROCEED INTO JERUSALEM STREET. TURN RIGHT INTO BOOM STREET AND TURN LEFT INTO POTGIETER STREET; PROCEED INTO BELLE-OMBRE STATION MAIN TAXI RANK.

7.1.1.9. BELLE OMBRE STATION MAIN TAXI RANK (Origin), MORELETA PARK TAXI RANK (Destination) -GPTSHMEPTA2305(1001RA1001UL00055456)FROM BELLE-OMBRE STATION MAIN TAXI RANK, LOAD, JOIN SCHUBART STREET, TURN LEFT INTO STRUBEN STREET, PROCEED AND TURN RIGHT INTO TO PRINSLOO STREET SUB-RANK, PROCEED AND TURN LEFT INTO RISSIK STREET, LOAD AND OFF-LOAD PROCEED TO WALKER STREET, LOAD AND OFF-LOAD, PROCEED TO CHARLES STREET, LOAD AND OFF-LOAD, TURN RIGHT INTO ATTERBURY ROAD, LOAD AND OFF-LOAD AT MENLYN CENTRE, TURN RIGHT INTO LOIS STREET, TURN LEFT INTO GARSFONTEIN ROAD, LOAD AND OFF-LOAD, TURN RIGHT INTO RUBENSTEIN ROAD, LOAD AND OFF-LOAD, TURN LEFT INTO WEKKER STREET, LOAD AND OFF-LOAD, TURN RIGHT INTO JACQUES STREET, TURN LEFT INTO RUBENSTEIN ROAD, LOAD AND OFF-LOAD, TURN LEFT INTO HANS STRYDOM STREET, TURN LEFT INTO GEN. LOUIS BOTHA AVENUE, LOAD AND OFF-LOAD, TURN LEFT INTO GARSFONTEIN ROAD, TURN RIGHT INTO LOIS STREET, PROCEED INTO GARSFONTEIN ROAD TO MOOIKLOOF RIDGE, LOAD AND OFF-LOAD.

1) AOGPGP0128020 3	2) ELLIOT PHADISHI NCUBE 7606016065085	3) 225 CROWN AVENUE, PRETORIA, PRETORIA, 0181 PRETORIA RANDBURG SOSHANGUVE TAXI ASSOCIATION
 4) not available 6) 	New OL	5) 1 x 15 (Seating) Gazette Number: GPGTSHW925 (22 Aug 2019)

7.1.) Proposed List of Routes

7.1.1.) Minibus taxi-type service

7.1.1.1. BELLE OMBRE STATION MAIN TAXI RANK (Origin), MIDRAND BLUEHILLS TEMPORARY ALLOCATED TAXI RANK (Destination) - GPTSH(PRSTA)2902A1(1001RA1001RC10164580)FROM PRETORIA BELLE OMBRE MAIN TAXI RANK,LOAD,TURN LEFT INTO COWIE STREET, PROCEED AND TURN RIGHT INTO CHURCH STREET, TURN LEFT INTO QUAGGA ROAD, PROCEED STRAIGHT INTO R55 TO ISCOR, LOAD, PROCEED TO LAUDIUM, LOAD, PROCEED AND TURN LEFT INTO WIERDE ROAD, LOAD AND OFFLOAD, PROCEED INTO ELDO GLEN, DROP OFF AND LOAD, TURN RIGHT INTO WILLEM BOTHA STREET DROP OFF AND LOAD, MAKE A U-TURN ON WILLEM BOTHA, PROCEED AND TURN LEFT INTO R55, OFFLOAD AND LOAD, PROCEED AND TURNN RIGHT INTO SUNDERLAND RIDGE ELIMAN STREET INFORMAL TAXI RANK, DROP OFF AND LOAD, MAKE A U-TURN ON ELIMAN STREET, PROCEED AND TURN RIGHT INTO R55, PROCEED AND TURN RIGHT INTO MIMOSA STREET, PROCEED TO MOOI PLAAS INFORMAL SETTLEMENT, DROP OFF AND LOAD, MAKE A U-TURN ON MIMOSA STREET, PROCEED AND TURN RIGHT INTO JOHAN STREET, DROP OFF AND LOAD , TURN LEFT INTO LOCHER ROAD, DROP OFF AND LOAD, TURN RIGHT INTO R55, DROP OFF AND LOAD, PROCEED TURN RIGHT INTO OLIEVENHOUTBOSCH ROAD, PROCEED INTO OLIEVENHOUTBOSCH EXTENSION 1 UP TO 26, DROP OFF AND LOAD, MAKE A U-TURN ON OLIEVENHOUTBOSCH ROAD, TURN RIGHT INTO R55, DROP OFF AND LOAD, PROCEED AND TURN RIGHT INTO BLUEHILLS INFORMAL TAXI RANK, LOAD AND OFFLOAD, PROCEED AND TURN LEFT INTO R55, PROCEED AND TURN LEFT INTO OLIEVENHOUTBOSCH TEMPORARY ALLOCATED TAXI RANK, LOAD AND OFFLOAD, TURN RIGHT INTO R55, PROCEED AND TURN RIGHT INTO R114, OFFLOAD AND LOAD, TURN RIHGT INTO ALETA AVENUE, DROP OFF AND LOAD, TURN LEFT INTO LOUISE ROAD, DROP OFF AND LOAD, TURN RIGHT INTO ROOIHUISKRAAL ROAD, TURN LEFT INTO HENDRIEK VERWOERD ROAD, OFFLOAD AND LOAD TURN LEFT INTO ESCOURT AVENUE, OFFLOAD AND LOAD, TURN RIGHT INTO R101 (OLD JOHANNESBURG ROAD) TURN LEFT INTO LENCHEN AVENUE NORTH, WILLEN BOTHA, JOHN FOSTER DRIVE INTO CENTURION CENTRAL BUSINESS DISTRICT (CBD) TAXI RANK, OFF LOAD AND

LOAD, PROCEED BACK TO R101 AND INTO GATEWAY INFORMAL TAXI RANK INTO M31 TURN LEFT INTO ROOIHUISKRAAL ROAD, PROCEED AND ENTER THE REEDS PICK N PAY, OFFLOAD AND LOAD, TURN RIGHT INTO ROOIHUISKRAAL ROAD, TURN RIGHT INTO SAMRAND ROAD, PROCEED AND ENTER OLIEVENHOUTBOSCH MAIN TAXI RANK, DROP OFF AND LOAD. PROCEED BACK TO PRETORIA BELLE OMBRE MAIN TAXI RANK USING THE SAME ROUTE

- 7.1.1.2. PRETORIA DAIRY MALL MAIN TAXI RANK (Origin), BARAGWANATH HOSPITAL MAIN TAXI RANK (Destination) -GPTSHPRSTA2907A1(1001YH1001S310174257)FROM PRETORIA PROCEED STRAIGHT AND JOIN N1 TOWARDS JOHANNESBURG, PROCEED AND JOIN M1, PROCEED AND OFFRAMP INTO OLD POTCHEFSTROOM ROAD TO BARAGWANATH HOSPITAL TAXI RANK AND RETURN VIA UNISA, RETURN BACK THE SAME ROUTE. MARABASTAD TAXI RANK STRAIGHT AND JOIN N1 TOWARDS JOHANNESBURG, PROCEED AND JOIN M1, PROCEED AND OFFRAMP INTO OLD POTCHEFSTROOM ROAD TO BARAGWANATH HOSPITAL TAXI RANK AND RETURN VIA UNISA, RETURN BACK THE SAME ROUTE FROM BARAGWANATH TAXI RANK TO SOSHANGUVE VIA UNISA, SUNNYSIDE OR CENTRAL PRISON IN POTGIETER STREET TO VIA BROWN STREET, MARABASTAD TO SOSHANGUVE STATION,
- 7.1.1.3. BELLE OMBRE MAIN TAXI RANK (Origin), OLIVAENHOUTBOSCH TEMPORARY ALLOCATED TAXI RANK (Destination) - GPTSHPRSTA2902A2(1001R910024C10175824)FROM PRETORIA BELLE OMBRE MAIN TAXI RANK, LOAD, TURN LEFT INTO COWIE STREET, PROCEED AND TURN RIGHT INTO CHURCH STREET, TURN LEFT INTO QUAGGA ROAD. PROCEED STRAIGHT INTO R55. PROCEED TO ISCOR. LOAD. PROCEED TO LAUDIUM. LOAD, PROCEED AND TURN LEFT INTO WIERDER ROAD, LOAD AND OFFLOAD, PROCEED INTO ELDO GLEN. DROP OFF AND LOAD, TURN RIGHT INTO WILLEM BOTHA STREET, DROP OFF AND LOAD, MAKE A U-TURN ON WILLEM BOTHA, PROCEED AND TURN LEFT INTO R55, OFFLOAD AND LOAD, PROCEED AND TURN RIGHT INTO SUNDERLAND RIDGE ELIMAN STREET INFORMAL TAXI RANK, DROP OFF AND LOAD, MAKE A U-TURN ON ELIMAN STREET, PROCEED AND TURN RIGHT INTO R55, PROCEED AND TURN RIGHT INTO MIMOSA STREET, PROCEED TO MOOI PLASS INFORMAL SETTLEMENT, DROP OFF AND LOAD, MAKE A U-TURN ON MIMOSA STREET, PROCEED AND TURN RIGHT INTO JOHAN STREET, DROP OFF AND LOAD, TURN LEFT INTO LOCHER ROAD, DROP OFF AND LOAD, TURN RIGHT INTO R55, DROP OFF AND LOAD, PROCEED TURN RIGHT INTO OLIVENHOUTBOSCH ROAD, PROCEED INTO OLIVENHOUTBOSCH EXTENSION 1 UP TO 26, DROP OFF AND LOAD, MAKE A U-TURN ON OLVENHOUTBOSCH ROAD, TURN RIGHT INTO R55, DROP OFF AND LOAD, PROCEED AND TURN RIGHT INTO BLUE HILLS INFORMAL TAXI RANK, LOAD AN OFFLOAD, PROCEED AND TURN LEFT INTO R55, PROCEED AND TURN LEFT INTO OLIVENHOUTBOSCH TEMPORARY ALLOCATED RANK, LOAD AND OFFLOAD, TURN RIGHT INTO R55, PROCEED AND TURN RIGHT INTO R114, CRHIMTE WEG OFFLOAD AND LOAD, TURN RIGHT INTO ALETA AVENUE, WIERDA PARK TAXI RANK DROP OFF AND LOAD, TURN LEFT INTO LOUISE ROAD, DROP OFF AND LOAD, TURN RIGHT INTO ROOIHUISKRAAL ROAD, TURN LEFT INTO HENDRIEK VERWOERD ROAD, OFFLOAD AND LOAD, TURN LEFT INTO ESCOURT AVENUE, OFFLOAD AND LOAD, TURN RIGHT INTO R101 (OLD JOHANNESBURG ROAD) TURN LEFT INTO GATEWAY INFORMAL TAXI RANK, PROCEED WITH R101 AND TURN RIGHT INTO M31, TURN LEFT INTO ROOIHUISKRAAL ROAD, PROCEED AND ENTER THE REEDS PICK N PAY, OFFLOAD AND LOAD, TURN RIGHT INTO ROOIHUISKRAAL ROAD, TURN RIGHT INTO SAMRAND ROAD, PROCEED AND ENTER OLIVENHOUTBOSCH MAIN TAXI RANK, DROP OFF AND LOAD.

PROCEED BACK TO PRETORIA BELLE OMBRE MAIN TAXI RANK USING SAME ROUTE

7.1.1.4. BELLE OMBRE MAIN TAXI RANK (Origin), DIEPSLOOT MAIN TAXI RANK (Destination) -GPTSH(PRSTA)2905.A1(1001R91001RE10121814)FROM BELLE OMBRE MAIN TAXI RANK, LOAD, TURN LEFT INTO COWIE STREET, TURN LEFT INTO BOOM STREET, TURN RIGHT INTO SCHUBART STREET, PROCEED STRAIGHT INTO R28, PROCEED AND TURN LEFT INTO N14, TURN RIGHT INTO R55, TURN RIGHT INTO R114, DROP OFF AND LOAD, TURN RIGHT INTO GARDENER ROSS WEST STREET, PROCEED INTO WIERDAPARK MAIN TAXI RANK, DROP OFF AND LOAD, PROCEED AND TURN LEFT INTO R114, PROCCED TO KNOPPIESLAAGTE SECTION, DROP OFF AND LOAD, TURN LEFT NTO R511, TURN RIGHT INTO DIEPLOOT SECTIONS, DROP OFF, PROCEED AND ENTER DIEPSLOOT MAIN TAXI RANK. DROP OFF AND LOAD

PROCEED BACK TO PRETORIA BELLE OMBRE MAIN TAXI RANK USING SAME ROUTE

7.1.1.5. PRETORIA BELLE OMBRE MAIN TAXI RANK (Origin), RANDBURG MAIN TAXI RANK (Destination) -GPTSHPRSTA2901(1001N41001NU10052704)FROM PRETORIA BELLE OMBRE MAINTAXI RANK ,LOAD TURN LEFT INTO COWIE STREET,PROCEED STRAIGHT INTO CHURCH STREET TURN RIGHT INTO CHURCH STREET,TURN LEFT INTO QUAGGA ROAD, PROCEED STRAIGHT INTO JOIN R55, LOAD ONLY, PROCEED STRAIGHT TURN RIGHT INTO R511,DROP OF AND LOAD, PROCEED TO ERASMIA, OFFLOAD AND LOAD, PROCEED TO GEHARDSVILLE, OFFLOAD AND LOAD, PROCEED TO LAEZONIA, DROP OFF AND LOAD, PROCEED AND TURN INTO DIEPSLOOT MAIN TAXI RANK, OFFLOAD ONLY, RETURN AND TURN RIGHT INTO R511, PROCEED TO DIEPSLLOT EXTENTIONS 1, 2, 4, 5, 7, DROP OFF ONLY, PROCEED STRAIGHT TO FOURWAYS CROSSING, DROP OFF ONLY, PROCEED STRAIGHT INTO WILLIAM NICOL, DROP OFF ONLY, TURN RIGHT INTO HENDRIEK VERWOERD STREET, OFFLOAD ONLY, TURN RIGHT INTO BIG BEN MAIN TAXI RANK DROP OFF ONLY, PROCEED AND TURN LEFT INTO JAN SMUTS AVENUE, PROCEED AND TURN RIGHT INTO (HILL TOP TAXI RANK)RANDBURG MAIN TAXI RANK . DROP OFF AND LOAD.

RETURN:

FROM RANDBURG MAIN TAXI RANK, LOAD, TURN LEFT INTO JAN SMUTS AVENUE, TURN RIGHT INTO HENDRIEK VERWOERD STREET, PROCEED AND TURN LEFT INTO BIG BEN MAIN TAXI RANK, LOAD ONLY, PROCEED AND TURN LEFT INTO HENDRIEK VERWOERD STREET, PROCEED AND TURN LEFT INTO, WILLIAM NICOL STREET, PROCEED AND STRAIGHT AND JOIN R511, LOAD AT FOURWAYS CROSSING, TURN LEFT INTO DIEPSLOOT MAIN TAXI RANK, LOAD, PROCEED STRAIGHT INTO R511, PROCEED TO LAEZONIA, DROP OFF AND LOAD, PROCEED TO GEHARDSVILLE, DROP OFF AND LOAD, PROCEED STRAIGHT INTO M26, PROCEED TO ERASMIA, DROP OFF AND LOAD, TURN LEFT INTO R55, DROP OFF ONLY, PROCEED INTO LAUDIUM, DROP OFF ONLY, PROCEED TO ISCOR, DROP OFF ONLY, PROCEED STRAIGHT INTO, QUAGGA ROAD, TURN RIGHT INTO CHURCH STREET, DROP OFF ONLY, PROCEED AND TURN LEFT INTO POTGITER STREET, DROP OFF ONLY, TURN RIGHT INTO VERMEULEN, DROP OFF ONLY, TURN LEFT INTO DUTOIT STREET, DROP OFF, PROCEED STRAIGHT BLOED STREET, PROCEED TO BLOED STREET MAIN TAXI RANK, OFFLOAD AND LOAD, PROCEED AND TURN RIGHT INTO POTGITER STREET, OFFLOAD, PROCEED AND ENTER INTO BELLE OMBRE MAIN TAXI RANK, OFFLOAD AND LOAD.

7.1.1.6. BELLE OMBRE MAIN TAXI RANK (Origin), RANDBURG MAIN TAXI RANK (Destination) -

GPTSHPRSTA2901A1(1001R91001RB10052706)ALTERNATIVE:A1 FROM PRETORIA BELLE OMBRE MAIN TAXI RANK, LOAD, TURN LEFT INTO COWIE STREET, PROCEED AND TURN RIGHT INTO CHURCH STREET, TURN LEFT INTO QUAGGA ROAD, PROCEED STRAIGHT INTO R55, LOAD AT ISCOR, PROCEED TO LAUDIUM, LOAD, PROCEED AND TURN RIGHT INTO SUNDERLAND RIDGE ELIMAN STREET INFORMAL TAXI RANK, DROP AND LOAD, PROCEED WITH R55, TURN RIGHT INTO MIMOSA ROAD, PROCEED INTO MOOI PLAS INFORMAL SETTLEMENT, DROP OFF AND LOAD, MAKE A U-TURN ON MIMOSSA ROAD, PROCEED AND TURN RIGHT INTO R55, PROCEED TO HEUWELOORD, DROP OFF AND LOAD, PROCEED INTO BLUEHILLS INFORMAL TAXI RANK, DROP ONLY, PROCEED AND TURN RIGHT INTO MAIN STREET, DROP OFF ONLY, PROCEED LEEUKOP CORRECTIONAL SERVICES, DROP ONLY, PROCEED STRAIGHT INTO HENDRIEK VERWOERD DRIVE, TURN RIGHT BIG BEN MAIN TAXI RANK, DROP OFF, PROCEED STRAIGHT INTO HENDRIEK VERWOERD DRIVE, TURN RIGHT MITO JOIN JAN SMUTS AVENUE, PROCEED AND TURN RIGHT INTO RANDBURG MALL MAIN TAXI RANK, DROP OFF AND LOAD,

RETURN ROUTE:

FROM RANDBURG MAIN TAXI RANK , LOAD, TURN LEFT INTO JAN SMUTS AVENUE, TURN RIGHT INTO HENDRIEK VERWOERD STREET, PROCEED AND TURN LEFT INTO BIG BEN MAIN TAXI RANK, LOAD ONLY, PROCEED AND TURN LEFT INTO HENDRIEK VERWOERD STREET, PROCEED AND TURN LEFT INTO, WILLIAM NICOL STREET, PROCEED AND STRAIGHT AND JOIN R511, LOAD AT FOURWAYS CROSSING, TURN LEFT INTO DIEPSLOOT MAIN TAXI RANK, LOAD, PROCEED STRAIGHT INTO R511, PROCEED TO LAEZONIA, DROP OFF AND LOAD, PROCEED TO GEHARDSVILLE, DROP OFF AND LOAD, PROCEED STRAIGHT INTO M26, PROCEED TO ERASMIA, DROP OFF AND LOAD, TURN LEFT INTO R55, DROP OFF ONLY, PROCEED INTO LAUDIUM, DROP OFF ONLY, PROCEED TO ISCOR, DROP OFF ONLY, PROCEED STRAIGHT INTO, QUAGGA ROAD, TURN RIGHT INTO CHURCH STREET, DROP OFF ONLY, PROCEED AND TURN LEFT INTO POTGITER STREET, DROP OFF ONLY, TURN RIGHT INTO VERMEULEN, DROP OFF ONLY, TURN LEFT INTO DUTOIT STREET, DROP OFF, PROCEED STRAIGHT BLOED STREET, PROCEED TO BLOED STREET MAIN TAXI RANK, OFFLOAD AND LOAD, PROCEED AND TURN RIGHT INTO POTGITER STREET, DROP OFF,

7.1.1.7. BELLE OMBRE STATION MAIN TAXI RANK (Origin), MIDRAND BLUEHILLS TEMPORARY ALLOCATED TAXI RANK (Destination) - GPTSHPRSTA2902(1001RA1001RC10052707)FROM PRETORIA BELLE OMBRE MAIN TAXI RANK, LOAD, TURN LEFT INTO COWIE STREET, PROCEED AND TURN RIGHT INTO CHURCH STREET, TURN LEFT INTO QUAGGA ROAD, PROCEED STRAIGHT INTO R55, PROCEED TO ISCOR, LOAD, PROCEED TO LAUDIUM, LOAD, PROCEED AND TURN LEFT INTO WIERDER ROAD, LOAD AND OFFLOAD, PROCEED INTO ELDO GLEN DROP OFF AND LOAD, TURN RIGHT INTO WILLEM BOTHA STREET, DROP OFF AND LOAD, MAKE A U-TURN ON WILLEM BOTHA, PROCEED AND TURN LEFT INTO R55, OFFLOAD AND LOAD, PROCEED AND TURN RIGHT INTO SUNDERLAND RIDGE ELIMAN STREET INFORMAL TAXI RANK, DROP OFF AND LOAD, MAKE A U-TURN ON ELIMAN STREET, PROCEED AND TURN RIGHT INTO R55, PROCEED AND TURN RIGHT INTO MIMOSA STREET, PROCEED TO MOOI PLASS INFORMAL SETTLEMENT, DROP OFF AND LOAD, MAKE A U-TURN ON MIMOSA STREET, PROCEED AND TURN RIGHT INTO JOHAN STREET, DROP OFF AND LOAD, TURN LEFT INTO LOCHER ROAD, DROP OFF AND LOAD, TURN RIGHT INTO R55, DROP OFF AND LOAD, PROCEED TURN RIGHT INTO OLIVENHOUTBOSCH ROAD, PROCEED INTO OLIVENHOUTBOSCH EXTENSION 1 UP TO 26, DROP OFF AND LOAD, MAKE A U-TURN ON OLVENHOUTBOSCH ROAD, TURN RIGHT INTO R55, DROP OFF AND LOAD, PROCEED AND TURN RIGHT INTO BLUE HILLS INFORMAL TAXI RANK, LOAD AN OFFLOAD, PROCEED AND TURN LEFT INTO R55, PROCEED AND TURN LEFT INTO OLIVENHOUTBOSCH TEMPORARY ALLOCATED RANK, LOAD AND OFFLOAD, TURN RIGHT INTO R55, PROCEED AND TURN RIGHT INTO R114, OFFLOAD AND LOAD, TURN RIGHT INTO ALETA AVENUE, DROP OFF, TURN LEFT INTO LOUISE ROAD, DROP OFF AND LOAD, TURN RIGHT INTO ROOIHUISKRAAL ROAD, TURN LEFT INTO HENDRIEK VERWOERD ROAD, OFFLOAD AND LOAD, TURN LEFT INTO ESCOURT AVENUE, OFFLOAD AND LOAD, TURN RIGHT INTO R101 (OLD JOHANNESBURG ROAD) TURN LEFT INTO GATEWAY INFORMAL TAXI RANK, PROCEED WITH R101 AND TURN RIGHT INTO M31,

TURN LEFT INTO ROOIHUISKRAAL ROAD, PROCEED AND ENTER THE REEDS PICK N PAY, OFFLOAD AND LOAD, TURN RIGHT INTO ROOIHUISKRAAL ROAD, TURN RIGHT INTO SAMRAND ROAD, PROCEED AND ENTER OLIVENHOUTBOSCH MAIN TAXI RANK, DROP OFF AND LOAD.

PROCEED BACK TO PRETORIA BELLE OMBRE MAIN TAXI RANK USING SAME ROUTE

7.1.1.8. BELLE OMBRE MAIN TAXI RANK (Origin), MIDRAND BLUEHILLS TEMPORARY ALLOCATED TAXI RANK (Destination) - GPTSHPRSTA2902A1(1001R91001RC10052708)ALTERNATIVE ROUTE: FROM BELLE OMBRE MAIN TAXI RANK, LOAD, TURN LEFT INTO COWIE STREET, TURN LEFT INTO BOOM STREET, TURN RIGHT INTO SCHUBART STREET, PROCEED STRAIGHT INTO R28, PROCEED AND TURN LEFT INTO N14, TURN LEFT INTO R55, PROCEED AND TURN LEFT INTO OLIVENHOUTBOSCH INFORMAL TAXI RANK, OFFLOAD AND LOAD,

PROCEED BACK TO PRETORIA BELLE OMBRE MAIN TAXI RANK USING SAME ROUTE

RETURN ROUTE: (....TOUT....)

FROM OLIVENHOUTBOSCH INFORMAL TAXI RANK, TURN RIGHT INTO R55, TURN LEFT INTO N14, PROCEED AND TURN LEFT INTO N1 SOUTH, OFFRAMP AND TURN LEFT INTO OLD JOHANNESBURG ROAD, TURN LEFT INTO MIDSTREAM ROAD, PROCEED AND MAKE A U-TURN ON MIDSTREAM ROAD, OFFLOAD AND LOAD AT MIDTREAM INFORMAL TAXI RANK, PROCEED AND TURN RIGHT INTO OLD JOHANNESBURG ROAD, TURN RIGHT INTO N1 NORTH, PROCEED AND TURN LEFT INTO N14 WEST, PROCEED AND TURN LEFT INTO R55, TURN RIGHT INTO OLIVENHOUTBOSCH ROAD, LOAD AND OFFLOAD, PROCEED TO OLIVENHOUTBOSCH EXTENSION 1 – 26, MAKE A U-TURN ON OLIVENHOUTBOSCH ROAD, PROCEED AND ENTER OLIVEHOUTBOSCH INFORMAL TAXI RANK, OFFLOAD.

PROCEED AND RETURN BACK TO PRETORIA USING SAME ROUTE:

7.1.1.9. SOSHANGUVE RIETGAT MAIN TAXI RANK (Origin), RANDBURG MAIN TAXI RANK (Destination) -GPTSHPRSTA2903(10010K1001RB10052709)FROM SOSHANGUVE RIETGAT MAIN TAXI RANK, LOAD, TURN RIGHT INTO BUITEKANT STREET, TURN LEFT INTO COMMISIONER STREET, PROCEED INTO MABOPANE HIGH WAY (R80), TURN LEFT INTO DASPOORT TUNNEL ROAD, TURN LEFT INTO TRANSORANGE ROAD, TURN RIGHT INTO QUAGGA ROAD, PROCEED STRAIGHT INTO JOIN R55, LOAD ONLY, PROCEED STRAIGHT TURN RIGHT INTO R511,DROP OF AND LOAD, PROCEED TO ERASMIA, OFFLOAD AND LOAD, PROCEED TO GEHARDSVILLE, OFFLOAD AND LOAD, PROCEED TO LAEZONIA, DROP OFF AND LOAD, PROCEED AND TURN INTO DIEPSLOOT MAIN TAXI RANK, OFFLOAD ONLY, RETURN AND TURN RIGHT INTO R511, PROCEED TO DIEPSLLOT EXTENTIONS 1, 2, 4, 5, 7, DROP OFF ONLY, PROCEED STRAIGHT TO FOURWAYS CROSSING, DROP OFF ONLY, PROCEED STRAIGHT INTO WILLIAM NICOL, DROP OFF ONLY, TURN RIGHT INTO HENDRIEK VERWOERD STREET, OFFLOAD ONLY, TURN RIGHT INTO BIG BEN MAIN TAXI RANK DROP OFF ONLY, PROCEED AND TURN LEFT INTO JAN SMUTS AVENUE, PROCEED AND TURN RIGHT INTO (HILL TOP TAXI RANK)RANDBURG MAIN TAXI RANK . DROP OFF AND LOAD.

RETURN:

FROM RANDBURG MAIN TAXI RANK , LOAD, TURN LEFT INTO JAN SMUTS AVENUE, TURN RIGHT INTO HENDRIEK VERWOERD STREET, PROCEED AND TURN LEFT INTO BIG BEN MAIN TAXI RANK, LOAD ONLY, PROCEED AND TURN LEFT INTO HENDRIEK VERWOERD STREET, PROCEED AND TURN LEFT INTO, WILLIAM NICOL STREET, PROCEED AND STRAIGHT AND JOIN R511, LOAD AT FOURWAYS CROSSING, TURN LEFT INTO DIEPSLOOT MAIN TAXI RANK, LOAD, PROCEED STRAIGHT INTO R511, PROCEED TO LAEZONIA, DROP OFF AND LOAD, PROCEED TO GEHARDSVILLE, DROP OFF AND LOAD, PROCEED STRAIGHT INTO M26, PROCEED TO ERASMIA, DROP OFF AND LOAD, TURN LEFT INTO R55, DROP OFF ONLY, PROCEED INTO LAUDIUM, DROP OFF ONLY, PROCEED TO ISCOR, DROP OFF ONLY, PROCEED STRAIGHT INTO QUAGGA ROAD, TURN LEFT INTO TRANSORANGE ROAD, PROCEED STRAIGHT INTO DASPOORT TUNNEL ROAD, TURN RIGHT INTO R80 (MABOPANE HIGHWAY), PROCEED STRAIGHT INTO COMMISSIONER STREET, OFFLOAD, TURN RIGHT INTO BUITEKANT STREET, OFFLOAD, TURN LEFT INTO RIETGAT TAXI RANK, OFFLOAD AND LOAD,

7.1.1.1 BELLE OMBRE MAIN TAXI RANK (Origin), KOEDOE KAFFE INFORMAL TAXI RANK (Destination) -GPTSHPRSTA2904(1001R91001RD10052710)FROM BELLE OMBRE MARABASTAD MAIN TAXI RANK, LOAD TURN LEFT INTO COWIE STREET,PROCEED STRAIGHT INTO CHURCH STREET TURN RIGHTN INTO CHURCH STREET,TURN LEFT INTO QUAGGA ROAD, PROCEED STRAIGHT INTO JOIN R55, LOAD ONLY, PROCEED STRAIGHT TURN RIGHT INTO R511,DROP OF AND LOAD, PROCEED TO ERASMIA, OFFLOAD AND LOAD, PROCEED TO GEHARDSVILLE, OFFLOAD AND LOAD, PROCEED TO LAEZONIA, DROP OFF AND LOAD, TURN RIGHT INTO R114, PROCEED AND OFFLOAD ONLY, PROCEED AND TURN LEFT INTO BEYERS NAUDE ROAD, PROCEED AND TURN LEFT INTO KOEDOE KAFFE (HONEYDEW)INFORMAL TAXI RANK, OFFLOAD AND LOAD,

RETURN BACK USING SAME ROUTE:

7.1.1.1 BELLE OMBRE MAIN TAXI RANK (Origin), DIEPSLOOT MAIN TAXI RANK (Destination) -GPTSHPRSTA2905(1001RE1001RF00052711)FROM BELLE OMBRE MAIN TAXI RANK, LOAD, TURN LEFT INTO COWIE STREET, TURN LEFT INTO BOOM STREET, TURN RIGHT INTO SCHUBART STREET, PROCEED STRAIGHT INTO R28, PROCEED AND TURN LEFT INTO N14, TURN LEFT INTO R55, PROCEED AND TURN RIGHT INTO MIDRAND BLUE HILLS TAXI RANK, OFFLOAD AND LOAD, PROCEED AND TURN LEFT INTO OLD PRETORIA ROAD, PROCEED AND STRAIGHT INTO NEW ROAD, PROCEED AND PASS THORNTON SHOPPING CENTER, TURN LEFT INTO ARTHUR AVENUE, TURN RIGHT INTO R562, TURN LEFT INTO R55, TURN RIGHT INTO DIEPSLOOT EXTENTIONS, OFFLOAD, PROCEED TO DIEPSLOOT MAIN TAXI RANK, OFFLOAD AND LOAD.

1) AOGPGP0128022 2) RN MABENA 9007155346089 9	3) 697 SECTION A EKANGALA, BRONKHORSPRUIT, TSHWANE, 1021 GREATER BRONKHORSTSPRUIT TAXI ASSOCIATION
4) not available New OL6)	5) 1 x 15 (Seating) Gazette Number: GPGTSHW925 (22 Aug 2019)

7.1.) Proposed List of Routes

7.1.1.) Minibus taxi-type service

7.1.1.1. BRONKHORSPRUIT MAIN TAXI RANK (Origin), Benoni Taxi Rank (Destination) -GPTSH(GBTA)0101(1002081000XP10056562)FROM BRONKHORSPRUIT MAIN TAXI RANK, LOAD, TURN LEFT INTO CHURCH STREET, TURN RIGHT INTO R25, PROCEED STRAIGHT INTO R51, PROCEED INTO SNAKE ROAD, TURN RIGHT INTO VOORTREKKER ROAD, TURN LEFT INTO HARPER STREET, TURN LEFT INTO LIVEPOOL STREET, TURN RIGHT INTO LOTON STREET, TURN RIGHT INTO BENONI STATION ALONG THE ROUTE DROP OFF,

RETURN BACK USING THE SAME ROUTE.

- 7.1.1.2. BRONKHORSPRUIT MAIN TAXI RANK (Origin), KAALFONTEIN MAIN TAXI RANK (Destination) -GPTSH(GBTA)0102(10020810020700056563)FROM BRONKHORSPRUIT MAIN TAXI RANK, LOAD, TURN LEFT INTO CHURCH STREET,TURN RIGHT INTO R25,PROCEED STRAIGHT TOBABSFONTEIN FOR-WAY STOP,TURN RIGHT INTO R50,TURN LEFT INTO R25,PROCEED STRAIGHT INTO OLD PRETORIA ROAD,TURN RIGHT INTO KAALKFONTEIN STATION,DROP OFF AND LOAD. RETURN BACK USING THE SAME ROUTE.
- 7.1.1.3. RETHABISENG MAIN TAXI RANK (Origin), BRONKHORSPRUIT MAIN TAXI RANK (Destination) -GPTSH(GBTA)0103(10020910020800056564)FROM RETHABISENG MAIN TAXI RANK, LOAD, TURN LEFT JOIN R568 DROP OFF AND LOAD,PROCEED STRAIGHT,TURN LEFT JOIN R104,DROP OFF AND LOAD,PROCEED STRAIGHT INTO CATHY STREET,DROP OFF AND LOAD TURN LEFT INTO DELAREY STREET,DROP OFF AND LOAD,TURN LEFT INTO LANHAM STREET,DROP OFF AND LOAD,TURN LEFT INTO SHORT STREET,TURN RIGHT ENTER BRONKHORSPRUIT MAIN TAXI RANK.

RETURN:

FROMBRONKHORSPRUIT MAIN TAXI RANK, LOAD, TURN LEFT JOIN LANHAM STREET, PROCEED STRAIGHT JOIN R513, TURN RIGHT JOIN R568, DROP OFF AND LOAD, PROCEED STRAIGHT AND TURN RIGHT INTO RETHABISENG STREE, PROCEED AND ENTER RETHABISENG MAIN TAXI RANK, DROP OFF AND LOAD.

7.1.1.4. ZITHOBENI MAIN TAXI RANK (Origin), BRONKHORSPRUIT MAIN TAXI RANK (Destination) -GPTSH(GBTA)0104(10020A10020800056566)FROM ZITHOBENI MAIN TAXI RANK, LOAD, TURN LEFT INTO NDALA STREET, TURN RIGHT INTO R2442 TURN RIGHT INTOR513,PROCEED TO LANHAM STREET,DROP OFF AND LOAD, TURN RIGHT INTO CHARLES STREET,TURN LEFT INTO GRUGER STREET DROP OFF AND LOAD,TURN LEFT INTO BOTHA STREET, TURN RIGHT INTO LANHAM DROP OFF AND LOAD, TURN RIGHT INTO DELAREY STREET, DROP OFF AND LOAD, TURN RIGHT INTO CATHY STREET,DROP OFF AND LOAD,TURN LEFT INTO GENERAL LOUISE BOTHA STREET, TURN RIGHT INTO CHURCH STREET, TURN LEFT INTO STORM STREET, DROP OFF AND LOAD, TURN RIGHT INTO OVBRO STREET, DROP OFF AND LOAD, TURN LEFT INTO STREET, TURN LEFT INTO KRUGER STREET,TURN RIGHT INTO CHURCH STREET, TURN LEFT INTO STORM STREET, DROP OFF AND LOAD, TURN RIGHT INTO OVBRO STREET, DROP OFF AND LOAD, TURN LEFT INTO CHURCH STREET, TURN LEFT INTO KRUGER STREET,TURN RIGHT INTO STORT STREET, DROP OFF AND LOAD, TURN RIGHT INTO OVBRO STREET, DROP OFF AND LOAD, TURN LEFT ENTER BRONKHORSPRUIT MAIN TAXI RANK, DROP OFF AND LOAD,

RETURN:

FROM BRONKHORSPRUIT MAIN TAXI RANK, LOAD, TURN LEFT INTO LANHAM STREET, PROCEED STRAIGHT TURN LEFT INTO R2442, TURN RIGHT INTO MOTHIBE STREET, DROP OFF AND LOAD, RETURN BACK INTO MOTHIBE STREET, TURN RIGHT INTO MBONGANI STREET, TURN LEFT INTO MOLOTO STREET, DROP OFF AND LOAD, TURN LEFT INTO MOTHIBE DRIVE, DROP OFF AND LOAD, TURN RIGHT INTO NDALA STREET, DROP OFF AND LOAD, TURN LEFT INTO ZITHOBENI MAIN TAXI RANK.

7.1.1.5. BRONKHORSPRUIT MAIN TAXI RANK (Origin), CULLINAN MAIN TAXI RANK* (Destination) -

GPTSH(GBTA)0105(10020810020F00056567)FROM BRONHORSPRUIT MAIN TAXI RANK, LOAD, TURN RIGHT INTO CHURCH STREET, TURN RIGHT INTO R25, TURN RIGHT INTO R50 DROP OFF AND LOAD, TURN LEFT INTO R25, TURN LEFT INTO OLD PRETORIA ROAD, TURN RIGHT INTO KAALFONTEIN STATION, DROP OFF AND LOAD,

RETURN BACK USING THE SAME ROUTE

7.1.1.6. BRONKHORSPRUIT MAIN TAXI RANK (Origin), PRETORIA MAIN TAXI (Destination) -GPTSH(GBTA)0106(10020810020E00056568)FROM BRONKHORSPRUIT MAIN TAXI RANK, LOAD, TURN RIGHT INTO CHURCH STREET, TURN LEFT INTO KRUGE STREET, TURN RIGHT INTO CHURCH STREETTURN RIGHT INTO BETRIX STREET, TURN LEFT INTO SOUTPAN ROAD, TURN RIGHT INTO PRETORIA DOCTOR SAVAGE MAIN TAXI RANK, DROP OFF AND LOAD.

RETURN:

FROM PRETORIA DOCTOR SAVAGE MAIN TAXI RANK, LOAD, TURN LEFT INTO BLOED STREET, TURN RIGHT INTO NELSON MANDELA DRIVE, TURN LEFT INTO CHURCH STREET, TURN LEFT INTO KRUGER STREET, AND TURN RIGHT INTO SHORT STREET, TURN LEFT ENTER BRONKHORSPRUIT MAIN TAXI TANK.

7.1.1.7. BRONKHORSPRUIT (Origin), GROBLERSDAL TAXI RANK* (Destination) -GPTSH(GBTA)0107(10020C10020D00056569)FROM BRONKHORSPRUIT MAIN TAXI RANK, LOAD, TURN LEFT INTO CHURCH STREET, TURN LEFT INTO R25 PROCEED STRAIGHT, TURN RIGHT INTO R54, JOIN VOORTREKKER STREET, TURN RIGHT INTO KLIP STREET, TURN RIGHT AND ENTER GROBLERSDAL MAIN TAXI RANK, DROP OFF AND LOAD, RETURN

BACK USING THE SAME ROUTE.

7.1.1.8. BRONKHORSPRUIT MAIN TAXI RANK (Origin), DELMAS MAIN TAXI RANK* (Destination) -GPTSH(GBTA)0108(10020810020B00056570)FROM BRONKHORSPRUIT MAIN TAXI RANK LOAD TURN LEFT INTO CHURCH STREET,TURN RIGHT INTO R25,TURN LEFT INTO R42,TURN LEFT INTO VANDER-WALT STREET,TURN LEFT INTO FIRST AVENUE STREET,TURN RIGHT INTO SAREL SELAS STREET,TURN RIGHT INTO DELAMS MAIN TAXI RANK, DROP OFF AND LOAD,

RETURN BACK THE SAME ROUTE.

7.1.1.9. BRONKHORSPRUIT MAIN TAXI RANK (Origin), DENNILTON MAIN TAXI RANK* (Destination) -GPTSH(GBTA)0109(10020810020G00056576)FROM BRONKHORSPRUIT MAIN TAXI RANK, LOAD, TURN LEFT INTO CHURCH STREET, TURN LEFT INTO R25, PROCEED TO SOKHULUMI DROP OFF AND LOAD, PROCEED STRAIGHT INTO VERINA TAXI RANK, DROP OFF ONLY, TURN RIGHT AND ENTER DENNILTON, LOAD AND OFFLOAD.

RETURN BACK THE SAME ROUTE.

7.1.1.1 BRONKHORSPRUIT MAIN TAXI RANK (Origin), KWAMHLANGA MAIN TAXI RANK* (Destination) -GPTSH(GBTA)0110(10020810020H00056577)FROM BRONKHORSPRUITT MAIN TAXI RANK,LOAD TUN LEFT INTO R513,PROCEED STRAIGHT AND TURN RIGHT INTO R568 PROCEED STRAIGHT INTO KWAMHLANGA MAIN TAXI RANK DROP OFF AND LOAD

RETURN BACK USING THE SAME ROUTE.

7.1.1.1 BRONKHORSPRUIT MAIN TAXI RANK (Origin), WITBANK MAIN TAXI RANK* (Destination) -GPTSH(GBTA)0111(10020810020100056578)FROM BRONKHORSPRUIT MAIN TAXI RANK, LOAD, TURN LEFT INTO CHURCH STREET, TURN RIGHT INTO R25, TURN LEFT JOIN N4 PROCEED STRAIGHT, TURN LEFT INTO EDDIE STREET, TURN RIGHT ENTER WITBANK MAIN TAXI RANK, DROP OFF AND LOAD

RETURN BACK THE SAME ROUTE

1) AOGPGP0128026 2) MS MABUZA 610220546 7	3) 17011 EXTENSION 08A, SOSHANGUVE SOUTH, TSHWANE, 0152 ERASMUS AKASIA TAXI ASSOCIATION
4) not available New OL	5) 1 x 15 (Seating)
6)	Gazette Number: GPGTSHW925 (22 Aug 2019)

ς,

Calotto Hambor. Cr. Cr. Cr. Hambor. (LL / Kag Lo 10)

7.1.) Proposed List of Routes

7.1.1.) Minibus taxi-type service

7.1.1.1. ERASMUS MAIN TAXI RANK (Origin), PRETORIA NORTH SHOPPING CENTRE MAIN TAXI RANK (Destination) -GPTSH(EATA)1108(1001QJ1001Q700168188)FROM ERASMUS TAXI RANK TURN LEFT INTO M20, TURN RIGHT INTO DOREEN AVENUE, TURN RIGHT INTO DAN DE WET NEL ROAD, PROCEED AND JOIN ORCHARDS STREET, TURN RIGHT INTO MISPEL AVENUE, PROCEED AND JOIN RAILWAY AVENUE THROUGH EXTENTION 21,22,23,42,43,46,47 AND 48 INTO LONGMORE STREET, TURN LEFT INTO HULTON STREET, TURN RIGHT INTO DOREEN ROAD, TURN LEFT INTO FIRST AVENUERIGHT INTO HEINRICK AVENUE, LEFT INTO R513, PROCEED TO RACHEL DE BEER THROUGH TO KAREN PARK, THERESA PARK TO FLORAUNA INTO PRETORIA NORTH, TURN LEFT INTO KOOS DE LA REY STREET AND LEFT INTO GERRIT MARITZ STREET, PROCEED INTO DAN DE WET NEL ROAD AND RIGHT INTO DOREEN AVENUE, PROCEED INTO M20 AND TURN LEFT INTO ERASMUS TAXI RANK

7.1.1.2. ERASMUS MAIN TAXI RANK (Origin), STEVE BIKO HOSPITAL TAXI RANK (Destination) -

GPTSH(EATA)1107(1001QJ10024B00168191)FROM ERASMUS TAXI RANK TURN LEFT INTO M20, PROCEED AND TURN LEFT INTO M17, PROCEED STRAIGHT AND TURN LEFT INTO GA-RANKUWA ROAD, PROCEED STRAIGHT AND TURN RIGHT INTO R566, PROCEED AND TURN LEFT INTO M17, TURN LEFT VAN DER HOFF STREET, TURN RIGHT INTO DF MALAN DRIVE, TURN LEFT INTO BOOM STREET, TURN LEFT INTO DR. SAVAGE DRIVE, TURN LEFT INTO VOORTREKKER ROAD, PROCEED INTO STEVE BIKO ACADEMIC HOSPITAL, RETURN BACK THE SAME ROUTE.

ALTERNATIVE1: FROM ERASMUS TAXI RANK TURN LEFT INTO M20, PROCEED AND TURN LEFT INTO R556, TURN RIGHT INTO PAUL KRUGER STREET, TURN LEFT INTO LOUIS TRICHARDT STREET, TURN RIGHT INTO VOORTREKKER STREET AND PROCEED STRAIGHT AND TURN RIGHT INTO STEVE BIKO ACADEMIC HOSPITAL. RETURN ROUTE: FROM STEVE BIKO LOAD, TURN LEFT INTO VOORTREKKER STREET, TURN LEFT INTO LOUIS TRICHARDT STREET, TURN RIGHT INTO PAUL KRUGER, TURN RIGHT INTO R566, TURN RIGHT INTO DOREEN AVENUE AND LEFT INTO M20, LEFT INTO ERASMUS TAXI RANK

- 7.1.1.3. ERASMUS MAIN TAXI RANK (Origin), Central City(ok) (Central City(ok)) (Destination) -GPTSH(EATA)1106(1001QJ1000N000168192)FROM ERASMUS TAXI RANK TURN LEFT INTO M20, PROCEED AND TURN LEFT INTO M17, PROCEED STRAIGHT AND TURN LEFT INTO CENTRAL CITY TAXI RANK, ALTERNATIVELY PROCEED FROM M20 TO MANGOPE HIGH-WAY, PROCEED STRAIGHT AND TURN RIGHT AT IPELENG TRAFFIC DEPARTMENT, TURN RIGHT INTO M17, TURN RIGHT INTO CENTRAL CITY TAXI RANK, RETURN BACK THE SAME ROUTE.
- 7.1.1.4. ERASMUS MAIN TAXI RANK (Origin), Brits Taxi Rank (Destination) -GPTSH(EATA)1105(1001QJ6000Z810169663)FROM ERASMUS TAXI RANK TURN LEFT INTO M20, PROCEED AND TURN RIGHT INTO M17, TURN RIGHT INTO R566, PROCEED AND TURN LEFT INTO BEHRENS AVENUE, PROCEED STRAIGHT AND TURN LEFT INTO BEHRENS TAXI RANK BRITS

ALTERNATIVE RETURN ROUTE:A1

FROM ERASMUS TAXI RANK TURN LEFT INTO M20, PROCEED STRAIGHT TO MANGOPE, HEBRON, KGABALATSANE, RABOKALA, OSKRAAL, CENTREVILLE TO LETLHABILE, TURN LEFT INTO LETLHABILE NEW ROAD, TURN RIGHT INTO R566, RIGHT INTO R511 AND LEFT INTO PIENAAR STREET, TURN LEFT INTO BEHRENS AVENUE TO BEHRENS TAXI RANK, RETURN BACK THE SAME ROUTE.

7.1.1.5. ERASMUS MAIN TAXI RANK (Origin), PRETORIA MARABASTAD STATION MAIN TAXI RANK (Destination) -GPTSH(EATA)1102(1001QJ1001QC00168184)FROM ERASMUS MAIN TAXI RANK, LOAD, TURN RIGHT INTO M20, TURN LEFT INTO SEKOKO ROAD, PROCEED AND TURN LEFT INTO M17, TURN LEFT INTO BLOCK TT, PROCEED THROUGH EXTENTIONS 2,3 & 4, TURN LEFT INTO M20. PROCEED STRAIGHT AND CROSS R566 INTERSECTION, PROCEED AND INTO DOREEN AVENUE, TURN LEFT INTO DAN DE WET NEL ROAD, TURN LEFT INTO GERT MARITZ STREET, PROCEED AND TURN RIGHT KOOS DE LA REY STREET, TURN LEFT INTO RACHEL DE BEER STREET, TURN RIGHT INTO PAUL KRUGER STREET, PROCEED AND TURN RIGHT INTO DF MALAN ROAD, TURN LEFT INOT BOOM STREET, TURN LEFT INTO POTGITER STREET, PROCEED AND ENTER PRETORIA MARABASTAD MAIN TAXI RANK.DROP OFF AND LOAD. PASSENGERS TO BE LOADED AND OFFLOADED ALONG THE ROUTE.

RETURN ROUTE:

FROM PRETORIA MARABASTAD MAIN TAXI RANK, LOAD, TURN LEFT INTO BOOM STREET, TURN LEFT INTO PAUL KRUGER STREET, PROCEED AND TURN LEFT INTO RACHEL DE BEER STREET, TURN LEFT INTO BRITS ROAD, TURN RIGHT INTO DOREEN AVENUE, PROCEED STRAIGHT INTO M20, PROCEED AND CROSS M35, PROCEED INTO EXTENTIONS 2 AND 4, PROCEED INTO BLOCK TT, TURN LEFT INTO M17, TURN RIGHT INTO M20, PROCEED AND TURN LEFT INTO ERASMUS MAIN TAXI RANK. DROP OFF AND LOAD PASSENGERS WILL BE PICKED UP ALONG THE ROUTE:

ALTERNATIVE A1

FROM ERASMUS MAIN TAXI RANK, LOAD, TURN RIGHT INTO M20, PROCEED TO ROSSLYN, TURN LEFT INTO

R566, TURN RIGHT INTO PAUL KRUGER STREET, TURN LEFT INTO VERMOELEN STREET, TURN LEFT INTO BETRIX STREET, TURN LEFT INTO SOUTPANSBERG STREET, TURN LEFT INTO DOCTOR SAVAGE STREET, TURN RIGHT INTO BLOED STREET, PROCEED AND TURN RIGHT INTO POTGITER, PROCEED AND ENTER INTO PRETORIA MARABASTAD MAIN TAXI RANK. DROP OFF AND LOAD PASSENGERS WILL BE PICKED UP AND DROPPED OFF ALONG THE ROUTE.

RETURN ROUTE:

7.1.1.6. ERASMUS MAIN TAXI RANK (Origin), PRETORIA BLOED STREET MAIN TAXI RANK (Destination) - GPTSH(EATA)1104(1001QJ10010L00168185)

FROM ERASMUS MAIN TAXI RANK, LOAD, TURN RIGHT INTO M20, PROCEED AND CROSS M17 INTERSECTION, TURN RIGHT INTO AYANDA SCHOOL ROAD, PROCEED INTO EXTENTIONS 8, 9 AND 10, PROCEED AND TURN RIGHT INTO M20, TURN LEFT INTO R566, TURN LEFT INTO R80, PROCEED AND TURN LEFT INTO R55, TURN LEFT INTO WILLEM STREET, TURN LEFT INTO CLEREMONT STREET, TURN LEFT INTO MOOT STREET, TURN RIGHT INTO DF MALAN ROAD, TURN LEFT INTO BOOM STREET, TURN RIGHT INTO SCHUBBAT STREET TURN LEFT INTO VERMOELEN STREET, TURN LEFT INTO DU TOIT STREET, TURN LEFT INTO BLOED STREET, PROCEED AND TURN RIGHT INTO PRETORIA BLOED STREET MAIN TAXI RANK. DROP OFF AND LOAD

PASSENGERS WILL BE PICKED UP AND DROPPED OFF ALONG THIS ROUTE EXCEPT ON R80 AND R55 ROADS.

RETURN ROUTE:

FROM PRETORIA BLOED STREET MAIN TAXI RANK, LOAD, TURN RIGHT INTO BLOED STREET, TURN RIGHT INTO PAUL KRUGER STREET, TURN LEFT INTO R566, TURN RIGHT INTO M20, TURN LEFT INTO AYANDA SCHOOL ROAD, TURN LEFT INTO M20, PROCEED AND TURN LEFT INTO ERASMUS MAIN TAXI RANK.

PASSENGERS WILL BE PICKED UP AND DROPPED OFF ALONG THIS ROUTE EXCEPT ON R80 AND R55 ROADS.

ALTERNATIVE RETURN ROUTE:A1

FROM PRETORIA BLOED STREET MAIN TAXI RANK, LOAD, TURN RIGHT INTO BLOED STREET, PROCEED AND TURN RIGHT INTO DF MALAN, TURN LEFT INTO R80, TURN LEFT INTO HEBRON ROAD, PROCEED AND TURN LEFT INTO ERASMUS MAIN TAXI RANK. DROP OFF AND LOAD.

PASSENGERS WILL BE PICKED UP AND DROPPED OFF ALONG THIS ROUTE EXCEPT ON R80 AND R55 ROADS.

7.1.1.7. ERASMUS MAIN TAXI RANK (Origin), WONDERBOOM STATION MAIN TAXI RANK (Destination) -GPTSH(EATA)1109(1001QJ1001U300168187)FROM ERASMUS TAXI RANK TURN LEFT INTO M20, PROCEED AND JOIN DOREEN AVENUE IN ROSSLYN AND TURN LEFT INTO R566, TURN RIGHT INTO PAUL KRUGER STREET, TURN LEFT INTO LAVENDER ROAD, PROCEED AND TURN LEFT INTO WONDERBOOM JUNCTION MALL. ALTERNATIVE1: FROM ERASMUS TAXI RANK TURN LEFT INTO M20, PROCEED AND JOIN DOREEN AVENUE, TURN LEFT INTO R566, TURN LEFT INTO LAVENDER ROAD, PROCEED AND TURN RIGHT INTO WONDERBOOM JUNCTION MALL.

RETURN ROUTE: FROM WONDERBOOM JUNCTION TURN RIGHT INTO LAVENDER ROAD, TURN RIGHT INTO PAUL KRUGER STREET, PROCEED STRAIGHT AND TURN LEFT INTO R566, TURN RIGHT INTO DOREEN AVENUE, PROCEED STRAIGHT AND TURN LEFT INTO M20 AND LEFT INTO ERASMUS TAXI RANK / FROM WONDERBOOM JUNCTION TURN RIGHT INTO LAVENDER ROAD AND LEFT INTO R566, TURN LEFT INTO DOREEN AVENUE, PROCEED STRAIGHT AND TURN LEFT INTO M20 AND LEFT INTO ERASMUS TAXI RANK

7.1.1.8. ROSSLYN MAIN TAXI RANK (Origin), ERASMUS MAIN TAXI RANK (Destination) -GPTSHEATA1101(1001Q610011Q00052225)FROM ROSSLYN TAXI RANK, LOAD TURN LEFT INTO PIET PRETORIUS STREET, PROCEED AND TURN LEFT INTO M20, PROCEED AND CROSS M17, PROCEED AND TURN LEFT INTO ERUSMUS TAXI RANK. DROP OFF AND LOAD PICK UP AND DROP OFF ALONG THE ROUTE.

RETURN ROUTE:

FROM ERASMUS TAXI RANK, LOAD, TIRN RIGHT INTO M20, PROCEED AND CROSS M17, PROCEED AND TURN RIGHT INTO KITSHOF STREET, TURN LEFT INTO PIET RAUTEMBACH STREET, TURN LEFT INTO R566, TURN RIGHT INTO HAARDE MULLER STREET, TURN RIGHT INTO WILLIAM HOY STREET, TURN LEFT INTO HENDRIEK VAN DER BIJL STREET, TURN LEFT INTO HENDRIEK VAN ECK STREET, TURN RIGHT INTO HAARDE MULLER STREET, MAKE A U-TURN AT ROSSLYN STATION, BACK ONTO HAARDE MULLER STREET, TURN LEFT INTO HENDRIEK VAN ECK STREET, MAKE A U-TURN AT ROSSLYN STATION, BACK ONTO HAARDE MULLER STREET, TURN LEFT INTO HENDRIEK VAN ECK STREET, TURN STREET, PROCEED STRAIGHT AND TURN RIGHT INTO ENNEST OPPENHEIMER STREET, TURN RIGHT INTO R566, PROCEED AND TURN LEFT INTO M20, TURN RIGHT INTO FRED OTTO STREET, MAKE A U-TURN AT AKASIA STATION AND REJOIN FRED OTTO STREET, TURN LEFT INTO DEVAAL STREET, PROCEED UNTIL YOU ENTER ROSSLYN TAXI RANK. DROP OFF AND LOAD PICK UP AND DROP OFF ALONG THE ROUTE

7.1.1.9. ERASMUS MAIN TAXI RANK (Origin), ROSSLYN MAIN TAXI RANK (Destination) -

GPTSHEATA1103(10011Q1001Q600052226)FROM ERASMUS TAXI RANK, LOAD, TURN RIGHT INTO M20. PROCEED AND CROSS M17, PROCEED AND TURN RIGHT INTO KITSHOF STREET, TURN LEFT INTO PIET RAUTEMBACH STREET, TURN LEFT INTO R566, TURN RIGHT INTO HAARDE MULLER STREET, TURN RIGHT INTO WILLIAM HOY STREET, TURN LEFT INTO HENDRIEK VAN DER BIJL STREET, TURN LEFT INTO HENDRIEK VAN ECK STREET, TURN RIGHT INTO HAARDE MULLER STREET, MAKE A U-TURN AT ROSSLYN STATION, BACK ONTO HAARDE MULLER STREET, TURN LEFT INTO HENDRIEK VAN ECK STREET, PROCEED STRAIGHT AND TURN RIGHT INTO ERNEST OPPENHEIMER STREET, TURN RIGHT INTO R566, PROCEED AND TURN LEFT INTO M20, TURN RIGHT INTO FRED OTTO STREET, MAKE A U-TURN AT AKASIA STATION AND REJOIN FRED OTTO STREET, TURN LEFT INTO DEVAAL STREET, PROCEED UNTIL YOU ENTER ROSSLYN TAXI RANK. DROP OFF AND LOAD

PICK UP AND DROP OFF ALONG THE ROUTE

RETURN ROUTE:

FROM ROSSLYN TAXI RANK, LOAD, TURN LEFT INTO PIET PRETORIUS STREET, PROCEED AND TURN LEFT INTO M20, PROCEED AND CROSS M17, PROCEED AND TURN LEFT INTO ERUSMUS MAIN TAXI RANK. PICK UP AND DROP OFF

PICK UP AND DROP OFF ALONG THE ROUTE

- 1) AOGPGP0128026 2) MS MABUZA 6102205468083 3) 17011 EXTENSION 08A, SOSHANGUVE SOUTH, TSHWANE, 0152 ERASMUS AKASIA TAXI 8 ASSOCIATION 5) 1 x 15 (Seating) 4) not available New OL Gazette Number: GPGTSHW925 (22 Aug 2019) 6)
- 7.1.) Proposed List of Routes
- 7.1.1.) Minibus taxi-type service
- 7.1.1.1. ERASMUS MAIN TAXI RANK (Origin), ROSSLYN MAIN TAXI RANK (Destination) -

GPTSHEATA1103(10011Q1001Q600052226)FROM ERASMUS TAXI RANK, LOAD, TURN RIGHT INTO M20, PROCEED AND CROSS M17, PROCEED AND TURN RIGHT INTO KITSHOF STREET, TURN LEFT INTO PIET RAUTEMBACH STREET, TURN LEFT INTO R566, TURN RIGHT INTO HAARDE MULLER STREET, TURN RIGHT INTO WILLIAM HOY STREET, TURN LEFT INTO HENDRIEK VAN DER BIJL STREET, TURN LEFT INTO HENDRIEK VAN ECK STREET, TURN RIGHT INTO HAARDE MULLER STREET, MAKE A U-TURN AT ROSSLYN STATION, BACK ONTO HAARDE MULLER STREET, TURN LEFT INTO HENDRIEK VAN ECK STREET, PROCEED STRAIGHT AND TURN RIGHT INTO ERNEST OPPENHEIMER STREET, TURN RIGHT INTO R566, PROCEED AND TURN LEFT INTO M20, TURN RIGHT INTO FRED OTTO STREET, MAKE A U-TURN AT AKASIA STATION AND REJOIN FRED OTTO STREET, TURN LEFT INTO DEVAAL STREET, PROCEED UNTIL YOU ENTER ROSSLYN TAXI RANK. DROP OFF AND LOAD

PICK UP AND DROP OFF ALONG THE ROUTE

RETURN ROUTE:

FROM ROSSLYN TAXI RANK, LOAD, TURN LEFT INTO PIET PRETORIUS STREET, PROCEED AND TURN LEFT INTO M20, PROCEED AND CROSS M17, PROCEED AND TURN LEFT INTO ERUSMUS MAIN TAXI RANK. PICK UP AND DROP OFF PICK UP AND DROP OFF ALONG THE ROUTE

7.1.1.2. ROSSLYN MAIN TAXI RANK (Origin), ERASMUS MAIN TAXI RANK (Destination) -GPTSHEATA1101(1001Q610011Q00052225)FROM ROSSLYN TAXI RANK, LOAD TURN LEFT INTO PIET PRETORIUS STREET, PROCEED AND TURN LEFT INTO M20, PROCEED AND CROSS M17, PROCEED AND TURN LEFT INTO ERUSMUS TAXI RANK. DROP OFF AND LOAD PICK UP AND DROP OFF ALONG THE ROUTE.

RETURN ROUTE:

FROM ERASMUS TAXI RANK, LOAD, TIRN RIGHT INTO M20, PROCEED AND CROSS M17, PROCEED AND TURN RIGHT INTO KITSHOF STREET, TURN LEFT INTO PIET RAUTEMBACH STREET, TURN LEFT INTO R566, TURN RIGHT INTO HAARDE MULLER STREET, TURN RIGHT INTO WILLIAM HOY STREET, TURN LEFT INTO HENDRIEK VAN DER BIJL STREET, TURN LEFT INTO HENDRIEK VAN ECK STREET, TURN RIGHT INTO HAARDE MULLER STREET, MAKE A U-TURN AT ROSSLYN STATION, BACK ONTO HAARDE MULLER STREET, TURN LEFT INTO HENDRIEK VAN ECK STREET, PROCEED STRAIGHT AND TURN RIGHT INTO ERNEST OPPENHEIMER STREET, TURN RIGHT INTO R566, PROCEED AND TURN LEFT INTO M20, TURN RIGHT INTO FRED OTTO STREET, MAKE A U-TURN AT AKASIA STATION AND REJOIN FRED OTTO STREET, TURN LEFT INTO DEVAAL STREET, PROCEED UNTIL YOU ENTER ROSSLYN TAXI RANK. DROP OFF AND LOAD PICK UP AND DROP OFF ALONG THE ROUTE

7.1.1.3. ERASMUS MAIN TAXI RANK (Origin), WONDERBOOM STATION MAIN TAXI RANK (Destination) -

GPTSH(EATA)1109(1001QJ1001U300168187)FROM ERASMUS TAXI RANK TURN LEFT INTO M20, PROCEED AND JOIN DOREEN AVENUE IN ROSSLYN AND TURN LEFT INTO R566, TURN RIGHT INTO PAUL KRUGER STREET, TURN LEFT INTO LAVENDER ROAD, PROCEED AND TURN LEFT INTO WONDERBOOM JUNCTION MALL. ALTERNATIVE1: FROM ERASMUS TAXI RANK TURN LEFT INTO M20, PROCEED AND JOIN DOREEN AVENUE, TURN LEFT INTO R566, TURN LEFT INTO LAVENDER ROAD, PROCEED AND TURN RIGHT INTO WONDERBOOM JUNCTION MALL.

RETURN ROUTE: FROM WONDERBOOM JUNCTION TURN RIGHT INTO LAVENDER ROAD, TURN RIGHT INTO PAUL KRUGER STREET, PROCEED STRAIGHT AND TURN LEFT INTO R566, TURN RIGHT INTO DOREEN AVENUE, PROCEED STRAIGHT AND TURN LEFT INTO M20 AND LEFT INTO ERASMUS TAXI RANK / FROM WONDERBOOM JUNCTION TURN RIGHT INTO LAVENDER ROAD AND LEFT INTO R566, TURN LEFT INTO DOREEN AVENUE, PROCEED STRAIGHT AND TURN LEFT INTO M20 AND LEFT INTO R566, TURN LEFT INTO DOREEN AVENUE, PROCEED STRAIGHT AND TURN LEFT INTO M20 AND LEFT INTO R566, TURN LEFT INTO DOREEN AVENUE, PROCEED STRAIGHT AND TURN LEFT INTO M20 AND LEFT INTO R566, TURN LEFT INTO DOREEN AVENUE, PROCEED STRAIGHT AND TURN LEFT INTO M20 AND LEFT INTO R566, TURN LEFT INTO DOREEN AVENUE, PROCEED STRAIGHT AND TURN LEFT INTO M20 AND LEFT INTO R566, TURN LEFT INTO DOREEN AVENUE, PROCEED STRAIGHT AND TURN LEFT INTO M20 AND LEFT INTO R566, TURN LEFT INTO DOREEN AVENUE, PROCEED STRAIGHT AND TURN LEFT INTO M20 AND LEFT INTO R566, TURN LEFT INTO DOREEN AVENUE, PROCEED STRAIGHT AND TURN LEFT INTO M20 AND LEFT INTO R566, TURN LEFT INTO DOREEN AVENUE, PROCEED STRAIGHT AND TURN LEFT INTO M20 AND LEFT INTO R566, TURN LEFT INTO DOREEN AVENUE, PROCEED STRAIGHT AND TURN LEFT INTO M20 AND LEFT INTO R566, TURN LEFT INTO DOREEN AVENUE, PROCEED STRAIGHT AND TURN LEFT INTO M20 AND LEFT INTO R566, TURN LEFT INTO M20 AND LEFT INTO R566, TURN R500 TAXI R500

7.1.1.4. ERASMUS MAIN TAXI RANK (Origin), PRETORIA BLOED STREET MAIN TAXI RANK (Destination) -GPTSH(EATA)1104(1001QJ1001OL00168185) FROM ERASMUS MAIN TAXI RANK, LOAD, TURN RIGHT INTO M20, PROCEED AND CROSS M17 INTERSECTION, TURN RIGHT INTO AYANDA SCHOOL ROAD, PROCEED INTO EXTENTIONS 8, 9 AND 10, PROCEED AND TURN RIGHT INTO M20, TURN LEFT INTO R566, TURN LEFT INTO R80, PROCEED AND TURN LEFT INTO R55, TURN LEFT INTO WILLEM STREET, TURN LEFT INTO CLEREMONT STREET, TURN LEFT INTO MOOT STREET, TURN RIGHT INTO DF MALAN ROAD, TURN LEFT INTO BOOM STREET, TURN RIGHT INTO SCHUBBAT STREET TURN LEFT INTO VERMOELEN STREET, TURN LEFT INTO DU TOIT STREET, TURN LEFT INTO BLOED STREET,

PROCEED AND TURN RIGHT INTO PRETORIA BLOED STREET MAIN TAXI RANK. DROP OFF AND LOAD

PASSENGERS WILL BE PICKED UP AND DROPPED OFF ALONG THIS ROUTE EXCEPT ON R80 AND R55 ROADS.

RETURN ROUTE:

FROM PRETORIA BLOED STREET MAIN TAXI RANK, LOAD, TURN RIGHT INTO BLOED STREET, TURN RIGHT INTO PAUL KRUGER STREET, TURN LEFT INTO R566, TURN RIGHT INTO M20, TURN LEFT INTO AYANDA SCHOOL ROAD, TURN LEFT INTO M20, PROCEED AND TURN LEFT INTO ERASMUS MAIN TAXI RANK.

PASSENGERS WILL BE PICKED UP AND DROPPED OFF ALONG THIS ROUTE EXCEPT ON R80 AND R55 ROADS.

ALTERNATIVE RETURN ROUTE:A1

FROM PRETORIA BLOED STREET MAIN TAXI RANK, LOAD, TURN RIGHT INTO BLOED STREET, PROCEED AND TURN RIGHT INTO DF MALAN, TURN LEFT INTO R80, TURN LEFT INTO HEBRON ROAD, PROCEED AND TURN LEFT INTO ERASMUS MAIN TAXI RANK. DROP OFF AND LOAD.

PASSENGERS WILL BE PICKED UP AND DROPPED OFF ALONG THIS ROUTE EXCEPT ON R80 AND R55 ROADS.

- 7.1.1.5. ERASMUS MAIN TAXI RANK (Origin), PRETORIA NORTH SHOPPING CENTRE MAIN TAXI RANK (Destination) -GPTSH(EATA)1108(1001QJ1001Q700168188)FROM ERASMUS TAXI RANK TURN LEFT INTO M20, TURN RIGHT INTO DOREEN AVENUE, TURN RIGHT INTO DAN DE WET NEL ROAD, PROCEED AND JOIN ORCHARDS STREET, TURN RIGHT INTO MISPEL AVENUE, PROCEED AND JOIN RAILWAY AVENUE THROUGH EXTENTION 21,22,23,42,43,46,47 AND 48 INTO LONGMORE STREET, TURN LEFT INTO HULTON STREET, TURN RIGHT INTO DOREEN ROAD, TURN LEFT INTO FIRST AVENUERIGHT INTO HEINRICK AVENUE, LEFT INTO R513, PROCEED TO RACHEL DE BEER THROUGH TO KAREN PARK, THERESA PARK TO FLORAUNA INTO PRETORIA NORTH, TURN LEFT INTO KOOS DE LA REY STREET AND LEFT INTO GERRIT MARITZ STREET, PROCEED INTO DAN DE WET NEL ROAD AND RIGHT INTO DOREEN AVENUE, PROCEED INTO M20 AND TURN LEFT INTO ERASMUS TAXI RANK
- 7.1.1.6. ERASMUS MAIN TAXI RANK (Origin), PRETORIA MARABASTAD STATION MAIN TAXI RANK (Destination) -GPTSH(EATA)1102(1001QJ1001QC00168184)FROM ERASMUS MAIN TAXI RANK, LOAD, TURN RIGHT INTO M20, TURN LEFT INTO SEKOKO ROAD, PROCEED AND TURN LEFT INTO M17, TURN LEFT INTO BLOCK TT, PROCEED THROUGH EXTENTIONS 2,3 & 4, TURN LEFT INTO M20. PROCEED STRAIGHT AND CROSS R566 INTERSECTION, PROCEED AND INTO DOREEN AVENUE, TURN LEFT INTO DAN DE WET NEL ROAD, TURN LEFT INTO GERT MARITZ STREET, PROCEED AND TURN RIGHT KOOS DE LA REY STREET, TURN LEFT INTO RACHEL DE BEER STREET, TURN RIGHT INTO PAUL KRUGER STREET, PROCEED AND TURN RIGHT INTO DF MALAN ROAD, TURN LEFT INOT BOOM STREET, TURN LEFT INTO POTGITER STREET, PROCEED AND ENTER PRETORIA MARABASTAD MAIN TAXI RANK.DROP OFF AND LOAD. PASSENGERS TO BE LOADED AND OFFLOADED ALONG THE ROUTE.

RETURN ROUTE:

FROM PRETORIA MARABASTAD MAIN TAXI RANK, LOAD, TURN LEFT INTO BOOM STREET, TURN LEFT INTO PAUL KRUGER STREET, PROCEED AND TURN LEFT INTO RACHEL DE BEER STREET, TURN LEFT INTO BRITS ROAD, TURN RIGHT INTO DOREEN AVENUE, PROCEED STRAIGHT INTO M20, PROCEED AND CROSS M35, PROCEED INTO EXTENTIONS 2 AND 4, PROCEED INTO BLOCK TT, TURN LEFT INTO M17, TURN RIGHT INTO M20, PROCEED AND TURN LEFT INTO ERASMUS MAIN TAXI RANK. DROP OFF AND LOAD PASSENGERS WILL BE PICKED UP ALONG THE ROUTE:

ALTERNATIVE A1

FROM ERASMUS MAIN TAXI RANK, LOAD, TURN RIGHT INTO M20, PROCEED TO ROSSLYN, TURN LEFT INTO R566, TURN RIGHT INTO PAUL KRUGER STREET, TURN LEFT INTO VERMOELEN STREET, TURN LEFT INTO BETRIX STREET, TURN LEFT INTO SOUTPANSBERG STREET, TURN LEFT INTO DOCTOR SAVAGE STREET, TURN RIGHT INTO BLOED STREET, PROCEED AND TURN RIGHT INTO POTGITER, PROCEED AND ENTER INTO PRETORIA MARABASTAD MAIN TAXI RANK. DROP OFF AND LOAD PASSENGERS WILL BE PICKED UP AND DROPPED OFF ALONG THE ROUTE.

RETURN ROUTE:

7.1.1.7. ERASMUS MAIN TAXI RANK (Origin), Brits Taxi Rank (Destination) -GPTSH(EATA)1105(1001QJ6000Z810169663)FROM ERASMUS TAXI RANK TURN LEFT INTO M20, PROCEED AND TURN RIGHT INTO M17, TURN RIGHT INTO R566, PROCEED AND TURN LEFT INTO BEHRENS AVENUE, PROCEED STRAIGHT AND TURN LEFT INTO BEHRENS TAXI RANK BRITS

ALTERNATIVE RETURN ROUTE:A1

FROM ERASMUS TAXI RANK TURN LEFT INTO M20, PROCEED STRAIGHT TO MANGOPE, HEBRON, KGABALATSANE, RABOKALA, OSKRAAL, CENTREVILLE TO LETLHABILE, TURN LEFT INTO LETLHABILE NEW ROAD, TURN RIGHT INTO R566, RIGHT INTO R511 AND LEFT INTO PIENAAR STREET, TURN LEFT INTO BEHRENS AVENUE TO BEHRENS TAXI RANK, RETURN BACK THE SAME ROUTE.

7.1.1.8. ERASMUS MAIN TAXI RANK (Origin), STEVE BIKO HOSPITAL TAXI RANK (Destination) -GPTSH(EATA)1107(1001QJ10024B00168191)FROM ERASMUS TAXI RANK TURN LEFT INTO M20, PROCEED AND TURN LEFT INTO M17, PROCEED STRAIGHT AND TURN LEFT INTO GA-RANKUWA ROAD, PROCEED STRAIGHT AND TURN RIGHT INTO R566, PROCEED AND TURN LEFT INTO M17, TURN LEFT VAN DER HOFF STREET, TURN RIGHT INTO DF MALAN DRIVE, TURN LEFT INTO BOOM STREET, TURN LEFT INTO DR. SAVAGE DRIVE, TURN LEFT INTO VOORTREKKER ROAD, PROCEED INTO STEVE BIKO ACADEMIC HOSPITAL, RETURN BACK

THE SAME ROUTE. ALTERNATIVE1: FROM ERASMUS TAXI RANK TURN LEFT INTO M20, PROCEED AND TURN LEFT INTO R556, TURN RIGHT INTO PAUL KRUGER STREET, TURN LEFT INTO LOUIS TRICHARDT STREET, TURN RIGHT INTO VOORTREKKER STREET AND PROCEED STRAIGHT AND TURN RIGHT INTO STEVE BIKO ACADEMIC HOSPITAL. RETURN ROUTE: FROM STEVE BIKO LOAD, TURN LEFT INTO VOORTREKKER STREET, TURN LEFT INTO LOUIS TRICHARDT STREET, TURN RIGHT INTO PAUL KRUGER, TURN RIGHT INTO R566, TURN RIGHT INTO DOREEN AVENUE AND LEFT INTO M20, LEFT INTO ERASMUS TAXI RANK

7.1.1.9. ERASMUS MAIN TAXI RANK (Origin), Central City(ok) (Central City(ok)) (Destination) -GPTSH(EATA)1106(1001QJ1000N00168192)FROM ERASMUS TAXI RANK TURN LEFT INTO M20, PROCEED AND TURN LEFT INTO M17, PROCEED STRAIGHT AND TURN LEFT INTO CENTRAL CITY TAXI RANK, ALTERNATIVELY PROCEED FROM M20 TO MANGOPE HIGH-WAY, PROCEED STRAIGHT AND TURN RIGHT AT IPELENG TRAFFIC DEPARTMENT, TURN RIGHT INTO M17, TURN RIGHT INTO CENTRAL CITY TAXI RANK, RETURN BACK THE SAME ROUTE.

1) AOGPGP0128027 2) MS MABUZA 6102205468083 0	3) 17011 EXTENSION 08A, SOSHANGUVE SOUTH, TSHWANE, 0152 ERASMUS AKASIA TAXI ASSOCIATION
4) not available New OL6)	5) 1 x 15 (Seating) Gazette Number: GPGTSHW925 (22 Aug 2019)

- 7.1.) Proposed List of Routes
- 7.1.1.) Minibus taxi-type service
- 7.1.1.1. ERASMUS MAIN TAXI RANK (Origin), STEVE BIKO HOSPITAL TAXI RANK (Destination) -
 - GPTSH(EATA)1107(1001QJ10024B00168191)FROM ERASMUS TAXI RANK TURN LEFT INTO M20, PROCEED AND TURN LEFT INTO M17, PROCEED STRAIGHT AND TURN LEFT INTO GA-RANKUWA ROAD, PROCEED STRAIGHT AND TURN RIGHT INTO R566, PROCEED AND TURN LEFT INTO M17, TURN LEFT VAN DER HOFF STREET, TURN RIGHT INTO DF MALAN DRIVE, TURN LEFT INTO BOOM STREET, TURN LEFT INTO DR. SAVAGE DRIVE, TURN LEFT INTO VOORTREKKER ROAD, PROCEED INTO STEVE BIKO ACADEMIC HOSPITAL, RETURN BACK THE SAME ROUTE.

ALTERNATIVE1: FROM ERASMUS TAXI RANK TURN LEFT INTO M20, PROCEED AND TURN LEFT INTO R556, TURN RIGHT INTO PAUL KRUGER STREET, TURN LEFT INTO LOUIS TRICHARDT STREET, TURN RIGHT INTO VOORTREKKER STREET AND PROCEED STRAIGHT AND TURN RIGHT INTO STEVE BIKO ACADEMIC HOSPITAL. RETURN ROUTE: FROM STEVE BIKO LOAD, TURN LEFT INTO VOORTREKKER STREET, TURN LEFT INTO LOUIS TRICHARDT STREET, TURN RIGHT INTO PAUL KRUGER, TURN RIGHT INTO R566, TURN RIGHT INTO DOREEN AVENUE AND LEFT INTO M20, LEFT INTO ERASMUS TAXI RANK 7.1.1.2. ERASMUS MAIN TAXI RANK (Origin), Central City(ok) (Central City(ok)) (Destination) -GPTSH(EATA)1106(1001QJ1000N000168192)FROM ERASMUS TAXI RANK TURN LEFT INTO M20, PROCEED AND TURN LEFT INTO M17, PROCEED STRAIGHT AND TURN LEFT INTO CENTRAL CITY TAXI RANK, ALTERNATIVELY PROCEED FROM M20 TO MANGOPE HIGH-WAY, PROCEED STRAIGHT AND TURN RIGHT AT IPELENG TRAFFIC DEPARTMENT, TURN RIGHT INTO M17, TURN RIGHT INTO CENTRAL CITY TAXI RANK, RETURN BACK THE SAME ROUTE.

7.1.1.3. ERASMUS MAIN TAXI RANK (Origin), Brits Taxi Rank (Destination) -GPTSH(EATA)1105(1001QJ6000Z810169663)FROM ERASMUS TAXI RANK TURN LEFT INTO M20, PROCEED AND TURN RIGHT INTO M17, TURN RIGHT INTO R566, PROCEED AND TURN LEFT INTO BEHRENS AVENUE, PROCEED STRAIGHT AND TURN LEFT INTO BEHRENS TAXI RANK BRITS

ALTERNATIVE RETURN ROUTE:A1

FROM ERASMUS TAXI RANK TURN LEFT INTO M20, PROCEED STRAIGHT TO MANGOPE, HEBRON, KGABALATSANE, RABOKALA, OSKRAAL, CENTREVILLE TO LETLHABILE, TURN LEFT INTO LETLHABILE NEW ROAD, TURN RIGHT INTO R566, RIGHT INTO R511 AND LEFT INTO PIENAAR STREET, TURN LEFT INTO BEHRENS AVENUE TO BEHRENS TAXI RANK, RETURN BACK THE SAME ROUTE.

7.1.1.4. ERASMUS MAIN TAXI RANK (Origin), PRETORIA MARABASTAD STATION MAIN TAXI RANK (Destination) -GPTSH(EATA)1102(1001QJ1001QC00168184)FROM ERASMUS MAIN TAXI RANK, LOAD, TURN RIGHT INTO M20, TURN LEFT INTO SEKOKO ROAD, PROCEED AND TURN LEFT INTO M17, TURN LEFT INTO BLOCK TT, PROCEED THROUGH EXTENTIONS 2,3 & 4, TURN LEFT INTO M20. PROCEED STRAIGHT AND CROSS R566 INTERSECTION, PROCEED AND INTO DOREEN AVENUE, TURN LEFT INTO DAN DE WET NEL ROAD, TURN LEFT INTO GERT MARITZ STREET, PROCEED AND TURN RIGHT KOOS DE LA REY STREET, TURN LEFT INTO RACHEL DE BEER STREET, TURN RIGHT INTO PAUL KRUGER STREET, PROCEED AND TURN RIGHT INTO DF MALAN ROAD, TURN LEFT INOT BOOM STREET, TURN LEFT INTO POTGITER STREET, PROCEED AND ENTER PRETORIA MARABASTAD MAIN TAXI RANK.DROP OFF AND LOAD. PASSENGERS TO BE LOADED AND OFFLOADED ALONG THE ROUTE.

RETURN ROUTE:

FROM PRETORIA MARABASTAD MAIN TAXI RANK, LOAD, TURN LEFT INTO BOOM STREET, TURN LEFT INTO PAUL KRUGER STREET, PROCEED AND TURN LEFT INTO RACHEL DE BEER STREET, TURN LEFT INTO BRITS ROAD, TURN RIGHT INTO DOREEN AVENUE, PROCEED STRAIGHT INTO M20, PROCEED AND CROSS M35, PROCEED INTO EXTENTIONS 2 AND 4, PROCEED INTO BLOCK TT, TURN LEFT INTO M17, TURN RIGHT INTO M20, PROCEED AND TURN LEFT INTO ERASMUS MAIN TAXI RANK. DROP OFF AND LOAD PASSENGERS WILL BE PICKED UP ALONG THE ROUTE:

ALTERNATIVE A1

FROM ERASMUS MAIN TAXI RANK, LOAD, TURN RIGHT INTO M20, PROCEED TO ROSSLYN, TURN LEFT INTO R566, TURN RIGHT INTO PAUL KRUGER STREET, TURN LEFT INTO VERMOELEN STREET, TURN LEFT INTO BETRIX STREET, TURN LEFT INTO SOUTPANSBERG STREET, TURN LEFT INTO DOCTOR SAVAGE STREET, TURN RIGHT INTO BLOED STREET, PROCEED AND TURN RIGHT INTO POTGITER, PROCEED AND ENTER INTO PRETORIA MARABASTAD MAIN TAXI RANK. DROP OFF AND LOAD PASSENGERS WILL BE PICKED UP AND DROPPED OFF ALONG THE ROUTE.

RETURN ROUTE:

7.1.1.5. ERASMUS MAIN TAXI RANK (Origin), PRETORIA BLOED STREET MAIN TAXI RANK (Destination) - GPTSH(EATA)1104(1001QJ10010L00168185)

FROM ERASMUS MAIN TAXI RANK, LOAD, TURN RIGHT INTO M20, PROCEED AND CROSS M17 INTERSECTION, TURN RIGHT INTO AYANDA SCHOOL ROAD, PROCEED INTO EXTENTIONS 8, 9 AND 10, PROCEED AND TURN RIGHT INTO M20, TURN LEFT INTO R566, TURN LEFT INTO R80, PROCEED AND TURN LEFT INTO R55, TURN LEFT INTO WILLEM STREET, TURN LEFT INTO CLEREMONT STREET, TURN LEFT INTO MOOT STREET, TURN RIGHT INTO DF MALAN ROAD, TURN LEFT INTO BOOM STREET, TURN RIGHT INTO SCHUBBAT STREET TURN LEFT INTO VERMOELEN STREET, TURN LEFT INTO DU TOIT STREET, TURN LEFT INTO BLOED STREET, PROCEED AND TURN RIGHT INTO PRETORIA BLOED STREET MAIN TAXI RANK. DROP OFF AND LOAD

PASSENGERS WILL BE PICKED UP AND DROPPED OFF ALONG THIS ROUTE EXCEPT ON R80 AND R55 ROADS.

RETURN ROUTE:

FROM PRETORIA BLOED STREET MAIN TAXI RANK, LOAD, TURN RIGHT INTO BLOED STREET, TURN RIGHT INTO PAUL KRUGER STREET, TURN LEFT INTO R566, TURN RIGHT INTO M20, TURN LEFT INTO AYANDA SCHOOL ROAD, TURN LEFT INTO M20, PROCEED AND TURN LEFT INTO ERASMUS MAIN TAXI RANK.

PASSENGERS WILL BE PICKED UP AND DROPPED OFF ALONG THIS ROUTE EXCEPT ON R80 AND R55 ROADS.

ALTERNATIVE RETURN ROUTE:A1

FROM PRETORIA BLOED STREET MAIN TAXI RANK, LOAD, TURN RIGHT INTO BLOED STREET, PROCEED AND TURN RIGHT INTO DF MALAN, TURN LEFT INTO R80, TURN LEFT INTO HEBRON ROAD, PROCEED AND TURN LEFT INTO ERASMUS MAIN TAXI RANK. DROP OFF AND LOAD.

PASSENGERS WILL BE PICKED UP AND DROPPED OFF ALONG THIS ROUTE EXCEPT ON R80 AND R55 ROADS.

7.1.1.6. ERASMUS MAIN TAXI RANK (Origin), WONDERBOOM STATION MAIN TAXI RANK (Destination) -

GPTSH(EATA)1109(10010J1001U300168187)FROM ERASMUS TAXI RANK TURN LEFT INTO M20, PROCEED AND JOIN DOREEN AVENUE IN ROSSLYN AND TURN LEFT INTO R566, TURN RIGHT INTO PAUL KRUGER STREET, TURN LEFT INTO LAVENDER ROAD, PROCEED AND TURN LEFT INTO WONDERBOOM JUNCTION MALL. ALTERNATIVE1: FROM ERASMUS TAXI RANK TURN LEFT INTO M20, PROCEED AND JOIN DOREEN AVENUE, TURN LEFT INTO R566, TURN LEFT INTO LAVENDER ROAD, PROCEED AND TURN RIGHT INTO WONDERBOOM JUNCTION MALL.

RETURN ROUTE: FROM WONDERBOOM JUNCTION TURN RIGHT INTO LAVENDER ROAD, TURN RIGHT INTO PAUL KRUGER STREET, PROCEED STRAIGHT AND TURN LEFT INTO R566, TURN RIGHT INTO DOREEN AVENUE, PROCEED STRAIGHT AND TURN LEFT INTO M20 AND LEFT INTO ERASMUS TAXI RANK / FROM WONDERBOOM JUNCTION TURN RIGHT INTO LAVENDER ROAD AND LEFT INTO R566, TURN LEFT INTO DOREEN AVENUE, PROCEED STRAIGHT AND TURN LEFT INTO M20 AND LEFT INTO ERASMUS TAXI RANK

- 7.1.1.7. ERASMUS MAIN TAXI RANK (Origin), PRETORIA NORTH SHOPPING CENTRE MAIN TAXI RANK (Destination) -GPTSH(EATA)1108(1001QJ1001Q700168188)FROM ERASMUS TAXI RANK TURN LEFT INTO M20, TURN RIGHT INTO DOREEN AVENUE, TURN RIGHT INTO DAN DE WET NEL ROAD, PROCEED AND JOIN ORCHARDS STREET, TURN RIGHT INTO MISPEL AVENUE, PROCEED AND JOIN RAILWAY AVENUE THROUGH EXTENTION 21,22,23,42,43,46,47 AND 48 INTO LONGMORE STREET, TURN LEFT INTO HULTON STREET, TURN RIGHT INTO DOREEN ROAD, TURN LEFT INTO FIRST AVENUERIGHT INTO HEINRICK AVENUE, LEFT INTO R513, PROCEED TO RACHEL DE BEER THROUGH TO KAREN PARK, THERESA PARK TO FLORAUNA INTO PRETORIA NORTH, TURN LEFT INTO KOOS DE LA REY STREET AND LEFT INTO GERRIT MARITZ STREET, PROCEED INTO DAN DE WET NEL ROAD AND RIGHT INTO DOREEN AVENUE, PROCEED INTO M20 AND TURN LEFT INTO ERASMUS TAXI RANK
- 7.1.1.8. ROSSLYN MAIN TAXI RANK (Origin), ERASMUS MAIN TAXI RANK (Destination) -GPTSHEATA1101(1001Q610011Q00052225)FROM ROSSLYN TAXI RANK, LOAD TURN LEFT INTO PIET PRETORIUS STREET, PROCEED AND TURN LEFT INTO M20, PROCEED AND CROSS M17, PROCEED AND TURN LEFT INTO ERUSMUS TAXI RANK. DROP OFF AND LOAD PICK UP AND DROP OFF ALONG THE ROUTE.

RETURN ROUTE:

FROM ERASMUS TAXI RANK, LOAD, TIRN RIGHT INTO M20, PROCEED AND CROSS M17, PROCEED AND TURN RIGHT INTO KITSHOF STREET, TURN LEFT INTO PIET RAUTEMBACH STREET, TURN LEFT INTO R566, TURN RIGHT INTO HAARDE MULLER STREET, TURN RIGHT INTO WILLIAM HOY STREET, TURN LEFT INTO HENDRIEK VAN DER BIJL STREET, TURN LEFT INTO HENDRIEK VAN ECK STREET, TURN RIGHT INTO HAARDE MULLER STREET, MAKE A U-TURN AT ROSSLYN STATION, BACK ONTO HAARDE MULLER STREET, TURN LEFT INTO HENDRIEK VAN ECK STREET, TURN RIGHT INTO FREET, TURN LEFT INTO HENDRIEK VAN ECK STREET, TURN RIGHT INTO HAARDE MULLER STREET, MAKE A U-TURN AT ROSSLYN STATION, BACK ONTO HAARDE MULLER STREET, TURN LEFT INTO HENDRIEK VAN ECK STREET, PROCEED STRAIGHT AND TURN RIGHT INTO ERNEST OPPENHEIMER STREET, TURN RIGHT INTO R566, PROCEED AND TURN LEFT INTO M20, TURN RIGHT INTO FRED OTTO STREET, MAKE A U-TURN AT AKASIA STATION AND REJOIN FRED OTTO STREET, TURN LEFT INTO DEVAAL STREET, PROCEED UNTIL YOU ENTER ROSSLYN TAXI RANK. DROP OFF AND LOAD PICK UP AND DROP OFF ALONG THE ROUTE

7.1.1.9. ERASMUS MAIN TAXI RANK (Origin), ROSSLYN MAIN TAXI RANK (Destination) -

GPTSHEATA1103(10011Q1001Q600052226)FROM ERASMUS TAXÌ RANK, LOAD, TURN RIGHT INTO M20, PROCEED AND CROSS M17, PROCEED AND TURN RIGHT INTO KITSHOF STREET, TURN LEFT INTO PIET RAUTEMBACH STREET, TURN LEFT INTO R566, TURN RIGHT INTO HAARDE MULLER STREET, TURN RIGHT INTO WILLIAM HOY STREET, TURN LEFT INTO HENDRIEK VAN DER BIJL STREET, TURN LEFT INTO HENDRIEK VAN ECK STREET, TURN RIGHT INTO HAARDE MULLER STREET, MAKE A U-TURN AT ROSSLYN STATION, BACK ONTO HAARDE MULLER STREET, TURN LEFT INTO HENDRIEK VAN ECK STREET, PROCEED STRAIGHT AND TURN RIGHT INTO ERNEST OPPENHEIMER STREET, TURN RIGHT INTO R566, PROCEED AND TURN LEFT INTO M20, TURN RIGHT INTO FRED OTTO STREET, MAKE A U-TURN AT AKASIA STATION AND REJOIN FRED OTTO STREET, TURN LEFT INTO DEVAAL STREET, PROCEED UNTIL YOU ENTER ROSSLYN TAXI RANK. DROP OFF AND LOAD

PICK UP AND DROP OFF ALONG THE ROUTE

RETURN ROUTE:

FROM ROSSLYN TAXI RANK, LOAD, TURN LEFT INTO PIET PRETORIUS STREET, PROCEED AND TURN LEFT INTO M20, PROCEED AND CROSS M17, PROCEED AND TURN LEFT INTO ERUSMUS MAIN TAXI RANK. PICK UP AND DROP OFF

PICK UP AND DROP OFF ALONG THE ROUTE

5) 1 x 15 (Seating)

3) 3318 EXT 4, REFILWE CULLINAN, TSHWANE, 1000 REFILWE CULLINAN TAXI ASSOCIATION

Gazette Number: GPGTSHW925 (22 Aug 2019)

1) AOGPGP0128029 2) A MOKOENA 7706275400088

4) not available New OL

6)

7

7.1.) Proposed List of Routes

- 7.1.1.) Minibus taxi-type service
- 7.1.1.1. REFILWE MAIN TAXI RANK (Origin), RETHABISENG INFORMAL TAXI RANK (Destination) -GPTSHRECUTA3204(1001SQ1001SU00054057)FROM REFILWE MAIN TAXI RANK, LOAD, TURN RIGHT INTO RUMO DRIVE, PROCEED AND TURN RIGHT INTO R513 SOUTH, PROCEED FOURWAYS MOTORS, OFFLOAD AND LOAD, TURN LEFT INTO R513 EAST, PROCEED STAIGHT AND CROSS OVER R568, PROCEED TO RETHABISENG INFORMAL TAXI RANK, OFF LOAD AND LOAD, AND BACK USING THE SAME ROUTE.
- 7.1.1.2. REFILWE MAIN TAXI RANK (Origin), DENNEBOOM STATION MAIN TAXI RANK (Destination) -GPTSHRECUTA3205(1001SQ1001MY00054058)FROM REFILWE MAIN TAXI RANK, LOAD, TURN RIGHT INTO RUMO DRIVE, PROCEED AND TURN RIGHT INTO R513 SOUTH, PROCEED TO FOURWAY MOTORS, OFFLOAD AND LOAD, TURN RIGHT INTO R513 WEST, PROCEED AND TURN LEFT INTO M10 SOUTH, OFF LOAD AND LOAD, PROCEED AND TURN RIGHT INTO M8 (TSAMAYA ROAD), PROCEED AND OFFLOAD ONLY, PROCEED TURN LEFT INTO DENNEBOOM STATION MAIN TAXI RANK, OFF LOAD AND LOAD.

BACK USING THE SAME ROUTE.

7.1.1.3. CULLINAN SHOPPING CENTRE INFORMAL TAXI RANK (Origin), DENNEBOOM STATION MAIN TAXI RANK (Destination) - GPTSHRECUTA3206 (1001SV1001MY00054059)FROM CULLINAN SHOPPING CENTRE INFORMAL TAXI RANK, LOAD, TURN RIGHT INTO R513 EAST, PROCEED TO FOURWAYS MOTOR, LOAD AND OFFLOAD, TURN BACK INTO R513 WEST, PROCEED TO PREMIER MINE HOSTEL, OFF LOAD AND LOAD, PROCEED AND TURN LEFT INTO M10 SOUTH, OFF LOAD AND LOAD, PROCEED AND TURN RIGHT INTO M8 WEST (TSAMAYA ROAD), OFF LOAD ONLY, PROCEED AND TURN LEFT INTO DENNEBOOM STATION MAIN TAXI RANK, OFF LOAD AND LOAD

RETURN BACK USING THE SAME ROUTE.

7.1.1.4. PREMIER MINE HOSTEL INFORMAL TAXI RANK (Origin), DENNEBOOM STATION MAIN TAXI RANK (Destination) -GPTSHRECUTA3207(1001SR1001MY00054060)FROM PREMIER MINE HOSTEL INFORMAL TAXI RANK, LOAD, TURN RIGHT INTO R513 WEST, PROCEED AND TURN LEFT INTO M10 SOUTH, OFF LOAD AND LOAD, PROCEED AND TURN RIGHT INTO M8 WEST (TSAMAYA ROAD), OFF LOAD ONLY, PROCEED AND TURN LEFT INTO DENNEBOOM STATION MAIN TAXI RANK, OFF LOAD AND LOAD,

RETURN BACK USING THE SAME ROUTE.

- 7.1.1.5. CULLINAN SHOPPING CENTRE INFORMAL TAXI RANK (Origin), BRONKHORSPRUIT MAIN TAXI RANK (Destination) - GPTSHRECUTA3209(1001SV1001QQ10054061)FROM CULLINAN SHOPPING CENTER INFORMAL TAXI RANK, LOAD, TURN RIGHT INTO R513 EAST, PROCEED AND TURN RIGHT INTO R568 SOUTH, LOAD AND OFFLOAD, PROCEED TURN RIGHT INTO BRONKHORSPRUIT MAIN TAXI RANK, OFF LOAD AND LOAD AND USE THE SAME ROUTE BACK
- 7.1.1.6. CULLINAN/ZONDERWATER INFORMAL TAXI RANK (Origin), SPRINGS MAIN TAXI RANK (Destination) -GPTSHRECUTA3210(1001SW1001OG10054062)FROM CULLINAN/ZONDERWATER COLLEGE INFORMAL TAXI RANK, LOAD, TURN LEFT INTO R515 SOUTH, PROCEED AND TURN RIGHT INTO R51, PROCEED ACROSS BAPSFONTEIN CROSSING, PROCEED AND PASS PETTIT TOWN, OFFLOAD, PROCEED TO SPRINGS AND TURN LEFT INTO R29, PROCEED UNDER RAILWAY BRIDGE AND TURN RIGHT INTO SPRINGS MAIN TAXI RANK, OFF LOAD AND LOAD.

RETURN BACK USING THE SAME ROUTE.

7.1.1.7. REFILWE MAIN TAXI RANK (Origin), PREMIER MINE HOSTEL INFORMAL TAXI RANK (Destination) -GPTSHRECUTA3201(1001SQ1001SR00054053)FROM REFILWE MAIN TAXI RANK, LOAD, TURN RIGHT INTO RUMO DRIVE, TURN LEFT INTO R513, PROCEED AND TURN RIGHT INTO BRANDWACHT ROAD, PROCEED TURN LEFT INTO ONVERWAGHT, OFF LOAD AND LOAD, PROCEED AND TURN RIGHT INTO BRANDWACHT

ROAD, PROCEED AND TURN LEFT INTO R513 SOUTH, PROCEED TO FOURWAYS MOTORS GERAGE, OFF LOAD AND LOAD, PROCEED AND TURN RIGHT INTO R513 WEST, PROCEED TO CULLINAN SHOPPING CENTRE, OFF LOAD AND LOAD, PROCEED BACK ONTO R513 WEST, PROCEED TO PREMIER MINE HOSTEL, OFF LOAD AND LOAD.

RETURN BACK TO REFILWE TAXI RANK USING THE SAME ROUTE.

- 7.1.1.8. REFILWE MAIN TAXI RANK (Origin), RAYTON SHOPPING CENTRE INFORMAL TAXI RANK (Destination) -GPTSHRECUTA3202(1001SQ1001SS00054054)FROM REFILWE MAIN TAXI RANK, LOAD, RIGHT INTO RUMO DRIVE, PROCEED AND TURN RIGHT INTO R513 SOUTH, PROCEED TO FOURWAYS MOTOR GERAGE, OFF LOAD AND LOAD, PROCEED STRAIGHT INTO R515 SOUTH, TURN LEFT INTO MAGALIESOORD ROAD, OFFLOAD AND LOAD, PROCEED INTO MAGALIESOORD REHABILITATION CENTER, OFF LOAD AND LOAD, PROCEED TO R515 SOUTH, TURN LEFT INTO ZONDERWATER COLLEGE, OFF LOAD AND LOAD, PROCEED BACK ONTO R515 SOUTH, PROCEED AND TURN LEFT INTO RAYTON PICK N PAY, OFFLOAD AND LOAD, PROCEED BACK AND TURN RIGHT ONTO R515, PROCEED AND INTO RAYTON SHOPPING CENTRE, OFF LOAD AND LOAD, BACK USING THE SAME ROUTE.
- 7.1.1.9. REFILWE MAIN TAXI RANK (Origin), ZONDERWATER HOSPITAL INFORMAL TAXI RANK (Destination) -GPTSHRECUTA3203(1001SQ1001ST00054055)FROM REFILWE MAIN TAXI RANK, LOAD, TURN RIGHT INTO RUMO DRIVE, PROCEED AND TURN LEFT INTO R513 NORTH, TURN LEFT INTO TWEEFONTEIN ROAD, OFFLOAD AND LOAD, PROCEED AND TURN LEFT INTO M10 SOUTH, OFF LOAD AND LOAD, PROCEED TO BYNESPOORT, OFF LOAD AND LOAD, PROCEED AND TURN LEFT INTO R513 EAST, OFF LOAD AND LOAD, PROCEED TO PREMIER MINE HOSTEL OFF LOAD AND LOAD, PROCEED AND TURN RIGHT INTO S513, EAST, PROCEED TO FOURWAYS MOTORS GERAGE, OFF LOAD AND LOAD, TURN RIGHT INTO R515 SOUTH, OFFLOAD AND LOAD PROCEED AND TURN RIGHT INTO ZONDERWATER HOSPITAL INFORMAIL TAXI RANK, OFF LOAD AND LOAD

BACK TO REFILWE USING THE SAME ROUTE.

7.1.1.1 CULLINAN/ZONDERWATER INFORMAL TAXI RANK (Origin), PRETORIA BOSMAN STATION MAIN TAXI RANK (Destination) - GPTSHRECUTA3213A1(1001SW1001SX00054065)ALTERNATIVE ROUTE: A1 FROM CULLINAN/ZONDERWATER INFORMAL TAXI RANK, LOAD, TURN LEFT INTO R515 SOUTH, PROCEED AND TURN RIGHT INTO R104 WEST, OFFLOAD AND LOAD, PROCEED TO DONKERHOEK SHOPPING CENTER, OFFLOAD AND LOAD, PROCEED AND CROSS HANS STRIJDOM ROAD, PROCEED TO SILVERTON, OFFLOAD ONLY, PROCEED AND TURN LEFT INTO PRINSLOE STREET, OFFLOAD ONLY, PROCEED AND TURN RIGHT INTO PRETORIUS STREET, OFFLOAD ONLY, TURN LEFT INTO PAUL KRUGER STREET, TURN RIGHT INTO SCHEIDING STREE, OFFLOAD ONLY, PROCEED INTO BOSMAN STATION MAIN TAXI RANK, OFFLOAD AND LOAD.

RETURN ROUTE:

FROM PRETORIA BOSMAN STREET MAIN TAXI RANK, LOAD, TURN RIGHT INTO JACOB MARE STREET, PROCEED AND TURN LEFT INTO PAUL KRUGER STREET, TURN RIGHT INTO SKINNER STREET, PROCEED AND TURN RIGHT INTO CHURCH STREET, PROCEED AND PASS SILVERTON, PROCEED TO AND CROSS HANS STRIJDOM, OFFLOAD AND LOAD, TURN LEFT INTO R515, PROCEED UNTIL CULLINAN/ZONDERWATER INFORMAL TAXI RANK.

OFFLOAD AND LOAD

7.1.1.1 CULLINAN/ZONDERWATER INFORMAL TAXI RANK (Origin), BENONI STATION-LAKESIDE MAIN TAXI RANK (Destination) - GPTSHRECUTA3211(1001SW1001SY10054063)FROM CULLINAN/ZONDERWATER COLLEGE INFORMAL TAXI RANK, LOAD, TURN LEFT INTO R515 SOUTH, PROCEED AND TURN RIGHT INTO R51, PROCEED ACROSS BAPSFONTEIN CROSSING, PROCEED AND PASS PETTIT TOWN, OFFLOAD, PROCEED TO RYNFIELD, OFFLOAD, PROCEED INTO HEILDLEBURG ROAD, PROCEED AND TURN RIGHT TO BENONI CENTRAL STREET, OFFLOAD, TURN RIGHT INTO VOORTREKKER STREET, OFFLOAD, PROCEED AND TURN RIGHT INTO BENONI STATION-LAKE SIDE MAIN TAXI RANK, OFF LOAD AND LOAD.

RETURN BACK USING THE SAME ROUTE.

7.1.1.1 CULLINAN/ZONDERWATER INFORMAL TAXI RANK (Origin), PRETORIA BOSMAN STATION MAIN TAXI RANK (Destination) - GPTSHRECUTA3213(1001SW1001SX00054064)FROM CULLINAN/ZONDERWATER INFORMAL TAXI RANK, LOAD, TURN LEFT INTO R515 SOUTH, PROCEED AND PASS RAYTON, PROCEED AND TURN RIGHT INTO N4 WEST, PROCEED INTO PRETORIUS STREET, TURN LEFT INTO PAULKRUGER STREET, PROCEED INTO PRETORIA BOSMAN STATION MAIN TAXI RANK, OFF LOAD AND LOAD.

AND RETURN BACK USING PAULKRUGER STREET, TURN RIGHT INTO SCHOEMAN STREET, PROCEED INTO N4

EAST, PROCEED AND OFFRAMP LEFT INTO R515 NORTH PROCEED TO CULLINAN TAXI RANK.

- 1) AOGPGP0128029 2) A MOKOENA 7706275400088
 3) 3318 EXT 4, REFILWE CULLINAN, TSHWANE, 1000

 9
 REFILWE CULLINAN TAXI ASSOCIATION

 4) not available
 New OL

 6)
 5) 1 x 15 (Seating)

 7.1.) Proposed List of Routes
- 7.1.1.) Minibus taxi-type service
- 7.1.1.1. CULLINAN/ZONDERWATER INFORMAL TAXI RANK (Origin), PRETORIA BOSMAN STATION MAIN TAXI RANK (Destination) - GPTSHRECUTA3213(1001SW1001SX00054064)FROM CULLINAN/ZONDERWATER INFORMAL TAXI RANK, LOAD, TURN LEFT INTO R515 SOUTH, PROCEED AND PASS RAYTON, PROCEED AND TURN RIGHT INTO N4 WEST, PROCEED INTO PRETORIUS STREET, TURN LEFT INTO PAULKRUGER STREET, PROCEED INTO PRETORIA BOSMAN STATION MAIN TAXI RANK, OFF LOAD AND LOAD.

AND RETURN BACK USING PAULKRUGER STREET, TURN RIGHT INTO SCHOEMAN STREET, PROCEED INTO N4 EAST, PROCEED AND OFFRAMP LEFT INTO R515 NORTH PROCEED TO CULLINAN TAXI RANK.

7.1.1.2. CULLINAN/ZONDERWATER INFORMAL TAXI RANK (Origin), PRETORIA BOSMAN STATION MAIN TAXI RANK (Destination) - GPTSHRECUTA3213A1(1001SW1001SX00054065)ALTERNATIVE ROUTE: A1 FROM CULLINAN/ZONDERWATER INFORMAL TAXI RANK, LOAD, TURN LEFT INTO R515 SOUTH, PROCEED AND TURN RIGHT INTO R104 WEST, OFFLOAD AND LOAD, PROCEED TO DONKERHOEK SHOPPING CENTER, OFFLOAD AND LOAD, PROCEED AND CROSS HANS STRIJDOM ROAD, PROCEED TO SILVERTON, OFFLOAD ONLY, PROCEED AND TURN LEFT INTO PRINSLOE STREET, OFFLOAD ONLY, PROCEED AND TURN RIGHT INTO PRETORIUS STREET, OFFLOAD ONLY, TURN LEFT INTO PAUL KRUGER STREET, TURN RIGHT INTO SCHEIDING STREE, OFFLOAD ONLY, PROCEED INTO BOSMAN STATION MAIN TAXI RANK, OFFLOAD AND LOAD.

RETURN ROUTE:

FROM PRETORIA BOSMAN STREET MAIN TAXI RANK, LOAD, TURN RIGHT INTO JACOB MARE STREET, PROCEED AND TURN LEFT INTO PAUL KRUGER STREET, TURN RIGHT INTO SKINNER STREET, PROCEED AND TURN RIGHT INTO CHURCH STREET, PROCEED AND PASS SILVERTON, PROCEED TO AND CROSS HANS STRIJDOM, OFFLOAD AND LOAD, TURN LEFT INTO R515, PROCEED UNTIL CULLINAN/ZONDERWATER INFORMAL TAXI RANK.

OFFLOAD AND LOAD

7.1.1.3. REFILWE MAIN TAXI RANK (Origin), ZONDERWATER HOSPITAL INFORMAL TAXI RANK (Destination) -GPTSHRECUTA3203(1001SQ1001ST00054055)FROM REFILWE MAIN TAXI RANK , LOAD, TURN RIGHT INTO RUMO DRIVE, PROCEED AND TURN LEFT INTO R513 NORTH, TURN LEFT INTO TWEEFONTEIN ROAD, OFFLOAD AND LOAD, PROCEED AND TURN LEFT INTO M10 SOUTH, OFF LOAD AND LOAD, PROCEED TO BYNESPOORT, OFF LOAD AND LOAD, PROCEED AND TURN LEFT INTO R513 EAST, OFF LOAD AND LOAD, PROCEED TO PREMIER MINE HOSTEL OFF LOAD AND LOAD, PROCEED AND TURN RIGHT INTO SHOPPING CENTRE, OFF LOAD AND LOAD, PROCEED AND TURN RIGHT INTO R513, EAST, PROCEED TO FOURWAYS MOTORS GERAGE, OFF LOAD AND LOAD, TURN RIGHT INTO R515 SOUTH, OFFLOAD AND LOAD AND TURN RIGHT INTO ZONDERWATER HOSPITAL INFORMAIL TAXI RANK, OFF LOAD AND LOAD

BACK TO REFILWE USING THE SAME ROUTE.

- 7.1.1.4. REFILWE MAIN TAXI RANK (Origin), RETHABISENG INFORMAL TAXI RANK (Destination) -GPTSHRECUTA3204(1001SQ1001SU00054057)FROM REFILWE MAIN TAXI RANK, LOAD, TURN RIGHT INTO RUMO DRIVE, PROCEED AND TURN RIGHT INTO R513 SOUTH, PROCEED FOURWAYS MOTORS, OFFLOAD AND LOAD, TURN LEFT INTO R513 EAST, PROCEED STAIGHT AND CROSS OVER R568, PROCEED TO RETHABISENG INFORMAL TAXI RANK, OFF LOAD AND LOAD, AND BACK USING THE SAME ROUTE.
- 7.1.1.5. CULLINAN/ZONDERWATER INFORMAL TAXI RANK (Origin), SPRINGS MAIN TAXI RANK (Destination) -GPTSHRECUTA3210(1001SW1001OG10054062)FROM CULLINAN/ZONDERWATER COLLEGE INFORMAL TAXI RANK, LOAD, TURN LEFT INTO R515 SOUTH, PROCEED AND TURN RIGHT INTO R51, PROCEED ACROSS BAPSFONTEIN CROSSING, PROCEED AND PASS PETTIT TOWN, OFFLOAD, PROCEED TO SPRINGS AND TURN LEFT INTO R29, PROCEED UNDER RAILWAY BRIDGE AND TURN RIGHT INTO SPRINGS MAIN TAXI RANK, OFF LOAD AND LOAD.

RETURN BACK USING THE SAME ROUTE.

7.1.1.6. CULLINAN/ZONDERWATER INFORMAL TAXI RANK (Origin), BENONI STATION-LAKESIDE MAIN TAXI RANK (Destination) - GPTSHRECUTA3211(1001SW1001SY10054063)FROM CULLINAN/ZONDERWATER COLLEGE INFORMAL TAXI RANK, LOAD, TURN LEFT INTO R515 SOUTH, PROCEED AND TURN RIGHT INTO R51, PROCEED ACROSS BAPSFONTEIN CROSSING, PROCEED AND PASS PETTIT TOWN, OFFLOAD, PROCEED TO RYNFIELD, OFFLOAD, PROCEED INTO HEILDLEBURG ROAD, PROCEED AND TURN RIGHT TO BENONI CENTRAL STREET, OFFLOAD, TURN RIGHT INTO VOORTREKKER STREET, OFFLOAD, PROCEED AND TURN RIGHT INTO BENONI STATION-LAKE SIDE MAIN TAXI RANK, OFF LOAD AND LOAD.

RETURN BACK USING THE SAME ROUTE.

7.1.1.7. PREMIER MINE HOSTEL INFORMAL TAXI RANK (Origin), DENNEBOOM STATION MAIN TAXI RANK (Destination) -GPTSHRECUTA3207(1001SR1001MY00054060)FROM PREMIER MINE HOSTEL INFORMAL TAXI RANK, LOAD, TURN RIGHT INTO R513 WEST, PROCEED AND TURN LEFT INTO M10 SOUTH, OFF LOAD AND LOAD, PROCEED AND TURN RIGHT INTO M8 WEST (TSAMAYA ROAD), OFF LOAD ONLY, PROCEED AND TURN LEFT INTO DENNEBOOM STATION MAIN TAXI RANK, OFF LOAD AND LOAD,

RETURN BACK USING THE SAME ROUTE.

- 7.1.1.8. CULLINAN SHOPPING CENTRE INFORMAL TAXI RANK (Origin), BRONKHORSPRUIT MAIN TAXI RANK (Destination) - GPTSHRECUTA3209(1001SV1001QQ10054061)FROM CULLINAN SHOPPING CENTER INFORMAL TAXI RANK, LOAD, TURN RIGHT INTO R513 EAST, PROCEED AND TURN RIGHT INTO R568 SOUTH, LOAD AND OFFLOAD, PROCEED TURN RIGHT INTO BRONKHORSPRUIT MAIN TAXI RANK, OFF LOAD AND LOAD AND USE THE SAME ROUTE BACK
- 7.1.1.9. REFILWE MAIN TAXI RANK (Origin), DENNEBOOM STATION MAIN TAXI RANK (Destination) -GPTSHRECUTA3205(1001SQ1001MY00054058)FROM REFILWE MAIN TAXI RANK, LOAD, TURN RIGHT INTO RUMO DRIVE, PROCEED AND TURN RIGHT INTO R513 SOUTH, PROCEED TO FOURWAY MOTORS, OFFLOAD AND LOAD, TURN RIGHT INTO R513 WEST, PROCEED AND TURN LEFT INTO M10 SOUTH, OFF LOAD AND LOAD, PROCEED AND TURN RIGHT INTO M8 (TSAMAYA ROAD), PROCEED AND OFFLOAD ONLY, PROCEED TURN LEFT INTO DENNEBOOM STATION MAIN TAXI RANK, OFF LOAD AND LOAD.

BACK USING THE SAME ROUTE.

7.1.1.1 CULLINAN SHOPPING CENTRE INFORMAL TAXI RANK (Origin), DENNEBOOM STATION MAIN TAXI RANK (Destination) - GPTSHRECUTA3206 (1001SV1001MY00054059)FROM CULLINAN SHOPPING CENTRE INFORMAL TAXI RANK, LOAD, TURN RIGHT INTO R513 EAST, PROCEED TO FOURWAYS MOTOR, LOAD AND OFFLOAD, TURN BACK INTO R513 WEST, PROCEED TO PREMIER MINE HOSTEL, OFF LOAD AND LOAD, PROCEED AND TURN LEFT INTO M10 SOUTH, OFF LOAD AND LOAD, PROCEED AND TURN RIGHT INTO M8 WEST (TSAMAYA ROAD), OFF LOAD ONLY, PROCEED AND TURN LEFT INTO DENNEBOOM STATION MAIN TAXI RANK, OFF LOAD AND LOAD

RETURN BACK USING THE SAME ROUTE.

7.1.1.1 REFILWE MAIN TAXI RANK (Origin), PREMIER MINE HOSTEL INFORMAL TAXI RANK (Destination) -GPTSHRECUTA3201(1001SQ1001SR00054053)FROM REFILWE MAIN TAXI RANK, LOAD, TURN RIGHT INTO RUMO DRIVE, TURN LEFT INTO R513, PROCEED AND TURN RIGHT INTO BRANDWACHT ROAD, PROCEED TURN LEFT INTO ONVERWAGHT, OFF LOAD AND LOAD, PROCEED AND TURN RIGHT INTO BRANDWACHT ROAD, PROCEED AND TURN LEFT INTO R513 SOUTH, PROCEED TO FOURWAYS MOTORS GERAGE, OFF LOAD AND LOAD, PROCEED AND TURN RIGHT INTO R513 WEST, PROCEED TO CULLINAN SHOPPING CENTRE, OFF LOAD AND LOAD, PROCEED BACK ONTO R513 WEST, PROCEED TO PREMIER MINE HOSTEL, OFF LOAD AND LOAD.

RETURN BACK TO REFILWE TAXI RANK USING THE SAME ROUTE.

7.1.1.1 REFILWE MAIN TAXI RANK (Origin), RAYTON SHOPPING CENTRE INFORMAL TAXI RANK (Destination) -GPTSHRECUTA3202(1001SQ1001SS00054054)FROM REFILWE MAIN TAXI RANK, LOAD, RIGHT INTO RUMO DRIVE, PROCEED AND TURN RIGHT INTO R513 SOUTH, PROCEED TO FOURWAYS MOTOR GERAGE, OFF LOAD AND LOAD, PROCEED STRAIGHT INTO R515 SOUTH, TURN LEFT INTO MAGALIESOORD ROAD, OFFLOAD AND LOAD, PROCEED INTO MAGALIESOORD REHABILITATION CENTER, OFF LOAD AND LOAD, PROCEED TO R515 SOUTH, TURN LEFT INTO ZONDERWATER COLLEGE, OFF LOAD AND LOAD, PROCEED BACK ONTO R515 SOUTH, PROCEED AND TURN LEFT INTO RAYTON PICK N PAY, OFFLOAD AND LOAD, PROCEED BACK AND 219 TURN RIGHT ONTO R515, PROCEED AND INTO RAYTON SHOPPING CENTRE, OFF LOAD AND LOAD, BACK USING THE SAME ROUTE.

MBOMBELA

Address to which representations must be submitted: The Secretary, Provincial Regulatory Entity, Private Bag X11310, Mbombela, 1200, Mpumalanga Province, and the respective applicant.

Full particulars in respect of each application are open to inspection at the Provincial Regulatory Entity, 18 Bell Street, Bell Towers, 2nd Floor, Mbombela, 1200.

11 APRIL 2019

FROM KWANATHELI VIA CONFIDENCE TO EMONNENI PRIMARY SCHOOL AND BACK

1) AOM	IPPB1203886 2) N M NKUNA 5307165431085	3) P O BOX 1189, HAZYVIEW, HAZYVIEW, 1242 MKHUHLU TAXI ASSOCIATION	
· ·	PB164227 Amendment of Route	5) 1 x 13 (Seating)	
6)		Gazette Number: 11Apr 2019 (11 Apr 2019)	
	roposed List of Routes Minibus taxi-type service		
7.1.1.1.	Mkhuhlu (Bushbuckridge Rural) (Origin), Cork (Bushbu MPBRC000524A(8209B18209B500234586)From Mkhu		
7.1.1.2.	 Mkhuhlu (Bushbuckridge Rural) (Origin), Hazyview (Hazyview) (Destination) - MPBRC000529A(8209B182011J10234655)From Mkhuhlu to Calcuta and back 		
7.1.1.3.	 Mkhuhlu (Bushbuckridge Rural) (Origin), Hazyview (Hazyview) (Destination) - MPBRC000533A(8209B182011J10234657)From Mkhuhlu to Malamola and back 		
7.1.1.4.	 Mkhuhlu (Bushbuckridge Rural) (Origin), Hazyview (Hazyview) (Destination) - MPBRC000537A(8209B182011J10234659)From Mkhuhlu to Liesborn and back 		
7.1.1.5.	Mkhuhlu (Bushbuckridge Rural) (Origin), Hazyview (Ha MPBRC000528A(8209B182011J10234661)From Mkhu		
7.1.1.6.	Mkhuhlu (Bushbuckridge Rural) (Origin), Hazyview (Ha MPBRC000531A(8209B182011J10234670)From Mkhu		
7.1.1.7.	Mkhuhlu (Bushbuckridge Rural) (Origin), White River (V MPBRC00169A(8209B18207RS10234583)From Mkhu		
7.1.1.8.	Mkhuhlu (Bushbuckridge Rural) (Origin), Nelspruit (Des to Nelspruit	stination) - MPBRC00164(8209B18100F310125615)From Mkhuhlu	
7.1.1.9.	Mkhuhlu (Bushbuckridge Rural) (Origin), White River (I to White River	Destination) - MPBRC00169(8209B18100MN10130071)Mkhuhlu	
7.1.1.1	Mkhuhlu (Bushbuckridge Rural) (Origin), Madras (Bush MPBRC000536A(8209B182011T00234605)From Mkhu	buckridge Rural) (Destination) - uhlu to Madras A&B through Hoshane and back	
7.1.1.1	Mkhuhlu (Bushbuckridge Rural) (Origin), Kruger Nation MPBRC000535A(8209B182012810234608)From Mkhu	al Park (Kruger Park) (Destination) - ihlu to Kruger National Park and back	
7.1.1.1	Mkhuhlu (Bushbuckridge Rural) (Origin), Ronald See (E MPBRC000522A(8209B18209B600234611)From Mkhu		
7.1.1.1	Mkhuhlu (Bushbuckridge Rural) (Origin), Hazyview (Ha MPBRC000526A(8209B182011J10234612)From Mkhu		
7.1.1.1	Mkhuhlu (Bushbuckridge Rural) (Origin), Belfast (Belfast MPBRC000523A(8209B18201HO10234634)From Mkh		
7.1.1.1	Mkhuhlu (Bushbuckridge Rural) (Origin), Hazyview (Ha MPBRC000532A(8209B182011J10234637)From Mkhu		
7.1.1.1	Mkhuhlu (Bushbuckridge Rural) (Origin), Lillydale (Busl MPBRC000530A(8209B18209BN00234651)From Mkh		
7.1.1.1	Mkhuhlu (Bushbuckridge Rural) (Origin), Hazyview (Ha MPBRC000527A(8209B182011J10234652)From Mkhu		
7.1.1.1	Hazyview (Hazyview) (Origin), White River (White Rive Hazyview to White River and back	r) (Destination) - MPBRC000521A(82011J8207RS00234589)From	
7.1.1.1	Hazyview (Hazyview) (Origin), Nelspruit (Nelspruit) (De Mkhuhlu to Nelspruit and back	stination) - MPBRC00164A(82011J8207RO00234581)From	

- 7.1.1.2 Hazyview (Origin), Madras (Bushbuckridge Rural) (Destination) MPBRC0005900(11007D12011T10301127)From Hazyview Taxi Rank to Madras and back Route Description:From Hazyview Taxi Rank turn right and proceed turn left to Goromane bridge, proceed to Madras A,B,C offload and load along the route and return back the same route
- 7.1.1.2 Hazyview (Hazyview) (Origin), Hazyview (Hazyview) (Destination) MPBRC000536(82011J82011J00042604)From Mkhuhlu to Madras A & B via Hoshane.
- 7.1.1.2 Hazyview (Hazyview) (Origin), Hazyview (Hazyview) (Destination) MPBRC000534A(82011J82011J00234580)From Mkhuhlu to Hazyview and back
- 7.1.1.2 Hazyview (Hazyview) (Origin), Nelspruit (Nelspruit) (Destination) MPBRC000520A(82011J8207RO00234593)From Hazyview to Nelspruit and back
- 7.1.1.2 Hazyview (Hazyview) (Origin), Johannesburg CBD (Central Region) (Destination) -MPBRC000419A(82011J1205GJ10234595)From Hazyview to Johannesburg through Middelburg and back
- 7.1.1.2 Hazyview (Hazyview) (Origin), Germiston (Germiston) (Destination) MPBRC000519A(82011J1205C410234598)From Hazyview to Germiston through Pretoria and back
- 7.1.1.2 Hazyview (Hazyview) (Origin), Tembisa (Midrand/Rabie Ridge/Ivory Park) (Destination) -MPBRC000518A(82011J1205LZ10234600)From Hazyview to Tembisa through Witbank and back
- 7.1.1.2 Hazyview (Hazyview) (Origin), Hazyview (Hazyview) (Destination) MPBRC000537(82011J82011J00042605)From Mkhuhlu to Liesborn.
- 7.1.1.2 Hazyview (Hazyview) (Origin), Johannesburg South (Destination) MPBRC000419(82011J11008Z10042376)From Hazyview to Johannesburg via Middelburg.
- 7.1.1.2 Hazyview (Hazyview) (Origin), Tembisa (Midrand/Rabie Ridge/Ivory Park) (Destination) -MPBRC000518(82011J1205LZ10042528)From Hazyview to Tembisa via Witbank.
- 7.1.1.3 Hazyview (Hazyview) (Origin), Germiston (Germiston) (Destination) MPBRC000519(82011J1205D010042529)From Hazyview to Germiston via Pretoria.
- 7.1.1.3 Hazyview (Hazyview) (Origin), Nelspruit (Nelspruit) (Destination) MPBRC000520(82011J8207RO00042530)From Hazyview to Nelspruit.
- 7.1.1.3 Hazyview (Hazyview) (Origin), White River (White River) (Destination) MPBRC000521(82011J8207RS00042531)From Hazyview to White River.
- 7.1.1.3 Hazyview (Hazyview) (Origin), Hazyview (Hazyview) (Destination) MPBRC000522(82011J82011J00042558)From Mkhuhlu to Ronalds.
- 7.1.1.3 Hazyview (Hazyview) (Origin), Belfast (Belfast) (Destination) MPBRC000523(82011J8201HO10042559)From Mkhuhlu to Belfast.
- 7.1.1.3 Hazyview (Hazyview) (Origin), Nelspruit (Nelspruit) (Destination) MPBRC000524(82011J8207RO00042561)From Mkhuhlu to Cork
- 7.1.1.3 Hazyview (Hazyview) (Origin), Hazyview (Hazyview) (Destination) MPBRC000526(82011J82011J00042588)From Mkhuhlu to Ximhungwe Area
- 7.1.1.3 Hazyview (Origin), Hazyview (Hazyview) (Destination) MPBRC000527(81007D82011J00042591)From Mkhuhlu to Metse.
- 7.1.1.3 Hazyview (Hazyview) (Origin), Hazyview (Hazyview) (Destination) MPBRC000528(82011J82011J00042593)From Mkhuhlu to Justicia.
- 7.1.1.3 Hazyview (Hazyview) (Origin), Hazyview (Hazyview) (Destination) MPBRC000529(82011J82011J00042594)From Mkhuhlu to Calcuta.
- 7.1.1.4 Hazyview (Hazyview) (Origin), Hazyview (Hazyview) (Destination) MPBRC000530(82011J82011J00042596)From Mkhuhlu to Lilidaile.
- 7.1.1.4 Hazyview (Hazyview) (Origin), Hazyview (Hazyview) (Destination) MPBRC000531(82011J82011J00042599)From Mkhuhlu to Huntington.
- 7.1.1.4 Hazyview (Hazyview) (Origin), Hazyview (Hazyview) (Destination) MPBRC000532(82011J82011J00042600) From

Mkhuhlu to Summerset.

- 7.1.1.4 Hazyview (Hazyview) (Origin), Hazyview (Hazyview) (Destination) MPBRC000533(82011J82011J00042601)From Mkhuhlu to Malamola.
- 7.1.1.4 Hazyview (Hazyview) (Origin), Hazyview (Hazyview) (Destination) MPBRC000534(82011J82011J00042602)From Mkhuhlu to Hazyview.
- 7.1.1.4 Hazyview (Hazyview) (Origin), Hazyview (Hazyview) (Destination) MPBRC000535(82011J82011J00042603)From Mkhuhlu to Kruger National Park.
- 7.2.) Current List of Routes
- 7.2.1.) Minibus taxi-type service
- 7.2.1.1. Hazyview (Hazyview) (Origin), Hazyview (Hazyview) (Destination) MPBRC000534(82011J82011J00042602)From Mkhuhlu to Hazyview.
- 7.2.1.2. Hazyview (Hazyview) (Origin), Hazyview (Hazyview) (Destination) MPBRC000535(82011J82011J00042603)From Mkhuhlu to Kruger National Park.
- 7.2.1.3. Hazyview (Hazyview) (Origin), Hazyview (Hazyview) (Destination) MPBRC000532(82011J82011J00042600)From Mkhuhlu to Summerset.
- 7.2.1.4. Hazyview (Hazyview) (Origin), Hazyview (Hazyview) (Destination) MPBRC000533(82011J82011J00042601)From Mkhuhlu to Malamola.
- 7.2.1.5. Hazyview (Hazyview) (Origin), Hazyview (Hazyview) (Destination) MPBRC000530(82011J82011J00042596)From Mkhuhlu to Lilidaile.
- 7.2.1.6. Hazyview (Hazyview) (Origin), Hazyview (Hazyview) (Destination) MPBRC000531(82011J82011J00042599)From Mkhuhlu to Huntington.
- 7.2.1.7. Hazyview (Hazyview) (Origin), Hazyview (Hazyview) (Destination) MPBRC000528(82011J82011J00042593)From Mkhuhlu to Justicia.
- 7.2.1.8. Hazyview (Hazyview) (Origin), Hazyview (Hazyview) (Destination) MPBRC000529(82011J82011J00042594)From Mkhuhlu to Calcuta.
- 7.2.1.9. Hazyview (Hazyview) (Origin), Hazyview (Hazyview) (Destination) MPBRC000526(82011J82011J00042588)From Mkhuhlu to Ximhungwe Area
- 7.2.1.1 Hazyview (Origin), Hazyview (Hazyview) (Destination) MPBRC000527(81007D82011J00042591)From Mkhuhlu to Metse.
- 7.2.1.1 Hazyview (Hazyview) (Origin), Belfast (Belfast) (Destination) MPBRC000523(82011J8201HO10042559)From Mkhuhlu to Belfast.
- 7.2.1.1 Hazyview (Hazyview) (Origin), Nelspruit (Nelspruit) (Destination) MPBRC000524(82011J8207RO00042561)From Mkhuhlu to Cork
- 7.2.1.1 Hazyview (Hazyview) (Origin), Johannesburg South (Destination) MPBRC000419(82011J11008Z10042376)From Hazyview to Johannesburg via Middelburg.
- 7.2.1.1 Hazyview (Hazyview) (Origin), Tembisa (Midrand/Rabie Ridge/Ivory Park) (Destination) -MPBRC000518(82011J1205LZ10042528)From Hazyview to Tembisa via Witbank.
- 7.2.1.1 Hazyview (Hazyview) (Origin), Germiston (Germiston) (Destination) MPBRC000519(82011J1205D010042529)From Hazyview to Germiston via Pretoria.
- 7.2.1.1 Hazyview (Hazyview) (Origin), Nelspruit (Nelspruit) (Destination) MPBRC000520(82011J8207RO00042530)From Hazyview to Nelspruit.
- 7.2.1.1 Hazyview (Hazyview) (Origin), White River (White River) (Destination) MPBRC000521(82011J8207RS00042531)From Hazyview to White River.
- 7.2.1.1 Hazyview (Hazyview) (Origin), Hazyview (Hazyview) (Destination) MPBRC000522(82011J82011J00042558)From Mkhuhlu to Ronalds.

. -- '

- 7.2.1.1 Hazyview (Hazyview) (Origin), Hazyview (Hazyview) (Destination) MPBRC000536(82011J82011J00042604)From Mkhuhlu to Madras A & B via Hoshane.
- 7.2.1.2 Hazyview (Hazyview) (Origin), Hazyview (Hazyview) (Destination) MPBRC000537(82011J82011J00042605)From Mkhuhlu to Liesborn.
- 7.2.1.2 Mkhuhlu (Bushbuckridge Rural) (Origin), White River (Destination) MPBRC00169(8209B18100MN10130071)Mkhuhlu to White River
- 7.2.1.2 Mkhuhlu (Bushbuckridge Rural) (Origin), Nelspruit (Destination) MPBRC00164(8209B18100F310125615)From Mkhuhlu to Nelspruit

4

.

•

×.

- 7.2.1.5 Nelspruit (Nelspruit) (Origin), Lydenburg (Lydenburg) (Destination) MPBRC000761(8207RO8200XJ10045394)From Nelspruit to Lydenburg via sipsop, sable
- 7.2.1.5 Nelspruit (Nelspruit) (Origin), Lydenburg (Lydenburg) (Destination) MPBRC000761(8207RO8200XJ10045394)From Nelspruit to Lydenburg via sipsop, sabie
- 7.2.1.5 Nelspruit (Origin), Mataffin (Mbombela Rural) (Destination) - MPBRC000762(8100F38207R700045395)From Nelspruit to Mataffin
- 7.2.1.6 Nelspruit (Origin), Mataffin (Mbombela Rural) (Destination) - MPBRC000762(8100F38207R700045395)From Nelspruit to Mataffin
- 7.2.1.6 Nelspruit (Origin), Hazyview (Hazyview) (Destination) MPBRC000763(8100F382011J00045396)From Nelspruit to Hazyview
- 7.2.1.6 Nelspruit (Origin), Hazyview (Hazyview) (Destination) MPBRC000763(8100F382011J00045396)From Nelspruit to Hazyview
- 7.2.1.6 Msogwaba (Nelspruit) (Origin), Nelspruit (Destination) MPBRC000764(8207RZ8100F300045397)From Msogwaba to Nelspruit
- 7.2.1.6 Msogwaba (Nelspruit) (Origin), Nelspruit (Destination) MPBRC000764(8207RZ8100F300045397)From Msogwaba to Nelspruit
- 7.2.1.6 Daantjie (Nelspruit) (Origin), Nelspruit (Destination) MPBRC000765(8201908100F300045398) From Daantjie to Nelspruit
- 7.2.1.6 Daantjie (Nelspruit) (Origin), Nelspruit (Destination) - MPBRC000765(8201908100F300045398)From Daantjie to Nelspruit
- 7.2.1.6 Luphisi (Nelspruit) (Origin), Nelspruit (Destination) MPBRC000766(8201948100F300045399)From Luphisi to Nelspruit
- 7.2.1.6 Luphisi (Nelspruit) (Origin), Nelspruit (Destination) MPBRC000766(8201948100F300045399)From Luphisi to Nelspruit
- 7.2.1.6 Nelspruit (Nelspruit) (Origin), Nelspruit (Destination) - MPBRC000767(8207RO8100F300045401)From Emphakeni to Nelspruit
- 7.2.1.7 Nelspruit (Nelspruit) (Origin), Nelspruit (Destination) MPBRC000767(8207RO8100F300045401)From Emphakeni to Nelspruit
- 7.2.1.7 Nelspruit (Nelspruit) (Origin), Witbank (Witbank) (Destination) MPBRC000768(8207RO8203FF10045403)From Nelspruit to Witbank via Machadodorp, Middelburg, Waterval boven, Belfast
- Nelspruit (Nelspruit) (Origin), Witbank (Witbank) (Destination) MPBRC000768(8207RO8203FF10045403)From Nelspruit 7.2.1.7 to Witbank via Machadodorp, Middelburg, Waterval boven, Belfast
- 7.2.1.7 Kanyamazane (Nelspruit) (Origin), Kabokweni (Mbombela Rural) (Destination) -MPBRC000769(8207RQ8207RX00045404)From Kanyamazane to Kabokweni
- 7.2.1.7 Kanyamazane (Nelspruit) (Origin), Kabokweni (Mbombela Rural) (Destination) -MPBRC000769(8207RQ8207RX00045404)From Kanyamazane to Kabokweni
- Kanyamazane (Nelspruit) (Origin), White River (White River) (Destination) -7.2.1.7 MPBRC00078(8207RQ8207RS00041909)From Ka-Nyamazane to White River (Urban)via Kabokweni and Plaston
- 7.2.1.7 Nelspruit (Nelspruit) (Origin), Springs (Springs) (Destination) - MPBRC000759(8207RO1203D510045390)From Nelspruit to Springs
- 7.2.1.7 Nelspruit (Origin), Secunda (Highveld Ridge) (Destination) - MPBRC000760(8100F38203DW10045391)From Nelspruit to Secunda
- 7.2.1.7 Nelspruit (Origin), Johannesburg South (Destination) MPBRC000(8100F311008Z10045392)From Nelspruit to Johannesburg via Benoni, Brakpan, Boksburg.

1) AOMPPB1205356 2) R B MNISI 7201065845080

P O BOX 1687, HAZYVIEW, HAZYVIEW, 1242 MKHUHLU TAXI ASSOCIATION

4) LMPPB190783 Amendment of Route 5) 1 x 15 (Seating)

Gazette Number: 26APR19 (26 Apr 2019)

7.1.) Proposed List of Routes

6)

- 7.1.1.) Minibus taxi-type service
- 7.1.1.1. Hazyview (Hazyview) (Origin), Germiston (Germiston) (Destination) MPBRC000519A(82011J1205C410234598)From Hazyview to Germiston through Pretoria and back
- 7.1.1.2. Hazyview (Hazyview) (Origin), Tembisa (Midrand/Rabie Ridge/Ivory Park) (Destination) -MPBRC000518A(82011J1205LZ10234600)From Hazyview to Tembisa through Witbank and back
- 7.1.1.3. Hazyview (Hazyview) (Origin), Nelspruit (Nelspruit) (Destination) MPBRC000520A(82011J8207RO00234593)From Hazyview to Nelspruit and back
- 7.1.1.4. Hazyview (Hazyview) (Origin), White River (White River) (Destination) MPBRC000521A(82011J8207RS00234589)From Hazyview to White River and back
- 7.1.1.5. Hazyview (Hazyview) (Origin), Johannesburg CBD (Central Region) (Destination) -MPBRC000419A(82011J1205GJ10234595)From Hazyview to Johannesburg through Middelburg and back
- 7.1.1.6. Hazyview (Hazyview) (Origin), Nelspruit (Nelspruit) (Destination) MPBRC00164A(82011J8207RO00234581)From Mkhuhlu to Nelspruit and back
- 7.1.1.7. Hazyview (Hazyview) (Origin), Hazyview (Hazyview) (Destination) MPBRC000534A(82011J82011J00234580)From Mkhuhlu to Hazyview and back
- 7.1.1.8. Hazyview (Origin), Madras (Bushbuckridge Rural) (Destination) MPBRC0005900(11007D12011T10301127)From Hazyview Taxi Rank to Madras and back Route Description:From Hazyview Taxi Rank turn right and proceed turn left to Goromane bridge, proceed to Madras A,B,C offload and load along the route and return back the same route
- 7.1.1.9. Mkhuhlu (Bushbuckridge Rural) (Origin), Madras (Bushbuckridge Rural) (Destination) -MPBRC000536A(8209B182011T00234605)From Mkhuhlu to Madras A&B through Hoshane and back
- 7.1.1.1 Mkhuhlu (Bushbuckridge Rural) (Origin), Ronald See (Bushbuckridge Rural) (Destination) -MPBRC000522A(8209B18209B600234611)From Mkhuhlu to Ronalds and back
- 7.1.1.1 Mkhuhlu (Bushbuckridge Rural) (Origin), Kruger National Park (Kruger Park) (Destination) -MPBRC000535A(8209B182012810234608)From Mkhuhlu to Kruger National Park and back
- 7.1.1.1 Mkhuhlu (Bushbuckridge Rural) (Origin), Belfast (Belfast) (Destination) -MPBRC000523A(8209B18201HO10234634)From Mkhuhlu to Belfast and back
- 7.1.1.1 Mkhuhlu (Bushbuckridge Rural) (Origin), Hazyview (Hazyview) (Destination) -MPBRC000526A(8209B182011J10234612)From Mkhuhlu to Ximhungwe Area and back
- 7.1.1.1 Mkhuhlu (Bushbuckridge Rural) (Origin), Hazyview (Hazyview) (Destination) -MPBRC000529A(8209B182011J10234655)From Mkhuhlu to Calcuta and back
- 7.1.1.1 Mkhuhlu (Bushbuckridge Rural) (Origin), Hazyview (Hazyview) (Destination) -MPBRC000537A(8209B182011J10234659)From Mkhuhlu to Liesborn and back
- 7.1.1.1 Mkhuhlu (Bushbuckridge Rural) (Origin), Hazyview (Hazyview) (Destination) -MPBRC000528A(8209B182011J10234661)From Mkhuhlu to Justicia and back
- 7.1.1.1 Mkhuhlu (Bushbuckridge Rural) (Origin), Hazyview (Hazyview) (Destination) -MPBRC000532A(8209B182011J10234637)From Mkhuhlu to Summerset and back
- 7.1.1.1 Mkhuhlu (Bushbuckridge Rural) (Origin), Hazyview (Hazyview) (Destination) -MPBRC000527A(8209B182011J10234652)From Mkhuhlu to Metse and back
- 7.1.1.1 Mkhuhlu (Bushbuckridge Rural) (Origin), Lillydale (Bushbuckridge Rural) (Destination) -MPBRC000530A(8209B18209BN00234651)From Mkhuhlu to Lillydale and back
- 7.1.1.2 Mkhuhlu (Bushbuckridge Rural) (Origin), Hazyview (Hazyview) (Destination) -MPBRC000533A(8209B182011J10234657)From Mkhuhlu to Malamola and back
- 7.1.1.2 Mkhuhlu (Bushbuckridge Rural) (Origin), Hazyview (Hazyview) (Destination) -MPBRC000531A(8209B182011J10234670)From Mkhuhlu to Huntington and back

- 7.1.1.2 Mkhuhlu (Bushbuckridge Rural) (Origin), White River (White River) (Destination) -MPBRC00169A(8209B18207RS10234583)From Mkhuhlu to White River and back
- 7.1.1.2 Mkhuhlu (Bushbuckridge Rural) (Origin), Cork (Bushbuckridge Rural) (Destination) -MPBRC000524A(8209B18209B500234586)From Mkhuhlu to Cork and back
- 7.2.) Current List of Routes
- 7.2.1.) Minibus taxi-type service
- 7.2.1.1. Mkhuhlu (Bushbuckridge Rural) (Origin), Cork (Bushbuckridge Rural) (Destination) -MPBRC000524A(8209B18209B500234586)From Mkhuhlu to Cork and back
- 7.2.1.2. Mkhuhlu (Bushbuckridge Rural) (Origin), White River (White River) (Destination) -MPBRC00169A(8209B18207RS10234583)From Mkhuhlu to White River and back
- 7.2.1.3. Mkhuhlu (Bushbuckridge Rural) (Origin), Hazyview (Hazyview) (Destination) -MPBRC000531A(8209B182011J10234670)From Mkhuhlu to Huntington and back
- 7.2.1.4. Mkhuhlu (Bushbuckridge Rural) (Origin), Hazyview (Hazyview) (Destination) -MPBRC000533A(8209B182011J10234657)From Mkhuhlu to Malamola and back
- 7.2.1.5. Mkhuhlu (Bushbuckridge Rural) (Origin), Lillydale (Bushbuckridge Rural) (Destination) -MPBRC000530A(8209B18209BN00234651)From Mkhuhlu to Lillydale and back
- 7.2.1.6. Mkhuhlu (Bushbuckridge Rural) (Origin), Hazyview (Hazyview) (Destination) -MPBRC000529A(8209B182011J10234655)From Mkhuhlu to Calcuta and back
- 7.2.1.7. Mkhuhlu (Bushbuckridge Rural) (Origin), Hazyview (Hazyview) (Destination) -MPBRC000527A(8209B182011J10234652)From Mkhuhlu to Metse and back
- 7.2.1.8. Mkhuhlu (Bushbuckridge Rural) (Origin), Hazyview (Hazyview) (Destination) -MPBRC000532A(8209B182011J10234637)From Mkhuhlu to Summerset and back
- 7.2.1.9. Mkhuhlu (Bushbuckridge Rural) (Origin), Hazyview (Hazyview) (Destination) -MPBRC000528A(8209B182011J10234661)From Mkhuhlu to Justicia and back
- 7.2.1.1 Mkhuhlu (Bushbuckridge Rural) (Origin), Hazyview (Hazyview) (Destination) -MPBRC000537A(8209B182011J10234659)From Mkhuhlu to Liesborn and back
- 7.2.1.1 Mkhuhlu (Bushbuckridge Rural) (Origin), Hazyview (Hazyview) (Destination) -MPBRC000526A(8209B182011J10234612)From Mkhuhlu to Ximhungwe Area and back
- 7.2.1.1 Mkhuhlu (Bushbuckridge Rural) (Origin), Belfast (Belfast) (Destination) -MPBRC000523A(8209B18201HO10234634)From Mkhuhlu to Belfast and back
- 7.2.1.1 Mkhuhlu (Bushbuckridge Rural) (Origin), Kruger National Park (Kruger Park) (Destination) -MPBRC000535A(8209B182012810234608)From Mkhuhlu to Kruger National Park and back
- 7.2.1.1 Mkhuhlu (Bushbuckridge Rural) (Origin), Ronald See (Bushbuckridge Rural) (Destination) -MPBRC000522A(8209B18209B600234611)From Mkhuhlu to Ronalds and back
- 7.2.1.1 Mkhuhlu (Bushbuckridge Rural) (Origin), Madras (Bushbuckridge Rural) (Destination) -MPBRC000536A(8209B182011T00234605)From Mkhuhlu to Madras A&B through Hoshane and back
- 7.2.1.1 Hazyview (Hazyview) (Origin), Hazyview (Hazyview) (Destination) MPBRC000534A(82011J82011J00234580)From Mkhuhlu to Hazyview and back
- 7.2.1.1 Hazyview (Hazyview) (Origin), Nelspruit (Nelspruit) (Destination) MPBRC00164A(82011J8207RO00234581)From Mkhuhlu to Nelspruit and back
- 7.2.1.1 Hazyview (Hazyview) (Origin), Johannesburg CBD (Central Region) (Destination) -MPBRC000419A(82011J1205GJ10234595)From Hazyview to Johannesburg through Middelburg and back
- 7.2.1.1 Hazyview (Hazyview) (Origin), White River (White River) (Destination) MPBRC000521A(82011J8207RS00234589)From Hazyview to White River and back
- 7.2.1.2 Hazyview (Hazyview) (Origin), Nelspruit (Nelspruit) (Destination) MPBRC000520A(82011J8207RO00234593)From

Hazyview to Nelspruit and back

- 7.2.1.2 Hazyview (Hazyview) (Origin), Germiston (Germiston) (Destination) MPBRC000519A(82011J1205C410234598)From Hazyview to Germiston through Pretoria and back
- 7.2.1.2 Hazyview (Hazyview) (Origin), Tembisa (Midrand/Rabie Ridge/Ivory Park) (Destination) -MPBRC000518A(82011J1205LZ10234600)From Hazyview to Tembisa through Witbank and back

1) AOMPPB1205357 2) R B MNISI 7201065845080	3) P O BOX 1687, HAZYVIEW, HAZYVIEW, 1242 MKHUHLU TAXI ASSOCIATION
4) LMPPB160025 Amendment of Route	5) 1 x 14 (Seating)
6)	Gazette Number: 26APR19 (26 Apr 2019)
7.1.) Proposed List of Routes	
7.1.1.) Minibus taxi-type service	
7.1.1.1. Hazyview (Hazyview) (Origin), Tembisa (Mic	trand/Rahie Ridge/lyon/ Park) (Destination)
	From Hazyview to Tembisa through Witbank and back
7.1.1.2. Hazyview (Hazyview) (Origin), White River (Hazyview to White River and back	White River) (Destination) - MPBRC000521A(82011J8207RS00234589)From
7.1.1.3. Hazyview (Hazyview) (Origin), Nelspruit (Ne Hazyview to Nelspruit and back	Ispruit) (Destination) - MPBRC000520A(82011J8207RO00234593)From
7.1.1.4. Hazyview (Hazyview) (Origin), Johannesbur	g CBD (Central Region) (Destination) -
MPBRC000419A(82011J1205GJ10234595)	From Hazyview to Johannesburg through Middelburg and back
7.1.1.5. Hazyview (Hazyview) (Origin), Germiston (G Hazyview to Germiston through Pretoria and	Germiston) (Destination) - MPBRC000519A(82011J1205C410234598)From I back
7.1.1.6. Hazyview (Hazyview) (Origin), Johannesbur Hazyview to Johannesburg via Middelburg.	g South (Destination) - MPBRC000419(82011J11008Z10042376)From
7.1.1.7. Hazyview (Hazyview) (Origin), Tembisa (Mic MPBRC000518(82011J1205LZ10042528)Fi	drand/Rabie Ridge/Ivory Park) (Destination) - rom Hazyview to Tembisa via Witbank.
7.1.1.8. Hazyview (Hazyview) (Origin), Germiston (G Hazyview to Germiston via Pretoria.	Germiston) (Destination) - MPBRC000519(82011J1205D010042529)From
7.1.1.9. Hazyview (Hazyview) (Origin), Nelspruit (Ne Hazyview to Nelspruit.	Ispruit) (Destination) - MPBRC000520(82011J8207RO00042530)From
7.1.1.1 Hazyview (Hazyview) (Origin), Hazyview (Ha Mkhuhlu to Madras A & B via Hoshane.	azyview) (Destination) - MPBRC000536(82011J82011J00042604)From
7.1.1.1 Hazyview (Hazyview) (Origin), Hazyview (Ha Mkhuhlu to Liesborn.	azyview) (Destination) - MPBRC000537(82011J82011J00042605)From
7.1.1.1 Hazyview (Hazyview) (Origin), Hazyview (Ha Mkhuhlu to Hazyview.	azyview) (Destination) - MPBRC000534(82011J82011J00042602)From
7.1.1.1 Hazyview (Hazyview) (Origin), Hazyview (Ha Mkhuhlu to Kruger National Park.	azyview) (Destination) - MPBRC000535(82011J82011J00042603)From
7.1.1.1 Hazyview (Hazyview) (Origin), Hazyview (Ha Mkhuhlu to Summerset.	azyview) (Destination) - MPBRC000532(82011J82011J00042600)From
7.1.1.1 Hazyview (Hazyview) (Origin), Hazyview (Ha Mkhuhlu to Malamola.	azyview) (Destination) - MPBRC000533(82011J82011J00042601)From
7.1.1.1 Hazyview (Hazyview) (Origin), Hazyview (Ha Mkhuhlu to Lilidaile.	azyview) (Destination) - MPBRC000530(82011J82011J00042596)From
7.1.1.1 Hazyview (Hazyview) (Origin), Hazyview (Ha Mkhuhlu to Huntington.	azyview) (Destination) - MPBRC000531(82011J82011J00042599)From

- 7.1.1.1 Hazyview (Hazyview) (Origin), Hazyview (Hazyview) (Destination) MPBRC000528(82011J82011J00042593)From Mkhuhlu to Justicia.
- 7.1.1.1 Hazyview (Hazyview) (Origin), Hazyview (Hazyview) (Destination) MPBRC000529(82011J82011J00042594)From Mkhuhlu to Calcuta.
- 7.1.1.2 Hazyview (Hazyview) (Origin), Hazyview (Hazyview) (Destination) MPBRC000526(82011J82011J00042588)From Mkhuhlu to Ximhungwe Area
- 7.1.1.2 Hazyview (Origin), Hazyview (Hazyview) (Destination) MPBRC000527(81007D82011J00042591)From Mkhuhlu to Metse.
- 7.1.1.2 Hazyview (Hazyview) (Origin), Belfast (Belfast) (Destination) MPBRC000523(82011J8201HO10042559)From Mkhuhlu to Belfast.
- 7.1.1.2 Hazyview (Hazyview) (Origin), Nelspruit (Nelspruit) (Destination) MPBRC000524(82011J8207RO00042561)From Mkhuhlu to Cork
- 7.1.1.2 Hazyview (Hazyview) (Origin), White River (White River) (Destination) MPBRC000521(82011J8207RS00042531)From Hazyview to White River.
- 7.1.1.2 Hazyview (Hazyview) (Origin), Hazyview (Hazyview) (Destination) MPBRC000522(82011J82011J00042558)From Mkhuhlu to Ronalds.
- 7.1.1.2 Hazyview (Hazyview) (Origin), Hazyview (Hazyview) (Destination) MPBRC000534A(82011J82011J00234580)From Mkhuhlu to Hazyview and back
- 7.1.1.2 Hazyview (Hazyview) (Origin), Nelspruit (Nelspruit) (Destination) MPBRC00164A(82011J8207RO00234581)From Mkhuhlu to Nelspruit and back
- 7.1.1.2 Hazyview (Origin), Madras (Bushbuckridge Rural) (Destination) MPBRC0005900(11007D12011T10301127)From Hazyview Taxi Rank to Madras and back Route Description:From Hazyview Taxi Rank turn right and proceed turn left to Goromane bridge, proceed to Madras A,B,C offload and load along the route and return back the same route
- 7.1.1.2 Mkhuhlu (Bushbuckridge Rural) (Origin), Nelspruit (Destination) MPBRC00164(8209B18100F310125615)From Mkhuhlu to Nelspruit
- 7.1.1.3 Mkhuhlu (Bushbuckridge Rural) (Origin), White River (Destination) MPBRC00169(8209B18100MN10130071)Mkhuhlu to White River
- 7.1.1.3 Mkhuhlu (Bushbuckridge Rural) (Origin), Madras (Bushbuckridge Rural) (Destination) -MPBRC000536A(8209B182011T00234605)From Mkhuhlu to Madras A&B through Hoshane and back
- 7.1.1.3 Mkhuhlu (Bushbuckridge Rural) (Origin), Kruger National Park (Kruger Park) (Destination) -MPBRC000535A(8209B182012810234608)From Mkhuhlu to Kruger National Park and back
- 7.1.1.3 Mkhuhlu (Bushbuckridge Rural) (Origin), Ronald See (Bushbuckridge Rural) (Destination) -MPBRC000522A(8209B18209B600234611)From Mkhuhlu to Ronalds and back
- 7.1.1.3 Mkhuhlu (Bushbuckridge Rural) (Origin), Hazyview (Hazyview) (Destination) -MPBRC000526A(8209B182011J10234612)From Mkhuhlu to Ximhungwe Area and back
- 7.1.1.3 Mkhuhlu (Bushbuckridge Rural) (Origin), Belfast (Belfast) (Destination) -MPBRC000523A(8209B18201HO10234634)From Mkhuhlu to Belfast and back
- 7.1.1.3 Mkhuhlu (Bushbuckridge Rural) (Origin), Hazyview (Hazyview) (Destination) -MPBRC000528A(8209B182011J10234661)From Mkhuhlu to Justicia and back
- 7.1.1.3 Mkhuhlu (Bushbuckridge Rural) (Origin), Hazyview (Hazyview) (Destination) -MPBRC000531A(8209B182011J10234670)From Mkhuhlu to Huntington and back
- 7.1.1.3 Mkhuhlu (Bushbuckridge Rural) (Origin), Hazyview (Hazyview) (Destination) -MPBRC000532A(8209B182011J10234637)From Mkhuhlu to Summerset and back
- 7.1.1.3 Mkhuhlu (Bushbuckridge Rural) (Origin), Lillydale (Bushbuckridge Rural) (Destination) -MPBRC000530A(8209B18209BN00234651)From Mkhuhlu to Lillydale and back
- 7.1.1.4 Mkhuhlu (Bushbuckridge Rural) (Origin), Hazyview (Hazyview) (Destination) -

MPBRC000527A(8209B182011J10234652)From Mkhuhlu to Metse and back

- 7.1.1.4 Mkhuhlu (Bushbuckridge Rural) (Origin), Hazyview (Hazyview) (Destination) -MPBRC000529A(8209B182011J10234655)From Mkhuhlu to Calcuta and back
- 7.1.1.4 Mkhuhlu (Bushbuckridge Rural) (Origin), Hazyview (Hazyview) (Destination) -MPBRC000533A(8209B182011J10234657)From Mkhuhlu to Malamola and back
- 7.1.1.4 Mkhuhlu (Bushbuckridge Rural) (Origin), Hazyview (Hazyview) (Destination) -MPBRC000537A(8209B182011J10234659)From Mkhuhlu to Liesborn and back
- 7.1.1.4 Mkhuhlu (Bushbuckridge Rural) (Origin), White River (White River) (Destination) -MPBRC00169A(8209B18207RS10234583)From Mkhuhlu to White River and back
- 7.1.1.4 Mkhuhlu (Bushbuckridge Rural) (Origin), Cork (Bushbuckridge Rural) (Destination) -MPBRC000524A(8209B18209B500234586)From Mkhuhlu to Cork and back
- 7.2.) Current List of Routes
- 7.2.1.) Minibus taxi-type service
- 7.2.1.1. Mkhuhlu (Bushbuckridge Rural) (Origin), White River (Destination) MPBRC00169(8209B18100MN10130071)Mkhuhlu to White River
- 7.2.1.2. Mkhuhlu (Bushbuckridge Rural) (Origin), Nelspruit (Destination) MPBRC00164(8209B18100F310125615)From Mkhuhlu to Nelspruit
- 7.2.1.3. Hazyview (Hazyview) (Origin), Nelspruit (Nelspruit) (Destination) MPBRC000524(82011J8207RO00042561)From Mkhuhlu to Cork
- 7.2.1.4. Hazyview (Hazyview) (Origin), Hazyview (Hazyview) (Destination) MPBRC000526(82011J82011J00042588)From Mkhuhlu to Ximhungwe Area
- 7.2.1.5. Hazyview (Hazyview) (Origin), Hazyview (Hazyview) (Destination) MPBRC000522(82011J82011J00042558)From Mkhuhlu to Ronalds.
- 7.2.1.6. Hazyview (Hazyview) (Origin), Belfast (Belfast) (Destination) MPBRC000523(82011J8201HO10042559)From Mkhuhlu to Belfast.
- 7.2.1.7. Hazyview (Hazyview) (Origin), Hazyview (Hazyview) (Destination) MPBRC000533(82011J82011J00042601)From Mkhuhlu to Malamola.
- 7.2.1.8. Hazyview (Hazyview) (Origin), Hazyview (Hazyview) (Destination) MPBRC000534(82011J82011J00042602)From Mkhuhlu to Hazyview.
- 7.2.1.9. Hazyview (Hazyview) (Origin), Hazyview (Hazyview) (Destination) MPBRC000531(82011J82011J00042599)From Mkhuhlu to Huntington.
- 7.2.1.1 Hazyview (Hazyview) (Origin), Hazyview (Hazyview) (Destination) MPBRC000532(82011J82011J00042600)From Mkhuhlu to Summerset.
- 7.2.1.1 Hazyview (Hazyview) (Origin), Hazyview (Hazyview) (Destination) MPBRC000529(82011J82011J00042594)From Mkhuhlu to Calcuta.
- 7.2.1.1 Hazyview (Hazyview) (Origin), Hazyview (Hazyview) (Destination) MPBRC000530(82011J82011J00042596)From Mkhuhlu to Lilidaile.
- 7.2.1.1 Hazyview (Origin), Hazyview (Hazyview) (Destination) MPBRC000527(81007D82011J00042591)From Mkhuhlu to Metse.
- 7.2.1.1 Hazyview (Hazyview) (Origin), Hazyview (Hazyview) (Destination) MPBRC000528(82011J82011J00042593)From Mkhuhlu to Justicia.
- 7.2.1.1 Hazyview (Hazyview) (Origin), Hazyview (Hazyview) (Destination) MPBRC000537(82011J82011J00042605)From Mkhuhlu to Liesborn.
- 7.2.1.1 Hazyview (Hazyview) (Origin), Nelspruit (Nelspruit) (Destination) MPBRC000520(82011J8207RO00042530)From Hazyview to Nelspruit.

- 7.2.1.1 Hazyview (Hazyview) (Origin), White River (White River) (Destination) MPBRC000521(82011J8207RS00042531)From Hazyview to White River.
- 7.2.1.1 Hazyview (Hazyview) (Origin), Tembisa (Midrand/Rabie Ridge/Ivory Park) (Destination) -MPBRC000518(82011J1205LZ10042528)From Hazyview to Tembisa via Witbank.
- 7.2.1.1 Hazyview (Hazyview) (Origin), Germiston (Germiston) (Destination) MPBRC000519(82011J1205D010042529)From Hazyview to Germiston via Pretoria.
- 7.2.1.2 Hazyview (Hazyview) (Origin), Hazyview (Hazyview) (Destination) MPBRC000535(82011J82011J00042603)From Mkhuhlu to Kruger National Park.
- 7.2.1.2 Hazyview (Hazyview) (Origin), Hazyview (Hazyview) (Destination) MPBRC000536(82011J82011J00042604)From Mkhuhlu to Madras A & B via Hoshane.
- 7.2.1.2 Hazyview (Hazyview) (Origin), Johannesburg South (Destination) MPBRC000419(82011J11008Z10042376)From Hazyview to Johannesburg via Middelburg.

1) AOMPPB1205366 2) J N MASHEGO 7105235536083	 P O BOX 579, SHATALE, SHATALE, 1282 Bushbuckridge Taxi Association
4) not available New OL	5) 1 x 13 (Seating)
6)	Gazette Number: 26APR19 (26 Apr 2019)

7.1.) Proposed List of Routes

- 7.1.1.) Minibus taxi-type service
- 7.1.1.1. Bushbuckridge (Bushbuckridge Rural) (Origin), Acornhoek (Bushbuckridge Rural) (Destination) -Brclp010010(520AMP5209C100049042)ROUTE 1

FORWARD JOURNEY

FROM BUSHBUCKRIDGE TAXI RANK, DISTRICT BOHLABELA TO ACORNHOEK TAXI RANK VIA: BUSHBUCKRIDGE LOADING, R40 ROAD, SOFIA, ROLLE CROSS OFFLOADING, DWARSLOOP LOADING AND OFFLOADING, , RELANI LOADING, GABERETTA LOADING & OFFLOADING, SHATALE, VIOLET BANK, MOKANATLA OFFLOADING, SHALDEN LOADING, RAINBOW, ORINOCCO LOADING AND OFFLOADING, CASTEEL LOADING & OFFLOADING, BANENANI LOADING & OFFLOADING, ATHURSEAT LOADING, WITS LOADING AND OFFLOADING, TSAKANE LOADING & OFFLOADING, GREENVALLEY LOADING, ACORNHOEK PLAZA AND ACORNHOEK TAXI RANK OFFLOADING.

RETURN JOURNEY: VIA THE SAME ROUTE IN REVERSE.

7.1.1.2. Bushbuckridge (Bushbuckridge Rural) (Origin), Wales (Bushbuckridge Rural) (Destination) -Brclp010013(520AMP52012600049046)ROUTE 4 FORWARD JOURNEY

FROM BUSHBUCKRIDGE TAXI RANK, DISTRICT BOHLABEL TO WALES VIA: BUSHBUCKRIDGE, R40 ROAD, ROLLE CROSS, DWARSLOOP, GA-BERETA, GARELANI, SHATALE, VIOLET, SHALDEN, RAINBOW, ORINOCCO, CASTEEL GARAGE, TURN LEFT, BOIKETLO, GA-BOAS, GA-MORIPE, GIJANI, MOSHEKO RESTAURANT, ARIZONA, RATANANG, GA-MTHAKATHI AND TO WALES TAXI RANK.

RETURN JOURNEY: VIA THE SAME ROUTE IN REVERSE

7.1.1.3. Bushbuckridge (Bushbuckridge Rural) (Origin), Shatale (Bushbuckridge Rural) (Destination) -Brclp010011(520AMP52012100049043)ROUTE 2 FORWARD JOURNEY

FROM BUSHBUCKRIDGE TAXI RANK, DISTRICT BOHLABELA TO SHATALE V IA:TORONTO LOADING, ROAD R40 TO ROLLE CROSS LOADING AND OFFLOADING, DWAARSLOOP LOADING AND OFFLOADING, GA-BERETA LOADING AND OFFLOADING, TURN LEFT AT SHATALE CROSS LOADING AND OFFLOADING, TURN LEFT TO ZONE 1, MA GRASSKOPONG LOADING AND OFFLOADING, MAJEMBEN LOADING AND OFFLOADING AND SHATALE.

RETURN JOURNEY: VIA THE SAME ROUTE IN REVERSE.

7.1.1.4. Acornhoek (Bushbuckridge Rural) (Origin), Phalaborwa (Ba-Phalaborwa Rural) (Destination) -Brclp010021(5209C15209WQ10049061)ROUTE 8

1) AON	/IPPB1205354	2) TP NKUNA 6812	290291089	3) PO BOX 1137, H	HAZYVIEW, HAZYVIEW, 1242 I ASSOCIATION
4) LMP 6)	PB176084	Amendment of Route	e	5) 1 x 13 (Seating)	
	roposed List c	f Poutos		Gazette Number.	26APR19 (26 Apr 2019)
	Minibus taxi-				
7.1.1.1.	Mkhuhlu (Bi MPBRC000	ushbuckridge Rural) ((526A(8209B182011J	Drigin), Hazyview (Haz 10234612)From Mkhul	yview) (Destination) hlu to Ximhungwe Ar	- ea and back
7.1.1.2.	Mkhuhlu (Bu MPBRC000	ushbuckridge Rural) ((522A(8209B18209B6	Drigin), Ronald See (B 00234611)From Mkhu	ushbuckridge Rural) hlu to Ronalds and b	(Destination) - ack
7.1.1.3.	Mkhuhlu (Bu MPBRC000	ishbuckridge Rural) (0 523A(8209B18201HC	Origin), Belfast (Belfasi 010234634)From Mkhu	t) (Destination) - Jhlu to Belfast and ba	ack
7.1.1.4.	Mkhuhlu (Bu MPBRC000	ishbuckridge Rural) ((535A(8209B1820128 ⁻	Drigin), Kruger Nationa 10234608)From Mkhul	al Park (Kruger Park) hlu to Kruger Nationa	(Destination) - I Park and back
7.1.1.5.	Mkhuhlu (Bi MPBRC000	ishbuckridge Rural) ((536A(8209B182011T)	Drigin), Madras (Bushb 00234605)From Mkhul	ouckridge Rural) (Des hlu to Madras A&B th	stination) - nrough Hoshane and back
7.1.1.6.	Mkhuhlu (Bu MPBRC001)	ishbuckridge Rural) (0 59A(8209B18207RS1	Drigin), White River (W 0234583)From Mkhuh	/hite River) (Destinati lu to White River and	ion) - J back
7.1.1.7.	Mkhuhlu (Bu MPBRC000	ishbuckridge Rural) (0 537A(8209B182011J1	Drigin), Hazyview (Haz 10234659)From Mkhuł	yview) (Destination) hlu to Liesborn and b	- ack
7.1.1.8.	Mkhuhlu (Bu MPBRC000	ishbuckridge Rural) (0 531A(8209B182011J1	Drigin), Hazyview (Haz 10234670)From Mkhuł	yview) (Destination) Ilu to Huntington and	- I back
7.1.1.9.	Mkhuhlu (Bu MPBRC000	shbuckridge Rural) (C 528A(8209B182011J1	Drigin), Hazyview (Haz 10234661)From Mkhuł	yview) (Destination) Ilu to Justicia and ba	- ck
7.1.1.1	Mkhuhlu (Bu MPBRC000	shbuckridge Rural) (C 529A(8209B182011J1	Drigin), Hazyview (Haz 0234655)From Mkhuł	yview) (Destination) Ilu to Calcuta and ba	- ck
7.1.1.1	Mkhuhlu (Bu MPBRC000	shbuckridge Rural) (C 533A(8209B182011J1	Drigin), Hazyview (Haz 0234657)From Mkhuh	yview) (Destination) Ilu to Malamola and I	- back
7.1.1.1	Mkhuhlu (Bu MPBRC0005	shbuckridge Rural) (C 530A(8209B18209BN	Drigin), Lillydale (Bushl 00234651)From Mkhu	ouckridge Rural) (De hlu to Lillydale and b	stination) - ack
7.1.1.1	Mkhuhlu (Bu MPBRC0008	shbuckridge Rural) (C 527A(8209B182011J1	Drigin), Hazyview (Haz 0234652)From Mkhuh	yview) (Destination) - Ilu to Metse and back	- (
7.1.1.1	Mkhuhlu (Bu MPBRC0005	shbuckridge Rural) (C 532A(8209B182011J1	Drigin), Hazyview (Hazy 0234637)From Mkhuh	yview) (Destination) - Ilu to Summerset and	d back
7.1.1.1	Mkhuhlu (Bu MPBRC0005	shbuckridge Rural) (C 24A(8209B18209B50	Drigin), Cork (Bushbuch 00234586)From Mkhuł	kridge Rural) (Destin nlu to Cork and back	ation) -
7.1.1.1	Hazyview (H MPBRC0005	azyview) (Origin), Ter 18A(82011J1205LZ1	nbisa (Midrand/Rabie 0234600)From Hazyvi	Ridge/Ivory Park) (De ew to Tembisa throu	estination) - gh Witbank and back
7.1.1.1	Hazyview (H Hazyview to	azyview) (Origin), Ger Germiston through Pr	rmiston (Germiston) (D etoria and back	Destination) - MPBRC	000519A(82011J1205C410234598)From
7.1.1.1	Hazyview (H Hazyview to	azyview) (Origin), Whi White River and back	ite River (White River)	(Destination) - MPB	RC000521A(82011J8207RS00234589)From
7.1.1.1	Hazyview (H Hazyview to	azyview) (Origin), Nel Nelspruit and back	spruit (Nelspruit) (Dest	tination) - MPBRC00	0520A(82011J8207RO00234593)From
7.1.1.2	Hazyview (H MPBRC0004	azyview) (Origin), Joh 19A(82011J1205GJ1	annesburg CBD (Cent 0234595)From Hazvvi	ral Region) (Destinat	tion) - through Middelburg and back

MPBRC000419A(82011J1205GJ10234595)From Hazyview to Johannesburg through Middelburg and back

- 7.1.1.2 Hazyview (Hazyview) (Origin), Hazyview (Hazyview) (Destination) MPBRC000534A(82011J82011J00234580)From Mkhuhlu to Hazyview and back
- 7.1.1.2 Hazyview (Hazyview) (Origin), Nelspruit (Nelspruit) (Destination) MPBRC00164A(82011J8207RO00234581)From Mkhuhlu to Nelspruit and back
- 7.1.1.2 Hazyview (Origin), Madras (Bushbuckridge Rural) (Destination) MPBRC0005900(11007D12011T10301127)From Hazyview Taxi Rank to Madras and back Route Description:From Hazyview Taxi Rank turn right and proceed turn left to Goromane bridge, proceed to Madras A,B,C offload and load along the route and return back the same route
- 7.2.) Current List of Routes
- 7.2.1.) Minibus taxi-type service
- 7.2.1.1. Hazyview (Hazyview) (Origin), Tembisa (Midrand/Rabie Ridge/Ivory Park) (Destination) -MPBRC000518A(82011J1205LZ10234600)From Hazyview to Tembisa through Witbank and back
- 7.2.1.2. Hazyview (Hazyview) (Origin), Germiston (Germiston) (Destination) MPBRC000519A(82011J1205C410234598)From Hazyview to Germiston through Pretoria and back
- 7.2.1.3. Hazyview (Hazyview) (Origin), White River (White River) (Destination) MPBRC000521A(82011J8207RS00234589)From Hazyview to White River and back
- 7.2.1.4. Hazyview (Hazyview) (Origin), Nelspruit (Nelspruit) (Destination) MPBRC000520A(82011J8207RO00234593)From Hazyview to Nelspruit and back
- 7.2.1.5. Hazyview (Hazyview) (Origin), Johannesburg CBD (Central Region) (Destination) -MPBRC000419A(82011J1205GJ10234595)From Hazyview to Johannesburg through Middelburg and back
- 7.2.1.6. Hazyview (Hazyview) (Origin), Hazyview (Hazyview) (Destination) MPBRC000534A(82011J82011J00234580)From Mkhuhlu to Hazyview and back
- 7.2.1.7. Hazyview (Hazyview) (Origin), Nelspruit (Nelspruit) (Destination) MPBRC00164A(82011J8207RO00234581)From Mkhuhlu to Nelspruit and back
- 7.2.1.8. Mkhuhlu (Bushbuckridge Rural) (Origin), Hazyview (Hazyview) (Destination) -MPBRC000531A(8209B182011J10234670)From Mkhuhlu to Huntington and back
- 7.2.1.9. Mkhuhlu (Bushbuckridge Rural) (Origin), Hazyview (Hazyview) (Destination) -MPBRC000528A(8209B182011J10234661)From Mkhuhlu to Justicia and back
- 7.2.1.1 Mkhuhlu (Bushbuckridge Rural) (Origin), Hazyview (Hazyview) (Destination) -MPBRC000537A(8209B182011J10234659)From Mkhuhlu to Liesborn and back
- 7.2.1.1 Mkhuhlu (Bushbuckridge Rural) (Origin), Hazyview (Hazyview) (Destination) -MPBRC000533A(8209B182011J10234657)From Mkhuhlu to Malamola and back
- 7.2.1.1 Mkhuhlu (Bushbuckridge Rural) (Origin), Hazyview (Hazyview) (Destination) -MPBRC000529A(8209B182011J10234655)From Mkhuhlu to Calcuta and back
- 7.2.1.1 Mkhuhlu (Bushbuckridge Rural) (Origin), Hazyview (Hazyview) (Destination) -MPBRC000527A(8209B182011J10234652)From Mkhuhlu to Metse and back
- 7.2.1.1 Mkhuhlu (Bushbuckridge Rural) (Origin), Lillydale (Bushbuckridge Rural) (Destination) -MPBRC000530A(8209B18209BN00234651)From Mkhuhlu to Lillydale and back
- 7.2.1.1 Mkhuhlu (Bushbuckridge Rural) (Origin), Hazyview (Hazyview) (Destination) -MPBRC000532A(8209B182011J10234637)From Mkhuhlu to Summerset and back
- 7.2.1.1 Mkhuhlu (Bushbuckridge Rural) (Origin), Belfast (Belfast) (Destination) -MPBRC000523A(8209B18201HO10234634)From Mkhuhlu to Belfast and back
- 7.2.1.1 Mkhuhlu (Bushbuckridge Rural) (Origin), Hazyview (Hazyview) (Destination) -MPBRC000526A(8209B182011J10234612)From Mkhuhlu to Ximhungwe Area and back
- 7.2.1.1 Mkhuhlu (Bushbuckridge Rural) (Origin), Ronald See (Bushbuckridge Rural) (Destination) -MPBRC000522A(8209B18209B600234611)From Mkhuhlu to Ronalds and back

- 7.2.1.1 Mkhuhlu (Bushbuckridge Rural) (Origin), Kruger National Park (Kruger Park) (Destination) -MPBRC000535A(8209B182012810234608)From Mkhuhlu to Kruger National Park and back
- 7.2.1.2 Mkhuhlu (Bushbuckridge Rural) (Origin), Madras (Bushbuckridge Rural) (Destination) -MPBRC000536A(8209B182011T00234605)From Mkhuhlu to Madras A&B through Hoshane and back
- 7.2.1.2 Mkhuhlu (Bushbuckridge Rural) (Origin), White River (White River) (Destination) -MPBRC00169A(8209B18207RS10234583)From Mkhuhlu to White River and back
- 7.2.1.2 Mkhuhlu (Bushbuckridge Rural) (Origin), Cork (Bushbuckridge Rural) (Destination) -MPBRC000524A(8209B18209B500234586)From Mkhuhlu to Cork and back

....

- 7.2.1.1 Hazyview (Hazyview) (Origin), Hazyview (Hazyview) (Destination) MPBRC000536(82011J82011J00042604)From Mkhuhlu to Madras A & B via Hoshane.
- 7.2.1.2 Hazyview (Hazyview) (Origin), Hazyview (Hazyview) (Destination) MPBRC000537(82011J82011J00042605)From Mkhuhlu to Liesborn.
- 7.2.1.2 Mkhuhlu (Bushbuckridge Rural) (Origin), White River (Destination) MPBRC00169(8209B18100MN10130071)Mkhuhlu to White River
- 7.2.1.2 Mkhuhlu (Bushbuckridge Rural) (Origin), Nelspruit (Destination) MPBRC00164(8209B18100F310125615)From Mkhuhlu to Nelspruit

•		******	
	1) AOM	IPPB1203890 2) M E MOKOENA 5409205460080	3) P O BOX 2771, HAZYVIEW, HAZYVIEW, 1242 MKHUHLU TAXI ASSOCIATION
	4) LMP	PB167836 Amendment of Route	5) 1 x 13 (Seating)
	6)		Gazette Number: 11Apr 2019 (11 Apr 2019)
	7.1.) Pr	oposed List of Routes	
	7.1.1.)	Minibus taxi-type service	
	7.1.1.1.	Mkhuhlu (Bushbuckridge Rural) (Origin), Nelspruit (Des to Nelspruit	tination) - MPBRC00164(8209B18100F310125615)From Mkhuhlu
	7.1.1.2.	Mkhuhlu (Bushbuckridge Rural) (Origin), Kruger Nationa MPBRC000535A(8209B182012810234608)From Mkhu	al Park (Kruger Park) (Destination) - hlu to Kruger National Park and back
	7.1.1.3.	Mkhuhlu (Bushbuckridge Rural) (Origin), Hazyview (Haz MPBRC000527A(8209B182011J10234652)From Mkhu	zyview) (Destination) - hlu to Metse and back
	7.1.1.4.	Mkhuhlu (Bushbuckridge Rural) (Origin), Hazyview (Ha MPBRC000532A(8209B182011J10234637)From Mkhu	
	7.1.1.5.	Mkhuhlu (Bushbuckridge Rural) (Origin), Hazyview (Haz MPBRC000526A(8209B182011J10234612)From Mkhu	zyview) (Destination) - hlu to Ximhungwe Area and back
	7.1.1.6.	Mkhuhlu (Bushbuckridge Rural) (Origin), White River (D to White River	estination) - MPBRC00169(8209B18100MN10130071)Mkhuhlu
	7.1.1.7.	Mkhuhlu (Bushbuckridge Rural) (Origin), Madras (Bushl MPBRC000536A(8209B182011T00234605)From Mkhu	buckridge Rural) (Destination) - hlu to Madras A&B through Hoshane and back
	7.1.1.8.	Mkhuhlu (Bushbuckridge Rural) (Origin), Ronald See (B MPBRC000522A(8209B18209B600234611)From Mkhu	lushbuckridge Rural) (Destination) - ihlu to Ronalds and back
	7.1.1.9.	Mkhuhlu (Bushbuckridge Rural) (Origin), Belfast (Belfas MPBRC000523A(8209B18201HO10234634)From Mkhu	t) (Destination) - uhlu to Belfast and back
	7.1.1.1	Mkhuhlu (Bushbuckridge Rural) (Origin), White River (W MPBRC00169A(8209B18207RS10234583)From Mkhuł	Vhite River) (Destination) - nlu to White River and back
	7.1.1.1	Mkhuhlu (Bushbuckridge Rural) (Origin), Lillydale (Bush MPBRC000530A(8209B18209BN00234651)From Mkhu	
	7.1.1.1	Mkhuhlu (Bushbuckridge Rural) (Origin), Hazyview (Haz MPBRC000529A(8209B182011J10234655)From Mkhu	zyview) (Destination) - hlu to Calcuta and back
	7.1.1.1	Mkhuhlu (Bushbuckridge Rural) (Origin), Hazyview (Haz MPBRC000537A(8209B182011J10234659)From Mkhu	
	7.1.1.1	Mkhuhlu (Bushbuckridge Rural) (Origin), Hazyview (Haz MPBRC000531A(8209B182011J10234670)From Mkhul	zyview) (Destination) - hlu to Huntington and back
	7.1.1.1	Mkhuhlu (Bushbuckridge Rural) (Origin), Hazyview (Haz MPBRC000528A(8209B182011J10234661)From Mkhul	
	7.1.1.1	Mkhuhlu (Bushbuckridge Rural) (Origin), Hazyview (Haz MPBRC000533A(8209B182011J10234657)From Mkhul	

- 7.1.1.1 Mkhuhlu (Bushbuckridge Rural) (Origin), Cork (Bushbuckridge Rural) (Destination) -MPBRC000524A(8209B18209B500234586)From Mkhuhlu to Cork and back
- 7.1.1.1 Hazyview (Hazyview) (Origin), Hazyview (Hazyview) (Destination) MPBRC000536(82011J82011J00042604)From Mkhuhlu to Madras A & B via Hoshane.
- 7.1.1.1 Hazyview (Hazyview) (Origin), Hazyview (Hazyview) (Destination) MPBRC000534A(82011J82011J00234580)From Mkhuhlu to Hazyview and back
- 7.1.1.2 Hazyview (Origin), Madras (Bushbuckridge Rural) (Destination) MPBRC0005900(11007D12011T10301127)From Hazyview Taxi Rank to Madras and back Route Description:From Hazyview Taxi Rank turn right and proceed turn left to Goromane bridge, proceed to Madras A,B,C offload and load along the route and return back the same route
- 7.1.1.2 Hazyview (Hazyview) (Origin), White River (White River) (Destination) MPBRC000521A(82011J8207RS00234589)From Hazyview to White River and back
- 7.1.1.2 Hazyview (Hazyview) (Origin), Tembisa (Midrand/Rabie Ridge/Ivory Park) (Destination) -MPBRC000518A(82011J1205LZ10234600)From Hazyview to Tembisa through Witbank and back
- 7.1.1.2 Hazyview (Hazyview) (Origin), Germiston (Germiston) (Destination) MPBRC000519A(82011J1205C410234598)From Hazyview to Germiston through Pretoria and back
- 7.1.1.2 Hazyview (Hazyview) (Origin), Johannesburg CBD (Central Region) (Destination) -MPBRC000419A(82011J1205GJ10234595)From Hazyview to Johannesburg through Middelburg and back
- 7.1.1.2 Hazyview (Hazyview) (Origin), Hazyview (Hazyview) (Destination) MPBRC000535(82011J82011J00042603)From Mkhuhlu to Kruger National Park.
- 7.1.1.2 Hazyview (Hazyview) (Origin), Hazyview (Hazyview) (Destination) MPBRC000537(82011J82011J00042605)From Mkhuhlu to Liesborn.
- 7.1.1.2 Hazyview (Hazyview) (Origin), Nelspruit (Nelspruit) (Destination) MPBRC00164A(82011J8207RO00234581)From Mkhuhlu to Nelspruit and back
- 7.1.1.2 Hazyview (Hazyview) (Origin), Nelspruit (Nelspruit) (Destination) MPBRC000520A(82011J8207RO00234593)From Hazyview to Nelspruit and back
- 7.1.1.2 Hazyview (Hazyview) (Origin), Hazyview (Hazyview) (Destination) MPBRC000522(82011J82011J00042558)From Mkhuhlu to Ronalds.
- 7.1.1.3 Hazyview (Hazyview) (Origin), Nelspruit (Nelspruit) (Destination) MPBRC000524(82011J8207RO00042561)From Mkhuhlu to Cork
- 7.1.1.3 Hazyview (Hazyview) (Origin), Hazyview (Hazyview) (Destination) MPBRC000526(82011J82011J00042588)From Mkhuhlu to Ximhungwe Area
- 7.1.1.3 Hazyview (Hazyview) (Origin), Belfast (Belfast) (Destination) MPBRC000523(82011J8201HO10042559)From Mkhuhlu to Belfast.
- 7.1.1.3 Hazyview (Hazyview) (Origin), White River (White River) (Destination) MPBRC000521(82011J8207RS00042531)From Hazyview to White River.
- 7.1.1.3 Hazyview (Hazyview) (Origin), Tembisa (Midrand/Rabie Ridge/Ivory Park) (Destination) -MPBRC000518(82011J1205LZ10042528)From Hazyview to Tembisa via Witbank.
- 7.1.1.3 Hazyview (Hazyview) (Origin), Nelspruit (Nelspruit) (Destination) MPBRC000520(82011J8207RO00042530)From Hazyview to Nelspruit.
- 7.1.1.3 Hazyview (Hazyview) (Origin), Germiston (Germiston) (Destination) MPBRC000519(82011J1205D010042529)From Hazyview to Germiston via Pretoria.
- 7.1.1.3 Hazyview (Hazyview) (Origin), Johannesburg South (Destination) MPBRC000419(82011J11008Z10042376)From Hazyview to Johannesburg via Middelburg.
- 7.1.1.3 Hazyview (Hazyview) (Origin), Hazyview (Hazyview) (Destination) MPBRC000528(82011J82011J00042593)From Mkhuhlu to Justicia.
- 7.1.1.3 Hazyview (Hazyview) (Origin), Hazyview (Hazyview) (Destination) MPBRC000530(82011J82011J00042596)From

18

Mkhuhlu to Lilidaile.

- 7.1.1.4 Hazyview (Origin), Hazyview (Hazyview) (Destination) MPBRC000527(81007D82011J00042591)From Mkhuhlu to Metse.
- 7.1.1.4 Hazyview (Hazyview) (Origin), Hazyview (Hazyview) (Destination) MPBRC000529(82011J82011J00042594)From Mkhuhlu to Calcuta.
- 7.1.1.4 Hazyview (Hazyview) (Origin), Hazyview (Hazyview) (Destination) MPBRC000531(82011J82011J00042599)From Mkhuhlu to Huntington.
- 7.1.1.4 Hazyview (Hazyview) (Origin), Hazyview (Hazyview) (Destination) MPBRC000533(82011J82011J00042601)From Mkhuhlu to Malamola.
- 7.1.1.4 Hazyview (Hazyview) (Origin), Hazyview (Hazyview) (Destination) MPBRC000532(82011J82011J00042600)From Mkhuhlu to Summerset.
- 7.1.1.4 Hazyview (Hazyview) (Origin), Hazyview (Hazyview) (Destination) MPBRC000534(82011J82011J00042602)From Mkhuhlu to Hazyview.
- 7.2.) Current List of Routes
- 7.2.1.) Minibus taxi-type service
- 7.2.1.1. Hazyview (Hazyview) (Origin), Hazyview (Hazyview) (Destination) MPBRC000533(82011J82011J00042601)From Mkhuhlu to Malamola.
- 7.2.1.2. Hazyview (Hazyview) (Origin), Hazyview (Hazyview) (Destination) MPBRC000534(82011J82011J00042602)From Mkhuhlu to Hazyview.
- 7.2.1.3. Hazyview (Hazyview) (Origin), Hazyview (Hazyview) (Destination) MPBRC000535(82011J82011J00042603)From Mkhuhlu to Kruger National Park.
- 7.2.1.4. Hazyview (Hazyview) (Origin), Hazyview (Hazyview) (Destination) MPBRC000536(82011J82011J00042604)From Mkhuhlu to Madras A & B via Hoshane.
- 7.2.1.5. Hazyview (Hazyview) (Origin), Hazyview (Hazyview) (Destination) MPBRC000531(82011J82011J00042599)From Mkhuhlu to Huntington.
- 7.2.1.6. Hazyview (Hazyview) (Origin), Hazyview (Hazyview) (Destination) MPBRC000532(82011J82011J00042600)From Mkhuhlu to Summerset.
- 7.2.1.7. Hazyview (Hazyview) (Origin), Hazyview (Hazyview) (Destination) MPBRC000529(82011J82011J00042594)From Mkhuhlu to Calcuta.
- 7.2.1.8. Hazyview (Hazyview) (Origin), Hazyview (Hazyview) (Destination) MPBRC000530(82011J82011J00042596)From Mkhuhlu to Lilidaile.
- 7.2.1.9. Hazyview (Origin), Hazyview (Hazyview) (Destination) MPBRC000527(81007D82011J00042591)From Mkhuhlu to Metse.
- 7.2.1.1 Hazyview (Hazyview) (Origin), Hazyview (Hazyview) (Destination) MPBRC000528(82011J82011J00042593)From Mkhuhlu to Justicia.
- 7.2.1.1 Hazyview (Hazyview) (Origin), Tembisa (Midrand/Rabie Ridge/Ivory Park) (Destination) -MPBRC000518(82011J1205LZ10042528)From Hazyview to Tembisa via Witbank.
- 7.2.1.1 Hazyview (Hazyview) (Origin), Germiston (Germiston) (Destination) MPBRC000519(82011J1205D010042529)From Hazyview to Germiston via Pretoria.
- 7.2.1.1 Hazyview (Hazyview) (Origin), Johannesburg South (Destination) MPBRC000419(82011J11008Z10042376)From Hazyview to Johannesburg via Middelburg.
- 7.2.1.1 Hazyview (Hazyview) (Origin), Nelspruit (Nelspruit) (Destination) MPBRC000520(82011J8207RO00042530)From Hazyview to Nelspruit.
- 7.2.1.1 Hazyview (Hazyview) (Origin), White River (White River) (Destination) MPBRC000521(82011J8207RS00042531)From Hazyview to White River.

7.2.1.1	Hazyview (Hazyview) (Origin), Hazyview (Hazyview) (Destination) - MPBRC000522(82011J82011J00042558)From Mkhuhlu to Ronalds.		
7.2.1.1	Hazyview (Hazyview) (Origin), Belfast (Belfast) (Destination) - MPBRC000523(82011J8201HO10042559)From Mkhuhlu to Belfast.		
7.2.1.1	Hazyview (Hazyview) (Origin), Nelspruit (Nelspruit) (Des Mkhuhlu to Cork	stination) - MPBRC000524(82011J8207RO00042561)From	
7.2.1.1	Hazyview (Hazyview) (Origin), Hazyview (Hazyview) (D Mkhuhlu to Ximhungwe Area	estination) - MPBRC000526(82011J82011J00042588)From	
7.2.1.2	Hazyview (Hazyview) (Origin), Hazyview (Hazyview) (D Mkhuhlu to Liesborn.	estination) - MPBRC000537(82011J82011J00042605)From	
7.2.1.2	Mkhuhlu (Bushbuckridge Rural) (Origin), White River (D to White River	estination) - MPBRC00169(8209B18100MN10130071)Mkhuhlu	
7.2.1.2	Mkhuhlu (Bushbuckridge Rural) (Origin), Nelspruit (Deston Nelspruit	tination) - MPBRC00164(8209B18100F310125615)From Mkhuhlu	
1) AON	1PPB1203893 2) V E MATHEBULA 6510305259089	3) 6589 LOREN STREET, BENONI, EKURHULENI, 1852	
	PB165809 Amendment of Route	MKHUHLU TAXI ASSOCIATION	
4) LIVIP 6)	PB165809 Amendment of Route	5) 1 x 15 (Seating) Gazette Number: 11Apr 2019 (11 Apr 2019)	
	roposed List of Routes		
	Minibus taxi-type service		
7.1.1.1.	Mkhuhlu (Bushbuckridge Rural) (Origin), Nelspruit (Des to Nelspruit	tination) - MPBRC00164(8209B18100F310125615)From Mkhuhlu	
7.1.1.2.	.2. Mkhuhlu (Bushbuckridge Rural) (Origin), White River (Destination) - MPBRC00169(8209B18100MN10130071)Mkhuhlu to White River		
7.1.1.3.	.3. Mkhuhlu (Bushbuckridge Rural) (Origin), Madras (Bushbuckridge Rural) (Destination) - MPBRC000536A(8209B182011T00234605)From Mkhuhlu to Madras A&B through Hoshane and back		
7.1.1.4.	 Mkhuhlu (Bushbuckridge Rural) (Origin), Kruger National Park (Kruger Park) (Destination) - MPBRC000535A(8209B182012810234608)From Mkhuhlu to Kruger National Park and back 		
7.1.1.5.	 Mkhuhlu (Bushbuckridge Rural) (Origin), Ronald See (Bushbuckridge Rural) (Destination) - MPBRC000522A(8209B18209B600234611)From Mkhuhlu to Ronalds and back 		
7.1.1.6.	 Mkhuhlu (Bushbuckridge Rural) (Origin), Hazyview (Hazyview) (Destination) - MPBRC000526A(8209B182011J10234612)From Mkhuhlu to Ximhungwe Area and back 		
7.1.1.7.	Mkhuhlu (Bushbuckridge Rural) (Origin), Belfast (Belfas MPBRC000523A(8209B18201HO10234634)From Mkh		
7.1.1.8.	Mkhuhlu (Bushbuckridge Rural) (Origin), Hazyview (Ha MPBRC000532A(8209B182011J10234637)From Mkhu		
7.1.1.9.	Mkhuhlu (Bushbuckridge Rural) (Origin), Lillydale (Bush MPBRC000530A(8209B18209BN00234651)From Mkhu		
7.1.1.1			
7.1.1.1			
7.1.1.1			
7.1.1.1	Mkhuhlu (Bushbuckridge Rural) (Origin), Hazyview (Hazyview) (Destination) - MPBRC000537A(8209B182011J10234659)From Mkhuhlu to Liesborn and back		

MPBRC000537A(8209B182011J10234659)From Mkhuhlu to Liesborn and back

- 7.2.1.1 Hazyview (Hazyview) (Origin), Johannesburg South (Destination) MPBRC000419(82011J11008Z10042376)From Hazyview to Johannesburg via Middelburg.
- 7.2.1.1 Hazyview (Hazyview) (Origin), Tembisa (Midrand/Rabie Ridge/Ivory Park) (Destination) -MPBRC000518(82011J1205LZ10042528)From Hazyview to Tembisa via Witbank.
- 7.2.1.1 Hazyview (Hazyview) (Origin), Germiston (Germiston) (Destination) MPBRC000519(82011J1205D010042529)From Hazyview to Germiston via Pretoria.
- 7.2.1.1 Hazyview (Hazyview) (Origin), Nelspruit (Nelspruit) (Destination) MPBRC000520(82011J8207RO00042530)From Hazyview to Nelspruit.
- 7.2.1.1 Hazyview (Hazyview) (Origin), White River (White River) (Destination) MPBRC000521(82011J8207RS00042531)From Hazyview to White River.
- 7.2.1.1 Hazyview (Hazyview) (Origin), Hazyview (Hazyview) (Destination) MPBRC000522(82011J82011J00042558)From Mkhuhlu to Ronalds.
- 7.2.1.1 Hazyview (Hazyview) (Origin), Belfast (Belfast) (Destination) MPBRC000523(82011J8201HO10042559)From Mkhuhlu to Belfast.
- 7.2.1.2 Hazyview (Hazyview) (Origin), Nelspruit (Nelspruit) (Destination) MPBRC000524(82011J8207RO00042561)From Mkhuhlu to Cork
- 7.2.1.2 Hazyview (Hazyview) (Origin), Hazyview (Hazyview) (Destination) MPBRC000526(82011J82011J00042588)From Mkhuhlu to Ximhungwe Area
- 7.2.1.2 Hazyview (Origin), Hazyview (Hazyview) (Destination) MPBRC000527(81007D82011J00042591)From Mkhuhlu to Metse.

1) AOMPPB1195278 2) E MASIYA 6510305353080	3) PO BOX 592, XIMHUNGWE, 1281 MKHUHLU TAXI ASSOCIATION
4) LMPPB116036 Amendment of Route6)	5) 1 x 15 (Seating) Gazette Number: 6 Dec 2018 (06 Dec 2018)

7.1.) Proposed List of Routes

- 7.1.1.) Minibus taxi-type service
- 7.1.1.1. Hazyview (Origin), Madras (Bushbuckridge Rural) (Destination) MPBRC0005900(11007D12011T10301127)From Hazyview Taxi Rank to Madras and back Route Description:From Hazyview Taxi Rank turn right and proceed turn left to Goromane bridge, proceed to Madras A,B,C offload and load along the route and return back the same route
- 7.1.1.2. Hazyview (Hazyview) (Origin), White River (White River) (Destination) MPBRC000521A(82011J8207RS00234589)From Hazyview to White River and back
- 7.1.1.3. Hazyview (Hazyview) (Origin), Nelspruit (Nelspruit) (Destination) MPBRC000520A(82011J8207RO00234593)From Hazyview to Nelspruit and back
- 7.1.1.4. Hazyview (Hazyview) (Origin), Johannesburg CBD (Central Region) (Destination) -MPBRC000419A(82011J1205GJ10234595)From Hazyview to Johannesburg through Middelburg and back
- 7.1.1.5. Hazyview (Hazyview) (Origin), Germiston (Germiston) (Destination) MPBRC000519A(82011J1205C410234598)From Hazyview to Germiston through Pretoria and back
- 7.1.1.6. Hazyview (Hazyview) (Origin), Tembisa (Midrand/Rabie Ridge/Ivory Park) (Destination) -MPBRC000518A(82011J1205LZ10234600)From Hazyview to Tembisa through Witbank and back
- 7.1.1.7. Hazyview (Hazyview) (Origin), Hazyview (Hazyview) (Destination) MPBRC000534A(82011J82011J00234580)From Mkhuhlu to Hazyview and back
- 7.1.1.8. Hazyview (Hazyview) (Origin), Nelspruit (Nelspruit) (Destination) MPBRC00164A(82011J8207RO00234581)From Mkhuhlu to Nelspruit and back
- 7.1.1.9. Hazyview (Hazyview) (Origin), Johannesburg South (Destination) MPBRC000419(82011J11008Z10042376)From Hazyview to Johannesburg via Middelburg.

- 7.1.1.1 Hazyview (Hazyview) (Origin), Tembisa (Midrand/Rabie Ridge/Ivory Park) (Destination) -MPBRC000518(82011J1205LZ10042528)From Hazyview to Tembisa via Witbank.
- 7.1.1.1 Hazyview (Hazyview) (Origin), Germiston (Germiston) (Destination) MPBRC000519(82011J1205D010042529)From Hazyview to Germiston via Pretoria.
- 7.1.1.1 Hazyview (Hazyview) (Origin), Nelspruit (Nelspruit) (Destination) MPBRC000520(82011J8207RO00042530)From Hazyview to Nelspruit.
- 7.1.1.1 Hazyview (Hazyview) (Origin), White River (White River) (Destination) MPBRC000521(82011J8207RS00042531)From Hazyview to White River.
- 7.1.1.1 Hazyview (Hazyview) (Origin), Hazyview (Hazyview) (Destination) MPBRC000522(82011J82011J00042558)From Mkhuhlu to Ronalds.
- 7.1.1.1 Hazyview (Hazyview) (Origin), Belfast (Belfast) (Destination) MPBRC000523(82011J8201HO10042559)From Mkhuhlu to Belfast.
- 7.1.1.1 Hazyview (Hazyview) (Origin), Nelspruit (Nelspruit) (Destination) MPBRC000524(82011J8207RO00042561)From Mkhuhlu to Cork
- 7.1.1.1 Hazyview (Hazyview) (Origin), Hazyview (Hazyview) (Destination) MPBRC000526(82011J82011J00042588)From Mkhuhlu to Ximhungwe Area
- 7.1.1.1 Hazyview (Origin), Hazyview (Hazyview) (Destination) MPBRC000527(81007D82011J00042591)From Mkhuhlu to Metse.
- 7.1.1.1 Hazyview (Hazyview) (Origin), Hazyview (Hazyview) (Destination) MPBRC000528(82011J82011J00042593)From Mkhuhlu to Justicia.
- 7.1.1.2 Hazyview (Hazyview) (Origin), Hazyview (Hazyview) (Destination) MPBRC000529(82011J82011J00042594)From Mkhuhlu to Calcuta.
- 7.1.1.2 Hazyview (Hazyview) (Origin), Hazyview (Hazyview) (Destination) MPBRC000530(82011J82011J00042596)From Mkhuhlu to Lilidaile.
- 7.1.1.2 Hazyview (Hazyview) (Origin), Hazyview (Hazyview) (Destination) MPBRC000531(82011J82011J00042599)From Mkhuhlu to Huntington.
- 7.1.1.2 Hazyview (Hazyview) (Origin), Hazyview (Hazyview) (Destination) MPBRC000532(82011J82011J00042600)From Mkhuhlu to Summerset.
- 7.1.1.2 Hazyview (Hazyview) (Origin), Hazyview (Hazyview) (Destination) MPBRC000533(82011J82011J00042601)From Mkhuhlu to Malamola.
- 7.1.1.2 Hazyview (Hazyview) (Origin), Hazyview (Hazyview) (Destination) MPBRC000534(82011J82011J00042602)From Mkhuhlu to Hazyview.
- 7.1.1.2 Hazyview (Hazyview) (Origin), Hazyview (Hazyview) (Destination) MPBRC000535(82011J82011J00042603)From Mkhuhlu to Kruger National Park.
- 7.1.1.2 Hazyview (Hazyview) (Origin), Hazyview (Hazyview) (Destination) MPBRC000536(82011J82011J00042604)From Mkhuhlu to Madras A & B via Hoshane.
- 7.1.1.2 Hazyview (Hazyview) (Origin), Hazyview (Hazyview) (Destination) MPBRC000537(82011J82011J00042605)From Mkhuhlu to Liesborn.
- 7.1.1.2 Mkhuhlu (Bushbuckridge Rural) (Origin), Nelspruit (Destination) MPBRC00164(8209B18100F310125615)From Mkhuhlu to Nelspruit
- 7.1.1.3 Mkhuhlu (Bushbuckridge Rural) (Origin), White River (Destination) MPBRC00169(8209B18100MN10130071)Mkhuhlu to White River
- 7.1.1.3 Mkhuhlu (Bushbuckridge Rural) (Origin), White River (White River) (Destination) -MPBRC00169A(8209B18207RS10234583)From Mkhuhlu to White River and back
- 7.1.1.3 Mkhuhlu (Bushbuckridge Rural) (Origin), Cork (Bushbuckridge Rural) (Destination) -MPBRC000524A(8209B18209B500234586)From Mkhuhlu to Cork and back

- 7.1.1.3 Mkhuhlu (Bushbuckridge Rural) (Origin), Madras (Bushbuckridge Rural) (Destination) -MPBRC000536A(8209B182011T00234605)From Mkhuhlu to Madras A&B through Hoshane and back
- 7.1.1.3 Mkhuhlu (Bushbuckridge Rural) (Origin), Kruger National Park (Kruger Park) (Destination) -MPBRC000535A(8209B182012810234608)From Mkhuhlu to Kruger National Park and back
- 7.1.1.3 Mkhuhlu (Bushbuckridge Rural) (Origin), Ronald See (Bushbuckridge Rural) (Destination) -MPBRC000522A(8209B18209B600234611)From Mkhuhlu to Ronalds and back
- 7.1.1.3 Mkhuhlu (Bushbuckridge Rural) (Origin), Hazyview (Hazyview) (Destination) -MPBRC000526A(8209B182011J10234612)From Mkhuhlu to Ximhungwe Area and back
- 7.1.1.3 Mkhuhlu (Bushbuckridge Rural) (Origin), Belfast (Belfast) (Destination) -MPBRC000523A(8209B18201HO10234634)From Mkhuhlu to Belfast and back
- 7.1.1.3 Mkhuhlu (Bushbuckridge Rural) (Origin), Hazyview (Hazyview) (Destination) -MPBRC000532A(8209B182011J10234637)From Mkhuhlu to Summerset and back
- 7.1.1.3 Mkhuhlu (Bushbuckridge Rural) (Origin), Lillydale (Bushbuckridge Rural) (Destination) -MPBRC000530A(8209B18209BN00234651)From Mkhuhlu to Lillydale and back
- 7.1.1.4 Mkhuhlu (Bushbuckridge Rural) (Origin), Hazyview (Hazyview) (Destination) -MPBRC000527A(8209B182011J10234652)From Mkhuhlu to Metse and back
- 7.1.1.4 Mkhuhlu (Bushbuckridge Rural) (Origin), Hazyview (Hazyview) (Destination) -MPBRC000529A(8209B182011J10234655)From Mkhuhlu to Calcuta and back
- 7.1.1.4 Mkhuhlu (Bushbuckridge Rural) (Origin), Hazyview (Hazyview) (Destination) -MPBRC000533A(8209B182011J10234657)From Mkhuhlu to Malamola and back
- 7.1.1.4 Mkhuhlu (Bushbuckridge Rural) (Origin), Hazyview (Hazyview) (Destination) -MPBRC000537A(8209B182011J10234659)From Mkhuhlu to Liesborn and back
- 7.1.1.4 Mkhuhlu (Bushbuckridge Rural) (Origin), Hazyview (Hazyview) (Destination) -MPBRC000528A(8209B182011J10234661)From Mkhuhlu to Justicia and back
- 7.1.1.4 Mkhuhlu (Bushbuckridge Rural) (Origin), Hazyview (Hazyview) (Destination) -MPBRC000531A(8209B182011J10234670)From Mkhuhlu to Huntington and back
- 7.2.) Current List of Routes
- 7.2.1.) Minibus taxi-type service
- 7.2.1.1. Hazyview (Hazyview) (Origin), Johannesburg South (Destination) MPBRC000419(82011J11008Z10042376)From Hazyview to Johannesburg via Middelburg.
- 7.2.1.2. Hazyview (Hazyview) (Origin), Tembisa (Midrand/Rabie Ridge/Ivory Park) (Destination) -MPBRC000518(82011J1205LZ10042528)From Hazyview to Tembisa via Witbank.
- 7.2.1.3. Hazyview (Hazyview) (Origin), Germiston (Germiston) (Destination) MPBRC000519(82011J1205D010042529)From Hazyview to Germiston via Pretoria.
- 7.2.1.4. Hazyview (Hazyview) (Origin), Nelspruit (Nelspruit) (Destination) MPBRC000520(82011J8207RO00042530)From Hazyview to Nelspruit.
- 7.2.1.5. Hazyview (Hazyview) (Origin), White River (White River) (Destination) MPBRC000521(82011J8207RS00042531)From Hazyview to White River.
- 7.2.1.6. Hazyview (Hazyview) (Origin), Hazyview (Hazyview) (Destination) MPBRC000522(82011J82011J00042558)From Mkhuhlu to Ronalds.
- 7.2.1.7. Hazyview (Hazyview) (Origin), Belfast (Belfast) (Destination) MPBRC000523(82011J8201HO10042559)From Mkhuhlu to Belfast.
- 7.2.1.8. Hazyview (Hazyview) (Origin), Nelspruit (Nelspruit) (Destination) MPBRC000524(82011J8207RO00042561)From Mkhuhlu to Cork
- 7.2.1.9. Hazyview (Hazyview) (Origin), Hazyview (Hazyview) (Destination) MPBRC000526(82011J82011J00042588)From Mkhuhlu to Ximhungwe Area

7.2.1.1	Hazyview (Origin), Hazyview (Hazyview) (Destination) Metse.	MPBRC000527(81007D82011J00042591)From Mkhuhlu to
7.2.1.1	Hazyview (Hazyview) (Origin), Hazyview (Hazyview) (D Mkhuhlu to Justicia.	estination) - MPBRC000528(82011J82011J00042593)From
7.2.1.1	Hazyview (Hazyview) (Origin), Hazyview (Hazyview) (D Mkhuhlu to Calcuta.	estination) - MPBRC000529(82011J82011J00042594)From
7.2.1.1	Hazyview (Hazyview) (Origin), Hazyview (Hazyview) (E Mkhuhlu to Lilidaile.	estination) - MPBRC000530(82011J82011J00042596)From
7.2.1.1	Hazyview (Hazyview) (Origin), Hazyview (Hazyview) (D Mkhuhlu to Huntington.	estination) - MPBRC000531(82011J82011J00042599)From
7.2.1.1	Hazyview (Hazyview) (Origin), Hazyview (Hazyview) (E Mkhuhlu to Summerset.	estination) - MPBRC000532(82011J82011J00042600)From
7.2.1.1	Hazyview (Hazyview) (Origin), Hazyview (Hazyview) (D Mkhuhlu to Malamola.	estination) - MPBRC000533(82011J82011J00042601)From
7.2.1.1	Hazyview (Hazyview) (Origin), Hazyview (Hazyview) (D Mkhuhlu to Hazyview.	estination) - MPBRC000534(82011J82011J00042602)From
7.2.1 ,1	Hazyview (Hazyview) (Origin), Hazyview (Hazyview) (D Mkhuhlu to Kruger National Park.	estination) - MPBRC000535(82011J82011J00042603)From
7.2.1.1	Hazyview (Hazyview) (Origin), Hazyview (Hazyview) (D Mkhuhlu to Madras A & B via Hoshane.	estination) - MPBRC000536(82011J82011J00042604)From
7.2.1.2	Hazyview (Hazyview) (Origin), Hazyview (Hazyview) (D Mkhuhlu to Liesborn.	estination) - MPBRC000537(82011J82011J00042605)From
7.2.1.2	Mkhuhlu (Bushbuckridge Rural) (Origin), White River (E to White River	Destination) - MPBRC00169(8209B18100MN10130071)Mkhuhlu
7.2.1.2	Mkhuhlu (Bushbuckridge Rural) (Origin), Nelspruit (Des to Nelspruit	tination) - MPBRC00164(8209B18100F310125615)From Mkhuhlu
1) AOM	IPPB1195295 2) E. SIBIYA 6501105430087	3) P O BOX 1406, SHIMUNGWE, SHIMUNGWE, 1281 MKHUHLU TAXI ASSOCIATION
4) not a	vailable New OL	5) 1 x 14 (Seating)
6)		Gazette Number: 6 Dec 2018 (06 Dec 2018)

7.1.) Proposed List of Routes

7.1.1.) Minibus taxi-type service

- 7.1.1.1. Hazyview (Hazyview) (Origin), White River (White River) (Destination) MPBRC000521A(82011J8207RS00234589)From Hazyview to White River and back
- 7.1.1.2. Hazyview (Hazyview) (Origin), Nelspruit (Nelspruit) (Destination) MPBRC000520A(82011J8207RO00234593)From Hazyview to Nelspruit and back
- 7.1.1.3. Hazyview (Hazyview) (Origin), Johannesburg CBD (Central Region) (Destination) -MPBRC000419A(82011J1205GJ10234595)From Hazyview to Johannesburg through Middelburg and back
- 7.1.1.4. Hazyview (Hazyview) (Origin), Germiston (Germiston) (Destination) MPBRC000519A(82011J1205C410234598)From Hazyview to Germiston through Pretoria and back
- 7.1.1.5. Hazyview (Hazyview) (Origin), Tembisa (Midrand/Rabie Ridge/Ivory Park) (Destination) -MPBRC000518A(82011J1205LZ10234600)From Hazyview to Tembisa through Witbank and back
- 7.1.1.6. Hazyview (Hazyview) (Origin), Hazyview (Hazyview) (Destination) MPBRC000534A(82011J82011J00234580)From Mkhuhlu to Hazyview and back
- 7.1.1.7. Hazyview (Hazyview) (Origin), Nelspruit (Nelspruit) (Destination) MPBRC00164A(82011J8207RO00234581)From Mkhuhlu to Nelspruit and back

7.2.1.1	Hazyview (Hazyview) (Origin), Hazyview (Hazyview) (Destination) - MPBRC000533(82011J82011J00042601)From Mkhuhlu to Malamola.
7.2.1,1	Hazyview (Hazyview) (Origin), Hazyview (Hazyview) (Destination) - MPBRC000534(82011J82011J00042602)From Mkhuhlu to Hazyview.
7.2.1.1	Hazyview (Hazyview) (Origin), Hazyview (Hazyview) (Destination) - MPBRC000535(82011J82011J00042603)From Mkhuhlu to Kruger National Park.
7.2.1.1	Mkhuhlu (Bushbuckridge Rural) (Origin), Nelspruit (Destination) - MPBRC00164(8209B18100F310125615)From Mkhuhlu to Nelspruit
7.2.1.2	Mkhuhlu (Bushbuckridge Rural) (Origin), White River (Destination) - MPBRC00169(8209B18100MN10130071)Mkhuhlu to White River
7.2.1.2	Hazyview (Hazyview) (Origin), Hazyview (Hazyview) (Destination) - MPBRC000536(82011J82011J00042604)From Mkhuhlu to Madras A & B via Hoshane.

7.2.1.2 Hazyview (Hazyview) (Origin), Hazyview (Hazyview) (Destination) - MPBRC000537(82011J82011J00042605)From Mkhuhlu to Liesborn.

1) AOMPPB1195277 2) RW SIHLANGU 5801115391084	3) PO BOX 1226, HAZYVIEW, HAZYVIEW, 1246
4) LMPPB17995 Amendment of Route	MKHUHLU TAXI ASSOCIATION 5) 1 x 14 (Seating)
6)	Gazette Number: 6 Dec 2018 (06 Dec 2018)

7.1.) Proposed List of Routes

7.1.1.) Minibus taxi-type service

- 7.1.1.1. Hazyview (Hazyview) (Origin), White River (White River) (Destination) MPBRC000521A(82011J8207RS00234589)From Hazyview to White River and back
- 7.1.1.2. Hazyview (Hazyview) (Origin), Nelspruit (Nelspruit) (Destination) MPBRC000520A(82011J8207RO00234593)From Hazyview to Nelspruit and back
- 7.1.1.3. Hazyview (Hazyview) (Origin), Johannesburg CBD (Central Region) (Destination) -MPBRC000419A(82011J1205GJ10234595)From Hazyview to Johannesburg through Middelburg and back
- 7.1.1.4. Hazyview (Hazyview) (Origin), Germiston (Germiston) (Destination) MPBRC000519A(82011J1205C410234598)From Hazyview to Germiston through Pretoria and back
- 7.1.1.5. Hazyview (Hazyview) (Origin), Tembisa (Midrand/Rabie Ridge/Ivory Park) (Destination) -MPBRC000518A(82011J1205LZ10234600)From Hazyview to Tembisa through Witbank and back
- 7.1.1.6. Hazyview (Hazyview) (Origin), Hazyview (Hazyview) (Destination) MPBRC000534A(82011J82011J00234580)From Mkhuhlu to Hazyview and back
- 7.1.1.7. Hazyview (Hazyview) (Origin), Nelspruit (Nelspruit) (Destination) MPBRC00164A(82011J8207RO00234581)From Mkhuhlu to Nelspruit and back
- 7.1.1.8. Hazyview (Hazyview) (Origin), Johannesburg South (Destination) MPBRC000419(82011J11008Z10042376)From Hazyview to Johannesburg via Middelburg.
- 7.1.1.9. Hazyview (Hazyview) (Origin), Tembisa (Midrand/Rabie Ridge/Ivory Park) (Destination) -MPBRC000518(82011J1205LZ10042528)From Hazyview to Tembisa via Witbank.
- 7.1.1.1 Hazyview (Hazyview) (Origin), Germiston (Germiston) (Destination) MPBRC000519(82011J1205D010042529)From Hazyview to Germiston via Pretoria.
- 7.1.1.1 Hazyview (Hazyview) (Origin), Nelspruit (Nelspruit) (Destination) MPBRC000520(82011J8207RO00042530)From Hazyview to Nelspruit.
- 7.1.1.1 Hazyview (Hazyview) (Origin), White River (White River) (Destination) MPBRC000521(82011J8207RS00042531)From Hazyview to White River.
- 7.1.1.1 Hazyview (Hazyview) (Origin), Hazyview (Hazyview) (Destination) MPBRC000522(82011J82011J00042558)From Mkhuhlu to Ronalds.

- 7.1.1.1 Hazyview (Hazyview) (Origin), Belfast (Belfast) (Destination) MPBRC000523(82011J8201HO10042559)From Mkhuhlu to Belfast.
- 7.1.1.1 Hazyview (Hazyview) (Origin), Nelspruit (Nelspruit) (Destination) MPBRC000524(82011J8207RO00042561)From Mkhuhlu to Cork
- 7.1.1.1 Hazyview (Hazyview) (Origin), Hazyview (Hazyview) (Destination) MPBRC000526(82011J82011J00042588)From Mkhuhlu to Ximhungwe Area
- 7.1.1.1 Hazyview (Origin), Hazyview (Hazyview) (Destination) MPBRC000527(81007D82011J00042591)From Mkhuhlu to Metse.
- 7.1.1.1 Hazyview (Hazyview) (Origin), Hazyview (Hazyview) (Destination) MPBRC000528(82011J82011J00042593)From Mkhuhlu to Justicia.
- 7.1.1.1 Hazyview (Hazyview) (Origin), Hazyview (Hazyview) (Destination) MPBRC000529(82011J82011J00042594)From Mkhuhlu to Calcuta.
- 7.1.1.2 Hazyview (Hazyview) (Origin), Hazyview (Hazyview) (Destination) MPBRC000530(82011J82011J00042596)From Mkhuhlu to Lilidaile.
- 7.1.1.2 Hazyview (Hazyview) (Origin), Hazyview (Hazyview) (Destination) MPBRC000531(82011J82011J00042599)From Mkhuhlu to Huntington.
- 7.1.1.2 Hazyview (Hazyview) (Origin), Hazyview (Hazyview) (Destination) MPBRC000532(82011J82011J00042600)From Mkhuhlu to Summerset.
- 7.1.1.2 Hazyview (Hazyview) (Origin), Hazyview (Hazyview) (Destination) MPBRC000533(82011J82011J00042601)From Mkhuhlu to Malamola.
- 7.1.1.2 Hazyview (Hazyview) (Origin), Hazyview (Hazyview) (Destination) MPBRC000534(82011J82011J00042602)From Mkhuhlu to Hazyview.
- 7.1.1.2 Hazyview (Hazyview) (Origin), Hazyview (Hazyview) (Destination) MPBRC000535(82011J82011J00042603)From Mkhuhlu to Kruger National Park.
- 7.1.1.2 Hazyview (Hazyview) (Origin), Hazyview (Hazyview) (Destination) MPBRC000536(82011J82011J00042604)From Mkhuhlu to Madras A & B via Hoshane.
- 7.1.1.2 Hazyview (Hazyview) (Origin), Hazyview (Hazyview) (Destination) MPBRC000537(82011J82011J00042605)From Mkhuhlu to Liesborn.
- 7.1.1.2 Hazyview (Origin), Madras (Bushbuckridge Rural) (Destination) MPBRC0005900(11007D12011T10301127)From Hazyview Taxi Rank to Madras and back Route Description:From Hazyview Taxi Rank turn right and proceed turn left to Goromane bridge, proceed to Madras A,B,C offload and load along the route and return back the same route
- 7.1.1.2 Mkhuhlu (Bushbuckridge Rural) (Origin), White River (White River) (Destination) -MPBRC00169A(8209B18207RS10234583)From Mkhuhlu to White River and back
- 7.1.1.3 Mkhuhlu (Bushbuckridge Rural) (Origin), Cork (Bushbuckridge Rural) (Destination) -MPBRC000524A(8209B18209B500234586)From Mkhuhlu to Cork and back
- 7.1.1.3 Mkhuhlu (Bushbuckridge Rural) (Origin), Nelspruit (Destination) MPBRC00164(8209B18100F310125615)From Mkhuhlu to Nelspruit
- 7.1.1.3 Mkhuhlu (Bushbuckridge Rural) (Origin), White River (Destination) MPBRC00169(8209B18100MN10130071)Mkhuhlu to White River
- 7.1.1.3 Mkhuhlu (Bushbuckridge Rural) (Origin), Madras (Bushbuckridge Rural) (Destination) -MPBRC000536A(8209B182011T00234605)From Mkhuhlu to Madras A&B through Hoshane and back
- 7.1.1.3 Mkhuhlu (Bushbuckridge Rural) (Origin), Kruger National Park (Kruger Park) (Destination) -MPBRC000535A(8209B182012810234608)From Mkhuhlu to Kruger National Park and back
- 7.1.1.3 Mkhuhlu (Bushbuckridge Rural) (Origin), Ronald See (Bushbuckridge Rural) (Destination) -MPBRC000522A(8209B18209B600234611)From Mkhuhlu to Ronalds and back

- 7.1.1.3 Mkhuhlu (Bushbuckridge Rural) (Origin), Hazyview (Hazyview) (Destination) -MPBRC000526A(8209B182011J10234612)From Mkhuhlu to Ximhungwe Area and back
- 7.1.1.3 Mkhuhlu (Bushbuckridge Rural) (Origin), Belfast (Belfast) (Destination) -MPBRC000523A(8209B18201HO10234634)From Mkhuhlu to Belfast and back
- 7.1.1.3 Mkhuhlu (Bushbuckridge Rural) (Origin), Hazyview (Hazyview) (Destination) -MPBRC000532A(8209B182011J10234637)From Mkhuhlu to Summerset and back
- 7.1.1.3 Mkhuhlu (Bushbuckridge Rural) (Origin), Lillydale (Bushbuckridge Rural) (Destination) -MPBRC000530A(8209B18209BN00234651)From Mkhuhlu to Lillydale and back
- 7.1.1.4 Mkhuhlu (Bushbuckridge Rural) (Origin), Hazyview (Hazyview) (Destination) -MPBRC000527A(8209B182011J10234652)From Mkhuhlu to Metse and back
- 7.1.1.4 Mkhuhlu (Bushbuckridge Rural) (Origin), Hazyview (Hazyview) (Destination) -MPBRC000529A(8209B182011J10234655)From Mkhuhlu to Calcuta and back
- 7.1.1.4 Mkhuhlu (Bushbuckridge Rural) (Origin), Hazyview (Hazyview) (Destination) -MPBRC000533A(8209B182011J10234657)From Mkhuhlu to Malamola and back
- 7.1.1.4 Mkhuhlu (Bushbuckridge Rural) (Origin), Hazyview (Hazyview) (Destination) -MPBRC000537A(8209B182011J10234659)From Mkhuhlu to Liesborn and back
- 7.1.1.4 Mkhuhlu (Bushbuckridge Rural) (Origin), Hazyview (Hazyview) (Destination) -MPBRC000528A(8209B182011J10234661)From Mkhuhlu to Justicia and back
- 7.1.1.4 Mkhuhlu (Bushbuckridge Rural) (Origin), Hazyview (Hazyview) (Destination) -MPBRC000531A(8209B182011J10234670)From Mkhuhlu to Huntington and back
- 7.2.) Current List of Routes
- 7.2.1.) Minibus taxi-type service
- 7.2.1.1. Hazyview (Hazyview) (Origin), Hazyview (Hazyview) (Destination) MPBRC000528(82011J82011J00042593)From Mkhuhlu to Justicia.
- 7.2.1.2. Hazyview (Hazyview) (Origin), Hazyview (Hazyview) (Destination) MPBRC000529(82011J82011J00042594)From Mkhuhlu to Calcuta.
- 7.2.1.3. Hazyview (Hazyview) (Origin), Hazyview (Hazyview) (Destination) MPBRC000530(82011J82011J00042596)From Mkhuhlu to Lilidaile.
- 7.2.1.4. Hazyview (Hazyview) (Origin), Hazyview (Hazyview) (Destination) MPBRC000531(82011J82011J00042599)From Mkhuhlu to Huntington.
- 7.2.1.5. Hazyview (Hazyview) (Origin), Hazyview (Hazyview) (Destination) MPBRC000532(82011J82011J00042600)From Mkhuhlu to Summerset.
- 7.2.1.6. Hazyview (Hazyview) (Origin), Hazyview (Hazyview) (Destination) MPBRC000533(82011J82011J00042601)From Mkhuhlu to Malamola.
- 7.2.1.7. Hazyview (Hazyview) (Origin), Hazyview (Hazyview) (Destination) MPBRC000534(82011J82011J00042602)From Mkhuhlu to Hazyview.
- 7.2.1.8. Hazyview (Hazyview) (Origin), Hazyview (Hazyview) (Destination) MPBRC000535(82011J82011J00042603)From Mkhuhlu to Kruger National Park.
- 7.2.1.9. Hazyview (Hazyview) (Origin), Hazyview (Hazyview) (Destination) MPBRC000536(82011J82011J00042604)From Mkhuhlu to Madras A & B via Hoshane.
- 7.2.1.1 Hazyview (Hazyview) (Origin), Hazyview (Hazyview) (Destination) MPBRC000537(82011J82011J00042605)From Mkhuhlu to Liesborn.
- 7.2.1.1 Mkhuhlu (Bushbuckridge Rural) (Origin), White River (Destination) MPBRC00169(8209B18100MN10130071)Mkhuhlu to White River
- 7.2.1.1 Mkhuhlu (Bushbuckridge Rural) (Origin), Nelspruit (Destination) MPBRC00164(8209B18100F310125615)From Mkhuhlu to Nelspruit

- 7.2.1.1 Hazyview (Hazyview) (Origin), Johannesburg South (Destination) MPBRC000419(82011J11008Z10042376)From Hazyview to Johannesburg via Middelburg.
- 7.2.1.1 Hazyview (Hazyview) (Origin), Tembisa (Midrand/Rabie Ridge/Ivory Park) (Destination) -MPBRC000518(82011J1205LZ10042528)From Hazyview to Tembisa via Witbank.
- 7.2.1.1 Hazyview (Hazyview) (Origin), Germiston (Germiston) (Destination) MPBRC000519(82011J1205D010042529)From Hazyview to Germiston via Pretoria.
- 7.2.1.1 Hazyview (Hazyview) (Origin), Nelspruit (Nelspruit) (Destination) MPBRC000520(82011J8207RO00042530)From Hazyview to Nelspruit.
- 7.2.1.1 Hazyview (Hazyview) (Origin), White River (White River) (Destination) MPBRC000521(82011J8207RS00042531)From Hazyview to White River.
- 7.2.1.1 Hazyview (Hazyview) (Origin), Hazyview (Hazyview) (Destination) MPBRC000522(82011J82011J00042558)From Mkhuhlu to Ronalds.
- 7.2.1.1 Hazyview (Hazyview) (Origin), Belfast (Belfast) (Destination) MPBRC000523(82011J8201HO10042559)From Mkhuhlu to Belfast.
- 7.2.1.2 Hazyview (Hazyview) (Origin), Nelspruit (Nelspruit) (Destination) MPBRC000524(82011J8207RO00042561)From Mkhuhlu to Cork
- 7.2.1.2 Hazyview (Hazyview) (Origin), Hazyview (Hazyview) (Destination) MPBRC000526(82011J82011J00042588)From Mkhuhlu to Ximhungwe Area
- 7.2.1.2 Hazyview (Origin), Hazyview (Hazyview) (Destination) MPBRC000527(81007D82011J00042591)From Mkhuhlu to Metse.

1) AOMPPB1195278 2) E MASIYA 6510	305353080 3) PO BOX 592, X ASSOCIATION	(IMHUNGWE, 1281 MKHUHLU TAXI
 4) LMPPB116036 Amendment of Rou 6) 	, , , , , , ,) 6 Dec 2018 (06 Dec 2018)

7.1.) Proposed List of Routes

- 7.1.1.) Minibus taxi-type service
- 7.1.1.1. Hazyview (Origin), Madras (Bushbuckridge Rural) (Destination) MPBRC0005900(11007D12011T10301127)From Hazyview Taxi Rank to Madras and back Route Description:From Hazyview Taxi Rank turn right and proceed turn left to Goromane bridge, proceed to Madras A,B,C offload and load along the route and return back the same route
- 7.1.1.2. Hazyview (Hazyview) (Origin), White River (White River) (Destination) MPBRC000521A(82011J8207RS00234589)From Hazyview to White River and back
- 7.1.1.3. Hazyview (Hazyview) (Origin), Nelspruit (Nelspruit) (Destination) MPBRC000520A(82011J8207RO00234593)From Hazyview to Nelspruit and back
- 7.1.1.4. Hazyview (Hazyview) (Origin), Johannesburg CBD (Central Region) (Destination) -MPBRC000419A(82011J1205GJ10234595)From Hazyview to Johannesburg through Middelburg and back
- 7.1.1.5. Hazyview (Hazyview) (Origin), Germiston (Germiston) (Destination) MPBRC000519A(82011J1205C410234598)From Hazyview to Germiston through Pretoria and back
- 7.1.1.6. Hazyview (Hazyview) (Origin), Tembisa (Midrand/Rabie Ridge/Ivory Park) (Destination) -MPBRC000518A(82011J1205LZ10234600)From Hazyview to Tembisa through Witbank and back
- 7.1.1.7. Hazyview (Hazyview) (Origin), Hazyview (Hazyview) (Destination) MPBRC000534A(82011J82011J00234580)From Mkhuhlu to Hazyview and back
- 7.1.1.8. Hazyview (Hazyview) (Origin), Nelspruit (Nelspruit) (Destination) MPBRC00164A(82011J8207RO00234581)From Mkhuhlu to Nelspruit and back
- 7.1.1.9. Hazyview (Hazyview) (Origin), Johannesburg South (Destination) MPBRC000419(82011J11008Z10042376)From Hazyview to Johannesburg via Middelburg.

Brclp010016(5209C15209AP00049049)ROUTE 7 FORWARD JOURNEY

FROM ACORNHOEK TAXI RANK, DISTRICT BOHLABELA TO BOELANG VIA: ACORNHOEK, JUNCTION OF R40 ROAD, JUNCTION OF R40 ROAD, GREENVALLEY SUPERMARKET, BROOKLYN, MOLORO, GA-SETLHARE TRIBAL AUTHORITY, GA-BAKER, GA-DAIMANE, GA-MZIMBA, MUKHULULINE, BOELANG AND TO NEWLINE.

RETURN JOURNEY: VIA THE SAME ROUTE IN REVERSE

SUBJECT TO THE CONDITION THAT PASSENGERS MAY BE LOADED AND OFF-LOADED ON THE FORWARD AND RETURN JOURNEY

1) AOMPPB1195274 2) SECRET MGWENYA 850314576708	38 3) P O BOX 510, MKHUHLU, MKHUHLU, 1246 MKHUHLU TAXI ASSOCIATION
4) LMPPB153016 Amendment of Route	5) 1 x 15 (Seating)
6)	Gazette Number: 6 Dec 2018 (06 Dec 2018)
7.1.) Proposed List of Routes	
7.1.1.) Minibus taxi-type service	
7.1.1.1. Hazyview (Origin), Madras (Bushbuckridge Rural) (De Hazyview Taxi Rank to Madras and back Route Description:From Hazyview Taxi Rank turn righ	estination) - MPBRC0005900(11007D12011T10301127)From
A,B,C offload and load along the route and return bac	k the same route
7.1.1.2. Mkhuhlu (Bushbuckridge Rural) (Origin), Madras (Bus	huekridge Burel (Destination)
MPBRC000536A(8209B182011T00234605)From Mkl	huhlu to Madras A&B through Hoshane and back
	1 The second s Second second seco
7.1.1.3. Mkhuhlu (Bushbuckridge Rural) (Origin), Kruger Natio MPBRC000535A(8209B182012810234608)From Mkf	nal Park (Kruger Park) (Destination) - huhlu to Kruger National Park and back
7.1.1.4. Mkhuhlu (Bushbuckridge Rural) (Origin), Ronald See	(Bushbuckridge Rural) (Destination) -
MPBRC000522A(8209B18209B600234611)From Mkl	
7445 Michael (Duch under Duch) (Origin) Handier (H	
7.1.1.5. Mkhuhlu (Bushbuckridge Rural) (Origin), Hazyview (H MPBRC000526A(8209B182011J10234612)From Mkh	azyview) (Destination) -
7.1.1.6. Mkhuhlu (Bushbuckridge Rural) (Origin), Belfast (Belfa MPBRC000523A(8209B18201HO10234634)From Mk	
7447 Michubly (Duchbysteider Durst) (Ovisia) Harming (1)	
7.1.1.7. Mkhuhlu (Bushbuckridge Rural) (Origin), Hazyview (H MPBRC000532A(8209B182011J10234637)From Mkł	azyview) (Destination) -
7.1.1.8. Mkhuhlu (Bushbuckridge Rural) (Origin), Lillydale (Bus MPBRC000530A(8209B18209BN00234651)From Mk	shbuckridge Rural) (Destination) - huhlu to Lillydale and back
7.4.4.0 Mideuble (Brackburgleiden Durch) (Origin) 11. (11	
7.1.1.9. Mkhuhlu (Bushbuckridge Rural) (Origin), Hazyview (H MPBRC000527A(8209B182011J10234652)From Mkh	
Wir Breededez// (02000/1020/1/0/10204002)/10//1 Miki	
7.1.1.1 Hazyview (Hazyview) (Origin), Hazyview (Hazyview) (Mkhuhlu to Hazyview and back	(Destination) - MPBRC000534A(82011J82011J00234580)From
7.1.1.1 Hazyview (Hazyview) (Origin), Nelspruit (Nelspruit) (D	Notinetice) MDDD0004044 (00044 (0007D000004504)5
Mkhuhlu to Nelspruit and back	Destination) - MPBRC00164A(82011J8207RO00234581)From
7.1.1.1 Mkhuhlu (Bushbuckridge Rural) (Origin), Nelspruit (De to Nelspruit	estination) - MPBRC00164(8209B18100F310125615)From Mkhuhlu
7.1.1.1 Mkhuhlu (Bushbuckridge Rural) (Origin), White River	(Destination) - MPBRC00169(8209B18100MN10130071)Mkhuhlu
to White River	
7.1.1.1 Mkhuhlu (Bushbuckridge Rural) (Origin), White River	
MPBRC00169A(8209B18207RS10234583)From Mkh	uniu to white River and back
7.1.1.1 Mkhuhlu (Bushbuckridge Rural) (Origin), Cork (Bushb	uckridge Rural) (Destination) -
MPBRC000524A(8209B18209B500234586)From Mkl	huhlu to Cork and back

- 7.1.1.1 Mkhuhlu (Bushbuckridge Rural) (Origin), Hazyview (Hazyview) (Destination) -MPBRC000529A(8209B182011J10234655)From Mkhuhlu to Calcuta and back
- 7.1.1.1 Mkhuhlu (Bushbuckridge Rural) (Origin), Hazyview (Hazyview) (Destination) -MPBRC000533A(8209B182011J10234657)From Mkhuhlu to Malamola and back
- 7.1.1.1 Mkhuhlu (Bushbuckridge Rural) (Origin), Hazyview (Hazyview) (Destination) -MPBRC000537A(8209B182011J10234659)From Mkhuhlu to Liesborn and back
- 7.1.1.1 Mkhuhlu (Bushbuckridge Rural) (Origin), Hazyview (Hazyview) (Destination) -MPBRC000528A(8209B182011J10234661)From Mkhuhlu to Justicia and back
- 7.1.1.2 Mkhuhlu (Bushbuckridge Rural) (Origin), Hazyview (Hazyview) (Destination) -MPBRC000531A(8209B182011J10234670)From Mkhuhlu to Huntington and back
- 7.1.1.2 Hazyview (Hazyview) (Origin), White River (White River) (Destination) MPBRC000521A(82011J8207RS00234589)From Hazyview to White River and back
- 7.1.1.2 Hazyview (Hazyview) (Origin), Nelspruit (Nelspruit) (Destination) MPBRC000520A(82011J8207RO00234593)From Hazyview to Nelspruit and back
- 7.1.1.2 Hazyview (Hazyview) (Origin), Johannesburg CBD (Central Region) (Destination) -MPBRC000419A(82011J1205GJ10234595)From Hazyview to Johannesburg through Middelburg and back
- 7.1.1.2 Hazyview (Hazyview) (Origin), Germiston (Germiston) (Destination) MPBRC000519A(82011J1205C410234598)From Hazyview to Germiston through Pretoria and back
- 7.1.1.2 Hazyview (Hazyview) (Origin), Tembisa (Midrand/Rabie Ridge/Ivory Park) (Destination) -MPBRC000518A(82011J1205LZ10234600)From Hazyview to Tembisa through Witbank and back
- 7.1.1.2 Hazyview (Hazyview) (Origin), Hazyview (Hazyview) (Destination) MPBRC000533(82011J82011J00042601)From Mkhuhlu to Malamola.
- 7.1.1.2 Hazyview (Hazyview) (Origin), Hazyview (Hazyview) (Destination) MPBRC000534(82011J82011J00042602)From Mkhuhlu to Hazyview.
- 7.1.1.2 Hazyview (Hazyview) (Origin), Hazyview (Hazyview) (Destination) MPBRC000535(82011J82011J00042603)From Mkhuhlu to Kruger National Park.
- 7.1.1.2 Hazyview (Hazyview) (Origin), Hazyview (Hazyview) (Destination) MPBRC000536(82011J82011J00042604)From Mkhuhlu to Madras A & B via Hoshane.
- 7.1.1.3 Hazyview (Hazyview) (Origin), Hazyview (Hazyview) (Destination) MPBRC000537(82011J82011J00042605)From Mkhuhlu to Liesborn.
- 7.1.1.3 Hazyview (Hazyview) (Origin), Johannesburg South (Destination) MPBRC000419(82011J11008Z10042376)From Hazyview to Johannesburg via Middelburg.
- 7.1.1.3 Hazyview (Hazyview) (Origin), Tembisa (Midrand/Rabie Ridge/Ivory Park) (Destination) -MPBRC000518(82011J1205LZ10042528)From Hazyview to Tembisa via Witbank.
- 7.1.1.3 Hazyview (Hazyview) (Origin), Germiston (Germiston) (Destination) MPBRC000519(82011J1205D010042529)From Hazyview to Germiston via Pretoria.
- 7.1.1.3 Hazyview (Hazyview) (Origin), Nelspruit (Nelspruit) (Destination) MPBRC000520(82011J8207RO00042530)From Hazyview to Nelspruit.
- 7.1.1.3 Hazyview (Hazyview) (Origin), White River (White River) (Destination) MPBRC000521(82011J8207RS00042531)From Hazyview to White River.
- 7.1.1.3 Hazyview (Hazyview) (Origin), Hazyview (Hazyview) (Destination) MPBRC000522(82011J82011J00042558)From Mkhuhlu to Ronalds.
- 7.1.1.3 Hazyview (Hazyview) (Origin), Belfast (Belfast) (Destination) MPBRC000523(82011J8201HO10042559)From Mkhuhlu to Belfast.
- 7.1.1.3 Hazyview (Hazyview) (Origin), Nelspruit (Nelspruit) (Destination) MPBRC000524(82011J8207RO00042561)From Mkhuhlu to Cork

- 7.1.1.3 Hazyview (Hazyview) (Origin), Hazyview (Hazyview) (Destination) MPBRC000526(82011J82011J00042588)From Mkhuhlu to Ximhungwe Area
- 7.1.1.4 Hazyview (Origin), Hazyview (Hazyview) (Destination) MPBRC000527(81007D82011J00042591)From Mkhuhlu to Metse.
- 7.1.1.4 Hazyview (Hazyview) (Origin), Hazyview (Hazyview) (Destination) MPBRC000528(82011J82011J00042593)From Mkhuhlu to Justicia.
- 7.1.1.4 Hazyview (Hazyview) (Origin), Hazyview (Hazyview) (Destination) MPBRC000529(82011J82011J00042594)From Mkhuhlu to Calcuta.
- 7.1.1.4 Hazyview (Hazyview) (Origin), Hazyview (Hazyview) (Destination) MPBRC000530(82011J82011J00042596)From Mkhuhlu to Lilidaile.
- 7.1.1.4 Hazyview (Hazyview) (Origin), Hazyview (Hazyview) (Destination) MPBRC000531(82011J82011J00042599)From Mkhuhlu to Huntington.
- 7.1.1.4 Hazyview (Hazyview) (Origin), Hazyview (Hazyview) (Destination) MPBRC000532(82011J82011J00042600)From Mkhuhlu to Summerset.
- 7.2.) Current List of Routes
- 7.2.1.) Minibus taxi-type service
- 7.2.1.1. Hazyview (Hazyview) (Origin), Johannesburg South (Destination) MPBRC000419(82011J11008Z10042376)From Hazyview to Johannesburg via Middelburg.
- 7.2.1.2. Hazyview (Hazyview) (Origin), Tembisa (Midrand/Rabie Ridge/Ivory Park) (Destination) -MPBRC000518(82011J1205LZ10042528)From Hazyview to Tembisa via Witbank.
- 7.2.1.3. Hazyview (Hazyview) (Origin), Germiston (Germiston) (Destination) MPBRC000519(82011J1205D010042529)From Hazyview to Germiston via Pretoria.
- 7.2.1.4. Hazyview (Hazyview) (Origin), Nelspruit (Nelspruit) (Destination) MPBRC000520(82011J8207RO00042530)From Hazyview to Nelspruit.
- 7.2.1.5. Hazyview (Hazyview) (Origin), White River (White River) (Destination) MPBRC000521(82011J8207RS00042531)From Hazyview to White River.
- 7.2.1.6. Hazyview (Hazyview) (Origin), Hazyview (Hazyview) (Destination) MPBRC000522(82011J82011J00042558)From Mkhuhlu to Ronalds.
- 7.2.1.7. Hazyview (Hazyview) (Origin), Belfast (Belfast) (Destination) MPBRC000523(82011J8201HO10042559)From Mkhuhlu to Belfast.
- 7.2.1.8. Hazyview (Hazyview) (Origin), Nelspruit (Nelspruit) (Destination) MPBRC000524(82011J8207RO00042561)From Mkhuhlu to Cork
- 7.2.1.9. Hazyview (Hazyview) (Origin), Hazyview (Hazyview) (Destination) MPBRC000526(82011J82011J00042588)From Mkhuhlu to Ximhungwe Area
- 7.2.1.1 Hazyview (Origin), Hazyview (Hazyview) (Destination) MPBRC000527(81007D82011J00042591)From Mkhuhlu to Metse.
- 7.2.1.1 Hazyview (Hazyview) (Origin), Hazyview (Hazyview) (Destination) MPBRC000528(82011J82011J00042593)From Mkhuhlu to Justicia.
- 7.2.1.1 Hazyview (Hazyview) (Origin), Hazyview (Hazyview) (Destination) MPBRC000529(82011J82011J00042594)From Mkhuhlu to Calcuta.
- 7.2.1.1 Hazyview (Hazyview) (Origin), Hazyview (Hazyview) (Destination) MPBRC000530(82011J82011J00042596)From Mkhuhlu to Lilidaile.
- 7.2.1.1 Hazyview (Hazyview) (Origin), Hazyview (Hazyview) (Destination) MPBRC000531(82011J82011J00042599)From Mkhuhlu to Huntington.
- 7.2.1.1 Hazyview (Hazyview) (Origin), Hazyview (Hazyview) (Destination) MPBRC000532(82011J82011J00042600)From Mkhuhlu to Summerset.

7.2.1.1	Hazyview (Origin), Hazyview (Hazyview) (Destination) - Metse.	MPBRC000527(81007D82011J00042591)From Mkhuhlu to	
7.2.1.1	Hazyview (Hazyview) (Origin), Hazyview (Hazyview) (D Mkhuhlu to Justicia.	estination) - MPBRC000528(82011J82011J00042593)From	
7.2.1.1	Hazyview (Hazyview) (Origin), Hazyview (Hazyview) (D Mkhuhlu to Calcuta.	estination) - MPBRC000529(82011J82011J00042594)From	
7.2.1. 1	Hazyview (Hazyview) (Origin), Hazyview (Hazyview) (D Mkhuhlu to Lilidaile.	estination) - MPBRC000530(82011J82011J00042596)From	
7.2.1.1	Hazyview (Hazyview) (Origin), Hazyview (Hazyview) (D Mkhuhlu to Huntington.	estination) - MPBRC000531(82011J82011J00042599)From	
7.2.1.1	Hazyview (Hazyview) (Origin), Hazyview (Hazyview) (D Mkhuhlu to Summerset.	estination) - MPBRC000532(82011J82011J00042600)From	
7.2.1.1	Hazyview (Hazyview) (Origin), Hazyview (Hazyview) (D Mkhuhlu to Malamola.	estination) - MPBRC000533(82011J82011J00042601)From	
7.2.1.1	Hazyview (Hazyview) (Origin), Hazyview (Hazyview) (D Mkhuhlu to Hazyview.	estination) - MPBRC000534(82011J82011J00042602)From	
7.2.1.1	Hazyview (Hazyview) (Origin), Hazyview (Hazyview) (D Mkhuhlu to Kruger National Park.	estination) - MPBRC000535(82011J82011J00042603)From	
7.2.1.1	Hazyview (Hazyview) (Origin), Hazyview (Hazyview) (D Mkhuhlu to Madras A & B via Hoshane.	estination) - MPBRC000536(82011J82011J00042604)From	
7.2.1.2	Hazyview (Hazyview) (Origin), Hazyview (Hazyview) (Destination) - MPBRC000537(82011J82011J00042605)From Mkhuhlu to Liesborn.		
7.2.1.2	Mkhuhlu (Bushbuckridge Rural) (Origin), White River (Destination) - MPBRC00169(8209B18100MN10130071)Mkhuhlu to White River		
7.2.1.2	Mkhuhlu (Bushbuckridge Rural) (Origin), Nelspruit (Des to Nelspruit	tination) - MPBRC00164(8209B18100F310125615)From Mkhuhlu	
1) AOMPPB1195295 2) E. SIBIYA 6501105430087		3) P O BOX 1406, SHIMUNGWE, SHIMUNGWE, 1281 MKHUHLU TAXI ASSOCIATION	
4) not a	vailable New OL	5) 1 x 14 (Seating)	
6)		Gazette Number: 6 Dec 2018 (06 Dec 2018)	

7.1.) Proposed List of Routes

7.1.1.) Minibus taxi-type service

7.1.1.1. Hazyview (Hazyview) (Origin), White River (White River) (Destination) - MPBRC000521A(82011J8207RS00234589)From Hazyview to White River and back

- 7.1.1.2. Hazyview (Hazyview) (Origin), Nelspruit (Nelspruit) (Destination) MPBRC000520A(82011J8207RO00234593)From Hazyview to Nelspruit and back
- 7.1.1.3. Hazyview (Hazyview) (Origin), Johannesburg CBD (Central Region) (Destination) -MPBRC000419A(82011J1205GJ10234595)From Hazyview to Johannesburg through Middelburg and back
- 7.1.1.4. Hazyview (Hazyview) (Origin), Germiston (Germiston) (Destination) MPBRC000519A(82011J1205C410234598)From Hazyview to Germiston through Pretoria and back
- 7.1.1.5. Hazyview (Hazyview) (Origin), Tembisa (Midrand/Rabie Ridge/Ivory Park) (Destination) -MPBRC000518A(82011J1205LZ10234600)From Hazyview to Tembisa through Witbank and back
- 7.1.1.6. Hazyview (Hazyview) (Origin), Hazyview (Hazyview) (Destination) MPBRC000534A(82011J82011J00234580)From Mkhuhlu to Hazyview and back
- 7.1.1.7. Hazyview (Hazyview) (Origin), Nelspruit (Nelspruit) (Destination) MPBRC00164A(82011J8207RO00234581)From Mkhuhlu to Nelspruit and back

- 7.1.1.8. Mkhuhlu (Bushbuckridge Rural) (Origin), White River (White River) (Destination) -MPBRC00169A(8209B18207RS10234583)From Mkhuhlu to White River and back
- 7.1.1.9. Mkhuhlu (Bushbuckridge Rural) (Origin), Cork (Bushbuckridge Rural) (Destination) -MPBRC000524A(8209B18209B500234586)From Mkhuhlu to Cork and back
- 7.1.1.1 Mkhuhlu (Bushbuckridge Rural) (Origin), Madras (Bushbuckridge Rural) (Destination) -MPBRC000536A(8209B182011T00234605)From Mkhuhlu to Madras A&B through Hoshane and back
- 7.1.1.1 Mkhuhlu (Bushbuckridge Rural) (Origin), Kruger National Park (Kruger Park) (Destination) -MPBRC000535A(8209B182012810234608)From Mkhuhlu to Kruger National Park and back
- 7.1.1.1 Mkhuhlu (Bushbuckridge Rural) (Origin), Ronald See (Bushbuckridge Rural) (Destination) -MPBRC000522A(8209B18209B600234611)From Mkhuhlu to Ronalds and back
- 7.1.1.1 Mkhuhlu (Bushbuckridge Rural) (Origin), Hazyview (Hazyview) (Destination) -MPBRC000526A(8209B182011J10234612)From Mkhuhlu to Ximhungwe Area and back
- 7.1.1.1 Mkhuhlu (Bushbuckridge Rural) (Origin), Belfast (Belfast) (Destination) -MPBRC000523A(8209B18201HO10234634)From Mkhuhlu to Belfast and back
- 7.1.1.1 Mkhuhlu (Bushbuckridge Rural) (Origin), Hazyview (Hazyview) (Destination) -MPBRC000532A(8209B182011J10234637)From Mkhuhlu to Summerset and back
- 7.1.1.1 Mkhuhlu (Bushbuckridge Rural) (Origin), Lillydale (Bushbuckridge Rural) (Destination) -MPBRC000530A(8209B18209BN00234651)From Mkhuhlu to Lillydale and back
- 7.1.1.1 Mkhuhlu (Bushbuckridge Rural) (Origin), Hazyview (Hazyview) (Destination) -MPBRC000527A(8209B182011J10234652)From Mkhuhlu to Metse and back
- 7.1.1.1 Mkhuhlu (Bushbuckridge Rural) (Origin), Hazyview (Hazyview) (Destination) -MPBRC000529A(8209B182011J10234655)From Mkhuhlu to Calcuta and back
- 7.1.1.1 Mkhuhlu (Bushbuckridge Rural) (Origin), Hazyview (Hazyview) (Destination) -MPBRC000533A(8209B182011J10234657)From Mkhuhlu to Malamola and back
- 7.1.1.2 Mkhuhlu (Bushbuckridge Rural) (Origin), Hazyview (Hazyview) (Destination) -MPBRC000537A(8209B182011J10234659)From Mkhuhlu to Liesborn and back
- 7.1.1.2 Mkhuhlu (Bushbuckridge Rural) (Origin), Hazyview (Hazyview) (Destination) -MPBRC000528A(8209B182011J10234661)From Mkhuhlu to Justicia and back
- 7.1.1.2 Mkhuhlu (Bushbuckridge Rural) (Origin), Hazyview (Hazyview) (Destination) -MPBRC000531A(8209B182011J10234670)From Mkhuhlu to Huntington and back
- 7.1.1.2 Hazyview (Origin), Madras (Bushbuckridge Rural) (Destination) MPBRC0005900(11007D12011T10301127)From Hazyview Taxi Rank to Madras and back Route Description:From Hazyview Taxi Rank turn right and proceed turn left to Goromane bridge, proceed to Madras A,B,C offload and load along the route and return back the same route

	1) AOMPPB11	195299 2) H G NGOBENI 870803544308	3) P O BOX 1116, BUSHBUCKRIDGE, BUSHBUCKRIDGE, 1280 Bushbuckridge Taxi Association
	4) LMPPB158	291 Transfer of OL	5) 1 x 15 (Seating)
	6)		Gazette Number: 6 Dec 2018 (06 Dec 2018)
7.1.) Proposed List of Routes 7.1.1.) Minibus taxi-type service			
7.1.1.1. Bushbuckridge (Bushbuckridge Rural) (Origin), Acornhoek (Bushbuckridge Rural) (Destination) - Brclp010010(520AMP5209C100049042)ROUTE 1			
FORWARD JOURNEY			
	FROM BUSHBUCKRIDGE TAXI RANK, DISTRICT BOHLABELA TO ACORNHOEK TAXI RANK VIA: BUSHBUCKRIDGE LOADING, R40 ROAD, SOFIA, ROLLE CROSS OFFLOADING, DWARSLOOP LOADING AND		

29

7.2.1.1 Hazyview (Hazyview) (Origin), Hazyview (Hazyview) (Destination) - MPBRC000522(82011J82011J00042558)From

7.2.1.1 Hazyview (Hazyview) (Origin), Belfast (Belfast) (Destination) - MPBRC000523(82011J8201HO10042559)From Mkhuhlu

Mkhuhlu to Ronalds.

1.4.1.1	to Belfast.		
7.2.1.1	.1 Hazyview (Hazyview) (Origin), Nelspruit (Nelspruit) (Destination) - MPBRC000524(82011J8207RO00042561)From Mkhuhlu to Cork		
7.2.1.1	1.1 Hazyview (Hazyview) (Origin), Hazyview (Hazyview) (Destination) - MPBRC000526(82011J82011J00042588)From Mkhuhlu to Ximhungwe Area		
7.2.1.2	Hazyview (Hazyview) (Origin), Hazyview (Hazyview) (D Mkhuhlu to Liesborn.	estination) - MPBRC000537(82011J82011J00042605)From	
7.2.1.2	.2 Mkhuhlu (Bushbuckridge Rural) (Origin), White River (Destination) - MPBRC00169(8209B18100MN10130071)Mkhuhlu to White River		
7.2.1.2	2.1.2 Mkhuhlu (Bushbuckridge Rural) (Origin), Nelspruit (Destination) - MPBRC00164(8209B18100F310125615)From Mkhuhlu to Nelspruit		
1) AOM	PPB1203893 2) V E MATHEBULA 6510305259089	3) 6589 LOREN STREET, BENONI, EKURHULENI, 1852 MKHUHLU TAXI ASSOCIATION	
	PB165809 Amendment of Route	5) 1 x 15 (Seating)	
6)		Gazette Number: 11Apr 2019 (11 Apr 2019)	
	oposed List of Routes Minibus taxi-type service		
<i>1</i> .1.1.1.	to Nelspruit	tination) - MPBRC00164(8209B18100F310125615)From Mkhuhlu	
7.1.1.2.	.2. Mkhuhlu (Bushbuckridge Rural) (Origin), White River (Destination) - MPBRC00169(8209B18100MN10130071)Mkhuhlu to White River		
7.1.1.3.	.1.3. Mkhuhlu (Bushbuckridge Rural) (Origin), Madras (Bushbuckridge Rural) (Destination) - MPBRC000536A(8209B182011T00234605)From Mkhuhlu to Madras A&B through Hoshane and back		
7.1.1.4.	.4. Mkhuhlu (Bushbuckridge Rural) (Origin), Kruger National Park (Kruger Park) (Destination) - MPBRC000535A(8209B182012810234608)From Mkhuhlu to Kruger National Park and back		
7.1.1.5.	I.5. Mkhuhlu (Bushbuckridge Rural) (Origin), Ronald See (Bushbuckridge Rural) (Destination) - MPBRC000522A(8209B18209B600234611)From Mkhuhlu to Ronalds and back		
7.1.1.6.	7.1.1.6. Mkhuhlu (Bushbuckridge Rural) (Origin), Hazyview (Hazyview) (Destination) - MPBRC000526A(8209B182011J10234612)From Mkhuhlu to Ximhungwe Area and back		
7.1.1.7.	 Mkhuhlu (Bushbuckridge Rural) (Origin), Belfast (Belfast) (Destination) - MPBRC000523A(8209B18201HO10234634)From Mkhuhlu to Belfast and back 		
7.1.1.8.	.1.1.8. Mkhuhlu (Bushbuckridge Rural) (Origin), Hazyview (Hazyview) (Destination) - MPBRC000532A(8209B182011J10234637)From Mkhuhlu to Summerset and back		
7.1.1.9.	1.1.9. Mkhuhlu (Bushbuckridge Rural) (Origin), Lillydale (Bushbuckridge Rural) (Destination) - MPBRC000530A(8209B18209BN00234651)From Mkhuhlu to Lillydale and back		
7.1.1.1	1.1.1 Mkhuhlu (Bushbuckridge Rural) (Origin), Hazyview (Hazyview) (Destination) - MPBRC000527A(8209B182011J10234652)From Mkhuhlu to Metse and back		
7.1.1.1 Mkhuhlu (Bushbuckridge Rural) (Origin), Hazyview (Hazyview) (Destination) - MPBRC000529A(8209B182011J10234655)From Mkhuhlu to Calcuta and back			
7.1.1.1	Mkhuhlu (Bushbuckridge Rural) (Origin), Hazyview (Haz MPBRC000533A(8209B182011,110234657)From Mkhul		

- MPBRC000533A(8209B182011J10234657)From Mkhuhlu to Malamola and back
- 7.1.1.1 Mkhuhlu (Bushbuckridge Rural) (Origin), Hazyview (Hazyview) (Destination) -MPBRC000537A(8209B182011J10234659)From Mkhuhlu to Liesborn and back

- 7.1.1.1 Mkhuhlu (Bushbuckridge Rural) (Origin), Hazyview (Hazyview) (Destination) -MPBRC000528A(8209B182011J10234661)From Mkhuhlu to Justicia and back
- 7.1.1.1 Mkhuhlu (Bushbuckridge Rural) (Origin), Hazyview (Hazyview) (Destination) -MPBRC000531A(8209B182011J10234670)From Mkhuhlu to Huntington and back
- 7.1.1.1 Mkhuhlu (Bushbuckridge Rural) (Origin), White River (White River) (Destination) -MPBRC00169A(8209B18207RS10234583)From Mkhuhlu to White River and back
- 7.1.1.1 Mkhuhlu (Bushbuckridge Rural) (Origin), Cork (Bushbuckridge Rural) (Destination) -MPBRC000524A(8209B18209B500234586)From Mkhuhlu to Cork and back
- 7.1.1.1 Hazyview (Hazyview) (Origin), Johannesburg CBD (Central Region) (Destination) -MPBRC000419A(82011J1205GJ10234595)From Hazyview to Johannesburg through Middelburg and back
- 7.1.1.1 Hazyview (Hazyview) (Origin), Germiston (Germiston) (Destination) MPBRC000519A(82011J1205C410234598)From Hazyview to Germiston through Pretoria and back
- 7.1.1.2 Hazyview (Hazyview) (Origin), Tembisa (Midrand/Rabie Ridge/Ivory Park) (Destination) -MPBRC000518A(82011J1205LZ10234600)From Hazyview to Tembisa through Witbank and back
- 7.1.1.2 Hazyview (Hazyview) (Origin), White River (White River) (Destination) MPBRC000521A(82011J8207RS00234589)From Hazyview to White River and back
- 7.1.1.2 Hazyview (Hazyview) (Origin), Nelspruit (Nelspruit) (Destination) MPBRC000520A(82011J8207RO00234593)From Hazyview to Nelspruit and back
- 7.1.1.2 Hazyview (Origin), Madras (Bushbuckridge Rural) (Destination) MPBRC0005900(11007D12011T10301127)From Hazyview Taxi Rank to Madras and back Route Description:From Hazyview Taxi Rank turn right and proceed turn left to Goromane bridge, proceed to Madras A,B,C offload and load along the route and return back the same route
- 7.1.1.2 Hazyview (Hazyview) (Origin), Hazyview (Hazyview) (Destination) MPBRC000534A(82011J82011J00234580)From Mkhuhlu to Hazyview and back
- 7.1.1.2 Hazyview (Hazyview) (Origin), Nelspruit (Nelspruit) (Destination) MPBRC00164A(82011J8207RO00234581)From Mkhuhlu to Nelspruit and back
- 7.1.1.2 Hazyview (Hazyview) (Origin), Hazyview (Hazyview) (Destination) MPBRC000536(82011J82011J00042604)From Mkhuhlu to Madras A & B via Hoshane.
- 7.1.1.2 Hazyview (Hazyview) (Origin), Hazyview (Hazyview) (Destination) MPBRC000537(82011J82011J00042605)From Mkhuhlu to Liesborn.
- 7.1.1.2 Hazyview (Hazyview) (Origin), Hazyview (Hazyview) (Destination) MPBRC000526(82011J82011J00042588)From Mkhuhlu to Ximhungwe Area
- 7.1.1.2 Hazyview (Hazyview) (Origin), Nelspruit (Nelspruit) (Destination) MPBRC000524(82011J8207RO00042561)From Mkhuhlu to Cork
- 7.1.1.3 Hazyview (Hazyview) (Origin), Belfast (Belfast) (Destination) MPBRC000523(82011J8201HO10042559)From Mkhuhlu to Belfast.
- 7.1.1.3 Hazyview (Hazyview) (Origin), White River (White River) (Destination) MPBRC000521(82011J8207RS00042531)From Hazyview to White River.
- 7.1.1.3 Hazyview (Hazyview) (Origin), Hazyview (Hazyview) (Destination) MPBRC000522(82011J82011J00042558)From Mkhuhlu to Ronalds.
- 7.1.1.3 Hazyview (Hazyview) (Origin), Germiston (Germiston) (Destination) MPBRC000519(82011J1205D010042529)From Hazyview to Germiston via Pretoria.
- 7.1.1.3 Hazyview (Hazyview) (Origin), Nelspruit (Nelspruit) (Destination) MPBRC000520(82011J8207RO00042530)From Hazyview to Nelspruit.
- 7.1.1.3 Hazyview (Hazyview) (Origin), Johannesburg South (Destination) MPBRC000419(82011J11008Z10042376)From Hazyview to Johannesburg via Middelburg.
- 7.1.1.3 Hazyview (Hazyview) (Origin), Tembisa (Midrand/Rabie Ridge/Ivory Park) (Destination) -

MPBRC000518(82011J1205LZ10042528)From Hazyview to Tembisa via Witbank.

- 7.1.1.3 Hazyview (Origin), Hazyview (Hazyview) (Destination) MPBRC000527(81007D82011J00042591)From Mkhuhlu to Metse.
- 7.1.1.3 Hazyview (Hazyview) (Origin), Hazyview (Hazyview) (Destination) MPBRC000528(82011J82011J00042593)From Mkhuhlu to Justicia.
- 7.1.1.3 Hazyview (Hazyview) (Origin), Hazyview (Hazyview) (Destination) MPBRC000529(82011J82011J00042594)From Mkhuhlu to Calcuta.
- 7.1.1.4 Hazyview (Hazyview) (Origin), Hazyview (Hazyview) (Destination) MPBRC000530(82011J82011J00042596)From Mkhuhlu to Lilidaile.
- 7.1.1.4 Hazyview (Hazyview) (Origin), Hazyview (Hazyview) (Destination) MPBRC000531(82011J82011J00042599)From Mkhuhlu to Huntington.
- 7.1.1.4 Hazyview (Hazyview) (Origin), Hazyview (Hazyview) (Destination) MPBRC000532(82011J82011J00042600)From Mkhuhlu to Summerset.
- 7.1.1.4 Hazyview (Hazyview) (Origin), Hazyview (Hazyview) (Destination) MPBRC000533(82011J82011J00042601)From Mkhuhlu to Malamola.
- 7.1.1.4 Hazyview (Hazyview) (Origin), Hazyview (Hazyview) (Destination) MPBRC000535(82011J82011J00042603)From Mkhuhlu to Kruger National Park.
- 7.1.1.4 Hazyview (Hazyview) (Origin), Hazyview (Hazyview) (Destination) MPBRC000534(82011J82011J00042602)From Mkhuhlu to Hazyview.
- 7.2.) Current List of Routes
- 7.2.1.) Minibus taxi-type service
- 7.2.1.1. Hazyview (Hazyview) (Origin), Hazyview (Hazyview) (Destination) MPBRC000522(82011J82011J00042558)From Mkhuhlu to Ronalds.
- 7.2.1.2. Hazyview (Hazyview) (Origin), Belfast (Belfast) (Destination) MPBRC000523(82011J8201HO10042559)From Mkhuhlu to Belfast.
- 7.2.1.3. Hazyview (Hazyview) (Origin), Nelspruit (Nelspruit) (Destination) MPBRC000524(82011J8207RO00042561)From Mkhuhlu to Cork
- 7.2.1.4. Hazyview (Hazyview) (Origin), Hazyview (Hazyview) (Destination) MPBRC000526(82011J82011J00042588)From Mkhuhlu to Ximhungwe Area
- 7.2.1.5. Hazyview (Origin), Hazyview (Hazyview) (Destination) MPBRC000527(81007D82011J00042591)From Mkhuhlu to Metse.
- 7.2.1.6. Hazyview (Hazyview) (Origin), Hazyview (Hazyview) (Destination) MPBRC000528(82011J82011J00042593)From Mkhuhlu to Justicia.
- 7.2.1.7. Hazyview (Hazyview) (Origin), Hazyview (Hazyview) (Destination) MPBRC000529(82011J82011J00042594)From Mkhuhlu to Calcuta.
- 7.2.1.8. Hazyview (Hazyview) (Origin), Hazyview (Hazyview) (Destination) MPBRC000530(82011J82011J00042596)From Mkhuhlu to Lilidaile.
- 7.2.1.9. Hazyview (Hazyview) (Origin), Hazyview (Hazyview) (Destination) MPBRC000531(82011J82011J00042599)From Mkhuhlu to Huntington.
- 7.2.1.1 Hazyview (Hazyview) (Origin), Hazyview (Hazyview) (Destination) MPBRC000532(82011J82011J00042600)From Mkhuhlu to Summerset.
- 7.2.1.1 Hazyview (Hazyview) (Origin), Hazyview (Hazyview) (Destination) MPBRC000533(82011J82011J00042601)From Mkhuhlu to Malamola.
- 7.2.1.1 Hazyview (Hazyview) (Origin), Hazyview (Hazyview) (Destination) MPBRC000534(82011J82011J00042602)From Mkhuhlu to Hazyview.

- 7.2.1.1 Hazyview (Hazyview) (Origin), Hazyview (Hazyview) (Destination) MPBRC000535(82011J82011J00042603)From Mkhuhlu to Kruger National Park.
- 7.2.1.1 Hazyview (Hazyview) (Origin), Hazyview (Hazyview) (Destination) MPBRC000536(82011J82011J00042604)From Mkhuhlu to Madras A & B via Hoshane.
- 7.2.1.1 Hazyview (Hazyview) (Origin), Hazyview (Hazyview) (Destination) MPBRC000537(82011J82011J00042605)From Mkhuhlu to Liesborn.
- 7.2.1.1 Hazyview (Hazyview) (Origin), Nelspruit (Nelspruit) (Destination) MPBRC000520(82011J8207RO00042530)From Hazyview to Nelspruit.
- 7.2.1.1 Hazyview (Hazyview) (Origin), White River (White River) (Destination) MPBRC000521(82011J8207RS00042531)From Hazyview to White River.
- 7.2.1.1 Hazyview (Hazyview) (Origin), Tembisa (Midrand/Rabie Ridge/Ivory Park) (Destination) -MPBRC000518(82011J1205LZ10042528)From Hazyview to Tembisa via Witbank.
- 7.2.1.1 Hazyview (Hazyview) (Origin), Germiston (Germiston) (Destination) MPBRC000519(82011J1205D010042529)From Hazyview to Germiston via Pretoria.
- 7.2.1.2 Hazyview (Hazyview) (Origin), Johannesburg South (Destination) MPBRC000419(82011J11008Z10042376)From Hazyview to Johannesburg via Middelburg.
- 7.2.1.2 Mkhuhlu (Bushbuckridge Rural) (Origin), Nelspruit (Destination) MPBRC00164(8209B18100F310125615)From Mkhuhlu to Nelspruit
- 7.2.1.2 Mkhuhlu (Bushbuckridge Rural) (Origin), White River (Destination) MPBRC00169(8209B18100MN10130071)Mkhuhlu to White River

1) AOMPPB1203933 2) M MAKHANYA 5704295273082	3) P O BOX 167, CLEWER, WITBANK, 1039 LOCAL TAXI ASSOCIATION
4) not available New OL 6)	5) 1 x 15 (Seating) Gazette Number: 11Apr 2019 (11 Apr 2019)

- 7.1.) Proposed List of Routes
- 7.1.1.) Minibus taxi-type service
- 7.1.1.1. Witbank (Origin), Witbank (Witbank) (Destination) MPBRC000265(8100MX8203FF00042134)SCHOONGESIG TO TOWN AND RETURN.
- 7.1.1.2. Witbank (Witbank) (Origin), Schoongezicht (Witbank) (Destination) MPBRC000266A(1203FF1203ES00285518)From Witbank to Schoongezicht and back
- 7.1.1.3. Witbank (Witbank) (Origin), Blancheville (Witbank) (Destination) MPBRC000279A(1203FF1203FG00285633)From Witbank to Blanchville and back
- 7.1.1.4. Witbank (Witbank) (Origin), Witbank (Witbank) (Destination) MPBRC000270A(1203FF1203FF00285745)From Witbank to Coronation and back
- 7.1.1.5. Witbank (Witbank) (Origin), Ferrobank (Witbank) (Destination) MPBRC000278A(1203FF1203EV00285746)From Witbank to Ferrobank and back
- 7.1.1.6. Witbank (Witbank) (Origin), Highveld Park (Witbank) (Destination) MPBRC000273A(1203FF1203FI00285796)From Witbank to Highveld Steel and Balmoral and back
- 7.1.1.7. Witbank (Witbank) (Origin), Klarinet (Witbank) (Destination) MPBRC000271A(1203FF1203F000285797)From Witbank to Klarinet and back
- 7.1.1.8. Witbank (Witbank) (Origin), Vosman Informal (Witbank) (Destination) MPBRC000272A(1203FF1201DS00285517)From Witbank to Vosman and back
- 7.1.1.9. Witbank (Origin), Witbank (Destination) MPBRC00061Aa(1100MX1100MX00300300)From Witbank to Thushanang Hospital and back
- 7.1.1.1 Witbank (Witbank) (Origin), Klipspruit (Witbank) (Destination) MPBRC000276A(1203FF1209VN00285818)From Witbank to Klipfontein and back

FORWARD JOURNEY

FROM ACORNHOEK TAXI RANK, DISTRICT BOHLABELA TO HOEDSPRUIT AND TZANEEN VIA: ACORNHOEK TAXI RANK LOADING, KLASERIE NO LOADING AND OFF-LOADING, DRAKENSIG OFFLOADING AND LOADING, HAPPYLANDS LOADING AND OFF-LOADING, PHARMA LOADING AND OFFLOADING, KA-SHORTIE LOADING AND OFFLOADING, BAVARIA LOADING AND OFFLOADING, ESSEX, GAS GARAGE LOADING AND OFF-LOADING, NEWKU LOADING AND OFFLOADING, POLICE STATION NO LOADING AND OFFLOADING, R540 ROAD, KAMAPA LOADING AND OFFLOADING, BEDFORD LOADING AND OFFLOADING, MORIA FOOD NO LOADING AND OFF-LOADING, SNAKE PARK NO LOADING AND OFF-LOADING, BLYDE GARAGE LOADING AND OFF-LOADING, BLYDE RIVER NO LOADING AND OFF-LOADING, VIALIA, CHASTEER, FAUR CAP, SWADINI, MOHOLOHOLO GAME LODGE LOADING AND OFF-LOADING, SCORTIA LOADING AND OFFLOADING, KLASERIE NO LOADING AND OFFLOADING, RICHMOND NO LOADING AND OFF-LOADING, NEW HOUSE, THE OAKS OFF-LOADING AND NO LOADING, PUDUBUDU HOTEL OFF-LOADING NO LOADING, , BURGERSDORP, LENYENYE MHLABA CROSS OFF-LOADING NO LOADING, BINDZULANI OFF-LOADING, NO LOADING, TZANEEN PICK 'N PAY TAXI RANK (TZANEEN MALL).

RETURN JOURNEY: VIA THE SAME ROUTE IN REVERSE

7.1.1.1 Acornhoek (Bushbuckridge Rural) (Origin), RDP (Bushbuckridge Rural) (Destination) -Brclp010025(5209C1520AN400049065)ROUTE 19 FORWARD JOURNEY

FROM ACORNHOEK TAXI RANK, DISTRICT BOHLABELA TO RDP VIA: ACORNHOEK TOTAL GARAGE LOADING AND NO OFFLOADING, MAIN STREET, TINTSWALO HOSPITAL CROSS, SHOOHIANA LOADING NO OFFLOADING, CHABELAGAZA LOADING NO OFFLOADING, MATHEBULA TAVERN LOADING NO OFFLOADING, SECTION ONE RDP FIRST STOP LOADING NO OFFLOADING, RETURN BACK TO TOTAL GARAGE ACORNHOEK. RETURN JOURNEY: VIA THE SAME ROUTE IN REVERSE

7.1.1.1 Acornhoek (Bushbuckridge Rural) (Origin), Rooiboklaagte (Bushbuckridge Rural) (Destination) -Brclp010026(5209C15209AX00049070)ROUTE 20 FORWARD JOURNEY:

FROM ACORNHOEK TAXI RANK, DISTRICT BOHLABELA TO ROOIBOKLAAGTE VIA: ACORNHOEK TAXI RANK LOADING, FLACK CITY LOADING NO OFFLOADING, ZCC C ENTRE NO LOADING OFFLOADING, CHAMPAIGN CROSS LOADING AND OFFLOADING, TURN RIGHT, MOGAKANE CAFÉ OFFLOADING AND LOADING, MOHLOLO CAFÉ LOADING AND OFFLOADING, ROMA CHURCH LOADING AND OFFLOADING, 510 M LOADING AND OFFLOADING, TURN RIGHT, SHABANGU STORE LOADING AND OFFLOADING, SITLHAKABI SCHOOL LOADING AND OFFLOADING, SWEU SCHOOL LOADING AND OFFLOADING, SHABANGU STOP LOADING AND OFFLOADING MTHOMBENI

RETURN JOURNEY: VIA THE SAME ROUTE IN RETURN

7.1.1.1 Acornhoek (Bushbuckridge Rural) (Origin), Lydenburg (Lydenburg) (Destination) -Brclp010022(5209C18200XJ10049150)ROUTE 13 FORWARD JOURNEY

OFFLOADING AND LOADING AND RETURN BACK TO ACORNHOEK.

FROM ACORNHOEK TAXI RANK, DISTRICT BOHLABELA TO LYDENBURG VIA: ACORNHOEK TAXI RANK LOADING, KLASERIE,BEDFORD, MOREA FOOD STORE, SNAKE PARK, BLYDE RIVER, THE OAKS CROSS, TSHWIENYANE, STRYDOM TUNNEL, LEBOWENG, MATIBIDI, CROSS, BURGERSFORT CROSS, ORIGHSTAD TO LYDENBURG.

RETURN JOURNEY: VIA THE SAME ROUTE IN REVERSE

SUBJECT TO THE CONDITION THAT NO LOADING AND OFF-LOADING BETWEEN ACORNHOEK AND LYDENBURG.

1) AOMPPB120535	3 2) D I MAPHANGA 7606155364083	3) STAND NO ; 57, SHABALALA TRUST, HAZYVIEW, 1242 MKHUHLU TAXI ASSOCIATION
4) LMPPB169806 6)	Amendment of Route	5) 1 x 14 (Seating) Gazette Number: 26APR19 (26 Apr 2019)

7.1.) Proposed List of Routes

7.1.1.) Minibus taxi-type service

7.1.1.1.	Mkhuhlu (Bushbuckridge Rural) (Origin), Nelspruit (Destination) - MPBRC00164(8209B18100F310125615)From Mkhuhlu to Nelspruit
7.1.1.2.	Mkhuhlu (Bushbuckridge Rural) (Origin), White River (Destination) - MPBRC00169(8209B18100MN10130071)Mkhuhlu to White River
7.1.1.3.	Mkhuhlu (Bushbuckridge Rural) (Origin), Madras (Bushbuckridge Rural) (Destination) - MPBRC000536A(8209B182011T00234605)From Mkhuhlu to Madras A&B through Hoshane and back
7.1.1.4.	Mkhuhlu (Bushbuckridge Rural) (Origin), Kruger National Park (Kruger Park) (Destination) - MPBRC000535A(8209B182012810234608)From Mkhuhlu to Kruger National Park and back
7.1.1.5.	Mkhuhlu (Bushbuckridge Rural) (Origin), Ronald See (Bushbuckridge Rural) (Destination) - MPBRC000522A(8209B18209B600234611)From Mkhuhlu to Ronalds and back
7.1.1.6.	Mkhuhlu (Bushbuckridge Rural) (Origin), Hazyview (Hazyview) (Destination) - MPBRC000526A(8209B182011J10234612)From Mkhuhlu to Ximhungwe Area and back
7.1.1.7.	Mkhuhlu (Bushbuckridge Rural) (Origin), Belfast (Belfast) (Destination) - MPBRC000523A(8209B18201HO10234634)From Mkhuhlu to Belfast and back
7.1.1.8.	Mkhuhlu (Bushbuckridge Rural) (Origin), Hazyview (Hazyview) (Destination) - MPBRC000532A(8209B182011J10234637)From Mkhuhlu to Summerset and back
7.1.1.9.	Mkhuhlu (Bushbuckridge Rural) (Origin), Lillydale (Bushbuckridge Rural) (Destination) - MPBRC000530A(8209B18209BN00234651)From Mkhuhlu to Lillydale and back
7.1.1.1	Mkhuhlu (Bushbuckridge Rural) (Origin), Hazyview (Hazyview) (Destination) - MPBRC000527A(8209B182011J10234652)From Mkhuhlu to Metse and back
7.1.1.1	Mkhuhlu (Bushbuckridge Rural) (Origin), Hazyview (Hazyview) (Destination) - MPBRC000529A(8209B182011J10234655)From Mkhuhlu to Calcuta and back
7.1.1.1	Mkhuhlu (Bushbuckridge Rural) (Origin), Hazyview (Hazyview) (Destination) - MPBRC000533A(8209B182011J10234657)From Mkhuhlu to Malamola and back
7.1.1.1	Mkhuhlu (Bushbuckridge Rural) (Origin), Hazyview (Hazyview) (Destination) - MPBRC000537A(8209B182011J10234659)From Mkhuhlu to Liesborn and back
7.1.1.1	Mkhuhlu (Bushbuckridge Rural) (Origin), Hazyview (Hazyview) (Destination) - MPBRC000528A(8209B182011J10234661)From Mkhuhlu to Justicia and back
7.1.1.1	Mkhuhlu (Bushbuckridge Rural) (Origin), Hazyview (Hazyview) (Destination) - MPBRC000531A(8209B182011J10234670)From Mkhuhlu to Huntington and back
7.1.1.1	Mkhuhlu (Bushbuckridge Rural) (Origin), White River (White River) (Destination) - MPBRC00169A(8209B18207RS10234583)From Mkhuhlu to White River and back
7.1.1.1	Mkhuhlu (Bushbuckridge Rural) (Origin), Cork (Bushbuckridge Rural) (Destination) - MPBRC000524A(8209B18209B500234586)From Mkhuhlu to Cork and back
7.1.1.1	Hazyview (Origin), Madras (Bushbuckridge Rural) (Destination) - MPBRC0005900(11007D12011T10301127)From Hazyview Taxi Rank to Madras and back Route Description:From Hazyview Taxi Rank turn right and proceed turn left to Goromane bridge, proceed to Madras A,B,C offload and load along the route and return back the same route
7.1.1.1	Hazyview (Hazyview) (Origin), Hazyview (Hazyview) (Destination) - MPBRC000534A(82011J82011J00234580)From Mkhuhlu to Hazyview and back
7.1.1.2	Hazyview (Hazyview) (Origin), Nelspruit (Nelspruit) (Destination) - MPBRC000520A(82011J8207RO00234593)From Hazyview to Nelspruit and back
7.1.1.2	Hazyview (Hazyview) (Origin), Johannesburg CBD (Central Region) (Destination) - MPBRC000419A(82011J1205GJ10234595)From Hazyview to Johannesburg through Middelburg and back
7.1.1.2	Hazyview (Hazyview) (Origin), Nelspruit (Nelspruit) (Destination) - MPBRC00164A(82011J8207RO00234581)From Mkhuhlu to Nelspruit and back
7,1.1,2	Hazyview (Hazyview) (Origin), White River (White River) (Destination) - MPBRC000521A(82011J8207RS00234589)From

Hazyview to White River and back

- 7.1.1.2 Hazyview (Hazyview) (Origin), Germiston (Germiston) (Destination) MPBRC000519A(82011J1205C410234598)From Hazyview to Germiston through Pretoria and back
- 7.1.1.2 Hazyview (Hazyview) (Origin), Tembisa (Midrand/Rabie Ridge/Ivory Park) (Destination) -MPBRC000518A(82011J1205LZ10234600)From Hazyview to Tembisa through Witbank and back
- 7.1.1.2 Hazyview (Hazyview) (Origin), Johannesburg South (Destination) MPBRC000419(82011J11008Z10042376)From Hazyview to Johannesburg via Middelburg.
- 7.1.1.2 Hazyview (Hazyview) (Origin), Tembisa (Midrand/Rabie Ridge/Ivory Park) (Destination) -MPBRC000518(82011J1205LZ10042528)From Hazyview to Tembisa via Witbank.
- 7.1.1.2 Hazyview (Hazyview) (Origin), Germiston (Germiston) (Destination) MPBRC000519(82011J1205D010042529)From Hazyview to Germiston via Pretoria.
- 7.1.1.2 Hazyview (Hazyview) (Origin), Nelspruit (Nelspruit) (Destination) MPBRC000520(82011J8207RO00042530)From Hazyview to Nelspruit.
- 7.1.1.3 Hazyview (Hazyview) (Origin), White River (White River) (Destination) MPBRC000521(82011J8207RS00042531)From Hazyview to White River.
- 7.1.1.3 Hazyview (Hazyview) (Origin), Hazyview (Hazyview) (Destination) MPBRC000522(82011J82011J00042558)From Mkhuhlu to Ronalds.
- 7.1.1.3 Hazyview (Hazyview) (Origin), Belfast (Belfast) (Destination) MPBRC000523(82011J8201HO10042559)From Mkhuhlu to Belfast.
- 7.1.1.3 Hazyview (Hazyview) (Origin), Nelspruit (Nelspruit) (Destination) MPBRC000524(82011J8207RO00042561)From Mkhuhlu to Cork
- 7.1.1.3 Hazyview (Hazyview) (Origin), Hazyview (Hazyview) (Destination) MPBRC000526(82011J82011J00042588)From Mkhuhlu to Ximhungwe Area
- 7.1.1.3 Hazyview (Origin), Hazyview (Hazyview) (Destination) MPBRC000527(81007D82011J00042591)From Mkhuhlu to Metse.
- 7.1.1.3 Hazyview (Hazyview) (Origin), Hazyview (Hazyview) (Destination) MPBRC000528(82011J82011J00042593)From Mkhuhlu to Justicia.
- 7.1.1.3 Hazyview (Hazyview) (Origin), Hazyview (Hazyview) (Destination) MPBRC000529(82011J82011J00042594)From Mkhuhlu to Calcuta.
- 7.1.1.3 Hazyview (Hazyview) (Origin), Hazyview (Hazyview) (Destination) MPBRC000530(82011J82011J00042596)From Mkhuhlu to Lilidaile.
- 7.1.1.3 Hazyview (Hazyview) (Origin), Hazyview (Hazyview) (Destination) MPBRC000531(82011J82011J00042599)From Mkhuhlu to Huntington.
- 7.1.1.4 Hazyview (Hazyview) (Origin), Hazyview (Hazyview) (Destination) MPBRC000532(82011J82011J00042600)From Mkhuhlu to Summerset.
- 7.1.1.4 Hazyview (Hazyview) (Origin), Hazyview (Hazyview) (Destination) MPBRC000533(82011J82011J00042601)From Mkhuhlu to Malamola.
- 7.1.1.4 Hazyview (Hazyview) (Origin), Hazyview (Hazyview) (Destination) MPBRC000534(82011J82011J00042602)From Mkhuhlu to Hazyview.
- 7.1.1.4 Hazyview (Hazyview) (Origin), Hazyview (Hazyview) (Destination) MPBRC000535(82011J82011J00042603)From Mkhuhlu to Kruger National Park.
- 7.1.1.4 Hazyview (Hazyview) (Origin), Hazyview (Hazyview) (Destination) MPBRC000536(82011J82011J00042604)From Mkhuhlu to Madras A & B via Hoshane.
- 7.1.1.4 Hazyview (Hazyview) (Origin), Hazyview (Hazyview) (Destination) MPBRC000537(82011J82011J00042605)From Mkhuhlu to Liesborn.

- 7.2.) Current List of Routes
- 7.2.1.) Minibus taxi-type service
- 7.2.1.1. Hazyview (Hazyview) (Origin), White River (White River) (Destination) MPBRC000521(82011J8207RS00042531)From Hazyview to White River.
- 7.2.1.2. Hazyview (Hazyview) (Origin), Hazyview (Hazyview) (Destination) MPBRC000522(82011J82011J00042558)From Mkhuhlu to Ronalds.
- 7.2.1.3. Hazyview (Hazyview) (Origin), Belfast (Belfast) (Destination) MPBRC000523(82011J8201HO10042559)From Mkhuhlu to Belfast.
- 7.2.1.4. Hazyview (Hazyview) (Origin), Nelspruit (Nelspruit) (Destination) MPBRC000524(82011J8207RO00042561)From Mkhuhlu to Cork
- 7.2.1.5. Hazyview (Hazyview) (Origin), Hazyview (Hazyview) (Destination) MPBRC000526(82011J82011J00042588)From Mkhuhlu to Ximhungwe Area
- 7.2.1.6. Hazyview (Origin), Hazyview (Hazyview) (Destination) MPBRC000527(81007D82011J00042591)From Mkhuhlu to Metse.
- 7.2.1.7. Hazyview (Hazyview) (Origin), Hazyview (Hazyview) (Destination) MPBRC000528(82011J82011J00042593)From Mkhuhlu to Justicia.
- 7.2.1.8. Hazyview (Hazyview) (Origin), Hazyview (Hazyview) (Destination) MPBRC000529(82011J82011J00042594)From Mkhuhlu to Calcuta.
- 7.2.1.9. Hazyview (Hazyview) (Origin), Hazyview (Hazyview) (Destination) MPBRC000530(82011J82011J00042596)From Mkhuhlu to Lilidaile.
- 7.2.1.1 Hazyview (Hazyview) (Origin), Hazyview (Hazyview) (Destination) MPBRC000531(82011J82011J00042599)From Mkhuhlu to Huntington.
- 7.2.1.1 Hazyview (Hazyview) (Origin), Hazyview (Hazyview) (Destination) MPBRC000532(82011J82011J00042600)From Mkhuhlu to Summerset.
- 7.2.1.1 Hazyview (Hazyview) (Origin), Hazyview (Hazyview) (Destination) MPBRC000533(82011J82011J00042601)From Mkhuhlu to Malamola.
- 7.2.1.1 Hazyview (Hazyview) (Origin), Hazyview (Hazyview) (Destination) MPBRC000536(82011J82011J00042604)From Mkhuhlu to Madras A & B via Hoshane.
- 7.2.1.1 Hazyview (Hazyview) (Origin), Hazyview (Hazyview) (Destination) MPBRC000537(82011J82011J00042605)From Mkhuhlu to Liesborn.
- 7.2.1.1 Hazyview (Hazyview) (Origin), Germiston (Germiston) (Destination) MPBRC000519(82011J1205D010042529)From Hazyview to Germiston via Pretoria.
- 7.2.1.1 Hazyview (Hazyview) (Origin), Nelspruit (Nelspruit) (Destination) MPBRC000520(82011J8207RO00042530)From Hazyview to Nelspruit.
- 7.2.1.1 Hazyview (Hazyview) (Origin), Hazyview (Hazyview) (Destination) MPBRC000534(82011J82011J00042602)From Mkhuhlu to Hazyview.
- 7.2.1.1 Hazyview (Hazyview) (Origin), Hazyview (Hazyview) (Destination) MPBRC000535(82011J82011J00042603)From Mkhuhlu to Kruger National Park.
- 7.2.1.1 Hazyview (Hazyview) (Origin), Johannesburg South (Destination) MPBRC000419(82011J11008Z10042376)From Hazyview to Johannesburg via Middelburg.
- 7.2.1.2 Hazyview (Hazyview) (Origin), Tembisa (Midrand/Rabie Ridge/Ivory Park) (Destination) -MPBRC000518(82011J1205LZ10042528)From Hazyview to Tembisa via Witbank.
- 7.2.1.2 Mkhuhlu (Bushbuckridge Rural) (Origin), Nelspruit (Destination) MPBRC00164(8209B18100F310125615)From Mkhuhlu to Nelspruit
- 7.2.1.2 Mkhuhlu (Bushbuckridge Rural) (Origin), White River (Destination) MPBRC00169(8209B18100MN10130071)Mkhuhlu to White River

Subject to the restriction that no passengers be loaded and/or offloaded along the route and no passengers be picked or set down at any taxi rank

		3) P O BOX 2265, HAZYVIEW, HAZYVIEW, 1242 MKHUHLU TAXI ASSOCIATION	
4) LM	PPB154207 Amendment of Route	5) 1 x 15 (Seating)	
6)		Gazette Number: 9FEB19 (09 Feb 2019)	
7.1.) F	Proposed List of Routes		
7.1.1.)	Minibus taxi-type service		
7.1.1.1	7.1.1.1. Hazyview (Origin), Madras (Bushbuckridge Rural) (Destination) - MPBRC0005900(11007D12011T10301127)From Hazyview Taxi Rank to Madras and back		
	Route Description:From Hazyview Taxi Rank turn right and proceed turn left to Goromane bridge, proceed to Madras A,B,C offload and load along the route and return back the same route		
7.1.1.2	Hazyview (Hazyview) (Origin), White River (White River) (Destination) - MPBRC000521A(82011J8207RS00234589)From Hazyview to White River and back		
7.1.1.3	 Hazyview (Hazyview) (Origin), Nelspruit (Nelspruit) (De Hazyview to Nelspruit and back 	stination) - MPBRC000520A(82011J8207RO00234593)From	
7.1.1.4	. Hazyview (Hazyview) (Origin), Johannesburg CBD (Ce MPBRC000419A(82011J1205GJ10234595)From Hazy	ntral Region) (Destination) - vview to Johannesburg through Middelburg and back	
7.1.1.5	 Hazyview (Hazyview) (Origin), Germiston (Germiston) (Hazyview to Germiston through Pretoria and back 	(Destination) - MPBRC000519A(82011J1205C410234598)From	
7.1.1.6	Hazyview (Hazyview) (Origin), Tembisa (Midrand/Rabie MPBRC000518A(82011J1205LZ10234600)From Hazy		
7.1.1.7	. Hazyview (Hazyview) (Origin), Hazyview (Hazyview) (D Mkhuhlu to Hazyview and back	Destination) - MPBRC000534A(82011J82011J00234580)From	
7.1.1.8	. Hazyview (Hazyview) (Origin), Nelspruit (Nelspruit) (De Mkhuhlu to Nelspruit and back	stination) - MPBRC00164A(82011J8207RO00234581)From	
7.1.1.9	. Hazyview (Hazyview) (Origin), Johannesburg South (De Hazyview to Johannesburg via Middelburg.	estination) - MPBRC000419(82011J11008Z10042376)From	
7.1.1.1	Hazyview (Hazyview) (Origin), Tembisa (Midrand/Rabie MPBRC000518(82011J1205LZ10042528)From Hazyvi		
7.1.1.1	Hazyview (Hazyview) (Origin), Germiston (Germiston) (Hazyview to Germiston via Pretoria.	(Destination) - MPBRC000519(82011J1205D010042529)From	
7.1.1.1	Hazyview (Hazyview) (Origin), Nelspruit (Nelspruit) (De Hazyview to Nelspruit.	stination) - MPBRC000520(82011J8207RO00042530)From	
7.1.1.1	Hazyview (Hazyview) (Origin), White River (White Rive Hazyview to White River.	r) (Destination) - MPBRC000521(82011J8207RS00042531)From	
7.1.1.1	Hazyview (Hazyview) (Origin), Hazyview (Hazyview) (D Mkhuhlu to Ronalds.	Destination) - MPBRC000522(82011J82011J00042558)From	
7.1.1.1	Hazyview (Hazyview) (Origin), Belfast (Belfast) (Destina to Belfast.	ation) - MPBRC000523(82011J8201HO10042559)From Mkhuhlu	
7.1.1.1	Hazyview (Hazyview) (Origin), Nelspruit (Nelspruit) (De Mkhuhlu to Cork	stination) - MPBRC000524(82011J8207RO00042561)From	
7.1.1.1	Hazyview (Hazyview) (Origin), Hazyview (Hazyview) (D Mkhuhlu to Ximhungwe Area	Destination) - MPBRC000526(82011J82011J00042588)From	
7.1.1.1	Hazyview (Origin), Hazyview (Hazyview) (Destination) -	MPBRC000527(81007D82011J00042591)From Mkhuhlu to	

275

Metse.

- 7.1.1.1 Hazyview (Hazyview) (Origin), Hazyview (Hazyview) (Destination) MPBRC000528(82011J82011J00042593)From Mkhuhlu to Justicia.
- 7.1.1.2 Hazyview (Hazyview) (Origin), Hazyview (Hazyview) (Destination) MPBRC000529(82011J82011J00042594)From Mkhuhlu to Calcuta.
- 7.1.1.2 Hazyview (Hazyview) (Origin), Hazyview (Hazyview) (Destination) MPBRC000530(82011J82011J00042596)From Mkhuhlu to Lilidaile.
- 7.1.1.2 Hazyview (Hazyview) (Origin), Hazyview (Hazyview) (Destination) MPBRC000531(82011J82011J00042599)From Mkhuhlu to Huntington.
- 7.1.1.2 Hazyview (Hazyview) (Origin), Hazyview (Hazyview) (Destination) MPBRC000532(82011J82011J00042600)From Mkhuhlu to Summerset.
- 7.1.1.2 Hazyview (Hazyview) (Origin), Hazyview (Hazyview) (Destination) MPBRC000533(82011J82011J00042601)From Mkhuhlu to Malamola.
- 7.1.1.2 Hazyview (Hazyview) (Origin), Hazyview (Hazyview) (Destination) MPBRC000534(82011J82011J00042602)From Mkhuhlu to Hazyview.
- 7.1.1.2 Hazyview (Hazyview) (Origin), Hazyview (Hazyview) (Destination) MPBRC000535(82011J82011J00042603)From Mkhuhlu to Kruger National Park.
- 7.1.1.2 Hazyview (Hazyview) (Origin), Hazyview (Hazyview) (Destination) MPBRC000536(82011J82011J00042604)From Mkhuhlu to Madras A & B via Hoshane.
- 7.1.1.2 Hazyview (Hazyview) (Origin), Hazyview (Hazyview) (Destination) MPBRC000537(82011J82011J00042605)From Mkhuhlu to Liesborn.
- 7.1.1.2 Mkhuhlu (Bushbuckridge Rural) (Origin), Nelspruit (Destination) MPBRC00164(8209B18100F310125615)From Mkhuhlu to Nelspruit
- 7.1.1.3 Mkhuhlu (Bushbuckridge Rural) (Origin), White River (Destination) MPBRC00169(8209B18100MN10130071)Mkhuhlu to White River
- 7.1.1.3 Mkhuhlu (Bushbuckridge Rural) (Origin), White River (White River) (Destination) -MPBRC00169A(8209B18207RS10234583)From Mkhuhlu to White River and back
- 7.1.1.3 Mkhuhlu (Bushbuckridge Rural) (Origin), Cork (Bushbuckridge Rural) (Destination) -MPBRC000524A(8209B18209B500234586)From Mkhuhlu to Cork and back
- 7.1.1.3 Mkhuhlu (Bushbuckridge Rural) (Origin), Madras (Bushbuckridge Rural) (Destination) -MPBRC000536A(8209B182011T00234605)From Mkhuhlu to Madras A&B through Hoshane and back
- 7.1.1.3 Mkhuhlu (Bushbuckridge Rural) (Origin), Kruger National Park (Kruger Park) (Destination) -MPBRC000535A(8209B182012810234608)From Mkhuhlu to Kruger National Park and back
- 7.1.1.3 Mkhuhlu (Bushbuckridge Rural) (Origin), Ronald See (Bushbuckridge Rural) (Destination) -MPBRC000522A(8209B18209B600234611)From Mkhuhlu to Ronalds and back
- 7.1.1.3 Mkhuhlu (Bushbuckridge Rural) (Origin), Hazyview (Hazyview) (Destination) -MPBRC000526A(8209B182011J10234612)From Mkhuhlu to Ximhungwe Area and back
- 7.1.1.3 Mkhuhlu (Bushbuckridge Rural) (Origin), Belfast (Belfast) (Destination) -MPBRC000523A(8209B18201HO10234634)From Mkhuhlu to Belfast and back
- 7.1.1.3 Mkhuhlu (Bushbuckridge Rural) (Origin), Hazyview (Hazyview) (Destination) -MPBRC000532A(8209B182011J10234637)From Mkhuhlu to Summerset and back
- 7.1.1.3 Mkhuhlu (Bushbuckridge Rural) (Origin), Lillydale (Bushbuckridge Rural) (Destination) -MPBRC000530A(8209B18209BN00234651)From Mkhuhlu to Lillydale and back
- 7.1.1.4 Mkhuhlu (Bushbuckridge Rural) (Origin), Hazyview (Hazyview) (Destination) -MPBRC000527A(8209B182011J10234652)From Mkhuhlu to Metse and back
- 7.1.1.4 Mkhuhlu (Bushbuckridge Rural) (Origin), Hazyview (Hazyview) (Destination) -

MPBRC000529A(8209B182011J10234655)From Mkhuhlu to Calcuta and back

- 7.1.1.4 Mkhuhlu (Bushbuckridge Rural) (Origin), Hazyview (Hazyview) (Destination) -MPBRC000533A(8209B182011J10234657)From Mkhuhlu to Malamola and back
- 7.1.1.4 Mkhuhlu (Bushbuckridge Rural) (Origin), Hazyview (Hazyview) (Destination) -MPBRC000537A(8209B182011J10234659)From Mkhuhlu to Liesborn and back
- 7.1.1.4 Mkhuhlu (Bushbuckridge Rural) (Origin), Hazyview (Hazyview) (Destination) -MPBRC000528A(8209B182011J10234661)From Mkhuhlu to Justicia and back
- 7.1.1.4 Mkhuhlu (Bushbuckridge Rural) (Origin), Hazyview (Hazyview) (Destination) -MPBRC000531A(8209B182011J10234670)From Mkhuhlu to Huntington and back
- 7.2.) Current List of Routes
- 7.2.1.) Minibus taxi-type service
- 7.2.1.1. Mkhuhlu (Bushbuckridge Rural) (Origin), Nelspruit (Destination) MPBRC00164(8209B18100F310125615)From Mkhuhlu to Nelspruit
- 7.2.1.2. Mkhuhlu (Bushbuckridge Rural) (Origin), White River (Destination) MPBRC00169(8209B18100MN10130071)Mkhuhlu to White River
- 7.2.1.3. Hazyview (Hazyview) (Origin), Johannesburg South (Destination) MPBRC000419(82011J11008Z10042376)From Hazyview to Johannesburg via Middelburg.
- 7.2.1.4. Hazyview (Hazyview) (Origin), Tembisa (Midrand/Rabie Ridge/Ivory Park) (Destination) -MPBRC000518(82011J1205LZ10042528)From Hazyview to Tembisa via Witbank.
- 7.2.1.5. Hazyview (Hazyview) (Origin), Germiston (Germiston) (Destination) MPBRC000519(82011J1205D010042529)From Hazyview to Germiston via Pretoria.
- 7.2.1.6. Hazyview (Hazyview) (Origin), Nelspruit (Nelspruit) (Destination) MPBRC000520(82011J8207RO00042530)From Hazyview to Nelspruit.
- 7.2.1.7. Hazyview (Hazyview) (Origin), White River (White River) (Destination) MPBRC000521(82011J8207RS00042531)From Hazyview to White River.
- 7.2.1.8. Hazyview (Hazyview) (Origin), Hazyview (Hazyview) (Destination) MPBRC000522(82011J82011J00042558)From Mkhuhlu to Ronalds.
- 7.2.1.9. Hazyview (Hazyview) (Origin), Belfast (Belfast) (Destination) MPBRC000523(82011J8201HO10042559)From Mkhuhlu to Belfast.
- 7.2.1.1 Hazyview (Hazyview) (Origin), Nelspruit (Nelspruit) (Destination) MPBRC000524(82011J8207RO00042561)From Mkhuhlu to Cork
- 7.2.1.1 Hazyview (Hazyview) (Origin), Hazyview (Hazyview) (Destination) MPBRC000526(82011J82011J00042588)From Mkhuhlu to Ximhungwe Area
- 7.2.1.1 Hazyview (Origin), Hazyview (Hazyview) (Destination) MPBRC000527(81007D82011J00042591)From Mkhuhlu to Metse.
- 7.2.1.1 Hazyview (Hazyview) (Origin), Hazyview (Hazyview) (Destination) MPBRC000528(82011J82011J00042593)From Mkhuhlu to Justicia.
- 7.2.1.1 Hazyview (Hazyview) (Origin), Hazyview (Hazyview) (Destination) MPBRC000529(82011J82011J00042594)From Mkhuhlu to Calcuta.
- 7.2.1.1 Hazyview (Hazyview) (Origin), Hazyview (Hazyview) (Destination) MPBRC000530(82011J82011J00042596)From Mkhuhlu to Lilidaile.
- 7.2.1.1 Hazyview (Hazyview) (Origin), Hazyview (Hazyview) (Destination) MPBRC000531(82011J82011J00042599)From Mkhuhlu to Huntington.
- 7.2.1.1 Hazyview (Hazyview) (Origin), Hazyview (Hazyview) (Destination) MPBRC000532(82011J82011J00042600)From Mkhuhlu to Summerset.

- 7.2.1.1 Hazyview (Hazyview) (Origin), Hazyview (Hazyview) (Destination) MPBRC000533(82011J82011J00042601)From Mkhuhlu to Malamola.
- 7.2.1.1 Hazyview (Hazyview) (Origin), Hazyview (Hazyview) (Destination) MPBRC000534(82011J82011J00042602)From Mkhuhlu to Hazyview.
- 7.2.1.2 Hazyview (Hazyview) (Origin), Hazyview (Hazyview) (Destination) MPBRC000535(82011J82011J00042603)From Mkhuhlu to Kruger National Park.
- 7.2.1.2 Hazyview (Hazyview) (Origin), Hazyview (Hazyview) (Destination) MPBRC000536(82011J82011J00042604)From Mkhuhlu to Madras A & B via Hoshane.
- 7.2.1.2 Hazyview (Hazyview) (Origin), Hazyview (Hazyview) (Destination) MPBRC000537(82011J82011J00042605)From Mkhuhlu to Liesborn.

1) AOMPPB1199512 2) SGO TWALA 8206205454080	 P O BOX 1392, EMBALENHLE, SECUNDA, 2285 Vukanini Taxi Association 	
4) LMPPB145724 Transfer of OL	5) 1 x 15 (Seating)	
6)	Gazette Number: 9FEB19 (09 Feb 2019)	
7.1.) Proposed List of Routes 7.1.1.) Minibus taxi-type service		
7.1.1.1. Embalenhle (Highveld East Rural) (Origin), Johannesburg South (Destination) - MPBRC000448(8203DP11008Z10042408)From Embalenhle to Johannesburg		

- 7.1.1.2. Embalenhle (Highveld East Rural) (Origin), Pretoria (Destination) MPBRC000449(8203DP1100HM10042409)From Embalenhle to Pretoria
- 7.1.1.3. Embalenhle (Highveld East Rural) (Origin), Springs (Springs) (Destination) -MPBRC000450(8203DP1203D510042410)From Embalenhle to Springs
- 7.1.1.4. Embalenhle (Highveld East Rural) (Origin), Kwamhlanga (Kwamahlanga) (Destination) -MPBRC000452(8203DP8201D610042412)From Embalenhle to Kwamhlanga.
- 7.1.1.5. Embalenhle (Highveld East Rural) (Origin), Piet Retief (Piet Retief) (Destination) -MPBRC000453(8203DP8201I410042413)From Embalenhle to Piet retief
- 7.1.1.6. Embalenhle (Highveld East Rural) (Origin), Thohoyandou (Thohayandou) (Destination) -MPBRC000455(8203DP5209HL10042415)From Embalenhle to Thohoyandou
- 7.1.1.7. Embalenhle (Highveld East Rural) (Origin), Bloemfontein (Bloemfontein) (Destination) -MPBRC000454(8203DP7201BZ10042417)From Embalenhle to Bloemfontein
- 7.1.1.8. Embalenhle (Highveld East Rural) (Origin), Newcastle (Newcastle) (Destination) -MPBRC000457(8203DP2202BQ10042418)From Embalenhle to New Castle
- 7.1.1.9. Embalenhle (Highveld East Rural) (Origin), Standerton (Standerton) (Destination) -MPBRC000458(8203DP8203DN10042419)From Embalenhle to Standerton
- 7.1.1.1 Embalenhle (Highveld East Rural) (Origin), Phongola (Pongola) (Destination) -MPBRC000459(8203DP2207WL10042420)From Secunda to Phongolo
- 7.1.1.1 Embalenhle (Highveld East Rural) (Origin), Bloemfontein (Bloemfontein) (Destination) -MPBRC000460(8203DP7201BZ10042423)From Embalenhle to Ficksburg
- 7.1.1.1 Embalenhle (Highveld East Rural) (Origin), Bloemfontein (Bloemfontein) (Destination) -MPBRC000461(8203DP7201BZ10042424)From Embalenhle to Ficksburg via Fouriesburg
- 7.1.1.1 Embalenhle (Highveld East Rural) (Origin), Umzimkhulu AA (Umzimkulu Rural) (Destination) MPBRC000462(8203DP3202D410042425)From Embalenhle Blue Rank to Umzimkhulu.
- 7.1.1.1 Embalenhle (Highveld East Rural) (Origin), Umtata NU (King Sabata Dalindyebo Rural) (Destination) MPBRC000463(8203DP3202US10042426)From Embalenhle to Umtata.
- 7.1.1.1 Embalenhle (Highveld East Rural) (Origin), Phuthaditjhaba (Maluti a Phofung Rural) (Destination) -MPBRC000600(8203DP7203BE10042754)From Embalenhle to Qwaqwa

PRETORIA

NATIONAL TRANSPORT COMMISSION, PRETORIA NASIONALE VERVOERKOMMISSIE, PRETORIA

Address to which representations must be submitted: The Director-General: Transport, Division of Road Transportation, Private Bag X193, Pretoria, 0001, and the respective applicant.

Adres waarheen vertoë gerig moet word: Die Direkteur-generaal: Vervoer, Afdeling Padvervoer, Privaat Sak X193, Pretoria, 0001, en die betrokke applikant.

NPTRNEW0019

1) AONPTR1158799 2) Sunrise Safari and Tours 2016/507425	
4) not available New OL	5) 1 x 10 (Seating)
6)	Gazette Number: NPTRNEW0019 (31 Jul 2019)
7.1.) Proposed List of Routes	
7.1.1.) Tourist service	
7.1.1.1. Kruger National Park (Kruger Park) (Origin), Kruger Na	tional Park (Kruger Park) (Destination) -
nptrnewsunrise65411(12012812012800321607)Touris	t conveyance from place of business situated at stand no 86A,
Mkhuhlu Township, Mpumalanga to places of tourist in	terest or attraction within the Mpumalanga province and return.
1) AONPTR1158800 2) Sunrise Safari and Tours 2016/507425	
4) not available New OL	5) 1 x 4 (Seating)
6)	Gazette Number: NPTRNEW0019 (31 Jul 2019)
7.1.) Proposed List of Routes	
7.1.1.) Tourist service	
7.1.1.1. Kruger National Park (Kruger Park) (Origin), Kruger Na	tional Park (Kruger Park) (Destination) -
	t conveyance from place of business situated at stand no 86A,
Mkhuhlu Township, Mpumalanga to places of tourist in	terest or attraction within the Mpumalanga province and return.
1) AONPTR1161333 2) Q AND J VENDORS 1999/024196/23	
4) not available New OL	5) 1 x 7 (Seating)
6)	Gazette Number: NPTRNEW0019 (31 Jul 2019)
7.1.) Proposed List of Routes	
7.1.1.) Tourist service	
7.1.1.1. Durban Metro (Origin), Umhlatuzi Valley (Richards Bay	(Destination)
	veyance of tourists from place of business situated at Unit 8
	purists interest or attraction within the boundaries of RSA and
return.	
1) AONPTR1161334 2) Q AND J VENDORS 1999/024196/23	
4) not available New OL	5) 1 x 6 (Seating)
6)	Gazette Number: NPTRNEW0019 (31 Jul 2019)
7.1.) Proposed List of Routes	
7.1.1.) Tourist service	
7.1.1.1. Durban Metro (Origin), Umhlatuzi Valley (Richards Bay	() (Destination) -
newnptrQandJ190000(11004R2207XL10323400)The c	conveyance of tourists from place of business situated at Unit 8
	ourists interest or attraction within the boundaries of RSA and
return.	
1) AONPTR1161335 2) Q AND J VENDORS 1999/024196/23	
4) not available New OL	5) 1 x 10 (Seating) Gazette Number: NPTRNEW0019 (31 Jul 2019)
6)	Gazette Number: NPTRNEW0019 (31 Jul 2019)
7.1.) Proposed List of Routes	
7.1.1.) Tourist service	
7.1.1.1. Durban Metro (Origin), Umhlatuzi Valley (Richards Bay	() (Destination) -
	conveyance of tourists from place of business situated at Unit 8
	ourists interest or attraction within the boundaries of RSA and
return.	
1) AONPTR1161336 2) Q AND J VENDORS 1999/024196/23 4) not available New OL	 P.O BOX 337, ST LUCIAL, KZN, 3936 1 x 10 (Seating)

1

Gazette Number: NPTRNEW0019 (31 Jul 2019) 6) 7.1.) Proposed List of Routes 7.1.1.) Tourist service 7.1.1.1. Durban Metro (Origin), Umhlatuzi Valley (Richards Bay) (Destination) - Newnptr123QandJ(11004R2207XL10323409)The conveyance of tourists from place of business situated at Unit 8 Pinnacle Point, 9 Lira Link, Richards Bay to places of tourists interest or attraction within the boundaries of RSA and return. 1) AONPTR1161391 2) OSISI MARINE (PTY)LTD 3) 01 Susan Place, Blyff, Durban, 4052 2007/427602/07 4) not available New OL 5) 1 x 13 (Seating) 6) Gazette Number: NPTRNEW0019 (31 Jul 2019) 7.1.) Proposed List of Routes 7.1.1.) Tourist service 7.1.1.1. Durban Metro (Origin), Durban Metro (Destination) - newnptrosisi0021(11004R11004R00319586)The conveyance of tourists from place of business situated at 01 Susan Place, Blyff, Durban to places of tourist interests or attractions within the boundaries of RSA and return. **OSISI MARINE (PTY)LTD** 1) AONPTR1161392 2) 3) 01 Susan Place, Blyff, Durban, 4052 2007/427602/07 4) not available New OI 5) 1 x 6 (Seating) 6) Gazette Number: NPTRNEW0019 (31 Jul 2019) 7.1.) Proposed List of Routes 7.1.1.) Tourist service 7.1.1.1. Durban Metro (Origin), Durban Metro (Destination) - NEWNPTROSOSI0000(11004R11004R00319827)The conveyance of tourist from place of business situates at 01 Susan Place, Blyff, Durban to places of tourists interest and attraction within the boundaries of RSA and return. 1) AONPTR1161483 2) CJ CLAASSEN CHRISTIAAN JOHANNES 1A FOREST PLACE, PINELANDS, CAPE TOWN, 7405 5712035175087 4) not available New OL 5) 1 x 8 (Seating) 6) Gazette Number: NPTRNEW0019 (31 Jul 2019) 7.1.) Proposed List of Routes 7.1.1.) Tourist service 7.1.1.1. Pinelands (Ndabeni) (Origin), Pinelands (Ndabeni) (Destination) - NPTRCCJ3(1200QX1200QX00252706) Tourist Service: Pick points situated within a radius of 50 kilometres from place of business situated at 6 days Walk street, Pinelands to points within the Republic of South Africa. 1) AONPTR1161539 2) MICATO SAFARIS 2017/039722/07 3) 3 Kendal Road, Crawford, Cape Town, 7560 4) not available 5) 1 x 8 (Seating) New OI 6) Gazette Number: NPTRNEW0019 (31 Jul 2019) 7.1.) Proposed List of Routes 7.1.1.) Tourist service 7.1.1.1. City of Cape Town (Origin), City of Cape Town (Destination) - MICATO5(11003511003500312652)Tourist conveyance from place of business situated at 3 Kendal Road, Crawford, Cape town to places of interest or tourist attraction within the boundaries of RSA and return. 1) AONPTR1161541 2) 2E2 TRAVEL (PTY) LTD 2009/022019/037) Noordhoek farm Village, NOORDHOEK, Cape Town, 7550 4) not available New OL 5) 1 x 14 (Seating) Gazette Number: 6) NPTRNFW0019 (31 Jul 2019) 2

-	۰.
	1

7.1.) Proposed List of Routes

7.1.1.) Tourist service

7.1.1.1. Noordhoek (Fish Hoek) (Origin), City of Cape Town (Destination) - 2E2200(1200LL11003500312655)Tourist conveyance from place of business situated at Noordhoek Farm Village, Village Lane, Noordhoek to places of interest or tourist attraction within the boundaries of RSA and return.

1) AONPTR1161542 2) 2E2 TRAVEL (PTY) LTD 2009/022019/08) Noordhoek farm Village, NOORDHOEK, Cape Town, 7550 4) not available New OI 5) 1 x 14 (Seating) Gazette Number: NPTRNEW0019 (31 Jul 2019) 6) 7.1.) Proposed List of Routes 7.1.1.) Tourist service 7.1.1.1. City of Cape Town (Origin), City of Cape Town (Destination) - 2E2034500(11003511003500312726)Tourist conveyance for place of business situated at Noordhoek Farm Village, Village Lane, Noordhoek to places of interest or attraction within the boundaries of RSA and return. 1) AONPTR1161543 2) 2E2 TRAVEL (PTY) LTD 2009/022019/037) Noordhoek farm Village, NOORDHOEK, Cape Town, 7550 4) not available New OL 5) 1 x 14 (Seating) Gazette Number: NPTRNEW0019 (31 Jul 2019) 6) 7.1.) Proposed List of Routes 7.1.1.) Tourist service 7.1.1.1. City of Cape Town (Origin), City of Cape Town (Destination) - 2E209876000TRAVEL(11003511003500312740)Tourist conveyance for place of business situated at Noordhoek Farm Village, Village Lane, Noordhoek to places of interest or attraction within the boundaries of RSA and return. 1) AONPTR1161544 2) SA FOREST ADVENTURES 3) 12 Hugot Street, Durbanville, Cape Town, 7550 2013/022203/07 5) 1 x 8 (Seating) 4) not available New OL Gazette Number: NPTRNEW0019 (31 Jul 2019) 6) 7.1.) Proposed List of Routes 7.1.1.) Tourist service 7.1.1.1. Durbanville (Langeberg) (Origin), Durbanville (Langeberg) (Destination) nptrnewforest5122(1200NA1200NA00322245)Tourists conveyance from place of business situated at 12 Hugot street, Durbanville, Cape Town to places of tourist interest or attraction within the boundaries of RSA and return. 1) AONPTR1161593 2) BLUNDEN COACH TOURS 3) P O BOX 4363, KORSTEN, PORT ELIZABETH, 6001 2004/017549/23 4) not available New OL 5) 1 x 6 (Seating) 6) Gazette Number: NPTRNEW0019 (31 Jul 2019) 7.1.) Proposed List of Routes 7.1.1.) Tourist service 7.1.1.1. Port Elizabeth (Origin), Port Elizabeth (Destination) - NEWNPTRBLUNDEN0012(1100NP1100NP00319829)The conveyance of tourists from place of business situated at 10 Caseley Street, Korsten, Port Elizabeth to places of tourists interest or attraction within the bounderies of RSA and return. 1) AONPTR1161647 2) THE PADDEN INVESTMENT 3) P O Box 92, Hluhluwe, Kwazulu-Natal, 3960 SYNDACATE 1992/020459/23 4) not available New OL 5) 1 x 10 (Seating)

6)

3

NPTRNFW0019 (31 Jul 2019)

Gazette Number:

~,	
7.1.) Proposed List of Routes7.1.1.) Tourist service	
	ene Rural) (Destination) - 77)The conveyance of tourists from place of business situated at of tourist interests or attractions within the boundaries of Hluhluwe
1) AONPTR1161648 2) THE PADDEN INVESTMENT SYNDACATE 1992/020459/23	3) P O Box 92, Hluhluwe, Kwazulu-Natal, 3960
4) not available New OL6)	5) 1 x 10 (Seating) Gazette Number: NPTRNEW0019 (31 Jul 2019)
7.1.) Proposed List of Routes 7.1.1.) Tourist service	
7.1.1.1. Hluhluwe (Umzinene Rural) (Origin), Hluhluwe (Umzine NPTRTOURPADDENINVEST(1207TM1207TM003234	ene Rural) (Destination) - 77)The conveyance of tourists from place of business situated at of tourist interests or attractions within the boundaries of Hluhluwe
1) AONPTR1161649 2) THE PADDEN INVESTMENT SYNDACATE 1992/020459/23	3) P O Box 92, Hluhluwe, Kwazulu-Natal, 3960
4) not available New OL6)	5) 1 x 10 (Seating) Gazette Number: NPTRNEW0019 (31 Jul 2019)
7.1.) Proposed List of Routes 7.1.1.) Tourist service	
7.1.1.1. Hluhluwe (Umzinene Rural) (Origin), Hluhluwe (Umzine NPTRTOURPADDENINVEST(1207TM1207TM003234	ene Rural) (Destination) - 77)The conveyance of tourists from place of business situated at f tourist interests or attractions within the boundaries of Hluhluwe
1) AONPTR1161650 2) THE PADDEN INVESTMENT SYNDACATE 1992/020459/23	3) P O Box 92, Hluhluwe, Kwazulu-Natal, 3960
4) not available New OL6)	5) 1 x 10 (Seating) Gazette Number: NPTRNEW0019 (31 Jul 2019)
7.1.) Proposed List of Routes 7.1.1.) Tourist service	
	ene Rural) (Destination) - 77)The conveyance of tourists from place of business situated at of tourist interests or attractions within the boundaries of Hluhluwe
1) AONPTR1161651 2) THE PADDEN INVESTMENT SYNDACATE 1992/020459/23	3) P O Box 92, Hluhluwe, Kwazulu-Natal, 3960
4) not available New OL6)	5) 1 x 10 (Seating) Gazette Number: NPTRNEW0019 (31 Jul 2019)
7.1.) Proposed List of Routes7.1.1.) Tourist service	
	ene Rural) (Destination) - 77)The conveyance of tourists from place of business situated at of tourist interests or attractions within the boundaries of Hluhluwe

1) AONPTR1161652 2) THE PADDEN INVESTMENT SYNDACATE 1992/020459/23	3) P O Box 92, Hluhluwe, Kwazulu-Natal, 3960
4) not available New OL6)	5) 1 x 10 (Seating) Gazette Number: NPTRNEW0019 (31 Jul 2019)
7.1.) Proposed List of Routes 7.1.1.) Tourist service	
7.1.1.1. Hluhluwe (Umzinene Rural) (Origin), Hluhluwe (Umzin NPTRTOURPADDENINVEST(1207TM1207TM00323	ene Rural) (Destination) - 477)The conveyance of tourists from place of business situated at of tourist interests or attractions within the boundaries of Hluhluwe
1) AONPTR1161653 2) THE PADDEN INVESTMENT SYNDACATE 1992/020459/23	3) P O Box 92, Hluhluwe, Kwazulu-Natal, 3960
4) not available New OL 6)	5) 1 x 10 (Seating) Gazette Number: NPTRNEW0019 (31 Jul 2019)
7.1.) Proposed List of Routes 7.1.1.) Tourist service	
7.1.1.1. Hluhluwe (Umzinene Rural) (Origin), Hluhluwe (Umzin NPTRTOURPADDENINVEST(1207TM1207TM00323	nene Rural) (Destination) - 477)The conveyance of tourists from place of business situated at of tourist interests or attractions within the boundaries of Hluhluwe
1) AONPTR1161654 2) THE PADDEN INVESTMENT SYNDACATE 1992/020459/23	3) P O Box 92, Hluhluwe, Kwazulu-Natal, 3960
4) not available New OL6)	5) 1 x 10 (Seating) Gazette Number: NPTRNEW0019 (31 Jul 2019)
7.1.) Proposed List of Routes7.1.1.) Tourist service	
7.1.1.1. Hluhluwe (Umzinene Rural) (Origin), Hluhluwe (Umzin NPTRTOURPADDENINVEST(1207TM1207TM00323	ene Rural) (Destination) - 477)The conveyance of tourists from place of business situated at of tourist interests or attractions within the boundaries of Hluhluwe
1) AONPTR1161655 2) THE PADDEN INVESTMENT SYNDACATE 1992/020459/23	3) P O Box 92, Hluhluwe, Kwazulu-Natal, 3960
4) not available New OL6)	5) 1 x 10 (Seating) Gazette Number: NPTRNEW0019 (31 Jul 2019)
7.1.) Proposed List of Routes 7.1.1.) Tourist service	
	ene Rural) (Destination) - 477)The conveyance of tourists from place of business situated at of tourist interests or attractions within the boundaries of Hluhluwe
1) AONPTR1161698 2) INTERCAPE FERREIRA MAINLINEF PTY LTD 1994/005758/07	BELLVILLE, 7530
4) not available New OL6)	5) 1 x 61 (Seating) Gazette Number: NPTRNEW0019 (31 Jul 2019)
7.1.) Proposed List of Routes7.1.1.) Tourist service	
7.1.1.1. Cape Town CBD (City of Cape Town) (Origin), Cape T NPTRTOURINTER1(1209SS1209SS00317020)The c	Fown CBD (City of Cape Town) (Destination) - onveyance of tourists from place of business (Intercape Ferreira 5

Mainliner PTY LTD) situated in Cape Town, Pretoria, Durban, Port Elizabeth, Mossel Bay, East London, Bloemfontein and Upington to places of tourist interests or attractions within the boundaries of the Republic of South Africa and return.

See attached annexure for scheduled service type routes.

7.1.2.) Charter service

7.1.2.1. Cape Town CBD (City of Cape Town) (Origin), Cape Town CBD (City of Cape Town) (Destination) -NPTRTOURINTERCH1(1209SS1209SS00317017)The conveyance of persons and their personal effects on pre-arranged trips from points within Western Cape to points situated within the boundaries of the Republic of South Africa and return.

See attached annexure for scheduled service type routes.

1) AONPTR1161778 2) CORNE DU PLESSIS SAFARIS 2008/020012/23	3) P O Box 1246, Lephalale, Limpopo, 0555
4) not available New OL	5) 1 x 4 (Seating)
6)	Gazette Number: NPTRNEW0019 (31 Jul 2019)
7.1.) Proposed List of Routes	
7.1.1.) Tourist service	
7.1.1.1. Ellisras (Ellisras) (Origin), Ellisras (Ellisras) (Destination conveyance from place of situated at Grafton Farm, L with the boundaries of RSA and return.	on) - nptrnewcorne3000(1201KK1201KK00321025)Tourist ephalale, Limpompo, to places of tourists interest ant attractions
1) AONPTR1161779 2) CORNE DU PLESSIS SAFARIS 2008/020012/23	3) P O Box 1246, Lephalale, Limpopo, 0555
4) not available New OL	5) 1 x 9 (Seating)
6)	Gazette Number: NPTRNEW0019 (31 Jul 2019)
7.1.) Proposed List of Routes7.1.1.) Tourist service	
7.1.1.1. Ellisras (Ellisras) (Origin), Ellisras (Ellisras) (Destination conveyance from place of business situated at Grafto attraction within the boundaries of RSA and return.	on) - nptrnewcorne65000(1201KK1201KK00321029)Tourist n Farm, Lephalale, Limpompo to places of tourists interest and
1) AONPTR1161789 2) STELLENBUS 2016/112934/07	 43 Andringa Street, 11 Andringa Walk, STELLENBOSCH, 7600
4) not available New OL	5) 1 x 13 (Seating)
6)	Gazette Number: NPTRNEW0019 (31 Jul 2019)
7.1.) Proposed List of Routes	
7.1.1.) Tourist service	
7.1.1.1. City of Cape Town (Origin), Stellenbosch (Stellenbosc	sh) (Destination)
newnptrstellenbus2990000(1100351200GG10323417	T) The tourists conveyance from place of business situated at 36 est or attraction within the boundaries of Western Cape and return.
1) AONPTR1161842 2) MR NTIWANE 7803185503083	3) PO BOX 22, NELSPRUIT, NELSPRUIT, 1200
4) not available New OL	5) 1 x 13 (Seating)
6)	Gazette Number: NPTRNEW0019 (31 Jul 2019)
7.1.) Proposed List of Routes	
7.1.1.) Tourist service	
	ination) - nptrnewntiwane2000(12018Z12018Z00321038)Tourist wn Street, Midcity 3rd floor, Nelspruit to places of tourist interest or nce and return.
	6
	v

380 No. 42654

1) AONPTR1161903 2) SPRINGBOK ATLAS (PTY) LTD 1972/007948/07	3) 92 MAPLE ROAD, POMONA, KEMPTONPARK, 1623
4) not available New OL6)	5) 1 x 47 (Seating) Gazette Number: NPTRNEW0019 (31 Jul 2019)
7.1.) Proposed List of Routes	
7.1.1.) Tourist service	
	Ebenezer / Hout Bay) (Destination) - 3)The conveyance of tourist from place of business situated at 94 tourist interest or attractions with the boundaries of RSA and
1) AONPTR1161904 2) SPRINGBOK ATLAS (PTY) LTD 1972/007948/07	3) 92 MAPLE ROAD, POMONA, KEMPTONPARK, 1623
4) not available New OL	5) 1 x 47 (Seating)
6)	Gazette Number: NPTRNEW0019 (31 Jul 2019)
7.1.) Proposed List of Routes7.1.1.) Tourist service	
	Ebenezer / Hout Bay) (Destination) - 4)The conveyance of tourists from place of business situated at 94 tourist interest or attractions with the boundaries of RSA and
1) AONPTR1161905 2) SPRINGBOK ATLAS (PTY) LTD 1972/007948/07	3) 92 MAPLE ROAD, POMONA, KEMPTONPARK, 1623
4) not available New OL	5) 1 x 47 (Seating)
6)	Gazette Number: NPTRNEW0019 (31 Jul 2019)
7.1.) Proposed List of Routes7.1.1.) Tourist service	
	Ebenezer / Hout Bay) (Destination) -)The conveyance of tourists from place of business situated at 94 tourist interest or attractions with the boundaries of RSA and
1) AONPTR1161906 2) SPRINGBOK ATLAS (PTY) LTD 1972/007948/07	3) 92 MAPLE ROAD, POMONA, KEMPTONPARK, 1623
4) not available New OL	5) 1 x 47 (Seating)
6)	Gazette Number: NPTRNEW0019 (31 Jul 2019)
7.1.) Proposed List of Routes7.1.1.) Tourist service	
	Ebenezer / Hout Bay) (Destination) - 6)The conveyance of tourist from place of business situated at 94 tourist interest or attractions with the boundaries of RSA and
1) AONPTR1161907 2) SPRINGBOK ATLAS (PTY) LTD 1972/007948/07	3) 92 MAPLE ROAD, POMONA, KEMPTONPARK, 1623
4) not available New OL	5) 1 x 47 (Seating) Gazette Number: NPTRNEW0019 (31 Jul 2019)
6)	Gazette Number: NPTRNEW0019 (31 Jul 2019)
7.1.) Proposed List of Routes7.1.1.) Tourist service	
7.1.1.1. Salt River (Ebenezer / Hout Bay) (Origin), Salt River (E	Ebenezer / Hout Bay) (Destination) -
	7

springbokatlasnew000nptr(12000J12000J00319279)The conveyance of tourist from place of business situated at 94 Voortrekker Road, Salt River, Cape Town to places of tourist interest or attractions with the boundaries of RSA and return.

1) AONPTR1161908	8 2) SPRINGBOK ATLAS (PTY) LTD 1972/007948/07	3) 92 MAPLE ROAD, POMONA, KEMPTONPARK, 1623
 4) not available 6) 	New OL	5) 1 x 47 (Seating) Gazette Number: NPTRNEW0019 (31 Jul 2019)
7.1.) Proposed List	of Routes	
7.1.1.) Tourist servi		
NPTRNEW		benezer / Hout Bay) (Destination) - conveyance of tourist from place of business situates at 94 ourists interest or attractions within the boundaries of RSA and
1) AONPTR1161954	4 2) CHECHENE PATRICK NKWE 7709225688083	3) P O BOX 3101, SILVERKRAANS, MADIKWE, 2839
4) not available	New OL	5) 1 x 13 (Seating)
6)		Gazette Number: NPTRNEW0019 (31 Jul 2019)
7.1.) Proposed List (7.1.1.) Tourist servi		
tourists from		TOURCPNKWE(1100IN1100IN00319832)The conveyance of n UU, Lerome South in Moruleng to places of tourist interests or frica and return.
	5 2) CHALAN AFRICA 2008/065702/23	3) P O Box 31583, Tokai, Cape Town, 7945
 4) not available 6) 	New OL	5) 1 x 4 (Seating) Gazette Number: NPTRNEW0019 (31 Jul 2019)
,		
7.1.) Proposed List 7.1.1.) Tourist servi		
NEWNPTR	Southfield) (Origin), Heathfield (Southfield) CHALAN00036(1200L21200L200319582)F 7 Presence Road, Somer Park Heathfield to	(Destination) - rom pick up points within a radius of 40km from place of business points within the Western Cape and Return.
1) AONPTR1161956	6 2) ILIOS TRAVEL (PTY) LTD 2005/026657/07	3) P.O BOX 2557, CLAREINCH, CAPE TOWN, 7740
4) not available	New OL	5) 1 x 9 (Seating)
6)		Gazette Number: NPTRNEW0019 (31 Jul 2019)
7.1.) Proposed List (7.1.1.) Tourist servi		
newnptrilios	eth (Blue Horizon Bay) (Origin), Port Elizabe s11111111(12001H12001H00323474)From eth to points situated within the RSA and ret	points situated within the Nelson Mandela Metropolitan area of
1) AONPTR1161957	7 2) ILIOS TRAVEL (PTY) LTD 2005/026657/07	3) P.O BOX 2557, CLAREINCH, CAPE TOWN, 7740
4) not available	New OL	5) 1 x 9 (Seating)
6)		Gazette Number: NPTRNEW0019 (31 Jul 2019)
7.1.) Proposed List (7.1.1.) Tourist servi		
		2
		8

7.1.1.1. Port Elizabeth (Blue Horizon Bay) (Origin), Port Elizabeth (Blue Horizon Bay) (Destination) iliosnewnptr475555(12001H12001H00323486) From points situated within the Nelson Mandela Metropolitan Area of Port Elizabeth to points situated within the Republic of South Africa and return. 3) P.O BOX 2557, CLAREINCH, CAPE TOWN, 7740 1) AONPTR1161958 2) ILIOS TRAVEL (PTY) LTD 2005/026657/07 4) not available New OL 5) 1 x 9 (Seating) NPTRNEW0019 (31 Jul 2019) 6) Gazette Number: 7.1.) Proposed List of Routes 7.1.1.) Tourist service 7.1.1.1. Durban CBD (Durban Metro) (Origin), Durban CBD (Durban Metro) (Destination) -NPTRTOURILS000011(1206LS1206LS00300932)The conveyance of tourists from place of business situated at 2 Palm Boulevard, Umhlanga Ridge, Durban to places of tourist interests or attractions within the boundaries of Kwa-Zulu Natal Province Only and return. 1) AONPTR1161959 2) ILIOS TRAVEL (PTY) LTD 3) P.O BOX 2557, CLAREINCH, CAPE TOWN, 7740 2005/026657/07 4) not available New OL 5) 1 x 9 (Seating) Gazette Number: NPTRNEW0019 (31 Jul 2019) 6) 7.1.) Proposed List of Routes 7.1.1.) Tourist service 7.1.1.1. Durban CBD (Durban Metro) (Origin), Durban CBD (Durban Metro) (Destination) -NPTRTOURILS000011(1206LS1206LS00300932)The conveyance of tourists from place of business situated at 2 Palm Boulevard, Umhlanga Ridge, Durban to places of tourist interests or attractions within the boundaries of Kwa-Zulu Natal Province Only and return.

1) AONPTR1161968 2) NTOKOZO ELHENGRAM WENTWORTB) P O Box 51, Mafikeng, Mafikeng, 2735 VAN DOU 9009195636081 4) not available New OL 5) 1 x 13 (Seating)

6)

7.1.) Proposed List of Routes

7.1.1.) Tourist service

7.1.1.1. Mmabatho City Centre (Mmabatho) (Origin), Mmabatho City Centre (Mmabatho) (Destination) nptrnewntokozo0021(1209Q51209Q500319828)Tourist conveyance from place of business situated at 975 Mossi Street, Unit 5, Mmabatho to places of tourist interest or attraction within the boundaries of RSA and return.

Gazette Number: NPTRNEW0019 (31 Jul 2019)

1) AONPTR1161970 2) ASDIA ECOVENTURES 2009/084085/23) The Drumcree House, 7 Westoe Road, Howbray, 7700 4) not available New OL 5) 1 x 8 (Seating) Gazette Number: NPTRNEW0019 (31 Jul 2019)

6)

7.1.) Proposed List of Routes

7.1.1.) Tourist service

7.1.1.1. City of Cape Town (Origin), City of Cape Town (Destination) - newnptrasdia001200(11003511003500319830)The conveyance of tourists from place of business situated in The Drumcree House, 7 Westoe Road, Howbray to places of tourists interest or attractions within the boundaries of RSA and return.


1) AONPTR1161980 2) PETER TE 451213508	,	TON ROAD, MILL PARK, PORT ELIZABETH,
4) not available New OL	5) 1 x 4 (Se	ating)
6)	Gazette Nur	mber: NPTRNEW0019 (31 Jul 2019)
7.1.) Proposed List of Routes		
7.1.1.) Tourist service		

7.1.1.1. Mill Park (Nelson Mandela Rural) (Origin), Cape Town CBD (City of Cape Town) (Destination) -NPTRTOURPETJOS(1200CK1209SS10319804)The conveyance of tourists from place of business situated at 3A Burton Road, Hill Park, Port Elizabeth to points situated within the Province of the Eastern Cape and from Cape Town to points situated within the Province of the Western Cape and return.

1) AONPTR1161985 2) VAST HORIZON TOURS (PTY) LTD 2019/103956/07	3) 8 Vincent Street, Mosselbay, Western Cape, 6500
4) not available New OL	5) 1 x 4 (Seating)
6)	Gazette Number: NPTRNEW0019 (31 Jul 2019)
7.1.) Proposed List of Routes	
7.1.1.) Tourist service	
	Rural) (Destination) - nveyance from place of business situated at 8 Vincent Street, or attractions within the boundaries of Limpopo and Mpumalanga
1) AONPTR1161991 2) CHRISTOPHER HENDRIK VAN RHEENEN 7101135099082	3) 35 11th Ave, Ravensmead, Cape Town, 7550
4) not available New OL	5) 1 x 13 (Seating)
6)	Gazette Number: NPTRNEW0019 (31 Jul 2019)
7.1.) Proposed List of Routes7.1.1.) Tourist service	
	Arnold Wilhelm) (Destination) - ourists conveyance from place of business situated at 35 11th s interests or attraction within the boundaries of RSA and return.
1) AONPTR1161992 2) MVURADONA SAFARI LODGE (PTY LTD 2014/098381/07) 3) P O Box 61068, Marlot Park, Mpumalanga, 1321
4) not available New OL	5) 1 x 10 (Seating)
6)	Gazette Number: NPTRNEW0019 (31 Jul 2019)
7.1.) Proposed List of Routes7.1.1.) Tourist service	
7.1.1.1. Kruger National Park (Kruger Park) (Origin), Kruger Na	tional Park (Kruger Park) (Destination) -
nptrnewmvuradona3200(12012812012800322258)Tou	rist conveyance from place of business situated at Co Raasblaar of tourists interest or attraction within Mpumalanga province and
1) AONPTR1161995 2) KIFF KOMBI TOURS 2016/353970/07	
4) not available New OL	5) 1 x 13 (Seating)
6)	Gazette Number: NPTRNEW0019 (31 Jul 2019)
7.1.) Proposed List of Routes	
7.1.1.) Tourist service7.1.1.1. Oranjezicht (Ebenezer / Hout Bay) (Origin), Oranjezich	t (Ebenezer / Hout Bay) (Dectination)
LKO78415(1200KS1200KS00241525)THE CONVEYA	NCE OF TOURISTS FROM CAPE TOWN TO PLACES OF VITHIN THE BOUNDARIES OF THE WESTERN CAPE
1) AONPTR1162000 2) CAPE TOUR TRANS SERVICES (PT LTD 2012/010440/07	Y)3) 21 SANTA FE CRESCENT, LA PALOMA, BIG BAY, 7441
4) not available New OL	5) 1 x 16 (Seating)
6)	Gazette Number: NPTRNEW0019 (31 Jul 2019)
	10

CONTINUES ON PAGE 386 - PART 4

This gazette is also available free online at www.gpwonline.co.za



7.1.) Proposed List of Routes 7.1.1.) Tourist service	
	ation) - urists conveyance from place of business situated at 21 Santa FE tourists interest or attractions within the boundaries of RSA and
1) AONPTR1162026 2) MEIROTTI TOURISM 2011/064355/23 4) not available New OL 6)	 3) P.O BOX 35883, MENLO PARK, PRETORIA, 0043 5) 1 x 4 (Seating) Gazette Number: NPTRNEW0019 (31 Jul 2019)
7.1.) Proposed List of Routes7.1.1.) Tourist service	
7.1.1.1. Melville (Northcliff) (Origin), Melville (Northcliff) (Destina conveyance from place of business situated at 103 6th attraction within the boundaries of RSA and return	ation) - newnptrmeirotti6522(1205G31205G300321243)Tourist Avenue, Melville, Johannesburg to places of tourists interest or
1) AONPTR1162027 2) SADDLEBAG SHUTTLES (PTY) LTD 2012/076560/07	3) PO BOX 791, VAALWATER, WATERBERG, 0560
4) not available New OL6)	5) 1 x 4 (Seating) Gazette Number: NPTRNEW0019 (31 Jul 2019)
7.1.) Proposed List of Routes7.1.1.) Tourist service	
	Destination) - nptrnewsddlebag2015(1201LT1201LT00321588)The ipfontein 53 KR, Vaalwater to places of tourists interest or
1) AONPTR1162028 2) SADDLEBAG SHUTTLES (PTY) LTD 2012/076560/07	3) PO BOX 791, VAALWATER, WATERBERG, 0560
4) not available New OL6)	5) 1 x 13 (Seating) Gazette Number: NPTRNEW0019 (31 Jul 2019)
7.1.) Proposed List of Routes7.1.1.) Tourist service	
	Destination) - nptrnewsaddlebag(1201LT1201LT00321591)Tourists ipfontein 53 KR, Vaalwater to places of tourists interest or
1) AONPTR1162030 2) KORHAAN PRIVATE TRANSFER (PT LTD 2019/165405/07	Y3) P O Box 14218, Hatfield, Pretoria, 0184
4) not available New OL6)	5) 1 x 6 (Seating) Gazette Number: NPTRNEW0019 (31 Jul 2019)
7.1.) Proposed List of Routes7.1.1.) Tourist service	
	ural) (Destination) - ts conveyance from place of business situated at 139 Mountgrace, tourists interest or attraction within the Gauteng and Mpumalanga
1) AONPTR1162045 2) SAFARI EXPLORE 2018/457216/07 4) not available New OL 6)	 3) P O Box 1197, Hoedspruit, Hoedspruit, 1380 5) 1 x 9 (Seating) Gazette Number: NPTRNEW0019 (31 Jul 2019)

11

7.1.) Proposed List of Routes7.1.1.) Tourist service

	Drakensberg Rural) (Destination) - ts conveyance from place of business situated at 478 Taaibos terests or attraction within the Limpopo province and return.
1) AONPTR1162046 2) SAFARI EXPLORE 2018/457216/07 4) not available New OL 6)	 3) P O Box 1197, Hoedspruit, Hoedspruit, 1380 5) 1 x 9 (Seating) Gazette Number: NPTRNEW0019 (31 Jul 2019)
7.1.) Proposed List of Routes7.1.1.) Tourist service	
	Drakensberg Rural) (Destination) - ts conveyance from place of business situated at 478 Taaibos f tourists interests or attraction within the boundaries of Limpopo
1) AONPTR1162053 2) MAPUTALAND MAGIC 2008/015244. 4) not available New OL	
6)	5) 1 x 15 (Seating) Gazette Number: NPTRNEW0019 (31 Jul 2019)
7.1.) Proposed List of Routes7.1.1.) Tourist service	
	uzi) (Destination) - ourist conveyance from place of business situated at Isimangaliso na Bay, Pietermaritzburg to places of tourists interest or attraction
1) AONPTR1162054 2) MARIUS COBUS DU PLOOY 7812215013088	3) 4 BON-FOI CLOSE, ZEVENDAL ESTATE, KUILSRIVER, 7700
4) not available New OL	5) 1 x 13 (Seating)
6)	Gazette Number: NPTRNEW0019 (31 Jul 2019)
7.1.) Proposed List of Routes7.1.1.) Tourist service	
	ty of Cape Town) (Destination) - onveyance of tourists from place of business situated at 37 Carlton attractions within the boundaries of Republic of South Africa and
1) AONPTR1162056 2) FAM MOSS 2016/282615/07	 3246 Bucharest Street, Cosmoscity Ext 3, Johannesburg, 2188
4) not available New OL6)	5) 1 x 4 (Seating) Gazette Number: NPTRNEW0019 (31 Jul 2019)
7.1.) Proposed List of Routes7.1.1.) Tourist service	
	estination) - nptrnewfamoss0121(11008Z11008Z00321597)Tourist ucharest street, Cosmos city, Johannesburg to places of tourists return.
1) AONPTR1162057 2) TASNEEM BREY 7305100117080	3) 16 SANDPIPER ROAD, GRASSY PARK, CAPE TOWN, 7941
4) not available New OL	5) 1 x 4 (Seating) Gazette Number NPTRNEW0019 (31 Jul 2019)
	12

	<i>(</i>)	GuLotto 1 1011001.	
	7.1.) Proposed List of Routes		
	7.1.1.) Tourist service 7.1.1.1. Grassy Park (City of Cape Town) (Origin), Grassy Park LKO94(120AWV120AWV00245274)THE CONVEYANC GRASSY PARK IN THE WESTERN CAPE PROVINCE ATTRACTIONS WITHIN THE BOUNDARIES OF RSA A	E OF TOURISTS FF TO PLACES OF TO	ROM PLACE OF BUSINESS SITUATED AT
1	I) AONPTR1162058 2) TASNEEM BREY 7305100117080	3) 16 SANDPIPER TOWN, 7941	ROAD, GRASSY PARK, CAPE
	4) not available New OL 6)	5) 1 x 8 (Seating) Gazette Number:	NPTRNEW0019 (31 Jul 2019)
	7.1.) Proposed List of Routes 7.1.1.) Tourist service		
	7.1.1.1. Grassy Park (City of Cape Town) (Origin), Grassy Park LKO94(120AWV120AWV00245274)THE CONVEYANC GRASSY PARK IN THE WESTERN CAPE PROVINCE ATTRACTIONS WITHIN THE BOUNDARIES OF RSA A	E OF TOURISTS FF TO PLACES OF TO	ROM PLACE OF BUSINESS SITUATED AT
	I) AONPTR1162067 2) CHASIN AFRICA 2018/611099/07	3) P O BOX 61432 1321	, MARLOTH PARK, MPUMALANGA,
) not available New OL ک)	5) 1 x 10 (Seating) Gazette Number:	NPTRNEW0019 (31 Jul 2019)
	7.1.) Proposed List of Routes 7.1.1.) Tourist service		
	 7.1.1.1 Nelspruit (Nelspruit) (Origin), Nelspruit (Nelspruit) (Desti NPTRTOURCHASINAFR(1207RO1207RO00323428)TI Oilfants Drive, Marloth Park in Mpumalanga to places of Mpumalanga and return. 	he conveyance of to	
1	I) AONPTR1162068 2) CHASIN AFRICA 2018/611099/07	3) P O BOX 61432 1321	, MARLOTH PARK, MPUMALANGA,
	4) not available New OL 6)	5) 1 x 10 (Seating) Gazette Number:	NPTRNEW0019 (31 Jul 2019)
	7.1.) Proposed List of Routes 7.1.1.) Tourist service		
7	7.1.1.1. Nelspruit (Nelspruit) (Origin), Nelspruit (Nelspruit) (Desti NPTRTOURCHASINAFR(1207RO1207RO00323428)TI Oilfants Drive, Marloth Park in Mpumalanga to places of Mpumalanga and return.	he conveyance of to	
2	AONPTR1162069 2) Sunrise Safari and Tours 2016/507425/ not available New OL S)	03) P.O Box 1956, N 5) 1 x 10 (Seating) Gazette Number:	/khuhlu, Mpumalanga, 1246 NPTRNEW0019 (31 Jul 2019)
	7.1.) Proposed List of Routes 7.1.1.) Tourist service		
	7.1.1.1. Kruger National Park (Kruger Park) (Origin), Kruger National Park (Kruger Park) (Origin), Kruger National Park (Kruger Park) (Origin), Kruger National Structure (Structure), Mathematical Structure), Mathematical Structure (Structure), Mathematical Structure), Mathematical Structure, S	conveyance from pla	ace of business situated at stand no 86A,
	AONPTR1162070 2) FINE ASSET INVESTMENTS 108 (PT	YB) P O Box 788 K	omatinort Komatinort 1340

1) AONPTR1162070 2) FINE ASSET INVESTMENTS 108 (PTY3) P O Box 788, Komatiport, Komatiport, 1340

not availat		LTD 2007/000001/07		
6)	ble N	lew OL	5) 1 x 10 (Seating) Gazette Number:	NPTRNEW0019 (31 Jul 2019)
7.1.) Propose 7.1.1.) Touri		Routes		
new	nptrfine85 loth Park,	Komatiepoort) (Origin), Komatipoort (Koma 0000(1201E11201E100321774)Tourists c Komatipoort to places of tourist interest or	onveyance from place	e of business situated at 1235 Oribi Ave,
1) AONPTR1	1162079 2) DURBAN HOME TOURS 2016/329865	/07 45 CHELSEA DF 4051	RIVE, DURBAN NORTH, DURBAN,
4) not availat 6)	ble N	lew OL	5) 1 x 4 (Seating) Gazette Number:	NPTRNEW0019 (31 Jul 2019)
7.1.) Propose 7.1.1.) Touri		Routes		
7.1.1.1. Durl NPT	ban CBD (FRTOURS ⁄e, Durban		yance of tourists fror	ion) - n place of business situated at 45 Chelsea pundaries of Kwazulu-Natal provinces and
1) AONPTR1	1162081 2) AFRICA SAFARI CONNEXION 2010/132827/23	3) 192 Buidekant S 6620	treet, Oudshoorn, WESTERN CAPE,
4) not availat 6)	ble N	lew OL	5) 1 x 4 (Seating) Gazette Number:	NPTRNEW0019 (31 Jul 2019)
7.1.) Propose 7.1.1.) Touri		Routes		
NPT	FRTOURA ekant Stre	BD (City of Cape Town) (Origin), Cape Tow SCONXN(1209SS1209SS00323287)The et, Outshoorn in Western Cape to places o a and return.	conveyance of touris	
1) AONPTR1	1162085 2) BASIL BERESFORD PATTISON-BACC 7208215123086	18) 5 Diaz Street, Lo	chnerhof, Strand North, 7140
 AONPTR1 not availat 6) 		,	5) 1 x 22 (Seating)	chnerhof, Strand North, 7140 NPTRNEW0019 (31 Jul 2019)
4) not availat	ble N ed List of F	Ź 7208215123086 Jew OL	5) 1 x 22 (Seating)	
4) not availab 6) 7.1.) Propose 7.1.1.) Touri 7.1.1.1. City conv	ble N ed List of F ist service r of Cape T veyance of	´ 7208215123086 New OL Routes Town (Origin), City of Cape Town (Destinat	5) 1 x 22 (Seating) Gazette Number: ion) - newbasilnptr02 t 5 Diaz Street, Loch	NPTRNEW0019 (31 Jul 2019) 20220(11003511003500323494)The nerhof, Strand North in Cape Town to places
4) not availab 6) 7.1.) Propose 7.1.1.) Touri 7.1.1.1. City conv	ble N ed List of F ist service of Cape T veyance of purist intere	7208215123086 lew OL Routes fown (Origin), City of Cape Town (Destinat f tourists from place of business situated a ests or attractions within the boundaries of	5) 1 x 22 (Seating) Gazette Number: ion) - newbasilnptr02 t 5 Diaz Street, Loch	NPTRNEW0019 (31 Jul 2019) 20220(11003511003500323494)The nerhof, Strand North in Cape Town to places
 4) not availat 6) 7.1.) Propose 7.1.1.) Touri 7.1.1.1. City convolution 7.1.2.) Chart 7.1.2.1. City poin 	ble N ed List of F ist service of Cape T veyance of burist intere- ter service of Cape T	7208215123086 lew OL Routes Town (Origin), City of Cape Town (Destinat f tourists from place of business situated a ests or attractions within the boundaries of Town (Origin), City of Cape Town (Destinat	5) 1 x 22 (Seating) Gazette Number: ion) - newbasilnptr02 t 5 Diaz Street, Loch Port Elizabeth, Limp ion) - basilnewnptr22	NPTRNEW0019 (31 Jul 2019) 20220(11003511003500323494)The nerhof, Strand North in Cape Town to places
 4) not availat 6) 7.1.) Propose 7.1.1.) Touri 7.1.1.1. City convolution 7.1.2.) Chart 7.1.2.1. City poin and 	ble N ed List of F ist service of Cape T veyance of burist intere- ter service of Cape T nts situates return.	7208215123086 lew OL Routes Town (Origin), City of Cape Town (Destinat f tourists from place of business situated a ests or attractions within the boundaries of Town (Origin), City of Cape Town (Destinat	 5) 1 x 22 (Seating) Gazette Number: ion) - newbasilnptr02 t 5 Diaz Street, Loch Port Elizabeth, Limp ion) - basilnewnptr22 iness situated at 5 D 3) PO BOX 50656, 5) 1 x 20 (Seating) 	NPTRNEW0019 (31 Jul 2019) 20220(11003511003500323494)The nerhof, Strand North in Cape Town to places opo, Gauteng and return. 222(11003511003500323491)From pick up

7.1.1.) Tourist service

7.1.1.1. Milnerton (City of Cape Town) (Origin), Milnerton (City of Cape Town) (Destination) -NPTRNEWJANA548(120AWN120AWN00321450)Tourists conveyance from place of business situated at 73 Ascot Road, Milnerton, Cape town to places of tourist interest or attraction within the boundaries of RSA and return. 1) AONPTR1162088 2) SUNROCK GUESTHOUSE (PTY) LTD 3) 11 PARK STR, KEMPTON PARK, KEMPTON PARK, 2006/031066/07 1620 4) not available New OI 5) 1 x 13 (Seating) Gazette Number: NPTRNEW0019 (31 Jul 2019) 6) 7.1.) Proposed List of Routes 7.1.1.) Tourist service 7.1.1.1. Kempton Park (Kempton Park/Tembisa) (Origin), Kempton Park (Kempton Park/Tembisa) (Destination) -NPTRTOURSUNROCK(1205LY1205LY100323426)The conveyance of tourists from place of business situated at 11 Park Street, Kemptonpark in Gauteng to places of tourist interests or attractions within the boundaries of Republic of South Africa and return. 1) AONPTR1162106 2) MANNGOLOANE FRANCINA MANYAMA) 190 Petunia Street, Doornpoort, Pretoria, 0186 8301011616087 4) not available New OL 5) 1 x 4 (Seating) Gazette Number: NPTRNEW0019 (31 Jul 2019) 6) 7.1.) Proposed List of Routes 7.1.1.) Tourist service 7.1.1.1. Doornpoort (Pretoria) (Origin), Doornpoort (Pretoria) (Destination) -NPTRTOURMANFRAMANY(12056A12056A00322838)The conveyance of tourists from place of business situated at 190 Petunia Street, Doornpoort in Pretoria to places of tourists or attractions within the boundaries of Republic of South Africa and return 1) AONPTR1162108 2) AQUA TOURS AND TRANSFERS (PTY3) PO BOX 14104, VORNA VALLEY, JOHANNESBURG, LTD 2016/154687/07 2001 4) not available New OL 5) 1 x 4 (Seating) Gazette Number: NPTRNEW0019 (31 Jul 2019) 6) 7.1.) Proposed List of Routes 7.1.1.) Tourist service 7.1.1.1. Umgeni Park (Durban Metro) (Origin), Umgeni Park (Durban Metro) (Destination) -NPTRTOURAQT&T(1206M61206M600322948)The conveyance of tourists from place of business situated at 9 Fairways Office Park, MT Edgecombe in Kwazulu-Natal to places of tourists interests or attractions within the boundaries of Republic of South Africa and return. 1) AONPTR1162109 2) AQUA TOURS AND TRANSFERS (PTY3) PO BOX 14104, VORNA VALLEY, JOHANNESBURG, LTD 2016/154687/07 2001 4) not available New OL 5) 1 x 4 (Seating) Gazette Number: NPTRNEW0019 (31 Jul 2019) 6) 7.1.) Proposed List of Routes 7.1.1.) Tourist service 7.1.1.1. Umgeni Park (Durban Metro) (Origin), Umgeni Park (Durban Metro) (Destination) -NPTRTOURAQT&T(1206M61206M600322948)The conveyance of tourists from place of business situated at 9 Fairways Office Park, MT Edgecombe in Kwazulu-Natal to places of tourists interests or attractions within the boundaries of Republic of South Africa and return. 1) AONPTR1162110 2) AQUA TOURS AND TRANSFERS (PTY3) PO BOX 14104, VORNA VALLEY, JOHANNESBURG, LTD 2016/154687/07 2001 4) not available New OI 5) 1 x 4 (Seating) 15

6)	Gazette Number: NPTRNEW0019 (31 Jul 2019)
7.1.) Proposed List of Routes7.1.1.) Tourist service	
	Durban Metro) (Destination) - onveyance of tourists from place of business situated at 9 Fairways es of tourists interests or attractions within the boundaries of
1) AONPTR1162111 2) AQUA TOURS AND TRANSFERS (F LTD 2016/154687/07	PTY3) PO BOX 14104, VORNA VALLEY, JOHANNESBURG, 2001
4) not available New OL 6)	5) 1 x 4 (Seating) Gazette Number: NPTRNEW0019 (31 Jul 2019)
7.1.) Proposed List of Routes7.1.1.) Tourist service	
7.1.1.1. Umgeni Park (Durban Metro) (Origin), Umgeni Park (I NPTRTOURAQT&T(1206M61206M600322948)The c	Durban Metro) (Destination) - onveyance of tourists from place of business situated at 9 Fairways es of tourists interests or attractions within the boundaries of
1) AONPTR1162113 2) FOXY CROCODILE (PTY) LTD 2016/208535/07	3) 4401 SEEKOEI ROAD, MARLOTH PARK, MPUMALANGA, 1320
4) not available New OL 6)	5) 1 x 10 (Seating) Gazette Number: NPTRNEW0019 (31 Jul 2019)
7.1.) Proposed List of Routes 7.1.1.) Tourist service	
	stination) - 2)The conveyance of tourists from place of business situated at places of tourist interests or attractions within the boundaries of
1) AONPTR1162114 2) TREVOR ANDREW CLARKE 6301215201084	3) 18 Acutts Drive, Everton Gillitts, KZN, 3610
4) not available New OL 6)	5) 1 x 6 (Seating) Gazette Number: NPTRNEW0019 (31 Jul 2019)
7.1.) Proposed List of Routes 7.1.1.) Tourist service	
	tro) (Destination) - conveyance of tourists from place of business situated at 18Acutts terests or attractions within the boundaries of Republic of South
1) AONPTR1162115 2) MR NTIWANE 7803185503083 4) not available New OL 6)	3) PO BOX 22, NELSPRUIT, NELSPRUIT, 1200 5) 1 x 13 (Seating) Gazette Number: NPTRNEW0019 (31 Jul 2019)
7.1.) Proposed List of Routes7.1.1.) Tourist service	
7.1.1.1. Nelspruit (Nelspruit) (Origin), Nelspruit (Nelspruit) (De	stination) - newnptrntiwane300(1207RO1207RO00322123)Tourist wn Street, Midcity 3rd floor, Nelspruit to places of tourist interest or

392 No. 42654 GOVERNMENT GA	ZETTE, 23 AUGUST 2019
 AONPTR1162117 2) SIHLAHLASENKOSI CONSULTING (PTY) LTD 2018/487515/07 not available New OL 	 3) 49 Ann Street Clayville East, Olifantsfontein, JOHANNESBURG, 1666 5) 1 x 6 (Seating)
6)	Gazette Number: NPTRNEW0019 (31 Jul 2019)
7.1.) Proposed List of Routes7.1.1.) Tourist service	
	N (Destination) - e conveyance of tourists from place of business situated at 49 of tourist interests or attractions within the boundaries of Republic
1) AONPTR1162120 2) SELWYN LURNER 5907155014088 4) not available New OL 6)	 3) 4 Claude Urban Drive, Sedgefield, Western Cape, 6573 5) 1 x 8 (Seating) Gazette Number: NPTRNEW0019 (31 Jul 2019)
7.1.) Proposed List of Routes 7.1.1.) Tourist service	
7.1.1.1. Cape Town CBD (City of Cape Town) (Origin), Cape T NPTRTOURLURSELWYN(1209SS1209SS00323071)	own CBD (City of Cape Town) (Destination) - The conveyance of tourists from places of business situated at 4 aces of tourists interests or attractions within the boundaries of
1) AONPTR1162126 2) BLUNDEN COACH TOURS 2004/017549/23	3) P.O. BOX 4363, KORSTEN, PORT ELIZABETH, 6001
4) not available New OL	5) 1 x 31 (Seating)
6) 7.1.) Proposed List of Routes	Gazette Number: NPTRNEW0019 (31 Jul 2019)
7.1.1.) Tourist service	
	ndustria (City of Cape Town) (Destination) - e conveyance of tourists from place of business situated at fown to places of tourist interests or attractions within the
1) AONPTR1162127 2) BLUNDEN COACH TOURS 2004/017549/23	3) P.O. BOX 4363, KORSTEN, PORT ELIZABETH, 6001
4) not available New OL6)	5) 1 x 31 (Seating) Gazette Number: NPTRNEW0019 (31 Jul 2019)
7.1.) Proposed List of Routes 7.1.1.) Tourist service	
7.1.1.1. Airport Industria (City of Cape Town) (Origin), Airport In NPTRTOURBLUNDEN(1209TH1209TH00323327)The	ndustria (City of Cape Town) (Destination) - e conveyance of tourists from place of business situated at fown to places of tourist interests or attractions within the
1) AONPTR1162130 2) ALOE DRIFT SAFARIS CC	3) P.O. BOX 5902, WALMER, PORT ELIZABETH, 6065
2005/043050/23 4) not available New OL 6)	5) 1 x 13 (Seating) Gazette Number: NPTRNEW0019 (31 Jul 2019)
7.1.) Proposed List of Routes 7.1.1.) Tourist service	
	elson Mandela Rural) (Destination) - POINTS SITUATED WITHIN THE NELSON MANDELA OINTS SITUATED WITHIN THE REPUBLIC OF SOUTH AFRICA 17

AND RETURN.

1) AONPTR1162140	D 2) MATAKATAKA TOURS AND SAFARIS (PTY) LTD TOURS AND SAFARIS (PT LTD 2015/218489/07		HOEDSPRUIT, MOPANI, 1380
 4) not available 6) 	New OL	5) 1 x 6 (Seating) Gazette Number:	NPTRNEW0019 (31 Jul 2019)
7.1.) Proposed List of 7.1.1.) Tourist service			
NPTRTOUF	(Drakensberg Rural) (Origin), Hoedspruit (D RMATAKATAKA(1209C51209C500323300) et, Hoedspruit to places of tourist interests o	The conveyance of t	ourists from place of business situated at 455
 1) AONPTR1162242	2 2) INTERCAPE FERREIRA MAINLINER (PTY)LTD 1994/005758/07	3) P.O. BOX 618,	BELLVILLE, 7538
4) LGPGP0181703 6)	Additional Authority	5) 1 x 51 (Seating Gazette Number:) NPTRNEW0019 (31 Jul 2019)
7.1.) Proposed List (7.1.1.) Tourist servio			
,			
INTERNEW Montreal Dr	e Town (Origin), Airport Industria (City of Ca /NPTR21000(1100351209TH00323648)The rive and Morris Close, Airport Industrial, Cap pemfontein and Upington to places of tourist	e conveyance of tour be Town, Pretoria, Di	ists from place of business situated at c/o urban, Port Elizabeth, Mosselbay, East
7.1.2.) Charter servi	ice		
GPBRCCH/ National Ro Board route Destination: within the p Origin: Fron Description: within the b the Province	e code:	eyance : Charter typ n the boundaries of th teng. in the Province of Ga	he Republic of South Africa and back to points auteng to points with a common destination
7.1.3.) Bus-type-ser	rvice		
GPINTERB Proceed fro Smith Stree via NMR Av Pietermaritz		N JOÚRNEY: DURÉ e (Opposite Tropican ation Intercape office I3 Western Freeway, rt Buthuli Road (R10	BAN TO PRETORIA a Hotel) pick up passengers and proceed via e (NMR Ave) pick up passengers and proceed Marion Hill toll Road (N3) direction 3) right into Burger Road stop at Intercape

Office pick up passengers, turn left into Boshoff Street (M40), Chatterton Road (M40) and join N3 direction Mooi rivier take P170 off ramp to Escourt Midway Caltex drop and pick up passengers return to N3 turn left direction Swinburne/ Montrose drop and pick up passenger return to the N3 turn left Harrismith take N5 off ramp right into Mckenchnie Street stop at shell garage drop and pick up passengers proceed to N3 via Murry Street, Plein Street and Warden Street stay on N3 take R23 off ramp towards Heidelberg take Schoeman Street turn off stop at Corner Motors drop and pick up passengers proceed via R23/R103 to N3 take Southern bypass (N3/N12) off ramp turn left onto M2 right onto De Villiers Graaff (M1) take Smit Street off ramp right into Bicard Street left into Leyds Street and proceed to Johannesburg Park City Transit Centre drop passengers turn right into Rissik Street left into Wolmarans Street proceed to M1 off ramp direction Midrand take New Road (M71) turn off to Caltex North drop off passengers and return to N1 and proceed to Pretoria Station stop at 1928 Building at Intercape Office drop passengers and proceed to place of business. Routes through a town may be changed to apply to the terms and conditions of the local authorities. The permit holder is not obliged to arrange a trip if there is no confirmed bookings on the specific route. Certain portions of the route or the whole route may be taken if required. The permit holder is permitted to co-ordinate all trips and routes to be joined. Permit holder to deviate from time table on any trip 4 hours before or after as stipulated on the time table.

	Day Bus – Re None/0730	eturn Journey: Durban beach – Intercape Office Marine Parade Drive, Tropicana Hotel
	0800/0830	Durban - Intercape office Motorcoach Terminal, Durban Station
	0930/0940	Pietermaritzburg – Intercape office Burger Street opposite McDonalds
	1055/1100	Estcourt – Midway Caltex Service Station
	1215/1230	Swinburne – Montrose Shell Ultra City
	1245/1250	Harrismith – Shell garage, parking in front of flats, Mchecknie Street
	1525/1530	Heidelberg – Corner Motors, C/o Schoeman & Old Durban Rd (BP garage)
	1610/1615	Johannesburg – Intercape Office, Park City Transit centre, JHB Station
	1640/1645 1710/1715	Midrand – Egoli Caltex Star Shop (M71) N1 Pretoria Station – c/o Paul Kruger & Scheiding Street, Office 4
		- Return journey
		top
	None/1000	Durban - Intercape office Motorcoach Terminal, Durban Station
	1050/1100	Durban beach – Intercape Office Marine Parade Drive, Tropicana Hotel
	1200/1210	Pietermaritzburg – Intercape office Burger Street opposite McDonalds
	1415/1430	Swinburne – Montrose Shell Ultra City
	1445/1450 1740/1745	Harrismith – Shell garage, parking in front of flats, Mchecknie Street Johannesburg – Intercape Office, Park City Transit centre, JHB Station
	1810/1815	Midrand – Egoli Caltex Star Shop (M71) N1
	1840/1845	Pretoria Station – c/o Paul Kruger & Scheiding Street, Office 4
	Night Bus – F	Return journey
		top
	None /2100	Durban - Intercape office Motorcoach Terminal, Durban Station
	2115/2200 2300/2310	Durban beach – Intercape Office Marine Parade Drive, Tropicana Hotel Pietermaritzburg – Intercape office Burger Street opposite McDonalds
	0140/0200	Swinburne – Montrose Shell Ultra City
	0540/0545	Johannesburg – Intercape Office, Park City Transit centre, JHB Station
	0610/0615	Midrand – Egoli Caltex Star Shop (M71) N1
	0640/0645	Pretoria Station – c/o Paul Kruger & Scheiding Street, Office 4, PTA
7122	Protoria CPD) (Pretoria) (Origin), Durban CBD (Durban Metro) (Destination) -
7.1.3.2.		IS001A(1205N92206LS10206081)FORWARD JOURNEY: PRETORIA TO DURBAN
		n place of business to Pretoria Station, 1928 building pick up passengers and proceed via Scheiding Street
		man Street left into Jacobs Maree Street onto Schubart Street (R101) which becomes Ben Schoeman
	Highway (N1	4) direction Midrand stop at Egoli Caltex Star Shop South, pick up passengers and proceed to
		g Park City transit Centre, Intercape Office pick up passengers and proceed right into Rissik Street left into
		Street towards De Villers, Graaff Motorway (M1) off ramp stay on M2 take Eastern bypass (N13/N12) off
		elberg stop at Corner Motors, drop and pick up passengers proceed on the N3 take warden turn off into
		reet, drop off and pick up passengers return to N3 via N5 take S790 to Swinburne/ Montrose, drop and pick rs return to N3 towards Escourt take P170 turn off to Escourt Midway Caltex drop and pick up passengers
		direction Mooi Rivier take Townbush off ramp towards Piertermaritzburg follow Chatterton Road (M40),
		et (M40)turn right into Loop Street, left into Chief Albert Luthuli Road (R103) left into Burger Street stop at
		ce drop and pick up passengers and proceed to Boshoff Street turn right towards New EnglandRoad and
		tion Durban take Alice Street (M14) and proceed to Durban Station Intercape office at NMR Avenue drop
		and proceed to Old Fort Road right into Brickhill Road, West street Mall and stop at Marine Parade drive
		opicana Hotel) drop passengers and proceed to place of business.
	Forward Jour Day bus	ney
		top
	None/0600	Pretoria Station – c/o Paul Kruger & Scheiding Street, Office 4
	0625/0630	Midrand – Egoli Caltex Star Shop (M71) N1
	0800/0830	Johannesburg – Intercape Office, Park City Transit centre, JHB Station
	0910/0915	Heidelberg – Corner Motors, C/o Schoeman & Old Durban Rd (BP garage)
	1125/1130	Harrismith – Shell garage, parking in front of flats, Mchecknie Street Swinburne – Montrose Shell Ultra City
	1145/1230 1340/1345	Swindurne – Montrose Snell Ultra City Estcourt – Midway Caltex Service Station
	1.740/1.747	

1340/1345 Estcourt - Midway Caltex Service Station

1440/1445 Pietermaritzburg - Intercape office Burger Street opposite McDonalds

1605/1610 Durban - Intercape office Motorcoach Terminal, Durban Station

Durban beach - Intercape Office Marine Parade Drive, Tropicana Hotel 1645/None Midday forward journey

Time Stop

None/0930 Pretoria Station – c/o Paul Kruger & Scheiding Street, Office	None/0930	Pretoria Station -	 c/o Paul Kruger 	& Scheiding Street	. Office 4
---	-----------	--------------------	-------------------------------------	--------------------	------------

Midrand – Egoli Caltex Star Shop (M71) N1 0940/0945

1030/1100 Johannesburg - Intercape Office, Park City Transit centre, JHB Station 1410/1415 Swinburne – Montrose Shell Ultra City

- 1640/1645
- Pietermaritzburg Intercape office Burger Street opposite McDonalds 1740/1745 Durban - Intercape office Motorcoach Terminal, Durban Station

1815/None Durban beach - Intercape Office Marine Parade Drive, Tropicana Hotel

7.1.3.3. Pretoria CBD (Pretoria) (Origin), East London (Buffalo City Rural) (Destination) -

GPINTERBUS002A(1205N93204D210206083)FORWARD JOURNEY: PRETORIA to EAST LONDON VIA UMTATA Proceed from place of business to Pretoria Station, 1928 building pick up passengers and proceed via Scheiding Street right into Bosman Street left into Jacobs Maree Street onto Schubart Street (R101) which becomes Ben Schoeman Highway (N14) direction Midrand stop at Egoli Caltex Star Shop South, pick up passengers and proceed to Johannesburg Park City transit Centre, Intercape Office pick up passengers and proceed right into Rissik Street left into Wolmarans Street towards De Villers, Graaff Motorway (M1) off ramp stay on M2 take Eastern bypass (N13/N12) off ramp to Hiedelberg stop at Corner Motors, drop and pick up passengers proceed on the N3 take warden turn off into Mckehnie Street, drop off and pick up passengers return to N3 via N5 take S790 to Swinburne/ Montrose, drop and pick up passengers return to N3 towards Escourt take P170 turn off to Escourt Midway Caltex drop and pick up passengers return to N3 direction Mooi Rivier take Townbush off ramp towards Piertermaritzburg follow Chatterton Road (M40), Boshoff Street (M40)turn right into Loop Street , left into Chief Albert Luthuli Road (R103) left into Burger Street stop at Intercape office drop and pick up passengers and proceed via Albert Luthuli Road (R103) right into Alexandra Road (R56) Richmond Road (R56) take R612 to Ixopo take R56 and R408 to Umzimkulu stop at Total Garage drop and pick up passengers, proceed via Hope Street (R56) to Kokstad stop at Engen Garage, Wimpy drop and pick up passengers and return to N2 direction Mount Frere stop at Steady Service Station drop and pick up passengers, N2 to Qumbu stop at Shell Service station drop and pick up passengers. N2 to Umtata stop at Shell Ultra City drop and pick up passengers. N2 to Idutywa stop at B.P Garage in Main Road drop and pick up passengers. N2 to Butterworth take High Road turn off stop at Ellerines drop off and pick up passengers. Return to N2 direction East London take North Expressway (R72) right into commercial road, left into North street (M4) left into Cambridge Street proceed to East London Station stop in Station Street drop passengers proceed to East London Windmill via Fleet Street, Fitz Patrick Road right into Moore Street and stop at Intercape Office Windmill drop and pick up passengers and proceed to place of business. Forward Journey

- Time Stop
- None/1600 Pretoria Station - c/o Paul Kruger & Scheiding Street, Office 4
- Midrand Egoli Caltex Star Shop (M71) N1 1625/1630
- 1700/1730 Johannesburg - Intercape Office, Park City Transit centre, JHB Station
- 2050/2055 Harrismith - Shell garage, parking in front of flats, Mchecknie Street
- Swinburne Montrose Shell Ultra City 2110/2130
- 0005/0010 Pietermaritzburg - Intercape office Burger Street opposite McDonalds
- 0140/0145 Ixopo - Ichope Corner, Engen Lust Service Station
- 0220/0225 Umzikulu - Total Garage, (R56)
- Kokstad Engen Garage, Wimpy 0335/0355
- 0515/0520 Mount Frere - Steady Serivce Station
- Qumbu Shell Service Station 0555/0600
- 0700/0705 Umtata - Intercape Office, Shell Ultra City, N12 Highway @ Whistle Stop
- 0800/0805 Idutywa - BP Garage, Main Road
- Butterworth Ellerines on Highway 0835/0840
- 0955/1000 East London Station – Railway Station
- East London Intercape office, Windmill Park, Moore Street 1010/None
- 7.1.3.4. Pretoria CBD (Pretoria) (Origin), East London (Buffalo City Rural) (Destination) -

GPINTERBUS002B(1205N93204D210206086)RETURN JOURNEY:EAST LONDON TO PRETORIA VIA UMTATA East London to Pretoria via Umtata

Proceed from place of business to Intercape Office at Windmill, Moore Street pick up passengers, proceed via Esplanade Road (M13), Fleet Street, Fitz Patrick Road (R72) to East London Railway station pick up passengers proceed on North East Expressway (R72), take N2 to Butterworth turn left into High Road and stop at Ellerines pick up and drop off passengers, N2 to Idutywa stop at BP Garage, Main Road drop and pick up passengers, N2 to Umtata stop at Shell Ultra City (N2) drop off and pick up passengers, N2 to Qumbu stop at Shell Service Station drop and pick up passengers, N2 to Mount Frere stop at Steady's Service Station drop and pick up passengers proceed on N2 take Hope Street (R56) turn off to Kokstad stop at Engen Garage (Wimpy) drop and pick up passengers return to N2 take R56 turn off to Umzimkulu stop at Total Garage drop off and pick up passengers, proceed and take R408 turn off into Ixopo and stop at Engen Garage drop and pick up passengers, return to R56 via P408 and R612 proceed via Richmond Road R56, Alexandra Road, right into Burger Road stop at Intercape Office pick up passengers, turn left into Boshoff Street (M40), Chatterton Road (M40) and join N3 direction Mooi rivier take P170 off ramp to Escourt Midway Caltex drop and pick up passengers return to N3 turn left direction Swinburne/ Montrose drop and pick up passenger return to the N3 turn left Harrismith take N5 off ramp right into Mckenchnie Street stop at shell garage drop and pick up passengers proceed to N3 via Murry Street, Plein Street and Warden Street stay on N3 take R23 off ramp towards Heidelberg take Schoeman Street turn off stop at Corner Motors drop and pick up passengers proceed via R23/R103 to N3 take Southern bypass (N3/N12) off ramp turn left onto M2 right onto De Villiers Graaff (M1) take Smit Street off ramp right into Bicard Street left into Leyds Street and proceed to Johannesburg Park City Transit Centre drop passengers turn right into Rissik Street left into Wolmarans Street proceed to M1 off ramp direction Midrand take New Road (M71) turn off to Caltex North drop off passengers and return to N1 and proceed to Pretoria Station stop at 1928 Building at Intercape Office drop passengers and proceed to place of business.

Routes through a town may be changed to apply to the terms and conditions of the local authorities. The permit holder is not obliged to arrange a trip if there is no confirmed bookings on the specific route. Certain portions of the route or the whole route may be taken if required. The permit holder is permitted to co-ordinate all trips and routes to be joined. Permit holder to deviate from time table on any trip 4 hours before or after as stipulated on the time table. East London - Intercape office, Windmill Park, Moore Street

None/1400

1550/1555	Butterworth – Ellerines on Highway
1625/1630	Idutywa – BP Garage, Main Road
1735/1745	Umtata – Intercape Office, Shell Ultra City, N12 Highway @ Whistle Stop
1855/1900	Qumbu – Shell Service Station
1935/1940	Mount Frere – Steady Serivce Station
2125/2140	Kokstad – Engen Garage, Wimpy
2255/2300	Umzikulu – Total Garage, (R56)
2325/2330	Ixopo – Ichope Corner, Engen Lust Service Station

- 0115/0125 Pietermaritzburg Intercape office Burger Street opposite McDonalds
- 0345/0410 Swinburne Montrose Shell Ultra City
- 0425/0430 Harrismith Shell garage, parking in front of flats, Mchecknie Street
- 0800/0810 Johannesburg Intercape Office, Park City Transit centre, JHB Station
- 0830/0835 Midrand Egoli Caltex Star Shop (M71) N1
- 0910/None Pretoria Station c/o Paul Kruger & Scheiding Street, Office 4

7.1.3.5. Pretoria CBD (Pretoria) (Origin), East London (East London) (Destination) -

GPINTERBUS003A(1205N9320AEU10206087)FORWARD JOURNEY: PRETORIA TO EAST LONDON VIA QUEENSTOWN

Proceed from place of business to Pretoria Station, 1928 building pick up passengers and proceed via Scheiding Street right into Bosman Street left into Jacobs Maree Street onto Schubart Street (R101) which becomes Ben Schoeman Highway (N14) direction Midrand stop at Egoli Caltex Star Shop South, pick up passengers and proceed to Johannesburg Park City transit Centre, Intercape Office pick up passengers and proceed right into Rissik Street left into Wolmarans Street towards De Villers, Graaff Motorway (M1) off ramp stay onto South Bypass (N12/N1) which becomes the N1 take R57 Golden Highway Off ramp towards Vanderbijl turn right onto R42 and stop at Habel Motors drop and pick up passengers, join N1 highway direction Kroonvaal stop at Shell Ultra City drop and pick up passengers, N1 to Kroonstad stop at Shell Ultra City Whistle stop at EP Building drop and pick up passengers, and return to stateway, turn left on R30 via Theunissen and Brandfort to join, N1 direction Bloemfontein take Nelson Mandela drive (N8) off ramp right in Parfitt Ave (R48) into Park Ave (Bloemfontein) stop at Intercape Office drop and pick up passengers proceed right at Press Boshoff street left at President Ave right to Church street (M30) and join N6, proceed on N6 to Reddersburg Stop Main Road drop and pick up passengers N6 to Smithfield stop Caltex Garage drop and pick up passengers, N6 Jamestown stop at Impala Restaurant drop and pick up passengers N6 to Queenstown drop and pick up passengers at Intercape Office Sasol Garage proceed via Griffith Street left into Queens Road and stop at Queenstown Railway Station drop and pick up passengers, proceed on N6 to Cathcart stop at Roval Hotel drop and pick up passengers, N6 to Stutterheim stop at Stutterheim Delta (Shell) drop and pick up passengers, take R346 Reserve Road to King Williams Town stop at Railway Station drop and pick up passengers, return to Alexandra Road (N2) via Mdantsane take North East expressway R72 off Ramp, Right on Commercial Road Left into North Street (M14), right on Cambridge Street, left on Terminus Street, right into Station Street and stop at the Railway Station drop off and proceed to Fleet Street R72, left on Fitz Patrick road into Moore Street and stop at Windmill (Intercape Office) drop off Passengers proceed to place of business

Forward Journey	
Time Stop	
None/1600	Pretoria Station – c/o Paul Kruger & Scheiding Street, Office 4
1625/1630	Midrand – Egoli Caltex Star Shop (M71) N1
1700/1730	Johannesburg – Intercape Office, Park City Transit centre, JHB Station
1925/1935	Vanderbijl - Habel Motors, Main Barrage Road. (Shell Garage)
2010/2025	Kroonvaal – Engen garage
2105/2110	Kroonstad – Shell Ultra City @ Whistle Stop
2220/2225	Welkom – EP Building, 17A Buitenstreet (Behind Shoprite Checkers)
0010/0030	Bloemfontein – Intercape Office, Tourist Centre, Park Ave
0110/0115	Reddersburg – Main Road
0200/0205	Smithfield – Caltex Garage, Hoofstraat
0305/0310	Aliwal North – Balmoral Hotel Somerset road
0350/0355	Jamestown – Impala Restaurant
0510/0515	Queenstown Office – Intercape office, Queensdrive
0520/0540	Queenstown – Intercape Office, next to Sasol Garage in Cathcart road
0625/0630	Cathcart – Royal Hotel, c/o Main and Carnavon Road
0710/0715	Stutterhiem – Stutterhiem Delta Hotel (Shell), c/o Maclean Street and Hill
0815/0820	King Williams Town – Railway Station, Grey Street
0900/0910	East London Station – Railway Station
0930/None	East London – Intercape Office, Windmill Park, Moore Street
	,,,,,,,

7.1.3.6. Pretoria CBD (Pretoria) (Origin), East London (Buffalo City Rural) (Destination) -GPINTERBUS003B(1205N93204D210206089)RETURN JOURNEY:EAST LONDON TO PRETORIA VIA QUEENSTOWN

Proceed from Place of business to Intercape Office at Windmill, Moore Street pick up passengers proceed via Esplanade Road (M13), Fleet Street, Fitzpatrick Road (R27) to East London Railway Station pick up passengers proceed onto North East Express Way (R27) take N2 turn off to King Williams Town, stop at King Williams Town Railway Station drop and pick up passengers proceed via R346 Alexander Road to Stutterheim Delta (Shell) stop at Maclean Street drop and pick up passengers at Royal Hotel, N6 to Queenstown, drop and pick up passengers, left into Shepstone Street on the N6 to Jamestown drop and pick up passengers at Impala Resturant, N6 to Alliwal North Somerset St drop and pick up passengers at Balmoral Hotel, N6 to Rouxville drop and pick up passengers at Magogos Place, N6 to Smithfield drop and pick up passengers at Caltex Garage, N6 to Reddersburg drop and pick up passengers Main St Cafi, N6 to Bloemfontein proceed to park Road and stop at Tourist and Information Centre drop and pick up passengers proceed to N1 via Nelson Mandela Drive (N8) take N1 off ramp direction Wineburg turn left on R30 via Brandfort and Theunissen to Welkom, turn right into Stateway stop at EP Building in Buiten Street drop and pick up passengers, return to N1 via R710 and R34 to kroonstad stop at Shell Ultra City Whistle stop drop and pick up passengers, N1 to Kroonvaal stop at Engen Garage drop and pick up passengers, proceed on N1 and take R42 to Vanderbijl stop at Habel Motors drop and pick up passengers, take Golden Highway (R57) and join N1 direction Johannesburg, take Smit Street (M10) off ramp right into Biccard Street left into Leyds Street and proceed to Johannesburg Park City Transit Centre drop passengers turn right into Rissik Street left into Wolmerans Street proceed to M1 off ramp direction Midrand take new Road (M71) turn off to Caltex North drop passengers, return to N1 and proceed to Pretoria Station stop at 1928 Building at Intercape Office drop passengers proceed to place of business. **RETURN JOURNEY:** TIME STOP None/ 1630 EAST LONDON - Intercape Office, Windmill Park, Moore Street Beach front 1640/1645 EAST LONDON STATION - Railway Station 1725/1735 KING WILLIAMS TOWN - Railway Station, Grey Street 1805/1810 STUTTERHEIM - Stutterheim Delta (Shell), c/o Maclean Str. And Hill 1850/1855 CATHGART - Royal Hotel, Main c/o Main and Carnavon Rd. 1940/2000 QUEENSTOWN - Intercape Office, next to Sasol Garage in Cathcart Road QUEENSTOWN OFFICE - Intercape Station office, Queens Drive 2005/2010 2125/2130 JAMESTOWN - Impala Restaurant 2210/2215 ALIWAL NORTH - Balmoral Hotel, Somerset Rd 2240/2245 ROUXVILLE – Magogos Place, Hoofstraat 2315/2320 SMITHFIELD - Caltex Garage, Hoofstraat REDDERSBURG - Main Road 0005/0010 0105/0110 BLOEMFONTEIN - Intercape Office, Tourist Centre, Park Ave. 0255/0300 WELKOM - EP Building, 17A Buiten street (Behind Shoprite Checkers) KROONSTAD - Shell Ultra City @ Whistle Shop 0410/0415 0455/0515 Engen Garage 0540/0545 VANDERBIYLPARK - Habel Motors, Main Barrage Road. (Shell Garage) 0640/0645 JOHANNESBURG - Intercape Office, Parck City Transit Centre, Johannesburg Station MIDRAND - Egoli Caltex Star Stop (M71) N1 0715/0720 0750/0800 PRETORIA - C/o Paul Kruger & Scheiding Str, Office 4, Pretoria Station 7.1.3.7. Pretoria CBD (Pretoria) (Origin), Port Elizabeth (Blue Horizon Bay) (Destination) -GPINTERBUS004A(1205N932001H10206090)FORWARD JOURNEY: PRETORIA TO PORT ELIZABETH VIA CRADOCK Proceed from place of business to Pretoria Station, 1928 Building pick up passengers and proceed to via Scheiding Street right into Bosman Street left into Jacob Maree Street onto Schaubart St (R101) which becomes Ben Schoeman Highway (N14) direction Midrand Ben Schoeman Highway (N1) stop at Egoli Caltex Star Stop South, pick up passengers and proceed to Johannesburg take Smith Street off ramp right into Biccard Streetleft into Leyds Street and proceed to Johannesburg Park City Transit Centre, Intercape Office pick up passengers and proceed right into Rissik Street left into Wolmarans Street towards De Villiers Graaff Motorway (M1) off ramp stay onto South Bypass (N12/N1), which becomes the N1 take R57 Golden Highway off Ramp towards Vanderbijl turn onto R42 and stop at Habel Motors drop and pick up passenger, join N1 Highway direction Kroonvaal stop at Shell Ultra City drop and pick up passengers, N1 to Kroonstad stop at Shell Ultra City Whistle stop drop and pick up passengers, proceed on N1 take R34 turn off to Welkom stop at EP Building drop and pick up passengers and return to Stateway, turn left on R30 via Theunissen an Brandfort to join N1 take Nelson Mandela Drive (N8) off ramp right in Parifitt Avenue (R48) into Park Avenue STOP AT Intercape Office drop and pick up passengers, return to Parfitt Avenue (R48) left into Victoria Road proceed to Baldon Road (R48) take Wersten Bypass (N1) towards Colesberg stop at Marino One Stop drop and pick up

proceed to Baldon Road (R48) take Wersten Bypass (N1) towards Colesberg stop at Marino One Stop drop and pick up passengers, proceed via N1 and take N9 off ramp towards Noupoort, take N10 (Meintjies Street) turnoff to Middleburg stop at Excel Garage drop and pick up passengers proceed on N10 to Cradock stop at Struwig Motors drop and pick up passengers, N10 to Cookhouse stop at Subway Service Station drop and pick up passengers proceed with N10 and connect to the N2 direction Colchester take St George Street (R336) off ramp to Uitenhage turn left on the R334 Daniel Pienaar Street left into Graaff – Reinet Road, left into Caledon Street (367) stop at Total Garage drop passengers, proceed to Union Avenue via Bethelsdorp take Kempston Road (M8) off ramp to Port Elizabeth turn left onto Norvic Road, left onto Haven Road proceed to corner of Nile and Storey Road stop at Intercape Office drop passengers, proceed via Kestell Street, Joubert Street, Diaz Road, Mount Street (M5) and Settlers Way stop at Intercape Office in Flemming Street drop passengers and proceed to place of business.

FORWARD JOUNEY:

TIME STOP

NONE/1345	PRETORIA – Intercape Office, Old JNB Rd, Clubview Centurion
1400/1430	PRETORIA – c/o Paul Kruger & Scheiding Str, Office 4, Pretoria Station
1440/1445	MIDRAND – Egoli Caltex Star Stop (M71) N1
1515/1600	JOHANNESBURG – Intercape Office, Park City Transit Centre, JHB Station
1650/1700	VANDERBIJLPARK – Habel Motors, Main Barrage Road. (Shell Garage)
1750/1805	KROONVAAL – Engen Garage
1855/1900	KROONSTAD – Shell Ultra City @ Whistle Shop
1955/2000	WELKOM – EP Building, 17A Buiten Street (behind Shoprite Checkers)
2150/2200	BLOEMFONTEIN – Intercape Office, Tourist Centre, Park Ave.
0030/0045	COLESBERG – Merino One Stop, Engen Garage, N1-Highway
0145/0150	MIDDELBURG – Volkstad Motors, Excel Garage, Meintjies Street
0255/0300	CRADOCK – Struwig Motors
0355/0400	COOKHOUSE – Subway Service Station
0600/0605	UITENHAGE – Total Cannon Hill, 62 Caledon Street (Total Garage)
0655/0705	PORT ELIZABETH (PER) – c/o Nile & Storey Road
0730 P	ORT ELIZABETH – c/o Flemming & North Union Street

7.1.3.8. Pretoria CBD (Pretoria) (Origin), Port Elizabeth (Blue Horizon Bay) (Destination) -

GPINTERBUS004B(1205N932001H10206091)RETURN JOURNEY: PORT ELIZABETH TO PRETORIA VIA CRADOCK Proceed from Place of business to Intercape Office at Flemming Street pick up passengers and proceed left on Settlers Way (M4) via Mount Street (M5) and Diaz Road to Intercape Office at corner of Nile and Storey Road pick up passengers and proceed via Norvic Road, CJ Langenhoven Drive (M8), Kempston Road left onto Commercial Road (R75) and Union Avenue to Uitenhage and stop at the Total Garage drop and pick up passengers, proceed via Union Avenue, Van Der Stel Avenue, Daniel Pienaar Street (R334) and St Georges (R335) to join N2 direction Grahamstown take N10 turn off direction Patterson, stay on N10 to Cookhouse stop at Subway Motors drop and pick up passengers, N10 to Cradock stop at Struwig Motors drop and pick up passengers N10 to Middelburg stop in Meintjies Street (Excel Garage) drop and pick up passengers proceed on N10 and take the N9 turn off via Noupoort to Colesberg stop at Merino One Stop drop and pick up passengers, connect to the N1 direction Springfontein and proceed via N1 take Nelson Mandela Drive(N8) off ramp to Bloemfontein, right in Parfitt Avenue (R48) into Park Avenue stop at Intercape Office drop and pick up passengers, return to Nelson mandela Drive (N8) take N1 off ramp direction Winburg turn left on R30 via Brandfort and Theunissen to Welkom, turn right into Stateway stop at EP Building in Buiten Street drop and pick up passengers, return to N1 via R710 and R34 to Kroonstad stop at Shell Ultra City Whistle Stop drop and pick up passengers, N1 to Kroonvaal stop at Engen Garage drop and pick up passengers proceed on N1 and take R42 to Vanderbijl stop at Habel Motors drop and pick up passengers, take Golden Highway (R57) and join N1 direction Johannesburg, take Smit Street (M10) off ramp right into Biccard Street left into Leyds and proceed to Johannesburg Park City Transit Centre drop passengers turn right into Rissik Street left into Wolmarans Street proceed to M1 off ramp direction Midrand take New Road (M71) turn off to Caltex North drop passengers and return to N1 and proceed to Pretoria Station stop at 1928 Building at Intercape Office and drop passengers proceed to place of business.

RETURN JOURNEY:

TIME S	TOP
NONE/1700	PORT ELIZABETH – c/o Flemming & North Union Street
1715/1730	PORT ELIZABETH – c/o Nile & Storey Road
1810/1815	UITENHAGE – Total Cannon Hill, 62 Caledon Street (Total Garage)
2030/2035	COOKHOUSE – Subway Service Station
2255/2300	MIDDELBRG – (Cape) Volkstad Motors, Excel Garage, Meintjies Street
0005/0015	COLESBERG – Merino One Stop, Engen Garage, N1 – Highway
0240/0245	BLOEMFONTEIN – Intercape Office, Tourist Centre, Park Ave.
0425/0430	WELKOM – EP Building, 17A Buiten Street (Behind Shoprite Checkers)
0530/0535	KROONSTAD – Shell Ultra City @ Whistle Shop
0625/0640	KROONVAAL – Engen Garage
0710/0715	VANDERBIJLPARK – Habel Motors, Main Barrage Road. (Shell Garage)
0810/0815	JOHANNESBURG – Intercape Office, Park City Transit Centre, JHB Station
0840/0845	MIDRAND – Egoli Caltex Star Stop (M71) N1
0910/0915	PRETORIA – c/o Paul Kruger & Scheiding Str, Office 4, Pretoria Station
0945/NONE	PRETORIA – Intercape Office, Old JHB Rd, Clubview Centurion

7.1.3.9. Pretoria CBD (Pretoria) (Origin), Port Elizabeth (Blue Horizon Bay) (Destination) -

GPINTERBUS005A(1205N932001H10206095)FORWARD JOURNEY: PRETORIA TO PORT ELIZABETH VIA QUEENSTOWN

Proceed from Place of business to Pretoria Station, 1928 Building pick up passengers and proceed via Scheiding Street right into Bosman Street left into Jacob Maree Street onto Schubart St (R101) which becomes Ben Schoeman Highway(N14) direction Midrand Ben Schoeman Highway (N1) stop at Egoli Caltex Star Stop South pick up passengers and proceed to Johannesburg take Smit Street off ramp right into Biccard Street left into Leyds Street and proceed to Johannesburg Park City Transit Centre, Intercape Office pick up passengers and proceed right into Rissik left into Wolmarans Street towards De Villiers Graaff Motorway (M1) off ramp stay onto South Bypass (N12/N1) take Moroka Bypass (N12) to Carltonville stop at Fochville Crossing drop and pick up passengers, N12 to Potchefstroom stop at

Jenny's Quality Foods drop and pick up passengers N12 to Klerksdorp stop at Flamwood Walk drop and pick up passengers, return to N12 Joe Slovo Road take Chris Hani Road (R30) turnoff, OR Thambo Street (R30) via Orkney to Bothaville stop at Shell, Garage on the R30 drop and pick up passengers, R30 to Welkom stop at EP Building drop and pick up passengers and return to Stateway, turn left on R30 via Theunissen and Brandfort to join N1 take Nelson Mandela drive (N8) off ramp to Bloemfontein, right in Parfitt Avenue (R48) into Park Avenue Stop at Intercape Office drop and pick up passengers, proceed right to press Boshoff Street left at President Avenue right to church Street (M30) and join N6, proceed on N6 to Reddersburg stop Main Road drop and pick up passengers , N6 to Smithfield stop Caltex Garage drop and pick up passengers, N6 to Jamestown stop at Impala Restaurant drop and pick up passengers, N6 to Queenstown take Shepstone Street (R392) left and right into Queens Road stop at Railway Station drop and pick up passengers, right into Griffith Street stop at Sasol Garage (Intercape Office) drop and pick up passengers, return to Cathcart West (N6) turn left onto R67 via Whittlesea to Fort Beaufort stop at Total Garage, Grahamstown Road drop and pick up passengers, R67 to Grahamstown stop in Bathurst Street drop and pick up passengers, connect to the N2 direction Colchester take St George Street (R336) off ramp to Uitenhage turn left on the R334 Daniel Pienaar Street left into Graaff - Reinet Road, left into Caledon Street (367) stop at Total Garage drop passengers, proceed to Union Avenue via Bethelsdorp take Kempston Road (M8) off ramp to Port Elizabeth turn left onto Norvic Road, left onto Haven Road proceed to corner of Nile and Storey Road stop at Intercape Office drop passengers, proceed via Kastell Street, Joubert Street Diaz Road, Mount Street (M5) and Settlers Way stop at Intercape Office in Flemming Street drop passengers and proceed to place of business.

FORWARD JOURNEY:

- TIME STOP
- 1500/1515 PRETORIA c/o Paul Kruger & Scheiding Str, Office 4, Pretoria Station
- 1540/1545 MIDRAND Egoli Caltex Star Stop (M71) N1
- 1630/1700 JOJANNESBURG Intercape Office, Park City Transit Centre, JHB Station
- 1800/1805 CARLTONVILLE Fochville Kruis
- 1850/1910 POTCHEFSTROOM Jenny's Quality Foods, Potgieter Street
- 1955/2000 KLERKSDORP Flamwood Walk Shopping Centre
- 2055/2100 BOTHAVILLE Shell Garage on the R30
- 2140/2145 WELKOM EP Building, 17A Buiten Street (behind Shoprite Checkers)
- 2320/2330 BLOEMFONTEIN Intercape Office, Tourist Centre, Park Ave.
- 0055/0100 REDDERSBURG Main Road
- 0145/0150 ROUXVILLE Mgogos Place, Hoofstraat
- 0220/0225 ALIWAL NORTH Balmoral Hotel, Somerset Rd
- 0310/0315 JAMESTOWN Impala Restaurant
- 0440/0445 QUEENSTOWN OFFICE Intercape Office
- 0455/0515 QUEENSTOWN Intercape Office, next to Sasol Garage in Cathcart Road
- 0640/0645 FORT BEAUFORT Total Garage, Grahamstown Road
- 0740/0745 GRAHAMSTOWN Converence Centre Pastoral Education, Bathurst Street
- 0925/0930 UITENHAGE Total Cannon Hill, 62 Caledon Street (Total Garage)
- 1015/1025 PORT ELIZABETH (PER) c/o Nile and Storey Road
- 1035 PORT ELIZABETH c/o Flemming and North Union Street

7.1.3.1 Pretoria CBD (Pretoria) (Origin), Port Elizabeth (Blue Horizon Bay) (Destination) -GPINTERBUS005B(1205N932001H10206097)RETURN JOURNEY: PORT ELIZABETH TO PRETORIA VIA QUEENSTOWN

Proceed from Place of business to Intercape Office at Flemming Street pick up passengers and proceed left on Settlers Way (M4)via Mount Street (M5) and Diaz Road to Intercape Office at corner of Nile and Storey Road pick up passengers and proceed via Norvic Road, CJ Lagenhoven Drive (M8), Kempston Road left onto Commercial Road (R75) and Union Avenue to Uitenhage and stop at the Total Garage drop and pick up passengers, proceed via Union Avenue, Van Der Stel Avenue, Daniel Pienaar Street (R334) and St Georges (R335) to join N2 direction Colchester take Beaufort Street (R350) turnoff to Grahamstown and stop at Bathurst Street drop and pick up passengers proceed via Raglan Road (R67) to Port Beaufort stop drop and pick up passengers, R67 via Whittlesea to Queenstown drop and pick up passengers at Intercape Office, Sasol Garage proceed via Griffith Street left into Queens Road and sto at Queenstown Railway Station, drop and pick up passengers, left into Shepstone Street on the N6 to Jamestown drop and pick up passengers at Impala Restaurant, N6 to Aliwal North Somerset Street, drop and pick up pasengers at Balmoral Hotel, N6 to Rouxville drop and pick up passengers at Magogos Place, N6 to Smithfield drop and pick up passengers at Caltex Garage, N6 to Reddersburg drop and pick up passengers Main St Cafi, N6 to Bloemfontein proceed to Park Road and stop at Tourist & Information Centre drop and pick up passengers proceeds to N1 via Nelson Mandela Drive (N8) take N1 off ramp direction Winburg turn left on R30 via Brandfort and Theunissen to Welkom, turn right into Stateway stop at EP Building in Buiten Street drop and pick up passengers return to Stateway and turn right onto R30 to Bothaville stop drop and pick up passengers, R30 to Orkney stop drop and pick up passengers, proceed with R30 and turn right onto Joe Slovo Road (N12) to Klersdorp stop at Flamwood Walk drop and pick up passengers, N12 to Potchefstroom stop at Jenny's Quality Foods drop and pick up passengers, N12 to Carletonville Stop at Fochville Crossing drop and pick up passengers proceed with N12 and join N1 direction Johannesburg, take Smit Street (M10) off ramp right into Biccard Street left into Leyds Street and proceed to Johannesburg Park City Transit Centre drop passengers turn right into Rissik Street left into Wolmarans Street proceed to M1 off ramp direction Midrand take New Road (M71) turn off to Caltex North drop passengers and return to N1 and proceed to Pretoria Station stop at 1928 Building at Intercape Office and drop passengers proceed to place of business.

TIN 4 5	0700
	STOP
1615/1630	PORT ELIZABETH – c/o Flemming & North Union Street
1645/1700	
1740/1745	······································
1925/1930	GRAHAMSTOWN – Converence Centre Pastoral Education, Bathurst Street
2025/2030	FORT BEAUFORT – Total Garage, Grahamstown Road
2150/2205	QUEENSTOWN – Intercape Office, next to Sasol Garage in Cathcart Road
2210/2215	QUEENSTOWN OFFICE – Intercape Office, Queens Drive
2330/2335	JAMESTOWN – Impala Restaurant
0010/0015	ALIWAL NORTH – Balmore Hotel, Somerset Rd
0040/0045	ROUXVILLE – Magogos Place, Hoofstraat
0125/0130	SMITHFIELD – Caltex Garage, Hoofstraat
0155/0200	REDDERSBURG – Main Road
0300/0345	BLOEMFONTEIN – Intercape Office, Tourist Centre, Park Ave.
0525/0530	WELKOM – EP Building, 17A Buitenstreet (behind Shoprite Checkers)
0610/0615	BOTHAVILLE – Shell Garage on the R30
0710/0715	KLERKSDORP – Flamwood Walk Shoping Centre
0800/0815	POTCHEFSTROOM – Jenny's Quality Foods, Potgieter Street
0850/0855	CARLTONVILLE – Fochville Kruis
1000/1015	JOHANNESBURG – Intercape office, Park City Transit Centre, JHB Station
1045/1050	MIDRAND – Egoli Caltex Star Stop (M71) N1
1120/1130	PRETORIA – c/o Paul Kruger & Scheiding Str, Office 4, Pretoria Station.

7.1.3.1 Pretoria CBD (Pretoria) (Origin), Cape Town CBD (City of Cape Town) (Destination) -GPINTERBUS006(1205N94209SS10206099)FORWARD JOURNEY: PRETORIA TO CAPE TOWN VIA BLOENFONTEIN

Proceed from Place of business to Pretoria Station, 1928 Building pick up passapengers and proceed via Scheiding Street right into Bosman Street left into Jacob Maree Street onto Schubart St (R10) which becomes Ben Schoeman Highway (N1) STOP AT Egoli Caltex Star Stop South, pick up passengers and proceed to Johannesburg take Smut Street off ramp right into Biccard Street left into Leyds Street and proceed to Johannesburg park City transit Center, Intercape Office pick up passengers and proceed right into Rissik Street left into Wolmarans Street towards De Villiers Graafff motorway (M1) off ramp stay onto South towards Vanderbijl turn right onto R42 and stop at Habel Motors drop and pick up passenger, join N1 Highway direction Kroonstad stop at Shell Ultra City to Whistle Stoop drop and pick up passengers, proceed on N1 take R34 turn off to Welon stop at EP Building drop and pick up passengers and return to join N1 take Nelson Mandela Drive (N8)off ramp to Bloemfontein, right in Parfitt Avenue (R48) into Park Avenue stop at Intercape office drop and pick up passengers Nelson Mandela (N8) take N1 off ramp direction Winburg turn left on R30 via Brandfort and Theunissein to Welkom turn right into Stateway stop at EP building, Buiten Street drop and pick up passengers, return to N1 via R710 and R34 to Kroonstad stop at Shell Ultra City Whistle stop drop and pick up passengers proceed on N1 and take R 42 to Vanderbebijl stop at Habel motors direction Johannesburg, take Smit Street (M10) off ramp right into Biccard Transit Centre drop passengers turn right into Rissik Street left into Wolmarans Street proceed to M1 off ramp direction Midrand take New Road (M71) turn off to Caltex North drop passengers and return to N1 and proceed Pretoria Station stop at 1928 Building at Intercape Office drop passengers and proceed to [lace of business.

RETURN JOURNEY:

	or the fit	
TIME S	TOP	
NONE/ 1730	CAPE TOWN - Intercape Office, Old Marine Drive	
1800/ 1815	BELLVILLE – Intercape Office- 8 Mabel Road off Durban Road	
1855/1900	PAARL- Monument Motors, C/o Suid Straat and Hoof Straat (Shell Garage)	
1945/1950	WORCESTER – Shell Ultra City	
2150/2210	LAINSBURG – Shell Ultra City @ Whistle Shop	
0035/0040	BEAUFORT WEST – Engine Garage, Swartberg N1 Stop, Rice Street.	
0300/0305	RICHMOND – Star Stop Karoo (Caltex Garage)	
0350/0355	HANOVER – Pops Caltex Garage	
0445/0505	COLESBERG – Merino One Stop Engine Garage, N1- Highway	
0730/0750	BLOEMFONTEIN – Intercape Office, Tourist Centre, Park Ave.	
0940/0945	WELKOM – EP Building, 17A Buiten Street (Behind Shoprite Checkers)	
1035/1040	KROONSTAD – Shell Ultra City @ Whistle Shop	
1130/1145	KROONVAAL – Engen Garage	
1215/1220	VANDERBIJLPARK – Habel Motors, Main Barrage Road. (Shell Garage)	
1320/1335	JOHANNESBURG – Intercape Office, Park City Transit Centre, JHB Station	
1400/1405	MIDRAND – Egoli Caltex Star Stop (M71) N1	
1430/1435	PRETORIA – c/o Paul Kruger & Scheiding Str, Office 4, Pretoria Station	
1500/NONE	PRETORIA – Intercape Office, Old JHB Rd, Clubview Centurion	

7.1.3.1 Pretoria CBD (Pretoria) (Origin), Cape Town CBD (City of Cape Town) (Destination) -GPINTERBUS007A(1205N94209SS10206101)Forward Journey: PRETORIA TO CAPE TOWN VIA KIMBERLY

Proceed from Place of business to Pretoria Station 1928 Building pick up passengers and proceed via Scheiding Street right into Bosman Street left into Jacob Maree Street onto Schubart St (R101) which becomes Ben Schoeman Highway (N14) direction Midrand Ben Schoeman Highway (N1) stop at Egoli Caltex Star Stop South, pick up passengers and proceed to Johannesburg take street off ramp right into Bisccard Street left into Wolmarans into leyds Street ans proceed to Johannesburg Park City transit Centre, Intercape office pick up passengers and proceed right into Rissik left into Wolmarans Street towards De Villiers Graaf Motorway (M1) off ramp stay onto South Bypass (N12/N1) take Moroka Bypass (N12) to Potchestroom stop at Jennys Quality Foods drop and pick up passengers, N12 to Klerksdorp stop at Fiamwood Walk drop and pick passengers, N12 to Wolmaransstad stop drop and pick up passengers, N12 to Bloemhof stop drop and pick up passengers. N12 Christiana stop drop and pick up passangers, N12 Warrenton stop drop and pick up passengers, N12 to Kimberly stop at Tourist Information Centre drop and pick up passengers, N12 to Hopetown stop drop and pick up passengers, N12 to Britstown stop and pick up passengers, N12 to Victoria West Stop drop and pick up passengers, proceed with the N12 and connect to the N1 at Three Sisters direction Beaufort West stop at Engen Garage (Swartberg N1 Stop) drop and pick up passengers, N1 to Lainsburg stop at Shell Ultra City (Whistle Stop) drop and pick up passengers, N1 Worcester stop at Shell Ultra city drop and pick up passengers, N1 to Paarl R45 Main Road turn off stop at Monument Motors drop passengers, return to N1 direction Bellville take Durban Road (R320) off ramp and proceed to Mabel Road stop at Intercape Office drop passengers, proceed to N1 direction Cape Town proceed to Intercape Office at Old marine Drive drop passengers and proceed to place of business. FORWARD JOURNEY: TIME STOP NONE/1045 PRETORIA – Intercape Office, Old JNB Rd. (Behind Shell), Clubview Centurion 1155/1200 PRETORIA - C/o Paul Kruger & Scheiding Str, Office 4, Pretoria Station 1210/1215 MIDRAND - Egoli Caltex Star Stop (M71) N1 JOHANNESBURG - Intercape Office, Park City Transit Centre, Johannesburg Station 1255/1300 1440/1445 POTCHEFSTROOM – Jennys Quality Foods, Potgieter Street 1625/1630 WOLMARANSSTAD - Engen Garage, Wimpy 1710/1715 BLOEMHOF - Excel Topstop Garage, Prince Street CHRISTIANA – Prestorious Street 1740/1745 1810/1815 WARRENTON - Library KIMBERLY - Ultra City, Transvaal Road 1910/1915 1940/1945 KIMBERLY (CBD) - Tourism Info Centre, c/o Bultfontein & Eurika Straat 2125/2130 HOPE TOWN - Radnor Hotel BRITSTOWN - Shell Garage, 22 Mark Street 2240/2245 VICTORIA WEST – N12 Mini Market THREE SISTERS – Shell Ultra City 2340/2345 0020/0025 BEAUFORT WEST - Engen Garage, Swartberg N1 Stop, Rice Street. 0120/0125 0350/0355 LAINSBURG - Shell Ultra City @ Whistle Shop 0455/0500 TOUWSRIVIER - Bp Service station, Kom kyk Motors WORCESTER - Shell Ultra City 0555/0600 PAARL - Monument Motors, C/o Suid Straat and Hoof Straat (Shell Garage) 0640/0645 0740/0745 BELLVILLE –Intercape office 8 Mabel Road off Durban Road

0815/NONE CAPE TOWN - Intercape Office, Old Marine Drive.

7.1.3.1 Pretoria CBD (Pretoria) (Origin), Cape Town CBD (City of Cape Town) (Destination) -GPINTERBUS007B(1205N94209SS10206103)Return Journey: CAPE TOWN TO PRETORIA VIA KIMBERLY Proceed from place of business to Intercape Office at Old Marine Drive pick up passengers and proceed via Oswald Pirow to N1 direction Bellville take Durban Road turn off and proceed to Intercape Office stop at Mabel Road pick up passengers, return to N1 direction Paarl take Main turn off and stop at Monument Motors pick up passengers, N1 to Worcester stop at Shell ultra-City drop and pick up passengers, N1 to Laingsburg stop at Shell Ultra City (whistle stop) drop and pick up passengers, N1 to Beaufort West stop at Engen Garage (Swartberg N1 Stop) drop and pick up passengers, proceed with N1 to Three Sisters take N12 turn off direction Victoria West stop at N12 Mini Market drop and pick up passengers, N12 to Britstown stop at Shell Garage, 22 Mark Street drop and pick up passengers, N12 to Hopetown stop at Radnor Hotel drop and pick up passengers, N12 to Kimberly stop at Tourism Info Centre drop and pick up passengers, N12 Warrenton stop at the Library drop and pick up passengers, N12 to Christiana stop in Prestorious Street drop and pick passengers,N12 to Bloemhof stop at Excel Topstop Garage, Prince Street drop and pick up passengers, N12 to Wolmaransstad stop at Engen Garage, Wimpy drop and pick up passengers, N12 to Klerksdorp stop at Flamwood Walk drop and pick up passengers, N12 to Potchestroom stop at Jennys Qaulity Foods drop andpick up passangers, N12 to Carletonville stop at Fochville Crossing drop and pick up passengers proceed with N12 and join N1 direction Johannesburg, take Smit street (M10) off ramp right into Biccard Street left into Leyds Street and proceed to Johannesburg Park City Transit Centre drop passengers turn right into Rissik Street left into Wolmarans Street proceed to M1 off ramp direction Midrand take left into wolmarans street Caltex North drop passengers and return to N1 and proceed to Pretoria station stop at 1928 Building at Intercape Office and drop passengers proceed to place of business.

RETURN JOURNEY:

STOP TIME

NONE/2000 CAPE TOWN - Intercape Office, Old Marine Drive

BELLVILLE – Intercape Office 8 Mabel Road off Durban Road 2025/2030

2055/2100 PAARL - Monument Motors/o Suid Straat and Hoof Straat (Shell Garage)

2140/2145	WOCESTER - Shell Ultra city
2240/2245	TOUWSRIVIER – Bp Service station, Kom Kyk Motors
2345/2350	LAINGSBURG – Shell Ultra City @ Whistle Shop
0215/0220	BEAUFORT WEST – Engen Garage, Swartberg N1 Stop, Rice Street.
0315/0320	THREE SISTERS –Shell Ultra City
0355/0400	VICTORIA WEST – N12 Mini Market
0455/0500	BRITSTOWN – Shell Garage, 22 Mark Street
0610/0610	HOPE TOWN –Radnor Hotel
0755/0800	KIMBERLY (CBD) Tourism Info Centre, c/o Bultfontein & Eurika
0825/0830	KIMBERLY – Ultra City, Transvaal Road
0925/0930	WARRENTON – Library
0955/1000	CHRISTIANA – Pretorius Street
1025/1030	BLOEMHOF – Excel Topstop Garage, Prince Street
1110/1115	WOLMARANSSTAD – Engen Garage, Wimpy
1210/1215	KLERKSDORP – Flamwood Walk shopping Centre
1310/1315	POCHEFSTROOM – Jennys Qaulity Foods, Potgieter Street
1455/1500	JOHANNESBURG – Intercape Office, Park City transit Centre, Johannesburg station
1525/1530	MIDRAND – Egoli Caltex Star Stop (M71) N1
1555/1600	PRETORIA – C/o Paul Kruger & Scheiding STR, Office 4, Pretoria Station
1630/NONE	PRETORIA – Intercape Office, Old JNB Rd. (Behind Shell) Clubview Centurion.

7.1.3.1 Pretoria CBD (Pretoria) (Origin), Cape Town CBD (City of Cape Town) (Destination) -

GPINTERBUS009A(1205N94209SS10206104)Forward Journey PRETORIA TO CAPE TOWN VIA UPINGTON Proceed from place of business to Pretoria Station, 1928 Building pick up passengers and proceed via Scheiding Street right into Bosman Street leftinto JacobMaree Street onto Schubart St (R101) which becomes Ben Schoeman Highway (N14) direction Midrand Ben Schoeman Highway (N1) stop at Egoli Caltex Star Stop South, pick up passengers and proceed to Johannesburg take Smit Street off ramp right into Biccard Street left into Leyds Street and proceed to Johannesburg Park City Transit Centre, Intercape Office pick up passengers and proceed right into Rissik Street left into Wolmarans Street towards De Viliers Graaff Motorway (M1) off ramp stay onto South Bypass (N12/N1)take Moroka Bypass (N12) to Carletonville stop at Fochville crossing drop and pick up passengers N12 to Potchefstroom stop at jenny's Quality Foods drop and pick up passengers N12 to Klerksdorp stop at Flamwood Walk drop and pick up passengers N12 to Klerksdorp stop at Flamwood Walk drop and pick up passengers, return to N12 take R503 via Hartbesfontein and R507 to Delareyville stop at Salty Waters drop and pick up passengers, join the N14 direction Vryburg stop at Steers Restaurant drop and pick up passengers, N14 to Kuruman stop at Leach Petrol & DJs Main Street drop and pick up passengers, N14 to Kathu stop at Kathu Motors (Shell Garage) drop and pick up passengers, N14 to Olifantshoek stop at BP Garage c/o Warren & Riebiek Road drop and pick up passengers, N14 to Upington stop at Intercape Office, Lutz Street drop and pick up passengers, N14 to Keimoes stop at Oasis Kafee, 40 Main Road drop and pick up passengers, N14 to Kakamas stop at Kalahari Gateway Hotel, Voortrekker Street drop and pick up passengers, N14 to Pofadder stop at Pofadder Hotel, Voortrekker Street drop and pick up passengers, N14 and join N7 into Springbok stop at Trek Nissan next to Engen drop and pick up passengers, N7 to Garies stop at Garies Spaar, Main road drop and pick up passengers, N7 to Vanrhynsdorp stop at Truck Motors (Shell Garage) drop and pick up passengers, N7 to Klawer stop at One stop Engen Garage drop and pick up passengers, N7 to Clanwilliam stop at Total Ceder Inn (Old Olifantsdam Motel) drop and pick up passengers, N7 to Citrusdal stop at Sonop Motors drop and pick up passengers, N7 to Piketberg stop at Winkelshoek Wine Cellars, Off N7 drop and pick up passengers, N7 to Mooreesburg stop at Swartland Motors drop and pick up passengers, N7 to Malmesburg stop at Malmesbury Motors drop and pick up passengers, N7/ Klipheuwel to Bellville and proceed to Mabel Road stop at Intercape Office drop passengers, proceed to N1 direction Cape Town proceed to Intercape Office at Old Marine Drive drop passengers and proceed to place of business.

FORWARD JOURNEY:

TIME STOP NONE/0445 PRETORIA DEPOT - Intercape Office, Old JNB Rd, Clubview Centurion PRETORIA STATION - C/o Paul Kruger & Scheiding Str, Office 4, Pretoria station 0520/0530 0555/0600 MIDRAND - Egoli Caltex Star Stop (M71) N1 0655/0730 JOHANNESBURG - Intercape Office, Park City Transit Centre JHB Station CARLTONVILLE - Fochville Kruis 0830/0840 0920/0935 POTCHEFSTROOM - Jenny's Quality Foods, Potgieter Street 1020/1025 KLERKSDORP - Flamwood Walk Shopping Centre 1120/1125 OTTOSDAL - Ottosdal Hotel 1205/1210 **DELAREYVILLE – Salty Waters** 1310/1325 VRYBURG - Steers Restaurant KURUMAN – Leach Petrol & DJs Main Street 1450/1500 1530/1545 KATHU – Kathu Motors (Shell Garage) 1615/1620 OLIFANTSHOEK - BP Garage, hoek van Warren en Van Riebiek Straat 1800/1900 UPINGTON - Intercape Office, Lutz Street 1930/1935 KEIMOES - Oasis Kafee, 40 Main Road KAKAMAS - Kalahari Gateway Hotel. Voortrekker Street 2005/2010 2130/2135 POFADDER – Pofadder Hotel, Voortrekker Street 2310/2325 SPRINGBOK - Trek Nissan next to Engen 0045/0050 GARIES - N7 Turn off 0220/0225 VANRHYNSDORP - Turcks Motors (Shell Garage)

0245/0300KLAWER – One Stop, Engen Garage0420/0425CITRUSDAL – Sonop Motors0500/0505PIKETBERG – Winkelshoek Wine Cellars, Off N70530/0535MOOREESBURG – Swartland Motors0600/0605MALMESBURY - Malmesbury Motors0725/0730BELLVILLE – Intercape Office – 8 Mabel Road off Durban Road0645/NONECAPE TOWN – Intercape Office, Old Marine Drive

7.1.3.1 Pretoria CBD (Pretoria) (Origin), East London (Buffalo City Rural) (Destination) -GPINTERBUS008A(1205N93204D210206106)FORWARD JOURNEY: PRETORIA TO PLETTENBERG BAY Proceed from Place of business to Pretoria Station, 1928 Building pick up passengers and proceed via Scheiding street right into Bosman Street left into Jacob Maree Street onto Schubart St (101) which becomes Ben Schoeman highway (N14) direction Midrand Ben Schoeman Highway (N1) stop at Egoli Caltex Star Stop South, pick up passengers and proceed to Johannesburg take Smit Street off ramp right into Biccard Street left into Leyds Street and proceed to Johannesburg Park City Transit Centre, Intercape Office pick up passengers and proceed right into Rissik Street left into Wolmarans Street towards De Villiers Graaff Motorway (M1) off ramp stay onto South Bypass (N12/N1), which becomes the N1 take R57 Golden Highway off ramp towards Vanderbijl turn right onto R42 and stop at Habel Motors drop and pick up passangers, join N1 Highway direction Kroonvaal stop at shell Ultra City drop and pick up passengers, N1 to Kroonstad stop at Shell Ultra city Whistle stop drop and pick up passengers, proceed on N1 take R34 turn off to Welkom stop at EP Building drop and pick up passengers, return to Stateway tur left on R30 via Theunissen and Brandfort to join N1 take Nelson Mandela Drive (N8) off ramp to Bloemfontein right in Parfitt Avenue (R48) into Park Avenuestop at Intercape Office drop and pick up passengers, return to Partiff Avenue (48) left onto Victoria Road proceed to Haldon Road (48) take Western Bypass (N1) towards Colesberg stop at ramp via Noupoort take N10 (Meintjies Street) turnoff to Middleburg stop at Graaff-Reinet stop Gem Engen Garage drop and pick up passengers, N9 to Aberdieen stop on Andries Pretorius street drop and pick up passengers, N9 to Willowmore stop at willowmore Hotel drop and pick up passengers proceed on N9 and take R343 turn off to De rust turn left on the N2 to Outshoorn N9 CJ Langenhoven Road, Knysna Street (N9) and N2 to George and stop at Sasol Garage (N2) drop and pick up passengers (Alternative Service, Depart George at Sasol Garage, N2 to Kysna stop at Waterfront, station drop and pick up passengers, N2 to Sedgefield stop at Hardware & Electrical suppliers drop passengers, N2 direction Plettenberg Bay stop at shell Ultra City @ whistle stop drop passengers) proceed to Mosselbay via the N2 stop at Shell Truckport Voorbaai drop passengers. FORWARD JOURNEY: TIME STOP NONE/1300 PRETORIA – Intercape Office, Old JNB Rd, Clubview Centurion 1355/1400 PRETORIA - C/o Paul Kruger & Scheiding Str, Office 4, Pretoria station 1420/1425 MIDRAND - Egoli Caltex Star Stop (M71) N1 1500/1530 JOHANNESBURG - Intercape Office, Park City Transit Centre JHB Station VANDERBIJLPARK – Habel motors, Main Barrage Road (Shell Garage) 1625/1630 1650/1705 KROONVAAL – Engen Garage 1820/1825 KROONSTAD - Shell Ultra City @ Whistle Shop WELKOM - EP Building, 17A Buitenstreet (behind Shoprite Checkers) 1910/1915 2110/2115 BLOEMFONTEIN -Intercape Office, Tourist Centre, Park Avenue 2345/2359 COLSEBERG - Merino one Stop, Engen Garage, N1 Highway MIDDLEBERG - Volkstad Motors, Excel Garage, Mentijes Street 0055/0100 GRAAF-REINET -Gem Engen Garage, Church Street 0210/0215 0555/0600 OUTSHOORN - Oxigim, Queens Mall, Voortrekekker Rd. 0710/15 GEORGE STATION - Intercape Office, George Station, Station Street. 0725/0730 GEORGE - Sasol Garage, N2, opp Radermachers Nursery 0800/NONE MOSSELBAY -- shell Truckport Voorbaai SEDGEFIELD - Shell Garage, Main Road 0810/0815 KYSNA - Waterfront, Station 0825/0830 0900/NONE PLETTENBERG BAY - Shell Ultra City @ Steers

7.1.3.1 Pretoria CBD (Pretoria) (Origin), Cape Town CBD (City of Cape Town) (Destination) -GPINTERBUS009B(1205N94209SS10206107)RETURN JOURNEY: CAPE TOWN TO PRETORIA VIA UPINGTON Proceed from place of business to Intercape Office at Old Marine Drive pick up passengers and proceed via Oswald Pirow to N1 direction Bellville take Durban Road turn off and proceed to Intercape Office stop at Mabel Road pick up passengers, return to N1 via Klipheuwel Road direction Malmesbury, stop at Malmesbury Motors pick up passengers, proceed towards N7 to Mooreesburg stop at Sartland Motors drop and pick up passengers, N7 to Piketberg stop at Winkelshoek Wine Cellars, off N7 drop and pick up passengers, N7 to Citrusdal stop at Sonop Motors drop and pick up passengers, N7 to Clanwilliam stop at Total Ceder Inn (Old Olifantsdam Hotel) drop and pick up passengers, N7 to Klawer stop at One Stop Engen Garage drop and pick up passengers, N7 to Vanrhynsdorp stop at Truck stop at Salty Waters drop and pick up passengers, N12 to Potchefstroom stop at Jenny's Quality Foods drop and pick up passengers, N12 to Carletonville stop at Fochville Crossing drop and pick up passengers proceed with N12 and join N1 direction Johannesburg, take Smit Street (M10) off ramp right into Biccard Street left into Leyds Street and proceed to

Johannesburg Park City Transit Centre drop passengers turn right into Rissik Street left into Wolmarans Street proceed to M1 off ramp direction Midrand take New Road (M71) turn off to Caltex North drop passengers and return to N1 and proceed to Pretoria Station stop at 1928 Building at Intercape Office and drop passengers proceed to place of business.

RETURN JOURNEY: TIME STOP NONE/1800 CAPE TOWN - Intercape Office, Old Marine Drive 1830/1845 BELLVILLE – Intercape Office, 8 Mabel Road Off Durban Road 1940/1945 MALMESBURY - Malmesbury Motors 2010/2015 MOOREESBURG - Swartland Motors PIKETBERG - Winkelshoek Wine Cellars, Off N7 2035/2055 2140/2145 CITRUSDAL - Sonop Motors 2215/2220 CLANWILLIAM - Total Ceder Inn (Old Olifantdam Motel) KLAWER – One Stop, Engen Garage 2300/2315 VANRHYNSDORP - Turcks Motors (Shell Garage) 2340/2345 0115/0120 GARIES - N7 Turn off 0235/0250 SPRINGBOK - Trek Nissan next to Engen 0430/0435 POFADDER – Pofadder Hotel, Voortrekker Street 0555/0600 KAKAMAS - Kalahari Gateway Hotel, Voortrekker Street KEIMOS – Oasis Kafee, 40 Main Road 0630/0635 UPINGTON - Intercape Office, Lutz Street 0700/0800 0945/0950 OLIFANTSHOEK - BP Garage, hoek van Warren en Van Riebeeck Straat 1025/1040 KATHU - Kathu Motors (Shell Garage) 1115/1125 KURUMAN - Leach Petrol & DJs Main Street 1300/1320 VRYBURG - Steers Restaurant DELAREYVILLE - Salty Waters 1415/1420 OTTOSDAL - Ottosdal Hotel 1500/1505 1600/1605 KLERKSDORP - Flamwood Walk Shopping Centre POTCHEFSTROOM - Jenny's Quality Foods, Potgieter Street 1640/1700 1740/1750 CARLTONVILLE - Fochville Kruis 1840/1850 JOHANNESBURG - Intercape Office, Park City Transit Centre, JHB Station

7.1.3.1 Pretoria CBD (Pretoria) (Origin), East London (Buffalo City Rural) (Destination) -

GPINTERBUS008B(1205N93204D210206108)RETURN JOURNEY: PLETTENBERG BAY TO PRETORIA Proceed from place of business to Shell Truck Port Voorbaai pick up passengers take the N2 to George (alternative service from Plettenberg Bay stop at Shell Ultra City @ Whistle Stop pick up passengers, N2 to Knysna Stop at Waterfront Station pick up passenger and proceed George), N2 to George and stop at sasol Garage (N2) pick up passengers proceed via N2 and N9 (Knysna Street) connect with the N12 to Outshoorn stop at Oxigim, Queens Mall pick up passengers proceed on the De Rust take R341 turn off to and connect with the N9 to Willowmore stop at Wollowmore Hotel drop and pick up passengers, N9 to Aberdeen stop in Andries Pretorius Street at SAPS drop and pick up passengers, N9 turn off to Graaff- Reinet stop Gem Engen Garage drop and pick up passengers, proceed on the N9 and take N10 (Meintjies Street) turnoff to Middleburg stop at Excel Garage drop and pick up passengers proceed on N10 and the N9 turnoff via Noupoort to Colesberg stop at Merino One stop drop and pick up passengers, connect to the N1 direction Springfontein and proceed via N1 take Nelson Mandela Drive (N8) off ramp to Bloemfontein, right up in Parfitt Avenue (R48) into Park Avenue stop at Intercape Office drop and pick up passengers, return to Nelson Mandela (N8) take N1 off ramp direction Winburg turn left on R30 via Brandfort and Theunissen turn right into Stateway to EP Building, Buiten Street drop and pick up passengers, return to N1 via R710 and R34 to Kroonstad stop at Shell Ultra City Whistle Stop drop and pick up passengers, N1 to Kroonvaal stop at Engen Garage drop and pick up passengers proceed on N1 and take R42 to Vanderbijl stop at Habel Motors drop and pick up passengers, take Golden Highway (R57) and join N1 direction Johannesburg, take Smit Street (M10) off ramp right into Biccard Street left into Leyds Street and proceed to Johannesburg Park City Transit Centre drop passengers turn into Rissik Street left into Wolmarans Street proceed to M1 off ramp direction Midrand take New Road (M71) turn off to Caltex North dropo passengers and return to N1 and proceed to Pretoria Station stop at 1928 Building at Intercape Office and drop passengers proceed to place of Business.

TIME S	TOP
NONE/1430	PLETTENBERG BAY – Shell Ultra City @ Steers
1455/1500	KNYSNA – Waterfront Station
1520/1525	SEDGEFIELD – Shell garage, Main Road
NONE/1545	MOSSELBAY – Shell Truckport, Voorbaai
1625/1630	GEORGE STATION – Intercape Office, George Station, Station
1640/1645	GEORGE – Sasol Garage, N2, opp Radermachers Nursery
1755/1800	OUDTSHOORN – Oxigim, Queens Mall, Voortrekker Rd.
1925/1945	WILLOWMORE – Willowmore Hotel, Die Herberg, Knysna Street
2140/2145	GRAAFF – REINET – Gem Engen Garage, Church Street
2240/2245	MIDDLEBURG – Volkstad Motors, Excel Garage, Meintjies Street
0010/0030	COLESBERG – Merino One Stop, Engen Garage, N1 Highway
0245/0300	BLOEMFONTEIN – Intercape Office, Tourist Centre Park Ave.
0440/0445	WELKOM – EP Building, 17A Buitenstreet (behind Shoprite Checkers)
0545/0550	KROONSTAD – Shell Ultra City @ Whistle Stop

0640/0655	KROONVAAL – Engen Garage
0725/0730	VANDERBIJLPARK – Habel Motors, Main Barrage Road. (Shell Garage)
0825/0830	JOHANNESBURG – Intercape Office, Park City Transit Centre, JHB Station
0855/0900	MIDRAND – Egoli Caltex Star Stop (M71) N1
0925/0930	PRETORIA – c/o Paul Kruger & Scheiding Str, Office 4, Pretoria Station
1000/NONE	PRETORIA – Intercape Office, Old JNB Rd, Clubview Centurion

7.1.3.1 Pretoria CBD (Pretoria) (Origin), Cape Town CBD (City of Cape Town) (Destination) -GPINTERBUS009C(1205N94209SS10206110)RETURN JOURNEY: CAPE TOWN TO PRETORIA VIA UPINGTON Garies Spaar, Main Road drop and pick up passengers, N7 into Springbok stop at Trek Nissan nect to Engen drop and pick up passengers, take N7 and join N14 direction Pofadder stop at Pofadder Hotel, Voortrekker Street drop and pick up passengers, N14 to Kakamas stop at Kalahari Gateway Hotel, Voortrekker Street drop and pick up passengers, N14 to Keimos stop at Oasis Kafee, 40 Main Road drop and pick up passengers, N14 to Upington stop at Intercape Office, Lutz Street drop and pick up passengers, N14 to Olifantshoek stop at BP Garage, c/o Warren & Van Riebeeck Road drop and pick up passengers, N14 to Kathu stop at Kathu Motors (Shell Garage) drop and pick up passengers, N14 to Kuruman stop at Leach Petrol & DJs Main Street drop and pick up passengers, N14 Vryburg stop at Steers Restaurant drop and pick up passengers, N14 Vryburg stop at Salty Waters drop and pick up passengers, take R507 turn off via Hartbeesfontein and R503 to join the N12 to Klerksdorp stop at Flamwood Walk drop and pick up passengers, N12 to Potchefstroom stop at Jenny's Quality Foods drop and pick up passengers, N12 to Carletonville stop at Fochville Crossing drop and pick up passengers proceed with N12 and join N1 direction Johannesburg, take Smit Street (M10) off ramp right into Biccard Street left into Leyds Street and proceed to Johannesburg Park City Transit Centre drop passengers turn right into Rissik Street left into wolmarans Street proceed to M1 off ramp direction Midrand take New Road (M71) turn off to Caltex North drop passengers and return to N1 and proceed to Pretoria Station stop at 1928 Building at Intercape Office and drop passengers proceed to place of business.

RETURN JOURNEY.

TIME	ST	ГОР	
	200		Into

NONE/1800	CAPE TOWN – Intercape Office, Old Marine Drive
4000/4045	

- 1830/1845 BELLVILLE Intercape Office, 8 Mabel Road off Durban Road
- 1940/1945 MALMESBURY Malmesbury Motors
- 2010/2015 MOOREESBURG - Swartland Motors
- PIKETBERG Winkelshoek Wine Cellars, Off N7 2035/2055
- 2140/2145 CITRUSDAL – Sonop Motors
- 2215/2220 CLANWILLIAM - Total Ceder Inn (Old Olifantdam Motel)
- 2300/2315 KLAWER - One Stop, Engen Garage
- 2340/2345 VANRHYNSDORP - Turcks Motors (Shell Garage)
- 0115/0120 GARIES - N7 Turn Off
- SPRINGBOK Trek Nissan next to Engen 0235/0250
- POFADDER Pofadder Hotel, Voortrekker Street 0430/0435
- 0555/0600 KAKAMAS - Kalahari Gateway Hotel, Voortrekker Street
- KEIMOS Oasis Kafee, 40 Main Road 0630/0635
- 0700/0800 UPINGTON - Intercape Office, Lutz Street
- 0945/0950 OLIFANTSHOEK - BP Garage hoek van Warren en Van Riebeeck Straat
- 1025/1040 KATHU – Kathu Motors (Shell Garage)
- 1115/1125 KURUMAN – Leach Petrol & DJs Main Street
- VRYBURG Steers Restaurant 1300/1320
- **DELAREYVILLE Salty Waters** 1415/1420
- OTTOSDAL Ottosdal Hotel 1500/1505
- KLERKSDORP Flamwood Walk Shopping Centre 1600/1605
- POTCHEFSTROOM Jenny's Quality Foods, Potgieter Street 1640/1700
- 1740/1750 CARLETONVILLE – Fochville Kruis
- 1840/1850 JOHANNESBURG - Intercape Office, Park City Transit Centre, JHB Station
- MIDRAND Egoli Caltex Star Stop (M71)N1 1915/1920
- 1940/1950 PRETORIA STATION - c/o Paul Kruger & Scheiding Str, Office 4 PTA

7.2.) Current List of Routes

7.2.1.) Charter service

7.2.1.1. Johannesburg Other (Johannesburg South) (Origin), Johannesburg Other (Johannesburg South) (Destination) -GPBRCCHARTER(12059J12059J00204008)The conveyance : Charter type service.

- National Route code:
- Board route code:

Destination: To points with a common destination within the boundaries of the Republic of South Africa and back to points within the province of Gauteng.

Origin: From points situated within the Province of Gauteng.

Description: Trips must be between points situated within the Province of Gauteng to points with a common destination within the boundaries of the Republic of South Africa and transporting the same group back to the starting points within the Province of Gauteng.

Time Tables: Pre-arranged trips.

7.2.2.) Bus-type-service

- 7.2.2.1. Pretoria CBD (Pretoria) (Origin), Durban CBD (Durban Metro) (Destination) -GPINTERBUS001A(1205N92206LS10206081)FORWARD JOURNEY: PRETORIA TO DURBAN Proceed from place of business to Pretoria Station, 1928 building pick up passengers and proceed via Scheiding Street right into Bosman Street left into Jacobs Maree Street onto Schubart Street (R101) which becomes Ben Schoeman Highway (N14) direction Midrand stop at Egoli Caltex Star Shop South, pick up passengers and proceed to Johannesburg Park City transit Centre, Intercape Office pick up passengers and proceed right into Rissik Street left into Wolmarans Street towards De Villers, Graaff Motorway (M1) off ramp stay on M2 take Eastern bypass (N13/N12) off ramp to Hiedelberg stop at Corner Motors, drop and pick up passengers proceed on the N3 take warden turn off into Mckehnie Street, drop off and pick up passengers return to N3 via N5 take S790 to Swinburne/ Montrose, drop and pick up passengers return to N3 towards Escourt take P170 turn off to Escourt Midway Caltex drop and pick up passengers return to N3 direction Mooi Rivier take Townbush off ramp towards Piertermaritzburg follow Chatterton Road (M40), Boshoff Street (M40)turn right into Loop Street , left into Chief Albert Luthuli Road (R103) left into Burger Street stop at Intercape office drop and pick up passengers and proceed to Boshoff Street turn right towards New EnglandRoad and join N3 direction Durban take Alice Street (M14) and proceed to Durban Station Intercape office at NMR Avenue drop and pick off and proceed to Old Fort Road right into Brickhill Road, West street Mall and stop at Marine Parade drive (Opposite Tropicana Hotel) drop passengers and proceed to place of business. Forward Journey Day bus Time Stop None/0600 Pretoria Station - c/o Paul Kruger & Scheiding Street, Office 4 Midrand - Egoli Caltex Star Shop (M71) N1 0625/0630 0800/0830 Johannesburg - Intercape Office, Park City Transit centre, JHB Station Heidelberg – Corner Motors, C/o Schoeman & Old Durban Rd (BP garage) 0910/0915 Harrismith – Shell garage, parking in front of flats, Mchecknie Street 1125/1130 1145/1230 Swinburne - Montrose Shell Ultra City 1340/1345 Estcourt - Midway Caltex Service Station 1440/1445 Pietermaritzburg – Intercape office Burger Street opposite McDonalds 1605/1610 Durban - Intercape office Motorcoach Terminal, Durban Station Durban beach - Intercape Office Marine Parade Drive, Tropicana Hotel 1645/None Midday forward journey Time Stop None/0930 Pretoria Station - c/o Paul Kruger & Scheiding Street, Office 4 Midrand - Egoli Caltex Star Shop (M71) N1 0940/0945 Johannesburg - Intercape Office, Park City Transit centre, JHB Station 1030/1100 1410/1415 Swinburne - Montrose Shell Ultra City Pietermaritzburg - Intercape office Burger Street opposite McDonalds 1640/1645 1740/1745 Durban - Intercape office Motorcoach Terminal, Durban Station 1815/None Durban beach - Intercape Office Marine Parade Drive, Tropicana Hotel 7.2.2.2. Pretoria CBD (Pretoria) (Origin), Durban CBD (Durban Metro) (Destination) -GPINTERBUS001B(1205N92206LS10206082)RETURN JOURNEY: DURBAN TO PRETORIA Proceed from place of business to Marine Parade Drive (Opposite Tropicana Hotel) pick up passengers and proceed via Smith Street right into Aliwal Street (M12) to Durban Station Intercape office (NMR Ave) pick up passengers and proceed via NMR Ave right into Ordnance Road (M4) and join N3 Western Freeway, Marion Hill toll Road (N3) direction Pietermaritzburg take Durban Road (R108), Chief Albert Buthuli Road (R103) right into Burger Road stop at Intercape Office pick up passengers, turn left into Boshoff Street (M40), Chatterton Road (M40) and join N3 direction Mooi rivier take P170 off ramp to Escourt Midway Caltex drop and pick up passengers return to N3 turn left direction Swinburne/ Montrose drop and pick up passenger return to the N3 turn left Harrismith take N5 off ramp right into Mckenchnie Street stop at shell garage drop and pick up passengers proceed to N3 via Murry Street, Plein Street and Warden Street stay on N3 take R23 off ramp towards Heidelberg take Schoeman Street turn off stop at Corner Motors drop and pick up passengers proceed via R23/R103 to N3 take Southern bypass (N3/N12) off ramp turn left onto M2 right onto De Villiers Graaff (M1) take Smit Street off ramp right into Bicard Street left into Leyds Street and proceed to Johannesburg Park City Transit Centre drop passengers turn right into Rissik Street left into Wolmarans Street proceed to M1 off ramp direction Midrand take New Road (M71) turn off to Caltex North drop off passengers and return to N1 and proceed to Pretoria Station stop at 1928 Building at Intercape Office drop passengers and proceed to place of business. Routes through a town may be changed to apply to the terms and conditions of the local authorities. The permit holder is not obliged to arrange a trip if there is no confirmed bookings on the specific route. Certain portions of the route or the whole route may be taken if required. The permit holder is permitted to co-ordinate all trips and routes to be joined. Permit holder to deviate from time table on any trip 4 hours before or after as stipulated on the time table. Day Bus - Return Journey: None/0730 Durban beach - Intercape Office Marine Parade Drive, Tropicana Hotel Durban - Intercape office Motorcoach Terminal, Durban Station 0800/0830 0930/0940 Pietermaritzburg - Intercape office Burger Street opposite McDonalds 1055/1100 Estcourt - Midway Caltex Service Station 1215/1230 Swinburne - Montrose Shell Ultra City
 - 1245/1250 Harrismith Shell garage, parking in front of flats, Mchecknie Street
 - 1525/1530 Heidelberg Corner Motors, C/o Schoeman & Old Durban Rd (BP garage)

- 1610/1615 Johannesburg - Intercape Office, Park City Transit centre, JHB Station
- 1640/1645 Midrand - Egoli Caltex Star Shop (M71) N1
- 1710/1715 Pretoria Station - c/o Paul Kruger & Scheiding Street, Office 4
- Midday Bus Return journey
- Time Stop
- None/1000 Durban - Intercape office Motorcoach Terminal, Durban Station 1050/1100 Durban beach – Intercape Office Marine Parade Drive, Tropicana Hotel
- 1200/1210 Pietermaritzburg - Intercape office Burger Street opposite McDonalds
- 1415/1430 Swinburne - Montrose Shell Ultra City
- 1445/1450 Harrismith - Shell garage, parking in front of flats, Mchecknie Street
- 1740/1745 Johannesburg - Intercape Office, Park City Transit centre, JHB Station
- 1810/1815 Midrand - Egoli Caltex Star Shop (M71) N1
- 1840/1845 Pretoria Station - c/o Paul Kruger & Scheiding Street, Office 4
- Night Bus Return journey Stop

Time

- None /2100 Durban - Intercape office Motorcoach Terminal, Durban Station
- Durban beach Intercape Office Marine Parade Drive, Tropicana Hotel 2115/2200
- 2300/2310 Pietermaritzburg - Intercape office Burger Street opposite McDonalds
- Swinburne Montrose Shell Ultra City 0140/0200
- Johannesburg Intercape Office, Park City Transit centre, JHB Station 0540/0545
- Midrand Egoli Caltex Star Shop (M71) N1 0610/0615
- 0640/0645 Pretoria Station - c/o Paul Kruger & Scheiding Street, Office 4, PTA

7.2.2.3. Pretoria CBD (Pretoria) (Origin), East London (Buffalo City Rural) (Destination) -GPINTERBUS002A(1205N93204D210206083)FORWARD JOURNEY: PRETORIA to EAST LONDON VIA UMTATA Proceed from place of business to Pretoria Station, 1928 building pick up passengers and proceed via Scheiding Street right into Bosman Street left into Jacobs Maree Street onto Schubart Street (R101) which becomes Ben Schoeman Highway (N14) direction Midrand stop at Egoli Caltex Star Shop South, pick up passengers and proceed to Johannesburg Park City transit Centre, Intercape Office pick up passengers and proceed right into Rissik Street left into Wolmarans Street towards De Villers, Graaff Motorway (M1) off ramp stay on M2 take Eastern bypass (N13/N12) off ramp to Hiedelberg stop at Corner Motors, drop and pick up passengers proceed on the N3 take warden turn off into Mckehnie Street, drop off and pick up passengers return to N3 via N5 take S790 to Swinburne/ Montrose, drop and pick up passengers return to N3 towards Escourt take P170 turn off to Escourt Midway Caltex drop and pick up passengers return to N3 direction Mooi Rivier take Townbush off ramp towards Piertermaritzburg follow Chatterton Road (M40), Boshoff Street (M40)turn right into Loop Street , left into Chief Albert Luthuli Road (R103) left into Burger Street stop at Intercape office drop and pick up passengers and proceed via Albert Luthuli Road (R103) right into Alexandra Road (R56) Richmond Road (R56) take R612 to Ixopo take R56 and R408 to Umzimkulu stop at Total Garage drop and pick up passengers, proceed via Hope Street (R56) to Kokstad stop at Engen Garage, Wimpy drop and pick up passengers and return to N2 direction Mount Frere stop at Steady Service Station drop and pick up passengers, N2 to Qumbu stop at Shell Service station drop and pick up passengers. N2 to Umtata stop at Shell Ultra City drop and pick up passengers. N2 to Idutywa stop at B.P. Garage in Main Road drop and pick up passengers. N2 to Butterworth take High Road turn off stop at Ellerines drop off and pick up passengers. Return to N2 direction East London take North Expressway (R72) right into commercial road, left into North street (M4) left into Cambridge Street proceed to East London Station stop in Station Street drop passengers proceed to East London Windmill via Fleet Street, Fitz Patrick Road right into Moore Street and stop at Intercape Office Windmill drop and pick up passengers and proceed to place of business. Forward Journey

- Time Stop
- None/1600 Pretoria Station - c/o Paul Kruger & Scheiding Street, Office 4
- 1625/1630 Midrand - Egoli Caltex Star Shop (M71) N1
- Johannesburg Intercape Office, Park City Transit centre, JHB Station 1700/1730
- 2050/2055 Harrismith - Shell garage, parking in front of flats, Mchecknie Street
- 2110/2130 Swinburne - Montrose Shell Ultra City
- 0005/0010 Pietermaritzburg - Intercape office Burger Street opposite McDonalds
- 0140/0145 Ixopo - Ichope Corner, Engen Lust Service Station
- 0220/0225 Umzikulu – Total Garage, (R56)
- 0335/0355 Kokstad - Engen Garage, Wimpy
- 0515/0520 Mount Frere - Steady Serivce Station
- 0555/0600 Qumbu - Shell Service Station
- 0700/0705 Umtata - Intercape Office, Shell Ultra City, N12 Highway @ Whistle Stop
- 0800/0805 Idutywa - BP Garage, Main Road
- Butterworth Ellerines on Highway 0835/0840
- 0955/1000 East London Station - Railway Station
- 1010/None East London - Intercape office, Windmill Park, Moore Street

7.2.2.4. Pretoria CBD (Pretoria) (Origin), East London (Buffalo City Rural) (Destination) -

GPINTERBUS002B(1205N93204D210206086)RETURN JOURNEY:EAST LONDON TO PRETORIA VIA UMTATA East London to Pretoria via Umtata

Proceed from place of business to Intercape Office at Windmill, Moore Street pick up passengers, proceed via Esplanade Road (M13), Fleet Street, Fitz Patrick Road (R72) to East London Railway station pick up passengers proceed on North East Expressway (R72), take N2 to Butterworth turn left into High Road and stop at Ellerines pick up and drop off

passengers, N2 to Idutywa stop at BP Garage, Main Road drop and pick up passengers, N2 to Umtata stop at Shell Ultra City (N2) drop off and pick up passengers, N2 to Qumbu stop at Shell Service Station drop and pick up passengers, N2 to Mount Frere stop at Steady's Service Station drop and pick up passengers proceed on N2 take Hope Street (R56) turn off to Kokstad stop at Engen Garage (Wimpy) drop and pick up passengers return to N2 take R56 turn off to Umzimkulu stop at Total Garage drop off and pick up passengers, proceed and take R408 turn off into Ixopo and stop at Engen Garage drop and pick up passengers, return to R56 via P408 and R612 proceed via Richmond Road R56, Alexandra Road, right into Burger Road stop at Intercape Office pick up passengers, turn left into Boshoff Street (M40), Chatterton Road (M40) and join N3 direction Mooi rivier take P170 off ramp to Escourt Midway Caltex drop and pick up passengers return to N3 turn left direction Swinburne/ Montrose drop and pick up passenger return to the N3 turn left Harrismith take N5 off ramp right into Mckenchnie Street stop at shell garage drop and pick up passengers proceed to N3 via Murry Street, Plein Street and Warden Street stay on N3 take R23 off ramp towards Heidelberg take Schoeman Street turn off stop at Corner Motors drop and pick up passengers proceed via R23/R103 to N3 take Southern bypass (N3/N12) off ramp turn left onto M2 right onto De Villiers Graaff (M1) take Smit Street off ramp right into Bicard Street left into Leyds Street and proceed to Johannesburg Park City Transit Centre drop passengers turn right into Rissik Street left into Wolmarans Street proceed to M1 off ramp direction Midrand take New Road (M71) turn off to Caltex North drop off passengers and return to N1 and proceed to Pretoria Station stop at 1928 Building at Intercape Office drop passengers and proceed to place of business

Routes through a town may be changed to apply to the terms and conditions of the local authorities. The permit holder is not obliged to arrange a trip if there is no confirmed bookings on the specific route. Certain portions of the route or the whole route may be taken if required. The permit holder is permitted to co-ordinate all trips and routes to be joined. Permit holder to deviate from time table on any trip 4 hours before or after as stipulated on the time table.

- None/1400 East London Intercape office, Windmill Park, Moore Street
- 1410/1415 East London Station Railway Station
- 1550/1555 Butterworth Ellerines on Highway
- 1625/1630 Idutywa BP Garage, Main Road
- 1735/1745 Umtata Intercape Office, Shell Ultra City, N12 Highway @ Whistle Stop
- 1855/1900 Qumbu Shell Service Station
- 1935/1940 Mount Frere Steady Serivce Station
- 2125/2140 Kokstad Engen Garage, Wimpy
- 2255/2300 Umzikulu Total Garage, (R56)
- 2325/2330 Ixopo Ichope Corner, Engen Lust Service Station
- 0115/0125 Pietermaritzburg Intercape office Burger Street opposite McDonalds
- 0345/0410 Swinburne Montrose Shell Ultra City
- 0425/0430 Harrismith Shell garage, parking in front of flats, Mchecknie Street
- 0800/0810 Johannesburg Intercape Office, Park City Transit centre, JHB Station
- 0830/0835 Midrand Egoli Caltex Star Shop (M71) N1
- 0910/None Pretoria Station c/o Paul Kruger & Scheiding Street, Office 4

7.2.2.5. Pretoria CBD (Pretoria) (Origin), East London (East London) (Destination) -

GPINTERBUS003A(1205N9320AEU10206087)FORWARD JOURNEY: PRETORIA TO EAST LONDON VIA QUEENSTOWN

Proceed from place of business to Pretoria Station, 1928 building pick up passengers and proceed via Scheiding Street right into Bosman Street left into Jacobs Maree Street onto Schubart Street (R101) which becomes Ben Schoeman Highway (N14) direction Midrand stop at Egoli Caltex Star Shop South, pick up passengers and proceed to Johannesburg Park City transit Centre, Intercape Office pick up passengers and proceed right into Rissik Street left into Wolmarans Street towards De Villers, Graaff Motorway (M1) off ramp stay onto South Bypass (N12/N1) which becomes the N1 take R57 Golden Highway Off ramp towards Vanderbijl turn right onto R42 and stop at Habel Motors drop and pick up passengers, join N1 highway direction Kroonvaal stop at Shell Ultra City drop and pick up passengers, N1 to Kroonstad stop at Shell Ultra City Whistle stop at EP Building drop and pick up passengers, and return to stateway, turn left on R30 via Theunissen and Brandfort to join, N1 direction Bloemfontein take Nelson Mandela drive (N8) off ramp right in Parfitt Ave (R48) into Park Ave (Bloemfontein) stop at Intercape Office drop and pick up passengers proceed right at Press Boshoff street left at President Ave right to Church street (M30)and join N6, proceed on N6 to Reddersburg Stop Main Road drop and pick up passengers N6 to Smithfield stop Caltex Garage drop and pick up passengers, N6 Jamestown stop at Impala Restaurant drop and pick up passengers N6 to Queenstown drop and pick up passengers at Intercape Office Sasol Garage proceed via Griffith Street left into Queens Road and stop at Queenstown Railway Station drop and pick up passengers, proceed on N6 to Cathcart stop at Roval Hotel drop and pick up passengers, N6 to Stutterheim stop at Stutterheim Delta (Shell) drop and pick up passengers, take R346 Reserve Road to King Williams Town stop at Railway Station drop and pick up passengers, return to Alexandra Road (N2) via Mdantsane take North East expressway R72 off Ramp, Right on Commercial Road Left into North Street (M14), right on Cambridge Street, left on Terminus Street, right into Station Street and stop at the Railway Station drop off and proceed to Fleet Street R72, left on Fitz Patrick road into Moore Street and stop at Windmill (Intercape Office) drop off Passengers proceed to place of business

 Forward Journey

 Time
 Stop

 None/1600
 Pretoria Station – c/o Paul Kruger & Scheiding Street, Office 4

 1625/1630
 Midrand – Egoli Caltex Star Shop (M71) N1

1700/1730	Johannesburg – Intercape Office, Park City Transit centre, JHB Station
1925/1935	Vanderbijl - Habel Motors, Main Barrage Road. (Shell Garage)
2010/2025	Kroonvaal – Engen garage
2105/2110	Kroonstad – Shell Ultra City @ Whistle Stop
2220/2225	Welkom – EP Building, 17A Buitenstreet (Behind Shoprite Checkers)
0010/0030	Bloemfontein – Intercape Office, Tourist Centre, Park Ave
0110/0115	Reddersburg – Main Road
0200/0205	Smithfield – Caltex Garage, Hoofstraat
0305/0310	Aliwal North – Balmoral Hotel Somerset road
0350/0355	Jamestown – Impala Restaurant
0510/0515	Queenstown – Intercape office, Queensdrive
0520/0540	Queenstown – Intercape office, next to Sasol Garage in Cathcart road
0625/0630	Cathcart – Royal Hotel, c/o Main and Carnavon Road
0710/0715	Stutterhiem – Stutterhiem Delta Hotel (Shell), c/o Maclean Street and Hill
0815/0820	King Williams Town – Railway Station, Grey Street
0900/0910	East London Station – Railway Station
0930/None	East London – Intercape Office, Windmill Park, Moore Street

7.2.2.6. Pretoria CBD (Pretoria) (Origin), East London (Buffalo City Rural) (Destination) -

GPINTERBUS003B(1205N93204D210206089)RETURN JOURNEY:EAST LONDON TO PRETORIA VIA QUEENSTOWN

Proceed from Place of business to Intercape Office at Windmill, Moore Street pick up passengers proceed via Esplanade Road (M13), Fleet Street, Fitzpatrick Road (R27) to East London Railway Station pick up passengers proceed onto North East Express Way (R27) take N2 turn off to King Williams Town, stop at King Williams Town Railway Station drop and pick up passengers proceed via R346 Alexander Road to Stutterheim Delta (Shell) stop at Maclean Street drop and pick up passengers at Royal Hotel, N6 to Queenstown, drop and pick up passengers, left into Shepstone Street on the N6 to Jamestown drop and pick up passengers at Impala Resturant, N6 to Alliwal North Somerset St drop and pick up passengers at Balmoral Hotel, N6 to Rouxville drop and pick up passengers at Magogos Place, N6 to Smithfield drop and pick up passengers at Caltex Garage, N6 to Reddersburg drop and pick up passengers Main St Cafi, N6 to Bloemfontein proceed to park Road and stop at Tourist and Information Centre drop and pick up passengers proceed to N1 via Nelson Mandela Drive (N8) take N1 off ramp direction Wineburg turn left on R30 via Brandfort and Theunissen to Welkom, turn right into Stateway stop at EP Building in Buiten Street drop and pick up passengers, return to N1 via R710 and R34 to kroonstad stop at Shell Ultra City Whistle stop drop and pick up passengers, N1 to Kroonvaal stop at Engen Garage drop and pick up passengers, proceed on N1 and take R42 to Vanderbijl stop at Habel Motors drop and pick up passengers, take Golden Highway (R57) and join N1 direction Johannesburg, take Smit Street (M10) off ramp right into Biccard Street left into Leyds Street and proceed to Johannesburg Park City Transit Centre drop passengers turn right into Rissik Street left into Wolmerans Street proceed to M1 off ramp direction Midrand take new Road (M71) turn off to Caltex North drop passengers, return to N1 and proceed to Pretoria Station stop at 1928 Building at Intercape Office drop passengers proceed to place of business.

RETURN JOURNEY:

TIME STOP

- None/ 1630 EAST LONDON Intercape Office, Windmill Park, Moore Street Beach front
- 1640/1645 EAST LONDON STATION Railway Station
- 1725/1735 KING WILLIAMS TOWN Railway Station, Grey Street
- 1805/1810 STUTTERHEIM Stutterheim Delta (Shell), c/o Maclean Str. And Hill
- 1850/1855 CATHGART Royal Hotel, Main c/o Main and Carnavon Rd.
- 1940/2000 QUEENSTOWN Intercape Office, next to Sasol Garage in Cathcart Road
- 2005/2010 QUEENSTOWN OFFICE Intercape Station office, Queens Drive
- 2125/2130 JAMESTOWN Impala Restaurant
- 2210/2215 ALIWAL NORTH Balmoral Hotel, Somerset Rd
- 2240/2245 ROUXVILLE Magogos Place, Hoofstraat
- 2315/2320 SMITHFIELD Caltex Garage, Hoofstraat
- 0005/0010 REDDERSBURG Main Road
- 0105/0110 BLOEMFONTEIN Intercape Office, Tourist Centre, Park Ave.
- 0255/0300 WELKOM EP Building, 17A Buiten street (Behind Shoprite Checkers)
- 0410/0415 KROONSTAD Shell Ultra City @ Whistle Shop
- 0455/0515 Engen Garage
- 0540/0545 VANDERBIYLPARK Habel Motors, Main Barrage Road. (Shell Garage)
- 0640/0645 JOHANNESBURG Intercape Office, Parck City Transit Centre, Johannesburg Station
- 0715/0720 MIDRAND Egoli Caltex Star Stop (M71) N1
- 0750/0800 PRETORIA C/o Paul Kruger & Scheiding Str, Office 4, Pretoria Station

7.2.2.7. Pretoria CBD (Pretoria) (Origin), Port Elizabeth (Blue Horizon Bay) (Destination) -GPINTERBUS004A(1205N932001H10206090)FORWARD JOURNEY: PRETORIA TO PORT ELIZABETH VIA CRADOCK Proceed from place of business to Pretoria Station, 1928 Building pick up passengers and proceed to via Scheiding

Street right into Bosman Street left into Jacob Maree Street onto Schaubart St (R101) which becomes Ben Schoeman Highway (N14) direction Midrand Ben Schoeman Highway (N1) stop at Egoli Caltex Star Stop South, pick up passengers

and proceed to Johannesburg take Smith Street off ramp right into Biccard Streetleft into Leyds Street and proceed to Johannesburg Park City Transit Centre, Intercape Office pick up passengers and proceed right into Rissik Street left into Wolmarans Street towards De Villiers Graaff Motorway (M1) off ramp stay onto South Bypass (N12/N1), which becomes the N1 take R57 Golden Highway off Ramp towards Vanderbijl turn onto R42 and stop at

Habel Motors drop and pick up passenger, join N1 Highway direction Kroonvaal stop at Shell Ultra City drop and pick up passengers, N1 to Kroonstad stop at Shell Ultra City Whistle stop drop and pick up passengers, proceed on N1 take R34 turn off to Welkom stop at EP Building drop and pick up passengers and return to Stateway, turn left on R30 via Theunissen an Brandfort to join N1 take Nelson Mandela Drive (N8) off ramp right in Parifitt Avenue (R48) into Park Avenue STOP AT Intercape Office drop and pick up passengers, return to Parfitt Avenue (R48) left into Victoria Road proceed to Baldon Road (R48) take Wersten Bypass (N1) towards Colesberg stop at Marino One Stop drop and pick up passengers, proceed via N1 and take N9 off ramp towards Noupoort, take N10 (Meintjies Street) turnoff to Middleburg stop at Excel Garage drop and pick up passengers proceed on N10 to Cradock stop at Struwig Motors drop and pick up passengers, N10 to Cookhouse stop at Subway Service Station drop and pick up passengers proceed with N10 and connect to the N2 direction Colchester take St George Street (R336) off ramp to Uitenhage turn left on the R334 Daniel Pienaar Street left into Graaff – Reinet Road, left into Caledon Street (367) stop at Total Garage drop passengers, proceed to Union Avenue via Bethelsdorp take Kempston Road (M8) off ramp to Port Elizabeth turn left onto Norvic Road, left onto Haven Road proceed to corner of Nile and Storey Road stop at Intercape Office drop passengers, proceed via Kestell Street, Joubert Street, Diaz Road, Mount Street (M5) and Settlers Way stop at Intercape Office in Flemming Street drop passengers and place of business.

FORWARD JOUNEY:

TIME S	STOP
NONE/1345	PRETORIA – Intercape Office, Old JNB Rd, Clubview Centurion
1400/1430	PRETORIA – c/o Paul Kruger & Scheiding Str, Office 4, Pretoria Station
1440/1445	MIDRAND – Egoli Caltex Star Stop (M71) N1
1515/1600	JOHANNESBURG – Intercape Office, Park City Transit Centre, JHB Station
1650/1700	VANDERBIJLPARK – Habel Motors, Main Barrage Road. (Shell Garage)
1750/1805	KROONVAAL – Engen Garage
1855/1900	KROONSTAD – Shell Ultra City @ Whistle Shop
1955/2000	WELKOM – EP Building, 17A Buiten Street (behind Shoprite Checkers)
2150/2200	BLOEMFONTEIN – Intercape Office, Tourist Centre, Park Ave.
0030/0045	COLESBERG – Merino One Stop, Engen Garage, N1-Highway
0145/0150	MIDDELBURG – Volkstad Motors, Excel Garage, Meintjies Street
0255/0300	CRADOCK – Struwig Motors
0355/0400	COOKHOUSE – Subway Service Station
0600/0605	UITENHAGE – Total Cannon Hill, 62 Caledon Street (Total Garage)
0655/0705	PORT ELIZABETH (PER) – c/o Nile & Storey Road
0730 P	ORT ELIZABETH – c/o Flemming & North Union Street

7.2.2.8. Pretoria CBD (Pretoria) (Origin), Port Elizabeth (Blue Horizon Bay) (Destination) -GPINTERBUS004B(1205N932001H10206091)RETURN JOURNEY: PORT ELIZABETH TO PRETORIA VIA CRADOCK Proceed from Place of business to Intercape Office at Flemming Street pick up passengers and proceed left on Settlers Way (M4) via Mount Street (M5) and Diaz Road to Intercape Office at corner of Nile and Storey Road pick up passengers and proceed via Norvic Road, CJ Langenhoven Drive (M8), Kempston Road left onto Commercial Road (R75) and Union Avenue to Uitenhage and stop at the Total Garage drop and pick up passengers, proceed via Union Avenue, Van Der Stel Avenue, Daniel Pienaar Street (R334) and St Georges (R335) to join N2 direction Grahamstown take N10 turn off direction Patterson, stay on N10 to Cookhouse stop at Subway Motors drop and pick up passengers, N10 to Cradock stop at Struwig Motors drop and pick up passengers N10 to Middelburg stop in Meintjies Street (Excel Garage) drop and pick up passengers proceed on N10 and take the N9 turn off via Noupoort to Colesberg stop at Merino One Stop drop and pick up passengers, connect to the N1 direction Springfontein and proceed via N1 take Nelson Mandela Drive(N8) off ramp to Bloemfontein, right in Parfitt Avenue (R48) into Park Avenue stop at Intercape Office drop and pick up passengers, return to Nelson mandela Drive (N8) take N1 off ramp direction Winburg turn left on R30 via Brandfort and Theunissen to Welkom, turn right into Stateway stop at EP Building in Buiten Street drop and pick up passengers, return to N1 via R710 and R34 to Kroonstad stop at Shell Ultra City Whistle Stop drop and pick up passengers, N1 to Kroonvaal stop at Engen Garage drop and pick up passengers proceed on N1 and take R42 to Vanderbijl stop at Habel Motors drop and pick up passengers, take Golden Highway (R57) and join N1 direction Johannesburg, take Smit Street (M10) off ramp right into Biccard Street left into Leyds and proceed to Johannesburg Park City Transit Centre drop passengers turn right into Rissik Street left into Wolmarans Street proceed to M1 off ramp direction Midrand take New Road (M71) turn off to Caltex North drop passengers and return to N1 and proceed to Pretoria Station stop at 1928 Building at Intercape Office and drop passengers proceed to place of business.

TIME S	TOP
NONE/1700	PORT ELIZABETH – c/o Flemming & North Union Street
1715/1730	PORT ELIZABETH – c/o Nile & Storey Road
1810/1815	UITENHAGE – Total Cannon Hill, 62 Caledon Street (Total Garage)
2030/2035	COOKHOUSE – Subway Service Station

- 2255/2300 MIDDELBRG (Cape) Volkstad Motors, Excel Garage, Meintjies Street
- 0005/0015 COLESBERG Merino One Stop, Engen Garage, N1 Highway
- 0240/0245 BLOEMFONTEIN Intercape Office, Tourist Centre, Park Ave.
- 0425/0430 WELKOM EP Building, 17A Buiten Street (Behind Shoprite Checkers)
- 0530/0535 KROONSTAD Shell Ültra City @ Whistle Shop
- 0625/0640 KROONVAAL Engen Garage
- 0710/0715 VANDERBIJLPARK Habel Motors, Main Barrage Road. (Shell Garage)
- 0810/0815 JOHANNESBURG Intercape Office, Park City Transit Centre, JHB Station
- 0840/0845 MIDRAND Egoli Caltex Star Stop (M71) N1
- 0910/0915 PRETORIA c/o Paul Kruger & Scheiding Str, Office 4, Pretoria Station
- 0945/NONE PRETORIA Intercape Office, Old JHB Rd, Clubview Centurion

7.2.2.9. Pretoria CBD (Pretoria) (Origin), Port Elizabeth (Blue Horizon Bay) (Destination) -GPINTERBUS005A(1205N932001H10206095)FORWARD JOURNEY: PRETORIA TO PORT ELIZABETH VIA QUEENSTOWN

Proceed from Place of business to Pretoria Station, 1928 Building pick up passengers and proceed via Scheiding Street right into Bosman Street left into Jacob Maree Street onto Schubart St (R101) which becomes Ben Schoeman Highway(N14) direction Midrand Ben Schoeman Highway (N1) stop at Egoli Caltex Star Stop South pick up passengers and proceed to Johannesburg take Smit Street off ramp right into Biccard Street left into Leyds Street and proceed to Johannesburg Park City Transit Centre, Intercape Office pick up passengers and proceed right into Rissik left into Wolmarans Street towards De Villiers Graaff Motorway (M1) off ramp stay onto South Bypass (N12/N1) take Moroka Bypass (N12) to Carltonville stop at Fochville Crossing drop and pick up passengers, N12 to Potchefstroom stop at Jenny's Quality Foods drop and pick up passengers N12 to Klerksdorp stop at Flamwood Walk drop and pick up passengers, return to N12 Joe Slovo Road take Chris Hani Road (R30) turnoff, OR Thambo Street (R30) via Orkney to Bothaville stop at Shell, Garage on the R30 drop and pick up passengers, R30 to Welkom stop at EP Building drop and pick up passengers and return to Stateway, turn left on R30 via Theunissen and Brandfort to join N1 take Nelson Mandela drive (N8) off ramp to Bloemfontein, right in Parfitt Avenue (R48) into Park Avenue Stop at Intercape Office drop and pick up passengers, proceed right to press Boshoff Street left at President Avenue right to church Street (M30) and join N6, proceed on N6 to Reddersburg stop Main Road drop and pick up passengers , N6 to Smithfield stop Caltex Garage drop and pick up passengers, N6 to Jamestown stop at Impala Restaurant drop and pick up passengers, N6 to Queenstown take Shepstone Street (R392) left and right into Queens Road stop at Railway Station drop and pick up passengers, right into Griffith Street stop at Sasol Garage (Intercape Office) drop and pick up passengers, return to Cathcart West (N6) turn left onto R67 via Whittlesea to Fort Beaufort stop at Total Garage, Grahamstown Road drop and pick up passengers, R67 to Grahamstown stop in Bathurst Street drop and pick up passengers, connect to the N2 direction Colchester take St George Street (R336) off ramp to Uitenhage turn left on the R334 Daniel Pienaar Street left into Graaff - Reinet Road, left into Caledon Street (367) stop at Total Garage drop passengers, proceed to Union Avenue via Bethelsdorp take Kempston Road (M8) off ramp to Port Elizabeth turn left onto Norvic Road, left onto Haven Road proceed to corner of Nile and Storey Road stop at Intercape Office drop passengers, proceed via Kastell Street, Joubert Street Diaz Road, Mount Street (M5) and Settlers Way stop at Intercape Office in Flemming Street drop passengers and proceed to place of business.

FORWARD JOURNEY:

TIME S	STOP	
1500/1515	PRETORIA – c/o Paul Kruger & Scheiding Str, Office 4, Pretoria Station	
1540/1545	MIDRAND – Egoli Caltex Star Stop (M71) N1	
1630/1700	JOJANNESBURG – Intercape Office, Park City Transit Centre, JHB Station	
1800/1805	CARLTONVILLE – Fochville Kruis	
1850/1910	POTCHEFSTROOM – Jenny's Quality Foods, Potgieter Street	
1955/2000	KLERKSDORP – Flamwood Walk Shopping Centre	
2055/2100	BOTHAVILLE – Shell Garage on the R30	
2140/2145	WELKOM – EP Building, 17A Buiten Street (behind Shoprite Checkers)	
2320/2330	BLOEMFONTEIN – Intercape Office, Tourist Centre, Park Ave.	
0055/0100	REDDERSBURG – Main Road	
0145/0150	ROUXVILLE – Mgogos Place, Hoofstraat	
0220/0225	ALIWAL NORTH – Balmoral Hotel, Somerset Rd	
0310/0315	JAMESTOWN – Impala Restaurant	
0440/0445	QUEENSTOWN OFFICE – Intercape Office	
0455/0515	QUEENSTOWN – Intercape Office, next to Sasol Garage in Cathcart Road	
0640/0645	FORT BEAUFORT – Total Garage, Grahamstown Road	
0740/0745	GRAHAMSTOWN – Converence Centre Pastoral Education, Bathurst Street	
0925/0930	UITENHAGE – Total Cannon Hill, 62 Caledon Street (Total Garage)	

- 1015/1025 PORT ELIZABETH (PER) c/o Nile and Storey Road
- 1035 PORT ELIZABETH c/o Flemming and North Union Street
- 7.2.2.1 Pretoria CBD (Pretoria) (Origin), Port Elizabeth (Blue Horizon Bay) (Destination) -

GPINTERBUS005B(1205N932001H10206097)RETURN JOURNEY: PORT ELIZABETH TO PRETORIA VIA QUEENSTOWN

Proceed from Place of business to Intercape Office at Flemming Street pick up passengers and proceed left on Settlers Way (M4)via Mount Street (M5) and Diaz Road to Intercape Office at corner of Nile and Storey Road pick up passengers

and proceed via Norvic Road, CJ Lagenhoven Drive (M8), Kempston Road left onto Commercial Road (R75) and Union Avenue to Uitenhage and stop at the Total Garage drop and pick up passengers, proceed via Union Avenue, Van Der Stel Avenue, Daniel Pienaar Street (R334) and St Georges (R335) to join N2 direction Colchester take Beaufort Street (R350) turnoff to Grahamstown and stop at Bathurst Street drop and pick up passengers proceed via Raglan Road (R67) to Port Beaufort stop drop and pick up passengers, R67 via Whittlesea to Queenstown drop and pick up passengers at Intercape Office, Sasol Garage proceed via Griffith Street left into Queens Road and sto at Queenstown Railway Station, drop and pick up passengers, left into Shepstone Street on the N6 to Jamestown drop and pick up passengers at Impala Restaurant, N6 to Aliwal North Somerset Street, drop and pick up pasengers at Balmoral Hotel, N6 to Rouxville drop and pick up passengers at Magogos Place, N6 to Smithfield drop and pick up passengers at Caltex Garage, N6 to Reddersburg drop and pick up passengers Main St Cafi, N6 to Bloemfontein proceed to Park Road and stop at Tourist & Information Centre drop and pick up passengers proceeds to N1 via Nelson Mandela Drive (N8) take N1 off ramp direction Winburg turn left on R30 via Brandfort and Theunissen to Welkom, turn right into Stateway stop at EP Building in Buiten Street drop and pick up passengers return to Stateway and turn right onto R30 to Bothaville stop drop and pick up passengers, R30 to Orkney stop drop and pick up passengers, proceed with R30 and turn right onto Joe Slovo Road (N12) to Klersdorp stop at Flamwood Walk drop and pick up passengers, N12 to Potchefstroom stop at Jenny's Quality Foods drop and pick up passengers, N12 to Carletonville Stop at Fochville Crossing drop and pick up passengers proceed with N12 and join N1 direction Johannesburg, take Smit Street (M10) off ramp right into Biccard Street left into Leyds Street and proceed to Johannesburg Park City Transit Centre drop passengers turn right into Rissik Street left into Wolmarans Street proceed to M1 off ramp direction Midrand take New Road (M71) turn off to Caltex North drop passengers and return to N1 and proceed to Pretoria Station stop at 1928 Building at Intercape Office and drop passengers proceed to place of business.

RETURN JOURNEY:

TIME	STOP
1615/1630	PORT ELIZABETH – c/o Flemming & North Union Street
1645/1700	PORT ELIZABETH (PER) – c/o Nile & Storey road
1740/1745	UITENHAGE – Total Cannon Hill, 62 Caledon Street (Total Garage)
1925/1930	GRAHAMSTOWN – Converence Centre Pastoral Education, Bathurst Street
2025/2030	FORT BEAUFORT – Total Garage, Grahamstown Road
2150/2205	QUEENSTOWN – Intercape Office, next to Sasol Garage in Cathcart Road
2210/2215	QUEENSTOWN OFFICE – Intercape Office, Queens Drive
2330/2335	JAMESTOWN – Impala Restaurant
0010/0015	ALIWAL NORTH – Balmore Hotel, Somerset Rd
0040/0045	ROUXVILLE – Magogos Place, Hoofstraat
0125/0130	SMITHFIELD – Caltex Garage, Hoofstraat
0155/0200	REDDERSBURG – Main Road
0300/0345	BLOEMFONTEIN – Intercape Office, Tourist Centre, Park Ave.
0525/0530	$\mathbf{J}_{\mathbf{r}}$
0610/0615	BOTHAVILLE – Shell Garage on the R30
0710/0715	KLERKSDORP – Flamwood Walk Shoping Centre
0800/0815	POTCHEFSTROOM – Jenny's Quality Foods, Potgieter Street
0850/0855	CARLTONVILLE – Fochville Kruis
1000/1015	JOHANNESBURG – Intercape office, Park City Transit Centre, JHB Station
1045/1050	MIDRAND – Egoli Caltex Star Stop (M71) N1
1120/1130	PRETORIA – c/o Paul Kruger & Scheiding Str. Office 4. Pretoria Station

1120/1130 PRETORIA – c/o Paul Kruger & Scheiding Str, Office 4, Pretoria Station.

7.2.2.1 Pretoria CBD (Pretoria) (Origin), Cape Town CBD (City of Cape Town) (Destination) -GPINTERBUS006(1205N94209SS10206099)FORWARD JOURNEY: PRETORIA TO CAPE TOWN VIA BLOENFONTEIN

Proceed from Place of business to Pretoria Station, 1928 Building pick up passapengers and proceed via Scheiding Street right into Bosman Street left into Jacob Maree Street onto Schubart St (R10) which becomes Ben Schoeman Highway (N1) STOP AT Egoli Caltex Star Stop South, pick up passengers and proceed to Johannesburg take Smut Street off ramp right into Biccard Street left into Leyds Street and proceed to Johannesburg park City transit Center, Intercape Office pick up passengers and proceed right into Rissik Street left into Wolmarans Street towards De Villiers Graafff motorway (M1) off ramp stay onto South towards Vanderbijl turn right onto R42 and stop at Habel Motors drop and pick up passenger, join N1 Highway direction Kroonstad stop at Shell Ultra City to Whistle Stoop drop and pick up passengers, proceed on N1 take R34 turn off to Welon stop at EP Building drop and pick up passengers and return to join N1 take Nelson Mandela Drive (N8)off ramp to Bloemfontein, right in Parfitt Avenue (R48) into Park Avenue stop at Intercape office drop and pick up passengers Nelson Mandela (N8) take N1 off ramp direction Winburg turn left on R30 via Brandfort and Theunissein to Welkom turn right into Stateway stop at EP building, Buiten Street drop and pick up passengers, return to N1 via R710 and R34 to Kroonstad stop at Shell Ultra City Whistle stop drop and pick up passengers proceed on N1 and take R 42 to Vanderbebijl stop at Habel motors direction Johannesburg, take Smit Street (M10) off ramp right into Biccard Transit Centre drop passengers turn right into Rissik Street left into Wolmarans Street proceed to M1 off ramp direction Midrand take New Road (M71) turn off to Caltex North drop passengers and return to N1 and proceed Pretoria Station stop at 1928 Building at Intercape Office drop passengers and proceed to [lace of business.

TIME	STOP
NONE/ 173	
1800/ 1815	BELLVILLE – Intercape Office- 8 Mabel Road off Durban Road
1855/1900	PAARL- Monument Motors, C/o Suid Straat and Hoof Straat (Shell Garage)
1945/1950	WORCESTER – Shell Ultra City
2150/2210	LAINSBURG – Shell Ultra City @ Whistle Shop
0035/0040	BEAUFORT WEST – Engine Garage, Swartberg N1 Stop, Rice Street.
0300/0305	RICHMOND – Star Stop Karoo (Caltex Garage)
0350/0355	HANOVER – Pops Caltex Garage
0445/0505	COLESBERG – Merino One Stop Engine Garage, N1- Highway
0730/0750	BLOEMFONTEIN – Intercape Office, Tourist Centre, Park Ave.
0940/0945	WELKOM – EP Building, 17A Buiten Street (Behind Shoprite Checkers)
1035/1040	KROONSTAD – Shell Ultra City @ Whistle Shop
1130/1145	KROONVAAL – Engen Garage
1215/1220	VANDERBIJLPARK – Habel Motors, Main Barrage Road. (Shell Garage)
1320/1335	JOHANNESBURG – Intercape Office, Park City Transit Centre, JHB Station
1400/1405 1430/1435	MIDRAND – Egoli Caltex Star Stop (M71) N1 PRETORIA – c/o Paul Kruger & Scheiding Str, Office 4, Pretoria Station
1500/NONE	
1300/NONL	PRETOKIA – Intercape Onice, Old 3115 Rd, Glubview Centulion
Drotoria CD	D (Pretoria) (Origin), Cape Town CBD (City of Cape Town) (Destination) -
	US007A(1205N94209SS10206101)Forward Journey: PRETORIA TO CAPE TOWN VIA KIMBERLY
	m Place of business to Pretoria Station 1928 Building pick up passengers and proceed via Scheiding Street
	sman Street left into Jacob Maree Street onto Schubart St (R101) which becomes Ben Schoeman Highway
	ion Midrand Ben Schoeman Highway (N1) stop at Egoli Caltex Star Stop South, pick up passengers and
	Johannesburg take street off ramp right into Bisccard Street left into Wolmarans into levds Street ans proceed
	sburg Park City transit Centre, Intercape office pick up passengers and proceed right into Rissik left into
	Street towards De Villiers Graaf Motorway (M1) off ramp stay onto South Bypass (N12/N1) take Moroka
Bypass (N1	2) to Potchestroom stop at Jennys Quality Foods drop and pick up passengers, N12 to Klerksdorp stop at
Fiamwood V	Nalk drop and pick passengers, N12 to Wolmaransstad stop drop and pick up passengers, N12 to Bloemhof
	nd pick up passengers. N12 Christiana stop drop and pick up passangers, N12 Warrenton stop drop and pick
	ers, N12 to Kimberly stop at Tourist Information Centre drop and pick up passengers, N12 to Hopetown stop
	ck up passengers, N12 to Britstown stop and pick up passengers, N12 to Victoria West Stop drop and pick up
	, proceed with the N12 and connect to the N1 at Three Sisters direction Beaufort West stop at Engen Garage
	N1 Stop) drop and pick up passengers, N1 to Lainsburg stop at Shell Ultra City (Whistle Stop) drop and pick
	ers, N1 Worcester stop at Shell Ultra city drop and pick up passengers, N1 to Paarl R45 Main Road turn off
	ument Motors drop passengers, return to N1 direction Bellville take Durban Road (R320) off ramp and
	Mabel Road stop at Intercape Office drop passengers, proceed to N1 direction Cape Town proceed to
intercape O	ffice at Old marine Drive drop passengers and proceed to place of business.

7.2.2.1

FORWARD JOURNEY: TIME STOP NONE/1045 PRETORIA - Intercape Office, Old JNB Rd. (Behind Shell), Clubview Centurion PRETORIA - C/o Paul Kruger & Scheiding Str, Office 4, Pretoria Station 1155/1200 MIDRAND - Egoli Caltex Star Stop (M71) N1 1210/1215 1255/1300 JOHANNESBURG - Intercape Office, Park City Transit Centre, Johannesburg Station POTCHEFSTROOM – Jennys Quality Foods, Potgieter Street 1440/1445 WOLMARANSSTAD - Engen Garage, Wimpy 1625/1630 1710/1715 BLOEMHOF - Excel Topstop Garage, Prince Street CHRISTIANA - Prestorious Street 1740/1745 1810/1815 WARRENTON - Library KIMBERLY - Ultra City, Transvaal Road 1910/1915 1940/1945 KIMBERLY (CBD) - Tourism Info Centre, c/o Bultfontein & Eurika Straat 2125/2130 HOPE TOWN - Radnor Hotel BRITSTOWN – Shell Garage, 22 Mark Street 2240/2245 2340/2345 VICTORIA WEST - N12 Mini Market 0020/0025 THREE SISTERS - Shell Ultra City BEAUFORT WEST - Engen Garage, Swartberg N1 Stop, Rice Street. 0120/0125 0350/0355 LAINSBURG - Shell Ultra City @ Whistle Shop 0455/0500 TOUWSRIVIER - Bp Service station, Kom kyk Motors 0555/0600 WORCESTER - Shell Ultra City 0640/0645

PAARL - Monument Motors, C/o Suid Straat and Hoof Straat (Shell Garage)

- 0740/0745 BELLVILLE -Intercape office 8 Mabel Road off Durban Road
- 0815/NONE CAPE TOWN - Intercape Office, Old Marine Drive.

7.2.2.1 Pretoria CBD (Pretoria) (Origin), Cape Town CBD (City of Cape Town) (Destination) -GPINTERBUS007B(1205N94209SS10206103)Return Journey: CAPE TOWN TO PRETORIA VIA KIMBERLY Proceed from place of business to Intercape Office at Old Marine Drive pick up passengers and proceed via Oswald Pirow to N1 direction Bellville take Durban Road turn off and proceed to Intercape Office stop at Mabel Road pick up passengers, return to N1 direction Paarl take Main turn

off and stop at Monument Motors pick up passengers, N1 to Worcester stop at Shell ultra-City drop and pick up passengers, N1 to Laingsburg stop at Shell Ultra City (whistle stop) drop and pick up passengers, N1 to Beaufort West stop at Engen Garage (Swartberg N1 Stop) drop and pick up passengers, proceed with N1 to Three Sisters take N12 turn off direction Victoria West stop at N12 Mini Market drop and pick up passengers, N12 to Britstown stop at Shell Garage, 22 Mark Street drop and pick up passengers, N12 to Hopetown stop at Radnor Hotel drop and pick up passengers, N12 to Kimberly stop at Tourism Info Centre drop and pick up passengers, N12 Warrenton stop at the Library drop and pick up passengers, N12 to Christiana stop in Prestorious Street drop and pick passengers,N12 to Bloemhof stop at Excel Topstop Garage, Prince Street drop and pick up passengers, N12 to Wolmaransstad stop at Engen Garage, Wimpy drop and pick up passengers, N12 to Klerksdorp stop at Flamwood Walk drop and pick up passengers, N12 to Potchestroom stop at Jennys Qaulity Foods drop andpick up passangers, N12 to Carletonville stop at Fochville Crossing drop and pick up passengers proceed with N12 and join N1 direction Johannesburg, take Smit street (M10) off ramp right into Biccard Street left into Leyds Street and proceed to Johannesburg Park City Transit Centre drop passengers turn right into Rissik Street left into Wolmarans Street proceed to M1 off ramp direction Midrand take left into wolmarans street Caltex North drop passengers and return to N1 and proceed to Pretoria station stop at 1928 Building at Intercape Office and drop passengers proceed to place of business. RETURN JOURNEY:

TIME STOP

NONE/2000 CAPE TOWN – Intercape Office, Old Marine Drive

2025/2030 BELLVILLE - Intercape Office 8 Mabel Road off Durban Road

- 2055/2100 PAARL - Monument Motors/o Suid Straat and Hoof Straat (Shell Garage)
- 2140/2145 WOCESTER - Shell Ultra city
- 2240/2245 TOUWSRIVIER - Bp Service station, Kom Kyk Motors
- LAINGSBURG Shell Ultra City @ Whistle Shop 2345/2350
- 0215/0220 BEAUFORT WEST – Engen Garage, Swartberg N1 Stop, Rice Street.
- 0315/0320 THREE SISTERS -Shell Ultra City
- VICTORIA WEST N12 Mini Market 0355/0400
- 0455/0500 BRITSTOWN - Shell Garage, 22 Mark Street
- 0610/0610 HOPE TOWN -Radnor Hotel
- 0755/0800
- KIMBERLY (CBD) Tourism Info Centre, c/o Bultfontein & Eurika 0825/0830
- KIMBERLY Ultra City, Transvaal Road
- 0925/0930 WARRENTON - Library
- 0955/1000 CHRISTIANA - Pretorius Street
- 1025/1030 BLOEMHOF - Excel Topstop Garage, Prince Street
- 1110/1115 WOLMARANSSTAD - Engen Garage, Wimpy
- 1210/1215 KLERKSDORP - Flamwood Walk shopping Centre
- POCHEFSTROOM Jennys Qaulity Foods, Potgieter Street 1310/1315
- 1455/1500 JOHANNESBURG - Intercape Office, Park City transit Centre, Johannesburg station
- MIDRAND Egoli Caltex Star Stop (M71) N1 1525/1530
- PRETORIA C/o Paul Kruger & Scheiding STR, Office 4, Pretoria Station 1555/1600
- 1630/NONE PRETORIA – Intercape Office, Old JNB Rd. (Behind Shell) Clubview Centurion.

7.2.2.1 Pretoria CBD (Pretoria) (Origin), Cape Town CBD (City of Cape Town) (Destination) -

GPINTERBUS009A(1205N94209SS10206104)Forward Journey PRETORIA TO CAPE TOWN VIA UPINGTON Proceed from place of business to Pretoria Station, 1928 Building pick up passengers and proceed via Scheiding Street right into Bosman Street leftinto JacobMaree Street onto Schubart St (R101) which becomes Ben Schoeman Highway (N14) direction Midrand Ben Schoeman Highway (N1) stop at Egoli Caltex Star Stop South, pick up passengers and proceed to Johannesburg take Smit Street off ramp right into Biccard Street left into Leyds Street and proceed to Johannesburg Park City Transit Centre, Intercape Office pick up passengers and proceed right into Rissik Street left into Wolmarans Street towards De Viliers Graaff Motorway (M1) off ramp stay onto South Bypass (N12/N1)take Moroka Bypass (N12) to Carletonville stop at Fochville crossing drop and pick up passengers N12 to Potchefstroom stop at jenny's Quality Foods drop and pick up passengers N12 to Klerksdorp stop at Flamwood Walk drop and pick up passengers N12 to Klerksdorp stop at Flamwood Walk drop and pick up passengers, return to N12 take R503 via Hartbesfontein and R507 to Delareyville stop at Salty Waters drop and pick up passengers, join the N14 direction Vryburg stop at Steers Restaurant drop and pick up passengers, N14 to Kuruman stop at Leach Petrol & DJs Main Street drop and pick up passengers, N14 to Kathu stop at Kathu Motors (Shell Garage) drop and pick up passengers, N14 to Olifantshoek stop at BP Garage c/o Warren & Riebiek Road drop and pick up passengers, N14 to Upington stop at Intercape Office, Lutz Street drop and pick up passengers, N14 to Keimoes stop at Oasis Kafee, 40 Main Road drop and pick up passengers, N14 to Kakamas stop at Kalahari Gateway Hotel, Voortrekker Street drop and pick up passengers, N14 to Pofadder stop at Pofadder Hotel, Voortrekker Street drop and pick up passengers, N14 and join N7 into Springbok stop at Trek Nissan next to Engen drop and pick up passengers, N7 to Garies stop at Garies Spaar, Main road drop and pick up passengers, N7 to Vanrhynsdorp stop at Truck Motors (Shell Garage) drop and pick up passengers, N7 to Klawer stop at One stop Engen Garage drop and pick up passengers, N7 to Clanwilliam stop at Total Ceder Inn (Old Olifantsdam Motel) drop and pick up passengers, N7 to Citrusdal stop at Sonop Motors drop and pick up passengers, N7 to Piketberg stop at Winkelshoek Wine Cellars, Off N7 drop and pick up passengers, N7 to Mooreesburg stop at Swartland Motors drop and pick up passengers, N7 to Malmesburg stop at Malmesbury Motors drop and pick up passengers, N7/ Klipheuwel to Bellville and proceed to Mabel Road stop at Intercape Office drop passengers, proceed to N1 direction Cape Town proceed to Intercape Office at Old Marine Drive drop passengers and proceed to place of business.

FORWARD JOURNEY:			
TIME S	TIME STOP		
NONE/0445	PRETORIA DEPOT - Intercape Office, Old JNB Rd, Clubview Centurion		
0520/0530	PRETORIA STATION - C/o Paul Kruger & Scheiding Str, Office 4, Pretoria station		
0555/0600	MIDRAND - Egoli Caltex Star Stop (M71) N1		
0655/0730	JOHANNESBURG – Intercape Office, Park City Transit Centre JHB Station		
0830/0840	CARLTONVILLE – Fochville Kruis		
0920/0935	POTCHEFSTROOM – Jenny's Quality Foods, Potgieter Street		
1020/1025	KLERKSDORP – Flamwood Walk Shopping Centre		
1120/1125	OTTOSDAL – Ottosdal Hotel		
1205/1210	DELAREYVILLE – Salty Waters		
1310/1325	VRYBURG – Steers Restaurant		
1450/1500	KURUMAN – Leach Petrol & DJs Main Street		
1530/1545	KATHU – Kathu Motors (Shell Garage)		
1615/1620	OLIFANTSHOEK – BP Garage, hoek van Warren en Van Riebiek Straat		
1800/1900	UPINGTON – Intercape Office, Lutz Street		
1930/1935	KEIMOES – Oasis Kafee, 40 Main Road		
2005/2010	KAKAMAS – Kalahari Gateway Hotel. Voortrekker Street		
2130/2135	POFADDER – Pofadder Hotel, Voortrekker Street		
2310/2325	SPRINGBOK – Trek Nissan next to Engen		
0045/0050	GARIES – N7 Turn off		
0220/0225	VANRHYNSDORP – Turcks Motors (Shell Garage)		
0245/0300	KLAWER – One Stop, Engen Garage		
0420/0425	CITRUSDAL – Sonop Motors		
0500/0505	PIKETBERG – Winkelshoek Wine Cellars, Off N7		
0530/0535	MOOREESBURG – Swartland Motors		
0600/0605	MALMESBURY - Malmesbury Motors		
0725/0730	BELLVILLE – Intercape Office – 8 Mabel Road off Durban Road		

- 0645/NONE CAPE TOWN Intercape Office, Old Marine Drive
- 7.2.2.1 Pretoria CBD (Pretoria) (Origin), East London (Buffalo City Rural) (Destination) -

GPINTERBUS008A(1205N93204D210206106)FORWARD JOURNEY: PRETORIA TO PLETTENBERG BAY Proceed from Place of business to Pretoria Station, 1928 Building pick up passengers and proceed via Scheiding street right into Bosman Street left into Jacob Maree Street onto Schubart St (101) which becomes Ben Schoeman highway (N14) direction Midrand Ben Schoeman Highway (N1) stop at Egoli Caltex Star Stop South, pick up passengers and proceed to Johannesburg take Smit Street off ramp right into Biccard Street left into Leyds Street and proceed to Johannesburg Park City Transit Centre, Intercape Office pick up passengers and proceed right into Rissik Street left into Wolmarans Street towards De Villiers Graaff Motorway (M1) off ramp stay onto South Bypass (N12/N1), which becomes the N1 take R57 Golden Highway off ramp towards Vanderbijl turn right onto R42 and stop at Habel Motors drop and pick up passangers, join N1 Highway direction Kroonvaal stop at shell Ultra City drop and pick up passengers, N1 to Kroonstad stop at Shell Ultra city Whistle stop drop and pick up passengers , proceed on N1 take R34 turn off to Welkom stop at EP Building drop and pick up passengers, return to Stateway tur left on R30 via Theunissen and Brandfort to join N1 take Nelson Mandela Drive (N8) off ramp to Bloemfontein right in Parfitt Avenue (R48) into Park Avenuestop at Intercape Office drop and pick up passengers, return to Partiff Avenue (48) left onto Victoria Road proceed to Haldon Road (48) take Western Bypass (N1) towards Colesberg stop at ramp via Noupoort take N10 (Meintjies Street) turnoff to Middleburg stop at Graaff-Reinet stop Gem Engen Garage drop and pick up passengers, N9 to Aberdieen stop on Andries Pretorius street drop and pick up passengers, N9 to Willowmore stop at willowmore Hotel drop and pick up passengers proceed on N9 and take R343 turn off to De rust turn left on the N2 to Outshoorn N9 CJ Langenhoven Road, Knysna Street (N9) and N2 to George and stop at Sasol Garage (N2) drop and pick up passengers (Alternative Service, Depart George at Sasol Garage, N2 to Kysna stop at Waterfront, station drop and pick up passengers, N2 to Sedgefield stop at Hardware & Electrical suppliers drop passengers, N2 direction Plettenberg Bay stop at shell Ultra City @ whistle stop drop passengers) proceed to Mosselbay via the N2 stop at Shell Truckport Voorbaai drop passengers. FORWARD JOURNEY: TIME STOP NONE/1300 PRETORIA - Intercape Office, Old JNB Rd, Clubview Centurion PRETORIA - C/o Paul Kruger & Scheiding Str, Office 4, Pretoria station 1355/1400 1420/1425 MIDRAND - Egoli Caltex Star Stop (M71) N1 1500/1530 JOHANNESBURG - Intercape Office, Park City Transit Centre JHB Station 1625/1630 VANDERBIJLPARK - Habel motors, Main Barrage Road (Shell Garage)

- 1650/1705 KROONVAAL Engen Garage
- 1820/1825 KROONSTAD Shell Ultra City @ Whistle Shop
- 1910/1915 WELKOM EP Building, 17A Buitenstreet (behind Shoprite Checkers)
- 2110/2115 BLOEMFONTEIN –Intercape Office, Tourist Centre, Park Avenue
- 2345/2359 COLSEBERG Merino one Stop, Engen Garage, N1 Highway
- 0055/0100 MIDDLEBERG Volkstad Motors, Excel Garage, Mentjies Street

0210/0215	GRAAF-REINET –Gem Engen Garage, Church Street
0555/0600	OUTSHOORN – Oxigim, Queens Mall, Voortrekekker Rd.
0710/15 G	EORGE STATION – Intercape Office, George Station, Station Street.
0725/0730	GEORGE – Sasol Garage, N2, opp Radermachers Nursery
0800/NONE	MOSSELBAY –shell Truckport Voorbaai
0810/0815	SEDGEFIELD – Shell Garage, Main Road
0825/0830	KYSNA – Waterfront, Station
0900/NONE	PLETTENBERG BAY – Shell Ultra City @ Steers

7.2.2.1 Pretoria CBD (Pretoria) (Origin), Cape Town CBD (City of Cape Town) (Destination) -

GPINTERBUS009B(1205N94209SS10206107)RETURN JOURNEY: CAPE TOWN TO PRETORIA VIA UPINGTON Proceed from place of business to Intercape Office at Old Marine Drive pick up passengers and proceed via Oswald Pirow to N1 direction Bellville take Durban Road turn off and proceed to Intercape Office stop at Mabel Road pick up passengers, return to N1 via Klipheuwel Road direction Malmesbury, stop at Malmesbury Motors pick up passengers, proceed towards N7 to Mooreesburg stop at Sartland Motors drop and pick up passengers, N7 to Piketberg stop at Winkelshoek Wine Cellars, off N7 drop and pick up passengers, N7 to Citrusdal stop at Sonop Motors drop and pick up passengers, N7 to Clanwilliam stop at Total Ceder Inn (Old Olifantsdam Hotel) drop and pick up passengers, N7 to Klawer stop at One Stop Engen Garage drop and pick up passengers, N7 to Vanrhynsdorp stop at Truck stop at Salty Waters drop and pick up passengers, N12 to Potchefstroom stop at Jenny's Quality Foods drop and pick up passengers, N12 to Carletonville stop at Fochville Crossing drop and pick up passengers proceed with N12 and join N1 direction Johannesburg, take Smit Street (M10) off ramp right into Biccard Street left into Leyds Street and proceed to Johannesburg Park City Transit Centre drop passengers turn right into Rissik Street left into Wolmarans Street proceed to M1 off ramp direction Midrand take New Road (M71) turn off to Caltex North drop passengers and return to N1 and proceed to Pretoria Station stop at 1928 Building at Intercape Office and drop passengers proceed to place of business.

RETURN JOURNEY:

TIME STOP		
NONE/1800	CAPE TOWN – Intercape Office, Old Marine Drive	
1830/1845	BELLVILLE – Intercape Office, 8 Mabel Road Off Durban Road	
1940/1945	MALMESBURY – Malmesbury Motors	
2010/2015	MOOREESBURG – Swartland Motors	
2035/2055	PIKETBERG – Winkelshoek Wine Cellars, Off N7	
2140/2145	CITRUSDAL – Sonop Motors	
2215/2220	CLANWILLIAM – Total Ceder Inn (Old Olifantdam Motel)	
2300/2315	KLAWER – One Stop, Engen Garage	
2340/2345	VANRHYNSDORP – Turcks Motors (Shell Garage)	
0115/0120	GARIES – N7 Turn off	
0235/0250	SPRINGBOK – Trek Nissan next to Engen	
0430/0435	POFADDER – Pofadder Hotel, Voortrekker Street	
0555/0600	KAKAMAS – Kalahari Gateway Hotel, Voortrekker Street	
0630/0635	KEIMOS – Oasis Kafee, 40 Main Road	
0700/0800	UPINGTON – Intercape Office, Lutz Street	
0945/0950	OLIFANTSHOEK – BP Garage, hoek van Warren en Van Riebeeck Straat	
1025/1040	KATHU – Kathu Motors (Shell Garage)	
1115/1125	KURUMAN – Leach Petrol & DJs Main Street	
1300/1320	VRYBURG – Steers Restaurant	
1415/1420	DELAREYVILLE – Salty Waters	
1500/1505	OTTOSDAL – Ottosdal Hotel	
1600/1605	KLERKSDORP – Flamwood Walk Shopping Centre	
1640/1700	POTCHEFSTROOM – Jenny's Quality Foods, Potgieter Street	
1740/1750	CARLTONVILLE – Fochville Kruis	
1840/1850	JOHANNESBURG – Intercape Office, Park City Transit Centre, JHB Station	

7.2.2.1 Pretoria CBD (Pretoria) (Origin), East London (Buffalo City Rural) (Destination) -

GPINTERBUS008B(1205N93204D210206108)RETURN JOURNEY: PLETTENBERG BAY TO PRETORIA Proceed from place of business to Shell Truck Port Voorbaai pick up passengers take the N2 to George (alternative service from Plettenberg Bay stop at Shell Ultra City @ Whistle Stop pick up passengers, N2 to Knysna Stop at Waterfront Station pick up passenger and proceed George), N2 to George and stop at sasol Garage (N2) pick up passengers proceed via N2 and N9 (Knysna Street) connect with the N12 to Outshoorn stop at Oxigim, Queens Mall pick up passengers proceed on the De Rust take R341 turn off to and connect with the N9 to Willowmore stop at Wollowmore Hotel drop and pick up passengers, N9 to Aberdeen stop in Andries Pretorius Street at SAPS drop and pick up passengers, N9 turn off to Graaff- Reinet stop Gem Engen Garage drop and pick up passengers, proceed on N10 and take N10 (Meintjies Street) turnoff to Middleburg stop at Excel Garage drop and pick up passengers, connect to the N1 direction Springfontein and proceed via N1 take Nelson Mandela Drive (N8) off ramp to Bloemfontein, right up in Parfitt Avenue (R48) into Park Avenue stop at Intercape Office drop and pick up passengers, return to Nelson Mandela (N8) take N1 off ramp direction Winburg turn left on R30 via Brandfort and Theunissen turn right into Stateway to EP Building, Buiten Street drop and pick up passengers, return to N1 via R710 and R34 to Kroonstad stop at Shell Ultra City Whistle

Stop drop and pick up passengers, N1 to Kroonvaal stop at Engen Garage drop and pick up passengers proceed on N1 and take R42 to Vanderbijl stop at Habel Motors drop and pick up passengers, take Golden Highway (R57) and join N1 direction Johannesburg, take Smit Street (M10) off ramp right into Biccard Street left into Leyds Street and proceed to Johannesburg Park City Transit Centre drop passengers turn into Rissik Street left into Wolmarans Street proceed to M1 off ramp direction Midrand take New Road (M71) turn off to Caltex North dropo passengers and return to N1 and proceed to Pretoria Station stop at 1928 Building at Intercape Office and drop passengers proceed to place of Business.

```
RETURN JOURNEY:
TIME
          STOP
NONE/1430 PLETTENBERG BAY - Shell Ultra City @ Steers
1455/1500 KNYSNA – Waterfront Station
1520/1525
           SEDGEFIELD - Shell garage, Main Road
            MOSSELBAY - Shell Truckport, Voorbaai
NONE/1545
           GEORGE STATION - Intercape Office, George Station, Station
1625/1630
1640/1645
           GEORGE - Sasol Garage, N2, opp Radermachers Nursery
1755/1800
           OUDTSHOORN - Oxigim, Queens Mall, Voortrekker Rd.
           WILLOWMORE - Willowmore Hotel, Die Herberg, Knysna Street
1925/1945
2140/2145
           GRAAFF - REINET - Gem Engen Garage, Church Street
           MIDDLEBURG - Volkstad Motors, Excel Garage, Meintjies Street
2240/2245
           COLESBERG - Merino One Stop, Engen Garage, N1 Highway
0010/0030
           BLOEMFONTEIN - Intercape Office, Tourist Centre Park Ave.
0245/0300
0440/0445
           WELKOM - EP Building, 17A Buitenstreet (behind Shoprite Checkers)
0545/0550
           KROONSTAD - Shell Ultra City @ Whistle Stop
0640/0655
           KROONVAAL - Engen Garage
0725/0730
            VANDERBIJLPARK - Habel Motors, Main Barrage Road. (Shell Garage)
           JOHANNESBURG - Intercape Office, Park City Transit Centre, JHB Station
0825/0830
           MIDRAND - Egoli Caltex Star Stop (M71) N1
0855/0900
0925/0930
           PRETORIA - c/o Paul Kruger & Scheiding Str, Office 4, Pretoria Station
1000/NONE
            PRETORIA – Intercape Office, Old JNB Rd, Clubview Centurion
```

7.2.2.1 Pretoria CBD (Pretoria) (Origin), Cape Town CBD (City of Cape Town) (Destination) -GPINTERBUS009C(1205N94209SS10206110)RETURN JOURNEY: CAPE TOWN TO PRETORIA VIA UPINGTON Garies Spaar, Main Road drop and pick up passengers, N7 into Springbok stop at Trek Nissan nect to Engen drop and pick up passengers, take N7 and join N14 direction Pofadder stop at Pofadder Hotel, Voortrekker Street drop and pick up passengers, N14 to Kakamas stop at Kalahari Gateway Hotel, Voortrekker Street drop and pick up passengers, N14 to Kakamas stop at Kalahari Gateway Hotel, Voortrekker Street drop and pick up passengers, N14 to Kakamas stop at Kalahari Gateway Hotel, Voortrekker Street drop and pick up passengers, N14 to Kakamas stop at Kalahari Gateway Hotel, Voortrekker Street drop and pick up passengers, N14 to Kathu stop at Nain Road drop and pick up passengers, N14 to Kuruman pick up passengers, N14 to Kathu stop at Kathu Motors (Shell Garage) drop and pick up passengers, N14 to Kuruman stop at Leach Petrol & DJs Main Street drop and pick up passengers, N14 Vryburg stop at Steers Restaurant drop and pick up passengers, N14 Vryburg stop at Salty Waters drop and pick up passengers, take R507 turn off via

Hartbeesfontein and R503 to join the N12 to Klerksdorp stop at Flamwood Walk drop and pick up passengers, N12 to Potchefstroom stop at Jenny's Quality Foods drop and pick up passengers, N12 to Carletonville stop at Fochville Crossing drop and pick up passengers proceed with N12 and join N1 direction Johannesburg, take Smit Street (M10) off ramp right into Biccard Street left into Leyds Street and proceed to Johannesburg Park City Transit Centre drop passengers turn right into Rissik Street left into wolmarans Street proceed to M1 off ramp direction Midrand take New Road (M71) turn off to Caltex North drop passengers and return to N1 and proceed to Pretoria Station stop at 1928 Building at Intercape Office and drop passengers proceed to place of business.

RETURN JOURNET.		
TIME STOP		
CAPE TOWN – Intercape Office, Old Marine Drive		
BELLVILLE – Intercape Office, 8 Mabel Road off Durban Road		
MALMESBURY – Malmesbury Motors		
MOOREESBURG – Swartland Motors		
PIKETBERG – Winkelshoek Wine Cellars, Off N7		
CITRUSDAL – Sonop Motors		
CLANWILLIAM – Total Ceder Inn (Old Olifantdam Motel)		
KLAWER – One Stop, Engen Garage		
VANRHYNSDORP – Turcks Motors (Shell Garage)		
GARIES – N7 Turn Off		
SPRINGBOK – Trek Nissan next to Engen		
POFADDER – Pofadder Hotel, Voortrekker Street		
KAKAMAS – Kalahari Gateway Hotel, Voortrekker Street		
KEIMOS – Oasis Kafee, 40 Main Road		
UPINGTON – Intercape Office, Lutz Street		
OLIFANTSHOEK – BP Garage hoek van Warren en Van Riebeeck Straat		
KATHU – Kathu Motors (Shell Garage)		
KURUMAN – Leach Petrol & DJs Main Street		
VRYBURG – Steers Restaurant		
DELAREYVILLE – Salty Waters		

1500/1505	OTTOSDAL – Ottosdal Hotel
1600/1605	KLERKSDORP – Flamwood Walk Shopping Centre
1640/1700	POTCHEFSTROOM – Jenny's Quality Foods, Potgieter Street
1740/1750	CARLETONVILLE – Fochville Kruis
1840/1850	JOHANNESBURG – Intercape Office, Park City Transit Centre, JHB Station
1915/1920	MIDRAND – Egoli Caltex Star Stop (M71)N1
1940/1950	PRETORIA STATION – c/o Paul Kruger & Scheiding Str, Office 4 PTA

WARNING!!!

To all suppliers and potential suppliers of goods to the Government Printing Works

The Government Printing Works would like to warn members of the public against an organised syndicate(s) scamming unsuspecting members of the public and claiming to act on behalf of the Government Printing Works.

One of the ways in which the syndicate operates is by requesting quotations for various goods and services on a quotation form with the logo of the Government Printing Works. Once the official order is placed the syndicate requesting upfront payment before delivery will take place. Once the upfront payment is done the syndicate do not deliver the goods and service provider then expect payment from Government Printing Works.

Government Printing Works condemns such illegal activities and encourages service providers to confirm the legitimacy of purchase orders with GPW SCM, prior to processing and delivery of goods.

To confirm the legitimacy of purchase orders, please contact:

Anna-Marie du Toit (012) 748-6292 (Anna-Marie.DuToit@gpw.gov.za) and

Siraj Rizvi (012) 748-6380 (Siraj.Rizvi@gpw.gov.za)

Printed by and obtainable from the Government Printer, Bosman Street, Private Bag X85, Pretoria, 0001 Contact Centre Tel: 012-748 6200. eMail: info.egazette@gpw.gov.za Publications: Tel: (012) 748 6053, 748 6061, 748 6065