

# IMPORTANT NOTICE OF OFFICE RELOCATION



government printing

Department: Government Printing Works REPUBLIC OF SOUTH AFRICA

Private Bag X85, PRETORIA, 0001 149 Bosman Street, PRETORIA Tel: 012 748 6197, Website: www.gpwonline.co.za

# URGENT NOTICE TO OUR VALUED CUSTOMERS: PUBLICATIONS OFFICE'S RELOCATION HAS BEEN TEMPORARILY SUSPENDED.

Please be advised that the GPW Publications office will no longer move to 88 Visagie Street as indicated in the previous notices.

The move has been suspended due to the fact that the new building in 88 Visagie Street is not ready for occupation yet.

We will later on issue another notice informing you of the new date of relocation.

We are doing everything possible to ensure that our service to you is not disrupted.

As things stand, we will continue providing you with our normal service from the current location at 196 Paul Kruger Street, Masada building.

Customers who seek further information and or have any questions or concerns are free to contact us through telephone 012 748 6066 or email Ms Maureen Toka at <u>Maureen.Toka@gpw.gov.za</u> or cell phone at 082 859 4910.

Please note that you will still be able to download gazettes free of charge from our website <u>www.gpwonline.co.za</u>.

We apologies for any inconvenience this might have caused.

Issued by GPW Communications

# **IMPORTANT NOTICE:**

THE GOVERNMENT PRINTING WORKS WILL NOT BE HELD RESPONSIBLE FOR ANY ERRORS THAT MIGHT OCCUR DUE TO THE SUBMISSION OF INCOMPLETE / INCORRECT / ILLEGIBLE COPY.

NO FUTURE QUERIES WILL BE HANDLED IN CONNECTION WITH THE ABOVE.

# Contents

	Page
	No.
Transport, Department of	
Cross-Border Road Transport Agency: Applications for Permits	
Menlyn	4
Applications concerning Operating Licences	
Goodwood	18
Johannesburg – GPGTSHW954	231
Johannesburg – NMBTSHW129	350
Queenstown — Chris Hani District	369

# CROSS-BORDER ROAD TRANSPORT AGENCY

## **APPLICATIONS FOR PERMITS**

Particulars in respect of applications for permits as submitted to the Cross-Border Road Transport Agency, indicating, firstly, the reference number, and then-

- (i) the name of the applicant and the name of the applicant's representative, if applicable;
- (ii) the country of departure, destination and, where applicable, transit;
- (iii) the applicant's postal address or, in the case of a representative applying on behalf of the applicant, the representative's postal address;
- (iv) the number and type of vehicles, including the carrying capacity of each vehicle; and
- (v) a full route description

Particulars concerning any existing authorization of the applicant must be available for scrutiny at the offices of the Agency.

In terms of the regulation 3 of the Cross-Border Road Transport Regulations, 1998, if any interested party wants to object to an application being granted, he or she has to do so by putting the reasons therefor in writing and handing over five copies thereof personally, or by posting them by registered post, to the Regulatory Committee, and so handing over or posting one copy thereof to the applicant or his or her representative, within 21 days of the publication in the Gazette.

-----

## MENLYN

Address to which representations must be submitted:

The Chief Executive Officer, PO Box 560, Menlyn, 0063 and the respective applicant.

Full particulars in respect of each applicant are open to inspection at the Regulatory Committee, Glen Manor Office Block, Building No 3, Frikkie de Beer Street, Menlyn, Pretoria, 0063.

O.P. 1066126 (2) DAVID BUS SERVICES PTY LTD I.N. 201206840407 T/A DAVID BUS SERVICES (3) Regions: Republic of South Africa/Botswana/Zambia/Zimbabwe Transit (4) P O BOX 42126 FORDSBURG JHB 2033 (5) New Permit (6) 6 x 62 passenger BUS LUXURY (Above 30 Passengers) (7) Passengers and their personal effects from Johannesburg Park Station into Rissik Street, into Wolmarans Street onto the M1 North onto N1 (Ben Schoeman highway), to Midrand Stop at Shell Ultra City, pick up passengers, onto the N1 and N14 to Pretoria Railway Station via Nelson Mandela Boulevard and stop at Eldo Coaches Office drop off and pick up passengers, into Bosman Street and into Jeff Masemola Street into Thabo Sehume Street, into Nelson Mandela Boulevard, into Francis Baard Street (N4) East onto the N1 to Polokwane via Grobler Street stop opposite Polokwane City Square drop off and pick up passengers into Grimm Street and stop at Total Service Station opposite Savanna Mall drop off and pick up passengers into Thabo Mbeki Street into Dorp Street into Silicon Road onto the N1/R71 and stop at Polokwane Mall of the North drop off and pick up passengers, onto the N1 to Louis Trichardt Stop at Total Avob Motors drop off and pick ap passengers, onto the N1 to Musina stop at Sasol Verbaard Service Station drop off and pick up passengers, proceed on N1 to the RSA/Zimbabwe border at Beitbridge Border post, crossing into Zimbabwe onto the A6 Highway pass Mazunga, Tamba West Nicholson and Gwanda to Bulawayo stop at George Silundika St & Fifth Ave, Bulawayo. From Bulawayo travel onto the A8 to Victoria Falls Border to Livingstone. From Livingstone proceed on the T1 pass Choma and Monze to Kafue, onto the T2 highway pass Chilanga into Independence Avenue onto the Dedan Kimathi Road to Lusaka Intercity Bus Terminus. Proceed to Kitwe via Ndola on Dedan Kimathi Road on Church Road into Cairo Road and into Great North Road, onto the T2 Highway pass Chisamba, Kabwe and Kapri, onto the T3 Highway to Broadway Station in Ndola to a place of business at Kitwe KBM Bus Terminal in Kitwe. Return via the same route in reverse. Notwithstanding the timetables set out in this permit the holder hereof shall be afforded a minimum of two-hour grace period prior to and after the times stipulated in the timetable due to unforeseen circumstances beyond the control of the said holder or the driver of its vehicle with specific reference, and not necessarily limited, to delays at the border posts, accidents, breakdowns as well as roadworks en-route whereby the free flow of traffic is impeded. (8) Timetable Details: Forward Time Table Details

Category Time Dist (km)		Place	Description
D 09:00 0	Johannesburg	Park Station ( Loading)	
A 10:00 42	Midrand	shell U	ltra city (loading)
D 10:05 0	Midrand	Shell U	Iltra city ( Loading )
A 10:20 29	PretoriaMotorcoach Terminal, Pta station, ( loading )		
D 10:40 0	Pretoria Motorcoach Terminal, Pta station, (loading)		
A 16:10 456	Musina Sasol Verbaard service station N1 Refueling		
D 16:40 0	Musina Sasol verbaard service station, N1 (Refueling)		
A 17:00 29	Beit bridge	Border	post - RSA side ( border control)
D 17:30 0	Beit bridge	Border	post - RSA side ( border control)
A 17:45 5	Beit bridge	Border	post - Zimbwabwe side ( border control)
D 18:15 0	Beit bridge	Border	post - Zimbabwe side ( border control)

A 21:45 321	Bulawayo	Goege Silundika st & Fifth Ave (refreshments)	
D 22:00 0	Bulawayo	Goerge Silundika st & Fifth Ave (refreshments)	
A 03:30 439	Victoria Falls	Border post - Zimbabwe (Border control)	
D 04:00 0	Victoria Falls	Border post - Zimbabwe (Border control)	
A 04:15 2	Livingstone	Border post - Zambia ( Border control )	
D 06:30 0	Livingstone	Border post - Zambia ( Border control )	
A 11:30 440	Kafue Kafue ( via )		
D 11:30 0	Kafue Kafue	Kafue Kafue ( via )	
A 12:15 44	Lusaka Intercit	Lusaka Intercity Road Port - Off-loading	
D 13:15 0	Lusaka Intercit	usaka Intercity Road Port - Off-loading	
A 17:00 317	Ndola Broady	Broadway station - ( Off-loading )	
D 17:30 0	Ndola Broady	Broadway station - ( Off-loading )	
A 18:30 64	Kitwe City so	City square Off-loading	

# Return Time Table Details

Category Tim	e Dist (km)	Place Description
D 04:00 0	Kitwe City So	Square(Loading)
A 05:00 64	Ndola Broady	dway Station ( Loading )
D 05:15 0	Ndola Broady	dway Station ( Loading )
A 09:00 317	Lusaka Intercit	ty Road port ( Loading )
D 09:30 0	Lusaka Intercit	ity Road Port(Loading)
A 10:10 44	Kafue Kafue	e(Via)
D 10:10 0	Kafue Kafue	e (Via)
A 15:10 440	Livingstone	Border Post - Zambia (Border Control)
D 15:40 0	Livingstone	Border Post - Zambia (Border Control)
A 15:55 2	Victoria Falls	Border post - Zimbabwe (Border control)
D 16:25 0	Victoria Falls	Border post - Zimbabwe (Border control)
A 21:55 439	Bulawayo	George Silundika St & Fifth Ave (Refreshment)
D 22:10 0	Bulawayo	George Silundika St & Fifth Ave (Refreshment)
A 01:40 321	Beit Bridge	Border post - Zimbabwe (Border control)

D 02:01 0	Beit Bridge	Border post - Zimbabwe (Border control)	
A 02:25 5	Beit Bridge	Border post - RSA ( Border control )	
D 02:55 0	Beit Bridge	Border post - RSA ( Border control )	
A 03:25 29	Musina Sasol Verbaard Service station N1 (ReFuelling)		
D 03:55 0	Musina Sasol Verbaard Service station N1 ( ReFuelling )		
A 09:25 456	PretoriaMotorcoach Terminal, PTA Station( Off-loading)		
D 09:40 0	Pretoria Motorcoach Terminal, PTA Station( Off-loading)		
A 09:55 29	Midrand	Shell Ultracity N1 ( Off-loading )	
D 10:00 0	Midrand	Shell Ultracity N1 ( Off-loading )	
A 11:00 42	Johannesburg	Park Station ( Off-loading )	

# Forward Time Table Details

Category Time	e Dist (km)	Place Description
D 10:00 0	Johannesburg	Park station ( Loading )
A 11:00 42	Midrand	Shell Ultracity N1 ( loading)
D 11:05 0	Midrand	Shell Ultra city N1 ( Loading)
A 11:20 29	PretoriaMotorc	oach Terminal, Pta Station ( Loading)
D 11:40 0	PretoriaMotorc	oach Terminal, Pta Station ( Loading)
A 17:10 456	Musina Sasol \	Verbaard service station N1 ( refuelling)
D 17:40 0	Musina Sasol \	Verbaard service station N1 ( refuelling)
A 18:00 29	Beit Bridge	Border post - RSA ( border control)
D 18:30 0	Beit bridge	Border post - RSA ( border control)
A 18:45 5	Beit bridge	Border post - Zimbabwe ( border control)
D 19:15 0	Beit bridge	Border post - Zimbabwe ( border control)
A 22:45 321	Bulawayo	George Silundika st & Fifth Ave (Refreshments)
D 23:00 0	Bulawayo	George Silundika st & Fifth Ave (Refreshments)
A 04:30 439	Victoria falls	Border post - Zimbabwe (Border control)
D 05:00 0	Victoria Falls	Border post Zimbabwe (Border control)
A 05:15 2	Living Stone	Border border Zambia (Border control)
D 07:30 0	Living Stone	Border post (Border control)

A 12:30 440	Kafue	Kafue(via)
D 12:30 0	Kafue	Kafue(via)
A 13:15 44	Lusaka	Intercity road port ( Off-loading )
D 14:15 0	Lusaka	Intercity Road Port ( border control )
A 18:00 317	Ndola	Broadway station ( off-loading )
D 18:30 0	Ndola	Broadway Station (Off-loading)
A 19:30 64	Kitwe	City Square ( Off-loading )

# Return Time Table Details

Category Time	e Dist (km)	Place Description
D 05:00 0	Kitwe City So	quare ( Loading)
A 06:00 64	Ndola Broady	way Station ( Loading )
D 06:15 0	Ndola Broady	way Station ( Loading )
A 10:00 317	Lusaka Intercit	ty Road Port(Loading)
D 10:30 0	Lusaka Intercit	ty Road Port(Loading)
A 11:10 44	Kafue Kafue	(Via)
D 11:10 0	Kafue Kafue	(Via)
A 16:10 440	Livingstone	Border Post - Zambia (Border control)
D 16:40 0	Livingstone	Border Post - Zambia (Border control)
A 16:55 2	Victoria falls	Border Post - Zimbabwe (Border control)
D 17:25 0	Victoria Falls	Border Post - Zimbabwe (Border control)
A 22:55 439	Bulawayo	George Silundika St & Fifth ( Refreshments )
D 23:10 0	Bulawayo	George Silundika St & Fifth ( Refreshments )
A 02:40 321	Beit bridge	Border Post - Zimbabwe ( Border control )
D 03:10 0	Beit Bridge	Border Post - Zimbabwe ( Border control )
A 03:25 5	Beit Bridge	Border Post - RSA ( Border control )
D 03:55 0	Beit Bridge	Border Post - RSA ( Border control )
A 04:25 29	Musina Sasol	Verbaard Service Station N1 Refreshments
D 04:55 0	Musina Sasol	Verbaard Service Station N1 Refreshments
A 10:25 456	PretoriaMotoro	coach Terminal, PTA Station (Off-loading)

## 8 No. 42995

D 10:40 0	PretoriaMotorcoach Terminal, PTA Station (Off-loading)		
A 10:55 29	Midrand	Shell Ultra City N1 (Off-loading)	
D 11:00 0	Midrand	Shell Ultra City N1 (Off-loading)	
A 12:00 42	Johannesburg	Park Station ( Off-loading)	

Forward Time Table Details

Category Time	e Dist (km)	Place Description		
D 11:00 0	Johannesburg	Park Station ( loading )		
A 12:00 42	Midrand	Shell Ultra City N1 ( Loading )		
D 12:05 0	Midrand	Shell Ultra city N1 ( Loading )		
A 12:20 29	PretoriaMotorc	oach Terminal, Pta Station ( Loading )		
D 12:40 0	PretoriaMotorc	oach Terminal, Pta Station ( Loading )		
A 18:10 456	Musina Sasol \	/erbaard service station, N1 (Refuelling)		
D 18:40 0	Musina Sasol \	/erbaard service station, N1 (Refreshments)		
A 19:00 29	Beit bridge	Border post RSA ( Border control )		
D 19:30 0	Beit Bridge	Border post RSA ( Border control )		
A 19:45 5	Beit Bridge	Border post - Zimbabwe (Border control)		
D 20:15 0	Beit bridge	Border post - Zimbabwe (Border control)		
A 23:45 321	Bulawayo	George Silundika St & Fifht Ave ( Refreshment )		
D 00:01 0	Bulawayo	George Silundika St & Fifht Ave ( Refreshment )		
A 05:30 439	Victoria falls	Border post Zimbabwe ( border control )		
D 06:00 0	Victoria falls	Border post Zimbabwe ( border control )		
A 06:15 2	Livingstone	Border post Zambia ( border control )		
D 08:30 0	Livingstone	Border post Zambia ( border control )		
A 13:30 440	Kafue Kafue	( Via )		
D 13:30 0	Kafue Kafue	( via )		
A 14:15 44	Lusaka Intercit	usaka Intercity Road port ( off-loading)		
D 15:15 0	Lusaka Intercity Road Port ( Off-loading )			
A 19:00 317	Ndola Broadv	vay station ( Off- loading )		
D 19:30 0	Ndola Broadv	vay station ( Off-loading )		

10 No. 42995

A 20:30 64 Kitwe City Square (Off-loading)

# Return Time Table Details

Category Time	e Dist (km)	Place Description
D 06:00 0	Kitwe City Sc	quare ( Loading )
A 07:00 64	Ndola Broadv	vay Station(Loading)
D 07:15 0	Ndola Broadv	vay Station(Loading)
A 11:00 317	Lusaka Intercit	y Road Port(Loading)
D 11:30 0	Lusaka Intercit	y Road Port ( Loading )
A 12:10 44	Kafue Kafue	( Via )
D 12:10 0	Kafue Kafue	(Via)
A 17:10 440	Livingstone	Border post - Zambia ( Border control )
D 17:40 0	Livingstone	Border post - Zambia ( Border control )
A 17:55 2	Victoria Falls	Border posts - Zimbabwe (Border control)
D 18:25 0	Victoria Falls	Border posts - Zimbabwe (Border control)
A 23:55 439	Bulawayo	George Silundika st & fifth ave (Refreshments)
D 00:10 0	Bulawayo	George Silundika st & fifth ave (Refreshments)
A 03:40 321	Beit Bridge	Border post - Zimbabwe (Border control)
D 04:10 0	Beit bridge	Border post - Zimbabwe (Border control)
A 04:25 5	Beit bridge	Border post - RSA (Border control)
D 04:55 0	Beit bridge	Border post - RSA ( Border control )
A 05:25 29	Musina Sasol	Verbaard service station, N1 ( Refuelling )
D 05:55 0	Musina Sasol	Verbaard service station, N1 ( Refuelling )
A 11:25 456	PretoriaMotorc	oach terminal, PTA Station ( Off-loading )
D 11:40 0	PretoriaMotorc	oach terminal, PTA Station ( Off-loading )
A 11:55 29	Midrand	Shell Ultra city N1 ( Off-loading )
D 12:00 0	Midrand	Shell Ultra city N1 ( Off-loading )
A 13:00 42	Johannesburg	Park Station ( Off-loading )

**O.P. 1082144** (2) SIBEKO EF I.N. 5412025462088 (3) Regions: Republic of South Africa/Swaziland (4) C/O SPRINGS LONG DISTANCE TAXI ASSOCIATION P O BOX 13454 GEDULD SPRINGS 1567 (5) **New Permit** (6)

1 x 16 passenger Micro bus (7) Taxi passengers and their personal effects from Springs Taxi Rank, Into First Avenue, onto the R29, onto the N17 pass Devon, Kinross, Trichardt, Bethal and Ermelo, onto the N12 pass Piet Retief to the RSA/Swaziland Border at Mahamba Border, onto the MR9 highway to Nhlangano Taxi Rank in Swaziland. Return via the same route in reverse Subject to the condition that on the forward journey passengers may only be picked up from Springs Taxi Rank and set down at Nhlangano Taxi Rank and that on the return journey passengers may only be picked up from Nhlangano Taxi Rank and set down at Springs Taxi Rank. No intermediate passengers may be conveyed on the route.

**O.P. 1082146** (2) NDLANGAMANDLA TE I.N. 6512145453088 (3) Regions: Republic of South Africa/Swaziland (4) C/O SPRINGS LONG DISTANCE TAXI ASSOCIATION P O BOX 13454 GEDULD SPRINGS 1567 (5) **New Permit** (6) 1 x 15 passenger Micro bus (7) Taxi passengers and their personal effects from Springs Taxi Rank, Into First Avenue, onto the R29, onto the N17 pass Devon, Kinross, Trichardt, Bethal and Ermelo, onto the N12 pass Piet Retief to the RSA/Swaziland Border at Mahamba Border, onto the MR9 highway to Nhlangano Taxi Rank in Swaziland. Return via the same route in reverse Subject to the condition that on the forward journey passengers may only be picked up from Springs Taxi Rank and set down at Nhlangano Taxi Rank and that on the return journey passengers may only be picked up from Nhlangano Taxi Rank and set down at Springs Taxi Rank. No intermediate passengers may be conveyed on the route.

**O.P. 1082149** (2) KHUMALO SE I.N. 6107055327081 (3) Regions: Republic of South Africa/Swaziland (4) C/O SPRINGS LONG DISTANCE TAXI ASSOCIATION P O BOX 13454 GEDULD SPRINGS 1567 (5) **New Permit** (6) 1 x 19 passenger Bus (Single Deck) (7) Taxi passengers and their personal effects from Springs Taxi Rank, Into First Avenue, onto the R29, onto the N17 pass Devon, Kinross, Trichardt, Bethal and Ermelo, onto the N12 pass Piet Retief to the RSA/Swaziland Border at Mahamba Border, onto the MR9 highway to Nhlangano Taxi Rank in Swaziland. Return via the same route in reverse Subject to the condition that on the forward journey passengers may only be picked up from Springs Taxi Rank and set down at Nhlangano Taxi Rank and that on the return journey passengers may only be picked up from Nhlangano Taxi Rank and set down at Springs Taxi Rank. No intermediate passengers may be conveyed on the route.

**O.P. 1082442** (2) OKONJI CBR I.N. 6410235294084 (3) Regions: Republic of South Africa/Zimbabwe (4) C/O BOKSBURG CROSS BORDER TAXI ASSOCIATION KIMAX BUILDING 69 MARKET STREET 1ST FLOOR 2 BOKSBURG 1460 (5) **New Permit** (6) 1 x 15 passenger Micro bus (7) Taxi Passengers and their personal effects from East Rand Mall Taxi Rank in Boksburg onto R21, onto N1 pass Pretoria, Hammanskraal, Modimolle, Mookgophong and Polokwane, onto N1 pass Makhado, Musina through to the RSA/Zimbabwe Border at Beit Bridge Border Post, onto the A6, pass West Nicholson, Gwanda, and Esigodini to Bulawayo. Subject to the condition that on the forward journey passengers will only be picked up from East Rand Mall Taxi Rank in Boksburg and set down at Bulawayo Taxi Rank and that on the return journey passengers will only be picked up from East Rand Mall Taxi Rank in Boksburg and set down at Bulawayo Taxi Rank and that on the return journey passengers will only be picked up from Bulawayo Taxi Rank and that on the return journey passengers will only be picked up from Bulawayo Taxi Rank and taxi Rank in Boksburg. No intermediate passengers may be conveyed on route.

**O.P. 1082448** (2) NDLOVU NP I.N. 7605030431083 (3) Regions: Republic of South Africa/Zimbabwe (4) C/O BOKSBURG CROSS BORDER TAXI ASSOCIATION KIMAX BUILDING 69 MARKET STREET 1ST FLOOR 2 BOKSBURG 1460 (5) **New Permit** (6) 1 x 15 passenger Micro bus (7) Taxi Passengers and their personal effects from East Rand Mall Taxi Rank In Boksburg, onto the R21, onto the N1 pass Pretoria, Hammanskraal, Modimolle, Mookgophong and Polokwane, onto the N1, pass Makhado, Musina to the RSA/Zimbabwe Border at Beit Bridge Border Post, onto the A6, pass West Nicholson, Gwanda, and Esigodini to Bulawayo Taxi rank and Return via the same route in reverse. Subject to the condition that on the forward journey passengers will only be picked up from East Rand Mall Taxi Rank in Boksburg and set down at Renkini Country Bus Terminus in Bulawayo and that on the return journey passengers will only Be picked up from Renkini Country Bus Terminus in Bulawayo and set down at East Rand Mall Street Taxi Rank in Boksburg. No intermediate passengers may be conveyed on route.

**O.P. 1082451** (2) KHOZA TN I.N. 4911010240087 (3) Regions: Republic of South Africa/Zimbabwe (4) C/O BOKSBURG CROSS BORDER TAXI ASSOCIATION KIMAX BUILDING 69 MARKET STREET 1ST FLOOR 2 BOKSBURG 1460 (5) **New Permit** (6) 1 x 16 passenger Micro bus (7) Taxi Passengers and their personal effects from East Rand Mall Taxi Rank in Boksburg on the R21, onto the N1 pass Pretoria, Hammanskraal, Modimolle,

Mookgophong and Polokwane, onto N1 pass Makhado, Musina through the RSA/Zimbabwe Border at Beit Bridge border post onto the A6, proceed and pass West Nicholson, Gwanda, Esigodini to Bulawayo, 44 into A5, pass Gweru to Kwekwe Taxi Rank in Zimbabwe and return via the same route in reverse. Subject to the condition that on the forward journey passengers will only be picked up from East Rand Mall Taxi Rank in Boksburg and set down at Bulawayo Taxi Rank and that on the return journey passengers will only be picked up from Bulawayo Taxi Rank and set down at East Rand Mall Taxi Rank in Boksburg. No intermediate passengers may be conveyed on route.

**O.P. 1082555** (2) MKHABELE F I.N. 7205205443086 (3) Regions: Republic of South Africa/Zimbabwe (4) C/O MUSI SHUTTLES 4+1 ASSOCIATION PO BOX 1113 MUSINA 0900 (5) **New Permit** (6) 1 x 5 passenger Motorcar (7) Meter Taxi Passengers and their personal effects from Old AutoZone Building in Limpopo Laan in Musina, onto the N1 to the RSA/Zimbabwe Border at Beit Bridge Border Post and drop passengers at Templehof. Return via the same route in reverse. Subject to the condition that on the forward journey passengers may only be picked up from Old AutoZone Building in Limpopo Laan in Musina and set down at Templehof and that on the return journey passengers may only be picked up from Templehof and set down at Old AutoZone Building in Limpopo Laan in Musina. Templehof Taxi Rank must only be used as a drop off and pick up point. No intermediate passengers may be conveyed on the route.

**O.P. 1082577** (2) BONGANI TRAVELS AND SERVICES CC. I.N. 200919084123 T/A BONGANI TRANS (3) Regions: Republic of South Africa/Namibia (4) 7 LITTLE STREET KENSINGTON CAPE TOWN 7405 (5) **New Permit** (6) 1 x 22 passenger Midi-Bus (7) Organised group of members of IMDSA with their personal effects departing from Cape Town travelling to Namibia for Crew change using the RSA/Namibia border at Alexander Bay border to Lüderitz in Namibia and return via the same route in reverse.

**O.P. 1082669** (2) NYIRENDA T I.N. 7211285941080 (3) Regions: Republic of South Africa/Zimbabwe (4) 1827 TLADI SECTION KWA XUMA SOWETO 2198 (5) **New Permit** (6) 1 x 16 passenger Micro bus (7) Funeral group and their personal effects to attend funeral service from Proper Exit Life Funeral In Johannesburg through the RSA/Zimbabwe border at Beit Bridge border post to Zimbabwe and return via the same route in reverse.

**O.P. 1082701** (2) MANYISI C I.N. 7809256093086 (3) Regions: Republic of South Africa/Mozambique (4) C/O SIZWE INTERNATIONAL TRANSPORT ASSOCIATION P O BOX 3440 BRITS 0250 (5) **New Permit** (6) 1 x 16 passenger Micro bus (7) Taxi Passengers and their personal effects from Brits Taxi Rank onto N1, and proceed onto the N14 pass Bronkhorstspruit, Witbank, Middelburg, Belfast. Machadodorp, Waterval Boven, Ngodwana, Nelspruit, Malelane, Kaapmuiden, Hectorspruit and Komatipoort to the RSA/Mozambique border at Lebombo/Ressano Garcia border post onto the EN4 pass Moamba Tollgate and Matola Tollgate, Maputo onto EN1 pass Macia, Xai-Xai, Inharrime, and Maxixe to MassingaTaxi Rank in Mozambique. Return via the same route in reverse. Subject to the condition that on the forward journey passengers may be picked up from Brits Taxi Rank and set down at Brits Taxi Rank. No intermediate passengers may be conveyed on the route.

**O.P. 1082769** (2) NDHLEBE J I.N. 6003155922089 (3) Regions: Republic of South Africa/Botswana/Zimbabwe (4) C/O JBZ TAXI ASSOCIATION PO BOX 763 BRAMLEY 2018 (5) **New Permit** (6) 1 x 16 passenger Micro bus (7) Taxi Passengers and their personal effects from Alexandra Pan Africa Taxi Rank, into 3rd Street, into Old Pretoria Main Road, into Marlboro Drive, onto the M1 North, onto the N1 pass Pretoria, Hammanskraal, Bela-Bela, Modimolle, Mookgophong, Mokopane, Polokwane, Makhado and Mussina to RSA/Zimbabwe border at Beit Bridge Border post, onto the A6, proceed and pass West Nicholson, Gwanda, Esigodini, Bulawayo, into A7, pass Marula to Plumtree Taxi Rank. Return via the same route in reverse. Subject to the condition that on the forward journey passengers may be picked up only from Alexandra Pan Africa Taxi Rank and set down at Plumtree Taxi Rank and that on the return journey passengers may be picked up only from Plumtree Taxi Rank and set down at Alexandra Pan Africa Taxi Rank. No intermediate passengers may be conveyed on the route. **Alternative route**: Taxi Passengers and their personal effects from Alexandra Pan Africa Taxi Rank, into 3rd Street, into Old Pretoria Main Road, into Marlboro Drive, onto the M1 North, onto the N1 pass Pretoria, Hammanskraal, Bela-Bela, Modimolle, Mookgophong, Mokopane, onto the R35 pass Mahwelereng, pass Lebowa, Steilloopbrug to the RSA/Botswana Border at Martins Drift/Grobler's Bridge Border Post transit Botswana via Francistown to the Botswana/Zimbabwe

Border at Plumtree Border Post to Plumtree Taxi Rank. Return via the same route in reverse. Subject to the condition that on the forward journey passengers may be picked up only from Alexandra Pan Africa Taxi Rank and set down at Plumtree Taxi Rank and that on the return journey passengers may be picked up only from Plumtree Taxi Rank and set down at Alexandra Pan Africa Taxi Rank. No intermediate passengers may be conveyed on the route.

**O.P. 1082868** (2) MASHABA D M I.N. 5003165193086 (3) Regions: Republic of South Africa/Zimbabwe (4) C/O MBOMBELA CROSS-BORDER ASSOCIATION PO BOX 5763 NELSPRUIT 1200 (5) **New Permit** (6) 1 x 23 passenger Midi-Bus (7) Taxi Passengers and their personal effects from Nelspruit Plaza Taxi Rank, onto the R40 Road pass White -River, Hazyview, Boskokrand, Hoedspruit, Makhado, Louis-Trichardt and Musina, through the RSA/Zimbabwe border at Beit Bridge border post pass Masvingo to Monomutapa Plaza Taxi Rank in Harare Zimbabwe. Return via the same route in reverse. Subject to the condition that on the forward journey passengers will only be picked up from Nelspruit Plaza Taxi Rank in Harare and that on the return journey passengers will only be picked up from Monomutapa Plaza Taxi Rank in Harare and set down at Nelspruit Plaza Taxi Rank in Nelspruit. No intermediate passengers may be conveyed on the route.

**O.P. 1083019** (2) NYAMBI F I.N. 5006255521082 (3) Regions: Republic of South Africa/Mozambique (4) C/O MBOMBELA CROSS-BORDER ASSOCIATION PO BOX 5763 NELSPRUIT 1200 (5) **New Permit** (6) 1 x 16 passenger Micro bus (7) Taxi passengers and their personal effects from Nelspruit Plaza Taxi Rank via Kaapmuiden, Malelane, Komatipoort, Hectorspruit to the RSA/Mozambique Border at Lebombo/ Ressano Garcia Border Post, onto the EN4 pass Moamba Tollgate and Matola Tollgate, Maputo onto the EN1 pass Macia, Xai-Xai, Inharrime, and Maxixe to Massinga Taxi Rank and return via the same route in reverse. Subject to the condition that on the forward journey passengers will only be picked up at Nelspruit Plaza Taxi Rank and set down at Massinga Taxi Rank, on the return journey passengers may be picked up on the route.

**O.P. 1083025** (2) MASHEGO -BANDA N I.N. 6409270502088 (3) Regions: Republic of South Africa/Zimbabwe (4) C/O MBOMBELA CROSS-BORDER ASSOCIATION PO BOX 5763 NELSPRUIT 1200 (5) **New Permit** (6) 1 x 16 passenger Micro bus (7) Taxi passengers and their personal effects from Nelspruit Taxi Rank to the RSA/Zimbabwe Border at Beit Bridge Border Post onto A4 proceed and pass Budi, Mwenezi, Ngundu, Masvingo, Chivu and Beatrice to Harare Monomotapa Plaza Taxi Rank and return via the same route in reverse. Subject to the condition that on the forward journey passengers may be picked up from Nelspruit Taxi Rank and set down at Monomotapa Plaza Taxi Rank, in Zimbabwe and that on the return journey passengers may be picked up from Monomotapa Plaza Taxi Rank in Zimbabwe and set down at Nelspruit Taxi Rank. No intermediate passengers may be conveyed on the route.

**O.P. 1083328** (2) NDLOVU PF I.N. 7303036188085 (3) Regions: Republic of South Africa/Zimbabwe (4) C/O MOGALE CITY CROSS BORDER TRANSPORT P O BOX 9481 TOEKOMRUS 1739 (5) **New Permit** (6) 1 x 16 passenger Micro bus (7) Taxi Passengers and their personal effects from Mogale City Krugersdorp Station Taxi Rank into Market Street, into Luipaard Street, onto the R28, onto the N14, pass Muldersdrift, onto the N1, pass Pretoria, Naboomspruit, Potgietersrus, Pietersburg, Louis Trichardt and Musina to RSA/ZIMBABWE Border at Beit Bridge border post, onto A4 pass Bubi, Rutenga, Ngundu, Masvingo, Mvuma, Chivhu and Beatrice to Harare Taxi Rank. Return via the same route in reverse. Subject to the condition that on the forward journey passengers may be picked up from Mogale City Krugersdorp Station Taxi Rank and set down at Harare Taxi Rank, in Zimbabwe and that on the return journey passengers may be picked up from Harare Taxi Rank. No intermediate passengers may be conveyed on the route.

**O.P. 1083594** (2) DAVID BUS SERVICES PTY LTD I.N. 201206840407 T/A DAVID BUS SERVICES (3) ) Regions: Republic of South Africa - Tourism (4) P O BOX 42126 FORDSBURG JHB 2033 (5) **New Permit** (6) 1 x 53 passenger BUS LUXURY (Above 30 Passengers) (7) Tourists and their personal effects from: SOUTH AFRICA-SWAZILAND Tourists and their personal effects from points within South Africa to points within Swaziland through the RSA/Swaziland border at (see list below); and/or tourists from points within Swaziland to points within South Africa through the Swaziland/RSA border at (see border post list below): South Africa/Swaziland: Mananga Border Gate/Mananga Border Gate Jeppe's Reef/Matsamo Josefsdal/Bulembu Oshoek/Ngwenya Waverley/Lunatsi Nerston/Sandlane Houtkop Bothashoop/Gege Onverwacht/Salitje Mahamba //Mahamba

Emahlathini/Sicunusa Golela/Lavumisa SWAZILAND - MOZAMBIQUE Tourists and their personal effects from points within Swaziland to points within Mozambique through the Swaziland/Mozambique border at border post (see list below); and/or tourists and their personal effects from points within Mozambigue to points within Swaziland through the Mozambique/Swaziland border at (see border post list below): Swaziland/Mozambique: Lomahasha/Namaacha Mhlumeni/Goba Fronteira MOZAMBIQUE-MALAWI Tourists and their personal effects from points within Mozambique to points within Malawi through the Mozambique/Malawi border at (see border post list below); and/or tourists and their personal effects from points within Malawi to points within Mozambique through the Malawi/Mozambigue border at (see border post list below); Mozambigue/Malawi: Ulongwe/Dedza Zobue/Mwanza Milange/Mulanje Mandimba/Chiponde MOZAMBIQUE-ZIMBABWE Tourists and their personal effects from points within Mozambique to points within Zimbabwe through the Mozambique/Zimbabwe border at (see border post list below); and/or tourists and their personal effects from points within Zimbabwe to points within Mozambique through the Mozambigue/Zimbabwe border at (see border post list below): Mozambigue/Zimbabwe Chicualacuala/Sango Espungabera/Mount Selinda Machipanda/Forbes-Mutare Rotanda/Cashel Cochemane/Nyamapanda Mukumbura/Mukumbura Zomba/Kanvemba SOUTH AFRICA-MOZAMBIQUE Tourists and their personal effects from points within South Africa to points within Mozambigue through the RSA/Mozambigue border at (see border post list below); and/or tourists and their personal effects from points within Mozambique to points within South Africa through the Mozambique/RSA border at (see border post list below): South Africa/Mozambique Lebombo/Ressano Garcia Kosi Bay (Tourist use only) Giriyondo (Tourist use only) Pafuri (Tourist use only) SOUTH AFRICA-ZIMBABWE Tourists and their personal effects from points within South Africa to points within Zimbabwe through the RSA/Zimbabwe border at (see border post list below); and/or tourists and their personal effects from points within Zimbabwe to points within South Africa through the Zimbabwe/RSA border at (see border post list below): South Africa/Zimbabwe Beit Bridge/Beit Bridge ZIMBABWE-ZAMBIA Tourists and their personal effects from points within Zimbabwe to points within Zambia through the Zimbabwe/Zambia border at (see border post list below); and/or tourists and their personal effects from points within Zambia to points within Zimbabwe through the Zambia/Zimbabwe border at (see border post list below): Zimbabwe/Zambia Victoria Falls/Livingstone Kariba/Kariba Chirundu/Chirundu ZAMBIA-MALAWI Tourists and their personal effects from points within Zambia to points within Malawi through the Zambia/Malawi border at (see border post list below); and/or tourists and their personal effects from points within Malawi to points within Zambia through the Malawi/Zambia border at (see border post list below): Zambia/Malawi Chipata/Mchinji Chitipa;/Nyika Plateau ZIMBABWE-BOTSWANA Tourists and their personal effects from points within Zimbabwe to points within Botswana through the Zimbabwe/Botswana border at (see border post list below); and/or tourists and their personal effects from points within Botswana to points within Zimbabwe through the Botswana/ Zimbabwe border at (see border post list below): Zimbabwe/Botswana: Kazungula/Kazungula Road Pandamatenga/Pandamatenga Plumtree/Ramokgwebana SOUTH AFRICA-BOTSWANA Tourists and their personal effects from points within South Africa to points within Botswana through the RSA/Botswana border at (see border post list below); and/or tourists and their personal effects from points within Botswana to points within South Africa through the Botswana/RSA border at (see border post list below): South Africa/Botswana: Boshoek Bray Derdepoort/Sikwane Gemsbok Groblersbrug/Martin's Drift Kopfontein/Tlokweng Middelputs Makopong Platjan/Baine's Makgobistad McCarthysrust Drift Pontdrift/Mashatu Ramatlabama/Ramatlabama Skilpadshek/Pioneer Gate Stockpoort/Parr's Halt Swartkoppiesfontein/Ramotswa Zanzibar BOTSWANA-ZAMBIA Tourists and their personal effects from points within Botswana to points within Zambia through the Botswana/Zambia border at (see border post list below); and/or tourists and their personal effects from points within Zambia to points within Botswana through the Botswana/Zambia border at (see border post list below): Botswana/Zambia: Kazungula Ferry/Kazungula Ferry BOTSWANA-NAMIBIA Tourists and their personal effects from points within Botswana to points within Namibia through the Botswana/Namibia border at (see border post list below); and/or tourists and their personal effects from points within Namibia to points within Botswana through the Namibia/Botswana border at (see border post list below): Botswana/Namibia: Ngoma Bridge/Ngoma Shakawe/Muhembo Buitepos/Mamuno NAMIBIA-ZAMBIA Tourists and their personal effects from points within Namibia to points within Zambia through the Namibia/Zambia border at (see border post list below); and/or tourists and their personal effects from points within Zambia to points within Namibia through the Zambia/Namibia border at (see border post list below): Namibia/Zambia: Katima Mulilo/Sesheke SOUTH AFRICA-NAMIBIA Tourists and their personal effects from points within South Africa to points within Namibia through the

RSA/Namibia border at (see border post list below); and/or tourists and their personal effects from points within Namibia to points within South Africa through the Namibia/RSA border at (see border post list below): South Africa/Namibia Klein Menasse/Rietfontein Nakop/Ariamsvlei Noenieput Onseepkans/Velloorsdrift Vioolsdrift/Noordoewer Mata-Mata (Tourist use only)/Welverdiend Sendelingsdrif (Tourist use only)/Sendelingsdrif SOUTH AFRICA-LESOTHO Tourists and their personal effects from points within South Africa to points within Lesotho through the RSA/Lesotho border at (see border post list below); and/or Tourists and their personal effects from points within Lesotho to points within South Africa through the Lesotho/RSA border at (see border post list South Africa/Lesotho: Caledonspoort/Caledonspoort Ficksburg Bridge/Maputsoe below): Makhaleen Bridge/Makhaleen Bridge Maseru Bridge/Maseru Bridge Monantsa's Pass/Monantsa's Pass Ongeluksnek/Ongeluksnek Peka Bridge/Peka Bridge Qacha's Nek/Qacha's Nek Ramatseliso's Gate/Ramatseliso's Gate Sani Pass Sepapu's Gate/Sepapu's Gate Bushman's Nek/Nkonkoana Tele Bridge/Tele Bridge Van Rooyen's Gate/Mafeteng General Conditions: Any tour conducted in terms of this permit and route description must start and/or end within the Republic of South Africa.

# APPLICATIONS CONCERNING OPERATING LICENCES

Particulars in respect of applications concerning operating licences and permits (as submitted to the respective Provincial Regulatory Entities/Operating Licensing Boards or the National Public Transport Regulator) indicating, firstly, the reference number, and then—

- (a) the name of the applicant;
- (b) the place where the applicant conducts his/her/its business or wishes to conduct such business, as well as his/her/its postal address;
- (c) the nature of the application, that is whether it is an application for-
  - (i) the granting of an operating licence;
  - (ii) the granting of additional authority;
  - (iii) the amendment of a route;
  - (iv) the amendment of a time-table;
  - (v) the amendment of tariffs;
  - (vi) the transfer of an operating licence or permit;
  - (vii) the change of the name of the undertaking concerned;
  - (viii) an additional vehicle with existing authorisation; or,
  - (ix) the conversion of a permit to an operating licence (conversion from radius/area based permit to route specific operating licence in case of a minibus taxi-type or scheduled service);

as well as, in the case of an application contemplated in (ii) to (ix)-

- (x) the number of the operating licence or permit concerned.
- (d) the number and type of the vehicle or vehicles, including the passenger carrying capacity of the vehicle or vehicles involved in the application;
- (e) the nature of the public transport or proposed public transport; and
- (f) the points between or the route or routes along or the area or areas within which the public transport is conducted or the proposed public transport is to be conducted,

where any of (a) to (f) above are applicable, are published below in terms of section 59 of the National Land Transport Act, 2009 (Act No. 5 of 2009).

In terms of regulation 17 (4) of the National Land Transport Regulations, 2009, written representations supporting or opposing these applications must be lodged by hand with, or sent by registered post, electronic mail (e-mail) or fax to, the Provincial Regulatory Entity/Operating Licensing Board concerned/Public Transport Regulatory Entity, in quadruplicate and lodged by hand with, or sent by registered post, e-mail or fax to, the applicant at his/her/its advertised address [see (b) above], in single copy, within 21 (twenty-one) days from the date of this publication.

# AANSOEKE AANGAANDE BEDRYFSLISENSIES

Besonderhede ten opsigte van aansoeke om bedryfslisensies en permitte (soos by die onderskeie Provinsiale Reguleringsentiteite/Bedryfslisensierade of die Nasionale Openbare Vervoerreguleerder), met aanduiding van, eerstens die verwysingsnommer, en dan-

- (a) die naam van die aansoeker;
- (b) die plek waar die aansoeker sy/haar besigheid dryf of wil dryf, asook sy/haar posadres;
- (c) die aard van die aansoek, dit wil sê of dit 'n aansoek is om-
  - (i) die toestaan van 'n bedryfslisensie;
  - (ii) die toestaan van bykomende magtiging;
  - (iii) die wysiging van 'n roete;
  - (iv) die wysiging van 'n tydtafel;
  - (v) die wysiging van tariewe;
  - (vi) die oordrag van 'n bedryfslisensie of permit;
  - (vii) die verandering van die naam van die betrokke onderneming;
  - (viii) 'n bykomende voertuig met bestaande magtiging; of
  - (ix) die omskakeling van 'n permit in 'n bedryfslisensie (omskakeling van radius/gebiedgebaseerde permit na roetespesifieke bedryfslisensie in die geval van 'n minibus taxitipe of geskeduleerde diens);

asook in die geval van 'n aansoek in (ii) tot (ix) bedoel-

- (x) die nommer van die betrokke bedryfslisensie of permit;
- (d) die getal en tipe voertuig of voertuie, met inbegrip van die passasierdravermoë van die voertuig of voertuie wat by die aansoek betrokke is;
- (e) die aard van die openbare vervoer of voorgenome openbare vervoer; en,
- (f) die punte waartussen, die roete of roetes waaroor, of die gebied of geiede waarbinne die openbare vervoer of voorgestelde openbare vervoer onderneem word of staan te word,

waar enige van (a) tot (f) hierbo van toepassing is, word ingevolge artikel 59 van die Wet op Nasionale Landvervoer, 2009 (Wet No. 5 van 2009), hieronder gepubliseer.

Ingevolge regulasie 17 (4) van die Nasionale Landvervoerregulasies, 2009, moet skriftelike vertoë ter ondersteuning of bestryding van hierdie aansoeke, binne 21 (een-en-twintig) dae vanaf die datum van hierdie publikasie, in viervoud, óf per hand ingedien word by, óf per geregistreerde pos gestuur word aan, die betrokke Provinsiale Reguleringsentiteit/Bedryfslisensieraad of die Nasionale Openbare Vervoerreguleerder en in enkelvoud óf per hand ingedien word óf per geregistreerde pos gestuur word aan die aansoeker by sy gepubliseerde adres [kyk (b) hierbo].

## GOODWOOD

Address to which representations must be submitted: The Chairman, Western Cape Provincial Regulatory Entity, Private Bag X8, Goodwood, 7460.

Adres waarheen vertoë gerig moet word: Die Voorsitter, Provinsiale Regulerende Entiteit van Wes-Kaap, Privaatsak X8, Goodwood, 7460.

Full particulars in respect of each application are open to inspection at the Local Road Transportation Board's Office, 5 Magnolia, Valencia Park, 1201.

Volle besonderhede ten opsigte van elke aansoek lê ter insae by die Plaaslike Padvervoerraad se Kantoor, Magnolia 5, Valencia Park, 1201.

FROM/VAN: 2020/02/07 FROM/VAN: 2020/02/07 TO/TOT: 2020/02/07 TO/TOT: 2020/02/07 The following applications for or in connection with operating licences are published in order for all objections and comments thereon to be submitted to the Western Cape Government's Provincial Regulatory Entity. All objections and comments must be done via email, with or without attachments, and sent to the following email address: notice@ptrswesterncape.org

App. No: Applicant:	2019-10-1337 MEHLOMAKHULU, NV	App. Type: Seating Capacity:	Apply to Amend an Operating Licence 15
ld No:	5909070717084	Address:	L250 Tabalaza Street, Site B, Khayelitsha, 7784
Licence No:	521242		

#### Local Minibus Taxi

X56 - KHAYELITSHA - FISH HOEK VIA BLUEROUTE MALL - From Site C Transport Interchange situated in Khayelitsha, turn left into Govan Mbeki Road, right into Steve Biko Road, left to Swartklip Road, right to Baden Powell Drive around traffic circle at Prince George Drive, into Royal Road, into Beach Road, into Atlantic Road Muizenberg, right into Main Road, left into Steenberg Road, left onto Simon Van Der Stel (M3), left into Tokai offramp, right into Tokai Road to Embayment in Tokai Road, right into Main Road to Fish Hoek Main Road, left into Beach Road, left into Taxi Rank at Fish Hoek Station and return from Taxi Rank Fish Hoek Station, right into Station Road and right into Main Road

Y85 - KHAYELITSHA SITE C - WYNBERG VIA PLANTATION ROAD - From Taxi Rank in Khayelitsha Site C off Soloman Tshuku Avenue, left into Jeff Masemole Road, left intoMew Way, left onto N2 Freeway, left onto R300 Freeway, right into Jakes Gerwel Drive, left into GovanMbeki Road, into Wetton Road, left into Plantation Road, left into Ferness Road, left into Ottery Road,right into Rosmead Avenue, left into Wetton Road, left into Morom Road to Taxi Rank at Wynberg Stationand return along Wetton Road to Govan Mbeki Road, right into Duinefontein Road, left into Jakes GerwelDrive, left into R300 Cape Flats Freeway, right onto N2 Freeway, left onto Mew Way off-ramp, right intoMew Way, right into Jeff Masemola Road, right into Solomon Tshuka Avenue to Taxi Rank in Site CKhayelitsha.

App. No:	2019-10-1353	App. Type:	Apply to Amend an Operating Licence
Applicant:	SONQAYI, TA	Seating Capacity:	
Id No:	5704115456081	Address:	22 Kilo Street Fisantekraal Durbanville, Fisantekraal, Durbanville, 7550

Licence No: 1858548

## Local Minibus Taxi

309 - DURBANVILLE - WALLACEDENE - Vanaf Taxi Staanplek te Nuwestraat Durbanville, regs in Queenstraat, regs in Pleinstraat, links in Wellingtonstraat, regs in Langebregstraat, langs Langebregstraat wat Brightonstraat word, langs Brightonstraat wat Van Riebeeckstraat word, langs Van Riebeeckstraat wat Botfonteinstraat na Taxi Staanplek te Wallacedene en terug oor dieselfde roete.

323 - DURBANVILLE - BELLVILLE - Vanaf Taxi Staanplek te Nuwestraat Durbanville, links in Queensstraat, links in Hoofweg wat Durbanvilleweg word, langs Durbanvilleweg, regs in Tygerberg Valleiweg in Tygervallei Sentrum, links in Bill Bezuidenhoutweg, regs in Durbanweg, langs Durbanweg, links in Stasieweg na Bellville Taxi Staanplek Bellville en terug oor dieselfde roete.

324 - DURBANVILLE - ZANDDAM PLAAS DURBANVILLE - Vanaf Taxi Staanplek te Nuwestraat Durbanville, regs in Koebergweg wat Adderleystraat word, regs in Philadelphiaweg, links in Klipheuwelweg tot by Klipheuwel, regs in Stellenboschweg, regs in Lichtenbergweg tot by Zanddam Plaas en terug oor dieselfde roete.

532 - KLIPHEUWEL PAD DURBANVILLE - DURBANVILLE - Vanaf Plase Grootfontein, Mosselbank, Eengesind, Klipheuwel op die Klipheuwel Pad, regs in Malmesbury Pad, regs in Lichtenbergweg, in by Plase Joosfontein, Keibees, Fisantekop, Braams, links in Klipheuwel Pad, in by Tydstroom Mushrooms en Corobrick, regs in Nuwestraat tot by Taxi Staanplek te Durbanville en terug oor dieselfde roete.

F43 - BELLVILLE - ATLANTIS - From Taxi Rank at Bellville Railway Station Bellville, into South Road, right into Durban Road, along Durban Road which becomes Willie Van Schoor Road, along Willie Van Schoor Road which becomes Durbanville Road, along Durbanville Road, at Circle in Durbanville into Koeberg Road, into Adderley Street, into R304, along R304 to Atlantis, left into Reygersdal Road, right into Wesfleur Circle, left into Taxi Rank at Wesfleur Atlantis and return along the same route.

F58 - FISANTEKRAAL - KLIPHEUWEL - From Taxi Rank in Zwelethu Fisantekraal, left into Lichtenberg Road (R312), right into Klipheuwel Road (R302), left into Unnamed Road to Taxi Pick-up point at new housing development at Klipheuwel and return along the same route.

F60 - FISANTEKRAAL - KEIBEES FARM - From Taxi Rank in Zwelethu Fisantekraal, right into Lichtenberg Road (R312), right into Zandam Farm, proceed to Keibees Farm and return along the same route.

H56 - BELLVILLE - HERMANUS - Vanaf huurmotorstaanplek te Bellville, Charl Malanstraat regs in Voortrekkerstraat, regs in R300 links N2, gaan voort op N2 na Somerset Wes, Grabouw, Botrivier links in Hawston, Zwelihle na Hermanus huurmotorstaanplek en terug.

H57 - BELLVILLE - WORCESTER - Vanaf huurmotorstaanplek te Bellville, links in Charl Malanstraat regs in Voortrekkerstraat, links in R300, Kuilsrivier Snelweg regs N1 verby Paarl tot by eerste robot by Worcester waar regs gedraai word in Brandwaghtweg, langs Rabielaan, links in Tulbaghstraat tot by huurmotorstaanplek te hoek van Baring & Tulbaghstrate te Worcester en terug.

K91 - BELLVILLE - GEORGE - FROM BELLVILLE INTERCHANGE, RIGHT INTO VOORTREKKER ROAD, R300, N2, SOMERSET WEST, GRABOUW, CALEDON, HEIDELBERG, MOSSELBAY TO GEORGE TAXI RAN⊬ AND RETURN ALONG THE SAME ROUTE.

N73 - BELLVILLE - DU NOON - FROM BELLVILLE TAXI RANK INTO CHARL MALAN LEFT INTO VOORTREKKER RIGHT INTO DURBAN ROAD INTO FRANS CONRADIE INTO MCINTYRE, INTO PLATTEKLOOF ROAD INTO POTSDAM INTO DU NOON TAXI RANK AND RETURN ALONG THE SAME ROUTE.

N88 - BELLVILLE - WORCESTER - FROM BELLVILLE INTERCHANGE, VOORTREKKER, RIGHT DURBAN ROAD VIA N1, PAARL, WORCESTER, ROBERTSON, MONTAGUE TO ASHTON TAXI RANK AND RETURN ALONG THE SAME ROUTE.

Q74 - BELLVILLE - CERES - FROM BELLVILLE TAXI RANK CHARL MALAN ROAD, VOORTREKKER ROAD, R300, N1, KLAPMUTS ROAD TO WELLINGTON ROAD, R303 PAST HERMON, TULBAGH, WOLSELY TO CERES AND RETURN ALONG THE SAME ROUTE. DROP OFF ONLY.

R93 - BELLVILLE - MALMESBURY - FROM BELLVILLE STATION TRANSPORT INTERCHANGE OFF BELLRAIL ROAD, LEFT INTO BELLRAIL ROAD, RIGHT INTO CHARL MALAN STREET, LEFT INTO VOORTREKKER ROAD, RIGHT INTO DURBAN ROAD, (NO PICK UP & DROP OFFS) LEFT ONTO N1 OFF -RAMP ONTO THE N1 PROCEED ALONG THE N1 RIGHT ONTO N7 OFF - RAMP ONTO N7 PROCEED STRAIGHT ALONG THE N7 TOWARDS MALMESBURY TAXI RANK AND RETURN ALONG THE SAME ROUTE.

R94 - BELLVILLE - ROBERTSON - FROM BELLVILLE STATION TRANSPORT INTERCHANGE OFF BELLRAIL ROAD, LEFT INTO BELLRAIL ROAD, RIGHT INTO CHARL MALAN STREET, LEFT INTO VOORTREKKER ROAD, RIGHT INTO DURBAN ROAD, (NO PICK UP & DROP OFFS) RIGHT ONTO N1 OFF - RAMP ONTO THE N1, VIA HOOG STREET, LEFT INTO HOOG STREET, VIA WORCESTER, VIA R60 RIGHT INTO ROBERTSON TAXI RANK AND RETURN ALONG THE SAME ROUTE.

U59 - BELLVILLE - MOORREESBURG - From Bellville Station Transport, left into Bellrail Road, right Charl Malan, left into Voortrekker Road, right into Durban Road, left onto N1 Off - Ramp onto N1 proceed straight along the N1, right onto N7 Off - Ramp onto the N7 proceed straight along the N7 to Malmesbury to Moorreesburg and return along the same route.

V89 - BELLVILLE - VREDENDAL - From Bellville Station Transport Interchange off Bellrail Road, left into Bellrail Road, right into Charl Malan Street, left into Voortrekker Road, right into Durban Road, (No Pick Up & Drop Offs) left onto N1 Off- Ramp onto the N1, proceed along the N1 right onto N7 Off-Ramp onto N7 proceed straight along the N7 towards Malmesbury, Moorreesburg, Piketberg, Citrusdal, Clanwilliams Town, Klawer to Vredendal and return along the same route.

#### Long Distance (Unscheduled)

G30 - BELLVILLE - UMTATA - Vanaf Taxi Staanplek te Bellville, in Charl Malanstraat, regs in Voortrekkerstraat, links in R300, regs in N1, langs N1 tot by Beaufort-Wes, regs in R61, langs R61 tot by Aberdeen, links in R57 tot by Graaff-Reinet, regs in R62, in R61 tot by Taxi Staanplek te Umtata en terug oor dieselfde roete.

J23 - BELLVILLE - EAST LONDON - From Bellville taxi rank into Charl Malan, right Voortrekker Road, right R300, left N2, proceed on N2 past Somerst West, Grabouw, Caledon, Riviersonderend, Riversdal, Mossel Bay, George, Knysna, Plettenberg Bay, Humansdorp, Port Elizabeth, Grahamstown into R72, along R72 to taxi rank in East London and return along the same route.

K90 - BELLVILLE - KING WILLIAM'S TOWN - BELLVILLE - CHARL MALAN (RT) VOORTREKKER ROAD (LT) R300 - (RT) N1 PROCEED OVER N1 PAST PAARL, WORCESTER, DE DOORNS, TOUWSRIVER, LAINGSBURG, BEAUFORT WEST, (RT) INTO R61 PAST ABERDEEN, GRAAFF REINET, PROCEED PAST BEDFORD, ADELAIDE, FORT BEAUFORT, PROCEED OVER R63 TURN - (LT) HIGH STREET TO ALICE TAXI RANK. (LT) R63 TO KEISKAMMAHOEK TAXI RANK OPPOSITE POST OFFICE. PROCEED WITH R352 TO TANDALA - (LT) N2. PROCEED ALONG N2 (RT) TO WELLINGTON STREET TO KING WILLIAMS TOWN TAXI RANK. RETURN ALONG THE SAME ROUTE.

M42 - BELLVILLE - EAST LONDON - FROM BELLVILLE VIA PAARL, WORCESTER, TOUWSRIVER, LAINGSBURG, LEEU GAMKA, BEAUFORT WEST, ABERDEEN, PEARSTON, SOMERSET EAST, COOKHOUSE, ADELAIDE, FORT BEAUFORT, ALICE, MIDDELDRIFT, KEISKAMMAHOEK, KING WILLIAMS TOWN, BISHO TO EAST LONDON AND RETURN ALONG THE SAME ROUTE.

T10 - BELLVILLE - IDUTYWA - From Bellville Station Transport Interchange off Bellrail Road, left into Bellrail Road, right into Charl Malan Street, left into Voortrekker Road, right into Durban Road, (No pick up and drop offs) right onto N1 off-ramp onto the N1, via Paarl, Worcester, Laingsburg, Beaufort West, Aberdeen, Graaf Reinet, Cradock, Tarkastad, Queenstown, Cofimvaba, Tsomo, Ngqamakwe, Butterworth to Idutywa and return along the same route.

T11 - BELLVILLE - MATATIELE - From Bellville Station Transport Interchange off Bellrail Road, left into Bellrail Road, right into Charl Malan Street, left into Voortrekker Road, right into Durban Road, (No pick up and drop offs) right onto N1 off-ramp onto the N1, via Paarl, Worcester, Laingsburg, Beaufort West, Three Sisters, Richmond, Hanover, Middelburg, Steynsburg, Molteno, Dordrecht, Elliot, Ugie, Maclear, Mount Fletcher to Matatiele and return along the same route.

T12 - BELLVILLE - CALA - From Bellville Station Transport Interchange off Bellrail Road, left into Bellrail Road, right into Charl Malan Street, left into Voortrekker Road, right into Durban Road, (No pick up and drop offs) right onto N1 off-ramp onto the N1, via Paarl, Worcester, Laingsburg, Beaufort West, Aberdeen, Graaf Reinet, Cradock, Tarkastad, Queenstown, Lady Frere to Cala and return alont the same route.

T13 - BELLVILLE - WILLOWVALE - From Bellville Station Transport Interchange off Bellrail Road, left into Bellrail Road, right into Charl Malan Street, left into Voortrekker Road, right into Durban Road, (No pick up and drop offs) right onto N1 off-ramp onto the N1, via Paarl, Worcester, Laingsburg, Beaufort West, Aberdeen, Graaf Reinet, Cradock, Tarkastad, Queenstown, Cofimvaba, Tsomo, Ngqamakwe, Centane to Willowvale and return along the same route.

T14 - BELLVILLE - UMTATA - From Bellville Station Transport Interchange off Bellrail Road, left into Bellrail Road, right into Charl Malan Street, left into Voortrekker Road, right into Durban Road, (No pick up and drop offs) right onto N1 off-ramp onto the N1, via Paarl, Worcester, Laingsburg, Beaufort West, Aberdeen, Graaf Reinet, Cradock, Tarkastad, Queenstown, Cofimvaba, Tsomo, Ngqamakwe, Centane, Willowvale, Idutywa, Elliotdale, Mqanduli to Umtata and return along the same route.

T16 - BELLVILLE - PORT ELIZABETH - From Bellville Station Transport Interchange off Bellrail Road, left into Bellrail Road, right into Charl Malan Street, left into Voortrekker Road, right into Durban Road, (No pick up and drop offs) right onto N1 off-ramp onto the N1, via Paarl, Worcester, Ashton, Swellendam, Heidelberg, George, Knysna, Plettenberg Bay to Port Elizabeth and return along the same route.

T3 - BELLVILLE MATATIELE - From Bellville station Transport interchange off Bellrail Road, left into Bellrail Road, right into Charl Malan Street, left into Voortrekker Road, right into Durban Road, (No pick up and drop offs) right onto N1 off-ramp onto the N1via Paarl, Worcester, Laingsburg, Beaufort West, aberdeen, Graaf Reinet, Middelburg, Steynsburg, Molteno, Dordrecht, Indwe, Elliot, Ugie, Maclear, Mount Fletcher to Matatiele and return along the same route.

T4 - BELLVILLE - MATATIELE - From Bellville Station Transport Interchange off Bellrail Road, left into Bellrail Road, right into Charl Malan Street, left into Voortrekker Road, right into Durban Road, (No pick up and drop offs) right onto N1 off-ramp onto the N1, via Paarl, Worcester, Laingsburg, Beaufort West, Aberdeen, Graaf Reinet, Cradock, Tarkastad, Queenstown, Lady Frere, Cala, Elliot, Ugie, Maclear, Mount Fletcher to Matatiele and returm along the same route.

T5 - BELLVILLE - UMTATA - From Bellville Station Transport Interchange off Bellrail Road, left into Bellrail Road, right into Charl Malan Street, left into Voortrekker Road, right into Durban Road, (No pick up and drop offs) right onto N1 off-ramp onto the N1, via Paarl, Worcester, Laingsburg, Beaufort West, Aberdeen, Graaf Reinet, Middelburg, Steynsburg, Cradock, Sada, queenstown, Lady Frere, Cofimvaba, Tsomo, Engcobo, Dordrecht, Indwe, Ugie, Maclear, Tsolo, Qumbu, Mount Frere, Mount Fletcher, Matatiele, Kokstad, Pearston, Adelaide, Fort Beaufort, Alice, Peddie, King Williamstown, East London, Butterworth, Centane, Idutywa, Willowvale to Umtata and return along the same route.

T6 - BELLVILLE - KING WILLIAMS TOWN - From Bellville Station Transport Interchange off Bellrail Road, left into Bellrail Road, right into Charl Malan Street, left into Voortrekker Road, right into Durban Road, (No pick up and drop offs) right onto N1 off-ramp onto the N1, via Paarl, Worcester, Laingsburg, Beaufort West, Aberdeen, Graaf Reinet, Cradock, Tarkastad, Queenstown, Cathcart, Stutterheim to King Williams Town and return along the same route.

T7 - BELLVILLE - STERKSPRUIT - From Bellville Station Transport Interchange off Bellrail Road, left into Bellrail Road, right into Charl Malan Street, left into Voortrekker Road, right into Durban Road, (No pick up and drop offs) right onto N1 off-ramp onto the N1, via Paarl, Worcester, Laingsburg, Beaufort West, Three Sisters, Richmond, Hanover, Venterstad, Burgersdorp, Aliwal North to Sterkspruit and return along the same route.

T8 - BELLVILLE - LADY FRERE - From Bellville Station Transport Interchange off Bellrail Road, left into Bellrail Road, right into Charl Malan Street, left into Voortrekker Road, right into Durban Road, (No pick up and drop offs) right onto N1 off-ramp onto the N1, via Paarl, Worcester, Laingsburg, Beaufort West, Aberdeen, Graaf Reinet, Cradock, Tarkastad, Queenstown to Lady Frere and return along the same route.

U63 - BELLVILLE - POLOKWANE - From Bellville Station Transport, left into Bellrail Road, right Charl Malan, left into Voortrekker Road, right into Durban Road, right onto N1 Off - Ramp onto N1 proceed straight along the N1 to Paarl, Worcester, Laingsburg, Beaufort West, Three Sisters, Richmond, Hanover, Colesburg, Bloemfontein, Kroonstad, Johannesburg, Pretoria to Polokwane and return along the same route.

U64 - BELLVILLE - DURBAN - From Bellville Station Transport, left into Bellrail Road, right Charl Malan, left into Voortrekker Road, right into Durban Road, right onto N1 Off - Ramp onto N1 proceed straight along the N1 to Paarl, Worcester, Laingsburg, Beaufort West, Richmond, Hanover, Middelburg, Steynsburg, Molteno, Dodrecht, Indwe, Elliot, Ugie, Maclear, Mount Fletcher, Matatiele, Kokstad to Durban and return along the same route.

App. No:	2019-11-0562	App. Type:	Apply to Amend an Operating Licence
Applicant:	KOSANI THEMBEKILE ALFRED, TA	Seating Capacity:	15
ld No:	6811215730080	Address:	NY 120 NO.18 Gugulethu, NOMALUNGELO HOSTEL, GUGULETU, 7750

Licence No: 1639980

#### Local Minibus Taxi

C16 - GUGULETU - CAPE TOWN - From Eyona Taxi Rank at Guguletu, right into NY 1, left into Klipfontein Road, right into Duinefontein Road, left into N2 which becomes Settlers Way, along Eastern Boulevard, left into Oswald Pirow Road, right to Top Deck Cape Town Railway Station and return along the same route.

D16 - GUGULETU - CAPE TOWN - From Taxi Rank at Eyona Guguletu, right into NY1, left into Klipfontein Road, into Durban Road, into St Peters Road, right into Main Road Mowbray, along Main Road which becomes Victoria Road, which becomes Sir Lowry Road, right into Oswald Pirow Street, left into Top Deck Cape Town Railway Station Cape Town and return along the same route.

J80 - GUGULETU - KILLARNEY VIA MELKBOSSTRAND - From Eyona rank Guguletu, right into NY1, left into NY108, right into Duinefontein, left into N2, right into Vanguard Drive, left into Bosmansdam Road, right into Montague Drive, right into Koeberg Road, left into Blaauwberg Road, right into Marine Drive to Blue Peter Hotel, Blaauwberg proceed along Marine Drive which becomes Otto Du Plessis Drive to Melkbosstrand, proceed over the R27 West Coast Road to N7, turn right at N7 along N7 to Potsdam Road, right into Potsdam Road to taxi rank at Killarney and return along the same route.

K36 - GUGULETU - KILLARNEY - From Eyona taxi rank, right into Ny1, left into Klipfontein Road, right into Duinefontein Road, left into N2, right into Vanguard Drive, right into Viking Way, left into Showground Avenue and drop-off, back to Showground Avenue, right into Viking Way, right into Vanguard Drive, join and continue with N7, left Bosmansdamweg, left into Century Avenue and drop-off at Ratanga Junction, return back to Century Avenue join and proceed with Montague Drive, right at Koeberg Road, left into Blaauwberg, proceed along Marine Drive to Melkbosstrand, proceed over the R27, West Coast Road to N7, right into N7, along N7 to Ptsdam Road, right into Potsdam Road, along Potsdam Road to taxi rank at Killarney and return from Killarney right Koeberg Road, left NY1, left NY108, right NY6, left NY5, right NY78, right into NY3a, right into NY1, right into Eyona rank.

M74 - GUGULETU - MOWBRAY - FROM TAXI RANK AT EYONA, RIGHT INTO NY1, LEFT INTO KLIPFONTEIN ROAD, ALONG KLIPFONTEIN ROAD WHICH BECOMES DURBAN ROAD INTO PETERS ROAD AT THE EASTERN SIDE OF MOWBRAY AND RETURN.

P65 - GUGULETU - ATHLONE - FROM GUGULETU EYONA TAXI RANK, RIGHT INTO NY1, LEFT INTO NY108, WHICH BECOMES KLIPFONTEIN ROAD, TURN RIGHT INTO DOBSON STREET, INTO ATHLONE AND RETURN THE SAME ROUTE.

Q44 - GUGULETU - MUTUAL - FROM EYONA TAXI RANK, TURN LEFT INTO NY 3, TURN LEFT INTO NY 78, TURN INTO NY 5, TURN RIGHT INTO NY 6, TURN LEFT INTO NY 108 WHICH BECOMES KLIPFONTEIN ROAD, TURN RIGHT INTO DUINEFONTEIN ROAD, TURN LEFT INTO N2, TURN LEFT INTO VANGUARD DRIVE TURN-OFF AND RIGHT INTO LEFT INTO VANGUARD DRIVE, TURN LEFT INTO GUNNER CIRCLE, TURN LEFT INTO VIKING WAY WHICH BECOMES PINELANDS M16 PINELANDS, TURN RIGHT INTO MUTUAL WAY AND INTO MUTUAL TAXI RANK, FROM MUTUAL TAXI RANK TURN RIGHT INTO JAN SMUTS DRIVE, TURN LEFT INTO M16, PINELANDS WHICH BECOMES VIKING WAY TURN RIGHT INTO GUNNERS CIRCLE, TURN RIGHT INTO VANGUARD DRIVE TURN LEFT INTO N2, TURN LEFT INTO M10, BELLVILLE WHICH BECOMES MODDERDAM ROAD, TURN RIGHT INTO NY 1, TURN LEFT INTO NY 108, TURN RIGHT INTO NY 6, TURN LEFT INTO NY 5, TURN RIGHT INTO NY 78, TURN RIGHT INTO NY 3, TURN LEFT INTO NY 1, TURN RIGHT INTO GUGULETU TAXI RANK.

## Long Distance (Unscheduled)

U74 - GUGULETHU - UMTATA - From Gugulethu Eyona Public Interchange, right into Steve Biko Street, left into Klipfontein Road, right into Duinefontein Road, right into N2 along N2 to taxi rank Umtata and return along the same route.

U75 - GUGELETHU - QUEENSTOWN - From Gugulethu Eyona Public Interchange, right into Steve Biko Street, left into Klipfontein Road, right into Duinefontein Road, right into N2 along N2, left onto R300 proceed straight along the R300, right into N1, along N1 to Beaufort West, right into R61 along R61 to Aberdeen, left onto R57 to Graaff - Reinet right to Queenstown, right onto R61 to Queenstown right into Robinson Street, right into Caldewood Street to taxi rank in Calderwood Street, Queenstown and return along the same route.

U76 - GUGULETHU - TSOLO - From Gugulethu Eyona Public Interchange, right into Steve Biko Street, left into Klipfontein Road, right into Duinefontein Road, right into N2 along N2 left onto R300 proceed straight along the R300 right into N1 along N1 to Beaufort West right into R61, left onto N9 to Graaff - Reinet along N9 to Middelburg right at R56 to Steynsburg along R56 to Indwe via Maclear along R56 to Tsolo and return along the same route.

U77 - GUGULETHU - TSOLO - From Gugulethu Eyona Public Interchange, right into Steve Biko Street, left into Klipfontein Road, right into Duinefontein Road, right into N2 along N2 left onto R300 proceed straight along the R300 right into N1 along N1 to Beaufort West right into R61, left onto N9 to Graaff - Reinet along N9 to Middelburg left into R56 to Steynburg into Molteno, into Dodrecht into Indwe into Ugie into Maclear to Tsolo and return along the same route.

U78 - GUGULETHU - MOUNT FLETCHER - From Gugulethu Eyona Public Interchange, right into Steve Biko Street, left into Klipfontein Road, right into Duinefontein Road, right into N2 along N2 left onto R300 proceed straight along the R300 right into N1 along N1 to Beaufort West right into R61, left onto N9 to Graaff - Reinet, right into N10 to Cradock, left into R61 to Tarkastad, right into N6 to Queenstown, right into Robinson Street, right into Calderwood Street, into Lady Frere into Cala right into R56 to Elliot into Maclear, left to Mount Fletcher and return along the same route.

U79 - GUGULETHU - KING WILLIAMS TOWN - From Gugulethu Eyona Public Interchange, right into Steve Biko Street, left into Klipfontein Road, right into Duinefontein Road, right into N2 along N2 to King Williams Town and return along the same route.

U80 - GUGULETHU - LUSIKISIKI - From Gugulethu Eyona Public Interchange, right into Steve Biko Street, left into Klipfontein Road, right into Duinefontein Road, right into N2 along N2 left onto R300 proceed straight along the R300 right into N1 along N1 to Beaufort West, right into R61, left onto N9 to Graaf-Reinet, right into N10 to Cradock, left into R61 to Tarkastad, right into N6 to Queenstwon into Cathcart right into Cofimvaba into Engcobo into Umtata left into N2 to Qumbu into Mount Ayliff, Mount Fletcher into Flagstaff to Lusikisiki and return along the same route.

U81 - GUGULETHU - PORT ST.JOHNS - From Gugulethu Eyona Public Interchange, right into Steve Biko Street, left into Klipfontein Road, right into Duinefontein Road, right into N2 along N2 left onto R300 proceed straight along the R300 right into N1 along N1 to Beaufort West right into R61, left onto N9 to Graaff - Reinet right into N10 to Cradock from N10 right into R61 to Tarkastad right into N6 to Queenstown into Cathcart right into Cofimvaba into Engcobo into Umtata right into Bandingville into Libode via Ntlaza to Port St.John and return along the same route.

U82 - GUGULETHU - COFFI BAY - From Gugulethu Eyona Public Interchange, right into Steve Biko Street, left into Klipfontein Road, right into Duinefontein Road, right into N2 along N2 left onto R300 proceed straight along the R300 right into N1 along N1 to Beaufort West right into R61, left onto N9 to Graaff - Reinet, right into N10 to Cradock from N10 right into R61 to Tarkastad, right into N6 to Queenstown into Cathcart right into Cofimvaba into Engcobo into Umtata right into N2 left into Viedgersville Road to Coffi Bay and return along the same route.

U83 - GUGULETHU - LADY FRERE - From Gugulethu Eyona Public Interchange, right into Steve Biko Street, left into Klipfontein Road, right into Duinefontein Road, right into N2 along N2 left onto R300 proceed straight along the R300 right into N1 along N1 to Beaufort West right into R61 to Aberdeen, left onto R57 to Graaf Reinet right onto R61 to Queenstown into Calderwood Street to taxi rank in Calderwood Street, Queenstown right into Cathcart Street along R61 to taxi rank in Lady Frere and return along the same route.

U84 - GUGULETHU - BHIZANA - From Gugulethu Eyona Public Interchange, right into Steve Biko Street, left into Klipfontein Road, right into Duinefontein Road, right into N2 along N2 left onto R300 proceed straight along the R300 right into N1 along N1 to Beaufort West right into R61, left onto N9 to Graaff - Reinet right into N10 to Cradock from N10 right into R61 to Tarkastad right into N6 to Queenstown into Cathcart right into Cofimvaba into Engcobo into Umtata left into N2 to Mount Ayliff right into R61 to Bhizana and return along the same route.

U85 - GUGULETHU - ELLIOTDALE (XHORHA) - From Gugulethu Eyona Public Interchange, right into Steve Biko Street, left into Klipfontein Road, right into Duinefontein Road, right into N2 along N2 left onto R300 proceed straight along the R300 right into N1 along N1 to Beaufort West right into R61, left onto N9 to Graaff - Reinet right into N10 to Cradock from N10 right into R61 to Tarkastad right into N6 to Queenstown into Cathcart right into R61 to Cofimvaba right to Tsomo into Ngqamakhwe to Ndabakazi left into N2 to Butterworth into Idutywa along N2 right into Viedgersville into Mqanduli to Elliotdale and return along the same route.

U86 - GUGULETHU - MDANTSANE - From Gugulethu Eyona Public Interchange, right into Steve Biko Street, left into Klipfontein Road, right into Duinefontein Road, right into N2 along N2 Ito Mdantsane and return along the same route.

U87 - GUGULETHU - MDANTSANE - From Gugulethu Eyona Public Interchange, right into Steve Biko Street, left into Klipfontein Road, right into Duinefontein Road, right into N2 along N2 left onto R300 proceed straight along the R300 right into N1 along N1 to Beaufort West right into R61, right into R61 to Aberdeen right onto R63 to Keiskammahoek proceed along R352 to Tandala left into N2 to King Williams Town, Mdantsane and return along the same route.

U88 - GUGULETHU - MATATIELE - From Gugulethu Eyona Public Interchange, right into Steve Biko Street, left into Klipfontein Road, right into Duinefontein Road, right into N2 along N2 left onto R300 proceed straight along the R300 right into N1 along N1 to Beaufort West right into R61, left onto N9 to Graaff - Reinet along N9 to Middelburg left into R56 to Steynburg into Molteno into dodrecht into Indwe into Ugie into Maclear left into R410 to Mount Fletcher to Matatiele and return along the same route.

U89 - GUGULETHU - TELLE BRIDGE - From Gugulethu Eyona Public Interchange, right into Steve Biko Street, left into Klipfontein Road, right into Duinefontein Road, right into N2 along N2 left onto R300 proceed straight along the R300 right into N1 along N1 to Beaufort West, Three Sisters, Richmond, Colesberg, Venterstad, Burgersdorp, Aliwal North, Lady Grey right onto R393 to Sterkspruit, Palmiet to Telle Bridge and return along the same route.

U90 - GUGULETHU - JOHANNESBURG - From Gugulethu Eyona Public Interchange, right into Steve Biko Street, left into Klipfontein Road, right into Duinefontein Road, right into N2 along N2 left onto R300 proceed straight along the R300 right into N1 along N1 to Beaufort West, Three Sisters left N12 Victoria West, Britstown, Hope Town, Kimberley, Warenton, Bloemhof, Ventersdorp, Potchefstroom, Johannesburg straight to Pretoria and return along the same route.

U91 - GUGULETHU - DURBAN - From Gugulethu Eyona Public Interchange, right into Steve Biko Street, left into Klipfontein Road, right into Duinefontein Road, right into N2 along N2 left onto R300 proceed straight along the R300 right into N1 along N1 to Beaufort West into Colesburg to Bloemfontein into Kopies into Parys into Villiers into Springs into N3 into Harrismith along N3 to Pietermaritzburg into N3 via Ethekwini to Durban and return along the same route.

U92 - GUGULETHU - DURBAN - From Gugulethu Eyona Public Interchange, right into Steve Biko Street, left into Klipfontein Road, right into Duinefontein Road, right into N2 along N2 left onto R300 proceed straight along the R300 right into N1 along N1 to Beaufort West right into R61 along R61 to Umtata left into N2 to Kokstad into Port Shepstone along N2 via Xopo into Pietermaritzburg to Durban and return along the same route.

App. No: Applicant:	2019-11-0856 JANTJIES, SUSAN KHOLISWA LETTICIA	App. Type: Seating Capacity:	Apply to Amend an Operating Licence 15
ld No:	6107180636083	Address:	B58 THEMBA CRESCENT, MFULENI, BLACKHEATH, 7100

Licence No: 505246

#### Local Minibus Taxi

37 - MFULENI - BLACKHEATH - From Taxi Rank at Main Road Mfuleni, left into Eerste River Road, right after 4way stop into Butskop Road, left into Range Road to Blackheath Railway Station Blackheath and return along the same route.

407 - MFULENI - KHAYELITSHA - From Taxi Rank at Main Road Mfuleni, right into Eerste River Way, right into Spine road, right into Lansdowne Road, into Taxi Rank at Site C Khayelitsha and return along the same route.

408 - MFULENI - BELLVILLE - From Taxi Rank in Main Road Mfuleni, left into Eerste River Way, left into Rotterdam Road, left into Hindle Road, right into Silversand, left into Nelson Mandela Drive, right into off-ramp to R300, into R300, left into Strand Road which becomes Voortrekker Road, left into Bellrail Road at Stikland, along Bellrail Road over Modderdam Road into Bellville Taxi Rank Bellville and return along the same route.

435 - MFULENI - EERSTE RIVER - From Taxi Rank in Main Road Mfuleni, right into Eerste River Road, left into Forest Drive, right into R102, left into Ryneveld Road to Eerste river Railway Station Eerste River and return along the same route.

470 - MFULENI - KUILSRIVER - From Taxi Rank in Main Road Mfuleni, left into Eersteriver Road, left into Rotterdam Road, right into Nooiensfontein Road, right into Carinus Road, left into Taxi Rank in Kuilsriver and return along the same route.

www.westerncape.gov.za

This gazette is also available free online at www.gpwonline.co.za

K69 - MFULENI - KUILSRIVER - FROM MFULENI TAXI RANK, TURN RIGHT INTO MAIN ROAD, TURN LEFT INTO EERSTE RIVER WAY TO THREE WAY STOP, TURN LEFT INTO BUTTSKOP ROAD, TURN LEFT INTO RANKGE ROAD, RIGHT INTO BLACKHEATH RAILWAY STATION DROP OFF PASSENGERS, TURN RIGHT INTO RANGE ROAD, TURN RIGHT INTO STELLENBOSCH ARTERIAL, TURN LEFT INTO STRAND ROAD WHICH BECOMES VAN RIEBEECK ROAD, TURN LEFT INTO CARINUS STREET TO KUILSRIVER TAXI RANK AND RETURN.

L16 - MFULENI - TOP DECK CAPE TOWN RAILWAY STATION, CAPE TOWN - FROM TAXI RANK IN MAIN ROAD, TURN RIGHT INTO LOYOLO STREET, TURN LEFT INTO NKOHLA STREET, TURN LEFT INTO SCHOOL STREET, TURN RIGHT INTO INCINIBA STREET, TURN LEFT INTO INQILO STREET, TURN RIGHT INTO OLD FAURE ROAD, TURN LEFT INTO MEWAY ROAD, TURN RIGHT INTO OFF RAMP TO N2, TURN LEFT INTO SIR LOWRY ROAD, TURN RIGHT INTO STATION TOP DECK CAPE TOWN RAILWAY STATION, CAPE TOWN AND RETURN ALONG THE SAME ROUTE.

X58 - MFULENI - KUILSRIVER CBD - From Mfuleni PTI, right into Main Street, left into Eersteriver Way, left into Wimbledon Road, right intoSchool Road, left into Range Road, right into Station Road, right into Range Road, right intoStellenbosch Arterial, which becomes Polkadraai Drive, to Stellenbosch Kloof Road, back ontoPolkadraai Drive, right into Van Riebeeck Road, left into Compagne Street, left into Fabriek Street, whichbecomes Murray Street, right into De Kuilen Street, left into Carinus Road, right into NooiensfonteinRoad, left into Van Riebeeck Road, right into Annendale Road, left into Bosman Road, right into PioneerStreet, left into Langehoven Street, right into Gladioli Crescent, left into Cobia Street and return along thesame route.

X59 - MFULENI - ZEVENWACHT MALL - From Mfuleni PTI, along Mfuleni Main Road, left into Eersteriver Way, proceed along Eersteriver Way to the four way stop, left into Wimbledon Road, right into School Street, left into Range Road, right to Blackheat Station Taxi Rank, DROP OFF PASSENGERS, proceed along Range Road, right into Stellenbosch Arterial, across the R102 into Polkadraai Road, proceed along Polkadraai Road and return to Zevenwacht Mall Taxi Rank and return along the same route.

## Long Distance (Unscheduled)

D89 - MFULENI - EAST LONDON - From Taxi Rank in Main Road Mfuleni, into Main Road, left into Eerste River Way, left into Rotterdam Road, left into Hindle Road, right onto R300, onto N1, along N1 to Beaufort West, right into R61, along R61 to East London and return along the same route.

E55 - MFULENI - UMTATA - From Taxi Rank in Mfuleni, into Main Road, left into Eerste River Way, left into Rotterdam Road, left into Hindle Road, right onto R300, onto N1, along N1 to Beaufort West, right into R61, along R61 to Umtata which becomes Main Road Umtata, to Taxi Rank in Main oad Umtata and return along the same route.

E56 - MFULENI - MACLEAR - From Taxi Rank in Mfuleni, into Main Road, left into Eerste River Way, left into Rotterdam Road, left into Hindle Road, right onto R300, onto N1, along N1 to Hanover, right into R56, along R56 to Taxi Rank in Maclear and return along the same route.

E57 - MFULENI - PORT ELIZABETH - From Taxi Rank in Mfuleni, into Main Road, right into Eerste River Way, left onto N2, along N2 to Port Elizabeth, left into Ibhayi, over Uitenhage Road, into Ntshekisa Road, left into Norbongo Road to Taxi Rank at Njoli Square Port Elizabeth and return along the same route.

M54 - MFULENI - EAST LONDON VIA KING WILLIAM'S TOWN - FROM MFULENI VIA SOMERSET WEST, SWELLENDAM, RIVERSDALE, GEORGE, KNYSNA, HUMANSDORP, PORT ELIZABETH, GRAHAMSTOWN TO RSA/CISKEI BORDER AT FISH RIVER NEAR PEDDIE AND FROM RSA/CISKEI BORDER AT RAYI TO EAST LONDON VIA KING WILLIAMS TOWN AND RETURN SUBJECT TO THE CONDITION THAT NO PERSONS MAY BE PICKED UP ON THE FORWARD JOURNEY AFTER LEAVING MFULENI AND ON THE RETURN JOURNEY NO PERSONS MAY BE SET DOWN BEFORE REACHING MFULENI.

M56 - MFULENI - TSOLO - FROM MFULENI VIA PAARL, WORCESTER, TOUWSRIVER, LAINGSBURG, LEEU-GAMKA, BEAUFORT-WEST, THREE SISTERS, RICHMOND, MIDDLEBURG, STEYNSBURG, MOLTENO, DORDRECHT, INDWE, ELLIOT, MACLEAR TO RSA/TRANSKEI BORDER AT TSOLO AND RETURN SUBJECT TO THE CONDITION THAT NO PERSONS MAY BE PICKED UP ON THE FORWARD JOURNEY AFTER LEAVING MFULENI AND ON THE RETURN JOURNEY NO PERSONS MAY BE SET DOWN BEFORE REACHING MFULENI.

P95 - MFULENI - GATYANA - FROM MFULENI TAXI RANK INTO EERSTE RIVER THEN LEFT INTO HINDLE ROAD, RIGHT ONTO R300, ONTO N1 ALONG GRAAFF REINET, CRADOCK, TARKASTAD, QUEENSTOWN PASS THROUGH TURN LEFT OVER THE BRIDGE INTO COFIMVABA RIGHT INTO TSOMO ALONG NGQAMAKHWE, NDABKAZI, GCUMA, IDUTYWA UNTIL GATYANA AND RETURN TO THE SAME PLACE.

Q78 - MFULENI - IDUTYWA - FROM MFUELNI TAXI RANK IN MAIN ROAD LEFT INTO EERSTERIVER WAY, LEFT INTO ROTTERDAN ROAD, LEFT INTO MIDDLE ROAD, RIGHT INTO R300, ONTO IN N1 ALONG INTO BEAUFORT WEST, RIGHT INTO R61, COFIMVABA TURN RIGHT TO TSOMO, MGQAMAKWE, BUTTERWORTH, IDUTYWA AND RETURN ALONG THE SAME ROUTE.

T83 - MFULENI - EAST LONDON - From Mfuleni Public Transport Interchange, situated c/o Mfuleni Main Road and Nqubelani Road, right into Mfuleni Main Road, left into Eerste River Way, left into Faure - Klipfontein Road, left into Hindle Road, right onto the R300, onto the N1 proceed along the N1 to Beaufort West, right into R61 towards Graaff - Reinet, turn right into Port Elizabeth, through Jansenville, Somerset East, Adelaide, Alice, Fort Beaufort, Madala, King Williams Town, Bisho, Mdantshane, East London and return along the same route.

T84 - MFULENI - WILLOWVALE - From Mfuleni Public Transport Interchange, situated c/o Mfuleni Main Road and Nqubelani Road, right into Mfuleni Main Road, left into Eerste River Way, left into Faure - Klipfontein Road,left into Hindle Road, right onto the R300, onto the N1 proceed along the N1 to Beaufort West, right into R61 Cofimvaba, turn right into Tsomo, Ngqamakwe, Butterworth, Idutywa, turn right R410 Gatyane, Shunshine Rand Willowvale and return.

App. No: Applicant:	2019-11-1588 RICHMORE MUSWEBA	App. Type: Seating Capacity:	Apply for a New Operating Licence 4
ld No:	CN081694	Address:	14 COOK STREET BOTHASIG, 7441

Licence No:

#### Metered Taxi (eHailing)

The provision of metered taxi services using a proprietary software application that enables electronic hailing (ehailing): From licence holders place of business situated at 14 Cook Street, Bothasig, Cape Town to places within a radius of 35 kilometers and return. Tarrif --- Flag Fall : R15.00, Rate per kilometer : R13.00, Waiting time per hour : R60.00

App. No: Applicant:	2019-11-1675 VALENTINE ANDREW PETER	App. Type: Seating Capacity:	Apply to Amend an Operating Licence 8
ld No:	4911155045085	Address:	11A MORRIS SHELL DRIVE RICHWOOD, RICHWOOD, 7441
Licence No:	1899404		

## Scholar

Scholar service --- The conveyance of learners from their place of residences in Summer Greens to their respective school namely Bosmansdam Primary School, Kiddz Buzz Educare School and return. Timetable --- Morning 06h00 - 08h30 Afternoon 12h00 - 15h30

App. No:	2019-11-1833	App. Type:	Apply to Amend an Operating Licence
Applicant:	JACOBS PIETER	Seating Capacity:	13
ld No:	5308065015085	Address:	13 Salie Street Eerste Rivier, Heather Park, Eesteriver, 7100

#### Licence No: 1890575

#### Charter

Authority text to be copied/completed from previous issue of operating licence....

## Scholar

Authority text to be copied/completed from previous issue of operating licence....

#### Staff

The conveyance of staff or employees from their residences in Macassar, Harare, Khayelitsha, Stellenbosch, Mandalay, Eerste River, Strand, Somerset West, Gordons Bay, Sir Lowry's Pass to their place of employment namely Col'Cacchio Somerset West and return.

## Time Table

Tuesday – Saturday Morning: 04H30 Pick Up – 05H50 Drop Off Evening: 22H00 Pick Up – 01H00 Drop Off

Sunday – Monday Morning: 04H30 Pick Up – 05H50 Drop Off Evening: 21H00 – Pick Up – 00H00 Drop Off

The conveyance of staff or employees from their residences in Parow, Netreg, Belhar, Bellville, Delft, Kuilsriver, Eerste River, Wesbank, Elsies River Plattekloof and Happy Valley to their place of employment at Bonheur Clinic at Welgelegen and return.

Timetable

Morning: 05H00 – Pick Up – 08H00 – Drop Off Afternoon: 17H00 – Pick Up – 18H30 – Drop Off

App. No:	2019-11-1835	Арр. Туре:	Apply to Amend an Operating Licence
Applicant:	REVOLUTION CORP	Seating Capacity:	13
ld No:	201537751207	Address:	53 MUSCAT STREET, SAXENBURG, BLACKHEATH. 7580

## Licence No: 1911548

#### Charter

Charter service --- From holder's place of business situated at 35 Muscat Street, Saxenburg, Blackheath to points within the Republic of South Africa and return.

#### Scholar

The conveyance of learners from their residences in Eersteriver, Kleinvlei, Dennemere, Blackheath, Greenfields, Bardale, Zevenwacht, Sarepta and Soneike to their respective schools Kuilsriver Technical High School, Labiance Primary School and De Kuilen Primary School and return along the same route.

Time Table

Morning: 06H15 – 07H40 Afternoon: 12H30 – 16H10

#### Staff

The conveyance of staff from their places of residence in Parow, Netreg, Belhar, Bellville, Delft, Kuilsriver, Eersteriver, Wesbank, Elsies River, Plattekloof and Happy Valley to their place of employment at Benheur Clinic at Welgelegen and Return.

#### Time Table

Morning: 05H00 – 08H00 Afternoon: 17H00 – 18H30

The conveyance of staff or employees from their residences in Macassar, Harare, Khayelitsha, Stellenbosch, Mandalay, Eerste River, Strand, Somerset West, Gordons Bay, Sir Lowry's Pass to their place of Employment at Col'Cacchio Somerset West and return.

Time Table

Tuesday – Saturday Morning: 04H30 Pick Up – 05H50 Drop Off Evening: 22H00 Pick Up – 01H00 Drop Off

Sunday – Monday Morning: 04H30 Pick Up – 05H50 Drop Off Evening: 21H00 – Pick Up – 00H00 Drop Off

App. No:	2019-11-1855	App. Type:	Apply for a New Operating Licence
Applicant:	ARENDSE ASHLEY JOSEPH AJ	Seating Capacity:	14
ld No:	8110105094089	Address:	59 Cormorant Street Mitchell's Plain, Rocklands, Mitchell's Plain, 7785

## Licence No:

#### Charter

From holders place of business at 59 Cormorant Street, Mitchell's Plain to points within The Republic of South Africa and return.

#### Scholar

The conveyance of learners from their residences in Talfesig, Portlands, Westridge, Rocklands, Westgate Mall to their respective school(s) Cedar High School in Rocklands, Mitchell's Plain Primary School, Ridgeville Primary School and Rocklands Secondary School and return.

#### Timetable

Morning: 06h00 -08h00 Afternoon: 13h00 – 16h30

## Staff

The conveyance of staff or employees from their residences in Belhar, Kuilsriver, Kraaifontein, Stellenbosch, Eersteriver, Mitchell's Plain to place(s) of employement at Baruch Marketing management Solutions, Old FNB Building, CNR Vootrekker, Durban Road, Bellville and return. Timetable --- Evenings: 20H00 to 00:00

App. No:	2019-11-1924	Арр. Туре:	Apply for a New Operating Licence
Applicant:	THEOPHILE GAKURO BAHATI	Seating Capacity:	4
ld No:	CTRCOD189031108	Address:	10 MAFFAT STREET LANGA , 7455

## Licence No:

## Metered Taxi (eHailing)

The provision of metered taxi services using a proprietary software application that enables electronic hailing (ehailing): From holders place of business situated at 52 Strand, Cape Town to places within a radius of 35 kilometers and return. Tarrif --- Flag Fall : R15.00, Rate per kilometer : R13.00, Waiting time per hour : R60.00

App. No: 2019-11-1925 Applicant: THEOPHILE GAKURO BAHATI App. Type: Seating Capacity: Apply for a New Operating Licence

ld No:	CTRCOD189031108	Address:

10 MAFFAT STREET LANGA , 7455

## Licence No:

## Metered Taxi (eHailing)

The provision of metered taxi services using a proprietary software application that enables electronic hailing (ehailing): From holders place of business situated at 52 Strand, Cape Town to places within a radius of 35 kilometers and return. Tarrif --- Flag Fall : R15.00, Rate per kilometer : R13.00, Waiting time per hour : R60.00

App. No:	2019-11-1928 THEOPHILE	App. Type:	Apply for a New Operating Licence
Applicant:	GAKURO BAHATI	Seating Capacity:	4
ld No:	CTRCOD189031108	Address:	10 MAFFAT STREET LANGA , 7455

#### Licence No:

## Metered Taxi (eHailing)

The provision of metered taxi services using a proprietary software application that enables electronic hailing (ehailing): From holders place of business situated at 52 Strand, Cape Town to places within a radius of 35 kilometers and return. Tarrif --- Flag Fall : R15.00, Rate per kilometer : R13.00, Waiting time per hour : R60.00

App. No:	2019-11-1930	Арр. Туре:	Apply for a New Operating Licence
Applicant:	THEOPHILE GAKURO BAHATI	Seating Capacity:	4
ld No:	CTRCOD189031108	Address:	10 MAFFAT STREET LANGA , 7455

## Licence No:

## Metered Taxi (eHailing)

The provision of metered taxi services using a proprietary software application that enables electronic hailing (ehailing): From holders place of business situated at 52 Strand, Cape Town to places within a radius of 35 kilometers and return. Tarrif --- Flag Fall : R15.00, Rate per kilometer : R13.00, Waiting time per hour : R60.00

App. No:	2019-11-1931		Apply for a New Operating Licence
App. No.	2019-11-1931	Арр. Туре:	Apply for a new Operating Licence
Applicant:	THEOPHILE GAKURO BAHATI	Seating Capacity:	4
ld No:	CTRCOD189031108	Address:	10 MAFFAT STREET LANGA , 7455

## Licence No:

## Metered Taxi (eHailing)

The provision of metered taxi services using a proprietary software application that enables electronic hailing (ehailing): From holders place of business situated at 52 Strand, Cape Town to places within a radius of 35 kilometers and return. Tarrif --- Flag Fall : R15.00, Rate per kilometer : R13.00, Waiting time per hour : R60.00

App. No: Applicant:	2019-11-1968 GXASHEKA, MNCEDISI LENNOX	App. Type: Seating Capacity:	Apply to Amend an Operating Licence 15
ld No:	7609275444082	Address:	13 KHANYISA STREET, KHAYELITSHA, 7784

## Licence No: 1847757

## Local Minibus Taxi

408 - MFULENI - BELLVILLE - From Taxi Rank in Main Road Mfuleni, left into Eerste River Way, left into Rotterdam Road, left into Hindle Road, right into Silversand, left into Nelson Mandela Drive, right into off-ramp to R300, into R300, left into Strand Road which becomes Voortrekker Road, left into Bellrail Road at Stikland, along Bellrail Road over Modderdam Road into Bellville Taxi Rank Bellville and return along the same route.

M17 - MFULENI - STELLENBOSCH - FROM MFULENI TAXI RANK IN MAIN ROAD, RIGHT INTO EERSTE RIVER WAY, LEFT INTO OLD FAURE ROAD, LEFT INTO BADEN POWELL DRIVE, ONTO R310 ALONG RIGHT IN R44, LEFT WITH BILL STREET, LEFT INTO BIRD STREET AT TAXI RANK AND RETURN ALONG THE SAME ROUTE.

M18 - MFULENI - SOMERSET WEST - FROM TAXI RANK MAIN ROAD, MFULENI, TURN RIGHT INTO EERSTE RIVER WAY, TURN LEFT INTO OLD FAURE ROAD, TURN RIGHT ALONG BADEN POWELL DRIVE, TURN LEFT INTO N2, TURN LEFT INTO VICTORIA ROAD, TURN RIGHT INTO ANDRIES PRETORIUS STREET, TURN LEFT INTO CHURCH STREET INTO OK BAZAAR TAXI RANK, SOMERSET WEST AND RETURN VIA THE SAME ROUTE.

#### Long Distance (Unscheduled)

D89 - MFULENI - EAST LONDON - From Taxi Rank in Main Road Mfuleni, into Main Road, left into Eerste River Way, left into Rotterdam Road, left into Hindle Road, right onto R300, onto N1, along N1 to Beaufort West, right into R61, along R61 to East London and return along the same route.

E55 - MFULENI - UMTATA - From Taxi Rank in Mfuleni, into Main Road, left into Eerste River Way, left into Rotterdam Road, left into Hindle Road, right onto R300, onto N1, along N1 to Beaufort West, right into R61, along R61 to Umtata which becomes Main Road Umtata, to Taxi Rank in Main oad Umtata and return along the same route.

E56 - MFULENI - MACLEAR - From Taxi Rank in Mfuleni, into Main Road, left into Eerste River Way, left into Rotterdam Road, left into Hindle Road, right onto R300, onto N1, along N1 to Hanover, right into R56, along R56 to Taxi Rank in Maclear and return along the same route.

E57 - MFULENI - PORT ELIZABETH - From Taxi Rank in Mfuleni, into Main Road, right into Eerste River Way, left onto N2, along N2 to Port Elizabeth, left into Ibhayi, over Uitenhage Road, into Ntshekisa Road, left into Norbongo Road to Taxi Rank at Njoli Square Port Elizabeth and return along the same route.

M55 - MFULENI - EAST LONDON VIA KING WILLIAM'S TOWN - FROM MFULENI VIA PAARL, WORCESTER, TOUWSRIVER, LAINGSBURG, LEEU-GAMKA, BEAUFORT-WEST, ABERDEEN, PEARSTON, SOMERSET-EAST, COOKHOUSE, ADELAIDE, FORT BEAUFORT TO RSA/CISKEI BORDER AT MDALA AND FROM RSA/CISKEI BORDER AT TANDALA TO EAST LONDON VIA KING WILLIAMS TOWN AND RETURN SUBJECT TO THE CONDITION THAT NO PERSONS MAY BE PICKED UP ON THE FORWARD JOURNEY AFTER LEAVING MFULENI AND ON THE RETURN JOURNEY NO PERSONS MAY BE SET DOWN BEFORE REACHING MFULENI.

M56 - MFULENI - TSOLO - FROM MFULENI VIA PAARL, WORCESTER, TOUWSRIVER, LAINGSBURG, LEEU-GAMKA, BEAUFORT-WEST, THREE SISTERS, RICHMOND, MIDDLEBURG, STEYNSBURG, MOLTENO, DORDRECHT, INDWE, ELLIOT, MACLEAR TO RSA/TRANSKEI BORDER AT TSOLO AND RETURN SUBJECT TO THE CONDITION THAT NO PERSONS MAY BE PICKED UP ON THE FORWARD JOURNEY AFTER LEAVING MFULENI AND ON THE RETURN JOURNEY NO PERSONS MAY BE SET DOWN BEFORE REACHING MFULENI.

M57 - MFULENI - KEI BRIDGE - FROM MFULENI VIA SOMERSET-WEST, SWELLENDAM, RIVERSDALE, GEORGE, KNYSNA, HUMANSDORP, PORT ELIZABETH, ALEXANDRIA, PORT ELIZABETH, EAST LONDON, MACLEANTOWN, KOMGA TO RSA/TRANSKEI BORDER AT KEI BRIDGE AND RETURN SUBJECT TO THE CONDITION THAT NO PERSONS MAY BE PICKED UP ON THE FORWARD JOURNEY AFTER LEAVING MFULENI AND ON THE RETURN JOURNEY NO PERSONS MAY BE SET DOWN BEFORE REACHING MFULENI.

P95 - MFULENI - GATYANA - FROM MFULENI TAXI RANK INTO EERSTE RIVER THEN LEFT INTO HINDLE ROAD, RIGHT ONTO R300, ONTO N1 ALONG GRAAFF REINET, CRADOCK, TARKASTAD, QUEENSTOWN PASS THROUGH TURN LEFT OVER THE BRIDGE INTO COFIMVABA RIGHT INTO TSOMO ALONG NGQAMAKHWE, NDABKAZI, GCUMA, IDUTYWA UNTIL GATYANA AND RETURN TO THE SAME PLACE.

Q78 - MFULENI - IDUTYWA - FROM MFUELNI TAXI RANK IN MAIN ROAD LEFT INTO EERSTERIVER WAY, LEFT INTO ROTTERDAN ROAD, LEFT INTO MIDDLE ROAD, RIGHT INTO R300, ONTO IN N1 ALONG INTO BEAUFORT WEST, RIGHT INTO R61, COFIMVABA TURN RIGHT TO TSOMO, MGQAMAKWE, BUTTERWORTH, IDUTYWA AND RETURN ALONG THE SAME ROUTE.

Q79 - MFULENI - GATYANE - WILLOWVALLE - FROM MFULENI TAXI RANK IN MAIN ROAD LEFT INTO EERSTE RIVER WAY, LEFT INTO ROTTEDAN ROAD, LEFT INTO MIDDLE ROAD RIGHT INTO R300, ONTO IN N1, ALONNG INTO BEAUFORT WEST RIGHT INTO R61, COFIMVABA, TURN RIGHT INTO TSOMO, NGQAMAKWE, BUTTERWORTH, IDUTYWA, TURN RIGHT R410, GATYANE SUNSHINE RAND, WILLOWVALLE AND RETURN.

T83 - MFULENI - EAST LONDON - From Mfuleni Public Transport Interchange, situated c/o Mfuleni Main Road and Nqubelani Road, right into Mfuleni Main Road, left into Eerste River Way, left into Faure - Klipfontein Road, left into Hindle Road, right onto the R300, onto the N1 proceed along the N1 to Beaufort West, right into R61 towards Graaff - Reinet, turn right into Port Elizabeth, through Jansenville, Somerset East, Adelaide, Alice, Fort Beaufort, Madala, King Williams Town, Bisho, Mdantshane, East London and return along the same route.

T84 - MFULENI - WILLOWVALE - From Mfuleni Public Transport Interchange, situated c/o Mfuleni Main Road and Nqubelani Road, right into Mfuleni Main Road, left into Eerste River Way, left into Faure - Klipfontein Road,left into Hindle Road, right onto the R300, onto the N1 proceed along the N1 to Beaufort West, right into R61 Cofimvaba, turn right into Tsomo, Ngqamakwe, Butterworth, Idutywa, turn right R410 Gatyane, Shunshine Rand Willowvale and return.

U99 - MFULENI - STELLENBOSCH - From Mfuleni Transport Interchange situated off O.Ngubelani Street, left into Mtamvuna Street, right O. Ngubelani Street, proceed straight along O. Ngubelani Street left into Mfuleni Main Road right into Eerste River Way left into Old Faure Road, left into Baden Powell Drive (R310) proceed straight along Baden Powell Drive (R310) right into Polkadraai which becomes Adam Tas Drive right into Dorp Street left into R44 left into Adam Tas Road, left into Parking area (East) at Stellenbosch Railway Station and return along the same route. Conditions:Passengers can only disembark with the forward journey until Stellenbosch Railway Station. No passengers to embark or disembark with the return journey until Mfuleni Transport Interchange, is reached.

App. No:	2019-11-2000	Арр. Туре:	Apply to Amend an Operating Licence
Applicant:	JACOBS, MATTHEW RICHARD-JON	Seating Capacity:	12
ld No:	8510295183081	Address:	17 BAKKER STREET, IDAS VALLEY, STELLENBOSCH, 7600
Lineman Max	E07070		

Licence No: 507979

## Charter

From holder's place of business at 17 Bakker Street, Idas Valley, Stellnbosch to points within The Republic of South Africa and return.

From holders place of business at 17 Bakker Street to points within The Republic of South Africa and return.

#### Local Minibus Taxi

630 - STELLENBOSCH - IDASVALLEI - Vanaf Taxi Staanplek te Blomstraat (binne) Stellenbosch, links in Birdstraat, regs in Merrimanlaan, links in Cluverweg tot by verkeerslig na Idasvallei Woongebied en terug soos volg: reguit in Cluverstraat, reguit in Maraisstraat, regs in Victoriastraat na sakekern Stellenbosch en omliggende woongebiede naamlik Paradyskloof, Onder Papagaaiberg, Die Boord, Dalsig, Krigeville, Karindal, Unie Park, Simonswyk, Plakenburg Industriële gebied en Devonalle Industriële gebied onderworpe aan die volgende voorwaardes: 1. Passasiers mag alleenlik opgelaai word in die middedorp vanaf Blomstraat ( binne ) Taxi Staanplek met uitsondering van passasiers by Stellenbosch Hospitaal in Merrimanlaan en passasiers vanaf Stellenbosch Spoorwegstasie; 2. Passasiers moet ter alle tye by toegekende staanplek opgelaai word, behalwe die tye tussen 19:00 en 09:00 mits dit n wettige parkeerplek is.

631 - STELLENBOSCH - IDASVALLEI - Vanaf Taxi Staanplek te Blomstraat (binne) Stellenbosch, links in Birdstraat, regs in Jan Cilliersstraat, regs in Helshoogteweg tot by verkeerslig, links in Idasvallei Woongebied en terug soos volg: regs in Helshoogteweg, links in Hammanshandweg tot in sakekern Stellenbosch onderworpe aan die volgende voorwaardes: 1. Passasiers mag alleenlik opgelaai word in die middedorp vanaf Blomstraat (binne) Taxi Staanplek met uitsondering van passasiers by Stellenbosch Hospitaal in Merrimanlaan en passasiers vanaf Stellenbosch Spoorwegstasie; 2. Passasiers moet ter alle tye by toegekende staanplek opgelaai word, behalwe die tye tussen 19:00 en 09:00 mits dit n wettige parkeerplek is.

632 - STELLENBOSCH - IDASVALLEI - Vanaf Taxi Staanplek te Blomstraat (binne) Stellenbosch, links in Birdstraat, regs in Jan Cilliersstraat, regs in Helshoogteweg tot by verkeerslig, links in Idasvallei Woongebied en terug soos volg: regs in Helshoogteweg tot by aansluiting van R44, links na sentrale sakekern en omliggende woongebiede Paradyskloof, onder Papegaai, Die Boord, Dalsig, Krigeville, Karindal, Unie Park, Simonswyk, Plankenburg Industrieële Gebied en Devonvallei Industrieële Gebied onderworpe aan die volgende voorwaardes: 1. Passasiers mag alleenlik opgelaai word in die middedorp vanaf Blomstraat (binne) Taxi Staanplek met uitsondering van passasiers by Stellenbosch Hospitaal in Merrimanlaan en passasiers vanaf Stellenbosch Spoorwegstasie; 2. Passasiers moet ter alle tye by toegekende staanplek opgelaai word, behalwe die tye tussen 19:00 en 09:00 mits dit n wettige parkeerplek is.

633 - STELLENBOSCH - IDASVALLEI - Vanaf Taxi Staanplek te Blomstraat (binne) Stellenbosch, links in Birdstraat, regs in Merrimanlaan, links in Cluverweg tot by verkeerslig na Idasvallei Woongebied en terug soos volg: reguit in Cluverweg, regs in Banhoekweg tot in sakekern Stellenbosch onderworpe aan die volgende voorwaardes: 1. Passasiers mag alleenlik opgelaai word in die middedorp vanaf Blomstraat (binne) Taxi Staanplek met uitsondering van passasiers by Stellenbosch Hospitaal in Merrimanlaan en passasiers vanaf Stellenbosch Spoorwegstasie; 2. Passasiers moet ter alle tye by toegekende staanplek opgelaai word, behalwe die tye tussen 19:00 en 09:00 mits dit n wettige parkeerplek is.

634 - STELLENBOSCH - IDASVALLEI - Vanaf Taxi Staanplek te Blomstraat (binne) Stellenbosch, links in Birdstraat, regs in Merrimanlaan, links in Cluverweg tot by verkeerslig na Idasvallei Woongebied en terug soos volg: reguit in Cluverweg, reguit in Maraisstraat, regs in Van Riebeeckstraat, na sakekern Stellenbosch onderworpe aan die volgende voorwaardes: 1. Passasiers mag alleenlik opgelaai word in die middedorp vanaf Blomstraat (binne) Taxi Staanplek met uitsondering van passasiers by Stellenbosch Hospitaal in Merrimanlaan en passasiers vanaf Stellenbosch Spoorwegstasie; 2. Passasiers moet ter alle tye by toegekende staanplek opgelaai word, behalwe die tye tussen 19:00 en 09:00 mits dit n wettige parkeerplek is.

635 - STELLENBOSCH - IDASVALLEI - Vanaf Taxi Staanplek te Blomstraat (binne) Stellenbosch, links in Birdstraat, regs in Merrimanlaan, links in Cluverweg tot by verkeerslig na Idasvallei Woongebied en terug soos volg: reguit in Cluverweg, om verkeerssirkel, links in Merrimanlaan, na sakekern Stellenbosch onderworpe aan die volgende voorwaardes: 1. Passasiers mag alleenlik opgelaai word in die middedorp vanaf Blomstraat (binne) Taxi Staanplek met uitsondering van passasiers by Stellenbosch Hospitaal in Merrimanlaan en passasiers vanaf Stellenbosch Spoorwegstasie; 2. Passasiers moet ter alle tye by toegekende staanplek opgelaai word, behalwe die tye tussen 19:00 en 09:00 mits dit n wettige parkeerplek is.

## Scholar

Authority text to be copied/completed from previous issue of operating licence....

The conveyance of learners from their residences in Stellenbosch to their respective school(s) De Kuilen Primary,Luckhoff Senior Secondary School,Idasvallei Primary School,St.Idas RC Primary,Laerdkool A. F. Louw Primary,JJ Rhode Primary and return. Timetable --- 04h00-06h00 Afternoons 12h00-14h00

The conveyance of learners from their residences in Stellenbosch, Idas Valley, Cloetesville, Kayamnandi, Kylemore, Pniel, Jonkershoek, Elsenburg, Klapmuts, Jamestown, Devon Valley, Vlottenburg, Eerste River, Kuils River, Stellenbosch train station to their respective schools namely Luckhoff Senior Secondary, Idas Valley Primary, St. Idas RC Primary, A.F Louw Primary, J.J Rhode Primary and De Kuilen Primary and return along the same route.

#### Timetable

Morning:	06h00-09h00		
Afternoon:	12h00-20h00		

#### **Special Event**

Authority text to be copied/completed from previous issue of operating licence....

#### Staff

Authority text to be copied/completed from previous issue of operating licence....

The conveyance of staff or employees from their residences in See Attached to place(s) of employement at Brenaissannce Guest House, De Zalze Lodge, Strand Road, Stellenbosch and return. Timetable --- [Timetable]

The conveyance of staff or employees from their residences in Stellenbosch, Idas Valley, Cloetesville, Kylemore, Pniel, Kayamandi, Elsenburg, Klapmuts, Devon Valley, Techno Park, Jamestown, Strand, Vlottenburg, Eerste River, Kuils River, Stellenbosch Train Station to their places of employment namely Restuarant Barrique, Rostberg, De Zalze Lodge, Brenaissance, and return along the same route.

Timetable	Morning	Afternoon
Restaurant Barrique:	06H00 – 12H00	13H00 – 00H00
Rostberg:	05H00 – 11H00	12H00 – 00H00
Da Zalze Lodge:	04H00 – 14H00	13H00 – 02H00
Brenaissance:	04H00 – 14H00	13H00 – 02H00

App. No: Applicant:	2019-11-2010 JACOBS, MATTHEW RICHARD-JON	App. Type: Seating Capacity:	Apply to Amend an Operating Licence 15
ld No:	8510295183081	Address:	17 BAKKER STREET, IDAS VALLEY, STELLENBOSCH, 7600
Licence No:	500397		

## Charter

From holder's place of business at 17 Bakker Street, Idas Valley, Stellnbosch to points within The Republic of South Africa and return.

From holders place of business at Strand Road, Stellenbosch to points within The Republic of South Africa and return.

#### Local Minibus Taxi

665 - STELLENBOSCH - CLOETESVILLE - Vanaf Taxi Staanplek te Bergzicht Stellenbosch, links in Birdstraat regs in R44, links in Langsudstraat na Cloettesville woongebied en terug soos volg: regs in R44 na Stellenbosch sakekern onderworpe aan die volgende voorwaardes: 1. Passasiers moet ter alle tye by toegekende staanplek opgelaai word; 2. Geen passasiers mag in die middedorp (Birdstraat) opgelaai wor dnie; 3. Passasiers mag by Du Toit Spoorwegstasie opgelaai word; 4. Passasiers moet ter alle tye by toegekende staanplek opgelaai word, behalwe die tye tussen 19:00 en 09:00 mits dit n wettige parkeerplek is.

666 - STELLENBOSCH - CLOETESVILLE - Vanaf Taxi Staanplek te Bergzicht Stellenbosch, links in Birdstraat tot by Du Toit Stasie, regs in Bellstraat, links in Tennantstraat, na Cloetesville woongebied en terug soos volg: regs in Bellstraat, links Birdstraat na die sentrale sakekern en omliggende woongebiede naamlik: Paradyskloof, Onder Papagaaiberg, Die Boord, Dalsig, Krigeville, Karindal, Unie Park, Simonswyk, Plakenburg Industriële gebied en Devonalle Industriële gebied onderworpe aan die volgende voorwaardes: 1. Passasiers moet ter alle tye by toegekende staanplek opgelaai word; 2. Geen passasiers mag in die middedorp (Birdstraat) opgelaai word nie; 3. Passasiers mag by Du Toit Spoorwegstasie opgelaai word; 4. Passasiers moet ter alle tye by toegekende staanplek opgelaai word, behalwe die tye tussen 19:00 en 09:00 mits dit n wettige parkeerplek is.

#### Scholar

Authority text to be copied/completed from previous issue of operating licence....

The conveyance of learners from their residences in Stellenbosch to their respective school(s) De Kuilen Primary,Luckhoff Senior Secondary School,Idasvallei Primary School,St.Idas RC Primary,Laerdkool A. F. Louw Primary, JJ Rhode Primary and return. Timetable --- Mornings 06h00-09h00 Afternoons 12h00-20h00

The conveyance of learners from their residences in Stellenbosch, Idas Valley, Cloetesville, Kavamnandi, Kylemore, Pniel, Jonkershoek, Elsenburg, Klapmuts, Jamestown, Devon Valley, Vlottenburg, Eerste River, Kuils River, Stellenbosch train station to their respective schools Luckhoff Senior Secondary, Idas Valley Primary, St. Idas RC Primary, A.F Louw Primary, J.J Rhode Primary and De Kuilen Primary and return along the same route.

## Timetable

Morning:	06h00-09h00
Afternoon:	12h00-20h00

## **Special Event**

Authority text to be copied/completed from previous issue of operating licence....

## Staff

Authority text to be copied/completed from previous issue of operating licence....

The conveyance of staff or employees from their residences in See Attached to place(s) of employement at De Zalze Lodge Brenaissance. Strand Road Stellenbosch and return. Timetable --- 04h00-14h00 Afternoon 13h00-02h00

The conveyance of staff or employees from their residences in Stellenbosch, Idas Valley, Cloetesville, Kylemore, Pniel, Kayamandi, Elsenburg, Klapmuts, Devon Valley, Techno Park, Jamestown, Strand, Vlottenburg, Eerste River, Kuils River, Stellenbosch train station to their places of employment at Restuarant Barrique, Rostberg, De Zalze Lodge, Brenaissance, and return along the same route.

Timetable	Morning	Afternoon
Restaurant Barrique:	06H00 – 12H00	 13H00 – 00H00
Rostberg:	05H00 – 11H00	12H00 – 00H00
Da Zalze Lodge:	04H00 – 14H00	13H00 – 02H00
Brenaissance:	04H00 – 14H00	13H00 – 02H00

App. No: 2019-11-2015

App. Type:

Apply to Amend an Operating Licence

Applicant:	JACOBS, MATTHEW RICHARD-JON	Seating Capacity:	15
ld No:	8510295183081	Address:	17 BAKKER STREET, IDAS VALLEY, STELLENBOSCH, 7600

#### Licence No: 503455

#### Charter

Authority text to be copied/completed from previous issue of operating licence....

From holder's place of business at 17 Bakker Street, Idas Valley, Stellenbosch to points within The Republic of South Africa and return.

## Scholar

Authority text to be copied/completed from previous issue of operating licence....

The conveyance of learners from their residences in Stellenboch to their respective school(s) De Kuilen Primary,Luckhoff Senior Secondary School,Idasvallei Primary School,St.Idas RC Primary,Laerdkool A. F. Louw Primary,JJ Rhode Primary and return. Timetable --- 06H00 - 09H00 Afternoons 12h00 -20h00

The conveyance of learners from their residences in Stellenbosch, Idas Valley, Cloetesville, Kayamnandi, Kylemore, Pniel, Jonkershoek, Elsenburg, Klapmuts, Jamestown, Devon Valley, Vlottenburg, Eerste River, Kuils River, Stellenbosch train station to their respective schools namely Luckhoff Senior Secondary, Idas Valley Primary, St. Idas RC Primary, A.F Louw Primary, J.J Rhode Primary and De Kuilen Primary and return along the same route.

#### Timetable

Morning:	06h00-09h00
Afternoon:	12h00-20h00

## Staff

Authority text to be copied/completed from previous issue of operating licence....

The conveyance of staff or employees from their residences in Stellenbosch, Idas Valley, Cloetesville, Kylemore, Pniel, Kayamandi, Elsenburg, Klapmuts, Devon Valley, Techno Park, Jamestown, Strand, Vlottenburg, Eerste River, Kuils River, Stellenbosch train station to their places of employment at Restuarant Barrique, Rostberg, De Zalze Lodge, Brenaissance, and return along the same route.

Timetable	Morning	Afternoon
Restaurant Barrique:	06H00 – 12H00	13H00 – 00H00
Rostberg:	05H00 – 11H00	12H00 – 00H00
Da Zalze Lodge:	04H00 – 14H00	13H00 – 02H00
Brenaissance:	04H00 – 14H00	13H00 – 02H00

App. No:	2019-11-2019	App. Type:	Apply to Amend an Operating Licence
Applicant:	JACOBS, MATTHEW RICHARD-JON	Seating Capacity:	22
ld No:	8510295183081	Address:	17 BAKKER STREET, IDAS VALLEY, STELLENBOSCH, 7600

Licence No: 1806396

## Charter

Authority text to be copied/completed from previous issue of operating licence....

From holder's place of business at 17 Bakker Street, Idas Valley, Stellenbosch to points within The Republic of South Africa and return.

#### Scholar

Authority text to be copied/completed from previous issue of operating licence....

The conveyance of learners from their residences in Stellenbosch to their respective school(s) De Kuilen Primary,Luckhoff Senior Secondary School,Idasvallei Primary School,St.Idas RC Primary,Laerdkool A. F. Louw Primary,JJ Rhode Primary and return. Timetable --- 06h00-09h00 12h00-20h00

The conveyance of learners from their residences in Stellenbosch, Idas Valley, Cloetesville, Kayamnandi, Kylemore, Pniel, Jonkershoek, Elsenburg, Klapmuts, Jamestown, Devon Valley, Vlottenburg, Eerste River, Kuils River, Stellenbosch train station to their respective schools namely Luckhoff Senior Secondary, Idas Valley Primary, St. Idas RC Primary, A.F Louw Primary, J.J Rhode Primary and De Kuilen Primary and return along the same route.

## Timetable

Morning:	06h00-09h00
Afternoon:	12h00-20h00

## Staff

Authority text to be copied/completed from previous issue of operating licence....

The conveyance of staff or employees from their residences in See Attached to place(s) of employement at De Zalze Lodge, Brenaissance, Strand Road ,Stellnbosch and return. Timetable --- 04h00-14h00 Afternoons 13h00-02h00

The conveyance of staff or employees from their residences in Stellenbosch, Idas Valley, Cloetesville, Kylemore, Pniel, Kayamandi, Elsenburg, Klapmuts, Devon Valley, Techno Park, Jamestown, Strand, Vlottenburg, Eerste River, Kuils River, Stellenbosch train station to their places of employment at Restuarant Barrique, Rostberg, De Zalze Lodge, Brenaissance, and return along the same route.

Timetable	Morning	Afternoon
Restaurant Barrique:	06H00 – 12H00	13H00 – 00H00
Rostberg:	05H00 – 11H00	12H00 – 00H00
Da Zalze Lodge:	04H00 – 14H00	13H00 – 02H00
Brenaissance:	04H00 – 14H00	13H00 – 02H00

App. No:	2019-11-2024	Арр. Туре:	Apply to Amend an Operating Licence
Applicant:	JACOBS, MATTHEW RICHARD-JON	Seating Capacity:	13
ld No:	8510295183081	Address:	17 BAKKER STREET, IDAS VALLEY, STELLENBOSCH, 7600
Licence No:	1884158		

## Charter

Authority text to be copied/completed from previous issue of operating licence....

#### Scholar

Authority text to be copied/completed from previous issue of operating licence....

The conveyance of learners from their residences in Stellenbosch to their respective school(s) De Kuilen Primary,Luckhoff Senior Secondary School,Idasvallei Primary School,St.Idas RC Primary,Laerdkool A. F. Louw Primary,JJ Rhode Primary and return. Timetable --- 06h00-09h00 Aafternoons 12h00-20h00

The conveyance of learners from their residences in Stellenbosch, Idas Valley, Cloetesville, Kayamnandi, Kylemore, Pniel, Jonkershoek, Elsenburg, Klapmuts, Jamestown, Devon Valley, Vlottenburg, Eerste River, Kuils River, Stellenbosch Ttrain station to their respective schools namely Luckhoff Senior Secondary, Idas Valley Primary, St. Idas RC Primary, A.F Louw Primary, J.J Rhode Primary and De Kuilen Primary and return along the same route.

#### Timetable

Morning:	06h00-09h00
Afternoon:	12h00-20h00

#### Staff

Authority text to be copied/completed from previous issue of operating licence....

The conveyance of staff or employees from their residences in Stellenbosch to place(s) of employement at De Zalze Lodge,Brenaissance, Strand Road,Stellenbosch and return. Timetable --- [Timetable]

The conveyance of staff or employees from their residences in Stellenbosch, Idas Valley, Cloetesville, Kylemore, Pniel, Kayamandi, Elsenburg, Klapmuts, Devon Valley, Techno Park, Jamestown, Strand, Vlottenburg, Eerste River, Kuils River, Stellenbosch train station to their places of employment namely Restuarant Barrique, Rostberg, De Zalze Lodge, Brenaissance, and return along the same route.

Timetable	Morning	Afternoon
Restaurant Barrique:	 06H00 – 12H00	13H00 – 00H00
Rostberg:	05H00 – 11H00	12H00 – 00H00
Da Zalze Lodge:	04H00 – 14H00	13H00 – 02H00
Brenaissance:	04H00 – 14H00	13H00 – 02H00

App. No: Applicant:	2019-11-2029 JACOBS, MATTHEW RICHARD-JON	App. Type: Seating Capacity:	Apply for a New Operating Licence 15
ld No:	8510295183081	Address:	17 BAKKER STREET, IDAS VALLEY, STELLENBOSCH, 7600

#### Licence No:

#### Charter

From holders place of business at 17 Bakker Street, Idas Valley, Stellenbosch to points within the Republic of South Africa and return.

#### Scholar

The conveyance of learners from their residences in Stellenbosch, Idas Valley, Cloetesville, Kayamnandi, Kylemore, Pniel, Jonkershoek, Elsenburg, Klapmuts, Jamestown, Devon Valley, Vlottenburg, Eerste River, Kuils River, Stellenbosch train station to their respective schools namely Luckhoff Senior Secondary, Idas Valley Primary, St. Idas RC Primary, A.F Louw Primary, J.J Rhode Primary and De Kuilen Primary and return along the same route.

#### Timetable

Morning:	06h00-09h00
Afternoon:	12h00-20h00

## Staff

The conveyance of staff or employees from their residences in Stellenbosch, Idas Valley, Cloetesville, Kylemore, Pniel, Kayamandi, Elsenburg, Klapmuts, Devon Valley, Techno Park, Jamestown, Strand, Vlottenburg, Eerste River, Kuils River, Stellenbosch Train Station to their places of employment at Restuarant Barrique, Rostberg, De Zalze Lodge, Brenaissance, and return along the same route.

Timetable	Morning	Afternoon
Restaurant Barrique:	06H00 – 12H00	13H00 – 00H00
Rostberg:	05H00 – 11H00	12H00 – 00H00
Da Zalze Lodge:	04H00 – 14H00	13H00 – 02H00
Brenaissance:	04H00 – 14H00	13H00 – 02H00

App. No: Applicant:	2019-11-2146 MTOKO MZUNJANI JASON. MJ	App. Type: Seating Capacity:	Apply to Amend an Operating Licence 15
ld No: Licence No:	7303046285087 1891122	Address:	P.O. BOX 1134, GRABOUW, 7160

#### Charter

Authority text to be copied/completed from previous issue of operating licence....

#### Local Minibus Taxi

847 - ROOIDAKKEKAMP GRABOUW - GRABOUW - Vanaf Parkstraat Rooidakkekamp Grabouw, in Ou Kaapseweg, in Hoofstraat, in Worcesterstraat na Die Plein Grabouw en terug oor dieselfde roete.

949 - GRABOUW - VILLIERSDORP - From Taxi Rank at Shoprite Grabouw, left into Main Road, left at Elgin Station, into Vyeboom Road, along Vyeboom Road to Taxi Rank in Villiersdorp and return along the same route.

D92 - GRABOUW - CALEDON - From Taxi Rank on The Plain Grabouw, left into Worcester Street, left into Main Road, along Main Road, left onto N2, along N2 to Caledon, right into Hoop Street turn-off, along Hoop Street to Post Office in Hoop Street Caledon and return along the same route.

F31 - GRABOUW - GRABOUW - Vanaf Mbekistraat Grabouw, regs in Dzuvhuhostraat, regs in Jan Van Eckstraat, regs in Ou Kaapseweg, links in Hoofweg, links in Worcesterstraat, regs tot op Die Plein Grabouw en terug oor dieselfde roete.

F32 - GRABOUW - GRABOUW - Vanaf Site View Grabouw, regs in Ten Brinkstraat, Links in Stanley Shumastraat, regs Bosstraat, links in Gaffleystraat, regs in Ou Kaapseweg, links in Hoofweg, links in Worcesterstraat, regs tot op Die Plein Grabouw en terug oor dieselfde roete.

R20 - GRABOUW - ROOIDAKKE - FROM GRAVEL ROAD ROOIDAKKE SQUATTER CAMP GRABOUW, INTO STEINBRAS ROAD, RIGHT INTO OLD CAPE ROAD, INTO HILLSIDE MAIN ROAD, INTO MELROSE PLACE, RIGHT INTO BOS STREET, LEFT INTO GAFLEY STREET, RIGHT INTO OLD CAPE ROAD, LEFT INTO WORCESTER STREET TO TAXI RANK IN THE PLAIN GRABOUW AND RETURN ALONG THE SAME ROUTE

V46 - GRABOUW - BELLVILLE - From Taxi Rank at the Plain Grabouw into Main Road, turn right to N2, Somerset West, proceed along the N2 turn left onto the R300 then turn left onto the M12, Stellenbosch Arterial Road, then turn right along Belhar Drive to Erica Drive then turn left and join Symphony Way to the University of Western Cape and Cape Peninsula University of Technology and drive along Sacks Circle and join Iscor Street and Industry Road to North Link College Drive along Caledon Street to Robert Sobukwe Drive to join Durban Road to CTI Education Group and return along the same route.

# Long Distance (Unscheduled)

627 - GRABOUW - MOUNT FLETCHER - From Taxi Rank in Grabouw, into Main Road, left into R321, along R321 through Villiersdorp, along R43, right into N1, along N1 to Beaufort West, right into R61 through Graaff Reinette, along N9 to Middleburg, along R56 through Steynsburg, Molteno, Dordrecht, Indwe, Elliot, Ugie, Maclear to Mount Fletcher and return along the same route.

698 - GRABOUW - HERMANUS - Vanaf Taxi Staanplek te Shoprite Grabouw, links in Hoofweg, regs in N2, regs na Helderfontein, regs na Glen Fruin Plaas, links na Kromco Fabriek en De Rust Plaas, terug na N2, links na Lebanon, terug na N2, links na Houwhoek, terug na N2, links na Botrivier, terug na N2, links na Hermanus Pad, langs Hermanus Pad tot by Hermanus en terug oor dieselfde roete.

850 - GRABOUW - MATATIELE - From Taxi Rank in Grabouw, into Main Road, left into R321, along R321 through Villiersdorp, along R43, right into N1, along N1 to Beaufort West, right into R61 through Graaff Reinette, along N9 to Middleburg, along R56 through Steynsburg, Molteno, Dordrecht, Indwe, Elliot, Ugie, Maclear, Mount Fletcher to Matatiele and return along the same route.

964 - GRABOUW - KHAYELITSHA - From Taxi Rank at The Plain Grabouw, into Main Road Grabouw, along Main Road Until the N2, right into the N2 to the Khayelitsha off-ramp, left at the Khayelitsha off-ramp to taxi rank at Khayelitsha and return along the same route.

981 - GRABOUW - KLEINMOND - From Taxi Rank in Grabouw, left into Worcester Street, left into Main Road, onto N2, left at Gravel Road at Botriver (R43), right into R44, along R44 to Main Road Kleinmond, right into Fynbos Street to Squatter camp at Kleinmond and return along the same route.

F46 - GRABOUW - BOTRIVER - From Taxi Rank on The Plain Grabouw, left into Worcester Street, left into Main Road, along Main Road, left onto N2, along N2, left at turn-off to Botriver into gravel road (R43), into Plantation Road, into Ranking Facility at Botriver and return along the same route.

F8 - GRABOUW - SOMERSET WEST - From Taxi Rank in Grabouw, left into Worcester Street, into Main Road, right into Old Cape Road, left into Gaffley Road, right into Bos Street, left into Old Cape Road, right onto N2, along N2 towards Somerset West, right into Victoria Street, left into Sargeant Street, right into Oak Street, left into Spyker Street, right into De Beers Lane to Somerset West Railway Station, into Victoria Street, right into Main Road to Shoprite Somerset West and return along the same route subject to the condition that passengers are only dropped-off in Somerset West and not picked-up.

G32 - GRABOUW - MATATIELE - From Taxi Rank in Grabouw, into Main Road, along Main Road, left onto N2, along N2 to Kokstad, left into R56 to Taxi Rank in Matatiele and return along the same route.

H71 - GRABOUW - MQANDULI - From Grabouw taxi rank, turn left to Main Road and then turn left to N2 to Caledon, Swellendam, Riversdal, Mossel Bay, George, Knysna, Port Elizabeth, Grahamstown, King Williamstown to R63 Komga, turn left to N2 to Butterworth, Indutywa then turn right Viedgesville, along unkown Road to Mqanduli at taxi rank and return.

N57 - GRABOUW - UMTATA - FROM GRABOUW TAXI RANK TO WORCESTER STREET, LEFT TO MAIN ROAD, LEFT TO R321 TO VILLIERSDORP TO WORCESTER AND RIGHT ON N1 TO BEAUFORT WEST TURN RIGHT ON R61 TO ABEDEEN LEFT ON N10 TO GRAAFF-REINET, THROUGH TO CRADOCK TO TARKASTAD TO QUEENSTOWN TO COFIMVABA TO NGCOBO TO UMTATA AND RETURN ON THE SAME ROUTE.

T22 - GRABOUW - QUMBU - From Grabouw, Villiersdorp along Worcester to N1, Touwsriver along Beaufort West to Graaf Reinet, Cradock, Queenstown, Ngcobo, Umtata, N2 Qumbu and return.

T52 - GRABOUW - ELLIOTDALE - Grabouw to Villiersdorp left into R321 along R321 through Villiersdorp along R43 right into N1, R61 Laingsburg, Beaufort West, Graaf Reinet, Pearston, Somerset East, Bedfort, Adelaide, Fort Beaufort, Alice, Qonce, Qumrha, Butterworth, Idutywa, Umtata, Mqaunduli, Elliotdale and return via the same route.

V24 - GRABOUW - SWELLENDAM - From taxi rank in Grabouw into Main Road along Main Road onto the N2 proceed to Caledon, Riversonderend, to Swellendam then right to the Mall and return along the same route.

V26 - GRABOUW - TSOLO - From taxi rank at the Plain Grabouw left into the Main Road, along the Main Road proceed to the N2 right onto the N2 then left at the R300 along joining the N1 toll gate along to Worcester, De Doorns, Touwsriver, Laingsburg, Prince Albert, Leeu Gamka, Beaufort West turn right onto the R621 to Aberdeen left onto the N9/10 to Graaff Reinet proceed to Cradock, Tarkastad, Queenstown turn left to R396 along to Lady Frere, Askeaton, Cala, Elliot join the R56 to Ugie proceed to Maclear and turn right to R396 to Tsolo and return along the same route.

V44 - GRABOUW - SOMERSET MALL - From Grabouw Taxi Rank into Main Road along Main Road to N2 then right to the N2 proceed to Somerset then left R44 then left to Somerset Mall and no picking up along the same route.

V46 - GRABOUW - BELLVILLE - From Taxi Rank at the Plain Grabouw into Main Road, turn right to N2, Somerset West, proceed along the N2 turn left onto the R300 then turn left onto the M12, Stellenbosch Arterial Road, then turn right along Belhar Drive to Erica Drive then turn left and join Symphony Way to the University of Western Cape and Cape Peninsula University of Technology and drive along Sacks Circle and join Iscor Street and Industry Road to North Link College Drive along Caledon Street to Robert Sobukwe Drive to join Durban Road to CTI Education Group and return along the same route.

W67 - GRABOUW - MATATIELE - From Grabouw to Villiersdorp to join N1 from Wocester to Laingsburg along to Beaufort West to Three Sisters along to Richmond to Hanover to Colesberg to join R392 to Ventersdorp to Burgersdorp to Aliwal North through to Lady Grey to Sterkspruit to Barkly East to join to Elliot through Maclear to Mount Fletcher to Matatiele and return on the same route.

W68 - GRABOUW - MATATIELE - From Grabouw to Villiersdorp to join Overhex to Robertson through to Montagu to Barrydale to Ladysmith to Calitzborp to oudtshoorn to De Rust to Willowvale to Aberdeen to Graff Reinet through to Middelburg to Steynburg to Molteno to Dordrecht to Elliot to Matatiele and return on the same route.

W89 - GRABOUW - STERKSPRUIT - From Grabouw proceed to Villiersdorp left onto R321 through Villiersdorp along R43 right onto N1, R61 Laingsburg, Beaufort West through to N1 to Three Sisters along to Richmond through Hanover along Colesburg and turn right to join R58 along Venterstad to Aliwal North through to Lady Grey turn left to join R392 to Herschel to Bluegums to Sterkspruit and return same route only drop off.

W99 - GRABOUW - WILLOWVALE - From Grabouw through R43 to Villiersdorp to Over Hex turn right to Robertson R60 to Ashton to turn left to Montagu along R62 to Berrydale along Ladismith to Oudtshoorn through Willowmore along N9 to Aberdeen through Graaff Reinet along R9 turn right to Cradock, Queenstown, Cofimvaba to R409 to Tsomo through Ngqamakhwe turn left to N2 to Butterworth along to Dutywa and turn right to Willowvale and return on the same route only drop off.

#### Staff

The conveyance of staff or employees from Appletiser South Africa Proprietary Limited to Botrivier and return.

Time Table

07H00 – 15H00 07H00 – 19H00 15H00 – 23H00

The conveyance of staff or employees from their residences in botriver to place(s) of employement at appletiser south africa proprietary limited, appletiser road, elgin 7180 and return. Timetable --- morning ---07:00----08:30 ---- afternoon----15:00----16:00-----shift 2---14:00----15:30---- shift 3------19:00----23:00-

App. No:	2019-11-2360	App. Type:	Apply to Amend an Operating Licence
Applicant:	LIWANI, THEMBA	Seating Capacity:	15
ld No:	8205046233083	Address:	RR 1 Thambo Road, Imizamo Yetho, Hout Bay, 7806

Licence No: 1702110

# Local Minibus Taxi

O30 - IMIZAMO YETHU - HOUT BAY DAY HOSPITAL - FROM MANDELA DRIVE IMIZAMO YETHU LEFT INTO MAIN ROAD RIGHT INTO PRINCESS STREET LEFT INTO VICTORIA ROAD TO HARBOUR AND RIGHT INTO KARBONKEL ROAD TO HOUTBAY DAY HOSPITAL AND RETURN VIA VICTORIA ROAD.

RESTRICTIONS: NO LOADING OR RANKING ALONG KARBONKEL ROAD ON THE FORWARD JOURNEY, ONLY TO LOAD AT DAY HOSPITAL PASSENGERS BOUND FOR IMIZAMO YETHU, NO RANKING AT DAY HOSPITAL.

O31 - IMIZAMO YETHU - SHOPRITE HOUT BAY - FROM MANDELA DRIVE IMIZAMO YETHU LEFT INTO MAIN ROAD RIGHT INTO BEACH ROAD LEFT INTO PROMENADE ROAD RIGHT INTO MELKHOUT CRESCENT TO SHOPRITE HOUT BAY AND RETURN ALONG THE SAME ROUTE.

P25 - IMIZAMO YETHU - LLANDUDNO - FROM MANDELA DRIVE, IMIZAMO YETHU STRAIGHT ACROSS INTO VICTORIA ROAD RIGHT INTO SUIKER BOSSIE ROAD LEFT INTO LLANDUDNO DRIVE DROP OFF AND RETURN ALONG THE SAME ROUTE. RESTRICTIONS: NO RANKING IN LLANDUDNO. NO TAXIS BEYOND FISHERMANS BEND.

P36 - IMIZAMO YETHU - SHOPRITE HOUT BAY - FROM MANDELA DRIVE IMIZAMO YETHU LEFT INTO MAIN ROAD RIGHT INTO BEACH ROAD LEFT INTO PROMENADE ROAD RIGHT INTO MELKHOUT CRESCENT TO SHOPRITE HOUT BAY AND RETURN ALONG THE SAME ROUTE.

App. No:	2019-12-0813	App. Type:	Apply for a New Operating Licence
Applicant:	GXOTIWE NONGAKUBANI ADELAIDE	Seating Capacity:	15
ld No:	6310150909080	Address:	ERF 31574, 79 FUKUTHA ROAD, MAKHAZA. KHAYELITSHA. 7784

# Licence No:

# Charter

From holders place of business at 79 Fukutha Road, Makhaza, Khayelitsha to points within The Republic of South Africa and return.

App. No: Applicant:	2019-12-1174 STOFILE MERCIA NONCEBA	App. Type: Seating Capacity:	Apply for a New Operating Licence 4
ld No:	7501220571087	Address:	1730 Gill Street,New Cross roads, New Cross Roads, Cape Town, 7750

#### Licence No:

#### Metered Taxi (eHailing)

The provision of metered taxi services using a proprietary software application that enables electronic hailing (ehailing): From licence holders place of business situated at 1730 Gill Crescent, New Crossroads, Nyanga to places within a radius of 35 kilometers and return. Tarrif --- Flag Fall : R15.00, Rate per kilometer : R13.00, Waiting time per hour : R60.00

App. No:	2019-12-1213	App. Type:	Apply to Amend an Operating Licence
Applicant:	SHAZZIES RETAIL STORE	Seating Capacity:	13
ld No:	201702371707	Address:	65 21st avenue, Mossel Bay, Mossel Bay, 6500
Licence No:	1896536		

#### Charter

From pick up points situated within a radius of 35 kilometres from place of business situated at 65 21st Avenue, Mossel Bay to points within the Republic of South Africa and return.

#### Scholar

The conveyance of learners from their residences in Asla Park, Extension 13, Extension 8, Heiderand, Protea Park, Dana Bay, Langeberg Mall, Island View, Hartenbos, Kleinbrak, Reebok, Kwanonqaba and Reebok to their resepctive schools namely Milkwood Primary School, Ridgeview Primary School, Hilcrest Secondary School, York High School and Point High School and return.

Timetable --- Morning: 06H00 - 08H00 Afternoon: 12H00 - 18H00

The conveyance of learners from their residences in Mossel Bay, 65, 21 st Avenue, Kleinberg, Patrysfontein, Bartelfontein 1, Bartelfontein 2, Mossel Bay Industrial and Rietvlei to their respective school(s) Hillcrest SS, Sao Bras, Gardenroute PS and return. Timetable --- Morning: 06h00 - 08h00, Afternoon: 14h00-16h00

App. No: Applicant:	2019-12-1216 SHAZZIES RETAIL STORE	App. Type: Seating Capacity:	Apply to Amend an Operating Licence 13
ld No:	201702371707	Address:	65 21st avenue, Mossel Bay, Mossel Bay, 6500

Licence No: 1896800

#### Charter

From pick up points situated within a radius of 35 kilometres from place of business situated at 65 21st Avenue, Mossel Bay to points within the Republic of South Africa and return.

#### Scholar

The conveyance of learners from their residences in Asla Park, Extension 13, Extension 8, Heiderand, Protea Park, Dana Bay, Langeberg Mall, Island View, Hartenbos, Kleinbrak, Reebok, Kwanonqaba and Reebok to their resepctive schools namely Milkwood Primary School, Ridgeview Primary School, Hilcrest Secondary School, York High School and Point High School and return.

Timetable --- Morning: 06H00 - 08H00 Afternoon: 12H00 - 18H00

The conveyance of learners from their residences in Mossel Bay, 65, 21 st Avenue, Kleinberg, Patrysfontein, Bartelfontein 1, Bartelfontein 2, Mossel Bay Industrial and Rietvlei to their respective school(s) Garden Route PS, Hillcrest SS, Soa Bras SS and return. Timetable --- Morning: 06h00-08h00, Afternoon: 14h00-16h00

App. No: Applicant:	2019-12-1223 SHAZZIES RETAIL STORE	App. Type: Seating Capacity:	Apply to Amend an Operating Licence 22
ld No:	201702371707	Address:	65 21st avenue, Mossel Bay, Mossel Bay, 6500

## Licence No: 1908457

# Charter

Charter Services --- From holders place of business 65 21st Avenue, Mossel Bay to points within the Republic of South Africa and return.

# Scholar

The conveyance of learners from their residences in Mossel Bay, 65, 21 st Avenue, Kleinberg, Patrysfontein, Bartelfontein 1, Bartelfontein 2, Mossel Bay Industrial and Rietvlei to their respective school(s) Hillcrest SS, Garden Route PS, Sao Bras SS and return. Timetable --- Morning: 06h00-08h00, Afternoon: 14h00-16h00

App. No:	2019-12-1226	Арр. Туре:	Apply to Amend an Operating Licence
Applicant:	SHAZZIES RETAIL STORE	Seating Capacity:	16
ld No:	201702371707	Address:	65 21st avenue, Mossel Bay, Mossel Bay, 6500
	1000011		

Licence No: 1906341

#### Charter

Authority text to be copied/completed from previous issue of operating licence....

# Scholar

Authority text to be copied/completed from previous issue of operating licence....

The conveyance of learners from their residences in Mossel Bay, 65, 21 st Avenue, Kleinberg, Patrysfontein, Bartelfontein 1, Bartelfontein 2, Mossel Bay Industrial and Rietvlei to their respective school(s) Hillcrest SS, Garden Route PS, Sao Bras SS and return. Timetable --- Morning: 06h00-08h00, Afternoon: 14h00-16h00

App. No: Applicant:	2019-12-1233 SHAZZIES RETAIL STORE	App. Type: Seating Capacity:	Apply to Amend an Operating Licence 27
ld No:	201702371707	Address:	65 21st avenue, Mossel Bay, Mossel Bay, 6500
1 · · · · · · N ·	4040000		

Licence No: 1910623

# Charter

Charter Services --- From holders place of business 65 21st Avenue, Mossel Bay to points within the Republic of South Africa and return.

# Scholar

The conveyance of learners from their residences in Mossel Bay, 65, 21 st Avenue, Kleinberg, Patrysfontein, Bartelfontein 1, Bartelfontein 2, Mossel Bay Industrial and Rietvlei to their respective school(s) Hillcrest, Sao Bras SS, Garden Route PS and return. Timetable --- Morning: 06h00-08h00, Aftenoon: 14h00-16h00

App. No:	2019-12-1238	Арр. Туре:	Apply for a New Operating Licence
Applicant:	Nkwenye Transport	Seating Capacity:	13
ld No:	2011/006510/23	Address:	42 Voortrekker Street Citrusdal, 7320

Licence No:

#### Charter

From holders place of business at 42 Voortrekker Street Citrusdal to points within The Republic of South Africa and return.

App. No:	2019-12-1239	App. Type:	Apply for a New Operating Licence
Applicant:	Nkwenye Transport	Seating Capacity:	65
ld No:	2011/006510/23	Address:	42 Voortrekker Street Citrusdal, 7320

Licence No:

#### Charter

From holders place of business at 42 Voortrekker Street Citrusdal to points within The Republic of South Africa and return.

App. No:	2019-12-1248	Арр. Туре:	Apply for a New Operating Licence
Applicant:	Noble	Seating Capacity:	7
ld No:	6808260289087	Address:	14 Oxley Avenue Athlone Cape Town 7700, 7700

# Licence No:

# Metered Taxi (eHailing)

The provision of metered taxi services using a proprietary software application that enables electronic hailing (ehailing): From licence holders place of business situated at [Address] to places within a radius of 35 kilometers and return. Tarrif --- Flag Fall : R15.00, Rate per kilometer : R13.00, Waiting time per hour : R60.00

App. No:	2019-12-1255	App. Type:	Apply to Amend an Operating Licence
Applicant:	CARNE JOHN VINCENT	Seating Capacity:	6
ld No:	6012205253080	Address:	5 Gardenia Lane, Constantia, Cape Town, 7800
Licence No:	1918991		

#### Charter

From holder's place of business situated at 5 Gardenia Lane, Constantia to points within the Republic of South Africa and return.

App. No: Applicant:	2019-12-1256 TEDDY DONALD MAFA MOSOMOTHANE	App. Type: Seating Capacity:	Apply for a New Operating Licence 15
ld No:	7111185463088	Address:	36 DAWN CRESCENT, DE WIJNLANDEN, STELLENBOSCH, 7600

# Licence No:

# Charter

From holders place of business at 36 Dawn Crescent, De Wijnlanden, Stellenbosch to points within The Republic of South Africa and return.

# Scholar

The conveyance of learners from their residences in Kayamnandi to their respective school(s) Calling Academy and return. Timetable --- Morning:06:00 to 08:00, afternoon:13:00 to 16:00

App. No:	2019-12-1257	App. Type:	Apply for a New Operating Licence
Applicant:	ABDURAHMAN, MOGAMAD YUNUS	Seating Capacity:	8
ld No:	6708205565080	Address:	2 Hampton Road, York Park, Ottery, , 7800
Licence No:			

# Charter

From holders place of business at 2 Hampton Street York Park, Ottery to points within The Republic of South Africa and return.

App. No:	2019-12-1260	App. Type:	Apply for a New Operating Licence
Applicant:	ABDURAHMAN, MOGAMAD YUNUS	Seating Capacity:	13

ld No:	6708205565080	Address:	2 Hampton Road, York Park, Ottery, , 7800
Licence No:			

## Charter

From holders place of business at 2 Hampton Street York Park, Ottery to points within The Republic of South Africa and return.

App. No:	2019-12-1262	App. Type:	Apply for a New Operating Licence
Applicant:	ABDURAHMAN, MOGAMAD YUNUS	Seating Capacity:	13
ld No:	6708205565080	Address:	2 Hampton Road, York Park, Ottery, , 7800
Licence No:			

# Charter

From holders place of business at 2 Hampton Street York Park Ottery to points within The Republic of South Africa and return.

App. No:	2019-12-1263	Арр. Туре:	Apply for a New Operating Licence
Applicant:	ABDURAHMAN, MOGAMAD YUNUS	Seating Capacity:	15
ld No: Licence No:	6708205565080	Address:	2 Hampton Road, York Park, Ottery, , 7800

# Charter

From holders place of business at 2 Hampton Street York Park, Ottery to points within The Republic of South Africa and return.

App. No:	2019-12-1264	App. Type:	Apply for a New Operating Licence
Applicant:	ABDURAHMAN,	Seating Capacity:	13
ld No: Licence No:	MOGAMAD YUNUS 6708205565080	Address:	2 Hampton Road, York Park, Ottery, , 7800

# Charter

From holders place of business at 2 Hampton Street York Park, Ottery to points within The Republic of South Africa and return.

App. No:	2019-12-1268	App. Type:	Apply for a New Operating Licence
Applicant:	Desmore Keith	Seating Capacity:	
ld No:	5404225196087	Address:	66 Beavrehead Lane Sherwood Park Atlantis, 7349

# Licence No:

# Charter

From holders place of business at 66 Beaverhead lane Sherwwod park Atlantis 7349 to points within Western Cape and return.

#### Scholar

The conveyance of learners from their residences in Atlantis to their respective school(s) John Strebel Educare centre and return. Timetable --- Morning 06h00 till 09h00 Afternoon 15h00 till 1800

# Staff

The conveyance of staff or employees from their residences in Atlantis to place(s) of employement at Swartland Investments Pty Ltd, Harry Alexander Cresent Atlantis and return. Timetable --- Evening 21h00

App. No:	2019-12-1286	App. Type:	Apply for a New Operating Licence
Applicant:	Guza Given Gavin	Seating Capacity:	15

Id No: 8601165581080 Add

Address:

13 Dr Andersonstraat Ladismith 6850, 6850

# Licence No:

# Charter

From holders place of business at 13 Dr Andersonstraat Ladismith 6850 to points within Western Cape and return.

App. No:	2019-12-1288	App. Type:	Apply for a New Operating Licence
Applicant:	BOOYSEN, PW	Seating Capacity:	23
ld No:	5806255134087	Address:	7 Service Street, Ladismith Kaap, 6655
Licence No:			

#### Charter

From holders place of business at 13 Dr Andersonstraat Ladismith 6850 to points within Western Cape and return.

App. No:	2019-12-1295	Арр. Туре:	Apply for a New Operating Licence
Applicant:	MDUNYELWA, SIYABONGA ELVIS	Seating Capacity:	15
ld No:	7702185571084	Address:	29434 NO 28, Tulip Street, Du Noon, 7441
Licence No:			

# Charter

From holders place of business at 29434 no 8 tulip street Du noon 7441 to points within Western Cape and return.

App. No:	2019-12-1296	App. Type:	Apply for a New Operating Licence
Applicant:	Coetzee Mario Abraham	Seating Capacity:	4
ld No:	6006125144080	Address:	24 Tennesee Stret Colorado Park Mitchells Plain, 7785

# Licence No:

# Metered Taxi (eHailing)

The provision of metered taxi services using a proprietary software application that enables electronic hailing (ehailing): From licence holders place of business situated at [Address] to places within a radius of 35 kilometers and return. Tarrif --- Flag Fall : R15.00, Rate per kilometer : R13.00, Waiting time per hour : R60.00

App. No: Applicant:	2019-12-1297 WENTZEL, MICHELLE PRELENE	App. Type: Seating Capacity:	Apply for a New Operating Licence 65
ld No:	6909290176086	Address:	HOPLEYLAAN 6 Robertson, ROBERTSON, 6705

#### Licence No:

#### Charter

From holders place of business at 6 Hopley Avenue Robertson to points within The Republic of South Africa and return.

# **Contracted - WCED**

WCED Contract 25702 awarded on Route T576 permitting the transportation of 250 learners over a distance of 50 km from Corner of Long and Kantoor Street Mc Gregor to Robertson and return. This will apply from 2020/03/31 to the 2020/06/12.

#### Scholar

The conveyance of learners from their residences in Robertson to their respective school(s) Langeberg Sekondere Skool in Robertson and return. Timetable --- Morning: 06H00 - 08H00 - 12H00 - 16H30

## Staff

The conveyance of staff or employees from their residences in Robertson to place(s) of employement at Saratoga Fruit Estate in Robertson, Saratoga Berry Estate in Robertson and Robertson Winery in Robertson, [Address] and return. Timetable --- (Saratoga Fruit & Berry Estate) Morning: 05H45 - 07H30 Afternoon: 16H20 - 18H00 / (Robertson Winery) Morning: 06H30 - 07H00 & 07H10 - 07H50 Afternoon: 16H30 - 17H00 & 17H30 - 18H00

App. No:	2019-12-1311	App. Type:	Apply for a New Operating Licence
Applicant:	JANSE ILIAS	Seating Capacity:	15
ld No:	5603235220080	Address:	Estate, P.0. BOX 7532 SANLANHOF, p o box 7532, Sanlanhof, 7532

## Licence No:

#### Charter

From holders place of business at M23, Bottelary Road, Kuilsriver to points within The Republic of South Africa and return.

#### Staff

The conveyance of staff or employees from their residences in Kraaifontein and Kuilsriver to place(s) of employement at kaapzicht, M23, Bottelary Road, Kuilsriver and return. Timetable --- morning:05h30 to 06h30, evening :18h00 to 19h00, weekends owner uses it for private busines transporting workers

App. No:	2019-12-1322	Арр. Туре:	Apply for a New Operating Licence
Applicant:	ABS CALL A TAXI AND DAY TOURS	Seating Capacity:	6
ld No:	201537908607	Address:	9 Neptunis Street Toekomsrus Oudtshoorn, 6625

#### Licence No:

#### Charter

From holders place of business at 9 Neptunis Street, Toekomsrus, Oudtshoorn to points within The Republic of South Africa and return.

App. No: Applicant:	2019-12-1338 STEENKAMP	App. Type: Seating Capacity:	Apply for a New Operating Licence
	JOHANNES		
ld No:	6608075056089	Address:	39 CARRICK STREET HIGHBURY , 7580

#### Licence No:

## Charter

From holders place of business at 39 Carrick Street, Highbury Park, Kuilsriver to points within The Republic of South Africa and return.

App. No: Applicant:	2019-12-1340 PONNIE TRANSPORT	App. Type: Seating Capacity:	Apply for a New Operating Licence 13
ld No:	201738645807	Address:	16 FISANT STREET, BROADLANDS PARK, STRAND, 7140

# Licence No:

## Scholar

The conveyance of learners from their residences in Broadlands Park, Rusthof, Gordons bay, Helder Park, Gatrow to their respective school(s) Strand Moslem Primary and Dr G.J. Joubert Primary School and return. Timetable --- Morning:06h30 to 07h45, Afternoon:12h00 to 15h30

App. No:	2019-12-1342	Арр. Туре:	Apply for a New Operating Licence
Applicant:	BONGELI JEAMPY J	Seating Capacity:	4

#### Id No: CTR00331207 Address:

23 Watford Close, Rondevlei Park, Mitchell's Plain, 7785

## Licence No:

# Metered Taxi (eHailing)

The provision of metered taxi services using a proprietary software application that enables electronic hailing (ehailing): From licence holders place of business situated at 23 Waterford Close, Rondevlei park, Mitchell's Plain to places within a radius of 35 kilometers and return. Tarrif --- Flag Fall : R15.00, Rate per kilometer : R13.00, Waiting time per hour : R60.00

App. No: Applicant:	2019-12-1422 MODIPA, RENE CARMEN	App. Type: Seating Capacity:	Apply to Amend an Operating Licence 15
ld No:	8110020086087	Address:	32 SHAWS AVENUEBERGSIGCALEDON, 7230

Licence No: 502755

#### Charter

From holders place of business at 32 Shawns Avenue, Bergsig to points within The Republic of South Africa and return.

## Local Minibus Taxi

911 - CALEDON - BERGSIG / VLEI VIEW - Vanaf Taxi Staanplek te Cathcartstraat Caledon, regs in Cathcartstraat tot in Donkinstraat, regs in Pleinstraat tot R316, regs in Heemraadstraat tot die Woongebied van Bregsig en Vlei View en terug oor dieselfde roete.

913 - CALEDON - MIDDLETON - Vanaf Taxi Staanplek te Meulstraat, Caledon, regs in Hoopstraat, regs in N2, lanks N2 tot by Middleton afrit, regs in Kerk- en Vleistraat, links in Berg- en Hoogstraat tot in die Woongebied van Middleton en terug oor dieselfde roete.

954 - CALEDON - BERGSIG - From Taxi Rank in Cathcart Street Caledon, right into Plein Street to Taxi Rank to Bregsig and return along the same route.

App. No:	2020-01-0505	App. Type:	Apply for a New Operating Licence
Applicant:	ELAINE MITCHELL	Seating Capacity:	7
ld No:	6412170180088	Address:	14 NACKERDIEN STREET WITTEKLIP VREDENBURG, 7380

## Licence No:

#### Scholar

The conveyance of learners from their residences in Vredenburg to their respective school(s) Eden Primary School and Masiphathisane Primary School and return. Timetable --- Mornings: 07h00 - 07h45, Afternoons: 12h30 - 14h45

App. No:	2020-01-0669	Арр. Туре:	Apply for a New Operating Licence
Applicant:	W.C.L. TRADING CC	Seating Capacity:	6
ld No:	200007340823	Address:	P O Box 357, Woodstock, 7915
Licence No:			

#### Charter

From holders place of business at 1 Plein Street, Woodstock, 7925 to points within The Republic of South Africa and return.

App. No:	2020-01-0672	Арр. Туре:	Apply for a New Operating Licence
Applicant:	W.C.L. TRADING CC	Seating Capacity:	6
ld No:	200007340823	Address:	P O Box 357, Woodstock, 7915
Licence No:			

#### Charter

From holders place of business at 1 Plein Street, Woodstock, 7925 to points within The Republic of South Africa and return.

App. No:	2020-01-0673	Арр. Туре:	Apply for a New Operating Licence
Applicant:	W.C.L. TRADING CC	Seating Capacity:	6
ld No:	200007340823	Address:	P O Box 357, Woodstock, 7915
Licence No:			

#### Charter

From holders place of business at 1 Plein Street, Woodstock, 7925 to points within The Republic of South Africa and return.

App. No:	2020-01-0675	Арр. Туре:	Apply for a New Operating Licence
Applicant:	W.C.L. TRADING CC	Seating Capacity:	6
ld No:	200007340823	Address:	P O Box 357, Woodstock, 7915
Licence No:			

# Charter

From holders place of business at 1 Plein Street, Woodstock, 7925 to points within The Republic of South Africa and return.

App. No:	2020-01-0678	App. Type:	Apply for a New Operating Licence
Applicant:	W.C.L. TRADING CC	Seating Capacity:	6
ld No:	200007340823	Address:	P O Box 357, Woodstock, 7915
Licence No:			

# Charter

From holders place of business at 1 Plein Street, Woodstock, 7925 to points within The Republic of South Africa and return.

App. No:	2020-01-0679	Арр. Туре:	Apply for a New Operating Licence
Applicant:	W.C.L. TRADING CC	Seating Capacity:	6
ld No:	200007340823	Address:	P O Box 357, Woodstock, 7915
Licence No:			

#### Charter

From holders place of business at 1 Plein Street, Woodstock, 7925 to points within The Republic of South Africa and return.

App. No:	2020-01-0680	App. Type:	Apply for a New Operating Licence
Applicant:	W.C.L. TRADING CC	Seating Capacity:	6
ld No: Licence No:	200007340823	Address:	P O Box 357, Woodstock, 7915

# Charter

From holders place of business at 1 Plein Street, Woodstock, 7925 to points within The Republic of South Africa and return.

App. No:	2020-01-0681	App. Type:	Apply for a New Operating Licence
Applicant:	W.C.L. TRADING CC	Seating Capacity:	6
ld No:	200007340823	Address:	P O Box 357, Woodstock, 7915
Licence No:			

#### Charter

From holders place of business at 1 Plein Street, Woodstock, 7925 to points within The Republic of South Africa and return.

App. No:	2020-01-0698	Арр. Туре:	Apply for a New Operating Licence
Applicant:	W.C.L. TRADING CC	Seating Capacity:	6
ld No:	200007340823	Address:	P O Box 357, Woodstock, 7915

# Licence No:

#### Charter

From holders place of business at 1 Plein Street, Woodstock, 7925 to points within The Republic of South Africa and return.

App. No:	2020-01-0702	Арр. Туре:	Apply for a New Operating Licence
Applicant:	W.C.L. TRADING CC	Seating Capacity:	6
ld No:	200007340823	Address:	P O Box 357, Woodstock, 7915
Licence No:			

# Charter

From holders place of business at 1 Plein Street, Woodstock, 7925 to points within The Republic of South Africa and return.

App. No: Applicant:	2020-01-0807 KLAAS, MNCEDISI THEOPHILUS	App. Type: Seating Capacity:	Apply for a New Operating Licence 15
ld No:	5409225768082	Address:	37828 Gotha Street, Harare, Khayelitsha, 7784

## Licence No:

## Local Minibus Taxi

131 - KHAYELITSHA - CLAREMONT - From Taxi Rank at Khayelitsha, left into Lansdowne Road, along Lansdowne Road, right into Jan Smuts Drive, left into Turfhall Road, right into Prince Arthur Road, left into Lansdowne Road which becomes Stanhope Road, right into Station Road to Taxi Rank at Claremont Railway Station and return along the same route.

18 - WYNBERG - KHAYELITSHA - From Taxi Rank at Station Road Wynberg, up Church Street, right into Egham Road, right into Wetton Road, proceed along Wetton Road to Wetton Circle, along Lansdowne Road to Site C, left into Site C, back into Lansdowne Road, right into Site B Khayelitsha, Town 11, Maccasa Khayelitsha and return along the same route.

7 - KHAYELITSHA - WYNBERG - From Site C Khayelitsha via Lansdowne Road, into Wetton Road, left into Moron Road to Taxi Rank at Wynberg Railway Station and return as follows: into church Street, right into Egham Road, right into Wetton Road, into Lansdowne Road to Site C Khayelitsha.

E79 - KUWAIT - HARARE - From Taxi Rank in Site C Kuwait, left into Solomon Tshuku Street, left into Maphongwana Ave, right into Lansdowne Road, into Luzuko and Driftsand, into Old Faure Road, back into Lansdowne Road, right into Mew Way, left into Pama Road, right into Kusana Road, right into Makabeni Road, left into Spine Road, left into Ntlazane Road, right into Steve Biko Road, left into Bukwayo Road, right into Ncumo Road, right into Funza Street, into Kuyasa, into Walter Sisulu Road, into Makaya Oscar Mpetha, into Tambo Road, into Batandwa Ndondo Road to Harare and return along the same route.

E80 - KUWAIT - MAKAZA - From Taxi Rank in Site C Kuwait, left into Solomon Tshuku Street, left into Maphongwana Ave, right into Lansdowne Road, into Luzuko and Driftsand, into Old Faure Road, back into Lansdowne Road, right into Mew Way, left into Pama Road, right into Kusana Road, right into Makabeni Road, left into Spine Road, into Lwandle Drive, into Albertina Sisulu, into Mongezi Road, into Lawulo, right into Lansdowne Road, right into Lindela Road to Makaza and return along the same route.

E81 - KUWAIT - MACASSAR - From Taxi Rank in Site C Kuwait, right into Solomon Tshuku Street, left into Lansdowne Road, right into Mew Way, left into Pama Road, left into Bonga Drive (M45), into Sulani Drive, into Nyathi Ave, into Lansdowne Road, right into Fukutha Road, into Cekecha Road to Macassar and return along the same route.

J6 - KHAYELITSHA - FISH HOEK - From Site C taxi rank, turn left into Lansdowne Road, rught into Steve Biko Road, left to Swartklip Road, right to Baden Powell Drive around Traffic Circle at Prince George Drive, into Royal Road, into Beach Road into Atlantic Road Muizenberg, left into Main Road to Fish Hoek Main Road, left into Surray, into Beach Road, left into taxi rank at Fish Hoek Station and return from taxi rank Fish Hoek Station, right into Station Road and right into Main Road to Khayelitsha transversing the same route on the return journey subject to the following condition: no picking up of passengers after leaving the taxi rank on the forward and return journey and no ranking.

# Long Distance (Unscheduled)

O61 - KHAYELITSHA - MDANTSANE - FROM KHAYELITSHA LEFT INTO MEW WAY, RIGHT ONTO N2, PAST SOMERSET WEST, GRABOUW, CALEDON, SWELLENDAM, RIVERSDALE, GEORGE, KNYSNA, HUMANSDORP, PORT ELIZABETH, GRAHAMSTOWN TO FISH RIVER NEAR PEDDIE AND RAY, TO KING WILLIAMS TOWN MDANTSANE AND RETURN THE SAME ROUTE.

064 - KHAYELITSHA - EAST LONDON - FROM KHAYELITSHA LEFT INTO MEW WAY, RIGHT ONTO N2, PAST SOMERSET WEST, GRABOUW, CALEDON, SWELLENDAM, RIVERSDALE, GEORGE, KNYSNA, HUMANSDORP, PORT ELIZABETH, GRAHAMSTOWN, FORT BEAUFORT, ALICE, KING WILLIAMS TOWN, MDANTSANE TO EAST LONDON AND RETURN THE SAME ROUTE.

S61 - KHAYELITSHA - TSOLO - From Khayelitsha, left into Lansdowne Road, left into Mew Way, left onto N2 off-ramp to the R300, onto N1 to Beaufort West into Donkin Street, right into Voortrekker Road into R61 to Aberdeen, left onto R57 to Graaf Reinet left onto N10 to Middelburg, left onto R58 to Steynburg, Molteno, Dordrecht, Elliot, Indwe, Maclear, Tsolo and return along the same route.

S74 - KHAYELITSHA - TELLE BRIDGE - From Khayelitsha, left into Lansdowne Road, left into Mew Way, left onto N2 off-ramp to the R300, onto the N1 proceed along the N1 to Beaufort West, Three Sisters, Richmond, Hanover, Colesburg, Venterstad, Burgersdorp, Aliwal North, Lady Grey, right onto R393 to Sterkspruit, Palmiet at Telle Bridge and return.

S75 - KHAYELITSHA - UMTATA - FROM KHAYELITSHA, LEFT INTO LANSDOWNE ROAD, LEFT INTO MEW WAY, LEFT ONTO N2 OFF-RAMP TO THE R300, ONTO N1 TO BEAUFORT WEST INTO DONKIN STREET, RIGHT INTO VOORTREKKER ROAD INTO R61 ALONG R61 TO ABERDEEN, LEFT ONTO R57 TO GRAAF REINET THEN ALONG THE R61 TO QUEENSTOWN, COFIMVABA, ENGCOBO STRAIGHT TO UMTATA AND RETURN.

App. No:	2020-01-0809	App. Type:	Apply to Amend an Operating Licence
Applicant:	FUDUMELE BAQEKILE ALBIOH	Seating Capacity:	15
ld No:	6306125809082	Address:	32886 MAKHAZA, KHAYELITSHA, 7784
Licence No:	1848679		

# Local Minibus Taxi

131 - KHAYELITSHA - CLAREMONT - From Taxi Rank at Khayelitsha, left into Lansdowne Road, along Lansdowne Road, right into Jan Smuts Drive, left into Turfhall Road, right into Prince Arthur Road, left into Lansdowne Road which becomes Stanhope Road, right into Station Road to Taxi Rank at Claremont Railway Station and return along the same route.

7 - KHAYELITSHA - WYNBERG - From Site C Khayelitsha via Lansdowne Road, into Wetton Road, left into Moron Road to Taxi Rank at Wynberg Railway Station and return as follows: into church Street, right into Egham Road, right into Wetton Road, into Lansdowne Road to Site C Khayelitsha.

E79 - KUWAIT - HARARE - From Taxi Rank in Site C Kuwait, left into Solomon Tshuku Street, left into Maphongwana Ave, right into Lansdowne Road, into Luzuko and Driftsand, into Old Faure Road, back into Lansdowne Road, right into Mew Way, left into Pama Road, right into Kusana Road, right into Makabeni Road, left into Spine Road, left into Ntlazane Road, right into Steve Biko Road, left into Bukwayo Road, right into Ncumo Road, right into Funza Street, into Kuyasa, into Walter Sisulu Road, into Makaya Oscar Mpetha, into Tambo Road, into Batandwa Ndondo Road to Harare and return along the same route.

E80 - KUWAIT - MAKAZA - From Taxi Rank in Site C Kuwait, left into Solomon Tshuku Street, left into Maphongwana Ave, right into Lansdowne Road, into Luzuko and Driftsand, into Old Faure Road, back into Lansdowne Road, right into Mew Way, left into Pama Road, right into Kusana Road, right into Makabeni Road, left into Spine Road, into Lwandle Drive, into Albertina Sisulu, into Mongezi Road, into Lawulo, right into Lansdowne Road, into Luzuko and return along the same route.

E81 - KUWAIT - MACASSAR - From Taxi Rank in Site C Kuwait, right into Solomon Tshuku Street, left into Lansdowne Road, right into Mew Way, left into Pama Road, left into Bonga Drive (M45), into Sulani Drive, into Nyathi Ave, into Lansdowne Road, right into Fukutha Road, into Cekecha Road to Macassar and return along the same route.

J6 - KHAYELITSHA - FISH HOEK - From Site C taxi rank, turn left into Lansdowne Road, rught into Steve Biko Road, left to Swartklip Road, right to Baden Powell Drive around Traffic Circle at Prince George Drive, into Royal Road, into Beach Road into Atlantic Road Muizenberg, left into Main Road to Fish Hoek Main Road, left into Surray, into Beach Road, left into taxi rank at Fish Hoek Station and return from taxi rank Fish Hoek Station, right into Station Road and right into Main Road to Khayelitsha transversing the same route on the return journey subject to the following condition: no picking up of passengers after leaving the taxi rank on the forward and return journey and no ranking.

X56 - KHAYELITSHA - FISH HOEK VIA BLUEROUTE MALL - From Site C Transport Interchange situated in Khayelitsha, turn left into Govan Mbeki Road, right into Steve Biko Road, left to Swartklip Road, right to Baden Powell Drive around traffic circle at Prince George Drive, into Royal Road, into Beach Road, into Atlantic Road Muizenberg, right into Main Road, left into Steenberg Road, left onto Simon Van Der Stel (M3), left into Tokai offramp, right into Tokai Road to Embayment in Tokai Road, right into Main Road to Fish Hoek Main Road, left into Beach Road, left into Taxi Rank at Fish Hoek Station and return from Taxi Rank Fish Hoek Station, right into Station Road and right into Main Road

Y85 - KHAYELITSHA SITE C - WYNBERG VIA PLANTATION ROAD - From Taxi Rank in Khayelitsha Site C off Soloman Tshuku Avenue, left into Jeff Masemole Road, left intoMew Way, left onto N2 Freeway, left onto R300 Freeway, right into Jakes Gerwel Drive, left into GovanMbeki Road, into Wetton Road, left into Plantation Road, left into Ferness Road, left into Ottery Road,right into Rosmead Avenue, left into Wetton Road, left into Morom Road to Taxi Rank at Wynberg Stationand return along Wetton Road to Govan Mbeki Road, right into Duinefontein Road, left into Jakes GerwelDrive, left into R300 Cape Flats Freeway, right onto N2 Freeway, left onto Mew Way off-ramp, right intoMew Way, right into Jeff Masemola Road, right into Solomon Tshuka Avenue to Taxi Rank in Site CKhayelitsha.

#### Long Distance (Unscheduled)

C38 - KHAYELITSHA - QUEENSTOWN - From the Taxi Rank at the Trek Garage in Lansdowne Road Khayelitsha, left into Mew Way, left onto R300, onto N1, along N1 to Beaufort West, into Donkin Street, right into Voortrekker Street, into R61, along R61 to Aberdeen, left onto R57 to Graaff Reinet, then along the R61 to Queenstown, right into Robertson Road, right into Calderwood Street to Taxi Rank in Calderwood Street Queenstown and return along the same route.

E20 - KHAYELITSHA - TSOLO - From Taxi Rank at The Trek Garage Khayelitsha, into Lansdowne Road, left into Mew Way, left onto N2, along N2, left onto R300 towards N1, onto N1, along N1 to Richmond, right onto R398, along R398 to Middelburg, onto R56, along R56 to Indwe, right onto R396, along R396 to Taxi Rank at Tsolo and return along the same route.

E9 - KHAYELITSHA - EAST LONDON - From Taxi Rank at The Trek Garage in Khayelitsha, into Lansdowne Road, left into Mew Way, right onto N2, along N2 to King Williamstown, along N2 to the Amalinda off-ramp inEast London, proceed along the off-ramp to the Stop Street, turn right into Voortrekker Road and proceed along Voortrekker Road which becomes Amalinda Main Road to the Frere Hospital, turn right into Lennox Road and proceed to the 4 Way stop at the Oriental Plaza, proceed along Milner Road to the Stop Street, turn right into St. John's Road to the robot, then turn left into Nort West Express Way, proceed along North West Express Way which becomes Buffalo Street, turn into East London taxi City rank and return along the same route.

E97 - KHAYELITSHA - MDANTSANE - From Taxi Rank at The Trek Garage in Khayelitsha, into Lansdowne Road, left into Mew Way, right onto N2, along N2 to Port Elizabeth, into R72, along R72 to Taxi Rank in Mdantsane and return along the same route subject to the condition that on the forward journey no passengers are picked -up after leaving Khayelitsha and on the return journey no passengers are dropped-off before reaching Khayelitsha.

E98 - KHAYELITSHA - UMTATA - From the Taxi Rank at the Trek Garage in Lansdowne Road Khayelitsha, left into Mew Way, left onto R300, onto N1, along N1 to Beaufort West, into Donkin Street, right into Voortrekker Street, into R61, along R61 to Aberdeen, left onto R57 to Graaff Reinet, then along the R61 to Queenstown, right into Robertson Road, right into Calderwood Street to Taxi Rank in Calderwood Street Queenstown, into R61 to Taxi Rank in Umtata and return along the same route.

E99 - KHAYELITSHA - MDANTSANE - From the Trek Garage in Lansdowne Road Khayelitsha, left into Mew Way, left onto N2, left onto R300, onto N1, along N1 to Beaufort West, right into R61, along R61 towards Graaff Reinette, turn right to Port Elizabeth, through Jansenville, Somerset East, Adelaide, Fort Beaufort, Madala, Alice, King Williams Town to Mdantsane and return along the same route subject to the condition that on the forward journey no passengers are picked -up after leaving Khayelitsha and on the return journey no passengers are dropped-off before reaching Khayelitsha.

F55 - KHAYELITSHA - KING WILLIAMSTOWN - From Taxi Rank at The Trek Garage in Khayelitsha, into Lansdowne Road, left into Mew Way, right onto N2, along N2 to King Williamstown and return along the same route.

F61 - KHAYELITSHA - TELLE BRIDGE - From Taxi Rank at Trek Garage in Lansdowne Road Khayelitsha, left into Mew Way, left onto N2, along N2 to R300, onto R300 to N1, onto N1 to to Colesberg, right onto R58 to Lady Grey, right onto R393 to Sterkspruit onto Palmiet at Telle Bridge and return along the same route.

L79 - KHAYELITSHA - LADY FRERE - From taxi rank at the Trek Garage in Lansdowne Road, Khayelitsha, left into Mew Way, left onto R300, onto N1 along N1 to Beaufort West into Donkin Street, right into Voortrekker Street, into R61, along R61 to Aberdeen, left onto R57 to Graaf Reinet, then along the R61 to queenstown straight to Lady Frere and return.

L80 - KHAYELITSHA - WILLOWVALE - FROM TAXI RANK AT THE TREK GARAGE IN LANSDOWNE ROAD KHAYELITSHA, LEFT INTO MEW WAY, LEFT ONTO R300, ONTO N1 ALONG N1 TO BEAUFORT WEST, INTO DONKIN STREET, RIGHT INTO VOORTREKKER STREET, INTO R61, ALONG R61 TO ABERDEEN, LEFT ONTO R57 TO GRAAFF REINET, THEN ALONG THE R61 TO QUEENSTOWN, COFIMVABA, TSOMO, NGQAMAKHWE, BUTTERWORTH, IDUTYWA STRAIGHT TO WILLOWVALE AND RETURN.

M51 - KHAYELITSHA - MATATIELE - FROM TAXI RANK AT THE TREK GARAGE IN LANSDOWNE ROAD KHAYELITSHA, LEFT INTO MEW-WAY, LEFT ONTO R300, ONTO N1 ALONF N1 TO BEAUFORT WEST, INTO DONKIN STREET, RIGHT INTO VOORTREKKER STREET, INTO R61 TO ABERDEEN, LEFT ONTO R57 TO GRAAF REINET, LEFT ONTO N10 TO MIDDELBURG, LEFT ONTO R58 TO STEYNSBURG, MOLTENO, DORDRECHT, ELLIOT, INDWE, MACLAER, MOUNT FLETCHER STRAIGHT TO MATATIELE AND RETURN THE SAME ROUTE.

060 - KHAYELITSHA - MDANTSANE - FROM KHAYELITSHA LEFT INTO MEW WAY, LEFT ONTO R300, RIGHT ONTO N1 ALONG N1 TO BEAUFORT WEST RIGHT ONTO R61 TO ABERDEEN, RIGHT ONTO R63 TO KEISKAMMAHOEK, PROCEED ALONG R352 TO TANDALA, LEFT ONTO N2 TO KING WILLIAMS TOWN, RIGHT INTO WELLINGTON STREET TO TAXI RANK IN KING WILLIAMS TOWN, MDANTSANE AND RETURN THE SAME ROUTE.

S37 - KHAYELITSHA - EAST LONDON - FROM KHAYELITSHA, LEFT INTO LANSDOWNE ROAD, LEFT INTO MEW WAY, LEFT ONTO N2 OFF-RAMP TO THE R300, ONTO THE N1 PROCEED ALONG THE N1 TO BEAUFORT WEST, RIGHT INTO R61 TOWARDS GRAAF REINET, PEARSTON THROUGH JANSENVILLE, SOMERSET EAST, ADELAIDE, ALICE, FORT BEAUFORT, MADALA, KING WILLIAMS TOWN, BISHO, MDANTSANE, EAST LONDON AND RETURN ALONG THE SAME ROUTE.

App. No:	2020-01-0837	Арр. Туре:	Apply for a New Operating Licence
Applicant:	Nsanzimana Nazaire	Seating Capacity:	5
ld No:	CTRRWA0250508	Address:	20 Albow Road, 7405
Licence No:			

# Metered Taxi (eHailing)

The provision of metered taxi services using a proprietary software application that enables electronic hailing (ehailing): From licence holders place of business situated at [Address] to places within a radius of 35 kilometers and return. Tarrif --- Flag Fall : R15.00, Rate per kilometer : R13.00, Waiting time per hour : R60.00

App. No: Applicant:	2020-01-1058 NTSULUMBANA, MZWANDILE AFRICA	App. Type: Seating Capacity:	Apply for a New Operating Licence 15
ld No:	6610135667087	Address:	MIKA STRAAT 35 Ongegund Vredenburg, 35 ONGEGUND, VREDENBURG, 7380

Licence No:

#### Local Minibus Taxi

925 - VREDENBURG - MALMESBURY - Vanaf Taxi Staanplek te Jakob Sadiestraat Vredenburg, links in Stephenstraat, links in Saldanhaweg, regs in Hoofweg tot by R45 na Hopefield, verder op R45 tot by N7 aansluiting, op N7 tot by Malmesbury en terug oor dieselfde roete.

928 - VREDENBURG - ONGEGUND - Vanaf Taxi Staanplek te Jakob Sadiestraat Vredenburg, links in Saldanhaweg, links in Kootjieskloofstraat na Louwville, regs in Bregsigstraat, links in Houtkapperstraat, links in Vinkstraat, tot by Selfbou Skema Woon-gebied in Petrus Meyer Rylaan, links in Koojieskloofstraat, regs in Suikerboslaan tot by Spoornet Woonbuurt, regs in Petuniastraat tot by Namakwa Sands Woonbuurt, in Lupinestraat, terug in Petuniasttraat, regs in Erikaweg, regs in Anamonestraat, regs in R45, regs na Ongegund Woongebied en terug oor dieselfde roete.

078 - VREDENBURG - MOSSGAS - VANAF GEMEENSKAPSAAL TE LOUWVILLE, REGS IN MOCLONDSTRAAT, REGS IN SUIKERBOSLAAN, LINKS IN ANEMONESTRAAT, REGS IN R45 TOT BY SPOORNET HOOFKWARTIERE, REGS NA PORTNET HOOFKWARTIERE REGS NA DUFERCO TOT BY MOSSGASPROJEK EN TERUG OOR DIESELFDE ROETE.

#### Long Distance (Unscheduled)

J41 - VREDENBURG - ENGCOBO - Vanaf die taxi staanplek te Vredenburg in Stephanstraat, regs in Markstraat tot in die Hoofweg tot by die R27 kruising, oor die R27 kruising na Langebaanweg, oor Hopefield na Moorreesburg, Riebeeck Wes, Tulbagh, Ceres, Laingsburg, Leeu Gamka, Aberdeen, Graaff-Reinet, Cradocfk, Tarkastad, Queenstown, Cofimvaba na Engocobo taxi rank en terug oor dieselfde roete.

J42 - VREDENBURG - MOUNT FLETCHER - Vanaf die taxi staanplek te Vredenburg in Stephanstraat, regs in Markstraat tot in die Hoofweg tot by die R27 kruising, oor die R27 kruising, na Langebaanweg, oor Hopefield, na Moorreesburg, Riebeeck Wes, Tulbagh, Ceres, Laingsburg, Leeu-Gamka, Aberdeen, Graaff-Reinet, Middelburg, Steynsburg, Molteno, Dordrecht, Inwe, Elliotsdale, Ugie, Maclear na Mount Fletcher taxi rank en terug.

O79 - VREDENBURG - PORT ELIZABETH - VANAF VREDENBURG NA LANGEBAANWEG, HOPEFIELD, MALMESBURY, PAARL, SWELLENDAM, RIVIERSONDEREND, ALBERTINIA, MOSSELBAAI, GEORGE, KNYSNA, PLETTENBERGBAAI, HUMANSDORP, PORT ELIZABETH EN TERUG OP DIESELFDE ROETE.

App. No:	2020-01-1078	Арр. Туре:	Apply for a New Operating Licence
Applicant:	DYANTYI, VA	Seating Capacity:	15
ld No:	7401046179084	Address:	13 Camden Way, Dennemere, Blackheath, 7580

#### Licence No:

# Local Minibus Taxi

611 - KHAYELITSHA - SOMERSET WEST - From The Taxi Rank in Khayelitsha, left into Baden Powell Drive, along Baden Powell Drive, right onto N2, along N2, left into Victoria Road Somerset West, right into Andries Pretoruis Street to Taxi Rank at O K Bazaars in Somerset West and return along the same route subject to the following conditions: no passengers are loaded at Somerset West and that no ranking takes place in Somerset West.

D98 - KHAYELITSHA - GRABOUW - From Taxi Rank in Site C Khayelitsha, into Hoza Street, left into Lansdowne Road Ext, left into Baden Powell Drive, right onto N2, along N2, left into Ou Kaapse Road Grabouw, into Main Road to Taxi Rank at the Plain Grabouw and return along the same route subject to the condition that no passengers are picked up after leaving Khayelitsh on the forward journey and on the return journey no passengers are dropped off before reaching Khayelitsha.

E79 - KUWAIT - HARARE - From Taxi Rank in Site C Kuwait, left into Solomon Tshuku Street, left into Maphongwana Ave, right into Lansdowne Road, into Luzuko and Driftsand, into Old Faure Road, back into Lansdowne Road, right into Mew Way, left into Pama Road, right into Kusana Road, right into Makabeni Road, left into Spine Road, left into Ntlazane Road, right into Steve Biko Road, left into Bukwayo Road, right into Ncumo Road, right into Funza Street, into Kuyasa, into Walter Sisulu Road, into Makaya Oscar Mpetha, into Tambo Road, into Batandwa Ndondo Road to Harare and return along the same route.

E80 - KUWAIT - MAKAZA - From Taxi Rank in Site C Kuwait, left into Solomon Tshuku Street, left into Maphongwana Ave, right into Lansdowne Road, into Luzuko and Driftsand, into Old Faure Road, back into Lansdowne Road, right into Mew Way, left into Pama Road, right into Kusana Road, right into Makabeni Road, left into Spine Road, into Lwandle Drive, into Albertina Sisulu, into Mongezi Road, into Lawulo, right into Lansdowne Road, right into Lindela Road to Makaza and return along the same route.

E81 - KUWAIT - MACASSAR - From Taxi Rank in Site C Kuwait, right into Solomon Tshuku Street, left into Lansdowne Road, right into Mew Way, left into Pama Road, left into Bonga Drive (M45), into Sulani Drive, into Nyathi Ave, into Lansdowne Road, right into Fukutha Road, into Cekecha Road to Macassar and return along the same route.

P26 - KHAYELITSHA - STELLENBOSCH - FROM KHAYELITSHA TAXI RANK INTO BADEN POWEL DRIVE ALONG BADEN POWELL DRIVE RIGHT ONTO ANNADALE ROAD LEFT ONTO BOULEVARD ROAD R44 ALONG BOULEVARD R44 RIGHT INTO DORP STREET ALONG DORP STREET TO TAXI RANK IN STELLENBOSCH AND RETURN ALONG THE SAME ROUTE.

P27 - KHAYELITSHA - STELLENBOSCH - FROM KHAYELITSHA TAXI RANK LEFT INTO BADEN POWELL DRIVE ALONG BADEN POWELL RIGHT INTO ADAMS TAS ROAD ALONG ADAM TAS ROAD RIGHT INTO DORP STREET TO TAXI RANK IN STELLENBOSCH AND RETURN ALONG THE SAME ROUTE.

R96 - KHAYELITSHA - SOMERSET WEST VIA SOMERSET MALL - FROM KHAYELITSHA MINIBUS TAXI RANK (MAKHAZA) SITUATED ON TH C/O LANSDOWNE ROAD AND TUTU AVENUEM LEFT INTO LANSDOWNE ROAD, LEFT INTO BADEN POWELL ROAD, PROCEED ALONG BADEN POWELL ROAD, RIGHT ONTO THE N2 PROCEED STRAIGHT ALONG THE N2 THEN TURN LEFT ONTO R44 (BROADWAY ROAD) OFF-RAMP RIGHT INTO BROADWAY ROAD, LEFT INTO SOMERSET MALL (DROP OFF ONLY) PROCEED INTO DE BEERS AVENUE, OVER DE BEERS AVENUE STRAIGHT INTO LINK ROAD, RIGHT INTO VICTORIA ROAD PROCEED STRAIGHT ALONG VICTORIA ROAD, RIGHT INTO REITZ STREET, LEFT INTO CHURCH STREET TO SOMERSET WEST PUBLIC TRANSPORT INTERCHANGE (DROP OFF ONLY). SUBJECT TO THE CONDITION THAT NO LOADI OR RANKING TAKES PLACE IN SOMERSET WEST AREA.

S18 - KHAYELITSHA - STELLENBOSCH - From Khayelitsha taxi rank left to Baden Powell Drive, right to Adam Tas road, right to Merriman Street, right to Bird Street into Meul Street, left to Piet Retief Street, right into Vrede Street and left into Koch Street into Van Reed Street, left into R44 and right into Annandale joining Baden Powell Drive then return to Khayelitsha.

# Long Distance (Unscheduled)

536 - KHAYELITSHA - UMTATA - From the Trek Garage in Lansdowne Road Khayelitsha, left into Mew Way, left onto N2, left onto R300, onto N1, along N1 until Beaufort West, right into R61, along R61 until Umtata, R61 becomes Main Road Umtata to Taxi Rank in Main Road Umtata and return along the same route.

537 - KHAYELITSHA - EAST LONDON - From the Trek Garage in Lansdowne Road Khayelitsha, left into Mew Way, left onto N2, left onto R300, onto N1, along N1 until Beaufort West, right into R61, along R61 towards Graaff Reinette, turn right to Port Elizabeth, through Jansenville, Somerset East, Adelaide, Fort Beaufort, Madala, Alice, King Williams Town to East London and return along the same route.

C38 - KHAYELITSHA - QUEENSTOWN - From the Taxi Rank at the Trek Garage in Lansdowne Road Khayelitsha, left into Mew Way, left onto R300, onto N1, along N1 to Beaufort West, into Donkin Street, right into Voortrekker Street, into R61, along R61 to Aberdeen, left onto R57 to Graaff Reinet, then along the R61 to Queenstown, right into Robertson Road, right into Calderwood Street to Taxi Rank in Calderwood Street Queenstown and return along the same route.

E20 - KHAYELITSHA - TSOLO - From Taxi Rank at The Trek Garage Khayelitsha, into Lansdowne Road, left into Mew Way, left onto N2, along N2, left onto R300 towards N1, onto N1, along N1 to Richmond, right onto R398, along R398 to Middelburg, onto R56, along R56 to Indwe, right onto R396, along R396 to Taxi Rank at Tsolo and return along the same route.

E8 - KHAYELITSHA - EAST LONDON - From Taxi Rank at The Trek Garage in Khayelitsha, into Lansdowne Road, left into Mew Way, right onto N2, along N2 to Port Elizabeth, into R72, along R72 to Taxi Rank in East London and return along the same route.

E9 - KHAYELITSHA - EAST LONDON - From Taxi Rank at The Trek Garage in Khayelitsha, into Lansdowne Road, left into Mew Way, right onto N2, along N2 to King Williamstown, along N2 to the Amalinda off-ramp inEast London, proceed along the off-ramp to the Stop Street, turn right into Voortrekker Road and proceed along Voortrekker Road which becomes Amalinda Main Road to the Frere Hospital, turn right into Lennox Road and proceed to the 4 Way stop at the Oriental Plaza, proceed along Milner Road to the Stop Street, turn right into St. John's Road to the robot, then turn left into Nort West Express Way, proceed along North West Express Way which becomes Buffalo Street, turn into East London taxi City rank and return along the same route.

E97 - KHAYELITSHA - MDANTSANE - From Taxi Rank at The Trek Garage in Khayelitsha, into Lansdowne Road, left into Mew Way, right onto N2, along N2 to Port Elizabeth, into R72, along R72 to Taxi Rank in Mdantsane and return along the same route subject to the condition that on the forward journey no passengers are picked -up after leaving Khayelitsha and on the return journey no passengers are dropped-off before reaching Khayelitsha.

E98 - KHAYELITSHA - UMTATA - From the Taxi Rank at the Trek Garage in Lansdowne Road Khayelitsha, left into Mew Way, left onto R300, onto N1, along N1 to Beaufort West, into Donkin Street, right into Voortrekker Street, into R61, along R61 to Aberdeen, left onto R57 to Graaff Reinet, then along the R61 to Queenstown, right into Robertson Road, right into Calderwood Street to Taxi Rank in Calderwood Street Queenstown, into R61 to Taxi Rank in Umtata and return along the same route.

E99 - KHAYELITSHA - MDANTSANE - From the Trek Garage in Lansdowne Road Khayelitsha, left into Mew Way, left onto N2, left onto R300, onto N1, along N1 to Beaufort West, right into R61, along R61 towards Graaff Reinette, turn right to Port Elizabeth, through Jansenville, Somerset East, Adelaide, Fort Beaufort, Madala, Alice, King Williams Town to Mdantsane and return along the same route subject to the condition that on the forward journey no passengers are picked -up after leaving Khayelitsha and on the return journey no passengers are dropped-off before reaching Khayelitsha.

F44 - KHAYELITSHA - IDUTYWA - From Taxi Rank at Trek Garage in Lansdowne Road Khayelitsha, left into Mew Way, left onto N2, along N2 to R300, onto R300 to N1, onto N1 to Worcester, right onto R60 through Robertson and Ashton, right to Swellendam, left onto N2, along N2 to Colchester, right into R72 to East London, left onto N2 to Idutywa and return along the same route.

F55 - KHAYELITSHA - KING WILLIAMSTOWN - From Taxi Rank at The Trek Garage in Khayelitsha, into Lansdowne Road, left into Mew Way, right onto N2, along N2 to King Williamstown and return along the same route.

F61 - KHAYELITSHA - TELLE BRIDGE - From Taxi Rank at Trek Garage in Lansdowne Road Khayelitsha, left into Mew Way, left onto N2, along N2 to R300, onto R300 to N1, onto N1 to to Colesberg, right onto R58 to Lady Grey, right onto R393 to Sterkspruit onto Palmiet at Telle Bridge and return along the same route.

L79 - KHAYELITSHA - LADY FRERE - From taxi rank at the Trek Garage in Lansdowne Road, Khayelitsha, left into Mew Way, left onto R300, onto N1 along N1 to Beaufort West into Donkin Street, right into Voortrekker Street, into R61, along R61 to Aberdeen, left onto R57 to Graaf Reinet, then along the R61 to queenstown straight to Lady Frere and return.

www.westerncape.gov.za

This gazette is also available free online at www.gpwonline.co.za

L80 - KHAYELITSHA - WILLOWVALE - FROM TAXI RANK AT THE TREK GARAGE IN LANSDOWNE ROAD KHAYELITSHA, LEFT INTO MEW WAY, LEFT ONTO R300, ONTO N1 ALONG N1 TO BEAUFORT WEST, INTO DONKIN STREET, RIGHT INTO VOORTREKKER STREET, INTO R61, ALONG R61 TO ABERDEEN, LEFT ONTO R57 TO GRAAFF REINET, THEN ALONG THE R61 TO QUEENSTOWN, COFIMVABA, TSOMO, NGQAMAKHWE, BUTTERWORTH, IDUTYWA STRAIGHT TO WILLOWVALE AND RETURN.

M38 - KHAYELITSHA - UMTATA - FROM KHAYELITSHA TO UMTATA VIA PAARL, WORCESTER, TOUWSRIVER, LEEU GAMKA, BEAUFORT WEST, ABERDEEN, GRAAFF REINET, CRADOCK, TARKASTAD, QUEENSTOWN AND RETURN SUBJECT TO THE CONDITION THAT NO PERSONS MAY BE PICKED UP ON THE FORWARD JOURNEY AFTER LEAVING KHAYELITSHA AND ON THE RETURN JOURNEY NO PASSENGERS MAY BE PICKED UP AFTER LEAVING UMTATA AND NOT BE SET DOWN BEFORE REACHING KHAYELITSHA.

M39 - KHAYELITSHA - EAST LONDON - FROM KHAYELITSHA VIA SOMERSET WEST, SWELLENDAM, RIVERSDALE, GEORGE, KNYSNA, HUMANSDORP, PORT ELIZABETH, GRAHAMSTOWN, PEDDIE, KING WILLIAMS TOWN TO EAST LONDON AND RETURN SUBJECT TO THE CONDITION THAT NO PERSONS MAY BE PICKED UP ON THE FORWARD JOURNEY AFTER LEAVING KHAYELITSHA AND ON THE RETURN JOURNEY NO PERSONS TO BE PICKED UP AFTER LEAVING EAST LONDON AND NOT SET DOWN BEFORE REACHING KHAYELITSHA.

M40 - KHAYELITSHA - ST MARKS - FROM KHAYELITSHA VIA PAARL, WORCESTER, TOUWSRIVER, LEEU GAMKA, BEAUFORT WEST, ABERDEEN, GRAAFF REINET, CRADOCK, TARKASTAD, QUEENSTOWN TO ST MARKS AND RETURN SUBJECT TO THE CONDITION THAT NO PERSONS MAY BE PICKED UP ON THE FORWARD JOURNEY AFTER LEAVING KHAYELITSHA AND ON THE RETURN JOURNEY NO PERSONS MAY BE SET DOWN BEFORE REACHING KHAYELITSHA.

M41 - KHAYELITSHA - EAST LONDON - FROM KHAYELITSHA VIA PAARL, WORCESTER, TOUWSRIVER, LAINGSBURG, LEEU GAMKA, BEAUFORT WEST, ABERDEEN, PEARSTON, SOMERSET EAST, COOKHOUSE, ADELAIDE, FORT BEAUFORT TO MDALA AND FROM TANDALA TO EAST LONDON VIA KING WILLIAMS TOWN AND RETURN SUBJECT TO THE CONDITION THAT NO PERSONS MAY BE PICKED UP ON THE FORWARD JOURNEY AFTER LEAVING KHAYELITSHA AND ON THE RETURN JOURNEY NO PERSONS MAY BE SET DOWN BEFORE REACHING KHAYELITSHA.

M44 - KHAYELITSHA - MATATIELE - FROM THE TAXI RANK AT THE TREK GARAGE IN LANSDOWNE ROAD KHAYELITSHA, LEFT INTO MEW WAY, LEFT ONTO R300, ONTO N1 ALONG N1 TO BEAUFORT WEST, INTO DONKIN STREET, RIGHT INTO VOORTREKKER STREET, INTO R61 TO ABERDEEN, LEFT ONTO R57 TO GRAAF REINETT, LEFT ONTO N10 TO MIDDELBURG, LEFT ONTO R58 TO STEYNSBURG, MOLTENO, DORDRECHT, ELLIOT, INDWE, MACLEAR, MOUNT FLETCHER STRAIGHT TO MATATIELE AND RETURN THE SAME ROUTE.

M51 - KHAYELITSHA - MATATIELE - FROM TAXI RANK AT THE TREK GARAGE IN LANSDOWNE ROAD KHAYELITSHA, LEFT INTO MEW-WAY, LEFT ONTO R300, ONTO N1 ALONF N1 TO BEAUFORT WEST, INTO DONKIN STREET, RIGHT INTO VOORTREKKER STREET, INTO R61 TO ABERDEEN, LEFT ONTO R57 TO GRAAF REINET, LEFT ONTO N10 TO MIDDELBURG, LEFT ONTO R58 TO STEYNSBURG, MOLTENO, DORDRECHT, ELLIOT, INDWE, MACLAER, MOUNT FLETCHER STRAIGHT TO MATATIELE AND RETURN THE SAME ROUTE.

N89 - KHAYELITSHA - CALA - FROM TAXI RANK AT THE TREK GARAGE IN LANSDOWNE ROAD KHAYELITSHA LEFT INTO MEW WAY ONTO R300, ONTO N1 ALONG N1 VIA BEAUFORT WEST INTO DONKIN STREET, RIGHT INTO VOORTREKKER ROAD STREET, INTO R61 ALONG R61 VIA ABERDEEN LEFT ONTO R57 VIA GRAAF REINET, LEFT ONTO N10 VIA MIDDLEBURG, LEFT ONTO R58 VIA STEYNSBURG, MOLTENO, DORDRECHT, ELLIOT, INDWE TO CALA AND RETURN ALONG THE SAME ROUTE.

060 - KHAYELITSHA - MDANTSANE - FROM KHAYELITSHA LEFT INTO MEW WAY, LEFT ONTO R300, RIGHT ONTO N1 ALONG N1 TO BEAUFORT WEST RIGHT ONTO R61 TO ABERDEEN, RIGHT ONTO R63 TO KEISKAMMAHOEK, PROCEED ALONG R352 TO TANDALA, LEFT ONTO N2 TO KING WILLIAMS TOWN, RIGHT INTO WELLINGTON STREET TO TAXI RANK IN KING WILLIAMS TOWN, MDANTSANE AND RETURN THE SAME ROUTE.

O61 - KHAYELITSHA - MDANTSANE - FROM KHAYELITSHA LEFT INTO MEW WAY, RIGHT ONTO N2, PAST SOMERSET WEST, GRABOUW, CALEDON, SWELLENDAM, RIVERSDALE, GEORGE, KNYSNA, HUMANSDORP, PORT ELIZABETH, GRAHAMSTOWN TO FISH RIVER NEAR PEDDIE AND RAY, TO KING WILLIAMS TOWN MDANTSANE AND RETURN THE SAME ROUTE.

O62 - KHAYELITSHA - UMATA - FROM KHAYELITSHA LEFT ONTO R300, ONTO N1 ALONG N1 TO BEAUFORT WEST, RIGHT INTO R61 TOWARDS GRAAFF REINET, PEARSTON THROUGH JANSENVILLE, SOMERSET EAST, ADELAIDE, FORT BEAUFORT, MADALA, ALICE, KING WILLIAMSTOWN, BISHO, KOMGA, BUTTERWORTH, IDUTYWA, UMTATA AND RETURN THE SAME ROUTE.

O63 - KHAYELISTHA - QUEENSTOWN - FROM KHAYELITSHA LEFT ONTO R300 ONTO N1, ALONG N1 TO BEAUFORT WEST, RIGHT INTO R61 TOWARDS GRAAFF REINET, PEARSTON, THROUGH JANSENVILLE, SOMERSET EAST, ADELAIDE, FORT BEAUFORT, TURN LEFT SEYMOUR, SADA, WHITTLESEA, CATHCART, QUEENSTOWN AND RETURN THE SAME ROUTE.

O64 - KHAYELITSHA - EAST LONDON - FROM KHAYELITSHA LEFT INTO MEW WAY, RIGHT ONTO N2, PAST SOMERSET WEST, GRABOUW, CALEDON, SWELLENDAM, RIVERSDALE, GEORGE, KNYSNA, HUMANSDORP, PORT ELIZABETH, GRAHAMSTOWN, FORT BEAUFORT, ALICE, KING WILLIAMS TOWN, MDANTSANE TO EAST LONDON AND RETURN THE SAME ROUTE.

P74 - KHAYELITSHA - EAST LONDON - FROM KHAYELITSHA LEFT INTO MEW WAY RIGHT ONTO N2, PAST SOMERSET WEST, GRABOUW, CALEDON, SWELLENDAM, RIVERDALE, GEORGE, KNYSNA, HUMANSDORP, PORT ELIZABETH, GRAHAMSTOWN, FORT BEAUFORT, ALICE, KING WILLIAMS TOWN, MDANTSANE TO EAST LONDON AND RETURN THE SAME ROUTE.

R28 - KHAYELITSHA - TSOLO - FROM KHAYELITSHA, LEFT INTO LANSDOWNE ROAD, LEFT INTO MEW WAY, LEFT ONTO N2 OFF - RAMP TO THE R300, ONTO N1 TO BEAUFORT WEST INTO DONKIN STREET, RIGHT INTO VOORTREKKER INTO R61 TO ABERDEEN, LEFT ONTO R57 TO GRAAF REINET LEFT ONTO N10 TO MIDDELBURG, LEFT ONTO R58 TO STEYNBURG, MOLTENO, DORDRECHT, ELLIOT, MACLEAR, TSOLO AND RETURN ALONG THE SAME ROUTE.

R29 - KHAYELITSHA - EAST LONDON - FROM KHAYELITSHA, LEFT INTO LANSDOWNE ROAD, LEFT INTO MEW WAY, RIGHT ONTO N2 PROCEED ALONG THE N2 PAST SOMERSET WEST, GRABOUW, CALEDON, SWELLENDAM, RIVERSDAL, GEORGE, KNYSNA, HUMANSDORP, PORT ELIZABETH, GRAHAMSTOWN, FORT BEAUFORT, ALICE, KING WILLIAMS TOWN, MDANTSANE, EAST LONDON AND RETURN ALONG THE SAME ROUTE.

R30 - KHAYELITSHA - UMTATA - FROM KHAYELITSHA LEFT INTO LANSDOWNE ROAD, LEFT INTO MEW WAY, LEFT ONTO N2 OFF - RAMP TO THE R300 ONTO N1 TO BEAUFORT WEST RIGHT ONTO R61 TOWARDS GRAAF REINET, PEARSTON THROUGH JANSENSVILLE, SOMERSET EAST, ADELAIDE, ALICE, FORT BEAUFORT, MADALA, KING WILLIAMS TOWN, BISHO, MDANTSANE, EAST LONDON AND RETURN ALONG THE SAME ROUTE.

S37 - KHAYELITSHA - EAST LONDON - FROM KHAYELITSHA, LEFT INTO LANSDOWNE ROAD, LEFT INTO MEW WAY, LEFT ONTO N2 OFF-RAMP TO THE R300, ONTO THE N1 PROCEED ALONG THE N1 TO BEAUFORT WEST, RIGHT INTO R61 TOWARDS GRAAF REINET, PEARSTON THROUGH JANSENVILLE, SOMERSET EAST, ADELAIDE, ALICE, FORT BEAUFORT, MADALA, KING WILLIAMS TOWN, BISHO, MDANTSANE, EAST LONDON AND RETURN ALONG THE SAME ROUTE.

S38 - KHAYELITSHA - TELLE BRIDGE - FROM KHAYELITSHA, LEFT INTO LANSDOWNE ROAD, LEFT INTO MEW WAY, LEFT ONTO N2 OFF-RAMP TO THE R300, ONTO THE N1 PROCEED ALONG THE N1 TO BEAUFORT WEST, THREE SISTERS, RICHMOND, HANOVER, COLESBURG, VENTERSTAD, BURGERSDORP, ALIWAL NORTH, LADY GREY RIGHT ONTO R393 TO STERKSPRUIT, PALMIET AT TELLE BRIDGE AND RETURN.

S39 - KHAYELITSHA - UMTATA - FROM KHAYELITSHA, LEFT INTO LANSDOWNE ROAD, LEFT INTO MEW WAY, LEFT ONTO N2 OFF-RAMP TO THE R300, ONTO N1 TO BEAUFORT WEST INTO DONKIN STREET, RIGHT INTO VOORTREKKER ROAD INTO R61 ALONG R61 TO ABERDEEN, LEFT ONTO R57 TO GRAAF REINET THEN ALONG THE R61 TO QUEENSTOWN, COFIMVABA, ENGCOBO STRAIGHT TO UMTATA AND RETURN.

S52 - KHAYELITSHA - EAST LONDON - From Khayelitsha , left into Lansdowne Road, left into Mew Way, left onto N2 off-ramp to the R300, onto the N1 procered along the N1 to Beayfort West, right into R61 towards Graaf Reinet, Pearston through Jansenville, Somerset East, Adelaide, Alice, Fort Beaufort, Madala, King Williams Town, Bisho, Mdantsane, East London and return along the same route.

S61 - KHAYELITSHA - TSOLO - From Khayelitsha, left into Lansdowne Road, left into Mew Way, left onto N2 off-ramp to the R300, onto N1 to Beaufort West into Donkin Street, right into Voortrekker Road into R61 to Aberdeen, left onto R57 to Graaf Reinet left onto N10 to Middelburg, left onto R58 to Steynburg, Molteno, Dordrecht, Elliot, Indwe, Maclear, Tsolo and return along the same route.

S74 - KHAYELITSHA - TELLE BRIDGE - From Khayelitsha, left into Lansdowne Road, left into Mew Way, left onto N2 off-ramp to the R300, onto the N1 proceed along the N1 to Beaufort West, Three Sisters, Richmond, Hanover, Colesburg, Venterstad, Burgersdorp, Aliwal North, Lady Grey, right onto R393 to Sterkspruit, Palmiet at Telle Bridge and return.

S75 - KHAYELITSHA - UMTATA - FROM KHAYELITSHA, LEFT INTO LANSDOWNE ROAD, LEFT INTO MEW WAY, LEFT ONTO N2 OFF-RAMP TO THE R300, ONTO N1 TO BEAUFORT WEST INTO DONKIN STREET, RIGHT INTO VOORTREKKER ROAD INTO R61 ALONG R61 TO ABERDEEN, LEFT ONTO R57 TO GRAAF REINET THEN ALONG THE R61 TO QUEENSTOWN, COFIMVABA, ENGCOBO STRAIGHT TO UMTATA AND RETURN.

W24 - KHAYELITSHA - UMTATA - From Khayelitsha Site C Long Distance Minibus Taxi Rank, situated off Solomon Tshuku Avenue, left into Solomon Tshuku, left into Jephta K Mosemela Road, left onto Mew Way, left onto N2 off-ramp onto the N2, proceed straight along the N2, right onto R300 off-ramp straight onto the R300, right onto N1 off-ramp, proceed straight onto the N1 Off-ramp, proceed straight onto the N1 towards Beaufort West, Aberdeen, Graaff-Reinet, Cradock, Sada, Queenstown, Cofimvaba, Engcobo to Umtata and return along the same route.

W25 - KHAYELITSHA - UMTATA - From Khayelitsha Site C Long Distance Minibus Taxi Rank, situated off Solomon Tshuku Avenue, left into Solomon Tshuku, left into Jephta K Masemola Road, left onto Mew Way, left onto N2 Off-Ramp onto the N2, proceed straight along the N2, right onto R300 off-ramp straight onto the R300, right onto N1 off-ramp, proceed straight onto the N1 towards Beaufort West, Aberdeen, Graaff-Reinet, Cradock, Sada, Queenstown, Cofimvaba, Tsomo, Butterworth, Idutywa, Centane, Willowvale to Umtata and return along the same route.

App. No:	2020-01-1080	App. Type:	Apply for a New Operating Licence
Applicant:	ATWELL, BUYE VUYANI	Seating Capacity:	15
ld No:	6601017671081	Address:	46 AQUARIUS ROAD, OCEAN VIEW, 1775
Licence No:			

#### Local Minibus Taxi

611 - KHAYELITSHA - SOMERSET WEST - From The Taxi Rank in Khayelitsha, left into Baden Powell Drive, along Baden Powell Drive, right onto N2, along N2, left into Victoria Road Somerset West, right into Andries Pretoruis Street to Taxi Rank at O K Bazaars in Somerset West and return along the same route subject to the following conditions: no passengers are loaded at Somerset West and that no ranking takes place in Somerset West.

D98 - KHAYELITSHA - GRABOUW - From Taxi Rank in Site C Khayelitsha, into Hoza Street, left into Lansdowne Road Ext, left into Baden Powell Drive, right onto N2, along N2, left into Ou Kaapse Road Grabouw, into Main Road to Taxi Rank at the Plain Grabouw and return along the same route subject to the condition that no passengers are picked up after leaving Khayelitsh on the forward journey and on the return journey no passengers are dropped off before reaching Khayelitsha.

E79 - KUWAIT - HARARE - From Taxi Rank in Site C Kuwait, left into Solomon Tshuku Street, left into Maphongwana Ave, right into Lansdowne Road, into Luzuko and Driftsand, into Old Faure Road, back into Lansdowne Road, right into Mew Way, left into Pama Road, right into Kusana Road, right into Makabeni Road, left into Spine Road, left into Ntlazane Road, right into Steve Biko Road, left into Bukwayo Road, right into Ncumo Road, right into Funza Street, into Kuyasa, into Walter Sisulu Road, into Makaya Oscar Mpetha, into Tambo Road, into Batandwa Ndondo Road to Harare and return along the same route.

E80 - KUWAIT - MAKAZA - From Taxi Rank in Site C Kuwait, left into Solomon Tshuku Street, left into Maphongwana Ave, right into Lansdowne Road, into Luzuko and Driftsand, into Old Faure Road, back into Lansdowne Road, right into Mew Way, left into Pama Road, right into Kusana Road, right into Makabeni Road, left into Spine Road, into Lwandle Drive, into Albertina Sisulu, into Mongezi Road, into Lawulo, right into Lansdowne Road, right into Lindela Road to Makaza and return along the same route.

E81 - KUWAIT - MACASSAR - From Taxi Rank in Site C Kuwait, right into Solomon Tshuku Street, left into Lansdowne Road, right into Mew Way, left into Pama Road, left into Bonga Drive (M45), into Sulani Drive, into Nyathi Ave, into Lansdowne Road, right into Fukutha Road, into Cekecha Road to Macassar and return along the same route.

P26 - KHAYELITSHA - STELLENBOSCH - FROM KHAYELITSHA TAXI RANK INTO BADEN POWEL DRIVE ALONG BADEN POWELL DRIVE RIGHT ONTO ANNADALE ROAD LEFT ONTO BOULEVARD ROAD R44 ALONG BOULEVARD R44 RIGHT INTO DORP STREET ALONG DORP STREET TO TAXI RANK IN STELLENBOSCH AND RETURN ALONG THE SAME ROUTE.

P27 - KHAYELITSHA - STELLENBOSCH - FROM KHAYELITSHA TAXI RANK LEFT INTO BADEN POWELL DRIVE ALONG BADEN POWELL RIGHT INTO ADAMS TAS ROAD ALONG ADAM TAS ROAD RIGHT INTO DORP STREET TO TAXI RANK IN STELLENBOSCH AND RETURN ALONG THE SAME ROUTE.

R96 - KHAYELITSHA - SOMERSET WEST VIA SOMERSET MALL - FROM KHAYELITSHA MINIBUS TAXI RANK (MAKHAZA) SITUATED ON TH C/O LANSDOWNE ROAD AND TUTU AVENUEM LEFT INTO LANSDOWNE ROAD, LEFT INTO BADEN POWELL ROAD, PROCEED ALONG BADEN POWELL ROAD, RIGHT ONTO THE N2 PROCEED STRAIGHT ALONG THE N2 THEN TURN LEFT ONTO R44 (BROADWAY ROAD) OFF-RAMP RIGHT INTO BROADWAY ROAD, LEFT INTO SOMERSET MALL (DROP OFF ONLY) PROCEED INTO DE BEERS AVENUE, OVER DE BEERS AVENUE STRAIGHT INTO LINK ROAD, RIGHT INTO VICTORIA ROAD PROCEED STRAIGHT ALONG VICTORIA ROAD, RIGHT INTO REITZ STREET, LEFT INTO CHURCH STREET TO SOMERSET WEST PUBLIC TRANSPORT INTERCHANGE (DROP OFF ONLY). SUBJECT TO THE CONDITION THAT NO LOADI OR RANKING TAKES PLACE IN SOMERSET WEST AREA.

S18 - KHAYELITSHA - STELLENBOSCH - From Khayelitsha taxi rank left to Baden Powell Drive, right to Adam Tas road, right to Merriman Street, right to Bird Street into Meul Street, left to Piet Retief Street, right into Vrede Street and left into Koch Street into Van Reed Street, left into R44 and right into Annandale joining Baden Powell Drive then return to Khayelitsha.

## Long Distance (Unscheduled)

536 - KHAYELITSHA - UMTATA - From the Trek Garage in Lansdowne Road Khayelitsha, left into Mew Way, left onto N2, left onto R300, onto N1, along N1 until Beaufort West, right into R61, along R61 until Umtata, R61 becomes Main Road Umtata to Taxi Rank in Main Road Umtata and return along the same route.

537 - KHAYELITSHA - EAST LONDON - From the Trek Garage in Lansdowne Road Khayelitsha, left into Mew Way, left onto N2, left onto R300, onto N1, along N1 until Beaufort West, right into R61, along R61 towards Graaff Reinette, turn right to Port Elizabeth, through Jansenville, Somerset East, Adelaide, Fort Beaufort, Madala, Alice, King Williams Town to East London and return along the same route.

C38 - KHAYELITSHA - QUEENSTOWN - From the Taxi Rank at the Trek Garage in Lansdowne Road Khayelitsha, left into Mew Way, left onto R300, onto N1, along N1 to Beaufort West, into Donkin Street, right into Voortrekker Street, into R61, along R61 to Aberdeen, left onto R57 to Graaff Reinet, then along the R61 to Queenstown, right into Robertson Road, right into Calderwood Street to Taxi Rank in Calderwood Street Queenstown and return along the same route.

E20 - KHAYELITSHA - TSOLO - From Taxi Rank at The Trek Garage Khayelitsha, into Lansdowne Road, left into Mew Way, left onto N2, along N2, left onto R300 towards N1, onto N1, along N1 to Richmond, right onto R398, along R398 to Middelburg, onto R56, along R56 to Indwe, right onto R396, along R396 to Taxi Rank at Tsolo and return along the same route.

E8 - KHAYELITSHA - EAST LONDON - From Taxi Rank at The Trek Garage in Khayelitsha, into Lansdowne Road, left into Mew Way, right onto N2, along N2 to Port Elizabeth, into R72, along R72 to Taxi Rank in East London and return along the same route.

E9 - KHAYELITSHA - EAST LONDON - From Taxi Rank at The Trek Garage in Khayelitsha, into Lansdowne Road, left into Mew Way, right onto N2, along N2 to King Williamstown, along N2 to the Amalinda off-ramp inEast London, proceed along the off-ramp to the Stop Street, turn right into Voortrekker Road and proceed along Voortrekker Road which becomes Amalinda Main Road to the Frere Hospital, turn right into Lennox Road and proceed to the 4 Way stop at the Oriental Plaza, proceed along Milner Road to the Stop Street, turn right into St. John's Road to the robot, then turn left into Nort West Express Way, proceed along North West Express Way which becomes Buffalo Street, turn into East London taxi City rank and return along the same route.

E97 - KHAYELITSHA - MDANTSANE - From Taxi Rank at The Trek Garage in Khayelitsha, into Lansdowne Road, left into Mew Way, right onto N2, along N2 to Port Elizabeth, into R72, along R72 to Taxi Rank in Mdantsane and return along the same route subject to the condition that on the forward journey no passengers are picked -up after leaving Khayelitsha and on the return journey no passengers are dropped-off before reaching Khayelitsha.

E98 - KHAYELITSHA - UMTATA - From the Taxi Rank at the Trek Garage in Lansdowne Road Khayelitsha, left into Mew Way, left onto R300, onto N1, along N1 to Beaufort West, into Donkin Street, right into Voortrekker Street, into R61, along R61 to Aberdeen, left onto R57 to Graaff Reinet, then along the R61 to Queenstown, right into Robertson Road, right into Calderwood Street to Taxi Rank in Calderwood Street Queenstown, into R61 to Taxi Rank in Umtata and return along the same route.

E99 - KHAYELITSHA - MDANTSANE - From the Trek Garage in Lansdowne Road Khayelitsha, left into Mew Way, left onto N2, left onto R300, onto N1, along N1 to Beaufort West, right into R61, along R61 towards Graaff Reinette, turn right to Port Elizabeth, through Jansenville, Somerset East, Adelaide, Fort Beaufort, Madala, Alice, King Williams Town to Mdantsane and return along the same route subject to the condition that on the forward journey no passengers are picked -up after leaving Khayelitsha and on the return journey no passengers are dropped-off before reaching Khayelitsha.

F44 - KHAYELITSHA - IDUTYWA - From Taxi Rank at Trek Garage in Lansdowne Road Khayelitsha, left into Mew Way, left onto N2, along N2 to R300, onto R300 to N1, onto N1 to Worcester, right onto R60 through Robertson and Ashton, right to Swellendam, left onto N2, along N2 to Colchester, right into R72 to East London, left onto N2 to Idutywa and return along the same route.

F55 - KHAYELITSHA - KING WILLIAMSTOWN - From Taxi Rank at The Trek Garage in Khayelitsha, into Lansdowne Road, left into Mew Way, right onto N2, along N2 to King Williamstown and return along the same route.

F61 - KHAYELITSHA - TELLE BRIDGE - From Taxi Rank at Trek Garage in Lansdowne Road Khayelitsha, left into Mew Way, left onto N2, along N2 to R300, onto R300 to N1, onto N1 to to Colesberg, right onto R58 to Lady Grey, right onto R393 to Sterkspruit onto Palmiet at Telle Bridge and return along the same route.

L79 - KHAYELITSHA - LADY FRERE - From taxi rank at the Trek Garage in Lansdowne Road, Khayelitsha, left into Mew Way, left onto R300, onto N1 along N1 to Beaufort West into Donkin Street, right into Voortrekker Street, into R61, along R61 to Aberdeen, left onto R57 to Graaf Reinet, then along the R61 to queenstown straight to Lady Frere and return.

L80 - KHAYELITSHA - WILLOWVALE - FROM TAXI RANK AT THE TREK GARAGE IN LANSDOWNE ROAD KHAYELITSHA, LEFT INTO MEW WAY, LEFT ONTO R300, ONTO N1 ALONG N1 TO BEAUFORT WEST, INTO DONKIN STREET, RIGHT INTO VOORTREKKER STREET, INTO R61, ALONG R61 TO ABERDEEN, LEFT ONTO R57 TO GRAAFF REINET, THEN ALONG THE R61 TO QUEENSTOWN, COFIMVABA, TSOMO, NGQAMAKHWE, BUTTERWORTH, IDUTYWA STRAIGHT TO WILLOWVALE AND RETURN.

M38 - KHAYELITSHA - UMTATA - FROM KHAYELITSHA TO UMTATA VIA PAARL, WORCESTER, TOUWSRIVER, LEEU GAMKA, BEAUFORT WEST, ABERDEEN, GRAAFF REINET, CRADOCK, TARKASTAD, QUEENSTOWN AND RETURN SUBJECT TO THE CONDITION THAT NO PERSONS MAY BE PICKED UP ON THE FORWARD JOURNEY AFTER LEAVING KHAYELITSHA AND ON THE RETURN JOURNEY NO PASSENGERS MAY BE PICKED UP AFTER LEAVING UMTATA AND NOT BE SET DOWN BEFORE REACHING KHAYELITSHA.

M39 - KHAYELITSHA - EAST LONDON - FROM KHAYELITSHA VIA SOMERSET WEST, SWELLENDAM, RIVERSDALE, GEORGE, KNYSNA, HUMANSDORP, PORT ELIZABETH, GRAHAMSTOWN, PEDDIE, KING WILLIAMS TOWN TO EAST LONDON AND RETURN SUBJECT TO THE CONDITION THAT NO PERSONS MAY BE PICKED UP ON THE FORWARD JOURNEY AFTER LEAVING KHAYELITSHA AND ON THE RETURN JOURNEY NO PERSONS TO BE PICKED UP AFTER LEAVING EAST LONDON AND NOT SET DOWN BEFORE REACHING KHAYELITSHA.

M40 - KHAYELITSHA - ST MARKS - FROM KHAYELITSHA VIA PAARL, WORCESTER, TOUWSRIVER, LEEU GAMKA, BEAUFORT WEST, ABERDEEN, GRAAFF REINET, CRADOCK, TARKASTAD, QUEENSTOWN TO ST MARKS AND RETURN SUBJECT TO THE CONDITION THAT NO PERSONS MAY BE PICKED UP ON THE FORWARD JOURNEY AFTER LEAVING KHAYELITSHA AND ON THE RETURN JOURNEY NO PERSONS MAY BE SET DOWN BEFORE REACHING KHAYELITSHA.

M41 - KHAYELITSHA - EAST LONDON - FROM KHAYELITSHA VIA PAARL, WORCESTER, TOUWSRIVER, LAINGSBURG, LEEU GAMKA, BEAUFORT WEST, ABERDEEN, PEARSTON, SOMERSET EAST, COOKHOUSE, ADELAIDE, FORT BEAUFORT TO MDALA AND FROM TANDALA TO EAST LONDON VIA KING WILLIAMS TOWN AND RETURN SUBJECT TO THE CONDITION THAT NO PERSONS MAY BE PICKED UP ON THE FORWARD JOURNEY AFTER LEAVING KHAYELITSHA AND ON THE RETURN JOURNEY NO PERSONS MAY BE SET DOWN BEFORE REACHING KHAYELITSHA.

M44 - KHAYELITSHA - MATATIELE - FROM THE TAXI RANK AT THE TREK GARAGE IN LANSDOWNE ROAD KHAYELITSHA, LEFT INTO MEW WAY, LEFT ONTO R300, ONTO N1 ALONG N1 TO BEAUFORT WEST, INTO DONKIN STREET, RIGHT INTO VOORTREKKER STREET, INTO R61 TO ABERDEEN, LEFT ONTO R57 TO GRAAF REINETT, LEFT ONTO N10 TO MIDDELBURG, LEFT ONTO R58 TO STEYNSBURG, MOLTENO, DORDRECHT, ELLIOT, INDWE, MACLEAR, MOUNT FLETCHER STRAIGHT TO MATATIELE AND RETURN THE SAME ROUTE.

M51 - KHAYELITSHA - MATATIELE - FROM TAXI RANK AT THE TREK GARAGE IN LANSDOWNE ROAD KHAYELITSHA, LEFT INTO MEW-WAY, LEFT ONTO R300, ONTO N1 ALONF N1 TO BEAUFORT WEST, INTO DONKIN STREET, RIGHT INTO VOORTREKKER STREET, INTO R61 TO ABERDEEN, LEFT ONTO R57 TO GRAAF REINET, LEFT ONTO N10 TO MIDDELBURG, LEFT ONTO R58 TO STEYNSBURG, MOLTENO, DORDRECHT, ELLIOT, INDWE, MACLAER, MOUNT FLETCHER STRAIGHT TO MATATIELE AND RETURN THE SAME ROUTE.

N89 - KHAYELITSHA - CALA - FROM TAXI RANK AT THE TREK GARAGE IN LANSDOWNE ROAD KHAYELITSHA LEFT INTO MEW WAY ONTO R300, ONTO N1 ALONG N1 VIA BEAUFORT WEST INTO DONKIN STREET, RIGHT INTO VOORTREKKER ROAD STREET, INTO R61 ALONG R61 VIA ABERDEEN LEFT ONTO R57 VIA GRAAF REINET, LEFT ONTO N10 VIA MIDDLEBURG, LEFT ONTO R58 VIA STEYNSBURG, MOLTENO, DORDRECHT, ELLIOT, INDWE TO CALA AND RETURN ALONG THE SAME ROUTE.

O60 - KHAYELITSHA - MDANTSANE - FROM KHAYELITSHA LEFT INTO MEW WAY, LEFT ONTO R300, RIGHT ONTO N1 ALONG N1 TO BEAUFORT WEST RIGHT ONTO R61 TO ABERDEEN, RIGHT ONTO R63 TO KEISKAMMAHOEK, PROCEED ALONG R352 TO TANDALA, LEFT ONTO N2 TO KING WILLIAMS TOWN, RIGHT INTO WELLINGTON STREET TO TAXI RANK IN KING WILLIAMS TOWN, MDANTSANE AND RETURN THE SAME ROUTE.

O61 - KHAYELITSHA - MDANTSANE - FROM KHAYELITSHA LEFT INTO MEW WAY, RIGHT ONTO N2, PAST SOMERSET WEST, GRABOUW, CALEDON, SWELLENDAM, RIVERSDALE, GEORGE, KNYSNA, HUMANSDORP, PORT ELIZABETH, GRAHAMSTOWN TO FISH RIVER NEAR PEDDIE AND RAY, TO KING WILLIAMS TOWN MDANTSANE AND RETURN THE SAME ROUTE.

O62 - KHAYELITSHA - UMATA - FROM KHAYELITSHA LEFT ONTO R300, ONTO N1 ALONG N1 TO BEAUFORT WEST, RIGHT INTO R61 TOWARDS GRAAFF REINET, PEARSTON THROUGH JANSENVILLE, SOMERSET EAST, ADELAIDE, FORT BEAUFORT, MADALA, ALICE, KING WILLIAMSTOWN, BISHO, KOMGA, BUTTERWORTH, IDUTYWA, UMTATA AND RETURN THE SAME ROUTE.

O63 - KHAYELISTHA - QUEENSTOWN - FROM KHAYELITSHA LEFT ONTO R300 ONTO N1, ALONG N1 TO BEAUFORT WEST, RIGHT INTO R61 TOWARDS GRAAFF REINET, PEARSTON, THROUGH JANSENVILLE, SOMERSET EAST, ADELAIDE, FORT BEAUFORT, TURN LEFT SEYMOUR, SADA, WHITTLESEA, CATHCART, QUEENSTOWN AND RETURN THE SAME ROUTE.

O64 - KHAYELITSHA - EAST LONDON - FROM KHAYELITSHA LEFT INTO MEW WAY, RIGHT ONTO N2, PAST SOMERSET WEST, GRABOUW, CALEDON, SWELLENDAM, RIVERSDALE, GEORGE, KNYSNA, HUMANSDORP, PORT ELIZABETH, GRAHAMSTOWN, FORT BEAUFORT, ALICE, KING WILLIAMS TOWN, MDANTSANE TO EAST LONDON AND RETURN THE SAME ROUTE.

P74 - KHAYELITSHA - EAST LONDON - FROM KHAYELITSHA LEFT INTO MEW WAY RIGHT ONTO N2, PAST SOMERSET WEST, GRABOUW, CALEDON, SWELLENDAM, RIVERDALE, GEORGE, KNYSNA, HUMANSDORP, PORT ELIZABETH, GRAHAMSTOWN, FORT BEAUFORT, ALICE, KING WILLIAMS TOWN, MDANTSANE TO EAST LONDON AND RETURN THE SAME ROUTE.

R28 - KHAYELITSHA - TSOLO - FROM KHAYELITSHA, LEFT INTO LANSDOWNE ROAD, LEFT INTO MEW WAY, LEFT ONTO N2 OFF - RAMP TO THE R300, ONTO N1 TO BEAUFORT WEST INTO DONKIN STREET, RIGHT INTO VOORTREKKER INTO R61 TO ABERDEEN, LEFT ONTO R57 TO GRAAF REINET LEFT ONTO N10 TO MIDDELBURG, LEFT ONTO R58 TO STEYNBURG, MOLTENO, DORDRECHT, ELLIOT, MACLEAR, TSOLO AND RETURN ALONG THE SAME ROUTE.

R29 - KHAYELITSHA - EAST LONDON - FROM KHAYELITSHA, LEFT INTO LANSDOWNE ROAD, LEFT INTO MEW WAY, RIGHT ONTO N2 PROCEED ALONG THE N2 PAST SOMERSET WEST, GRABOUW, CALEDON, SWELLENDAM, RIVERSDAL, GEORGE, KNYSNA, HUMANSDORP, PORT ELIZABETH, GRAHAMSTOWN, FORT BEAUFORT, ALICE, KING WILLIAMS TOWN, MDANTSANE, EAST LONDON AND RETURN ALONG THE SAME ROUTE.

R30 - KHAYELITSHA - UMTATA - FROM KHAYELITSHA LEFT INTO LANSDOWNE ROAD, LEFT INTO MEW WAY, LEFT ONTO N2 OFF - RAMP TO THE R300 ONTO N1 TO BEAUFORT WEST RIGHT ONTO R61 TOWARDS GRAAF REINET, PEARSTON THROUGH JANSENSVILLE, SOMERSET EAST, ADELAIDE, ALICE, FORT BEAUFORT, MADALA, KING WILLIAMS TOWN, BISHO, MDANTSANE, EAST LONDON AND RETURN ALONG THE SAME ROUTE.

S37 - KHAYELITSHA - EAST LONDON - FROM KHAYELITSHA, LEFT INTO LANSDOWNE ROAD, LEFT INTO MEW WAY, LEFT ONTO N2 OFF-RAMP TO THE R300, ONTO THE N1 PROCEED ALONG THE N1 TO BEAUFORT WEST, RIGHT INTO R61 TOWARDS GRAAF REINET, PEARSTON THROUGH JANSENVILLE, SOMERSET EAST, ADELAIDE, ALICE, FORT BEAUFORT, MADALA, KING WILLIAMS TOWN, BISHO, MDANTSANE, EAST LONDON AND RETURN ALONG THE SAME ROUTE.

S38 - KHAYELITSHA - TELLE BRIDGE - FROM KHAYELITSHA, LEFT INTO LANSDOWNE ROAD, LEFT INTO MEW WAY, LEFT ONTO N2 OFF-RAMP TO THE R300, ONTO THE N1 PROCEED ALONG THE N1 TO BEAUFORT WEST, THREE SISTERS, RICHMOND, HANOVER, COLESBURG, VENTERSTAD, BURGERSDORP, ALIWAL NORTH, LADY GREY RIGHT ONTO R393 TO STERKSPRUIT, PALMIET AT TELLE BRIDGE AND RETURN.

S39 - KHAYELITSHA - UMTATA - FROM KHAYELITSHA, LEFT INTO LANSDOWNE ROAD, LEFT INTO MEW WAY, LEFT ONTO N2 OFF-RAMP TO THE R300, ONTO N1 TO BEAUFORT WEST INTO DONKIN STREET, RIGHT INTO VOORTREKKER ROAD INTO R61 ALONG R61 TO ABERDEEN, LEFT ONTO R57 TO GRAAF REINET THEN ALONG THE R61 TO QUEENSTOWN, COFIMVABA, ENGCOBO STRAIGHT TO UMTATA AND RETURN.

S52 - KHAYELITSHA - EAST LONDON - From Khayelitsha , left into Lansdowne Road, left into Mew Way, left onto N2 off-ramp to the R300, onto the N1 procered along the N1 to Beayfort West, right into R61 towards Graaf Reinet, Pearston through Jansenville, Somerset East, Adelaide, Alice, Fort Beaufort, Madala, King Williams Town, Bisho, Mdantsane, East London and return along the same route.

S61 - KHAYELITSHA - TSOLO - From Khayelitsha, left into Lansdowne Road, left into Mew Way, left onto N2 off-ramp to the R300, onto N1 to Beaufort West into Donkin Street, right into Voortrekker Road into R61 to Aberdeen, left onto R57 to Graaf Reinet left onto N10 to Middelburg, left onto R58 to Steynburg, Molteno, Dordrecht, Elliot, Indwe, Maclear, Tsolo and return along the same route.

S74 - KHAYELITSHA - TELLE BRIDGE - From Khayelitsha, left into Lansdowne Road, left into Mew Way, left onto N2 off-ramp to the R300, onto the N1 proceed along the N1 to Beaufort West, Three Sisters, Richmond, Hanover, Colesburg, Venterstad, Burgersdorp, Aliwal North, Lady Grey, right onto R393 to Sterkspruit, Palmiet at Telle Bridge and return.

S75 - KHAYELITSHA - UMTATA - FROM KHAYELITSHA, LEFT INTO LANSDOWNE ROAD, LEFT INTO MEW WAY, LEFT ONTO N2 OFF-RAMP TO THE R300, ONTO N1 TO BEAUFORT WEST INTO DONKIN STREET, RIGHT INTO VOORTREKKER ROAD INTO R61 ALONG R61 TO ABERDEEN, LEFT ONTO R57 TO GRAAF REINET THEN ALONG THE R61 TO QUEENSTOWN, COFIMVABA, ENGCOBO STRAIGHT TO UMTATA AND RETURN.

W24 - KHAYELITSHA - UMTATA - From Khayelitsha Site C Long Distance Minibus Taxi Rank, situated off Solomon Tshuku Avenue, left into Solomon Tshuku, left into Jephta K Mosemela Road, left onto Mew Way, left onto N2 off-ramp onto the N2, proceed straight along the N2, right onto R300 off-ramp straight onto the R300, right onto N1 off-ramp, proceed straight onto the N1 Off-ramp, proceed straight onto the N1 towards Beaufort West, Aberdeen, Graaff-Reinet, Cradock, Sada, Queenstown, Cofimvaba, Engcobo to Umtata and return along the same route.

W25 - KHAYELITSHA - UMTATA - From Khayelitsha Site C Long Distance Minibus Taxi Rank, situated off Solomon Tshuku Avenue, left into Solomon Tshuku, left into Jephta K Masemola Road, left onto Mew Way, left onto N2 Off-Ramp onto the N2, proceed straight along the N2, right onto R300 off-ramp straight onto the R300, right onto N1 off-ramp, proceed straight onto the N1 towards Beaufort West, Aberdeen, Graaff-Reinet, Cradock, Sada, Queenstown, Cofimvaba, Tsomo, Butterworth, Idutywa, Centane, Willowvale to Umtata and return along the same route.

App. No:	2020-01-1090	Арр. Туре:	Apply for a New Operating Licence
Applicant:	BAKAQANA, NHUTU DICKSON	Seating Capacity:	15
ld No:	7201095411085	Address:	43 019 KUHLE STREET MAKHAZA KHAYELITSHA, MAKHAZA, KHAYELITSHA, 7784

## Licence No:

#### Local Minibus Taxi

611 - KHAYELITSHA - SOMERSET WEST - From The Taxi Rank in Khayelitsha, left into Baden Powell Drive, along Baden Powell Drive, right onto N2, along N2, left into Victoria Road Somerset West, right into Andries Pretoruis Street to Taxi Rank at O K Bazaars in Somerset West and return along the same route subject to the following conditions: no passengers are loaded at Somerset West and that no ranking takes place in Somerset West.

D98 - KHAYELITSHA - GRABOUW - From Taxi Rank in Site C Khayelitsha, into Hoza Street, left into Lansdowne Road Ext, left into Baden Powell Drive, right onto N2, along N2, left into Ou Kaapse Road Grabouw, into Main Road to Taxi Rank at the Plain Grabouw and return along the same route subject to the condition that no passengers are picked up after leaving Khayelitsh on the forward journey and on the return journey no passengers are dropped off before reaching Khayelitsha.

E79 - KUWAIT - HARARE - From Taxi Rank in Site C Kuwait, left into Solomon Tshuku Street, left into Maphongwana Ave, right into Lansdowne Road, into Luzuko and Driftsand, into Old Faure Road, back into Lansdowne Road, right into Mew Way, left into Pama Road, right into Kusana Road, right into Makabeni Road, left into Spine Road, left into Ntlazane Road, right into Steve Biko Road, left into Bukwayo Road, right into Numo Road, right into Funza Street, into Kuyasa, into Walter Sisulu Road, into Makaya Oscar Mpetha, into Tambo Road, into Batandwa Ndondo Road to Harare and return along the same route.

E80 - KUWAIT - MAKAZA - From Taxi Rank in Site C Kuwait, left into Solomon Tshuku Street, left into Maphongwana Ave, right into Lansdowne Road, into Luzuko and Driftsand, into Old Faure Road, back into Lansdowne Road, right into Mew Way, left into Pama Road, right into Kusana Road, right into Makabeni Road, left into Spine Road, into Lwandle Drive, into Albertina Sisulu, into Mongezi Road, into Lawulo, right into Lansdowne Road, into Luzuko and return along the same route.

E81 - KUWAIT - MACASSAR - From Taxi Rank in Site C Kuwait, right into Solomon Tshuku Street, left into Lansdowne Road, right into Mew Way, left into Pama Road, left into Bonga Drive (M45), into Sulani Drive, into Nyathi Ave, into Lansdowne Road, right into Fukutha Road, into Cekecha Road to Macassar and return along the same route.

P26 - KHAYELITSHA - STELLENBOSCH - FROM KHAYELITSHA TAXI RANK INTO BADEN POWEL DRIVE ALONG BADEN POWELL DRIVE RIGHT ONTO ANNADALE ROAD LEFT ONTO BOULEVARD ROAD R44 ALONG BOULEVARD R44 RIGHT INTO DORP STREET ALONG DORP STREET TO TAXI RANK IN STELLENBOSCH AND RETURN ALONG THE SAME ROUTE.

P27 - KHAYELITSHA - STELLENBOSCH - FROM KHAYELITSHA TAXI RANK LEFT INTO BADEN POWELL DRIVE ALONG BADEN POWELL RIGHT INTO ADAMS TAS ROAD ALONG ADAM TAS ROAD RIGHT INTO DORP STREET TO TAXI RANK IN STELLENBOSCH AND RETURN ALONG THE SAME ROUTE.

R96 - KHAYELITSHA - SOMERSET WEST VIA SOMERSET MALL - FROM KHAYELITSHA MINIBUS TAXI RANK (MAKHAZA) SITUATED ON TH C/O LANSDOWNE ROAD AND TUTU AVENUEM LEFT INTO LANSDOWNE ROAD, LEFT INTO BADEN POWELL ROAD, PROCEED ALONG BADEN POWELL ROAD, RIGHT ONTO THE N2 PROCEED STRAIGHT ALONG THE N2 THEN TURN LEFT ONTO R44 (BROADWAY ROAD) OFF-RAMP RIGHT INTO BROADWAY ROAD, LEFT INTO SOMERSET MALL (DROP OFF ONLY) PROCEED INTO DE BEERS AVENUE, OVER DE BEERS AVENUE STRAIGHT INTO LINK ROAD, RIGHT INTO VICTORIA ROAD PROCEED STRAIGHT ALONG VICTORIA ROAD, RIGHT INTO REITZ STREET, LEFT INTO CHURCH STREET TO SOMERSET WEST PUBLIC TRANSPORT INTERCHANGE (DROP OFF ONLY). SUBJECT TO THE CONDITION THAT NO LOADI OR RANKING TAKES PLACE IN SOMERSET WEST AREA.

S18 - KHAYELITSHA - STELLENBOSCH - From Khayelitsha taxi rank left to Baden Powell Drive, right to Adam Tas road, right to Merriman Street, right to Bird Street into Meul Street, left to Piet Retief Street, right into Vrede Street and left into Koch Street into Van Reed Street, left into R44 and right into Annandale joining Baden Powell Drive then return to Khayelitsha.

## Long Distance (Unscheduled)

536 - KHAYELITSHA - UMTATA - From the Trek Garage in Lansdowne Road Khayelitsha, left into Mew Way, left onto N2, left onto R300, onto N1, along N1 until Beaufort West, right into R61, along R61 until Umtata, R61 becomes Main Road Umtata to Taxi Rank in Main Road Umtata and return along the same route.

537 - KHAYELITSHA - EAST LONDON - From the Trek Garage in Lansdowne Road Khayelitsha, left into Mew Way, left onto N2, left onto R300, onto N1, along N1 until Beaufort West, right into R61, along R61 towards Graaff Reinette, turn right to Port Elizabeth, through Jansenville, Somerset East, Adelaide, Fort Beaufort, Madala, Alice, King Williams Town to East London and return along the same route.

C38 - KHAYELITSHA - QUEENSTOWN - From the Taxi Rank at the Trek Garage in Lansdowne Road Khayelitsha, left into Mew Way, left onto R300, onto N1, along N1 to Beaufort West, into Donkin Street, right into Voortrekker Street, into R61, along R61 to Aberdeen, left onto R57 to Graaff Reinet, then along the R61 to Queenstown, right into Robertson Road, right into Calderwood Street to Taxi Rank in Calderwood Street Queenstown and return along the same route.

E20 - KHAYELITSHA - TSOLO - From Taxi Rank at The Trek Garage Khayelitsha, into Lansdowne Road, left into Mew Way, left onto N2, along N2, left onto R300 towards N1, onto N1, along N1 to Richmond, right onto R398, along R398 to Middelburg, onto R56, along R56 to Indwe, right onto R396, along R396 to Taxi Rank at Tsolo and return along the same route.

E8 - KHAYELITSHA - EAST LONDON - From Taxi Rank at The Trek Garage in Khayelitsha, into Lansdowne Road, left into Mew Way, right onto N2, along N2 to Port Elizabeth, into R72, along R72 to Taxi Rank in East London and return along the same route.

E9 - KHAYELITSHA - EAST LONDON - From Taxi Rank at The Trek Garage in Khayelitsha, into Lansdowne Road, left into Mew Way, right onto N2, along N2 to King Williamstown, along N2 to the Amalinda off-ramp inEast London, proceed along the off-ramp to the Stop Street, turn right into Voortrekker Road and proceed along Voortrekker Road which becomes Amalinda Main Road to the Frere Hospital, turn right into Lennox Road and proceed to the 4 Way stop at the Oriental Plaza, proceed along Milner Road to the Stop Street, turn right into St. John's Road to the robot, then turn left into Nort West Express Way, proceed along North West Express Way which becomes Buffalo Street, turn into East London taxi City rank and return along the same route.

E97 - KHAYELITSHA - MDANTSANE - From Taxi Rank at The Trek Garage in Khayelitsha, into Lansdowne Road, left into Mew Way, right onto N2, along N2 to Port Elizabeth, into R72, along R72 to Taxi Rank in Mdantsane and return along the same route subject to the condition that on the forward journey no passengers are picked -up after leaving Khayelitsha and on the return journey no passengers are dropped-off before reaching Khayelitsha.

E98 - KHAYELITSHA - UMTATA - From the Taxi Rank at the Trek Garage in Lansdowne Road Khayelitsha, left into Mew Way, left onto R300, onto N1, along N1 to Beaufort West, into Donkin Street, right into Voortrekker Street, into R61, along R61 to Aberdeen, left onto R57 to Graaff Reinet, then along the R61 to Queenstown, right into Robertson Road, right into Calderwood Street to Taxi Rank in Calderwood Street Queenstown, into R61 to Taxi Rank in Umtata and return along the same route.

E99 - KHAYELITSHA - MDANTSANE - From the Trek Garage in Lansdowne Road Khayelitsha, left into Mew Way, left onto N2, left onto R300, onto N1, along N1 to Beaufort West, right into R61, along R61 towards Graaff Reinette, turn right to Port Elizabeth, through Jansenville, Somerset East, Adelaide, Fort Beaufort, Madala, Alice, King Williams Town to Mdantsane and return along the same route subject to the condition that on the forward journey no passengers are picked -up after leaving Khayelitsha and on the return journey no passengers are dropped-off before reaching Khayelitsha.

F44 - KHAYELITSHA - IDUTYWA - From Taxi Rank at Trek Garage in Lansdowne Road Khayelitsha, left into Mew Way, left onto N2, along N2 to R300, onto R300 to N1, onto N1 to Worcester, right onto R60 through Robertson and Ashton, right to Swellendam, left onto N2, along N2 to Colchester, right into R72 to East London, left onto N2 to Idutywa and return along the same route.

F55 - KHAYELITSHA - KING WILLIAMSTOWN - From Taxi Rank at The Trek Garage in Khayelitsha, into Lansdowne Road, left into Mew Way, right onto N2, along N2 to King Williamstown and return along the same route.

F61 - KHAYELITSHA - TELLE BRIDGE - From Taxi Rank at Trek Garage in Lansdowne Road Khayelitsha, left into Mew Way, left onto N2, along N2 to R300, onto R300 to N1, onto N1 to to Colesberg, right onto R58 to Lady Grey, right onto R393 to Sterkspruit onto Palmiet at Telle Bridge and return along the same route.

L79 - KHAYELITSHA - LADY FRERE - From taxi rank at the Trek Garage in Lansdowne Road, Khayelitsha, left into Mew Way, left onto R300, onto N1 along N1 to Beaufort West into Donkin Street, right into Voortrekker Street, into R61, along R61 to Aberdeen, left onto R57 to Graaf Reinet, then along the R61 to queenstown straight to Lady Frere and return.

L80 - KHAYELITSHA - WILLOWVALE - FROM TAXI RANK AT THE TREK GARAGE IN LANSDOWNE ROAD KHAYELITSHA, LEFT INTO MEW WAY, LEFT ONTO R300, ONTO N1 ALONG N1 TO BEAUFORT WEST, INTO DONKIN STREET, RIGHT INTO VOORTREKKER STREET, INTO R61, ALONG R61 TO ABERDEEN, LEFT ONTO R57 TO GRAAFF REINET, THEN ALONG THE R61 TO QUEENSTOWN, COFIMVABA, TSOMO, NGQAMAKHWE, BUTTERWORTH, IDUTYWA STRAIGHT TO WILLOWVALE AND RETURN.

M38 - KHAYELITSHA - UMTATA - FROM KHAYELITSHA TO UMTATA VIA PAARL, WORCESTER, TOUWSRIVER, LEEU GAMKA, BEAUFORT WEST, ABERDEEN, GRAAFF REINET, CRADOCK, TARKASTAD, QUEENSTOWN AND RETURN SUBJECT TO THE CONDITION THAT NO PERSONS MAY BE PICKED UP ON THE FORWARD JOURNEY AFTER LEAVING KHAYELITSHA AND ON THE RETURN JOURNEY NO PASSENGERS MAY BE PICKED UP AFTER LEAVING UMTATA AND NOT BE SET DOWN BEFORE REACHING KHAYELITSHA.

M39 - KHAYELITSHA - EAST LONDON - FROM KHAYELITSHA VIA SOMERSET WEST, SWELLENDAM, RIVERSDALE, GEORGE, KNYSNA, HUMANSDORP, PORT ELIZABETH, GRAHAMSTOWN, PEDDIE, KING WILLIAMS TOWN TO EAST LONDON AND RETURN SUBJECT TO THE CONDITION THAT NO PERSONS MAY BE PICKED UP ON THE FORWARD JOURNEY AFTER LEAVING KHAYELITSHA AND ON THE RETURN JOURNEY NO PERSONS TO BE PICKED UP AFTER LEAVING EAST LONDON AND NOT SET DOWN BEFORE REACHING KHAYELITSHA.

M40 - KHAYELITSHA - ST MARKS - FROM KHAYELITSHA VIA PAARL, WORCESTER, TOUWSRIVER, LEEU GAMKA, BEAUFORT WEST, ABERDEEN, GRAAFF REINET, CRADOCK, TARKASTAD, QUEENSTOWN TO ST MARKS AND RETURN SUBJECT TO THE CONDITION THAT NO PERSONS MAY BE PICKED UP ON THE FORWARD JOURNEY AFTER LEAVING KHAYELITSHA AND ON THE RETURN JOURNEY NO PERSONS MAY BE SET DOWN BEFORE REACHING KHAYELITSHA.

M41 - KHAYELITSHA - EAST LONDON - FROM KHAYELITSHA VIA PAARL, WORCESTER, TOUWSRIVER, LAINGSBURG, LEEU GAMKA, BEAUFORT WEST, ABERDEEN, PEARSTON, SOMERSET EAST, COOKHOUSE, ADELAIDE, FORT BEAUFORT TO MDALA AND FROM TANDALA TO EAST LONDON VIA KING WILLIAMS TOWN AND RETURN SUBJECT TO THE CONDITION THAT NO PERSONS MAY BE PICKED UP ON THE FORWARD JOURNEY AFTER LEAVING KHAYELITSHA AND ON THE RETURN JOURNEY NO PERSONS MAY BE SET DOWN BEFORE REACHING KHAYELITSHA.

M44 - KHAYELITSHA - MATATIELE - FROM THE TAXI RANK AT THE TREK GARAGE IN LANSDOWNE ROAD KHAYELITSHA, LEFT INTO MEW WAY, LEFT ONTO R300, ONTO N1 ALONG N1 TO BEAUFORT WEST, INTO DONKIN STREET, RIGHT INTO VOORTREKKER STREET, INTO R61 TO ABERDEEN, LEFT ONTO R57 TO GRAAF REINETT, LEFT ONTO N10 TO MIDDELBURG, LEFT ONTO R58 TO STEYNSBURG, MOLTENO, DORDRECHT, ELLIOT, INDWE, MACLEAR, MOUNT FLETCHER STRAIGHT TO MATATIELE AND RETURN THE SAME ROUTE.

M51 - KHAYELITSHA - MATATIELE - FROM TAXI RANK AT THE TREK GARAGE IN LANSDOWNE ROAD KHAYELITSHA, LEFT INTO MEW-WAY, LEFT ONTO R300, ONTO N1 ALONF N1 TO BEAUFORT WEST, INTO DONKIN STREET, RIGHT INTO VOORTREKKER STREET, INTO R61 TO ABERDEEN, LEFT ONTO R57 TO GRAAF REINET, LEFT ONTO N10 TO MIDDELBURG, LEFT ONTO R58 TO STEYNSBURG, MOLTENO, DORDRECHT, ELLIOT, INDWE, MACLAER, MOUNT FLETCHER STRAIGHT TO MATATIELE AND RETURN THE SAME ROUTE.

N89 - KHAYELITSHA - CALA - FROM TAXI RANK AT THE TREK GARAGE IN LANSDOWNE ROAD KHAYELITSHA LEFT INTO MEW WAY ONTO R300, ONTO N1 ALONG N1 VIA BEAUFORT WEST INTO DONKIN STREET, RIGHT INTO VOORTREKKER ROAD STREET, INTO R61 ALONG R61 VIA ABERDEEN LEFT ONTO R57 VIA GRAAF REINET, LEFT ONTO N10 VIA MIDDLEBURG, LEFT ONTO R58 VIA STEYNSBURG, MOLTENO, DORDRECHT, ELLIOT, INDWE TO CALA AND RETURN ALONG THE SAME ROUTE.

O60 - KHAYELITSHA - MDANTSANE - FROM KHAYELITSHA LEFT INTO MEW WAY, LEFT ONTO R300, RIGHT ONTO N1 ALONG N1 TO BEAUFORT WEST RIGHT ONTO R61 TO ABERDEEN, RIGHT ONTO R63 TO KEISKAMMAHOEK, PROCEED ALONG R352 TO TANDALA, LEFT ONTO N2 TO KING WILLIAMS TOWN, RIGHT INTO WELLINGTON STREET TO TAXI RANK IN KING WILLIAMS TOWN, MDANTSANE AND RETURN THE SAME ROUTE.

O61 - KHAYELITSHA - MDANTSANE - FROM KHAYELITSHA LEFT INTO MEW WAY, RIGHT ONTO N2, PAST SOMERSET WEST, GRABOUW, CALEDON, SWELLENDAM, RIVERSDALE, GEORGE, KNYSNA, HUMANSDORP, PORT ELIZABETH, GRAHAMSTOWN TO FISH RIVER NEAR PEDDIE AND RAY, TO KING WILLIAMS TOWN MDANTSANE AND RETURN THE SAME ROUTE.

O62 - KHAYELITSHA - UMATA - FROM KHAYELITSHA LEFT ONTO R300, ONTO N1 ALONG N1 TO BEAUFORT WEST, RIGHT INTO R61 TOWARDS GRAAFF REINET, PEARSTON THROUGH JANSENVILLE, SOMERSET EAST, ADELAIDE, FORT BEAUFORT, MADALA, ALICE, KING WILLIAMSTOWN, BISHO, KOMGA, BUTTERWORTH, IDUTYWA, UMTATA AND RETURN THE SAME ROUTE.

O63 - KHAYELISTHA - QUEENSTOWN - FROM KHAYELITSHA LEFT ONTO R300 ONTO N1, ALONG N1 TO BEAUFORT WEST, RIGHT INTO R61 TOWARDS GRAAFF REINET, PEARSTON, THROUGH JANSENVILLE, SOMERSET EAST, ADELAIDE, FORT BEAUFORT, TURN LEFT SEYMOUR, SADA, WHITTLESEA, CATHCART, QUEENSTOWN AND RETURN THE SAME ROUTE.

O64 - KHAYELITSHA - EAST LONDON - FROM KHAYELITSHA LEFT INTO MEW WAY, RIGHT ONTO N2, PAST SOMERSET WEST, GRABOUW, CALEDON, SWELLENDAM, RIVERSDALE, GEORGE, KNYSNA, HUMANSDORP, PORT ELIZABETH, GRAHAMSTOWN, FORT BEAUFORT, ALICE, KING WILLIAMS TOWN, MDANTSANE TO EAST LONDON AND RETURN THE SAME ROUTE.

P74 - KHAYELITSHA - EAST LONDON - FROM KHAYELITSHA LEFT INTO MEW WAY RIGHT ONTO N2, PAST SOMERSET WEST, GRABOUW, CALEDON, SWELLENDAM, RIVERDALE, GEORGE, KNYSNA, HUMANSDORP, PORT ELIZABETH, GRAHAMSTOWN, FORT BEAUFORT, ALICE, KING WILLIAMS TOWN, MDANTSANE TO EAST LONDON AND RETURN THE SAME ROUTE.

R28 - KHAYELITSHA - TSOLO - FROM KHAYELITSHA, LEFT INTO LANSDOWNE ROAD, LEFT INTO MEW WAY, LEFT ONTO N2 OFF - RAMP TO THE R300, ONTO N1 TO BEAUFORT WEST INTO DONKIN STREET, RIGHT INTO VOORTREKKER INTO R61 TO ABERDEEN, LEFT ONTO R57 TO GRAAF REINET LEFT ONTO N10 TO MIDDELBURG, LEFT ONTO R58 TO STEYNBURG, MOLTENO, DORDRECHT, ELLIOT, MACLEAR, TSOLO AND RETURN ALONG THE SAME ROUTE.

R29 - KHAYELITSHA - EAST LONDON - FROM KHAYELITSHA, LEFT INTO LANSDOWNE ROAD, LEFT INTO MEW WAY, RIGHT ONTO N2 PROCEED ALONG THE N2 PAST SOMERSET WEST, GRABOUW, CALEDON, SWELLENDAM, RIVERSDAL, GEORGE, KNYSNA, HUMANSDORP, PORT ELIZABETH, GRAHAMSTOWN, FORT BEAUFORT, ALICE, KING WILLIAMS TOWN, MDANTSANE, EAST LONDON AND RETURN ALONG THE SAME ROUTE.

R30 - KHAYELITSHA - UMTATA - FROM KHAYELITSHA LEFT INTO LANSDOWNE ROAD, LEFT INTO MEW WAY, LEFT ONTO N2 OFF - RAMP TO THE R300 ONTO N1 TO BEAUFORT WEST RIGHT ONTO R61 TOWARDS GRAAF REINET, PEARSTON THROUGH JANSENSVILLE, SOMERSET EAST, ADELAIDE, ALICE, FORT BEAUFORT, MADALA, KING WILLIAMS TOWN, BISHO, MDANTSANE, EAST LONDON AND RETURN ALONG THE SAME ROUTE.

S37 - KHAYELITSHA - EAST LONDON - FROM KHAYELITSHA, LEFT INTO LANSDOWNE ROAD, LEFT INTO MEW WAY, LEFT ONTO N2 OFF-RAMP TO THE R300, ONTO THE N1 PROCEED ALONG THE N1 TO BEAUFORT WEST, RIGHT INTO R61 TOWARDS GRAAF REINET, PEARSTON THROUGH JANSENVILLE, SOMERSET EAST, ADELAIDE, ALICE, FORT BEAUFORT, MADALA, KING WILLIAMS TOWN, BISHO, MDANTSANE, EAST LONDON AND RETURN ALONG THE SAME ROUTE.

S38 - KHAYELITSHA - TELLE BRIDGE - FROM KHAYELITSHA, LEFT INTO LANSDOWNE ROAD, LEFT INTO MEW WAY, LEFT ONTO N2 OFF-RAMP TO THE R300, ONTO THE N1 PROCEED ALONG THE N1 TO BEAUFORT WEST, THREE SISTERS, RICHMOND, HANOVER, COLESBURG, VENTERSTAD, BURGERSDORP, ALIWAL NORTH, LADY GREY RIGHT ONTO R393 TO STERKSPRUIT, PALMIET AT TELLE BRIDGE AND RETURN.

S39 - KHAYELITSHA - UMTATA - FROM KHAYELITSHA, LEFT INTO LANSDOWNE ROAD, LEFT INTO MEW WAY, LEFT ONTO N2 OFF-RAMP TO THE R300, ONTO N1 TO BEAUFORT WEST INTO DONKIN STREET, RIGHT INTO VOORTREKKER ROAD INTO R61 ALONG R61 TO ABERDEEN, LEFT ONTO R57 TO GRAAF REINET THEN ALONG THE R61 TO QUEENSTOWN, COFIMVABA, ENGCOBO STRAIGHT TO UMTATA AND RETURN.

S52 - KHAYELITSHA - EAST LONDON - From Khayelitsha , left into Lansdowne Road, left into Mew Way, left onto N2 off-ramp to the R300, onto the N1 procered along the N1 to Beayfort West, right into R61 towards Graaf Reinet, Pearston through Jansenville, Somerset East, Adelaide, Alice, Fort Beaufort, Madala, King Williams Town, Bisho, Mdantsane, East London and return along the same route.

S61 - KHAYELITSHA - TSOLO - From Khayelitsha, left into Lansdowne Road, left into Mew Way, left onto N2 off-ramp to the R300, onto N1 to Beaufort West into Donkin Street, right into Voortrekker Road into R61 to Aberdeen, left onto R57 to Graaf Reinet left onto N10 to Middelburg, left onto R58 to Steynburg, Molteno, Dordrecht, Elliot, Indwe, Maclear, Tsolo and return along the same route.

S74 - KHAYELITSHA - TELLE BRIDGE - From Khayelitsha, left into Lansdowne Road, left into Mew Way, left onto N2 off-ramp to the R300, onto the N1 proceed along the N1 to Beaufort West, Three Sisters, Richmond, Hanover, Colesburg, Venterstad, Burgersdorp, Aliwal North, Lady Grey, right onto R393 to Sterkspruit, Palmiet at Telle Bridge and return.

S75 - KHAYELITSHA - UMTATA - FROM KHAYELITSHA, LEFT INTO LANSDOWNE ROAD, LEFT INTO MEW WAY, LEFT ONTO N2 OFF-RAMP TO THE R300, ONTO N1 TO BEAUFORT WEST INTO DONKIN STREET, RIGHT INTO VOORTREKKER ROAD INTO R61 ALONG R61 TO ABERDEEN, LEFT ONTO R57 TO GRAAF REINET THEN ALONG THE R61 TO QUEENSTOWN, COFIMVABA, ENGCOBO STRAIGHT TO UMTATA AND RETURN.

W24 - KHAYELITSHA - UMTATA - From Khayelitsha Site C Long Distance Minibus Taxi Rank, situated off Solomon Tshuku Avenue, left into Solomon Tshuku, left into Jephta K Mosemela Road, left onto Mew Way, left onto N2 off-ramp onto the N2, proceed straight along the N2, right onto R300 off-ramp straight onto the R300, right onto N1 off-ramp, proceed straight onto the N1 Off-ramp, proceed straight onto the N1 towards Beaufort West, Aberdeen, Graaff-Reinet, Cradock, Sada, Queenstown, Cofimvaba, Engcobo to Umtata and return along the same route.

W25 - KHAYELITSHA - UMTATA - From Khayelitsha Site C Long Distance Minibus Taxi Rank, situated off Solomon Tshuku Avenue, left into Solomon Tshuku, left into Jephta K Masemola Road, left onto Mew Way, left onto N2 Off-Ramp onto the N2, proceed straight along the N2, right onto R300 off-ramp straight onto the R300, right onto N1 off-ramp, proceed straight onto the N1 towards Beaufort West, Aberdeen, Graaff-Reinet, Cradock, Sada, Queenstown, Cofimvaba, Tsomo, Butterworth, Idutywa, Centane, Willowvale to Umtata and return along the same route.

App. No: Applicant:	2020-01-1091 WILLIAMS, ETHEL NOKUZOLA	App. Type: Seating Capacity:	Apply for a New Operating Licence 15
ld No:	6511040847089	Address:	3 Bokwe street Kwanonqaba Mossel Bay , DAGAMASKOP, MOSSEL BAY, 6506

#### Licence No:

# Local Minibus Taxi

858 - MOSSEL BAY - MOSSEL BAY - From the Taxi Rank in Mossel Bay to points within the Municipal Area of Mossel Bay and return.

#### Long Distance (Unscheduled)

N1 - MOSSELBAY - STERKSPRUIT - FROM MOSSELBAY TAXI RANK MAYIXHALE STREET, KWANONQABA RANK, LEFT IN LOUIS FOURIE ROAD, LEFT IN LINK ROAD ON N2 OFFRAMP, GEORGE AIRPORT (MR347), JOIN TR101 TO BLANCO AND PROCEED WITH N9, UNIONDALE, WILLOWMORE, ABERDEEN, GRAAF-REINETTE, MIDDELBURG, TURN LEFT JOIN R61, TO STEYNBURG, PROCEED STRAIGHT AND TURN LEFT, BURGERSDORP, ALIWAL NORTH, TURN LEFT, LADY GREY, TURN LEFT TO STERKSPRUIT AND RETURN, SUBJECT TO THE CONDITION THAT NO PASSENGERS ARE TO BE PICKED UP AFTER LEAVING MOSSELBAY AND ON THE RETURN JOURNEY THAT NO PASSENGERS ARE TO BE SET DOWN BEFORE REACHING MOSSELBAY.

N2 - MOSSELBAY - UMTATA - FROM MOSSELBAY TAXI RANK MAYIXHALE STREET, KWANONQABA RANK, LEFT IN LOUIS FOURIE ROAD, LEFT IN LINK ROAD ON N2 OFFRAMP, VIA GEORGE AIRPORT (MR347), JOIN TR101 TO BLANCO AND PROCEED WITH N9, UNIONDALE, WILLOWMORE, ABERDEEN, GRAAF-REINETTE, TURN RIGHT TO CRADOCK, TARKASTAD, QUEENSTOWN, COFIMVABA, ENGCOBO, UMTATA AND RETURN SUBJECT TO THE CONDITION THAT NO PASSENGERS ARE TO BE PICKED UP AFTER LEAVING MOSSELBAY AND ON THE RETURN JOURNEY THAT NO PASSENGERS TO BE SET DOWN BEFORE REACHING MOSSELBAY.

P79 - MOSSELBAY - LUSIKISIKI - FROM MOSSEL BAY VIA N2, GEORGE, KNYSNA, PLETTENBERG BAY, TSITSIKAMA, PORT ELIZABETH, UITENHAGE, COLCHESTER, CRADOCK, PORT ALFRED, GRAHAMSTOWN, PEDDIE, KING WILLIAMSTOWN, BISHO, KOMGA, BUTTERWORTH, IDUTYWA, UMTATA TO LUSIKISIKI AND RETURN.

App. No:	2020-01-1094	App. Type:	Apply for a New Operating Licence
Applicant:	ATWELL, BUYE VUYANI	Seating Capacity:	15
ld No:	6601017671081	Address:	46 AQUARIUS ROAD, OCEAN VIEW, 1775
Licence No:			

#### Local Minibus Taxi

611 - KHAYELITSHA - SOMERSET WEST - From The Taxi Rank in Khayelitsha, left into Baden Powell Drive, along Baden Powell Drive, right onto N2, along N2, left into Victoria Road Somerset West, right into Andries Pretoruis Street to Taxi Rank at O K Bazaars in Somerset West and return along the same route subject to the following conditions: no passengers are loaded at Somerset West and that no ranking takes place in Somerset West.

D98 - KHAYELITSHA - GRABOUW - From Taxi Rank in Site C Khayelitsha, into Hoza Street, left into Lansdowne Road Ext, left into Baden Powell Drive, right onto N2, along N2, left into Ou Kaapse Road Grabouw, into Main Road to Taxi Rank at the Plain Grabouw and return along the same route subject to the condition that no passengers are picked up after leaving Khayelitsh on the forward journey and on the return journey no passengers are dropped off before reaching Khayelitsha.

E79 - KUWAIT - HARARE - From Taxi Rank in Site C Kuwait, left into Solomon Tshuku Street, left into Maphongwana Ave, right into Lansdowne Road, into Luzuko and Driftsand, into Old Faure Road, back into Lansdowne Road, right into Mew Way, left into Pama Road, right into Kusana Road, right into Makabeni Road, left into Spine Road, left into Ntlazane Road, right into Steve Biko Road, left into Bukwayo Road, right into Ncumo Road, right into Funza Street, into Kuyasa, into Walter Sisulu Road, into Makaya Oscar Mpetha, into Tambo Road, into Batandwa Ndondo Road to Harare and return along the same route.

E80 - KUWAIT - MAKAZA - From Taxi Rank in Site C Kuwait, left into Solomon Tshuku Street, left into Maphongwana Ave, right into Lansdowne Road, into Luzuko and Driftsand, into Old Faure Road, back into Lansdowne Road, right into Mew Way, left into Pama Road, right into Kusana Road, right into Makabeni Road, left into Spine Road, into Lwandle Drive, into Albertina Sisulu, into Mongezi Road, into Lawulo, right into Lansdowne Road, right into Lindela Road to Makaza and return along the same route.

E81 - KUWAIT - MACASSAR - From Taxi Rank in Site C Kuwait, right into Solomon Tshuku Street, left into Lansdowne Road, right into Mew Way, left into Pama Road, left into Bonga Drive (M45), into Sulani Drive, into Nyathi Ave, into Lansdowne Road, right into Fukutha Road, into Cekecha Road to Macassar and return along the same route.

P26 - KHAYELITSHA - STELLENBOSCH - FROM KHAYELITSHA TAXI RANK INTO BADEN POWEL DRIVE ALONG BADEN POWELL DRIVE RIGHT ONTO ANNADALE ROAD LEFT ONTO BOULEVARD ROAD R44 ALONG BOULEVARD R44 RIGHT INTO DORP STREET ALONG DORP STREET TO TAXI RANK IN STELLENBOSCH AND RETURN ALONG THE SAME ROUTE.

P27 - KHAYELITSHA - STELLENBOSCH - FROM KHAYELITSHA TAXI RANK LEFT INTO BADEN POWELL DRIVE ALONG BADEN POWELL RIGHT INTO ADAMS TAS ROAD ALONG ADAM TAS ROAD RIGHT INTO DORP STREET TO TAXI RANK IN STELLENBOSCH AND RETURN ALONG THE SAME ROUTE.

R96 - KHAYELITSHA - SOMERSET WEST VIA SOMERSET MALL - FROM KHAYELITSHA MINIBUS TAXI RANK (MAKHAZA) SITUATED ON TH C/O LANSDOWNE ROAD AND TUTU AVENUEM LEFT INTO LANSDOWNE ROAD, LEFT INTO BADEN POWELL ROAD, PROCEED ALONG BADEN POWELL ROAD, RIGHT ONTO THE N2 PROCEED STRAIGHT ALONG THE N2 THEN TURN LEFT ONTO R44 (BROADWAY ROAD) OFF-RAMP RIGHT INTO BROADWAY ROAD, LEFT INTO SOMERSET MALL (DROP OFF ONLY) PROCEED INTO DE BEERS AVENUE, OVER DE BEERS AVENUE STRAIGHT INTO LINK ROAD, RIGHT INTO VICTORIA ROAD PROCEED STRAIGHT ALONG VICTORIA ROAD, RIGHT INTO REITZ STREET, LEFT INTO CHURCH STREET TO SOMERSET WEST PUBLIC TRANSPORT INTERCHANGE (DROP OFF ONLY). SUBJECT TO THE CONDITION THAT NO LOADI OR RANKING TAKES PLACE IN SOMERSET WEST AREA.

S18 - KHAYELITSHA - STELLENBOSCH - From Khayelitsha taxi rank left to Baden Powell Drive, right to Adam Tas road, right to Merriman Street, right to Bird Street into Meul Street, left to Piet Retief Street, right into Vrede Street and left into Koch Street into Van Reed Street, left into R44 and right into Annandale joining Baden Powell Drive then return to Khayelitsha.

#### Long Distance (Unscheduled)

536 - KHAYELITSHA - UMTATA - From the Trek Garage in Lansdowne Road Khayelitsha, left into Mew Way, left onto N2, left onto R300, onto N1, along N1 until Beaufort West, right into R61, along R61 until Umtata, R61 becomes Main Road Umtata to Taxi Rank in Main Road Umtata and return along the same route.

537 - KHAYELITSHA - EAST LONDON - From the Trek Garage in Lansdowne Road Khayelitsha, left into Mew Way, left onto N2, left onto R300, onto N1, along N1 until Beaufort West, right into R61, along R61 towards Graaff Reinette, turn right to Port Elizabeth, through Jansenville, Somerset East, Adelaide, Fort Beaufort, Madala, Alice, King Williams Town to East London and return along the same route.

C38 - KHAYELITSHA - QUEENSTOWN - From the Taxi Rank at the Trek Garage in Lansdowne Road Khayelitsha, left into Mew Way, left onto R300, onto N1, along N1 to Beaufort West, into Donkin Street, right into Voortrekker Street, into R61, along R61 to Aberdeen, left onto R57 to Graaff Reinet, then along the R61 to Queenstown, right into Robertson Road, right into Calderwood Street to Taxi Rank in Calderwood Street Queenstown and return along the same route.

E20 - KHAYELITSHA - TSOLO - From Taxi Rank at The Trek Garage Khayelitsha, into Lansdowne Road, left into Mew Way, left onto N2, along N2, left onto R300 towards N1, onto N1, along N1 to Richmond, right onto R398, along R398 to Middelburg, onto R56, along R56 to Indwe, right onto R396, along R396 to Taxi Rank at Tsolo and return along the same route.

E8 - KHAYELITSHA - EAST LONDON - From Taxi Rank at The Trek Garage in Khayelitsha, into Lansdowne Road, left into Mew Way, right onto N2, along N2 to Port Elizabeth, into R72, along R72 to Taxi Rank in East London and return along the same route.

E9 - KHAYELITSHA - EAST LONDON - From Taxi Rank at The Trek Garage in Khayelitsha, into Lansdowne Road, left into Mew Way, right onto N2, along N2 to King Williamstown, along N2 to the Amalinda off-ramp inEast London, proceed along the off-ramp to the Stop Street, turn right into Voortrekker Road and proceed along Voortrekker Road which becomes Amalinda Main Road to the Frere Hospital, turn right into Lennox Road and proceed to the 4 Way stop at the Oriental Plaza, proceed along Milner Road to the Stop Street, turn right into St. John's Road to the robot, then turn left into Nort West Express Way, proceed along North West Express Way which becomes Buffalo Street, turn into East London taxi City rank and return along the same route.

E97 - KHAYELITSHA - MDANTSANE - From Taxi Rank at The Trek Garage in Khayelitsha, into Lansdowne Road, left into Mew Way, right onto N2, along N2 to Port Elizabeth, into R72, along R72 to Taxi Rank in Mdantsane and return along the same route subject to the condition that on the forward journey no passengers are picked -up after leaving Khayelitsha and on the return journey no passengers are dropped-off before reaching Khayelitsha.

E98 - KHAYELITSHA - UMTATA - From the Taxi Rank at the Trek Garage in Lansdowne Road Khayelitsha, left into Mew Way, left onto R300, onto N1, along N1 to Beaufort West, into Donkin Street, right into Voortrekker Street, into R61, along R61 to Aberdeen, left onto R57 to Graaff Reinet, then along the R61 to Queenstown, right into Robertson Road, right into Calderwood Street to Taxi Rank in Calderwood Street Queenstown, into R61 to Taxi Rank in Umtata and return along the same route.

E99 - KHAYELITSHA - MDANTSANE - From the Trek Garage in Lansdowne Road Khayelitsha, left into Mew Way, left onto N2, left onto R300, onto N1, along N1 to Beaufort West, right into R61, along R61 towards Graaff Reinette, turn right to Port Elizabeth, through Jansenville, Somerset East, Adelaide, Fort Beaufort, Madala, Alice, King Williams Town to Mdantsane and return along the same route subject to the condition that on the forward journey no passengers are picked -up after leaving Khayelitsha and on the return journey no passengers are dropped-off before reaching Khayelitsha.

F44 - KHAYELITSHA - IDUTYWA - From Taxi Rank at Trek Garage in Lansdowne Road Khayelitsha, left into Mew Way, left onto N2, along N2 to R300, onto R300 to N1, onto N1 to Worcester, right onto R60 through Robertson and Ashton, right to Swellendam, left onto N2, along N2 to Colchester, right into R72 to East London, left onto N2 to Idutywa and return along the same route.

F55 - KHAYELITSHA - KING WILLIAMSTOWN - From Taxi Rank at The Trek Garage in Khayelitsha, into Lansdowne Road, left into Mew Way, right onto N2, along N2 to King Williamstown and return along the same route.

F61 - KHAYELITSHA - TELLE BRIDGE - From Taxi Rank at Trek Garage in Lansdowne Road Khayelitsha, left into Mew Way, left onto N2, along N2 to R300, onto R300 to N1, onto N1 to to Colesberg, right onto R58 to Lady Grey, right onto R393 to Sterkspruit onto Palmiet at Telle Bridge and return along the same route.

L79 - KHAYELITSHA - LADY FRERE - From taxi rank at the Trek Garage in Lansdowne Road, Khayelitsha, left into Mew Way, left onto R300, onto N1 along N1 to Beaufort West into Donkin Street, right into Voortrekker Street, into R61, along R61 to Aberdeen, left onto R57 to Graaf Reinet, then along the R61 to queenstown straight to Lady Frere and return.

L80 - KHAYELITSHA - WILLOWVALE - FROM TAXI RANK AT THE TREK GARAGE IN LANSDOWNE ROAD KHAYELITSHA, LEFT INTO MEW WAY, LEFT ONTO R300, ONTO N1 ALONG N1 TO BEAUFORT WEST, INTO DONKIN STREET, RIGHT INTO VOORTREKKER STREET, INTO R61, ALONG R61 TO ABERDEEN, LEFT ONTO R57 TO GRAAFF REINET, THEN ALONG THE R61 TO QUEENSTOWN, COFIMVABA, TSOMO, NGQAMAKHWE, BUTTERWORTH, IDUTYWA STRAIGHT TO WILLOWVALE AND RETURN.

M38 - KHAYELITSHA - UMTATA - FROM KHAYELITSHA TO UMTATA VIA PAARL, WORCESTER, TOUWSRIVER, LEEU GAMKA, BEAUFORT WEST, ABERDEEN, GRAAFF REINET, CRADOCK, TARKASTAD, QUEENSTOWN AND RETURN SUBJECT TO THE CONDITION THAT NO PERSONS MAY BE PICKED UP ON THE FORWARD JOURNEY AFTER LEAVING KHAYELITSHA AND ON THE RETURN JOURNEY NO PASSENGERS MAY BE PICKED UP AFTER LEAVING UMTATA AND NOT BE SET DOWN BEFORE REACHING KHAYELITSHA.

M39 - KHAYELITSHA - EAST LONDON - FROM KHAYELITSHA VIA SOMERSET WEST, SWELLENDAM, RIVERSDALE, GEORGE, KNYSNA, HUMANSDORP, PORT ELIZABETH, GRAHAMSTOWN, PEDDIE, KING WILLIAMS TOWN TO EAST LONDON AND RETURN SUBJECT TO THE CONDITION THAT NO PERSONS MAY BE PICKED UP ON THE FORWARD JOURNEY AFTER LEAVING KHAYELITSHA AND ON THE RETURN JOURNEY NO PERSONS TO BE PICKED UP AFTER LEAVING EAST LONDON AND NOT SET DOWN BEFORE REACHING KHAYELITSHA.

M40 - KHAYELITSHA - ST MARKS - FROM KHAYELITSHA VIA PAARL, WORCESTER, TOUWSRIVER, LEEU GAMKA, BEAUFORT WEST, ABERDEEN, GRAAFF REINET, CRADOCK, TARKASTAD, QUEENSTOWN TO ST MARKS AND RETURN SUBJECT TO THE CONDITION THAT NO PERSONS MAY BE PICKED UP ON THE FORWARD JOURNEY AFTER LEAVING KHAYELITSHA AND ON THE RETURN JOURNEY NO PERSONS MAY BE SET DOWN BEFORE REACHING KHAYELITSHA.

M41 - KHAYELITSHA - EAST LONDON - FROM KHAYELITSHA VIA PAARL, WORCESTER, TOUWSRIVER, LAINGSBURG, LEEU GAMKA, BEAUFORT WEST, ABERDEEN, PEARSTON, SOMERSET EAST, COOKHOUSE, ADELAIDE, FORT BEAUFORT TO MDALA AND FROM TANDALA TO EAST LONDON VIA KING WILLIAMS TOWN AND RETURN SUBJECT TO THE CONDITION THAT NO PERSONS MAY BE PICKED UP ON THE FORWARD JOURNEY AFTER LEAVING KHAYELITSHA AND ON THE RETURN JOURNEY NO PERSONS MAY BE SET DOWN BEFORE REACHING KHAYELITSHA.

M44 - KHAYELITSHA - MATATIELE - FROM THE TAXI RANK AT THE TREK GARAGE IN LANSDOWNE ROAD KHAYELITSHA, LEFT INTO MEW WAY, LEFT ONTO R300, ONTO N1 ALONG N1 TO BEAUFORT WEST, INTO DONKIN STREET, RIGHT INTO VOORTREKKER STREET, INTO R61 TO ABERDEEN, LEFT ONTO R57 TO GRAAF REINETT, LEFT ONTO N10 TO MIDDELBURG, LEFT ONTO R58 TO STEYNSBURG, MOLTENO, DORDRECHT, ELLIOT, INDWE, MACLEAR, MOUNT FLETCHER STRAIGHT TO MATATIELE AND RETURN THE SAME ROUTE.

M51 - KHAYELITSHA - MATATIELE - FROM TAXI RANK AT THE TREK GARAGE IN LANSDOWNE ROAD KHAYELITSHA, LEFT INTO MEW-WAY, LEFT ONTO R300, ONTO N1 ALONF N1 TO BEAUFORT WEST, INTO DONKIN STREET, RIGHT INTO VOORTREKKER STREET, INTO R61 TO ABERDEEN, LEFT ONTO R57 TO GRAAF REINET, LEFT ONTO N10 TO MIDDELBURG, LEFT ONTO R58 TO STEYNSBURG, MOLTENO, DORDRECHT, ELLIOT, INDWE, MACLAER, MOUNT FLETCHER STRAIGHT TO MATATIELE AND RETURN THE SAME ROUTE.

N89 - KHAYELITSHA - CALA - FROM TAXI RANK AT THE TREK GARAGE IN LANSDOWNE ROAD KHAYELITSHA LEFT INTO MEW WAY ONTO R300, ONTO N1 ALONG N1 VIA BEAUFORT WEST INTO DONKIN STREET, RIGHT INTO VOORTREKKER ROAD STREET, INTO R61 ALONG R61 VIA ABERDEEN LEFT ONTO R57 VIA GRAAF REINET, LEFT ONTO N10 VIA MIDDLEBURG, LEFT ONTO R58 VIA STEYNSBURG, MOLTENO, DORDRECHT, ELLIOT, INDWE TO CALA AND RETURN ALONG THE SAME ROUTE.

O60 - KHAYELITSHA - MDANTSANE - FROM KHAYELITSHA LEFT INTO MEW WAY, LEFT ONTO R300, RIGHT ONTO N1 ALONG N1 TO BEAUFORT WEST RIGHT ONTO R61 TO ABERDEEN, RIGHT ONTO R63 TO KEISKAMMAHOEK, PROCEED ALONG R352 TO TANDALA, LEFT ONTO N2 TO KING WILLIAMS TOWN, RIGHT INTO WELLINGTON STREET TO TAXI RANK IN KING WILLIAMS TOWN, MDANTSANE AND RETURN THE SAME ROUTE.

O61 - KHAYELITSHA - MDANTSANE - FROM KHAYELITSHA LEFT INTO MEW WAY, RIGHT ONTO N2, PAST SOMERSET WEST, GRABOUW, CALEDON, SWELLENDAM, RIVERSDALE, GEORGE, KNYSNA, HUMANSDORP, PORT ELIZABETH, GRAHAMSTOWN TO FISH RIVER NEAR PEDDIE AND RAY, TO KING WILLIAMS TOWN MDANTSANE AND RETURN THE SAME ROUTE.

O62 - KHAYELITSHA - UMATA - FROM KHAYELITSHA LEFT ONTO R300, ONTO N1 ALONG N1 TO BEAUFORT WEST, RIGHT INTO R61 TOWARDS GRAAFF REINET, PEARSTON THROUGH JANSENVILLE, SOMERSET EAST, ADELAIDE, FORT BEAUFORT, MADALA, ALICE, KING WILLIAMSTOWN, BISHO, KOMGA, BUTTERWORTH, IDUTYWA, UMTATA AND RETURN THE SAME ROUTE.

O63 - KHAYELISTHA - QUEENSTOWN - FROM KHAYELITSHA LEFT ONTO R300 ONTO N1, ALONG N1 TO BEAUFORT WEST, RIGHT INTO R61 TOWARDS GRAAFF REINET, PEARSTON, THROUGH JANSENVILLE, SOMERSET EAST, ADELAIDE, FORT BEAUFORT, TURN LEFT SEYMOUR, SADA, WHITTLESEA, CATHCART, QUEENSTOWN AND RETURN THE SAME ROUTE.

O64 - KHAYELITSHA - EAST LONDON - FROM KHAYELITSHA LEFT INTO MEW WAY, RIGHT ONTO N2, PAST SOMERSET WEST, GRABOUW, CALEDON, SWELLENDAM, RIVERSDALE, GEORGE, KNYSNA, HUMANSDORP, PORT ELIZABETH, GRAHAMSTOWN, FORT BEAUFORT, ALICE, KING WILLIAMS TOWN, MDANTSANE TO EAST LONDON AND RETURN THE SAME ROUTE.

P74 - KHAYELITSHA - EAST LONDON - FROM KHAYELITSHA LEFT INTO MEW WAY RIGHT ONTO N2, PAST SOMERSET WEST, GRABOUW, CALEDON, SWELLENDAM, RIVERDALE, GEORGE, KNYSNA, HUMANSDORP, PORT ELIZABETH, GRAHAMSTOWN, FORT BEAUFORT, ALICE, KING WILLIAMS TOWN, MDANTSANE TO EAST LONDON AND RETURN THE SAME ROUTE.

R28 - KHAYELITSHA - TSOLO - FROM KHAYELITSHA, LEFT INTO LANSDOWNE ROAD, LEFT INTO MEW WAY, LEFT ONTO N2 OFF - RAMP TO THE R300, ONTO N1 TO BEAUFORT WEST INTO DONKIN STREET, RIGHT INTO VOORTREKKER INTO R61 TO ABERDEEN, LEFT ONTO R57 TO GRAAF REINET LEFT ONTO N10 TO MIDDELBURG, LEFT ONTO R58 TO STEYNBURG, MOLTENO, DORDRECHT, ELLIOT, MACLEAR, TSOLO AND RETURN ALONG THE SAME ROUTE.

R29 - KHAYELITSHA - EAST LONDON - FROM KHAYELITSHA, LEFT INTO LANSDOWNE ROAD, LEFT INTO MEW WAY, RIGHT ONTO N2 PROCEED ALONG THE N2 PAST SOMERSET WEST, GRABOUW, CALEDON, SWELLENDAM, RIVERSDAL, GEORGE, KNYSNA, HUMANSDORP, PORT ELIZABETH, GRAHAMSTOWN, FORT BEAUFORT, ALICE, KING WILLIAMS TOWN, MDANTSANE, EAST LONDON AND RETURN ALONG THE SAME ROUTE.

R30 - KHAYELITSHA - UMTATA - FROM KHAYELITSHA LEFT INTO LANSDOWNE ROAD, LEFT INTO MEW WAY, LEFT ONTO N2 OFF - RAMP TO THE R300 ONTO N1 TO BEAUFORT WEST RIGHT ONTO R61 TOWARDS GRAAF REINET, PEARSTON THROUGH JANSENSVILLE, SOMERSET EAST, ADELAIDE, ALICE, FORT BEAUFORT, MADALA, KING WILLIAMS TOWN, BISHO, MDANTSANE, EAST LONDON AND RETURN ALONG THE SAME ROUTE.

S37 - KHAYELITSHA - EAST LONDON - FROM KHAYELITSHA, LEFT INTO LANSDOWNE ROAD, LEFT INTO MEW WAY, LEFT ONTO N2 OFF-RAMP TO THE R300, ONTO THE N1 PROCEED ALONG THE N1 TO BEAUFORT WEST, RIGHT INTO R61 TOWARDS GRAAF REINET, PEARSTON THROUGH JANSENVILLE, SOMERSET EAST, ADELAIDE, ALICE, FORT BEAUFORT, MADALA, KING WILLIAMS TOWN, BISHO, MDANTSANE, EAST LONDON AND RETURN ALONG THE SAME ROUTE.

S38 - KHAYELITSHA - TELLE BRIDGE - FROM KHAYELITSHA, LEFT INTO LANSDOWNE ROAD, LEFT INTO MEW WAY, LEFT ONTO N2 OFF-RAMP TO THE R300, ONTO THE N1 PROCEED ALONG THE N1 TO BEAUFORT WEST, THREE SISTERS, RICHMOND, HANOVER, COLESBURG, VENTERSTAD, BURGERSDORP, ALIWAL NORTH, LADY GREY RIGHT ONTO R393 TO STERKSPRUIT, PALMIET AT TELLE BRIDGE AND RETURN.

S39 - KHAYELITSHA - UMTATA - FROM KHAYELITSHA, LEFT INTO LANSDOWNE ROAD, LEFT INTO MEW WAY, LEFT ONTO N2 OFF-RAMP TO THE R300, ONTO N1 TO BEAUFORT WEST INTO DONKIN STREET, RIGHT INTO VOORTREKKER ROAD INTO R61 ALONG R61 TO ABERDEEN, LEFT ONTO R57 TO GRAAF REINET THEN ALONG THE R61 TO QUEENSTOWN, COFIMVABA, ENGCOBO STRAIGHT TO UMTATA AND RETURN.

S52 - KHAYELITSHA - EAST LONDON - From Khayelitsha , left into Lansdowne Road, left into Mew Way, left onto N2 off-ramp to the R300, onto the N1 procered along the N1 to Beayfort West, right into R61 towards Graaf Reinet, Pearston through Jansenville, Somerset East, Adelaide, Alice, Fort Beaufort, Madala, King Williams Town, Bisho, Mdantsane, East London and return along the same route.

S61 - KHAYELITSHA - TSOLO - From Khayelitsha, left into Lansdowne Road, left into Mew Way, left onto N2 off-ramp to the R300, onto N1 to Beaufort West into Donkin Street, right into Voortrekker Road into R61 to Aberdeen, left onto R57 to Graaf Reinet left onto N10 to Middelburg, left onto R58 to Steynburg, Molteno, Dordrecht, Elliot, Indwe, Maclear, Tsolo and return along the same route.

S74 - KHAYELITSHA - TELLE BRIDGE - From Khayelitsha, left into Lansdowne Road, left into Mew Way, left onto N2 off-ramp to the R300, onto the N1 proceed along the N1 to Beaufort West, Three Sisters, Richmond, Hanover, Colesburg, Venterstad, Burgersdorp, Aliwal North, Lady Grey, right onto R393 to Sterkspruit, Palmiet at Telle Bridge and return.

S75 - KHAYELITSHA - UMTATA - FROM KHAYELITSHA, LEFT INTO LANSDOWNE ROAD, LEFT INTO MEW WAY, LEFT ONTO N2 OFF-RAMP TO THE R300, ONTO N1 TO BEAUFORT WEST INTO DONKIN STREET, RIGHT INTO VOORTREKKER ROAD INTO R61 ALONG R61 TO ABERDEEN, LEFT ONTO R57 TO GRAAF REINET THEN ALONG THE R61 TO QUEENSTOWN, COFIMVABA, ENGCOBO STRAIGHT TO UMTATA AND RETURN.

W24 - KHAYELITSHA - UMTATA - From Khayelitsha Site C Long Distance Minibus Taxi Rank, situated off Solomon Tshuku Avenue, left into Solomon Tshuku, left into Jephta K Mosemela Road, left onto Mew Way, left onto N2 off-ramp onto the N2, proceed straight along the N2, right onto R300 off-ramp straight onto the R300, right onto N1 off-ramp, proceed straight onto the N1 Off-ramp, proceed straight onto the N1 towards Beaufort West, Aberdeen, Graaff-Reinet, Cradock, Sada, Queenstown, Cofimvaba, Engcobo to Umtata and return along the same route.

W25 - KHAYELITSHA - UMTATA - From Khayelitsha Site C Long Distance Minibus Taxi Rank, situated off Solomon Tshuku Avenue, left into Solomon Tshuku, left into Jephta K Masemola Road, left onto Mew Way, left onto N2 Off-Ramp onto the N2, proceed straight along the N2, right onto R300 off-ramp straight onto the R300, right onto N1 off-ramp, proceed straight onto the N1 towards Beaufort West, Aberdeen, Graaff-Reinet, Cradock, Sada, Queenstown, Cofimvaba, Tsomo, Butterworth, Idutywa, Centane, Willowvale to Umtata and return along the same route.

App. No:	2020-01-1096
Applicant:	DYANTYI, VA
ld No:	7401046179084

Apply for a New Operating Licence App. Type: Seating Capacity: 13 Camden Way, Dennemere, Blackheath, 7580

Licence No:

www.westerncape.dov.za

Address:

#### Local Minibus Taxi

611 - KHAYELITSHA - SOMERSET WEST - From The Taxi Rank in Khayelitsha, left into Baden Powell Drive, along Baden Powell Drive, right onto N2, along N2, left into Victoria Road Somerset West, right into Andries Pretoruis Street to Taxi Rank at O K Bazaars in Somerset West and return along the same route subject to the following conditions: no passengers are loaded at Somerset West and that no ranking takes place in Somerset West.

D98 - KHAYELITSHA - GRABOUW - From Taxi Rank in Site C Khayelitsha, into Hoza Street, left into Lansdowne Road Ext, left into Baden Powell Drive, right onto N2, along N2, left into Ou Kaapse Road Grabouw, into Main Road to Taxi Rank at the Plain Grabouw and return along the same route subject to the condition that no passengers are picked up after leaving Khayelitsh on the forward journey and on the return journey no passengers are dropped off before reaching Khayelitsha.

E79 - KUWAIT - HARARE - From Taxi Rank in Site C Kuwait, left into Solomon Tshuku Street, left into Maphongwana Ave, right into Lansdowne Road, into Luzuko and Driftsand, into Old Faure Road, back into Lansdowne Road, right into Mew Way, left into Pama Road, right into Kusana Road, right into Makabeni Road, left into Spine Road, left into Ntlazane Road, right into Steve Biko Road, left into Bukwayo Road, right into Ncumo Road, right into Funza Street, into Kuyasa, into Walter Sisulu Road, into Makaya Oscar Mpetha, into Tambo Road, into Batandwa Ndondo Road to Harare and return along the same route.

E80 - KUWAIT - MAKAZA - From Taxi Rank in Site C Kuwait, left into Solomon Tshuku Street, left into Maphongwana Ave, right into Lansdowne Road, into Luzuko and Driftsand, into Old Faure Road, back into Lansdowne Road, right into Mew Way, left into Pama Road, right into Kusana Road, right into Makabeni Road, left into Spine Road, into Lwandle Drive, into Albertina Sisulu, into Mongezi Road, into Lawulo, right into Lansdowne Road, right into Lindela Road to Makaza and return along the same route.

E81 - KUWAIT - MACASSAR - From Taxi Rank in Site C Kuwait, right into Solomon Tshuku Street, left into Lansdowne Road, right into Mew Way, left into Pama Road, left into Bonga Drive (M45), into Sulani Drive, into Nyathi Ave, into Lansdowne Road, right into Fukutha Road, into Cekecha Road to Macassar and return along the same route.

P26 - KHAYELITSHA - STELLENBOSCH - FROM KHAYELITSHA TAXI RANK INTO BADEN POWEL DRIVE ALONG BADEN POWELL DRIVE RIGHT ONTO ANNADALE ROAD LEFT ONTO BOULEVARD ROAD R44 ALONG BOULEVARD R44 RIGHT INTO DORP STREET ALONG DORP STREET TO TAXI RANK IN STELLENBOSCH AND RETURN ALONG THE SAME ROUTE.

P27 - KHAYELITSHA - STELLENBOSCH - FROM KHAYELITSHA TAXI RANK LEFT INTO BADEN POWELL DRIVE ALONG BADEN POWELL RIGHT INTO ADAMS TAS ROAD ALONG ADAM TAS ROAD RIGHT INTO DORP STREET TO TAXI RANK IN STELLENBOSCH AND RETURN ALONG THE SAME ROUTE.

R96 - KHAYELITSHA - SOMERSET WEST VIA SOMERSET MALL - FROM KHAYELITSHA MINIBUS TAXI RANK (MAKHAZA) SITUATED ON TH C/O LANSDOWNE ROAD AND TUTU AVENUEM LEFT INTO LANSDOWNE ROAD, LEFT INTO BADEN POWELL ROAD, PROCEED ALONG BADEN POWELL ROAD, RIGHT ONTO THE N2 PROCEED STRAIGHT ALONG THE N2 THEN TURN LEFT ONTO R44 (BROADWAY ROAD) OFF-RAMP RIGHT INTO BROADWAY ROAD, LEFT INTO SOMERSET MALL (DROP OFF ONLY) PROCEED INTO DE BEERS AVENUE, OVER DE BEERS AVENUE STRAIGHT INTO LINK ROAD, RIGHT INTO VICTORIA ROAD PROCEED STRAIGHT ALONG VICTORIA ROAD, RIGHT INTO REITZ STREET, LEFT INTO CHURCH STREET TO SOMERSET WEST PUBLIC TRANSPORT INTERCHANGE (DROP OFF ONLY). SUBJECT TO THE CONDITION THAT NO LOADI OR RANKING TAKES PLACE IN SOMERSET WEST

S18 - KHAYELITSHA - STELLENBOSCH - From Khayelitsha taxi rank left to Baden Powell Drive, right to Adam Tas road, right to Merriman Street, right to Bird Street into Meul Street, left to Piet Retief Street, right into Vrede Street and left into Koch Street into Van Reed Street, left into R44 and right into Annandale joining Baden Powell Drive then return to Khayelitsha.

# Long Distance (Unscheduled)

536 - KHAYELITSHA - UMTATA - From the Trek Garage in Lansdowne Road Khayelitsha, left into Mew Way, left onto N2, left onto R300, onto N1, along N1 until Beaufort West, right into R61, along R61 until Umtata, R61 becomes Main Road Umtata to Taxi Rank in Main Road Umtata and return along the same route.

537 - KHAYELITSHA - EAST LONDON - From the Trek Garage in Lansdowne Road Khayelitsha, left into Mew Way, left onto N2, left onto R300, onto N1, along N1 until Beaufort West, right into R61, along R61 towards Graaff Reinette, turn right to Port Elizabeth, through Jansenville, Somerset East, Adelaide, Fort Beaufort, Madala, Alice, King Williams Town to East London and return along the same route.

C38 - KHAYELITSHA - QUEENSTOWN - From the Taxi Rank at the Trek Garage in Lansdowne Road Khayelitsha, left into Mew Way, left onto R300, onto N1, along N1 to Beaufort West, into Donkin Street, right into Voortrekker Street, into R61, along R61 to Aberdeen, left onto R57 to Graaff Reinet, then along the R61 to Queenstown, right into Robertson Road, right into Calderwood Street to Taxi Rank in Calderwood Street Queenstown and return along the same route.

E20 - KHAYELITSHA - TSOLO - From Taxi Rank at The Trek Garage Khayelitsha, into Lansdowne Road, left into Mew Way, left onto N2, along N2, left onto R300 towards N1, onto N1, along N1 to Richmond, right onto R398, along R398 to Middelburg, onto R56, along R56 to Indwe, right onto R396, along R396 to Taxi Rank at Tsolo and return along the same route.

E8 - KHAYELITSHA - EAST LONDON - From Taxi Rank at The Trek Garage in Khayelitsha, into Lansdowne Road, left into Mew Way, right onto N2, along N2 to Port Elizabeth, into R72, along R72 to Taxi Rank in East London and return along the same route.

E9 - KHAYELITSHA - EAST LONDON - From Taxi Rank at The Trek Garage in Khayelitsha, into Lansdowne Road, left into Mew Way, right onto N2, along N2 to King Williamstown, along N2 to the Amalinda off-ramp inEast London, proceed along the off-ramp to the Stop Street, turn right into Voortrekker Road and proceed along Voortrekker Road which becomes Amalinda Main Road to the Frere Hospital, turn right into Lennox Road and proceed to the 4 Way stop at the Oriental Plaza, proceed along Milner Road to the Stop Street, turn right into St. John's Road to the robot, then turn left into Nort West Express Way, proceed along North West Express Way which becomes Buffalo Street, turn into East London taxi City rank and return along the same route.

E97 - KHAYELITSHA - MDANTSANE - From Taxi Rank at The Trek Garage in Khayelitsha, into Lansdowne Road, left into Mew Way, right onto N2, along N2 to Port Elizabeth, into R72, along R72 to Taxi Rank in Mdantsane and return along the same route subject to the condition that on the forward journey no passengers are picked -up after leaving Khayelitsha and on the return journey no passengers are dropped-off before reaching Khayelitsha.

E98 - KHAYELITSHA - UMTATA - From the Taxi Rank at the Trek Garage in Lansdowne Road Khayelitsha, left into Mew Way, left onto R300, onto N1, along N1 to Beaufort West, into Donkin Street, right into Voortrekker Street, into R61, along R61 to Aberdeen, left onto R57 to Graaff Reinet, then along the R61 to Queenstown, right into Robertson Road, right into Calderwood Street to Taxi Rank in Calderwood Street Queenstown, into R61 to Taxi Rank in Umtata and return along the same route.

E99 - KHAYELITSHA - MDANTSANE - From the Trek Garage in Lansdowne Road Khayelitsha, left into Mew Way, left onto N2, left onto R300, onto N1, along N1 to Beaufort West, right into R61, along R61 towards Graaff Reinette, turn right to Port Elizabeth, through Jansenville, Somerset East, Adelaide, Fort Beaufort, Madala, Alice, King Williams Town to Mdantsane and return along the same route subject to the condition that on the forward journey no passengers are picked -up after leaving Khayelitsha and on the return journey no passengers are dropped-off before reaching Khayelitsha.

F44 - KHAYELITSHA - IDUTYWA - From Taxi Rank at Trek Garage in Lansdowne Road Khayelitsha, left into Mew Way, left onto N2, along N2 to R300, onto R300 to N1, onto N1 to Worcester, right onto R60 through Robertson and Ashton, right to Swellendam, left onto N2, along N2 to Colchester, right into R72 to East London, left onto N2 to Idutywa and return along the same route.

F55 - KHAYELITSHA - KING WILLIAMSTOWN - From Taxi Rank at The Trek Garage in Khayelitsha, into Lansdowne Road, left into Mew Way, right onto N2, along N2 to King Williamstown and return along the same route.

F61 - KHAYELITSHA - TELLE BRIDGE - From Taxi Rank at Trek Garage in Lansdowne Road Khayelitsha, left into Mew Way, left onto N2, along N2 to R300, onto R300 to N1, onto N1 to to Colesberg, right onto R58 to Lady Grey, right onto R393 to Sterkspruit onto Palmiet at Telle Bridge and return along the same route.

L79 - KHAYELITSHA - LADY FRERE - From taxi rank at the Trek Garage in Lansdowne Road, Khayelitsha, left into Mew Way, left onto R300, onto N1 along N1 to Beaufort West into Donkin Street, right into Voortrekker Street, into R61, along R61 to Aberdeen, left onto R57 to Graaf Reinet, then along the R61 to queenstown straight to Lady Frere and return.

L80 - KHAYELITSHA - WILLOWVALE - FROM TAXI RANK AT THE TREK GARAGE IN LANSDOWNE ROAD KHAYELITSHA, LEFT INTO MEW WAY, LEFT ONTO R300, ONTO N1 ALONG N1 TO BEAUFORT WEST, INTO DONKIN STREET, RIGHT INTO VOORTREKKER STREET, INTO R61, ALONG R61 TO ABERDEEN, LEFT ONTO R57 TO GRAAFF REINET, THEN ALONG THE R61 TO QUEENSTOWN, COFIMVABA, TSOMO, NGQAMAKHWE, BUTTERWORTH, IDUTYWA STRAIGHT TO WILLOWVALE AND RETURN.

M38 - KHAYELITSHA - UMTATA - FROM KHAYELITSHA TO UMTATA VIA PAARL, WORCESTER, TOUWSRIVER, LEEU GAMKA, BEAUFORT WEST, ABERDEEN, GRAAFF REINET, CRADOCK, TARKASTAD, QUEENSTOWN AND RETURN SUBJECT TO THE CONDITION THAT NO PERSONS MAY BE PICKED UP ON THE FORWARD JOURNEY AFTER LEAVING KHAYELITSHA AND ON THE RETURN JOURNEY NO PASSENGERS MAY BE PICKED UP AFTER LEAVING UMTATA AND NOT BE SET DOWN BEFORE REACHING KHAYELITSHA.

M39 - KHAYELITSHA - EAST LONDON - FROM KHAYELITSHA VIA SOMERSET WEST, SWELLENDAM, RIVERSDALE, GEORGE, KNYSNA, HUMANSDORP, PORT ELIZABETH, GRAHAMSTOWN, PEDDIE, KING WILLIAMS TOWN TO EAST LONDON AND RETURN SUBJECT TO THE CONDITION THAT NO PERSONS MAY BE PICKED UP ON THE FORWARD JOURNEY AFTER LEAVING KHAYELITSHA AND ON THE RETURN JOURNEY NO PERSONS TO BE PICKED UP AFTER LEAVING EAST LONDON AND NOT SET DOWN BEFORE REACHING KHAYELITSHA.

M40 - KHAYELITSHA - ST MARKS - FROM KHAYELITSHA VIA PAARL, WORCESTER, TOUWSRIVER, LEEU GAMKA, BEAUFORT WEST, ABERDEEN, GRAAFF REINET, CRADOCK, TARKASTAD, QUEENSTOWN TO ST MARKS AND RETURN SUBJECT TO THE CONDITION THAT NO PERSONS MAY BE PICKED UP ON THE FORWARD JOURNEY AFTER LEAVING KHAYELITSHA AND ON THE RETURN JOURNEY NO PERSONS MAY BE SET DOWN BEFORE REACHING KHAYELITSHA.

M41 - KHAYELITSHA - EAST LONDON - FROM KHAYELITSHA VIA PAARL, WORCESTER, TOUWSRIVER, LAINGSBURG, LEEU GAMKA, BEAUFORT WEST, ABERDEEN, PEARSTON, SOMERSET EAST, COOKHOUSE, ADELAIDE, FORT BEAUFORT TO MDALA AND FROM TANDALA TO EAST LONDON VIA KING WILLIAMS TOWN AND RETURN SUBJECT TO THE CONDITION THAT NO PERSONS MAY BE PICKED UP ON THE FORWARD JOURNEY AFTER LEAVING KHAYELITSHA AND ON THE RETURN JOURNEY NO PERSONS MAY BE SET DOWN BEFORE REACHING KHAYELITSHA.

M44 - KHAYELITSHA - MATATIELE - FROM THE TAXI RANK AT THE TREK GARAGE IN LANSDOWNE ROAD KHAYELITSHA, LEFT INTO MEW WAY, LEFT ONTO R300, ONTO N1 ALONG N1 TO BEAUFORT WEST, INTO DONKIN STREET, RIGHT INTO VOORTREKKER STREET, INTO R61 TO ABERDEEN, LEFT ONTO R57 TO GRAAF REINETT, LEFT ONTO N10 TO MIDDELBURG, LEFT ONTO R58 TO STEYNSBURG, MOLTENO, DORDRECHT, ELLIOT, INDWE, MACLEAR, MOUNT FLETCHER STRAIGHT TO MATATIELE AND RETURN THE SAME ROUTE.

M51 - KHAYELITSHA - MATATIELE - FROM TAXI RANK AT THE TREK GARAGE IN LANSDOWNE ROAD KHAYELITSHA, LEFT INTO MEW-WAY, LEFT ONTO R300, ONTO N1 ALONF N1 TO BEAUFORT WEST, INTO DONKIN STREET, RIGHT INTO VOORTREKKER STREET, INTO R61 TO ABERDEEN, LEFT ONTO R57 TO GRAAF REINET, LEFT ONTO N10 TO MIDDELBURG, LEFT ONTO R58 TO STEYNSBURG, MOLTENO, DORDRECHT, ELLIOT, INDWE, MACLAER, MOUNT FLETCHER STRAIGHT TO MATATIELE AND RETURN THE SAME ROUTE.

N89 - KHAYELITSHA - CALA - FROM TAXI RANK AT THE TREK GARAGE IN LANSDOWNE ROAD KHAYELITSHA LEFT INTO MEW WAY ONTO R300, ONTO N1 ALONG N1 VIA BEAUFORT WEST INTO DONKIN STREET, RIGHT INTO VOORTREKKER ROAD STREET, INTO R61 ALONG R61 VIA ABERDEEN LEFT ONTO R57 VIA GRAAF REINET, LEFT ONTO N10 VIA MIDDLEBURG, LEFT ONTO R58 VIA STEYNSBURG, MOLTENO, DORDRECHT, ELLIOT, INDWE TO CALA AND RETURN ALONG THE SAME ROUTE.

O60 - KHAYELITSHA - MDANTSANE - FROM KHAYELITSHA LEFT INTO MEW WAY, LEFT ONTO R300, RIGHT ONTO N1 ALONG N1 TO BEAUFORT WEST RIGHT ONTO R61 TO ABERDEEN, RIGHT ONTO R63 TO KEISKAMMAHOEK, PROCEED ALONG R352 TO TANDALA, LEFT ONTO N2 TO KING WILLIAMS TOWN, RIGHT INTO WELLINGTON STREET TO TAXI RANK IN KING WILLIAMS TOWN, MDANTSANE AND RETURN THE SAME ROUTE.

O61 - KHAYELITSHA - MDANTSANE - FROM KHAYELITSHA LEFT INTO MEW WAY, RIGHT ONTO N2, PAST SOMERSET WEST, GRABOUW, CALEDON, SWELLENDAM, RIVERSDALE, GEORGE, KNYSNA, HUMANSDORP, PORT ELIZABETH, GRAHAMSTOWN TO FISH RIVER NEAR PEDDIE AND RAY, TO KING WILLIAMS TOWN MDANTSANE AND RETURN THE SAME ROUTE.

O62 - KHAYELITSHA - UMATA - FROM KHAYELITSHA LEFT ONTO R300, ONTO N1 ALONG N1 TO BEAUFORT WEST, RIGHT INTO R61 TOWARDS GRAAFF REINET, PEARSTON THROUGH JANSENVILLE, SOMERSET EAST, ADELAIDE, FORT BEAUFORT, MADALA, ALICE, KING WILLIAMSTOWN, BISHO, KOMGA, BUTTERWORTH, IDUTYWA, UMTATA AND RETURN THE SAME ROUTE.

O63 - KHAYELISTHA - QUEENSTOWN - FROM KHAYELITSHA LEFT ONTO R300 ONTO N1, ALONG N1 TO BEAUFORT WEST, RIGHT INTO R61 TOWARDS GRAAFF REINET, PEARSTON, THROUGH JANSENVILLE, SOMERSET EAST, ADELAIDE, FORT BEAUFORT, TURN LEFT SEYMOUR, SADA, WHITTLESEA, CATHCART, QUEENSTOWN AND RETURN THE SAME ROUTE.

O64 - KHAYELITSHA - EAST LONDON - FROM KHAYELITSHA LEFT INTO MEW WAY, RIGHT ONTO N2, PAST SOMERSET WEST, GRABOUW, CALEDON, SWELLENDAM, RIVERSDALE, GEORGE, KNYSNA, HUMANSDORP, PORT ELIZABETH, GRAHAMSTOWN, FORT BEAUFORT, ALICE, KING WILLIAMS TOWN, MDANTSANE TO EAST LONDON AND RETURN THE SAME ROUTE.

P74 - KHAYELITSHA - EAST LONDON - FROM KHAYELITSHA LEFT INTO MEW WAY RIGHT ONTO N2, PAST SOMERSET WEST, GRABOUW, CALEDON, SWELLENDAM, RIVERDALE, GEORGE, KNYSNA, HUMANSDORP, PORT ELIZABETH, GRAHAMSTOWN, FORT BEAUFORT, ALICE, KING WILLIAMS TOWN, MDANTSANE TO EAST LONDON AND RETURN THE SAME ROUTE.

R28 - KHAYELITSHA - TSOLO - FROM KHAYELITSHA, LEFT INTO LANSDOWNE ROAD, LEFT INTO MEW WAY, LEFT ONTO N2 OFF - RAMP TO THE R300, ONTO N1 TO BEAUFORT WEST INTO DONKIN STREET, RIGHT INTO VOORTREKKER INTO R61 TO ABERDEEN, LEFT ONTO R57 TO GRAAF REINET LEFT ONTO N10 TO MIDDELBURG, LEFT ONTO R58 TO STEYNBURG, MOLTENO, DORDRECHT, ELLIOT, MACLEAR, TSOLO AND RETURN ALONG THE SAME ROUTE.

R29 - KHAYELITSHA - EAST LONDON - FROM KHAYELITSHA, LEFT INTO LANSDOWNE ROAD, LEFT INTO MEW WAY, RIGHT ONTO N2 PROCEED ALONG THE N2 PAST SOMERSET WEST, GRABOUW, CALEDON, SWELLENDAM, RIVERSDAL, GEORGE, KNYSNA, HUMANSDORP, PORT ELIZABETH, GRAHAMSTOWN, FORT BEAUFORT, ALICE, KING WILLIAMS TOWN, MDANTSANE, EAST LONDON AND RETURN ALONG THE SAME ROUTE.

R30 - KHAYELITSHA - UMTATA - FROM KHAYELITSHA LEFT INTO LANSDOWNE ROAD, LEFT INTO MEW WAY, LEFT ONTO N2 OFF - RAMP TO THE R300 ONTO N1 TO BEAUFORT WEST RIGHT ONTO R61 TOWARDS GRAAF REINET, PEARSTON THROUGH JANSENSVILLE, SOMERSET EAST, ADELAIDE, ALICE, FORT BEAUFORT, MADALA, KING WILLIAMS TOWN, BISHO, MDANTSANE, EAST LONDON AND RETURN ALONG THE SAME ROUTE.

S37 - KHAYELITSHA - EAST LONDON - FROM KHAYELITSHA, LEFT INTO LANSDOWNE ROAD, LEFT INTO MEW WAY, LEFT ONTO N2 OFF-RAMP TO THE R300, ONTO THE N1 PROCEED ALONG THE N1 TO BEAUFORT WEST, RIGHT INTO R61 TOWARDS GRAAF REINET, PEARSTON THROUGH JANSENVILLE, SOMERSET EAST, ADELAIDE, ALICE, FORT BEAUFORT, MADALA, KING WILLIAMS TOWN, BISHO, MDANTSANE, EAST LONDON AND RETURN ALONG THE SAME ROUTE.

S38 - KHAYELITSHA - TELLE BRIDGE - FROM KHAYELITSHA, LEFT INTO LANSDOWNE ROAD, LEFT INTO MEW WAY, LEFT ONTO N2 OFF-RAMP TO THE R300, ONTO THE N1 PROCEED ALONG THE N1 TO BEAUFORT WEST, THREE SISTERS, RICHMOND, HANOVER, COLESBURG, VENTERSTAD, BURGERSDORP, ALIWAL NORTH, LADY GREY RIGHT ONTO R393 TO STERKSPRUIT, PALMIET AT TELLE BRIDGE AND RETURN.

S39 - KHAYELITSHA - UMTATA - FROM KHAYELITSHA, LEFT INTO LANSDOWNE ROAD, LEFT INTO MEW WAY, LEFT ONTO N2 OFF-RAMP TO THE R300, ONTO N1 TO BEAUFORT WEST INTO DONKIN STREET, RIGHT INTO VOORTREKKER ROAD INTO R61 ALONG R61 TO ABERDEEN, LEFT ONTO R57 TO GRAAF REINET THEN ALONG THE R61 TO QUEENSTOWN, COFIMVABA, ENGCOBO STRAIGHT TO UMTATA AND RETURN.

S52 - KHAYELITSHA - EAST LONDON - From Khayelitsha , left into Lansdowne Road, left into Mew Way, left onto N2 off-ramp to the R300, onto the N1 procered along the N1 to Beayfort West, right into R61 towards Graaf Reinet, Pearston through Jansenville, Somerset East, Adelaide, Alice, Fort Beaufort, Madala, King Williams Town, Bisho, Mdantsane, East London and return along the same route.

S61 - KHAYELITSHA - TSOLO - From Khayelitsha, left into Lansdowne Road, left into Mew Way, left onto N2 off-ramp to the R300, onto N1 to Beaufort West into Donkin Street, right into Voortrekker Road into R61 to Aberdeen, left onto R57 to Graaf Reinet left onto N10 to Middelburg, left onto R58 to Steynburg, Molteno, Dordrecht, Elliot, Indwe, Maclear, Tsolo and return along the same route.

S74 - KHAYELITSHA - TELLE BRIDGE - From Khayelitsha, left into Lansdowne Road, left into Mew Way, left onto N2 off-ramp to the R300, onto the N1 proceed along the N1 to Beaufort West, Three Sisters, Richmond, Hanover, Colesburg, Venterstad, Burgersdorp, Aliwal North, Lady Grey, right onto R393 to Sterkspruit, Palmiet at Telle Bridge and return.

S75 - KHAYELITSHA - UMTATA - FROM KHAYELITSHA, LEFT INTO LANSDOWNE ROAD, LEFT INTO MEW WAY, LEFT ONTO N2 OFF-RAMP TO THE R300, ONTO N1 TO BEAUFORT WEST INTO DONKIN STREET, RIGHT INTO VOORTREKKER ROAD INTO R61 ALONG R61 TO ABERDEEN, LEFT ONTO R57 TO GRAAF REINET THEN ALONG THE R61 TO QUEENSTOWN, COFIMVABA, ENGCOBO STRAIGHT TO UMTATA AND RETURN.

W24 - KHAYELITSHA - UMTATA - From Khayelitsha Site C Long Distance Minibus Taxi Rank, situated off Solomon Tshuku Avenue, left into Solomon Tshuku, left into Jephta K Mosemela Road, left onto Mew Way, left onto N2 off-ramp onto the N2, proceed straight along the N2, right onto R300 off-ramp straight onto the R300, right onto N1 off-ramp, proceed straight onto the N1 Off-ramp, proceed straight onto the N1 towards Beaufort West, Aberdeen, Graaff-Reinet, Cradock, Sada, Queenstown, Cofimvaba, Engcobo to Umtata and return along the same route.

W25 - KHAYELITSHA - UMTATA - From Khayelitsha Site C Long Distance Minibus Taxi Rank, situated off Solomon Tshuku Avenue, left into Solomon Tshuku, left into Jephta K Masemola Road, left onto Mew Way, left onto N2 Off-Ramp onto the N2, proceed straight along the N2, right onto R300 off-ramp straight onto the R300, right onto N1 off-ramp, proceed straight onto the N1 towards Beaufort West, Aberdeen, Graaff-Reinet, Cradock, Sada, Queenstown, Cofimvaba, Tsomo, Butterworth, Idutywa, Centane, Willowvale to Umtata and return along the same route.

 App. No:
 2020-01-1098

 Applicant:
 MGINGQI, T

 Id No:
 6308105935085

App. Type: Seating Capacity: Address: Apply for a New Operating Licence 15 17 SUSSEX HEIGHTS, OTTERY ROAD, WYNBERG, 7784

Licence No:

## Local Minibus Taxi

611 - KHAYELITSHA - SOMERSET WEST - From The Taxi Rank in Khayelitsha, left into Baden Powell Drive, along Baden Powell Drive, right onto N2, along N2, left into Victoria Road Somerset West, right into Andries Pretoruis Street to Taxi Rank at O K Bazaars in Somerset West and return along the same route subject to the following conditions: no passengers are loaded at Somerset West and that no ranking takes place in Somerset West.

D98 - KHAYELITSHA - GRABOUW - From Taxi Rank in Site C Khayelitsha, into Hoza Street, left into Lansdowne Road Ext, left into Baden Powell Drive, right onto N2, along N2, left into Ou Kaapse Road Grabouw, into Main Road to Taxi Rank at the Plain Grabouw and return along the same route subject to the condition that no passengers are picked up after leaving Khayelitsh on the forward journey and on the return journey no passengers are dropped off before reaching Khayelitsha.

E79 - KUWAIT - HARARE - From Taxi Rank in Site C Kuwait, left into Solomon Tshuku Street, left into Maphongwana Ave, right into Lansdowne Road, into Luzuko and Driftsand, into Old Faure Road, back into Lansdowne Road, right into Mew Way, left into Pama Road, right into Kusana Road, right into Makabeni Road, left into Spine Road, left into Ntlazane Road, right into Steve Biko Road, left into Bukwayo Road, right into Ncumo Road, right into Funza Street, into Kuyasa, into Walter Sisulu Road, into Makaya Oscar Mpetha, into Tambo Road, into Batandwa Ndondo Road to Harare and return along the same route.

E80 - KUWAIT - MAKAZA - From Taxi Rank in Site C Kuwait, left into Solomon Tshuku Street, left into Maphongwana Ave, right into Lansdowne Road, into Luzuko and Driftsand, into Old Faure Road, back into Lansdowne Road, right into Mew Way, left into Pama Road, right into Kusana Road, right into Makabeni Road, left into Spine Road, into Lwandle Drive, into Albertina Sisulu, into Mongezi Road, into Lawulo, right into Lansdowne Road, right into Lindela Road to Makaza and return along the same route.

E81 - KUWAIT - MACASSAR - From Taxi Rank in Site C Kuwait, right into Solomon Tshuku Street, left into Lansdowne Road, right into Mew Way, left into Pama Road, left into Bonga Drive (M45), into Sulani Drive, into Nyathi Ave, into Lansdowne Road, right into Fukutha Road, into Cekecha Road to Macassar and return along the same route.

P26 - KHAYELITSHA - STELLENBOSCH - FROM KHAYELITSHA TAXI RANK INTO BADEN POWEL DRIVE ALONG BADEN POWELL DRIVE RIGHT ONTO ANNADALE ROAD LEFT ONTO BOULEVARD ROAD R44 ALONG BOULEVARD R44 RIGHT INTO DORP STREET ALONG DORP STREET TO TAXI RANK IN STELLENBOSCH AND RETURN ALONG THE SAME ROUTE.

P27 - KHAYELITSHA - STELLENBOSCH - FROM KHAYELITSHA TAXI RANK LEFT INTO BADEN POWELL DRIVE ALONG BADEN POWELL RIGHT INTO ADAMS TAS ROAD ALONG ADAM TAS ROAD RIGHT INTO DORP STREET TO TAXI RANK IN STELLENBOSCH AND RETURN ALONG THE SAME ROUTE.

R96 - KHAYELITSHA - SOMERSET WEST VIA SOMERSET MALL - FROM KHAYELITSHA MINIBUS TAXI RANK (MAKHAZA) SITUATED ON TH C/O LANSDOWNE ROAD AND TUTU AVENUEM LEFT INTO LANSDOWNE ROAD, LEFT INTO BADEN POWELL ROAD, PROCEED ALONG BADEN POWELL ROAD, RIGHT ONTO THE N2 PROCEED STRAIGHT ALONG THE N2 THEN TURN LEFT ONTO R44 (BROADWAY ROAD) OFF-RAMP RIGHT INTO BROADWAY ROAD, LEFT INTO SOMERSET MALL (DROP OFF ONLY) PROCEED INTO DE BEERS AVENUE, OVER DE BEERS AVENUE STRAIGHT INTO LINK ROAD, RIGHT INTO VICTORIA ROAD PROCEED STRAIGHT ALONG VICTORIA ROAD, RIGHT INTO REITZ STREET, LEFT INTO CHURCH STREET TO SOMERSET WEST PUBLIC TRANSPORT INTERCHANGE (DROP OFF ONLY). SUBJECT TO THE CONDITION THAT NO LOADI OR RANKING TAKES PLACE IN SOMERSET WEST

S18 - KHAYELITSHA - STELLENBOSCH - From Khayelitsha taxi rank left to Baden Powell Drive, right to Adam Tas road, right to Merriman Street, right to Bird Street into Meul Street, left to Piet Retief Street, right into Vrede Street and left into Koch Street into Van Reed Street, left into R44 and right into Annandale joining Baden Powell Drive then return to Khayelitsha.

# Long Distance (Unscheduled)

536 - KHAYELITSHA - UMTATA - From the Trek Garage in Lansdowne Road Khayelitsha, left into Mew Way, left onto N2, left onto R300, onto N1, along N1 until Beaufort West, right into R61, along R61 until Umtata, R61 becomes Main Road Umtata to Taxi Rank in Main Road Umtata and return along the same route.

537 - KHAYELITSHA - EAST LONDON - From the Trek Garage in Lansdowne Road Khayelitsha, left into Mew Way, left onto N2, left onto R300, onto N1, along N1 until Beaufort West, right into R61, along R61 towards Graaff Reinette, turn right to Port Elizabeth, through Jansenville, Somerset East, Adelaide, Fort Beaufort, Madala, Alice, King Williams Town to East London and return along the same route.

C38 - KHAYELITSHA - QUEENSTOWN - From the Taxi Rank at the Trek Garage in Lansdowne Road Khayelitsha, left into Mew Way, left onto R300, onto N1, along N1 to Beaufort West, into Donkin Street, right into Voortrekker Street, into R61, along R61 to Aberdeen, left onto R57 to Graaff Reinet, then along the R61 to Queenstown, right into Robertson Road, right into Calderwood Street to Taxi Rank in Calderwood Street Queenstown and return along the same route.

E20 - KHAYELITSHA - TSOLO - From Taxi Rank at The Trek Garage Khayelitsha, into Lansdowne Road, left into Mew Way, left onto N2, along N2, left onto R300 towards N1, onto N1, along N1 to Richmond, right onto R398, along R398 to Middelburg, onto R56, along R56 to Indwe, right onto R396, along R396 to Taxi Rank at Tsolo and return along the same route.

E8 - KHAYELITSHA - EAST LONDON - From Taxi Rank at The Trek Garage in Khayelitsha, into Lansdowne Road, left into Mew Way, right onto N2, along N2 to Port Elizabeth, into R72, along R72 to Taxi Rank in East London and return along the same route.

E9 - KHAYELITSHA - EAST LONDON - From Taxi Rank at The Trek Garage in Khayelitsha, into Lansdowne Road, left into Mew Way, right onto N2, along N2 to King Williamstown, along N2 to the Amalinda off-ramp inEast London, proceed along the off-ramp to the Stop Street, turn right into Voortrekker Road and proceed along Voortrekker Road which becomes Amalinda Main Road to the Frere Hospital, turn right into Lennox Road and proceed to the 4 Way stop at the Oriental Plaza, proceed along Milner Road to the Stop Street, turn right into St. John's Road to the robot, then turn left into Nort West Express Way, proceed along North West Express Way which becomes Buffalo Street, turn into East London taxi City rank and return along the same route.

E97 - KHAYELITSHA - MDANTSANE - From Taxi Rank at The Trek Garage in Khayelitsha, into Lansdowne Road, left into Mew Way, right onto N2, along N2 to Port Elizabeth, into R72, along R72 to Taxi Rank in Mdantsane and return along the same route subject to the condition that on the forward journey no passengers are picked -up after leaving Khayelitsha and on the return journey no passengers are dropped-off before reaching Khayelitsha.

E98 - KHAYELITSHA - UMTATA - From the Taxi Rank at the Trek Garage in Lansdowne Road Khayelitsha, left into Mew Way, left onto R300, onto N1, along N1 to Beaufort West, into Donkin Street, right into Voortrekker Street, into R61, along R61 to Aberdeen, left onto R57 to Graaff Reinet, then along the R61 to Queenstown, right into Robertson Road, right into Calderwood Street to Taxi Rank in Calderwood Street Queenstown, into R61 to Taxi Rank in Umtata and return along the same route.

E99 - KHAYELITSHA - MDANTSANE - From the Trek Garage in Lansdowne Road Khayelitsha, left into Mew Way, left onto N2, left onto R300, onto N1, along N1 to Beaufort West, right into R61, along R61 towards Graaff Reinette, turn right to Port Elizabeth, through Jansenville, Somerset East, Adelaide, Fort Beaufort, Madala, Alice, King Williams Town to Mdantsane and return along the same route subject to the condition that on the forward journey no passengers are picked -up after leaving Khayelitsha and on the return journey no passengers are dropped-off before reaching Khayelitsha.

F44 - KHAYELITSHA - IDUTYWA - From Taxi Rank at Trek Garage in Lansdowne Road Khayelitsha, left into Mew Way, left onto N2, along N2 to R300, onto R300 to N1, onto N1 to Worcester, right onto R60 through Robertson and Ashton, right to Swellendam, left onto N2, along N2 to Colchester, right into R72 to East London, left onto N2 to Idutywa and return along the same route.

F55 - KHAYELITSHA - KING WILLIAMSTOWN - From Taxi Rank at The Trek Garage in Khayelitsha, into Lansdowne Road, left into Mew Way, right onto N2, along N2 to King Williamstown and return along the same route.

F61 - KHAYELITSHA - TELLE BRIDGE - From Taxi Rank at Trek Garage in Lansdowne Road Khayelitsha, left into Mew Way, left onto N2, along N2 to R300, onto R300 to N1, onto N1 to to Colesberg, right onto R58 to Lady Grey, right onto R393 to Sterkspruit onto Palmiet at Telle Bridge and return along the same route.

L79 - KHAYELITSHA - LADY FRERE - From taxi rank at the Trek Garage in Lansdowne Road, Khayelitsha, left into Mew Way, left onto R300, onto N1 along N1 to Beaufort West into Donkin Street, right into Voortrekker Street, into R61, along R61 to Aberdeen, left onto R57 to Graaf Reinet, then along the R61 to queenstown straight to Lady Frere and return.

L80 - KHAYELITSHA - WILLOWVALE - FROM TAXI RANK AT THE TREK GARAGE IN LANSDOWNE ROAD KHAYELITSHA, LEFT INTO MEW WAY, LEFT ONTO R300, ONTO N1 ALONG N1 TO BEAUFORT WEST, INTO DONKIN STREET, RIGHT INTO VOORTREKKER STREET, INTO R61, ALONG R61 TO ABERDEEN, LEFT ONTO R57 TO GRAAFF REINET, THEN ALONG THE R61 TO QUEENSTOWN, COFIMVABA, TSOMO, NGQAMAKHWE, BUTTERWORTH, IDUTYWA STRAIGHT TO WILLOWVALE AND RETURN.

M38 - KHAYELITSHA - UMTATA - FROM KHAYELITSHA TO UMTATA VIA PAARL, WORCESTER, TOUWSRIVER, LEEU GAMKA, BEAUFORT WEST, ABERDEEN, GRAAFF REINET, CRADOCK, TARKASTAD, QUEENSTOWN AND RETURN SUBJECT TO THE CONDITION THAT NO PERSONS MAY BE PICKED UP ON THE FORWARD JOURNEY AFTER LEAVING KHAYELITSHA AND ON THE RETURN JOURNEY NO PASSENGERS MAY BE PICKED UP AFTER LEAVING UMTATA AND NOT BE SET DOWN BEFORE REACHING KHAYELITSHA.

M39 - KHAYELITSHA - EAST LONDON - FROM KHAYELITSHA VIA SOMERSET WEST, SWELLENDAM, RIVERSDALE, GEORGE, KNYSNA, HUMANSDORP, PORT ELIZABETH, GRAHAMSTOWN, PEDDIE, KING WILLIAMS TOWN TO EAST LONDON AND RETURN SUBJECT TO THE CONDITION THAT NO PERSONS MAY BE PICKED UP ON THE FORWARD JOURNEY AFTER LEAVING KHAYELITSHA AND ON THE RETURN JOURNEY NO PERSONS TO BE PICKED UP AFTER LEAVING EAST LONDON AND NOT SET DOWN BEFORE REACHING KHAYELITSHA.

M40 - KHAYELITSHA - ST MARKS - FROM KHAYELITSHA VIA PAARL, WORCESTER, TOUWSRIVER, LEEU GAMKA, BEAUFORT WEST, ABERDEEN, GRAAFF REINET, CRADOCK, TARKASTAD, QUEENSTOWN TO ST MARKS AND RETURN SUBJECT TO THE CONDITION THAT NO PERSONS MAY BE PICKED UP ON THE FORWARD JOURNEY AFTER LEAVING KHAYELITSHA AND ON THE RETURN JOURNEY NO PERSONS MAY BE SET DOWN BEFORE REACHING KHAYELITSHA.

M41 - KHAYELITSHA - EAST LONDON - FROM KHAYELITSHA VIA PAARL, WORCESTER, TOUWSRIVER, LAINGSBURG, LEEU GAMKA, BEAUFORT WEST, ABERDEEN, PEARSTON, SOMERSET EAST, COOKHOUSE, ADELAIDE, FORT BEAUFORT TO MDALA AND FROM TANDALA TO EAST LONDON VIA KING WILLIAMS TOWN AND RETURN SUBJECT TO THE CONDITION THAT NO PERSONS MAY BE PICKED UP ON THE FORWARD JOURNEY AFTER LEAVING KHAYELITSHA AND ON THE RETURN JOURNEY NO PERSONS MAY BE SET DOWN BEFORE REACHING KHAYELITSHA.

M44 - KHAYELITSHA - MATATIELE - FROM THE TAXI RANK AT THE TREK GARAGE IN LANSDOWNE ROAD KHAYELITSHA, LEFT INTO MEW WAY, LEFT ONTO R300, ONTO N1 ALONG N1 TO BEAUFORT WEST, INTO DONKIN STREET, RIGHT INTO VOORTREKKER STREET, INTO R61 TO ABERDEEN, LEFT ONTO R57 TO GRAAF REINETT, LEFT ONTO N10 TO MIDDELBURG, LEFT ONTO R58 TO STEYNSBURG, MOLTENO, DORDRECHT, ELLIOT, INDWE, MACLEAR, MOUNT FLETCHER STRAIGHT TO MATATIELE AND RETURN THE SAME ROUTE.

M51 - KHAYELITSHA - MATATIELE - FROM TAXI RANK AT THE TREK GARAGE IN LANSDOWNE ROAD KHAYELITSHA, LEFT INTO MEW-WAY, LEFT ONTO R300, ONTO N1 ALONF N1 TO BEAUFORT WEST, INTO DONKIN STREET, RIGHT INTO VOORTREKKER STREET, INTO R61 TO ABERDEEN, LEFT ONTO R57 TO GRAAF REINET, LEFT ONTO N10 TO MIDDELBURG, LEFT ONTO R58 TO STEYNSBURG, MOLTENO, DORDRECHT, ELLIOT, INDWE, MACLAER, MOUNT FLETCHER STRAIGHT TO MATATIELE AND RETURN THE SAME ROUTE.

N89 - KHAYELITSHA - CALA - FROM TAXI RANK AT THE TREK GARAGE IN LANSDOWNE ROAD KHAYELITSHA LEFT INTO MEW WAY ONTO R300, ONTO N1 ALONG N1 VIA BEAUFORT WEST INTO DONKIN STREET, RIGHT INTO VOORTREKKER ROAD STREET, INTO R61 ALONG R61 VIA ABERDEEN LEFT ONTO R57 VIA GRAAF REINET, LEFT ONTO N10 VIA MIDDLEBURG, LEFT ONTO R58 VIA STEYNSBURG, MOLTENO, DORDRECHT, ELLIOT, INDWE TO CALA AND RETURN ALONG THE SAME ROUTE.

O60 - KHAYELITSHA - MDANTSANE - FROM KHAYELITSHA LEFT INTO MEW WAY, LEFT ONTO R300, RIGHT ONTO N1 ALONG N1 TO BEAUFORT WEST RIGHT ONTO R61 TO ABERDEEN, RIGHT ONTO R63 TO KEISKAMMAHOEK, PROCEED ALONG R352 TO TANDALA, LEFT ONTO N2 TO KING WILLIAMS TOWN, RIGHT INTO WELLINGTON STREET TO TAXI RANK IN KING WILLIAMS TOWN, MDANTSANE AND RETURN THE SAME ROUTE.

O61 - KHAYELITSHA - MDANTSANE - FROM KHAYELITSHA LEFT INTO MEW WAY, RIGHT ONTO N2, PAST SOMERSET WEST, GRABOUW, CALEDON, SWELLENDAM, RIVERSDALE, GEORGE, KNYSNA, HUMANSDORP, PORT ELIZABETH, GRAHAMSTOWN TO FISH RIVER NEAR PEDDIE AND RAY, TO KING WILLIAMS TOWN MDANTSANE AND RETURN THE SAME ROUTE.

O62 - KHAYELITSHA - UMATA - FROM KHAYELITSHA LEFT ONTO R300, ONTO N1 ALONG N1 TO BEAUFORT WEST, RIGHT INTO R61 TOWARDS GRAAFF REINET, PEARSTON THROUGH JANSENVILLE, SOMERSET EAST, ADELAIDE, FORT BEAUFORT, MADALA, ALICE, KING WILLIAMSTOWN, BISHO, KOMGA, BUTTERWORTH, IDUTYWA, UMTATA AND RETURN THE SAME ROUTE.

O63 - KHAYELISTHA - QUEENSTOWN - FROM KHAYELITSHA LEFT ONTO R300 ONTO N1, ALONG N1 TO BEAUFORT WEST, RIGHT INTO R61 TOWARDS GRAAFF REINET, PEARSTON, THROUGH JANSENVILLE, SOMERSET EAST, ADELAIDE, FORT BEAUFORT, TURN LEFT SEYMOUR, SADA, WHITTLESEA, CATHCART, QUEENSTOWN AND RETURN THE SAME ROUTE.

O64 - KHAYELITSHA - EAST LONDON - FROM KHAYELITSHA LEFT INTO MEW WAY, RIGHT ONTO N2, PAST SOMERSET WEST, GRABOUW, CALEDON, SWELLENDAM, RIVERSDALE, GEORGE, KNYSNA, HUMANSDORP, PORT ELIZABETH, GRAHAMSTOWN, FORT BEAUFORT, ALICE, KING WILLIAMS TOWN, MDANTSANE TO EAST LONDON AND RETURN THE SAME ROUTE.

P74 - KHAYELITSHA - EAST LONDON - FROM KHAYELITSHA LEFT INTO MEW WAY RIGHT ONTO N2, PAST SOMERSET WEST, GRABOUW, CALEDON, SWELLENDAM, RIVERDALE, GEORGE, KNYSNA, HUMANSDORP, PORT ELIZABETH, GRAHAMSTOWN, FORT BEAUFORT, ALICE, KING WILLIAMS TOWN, MDANTSANE TO EAST LONDON AND RETURN THE SAME ROUTE.

R28 - KHAYELITSHA - TSOLO - FROM KHAYELITSHA, LEFT INTO LANSDOWNE ROAD, LEFT INTO MEW WAY, LEFT ONTO N2 OFF - RAMP TO THE R300, ONTO N1 TO BEAUFORT WEST INTO DONKIN STREET, RIGHT INTO VOORTREKKER INTO R61 TO ABERDEEN, LEFT ONTO R57 TO GRAAF REINET LEFT ONTO N10 TO MIDDELBURG, LEFT ONTO R58 TO STEYNBURG, MOLTENO, DORDRECHT, ELLIOT, MACLEAR, TSOLO AND RETURN ALONG THE SAME ROUTE.

R29 - KHAYELITSHA - EAST LONDON - FROM KHAYELITSHA, LEFT INTO LANSDOWNE ROAD, LEFT INTO MEW WAY, RIGHT ONTO N2 PROCEED ALONG THE N2 PAST SOMERSET WEST, GRABOUW, CALEDON, SWELLENDAM, RIVERSDAL, GEORGE, KNYSNA, HUMANSDORP, PORT ELIZABETH, GRAHAMSTOWN, FORT BEAUFORT, ALICE, KING WILLIAMS TOWN, MDANTSANE, EAST LONDON AND RETURN ALONG THE SAME ROUTE.

R30 - KHAYELITSHA - UMTATA - FROM KHAYELITSHA LEFT INTO LANSDOWNE ROAD, LEFT INTO MEW WAY, LEFT ONTO N2 OFF - RAMP TO THE R300 ONTO N1 TO BEAUFORT WEST RIGHT ONTO R61 TOWARDS GRAAF REINET, PEARSTON THROUGH JANSENSVILLE, SOMERSET EAST, ADELAIDE, ALICE, FORT BEAUFORT, MADALA, KING WILLIAMS TOWN, BISHO, MDANTSANE, EAST LONDON AND RETURN ALONG THE SAME ROUTE.

S37 - KHAYELITSHA - EAST LONDON - FROM KHAYELITSHA, LEFT INTO LANSDOWNE ROAD, LEFT INTO MEW WAY, LEFT ONTO N2 OFF-RAMP TO THE R300, ONTO THE N1 PROCEED ALONG THE N1 TO BEAUFORT WEST, RIGHT INTO R61 TOWARDS GRAAF REINET, PEARSTON THROUGH JANSENVILLE, SOMERSET EAST, ADELAIDE, ALICE, FORT BEAUFORT, MADALA, KING WILLIAMS TOWN, BISHO, MDANTSANE, EAST LONDON AND RETURN ALONG THE SAME ROUTE.

S38 - KHAYELITSHA - TELLE BRIDGE - FROM KHAYELITSHA, LEFT INTO LANSDOWNE ROAD, LEFT INTO MEW WAY, LEFT ONTO N2 OFF-RAMP TO THE R300, ONTO THE N1 PROCEED ALONG THE N1 TO BEAUFORT WEST, THREE SISTERS, RICHMOND, HANOVER, COLESBURG, VENTERSTAD, BURGERSDORP, ALIWAL NORTH, LADY GREY RIGHT ONTO R393 TO STERKSPRUIT, PALMIET AT TELLE BRIDGE AND RETURN.

S39 - KHAYELITSHA - UMTATA - FROM KHAYELITSHA, LEFT INTO LANSDOWNE ROAD, LEFT INTO MEW WAY, LEFT ONTO N2 OFF-RAMP TO THE R300, ONTO N1 TO BEAUFORT WEST INTO DONKIN STREET, RIGHT INTO VOORTREKKER ROAD INTO R61 ALONG R61 TO ABERDEEN, LEFT ONTO R57 TO GRAAF REINET THEN ALONG THE R61 TO QUEENSTOWN, COFIMVABA, ENGCOBO STRAIGHT TO UMTATA AND RETURN.

S52 - KHAYELITSHA - EAST LONDON - From Khayelitsha , left into Lansdowne Road, left into Mew Way, left onto N2 off-ramp to the R300, onto the N1 procered along the N1 to Beayfort West, right into R61 towards Graaf Reinet, Pearston through Jansenville, Somerset East, Adelaide, Alice, Fort Beaufort, Madala, King Williams Town, Bisho, Mdantsane, East London and return along the same route.

S61 - KHAYELITSHA - TSOLO - From Khayelitsha, left into Lansdowne Road, left into Mew Way, left onto N2 off-ramp to the R300, onto N1 to Beaufort West into Donkin Street, right into Voortrekker Road into R61 to Aberdeen, left onto R57 to Graaf Reinet left onto N10 to Middelburg, left onto R58 to Steynburg, Molteno, Dordrecht, Elliot, Indwe, Maclear, Tsolo and return along the same route.

S74 - KHAYELITSHA - TELLE BRIDGE - From Khayelitsha, left into Lansdowne Road, left into Mew Way, left onto N2 off-ramp to the R300, onto the N1 proceed along the N1 to Beaufort West, Three Sisters, Richmond, Hanover, Colesburg, Venterstad, Burgersdorp, Aliwal North, Lady Grey, right onto R393 to Sterkspruit, Palmiet at Telle Bridge and return.

S75 - KHAYELITSHA - UMTATA - FROM KHAYELITSHA, LEFT INTO LANSDOWNE ROAD, LEFT INTO MEW WAY, LEFT ONTO N2 OFF-RAMP TO THE R300, ONTO N1 TO BEAUFORT WEST INTO DONKIN STREET, RIGHT INTO VOORTREKKER ROAD INTO R61 ALONG R61 TO ABERDEEN, LEFT ONTO R57 TO GRAAF REINET THEN ALONG THE R61 TO QUEENSTOWN, COFIMVABA, ENGCOBO STRAIGHT TO UMTATA AND RETURN.

W24 - KHAYELITSHA - UMTATA - From Khayelitsha Site C Long Distance Minibus Taxi Rank, situated off Solomon Tshuku Avenue, left into Solomon Tshuku, left into Jephta K Mosemela Road, left onto Mew Way, left onto N2 off-ramp onto the N2, proceed straight along the N2, right onto R300 off-ramp straight onto the R300, right onto N1 off-ramp, proceed straight onto the N1 Off-ramp, proceed straight onto the N1 towards Beaufort West, Aberdeen, Graaff-Reinet, Cradock, Sada, Queenstown, Cofimvaba, Engcobo to Umtata and return along the same route.

W25 - KHAYELITSHA - UMTATA - From Khayelitsha Site C Long Distance Minibus Taxi Rank, situated off Solomon Tshuku Avenue, left into Solomon Tshuku, left into Jephta K Masemola Road, left onto Mew Way, left onto N2 Off-Ramp onto the N2, proceed straight along the N2, right onto R300 off-ramp straight onto the R300, right onto N1 off-ramp, proceed straight onto the N1 towards Beaufort West, Aberdeen, Graaff-Reinet, Cradock, Sada, Queenstown, Cofimvaba, Tsomo, Butterworth, Idutywa, Centane, Willowvale to Umtata and return along the same route.

App. No:	2020-01-1102	App. Type:	Apply for a New Operating Licence
Applicant:	DIBELA, MC	Seating Capacity:	15
ld No:	7108235566084	Address:	40596 Tutu Avenue, Makhaza, Khayelitsha, 7784

Licence No:

## Local Minibus Taxi

611 - KHAYELITSHA - SOMERSET WEST - From The Taxi Rank in Khayelitsha, left into Baden Powell Drive, along Baden Powell Drive, right onto N2, along N2, left into Victoria Road Somerset West, right into Andries Pretoruis Street to Taxi Rank at O K Bazaars in Somerset West and return along the same route subject to the following conditions: no passengers are loaded at Somerset West and that no ranking takes place in Somerset West.

D98 - KHAYELITSHA - GRABOUW - From Taxi Rank in Site C Khayelitsha, into Hoza Street, left into Lansdowne Road Ext, left into Baden Powell Drive, right onto N2, along N2, left into Ou Kaapse Road Grabouw, into Main Road to Taxi Rank at the Plain Grabouw and return along the same route subject to the condition that no passengers are picked up after leaving Khayelitsh on the forward journey and on the return journey no passengers are dropped off before reaching Khayelitsha.

E79 - KUWAIT - HARARE - From Taxi Rank in Site C Kuwait, left into Solomon Tshuku Street, left into Maphongwana Ave, right into Lansdowne Road, into Luzuko and Driftsand, into Old Faure Road, back into Lansdowne Road, right into Mew Way, left into Pama Road, right into Kusana Road, right into Makabeni Road, left into Spine Road, left into Ntlazane Road, right into Steve Biko Road, left into Bukwayo Road, right into Ncumo Road, right into Funza Street, into Kuyasa, into Walter Sisulu Road, into Makaya Oscar Mpetha, into Tambo Road, into Batandwa Ndondo Road to Harare and return along the same route.

E80 - KUWAIT - MAKAZA - From Taxi Rank in Site C Kuwait, left into Solomon Tshuku Street, left into Maphongwana Ave, right into Lansdowne Road, into Luzuko and Driftsand, into Old Faure Road, back into Lansdowne Road, right into Mew Way, left into Pama Road, right into Kusana Road, right into Makabeni Road, left into Spine Road, into Lwandle Drive, into Albertina Sisulu, into Mongezi Road, into Lawulo, right into Lansdowne Road, right into Lindela Road to Makaza and return along the same route.

E81 - KUWAIT - MACASSAR - From Taxi Rank in Site C Kuwait, right into Solomon Tshuku Street, left into Lansdowne Road, right into Mew Way, left into Pama Road, left into Bonga Drive (M45), into Sulani Drive, into Nyathi Ave, into Lansdowne Road, right into Fukutha Road, into Cekecha Road to Macassar and return along the same route.

171 - KHAYELITSHA - GRABOUW - From Vuyani taxi rank, turn right into Spine Road, turn right into N2, turn left into South Rock View which becomes the Main Road, turn left into Grabouw taxi rank and return via the same route.

P26 - KHAYELITSHA - STELLENBOSCH - FROM KHAYELITSHA TAXI RANK INTO BADEN POWEL DRIVE ALONG BADEN POWELL DRIVE RIGHT ONTO ANNADALE ROAD LEFT ONTO BOULEVARD ROAD R44 ALONG BOULEVARD R44 RIGHT INTO DORP STREET ALONG DORP STREET TO TAXI RANK IN STELLENBOSCH AND RETURN ALONG THE SAME ROUTE.

P27 - KHAYELITSHA - STELLENBOSCH - FROM KHAYELITSHA TAXI RANK LEFT INTO BADEN POWELL DRIVE ALONG BADEN POWELL RIGHT INTO ADAMS TAS ROAD ALONG ADAM TAS ROAD RIGHT INTO DORP STREET TO TAXI RANK IN STELLENBOSCH AND RETURN ALONG THE SAME ROUTE.

R96 - KHAYELITSHA - SOMERSET WEST VIA SOMERSET MALL - FROM KHAYELITSHA MINIBUS TAXI RANK (MAKHAZA) SITUATED ON TH C/O LANSDOWNE ROAD AND TUTU AVENUEM LEFT INTO LANSDOWNE ROAD, LEFT INTO BADEN POWELL ROAD, PROCEED ALONG BADEN POWELL ROAD, RIGHT ONTO THE N2 PROCEED STRAIGHT ALONG THE N2 THEN TURN LEFT ONTO R44 (BROADWAY ROAD) OFF-RAMP RIGHT INTO BROADWAY ROAD, LEFT INTO SOMERSET MALL (DROP OFF ONLY) PROCEED INTO DE BEERS AVENUE, OVER DE BEERS AVENUE STRAIGHT INTO LINK ROAD, RIGHT INTO VICTORIA ROAD PROCEED STRAIGHT ALONG VICTORIA ROAD, RIGHT INTO REITZ STREET, LEFT INTO CHURCH STREET TO SOMERSET WEST PUBLIC TRANSPORT INTERCHANGE (DROP OFF ONLY). SUBJECT TO THE CONDITION THAT NO LOADI OR RANKING TAKES PLACE IN SOMERSET WEST

S18 - KHAYELITSHA - STELLENBOSCH - From Khayelitsha taxi rank left to Baden Powell Drive, right to Adam Tas road, right to Merriman Street, right to Bird Street into Meul Street, left to Piet Retief Street, right into Vrede Street and left into Koch Street into Van Reed Street, left into R44 and right into Annandale joining Baden Powell Drive then return to Khayelitsha.

## Long Distance (Unscheduled)

536 - KHAYELITSHA - UMTATA - From the Trek Garage in Lansdowne Road Khayelitsha, left into Mew Way, left onto N2, left onto R300, onto N1, along N1 until Beaufort West, right into R61, along R61 until Umtata, R61 becomes Main Road Umtata to Taxi Rank in Main Road Umtata and return along the same route.

537 - KHAYELITSHA - EAST LONDON - From the Trek Garage in Lansdowne Road Khayelitsha, left into Mew Way, left onto N2, left onto R300, onto N1, along N1 until Beaufort West, right into R61, along R61 towards Graaff Reinette, turn right to Port Elizabeth, through Jansenville, Somerset East, Adelaide, Fort Beaufort, Madala, Alice, King Williams Town to East London and return along the same route.

C38 - KHAYELITSHA - QUEENSTOWN - From the Taxi Rank at the Trek Garage in Lansdowne Road Khayelitsha, left into Mew Way, left onto R300, onto N1, along N1 to Beaufort West, into Donkin Street, right into Voortrekker Street, into R61, along R61 to Aberdeen, left onto R57 to Graaff Reinet, then along the R61 to Queenstown, right into Robertson Road, right into Calderwood Street to Taxi Rank in Calderwood Street Queenstown and return along the same route.

E20 - KHAYELITSHA - TSOLO - From Taxi Rank at The Trek Garage Khayelitsha, into Lansdowne Road, left into Mew Way, left onto N2, along N2, left onto R300 towards N1, onto N1, along N1 to Richmond, right onto R398, along R398 to Middelburg, onto R56, along R56 to Indwe, right onto R396, along R396 to Taxi Rank at Tsolo and return along the same route.

E8 - KHAYELITSHA - EAST LONDON - From Taxi Rank at The Trek Garage in Khayelitsha, into Lansdowne Road, left into Mew Way, right onto N2, along N2 to Port Elizabeth, into R72, along R72 to Taxi Rank in East London and return along the same route.

E9 - KHAYELITSHA - EAST LONDON - From Taxi Rank at The Trek Garage in Khayelitsha, into Lansdowne Road, left into Mew Way, right onto N2, along N2 to King Williamstown, along N2 to the Amalinda off-ramp inEast London, proceed along the off-ramp to the Stop Street, turn right into Voortrekker Road and proceed along Voortrekker Road which becomes Amalinda Main Road to the Frere Hospital, turn right into Lennox Road and proceed to the 4 Way stop at the Oriental Plaza, proceed along Milner Road to the Stop Street, turn right into St. John's Road to the robot, then turn left into Nort West Express Way, proceed along North West Express Way which becomes Buffalo Street, turn into East London taxi City rank and return along the same route.

E97 - KHAYELITSHA - MDANTSANE - From Taxi Rank at The Trek Garage in Khayelitsha, into Lansdowne Road, left into Mew Way, right onto N2, along N2 to Port Elizabeth, into R72, along R72 to Taxi Rank in Mdantsane and return along the same route subject to the condition that on the forward journey no passengers are picked -up after leaving Khayelitsha and on the return journey no passengers are dropped-off before reaching Khayelitsha.

E98 - KHAYELITSHA - UMTATA - From the Taxi Rank at the Trek Garage in Lansdowne Road Khayelitsha, left into Mew Way, left onto R300, onto N1, along N1 to Beaufort West, into Donkin Street, right into Voortrekker Street, into R61, along R61 to Aberdeen, left onto R57 to Graaff Reinet, then along the R61 to Queenstown, right into Robertson Road, right into Calderwood Street to Taxi Rank in Calderwood Street Queenstown, into R61 to Taxi Rank in Umtata and return along the same route.

E99 - KHAYELITSHA - MDANTSANE - From the Trek Garage in Lansdowne Road Khayelitsha, left into Mew Way, left onto N2, left onto R300, onto N1, along N1 to Beaufort West, right into R61, along R61 towards Graaff Reinette, turn right to Port Elizabeth, through Jansenville, Somerset East, Adelaide, Fort Beaufort, Madala, Alice, King Williams Town to Mdantsane and return along the same route subject to the condition that on the forward journey no passengers are picked -up after leaving Khayelitsha and on the return journey no passengers are dropped-off before reaching Khayelitsha.

F44 - KHAYELITSHA - IDUTYWA - From Taxi Rank at Trek Garage in Lansdowne Road Khayelitsha, left into Mew Way, left onto N2, along N2 to R300, onto R300 to N1, onto N1 to Worcester, right onto R60 through Robertson and Ashton, right to Swellendam, left onto N2, along N2 to Colchester, right into R72 to East London, left onto N2 to Idutywa and return along the same route.

F55 - KHAYELITSHA - KING WILLIAMSTOWN - From Taxi Rank at The Trek Garage in Khayelitsha, into Lansdowne Road, left into Mew Way, right onto N2, along N2 to King Williamstown and return along the same route.

F61 - KHAYELITSHA - TELLE BRIDGE - From Taxi Rank at Trek Garage in Lansdowne Road Khayelitsha, left into Mew Way, left onto N2, along N2 to R300, onto R300 to N1, onto N1 to to Colesberg, right onto R58 to Lady Grey, right onto R393 to Sterkspruit onto Palmiet at Telle Bridge and return along the same route.

L79 - KHAYELITSHA - LADY FRERE - From taxi rank at the Trek Garage in Lansdowne Road, Khayelitsha, left into Mew Way, left onto R300, onto N1 along N1 to Beaufort West into Donkin Street, right into Voortrekker Street, into R61, along R61 to Aberdeen, left onto R57 to Graaf Reinet, then along the R61 to queenstown straight to Lady Frere and return.

L80 - KHAYELITSHA - WILLOWVALE - FROM TAXI RANK AT THE TREK GARAGE IN LANSDOWNE ROAD KHAYELITSHA, LEFT INTO MEW WAY, LEFT ONTO R300, ONTO N1 ALONG N1 TO BEAUFORT WEST, INTO DONKIN STREET, RIGHT INTO VOORTREKKER STREET, INTO R61, ALONG R61 TO ABERDEEN, LEFT ONTO R57 TO GRAAFF REINET, THEN ALONG THE R61 TO QUEENSTOWN, COFIMVABA, TSOMO, NGQAMAKHWE, BUTTERWORTH, IDUTYWA STRAIGHT TO WILLOWVALE AND RETURN.

M38 - KHAYELITSHA - UMTATA - FROM KHAYELITSHA TO UMTATA VIA PAARL, WORCESTER, TOUWSRIVER, LEEU GAMKA, BEAUFORT WEST, ABERDEEN, GRAAFF REINET, CRADOCK, TARKASTAD, QUEENSTOWN AND RETURN SUBJECT TO THE CONDITION THAT NO PERSONS MAY BE PICKED UP ON THE FORWARD JOURNEY AFTER LEAVING KHAYELITSHA AND ON THE RETURN JOURNEY NO PASSENGERS MAY BE PICKED UP AFTER LEAVING UMTATA AND NOT BE SET DOWN BEFORE REACHING KHAYELITSHA.

M39 - KHAYELITSHA - EAST LONDON - FROM KHAYELITSHA VIA SOMERSET WEST, SWELLENDAM, RIVERSDALE, GEORGE, KNYSNA, HUMANSDORP, PORT ELIZABETH, GRAHAMSTOWN, PEDDIE, KING WILLIAMS TOWN TO EAST LONDON AND RETURN SUBJECT TO THE CONDITION THAT NO PERSONS MAY BE PICKED UP ON THE FORWARD JOURNEY AFTER LEAVING KHAYELITSHA AND ON THE RETURN JOURNEY NO PERSONS TO BE PICKED UP AFTER LEAVING EAST LONDON AND NOT SET DOWN BEFORE REACHING KHAYELITSHA.

M40 - KHAYELITSHA - ST MARKS - FROM KHAYELITSHA VIA PAARL, WORCESTER, TOUWSRIVER, LEEU GAMKA, BEAUFORT WEST, ABERDEEN, GRAAFF REINET, CRADOCK, TARKASTAD, QUEENSTOWN TO ST MARKS AND RETURN SUBJECT TO THE CONDITION THAT NO PERSONS MAY BE PICKED UP ON THE FORWARD JOURNEY AFTER LEAVING KHAYELITSHA AND ON THE RETURN JOURNEY NO PERSONS MAY BE SET DOWN BEFORE REACHING KHAYELITSHA.

M41 - KHAYELITSHA - EAST LONDON - FROM KHAYELITSHA VIA PAARL, WORCESTER, TOUWSRIVER, LAINGSBURG, LEEU GAMKA, BEAUFORT WEST, ABERDEEN, PEARSTON, SOMERSET EAST, COOKHOUSE, ADELAIDE, FORT BEAUFORT TO MDALA AND FROM TANDALA TO EAST LONDON VIA KING WILLIAMS TOWN AND RETURN SUBJECT TO THE CONDITION THAT NO PERSONS MAY BE PICKED UP ON THE FORWARD JOURNEY AFTER LEAVING KHAYELITSHA AND ON THE RETURN JOURNEY NO PERSONS MAY BE SET DOWN BEFORE REACHING KHAYELITSHA.

M44 - KHAYELITSHA - MATATIELE - FROM THE TAXI RANK AT THE TREK GARAGE IN LANSDOWNE ROAD KHAYELITSHA, LEFT INTO MEW WAY, LEFT ONTO R300, ONTO N1 ALONG N1 TO BEAUFORT WEST, INTO DONKIN STREET, RIGHT INTO VOORTREKKER STREET, INTO R61 TO ABERDEEN, LEFT ONTO R57 TO GRAAF REINETT, LEFT ONTO N10 TO MIDDELBURG, LEFT ONTO R58 TO STEYNSBURG, MOLTENO, DORDRECHT, ELLIOT, INDWE, MACLEAR, MOUNT FLETCHER STRAIGHT TO MATATIELE AND RETURN THE SAME ROUTE.

M51 - KHAYELITSHA - MATATIELE - FROM TAXI RANK AT THE TREK GARAGE IN LANSDOWNE ROAD KHAYELITSHA, LEFT INTO MEW-WAY, LEFT ONTO R300, ONTO N1 ALONF N1 TO BEAUFORT WEST, INTO DONKIN STREET, RIGHT INTO VOORTREKKER STREET, INTO R61 TO ABERDEEN, LEFT ONTO R57 TO GRAAF REINET, LEFT ONTO N10 TO MIDDELBURG, LEFT ONTO R58 TO STEYNSBURG, MOLTENO, DORDRECHT, ELLIOT, INDWE, MACLAER, MOUNT FLETCHER STRAIGHT TO MATATIELE AND RETURN THE SAME ROUTE.

N89 - KHAYELITSHA - CALA - FROM TAXI RANK AT THE TREK GARAGE IN LANSDOWNE ROAD KHAYELITSHA LEFT INTO MEW WAY ONTO R300, ONTO N1 ALONG N1 VIA BEAUFORT WEST INTO DONKIN STREET, RIGHT INTO VOORTREKKER ROAD STREET, INTO R61 ALONG R61 VIA ABERDEEN LEFT ONTO R57 VIA GRAAF REINET, LEFT ONTO N10 VIA MIDDLEBURG, LEFT ONTO R58 VIA STEYNSBURG, MOLTENO, DORDRECHT, ELLIOT, INDWE TO CALA AND RETURN ALONG THE SAME ROUTE.

060 - KHAYELITSHA - MDANTSANE - FROM KHAYELITSHA LEFT INTO MEW WAY, LEFT ONTO R300, RIGHT ONTO N1 ALONG N1 TO BEAUFORT WEST RIGHT ONTO R61 TO ABERDEEN, RIGHT ONTO R63 TO KEISKAMMAHOEK, PROCEED ALONG R352 TO TANDALA, LEFT ONTO N2 TO KING WILLIAMS TOWN, RIGHT INTO WELLINGTON STREET TO TAXI RANK IN KING WILLIAMS TOWN, MDANTSANE AND RETURN THE SAME ROUTE.

O61 - KHAYELITSHA - MDANTSANE - FROM KHAYELITSHA LEFT INTO MEW WAY, RIGHT ONTO N2, PAST SOMERSET WEST, GRABOUW, CALEDON, SWELLENDAM, RIVERSDALE, GEORGE, KNYSNA, HUMANSDORP, PORT ELIZABETH, GRAHAMSTOWN TO FISH RIVER NEAR PEDDIE AND RAY, TO KING WILLIAMS TOWN MDANTSANE AND RETURN THE SAME ROUTE.

O62 - KHAYELITSHA - UMATA - FROM KHAYELITSHA LEFT ONTO R300, ONTO N1 ALONG N1 TO BEAUFORT WEST, RIGHT INTO R61 TOWARDS GRAAFF REINET, PEARSTON THROUGH JANSENVILLE, SOMERSET EAST, ADELAIDE, FORT BEAUFORT, MADALA, ALICE, KING WILLIAMSTOWN, BISHO, KOMGA, BUTTERWORTH, IDUTYWA, UMTATA AND RETURN THE SAME ROUTE.

O63 - KHAYELISTHA - QUEENSTOWN - FROM KHAYELITSHA LEFT ONTO R300 ONTO N1, ALONG N1 TO BEAUFORT WEST, RIGHT INTO R61 TOWARDS GRAAFF REINET, PEARSTON, THROUGH JANSENVILLE, SOMERSET EAST, ADELAIDE, FORT BEAUFORT, TURN LEFT SEYMOUR, SADA, WHITTLESEA, CATHCART, QUEENSTOWN AND RETURN THE SAME ROUTE.

O64 - KHAYELITSHA - EAST LONDON - FROM KHAYELITSHA LEFT INTO MEW WAY, RIGHT ONTO N2, PAST SOMERSET WEST, GRABOUW, CALEDON, SWELLENDAM, RIVERSDALE, GEORGE, KNYSNA, HUMANSDORP, PORT ELIZABETH, GRAHAMSTOWN, FORT BEAUFORT, ALICE, KING WILLIAMS TOWN, MDANTSANE TO EAST LONDON AND RETURN THE SAME ROUTE.

P74 - KHAYELITSHA - EAST LONDON - FROM KHAYELITSHA LEFT INTO MEW WAY RIGHT ONTO N2, PAST SOMERSET WEST, GRABOUW, CALEDON, SWELLENDAM, RIVERDALE, GEORGE, KNYSNA, HUMANSDORP, PORT ELIZABETH, GRAHAMSTOWN, FORT BEAUFORT, ALICE, KING WILLIAMS TOWN, MDANTSANE TO EAST LONDON AND RETURN THE SAME ROUTE.

R28 - KHAYELITSHA - TSOLO - FROM KHAYELITSHA, LEFT INTO LANSDOWNE ROAD, LEFT INTO MEW WAY, LEFT ONTO N2 OFF - RAMP TO THE R300, ONTO N1 TO BEAUFORT WEST INTO DONKIN STREET, RIGHT INTO VOORTREKKER INTO R61 TO ABERDEEN, LEFT ONTO R57 TO GRAAF REINET LEFT ONTO N10 TO MIDDELBURG, LEFT ONTO R58 TO STEYNBURG, MOLTENO, DORDRECHT, ELLIOT, MACLEAR, TSOLO AND RETURN ALONG THE SAME ROUTE.

R29 - KHAYELITSHA - EAST LONDON - FROM KHAYELITSHA, LEFT INTO LANSDOWNE ROAD, LEFT INTO MEW WAY, RIGHT ONTO N2 PROCEED ALONG THE N2 PAST SOMERSET WEST, GRABOUW, CALEDON, SWELLENDAM, RIVERSDAL, GEORGE, KNYSNA, HUMANSDORP, PORT ELIZABETH, GRAHAMSTOWN, FORT BEAUFORT, ALICE, KING WILLIAMS TOWN, MDANTSANE, EAST LONDON AND RETURN ALONG THE SAME ROUTE.

R30 - KHAYELITSHA - UMTATA - FROM KHAYELITSHA LEFT INTO LANSDOWNE ROAD, LEFT INTO MEW WAY, LEFT ONTO N2 OFF - RAMP TO THE R300 ONTO N1 TO BEAUFORT WEST RIGHT ONTO R61 TOWARDS GRAAF REINET, PEARSTON THROUGH JANSENSVILLE, SOMERSET EAST, ADELAIDE, ALICE, FORT BEAUFORT, MADALA, KING WILLIAMS TOWN, BISHO, MDANTSANE, EAST LONDON AND RETURN ALONG THE SAME ROUTE.

S37 - KHAYELITSHA - EAST LONDON - FROM KHAYELITSHA, LEFT INTO LANSDOWNE ROAD, LEFT INTO MEW WAY, LEFT ONTO N2 OFF-RAMP TO THE R300, ONTO THE N1 PROCEED ALONG THE N1 TO BEAUFORT WEST, RIGHT INTO R61 TOWARDS GRAAF REINET, PEARSTON THROUGH JANSENVILLE, SOMERSET EAST, ADELAIDE, ALICE, FORT BEAUFORT, MADALA, KING WILLIAMS TOWN, BISHO, MDANTSANE, EAST LONDON AND RETURN ALONG THE SAME ROUTE.

S38 - KHAYELITSHA - TELLE BRIDGE - FROM KHAYELITSHA, LEFT INTO LANSDOWNE ROAD, LEFT INTO MEW WAY, LEFT ONTO N2 OFF-RAMP TO THE R300, ONTO THE N1 PROCEED ALONG THE N1 TO BEAUFORT WEST, THREE SISTERS, RICHMOND, HANOVER, COLESBURG, VENTERSTAD, BURGERSDORP, ALIWAL NORTH, LADY GREY RIGHT ONTO R393 TO STERKSPRUIT, PALMIET AT TELLE BRIDGE AND RETURN.

S39 - KHAYELITSHA - UMTATA - FROM KHAYELITSHA, LEFT INTO LANSDOWNE ROAD, LEFT INTO MEW WAY, LEFT ONTO N2 OFF-RAMP TO THE R300, ONTO N1 TO BEAUFORT WEST INTO DONKIN STREET, RIGHT INTO VOORTREKKER ROAD INTO R61 ALONG R61 TO ABERDEEN, LEFT ONTO R57 TO GRAAF REINET THEN ALONG THE R61 TO QUEENSTOWN, COFIMVABA, ENGCOBO STRAIGHT TO UMTATA AND RETURN.

S52 - KHAYELITSHA - EAST LONDON - From Khayelitsha , left into Lansdowne Road, left into Mew Way, left onto N2 off-ramp to the R300, onto the N1 procered along the N1 to Beayfort West, right into R61 towards Graaf Reinet, Pearston through Jansenville, Somerset East, Adelaide, Alice, Fort Beaufort, Madala, King Williams Town, Bisho, Mdantsane, East London and return along the same route.

S61 - KHAYELITSHA - TSOLO - From Khayelitsha, left into Lansdowne Road, left into Mew Way, left onto N2 off-ramp to the R300, onto N1 to Beaufort West into Donkin Street, right into Voortrekker Road into R61 to Aberdeen, left onto R57 to Graaf Reinet left onto N10 to Middelburg, left onto R58 to Steynburg, Molteno, Dordrecht, Elliot, Indwe, Maclear, Tsolo and return along the same route.

S74 - KHAYELITSHA - TELLE BRIDGE - From Khayelitsha, left into Lansdowne Road, left into Mew Way, left onto N2 off-ramp to the R300, onto the N1 proceed along the N1 to Beaufort West, Three Sisters, Richmond, Hanover, Colesburg, Venterstad, Burgersdorp, Aliwal North, Lady Grey, right onto R393 to Sterkspruit, Palmiet at Telle Bridge and return.

S75 - KHAYELITSHA - UMTATA - FROM KHAYELITSHA, LEFT INTO LANSDOWNE ROAD, LEFT INTO MEW WAY, LEFT ONTO N2 OFF-RAMP TO THE R300, ONTO N1 TO BEAUFORT WEST INTO DONKIN STREET, RIGHT INTO VOORTREKKER ROAD INTO R61 ALONG R61 TO ABERDEEN, LEFT ONTO R57 TO GRAAF REINET THEN ALONG THE R61 TO QUEENSTOWN, COFIMVABA, ENGCOBO STRAIGHT TO UMTATA AND RETURN.

W24 - KHAYELITSHA - UMTATA - From Khayelitsha Site C Long Distance Minibus Taxi Rank, situated off Solomon Tshuku Avenue, left into Solomon Tshuku, left into Jephta K Mosemela Road, left onto Mew Way, left onto N2 off-ramp onto the N2, proceed straight along the N2, right onto R300 off-ramp straight onto the R300, right onto N1 off-ramp, proceed straight onto the N1 Off-ramp, proceed straight onto the N1 towards Beaufort West, Aberdeen, Graaff-Reinet, Cradock, Sada, Queenstown, Cofimvaba, Engcobo to Umtata and return along the same route.

W25 - KHAYELITSHA - UMTATA - From Khayelitsha Site C Long Distance Minibus Taxi Rank, situated off Solomon Tshuku Avenue, left into Solomon Tshuku, left into Jephta K Masemola Road, left onto Mew Way, left onto N2 Off-Ramp onto the N2, proceed straight along the N2, right onto R300 off-ramp straight onto the R300, right onto N1 off-ramp, proceed straight onto the N1 towards Beaufort West, Aberdeen, Graaff-Reinet, Cradock, Sada, Queenstown, Cofimvaba, Tsomo, Butterworth, Idutywa, Centane, Willowvale to Umtata and return along the same route.

**App. No:** 2020-01-1105

App. Type:

Apply for a New Operating Licence

7784

Applicant:	DIBELA, MC	Seating Capacity:	15
ld No:	7108235566084	Address:	40596 Tutu Avenue, Makhaza, Khayelitsha,

## Local Minibus Taxi

611 - KHAYELITSHA - SOMERSET WEST - From The Taxi Rank in Khayelitsha, left into Baden Powell Drive, along Baden Powell Drive, right onto N2, along N2, left into Victoria Road Somerset West, right into Andries Pretoruis Street to Taxi Rank at O K Bazaars in Somerset West and return along the same route subject to the following conditions: no passengers are loaded at Somerset West and that no ranking takes place in Somerset West.

D98 - KHAYELITSHA - GRABOUW - From Taxi Rank in Site C Khayelitsha, into Hoza Street, left into Lansdowne Road Ext, left into Baden Powell Drive, right onto N2, along N2, left into Ou Kaapse Road Grabouw, into Main Road to Taxi Rank at the Plain Grabouw and return along the same route subject to the condition that no passengers are picked up after leaving Khayelitsh on the forward journey and on the return journey no passengers are dropped off before reaching Khayelitsha.

E79 - KUWAIT - HARARE - From Taxi Rank in Site C Kuwait, left into Solomon Tshuku Street, left into Maphongwana Ave, right into Lansdowne Road, into Luzuko and Driftsand, into Old Faure Road, back into Lansdowne Road, right into Mew Way, left into Pama Road, right into Kusana Road, right into Makabeni Road, left into Spine Road, left into Ntlazane Road, right into Steve Biko Road, left into Bukwayo Road, right into Ncumo Road, right into Funza Street, into Kuyasa, into Walter Sisulu Road, into Makaya Oscar Mpetha, into Tambo Road, into Batandwa Ndondo Road to Harare and return along the same route.

E80 - KUWAIT - MAKAZA - From Taxi Rank in Site C Kuwait, left into Solomon Tshuku Street, left into Maphongwana Ave, right into Lansdowne Road, into Luzuko and Driftsand, into Old Faure Road, back into Lansdowne Road, right into Mew Way, left into Pama Road, right into Kusana Road, right into Makabeni Road, left into Spine Road, into Lwandle Drive, into Albertina Sisulu, into Mongezi Road, into Lawulo, right into Lansdowne Road, into Luzuko and return along the same route.

E81 - KUWAIT - MACASSAR - From Taxi Rank in Site C Kuwait, right into Solomon Tshuku Street, left into Lansdowne Road, right into Mew Way, left into Pama Road, left into Bonga Drive (M45), into Sulani Drive, into Nyathi Ave, into Lansdowne Road, right into Fukutha Road, into Cekecha Road to Macassar and return along the same route.

L53 - KHAYELITSHA - MACASSAR - FROM SITE C, RANK TURN LEFT TO SOLOMON TSHUKU AVENUE TURN LEFT LANSDOWNE ROAD TURN RIGHT MEW WAY ROAD TURN RIGHT TO KUSASA ROAD TURN RIGHT TO MAKABENI ROAD, PASS KHAYA BAZAAR, LEFT TO SPINE ROAD TURN LEFT TO BONGA DRIVE TURN RIGHT TO MONGEZI ROAD PASS THE EYETHU CENTRE TURN RIGHT TO PAMA ROAD TURN RIGHT TO LANSDOWNE ROAD CROSS THE SPINE ROAD PROCEED TO MACASSAR TURN LEFT TO LINDELA STREET, TURN RIGHT TO LANSDOWNE ROAD PICK UP COMMUTERS ALONG THE ROAD AND RETURN TO SITE C RANK.

P26 - KHAYELITSHA - STELLENBOSCH - FROM KHAYELITSHA TAXI RANK INTO BADEN POWEL DRIVE ALONG BADEN POWELL DRIVE RIGHT ONTO ANNADALE ROAD LEFT ONTO BOULEVARD ROAD R44 ALONG BOULEVARD R44 RIGHT INTO DORP STREET ALONG DORP STREET TO TAXI RANK IN STELLENBOSCH AND RETURN ALONG THE SAME ROUTE.

P27 - KHAYELITSHA - STELLENBOSCH - FROM KHAYELITSHA TAXI RANK LEFT INTO BADEN POWELL DRIVE ALONG BADEN POWELL RIGHT INTO ADAMS TAS ROAD ALONG ADAM TAS ROAD RIGHT INTO DORP STREET TO TAXI RANK IN STELLENBOSCH AND RETURN ALONG THE SAME ROUTE.

R96 - KHAYELITSHA - SOMERSET WEST VIA SOMERSET MALL - FROM KHAYELITSHA MINIBUS TAXI RANK (MAKHAZA) SITUATED ON TH C/O LANSDOWNE ROAD AND TUTU AVENUEM LEFT INTO LANSDOWNE ROAD, LEFT INTO BADEN POWELL ROAD, PROCEED ALONG BADEN POWELL ROAD, RIGHT ONTO THE N2 PROCEED STRAIGHT ALONG THE N2 THEN TURN LEFT ONTO R44 (BROADWAY ROAD) OFF-RAMP RIGHT INTO BROADWAY ROAD, LEFT INTO SOMERSET MALL (DROP OFF ONLY) PROCEED INTO DE BEERS AVENUE, OVER DE BEERS AVENUE STRAIGHT INTO LINK ROAD, RIGHT INTO VICTORIA ROAD PROCEED STRAIGHT ALONG VICTORIA ROAD, RIGHT INTO REITZ STREET, LEFT INTO CHURCH STREET TO SOMERSET WEST PUBLIC TRANSPORT INTERCHANGE (DROP OFF ONLY). SUBJECT TO THE CONDITION THAT NO LOADI OR RANKING TAKES PLACE IN SOMERSET WEST AREA.

S18 - KHAYELITSHA - STELLENBOSCH - From Khayelitsha taxi rank left to Baden Powell Drive, right to Adam Tas road, right to Merriman Street, right to Bird Street into Meul Street, left to Piet Retief Street, right into Vrede Street and left into Koch Street into Van Reed Street, left into R44 and right into Annandale joining Baden Powell Drive then return to Khayelitsha.

## Long Distance (Unscheduled)

536 - KHAYELITSHA - UMTATA - From the Trek Garage in Lansdowne Road Khayelitsha, left into Mew Way, left onto N2, left onto R300, onto N1, along N1 until Beaufort West, right into R61, along R61 until Umtata, R61 becomes Main Road Umtata to Taxi Rank in Main Road Umtata and return along the same route.

537 - KHAYELITSHA - EAST LONDON - From the Trek Garage in Lansdowne Road Khayelitsha, left into Mew Way, left onto N2, left onto R300, onto N1, along N1 until Beaufort West, right into R61, along R61 towards Graaff Reinette, turn right to Port Elizabeth, through Jansenville, Somerset East, Adelaide, Fort Beaufort, Madala, Alice, King Williams Town to East London and return along the same route.

C38 - KHAYELITSHA - QUEENSTOWN - From the Taxi Rank at the Trek Garage in Lansdowne Road Khayelitsha, left into Mew Way, left onto R300, onto N1, along N1 to Beaufort West, into Donkin Street, right into Voortrekker Street, into R61, along R61 to Aberdeen, left onto R57 to Graaff Reinet, then along the R61 to Queenstown, right into Robertson Road, right into Calderwood Street to Taxi Rank in Calderwood Street Queenstown and return along the same route.

E20 - KHAYELITSHA - TSOLO - From Taxi Rank at The Trek Garage Khayelitsha, into Lansdowne Road, left into Mew Way, left onto N2, along N2, left onto R300 towards N1, onto N1, along N1 to Richmond, right onto R398, along R398 to Middelburg, onto R56, along R56 to Indwe, right onto R396, along R396 to Taxi Rank at Tsolo and return along the same route.

E8 - KHAYELITSHA - EAST LONDON - From Taxi Rank at The Trek Garage in Khayelitsha, into Lansdowne Road, left into Mew Way, right onto N2, along N2 to Port Elizabeth, into R72, along R72 to Taxi Rank in East London and return along the same route.

E9 - KHAYELITSHA - EAST LONDON - From Taxi Rank at The Trek Garage in Khayelitsha, into Lansdowne Road, left into Mew Way, right onto N2, along N2 to King Williamstown, along N2 to the Amalinda off-ramp inEast London, proceed along the off-ramp to the Stop Street, turn right into Voortrekker Road and proceed along Voortrekker Road which becomes Amalinda Main Road to the Frere Hospital, turn right into Lennox Road and proceed to the 4 Way stop at the Oriental Plaza, proceed along Milner Road to the Stop Street, turn right into St. John's Road to the robot, then turn left into Nort West Express Way, proceed along North West Express Way which becomes Buffalo Street, turn into East London taxi City rank and return along the same route.

E97 - KHAYELITSHA - MDANTSANE - From Taxi Rank at The Trek Garage in Khayelitsha, into Lansdowne Road, left into Mew Way, right onto N2, along N2 to Port Elizabeth, into R72, along R72 to Taxi Rank in Mdantsane and return along the same route subject to the condition that on the forward journey no passengers are picked -up after leaving Khayelitsha and on the return journey no passengers are dropped-off before reaching Khayelitsha.

E98 - KHAYELITSHA - UMTATA - From the Taxi Rank at the Trek Garage in Lansdowne Road Khayelitsha, left into Mew Way, left onto R300, onto N1, along N1 to Beaufort West, into Donkin Street, right into Voortrekker Street, into R61, along R61 to Aberdeen, left onto R57 to Graaff Reinet, then along the R61 to Queenstown, right into Robertson Road, right into Calderwood Street to Taxi Rank in Calderwood Street Queenstown, into R61 to Taxi Rank in Umtata and return along the same route.

E99 - KHAYELITSHA - MDANTSANE - From the Trek Garage in Lansdowne Road Khayelitsha, left into Mew Way, left onto N2, left onto R300, onto N1, along N1 to Beaufort West, right into R61, along R61 towards Graaff Reinette, turn right to Port Elizabeth, through Jansenville, Somerset East, Adelaide, Fort Beaufort, Madala, Alice, King Williams Town to Mdantsane and return along the same route subject to the condition that on the forward journey no passengers are picked -up after leaving Khayelitsha and on the return journey no passengers are dropped-off before reaching Khayelitsha.

F44 - KHAYELITSHA - IDUTYWA - From Taxi Rank at Trek Garage in Lansdowne Road Khayelitsha, left into Mew Way, left onto N2, along N2 to R300, onto R300 to N1, onto N1 to Worcester, right onto R60 through Robertson and Ashton, right to Swellendam, left onto N2, along N2 to Colchester, right into R72 to East London, left onto N2 to Idutywa and return along the same route.

F55 - KHAYELITSHA - KING WILLIAMSTOWN - From Taxi Rank at The Trek Garage in Khayelitsha, into Lansdowne Road, left into Mew Way, right onto N2, along N2 to King Williamstown and return along the same route.

F61 - KHAYELITSHA - TELLE BRIDGE - From Taxi Rank at Trek Garage in Lansdowne Road Khayelitsha, left into Mew Way, left onto N2, along N2 to R300, onto R300 to N1, onto N1 to to Colesberg, right onto R58 to Lady Grey, right onto R393 to Sterkspruit onto Palmiet at Telle Bridge and return along the same route.

L79 - KHAYELITSHA - LADY FRERE - From taxi rank at the Trek Garage in Lansdowne Road, Khayelitsha, left into Mew Way, left onto R300, onto N1 along N1 to Beaufort West into Donkin Street, right into Voortrekker Street, into R61, along R61 to Aberdeen, left onto R57 to Graaf Reinet, then along the R61 to queenstown straight to Lady Frere and return.

L80 - KHAYELITSHA - WILLOWVALE - FROM TAXI RANK AT THE TREK GARAGE IN LANSDOWNE ROAD KHAYELITSHA, LEFT INTO MEW WAY, LEFT ONTO R300, ONTO N1 ALONG N1 TO BEAUFORT WEST, INTO DONKIN STREET, RIGHT INTO VOORTREKKER STREET, INTO R61, ALONG R61 TO ABERDEEN, LEFT ONTO R57 TO GRAAFF REINET, THEN ALONG THE R61 TO QUEENSTOWN, COFIMVABA, TSOMO, NGQAMAKHWE, BUTTERWORTH, IDUTYWA STRAIGHT TO WILLOWVALE AND RETURN.

M38 - KHAYELITSHA - UMTATA - FROM KHAYELITSHA TO UMTATA VIA PAARL, WORCESTER, TOUWSRIVER, LEEU GAMKA, BEAUFORT WEST, ABERDEEN, GRAAFF REINET, CRADOCK, TARKASTAD, QUEENSTOWN AND RETURN SUBJECT TO THE CONDITION THAT NO PERSONS MAY BE PICKED UP ON THE FORWARD JOURNEY AFTER LEAVING KHAYELITSHA AND ON THE RETURN JOURNEY NO PASSENGERS MAY BE PICKED UP AFTER LEAVING UMTATA AND NOT BE SET DOWN BEFORE REACHING KHAYELITSHA.

M39 - KHAYELITSHA - EAST LONDON - FROM KHAYELITSHA VIA SOMERSET WEST, SWELLENDAM, RIVERSDALE, GEORGE, KNYSNA, HUMANSDORP, PORT ELIZABETH, GRAHAMSTOWN, PEDDIE, KING WILLIAMS TOWN TO EAST LONDON AND RETURN SUBJECT TO THE CONDITION THAT NO PERSONS MAY BE PICKED UP ON THE FORWARD JOURNEY AFTER LEAVING KHAYELITSHA AND ON THE RETURN JOURNEY NO PERSONS TO BE PICKED UP AFTER LEAVING EAST LONDON AND NOT SET DOWN BEFORE REACHING KHAYELITSHA.

M40 - KHAYELITSHA - ST MARKS - FROM KHAYELITSHA VIA PAARL, WORCESTER, TOUWSRIVER, LEEU GAMKA, BEAUFORT WEST, ABERDEEN, GRAAFF REINET, CRADOCK, TARKASTAD, QUEENSTOWN TO ST MARKS AND RETURN SUBJECT TO THE CONDITION THAT NO PERSONS MAY BE PICKED UP ON THE FORWARD JOURNEY AFTER LEAVING KHAYELITSHA AND ON THE RETURN JOURNEY NO PERSONS MAY BE SET DOWN BEFORE REACHING KHAYELITSHA.

M41 - KHAYELITSHA - EAST LONDON - FROM KHAYELITSHA VIA PAARL, WORCESTER, TOUWSRIVER, LAINGSBURG, LEEU GAMKA, BEAUFORT WEST, ABERDEEN, PEARSTON, SOMERSET EAST, COOKHOUSE, ADELAIDE, FORT BEAUFORT TO MDALA AND FROM TANDALA TO EAST LONDON VIA KING WILLIAMS TOWN AND RETURN SUBJECT TO THE CONDITION THAT NO PERSONS MAY BE PICKED UP ON THE FORWARD JOURNEY AFTER LEAVING KHAYELITSHA AND ON THE RETURN JOURNEY NO PERSONS MAY BE SET DOWN BEFORE REACHING KHAYELITSHA.

M44 - KHAYELITSHA - MATATIELE - FROM THE TAXI RANK AT THE TREK GARAGE IN LANSDOWNE ROAD KHAYELITSHA, LEFT INTO MEW WAY, LEFT ONTO R300, ONTO N1 ALONG N1 TO BEAUFORT WEST, INTO DONKIN STREET, RIGHT INTO VOORTREKKER STREET, INTO R61 TO ABERDEEN, LEFT ONTO R57 TO GRAAF REINETT, LEFT ONTO N10 TO MIDDELBURG, LEFT ONTO R58 TO STEYNSBURG, MOLTENO, DORDRECHT, ELLIOT, INDWE, MACLEAR, MOUNT FLETCHER STRAIGHT TO MATATIELE AND RETURN THE SAME ROUTE.

M51 - KHAYELITSHA - MATATIELE - FROM TAXI RANK AT THE TREK GARAGE IN LANSDOWNE ROAD KHAYELITSHA, LEFT INTO MEW-WAY, LEFT ONTO R300, ONTO N1 ALONF N1 TO BEAUFORT WEST, INTO DONKIN STREET, RIGHT INTO VOORTREKKER STREET, INTO R61 TO ABERDEEN, LEFT ONTO R57 TO GRAAF REINET, LEFT ONTO N10 TO MIDDELBURG, LEFT ONTO R58 TO STEYNSBURG, MOLTENO, DORDRECHT, ELLIOT, INDWE, MACLAER, MOUNT FLETCHER STRAIGHT TO MATATIELE AND RETURN THE SAME ROUTE.

N89 - KHAYELITSHA - CALA - FROM TAXI RANK AT THE TREK GARAGE IN LANSDOWNE ROAD KHAYELITSHA LEFT INTO MEW WAY ONTO R300, ONTO N1 ALONG N1 VIA BEAUFORT WEST INTO DONKIN STREET, RIGHT INTO VOORTREKKER ROAD STREET, INTO R61 ALONG R61 VIA ABERDEEN LEFT ONTO R57 VIA GRAAF REINET, LEFT ONTO N10 VIA MIDDLEBURG, LEFT ONTO R58 VIA STEYNSBURG, MOLTENO, DORDRECHT, ELLIOT, INDWE TO CALA AND RETURN ALONG THE SAME ROUTE.

060 - KHAYELITSHA - MDANTSANE - FROM KHAYELITSHA LEFT INTO MEW WAY, LEFT ONTO R300, RIGHT ONTO N1 ALONG N1 TO BEAUFORT WEST RIGHT ONTO R61 TO ABERDEEN, RIGHT ONTO R63 TO KEISKAMMAHOEK, PROCEED ALONG R352 TO TANDALA, LEFT ONTO N2 TO KING WILLIAMS TOWN, RIGHT INTO WELLINGTON STREET TO TAXI RANK IN KING WILLIAMS TOWN, MDANTSANE AND RETURN THE SAME ROUTE.

O61 - KHAYELITSHA - MDANTSANE - FROM KHAYELITSHA LEFT INTO MEW WAY, RIGHT ONTO N2, PAST SOMERSET WEST, GRABOUW, CALEDON, SWELLENDAM, RIVERSDALE, GEORGE, KNYSNA, HUMANSDORP, PORT ELIZABETH, GRAHAMSTOWN TO FISH RIVER NEAR PEDDIE AND RAY, TO KING WILLIAMS TOWN MDANTSANE AND RETURN THE SAME ROUTE.

O62 - KHAYELITSHA - UMATA - FROM KHAYELITSHA LEFT ONTO R300, ONTO N1 ALONG N1 TO BEAUFORT WEST, RIGHT INTO R61 TOWARDS GRAAFF REINET, PEARSTON THROUGH JANSENVILLE, SOMERSET EAST, ADELAIDE, FORT BEAUFORT, MADALA, ALICE, KING WILLIAMSTOWN, BISHO, KOMGA, BUTTERWORTH, IDUTYWA, UMTATA AND RETURN THE SAME ROUTE.

O63 - KHAYELISTHA - QUEENSTOWN - FROM KHAYELITSHA LEFT ONTO R300 ONTO N1, ALONG N1 TO BEAUFORT WEST, RIGHT INTO R61 TOWARDS GRAAFF REINET, PEARSTON, THROUGH JANSENVILLE, SOMERSET EAST, ADELAIDE, FORT BEAUFORT, TURN LEFT SEYMOUR, SADA, WHITTLESEA, CATHCART, QUEENSTOWN AND RETURN THE SAME ROUTE.

O64 - KHAYELITSHA - EAST LONDON - FROM KHAYELITSHA LEFT INTO MEW WAY, RIGHT ONTO N2, PAST SOMERSET WEST, GRABOUW, CALEDON, SWELLENDAM, RIVERSDALE, GEORGE, KNYSNA, HUMANSDORP, PORT ELIZABETH, GRAHAMSTOWN, FORT BEAUFORT, ALICE, KING WILLIAMS TOWN, MDANTSANE TO EAST LONDON AND RETURN THE SAME ROUTE.

P74 - KHAYELITSHA - EAST LONDON - FROM KHAYELITSHA LEFT INTO MEW WAY RIGHT ONTO N2, PAST SOMERSET WEST, GRABOUW, CALEDON, SWELLENDAM, RIVERDALE, GEORGE, KNYSNA, HUMANSDORP, PORT ELIZABETH, GRAHAMSTOWN, FORT BEAUFORT, ALICE, KING WILLIAMS TOWN, MDANTSANE TO EAST LONDON AND RETURN THE SAME ROUTE.

R28 - KHAYELITSHA - TSOLO - FROM KHAYELITSHA, LEFT INTO LANSDOWNE ROAD, LEFT INTO MEW WAY, LEFT ONTO N2 OFF - RAMP TO THE R300, ONTO N1 TO BEAUFORT WEST INTO DONKIN STREET, RIGHT INTO VOORTREKKER INTO R61 TO ABERDEEN, LEFT ONTO R57 TO GRAAF REINET LEFT ONTO N10 TO MIDDELBURG, LEFT ONTO R58 TO STEYNBURG, MOLTENO, DORDRECHT, ELLIOT, MACLEAR, TSOLO AND RETURN ALONG THE SAME ROUTE.

R29 - KHAYELITSHA - EAST LONDON - FROM KHAYELITSHA, LEFT INTO LANSDOWNE ROAD, LEFT INTO MEW WAY, RIGHT ONTO N2 PROCEED ALONG THE N2 PAST SOMERSET WEST, GRABOUW, CALEDON, SWELLENDAM, RIVERSDAL, GEORGE, KNYSNA, HUMANSDORP, PORT ELIZABETH, GRAHAMSTOWN, FORT BEAUFORT, ALICE, KING WILLIAMS TOWN, MDANTSANE, EAST LONDON AND RETURN ALONG THE SAME ROUTE.

R30 - KHAYELITSHA - UMTATA - FROM KHAYELITSHA LEFT INTO LANSDOWNE ROAD, LEFT INTO MEW WAY, LEFT ONTO N2 OFF - RAMP TO THE R300 ONTO N1 TO BEAUFORT WEST RIGHT ONTO R61 TOWARDS GRAAF REINET, PEARSTON THROUGH JANSENSVILLE, SOMERSET EAST, ADELAIDE, ALICE, FORT BEAUFORT, MADALA, KING WILLIAMS TOWN, BISHO, MDANTSANE, EAST LONDON AND RETURN ALONG THE SAME ROUTE.

S37 - KHAYELITSHA - EAST LONDON - FROM KHAYELITSHA, LEFT INTO LANSDOWNE ROAD, LEFT INTO MEW WAY, LEFT ONTO N2 OFF-RAMP TO THE R300, ONTO THE N1 PROCEED ALONG THE N1 TO BEAUFORT WEST, RIGHT INTO R61 TOWARDS GRAAF REINET, PEARSTON THROUGH JANSENVILLE, SOMERSET EAST, ADELAIDE, ALICE, FORT BEAUFORT, MADALA, KING WILLIAMS TOWN, BISHO, MDANTSANE, EAST LONDON AND RETURN ALONG THE SAME ROUTE.

S38 - KHAYELITSHA - TELLE BRIDGE - FROM KHAYELITSHA, LEFT INTO LANSDOWNE ROAD, LEFT INTO MEW WAY, LEFT ONTO N2 OFF-RAMP TO THE R300, ONTO THE N1 PROCEED ALONG THE N1 TO BEAUFORT WEST, THREE SISTERS, RICHMOND, HANOVER, COLESBURG, VENTERSTAD, BURGERSDORP, ALIWAL NORTH, LADY GREY RIGHT ONTO R393 TO STERKSPRUIT, PALMIET AT TELLE BRIDGE AND RETURN.

S39 - KHAYELITSHA - UMTATA - FROM KHAYELITSHA, LEFT INTO LANSDOWNE ROAD, LEFT INTO MEW WAY, LEFT ONTO N2 OFF-RAMP TO THE R300, ONTO N1 TO BEAUFORT WEST INTO DONKIN STREET, RIGHT INTO VOORTREKKER ROAD INTO R61 ALONG R61 TO ABERDEEN, LEFT ONTO R57 TO GRAAF REINET THEN ALONG THE R61 TO QUEENSTOWN, COFIMVABA, ENGCOBO STRAIGHT TO UMTATA AND RETURN.

S52 - KHAYELITSHA - EAST LONDON - From Khayelitsha , left into Lansdowne Road, left into Mew Way, left onto N2 off-ramp to the R300, onto the N1 procered along the N1 to Beayfort West, right into R61 towards Graaf Reinet, Pearston through Jansenville, Somerset East, Adelaide, Alice, Fort Beaufort, Madala, King Williams Town, Bisho, Mdantsane, East London and return along the same route.

S61 - KHAYELITSHA - TSOLO - From Khayelitsha, left into Lansdowne Road, left into Mew Way, left onto N2 off-ramp to the R300, onto N1 to Beaufort West into Donkin Street, right into Voortrekker Road into R61 to Aberdeen, left onto R57 to Graaf Reinet left onto N10 to Middelburg, left onto R58 to Steynburg, Molteno, Dordrecht, Elliot, Indwe, Maclear, Tsolo and return along the same route.

S74 - KHAYELITSHA - TELLE BRIDGE - From Khayelitsha, left into Lansdowne Road, left into Mew Way, left onto N2 off-ramp to the R300, onto the N1 proceed along the N1 to Beaufort West, Three Sisters, Richmond, Hanover, Colesburg, Venterstad, Burgersdorp, Aliwal North, Lady Grey, right onto R393 to Sterkspruit, Palmiet at Telle Bridge and return.

S75 - KHAYELITSHA - UMTATA - FROM KHAYELITSHA, LEFT INTO LANSDOWNE ROAD, LEFT INTO MEW WAY, LEFT ONTO N2 OFF-RAMP TO THE R300, ONTO N1 TO BEAUFORT WEST INTO DONKIN STREET, RIGHT INTO VOORTREKKER ROAD INTO R61 ALONG R61 TO ABERDEEN, LEFT ONTO R57 TO GRAAF REINET THEN ALONG THE R61 TO QUEENSTOWN, COFIMVABA, ENGCOBO STRAIGHT TO UMTATA AND RETURN.

W24 - KHAYELITSHA - UMTATA - From Khayelitsha Site C Long Distance Minibus Taxi Rank, situated off Solomon Tshuku Avenue, left into Solomon Tshuku, left into Jephta K Mosemela Road, left onto Mew Way, left onto N2 off-ramp onto the N2, proceed straight along the N2, right onto R300 off-ramp straight onto the R300, right onto N1 off-ramp, proceed straight onto the N1 Off-ramp, proceed straight onto the N1 towards Beaufort West, Aberdeen, Graaff-Reinet, Cradock, Sada, Queenstown, Cofimvaba, Engcobo to Umtata and return along the same route.

W25 - KHAYELITSHA - UMTATA - From Khayelitsha Site C Long Distance Minibus Taxi Rank, situated off Solomon Tshuku Avenue, left into Solomon Tshuku, left into Jephta K Masemola Road, left onto Mew Way, left onto N2 Off-Ramp onto the N2, proceed straight along the N2, right onto R300 off-ramp straight onto the R300, right onto N1 off-ramp, proceed straight onto the N1 towards Beaufort West, Aberdeen, Graaff-Reinet, Cradock, Sada, Queenstown, Cofimvaba, Tsomo, Butterworth, Idutywa, Centane, Willowvale to Umtata and return along the same route.

App. No:	2020-01-1106	Арр. Туре:	Apply for a New Operating Licence
Applicant:	MKHOHLI, MANDLA	Seating Capacity:	15
ld No:	7502115587089	Address:	42579 Khalima Street, Makhaza, Khayelitsha, 7784

## Licence No:

## Local Minibus Taxi

611 - KHAYELITSHA - SOMERSET WEST - From The Taxi Rank in Khayelitsha, left into Baden Powell Drive, along Baden Powell Drive, right onto N2, along N2, left into Victoria Road Somerset West, right into Andries Pretoruis Street to Taxi Rank at O K Bazaars in Somerset West and return along the same route subject to the following conditions: no passengers are loaded at Somerset West and that no ranking takes place in Somerset West.

D98 - KHAYELITSHA - GRABOUW - From Taxi Rank in Site C Khayelitsha, into Hoza Street, left into Lansdowne Road Ext, left into Baden Powell Drive, right onto N2, along N2, left into Ou Kaapse Road Grabouw, into Main Road to Taxi Rank at the Plain Grabouw and return along the same route subject to the condition that no passengers are picked up after leaving Khayelitsh on the forward journey and on the return journey no passengers are dropped off before reaching Khayelitsha.

E79 - KUWAIT - HARARE - From Taxi Rank in Site C Kuwait, left into Solomon Tshuku Street, left into Maphongwana Ave, right into Lansdowne Road, into Luzuko and Driftsand, into Old Faure Road, back into Lansdowne Road, right into Mew Way, left into Pama Road, right into Kusana Road, right into Makabeni Road, left into Spine Road, left into Ntlazane Road, right into Steve Biko Road, left into Bukwayo Road, right into Numo Road, right into Funza Street, into Kuyasa, into Walter Sisulu Road, into Makaya Oscar Mpetha, into Tambo Road, into Batandwa Ndondo Road to Harare and return along the same route.

E80 - KUWAIT - MAKAZA - From Taxi Rank in Site C Kuwait, left into Solomon Tshuku Street, left into Maphongwana Ave, right into Lansdowne Road, into Luzuko and Driftsand, into Old Faure Road, back into Lansdowne Road, right into Mew Way, left into Pama Road, right into Kusana Road, right into Makabeni Road, left into Spine Road, into Lwandle Drive, into Albertina Sisulu, into Mongezi Road, into Lawulo, right into Lansdowne Road, right into Lindela Road to Makaza and return along the same route.

E81 - KUWAIT - MACASSAR - From Taxi Rank in Site C Kuwait, right into Solomon Tshuku Street, left into Lansdowne Road, right into Mew Way, left into Pama Road, left into Bonga Drive (M45), into Sulani Drive, into Nyathi Ave, into Lansdowne Road, right into Fukutha Road, into Cekecha Road to Macassar and return along the same route.

I71 - KHAYELITSHA - GRABOUW - From Vuyani taxi rank, turn right into Spine Road, turn right into N2, turn left into South Rock View which becomes the Main Road, turn left into Grabouw taxi rank and return via the same route.

L53 - KHAYELITSHA - MACASSAR - FROM SITE C, RANK TURN LEFT TO SOLOMON TSHUKU AVENUE TURN LEFT LANSDOWNE ROAD TURN RIGHT MEW WAY ROAD TURN RIGHT TO KUSASA ROAD TURN RIGHT TO MAKABENI ROAD, PASS KHAYA BAZAAR, LEFT TO SPINE ROAD TURN LEFT TO BONGA DRIVE TURN RIGHT TO MONGEZI ROAD PASS THE EYETHU CENTRE TURN RIGHT TO PAMA ROAD TURN RIGHT TO LANSDOWNE ROAD CROSS THE SPINE ROAD PROCEED TO MACASSAR TURN LEFT TO LINDELA STREET, TURN RIGHT TO LANSDOWNE ROAD PICK UP COMMUTERS ALONG THE ROAD AND RETURN TO SITE C RANK.

P26 - KHAYELITSHA - STELLENBOSCH - FROM KHAYELITSHA TAXI RANK INTO BADEN POWEL DRIVE ALONG BADEN POWELL DRIVE RIGHT ONTO ANNADALE ROAD LEFT ONTO BOULEVARD ROAD R44 ALONG BOULEVARD R44 RIGHT INTO DORP STREET ALONG DORP STREET TO TAXI RANK IN STELLENBOSCH AND RETURN ALONG THE SAME ROUTE.

P27 - KHAYELITSHA - STELLENBOSCH - FROM KHAYELITSHA TAXI RANK LEFT INTO BADEN POWELL DRIVE ALONG BADEN POWELL RIGHT INTO ADAMS TAS ROAD ALONG ADAM TAS ROAD RIGHT INTO DORP STREET TO TAXI RANK IN STELLENBOSCH AND RETURN ALONG THE SAME ROUTE.

R96 - KHAYELITSHA - SOMERSET WEST VIA SOMERSET MALL - FROM KHAYELITSHA MINIBUS TAXI RANK (MAKHAZA) SITUATED ON TH C/O LANSDOWNE ROAD AND TUTU AVENUEM LEFT INTO LANSDOWNE ROAD, LEFT INTO BADEN POWELL ROAD, PROCEED ALONG BADEN POWELL ROAD, RIGHT ONTO THE N2 PROCEED STRAIGHT ALONG THE N2 THEN TURN LEFT ONTO R44 (BROADWAY ROAD) OFF-RAMP RIGHT INTO BROADWAY ROAD, LEFT INTO SOMERSET MALL (DROP OFF ONLY) PROCEED INTO DE BEERS AVENUE, OVER DE BEERS AVENUE STRAIGHT INTO LINK ROAD, RIGHT INTO VICTORIA ROAD PROCEED STRAIGHT ALONG VICTORIA ROAD, RIGHT INTO REITZ STREET, LEFT INTO CHURCH STREET TO SOMERSET WEST PUBLIC TRANSPORT INTERCHANGE (DROP OFF ONLY). SUBJECT TO THE CONDITION THAT NO LOADI OR RANKING TAKES PLACE IN SOMERSET WEST AREA.

S18 - KHAYELITSHA - STELLENBOSCH - From Khayelitsha taxi rank left to Baden Powell Drive, right to Adam Tas road, right to Merriman Street, right to Bird Street into Meul Street, left to Piet Retief Street, right into Vrede Street and left into Koch Street into Van Reed Street, left into R44 and right into Annandale joining Baden Powell Drive then return to Khayelitsha.

# Long Distance (Unscheduled)

536 - KHAYELITSHA - UMTATA - From the Trek Garage in Lansdowne Road Khayelitsha, left into Mew Way, left onto N2, left onto R300, onto N1, along N1 until Beaufort West, right into R61, along R61 until Umtata, R61 becomes Main Road Umtata to Taxi Rank in Main Road Umtata and return along the same route.

537 - KHAYELITSHA - EAST LONDON - From the Trek Garage in Lansdowne Road Khayelitsha, left into Mew Way, left onto N2, left onto R300, onto N1, along N1 until Beaufort West, right into R61, along R61 towards Graaff Reinette, turn right to Port Elizabeth, through Jansenville, Somerset East, Adelaide, Fort Beaufort, Madala, Alice, King Williams Town to East London and return along the same route.

C38 - KHAYELITSHA - QUEENSTOWN - From the Taxi Rank at the Trek Garage in Lansdowne Road Khayelitsha, left into Mew Way, left onto R300, onto N1, along N1 to Beaufort West, into Donkin Street, right into Voortrekker Street, into R61, along R61 to Aberdeen, left onto R57 to Graaff Reinet, then along the R61 to Queenstown, right into Robertson Road, right into Calderwood Street to Taxi Rank in Calderwood Street Queenstown and return along the same route.

E20 - KHAYELITSHA - TSOLO - From Taxi Rank at The Trek Garage Khayelitsha, into Lansdowne Road, left into Mew Way, left onto N2, along N2, left onto R300 towards N1, onto N1, along N1 to Richmond, right onto R398, along R398 to Middelburg, onto R56, along R56 to Indwe, right onto R396, along R396 to Taxi Rank at Tsolo and return along the same route.

E8 - KHAYELITSHA - EAST LONDON - From Taxi Rank at The Trek Garage in Khayelitsha, into Lansdowne Road, left into Mew Way, right onto N2, along N2 to Port Elizabeth, into R72, along R72 to Taxi Rank in East London and return along the same route.

E9 - KHAYELITSHA - EAST LONDON - From Taxi Rank at The Trek Garage in Khayelitsha, into Lansdowne Road, left into Mew Way, right onto N2, along N2 to King Williamstown, along N2 to the Amalinda off-ramp inEast London, proceed along the off-ramp to the Stop Street, turn right into Voortrekker Road and proceed along Voortrekker Road which becomes Amalinda Main Road to the Frere Hospital, turn right into Lennox Road and proceed to the 4 Way stop at the Oriental Plaza, proceed along Milner Road to the Stop Street, turn right into St. John's Road to the robot, then turn left into Nort West Express Way, proceed along North West Express Way which becomes Buffalo Street, turn into East London taxi City rank and return along the same route.

E97 - KHAYELITSHA - MDANTSANE - From Taxi Rank at The Trek Garage in Khayelitsha, into Lansdowne Road, left into Mew Way, right onto N2, along N2 to Port Elizabeth, into R72, along R72 to Taxi Rank in Mdantsane and return along the same route subject to the condition that on the forward journey no passengers are picked -up after leaving Khayelitsha and on the return journey no passengers are dropped-off before reaching Khayelitsha.

E98 - KHAYELITSHA - UMTATA - From the Taxi Rank at the Trek Garage in Lansdowne Road Khayelitsha, left into Mew Way, left onto R300, onto N1, along N1 to Beaufort West, into Donkin Street, right into Voortrekker Street, into R61, along R61 to Aberdeen, left onto R57 to Graaff Reinet, then along the R61 to Queenstown, right into Robertson Road, right into Calderwood Street to Taxi Rank in Calderwood Street Queenstown, into R61 to Taxi Rank in Umtata and return along the same route.

E99 - KHAYELITSHA - MDANTSANE - From the Trek Garage in Lansdowne Road Khayelitsha, left into Mew Way, left onto N2, left onto R300, onto N1, along N1 to Beaufort West, right into R61, along R61 towards Graaff Reinette, turn right to Port Elizabeth, through Jansenville, Somerset East, Adelaide, Fort Beaufort, Madala, Alice, King Williams Town to Mdantsane and return along the same route subject to the condition that on the forward journey no passengers are picked -up after leaving Khayelitsha and on the return journey no passengers are dropped-off before reaching Khayelitsha.

No. 42995 87

F44 - KHAYELITSHA - IDUTYWA - From Taxi Rank at Trek Garage in Lansdowne Road Khayelitsha, left into Mew Way, left onto N2, along N2 to R300, onto R300 to N1, onto N1 to Worcester, right onto R60 through Robertson and Ashton, right to Swellendam, left onto N2, along N2 to Colchester, right into R72 to East London, left onto N2 to Idutywa and return along the same route.

F55 - KHAYELITSHA - KING WILLIAMSTOWN - From Taxi Rank at The Trek Garage in Khayelitsha, into Lansdowne Road, left into Mew Way, right onto N2, along N2 to King Williamstown and return along the same route.

F61 - KHAYELITSHA - TELLE BRIDGE - From Taxi Rank at Trek Garage in Lansdowne Road Khayelitsha, left into Mew Way, left onto N2, along N2 to R300, onto R300 to N1, onto N1 to to Colesberg, right onto R58 to Lady Grey, right onto R393 to Sterkspruit onto Palmiet at Telle Bridge and return along the same route.

L79 - KHAYELITSHA - LADY FRERE - From taxi rank at the Trek Garage in Lansdowne Road, Khayelitsha, left into Mew Way, left onto R300, onto N1 along N1 to Beaufort West into Donkin Street, right into Voortrekker Street, into R61, along R61 to Aberdeen, left onto R57 to Graaf Reinet, then along the R61 to queenstown straight to Lady Frere and return.

L80 - KHAYELITSHA - WILLOWVALE - FROM TAXI RANK AT THE TREK GARAGE IN LANSDOWNE ROAD KHAYELITSHA, LEFT INTO MEW WAY, LEFT ONTO R300, ONTO N1 ALONG N1 TO BEAUFORT WEST, INTO DONKIN STREET, RIGHT INTO VOORTREKKER STREET, INTO R61, ALONG R61 TO ABERDEEN, LEFT ONTO R57 TO GRAAFF REINET, THEN ALONG THE R61 TO QUEENSTOWN, COFIMVABA, TSOMO, NGQAMAKHWE, BUTTERWORTH, IDUTYWA STRAIGHT TO WILLOWVALE AND RETURN.

M38 - KHAYELITSHA - UMTATA - FROM KHAYELITSHA TO UMTATA VIA PAARL, WORCESTER, TOUWSRIVER, LEEU GAMKA, BEAUFORT WEST, ABERDEEN, GRAAFF REINET, CRADOCK, TARKASTAD, QUEENSTOWN AND RETURN SUBJECT TO THE CONDITION THAT NO PERSONS MAY BE PICKED UP ON THE FORWARD JOURNEY AFTER LEAVING KHAYELITSHA AND ON THE RETURN JOURNEY NO PASSENGERS MAY BE PICKED UP AFTER LEAVING UMTATA AND NOT BE SET DOWN BEFORE REACHING KHAYELITSHA.

M39 - KHAYELITSHA - EAST LONDON - FROM KHAYELITSHA VIA SOMERSET WEST, SWELLENDAM, RIVERSDALE, GEORGE, KNYSNA, HUMANSDORP, PORT ELIZABETH, GRAHAMSTOWN, PEDDIE, KING WILLIAMS TOWN TO EAST LONDON AND RETURN SUBJECT TO THE CONDITION THAT NO PERSONS MAY BE PICKED UP ON THE FORWARD JOURNEY AFTER LEAVING KHAYELITSHA AND ON THE RETURN JOURNEY NO PERSONS TO BE PICKED UP AFTER LEAVING EAST LONDON AND NOT SET DOWN BEFORE REACHING KHAYELITSHA.

M40 - KHAYELITSHA - ST MARKS - FROM KHAYELITSHA VIA PAARL, WORCESTER, TOUWSRIVER, LEEU GAMKA, BEAUFORT WEST, ABERDEEN, GRAAFF REINET, CRADOCK, TARKASTAD, QUEENSTOWN TO ST MARKS AND RETURN SUBJECT TO THE CONDITION THAT NO PERSONS MAY BE PICKED UP ON THE FORWARD JOURNEY AFTER LEAVING KHAYELITSHA AND ON THE RETURN JOURNEY NO PERSONS MAY BE SET DOWN BEFORE REACHING KHAYELITSHA.

M41 - KHAYELITSHA - EAST LONDON - FROM KHAYELITSHA VIA PAARL, WORCESTER, TOUWSRIVER, LAINGSBURG, LEEU GAMKA, BEAUFORT WEST, ABERDEEN, PEARSTON, SOMERSET EAST, COOKHOUSE, ADELAIDE, FORT BEAUFORT TO MDALA AND FROM TANDALA TO EAST LONDON VIA KING WILLIAMS TOWN AND RETURN SUBJECT TO THE CONDITION THAT NO PERSONS MAY BE PICKED UP ON THE FORWARD JOURNEY AFTER LEAVING KHAYELITSHA AND ON THE RETURN JOURNEY NO PERSONS MAY BE SET DOWN BEFORE REACHING KHAYELITSHA.

M44 - KHAYELITSHA - MATATIELE - FROM THE TAXI RANK AT THE TREK GARAGE IN LANSDOWNE ROAD KHAYELITSHA, LEFT INTO MEW WAY, LEFT ONTO R300, ONTO N1 ALONG N1 TO BEAUFORT WEST, INTO DONKIN STREET, RIGHT INTO VOORTREKKER STREET, INTO R61 TO ABERDEEN, LEFT ONTO R57 TO GRAAF REINETT, LEFT ONTO N10 TO MIDDELBURG, LEFT ONTO R58 TO STEYNSBURG, MOLTENO, DORDRECHT, ELLIOT, INDWE, MACLEAR, MOUNT FLETCHER STRAIGHT TO MATATIELE AND RETURN THE SAME ROUTE.

M51 - KHAYELITSHA - MATATIELE - FROM TAXI RANK AT THE TREK GARAGE IN LANSDOWNE ROAD KHAYELITSHA, LEFT INTO MEW-WAY, LEFT ONTO R300, ONTO N1 ALONF N1 TO BEAUFORT WEST, INTO DONKIN STREET, RIGHT INTO VOORTREKKER STREET, INTO R61 TO ABERDEEN, LEFT ONTO R57 TO GRAAF REINET, LEFT ONTO N10 TO MIDDELBURG, LEFT ONTO R58 TO STEYNSBURG, MOLTENO, DORDRECHT, ELLIOT, INDWE, MACLAER, MOUNT FLETCHER STRAIGHT TO MATATIELE AND RETURN THE SAME ROUTE.

N89 - KHAYELITSHA - CALA - FROM TAXI RANK AT THE TREK GARAGE IN LANSDOWNE ROAD KHAYELITSHA LEFT INTO MEW WAY ONTO R300, ONTO N1 ALONG N1 VIA BEAUFORT WEST INTO DONKIN STREET, RIGHT INTO VOORTREKKER ROAD STREET, INTO R61 ALONG R61 VIA ABERDEEN LEFT ONTO R57 VIA GRAAF REINET, LEFT ONTO N10 VIA MIDDLEBURG, LEFT ONTO R58 VIA STEYNSBURG, MOLTENO, DORDRECHT, ELLIOT, INDWE TO CALA AND RETURN ALONG THE SAME ROUTE.

O60 - KHAYELITSHA - MDANTSANE - FROM KHAYELITSHA LEFT INTO MEW WAY, LEFT ONTO R300, RIGHT ONTO N1 ALONG N1 TO BEAUFORT WEST RIGHT ONTO R61 TO ABERDEEN, RIGHT ONTO R63 TO KEISKAMMAHOEK, PROCEED ALONG R352 TO TANDALA, LEFT ONTO N2 TO KING WILLIAMS TOWN, RIGHT INTO WELLINGTON STREET TO TAXI RANK IN KING WILLIAMS TOWN, MDANTSANE AND RETURN THE SAME ROUTE.

O61 - KHAYELITSHA - MDANTSANE - FROM KHAYELITSHA LEFT INTO MEW WAY, RIGHT ONTO N2, PAST SOMERSET WEST, GRABOUW, CALEDON, SWELLENDAM, RIVERSDALE, GEORGE, KNYSNA, HUMANSDORP, PORT ELIZABETH, GRAHAMSTOWN TO FISH RIVER NEAR PEDDIE AND RAY, TO KING WILLIAMS TOWN MDANTSANE AND RETURN THE SAME ROUTE.

O62 - KHAYELITSHA - UMATA - FROM KHAYELITSHA LEFT ONTO R300, ONTO N1 ALONG N1 TO BEAUFORT WEST, RIGHT INTO R61 TOWARDS GRAAFF REINET, PEARSTON THROUGH JANSENVILLE, SOMERSET EAST, ADELAIDE, FORT BEAUFORT, MADALA, ALICE, KING WILLIAMSTOWN, BISHO, KOMGA, BUTTERWORTH, IDUTYWA, UMTATA AND RETURN THE SAME ROUTE.

O63 - KHAYELISTHA - QUEENSTOWN - FROM KHAYELITSHA LEFT ONTO R300 ONTO N1, ALONG N1 TO BEAUFORT WEST, RIGHT INTO R61 TOWARDS GRAAFF REINET, PEARSTON, THROUGH JANSENVILLE, SOMERSET EAST, ADELAIDE, FORT BEAUFORT, TURN LEFT SEYMOUR, SADA, WHITTLESEA, CATHCART, QUEENSTOWN AND RETURN THE SAME ROUTE.

O64 - KHAYELITSHA - EAST LONDON - FROM KHAYELITSHA LEFT INTO MEW WAY, RIGHT ONTO N2, PAST SOMERSET WEST, GRABOUW, CALEDON, SWELLENDAM, RIVERSDALE, GEORGE, KNYSNA, HUMANSDORP, PORT ELIZABETH, GRAHAMSTOWN, FORT BEAUFORT, ALICE, KING WILLIAMS TOWN, MDANTSANE TO EAST LONDON AND RETURN THE SAME ROUTE.

P74 - KHAYELITSHA - EAST LONDON - FROM KHAYELITSHA LEFT INTO MEW WAY RIGHT ONTO N2, PAST SOMERSET WEST, GRABOUW, CALEDON, SWELLENDAM, RIVERDALE, GEORGE, KNYSNA, HUMANSDORP, PORT ELIZABETH, GRAHAMSTOWN, FORT BEAUFORT, ALICE, KING WILLIAMS TOWN, MDANTSANE TO EAST LONDON AND RETURN THE SAME ROUTE.

R28 - KHAYELITSHA - TSOLO - FROM KHAYELITSHA, LEFT INTO LANSDOWNE ROAD, LEFT INTO MEW WAY, LEFT ONTO N2 OFF - RAMP TO THE R300, ONTO N1 TO BEAUFORT WEST INTO DONKIN STREET, RIGHT INTO VOORTREKKER INTO R61 TO ABERDEEN, LEFT ONTO R57 TO GRAAF REINET LEFT ONTO N10 TO MIDDELBURG, LEFT ONTO R58 TO STEYNBURG, MOLTENO, DORDRECHT, ELLIOT, MACLEAR, TSOLO AND RETURN ALONG THE SAME ROUTE.

R29 - KHAYELITSHA - EAST LONDON - FROM KHAYELITSHA, LEFT INTO LANSDOWNE ROAD, LEFT INTO MEW WAY, RIGHT ONTO N2 PROCEED ALONG THE N2 PAST SOMERSET WEST, GRABOUW, CALEDON, SWELLENDAM, RIVERSDAL, GEORGE, KNYSNA, HUMANSDORP, PORT ELIZABETH, GRAHAMSTOWN, FORT BEAUFORT, ALICE, KING WILLIAMS TOWN, MDANTSANE, EAST LONDON AND RETURN ALONG THE SAME ROUTE.

R30 - KHAYELITSHA - UMTATA - FROM KHAYELITSHA LEFT INTO LANSDOWNE ROAD, LEFT INTO MEW WAY, LEFT ONTO N2 OFF - RAMP TO THE R300 ONTO N1 TO BEAUFORT WEST RIGHT ONTO R61 TOWARDS GRAAF REINET, PEARSTON THROUGH JANSENSVILLE, SOMERSET EAST, ADELAIDE, ALICE, FORT BEAUFORT, MADALA, KING WILLIAMS TOWN, BISHO, MDANTSANE, EAST LONDON AND RETURN ALONG THE SAME ROUTE.

S37 - KHAYELITSHA - EAST LONDON - FROM KHAYELITSHA, LEFT INTO LANSDOWNE ROAD, LEFT INTO MEW WAY, LEFT ONTO N2 OFF-RAMP TO THE R300, ONTO THE N1 PROCEED ALONG THE N1 TO BEAUFORT WEST, RIGHT INTO R61 TOWARDS GRAAF REINET, PEARSTON THROUGH JANSENVILLE, SOMERSET EAST, ADELAIDE, ALICE, FORT BEAUFORT, MADALA, KING WILLIAMS TOWN, BISHO, MDANTSANE, EAST LONDON AND RETURN ALONG THE SAME ROUTE.

S38 - KHAYELITSHA - TELLE BRIDGE - FROM KHAYELITSHA, LEFT INTO LANSDOWNE ROAD, LEFT INTO MEW WAY, LEFT ONTO N2 OFF-RAMP TO THE R300, ONTO THE N1 PROCEED ALONG THE N1 TO BEAUFORT WEST, THREE SISTERS, RICHMOND, HANOVER, COLESBURG, VENTERSTAD, BURGERSDORP, ALIWAL NORTH, LADY GREY RIGHT ONTO R393 TO STERKSPRUIT, PALMIET AT TELLE BRIDGE AND RETURN.

S39 - KHAYELITSHA - UMTATA - FROM KHAYELITSHA, LEFT INTO LANSDOWNE ROAD, LEFT INTO MEW WAY, LEFT ONTO N2 OFF-RAMP TO THE R300, ONTO N1 TO BEAUFORT WEST INTO DONKIN STREET, RIGHT INTO VOORTREKKER ROAD INTO R61 ALONG R61 TO ABERDEEN, LEFT ONTO R57 TO GRAAF REINET THEN ALONG THE R61 TO QUEENSTOWN, COFIMVABA, ENGCOBO STRAIGHT TO UMTATA AND RETURN.

S52 - KHAYELITSHA - EAST LONDON - From Khayelitsha , left into Lansdowne Road, left into Mew Way, left onto N2 off-ramp to the R300, onto the N1 procered along the N1 to Beayfort West, right into R61 towards Graaf Reinet, Pearston through Jansenville, Somerset East, Adelaide, Alice, Fort Beaufort, Madala, King Williams Town, Bisho, Mdantsane, East London and return along the same route.

S61 - KHAYELITSHA - TSOLO - From Khayelitsha, left into Lansdowne Road, left into Mew Way, left onto N2 off-ramp to the R300, onto N1 to Beaufort West into Donkin Street, right into Voortrekker Road into R61 to Aberdeen, left onto R57 to Graaf Reinet left onto N10 to Middelburg, left onto R58 to Steynburg, Molteno, Dordrecht, Elliot, Indwe, Maclear, Tsolo and return along the same route.

S74 - KHAYELITSHA - TELLE BRIDGE - From Khayelitsha, left into Lansdowne Road, left into Mew Way, left onto N2 off-ramp to the R300, onto the N1 proceed along the N1 to Beaufort West, Three Sisters, Richmond, Hanover, Colesburg, Venterstad, Burgersdorp, Aliwal North, Lady Grey, right onto R393 to Sterkspruit, Palmiet at Telle Bridge and return.

S75 - KHAYELITSHA - UMTATA - FROM KHAYELITSHA, LEFT INTO LANSDOWNE ROAD, LEFT INTO MEW WAY, LEFT ONTO N2 OFF-RAMP TO THE R300, ONTO N1 TO BEAUFORT WEST INTO DONKIN STREET, RIGHT INTO VOORTREKKER ROAD INTO R61 ALONG R61 TO ABERDEEN, LEFT ONTO R57 TO GRAAF REINET THEN ALONG THE R61 TO QUEENSTOWN, COFIMVABA, ENGCOBO STRAIGHT TO UMTATA AND RETURN.

W24 - KHAYELITSHA - UMTATA - From Khayelitsha Site C Long Distance Minibus Taxi Rank, situated off Solomon Tshuku Avenue, left into Solomon Tshuku, left into Jephta K Mosemela Road, left onto Mew Way, left onto N2 off-ramp onto the N2, proceed straight along the N2, right onto R300 off-ramp straight onto the R300, right onto N1 off-ramp, proceed straight onto the N1 Off-ramp, proceed straight onto the N1 towards Beaufort West, Aberdeen, Graaff-Reinet, Cradock, Sada, Queenstown, Cofimvaba, Engcobo to Umtata and return along the same route.

W25 - KHAYELITSHA - UMTATA - From Khayelitsha Site C Long Distance Minibus Taxi Rank, situated off Solomon Tshuku Avenue, left into Solomon Tshuku, left into Jephta K Masemola Road, left onto Mew Way, left onto N2 Off-Ramp onto the N2, proceed straight along the N2, right onto R300 off-ramp straight onto the R300, right onto N1 off-ramp, proceed straight onto the N1 towards Beaufort West, Aberdeen, Graaff-Reinet, Cradock, Sada, Queenstown, Cofimvaba, Tsomo, Butterworth, Idutywa, Centane, Willowvale to Umtata and return along the same route.

App. No:	2020-01-1111	Арр. Туре:	Apply for a New Operating Licence
Applicant:	ZAULA, ZAULA SINDISWA CLEOPATRA	Seating Capacity:	15
ld No:	6211260860082	Address:	B752 VUYANI STREET KHAYELITSHA, Vuyani Street, Khayelitsha, 7784

## Licence No:

## Local Minibus Taxi

611 - KHAYELITSHA - SOMERSET WEST - From The Taxi Rank in Khayelitsha, left into Baden Powell Drive, along Baden Powell Drive, right onto N2, along N2, left into Victoria Road Somerset West, right into Andries Pretoruis Street to Taxi Rank at O K Bazaars in Somerset West and return along the same route subject to the following conditions: no passengers are loaded at Somerset West and that no ranking takes place in Somerset West.

D98 - KHAYELITSHA - GRABOUW - From Taxi Rank in Site C Khayelitsha, into Hoza Street, left into Lansdowne Road Ext, left into Baden Powell Drive, right onto N2, along N2, left into Ou Kaapse Road Grabouw, into Main Road to Taxi Rank at the Plain Grabouw and return along the same route subject to the condition that no passengers are picked up after leaving Khayelitsh on the forward journey and on the return journey no passengers are dropped off before reaching Khayelitsha.

E79 - KUWAIT - HARARE - From Taxi Rank in Site C Kuwait, left into Solomon Tshuku Street, left into Maphongwana Ave, right into Lansdowne Road, into Luzuko and Driftsand, into Old Faure Road, back into Lansdowne Road, right into Mew Way, left into Pama Road, right into Kusana Road, right into Makabeni Road, left into Spine Road, left into Ntlazane Road, right into Steve Biko Road, left into Bukwayo Road, right into Ncumo Road, right into Funza Street, into Kuyasa, into Walter Sisulu Road, into Makaya Oscar Mpetha, into Tambo Road, into Batandwa Ndondo Road to Harare and return along the same route.

E80 - KUWAIT - MAKAZA - From Taxi Rank in Site C Kuwait, left into Solomon Tshuku Street, left into Maphongwana Ave, right into Lansdowne Road, into Luzuko and Driftsand, into Old Faure Road, back into Lansdowne Road, right into Mew Way, left into Pama Road, right into Kusana Road, right into Makabeni Road, left into Spine Road, into Lwandle Drive, into Albertina Sisulu, into Mongezi Road, into Lawulo, right into Lansdowne Road, right into Lindela Road to Makaza and return along the same route.

E81 - KUWAIT - MACASSAR - From Taxi Rank in Site C Kuwait, right into Solomon Tshuku Street, left into Lansdowne Road, right into Mew Way, left into Pama Road, left into Bonga Drive (M45), into Sulani Drive, into Nyathi Ave, into Lansdowne Road, right into Fukutha Road, into Cekecha Road to Macassar and return along the same route.

I71 - KHAYELITSHA - GRABOUW - From Vuyani taxi rank, turn right into Spine Road, turn right into N2, turn left into South Rock View which becomes the Main Road, turn left into Grabouw taxi rank and return via the same route.

L53 - KHAYELITSHA - MACASSAR - FROM SITE C, RANK TURN LEFT TO SOLOMON TSHUKU AVENUE TURN LEFT LANSDOWNE ROAD TURN RIGHT MEW WAY ROAD TURN RIGHT TO KUSASA ROAD TURN RIGHT TO MAKABENI ROAD, PASS KHAYA BAZAAR, LEFT TO SPINE ROAD TURN LEFT TO BONGA DRIVE TURN RIGHT TO MONGEZI ROAD PASS THE EYETHU CENTRE TURN RIGHT TO PAMA ROAD TURN RIGHT TO LANSDOWNE ROAD CROSS THE SPINE ROAD PROCEED TO MACASSAR TURN LEFT TO LINDELA STREET, TURN RIGHT TO LANSDOWNE ROAD PICK UP COMMUTERS ALONG THE ROAD AND RETURN TO SITE C RANK.

P26 - KHAYELITSHA - STELLENBOSCH - FROM KHAYELITSHA TAXI RANK INTO BADEN POWEL DRIVE ALONG BADEN POWELL DRIVE RIGHT ONTO ANNADALE ROAD LEFT ONTO BOULEVARD ROAD R44 ALONG BOULEVARD R44 RIGHT INTO DORP STREET ALONG DORP STREET TO TAXI RANK IN STELLENBOSCH AND RETURN ALONG THE SAME ROUTE.

P27 - KHAYELITSHA - STELLENBOSCH - FROM KHAYELITSHA TAXI RANK LEFT INTO BADEN POWELL DRIVE ALONG BADEN POWELL RIGHT INTO ADAMS TAS ROAD ALONG ADAM TAS ROAD RIGHT INTO DORP STREET TO TAXI RANK IN STELLENBOSCH AND RETURN ALONG THE SAME ROUTE.

R96 - KHAYELITSHA - SOMERSET WEST VIA SOMERSET MALL - FROM KHAYELITSHA MINIBUS TAXI RANK (MAKHAZA) SITUATED ON TH C/O LANSDOWNE ROAD AND TUTU AVENUEM LEFT INTO LANSDOWNE ROAD, LEFT INTO BADEN POWELL ROAD, PROCEED ALONG BADEN POWELL ROAD, RIGHT ONTO THE N2 PROCEED STRAIGHT ALONG THE N2 THEN TURN LEFT ONTO R44 (BROADWAY ROAD) OFF-RAMP RIGHT INTO BROADWAY ROAD, LEFT INTO SOMERSET MALL (DROP OFF ONLY) PROCEED INTO DE BEERS AVENUE, OVER DE BEERS AVENUE STRAIGHT INTO LINK ROAD, RIGHT INTO VICTORIA ROAD PROCEED STRAIGHT ALONG VICTORIA ROAD, RIGHT INTO REITZ STREET, LEFT INTO CHURCH STREET TO SOMERSET WEST PUBLIC TRANSPORT INTERCHANGE (DROP OFF ONLY). SUBJECT TO THE CONDITION THAT NO LOADI OR RANKING TAKES PLACE IN SOMERSET WEST

S18 - KHAYELITSHA - STELLENBOSCH - From Khayelitsha taxi rank left to Baden Powell Drive, right to Adam Tas road, right to Merriman Street, right to Bird Street into Meul Street, left to Piet Retief Street, right into Vrede Street and left into Koch Street into Van Reed Street, left into R44 and right into Annandale joining Baden Powell Drive then return to Khayelitsha.

#### Long Distance (Unscheduled)

536 - KHAYELITSHA - UMTATA - From the Trek Garage in Lansdowne Road Khayelitsha, left into Mew Way, left onto N2, left onto R300, onto N1, along N1 until Beaufort West, right into R61, along R61 until Umtata, R61 becomes Main Road Umtata to Taxi Rank in Main Road Umtata and return along the same route.

537 - KHAYELITSHA - EAST LONDON - From the Trek Garage in Lansdowne Road Khayelitsha, left into Mew Way, left onto N2, left onto R300, onto N1, along N1 until Beaufort West, right into R61, along R61 towards Graaff Reinette, turn right to Port Elizabeth, through Jansenville, Somerset East, Adelaide, Fort Beaufort, Madala, Alice, King Williams Town to East London and return along the same route.

C38 - KHAYELITSHA - QUEENSTOWN - From the Taxi Rank at the Trek Garage in Lansdowne Road Khayelitsha, left into Mew Way, left onto R300, onto N1, along N1 to Beaufort West, into Donkin Street, right into Voortrekker Street, into R61, along R61 to Aberdeen, left onto R57 to Graaff Reinet, then along the R61 to Queenstown, right into Robertson Road, right into Calderwood Street to Taxi Rank in Calderwood Street Queenstown and return along the same route.

E20 - KHAYELITSHA - TSOLO - From Taxi Rank at The Trek Garage Khayelitsha, into Lansdowne Road, left into Mew Way, left onto N2, along N2, left onto R300 towards N1, onto N1, along N1 to Richmond, right onto R398, along R398 to Middelburg, onto R56, along R56 to Indwe, right onto R396, along R396 to Taxi Rank at Tsolo and return along the same route.

E8 - KHAYELITSHA - EAST LONDON - From Taxi Rank at The Trek Garage in Khayelitsha, into Lansdowne Road, left into Mew Way, right onto N2, along N2 to Port Elizabeth, into R72, along R72 to Taxi Rank in East London and return along the same route.

E9 - KHAYELITSHA - EAST LONDON - From Taxi Rank at The Trek Garage in Khayelitsha, into Lansdowne Road, left into Mew Way, right onto N2, along N2 to King Williamstown, along N2 to the Amalinda off-ramp inEast London, proceed along the off-ramp to the Stop Street, turn right into Voortrekker Road and proceed along Voortrekker Road which becomes Amalinda Main Road to the Frere Hospital, turn right into Lennox Road and proceed to the 4 Way stop at the Oriental Plaza, proceed along Milner Road to the Stop Street, turn right into St. John's Road to the robot, then turn left into Nort West Express Way, proceed along North West Express Way which becomes Buffalo Street, turn into East London taxi City rank and return along the same route.

E97 - KHAYELITSHA - MDANTSANE - From Taxi Rank at The Trek Garage in Khayelitsha, into Lansdowne Road, left into Mew Way, right onto N2, along N2 to Port Elizabeth, into R72, along R72 to Taxi Rank in Mdantsane and return along the same route subject to the condition that on the forward journey no passengers are picked -up after leaving Khayelitsha and on the return journey no passengers are dropped-off before reaching Khayelitsha.

E98 - KHAYELITSHA - UMTATA - From the Taxi Rank at the Trek Garage in Lansdowne Road Khayelitsha, left into Mew Way, left onto R300, onto N1, along N1 to Beaufort West, into Donkin Street, right into Voortrekker Street, into R61, along R61 to Aberdeen, left onto R57 to Graaff Reinet, then along the R61 to Queenstown, right into Robertson Road, right into Calderwood Street to Taxi Rank in Calderwood Street Queenstown, into R61 to Taxi Rank in Umtata and return along the same route.

E99 - KHAYELITSHA - MDANTSANE - From the Trek Garage in Lansdowne Road Khayelitsha, left into Mew Way, left onto N2, left onto R300, onto N1, along N1 to Beaufort West, right into R61, along R61 towards Graaff Reinette, turn right to Port Elizabeth, through Jansenville, Somerset East, Adelaide, Fort Beaufort, Madala, Alice, King Williams Town to Mdantsane and return along the same route subject to the condition that on the forward journey no passengers are picked -up after leaving Khayelitsha and on the return journey no passengers are dropped-off before reaching Khayelitsha.

F44 - KHAYELITSHA - IDUTYWA - From Taxi Rank at Trek Garage in Lansdowne Road Khayelitsha, left into Mew Way, left onto N2, along N2 to R300, onto R300 to N1, onto N1 to Worcester, right onto R60 through Robertson and Ashton, right to Swellendam, left onto N2, along N2 to Colchester, right into R72 to East London, left onto N2 to Idutywa and return along the same route.

F55 - KHAYELITSHA - KING WILLIAMSTOWN - From Taxi Rank at The Trek Garage in Khayelitsha, into Lansdowne Road, left into Mew Way, right onto N2, along N2 to King Williamstown and return along the same route.

F61 - KHAYELITSHA - TELLE BRIDGE - From Taxi Rank at Trek Garage in Lansdowne Road Khayelitsha, left into Mew Way, left onto N2, along N2 to R300, onto R300 to N1, onto N1 to to Colesberg, right onto R58 to Lady Grey, right onto R393 to Sterkspruit onto Palmiet at Telle Bridge and return along the same route.

L79 - KHAYELITSHA - LADY FRERE - From taxi rank at the Trek Garage in Lansdowne Road, Khayelitsha, left into Mew Way, left onto R300, onto N1 along N1 to Beaufort West into Donkin Street, right into Voortrekker Street, into R61, along R61 to Aberdeen, left onto R57 to Graaf Reinet, then along the R61 to queenstown straight to Lady Frere and return.

L80 - KHAYELITSHA - WILLOWVALE - FROM TAXI RANK AT THE TREK GARAGE IN LANSDOWNE ROAD KHAYELITSHA, LEFT INTO MEW WAY, LEFT ONTO R300, ONTO N1 ALONG N1 TO BEAUFORT WEST, INTO DONKIN STREET, RIGHT INTO VOORTREKKER STREET, INTO R61, ALONG R61 TO ABERDEEN, LEFT ONTO R57 TO GRAAFF REINET, THEN ALONG THE R61 TO QUEENSTOWN, COFIMVABA, TSOMO, NGQAMAKHWE, BUTTERWORTH, IDUTYWA STRAIGHT TO WILLOWVALE AND RETURN.

M38 - KHAYELITSHA - UMTATA - FROM KHAYELITSHA TO UMTATA VIA PAARL, WORCESTER, TOUWSRIVER, LEEU GAMKA, BEAUFORT WEST, ABERDEEN, GRAAFF REINET, CRADOCK, TARKASTAD, QUEENSTOWN AND RETURN SUBJECT TO THE CONDITION THAT NO PERSONS MAY BE PICKED UP ON THE FORWARD JOURNEY AFTER LEAVING KHAYELITSHA AND ON THE RETURN JOURNEY NO PASSENGERS MAY BE PICKED UP AFTER LEAVING UMTATA AND NOT BE SET DOWN BEFORE REACHING KHAYELITSHA.

M39 - KHAYELITSHA - EAST LONDON - FROM KHAYELITSHA VIA SOMERSET WEST, SWELLENDAM, RIVERSDALE, GEORGE, KNYSNA, HUMANSDORP, PORT ELIZABETH, GRAHAMSTOWN, PEDDIE, KING WILLIAMS TOWN TO EAST LONDON AND RETURN SUBJECT TO THE CONDITION THAT NO PERSONS MAY BE PICKED UP ON THE FORWARD JOURNEY AFTER LEAVING KHAYELITSHA AND ON THE RETURN JOURNEY NO PERSONS TO BE PICKED UP AFTER LEAVING EAST LONDON AND NOT SET DOWN BEFORE REACHING KHAYELITSHA.

M40 - KHAYELITSHA - ST MARKS - FROM KHAYELITSHA VIA PAARL, WORCESTER, TOUWSRIVER, LEEU GAMKA, BEAUFORT WEST, ABERDEEN, GRAAFF REINET, CRADOCK, TARKASTAD, QUEENSTOWN TO ST MARKS AND RETURN SUBJECT TO THE CONDITION THAT NO PERSONS MAY BE PICKED UP ON THE FORWARD JOURNEY AFTER LEAVING KHAYELITSHA AND ON THE RETURN JOURNEY NO PERSONS MAY BE SET DOWN BEFORE REACHING KHAYELITSHA.

M41 - KHAYELITSHA - EAST LONDON - FROM KHAYELITSHA VIA PAARL, WORCESTER, TOUWSRIVER, LAINGSBURG, LEEU GAMKA, BEAUFORT WEST, ABERDEEN, PEARSTON, SOMERSET EAST, COOKHOUSE, ADELAIDE, FORT BEAUFORT TO MDALA AND FROM TANDALA TO EAST LONDON VIA KING WILLIAMS TOWN AND RETURN SUBJECT TO THE CONDITION THAT NO PERSONS MAY BE PICKED UP ON THE FORWARD JOURNEY AFTER LEAVING KHAYELITSHA AND ON THE RETURN JOURNEY NO PERSONS MAY BE SET DOWN BEFORE REACHING KHAYELITSHA.

M44 - KHAYELITSHA - MATATIELE - FROM THE TAXI RANK AT THE TREK GARAGE IN LANSDOWNE ROAD KHAYELITSHA, LEFT INTO MEW WAY, LEFT ONTO R300, ONTO N1 ALONG N1 TO BEAUFORT WEST, INTO DONKIN STREET, RIGHT INTO VOORTREKKER STREET, INTO R61 TO ABERDEEN, LEFT ONTO R57 TO GRAAF REINETT, LEFT ONTO N10 TO MIDDELBURG, LEFT ONTO R58 TO STEYNSBURG, MOLTENO, DORDRECHT, ELLIOT, INDWE, MACLEAR, MOUNT FLETCHER STRAIGHT TO MATATIELE AND RETURN THE SAME ROUTE.

M51 - KHAYELITSHA - MATATIELE - FROM TAXI RANK AT THE TREK GARAGE IN LANSDOWNE ROAD KHAYELITSHA, LEFT INTO MEW-WAY, LEFT ONTO R300, ONTO N1 ALONF N1 TO BEAUFORT WEST, INTO DONKIN STREET, RIGHT INTO VOORTREKKER STREET, INTO R61 TO ABERDEEN, LEFT ONTO R57 TO GRAAF REINET, LEFT ONTO N10 TO MIDDELBURG, LEFT ONTO R58 TO STEYNSBURG, MOLTENO, DORDRECHT, ELLIOT, INDWE, MACLAER, MOUNT FLETCHER STRAIGHT TO MATATIELE AND RETURN THE SAME ROUTE.

N89 - KHAYELITSHA - CALA - FROM TAXI RANK AT THE TREK GARAGE IN LANSDOWNE ROAD KHAYELITSHA LEFT INTO MEW WAY ONTO R300, ONTO N1 ALONG N1 VIA BEAUFORT WEST INTO DONKIN STREET, RIGHT INTO VOORTREKKER ROAD STREET, INTO R61 ALONG R61 VIA ABERDEEN LEFT ONTO R57 VIA GRAAF REINET, LEFT ONTO N10 VIA MIDDLEBURG, LEFT ONTO R58 VIA STEYNSBURG, MOLTENO, DORDRECHT, ELLIOT, INDWE TO CALA AND RETURN ALONG THE SAME ROUTE.

O60 - KHAYELITSHA - MDANTSANE - FROM KHAYELITSHA LEFT INTO MEW WAY, LEFT ONTO R300, RIGHT ONTO N1 ALONG N1 TO BEAUFORT WEST RIGHT ONTO R61 TO ABERDEEN, RIGHT ONTO R63 TO KEISKAMMAHOEK, PROCEED ALONG R352 TO TANDALA, LEFT ONTO N2 TO KING WILLIAMS TOWN, RIGHT INTO WELLINGTON STREET TO TAXI RANK IN KING WILLIAMS TOWN, MDANTSANE AND RETURN THE SAME ROUTE.

O61 - KHAYELITSHA - MDANTSANE - FROM KHAYELITSHA LEFT INTO MEW WAY, RIGHT ONTO N2, PAST SOMERSET WEST, GRABOUW, CALEDON, SWELLENDAM, RIVERSDALE, GEORGE, KNYSNA, HUMANSDORP, PORT ELIZABETH, GRAHAMSTOWN TO FISH RIVER NEAR PEDDIE AND RAY, TO KING WILLIAMS TOWN MDANTSANE AND RETURN THE SAME ROUTE.

O62 - KHAYELITSHA - UMATA - FROM KHAYELITSHA LEFT ONTO R300, ONTO N1 ALONG N1 TO BEAUFORT WEST, RIGHT INTO R61 TOWARDS GRAAFF REINET, PEARSTON THROUGH JANSENVILLE, SOMERSET EAST, ADELAIDE, FORT BEAUFORT, MADALA, ALICE, KING WILLIAMSTOWN, BISHO, KOMGA, BUTTERWORTH, IDUTYWA, UMTATA AND RETURN THE SAME ROUTE.

O63 - KHAYELISTHA - QUEENSTOWN - FROM KHAYELITSHA LEFT ONTO R300 ONTO N1, ALONG N1 TO BEAUFORT WEST, RIGHT INTO R61 TOWARDS GRAAFF REINET, PEARSTON, THROUGH JANSENVILLE, SOMERSET EAST, ADELAIDE, FORT BEAUFORT, TURN LEFT SEYMOUR, SADA, WHITTLESEA, CATHCART, QUEENSTOWN AND RETURN THE SAME ROUTE.

O64 - KHAYELITSHA - EAST LONDON - FROM KHAYELITSHA LEFT INTO MEW WAY, RIGHT ONTO N2, PAST SOMERSET WEST, GRABOUW, CALEDON, SWELLENDAM, RIVERSDALE, GEORGE, KNYSNA, HUMANSDORP, PORT ELIZABETH, GRAHAMSTOWN, FORT BEAUFORT, ALICE, KING WILLIAMS TOWN, MDANTSANE TO EAST LONDON AND RETURN THE SAME ROUTE.

P74 - KHAYELITSHA - EAST LONDON - FROM KHAYELITSHA LEFT INTO MEW WAY RIGHT ONTO N2, PAST SOMERSET WEST, GRABOUW, CALEDON, SWELLENDAM, RIVERDALE, GEORGE, KNYSNA, HUMANSDORP, PORT ELIZABETH, GRAHAMSTOWN, FORT BEAUFORT, ALICE, KING WILLIAMS TOWN, MDANTSANE TO EAST LONDON AND RETURN THE SAME ROUTE.

R28 - KHAYELITSHA - TSOLO - FROM KHAYELITSHA, LEFT INTO LANSDOWNE ROAD, LEFT INTO MEW WAY, LEFT ONTO N2 OFF - RAMP TO THE R300, ONTO N1 TO BEAUFORT WEST INTO DONKIN STREET, RIGHT INTO VOORTREKKER INTO R61 TO ABERDEEN, LEFT ONTO R57 TO GRAAF REINET LEFT ONTO N10 TO MIDDELBURG, LEFT ONTO R58 TO STEYNBURG, MOLTENO, DORDRECHT, ELLIOT, MACLEAR, TSOLO AND RETURN ALONG THE SAME ROUTE.

R29 - KHAYELITSHA - EAST LONDON - FROM KHAYELITSHA, LEFT INTO LANSDOWNE ROAD, LEFT INTO MEW WAY, RIGHT ONTO N2 PROCEED ALONG THE N2 PAST SOMERSET WEST, GRABOUW, CALEDON, SWELLENDAM, RIVERSDAL, GEORGE, KNYSNA, HUMANSDORP, PORT ELIZABETH, GRAHAMSTOWN, FORT BEAUFORT, ALICE, KING WILLIAMS TOWN, MDANTSANE, EAST LONDON AND RETURN ALONG THE SAME ROUTE.

R30 - KHAYELITSHA - UMTATA - FROM KHAYELITSHA LEFT INTO LANSDOWNE ROAD, LEFT INTO MEW WAY, LEFT ONTO N2 OFF - RAMP TO THE R300 ONTO N1 TO BEAUFORT WEST RIGHT ONTO R61 TOWARDS GRAAF REINET, PEARSTON THROUGH JANSENSVILLE, SOMERSET EAST, ADELAIDE, ALICE, FORT BEAUFORT, MADALA, KING WILLIAMS TOWN, BISHO, MDANTSANE, EAST LONDON AND RETURN ALONG THE SAME ROUTE.

S37 - KHAYELITSHA - EAST LONDON - FROM KHAYELITSHA, LEFT INTO LANSDOWNE ROAD, LEFT INTO MEW WAY, LEFT ONTO N2 OFF-RAMP TO THE R300, ONTO THE N1 PROCEED ALONG THE N1 TO BEAUFORT WEST, RIGHT INTO R61 TOWARDS GRAAF REINET, PEARSTON THROUGH JANSENVILLE, SOMERSET EAST, ADELAIDE, ALICE, FORT BEAUFORT, MADALA, KING WILLIAMS TOWN, BISHO, MDANTSANE, EAST LONDON AND RETURN ALONG THE SAME ROUTE.

S38 - KHAYELITSHA - TELLE BRIDGE - FROM KHAYELITSHA, LEFT INTO LANSDOWNE ROAD, LEFT INTO MEW WAY, LEFT ONTO N2 OFF-RAMP TO THE R300, ONTO THE N1 PROCEED ALONG THE N1 TO BEAUFORT WEST, THREE SISTERS, RICHMOND, HANOVER, COLESBURG, VENTERSTAD, BURGERSDORP, ALIWAL NORTH, LADY GREY RIGHT ONTO R393 TO STERKSPRUIT, PALMIET AT TELLE BRIDGE AND RETURN.

S39 - KHAYELITSHA - UMTATA - FROM KHAYELITSHA, LEFT INTO LANSDOWNE ROAD, LEFT INTO MEW WAY, LEFT ONTO N2 OFF-RAMP TO THE R300, ONTO N1 TO BEAUFORT WEST INTO DONKIN STREET, RIGHT INTO VOORTREKKER ROAD INTO R61 ALONG R61 TO ABERDEEN, LEFT ONTO R57 TO GRAAF REINET THEN ALONG THE R61 TO QUEENSTOWN, COFIMVABA, ENGCOBO STRAIGHT TO UMTATA AND RETURN.

S52 - KHAYELITSHA - EAST LONDON - From Khayelitsha , left into Lansdowne Road, left into Mew Way, left onto N2 off-ramp to the R300, onto the N1 procered along the N1 to Beayfort West, right into R61 towards Graaf Reinet, Pearston through Jansenville, Somerset East, Adelaide, Alice, Fort Beaufort, Madala, King Williams Town, Bisho, Mdantsane, East London and return along the same route.

S61 - KHAYELITSHA - TSOLO - From Khayelitsha, left into Lansdowne Road, left into Mew Way, left onto N2 off-ramp to the R300, onto N1 to Beaufort West into Donkin Street, right into Voortrekker Road into R61 to Aberdeen, left onto R57 to Graaf Reinet left onto N10 to Middelburg, left onto R58 to Steynburg, Molteno, Dordrecht, Elliot, Indwe, Maclear, Tsolo and return along the same route.

S74 - KHAYELITSHA - TELLE BRIDGE - From Khayelitsha, left into Lansdowne Road, left into Mew Way, left onto N2 off-ramp to the R300, onto the N1 proceed along the N1 to Beaufort West, Three Sisters, Richmond, Hanover, Colesburg, Venterstad, Burgersdorp, Aliwal North, Lady Grey, right onto R393 to Sterkspruit, Palmiet at Telle Bridge and return.

S75 - KHAYELITSHA - UMTATA - FROM KHAYELITSHA, LEFT INTO LANSDOWNE ROAD, LEFT INTO MEW WAY, LEFT ONTO N2 OFF-RAMP TO THE R300, ONTO N1 TO BEAUFORT WEST INTO DONKIN STREET, RIGHT INTO VOORTREKKER ROAD INTO R61 ALONG R61 TO ABERDEEN, LEFT ONTO R57 TO GRAAF REINET THEN ALONG THE R61 TO QUEENSTOWN, COFIMVABA, ENGCOBO STRAIGHT TO UMTATA AND RETURN.

W24 - KHAYELITSHA - UMTATA - From Khayelitsha Site C Long Distance Minibus Taxi Rank, situated off Solomon Tshuku Avenue, left into Solomon Tshuku, left into Jephta K Mosemela Road, left onto Mew Way, left onto N2 off-ramp onto the N2, proceed straight along the N2, right onto R300 off-ramp straight onto the R300, right onto N1 off-ramp, proceed straight onto the N1 Off-ramp, proceed straight onto the N1 towards Beaufort West, Aberdeen, Graaff-Reinet, Cradock, Sada, Queenstown, Cofimvaba, Engcobo to Umtata and return along the same route.

W25 - KHAYELITSHA - UMTATA - From Khayelitsha Site C Long Distance Minibus Taxi Rank, situated off Solomon Tshuku Avenue, left into Solomon Tshuku, left into Jephta K Masemola Road, left onto Mew Way, left onto N2 Off-Ramp onto the N2, proceed straight along the N2, right onto R300 off-ramp straight onto the R300, right onto N1 off-ramp, proceed straight onto the N1 towards Beaufort West, Aberdeen, Graaff-Reinet, Cradock, Sada, Queenstown, Cofimvaba, Tsomo, Butterworth, Idutywa, Centane, Willowvale to Umtata and return along the same route.

App. No:	2020-01-1115	App. Type:	Apply for a New Operating Licence
Applicant:	ZAULA, ZAULA SINDISWA CLEOPATRA	Seating Capacity:	15
ld No:	6211260860082	Address:	B752 VUYANI STREET KHAYELITSHA, Vuyani Street, Khayelitsha, 7784

#### Licence No:

## Local Minibus Taxi

611 - KHAYELITSHA - SOMERSET WEST - From The Taxi Rank in Khayelitsha, left into Baden Powell Drive, along Baden Powell Drive, right onto N2, along N2, left into Victoria Road Somerset West, right into Andries Pretoruis Street to Taxi Rank at O K Bazaars in Somerset West and return along the same route subject to the following conditions: no passengers are loaded at Somerset West and that no ranking takes place in Somerset West.

D98 - KHAYELITSHA - GRABOUW - From Taxi Rank in Site C Khayelitsha, into Hoza Street, left into Lansdowne Road Ext, left into Baden Powell Drive, right onto N2, along N2, left into Ou Kaapse Road Grabouw, into Main Road to Taxi Rank at the Plain Grabouw and return along the same route subject to the condition that no passengers are picked up after leaving Khayelitsh on the forward journey and on the return journey no passengers are dropped off before reaching Khayelitsha.

E77 - KHAYELITSHA - KAYAMANDI - From Taxi Rank in Khayelitsha, right into Hoza Road, left into Lansdowne Road, left into Mew Way, right onto N2, left into R310 (Baden Powell Drive), right into M12, left into Adam Tas Road, left into Bird Road (R304), left into Masithandane Road to Taxi Rank in Kayamandi and return along the same route.

E78 - KHAYELITSHA - MBEKWENI - From Taxi Rank in Khayelitsha, right into Hoza Road, left into Lansdowne Road, left into Mew Way, right onto N2, left into R310 (Baden Powell Drive), right into M12, left into Adam Tas Road, left into Bird Road (R304), left into Masithandane Road, back left into Bird Road (R304), along R304, left onto N1, along N1, left into Jan Van Riebeeck Drive (R301), left into Oosbosch Street, right into Drommedaris Street, into Madikane Street, left into Sun Street to Taxi Rank in Mbekweni and return along the same route.

E79 - KUWAIT - HARARE - From Taxi Rank in Site C Kuwait, left into Solomon Tshuku Street, left into Maphongwana Ave, right into Lansdowne Road, into Luzuko and Driftsand, into Old Faure Road, back into Lansdowne Road, right into Mew Way, left into Pama Road, right into Kusana Road, right into Makabeni Road, left into Spine Road, left into Ntlazane Road, right into Steve Biko Road, left into Bukwayo Road, right into Numo Road, right into Funza Street, into Kuyasa, into Walter Sisulu Road, into Makaya Oscar Mpetha, into Tambo Road, into Batandwa Ndondo Road to Harare and return along the same route.

E80 - KUWAIT - MAKAZA - From Taxi Rank in Site C Kuwait, left into Solomon Tshuku Street, left into Maphongwana Ave, right into Lansdowne Road, into Luzuko and Driftsand, into Old Faure Road, back into Lansdowne Road, right into Mew Way, left into Pama Road, right into Kusana Road, right into Makabeni Road, left into Spine Road, into Lwandle Drive, into Albertina Sisulu, into Mongezi Road, into Lawulo, right into Lansdowne Road, right into Lindela Road to Makaza and return along the same route.

E81 - KUWAIT - MACASSAR - From Taxi Rank in Site C Kuwait, right into Solomon Tshuku Street, left into Lansdowne Road, right into Mew Way, left into Pama Road, left into Bonga Drive (M45), into Sulani Drive, into Nyathi Ave, into Lansdowne Road, right into Fukutha Road, into Cekecha Road to Macassar and return along the same route.

H87 - KHAYELITSHA - MBEKWENI VIA KAYAMANDI - From Khayelitsha taxi rank turn right into Hoza Road, left into Lansdowne Road, left into Mew Way, right into N2, left into R310 Baden Powell Drive, right into M12, left into Adam Tas Road, left into Bird Road R304, left into Matsithandane Road to Kayamandi taxi rankproceed to Paarl, , through to Kayamandi turn back left into Bird Road, R304, left tinto N1, left tinto Jan Van Riebeeck Drive, R301, left into Oosbosch Street, right into Drommedaris Street joining Madikane Street, left into Sun Street to Mbekweni taxi rank and return via the same route subject to the conditions: (a) that no passengers to embark in the Stellenbosch areas. (b) not more thatn five (5) vehicles per day on this route. (c) this authority is only valid on Saturdays and Sundays.

171 - KHAYELITSHA - GRABOUW - From Vuyani taxi rank, turn right into Spine Road, turn right into N2, turn left into South Rock View which becomes the Main Road, turn left into Grabouw taxi rank and return via the same route.

P26 - KHAYELITSHA - STELLENBOSCH - FROM KHAYELITSHA TAXI RANK INTO BADEN POWEL DRIVE ALONG BADEN POWELL DRIVE RIGHT ONTO ANNADALE ROAD LEFT ONTO BOULEVARD ROAD R44 ALONG BOULEVARD R44 RIGHT INTO DORP STREET ALONG DORP STREET TO TAXI RANK IN STELLENBOSCH AND RETURN ALONG THE SAME ROUTE.

P27 - KHAYELITSHA - STELLENBOSCH - FROM KHAYELITSHA TAXI RANK LEFT INTO BADEN POWELL DRIVE ALONG BADEN POWELL RIGHT INTO ADAMS TAS ROAD ALONG ADAM TAS ROAD RIGHT INTO DORP STREET TO TAXI RANK IN STELLENBOSCH AND RETURN ALONG THE SAME ROUTE.

R96 - KHAYELITSHA - SOMERSET WEST VIA SOMERSET MALL - FROM KHAYELITSHA MINIBUS TAXI RANK (MAKHAZA) SITUATED ON TH C/O LANSDOWNE ROAD AND TUTU AVENUEM LEFT INTO LANSDOWNE ROAD, LEFT INTO BADEN POWELL ROAD, PROCEED ALONG BADEN POWELL ROAD, RIGHT ONTO THE N2 PROCEED STRAIGHT ALONG THE N2 THEN TURN LEFT ONTO R44 (BROADWAY ROAD) OFF-RAMP RIGHT INTO BROADWAY ROAD, LEFT INTO SOMERSET MALL (DROP OFF ONLY) PROCEED INTO DE BEERS AVENUE, OVER DE BEERS AVENUE STRAIGHT INTO LINK ROAD, RIGHT INTO VICTORIA ROAD PROCEED STRAIGHT ALONG VICTORIA ROAD, RIGHT INTO REITZ STREET, LEFT INTO CHURCH STREET TO SOMERSET WEST PUBLIC TRANSPORT INTERCHANGE (DROP OFF ONLY). SUBJECT TO THE CONDITION THAT NO LOADI OR RANKING TAKES PLACE IN SOMERSET WEST

S18 - KHAYELITSHA - STELLENBOSCH - From Khayelitsha taxi rank left to Baden Powell Drive, right to Adam Tas road, right to Merriman Street, right to Bird Street into Meul Street, left to Piet Retief Street, right into Vrede Street and left into Koch Street into Van Reed Street, left into R44 and right into Annandale joining Baden Powell Drive then return to Khayelitsha.

# Long Distance (Unscheduled)

536 - KHAYELITSHA - UMTATA - From the Trek Garage in Lansdowne Road Khayelitsha, left into Mew Way, left onto N2, left onto R300, onto N1, along N1 until Beaufort West, right into R61, along R61 until Umtata, R61 becomes Main Road Umtata to Taxi Rank in Main Road Umtata and return along the same route.

537 - KHAYELITSHA - EAST LONDON - From the Trek Garage in Lansdowne Road Khayelitsha, left into Mew Way, left onto N2, left onto R300, onto N1, along N1 until Beaufort West, right into R61, along R61 towards Graaff Reinette, turn right to Port Elizabeth, through Jansenville, Somerset East, Adelaide, Fort Beaufort, Madala, Alice, King Williams Town to East London and return along the same route.

C38 - KHAYELITSHA - QUEENSTOWN - From the Taxi Rank at the Trek Garage in Lansdowne Road Khayelitsha, left into Mew Way, left onto R300, onto N1, along N1 to Beaufort West, into Donkin Street, right into Voortrekker Street, into R61, along R61 to Aberdeen, left onto R57 to Graaff Reinet, then along the R61 to Queenstown, right into Robertson Road, right into Calderwood Street to Taxi Rank in Calderwood Street Queenstown and return along the same route.

E20 - KHAYELITSHA - TSOLO - From Taxi Rank at The Trek Garage Khayelitsha, into Lansdowne Road, left into Mew Way, left onto N2, along N2, left onto R300 towards N1, onto N1, along N1 to Richmond, right onto R398, along R398 to Middelburg, onto R56, along R56 to Indwe, right onto R396, along R396 to Taxi Rank at Tsolo and return along the same route.

E8 - KHAYELITSHA - EAST LONDON - From Taxi Rank at The Trek Garage in Khayelitsha, into Lansdowne Road, left into Mew Way, right onto N2, along N2 to Port Elizabeth, into R72, along R72 to Taxi Rank in East London and return along the same route.

E9 - KHAYELITSHA - EAST LONDON - From Taxi Rank at The Trek Garage in Khayelitsha, into Lansdowne Road, left into Mew Way, right onto N2, along N2 to King Williamstown, along N2 to the Amalinda off-ramp inEast London, proceed along the off-ramp to the Stop Street, turn right into Voortrekker Road and proceed along Voortrekker Road which becomes Amalinda Main Road to the Frere Hospital, turn right into Lennox Road and proceed to the 4 Way stop at the Oriental Plaza, proceed along Milner Road to the Stop Street, turn right into St. John's Road to the robot, then turn left into Nort West Express Way, proceed along North West Express Way which becomes Buffalo Street, turn into East London taxi City rank and return along the same route.

E97 - KHAYELITSHA - MDANTSANE - From Taxi Rank at The Trek Garage in Khayelitsha, into Lansdowne Road, left into Mew Way, right onto N2, along N2 to Port Elizabeth, into R72, along R72 to Taxi Rank in Mdantsane and return along the same route subject to the condition that on the forward journey no passengers are picked -up after leaving Khayelitsha and on the return journey no passengers are dropped-off before reaching Khayelitsha.

E98 - KHAYELITSHA - UMTATA - From the Taxi Rank at the Trek Garage in Lansdowne Road Khayelitsha, left into Mew Way, left onto R300, onto N1, along N1 to Beaufort West, into Donkin Street, right into Voortrekker Street, into R61, along R61 to Aberdeen, left onto R57 to Graaff Reinet, then along the R61 to Queenstown, right into Robertson Road, right into Calderwood Street to Taxi Rank in Calderwood Street Queenstown, into R61 to Taxi Rank in Umtata and return along the same route.

E99 - KHAYELITSHA - MDANTSANE - From the Trek Garage in Lansdowne Road Khayelitsha, left into Mew Way, left onto N2, left onto R300, onto N1, along N1 to Beaufort West, right into R61, along R61 towards Graaff Reinette, turn right to Port Elizabeth, through Jansenville, Somerset East, Adelaide, Fort Beaufort, Madala, Alice, King Williams Town to Mdantsane and return along the same route subject to the condition that on the forward journey no passengers are picked -up after leaving Khayelitsha and on the return journey no passengers are dropped-off before reaching Khayelitsha.

F44 - KHAYELITSHA - IDUTYWA - From Taxi Rank at Trek Garage in Lansdowne Road Khayelitsha, left into Mew Way, left onto N2, along N2 to R300, onto R300 to N1, onto N1 to Worcester, right onto R60 through Robertson and Ashton, right to Swellendam, left onto N2, along N2 to Colchester, right into R72 to East London, left onto N2 to Idutywa and return along the same route.

F55 - KHAYELITSHA - KING WILLIAMSTOWN - From Taxi Rank at The Trek Garage in Khayelitsha, into Lansdowne Road, left into Mew Way, right onto N2, along N2 to King Williamstown and return along the same route.

F61 - KHAYELITSHA - TELLE BRIDGE - From Taxi Rank at Trek Garage in Lansdowne Road Khayelitsha, left into Mew Way, left onto N2, along N2 to R300, onto R300 to N1, onto N1 to to Colesberg, right onto R58 to Lady Grey, right onto R393 to Sterkspruit onto Palmiet at Telle Bridge and return along the same route.

L79 - KHAYELITSHA - LADY FRERE - From taxi rank at the Trek Garage in Lansdowne Road, Khayelitsha, left into Mew Way, left onto R300, onto N1 along N1 to Beaufort West into Donkin Street, right into Voortrekker Street, into R61, along R61 to Aberdeen, left onto R57 to Graaf Reinet, then along the R61 to queenstown straight to Lady Frere and return.

L80 - KHAYELITSHA - WILLOWVALE - FROM TAXI RANK AT THE TREK GARAGE IN LANSDOWNE ROAD KHAYELITSHA, LEFT INTO MEW WAY, LEFT ONTO R300, ONTO N1 ALONG N1 TO BEAUFORT WEST, INTO DONKIN STREET, RIGHT INTO VOORTREKKER STREET, INTO R61, ALONG R61 TO ABERDEEN, LEFT ONTO R57 TO GRAAFF REINET, THEN ALONG THE R61 TO QUEENSTOWN, COFIMVABA, TSOMO, NGQAMAKHWE, BUTTERWORTH, IDUTYWA STRAIGHT TO WILLOWVALE AND RETURN.

M38 - KHAYELITSHA - UMTATA - FROM KHAYELITSHA TO UMTATA VIA PAARL, WORCESTER, TOUWSRIVER, LEEU GAMKA, BEAUFORT WEST, ABERDEEN, GRAAFF REINET, CRADOCK, TARKASTAD, QUEENSTOWN AND RETURN SUBJECT TO THE CONDITION THAT NO PERSONS MAY BE PICKED UP ON THE FORWARD JOURNEY AFTER LEAVING KHAYELITSHA AND ON THE RETURN JOURNEY NO PASSENGERS MAY BE PICKED UP AFTER LEAVING UMTATA AND NOT BE SET DOWN BEFORE REACHING KHAYELITSHA.

M39 - KHAYELITSHA - EAST LONDON - FROM KHAYELITSHA VIA SOMERSET WEST, SWELLENDAM, RIVERSDALE, GEORGE, KNYSNA, HUMANSDORP, PORT ELIZABETH, GRAHAMSTOWN, PEDDIE, KING WILLIAMS TOWN TO EAST LONDON AND RETURN SUBJECT TO THE CONDITION THAT NO PERSONS MAY BE PICKED UP ON THE FORWARD JOURNEY AFTER LEAVING KHAYELITSHA AND ON THE RETURN JOURNEY NO PERSONS TO BE PICKED UP AFTER LEAVING EAST LONDON AND NOT SET DOWN BEFORE REACHING KHAYELITSHA.

M40 - KHAYELITSHA - ST MARKS - FROM KHAYELITSHA VIA PAARL, WORCESTER, TOUWSRIVER, LEEU GAMKA, BEAUFORT WEST, ABERDEEN, GRAAFF REINET, CRADOCK, TARKASTAD, QUEENSTOWN TO ST MARKS AND RETURN SUBJECT TO THE CONDITION THAT NO PERSONS MAY BE PICKED UP ON THE FORWARD JOURNEY AFTER LEAVING KHAYELITSHA AND ON THE RETURN JOURNEY NO PERSONS MAY BE SET DOWN BEFORE REACHING KHAYELITSHA.

M41 - KHAYELITSHA - EAST LONDON - FROM KHAYELITSHA VIA PAARL, WORCESTER, TOUWSRIVER, LAINGSBURG, LEEU GAMKA, BEAUFORT WEST, ABERDEEN, PEARSTON, SOMERSET EAST, COOKHOUSE, ADELAIDE, FORT BEAUFORT TO MDALA AND FROM TANDALA TO EAST LONDON VIA KING WILLIAMS TOWN AND RETURN SUBJECT TO THE CONDITION THAT NO PERSONS MAY BE PICKED UP ON THE FORWARD JOURNEY AFTER LEAVING KHAYELITSHA AND ON THE RETURN JOURNEY NO PERSONS MAY BE SET DOWN BEFORE REACHING KHAYELITSHA.

M44 - KHAYELITSHA - MATATIELE - FROM THE TAXI RANK AT THE TREK GARAGE IN LANSDOWNE ROAD KHAYELITSHA, LEFT INTO MEW WAY, LEFT ONTO R300, ONTO N1 ALONG N1 TO BEAUFORT WEST, INTO DONKIN STREET, RIGHT INTO VOORTREKKER STREET, INTO R61 TO ABERDEEN, LEFT ONTO R57 TO GRAAF REINETT, LEFT ONTO N10 TO MIDDELBURG, LEFT ONTO R58 TO STEYNSBURG, MOLTENO, DORDRECHT, ELLIOT, INDWE, MACLEAR, MOUNT FLETCHER STRAIGHT TO MATATIELE AND RETURN THE SAME ROUTE.

M51 - KHAYELITSHA - MATATIELE - FROM TAXI RANK AT THE TREK GARAGE IN LANSDOWNE ROAD KHAYELITSHA, LEFT INTO MEW-WAY, LEFT ONTO R300, ONTO N1 ALONF N1 TO BEAUFORT WEST, INTO DONKIN STREET, RIGHT INTO VOORTREKKER STREET, INTO R61 TO ABERDEEN, LEFT ONTO R57 TO GRAAF REINET, LEFT ONTO N10 TO MIDDELBURG, LEFT ONTO R58 TO STEYNSBURG, MOLTENO, DORDRECHT, ELLIOT, INDWE, MACLAER, MOUNT FLETCHER STRAIGHT TO MATATIELE AND RETURN THE SAME ROUTE.

N89 - KHAYELITSHA - CALA - FROM TAXI RANK AT THE TREK GARAGE IN LANSDOWNE ROAD KHAYELITSHA LEFT INTO MEW WAY ONTO R300, ONTO N1 ALONG N1 VIA BEAUFORT WEST INTO DONKIN STREET, RIGHT INTO VOORTREKKER ROAD STREET, INTO R61 ALONG R61 VIA ABERDEEN LEFT ONTO R57 VIA GRAAF REINET, LEFT ONTO N10 VIA MIDDLEBURG, LEFT ONTO R58 VIA STEYNSBURG, MOLTENO, DORDRECHT, ELLIOT, INDWE TO CALA AND RETURN ALONG THE SAME ROUTE.

O60 - KHAYELITSHA - MDANTSANE - FROM KHAYELITSHA LEFT INTO MEW WAY, LEFT ONTO R300, RIGHT ONTO N1 ALONG N1 TO BEAUFORT WEST RIGHT ONTO R61 TO ABERDEEN, RIGHT ONTO R63 TO KEISKAMMAHOEK, PROCEED ALONG R352 TO TANDALA, LEFT ONTO N2 TO KING WILLIAMS TOWN, RIGHT INTO WELLINGTON STREET TO TAXI RANK IN KING WILLIAMS TOWN, MDANTSANE AND RETURN THE SAME ROUTE.

O61 - KHAYELITSHA - MDANTSANE - FROM KHAYELITSHA LEFT INTO MEW WAY, RIGHT ONTO N2, PAST SOMERSET WEST, GRABOUW, CALEDON, SWELLENDAM, RIVERSDALE, GEORGE, KNYSNA, HUMANSDORP, PORT ELIZABETH, GRAHAMSTOWN TO FISH RIVER NEAR PEDDIE AND RAY, TO KING WILLIAMS TOWN MDANTSANE AND RETURN THE SAME ROUTE.

O62 - KHAYELITSHA - UMATA - FROM KHAYELITSHA LEFT ONTO R300, ONTO N1 ALONG N1 TO BEAUFORT WEST, RIGHT INTO R61 TOWARDS GRAAFF REINET, PEARSTON THROUGH JANSENVILLE, SOMERSET EAST, ADELAIDE, FORT BEAUFORT, MADALA, ALICE, KING WILLIAMSTOWN, BISHO, KOMGA, BUTTERWORTH, IDUTYWA, UMTATA AND RETURN THE SAME ROUTE.

O63 - KHAYELISTHA - QUEENSTOWN - FROM KHAYELITSHA LEFT ONTO R300 ONTO N1, ALONG N1 TO BEAUFORT WEST, RIGHT INTO R61 TOWARDS GRAAFF REINET, PEARSTON, THROUGH JANSENVILLE, SOMERSET EAST, ADELAIDE, FORT BEAUFORT, TURN LEFT SEYMOUR, SADA, WHITTLESEA, CATHCART, QUEENSTOWN AND RETURN THE SAME ROUTE.

O64 - KHAYELITSHA - EAST LONDON - FROM KHAYELITSHA LEFT INTO MEW WAY, RIGHT ONTO N2, PAST SOMERSET WEST, GRABOUW, CALEDON, SWELLENDAM, RIVERSDALE, GEORGE, KNYSNA, HUMANSDORP, PORT ELIZABETH, GRAHAMSTOWN, FORT BEAUFORT, ALICE, KING WILLIAMS TOWN, MDANTSANE TO EAST LONDON AND RETURN THE SAME ROUTE.

P74 - KHAYELITSHA - EAST LONDON - FROM KHAYELITSHA LEFT INTO MEW WAY RIGHT ONTO N2, PAST SOMERSET WEST, GRABOUW, CALEDON, SWELLENDAM, RIVERDALE, GEORGE, KNYSNA, HUMANSDORP, PORT ELIZABETH, GRAHAMSTOWN, FORT BEAUFORT, ALICE, KING WILLIAMS TOWN, MDANTSANE TO EAST LONDON AND RETURN THE SAME ROUTE.

R28 - KHAYELITSHA - TSOLO - FROM KHAYELITSHA, LEFT INTO LANSDOWNE ROAD, LEFT INTO MEW WAY, LEFT ONTO N2 OFF - RAMP TO THE R300, ONTO N1 TO BEAUFORT WEST INTO DONKIN STREET, RIGHT INTO VOORTREKKER INTO R61 TO ABERDEEN, LEFT ONTO R57 TO GRAAF REINET LEFT ONTO N10 TO MIDDELBURG, LEFT ONTO R58 TO STEYNBURG, MOLTENO, DORDRECHT, ELLIOT, MACLEAR, TSOLO AND RETURN ALONG THE SAME ROUTE.

R29 - KHAYELITSHA - EAST LONDON - FROM KHAYELITSHA, LEFT INTO LANSDOWNE ROAD, LEFT INTO MEW WAY, RIGHT ONTO N2 PROCEED ALONG THE N2 PAST SOMERSET WEST, GRABOUW, CALEDON, SWELLENDAM, RIVERSDAL, GEORGE, KNYSNA, HUMANSDORP, PORT ELIZABETH, GRAHAMSTOWN, FORT BEAUFORT, ALICE, KING WILLIAMS TOWN, MDANTSANE, EAST LONDON AND RETURN ALONG THE SAME ROUTE.

R30 - KHAYELITSHA - UMTATA - FROM KHAYELITSHA LEFT INTO LANSDOWNE ROAD, LEFT INTO MEW WAY, LEFT ONTO N2 OFF - RAMP TO THE R300 ONTO N1 TO BEAUFORT WEST RIGHT ONTO R61 TOWARDS GRAAF REINET, PEARSTON THROUGH JANSENSVILLE, SOMERSET EAST, ADELAIDE, ALICE, FORT BEAUFORT, MADALA, KING WILLIAMS TOWN, BISHO, MDANTSANE, EAST LONDON AND RETURN ALONG THE SAME ROUTE.

S37 - KHAYELITSHA - EAST LONDON - FROM KHAYELITSHA, LEFT INTO LANSDOWNE ROAD, LEFT INTO MEW WAY, LEFT ONTO N2 OFF-RAMP TO THE R300, ONTO THE N1 PROCEED ALONG THE N1 TO BEAUFORT WEST, RIGHT INTO R61 TOWARDS GRAAF REINET, PEARSTON THROUGH JANSENVILLE, SOMERSET EAST, ADELAIDE, ALICE, FORT BEAUFORT, MADALA, KING WILLIAMS TOWN, BISHO, MDANTSANE, EAST LONDON AND RETURN ALONG THE SAME ROUTE.

S38 - KHAYELITSHA - TELLE BRIDGE - FROM KHAYELITSHA, LEFT INTO LANSDOWNE ROAD, LEFT INTO MEW WAY, LEFT ONTO N2 OFF-RAMP TO THE R300, ONTO THE N1 PROCEED ALONG THE N1 TO BEAUFORT WEST, THREE SISTERS, RICHMOND, HANOVER, COLESBURG, VENTERSTAD, BURGERSDORP, ALIWAL NORTH, LADY GREY RIGHT ONTO R393 TO STERKSPRUIT, PALMIET AT TELLE BRIDGE AND RETURN.

S39 - KHAYELITSHA - UMTATA - FROM KHAYELITSHA, LEFT INTO LANSDOWNE ROAD, LEFT INTO MEW WAY, LEFT ONTO N2 OFF-RAMP TO THE R300, ONTO N1 TO BEAUFORT WEST INTO DONKIN STREET, RIGHT INTO VOORTREKKER ROAD INTO R61 ALONG R61 TO ABERDEEN, LEFT ONTO R57 TO GRAAF REINET THEN ALONG THE R61 TO QUEENSTOWN, COFIMVABA, ENGCOBO STRAIGHT TO UMTATA AND RETURN.

S52 - KHAYELITSHA - EAST LONDON - From Khayelitsha , left into Lansdowne Road, left into Mew Way, left onto N2 off-ramp to the R300, onto the N1 procered along the N1 to Beayfort West, right into R61 towards Graaf Reinet, Pearston through Jansenville, Somerset East, Adelaide, Alice, Fort Beaufort, Madala, King Williams Town, Bisho, Mdantsane, East London and return along the same route.

S61 - KHAYELITSHA - TSOLO - From Khayelitsha, left into Lansdowne Road, left into Mew Way, left onto N2 off-ramp to the R300, onto N1 to Beaufort West into Donkin Street, right into Voortrekker Road into R61 to Aberdeen, left onto R57 to Graaf Reinet left onto N10 to Middelburg, left onto R58 to Steynburg, Molteno, Dordrecht, Elliot, Indwe, Maclear, Tsolo and return along the same route.

S74 - KHAYELITSHA - TELLE BRIDGE - From Khayelitsha, left into Lansdowne Road, left into Mew Way, left onto N2 off-ramp to the R300, onto the N1 proceed along the N1 to Beaufort West, Three Sisters, Richmond, Hanover, Colesburg, Venterstad, Burgersdorp, Aliwal North, Lady Grey, right onto R393 to Sterkspruit, Palmiet at Telle Bridge and return.

S75 - KHAYELITSHA - UMTATA - FROM KHAYELITSHA, LEFT INTO LANSDOWNE ROAD, LEFT INTO MEW WAY, LEFT ONTO N2 OFF-RAMP TO THE R300, ONTO N1 TO BEAUFORT WEST INTO DONKIN STREET, RIGHT INTO VOORTREKKER ROAD INTO R61 ALONG R61 TO ABERDEEN, LEFT ONTO R57 TO GRAAF REINET THEN ALONG THE R61 TO QUEENSTOWN, COFIMVABA, ENGCOBO STRAIGHT TO UMTATA AND RETURN.

W24 - KHAYELITSHA - UMTATA - From Khayelitsha Site C Long Distance Minibus Taxi Rank, situated off Solomon Tshuku Avenue, left into Solomon Tshuku, left into Jephta K Mosemela Road, left onto Mew Way, left onto N2 off-ramp onto the N2, proceed straight along the N2, right onto R300 off-ramp straight onto the R300, right onto N1 off-ramp, proceed straight onto the N1 Off-ramp, proceed straight onto the N1 towards Beaufort West, Aberdeen, Graaff-Reinet, Cradock, Sada, Queenstown, Cofimvaba, Engcobo to Umtata and return along the same route.

W25 - KHAYELITSHA - UMTATA - From Khayelitsha Site C Long Distance Minibus Taxi Rank, situated off Solomon Tshuku Avenue, left into Solomon Tshuku, left into Jephta K Masemola Road, left onto Mew Way, left onto N2 Off-Ramp onto the N2, proceed straight along the N2, right onto R300 off-ramp straight onto the R300, right onto N1 off-ramp, proceed straight onto the N1 towards Beaufort West, Aberdeen, Graaff-Reinet, Cradock, Sada, Queenstown, Cofimvaba, Tsomo, Butterworth, Idutywa, Centane, Willowvale to Umtata and return along the same route.

App. No:	2020-01-1116	App. Type:	Apply for a New Operating Licence
Applicant:	ZAULA, ZAULA SINDISWA CLEOPATRA	Seating Capacity:	15
ld No:	6211260860082	Address:	B752 VUYANI STREET KHAYELITSHA, Vuyani Street, Khayelitsha, 7784

## Licence No:

## Local Minibus Taxi

611 - KHAYELITSHA - SOMERSET WEST - From The Taxi Rank in Khayelitsha, left into Baden Powell Drive, along Baden Powell Drive, right onto N2, along N2, left into Victoria Road Somerset West, right into Andries Pretoruis Street to Taxi Rank at O K Bazaars in Somerset West and return along the same route subject to the following conditions: no passengers are loaded at Somerset West and that no ranking takes place in Somerset West.

D98 - KHAYELITSHA - GRABOUW - From Taxi Rank in Site C Khayelitsha, into Hoza Street, left into Lansdowne Road Ext, left into Baden Powell Drive, right onto N2, along N2, left into Ou Kaapse Road Grabouw, into Main Road to Taxi Rank at the Plain Grabouw and return along the same route subject to the condition that no passengers are picked up after leaving Khayelitsh on the forward journey and on the return journey no passengers are dropped off before reaching Khayelitsha.

E77 - KHAYELITSHA - KAYAMANDI - From Taxi Rank in Khayelitsha, right into Hoza Road, left into Lansdowne Road, left into Mew Way, right onto N2, left into R310 (Baden Powell Drive), right into M12, left into Adam Tas Road, left into Bird Road (R304), left into Masithandane Road to Taxi Rank in Kayamandi and return along the same route.

E78 - KHAYELITSHA - MBEKWENI - From Taxi Rank in Khayelitsha, right into Hoza Road, left into Lansdowne Road, left into Mew Way, right onto N2, left into R310 (Baden Powell Drive), right into M12, left into Adam Tas Road, left into Bird Road (R304), left into Masithandane Road, back left into Bird Road (R304), along R304, left onto N1, along N1, left into Jan Van Riebeeck Drive (R301), left into Oosbosch Street, right into Drommedaris Street, into Madikane Street, left into Sun Street to Taxi Rank in Mbekweni and return along the same route.

E79 - KUWAIT - HARARE - From Taxi Rank in Site C Kuwait, left into Solomon Tshuku Street, left into Maphongwana Ave, right into Lansdowne Road, into Luzuko and Driftsand, into Old Faure Road, back into Lansdowne Road, right into Mew Way, left into Pama Road, right into Kusana Road, right into Makabeni Road, left into Spine Road, left into Ntlazane Road, right into Steve Biko Road, left into Bukwayo Road, right into Ncumo Road, right into Funza Street, into Kuyasa, into Walter Sisulu Road, into Makaya Oscar Mpetha, into Tambo Road, into Batandwa Ndondo Road to Harare and return along the same route.

E80 - KUWAIT - MAKAZA - From Taxi Rank in Site C Kuwait, left into Solomon Tshuku Street, left into Maphongwana Ave, right into Lansdowne Road, into Luzuko and Driftsand, into Old Faure Road, back into Lansdowne Road, right into Mew Way, left into Pama Road, right into Kusana Road, right into Makabeni Road, left into Spine Road, into Lwandle Drive, into Albertina Sisulu, into Mongezi Road, into Lawulo, right into Lansdowne Road, right into Lindela Road to Makaza and return along the same route.

E81 - KUWAIT - MACASSAR - From Taxi Rank in Site C Kuwait, right into Solomon Tshuku Street, left into Lansdowne Road, right into Mew Way, left into Pama Road, left into Bonga Drive (M45), into Sulani Drive, into Nyathi Ave, into Lansdowne Road, right into Fukutha Road, into Cekecha Road to Macassar and return along the same route.

www.westerncape.gov.za

This gazette is also available free online at www.gpwonline.co.za

H87 - KHAYELITSHA - MBEKWENI VIA KAYAMANDI - From Khayelitsha taxi rank turn right into Hoza Road, left into Lansdowne Road, left into Mew Way, right into N2, left into R310 Baden Powell Drive, right into M12, left into Adam Tas Road, left tinto Bird Road R304, left into Matsithandane Road to Kayamandi taxi rankproceed to Paarl, , through to Kayamandi turn back left into Bird Road, R304, left tinto N1, left tinto Jan Van Riebeeck Drive, R301, left into Oosbosch Street, right into Drommedaris Street joining Madikane Street, left into Sun Street to Mbekweni taxi rank and return via the same route subject to the conditions: (a) that no passengers to embark in the Stellenbosch areas. (b) not more thatn five (5) vehicles per day on this route. (c) this authority is only valid on Saturdays and Sundays.

171 - KHAYELITSHA - GRABOUW - From Vuyani taxi rank, turn right into Spine Road, turn right into N2, turn left into South Rock View which becomes the Main Road, turn left into Grabouw taxi rank and return via the same route.

P26 - KHAYELITSHA - STELLENBOSCH - FROM KHAYELITSHA TAXI RANK INTO BADEN POWEL DRIVE ALONG BADEN POWELL DRIVE RIGHT ONTO ANNADALE ROAD LEFT ONTO BOULEVARD ROAD R44 ALONG BOULEVARD R44 RIGHT INTO DORP STREET ALONG DORP STREET TO TAXI RANK IN STELLENBOSCH AND RETURN ALONG THE SAME ROUTE.

P27 - KHAYELITSHA - STELLENBOSCH - FROM KHAYELITSHA TAXI RANK LEFT INTO BADEN POWELL DRIVE ALONG BADEN POWELL RIGHT INTO ADAMS TAS ROAD ALONG ADAM TAS ROAD RIGHT INTO DORP STREET TO TAXI RANK IN STELLENBOSCH AND RETURN ALONG THE SAME ROUTE.

P51 - BELLVILLE - LANGA - FROM BELLVILLE TAXI RANK, CHARL MALAN STREET, LEFT VOORTREKKER ROAD, LEFT VANGUARD DRIVE, RIGHT TO LANGA TAXI RANK AND RETURN ALONG THE SAME ROUTE.

R96 - KHAYELITSHA - SOMERSET WEST VIA SOMERSET MALL - FROM KHAYELITSHA MINIBUS TAXI RANK (MAKHAZA) SITUATED ON TH C/O LANSDOWNE ROAD AND TUTU AVENUEM LEFT INTO LANSDOWNE ROAD, LEFT INTO BADEN POWELL ROAD, PROCEED ALONG BADEN POWELL ROAD, RIGHT ONTO THE N2 PROCEED STRAIGHT ALONG THE N2 THEN TURN LEFT ONTO R44 (BROADWAY ROAD) OFF-RAMP RIGHT INTO BROADWAY ROAD, LEFT INTO SOMERSET MALL (DROP OFF ONLY) PROCEED INTO DE BEERS AVENUE, OVER DE BEERS AVENUE STRAIGHT INTO LINK ROAD, RIGHT INTO VICTORIA ROAD PROCEED STRAIGHT ALONG VICTORIA ROAD, RIGHT INTO REITZ STREET, LEFT INTO CHURCH STREET TO SOMERSET WEST PUBLIC TRANSPORT INTERCHANGE (DROP OFF ONLY). SUBJECT TO THE CONDITION THAT NO LOADI OR RANKING TAKES PLACE IN SOMERSET WEST AREA.

S18 - KHAYELITSHA - STELLENBOSCH - From Khayelitsha taxi rank left to Baden Powell Drive, right to Adam Tas road, right to Merriman Street, right to Bird Street into Meul Street, left to Piet Retief Street, right into Vrede Street and left into Koch Street into Van Reed Street, left into R44 and right into Annandale joining Baden Powell Drive then return to Khayelitsha.

#### Long Distance (Unscheduled)

536 - KHAYELITSHA - UMTATA - From the Trek Garage in Lansdowne Road Khayelitsha, left into Mew Way, left onto N2, left onto R300, onto N1, along N1 until Beaufort West, right into R61, along R61 until Umtata, R61 becomes Main Road Umtata to Taxi Rank in Main Road Umtata and return along the same route.

537 - KHAYELITSHA - EAST LONDON - From the Trek Garage in Lansdowne Road Khayelitsha, left into Mew Way, left onto N2, left onto R300, onto N1, along N1 until Beaufort West, right into R61, along R61 towards Graaff Reinette, turn right to Port Elizabeth, through Jansenville, Somerset East, Adelaide, Fort Beaufort, Madala, Alice, King Williams Town to East London and return along the same route.

C38 - KHAYELITSHA - QUEENSTOWN - From the Taxi Rank at the Trek Garage in Lansdowne Road Khayelitsha, left into Mew Way, left onto R300, onto N1, along N1 to Beaufort West, into Donkin Street, right into Voortrekker Street, into R61, along R61 to Aberdeen, left onto R57 to Graaff Reinet, then along the R61 to Queenstown, right into Robertson Road, right into Calderwood Street to Taxi Rank in Calderwood Street Queenstown and return along the same route.

E20 - KHAYELITSHA - TSOLO - From Taxi Rank at The Trek Garage Khayelitsha, into Lansdowne Road, left into Mew Way, left onto N2, along N2, left onto R300 towards N1, onto N1, along N1 to Richmond, right onto R398, along R398 to Middelburg, onto R56, along R56 to Indwe, right onto R396, along R396 to Taxi Rank at Tsolo and return along the same route.

E8 - KHAYELITSHA - EAST LONDON - From Taxi Rank at The Trek Garage in Khayelitsha, into Lansdowne Road, left into Mew Way, right onto N2, along N2 to Port Elizabeth, into R72, along R72 to Taxi Rank in East London and return along the same route.

E9 - KHAYELITSHA - EAST LONDON - From Taxi Rank at The Trek Garage in Khayelitsha, into Lansdowne Road, left into Mew Way, right onto N2, along N2 to King Williamstown, along N2 to the Amalinda off-ramp inEast London, proceed along the off-ramp to the Stop Street, turn right into Voortrekker Road and proceed along Voortrekker Road which becomes Amalinda Main Road to the Frere Hospital, turn right into Lennox Road and proceed to the 4 Way stop at the Oriental Plaza, proceed along Milner Road to the Stop Street, turn right into St. John's Road to the robot, then turn left into Nort West Express Way, proceed along North West Express Way which becomes Buffalo Street, turn into East London taxi City rank and return along the same route.

E97 - KHAYELITSHA - MDANTSANE - From Taxi Rank at The Trek Garage in Khayelitsha, into Lansdowne Road, left into Mew Way, right onto N2, along N2 to Port Elizabeth, into R72, along R72 to Taxi Rank in Mdantsane and return along the same route subject to the condition that on the forward journey no passengers are picked -up after leaving Khayelitsha and on the return journey no passengers are dropped-off before reaching Khayelitsha.

E98 - KHAYELITSHA - UMTATA - From the Taxi Rank at the Trek Garage in Lansdowne Road Khayelitsha, left into Mew Way, left onto R300, onto N1, along N1 to Beaufort West, into Donkin Street, right into Voortrekker Street, into R61, along R61 to Aberdeen, left onto R57 to Graaff Reinet, then along the R61 to Queenstown, right into Robertson Road, right into Calderwood Street to Taxi Rank in Calderwood Street Queenstown, into R61 to Taxi Rank in Umtata and return along the same route.

E99 - KHAYELITSHA - MDANTSANE - From the Trek Garage in Lansdowne Road Khayelitsha, left into Mew Way, left onto N2, left onto R300, onto N1, along N1 to Beaufort West, right into R61, along R61 towards Graaff Reinette, turn right to Port Elizabeth, through Jansenville, Somerset East, Adelaide, Fort Beaufort, Madala, Alice, King Williams Town to Mdantsane and return along the same route subject to the condition that on the forward journey no passengers are picked -up after leaving Khayelitsha and on the return journey no passengers are dropped-off before reaching Khayelitsha.

F44 - KHAYELITSHA - IDUTYWA - From Taxi Rank at Trek Garage in Lansdowne Road Khayelitsha, left into Mew Way, left onto N2, along N2 to R300, onto R300 to N1, onto N1 to Worcester, right onto R60 through Robertson and Ashton, right to Swellendam, left onto N2, along N2 to Colchester, right into R72 to East London, left onto N2 to Idutywa and return along the same route.

F55 - KHAYELITSHA - KING WILLIAMSTOWN - From Taxi Rank at The Trek Garage in Khayelitsha, into Lansdowne Road, left into Mew Way, right onto N2, along N2 to King Williamstown and return along the same route.

F61 - KHAYELITSHA - TELLE BRIDGE - From Taxi Rank at Trek Garage in Lansdowne Road Khayelitsha, left into Mew Way, left onto N2, along N2 to R300, onto R300 to N1, onto N1 to to Colesberg, right onto R58 to Lady Grey, right onto R393 to Sterkspruit onto Palmiet at Telle Bridge and return along the same route.

L79 - KHAYELITSHA - LADY FRERE - From taxi rank at the Trek Garage in Lansdowne Road, Khayelitsha, left into Mew Way, left onto R300, onto N1 along N1 to Beaufort West into Donkin Street, right into Voortrekker Street, into R61, along R61 to Aberdeen, left onto R57 to Graaf Reinet, then along the R61 to queenstown straight to Lady Frere and return.

L80 - KHAYELITSHA - WILLOWVALE - FROM TAXI RANK AT THE TREK GARAGE IN LANSDOWNE ROAD KHAYELITSHA, LEFT INTO MEW WAY, LEFT ONTO R300, ONTO N1 ALONG N1 TO BEAUFORT WEST, INTO DONKIN STREET, RIGHT INTO VOORTREKKER STREET, INTO R61, ALONG R61 TO ABERDEEN, LEFT ONTO R57 TO GRAAFF REINET, THEN ALONG THE R61 TO QUEENSTOWN, COFIMVABA, TSOMO, NGQAMAKHWE, BUTTERWORTH, IDUTYWA STRAIGHT TO WILLOWVALE AND RETURN.

M38 - KHAYELITSHA - UMTATA - FROM KHAYELITSHA TO UMTATA VIA PAARL, WORCESTER, TOUWSRIVER, LEEU GAMKA, BEAUFORT WEST, ABERDEEN, GRAAFF REINET, CRADOCK, TARKASTAD, QUEENSTOWN AND RETURN SUBJECT TO THE CONDITION THAT NO PERSONS MAY BE PICKED UP ON THE FORWARD JOURNEY AFTER LEAVING KHAYELITSHA AND ON THE RETURN JOURNEY NO PASSENGERS MAY BE PICKED UP AFTER LEAVING UMTATA AND NOT BE SET DOWN BEFORE REACHING KHAYELITSHA.

M39 - KHAYELITSHA - EAST LONDON - FROM KHAYELITSHA VIA SOMERSET WEST, SWELLENDAM, RIVERSDALE, GEORGE, KNYSNA, HUMANSDORP, PORT ELIZABETH, GRAHAMSTOWN, PEDDIE, KING WILLIAMS TOWN TO EAST LONDON AND RETURN SUBJECT TO THE CONDITION THAT NO PERSONS MAY BE PICKED UP ON THE FORWARD JOURNEY AFTER LEAVING KHAYELITSHA AND ON THE RETURN JOURNEY NO PERSONS TO BE PICKED UP AFTER LEAVING EAST LONDON AND NOT SET DOWN BEFORE REACHING KHAYELITSHA.

M40 - KHAYELITSHA - ST MARKS - FROM KHAYELITSHA VIA PAARL, WORCESTER, TOUWSRIVER, LEEU GAMKA, BEAUFORT WEST, ABERDEEN, GRAAFF REINET, CRADOCK, TARKASTAD, QUEENSTOWN TO ST MARKS AND RETURN SUBJECT TO THE CONDITION THAT NO PERSONS MAY BE PICKED UP ON THE FORWARD JOURNEY AFTER LEAVING KHAYELITSHA AND ON THE RETURN JOURNEY NO PERSONS MAY BE SET DOWN BEFORE REACHING KHAYELITSHA.

M41 - KHAYELITSHA - EAST LONDON - FROM KHAYELITSHA VIA PAARL, WORCESTER, TOUWSRIVER, LAINGSBURG, LEEU GAMKA, BEAUFORT WEST, ABERDEEN, PEARSTON, SOMERSET EAST, COOKHOUSE, ADELAIDE, FORT BEAUFORT TO MDALA AND FROM TANDALA TO EAST LONDON VIA KING WILLIAMS TOWN AND RETURN SUBJECT TO THE CONDITION THAT NO PERSONS MAY BE PICKED UP ON THE FORWARD JOURNEY AFTER LEAVING KHAYELITSHA AND ON THE RETURN JOURNEY NO PERSONS MAY BE SET DOWN BEFORE REACHING KHAYELITSHA.

No. 42995 101

M44 - KHAYELITSHA - MATATIELE - FROM THE TAXI RANK AT THE TREK GARAGE IN LANSDOWNE ROAD KHAYELITSHA, LEFT INTO MEW WAY, LEFT ONTO R300, ONTO N1 ALONG N1 TO BEAUFORT WEST, INTO DONKIN STREET, RIGHT INTO VOORTREKKER STREET, INTO R61 TO ABERDEEN, LEFT ONTO R57 TO GRAAF REINETT, LEFT ONTO N10 TO MIDDELBURG, LEFT ONTO R58 TO STEYNSBURG, MOLTENO, DORDRECHT, ELLIOT, INDWE, MACLEAR, MOUNT FLETCHER STRAIGHT TO MATATIELE AND RETURN THE SAME ROUTE.

M51 - KHAYELITSHA - MATATIELE - FROM TAXI RANK AT THE TREK GARAGE IN LANSDOWNE ROAD KHAYELITSHA, LEFT INTO MEW-WAY, LEFT ONTO R300, ONTO N1 ALONF N1 TO BEAUFORT WEST, INTO DONKIN STREET, RIGHT INTO VOORTREKKER STREET, INTO R61 TO ABERDEEN, LEFT ONTO R57 TO GRAAF REINET, LEFT ONTO N10 TO MIDDELBURG, LEFT ONTO R58 TO STEYNSBURG, MOLTENO, DORDRECHT, ELLIOT, INDWE, MACLAER, MOUNT FLETCHER STRAIGHT TO MATATIELE AND RETURN THE SAME ROUTE.

N89 - KHAYELITSHA - CALA - FROM TAXI RANK AT THE TREK GARAGE IN LANSDOWNE ROAD KHAYELITSHA LEFT INTO MEW WAY ONTO R300, ONTO N1 ALONG N1 VIA BEAUFORT WEST INTO DONKIN STREET, RIGHT INTO VOORTREKKER ROAD STREET, INTO R61 ALONG R61 VIA ABERDEEN LEFT ONTO R57 VIA GRAAF REINET, LEFT ONTO N10 VIA MIDDLEBURG, LEFT ONTO R58 VIA STEYNSBURG, MOLTENO, DORDRECHT, ELLIOT, INDWE TO CALA AND RETURN ALONG THE SAME ROUTE.

O60 - KHAYELITSHA - MDANTSANE - FROM KHAYELITSHA LEFT INTO MEW WAY, LEFT ONTO R300, RIGHT ONTO N1 ALONG N1 TO BEAUFORT WEST RIGHT ONTO R61 TO ABERDEEN, RIGHT ONTO R63 TO KEISKAMMAHOEK, PROCEED ALONG R352 TO TANDALA, LEFT ONTO N2 TO KING WILLIAMS TOWN, RIGHT INTO WELLINGTON STREET TO TAXI RANK IN KING WILLIAMS TOWN, MDANTSANE AND RETURN THE SAME ROUTE.

061 - KHAYELITSHA - MDANTSANE - FROM KHAYELITSHA LEFT INTO MEW WAY, RIGHT ONTO N2, PAST SOMERSET WEST, GRABOUW, CALEDON, SWELLENDAM, RIVERSDALE, GEORGE, KNYSNA, HUMANSDORP, PORT ELIZABETH, GRAHAMSTOWN TO FISH RIVER NEAR PEDDIE AND RAY, TO KING WILLIAMS TOWN MDANTSANE AND RETURN THE SAME ROUTE.

O62 - KHAYELITSHA - UMATA - FROM KHAYELITSHA LEFT ONTO R300, ONTO N1 ALONG N1 TO BEAUFORT WEST, RIGHT INTO R61 TOWARDS GRAAFF REINET, PEARSTON THROUGH JANSENVILLE, SOMERSET EAST, ADELAIDE, FORT BEAUFORT, MADALA, ALICE, KING WILLIAMSTOWN, BISHO, KOMGA, BUTTERWORTH, IDUTYWA, UMTATA AND RETURN THE SAME ROUTE.

O63 - KHAYELISTHA - QUEENSTOWN - FROM KHAYELITSHA LEFT ONTO R300 ONTO N1, ALONG N1 TO BEAUFORT WEST, RIGHT INTO R61 TOWARDS GRAAFF REINET, PEARSTON, THROUGH JANSENVILLE, SOMERSET EAST, ADELAIDE, FORT BEAUFORT, TURN LEFT SEYMOUR, SADA, WHITTLESEA, CATHCART, QUEENSTOWN AND RETURN THE SAME ROUTE.

O64 - KHAYELITSHA - EAST LONDON - FROM KHAYELITSHA LEFT INTO MEW WAY, RIGHT ONTO N2, PAST SOMERSET WEST, GRABOUW, CALEDON, SWELLENDAM, RIVERSDALE, GEORGE, KNYSNA, HUMANSDORP, PORT ELIZABETH, GRAHAMSTOWN, FORT BEAUFORT, ALICE, KING WILLIAMS TOWN, MDANTSANE TO EAST LONDON AND RETURN THE SAME ROUTE.

P74 - KHAYELITSHA - EAST LONDON - FROM KHAYELITSHA LEFT INTO MEW WAY RIGHT ONTO N2, PAST SOMERSET WEST, GRABOUW, CALEDON, SWELLENDAM, RIVERDALE, GEORGE, KNYSNA, HUMANSDORP, PORT ELIZABETH, GRAHAMSTOWN, FORT BEAUFORT, ALICE, KING WILLIAMS TOWN, MDANTSANE TO EAST LONDON AND RETURN THE SAME ROUTE.

R28 - KHAYELITSHA - TSOLO - FROM KHAYELITSHA, LEFT INTO LANSDOWNE ROAD, LEFT INTO MEW WAY, LEFT ONTO N2 OFF - RAMP TO THE R300, ONTO N1 TO BEAUFORT WEST INTO DONKIN STREET, RIGHT INTO VOORTREKKER INTO R61 TO ABERDEEN, LEFT ONTO R57 TO GRAAF REINET LEFT ONTO N10 TO MIDDELBURG, LEFT ONTO R58 TO STEYNBURG, MOLTENO, DORDRECHT, ELLIOT, MACLEAR, TSOLO AND RETURN ALONG THE SAME ROUTE.

R29 - KHAYELITSHA - EAST LONDON - FROM KHAYELITSHA, LEFT INTO LANSDOWNE ROAD, LEFT INTO MEW WAY, RIGHT ONTO N2 PROCEED ALONG THE N2 PAST SOMERSET WEST, GRABOUW, CALEDON, SWELLENDAM, RIVERSDAL, GEORGE, KNYSNA, HUMANSDORP, PORT ELIZABETH, GRAHAMSTOWN, FORT BEAUFORT, ALICE, KING WILLIAMS TOWN, MDANTSANE, EAST LONDON AND RETURN ALONG THE SAME ROUTE.

R30 - KHAYELITSHA - UMTATA - FROM KHAYELITSHA LEFT INTO LANSDOWNE ROAD, LEFT INTO MEW WAY, LEFT ONTO N2 OFF - RAMP TO THE R300 ONTO N1 TO BEAUFORT WEST RIGHT ONTO R61 TOWARDS GRAAF REINET, PEARSTON THROUGH JANSENSVILLE, SOMERSET EAST, ADELAIDE, ALICE, FORT BEAUFORT, MADALA, KING WILLIAMS TOWN, BISHO, MDANTSANE, EAST LONDON AND RETURN ALONG THE SAME ROUTE.

S37 - KHAYELITSHA - EAST LONDON - FROM KHAYELITSHA, LEFT INTO LANSDOWNE ROAD, LEFT INTO MEW WAY, LEFT ONTO N2 OFF-RAMP TO THE R300, ONTO THE N1 PROCEED ALONG THE N1 TO BEAUFORT WEST, RIGHT INTO R61 TOWARDS GRAAF REINET, PEARSTON THROUGH JANSENVILLE, SOMERSET EAST, ADELAIDE, ALICE, FORT BEAUFORT, MADALA, KING WILLIAMS TOWN, BISHO, MDANTSANE, EAST LONDON AND RETURN ALONG THE SAME ROUTE.

S38 - KHAYELITSHA - TELLE BRIDGE - FROM KHAYELITSHA, LEFT INTO LANSDOWNE ROAD, LEFT INTO MEW WAY, LEFT ONTO N2 OFF-RAMP TO THE R300, ONTO THE N1 PROCEED ALONG THE N1 TO BEAUFORT WEST, THREE SISTERS, RICHMOND, HANOVER, COLESBURG, VENTERSTAD, BURGERSDORP, ALIWAL NORTH, LADY GREY RIGHT ONTO R393 TO STERKSPRUIT, PALMIET AT TELLE BRIDGE AND RETURN.

S39 - KHAYELITSHA - UMTATA - FROM KHAYELITSHA, LEFT INTO LANSDOWNE ROAD, LEFT INTO MEW WAY, LEFT ONTO N2 OFF-RAMP TO THE R300, ONTO N1 TO BEAUFORT WEST INTO DONKIN STREET, RIGHT INTO VOORTREKKER ROAD INTO R61 ALONG R61 TO ABERDEEN, LEFT ONTO R57 TO GRAAF REINET THEN ALONG THE R61 TO QUEENSTOWN, COFIMVABA, ENGCOBO STRAIGHT TO UMTATA AND RETURN.

S52 - KHAYELITSHA - EAST LONDON - From Khayelitsha, left into Lansdowne Road, left into Mew Way, left onto N2 off-ramp to the R300, onto the N1 procered along the N1 to Beayfort West, right into R61 towards Graaf Reinet, Pearston through Jansenville, Somerset East, Adelaide, Alice, Fort Beaufort, Madala, King Williams Town, Bisho, Mdantsane, East London and return along the same route.

S61 - KHAYELITSHA - TSOLO - From Khayelitsha, left into Lansdowne Road, left into Mew Way, left onto N2 off-ramp to the R300, onto N1 to Beaufort West into Donkin Street, right into Voortrekker Road into R61 to Aberdeen, left onto R57 to Graaf Reinet left onto N10 to Middelburg, left onto R58 to Steynburg, Molteno, Dordrecht, Elliot, Indwe, Maclear, Tsolo and return along the same route.

S74 - KHAYELITSHA - TELLE BRIDGE - From Khayelitsha, left into Lansdowne Road, left into Mew Way, left onto N2 off-ramp to the R300, onto the N1 proceed along the N1 to Beaufort West, Three Sisters, Richmond, Hanover, Colesburg, Venterstad, Burgersdorp, Aliwal North, Lady Grey, right onto R393 to Sterkspruit, Palmiet at Telle Bridge and return.

S75 - KHAYELITSHA - UMTATA - FROM KHAYELITSHA, LEFT INTO LANSDOWNE ROAD, LEFT INTO MEW WAY, LEFT ONTO N2 OFF-RAMP TO THE R300, ONTO N1 TO BEAUFORT WEST INTO DONKIN STREET, RIGHT INTO VOORTREKKER ROAD INTO R61 ALONG R61 TO ABERDEEN, LEFT ONTO R57 TO GRAAF REINET THEN ALONG THE R61 TO QUEENSTOWN, COFIMVABA, ENGCOBO STRAIGHT TO UMTATA AND RETURN.

W24 - KHAYELITSHA - UMTATA - From Khayelitsha Site C Long Distance Minibus Taxi Rank, situated off Solomon Tshuku Avenue, left into Solomon Tshuku, left into Jephta K Mosemela Road, left onto Mew Way, left onto N2 off-ramp onto the N2, proceed straight along the N2, right onto R300 off-ramp straight onto the R300, right onto N1 off-ramp, proceed straight onto the N1 Off-ramp, proceed straight onto the N1 towards Beaufort West, Aberdeen, Graaff-Reinet, Cradock, Sada, Queenstown, Cofimvaba, Engcobo to Umtata and return along the same route.

W25 - KHAYELITSHA - UMTATA - From Khayelitsha Site C Long Distance Minibus Taxi Rank, situated off Solomon Tshuku Avenue, left into Solomon Tshuku, left into Jephta K Masemola Road, left onto Mew Way, left onto N2 Off-Ramp onto the N2, proceed straight along the N2, right onto R300 off-ramp straight onto the R300, right onto N1 off-ramp, proceed straight onto the N1 towards Beaufort West, Aberdeen, Graaff-Reinet, Cradock, Sada, Queenstown, Cofimvaba, Tsomo, Butterworth, Idutywa, Centane, Willowvale to Umtata and return along the same route.

App. No:	2020-01-1117	Арр. Туре:	Apply for a New Operating Licence
Applicant:	CHOSI, NM	Seating Capacity:	15
ld No:	6506205824089	Address:	8570 Thukeni Street, Ext 6, Mfuleni, 7100
Liconce No.			

# Licence No:

# Local Minibus Taxi

611 - KHAYELITSHA - SOMERSET WEST - From The Taxi Rank in Khayelitsha, left into Baden Powell Drive, along Baden Powell Drive, right onto N2, along N2, left into Victoria Road Somerset West, right into Andries Pretoruis Street to Taxi Rank at O K Bazaars in Somerset West and return along the same route subject to the following conditions: no passengers are loaded at Somerset West and that no ranking takes place in Somerset West.

D98 - KHAYELITSHA - GRABOUW - From Taxi Rank in Site C Khayelitsha, into Hoza Street, left into Lansdowne Road Ext, left into Baden Powell Drive, right onto N2, along N2, left into Ou Kaapse Road Grabouw, into Main Road to Taxi Rank at the Plain Grabouw and return along the same route subject to the condition that no passengers are picked up after leaving Khayelitsh on the forward journey and on the return journey no passengers are dropped off before reaching Khayelitsha.

E77 - KHAYELITSHA - KAYAMANDI - From Taxi Rank in Khayelitsha, right into Hoza Road, left into Lansdowne Road, left into Mew Way, right onto N2, left into R310 (Baden Powell Drive), right into M12, left into Adam Tas Road, left into Bird Road (R304), left into Masithandane Road to Taxi Rank in Kayamandi and return along the same route.

E78 - KHAYELITSHA - MBEKWENI - From Taxi Rank in Khayelitsha, right into Hoza Road, left into Lansdowne Road, left into Mew Way, right onto N2, left into R310 (Baden Powell Drive), right into M12, left into Adam Tas Road, left into Bird Road (R304), left into Masithandane Road, back left into Bird Road (R304), along R304, left onto N1, along N1, left into Jan Van Riebeeck Drive (R301), left into Oosbosch Street, right into Drommedaris Street, into Madikane Street, left into Sun Street to Taxi Rank in Mbekweni and return along the same route.

E79 - KUWAIT - HARARE - From Taxi Rank in Site C Kuwait, left into Solomon Tshuku Street, left into Maphongwana Ave, right into Lansdowne Road, into Luzuko and Driftsand, into Old Faure Road, back into Lansdowne Road, right into Mew Way, left into Pama Road, right into Kusana Road, right into Makabeni Road, left into Spine Road, left into Ntlazane Road, right into Steve Biko Road, left into Bukwayo Road, right into Ncumo Road, right into Funza Street, into Kuyasa, into Walter Sisulu Road, into Makaya Oscar Mpetha, into Tambo Road, into Batandwa Ndondo Road to Harare and return along the same route.

E80 - KUWAIT - MAKAZA - From Taxi Rank in Site C Kuwait, left into Solomon Tshuku Street, left into Maphongwana Ave, right into Lansdowne Road, into Luzuko and Driftsand, into Old Faure Road, back into Lansdowne Road, right into Mew Way, left into Pama Road, right into Kusana Road, right into Makabeni Road, left into Spine Road, into Lwandle Drive, into Albertina Sisulu, into Mongezi Road, into Lawulo, right into Lansdowne Road, right into Lindela Road to Makaza and return along the same route.

E81 - KUWAIT - MACASSAR - From Taxi Rank in Site C Kuwait, right into Solomon Tshuku Street, left into Lansdowne Road, right into Mew Way, left into Pama Road, left into Bonga Drive (M45), into Sulani Drive, into Nyathi Ave, into Lansdowne Road, right into Fukutha Road, into Cekecha Road to Macassar and return along the same route.

H87 - KHAYELITSHA - MBEKWENI VIA KAYAMANDI - From Khayelitsha taxi rank turn right into Hoza Road, left into Lansdowne Road, left into Mew Way, right into N2, left into R310 Baden Powell Drive, right into M12, left into Adam Tas Road, left into Bird Road R304, left into Matsithandane Road to Kayamandi taxi rankproceed to Paarl, , through to Kayamandi turn back left into Bird Road, R304, left tinto N1, left tinto Jan Van Riebeeck Drive, R301, left into Oosbosch Street, right into Drommedaris Street joining Madikane Street, left into Sun Street to Mbekweni taxi rank and return via the same route subject to the conditions: (a) that no passengers to embark in the Stellenbosch areas. (b) not more thatn five (5) vehicles per day on this route. (c) this authority is only valid on Saturdays and Sundays.

171 - KHAYELITSHA - GRABOUW - From Vuyani taxi rank, turn right into Spine Road, turn right into N2, turn left into South Rock View which becomes the Main Road, turn left into Grabouw taxi rank and return via the same route.

P26 - KHAYELITSHA - STELLENBOSCH - FROM KHAYELITSHA TAXI RANK INTO BADEN POWEL DRIVE ALONG BADEN POWELL DRIVE RIGHT ONTO ANNADALE ROAD LEFT ONTO BOULEVARD ROAD R44 ALONG BOULEVARD R44 RIGHT INTO DORP STREET ALONG DORP STREET TO TAXI RANK IN STELLENBOSCH AND RETURN ALONG THE SAME ROUTE.

P27 - KHAYELITSHA - STELLENBOSCH - FROM KHAYELITSHA TAXI RANK LEFT INTO BADEN POWELL DRIVE ALONG BADEN POWELL RIGHT INTO ADAMS TAS ROAD ALONG ADAM TAS ROAD RIGHT INTO DORP STREET TO TAXI RANK IN STELLENBOSCH AND RETURN ALONG THE SAME ROUTE.

P51 - BELLVILLE - LANGA - FROM BELLVILLE TAXI RANK, CHARL MALAN STREET, LEFT VOORTREKKER ROAD, LEFT VANGUARD DRIVE, RIGHT TO LANGA TAXI RANK AND RETURN ALONG THE SAME ROUTE.

R96 - KHAYELITSHA - SOMERSET WEST VIA SOMERSET MALL - FROM KHAYELITSHA MINIBUS TAXI RANK (MAKHAZA) SITUATED ON TH C/O LANSDOWNE ROAD AND TUTU AVENUEM LEFT INTO LANSDOWNE ROAD, LEFT INTO BADEN POWELL ROAD, PROCEED ALONG BADEN POWELL ROAD, RIGHT ONTO THE N2 PROCEED STRAIGHT ALONG THE N2 THEN TURN LEFT ONTO R44 (BROADWAY ROAD) OFF-RAMP RIGHT INTO BROADWAY ROAD, LEFT INTO SOMERSET MALL (DROP OFF ONLY) PROCEED INTO DE BEERS AVENUE, OVER DE BEERS AVENUE STRAIGHT INTO LINK ROAD, RIGHT INTO VICTORIA ROAD PROCEED STRAIGHT ALONG VICTORIA ROAD, RIGHT INTO REITZ STREET, LEFT INTO CHURCH STREET TO SOMERSET WEST PUBLIC TRANSPORT INTERCHANGE (DROP OFF ONLY). SUBJECT TO THE CONDITION THAT NO LOADI OR RANKING TAKES PLACE IN SOMERSET WEST AREA.

S18 - KHAYELITSHA - STELLENBOSCH - From Khayelitsha taxi rank left to Baden Powell Drive, right to Adam Tas road, right to Merriman Street, right to Bird Street into Meul Street, left to Piet Retief Street, right into Vrede Street and left into Koch Street into Van Reed Street, left into R44 and right into Annandale joining Baden Powell Drive then return to Khayelitsha.

## Long Distance (Unscheduled)

536 - KHAYELITSHA - UMTATA - From the Trek Garage in Lansdowne Road Khayelitsha, left into Mew Way, left onto N2, left onto R300, onto N1, along N1 until Beaufort West, right into R61, along R61 until Umtata, R61 becomes Main Road Umtata to Taxi Rank in Main Road Umtata and return along the same route.

537 - KHAYELITSHA - EAST LONDON - From the Trek Garage in Lansdowne Road Khayelitsha, left into Mew Way, left onto N2, left onto R300, onto N1, along N1 until Beaufort West, right into R61, along R61 towards Graaff Reinette, turn right to Port Elizabeth, through Jansenville, Somerset East, Adelaide, Fort Beaufort, Madala, Alice, King Williams Town to East London and return along the same route.

C38 - KHAYELITSHA - QUEENSTOWN - From the Taxi Rank at the Trek Garage in Lansdowne Road Khayelitsha, left into Mew Way, left onto R300, onto N1, along N1 to Beaufort West, into Donkin Street, right into Voortrekker Street, into R61, along R61 to Aberdeen, left onto R57 to Graaff Reinet, then along the R61 to Queenstown, right into Robertson Road, right into Calderwood Street to Taxi Rank in Calderwood Street Queenstown and return along the same route.

E20 - KHAYELITSHA - TSOLO - From Taxi Rank at The Trek Garage Khayelitsha, into Lansdowne Road, left into Mew Way, left onto N2, along N2, left onto R300 towards N1, onto N1, along N1 to Richmond, right onto R398, along R398 to Middelburg, onto R56, along R56 to Indwe, right onto R396, along R396 to Taxi Rank at Tsolo and return along the same route.

E8 - KHAYELITSHA - EAST LONDON - From Taxi Rank at The Trek Garage in Khayelitsha, into Lansdowne Road, left into Mew Way, right onto N2, along N2 to Port Elizabeth, into R72, along R72 to Taxi Rank in East London and return along the same route.

E9 - KHAYELITSHA - EAST LONDON - From Taxi Rank at The Trek Garage in Khayelitsha, into Lansdowne Road, left into Mew Way, right onto N2, along N2 to King Williamstown, along N2 to the Amalinda off-ramp inEast London, proceed along the off-ramp to the Stop Street, turn right into Voortrekker Road and proceed along Voortrekker Road which becomes Amalinda Main Road to the Frere Hospital, turn right into Lennox Road and proceed to the 4 Way stop at the Oriental Plaza, proceed along Milner Road to the Stop Street, turn right into St. John's Road to the robot, then turn left into Nort West Express Way, proceed along North West Express Way which becomes Buffalo Street, turn into East London taxi City rank and return along the same route.

E97 - KHAYELITSHA - MDANTSANE - From Taxi Rank at The Trek Garage in Khayelitsha, into Lansdowne Road, left into Mew Way, right onto N2, along N2 to Port Elizabeth, into R72, along R72 to Taxi Rank in Mdantsane and return along the same route subject to the condition that on the forward journey no passengers are picked -up after leaving Khayelitsha and on the return journey no passengers are dropped-off before reaching Khayelitsha.

E98 - KHAYELITSHA - UMTATA - From the Taxi Rank at the Trek Garage in Lansdowne Road Khayelitsha, left into Mew Way, left onto R300, onto N1, along N1 to Beaufort West, into Donkin Street, right into Voortrekker Street, into R61, along R61 to Aberdeen, left onto R57 to Graaff Reinet, then along the R61 to Queenstown, right into Robertson Road, right into Calderwood Street to Taxi Rank in Calderwood Street Queenstown, into R61 to Taxi Rank in Umtata and return along the same route.

E99 - KHAYELITSHA - MDANTSANE - From the Trek Garage in Lansdowne Road Khayelitsha, left into Mew Way, left onto N2, left onto R300, onto N1, along N1 to Beaufort West, right into R61, along R61 towards Graaff Reinette, turn right to Port Elizabeth, through Jansenville, Somerset East, Adelaide, Fort Beaufort, Madala, Alice, King Williams Town to Mdantsane and return along the same route subject to the condition that on the forward journey no passengers are picked -up after leaving Khayelitsha and on the return journey no passengers are dropped-off before reaching Khayelitsha.

F44 - KHAYELITSHA - IDUTYWA - From Taxi Rank at Trek Garage in Lansdowne Road Khayelitsha, left into Mew Way, left onto N2, along N2 to R300, onto R300 to N1, onto N1 to Worcester, right onto R60 through Robertson and Ashton, right to Swellendam, left onto N2, along N2 to Colchester, right into R72 to East London, left onto N2 to Idutywa and return along the same route.

F55 - KHAYELITSHA - KING WILLIAMSTOWN - From Taxi Rank at The Trek Garage in Khayelitsha, into Lansdowne Road, left into Mew Way, right onto N2, along N2 to King Williamstown and return along the same route.

F61 - KHAYELITSHA - TELLE BRIDGE - From Taxi Rank at Trek Garage in Lansdowne Road Khayelitsha, left into Mew Way, left onto N2, along N2 to R300, onto R300 to N1, onto N1 to to Colesberg, right onto R58 to Lady Grey, right onto R393 to Sterkspruit onto Palmiet at Telle Bridge and return along the same route.

L79 - KHAYELITSHA - LADY FRERE - From taxi rank at the Trek Garage in Lansdowne Road, Khayelitsha, left into Mew Way, left onto R300, onto N1 along N1 to Beaufort West into Donkin Street, right into Voortrekker Street, into R61, along R61 to Aberdeen, left onto R57 to Graaf Reinet, then along the R61 to queenstown straight to Lady Frere and return.

L80 - KHAYELITSHA - WILLOWVALE - FROM TAXI RANK AT THE TREK GARAGE IN LANSDOWNE ROAD KHAYELITSHA, LEFT INTO MEW WAY, LEFT ONTO R300, ONTO N1 ALONG N1 TO BEAUFORT WEST, INTO DONKIN STREET, RIGHT INTO VOORTREKKER STREET, INTO R61, ALONG R61 TO ABERDEEN, LEFT ONTO R57 TO GRAAFF REINET, THEN ALONG THE R61 TO QUEENSTOWN, COFIMVABA, TSOMO, NGQAMAKHWE, BUTTERWORTH, IDUTYWA STRAIGHT TO WILLOWVALE AND RETURN.

M38 - KHAYELITSHA - UMTATA - FROM KHAYELITSHA TO UMTATA VIA PAARL, WORCESTER, TOUWSRIVER, LEEU GAMKA, BEAUFORT WEST, ABERDEEN, GRAAFF REINET, CRADOCK, TARKASTAD, QUEENSTOWN AND RETURN SUBJECT TO THE CONDITION THAT NO PERSONS MAY BE PICKED UP ON THE FORWARD JOURNEY AFTER LEAVING KHAYELITSHA AND ON THE RETURN JOURNEY NO PASSENGERS MAY BE PICKED UP AFTER LEAVING UMTATA AND NOT BE SET DOWN BEFORE REACHING KHAYELITSHA.

M39 - KHAYELITSHA - EAST LONDON - FROM KHAYELITSHA VIA SOMERSET WEST, SWELLENDAM, RIVERSDALE, GEORGE, KNYSNA, HUMANSDORP, PORT ELIZABETH, GRAHAMSTOWN, PEDDIE, KING WILLIAMS TOWN TO EAST LONDON AND RETURN SUBJECT TO THE CONDITION THAT NO PERSONS MAY BE PICKED UP ON THE FORWARD JOURNEY AFTER LEAVING KHAYELITSHA AND ON THE RETURN JOURNEY NO PERSONS TO BE PICKED UP AFTER LEAVING EAST LONDON AND NOT SET DOWN BEFORE REACHING KHAYELITSHA.

M40 - KHAYELITSHA - ST MARKS - FROM KHAYELITSHA VIA PAARL, WORCESTER, TOUWSRIVER, LEEU GAMKA, BEAUFORT WEST, ABERDEEN, GRAAFF REINET, CRADOCK, TARKASTAD, QUEENSTOWN TO ST MARKS AND RETURN SUBJECT TO THE CONDITION THAT NO PERSONS MAY BE PICKED UP ON THE FORWARD JOURNEY AFTER LEAVING KHAYELITSHA AND ON THE RETURN JOURNEY NO PERSONS MAY BE SET DOWN BEFORE REACHING KHAYELITSHA.

M41 - KHAYELITSHA - EAST LONDON - FROM KHAYELITSHA VIA PAARL, WORCESTER, TOUWSRIVER, LAINGSBURG, LEEU GAMKA, BEAUFORT WEST, ABERDEEN, PEARSTON, SOMERSET EAST, COOKHOUSE, ADELAIDE, FORT BEAUFORT TO MDALA AND FROM TANDALA TO EAST LONDON VIA KING WILLIAMS TOWN AND RETURN SUBJECT TO THE CONDITION THAT NO PERSONS MAY BE PICKED UP ON THE FORWARD JOURNEY AFTER LEAVING KHAYELITSHA AND ON THE RETURN JOURNEY NO PERSONS MAY BE SET DOWN BEFORE REACHING KHAYELITSHA.

M44 - KHAYELITSHA - MATATIELE - FROM THE TAXI RANK AT THE TREK GARAGE IN LANSDOWNE ROAD KHAYELITSHA, LEFT INTO MEW WAY, LEFT ONTO R300, ONTO N1 ALONG N1 TO BEAUFORT WEST, INTO DONKIN STREET, RIGHT INTO VOORTREKKER STREET, INTO R61 TO ABERDEEN, LEFT ONTO R57 TO GRAAF REINETT, LEFT ONTO N10 TO MIDDELBURG, LEFT ONTO R58 TO STEYNSBURG, MOLTENO, DORDRECHT, ELLIOT, INDWE, MACLEAR, MOUNT FLETCHER STRAIGHT TO MATATIELE AND RETURN THE SAME ROUTE.

M51 - KHAYELITSHA - MATATIELE - FROM TAXI RANK AT THE TREK GARAGE IN LANSDOWNE ROAD KHAYELITSHA, LEFT INTO MEW-WAY, LEFT ONTO R300, ONTO N1 ALONF N1 TO BEAUFORT WEST, INTO DONKIN STREET, RIGHT INTO VOORTREKKER STREET, INTO R61 TO ABERDEEN, LEFT ONTO R57 TO GRAAF REINET, LEFT ONTO N10 TO MIDDELBURG, LEFT ONTO R58 TO STEYNSBURG, MOLTENO, DORDRECHT, ELLIOT, INDWE, MACLAER, MOUNT FLETCHER STRAIGHT TO MATATIELE AND RETURN THE SAME ROUTE.

N89 - KHAYELITSHA - CALA - FROM TAXI RANK AT THE TREK GARAGE IN LANSDOWNE ROAD KHAYELITSHA LEFT INTO MEW WAY ONTO R300, ONTO N1 ALONG N1 VIA BEAUFORT WEST INTO DONKIN STREET, RIGHT INTO VOORTREKKER ROAD STREET, INTO R61 ALONG R61 VIA ABERDEEN LEFT ONTO R57 VIA GRAAF REINET, LEFT ONTO N10 VIA MIDDLEBURG, LEFT ONTO R58 VIA STEYNSBURG, MOLTENO, DORDRECHT, ELLIOT, INDWE TO CALA AND RETURN ALONG THE SAME ROUTE.

060 - KHAYELITSHA - MDANTSANE - FROM KHAYELITSHA LEFT INTO MEW WAY, LEFT ONTO R300, RIGHT ONTO N1 ALONG N1 TO BEAUFORT WEST RIGHT ONTO R61 TO ABERDEEN, RIGHT ONTO R63 TO KEISKAMMAHOEK, PROCEED ALONG R352 TO TANDALA, LEFT ONTO N2 TO KING WILLIAMS TOWN, RIGHT INTO WELLINGTON STREET TO TAXI RANK IN KING WILLIAMS TOWN, MDANTSANE AND RETURN THE SAME ROUTE.

O61 - KHAYELITSHA - MDANTSANE - FROM KHAYELITSHA LEFT INTO MEW WAY, RIGHT ONTO N2, PAST SOMERSET WEST, GRABOUW, CALEDON, SWELLENDAM, RIVERSDALE, GEORGE, KNYSNA, HUMANSDORP, PORT ELIZABETH, GRAHAMSTOWN TO FISH RIVER NEAR PEDDIE AND RAY, TO KING WILLIAMS TOWN MDANTSANE AND RETURN THE SAME ROUTE.

O62 - KHAYELITSHA - UMATA - FROM KHAYELITSHA LEFT ONTO R300, ONTO N1 ALONG N1 TO BEAUFORT WEST, RIGHT INTO R61 TOWARDS GRAAFF REINET, PEARSTON THROUGH JANSENVILLE, SOMERSET EAST, ADELAIDE, FORT BEAUFORT, MADALA, ALICE, KING WILLIAMSTOWN, BISHO, KOMGA, BUTTERWORTH, IDUTYWA, UMTATA AND RETURN THE SAME ROUTE.

O63 - KHAYELISTHA - QUEENSTOWN - FROM KHAYELITSHA LEFT ONTO R300 ONTO N1, ALONG N1 TO BEAUFORT WEST, RIGHT INTO R61 TOWARDS GRAAFF REINET, PEARSTON, THROUGH JANSENVILLE, SOMERSET EAST, ADELAIDE, FORT BEAUFORT, TURN LEFT SEYMOUR, SADA, WHITTLESEA, CATHCART, QUEENSTOWN AND RETURN THE SAME ROUTE.

O64 - KHAYELITSHA - EAST LONDON - FROM KHAYELITSHA LEFT INTO MEW WAY, RIGHT ONTO N2, PAST SOMERSET WEST, GRABOUW, CALEDON, SWELLENDAM, RIVERSDALE, GEORGE, KNYSNA, HUMANSDORP, PORT ELIZABETH, GRAHAMSTOWN, FORT BEAUFORT, ALICE, KING WILLIAMS TOWN, MDANTSANE TO EAST LONDON AND RETURN THE SAME ROUTE.

P74 - KHAYELITSHA - EAST LONDON - FROM KHAYELITSHA LEFT INTO MEW WAY RIGHT ONTO N2, PAST SOMERSET WEST, GRABOUW, CALEDON, SWELLENDAM, RIVERDALE, GEORGE, KNYSNA, HUMANSDORP, PORT ELIZABETH, GRAHAMSTOWN, FORT BEAUFORT, ALICE, KING WILLIAMS TOWN, MDANTSANE TO EAST LONDON AND RETURN THE SAME ROUTE.

R28 - KHAYELITSHA - TSOLO - FROM KHAYELITSHA, LEFT INTO LANSDOWNE ROAD, LEFT INTO MEW WAY, LEFT ONTO N2 OFF - RAMP TO THE R300, ONTO N1 TO BEAUFORT WEST INTO DONKIN STREET, RIGHT INTO VOORTREKKER INTO R61 TO ABERDEEN, LEFT ONTO R57 TO GRAAF REINET LEFT ONTO N10 TO MIDDELBURG, LEFT ONTO R58 TO STEYNBURG, MOLTENO, DORDRECHT, ELLIOT, MACLEAR, TSOLO AND RETURN ALONG THE SAME ROUTE.

R29 - KHAYELITSHA - EAST LONDON - FROM KHAYELITSHA, LEFT INTO LANSDOWNE ROAD, LEFT INTO MEW WAY, RIGHT ONTO N2 PROCEED ALONG THE N2 PAST SOMERSET WEST, GRABOUW, CALEDON, SWELLENDAM, RIVERSDAL, GEORGE, KNYSNA, HUMANSDORP, PORT ELIZABETH, GRAHAMSTOWN, FORT BEAUFORT, ALICE, KING WILLIAMS TOWN, MDANTSANE, EAST LONDON AND RETURN ALONG THE SAME ROUTE.

R30 - KHAYELITSHA - UMTATA - FROM KHAYELITSHA LEFT INTO LANSDOWNE ROAD, LEFT INTO MEW WAY, LEFT ONTO N2 OFF - RAMP TO THE R300 ONTO N1 TO BEAUFORT WEST RIGHT ONTO R61 TOWARDS GRAAF REINET, PEARSTON THROUGH JANSENSVILLE, SOMERSET EAST, ADELAIDE, ALICE, FORT BEAUFORT, MADALA, KING WILLIAMS TOWN, BISHO, MDANTSANE, EAST LONDON AND RETURN ALONG THE SAME ROUTE.

S37 - KHAYELITSHA - EAST LONDON - FROM KHAYELITSHA, LEFT INTO LANSDOWNE ROAD, LEFT INTO MEW WAY, LEFT ONTO N2 OFF-RAMP TO THE R300, ONTO THE N1 PROCEED ALONG THE N1 TO BEAUFORT WEST, RIGHT INTO R61 TOWARDS GRAAF REINET, PEARSTON THROUGH JANSENVILLE, SOMERSET EAST, ADELAIDE, ALICE, FORT BEAUFORT, MADALA, KING WILLIAMS TOWN, BISHO, MDANTSANE, EAST LONDON AND RETURN ALONG THE SAME ROUTE.

S38 - KHAYELITSHA - TELLE BRIDGE - FROM KHAYELITSHA, LEFT INTO LANSDOWNE ROAD, LEFT INTO MEW WAY, LEFT ONTO N2 OFF-RAMP TO THE R300, ONTO THE N1 PROCEED ALONG THE N1 TO BEAUFORT WEST, THREE SISTERS, RICHMOND, HANOVER, COLESBURG, VENTERSTAD, BURGERSDORP, ALIWAL NORTH, LADY GREY RIGHT ONTO R393 TO STERKSPRUIT, PALMIET AT TELLE BRIDGE AND RETURN.

S39 - KHAYELITSHA - UMTATA - FROM KHAYELITSHA, LEFT INTO LANSDOWNE ROAD, LEFT INTO MEW WAY, LEFT ONTO N2 OFF-RAMP TO THE R300, ONTO N1 TO BEAUFORT WEST INTO DONKIN STREET, RIGHT INTO VOORTREKKER ROAD INTO R61 ALONG R61 TO ABERDEEN, LEFT ONTO R57 TO GRAAF REINET THEN ALONG THE R61 TO QUEENSTOWN, COFIMVABA, ENGCOBO STRAIGHT TO UMTATA AND RETURN.

S52 - KHAYELITSHA - EAST LONDON - From Khayelitsha , left into Lansdowne Road, left into Mew Way, left onto N2 off-ramp to the R300, onto the N1 procered along the N1 to Beayfort West, right into R61 towards Graaf Reinet, Pearston through Jansenville, Somerset East, Adelaide, Alice, Fort Beaufort, Madala, King Williams Town, Bisho, Mdantsane, East London and return along the same route.

S61 - KHAYELITSHA - TSOLO - From Khayelitsha, left into Lansdowne Road, left into Mew Way, left onto N2 off-ramp to the R300, onto N1 to Beaufort West into Donkin Street, right into Voortrekker Road into R61 to Aberdeen, left onto R57 to Graaf Reinet left onto N10 to Middelburg, left onto R58 to Steynburg, Molteno, Dordrecht, Elliot, Indwe, Maclear, Tsolo and return along the same route.

S74 - KHAYELITSHA - TELLE BRIDGE - From Khayelitsha, left into Lansdowne Road, left into Mew Way, left onto N2 off-ramp to the R300, onto the N1 proceed along the N1 to Beaufort West, Three Sisters, Richmond, Hanover, Colesburg, Venterstad, Burgersdorp, Aliwal North, Lady Grey, right onto R393 to Sterkspruit, Palmiet at Telle Bridge and return.

S75 - KHAYELITSHA - UMTATA - FROM KHAYELITSHA, LEFT INTO LANSDOWNE ROAD, LEFT INTO MEW WAY, LEFT ONTO N2 OFF-RAMP TO THE R300, ONTO N1 TO BEAUFORT WEST INTO DONKIN STREET, RIGHT INTO VOORTREKKER ROAD INTO R61 ALONG R61 TO ABERDEEN, LEFT ONTO R57 TO GRAAF REINET THEN ALONG THE R61 TO QUEENSTOWN, COFIMVABA, ENGCOBO STRAIGHT TO UMTATA AND RETURN.

W24 - KHAYELITSHA - UMTATA - From Khayelitsha Site C Long Distance Minibus Taxi Rank, situated off Solomon Tshuku Avenue, left into Solomon Tshuku, left into Jephta K Mosemela Road, left onto Mew Way, left onto N2 off-ramp onto the N2, proceed straight along the N2, right onto R300 off-ramp straight onto the R300, right onto N1 off-ramp, proceed straight onto the N1 Off-ramp, proceed straight onto the N1 towards Beaufort West, Aberdeen, Graaff-Reinet, Cradock, Sada, Queenstown, Cofimvaba, Engcobo to Umtata and return along the same route.

W25 - KHAYELITSHA - UMTATA - From Khayelitsha Site C Long Distance Minibus Taxi Rank, situated off Solomon Tshuku Avenue, left into Solomon Tshuku, left into Jephta K Masemola Road, left onto Mew Way, left onto N2 Off-Ramp onto the N2, proceed straight along the N2, right onto R300 off-ramp straight onto the R300, right onto N1 off-ramp, proceed straight onto the N1 towards Beaufort West, Aberdeen, Graaff-Reinet, Cradock, Sada, Queenstown, Cofimvaba, Tsomo, Butterworth, Idutywa, Centane, Willowvale to Umtata and return along the same route.

App. No:	2020-01-1118	App. Type:	Apply for a New Operating Licence
Applicant:	Athenkosi Bucwa	Seating Capacity:	7
ld No:	8806106488085	Address:	10 Dorset Street Woodstock, 7915

## Licence No:

## Charter

From holders place of business at 10 Dorset Street Woodstock to points within The Republic of South Africa and return.

App. No: Applicant:	2020-01-1119 PHINDANI.	App. Type: Seating Capacity:	Apply for a New Operating Licence
Applicant.	KHWANDU SIPHO	Seating Capacity.	15
ld No:	6706106073089	Address:	5494, SITE B, KHAYELITSHA, 7784
Licence No:			

## Local Minibus Taxi

611 - KHAYELITSHA - SOMERSET WEST - From The Taxi Rank in Khayelitsha, left into Baden Powell Drive, along Baden Powell Drive, right onto N2, along N2, left into Victoria Road Somerset West, right into Andries Pretoruis Street to Taxi Rank at O K Bazaars in Somerset West and return along the same route subject to the following conditions: no passengers are loaded at Somerset West and that no ranking takes place in Somerset West.

D98 - KHAYELITSHA - GRABOUW - From Taxi Rank in Site C Khayelitsha, into Hoza Street, left into Lansdowne Road Ext, left into Baden Powell Drive, right onto N2, along N2, left into Ou Kaapse Road Grabouw, into Main Road to Taxi Rank at the Plain Grabouw and return along the same route subject to the condition that no passengers are picked up after leaving Khayelitsh on the forward journey and on the return journey no passengers are dropped off before reaching Khayelitsha.

E77 - KHAYELITSHA - KAYAMANDI - From Taxi Rank in Khayelitsha, right into Hoza Road, left into Lansdowne Road, left into Mew Way, right onto N2, left into R310 (Baden Powell Drive), right into M12, left into Adam Tas Road, left into Bird Road (R304), left into Masithandane Road to Taxi Rank in Kayamandi and return along the same route.

E78 - KHAYELITSHA - MBEKWENI - From Taxi Rank in Khayelitsha, right into Hoza Road, left into Lansdowne Road, left into Mew Way, right onto N2, left into R310 (Baden Powell Drive), right into M12, left into Adam Tas Road, left into Bird Road (R304), left into Masithandane Road, back left into Bird Road (R304), along R304, left onto N1, along N1, left into Jan Van Riebeeck Drive (R301), left into Oosbosch Street, right into Drommedaris Street, into Madikane Street, left into Sun Street to Taxi Rank in Mbekweni and return along the same route.

E79 - KUWAIT - HARARE - From Taxi Rank in Site C Kuwait, left into Solomon Tshuku Street, left into Maphongwana Ave, right into Lansdowne Road, into Luzuko and Driftsand, into Old Faure Road, back into Lansdowne Road, right into Mew Way, left into Pama Road, right into Kusana Road, right into Makabeni Road, left into Spine Road, left into Ntlazane Road, right into Steve Biko Road, left into Bukwayo Road, right into Ncumo Road, right into Funza Street, into Kuyasa, into Walter Sisulu Road, into Makaya Oscar Mpetha, into Tambo Road, into Batandwa Ndondo Road to Harare and return along the same route.

E80 - KUWAIT - MAKAZA - From Taxi Rank in Site C Kuwait, left into Solomon Tshuku Street, left into Maphongwana Ave, right into Lansdowne Road, into Luzuko and Driftsand, into Old Faure Road, back into Lansdowne Road, right into Mew Way, left into Pama Road, right into Kusana Road, right into Makabeni Road, left into Spine Road, into Lwandle Drive, into Albertina Sisulu, into Mongezi Road, into Lawulo, right into Lansdowne Road, right into Lindela Road to Makaza and return along the same route.

E81 - KUWAIT - MACASSAR - From Taxi Rank in Site C Kuwait, right into Solomon Tshuku Street, left into Lansdowne Road, right into Mew Way, left into Pama Road, left into Bonga Drive (M45), into Sulani Drive, into Nyathi Ave, into Lansdowne Road, right into Fukutha Road, into Cekecha Road to Macassar and return along the same route.

H87 - KHAYELITSHA - MBEKWENI VIA KAYAMANDI - From Khayelitsha taxi rank turn right into Hoza Road, left into Lansdowne Road, left into Mew Way, right into N2, left into R310 Baden Powell Drive, right into M12, left into Adam Tas Road, left into Bird Road R304, left into Matsithandane Road to Kayamandi taxi rankproceed to Paarl, , through to Kayamandi turn back left into Bird Road, R304, left tinto N1, left tinto Jan Van Riebeeck Drive, R301, left into Oosbosch Street, right into Drommedaris Street joining Madikane Street, left into Sun Street to Mbekweni taxi rank and return via the same route subject to the conditions: (a) that no passengers to embark in the Stellenbosch areas. (b) not more thatn five (5) vehicles per day on this route. (c) this authority is only valid on Saturdays and Sundays.

I71 - KHAYELITSHA - GRABOUW - From Vuyani taxi rank, turn right into Spine Road, turn right into N2, turn left into South Rock View which becomes the Main Road, turn left into Grabouw taxi rank and return via the same route.

P26 - KHAYELITSHA - STELLENBOSCH - FROM KHAYELITSHA TAXI RANK INTO BADEN POWEL DRIVE ALONG BADEN POWELL DRIVE RIGHT ONTO ANNADALE ROAD LEFT ONTO BOULEVARD ROAD R44 ALONG BOULEVARD R44 RIGHT INTO DORP STREET ALONG DORP STREET TO TAXI RANK IN STELLENBOSCH AND RETURN ALONG THE SAME ROUTE.

P27 - KHAYELITSHA - STELLENBOSCH - FROM KHAYELITSHA TAXI RANK LEFT INTO BADEN POWELL DRIVE ALONG BADEN POWELL RIGHT INTO ADAMS TAS ROAD ALONG ADAM TAS ROAD RIGHT INTO DORP STREET TO TAXI RANK IN STELLENBOSCH AND RETURN ALONG THE SAME ROUTE.

P51 - BELLVILLE - LANGA - FROM BELLVILLE TAXI RANK, CHARL MALAN STREET, LEFT VOORTREKKER ROAD, LEFT VANGUARD DRIVE, RIGHT TO LANGA TAXI RANK AND RETURN ALONG THE SAME ROUTE.

R96 - KHAYELITSHA - SOMERSET WEST VIA SOMERSET MALL - FROM KHAYELITSHA MINIBUS TAXI RANK (MAKHAZA) SITUATED ON TH C/O LANSDOWNE ROAD AND TUTU AVENUEM LEFT INTO LANSDOWNE ROAD, LEFT INTO BADEN POWELL ROAD, PROCEED ALONG BADEN POWELL ROAD, RIGHT ONTO THE N2 PROCEED STRAIGHT ALONG THE N2 THEN TURN LEFT ONTO R44 (BROADWAY ROAD) OFF-RAMP RIGHT INTO BROADWAY ROAD, LEFT INTO SOMERSET MALL (DROP OFF ONLY) PROCEED INTO DE BEERS AVENUE, OVER DE BEERS AVENUE STRAIGHT INTO LINK ROAD, RIGHT INTO VICTORIA ROAD PROCEED STRAIGHT ALONG VICTORIA ROAD, RIGHT INTO REITZ STREET, LEFT INTO CHURCH STREET TO SOMERSET WEST PUBLIC TRANSPORT INTERCHANGE (DROP OFF ONLY). SUBJECT TO THE CONDITION THAT NO LOADI OR RANKING TAKES PLACE IN SOMERSET WEST AREA.

S18 - KHAYELITSHA - STELLENBOSCH - From Khayelitsha taxi rank left to Baden Powell Drive, right to Adam Tas road, right to Merriman Street, right to Bird Street into Meul Street, left to Piet Retief Street, right into Vrede Street and left into Koch Street into Van Reed Street, left into R44 and right into Annandale joining Baden Powell Drive then return to Khayelitsha.

#### Long Distance (Unscheduled)

536 - KHAYELITSHA - UMTATA - From the Trek Garage in Lansdowne Road Khayelitsha, left into Mew Way, left onto N2, left onto R300, onto N1, along N1 until Beaufort West, right into R61, along R61 until Umtata, R61 becomes Main Road Umtata to Taxi Rank in Main Road Umtata and return along the same route.

537 - KHAYELITSHA - EAST LONDON - From the Trek Garage in Lansdowne Road Khayelitsha, left into Mew Way, left onto N2, left onto R300, onto N1, along N1 until Beaufort West, right into R61, along R61 towards Graaff Reinette, turn right to Port Elizabeth, through Jansenville, Somerset East, Adelaide, Fort Beaufort, Madala, Alice, King Williams Town to East London and return along the same route.

C38 - KHAYELITSHA - QUEENSTOWN - From the Taxi Rank at the Trek Garage in Lansdowne Road Khayelitsha, left into Mew Way, left onto R300, onto N1, along N1 to Beaufort West, into Donkin Street, right into Voortrekker Street, into R61, along R61 to Aberdeen, left onto R57 to Graaff Reinet, then along the R61 to Queenstown, right into Robertson Road, right into Calderwood Street to Taxi Rank in Calderwood Street Queenstown and return along the same route.

E20 - KHAYELITSHA - TSOLO - From Taxi Rank at The Trek Garage Khayelitsha, into Lansdowne Road, left into Mew Way, left onto N2, along N2, left onto R300 towards N1, onto N1, along N1 to Richmond, right onto R398, along R398 to Middelburg, onto R56, along R56 to Indwe, right onto R396, along R396 to Taxi Rank at Tsolo and return along the same route.

E8 - KHAYELITSHA - EAST LONDON - From Taxi Rank at The Trek Garage in Khayelitsha, into Lansdowne Road, left into Mew Way, right onto N2, along N2 to Port Elizabeth, into R72, along R72 to Taxi Rank in East London and return along the same route.

E9 - KHAYELITSHA - EAST LONDON - From Taxi Rank at The Trek Garage in Khayelitsha, into Lansdowne Road, left into Mew Way, right onto N2, along N2 to King Williamstown, along N2 to the Amalinda off-ramp inEast London, proceed along the off-ramp to the Stop Street, turn right into Voortrekker Road and proceed along Voortrekker Road which becomes Amalinda Main Road to the Frere Hospital, turn right into Lennox Road and proceed to the 4 Way stop at the Oriental Plaza, proceed along Milner Road to the Stop Street, turn right into St. John's Road to the robot, then turn left into Nort West Express Way, proceed along North West Express Way which becomes Buffalo Street, turn into East London taxi City rank and return along the same route.

E97 - KHAYELITSHA - MDANTSANE - From Taxi Rank at The Trek Garage in Khayelitsha, into Lansdowne Road, left into Mew Way, right onto N2, along N2 to Port Elizabeth, into R72, along R72 to Taxi Rank in Mdantsane and return along the same route subject to the condition that on the forward journey no passengers are picked -up after leaving Khayelitsha and on the return journey no passengers are dropped-off before reaching Khayelitsha.

E98 - KHAYELITSHA - UMTATA - From the Taxi Rank at the Trek Garage in Lansdowne Road Khayelitsha, left into Mew Way, left onto R300, onto N1, along N1 to Beaufort West, into Donkin Street, right into Voortrekker Street, into R61, along R61 to Aberdeen, left onto R57 to Graaff Reinet, then along the R61 to Queenstown, right into Robertson Road, right into Calderwood Street to Taxi Rank in Calderwood Street Queenstown, into R61 to Taxi Rank in Umtata and return along the same route.

E99 - KHAYELITSHA - MDANTSANE - From the Trek Garage in Lansdowne Road Khayelitsha, left into Mew Way, left onto N2, left onto R300, onto N1, along N1 to Beaufort West, right into R61, along R61 towards Graaff Reinette, turn right to Port Elizabeth, through Jansenville, Somerset East, Adelaide, Fort Beaufort, Madala, Alice, King Williams Town to Mdantsane and return along the same route subject to the condition that on the forward journey no passengers are picked -up after leaving Khayelitsha and on the return journey no passengers are dropped-off before reaching Khayelitsha.

F44 - KHAYELITSHA - IDUTYWA - From Taxi Rank at Trek Garage in Lansdowne Road Khayelitsha, left into Mew Way, left onto N2, along N2 to R300, onto R300 to N1, onto N1 to Worcester, right onto R60 through Robertson and Ashton, right to Swellendam, left onto N2, along N2 to Colchester, right into R72 to East London, left onto N2 to Idutywa and return along the same route.

F55 - KHAYELITSHA - KING WILLIAMSTOWN - From Taxi Rank at The Trek Garage in Khayelitsha, into Lansdowne Road, left into Mew Way, right onto N2, along N2 to King Williamstown and return along the same route.

F61 - KHAYELITSHA - TELLE BRIDGE - From Taxi Rank at Trek Garage in Lansdowne Road Khayelitsha, left into Mew Way, left onto N2, along N2 to R300, onto R300 to N1, onto N1 to to Colesberg, right onto R58 to Lady Grey, right onto R393 to Sterkspruit onto Palmiet at Telle Bridge and return along the same route.

L79 - KHAYELITSHA - LADY FRERE - From taxi rank at the Trek Garage in Lansdowne Road, Khayelitsha, left into Mew Way, left onto R300, onto N1 along N1 to Beaufort West into Donkin Street, right into Voortrekker Street, into R61, along R61 to Aberdeen, left onto R57 to Graaf Reinet, then along the R61 to queenstown straight to Lady Frere and return.

L80 - KHAYELITSHA - WILLOWVALE - FROM TAXI RANK AT THE TREK GARAGE IN LANSDOWNE ROAD KHAYELITSHA, LEFT INTO MEW WAY, LEFT ONTO R300, ONTO N1 ALONG N1 TO BEAUFORT WEST, INTO DONKIN STREET, RIGHT INTO VOORTREKKER STREET, INTO R61, ALONG R61 TO ABERDEEN, LEFT ONTO R57 TO GRAAFF REINET, THEN ALONG THE R61 TO QUEENSTOWN, COFIMVABA, TSOMO, NGQAMAKHWE, BUTTERWORTH, IDUTYWA STRAIGHT TO WILLOWVALE AND RETURN.

M38 - KHAYELITSHA - UMTATA - FROM KHAYELITSHA TO UMTATA VIA PAARL, WORCESTER, TOUWSRIVER, LEEU GAMKA, BEAUFORT WEST, ABERDEEN, GRAAFF REINET, CRADOCK, TARKASTAD, QUEENSTOWN AND RETURN SUBJECT TO THE CONDITION THAT NO PERSONS MAY BE PICKED UP ON THE FORWARD JOURNEY AFTER LEAVING KHAYELITSHA AND ON THE RETURN JOURNEY NO PASSENGERS MAY BE PICKED UP AFTER LEAVING UMTATA AND NOT BE SET DOWN BEFORE REACHING KHAYELITSHA.

M39 - KHAYELITSHA - EAST LONDON - FROM KHAYELITSHA VIA SOMERSET WEST, SWELLENDAM, RIVERSDALE, GEORGE, KNYSNA, HUMANSDORP, PORT ELIZABETH, GRAHAMSTOWN, PEDDIE, KING WILLIAMS TOWN TO EAST LONDON AND RETURN SUBJECT TO THE CONDITION THAT NO PERSONS MAY BE PICKED UP ON THE FORWARD JOURNEY AFTER LEAVING KHAYELITSHA AND ON THE RETURN JOURNEY NO PERSONS TO BE PICKED UP AFTER LEAVING EAST LONDON AND NOT SET DOWN BEFORE REACHING KHAYELITSHA.

M40 - KHAYELITSHA - ST MARKS - FROM KHAYELITSHA VIA PAARL, WORCESTER, TOUWSRIVER, LEEU GAMKA, BEAUFORT WEST, ABERDEEN, GRAAFF REINET, CRADOCK, TARKASTAD, QUEENSTOWN TO ST MARKS AND RETURN SUBJECT TO THE CONDITION THAT NO PERSONS MAY BE PICKED UP ON THE FORWARD JOURNEY AFTER LEAVING KHAYELITSHA AND ON THE RETURN JOURNEY NO PERSONS MAY BE SET DOWN BEFORE REACHING KHAYELITSHA.

M41 - KHAYELITSHA - EAST LONDON - FROM KHAYELITSHA VIA PAARL, WORCESTER, TOUWSRIVER, LAINGSBURG, LEEU GAMKA, BEAUFORT WEST, ABERDEEN, PEARSTON, SOMERSET EAST, COOKHOUSE, ADELAIDE, FORT BEAUFORT TO MDALA AND FROM TANDALA TO EAST LONDON VIA KING WILLIAMS TOWN AND RETURN SUBJECT TO THE CONDITION THAT NO PERSONS MAY BE PICKED UP ON THE FORWARD JOURNEY AFTER LEAVING KHAYELITSHA AND ON THE RETURN JOURNEY NO PERSONS MAY BE SET DOWN BEFORE REACHING KHAYELITSHA.

M44 - KHAYELITSHA - MATATIELE - FROM THE TAXI RANK AT THE TREK GARAGE IN LANSDOWNE ROAD KHAYELITSHA, LEFT INTO MEW WAY, LEFT ONTO R300, ONTO N1 ALONG N1 TO BEAUFORT WEST, INTO DONKIN STREET, RIGHT INTO VOORTREKKER STREET, INTO R61 TO ABERDEEN, LEFT ONTO R57 TO GRAAF REINETT, LEFT ONTO N10 TO MIDDELBURG, LEFT ONTO R58 TO STEYNSBURG, MOLTENO, DORDRECHT, ELLIOT, INDWE, MACLEAR, MOUNT FLETCHER STRAIGHT TO MATATIELE AND RETURN THE SAME ROUTE.

M51 - KHAYELITSHA - MATATIELE - FROM TAXI RANK AT THE TREK GARAGE IN LANSDOWNE ROAD KHAYELITSHA, LEFT INTO MEW-WAY, LEFT ONTO R300, ONTO N1 ALONF N1 TO BEAUFORT WEST, INTO DONKIN STREET, RIGHT INTO VOORTREKKER STREET, INTO R61 TO ABERDEEN, LEFT ONTO R57 TO GRAAF REINET, LEFT ONTO N10 TO MIDDELBURG, LEFT ONTO R58 TO STEYNSBURG, MOLTENO, DORDRECHT, ELLIOT, INDWE, MACLAER, MOUNT FLETCHER STRAIGHT TO MATATIELE AND RETURN THE SAME ROUTE.

N89 - KHAYELITSHA - CALA - FROM TAXI RANK AT THE TREK GARAGE IN LANSDOWNE ROAD KHAYELITSHA LEFT INTO MEW WAY ONTO R300, ONTO N1 ALONG N1 VIA BEAUFORT WEST INTO DONKIN STREET, RIGHT INTO VOORTREKKER ROAD STREET, INTO R61 ALONG R61 VIA ABERDEEN LEFT ONTO R57 VIA GRAAF REINET, LEFT ONTO N10 VIA MIDDLEBURG, LEFT ONTO R58 VIA STEYNSBURG, MOLTENO, DORDRECHT, ELLIOT, INDWE TO CALA AND RETURN ALONG THE SAME ROUTE.

O60 - KHAYELITSHA - MDANTSANE - FROM KHAYELITSHA LEFT INTO MEW WAY, LEFT ONTO R300, RIGHT ONTO N1 ALONG N1 TO BEAUFORT WEST RIGHT ONTO R61 TO ABERDEEN, RIGHT ONTO R63 TO KEISKAMMAHOEK, PROCEED ALONG R352 TO TANDALA, LEFT ONTO N2 TO KING WILLIAMS TOWN, RIGHT INTO WELLINGTON STREET TO TAXI RANK IN KING WILLIAMS TOWN, MDANTSANE AND RETURN THE SAME ROUTE.

O61 - KHAYELITSHA - MDANTSANE - FROM KHAYELITSHA LEFT INTO MEW WAY, RIGHT ONTO N2, PAST SOMERSET WEST, GRABOUW, CALEDON, SWELLENDAM, RIVERSDALE, GEORGE, KNYSNA, HUMANSDORP, PORT ELIZABETH, GRAHAMSTOWN TO FISH RIVER NEAR PEDDIE AND RAY, TO KING WILLIAMS TOWN MDANTSANE AND RETURN THE SAME ROUTE.

O62 - KHAYELITSHA - UMATA - FROM KHAYELITSHA LEFT ONTO R300, ONTO N1 ALONG N1 TO BEAUFORT WEST, RIGHT INTO R61 TOWARDS GRAAFF REINET, PEARSTON THROUGH JANSENVILLE, SOMERSET EAST, ADELAIDE, FORT BEAUFORT, MADALA, ALICE, KING WILLIAMSTOWN, BISHO, KOMGA, BUTTERWORTH, IDUTYWA, UMTATA AND RETURN THE SAME ROUTE.

O63 - KHAYELISTHA - QUEENSTOWN - FROM KHAYELITSHA LEFT ONTO R300 ONTO N1, ALONG N1 TO BEAUFORT WEST, RIGHT INTO R61 TOWARDS GRAAFF REINET, PEARSTON, THROUGH JANSENVILLE, SOMERSET EAST, ADELAIDE, FORT BEAUFORT, TURN LEFT SEYMOUR, SADA, WHITTLESEA, CATHCART, QUEENSTOWN AND RETURN THE SAME ROUTE.

O64 - KHAYELITSHA - EAST LONDON - FROM KHAYELITSHA LEFT INTO MEW WAY, RIGHT ONTO N2, PAST SOMERSET WEST, GRABOUW, CALEDON, SWELLENDAM, RIVERSDALE, GEORGE, KNYSNA, HUMANSDORP, PORT ELIZABETH, GRAHAMSTOWN, FORT BEAUFORT, ALICE, KING WILLIAMS TOWN, MDANTSANE TO EAST LONDON AND RETURN THE SAME ROUTE.

P74 - KHAYELITSHA - EAST LONDON - FROM KHAYELITSHA LEFT INTO MEW WAY RIGHT ONTO N2, PAST SOMERSET WEST, GRABOUW, CALEDON, SWELLENDAM, RIVERDALE, GEORGE, KNYSNA, HUMANSDORP, PORT ELIZABETH, GRAHAMSTOWN, FORT BEAUFORT, ALICE, KING WILLIAMS TOWN, MDANTSANE TO EAST LONDON AND RETURN THE SAME ROUTE.

R28 - KHAYELITSHA - TSOLO - FROM KHAYELITSHA, LEFT INTO LANSDOWNE ROAD, LEFT INTO MEW WAY, LEFT ONTO N2 OFF - RAMP TO THE R300, ONTO N1 TO BEAUFORT WEST INTO DONKIN STREET, RIGHT INTO VOORTREKKER INTO R61 TO ABERDEEN, LEFT ONTO R57 TO GRAAF REINET LEFT ONTO N10 TO MIDDELBURG, LEFT ONTO R58 TO STEYNBURG, MOLTENO, DORDRECHT, ELLIOT, MACLEAR, TSOLO AND RETURN ALONG THE SAME ROUTE.

R29 - KHAYELITSHA - EAST LONDON - FROM KHAYELITSHA, LEFT INTO LANSDOWNE ROAD, LEFT INTO MEW WAY, RIGHT ONTO N2 PROCEED ALONG THE N2 PAST SOMERSET WEST, GRABOUW, CALEDON, SWELLENDAM, RIVERSDAL, GEORGE, KNYSNA, HUMANSDORP, PORT ELIZABETH, GRAHAMSTOWN, FORT BEAUFORT, ALICE, KING WILLIAMS TOWN, MDANTSANE, EAST LONDON AND RETURN ALONG THE SAME ROUTE.

R30 - KHAYELITSHA - UMTATA - FROM KHAYELITSHA LEFT INTO LANSDOWNE ROAD, LEFT INTO MEW WAY, LEFT ONTO N2 OFF - RAMP TO THE R300 ONTO N1 TO BEAUFORT WEST RIGHT ONTO R61 TOWARDS GRAAF REINET, PEARSTON THROUGH JANSENSVILLE, SOMERSET EAST, ADELAIDE, ALICE, FORT BEAUFORT, MADALA, KING WILLIAMS TOWN, BISHO, MDANTSANE, EAST LONDON AND RETURN ALONG THE SAME ROUTE.

S37 - KHAYELITSHA - EAST LONDON - FROM KHAYELITSHA, LEFT INTO LANSDOWNE ROAD, LEFT INTO MEW WAY, LEFT ONTO N2 OFF-RAMP TO THE R300, ONTO THE N1 PROCEED ALONG THE N1 TO BEAUFORT WEST, RIGHT INTO R61 TOWARDS GRAAF REINET, PEARSTON THROUGH JANSENVILLE, SOMERSET EAST, ADELAIDE, ALICE, FORT BEAUFORT, MADALA, KING WILLIAMS TOWN, BISHO, MDANTSANE, EAST LONDON AND RETURN ALONG THE SAME ROUTE.

S38 - KHAYELITSHA - TELLE BRIDGE - FROM KHAYELITSHA, LEFT INTO LANSDOWNE ROAD, LEFT INTO MEW WAY, LEFT ONTO N2 OFF-RAMP TO THE R300, ONTO THE N1 PROCEED ALONG THE N1 TO BEAUFORT WEST, THREE SISTERS, RICHMOND, HANOVER, COLESBURG, VENTERSTAD, BURGERSDORP, ALIWAL NORTH, LADY GREY RIGHT ONTO R393 TO STERKSPRUIT, PALMIET AT TELLE BRIDGE AND RETURN.

S39 - KHAYELITSHA - UMTATA - FROM KHAYELITSHA, LEFT INTO LANSDOWNE ROAD, LEFT INTO MEW WAY, LEFT ONTO N2 OFF-RAMP TO THE R300, ONTO N1 TO BEAUFORT WEST INTO DONKIN STREET, RIGHT INTO VOORTREKKER ROAD INTO R61 ALONG R61 TO ABERDEEN, LEFT ONTO R57 TO GRAAF REINET THEN ALONG THE R61 TO QUEENSTOWN, COFIMVABA, ENGCOBO STRAIGHT TO UMTATA AND RETURN.

S52 - KHAYELITSHA - EAST LONDON - From Khayelitsha , left into Lansdowne Road, left into Mew Way, left onto N2 off-ramp to the R300, onto the N1 procered along the N1 to Beayfort West, right into R61 towards Graaf Reinet, Pearston through Jansenville, Somerset East, Adelaide, Alice, Fort Beaufort, Madala, King Williams Town, Bisho, Mdantsane, East London and return along the same route.

S61 - KHAYELITSHA - TSOLO - From Khayelitsha, left into Lansdowne Road, left into Mew Way, left onto N2 off-ramp to the R300, onto N1 to Beaufort West into Donkin Street, right into Voortrekker Road into R61 to Aberdeen, left onto R57 to Graaf Reinet left onto N10 to Middelburg, left onto R58 to Steynburg, Molteno, Dordrecht, Elliot, Indwe, Maclear, Tsolo and return along the same route.

S74 - KHAYELITSHA - TELLE BRIDGE - From Khayelitsha, left into Lansdowne Road, left into Mew Way, left onto N2 off-ramp to the R300, onto the N1 proceed along the N1 to Beaufort West, Three Sisters, Richmond, Hanover, Colesburg, Venterstad, Burgersdorp, Aliwal North, Lady Grey, right onto R393 to Sterkspruit, Palmiet at Telle Bridge and return.

S75 - KHAYELITSHA - UMTATA - FROM KHAYELITSHA, LEFT INTO LANSDOWNE ROAD, LEFT INTO MEW WAY, LEFT ONTO N2 OFF-RAMP TO THE R300, ONTO N1 TO BEAUFORT WEST INTO DONKIN STREET, RIGHT INTO VOORTREKKER ROAD INTO R61 ALONG R61 TO ABERDEEN, LEFT ONTO R57 TO GRAAF REINET THEN ALONG THE R61 TO QUEENSTOWN, COFIMVABA, ENGCOBO STRAIGHT TO UMTATA AND RETURN.

W24 - KHAYELITSHA - UMTATA - From Khayelitsha Site C Long Distance Minibus Taxi Rank, situated off Solomon Tshuku Avenue, left into Solomon Tshuku, left into Jephta K Mosemela Road, left onto Mew Way, left onto N2 off-ramp onto the N2, proceed straight along the N2, right onto R300 off-ramp straight onto the R300, right onto N1 off-ramp, proceed straight onto the N1 Off-ramp, proceed straight onto the N1 towards Beaufort West, Aberdeen, Graaff-Reinet, Cradock, Sada, Queenstown, Cofimvaba, Engcobo to Umtata and return along the same route.

W25 - KHAYELITSHA - UMTATA - From Khayelitsha Site C Long Distance Minibus Taxi Rank, situated off Solomon Tshuku Avenue, left into Solomon Tshuku, left into Jephta K Masemola Road, left onto Mew Way, left onto N2 Off-Ramp onto the N2, proceed straight along the N2, right onto R300 off-ramp straight onto the R300, right onto N1 off-ramp, proceed straight onto the N1 towards Beaufort West, Aberdeen, Graaff-Reinet, Cradock, Sada, Queenstown, Cofimvaba, Tsomo, Butterworth, Idutywa, Centane, Willowvale to Umtata and return along the same route.

App. No:	2020-01-1120	Арр. Туре:	Apply for a New Operating Licence
Applicant:	SHENXANE, M	Seating Capacity:	15
ld No:	5407245670080	Address:	L625 Mkhutsulwa Street, Site B, Khayelitsha, 7784

Licence No:

#### Local Minibus Taxi

611 - KHAYELITSHA - SOMERSET WEST - From The Taxi Rank in Khayelitsha, left into Baden Powell Drive, along Baden Powell Drive, right onto N2, along N2, left into Victoria Road Somerset West, right into Andries Pretoruis Street to Taxi Rank at O K Bazaars in Somerset West and return along the same route subject to the following conditions: no passengers are loaded at Somerset West and that no ranking takes place in Somerset West.

D98 - KHAYELITSHA - GRABOUW - From Taxi Rank in Site C Khayelitsha, into Hoza Street, left into Lansdowne Road Ext, left into Baden Powell Drive, right onto N2, along N2, left into Ou Kaapse Road Grabouw, into Main Road to Taxi Rank at the Plain Grabouw and return along the same route subject to the condition that no passengers are picked up after leaving Khayelitsh on the forward journey and on the return journey no passengers are dropped off before reaching Khayelitsha.

E77 - KHAYELITSHA - KAYAMANDI - From Taxi Rank in Khayelitsha, right into Hoza Road, left into Lansdowne Road, left into Mew Way, right onto N2, left into R310 (Baden Powell Drive), right into M12, left into Adam Tas Road, left into Bird Road (R304), left into Masithandane Road to Taxi Rank in Kayamandi and return along the same route.

E78 - KHAYELITSHA - MBEKWENI - From Taxi Rank in Khayelitsha, right into Hoza Road, left into Lansdowne Road, left into Mew Way, right onto N2, left into R310 (Baden Powell Drive), right into M12, left into Adam Tas Road, left into Bird Road (R304), left into Masithandane Road, back left into Bird Road (R304), along R304, left onto N1, along N1, left into Jan Van Riebeeck Drive (R301), left into Oosbosch Street, right into Drommedaris Street, into Madikane Street, left into Sun Street to Taxi Rank in Mbekweni and return along the same route.

E79 - KUWAIT - HARARE - From Taxi Rank in Site C Kuwait, left into Solomon Tshuku Street, left into Maphongwana Ave, right into Lansdowne Road, into Luzuko and Driftsand, into Old Faure Road, back into Lansdowne Road, right into Mew Way, left into Pama Road, right into Kusana Road, right into Makabeni Road, left into Spine Road, left into Ntlazane Road, right into Steve Biko Road, left into Bukwayo Road, right into Numo Road, right into Funza Street, into Kuyasa, into Walter Sisulu Road, into Makaya Oscar Mpetha, into Tambo Road, into Batandwa Ndondo Road to Harare and return along the same route.

E80 - KUWAIT - MAKAZA - From Taxi Rank in Site C Kuwait, left into Solomon Tshuku Street, left into Maphongwana Ave, right into Lansdowne Road, into Luzuko and Driftsand, into Old Faure Road, back into Lansdowne Road, right into Mew Way, left into Pama Road, right into Kusana Road, right into Makabeni Road, left into Spine Road, into Lwandle Drive, into Albertina Sisulu, into Mongezi Road, into Lawulo, right into Lansdowne Road, right into Lindela Road to Makaza and return along the same route.

E81 - KUWAIT - MACASSAR - From Taxi Rank in Site C Kuwait, right into Solomon Tshuku Street, left into Lansdowne Road, right into Mew Way, left into Pama Road, left into Bonga Drive (M45), into Sulani Drive, into Nyathi Ave, into Lansdowne Road, right into Fukutha Road, into Cekecha Road to Macassar and return along the same route.

H87 - KHAYELITSHA - MBEKWENI VIA KAYAMANDI - From Khayelitsha taxi rank turn right into Hoza Road, left into Lansdowne Road, left into Mew Way, right into N2, left into R310 Baden Powell Drive, right into M12, left into Adam Tas Road, left into Bird Road R304, left into Matsithandane Road to Kayamandi taxi rankproceed to Paarl, , through to Kayamandi turn back left into Bird Road, R304, left tinto N1, left into Jan Van Riebeeck Drive, R301, left into Oosbosch Street, right into Drommedaris Street joining Madikane Street, left into Sun Street to Mbekweni taxi rank and return via the same route subject to the conditions: (a) that no passengers to embark in the Stellenbosch areas. (b) not more thatn five (5) vehicles per day on this route. (c) this authority is only valid on Saturdays and Sundays.

171 - KHAYELITSHA - GRABOUW - From Vuyani taxi rank, turn right into Spine Road, turn right into N2, turn left into South Rock View which becomes the Main Road, turn left into Grabouw taxi rank and return via the same route.

P26 - KHAYELITSHA - STELLENBOSCH - FROM KHAYELITSHA TAXI RANK INTO BADEN POWEL DRIVE ALONG BADEN POWELL DRIVE RIGHT ONTO ANNADALE ROAD LEFT ONTO BOULEVARD ROAD R44 ALONG BOULEVARD R44 RIGHT INTO DORP STREET ALONG DORP STREET TO TAXI RANK IN STELLENBOSCH AND RETURN ALONG THE SAME ROUTE.

P27 - KHAYELITSHA - STELLENBOSCH - FROM KHAYELITSHA TAXI RANK LEFT INTO BADEN POWELL DRIVE ALONG BADEN POWELL RIGHT INTO ADAMS TAS ROAD ALONG ADAM TAS ROAD RIGHT INTO DORP STREET TO TAXI RANK IN STELLENBOSCH AND RETURN ALONG THE SAME ROUTE.

P51 - BELLVILLE - LANGA - FROM BELLVILLE TAXI RANK, CHARL MALAN STREET, LEFT VOORTREKKER ROAD, LEFT VANGUARD DRIVE, RIGHT TO LANGA TAXI RANK AND RETURN ALONG THE SAME ROUTE.

R96 - KHAYELITSHA - SOMERSET WEST VIA SOMERSET MALL - FROM KHAYELITSHA MINIBUS TAXI RANK (MAKHAZA) SITUATED ON TH C/O LANSDOWNE ROAD AND TUTU AVENUEM LEFT INTO LANSDOWNE ROAD, LEFT INTO BADEN POWELL ROAD, PROCEED ALONG BADEN POWELL ROAD, RIGHT ONTO THE N2 PROCEED STRAIGHT ALONG THE N2 THEN TURN LEFT ONTO R44 (BROADWAY ROAD) OFF-RAMP RIGHT INTO BROADWAY ROAD, LEFT INTO SOMERSET MALL (DROP OFF ONLY) PROCEED INTO DE BEERS AVENUE, OVER DE BEERS AVENUE STRAIGHT INTO LINK ROAD, RIGHT INTO VICTORIA ROAD PROCEED STRAIGHT ALONG VICTORIA ROAD, RIGHT INTO REITZ STREET, LEFT INTO CHURCH STREET TO SOMERSET WEST PUBLIC TRANSPORT INTERCHANGE (DROP OFF ONLY). SUBJECT TO THE CONDITION THAT NO LOADI OR RANKING TAKES PLACE IN SOMERSET WEST AREA.

S18 - KHAYELITSHA - STELLENBOSCH - From Khayelitsha taxi rank left to Baden Powell Drive, right to Adam Tas road, right to Merriman Street, right to Bird Street into Meul Street, left to Piet Retief Street, right into Vrede Street and left into Koch Street into Van Reed Street, left into R44 and right into Annandale joining Baden Powell Drive then return to Khayelitsha.

# Long Distance (Unscheduled)

536 - KHAYELITSHA - UMTATA - From the Trek Garage in Lansdowne Road Khayelitsha, left into Mew Way, left onto N2, left onto R300, onto N1, along N1 until Beaufort West, right into R61, along R61 until Umtata, R61 becomes Main Road Umtata to Taxi Rank in Main Road Umtata and return along the same route.

537 - KHAYELITSHA - EAST LONDON - From the Trek Garage in Lansdowne Road Khayelitsha, left into Mew Way, left onto N2, left onto R300, onto N1, along N1 until Beaufort West, right into R61, along R61 towards Graaff Reinette, turn right to Port Elizabeth, through Jansenville, Somerset East, Adelaide, Fort Beaufort, Madala, Alice, King Williams Town to East London and return along the same route.

C38 - KHAYELITSHA - QUEENSTOWN - From the Taxi Rank at the Trek Garage in Lansdowne Road Khayelitsha, left into Mew Way, left onto R300, onto N1, along N1 to Beaufort West, into Donkin Street, right into Voortrekker Street, into R61, along R61 to Aberdeen, left onto R57 to Graaff Reinet, then along the R61 to Queenstown, right into Robertson Road, right into Calderwood Street to Taxi Rank in Calderwood Street Queenstown and return along the same route.

E20 - KHAYELITSHA - TSOLO - From Taxi Rank at The Trek Garage Khayelitsha, into Lansdowne Road, left into Mew Way, left onto N2, along N2, left onto R300 towards N1, onto N1, along N1 to Richmond, right onto R398, along R398 to Middelburg, onto R56, along R56 to Indwe, right onto R396, along R396 to Taxi Rank at Tsolo and return along the same route.

E8 - KHAYELITSHA - EAST LONDON - From Taxi Rank at The Trek Garage in Khayelitsha, into Lansdowne Road, left into Mew Way, right onto N2, along N2 to Port Elizabeth, into R72, along R72 to Taxi Rank in East London and return along the same route.

E9 - KHAYELITSHA - EAST LONDON - From Taxi Rank at The Trek Garage in Khayelitsha, into Lansdowne Road, left into Mew Way, right onto N2, along N2 to King Williamstown, along N2 to the Amalinda off-ramp inEast London, proceed along the off-ramp to the Stop Street, turn right into Voortrekker Road and proceed along Voortrekker Road which becomes Amalinda Main Road to the Frere Hospital, turn right into Lennox Road and proceed to the 4 Way stop at the Oriental Plaza, proceed along Milner Road to the Stop Street, turn right into St. John's Road to the robot, then turn left into Nort West Express Way, proceed along North West Express Way which becomes Buffalo Street, turn into East London taxi City rank and return along the same route.

E97 - KHAYELITSHA - MDANTSANE - From Taxi Rank at The Trek Garage in Khayelitsha, into Lansdowne Road, left into Mew Way, right onto N2, along N2 to Port Elizabeth, into R72, along R72 to Taxi Rank in Mdantsane and return along the same route subject to the condition that on the forward journey no passengers are picked -up after leaving Khayelitsha and on the return journey no passengers are dropped-off before reaching Khayelitsha.

E98 - KHAYELITSHA - UMTATA - From the Taxi Rank at the Trek Garage in Lansdowne Road Khayelitsha, left into Mew Way, left onto R300, onto N1, along N1 to Beaufort West, into Donkin Street, right into Voortrekker Street, into R61, along R61 to Aberdeen, left onto R57 to Graaff Reinet, then along the R61 to Queenstown, right into Robertson Road, right into Calderwood Street to Taxi Rank in Calderwood Street Queenstown, into R61 to Taxi Rank in Umtata and return along the same route.

E99 - KHAYELITSHA - MDANTSANE - From the Trek Garage in Lansdowne Road Khayelitsha, left into Mew Way, left onto N2, left onto R300, onto N1, along N1 to Beaufort West, right into R61, along R61 towards Graaff Reinette, turn right to Port Elizabeth, through Jansenville, Somerset East, Adelaide, Fort Beaufort, Madala, Alice, King Williams Town to Mdantsane and return along the same route subject to the condition that on the forward journey no passengers are picked -up after leaving Khayelitsha and on the return journey no passengers are dropped-off before reaching Khayelitsha.

F44 - KHAYELITSHA - IDUTYWA - From Taxi Rank at Trek Garage in Lansdowne Road Khayelitsha, left into Mew Way, left onto N2, along N2 to R300, onto R300 to N1, onto N1 to Worcester, right onto R60 through Robertson and Ashton, right to Swellendam, left onto N2, along N2 to Colchester, right into R72 to East London, left onto N2 to Idutywa and return along the same route.

F55 - KHAYELITSHA - KING WILLIAMSTOWN - From Taxi Rank at The Trek Garage in Khayelitsha, into Lansdowne Road, left into Mew Way, right onto N2, along N2 to King Williamstown and return along the same route.

F61 - KHAYELITSHA - TELLE BRIDGE - From Taxi Rank at Trek Garage in Lansdowne Road Khayelitsha, left into Mew Way, left onto N2, along N2 to R300, onto R300 to N1, onto N1 to to Colesberg, right onto R58 to Lady Grey, right onto R393 to Sterkspruit onto Palmiet at Telle Bridge and return along the same route.

L79 - KHAYELITSHA - LADY FRERE - From taxi rank at the Trek Garage in Lansdowne Road, Khayelitsha, left into Mew Way, left onto R300, onto N1 along N1 to Beaufort West into Donkin Street, right into Voortrekker Street, into R61, along R61 to Aberdeen, left onto R57 to Graaf Reinet, then along the R61 to queenstown straight to Lady Frere and return.

L80 - KHAYELITSHA - WILLOWVALE - FROM TAXI RANK AT THE TREK GARAGE IN LANSDOWNE ROAD KHAYELITSHA, LEFT INTO MEW WAY, LEFT ONTO R300, ONTO N1 ALONG N1 TO BEAUFORT WEST, INTO DONKIN STREET, RIGHT INTO VOORTREKKER STREET, INTO R61, ALONG R61 TO ABERDEEN, LEFT ONTO R57 TO GRAAFF REINET, THEN ALONG THE R61 TO QUEENSTOWN, COFIMVABA, TSOMO, NGQAMAKHWE, BUTTERWORTH, IDUTYWA STRAIGHT TO WILLOWVALE AND RETURN.

M38 - KHAYELITSHA - UMTATA - FROM KHAYELITSHA TO UMTATA VIA PAARL, WORCESTER, TOUWSRIVER, LEEU GAMKA, BEAUFORT WEST, ABERDEEN, GRAAFF REINET, CRADOCK, TARKASTAD, QUEENSTOWN AND RETURN SUBJECT TO THE CONDITION THAT NO PERSONS MAY BE PICKED UP ON THE FORWARD JOURNEY AFTER LEAVING KHAYELITSHA AND ON THE RETURN JOURNEY NO PASSENGERS MAY BE PICKED UP AFTER LEAVING UMTATA AND NOT BE SET DOWN BEFORE REACHING KHAYELITSHA.

M39 - KHAYELITSHA - EAST LONDON - FROM KHAYELITSHA VIA SOMERSET WEST, SWELLENDAM, RIVERSDALE, GEORGE, KNYSNA, HUMANSDORP, PORT ELIZABETH, GRAHAMSTOWN, PEDDIE, KING WILLIAMS TOWN TO EAST LONDON AND RETURN SUBJECT TO THE CONDITION THAT NO PERSONS MAY BE PICKED UP ON THE FORWARD JOURNEY AFTER LEAVING KHAYELITSHA AND ON THE RETURN JOURNEY NO PERSONS TO BE PICKED UP AFTER LEAVING EAST LONDON AND NOT SET DOWN BEFORE REACHING KHAYELITSHA.

M40 - KHAYELITSHA - ST MARKS - FROM KHAYELITSHA VIA PAARL, WORCESTER, TOUWSRIVER, LEEU GAMKA, BEAUFORT WEST, ABERDEEN, GRAAFF REINET, CRADOCK, TARKASTAD, QUEENSTOWN TO ST MARKS AND RETURN SUBJECT TO THE CONDITION THAT NO PERSONS MAY BE PICKED UP ON THE FORWARD JOURNEY AFTER LEAVING KHAYELITSHA AND ON THE RETURN JOURNEY NO PERSONS MAY BE SET DOWN BEFORE REACHING KHAYELITSHA.

M41 - KHAYELITSHA - EAST LONDON - FROM KHAYELITSHA VIA PAARL, WORCESTER, TOUWSRIVER, LAINGSBURG, LEEU GAMKA, BEAUFORT WEST, ABERDEEN, PEARSTON, SOMERSET EAST, COOKHOUSE, ADELAIDE, FORT BEAUFORT TO MDALA AND FROM TANDALA TO EAST LONDON VIA KING WILLIAMS TOWN AND RETURN SUBJECT TO THE CONDITION THAT NO PERSONS MAY BE PICKED UP ON THE FORWARD JOURNEY AFTER LEAVING KHAYELITSHA AND ON THE RETURN JOURNEY NO PERSONS MAY BE SET DOWN BEFORE REACHING KHAYELITSHA.

M44 - KHAYELITSHA - MATATIELE - FROM THE TAXI RANK AT THE TREK GARAGE IN LANSDOWNE ROAD KHAYELITSHA, LEFT INTO MEW WAY, LEFT ONTO R300, ONTO N1 ALONG N1 TO BEAUFORT WEST, INTO DONKIN STREET, RIGHT INTO VOORTREKKER STREET, INTO R61 TO ABERDEEN, LEFT ONTO R57 TO GRAAF REINETT, LEFT ONTO N10 TO MIDDELBURG, LEFT ONTO R58 TO STEYNSBURG, MOLTENO, DORDRECHT, ELLIOT, INDWE, MACLEAR, MOUNT FLETCHER STRAIGHT TO MATATIELE AND RETURN THE SAME ROUTE.

M51 - KHAYELITSHA - MATATIELE - FROM TAXI RANK AT THE TREK GARAGE IN LANSDOWNE ROAD KHAYELITSHA, LEFT INTO MEW-WAY, LEFT ONTO R300, ONTO N1 ALONF N1 TO BEAUFORT WEST, INTO DONKIN STREET, RIGHT INTO VOORTREKKER STREET, INTO R61 TO ABERDEEN, LEFT ONTO R57 TO GRAAF REINET, LEFT ONTO N10 TO MIDDELBURG, LEFT ONTO R58 TO STEYNSBURG, MOLTENO, DORDRECHT, ELLIOT, INDWE, MACLAER, MOUNT FLETCHER STRAIGHT TO MATATIELE AND RETURN THE SAME ROUTE.

N89 - KHAYELITSHA - CALA - FROM TAXI RANK AT THE TREK GARAGE IN LANSDOWNE ROAD KHAYELITSHA LEFT INTO MEW WAY ONTO R300, ONTO N1 ALONG N1 VIA BEAUFORT WEST INTO DONKIN STREET, RIGHT INTO VOORTREKKER ROAD STREET, INTO R61 ALONG R61 VIA ABERDEEN LEFT ONTO R57 VIA GRAAF REINET, LEFT ONTO N10 VIA MIDDLEBURG, LEFT ONTO R58 VIA STEYNSBURG, MOLTENO, DORDRECHT, ELLIOT, INDWE TO CALA AND RETURN ALONG THE SAME ROUTE.

060 - KHAYELITSHA - MDANTSANE - FROM KHAYELITSHA LEFT INTO MEW WAY, LEFT ONTO R300, RIGHT ONTO N1 ALONG N1 TO BEAUFORT WEST RIGHT ONTO R61 TO ABERDEEN, RIGHT ONTO R63 TO KEISKAMMAHOEK, PROCEED ALONG R352 TO TANDALA, LEFT ONTO N2 TO KING WILLIAMS TOWN, RIGHT INTO WELLINGTON STREET TO TAXI RANK IN KING WILLIAMS TOWN, MDANTSANE AND RETURN THE SAME ROUTE.

O61 - KHAYELITSHA - MDANTSANE - FROM KHAYELITSHA LEFT INTO MEW WAY, RIGHT ONTO N2, PAST SOMERSET WEST, GRABOUW, CALEDON, SWELLENDAM, RIVERSDALE, GEORGE, KNYSNA, HUMANSDORP, PORT ELIZABETH, GRAHAMSTOWN TO FISH RIVER NEAR PEDDIE AND RAY, TO KING WILLIAMS TOWN MDANTSANE AND RETURN THE SAME ROUTE.

O62 - KHAYELITSHA - UMATA - FROM KHAYELITSHA LEFT ONTO R300, ONTO N1 ALONG N1 TO BEAUFORT WEST, RIGHT INTO R61 TOWARDS GRAAFF REINET, PEARSTON THROUGH JANSENVILLE, SOMERSET EAST, ADELAIDE, FORT BEAUFORT, MADALA, ALICE, KING WILLIAMSTOWN, BISHO, KOMGA, BUTTERWORTH, IDUTYWA, UMTATA AND RETURN THE SAME ROUTE.

O63 - KHAYELISTHA - QUEENSTOWN - FROM KHAYELITSHA LEFT ONTO R300 ONTO N1, ALONG N1 TO BEAUFORT WEST, RIGHT INTO R61 TOWARDS GRAAFF REINET, PEARSTON, THROUGH JANSENVILLE, SOMERSET EAST, ADELAIDE, FORT BEAUFORT, TURN LEFT SEYMOUR, SADA, WHITTLESEA, CATHCART, QUEENSTOWN AND RETURN THE SAME ROUTE.

O64 - KHAYELITSHA - EAST LONDON - FROM KHAYELITSHA LEFT INTO MEW WAY, RIGHT ONTO N2, PAST SOMERSET WEST, GRABOUW, CALEDON, SWELLENDAM, RIVERSDALE, GEORGE, KNYSNA, HUMANSDORP, PORT ELIZABETH, GRAHAMSTOWN, FORT BEAUFORT, ALICE, KING WILLIAMS TOWN, MDANTSANE TO EAST LONDON AND RETURN THE SAME ROUTE.

P74 - KHAYELITSHA - EAST LONDON - FROM KHAYELITSHA LEFT INTO MEW WAY RIGHT ONTO N2, PAST SOMERSET WEST, GRABOUW, CALEDON, SWELLENDAM, RIVERDALE, GEORGE, KNYSNA, HUMANSDORP, PORT ELIZABETH, GRAHAMSTOWN, FORT BEAUFORT, ALICE, KING WILLIAMS TOWN, MDANTSANE TO EAST LONDON AND RETURN THE SAME ROUTE.

R28 - KHAYELITSHA - TSOLO - FROM KHAYELITSHA, LEFT INTO LANSDOWNE ROAD, LEFT INTO MEW WAY, LEFT ONTO N2 OFF - RAMP TO THE R300, ONTO N1 TO BEAUFORT WEST INTO DONKIN STREET, RIGHT INTO VOORTREKKER INTO R61 TO ABERDEEN, LEFT ONTO R57 TO GRAAF REINET LEFT ONTO N10 TO MIDDELBURG, LEFT ONTO R58 TO STEYNBURG, MOLTENO, DORDRECHT, ELLIOT, MACLEAR, TSOLO AND RETURN ALONG THE SAME ROUTE.

R29 - KHAYELITSHA - EAST LONDON - FROM KHAYELITSHA, LEFT INTO LANSDOWNE ROAD, LEFT INTO MEW WAY, RIGHT ONTO N2 PROCEED ALONG THE N2 PAST SOMERSET WEST, GRABOUW, CALEDON, SWELLENDAM, RIVERSDAL, GEORGE, KNYSNA, HUMANSDORP, PORT ELIZABETH, GRAHAMSTOWN, FORT BEAUFORT, ALICE, KING WILLIAMS TOWN, MDANTSANE, EAST LONDON AND RETURN ALONG THE SAME ROUTE.

R30 - KHAYELITSHA - UMTATA - FROM KHAYELITSHA LEFT INTO LANSDOWNE ROAD, LEFT INTO MEW WAY, LEFT ONTO N2 OFF - RAMP TO THE R300 ONTO N1 TO BEAUFORT WEST RIGHT ONTO R61 TOWARDS GRAAF REINET, PEARSTON THROUGH JANSENSVILLE, SOMERSET EAST, ADELAIDE, ALICE, FORT BEAUFORT, MADALA, KING WILLIAMS TOWN, BISHO, MDANTSANE, EAST LONDON AND RETURN ALONG THE SAME ROUTE.

S37 - KHAYELITSHA - EAST LONDON - FROM KHAYELITSHA, LEFT INTO LANSDOWNE ROAD, LEFT INTO MEW WAY, LEFT ONTO N2 OFF-RAMP TO THE R300, ONTO THE N1 PROCEED ALONG THE N1 TO BEAUFORT WEST, RIGHT INTO R61 TOWARDS GRAAF REINET, PEARSTON THROUGH JANSENVILLE, SOMERSET EAST, ADELAIDE, ALICE, FORT BEAUFORT, MADALA, KING WILLIAMS TOWN, BISHO, MDANTSANE, EAST LONDON AND RETURN ALONG THE SAME ROUTE.

S38 - KHAYELITSHA - TELLE BRIDGE - FROM KHAYELITSHA, LEFT INTO LANSDOWNE ROAD, LEFT INTO MEW WAY, LEFT ONTO N2 OFF-RAMP TO THE R300, ONTO THE N1 PROCEED ALONG THE N1 TO BEAUFORT WEST, THREE SISTERS, RICHMOND, HANOVER, COLESBURG, VENTERSTAD, BURGERSDORP, ALIWAL NORTH, LADY GREY RIGHT ONTO R393 TO STERKSPRUIT, PALMIET AT TELLE BRIDGE AND RETURN.

S39 - KHAYELITSHA - UMTATA - FROM KHAYELITSHA, LEFT INTO LANSDOWNE ROAD, LEFT INTO MEW WAY, LEFT ONTO N2 OFF-RAMP TO THE R300, ONTO N1 TO BEAUFORT WEST INTO DONKIN STREET, RIGHT INTO VOORTREKKER ROAD INTO R61 ALONG R61 TO ABERDEEN, LEFT ONTO R57 TO GRAAF REINET THEN ALONG THE R61 TO QUEENSTOWN, COFIMVABA, ENGCOBO STRAIGHT TO UMTATA AND RETURN.

S52 - KHAYELITSHA - EAST LONDON - From Khayelitsha , left into Lansdowne Road, left into Mew Way, left onto N2 off-ramp to the R300, onto the N1 procered along the N1 to Beayfort West, right into R61 towards Graaf Reinet, Pearston through Jansenville, Somerset East, Adelaide, Alice, Fort Beaufort, Madala, King Williams Town, Bisho, Mdantsane, East London and return along the same route.

S61 - KHAYELITSHA - TSOLO - From Khayelitsha, left into Lansdowne Road, left into Mew Way, left onto N2 off-ramp to the R300, onto N1 to Beaufort West into Donkin Street, right into Voortrekker Road into R61 to Aberdeen, left onto R57 to Graaf Reinet left onto N10 to Middelburg, left onto R58 to Steynburg, Molteno, Dordrecht, Elliot, Indwe, Maclear, Tsolo and return along the same route.

S74 - KHAYELITSHA - TELLE BRIDGE - From Khayelitsha, left into Lansdowne Road, left into Mew Way, left onto N2 off-ramp to the R300, onto the N1 proceed along the N1 to Beaufort West, Three Sisters, Richmond, Hanover, Colesburg, Venterstad, Burgersdorp, Aliwal North, Lady Grey, right onto R393 to Sterkspruit, Palmiet at Telle Bridge and return.

S75 - KHAYELITSHA - UMTATA - FROM KHAYELITSHA, LEFT INTO LANSDOWNE ROAD, LEFT INTO MEW WAY, LEFT ONTO N2 OFF-RAMP TO THE R300, ONTO N1 TO BEAUFORT WEST INTO DONKIN STREET, RIGHT INTO VOORTREKKER ROAD INTO R61 ALONG R61 TO ABERDEEN, LEFT ONTO R57 TO GRAAF REINET THEN ALONG THE R61 TO QUEENSTOWN, COFIMVABA, ENGCOBO STRAIGHT TO UMTATA AND RETURN.

W24 - KHAYELITSHA - UMTATA - From Khayelitsha Site C Long Distance Minibus Taxi Rank, situated off Solomon Tshuku Avenue, left into Solomon Tshuku, left into Jephta K Mosemela Road, left onto Mew Way, left onto N2 off-ramp onto the N2, proceed straight along the N2, right onto R300 off-ramp straight onto the R300, right onto N1 off-ramp, proceed straight onto the N1 Off-ramp, proceed straight onto the N1 towards Beaufort West, Aberdeen, Graaff-Reinet, Cradock, Sada, Queenstown, Cofimvaba, Engcobo to Umtata and return along the same route.

W25 - KHAYELITSHA - UMTATA - From Khayelitsha Site C Long Distance Minibus Taxi Rank, situated off Solomon Tshuku Avenue, left into Solomon Tshuku, left into Jephta K Masemola Road, left onto Mew Way, left onto N2 Off-Ramp onto the N2, proceed straight along the N2, right onto R300 off-ramp straight onto the R300, right onto N1 off-ramp, proceed straight onto the N1 towards Beaufort West, Aberdeen, Graaff-Reinet, Cradock, Sada, Queenstown, Cofimvaba, Tsomo, Butterworth, Idutywa, Centane, Willowvale to Umtata and return along the same route.

App. No:	2020-01-1124	Арр. Туре:	Apply to Amend an Operating Licence
Applicant:	SIPHANGO ZWELANDILE, Z	Seating Capacity:	15
ld No:	7101046009089	Address:	B968B Site C Khayelitsha, Site C, Khayelitsha, 7784

### Licence No: 1916241

#### Local Minibus Taxi

131 - KHAYELITSHA - CLAREMONT - From Taxi Rank at Khayelitsha, left into Lansdowne Road, along Lansdowne Road, right into Jan Smuts Drive, left into Turfhall Road, right into Prince Arthur Road, left into Lansdowne Road which becomes Stanhope Road, right into Station Road to Taxi Rank at Claremont Railway Station and return along the same route.

7 - KHAYELITSHA - WYNBERG - From Site C Khayelitsha via Lansdowne Road, into Wetton Road, left into Moron Road to Taxi Rank at Wynberg Railway Station and return as follows: into church Street, right into Egham Road, right into Wetton Road, into Lansdowne Road to Site C Khayelitsha.

E79 - KUWAIT - HARARE - From Taxi Rank in Site C Kuwait, left into Solomon Tshuku Street, left into Maphongwana Ave, right into Lansdowne Road, into Luzuko and Driftsand, into Old Faure Road, back into Lansdowne Road, right into Mew Way, left into Pama Road, right into Kusana Road, right into Makabeni Road, left into Spine Road, left into Ntlazane Road, right into Steve Biko Road, left into Bukwayo Road, right into Numo Road, right into Funza Street, into Kuyasa, into Walter Sisulu Road, into Makaya Oscar Mpetha, into Tambo Road, into Batandwa Ndondo Road to Harare and return along the same route.

E81 - KUWAIT - MACASSAR - From Taxi Rank in Site C Kuwait, right into Solomon Tshuku Street, left into Lansdowne Road, right into Mew Way, left into Pama Road, left into Bonga Drive (M45), into Sulani Drive, into Nyathi Ave, into Lansdowne Road, right into Fukutha Road, into Cekecha Road to Macassar and return along the same route.

J6 - KHAYELITSHA - FISH HOEK - From Site C taxi rank, turn left into Lansdowne Road, rught into Steve Biko Road, left to Swartklip Road, right to Baden Powell Drive around Traffic Circle at Prince George Drive, into Royal Road, into Beach Road into Atlantic Road Muizenberg, left into Main Road to Fish Hoek Main Road, left into Surray, into Beach Road, left into taxi rank at Fish Hoek Station and return from taxi rank Fish Hoek Station, right into Station Road and right into Main Road to Khayelitsha transversing the same route on the return journey subject to the following condition: no picking up of passengers after leaving the taxi rank on the forward and return journey and no ranking.

Y85 - KHAYELITSHA SITE C - WYNBERG VIA PLANTATION ROAD - From Taxi Rank in Khayelitsha Site C off Soloman Tshuku Avenue, left into Jeff Masemole Road, left intoMew Way, left onto N2 Freeway, left onto R300 Freeway, right into Jakes Gerwel Drive, left into GovanMbeki Road, into Wetton Road, left into Plantation Road, left into Ferness Road, left into Ottery Road,right into Rosmead Avenue, left into Wetton Road, left into Morom Road to Taxi Rank at Wynberg Stationand return along Wetton Road to Govan Mbeki Road, right into Duinefontein Road, left into Jakes GerwelDrive, left into R300 Cape Flats Freeway, right onto N2 Freeway, left onto Mew Way off-ramp, right intoMew Way, right into Jeff Masemola Road, right into Solomon Tshuka Avenue to Taxi Rank in Site CKhayelitsha.

#### Long Distance (Unscheduled)

C38 - KHAYELITSHA - QUEENSTOWN - From the Taxi Rank at the Trek Garage in Lansdowne Road Khayelitsha, left into Mew Way, left onto R300, onto N1, along N1 to Beaufort West, into Donkin Street, right into Voortrekker Street, into R61, along R61 to Aberdeen, left onto R57 to Graaff Reinet, then along the R61 to Queenstown, right into Robertson Road, right into Calderwood Street to Taxi Rank in Calderwood Street Queenstown and return along the same route.

E20 - KHAYELITSHA - TSOLO - From Taxi Rank at The Trek Garage Khayelitsha, into Lansdowne Road, left into Mew Way, left onto N2, along N2, left onto R300 towards N1, onto N1, along N1 to Richmond, right onto R398, along R398 to Middelburg, onto R56, along R56 to Indwe, right onto R396, along R396 to Taxi Rank at Tsolo and return along the same route.

E8 - KHAYELITSHA - EAST LONDON - From Taxi Rank at The Trek Garage in Khayelitsha, into Lansdowne Road, left into Mew Way, right onto N2, along N2 to Port Elizabeth, into R72, along R72 to Taxi Rank in East London and return along the same route.

E9 - KHAYELITSHA - EAST LONDON - From Taxi Rank at The Trek Garage in Khayelitsha, into Lansdowne Road, left into Mew Way, right onto N2, along N2 to King Williamstown, along N2 to the Amalinda off-ramp inEast London, proceed along the off-ramp to the Stop Street, turn right into Voortrekker Road and proceed along Voortrekker Road which becomes Amalinda Main Road to the Frere Hospital, turn right into Lennox Road and proceed to the 4 Way stop at the Oriental Plaza, proceed along Milner Road to the Stop Street, turn right into St. John's Road to the robot, then turn left into Nort West Express Way, proceed along North West Express Way which becomes Buffalo Street, turn into East London taxi City rank and return along the same route.

E97 - KHAYELITSHA - MDANTSANE - From Taxi Rank at The Trek Garage in Khayelitsha, into Lansdowne Road, left into Mew Way, right onto N2, along N2 to Port Elizabeth, into R72, along R72 to Taxi Rank in Mdantsane and return along the same route subject to the condition that on the forward journey no passengers are picked -up after leaving Khayelitsha and on the return journey no passengers are dropped-off before reaching Khayelitsha.

E98 - KHAYELITSHA - UMTATA - From the Taxi Rank at the Trek Garage in Lansdowne Road Khayelitsha, left into Mew Way, left onto R300, onto N1, along N1 to Beaufort West, into Donkin Street, right into Voortrekker Street, into R61, along R61 to Aberdeen, left onto R57 to Graaff Reinet, then along the R61 to Queenstown, right into Robertson Road, right into Calderwood Street to Taxi Rank in Calderwood Street Queenstown, into R61 to Taxi Rank in Umtata and return along the same route.

E99 - KHAYELITSHA - MDANTSANE - From the Trek Garage in Lansdowne Road Khayelitsha, left into Mew Way, left onto N2, left onto R300, onto N1, along N1 to Beaufort West, right into R61, along R61 towards Graaff Reinette, turn right to Port Elizabeth, through Jansenville, Somerset East, Adelaide, Fort Beaufort, Madala, Alice, King Williams Town to Mdantsane and return along the same route subject to the condition that on the forward journey no passengers are picked -up after leaving Khayelitsha and on the return journey no passengers are dropped-off before reaching Khayelitsha.

F44 - KHAYELITSHA - IDUTYWA - From Taxi Rank at Trek Garage in Lansdowne Road Khayelitsha, left into Mew Way, left onto N2, along N2 to R300, onto R300 to N1, onto N1 to Worcester, right onto R60 through Robertson and Ashton, right to Swellendam, left onto N2, along N2 to Colchester, right into R72 to East London, left onto N2 to Idutywa and return along the same route.

F55 - KHAYELITSHA - KING WILLIAMSTOWN - From Taxi Rank at The Trek Garage in Khayelitsha, into Lansdowne Road, left into Mew Way, right onto N2, along N2 to King Williamstown and return along the same route.

F61 - KHAYELITSHA - TELLE BRIDGE - From Taxi Rank at Trek Garage in Lansdowne Road Khayelitsha, left into Mew Way, left onto N2, along N2 to R300, onto R300 to N1, onto N1 to to Colesberg, right onto R58 to Lady Grey, right onto R393 to Sterkspruit onto Palmiet at Telle Bridge and return along the same route.

L79 - KHAYELITSHA - LADY FRERE - From taxi rank at the Trek Garage in Lansdowne Road, Khayelitsha, left into Mew Way, left onto R300, onto N1 along N1 to Beaufort West into Donkin Street, right into Voortrekker Street, into R61, along R61 to Aberdeen, left onto R57 to Graaf Reinet, then along the R61 to queenstown straight to Lady Frere and return.

L80 - KHAYELITSHA - WILLOWVALE - FROM TAXI RANK AT THE TREK GARAGE IN LANSDOWNE ROAD KHAYELITSHA, LEFT INTO MEW WAY, LEFT ONTO R300, ONTO N1 ALONG N1 TO BEAUFORT WEST, INTO DONKIN STREET, RIGHT INTO VOORTREKKER STREET, INTO R61, ALONG R61 TO ABERDEEN, LEFT ONTO R57 TO GRAAFF REINET, THEN ALONG THE R61 TO QUEENSTOWN, COFIMVABA, TSOMO, NGQAMAKHWE, BUTTERWORTH, IDUTYWA STRAIGHT TO WILLOWVALE AND RETURN.

M39 - KHAYELITSHA - EAST LONDON - FROM KHAYELITSHA VIA SOMERSET WEST, SWELLENDAM, RIVERSDALE, GEORGE, KNYSNA, HUMANSDORP, PORT ELIZABETH, GRAHAMSTOWN, PEDDIE, KING WILLIAMS TOWN TO EAST LONDON AND RETURN SUBJECT TO THE CONDITION THAT NO PERSONS MAY BE PICKED UP ON THE FORWARD JOURNEY AFTER LEAVING KHAYELITSHA AND ON THE RETURN JOURNEY NO PERSONS TO BE PICKED UP AFTER LEAVING EAST LONDON AND NOT SET DOWN BEFORE REACHING KHAYELITSHA.

M41 - KHAYELITSHA - EAST LONDON - FROM KHAYELITSHA VIA PAARL, WORCESTER, TOUWSRIVER, LAINGSBURG, LEEU GAMKA, BEAUFORT WEST, ABERDEEN, PEARSTON, SOMERSET EAST, COOKHOUSE, ADELAIDE, FORT BEAUFORT TO MDALA AND FROM TANDALA TO EAST LONDON VIA KING WILLIAMS TOWN AND RETURN SUBJECT TO THE CONDITION THAT NO PERSONS MAY BE PICKED UP ON THE FORWARD JOURNEY AFTER LEAVING KHAYELITSHA AND ON THE RETURN JOURNEY NO PERSONS MAY BE SET DOWN BEFORE REACHING KHAYELITSHA.

M44 - KHAYELITSHA - MATATIELE - FROM THE TAXI RANK AT THE TREK GARAGE IN LANSDOWNE ROAD KHAYELITSHA, LEFT INTO MEW WAY, LEFT ONTO R300, ONTO N1 ALONG N1 TO BEAUFORT WEST, INTO DONKIN STREET, RIGHT INTO VOORTREKKER STREET, INTO R61 TO ABERDEEN, LEFT ONTO R57 TO GRAAF REINETT, LEFT ONTO N10 TO MIDDELBURG, LEFT ONTO R58 TO STEYNSBURG, MOLTENO, DORDRECHT, ELLIOT, INDWE, MACLEAR, MOUNT FLETCHER STRAIGHT TO MATATIELE AND RETURN THE SAME ROUTE.

M51 - KHAYELITSHA - MATATIELE - FROM TAXI RANK AT THE TREK GARAGE IN LANSDOWNE ROAD KHAYELITSHA, LEFT INTO MEW-WAY, LEFT ONTO R300, ONTO N1 ALONF N1 TO BEAUFORT WEST, INTO DONKIN STREET, RIGHT INTO VOORTREKKER STREET, INTO R61 TO ABERDEEN, LEFT ONTO R57 TO GRAAF REINET, LEFT ONTO N10 TO MIDDELBURG, LEFT ONTO R58 TO STEYNSBURG, MOLTENO, DORDRECHT, ELLIOT, INDWE, MACLAER, MOUNT FLETCHER STRAIGHT TO MATATIELE AND RETURN THE SAME ROUTE.

O60 - KHAYELITSHA - MDANTSANE - FROM KHAYELITSHA LEFT INTO MEW WAY, LEFT ONTO R300, RIGHT ONTO N1 ALONG N1 TO BEAUFORT WEST RIGHT ONTO R61 TO ABERDEEN, RIGHT ONTO R63 TO KEISKAMMAHOEK, PROCEED ALONG R352 TO TANDALA, LEFT ONTO N2 TO KING WILLIAMS TOWN, RIGHT INTO WELLINGTON STREET TO TAXI RANK IN KING WILLIAMS TOWN, MDANTSANE AND RETURN THE SAME ROUTE.

O61 - KHAYELITSHA - MDANTSANE - FROM KHAYELITSHA LEFT INTO MEW WAY, RIGHT ONTO N2, PAST SOMERSET WEST, GRABOUW, CALEDON, SWELLENDAM, RIVERSDALE, GEORGE, KNYSNA, HUMANSDORP, PORT ELIZABETH, GRAHAMSTOWN TO FISH RIVER NEAR PEDDIE AND RAY, TO KING WILLIAMS TOWN MDANTSANE AND RETURN THE SAME ROUTE.

O64 - KHAYELITSHA - EAST LONDON - FROM KHAYELITSHA LEFT INTO MEW WAY, RIGHT ONTO N2, PAST SOMERSET WEST, GRABOUW, CALEDON, SWELLENDAM, RIVERSDALE, GEORGE, KNYSNA, HUMANSDORP, PORT ELIZABETH, GRAHAMSTOWN, FORT BEAUFORT, ALICE, KING WILLIAMS TOWN, MDANTSANE TO EAST LONDON AND RETURN THE SAME ROUTE.

R28 - KHAYELITSHA - TSOLO - FROM KHAYELITSHA, LEFT INTO LANSDOWNE ROAD, LEFT INTO MEW WAY, LEFT ONTO N2 OFF - RAMP TO THE R300, ONTO N1 TO BEAUFORT WEST INTO DONKIN STREET, RIGHT INTO VOORTREKKER INTO R61 TO ABERDEEN, LEFT ONTO R57 TO GRAAF REINET LEFT ONTO N10 TO MIDDELBURG, LEFT ONTO R58 TO STEYNBURG, MOLTENO, DORDRECHT, ELLIOT, MACLEAR, TSOLO AND RETURN ALONG THE SAME ROUTE.

R30 - KHAYELITSHA - UMTATA - FROM KHAYELITSHA LEFT INTO LANSDOWNE ROAD, LEFT INTO MEW WAY, LEFT ONTO N2 OFF - RAMP TO THE R300 ONTO N1 TO BEAUFORT WEST RIGHT ONTO R61 TOWARDS GRAAF REINET, PEARSTON THROUGH JANSENSVILLE, SOMERSET EAST, ADELAIDE, ALICE, FORT BEAUFORT, MADALA, KING WILLIAMS TOWN, BISHO, MDANTSANE, EAST LONDON AND RETURN ALONG THE SAME ROUTE.

S37 - KHAYELITSHA - EAST LONDON - FROM KHAYELITSHA, LEFT INTO LANSDOWNE ROAD, LEFT INTO MEW WAY, LEFT ONTO N2 OFF-RAMP TO THE R300, ONTO THE N1 PROCEED ALONG THE N1 TO BEAUFORT WEST, RIGHT INTO R61 TOWARDS GRAAF REINET, PEARSTON THROUGH JANSENVILLE, SOMERSET EAST, ADELAIDE, ALICE, FORT BEAUFORT, MADALA, KING WILLIAMS TOWN, BISHO, MDANTSANE, EAST LONDON AND RETURN ALONG THE SAME ROUTE.

S39 - KHAYELITSHA - UMTATA - FROM KHAYELITSHA, LEFT INTO LANSDOWNE ROAD, LEFT INTO MEW WAY, LEFT ONTO N2 OFF-RAMP TO THE R300, ONTO N1 TO BEAUFORT WEST INTO DONKIN STREET, RIGHT INTO VOORTREKKER ROAD INTO R61 ALONG R61 TO ABERDEEN, LEFT ONTO R57 TO GRAAF REINET THEN ALONG THE R61 TO QUEENSTOWN, COFIMVABA, ENGCOBO STRAIGHT TO UMTATA AND RETURN.

S52 - KHAYELITSHA - EAST LONDON - From Khayelitsha, left into Lansdowne Road, left into Mew Way, left onto N2 off-ramp to the R300, onto the N1 procered along the N1 to Beayfort West, right into R61 towards Graaf Reinet, Pearston through Jansenville, Somerset East, Adelaide, Alice, Fort Beaufort, Madala, King Williams Town, Bisho, Mdantsane, East London and return along the same route.

S74 - KHAYELITSHA - TELLE BRIDGE - From Khayelitsha, left into Lansdowne Road, left into Mew Way, left onto N2 off-ramp to the R300, onto the N1 proceed along the N1 to Beaufort West, Three Sisters, Richmond, Hanover, Colesburg, Venterstad, Burgersdorp, Aliwal North, Lady Grey, right onto R393 to Sterkspruit, Palmiet at Telle Bridge and return.

W24 - KHAYELITSHA - UMTATA - From Khayelitsha Site C Long Distance Minibus Taxi Rank, situated off Solomon Tshuku Avenue, left into Solomon Tshuku, left into Jephta K Mosemela Road, left onto Mew Way, left onto N2 off-ramp onto the N2, proceed straight along the N2, right onto R300 off-ramp straight onto the R300, right onto N1 off-ramp, proceed straight onto the N1 Off-ramp, proceed straight onto the N1 towards Beaufort West, Aberdeen, Graaff-Reinet, Cradock, Sada, Queenstown, Cofimvaba, Engcobo to Umtata and return along the same route.

W25 - KHAYELITSHA - UMTATA - From Khayelitsha Site C Long Distance Minibus Taxi Rank, situated off Solomon Tshuku Avenue, left into Solomon Tshuku, left into Jephta K Masemola Road, left onto Mew Way, left onto N2 Off-Ramp onto the N2, proceed straight along the N2, right onto R300 off-ramp straight onto the R300, right onto N1 off-ramp, proceed straight onto the N1 towards Beaufort West, Aberdeen, Graaff-Reinet, Cradock, Sada, Queenstown, Cofimvaba, Tsomo, Butterworth, Idutywa, Centane, Willowvale to Umtata and return along the same route.

App. No: Applicant:	2020-01-1125 THABO RICHARD, MVIMBI	App. Type: Seating Capacity:	Apply for a New Operating Licence 15
ld No:	7605155622086	Address:	6967 MGANTO ROAD, LOWER CROSS ROADS, PHILLIPI EAST, 7754

# Licence No:

# Local Minibus Taxi

611 - KHAYELITSHA - SOMERSET WEST - From The Taxi Rank in Khayelitsha, left into Baden Powell Drive, along Baden Powell Drive, right onto N2, along N2, left into Victoria Road Somerset West, right into Andries Pretoruis Street to Taxi Rank at O K Bazaars in Somerset West and return along the same route subject to the following conditions: no passengers are loaded at Somerset West and that no ranking takes place in Somerset West.

D98 - KHAYELITSHA - GRABOUW - From Taxi Rank in Site C Khayelitsha, into Hoza Street, left into Lansdowne Road Ext, left into Baden Powell Drive, right onto N2, along N2, left into Ou Kaapse Road Grabouw, into Main Road to Taxi Rank at the Plain Grabouw and return along the same route subject to the condition that no passengers are picked up after leaving Khayelitsh on the forward journey and on the return journey no passengers are dropped off before reaching Khayelitsha.

E77 - KHAYELITSHA - KAYAMANDI - From Taxi Rank in Khayelitsha, right into Hoza Road, left into Lansdowne Road, left into Mew Way, right onto N2, left into R310 (Baden Powell Drive), right into M12, left into Adam Tas Road, left into Bird Road (R304), left into Masithandane Road to Taxi Rank in Kayamandi and return along the same route.

E78 - KHAYELITSHA - MBEKWENI - From Taxi Rank in Khayelitsha, right into Hoza Road, left into Lansdowne Road, left into Mew Way, right onto N2, left into R310 (Baden Powell Drive), right into M12, left into Adam Tas Road, left into Bird Road (R304), left into Masithandane Road, back left into Bird Road (R304), along R304, left onto N1, along N1, left into Jan Van Riebeeck Drive (R301), left into Oosbosch Street, right into Drommedaris Street, into Madikane Street, left into Sun Street to Taxi Rank in Mbekweni and return along the same route.

E79 - KUWAIT - HARARE - From Taxi Rank in Site C Kuwait, left into Solomon Tshuku Street, left into Maphongwana Ave, right into Lansdowne Road, into Luzuko and Driftsand, into Old Faure Road, back into Lansdowne Road, right into Mew Way, left into Pama Road, right into Kusana Road, right into Makabeni Road, left into Spine Road, left into Ntlazane Road, right into Steve Biko Road, left into Bukwayo Road, right into Ncumo Road, right into Funza Street, into Kuyasa, into Walter Sisulu Road, into Makaya Oscar Mpetha, into Tambo Road, into Batandwa Ndondo Road to Harare and return along the same route.

E80 - KUWAIT - MAKAZA - From Taxi Rank in Site C Kuwait, left into Solomon Tshuku Street, left into Maphongwana Ave, right into Lansdowne Road, into Luzuko and Driftsand, into Old Faure Road, back into Lansdowne Road, right into Mew Way, left into Pama Road, right into Kusana Road, right into Makabeni Road, left into Spine Road, into Lwandle Drive, into Albertina Sisulu, into Mongezi Road, into Lawulo, right into Lansdowne Road, right into Lindela Road to Makaza and return along the same route.

E81 - KUWAIT - MACASSAR - From Taxi Rank in Site C Kuwait, right into Solomon Tshuku Street, left into Lansdowne Road, right into Mew Way, left into Pama Road, left into Bonga Drive (M45), into Sulani Drive, into Nyathi Ave, into Lansdowne Road, right into Fukutha Road, into Cekecha Road to Macassar and return along the same route.

H87 - KHAYELITSHA - MBEKWENI VIA KAYAMANDI - From Khayelitsha taxi rank turn right into Hoza Road, left into Lansdowne Road, left into Mew Way, right into N2, left into R310 Baden Powell Drive, right into M12, left into Adam Tas Road, left into Bird Road R304, left into Matsithandane Road to Kayamandi taxi rankproceed to Paarl, , through to Kayamandi turn back left into Bird Road, R304, left tinto N1, left tinto Jan Van Riebeeck Drive, R301, left into Oosbosch Street, right into Drommedaris Street joining Madikane Street, left into Sun Street to Mbekweni taxi rank and return via the same route subject to the conditions: (a) that no passengers to embark in the Stellenbosch areas. (b) not more thatn five (5) vehicles per day on this route. (c) this authority is only valid on Saturdays and Sundays.

I71 - KHAYELITSHA - GRABOUW - From Vuyani taxi rank, turn right into Spine Road, turn right into N2, turn left into South Rock View which becomes the Main Road, turn left into Grabouw taxi rank and return via the same route.

P26 - KHAYELITSHA - STELLENBOSCH - FROM KHAYELITSHA TAXI RANK INTO BADEN POWEL DRIVE ALONG BADEN POWELL DRIVE RIGHT ONTO ANNADALE ROAD LEFT ONTO BOULEVARD ROAD R44 ALONG BOULEVARD R44 RIGHT INTO DORP STREET ALONG DORP STREET TO TAXI RANK IN STELLENBOSCH AND RETURN ALONG THE SAME ROUTE.

P27 - KHAYELITSHA - STELLENBOSCH - FROM KHAYELITSHA TAXI RANK LEFT INTO BADEN POWELL DRIVE ALONG BADEN POWELL RIGHT INTO ADAMS TAS ROAD ALONG ADAM TAS ROAD RIGHT INTO DORP STREET TO TAXI RANK IN STELLENBOSCH AND RETURN ALONG THE SAME ROUTE.

P51 - BELLVILLE - LANGA - FROM BELLVILLE TAXI RANK, CHARL MALAN STREET, LEFT VOORTREKKER ROAD, LEFT VANGUARD DRIVE, RIGHT TO LANGA TAXI RANK AND RETURN ALONG THE SAME ROUTE.

R96 - KHAYELITSHA - SOMERSET WEST VIA SOMERSET MALL - FROM KHAYELITSHA MINIBUS TAXI RANK (MAKHAZA) SITUATED ON TH C/O LANSDOWNE ROAD AND TUTU AVENUEM LEFT INTO LANSDOWNE ROAD, LEFT INTO BADEN POWELL ROAD, PROCEED ALONG BADEN POWELL ROAD, RIGHT ONTO THE N2 PROCEED STRAIGHT ALONG THE N2 THEN TURN LEFT ONTO R44 (BROADWAY ROAD) OFF-RAMP RIGHT INTO BROADWAY ROAD, LEFT INTO SOMERSET MALL (DROP OFF ONLY) PROCEED INTO DE BEERS AVENUE, OVER DE BEERS AVENUE STRAIGHT INTO LINK ROAD, RIGHT INTO VICTORIA ROAD PROCEED STRAIGHT ALONG VICTORIA ROAD, RIGHT INTO REITZ STREET, LEFT INTO CHURCH STREET TO SOMERSET WEST PUBLIC TRANSPORT INTERCHANGE (DROP OFF ONLY). SUBJECT TO THE CONDITION THAT NO LOADI OR RANKING TAKES PLACE IN SOMERSET WEST AREA.

S18 - KHAYELITSHA - STELLENBOSCH - From Khayelitsha taxi rank left to Baden Powell Drive, right to Adam Tas road, right to Merriman Street, right to Bird Street into Meul Street, left to Piet Retief Street, right into Vrede Street and left into Koch Street into Van Reed Street, left into R44 and right into Annandale joining Baden Powell Drive then return to Khayelitsha.

#### Long Distance (Unscheduled)

536 - KHAYELITSHA - UMTATA - From the Trek Garage in Lansdowne Road Khayelitsha, left into Mew Way, left onto N2, left onto R300, onto N1, along N1 until Beaufort West, right into R61, along R61 until Umtata, R61 becomes Main Road Umtata to Taxi Rank in Main Road Umtata and return along the same route.

537 - KHAYELITSHA - EAST LONDON - From the Trek Garage in Lansdowne Road Khayelitsha, left into Mew Way, left onto N2, left onto R300, onto N1, along N1 until Beaufort West, right into R61, along R61 towards Graaff Reinette, turn right to Port Elizabeth, through Jansenville, Somerset East, Adelaide, Fort Beaufort, Madala, Alice, King Williams Town to East London and return along the same route.

C38 - KHAYELITSHA - QUEENSTOWN - From the Taxi Rank at the Trek Garage in Lansdowne Road Khayelitsha, left into Mew Way, left onto R300, onto N1, along N1 to Beaufort West, into Donkin Street, right into Voortrekker Street, into R61, along R61 to Aberdeen, left onto R57 to Graaff Reinet, then along the R61 to Queenstown, right into Robertson Road, right into Calderwood Street to Taxi Rank in Calderwood Street Queenstown and return along the same route.

E20 - KHAYELITSHA - TSOLO - From Taxi Rank at The Trek Garage Khayelitsha, into Lansdowne Road, left into Mew Way, left onto N2, along N2, left onto R300 towards N1, onto N1, along N1 to Richmond, right onto R398, along R398 to Middelburg, onto R56, along R56 to Indwe, right onto R396, along R396 to Taxi Rank at Tsolo and return along the same route.

E8 - KHAYELITSHA - EAST LONDON - From Taxi Rank at The Trek Garage in Khayelitsha, into Lansdowne Road, left into Mew Way, right onto N2, along N2 to Port Elizabeth, into R72, along R72 to Taxi Rank in East London and return along the same route.

E9 - KHAYELITSHA - EAST LONDON - From Taxi Rank at The Trek Garage in Khayelitsha, into Lansdowne Road, left into Mew Way, right onto N2, along N2 to King Williamstown, along N2 to the Amalinda off-ramp inEast London, proceed along the off-ramp to the Stop Street, turn right into Voortrekker Road and proceed along Voortrekker Road which becomes Amalinda Main Road to the Frere Hospital, turn right into Lennox Road and proceed to the 4 Way stop at the Oriental Plaza, proceed along Milner Road to the Stop Street, turn right into St. John's Road to the robot, then turn left into Nort West Express Way, proceed along North West Express Way which becomes Buffalo Street, turn into East London taxi City rank and return along the same route.

E97 - KHAYELITSHA - MDANTSANE - From Taxi Rank at The Trek Garage in Khayelitsha, into Lansdowne Road, left into Mew Way, right onto N2, along N2 to Port Elizabeth, into R72, along R72 to Taxi Rank in Mdantsane and return along the same route subject to the condition that on the forward journey no passengers are picked -up after leaving Khayelitsha and on the return journey no passengers are dropped-off before reaching Khayelitsha.

E98 - KHAYELITSHA - UMTATA - From the Taxi Rank at the Trek Garage in Lansdowne Road Khayelitsha, left into Mew Way, left onto R300, onto N1, along N1 to Beaufort West, into Donkin Street, right into Voortrekker Street, into R61, along R61 to Aberdeen, left onto R57 to Graaff Reinet, then along the R61 to Queenstown, right into Robertson Road, right into Calderwood Street to Taxi Rank in Calderwood Street Queenstown, into R61 to Taxi Rank in Umtata and return along the same route.

E99 - KHAYELITSHA - MDANTSANE - From the Trek Garage in Lansdowne Road Khayelitsha, left into Mew Way, left onto N2, left onto R300, onto N1, along N1 to Beaufort West, right into R61, along R61 towards Graaff Reinette, turn right to Port Elizabeth, through Jansenville, Somerset East, Adelaide, Fort Beaufort, Madala, Alice, King Williams Town to Mdantsane and return along the same route subject to the condition that on the forward journey no passengers are picked -up after leaving Khayelitsha and on the return journey no passengers are dropped-off before reaching Khayelitsha.

F44 - KHAYELITSHA - IDUTYWA - From Taxi Rank at Trek Garage in Lansdowne Road Khayelitsha, left into Mew Way, left onto N2, along N2 to R300, onto R300 to N1, onto N1 to Worcester, right onto R60 through Robertson and Ashton, right to Swellendam, left onto N2, along N2 to Colchester, right into R72 to East London, left onto N2 to Idutywa and return along the same route.

F55 - KHAYELITSHA - KING WILLIAMSTOWN - From Taxi Rank at The Trek Garage in Khayelitsha, into Lansdowne Road, left into Mew Way, right onto N2, along N2 to King Williamstown and return along the same route.

F61 - KHAYELITSHA - TELLE BRIDGE - From Taxi Rank at Trek Garage in Lansdowne Road Khayelitsha, left into Mew Way, left onto N2, along N2 to R300, onto R300 to N1, onto N1 to to Colesberg, right onto R58 to Lady Grey, right onto R393 to Sterkspruit onto Palmiet at Telle Bridge and return along the same route.

L79 - KHAYELITSHA - LADY FRERE - From taxi rank at the Trek Garage in Lansdowne Road, Khayelitsha, left into Mew Way, left onto R300, onto N1 along N1 to Beaufort West into Donkin Street, right into Voortrekker Street, into R61, along R61 to Aberdeen, left onto R57 to Graaf Reinet, then along the R61 to queenstown straight to Lady Frere and return.

L80 - KHAYELITSHA - WILLOWVALE - FROM TAXI RANK AT THE TREK GARAGE IN LANSDOWNE ROAD KHAYELITSHA, LEFT INTO MEW WAY, LEFT ONTO R300, ONTO N1 ALONG N1 TO BEAUFORT WEST, INTO DONKIN STREET, RIGHT INTO VOORTREKKER STREET, INTO R61, ALONG R61 TO ABERDEEN, LEFT ONTO R57 TO GRAAFF REINET, THEN ALONG THE R61 TO QUEENSTOWN, COFIMVABA, TSOMO, NGQAMAKHWE, BUTTERWORTH, IDUTYWA STRAIGHT TO WILLOWVALE AND RETURN.

M38 - KHAYELITSHA - UMTATA - FROM KHAYELITSHA TO UMTATA VIA PAARL, WORCESTER, TOUWSRIVER, LEEU GAMKA, BEAUFORT WEST, ABERDEEN, GRAAFF REINET, CRADOCK, TARKASTAD, QUEENSTOWN AND RETURN SUBJECT TO THE CONDITION THAT NO PERSONS MAY BE PICKED UP ON THE FORWARD JOURNEY AFTER LEAVING KHAYELITSHA AND ON THE RETURN JOURNEY NO PASSENGERS MAY BE PICKED UP AFTER LEAVING UMTATA AND NOT BE SET DOWN BEFORE REACHING KHAYELITSHA.

M39 - KHAYELITSHA - EAST LONDON - FROM KHAYELITSHA VIA SOMERSET WEST, SWELLENDAM, RIVERSDALE, GEORGE, KNYSNA, HUMANSDORP, PORT ELIZABETH, GRAHAMSTOWN, PEDDIE, KING WILLIAMS TOWN TO EAST LONDON AND RETURN SUBJECT TO THE CONDITION THAT NO PERSONS MAY BE PICKED UP ON THE FORWARD JOURNEY AFTER LEAVING KHAYELITSHA AND ON THE RETURN JOURNEY NO PERSONS TO BE PICKED UP AFTER LEAVING EAST LONDON AND NOT SET DOWN BEFORE REACHING KHAYELITSHA.

M40 - KHAYELITSHA - ST MARKS - FROM KHAYELITSHA VIA PAARL, WORCESTER, TOUWSRIVER, LEEU GAMKA, BEAUFORT WEST, ABERDEEN, GRAAFF REINET, CRADOCK, TARKASTAD, QUEENSTOWN TO ST MARKS AND RETURN SUBJECT TO THE CONDITION THAT NO PERSONS MAY BE PICKED UP ON THE FORWARD JOURNEY AFTER LEAVING KHAYELITSHA AND ON THE RETURN JOURNEY NO PERSONS MAY BE SET DOWN BEFORE REACHING KHAYELITSHA.

M41 - KHAYELITSHA - EAST LONDON - FROM KHAYELITSHA VIA PAARL, WORCESTER, TOUWSRIVER, LAINGSBURG, LEEU GAMKA, BEAUFORT WEST, ABERDEEN, PEARSTON, SOMERSET EAST, COOKHOUSE, ADELAIDE, FORT BEAUFORT TO MDALA AND FROM TANDALA TO EAST LONDON VIA KING WILLIAMS TOWN AND RETURN SUBJECT TO THE CONDITION THAT NO PERSONS MAY BE PICKED UP ON THE FORWARD JOURNEY AFTER LEAVING KHAYELITSHA AND ON THE RETURN JOURNEY NO PERSONS MAY BE SET DOWN BEFORE REACHING KHAYELITSHA.

M44 - KHAYELITSHA - MATATIELE - FROM THE TAXI RANK AT THE TREK GARAGE IN LANSDOWNE ROAD KHAYELITSHA, LEFT INTO MEW WAY, LEFT ONTO R300, ONTO N1 ALONG N1 TO BEAUFORT WEST, INTO DONKIN STREET, RIGHT INTO VOORTREKKER STREET, INTO R61 TO ABERDEEN, LEFT ONTO R57 TO GRAAF REINETT, LEFT ONTO N10 TO MIDDELBURG, LEFT ONTO R58 TO STEYNSBURG, MOLTENO, DORDRECHT, ELLIOT, INDWE, MACLEAR, MOUNT FLETCHER STRAIGHT TO MATATIELE AND RETURN THE SAME ROUTE.

M51 - KHAYELITSHA - MATATIELE - FROM TAXI RANK AT THE TREK GARAGE IN LANSDOWNE ROAD KHAYELITSHA, LEFT INTO MEW-WAY, LEFT ONTO R300, ONTO N1 ALONF N1 TO BEAUFORT WEST, INTO DONKIN STREET, RIGHT INTO VOORTREKKER STREET, INTO R61 TO ABERDEEN, LEFT ONTO R57 TO GRAAF REINET, LEFT ONTO N10 TO MIDDELBURG, LEFT ONTO R58 TO STEYNSBURG, MOLTENO, DORDRECHT, ELLIOT, INDWE, MACLAER, MOUNT FLETCHER STRAIGHT TO MATATIELE AND RETURN THE SAME ROUTE.

N89 - KHAYELITSHA - CALA - FROM TAXI RANK AT THE TREK GARAGE IN LANSDOWNE ROAD KHAYELITSHA LEFT INTO MEW WAY ONTO R300, ONTO N1 ALONG N1 VIA BEAUFORT WEST INTO DONKIN STREET, RIGHT INTO VOORTREKKER ROAD STREET, INTO R61 ALONG R61 VIA ABERDEEN LEFT ONTO R57 VIA GRAAF REINET, LEFT ONTO N10 VIA MIDDLEBURG, LEFT ONTO R58 VIA STEYNSBURG, MOLTENO, DORDRECHT, ELLIOT, INDWE TO CALA AND RETURN ALONG THE SAME ROUTE.

O60 - KHAYELITSHA - MDANTSANE - FROM KHAYELITSHA LEFT INTO MEW WAY, LEFT ONTO R300, RIGHT ONTO N1 ALONG N1 TO BEAUFORT WEST RIGHT ONTO R61 TO ABERDEEN, RIGHT ONTO R63 TO KEISKAMMAHOEK, PROCEED ALONG R352 TO TANDALA, LEFT ONTO N2 TO KING WILLIAMS TOWN, RIGHT INTO WELLINGTON STREET TO TAXI RANK IN KING WILLIAMS TOWN, MDANTSANE AND RETURN THE SAME ROUTE.

O61 - KHAYELITSHA - MDANTSANE - FROM KHAYELITSHA LEFT INTO MEW WAY, RIGHT ONTO N2, PAST SOMERSET WEST, GRABOUW, CALEDON, SWELLENDAM, RIVERSDALE, GEORGE, KNYSNA, HUMANSDORP, PORT ELIZABETH, GRAHAMSTOWN TO FISH RIVER NEAR PEDDIE AND RAY, TO KING WILLIAMS TOWN MDANTSANE AND RETURN THE SAME ROUTE.

O62 - KHAYELITSHA - UMATA - FROM KHAYELITSHA LEFT ONTO R300, ONTO N1 ALONG N1 TO BEAUFORT WEST, RIGHT INTO R61 TOWARDS GRAAFF REINET, PEARSTON THROUGH JANSENVILLE, SOMERSET EAST, ADELAIDE, FORT BEAUFORT, MADALA, ALICE, KING WILLIAMSTOWN, BISHO, KOMGA, BUTTERWORTH, IDUTYWA, UMTATA AND RETURN THE SAME ROUTE.

O63 - KHAYELISTHA - QUEENSTOWN - FROM KHAYELITSHA LEFT ONTO R300 ONTO N1, ALONG N1 TO BEAUFORT WEST, RIGHT INTO R61 TOWARDS GRAAFF REINET, PEARSTON, THROUGH JANSENVILLE, SOMERSET EAST, ADELAIDE, FORT BEAUFORT, TURN LEFT SEYMOUR, SADA, WHITTLESEA, CATHCART, QUEENSTOWN AND RETURN THE SAME ROUTE.

O64 - KHAYELITSHA - EAST LONDON - FROM KHAYELITSHA LEFT INTO MEW WAY, RIGHT ONTO N2, PAST SOMERSET WEST, GRABOUW, CALEDON, SWELLENDAM, RIVERSDALE, GEORGE, KNYSNA, HUMANSDORP, PORT ELIZABETH, GRAHAMSTOWN, FORT BEAUFORT, ALICE, KING WILLIAMS TOWN, MDANTSANE TO EAST LONDON AND RETURN THE SAME ROUTE.

P74 - KHAYELITSHA - EAST LONDON - FROM KHAYELITSHA LEFT INTO MEW WAY RIGHT ONTO N2, PAST SOMERSET WEST, GRABOUW, CALEDON, SWELLENDAM, RIVERDALE, GEORGE, KNYSNA, HUMANSDORP, PORT ELIZABETH, GRAHAMSTOWN, FORT BEAUFORT, ALICE, KING WILLIAMS TOWN, MDANTSANE TO EAST LONDON AND RETURN THE SAME ROUTE.

R28 - KHAYELITSHA - TSOLO - FROM KHAYELITSHA, LEFT INTO LANSDOWNE ROAD, LEFT INTO MEW WAY, LEFT ONTO N2 OFF - RAMP TO THE R300, ONTO N1 TO BEAUFORT WEST INTO DONKIN STREET, RIGHT INTO VOORTREKKER INTO R61 TO ABERDEEN, LEFT ONTO R57 TO GRAAF REINET LEFT ONTO N10 TO MIDDELBURG, LEFT ONTO R58 TO STEYNBURG, MOLTENO, DORDRECHT, ELLIOT, MACLEAR, TSOLO AND RETURN ALONG THE SAME ROUTE.

R29 - KHAYELITSHA - EAST LONDON - FROM KHAYELITSHA, LEFT INTO LANSDOWNE ROAD, LEFT INTO MEW WAY, RIGHT ONTO N2 PROCEED ALONG THE N2 PAST SOMERSET WEST, GRABOUW, CALEDON, SWELLENDAM, RIVERSDAL, GEORGE, KNYSNA, HUMANSDORP, PORT ELIZABETH, GRAHAMSTOWN, FORT BEAUFORT, ALICE, KING WILLIAMS TOWN, MDANTSANE, EAST LONDON AND RETURN ALONG THE SAME ROUTE.

R30 - KHAYELITSHA - UMTATA - FROM KHAYELITSHA LEFT INTO LANSDOWNE ROAD, LEFT INTO MEW WAY, LEFT ONTO N2 OFF - RAMP TO THE R300 ONTO N1 TO BEAUFORT WEST RIGHT ONTO R61 TOWARDS GRAAF REINET, PEARSTON THROUGH JANSENSVILLE, SOMERSET EAST, ADELAIDE, ALICE, FORT BEAUFORT, MADALA, KING WILLIAMS TOWN, BISHO, MDANTSANE, EAST LONDON AND RETURN ALONG THE SAME ROUTE.

S37 - KHAYELITSHA - EAST LONDON - FROM KHAYELITSHA, LEFT INTO LANSDOWNE ROAD, LEFT INTO MEW WAY, LEFT ONTO N2 OFF-RAMP TO THE R300, ONTO THE N1 PROCEED ALONG THE N1 TO BEAUFORT WEST, RIGHT INTO R61 TOWARDS GRAAF REINET, PEARSTON THROUGH JANSENVILLE, SOMERSET EAST, ADELAIDE, ALICE, FORT BEAUFORT, MADALA, KING WILLIAMS TOWN, BISHO, MDANTSANE, EAST LONDON AND RETURN ALONG THE SAME ROUTE.

S38 - KHAYELITSHA - TELLE BRIDGE - FROM KHAYELITSHA, LEFT INTO LANSDOWNE ROAD, LEFT INTO MEW WAY, LEFT ONTO N2 OFF-RAMP TO THE R300, ONTO THE N1 PROCEED ALONG THE N1 TO BEAUFORT WEST, THREE SISTERS, RICHMOND, HANOVER, COLESBURG, VENTERSTAD, BURGERSDORP, ALIWAL NORTH, LADY GREY RIGHT ONTO R393 TO STERKSPRUIT, PALMIET AT TELLE BRIDGE AND RETURN.

S39 - KHAYELITSHA - UMTATA - FROM KHAYELITSHA, LEFT INTO LANSDOWNE ROAD, LEFT INTO MEW WAY, LEFT ONTO N2 OFF-RAMP TO THE R300, ONTO N1 TO BEAUFORT WEST INTO DONKIN STREET, RIGHT INTO VOORTREKKER ROAD INTO R61 ALONG R61 TO ABERDEEN, LEFT ONTO R57 TO GRAAF REINET THEN ALONG THE R61 TO QUEENSTOWN, COFIMVABA, ENGCOBO STRAIGHT TO UMTATA AND RETURN.

S52 - KHAYELITSHA - EAST LONDON - From Khayelitsha , left into Lansdowne Road, left into Mew Way, left onto N2 off-ramp to the R300, onto the N1 procered along the N1 to Beayfort West, right into R61 towards Graaf Reinet, Pearston through Jansenville, Somerset East, Adelaide, Alice, Fort Beaufort, Madala, King Williams Town, Bisho, Mdantsane, East London and return along the same route.

S61 - KHAYELITSHA - TSOLO - From Khayelitsha, left into Lansdowne Road, left into Mew Way, left onto N2 off-ramp to the R300, onto N1 to Beaufort West into Donkin Street, right into Voortrekker Road into R61 to Aberdeen, left onto R57 to Graaf Reinet left onto N10 to Middelburg, left onto R58 to Steynburg, Molteno, Dordrecht, Elliot, Indwe, Maclear, Tsolo and return along the same route.

S74 - KHAYELITSHA - TELLE BRIDGE - From Khayelitsha, left into Lansdowne Road, left into Mew Way, left onto N2 off-ramp to the R300, onto the N1 proceed along the N1 to Beaufort West, Three Sisters, Richmond, Hanover, Colesburg, Venterstad, Burgersdorp, Aliwal North, Lady Grey, right onto R393 to Sterkspruit, Palmiet at Telle Bridge and return.

S75 - KHAYELITSHA - UMTATA - FROM KHAYELITSHA, LEFT INTO LANSDOWNE ROAD, LEFT INTO MEW WAY, LEFT ONTO N2 OFF-RAMP TO THE R300, ONTO N1 TO BEAUFORT WEST INTO DONKIN STREET, RIGHT INTO VOORTREKKER ROAD INTO R61 ALONG R61 TO ABERDEEN, LEFT ONTO R57 TO GRAAF REINET THEN ALONG THE R61 TO QUEENSTOWN, COFIMVABA, ENGCOBO STRAIGHT TO UMTATA AND RETURN.

W24 - KHAYELITSHA - UMTATA - From Khayelitsha Site C Long Distance Minibus Taxi Rank, situated off Solomon Tshuku Avenue, left into Solomon Tshuku, left into Jephta K Mosemela Road, left onto Mew Way, left onto N2 off-ramp onto the N2, proceed straight along the N2, right onto R300 off-ramp straight onto the R300, right onto N1 off-ramp, proceed straight onto the N1 Off-ramp, proceed straight onto the N1 towards Beaufort West, Aberdeen, Graaff-Reinet, Cradock, Sada, Queenstown, Cofimvaba, Engcobo to Umtata and return along the same route.

W25 - KHAYELITSHA - UMTATA - From Khayelitsha Site C Long Distance Minibus Taxi Rank, situated off Solomon Tshuku Avenue, left into Solomon Tshuku, left into Jephta K Masemola Road, left onto Mew Way, left onto N2 Off-Ramp onto the N2, proceed straight along the N2, right onto R300 off-ramp straight onto the R300, right onto N1 off-ramp, proceed straight onto the N1 towards Beaufort West, Aberdeen, Graaff-Reinet, Cradock, Sada, Queenstown, Cofimvaba, Tsomo, Butterworth, Idutywa, Centane, Willowvale to Umtata and return along the same route.

App. No:	2020-01-1129	App. Type:	Apply for a New Operating Licence
Applicant:	MAKAMBA, MVOTI MZUKISI L	Seating Capacity:	15
ld No:	7101035877082	Address:	6507 MADUBELA STREET, SAMORA MACHEL, 7784

Licence No:

#### Local Minibus Taxi

611 - KHAYELITSHA - SOMERSET WEST - From The Taxi Rank in Khayelitsha, left into Baden Powell Drive, along Baden Powell Drive, right onto N2, along N2, left into Victoria Road Somerset West, right into Andries Pretoruis Street to Taxi Rank at O K Bazaars in Somerset West and return along the same route subject to the following conditions: no passengers are loaded at Somerset West and that no ranking takes place in Somerset West.

D98 - KHAYELITSHA - GRABOUW - From Taxi Rank in Site C Khayelitsha, into Hoza Street, left into Lansdowne Road Ext, left into Baden Powell Drive, right onto N2, along N2, left into Ou Kaapse Road Grabouw, into Main Road to Taxi Rank at the Plain Grabouw and return along the same route subject to the condition that no passengers are picked up after leaving Khayelitsh on the forward journey and on the return journey no passengers are dropped off before reaching Khayelitsha.

E77 - KHAYELITSHA - KAYAMANDI - From Taxi Rank in Khayelitsha, right into Hoza Road, left into Lansdowne Road, left into Mew Way, right onto N2, left into R310 (Baden Powell Drive), right into M12, left into Adam Tas Road, left into Bird Road (R304), left into Masithandane Road to Taxi Rank in Kayamandi and return along the same route.

E78 - KHAYELITSHA - MBEKWENI - From Taxi Rank in Khayelitsha, right into Hoza Road, left into Lansdowne Road, left into Mew Way, right onto N2, left into R310 (Baden Powell Drive), right into M12, left into Adam Tas Road, left into Bird Road (R304), left into Masithandane Road, back left into Bird Road (R304), along R304, left onto N1, along N1, left into Jan Van Riebeeck Drive (R301), left into Oosbosch Street, right into Drommedaris Street, into Madikane Street, left into Sun Street to Taxi Rank in Mbekweni and return along the same route.

E79 - KUWAIT - HARARE - From Taxi Rank in Site C Kuwait, left into Solomon Tshuku Street, left into Maphongwana Ave, right into Lansdowne Road, into Luzuko and Driftsand, into Old Faure Road, back into Lansdowne Road, right into Mew Way, left into Pama Road, right into Kusana Road, right into Makabeni Road, left into Spine Road, left into Ntlazane Road, right into Steve Biko Road, left into Bukwayo Road, right into Numo Road, right into Funza Street, into Kuyasa, into Walter Sisulu Road, into Makaya Oscar Mpetha, into Tambo Road, into Batandwa Ndondo Road to Harare and return along the same route.

E80 - KUWAIT - MAKAZA - From Taxi Rank in Site C Kuwait, left into Solomon Tshuku Street, left into Maphongwana Ave, right into Lansdowne Road, into Luzuko and Driftsand, into Old Faure Road, back into Lansdowne Road, right into Mew Way, left into Pama Road, right into Kusana Road, right into Makabeni Road, left into Spine Road, into Lwandle Drive, into Albertina Sisulu, into Mongezi Road, into Lawulo, right into Lansdowne Road, right into Lindela Road to Makaza and return along the same route.

E81 - KUWAIT - MACASSAR - From Taxi Rank in Site C Kuwait, right into Solomon Tshuku Street, left into Lansdowne Road, right into Mew Way, left into Pama Road, left into Bonga Drive (M45), into Sulani Drive, into Nyathi Ave, into Lansdowne Road, right into Fukutha Road, into Cekecha Road to Macassar and return along the same route.

H87 - KHAYELITSHA - MBEKWENI VIA KAYAMANDI - From Khayelitsha taxi rank turn right into Hoza Road, left into Lansdowne Road, left into Mew Way, right into N2, left into R310 Baden Powell Drive, right into M12, left into Adam Tas Road, left into Bird Road R304, left into Matsithandane Road to Kayamandi taxi rankproceed to Paarl, , through to Kayamandi turn back left into Bird Road, R304, left tinto N1, left into Jan Van Riebeeck Drive, R301, left into Oosbosch Street, right into Drommedaris Street joining Madikane Street, left into Sun Street to Mbekweni taxi rank and return via the same route subject to the conditions: (a) that no passengers to embark in the Stellenbosch areas. (b) not more thatn five (5) vehicles per day on this route. (c) this authority is only valid on Saturdays and Sundays.

171 - KHAYELITSHA - GRABOUW - From Vuyani taxi rank, turn right into Spine Road, turn right into N2, turn left into South Rock View which becomes the Main Road, turn left into Grabouw taxi rank and return via the same route.

P26 - KHAYELITSHA - STELLENBOSCH - FROM KHAYELITSHA TAXI RANK INTO BADEN POWEL DRIVE ALONG BADEN POWELL DRIVE RIGHT ONTO ANNADALE ROAD LEFT ONTO BOULEVARD ROAD R44 ALONG BOULEVARD R44 RIGHT INTO DORP STREET ALONG DORP STREET TO TAXI RANK IN STELLENBOSCH AND RETURN ALONG THE SAME ROUTE.

P27 - KHAYELITSHA - STELLENBOSCH - FROM KHAYELITSHA TAXI RANK LEFT INTO BADEN POWELL DRIVE ALONG BADEN POWELL RIGHT INTO ADAMS TAS ROAD ALONG ADAM TAS ROAD RIGHT INTO DORP STREET TO TAXI RANK IN STELLENBOSCH AND RETURN ALONG THE SAME ROUTE.

P51 - BELLVILLE - LANGA - FROM BELLVILLE TAXI RANK, CHARL MALAN STREET, LEFT VOORTREKKER ROAD, LEFT VANGUARD DRIVE, RIGHT TO LANGA TAXI RANK AND RETURN ALONG THE SAME ROUTE.

R96 - KHAYELITSHA - SOMERSET WEST VIA SOMERSET MALL - FROM KHAYELITSHA MINIBUS TAXI RANK (MAKHAZA) SITUATED ON TH C/O LANSDOWNE ROAD AND TUTU AVENUEM LEFT INTO LANSDOWNE ROAD, LEFT INTO BADEN POWELL ROAD, PROCEED ALONG BADEN POWELL ROAD, RIGHT ONTO THE N2 PROCEED STRAIGHT ALONG THE N2 THEN TURN LEFT ONTO R44 (BROADWAY ROAD) OFF-RAMP RIGHT INTO BROADWAY ROAD, LEFT INTO SOMERSET MALL (DROP OFF ONLY) PROCEED INTO DE BEERS AVENUE, OVER DE BEERS AVENUE STRAIGHT INTO LINK ROAD, RIGHT INTO VICTORIA ROAD PROCEED STRAIGHT ALONG VICTORIA ROAD, RIGHT INTO REITZ STREET, LEFT INTO CHURCH STREET TO SOMERSET WEST PUBLIC TRANSPORT INTERCHANGE (DROP OFF ONLY). SUBJECT TO THE CONDITION THAT NO LOADI OR RANKING TAKES PLACE IN SOMERSET WEST AREA.

S18 - KHAYELITSHA - STELLENBOSCH - From Khayelitsha taxi rank left to Baden Powell Drive, right to Adam Tas road, right to Merriman Street, right to Bird Street into Meul Street, left to Piet Retief Street, right into Vrede Street and left into Koch Street into Van Reed Street, left into R44 and right into Annandale joining Baden Powell Drive then return to Khayelitsha.

# Long Distance (Unscheduled)

536 - KHAYELITSHA - UMTATA - From the Trek Garage in Lansdowne Road Khayelitsha, left into Mew Way, left onto N2, left onto R300, onto N1, along N1 until Beaufort West, right into R61, along R61 until Umtata, R61 becomes Main Road Umtata to Taxi Rank in Main Road Umtata and return along the same route.

537 - KHAYELITSHA - EAST LONDON - From the Trek Garage in Lansdowne Road Khayelitsha, left into Mew Way, left onto N2, left onto R300, onto N1, along N1 until Beaufort West, right into R61, along R61 towards Graaff Reinette, turn right to Port Elizabeth, through Jansenville, Somerset East, Adelaide, Fort Beaufort, Madala, Alice, King Williams Town to East London and return along the same route.

C38 - KHAYELITSHA - QUEENSTOWN - From the Taxi Rank at the Trek Garage in Lansdowne Road Khayelitsha, left into Mew Way, left onto R300, onto N1, along N1 to Beaufort West, into Donkin Street, right into Voortrekker Street, into R61, along R61 to Aberdeen, left onto R57 to Graaff Reinet, then along the R61 to Queenstown, right into Robertson Road, right into Calderwood Street to Taxi Rank in Calderwood Street Queenstown and return along the same route.

E20 - KHAYELITSHA - TSOLO - From Taxi Rank at The Trek Garage Khayelitsha, into Lansdowne Road, left into Mew Way, left onto N2, along N2, left onto R300 towards N1, onto N1, along N1 to Richmond, right onto R398, along R398 to Middelburg, onto R56, along R56 to Indwe, right onto R396, along R396 to Taxi Rank at Tsolo and return along the same route.

E8 - KHAYELITSHA - EAST LONDON - From Taxi Rank at The Trek Garage in Khayelitsha, into Lansdowne Road, left into Mew Way, right onto N2, along N2 to Port Elizabeth, into R72, along R72 to Taxi Rank in East London and return along the same route.

E9 - KHAYELITSHA - EAST LONDON - From Taxi Rank at The Trek Garage in Khayelitsha, into Lansdowne Road, left into Mew Way, right onto N2, along N2 to King Williamstown, along N2 to the Amalinda off-ramp inEast London, proceed along the off-ramp to the Stop Street, turn right into Voortrekker Road and proceed along Voortrekker Road which becomes Amalinda Main Road to the Frere Hospital, turn right into Lennox Road and proceed to the 4 Way stop at the Oriental Plaza, proceed along Milner Road to the Stop Street, turn right into St. John's Road to the robot, then turn left into Nort West Express Way, proceed along North West Express Way which becomes Buffalo Street, turn into East London taxi City rank and return along the same route.

E97 - KHAYELITSHA - MDANTSANE - From Taxi Rank at The Trek Garage in Khayelitsha, into Lansdowne Road, left into Mew Way, right onto N2, along N2 to Port Elizabeth, into R72, along R72 to Taxi Rank in Mdantsane and return along the same route subject to the condition that on the forward journey no passengers are picked -up after leaving Khayelitsha and on the return journey no passengers are dropped-off before reaching Khayelitsha.

E98 - KHAYELITSHA - UMTATA - From the Taxi Rank at the Trek Garage in Lansdowne Road Khayelitsha, left into Mew Way, left onto R300, onto N1, along N1 to Beaufort West, into Donkin Street, right into Voortrekker Street, into R61, along R61 to Aberdeen, left onto R57 to Graaff Reinet, then along the R61 to Queenstown, right into Robertson Road, right into Calderwood Street to Taxi Rank in Calderwood Street Queenstown, into R61 to Taxi Rank in Umtata and return along the same route.

E99 - KHAYELITSHA - MDANTSANE - From the Trek Garage in Lansdowne Road Khayelitsha, left into Mew Way, left onto N2, left onto R300, onto N1, along N1 to Beaufort West, right into R61, along R61 towards Graaff Reinette, turn right to Port Elizabeth, through Jansenville, Somerset East, Adelaide, Fort Beaufort, Madala, Alice, King Williams Town to Mdantsane and return along the same route subject to the condition that on the forward journey no passengers are picked -up after leaving Khayelitsha and on the return journey no passengers are dropped-off before reaching Khayelitsha.

F44 - KHAYELITSHA - IDUTYWA - From Taxi Rank at Trek Garage in Lansdowne Road Khayelitsha, left into Mew Way, left onto N2, along N2 to R300, onto R300 to N1, onto N1 to Worcester, right onto R60 through Robertson and Ashton, right to Swellendam, left onto N2, along N2 to Colchester, right into R72 to East London, left onto N2 to Idutywa and return along the same route.

F55 - KHAYELITSHA - KING WILLIAMSTOWN - From Taxi Rank at The Trek Garage in Khayelitsha, into Lansdowne Road, left into Mew Way, right onto N2, along N2 to King Williamstown and return along the same route.

F61 - KHAYELITSHA - TELLE BRIDGE - From Taxi Rank at Trek Garage in Lansdowne Road Khayelitsha, left into Mew Way, left onto N2, along N2 to R300, onto R300 to N1, onto N1 to to Colesberg, right onto R58 to Lady Grey, right onto R393 to Sterkspruit onto Palmiet at Telle Bridge and return along the same route.

L79 - KHAYELITSHA - LADY FRERE - From taxi rank at the Trek Garage in Lansdowne Road, Khayelitsha, left into Mew Way, left onto R300, onto N1 along N1 to Beaufort West into Donkin Street, right into Voortrekker Street, into R61, along R61 to Aberdeen, left onto R57 to Graaf Reinet, then along the R61 to queenstown straight to Lady Frere and return.

L80 - KHAYELITSHA - WILLOWVALE - FROM TAXI RANK AT THE TREK GARAGE IN LANSDOWNE ROAD KHAYELITSHA, LEFT INTO MEW WAY, LEFT ONTO R300, ONTO N1 ALONG N1 TO BEAUFORT WEST, INTO DONKIN STREET, RIGHT INTO VOORTREKKER STREET, INTO R61, ALONG R61 TO ABERDEEN, LEFT ONTO R57 TO GRAAFF REINET, THEN ALONG THE R61 TO QUEENSTOWN, COFIMVABA, TSOMO, NGQAMAKHWE, BUTTERWORTH, IDUTYWA STRAIGHT TO WILLOWVALE AND RETURN.

M38 - KHAYELITSHA - UMTATA - FROM KHAYELITSHA TO UMTATA VIA PAARL, WORCESTER, TOUWSRIVER, LEEU GAMKA, BEAUFORT WEST, ABERDEEN, GRAAFF REINET, CRADOCK, TARKASTAD, QUEENSTOWN AND RETURN SUBJECT TO THE CONDITION THAT NO PERSONS MAY BE PICKED UP ON THE FORWARD JOURNEY AFTER LEAVING KHAYELITSHA AND ON THE RETURN JOURNEY NO PASSENGERS MAY BE PICKED UP AFTER LEAVING UMTATA AND NOT BE SET DOWN BEFORE REACHING KHAYELITSHA.

M39 - KHAYELITSHA - EAST LONDON - FROM KHAYELITSHA VIA SOMERSET WEST, SWELLENDAM, RIVERSDALE, GEORGE, KNYSNA, HUMANSDORP, PORT ELIZABETH, GRAHAMSTOWN, PEDDIE, KING WILLIAMS TOWN TO EAST LONDON AND RETURN SUBJECT TO THE CONDITION THAT NO PERSONS MAY BE PICKED UP ON THE FORWARD JOURNEY AFTER LEAVING KHAYELITSHA AND ON THE RETURN JOURNEY NO PERSONS TO BE PICKED UP AFTER LEAVING EAST LONDON AND NOT SET DOWN BEFORE REACHING KHAYELITSHA.

M40 - KHAYELITSHA - ST MARKS - FROM KHAYELITSHA VIA PAARL, WORCESTER, TOUWSRIVER, LEEU GAMKA, BEAUFORT WEST, ABERDEEN, GRAAFF REINET, CRADOCK, TARKASTAD, QUEENSTOWN TO ST MARKS AND RETURN SUBJECT TO THE CONDITION THAT NO PERSONS MAY BE PICKED UP ON THE FORWARD JOURNEY AFTER LEAVING KHAYELITSHA AND ON THE RETURN JOURNEY NO PERSONS MAY BE SET DOWN BEFORE REACHING KHAYELITSHA.

M41 - KHAYELITSHA - EAST LONDON - FROM KHAYELITSHA VIA PAARL, WORCESTER, TOUWSRIVER, LAINGSBURG, LEEU GAMKA, BEAUFORT WEST, ABERDEEN, PEARSTON, SOMERSET EAST, COOKHOUSE, ADELAIDE, FORT BEAUFORT TO MDALA AND FROM TANDALA TO EAST LONDON VIA KING WILLIAMS TOWN AND RETURN SUBJECT TO THE CONDITION THAT NO PERSONS MAY BE PICKED UP ON THE FORWARD JOURNEY AFTER LEAVING KHAYELITSHA AND ON THE RETURN JOURNEY NO PERSONS MAY BE SET DOWN BEFORE REACHING KHAYELITSHA.

M44 - KHAYELITSHA - MATATIELE - FROM THE TAXI RANK AT THE TREK GARAGE IN LANSDOWNE ROAD KHAYELITSHA, LEFT INTO MEW WAY, LEFT ONTO R300, ONTO N1 ALONG N1 TO BEAUFORT WEST, INTO DONKIN STREET, RIGHT INTO VOORTREKKER STREET, INTO R61 TO ABERDEEN, LEFT ONTO R57 TO GRAAF REINETT, LEFT ONTO N10 TO MIDDELBURG, LEFT ONTO R58 TO STEYNSBURG, MOLTENO, DORDRECHT, ELLIOT, INDWE, MACLEAR, MOUNT FLETCHER STRAIGHT TO MATATIELE AND RETURN THE SAME ROUTE.

M51 - KHAYELITSHA - MATATIELE - FROM TAXI RANK AT THE TREK GARAGE IN LANSDOWNE ROAD KHAYELITSHA, LEFT INTO MEW-WAY, LEFT ONTO R300, ONTO N1 ALONF N1 TO BEAUFORT WEST, INTO DONKIN STREET, RIGHT INTO VOORTREKKER STREET, INTO R61 TO ABERDEEN, LEFT ONTO R57 TO GRAAF REINET, LEFT ONTO N10 TO MIDDELBURG, LEFT ONTO R58 TO STEYNSBURG, MOLTENO, DORDRECHT, ELLIOT, INDWE, MACLAER, MOUNT FLETCHER STRAIGHT TO MATATIELE AND RETURN THE SAME ROUTE.

N89 - KHAYELITSHA - CALA - FROM TAXI RANK AT THE TREK GARAGE IN LANSDOWNE ROAD KHAYELITSHA LEFT INTO MEW WAY ONTO R300, ONTO N1 ALONG N1 VIA BEAUFORT WEST INTO DONKIN STREET, RIGHT INTO VOORTREKKER ROAD STREET, INTO R61 ALONG R61 VIA ABERDEEN LEFT ONTO R57 VIA GRAAF REINET, LEFT ONTO N10 VIA MIDDLEBURG, LEFT ONTO R58 VIA STEYNSBURG, MOLTENO, DORDRECHT, ELLIOT, INDWE TO CALA AND RETURN ALONG THE SAME ROUTE.

060 - KHAYELITSHA - MDANTSANE - FROM KHAYELITSHA LEFT INTO MEW WAY, LEFT ONTO R300, RIGHT ONTO N1 ALONG N1 TO BEAUFORT WEST RIGHT ONTO R61 TO ABERDEEN, RIGHT ONTO R63 TO KEISKAMMAHOEK, PROCEED ALONG R352 TO TANDALA, LEFT ONTO N2 TO KING WILLIAMS TOWN, RIGHT INTO WELLINGTON STREET TO TAXI RANK IN KING WILLIAMS TOWN, MDANTSANE AND RETURN THE SAME ROUTE.

O61 - KHAYELITSHA - MDANTSANE - FROM KHAYELITSHA LEFT INTO MEW WAY, RIGHT ONTO N2, PAST SOMERSET WEST, GRABOUW, CALEDON, SWELLENDAM, RIVERSDALE, GEORGE, KNYSNA, HUMANSDORP, PORT ELIZABETH, GRAHAMSTOWN TO FISH RIVER NEAR PEDDIE AND RAY, TO KING WILLIAMS TOWN MDANTSANE AND RETURN THE SAME ROUTE.

O62 - KHAYELITSHA - UMATA - FROM KHAYELITSHA LEFT ONTO R300, ONTO N1 ALONG N1 TO BEAUFORT WEST, RIGHT INTO R61 TOWARDS GRAAFF REINET, PEARSTON THROUGH JANSENVILLE, SOMERSET EAST, ADELAIDE, FORT BEAUFORT, MADALA, ALICE, KING WILLIAMSTOWN, BISHO, KOMGA, BUTTERWORTH, IDUTYWA, UMTATA AND RETURN THE SAME ROUTE.

O63 - KHAYELISTHA - QUEENSTOWN - FROM KHAYELITSHA LEFT ONTO R300 ONTO N1, ALONG N1 TO BEAUFORT WEST, RIGHT INTO R61 TOWARDS GRAAFF REINET, PEARSTON, THROUGH JANSENVILLE, SOMERSET EAST, ADELAIDE, FORT BEAUFORT, TURN LEFT SEYMOUR, SADA, WHITTLESEA, CATHCART, QUEENSTOWN AND RETURN THE SAME ROUTE.

O64 - KHAYELITSHA - EAST LONDON - FROM KHAYELITSHA LEFT INTO MEW WAY, RIGHT ONTO N2, PAST SOMERSET WEST, GRABOUW, CALEDON, SWELLENDAM, RIVERSDALE, GEORGE, KNYSNA, HUMANSDORP, PORT ELIZABETH, GRAHAMSTOWN, FORT BEAUFORT, ALICE, KING WILLIAMS TOWN, MDANTSANE TO EAST LONDON AND RETURN THE SAME ROUTE.

P74 - KHAYELITSHA - EAST LONDON - FROM KHAYELITSHA LEFT INTO MEW WAY RIGHT ONTO N2, PAST SOMERSET WEST, GRABOUW, CALEDON, SWELLENDAM, RIVERDALE, GEORGE, KNYSNA, HUMANSDORP, PORT ELIZABETH, GRAHAMSTOWN, FORT BEAUFORT, ALICE, KING WILLIAMS TOWN, MDANTSANE TO EAST LONDON AND RETURN THE SAME ROUTE.

R28 - KHAYELITSHA - TSOLO - FROM KHAYELITSHA, LEFT INTO LANSDOWNE ROAD, LEFT INTO MEW WAY, LEFT ONTO N2 OFF - RAMP TO THE R300, ONTO N1 TO BEAUFORT WEST INTO DONKIN STREET, RIGHT INTO VOORTREKKER INTO R61 TO ABERDEEN, LEFT ONTO R57 TO GRAAF REINET LEFT ONTO N10 TO MIDDELBURG, LEFT ONTO R58 TO STEYNBURG, MOLTENO, DORDRECHT, ELLIOT, MACLEAR, TSOLO AND RETURN ALONG THE SAME ROUTE.

R29 - KHAYELITSHA - EAST LONDON - FROM KHAYELITSHA, LEFT INTO LANSDOWNE ROAD, LEFT INTO MEW WAY, RIGHT ONTO N2 PROCEED ALONG THE N2 PAST SOMERSET WEST, GRABOUW, CALEDON, SWELLENDAM, RIVERSDAL, GEORGE, KNYSNA, HUMANSDORP, PORT ELIZABETH, GRAHAMSTOWN, FORT BEAUFORT, ALICE, KING WILLIAMS TOWN, MDANTSANE, EAST LONDON AND RETURN ALONG THE SAME ROUTE.

R30 - KHAYELITSHA - UMTATA - FROM KHAYELITSHA LEFT INTO LANSDOWNE ROAD, LEFT INTO MEW WAY, LEFT ONTO N2 OFF - RAMP TO THE R300 ONTO N1 TO BEAUFORT WEST RIGHT ONTO R61 TOWARDS GRAAF REINET, PEARSTON THROUGH JANSENSVILLE, SOMERSET EAST, ADELAIDE, ALICE, FORT BEAUFORT, MADALA, KING WILLIAMS TOWN, BISHO, MDANTSANE, EAST LONDON AND RETURN ALONG THE SAME ROUTE.

S37 - KHAYELITSHA - EAST LONDON - FROM KHAYELITSHA, LEFT INTO LANSDOWNE ROAD, LEFT INTO MEW WAY, LEFT ONTO N2 OFF-RAMP TO THE R300, ONTO THE N1 PROCEED ALONG THE N1 TO BEAUFORT WEST, RIGHT INTO R61 TOWARDS GRAAF REINET, PEARSTON THROUGH JANSENVILLE, SOMERSET EAST, ADELAIDE, ALICE, FORT BEAUFORT, MADALA, KING WILLIAMS TOWN, BISHO, MDANTSANE, EAST LONDON AND RETURN ALONG THE SAME ROUTE.

S38 - KHAYELITSHA - TELLE BRIDGE - FROM KHAYELITSHA, LEFT INTO LANSDOWNE ROAD, LEFT INTO MEW WAY, LEFT ONTO N2 OFF-RAMP TO THE R300, ONTO THE N1 PROCEED ALONG THE N1 TO BEAUFORT WEST, THREE SISTERS, RICHMOND, HANOVER, COLESBURG, VENTERSTAD, BURGERSDORP, ALIWAL NORTH, LADY GREY RIGHT ONTO R393 TO STERKSPRUIT, PALMIET AT TELLE BRIDGE AND RETURN.


S39 - KHAYELITSHA - UMTATA - FROM KHAYELITSHA, LEFT INTO LANSDOWNE ROAD, LEFT INTO MEW WAY, LEFT ONTO N2 OFF-RAMP TO THE R300, ONTO N1 TO BEAUFORT WEST INTO DONKIN STREET, RIGHT INTO VOORTREKKER ROAD INTO R61 ALONG R61 TO ABERDEEN, LEFT ONTO R57 TO GRAAF REINET THEN ALONG THE R61 TO QUEENSTOWN, COFIMVABA, ENGCOBO STRAIGHT TO UMTATA AND RETURN.

S52 - KHAYELITSHA - EAST LONDON - From Khayelitsha , left into Lansdowne Road, left into Mew Way, left onto N2 off-ramp to the R300, onto the N1 procered along the N1 to Beayfort West, right into R61 towards Graaf Reinet, Pearston through Jansenville, Somerset East, Adelaide, Alice, Fort Beaufort, Madala, King Williams Town, Bisho, Mdantsane, East London and return along the same route.

S61 - KHAYELITSHA - TSOLO - From Khayelitsha, left into Lansdowne Road, left into Mew Way, left onto N2 off-ramp to the R300, onto N1 to Beaufort West into Donkin Street, right into Voortrekker Road into R61 to Aberdeen, left onto R57 to Graaf Reinet left onto N10 to Middelburg, left onto R58 to Steynburg, Molteno, Dordrecht, Elliot, Indwe, Maclear, Tsolo and return along the same route.

# **CONTINUES ON PAGE 130 - PART 2**

This gazette is also available free online at www.gpwonline.co.za



S74 - KHAYELITSHA - TELLE BRIDGE - From Khayelitsha, left into Lansdowne Road, left into Mew Way, left onto N2 off-ramp to the R300, onto the N1 proceed along the N1 to Beaufort West, Three Sisters, Richmond, Hanover, Colesburg, Venterstad, Burgersdorp, Aliwal North, Lady Grey, right onto R393 to Sterkspruit, Palmiet at Telle Bridge and return.

S75 - KHAYELITSHA - UMTATA - FROM KHAYELITSHA, LEFT INTO LANSDOWNE ROAD, LEFT INTO MEW WAY, LEFT ONTO N2 OFF-RAMP TO THE R300, ONTO N1 TO BEAUFORT WEST INTO DONKIN STREET, RIGHT INTO VOORTREKKER ROAD INTO R61 ALONG R61 TO ABERDEEN, LEFT ONTO R57 TO GRAAF REINET THEN ALONG THE R61 TO QUEENSTOWN, COFIMVABA, ENGCOBO STRAIGHT TO UMTATA AND RETURN.

W24 - KHAYELITSHA - UMTATA - From Khayelitsha Site C Long Distance Minibus Taxi Rank, situated off Solomon Tshuku Avenue, left into Solomon Tshuku, left into Jephta K Mosemela Road, left onto Mew Way, left onto N2 off-ramp onto the N2, proceed straight along the N2, right onto R300 off-ramp straight onto the R300, right onto N1 off-ramp, proceed straight onto the N1 Off-ramp, proceed straight onto the N1 towards Beaufort West, Aberdeen, Graaff-Reinet, Cradock, Sada, Queenstown, Cofimvaba, Engcobo to Umtata and return along the same route.

W25 - KHAYELITSHA - UMTATA - From Khayelitsha Site C Long Distance Minibus Taxi Rank, situated off Solomon Tshuku Avenue, left into Solomon Tshuku, left into Jephta K Masemola Road, left onto Mew Way, left onto N2 Off-Ramp onto the N2, proceed straight along the N2, right onto R300 off-ramp straight onto the R300, right onto N1 off-ramp, proceed straight onto the N1 towards Beaufort West, Aberdeen, Graaff-Reinet, Cradock, Sada, Queenstown, Cofimvaba, Tsomo, Butterworth, Idutywa, Centane, Willowvale to Umtata and return along the same route.

App. No:	2020-01-1133	App. Type:	Apply for a New Operating Licence
Applicant:	SHENXANI, BW	Seating Capacity:	
ld No:	7303105576087	Address:	34980 Cula Street, Harare, Khayelitsha, 7784

#### Licence No:

# Local Minibus Taxi

611 - KHAYELITSHA - SOMERSET WEST - From The Taxi Rank in Khayelitsha, left into Baden Powell Drive, along Baden Powell Drive, right onto N2, along N2, left into Victoria Road Somerset West, right into Andries Pretoruis Street to Taxi Rank at O K Bazaars in Somerset West and return along the same route subject to the following conditions: no passengers are loaded at Somerset West and that no ranking takes place in Somerset West.

D98 - KHAYELITSHA - GRABOUW - From Taxi Rank in Site C Khayelitsha, into Hoza Street, left into Lansdowne Road Ext, left into Baden Powell Drive, right onto N2, along N2, left into Ou Kaapse Road Grabouw, into Main Road to Taxi Rank at the Plain Grabouw and return along the same route subject to the condition that no passengers are picked up after leaving Khayelitsh on the forward journey and on the return journey no passengers are dropped off before reaching Khayelitsha.

E77 - KHAYELITSHA - KAYAMANDI - From Taxi Rank in Khayelitsha, right into Hoza Road, left into Lansdowne Road, left into Mew Way, right onto N2, left into R310 (Baden Powell Drive), right into M12, left into Adam Tas Road, left into Bird Road (R304), left into Masithandane Road to Taxi Rank in Kayamandi and return along the same route.

E78 - KHAYELITSHA - MBEKWENI - From Taxi Rank in Khayelitsha, right into Hoza Road, left into Lansdowne Road, left into Mew Way, right onto N2, left into R310 (Baden Powell Drive), right into M12, left into Adam Tas Road, left into Bird Road (R304), left into Masithandane Road, back left into Bird Road (R304), along R304, left onto N1, along N1, left into Jan Van Riebeeck Drive (R301), left into Oosbosch Street, right into Drommedaris Street, into Madikane Street, left into Sun Street to Taxi Rank in Mbekweni and return along the same route.

E79 - KUWAIT - HARARE - From Taxi Rank in Site C Kuwait, left into Solomon Tshuku Street, left into Maphongwana Ave, right into Lansdowne Road, into Luzuko and Driftsand, into Old Faure Road, back into Lansdowne Road, right into Mew Way, left into Pama Road, right into Kusana Road, right into Makabeni Road, left into Spine Road, left into Ntlazane Road, right into Steve Biko Road, left into Bukwayo Road, right into Numo Road, right into Funza Street, into Kuyasa, into Walter Sisulu Road, into Makaya Oscar Mpetha, into Tambo Road, into Batandwa Ndondo Road to Harare and return along the same route.

E80 - KUWAIT - MAKAZA - From Taxi Rank in Site C Kuwait, left into Solomon Tshuku Street, left into Maphongwana Ave, right into Lansdowne Road, into Luzuko and Driftsand, into Old Faure Road, back into Lansdowne Road, right into Mew Way, left into Pama Road, right into Kusana Road, right into Makabeni Road, left into Spine Road, into Lwandle Drive, into Albertina Sisulu, into Mongezi Road, into Lawulo, right into Lansdowne Road, right into Lindela Road to Makaza and return along the same route.

E81 - KUWAIT - MACASSAR - From Taxi Rank in Site C Kuwait, right into Solomon Tshuku Street, left into Lansdowne Road, right into Mew Way, left into Pama Road, left into Bonga Drive (M45), into Sulani Drive, into Nyathi Ave, into Lansdowne Road, right into Fukutha Road, into Cekecha Road to Macassar and return along the same route.

H87 - KHAYELITSHA - MBEKWENI VIA KAYAMANDI - From Khayelitsha taxi rank turn right into Hoza Road, left into Lansdowne Road, left into Mew Way, right into N2, left into R310 Baden Powell Drive, right into M12, left into Adam Tas Road, left into Bird Road R304, left into Matsithandane Road to Kayamandi taxi rankproceed to Paarl, , through to Kayamandi turn back left into Bird Road, R304, left tinto N1, left tinto Jan Van Riebeeck Drive, R301, left into Oosbosch Street, right into Drommedaris Street joining Madikane Street, left into Sun Street to Mbekweni taxi rank and return via the same route subject to the conditions: (a) that no passengers to embark in the Stellenbosch areas. (b) not more thatn five (5) vehicles per day on this route. (c) this authority is only valid on Saturdays and Sundays.

171 - KHAYELITSHA - GRABOUW - From Vuyani taxi rank, turn right into Spine Road, turn right into N2, turn left into South Rock View which becomes the Main Road, turn left into Grabouw taxi rank and return via the same route.

P26 - KHAYELITSHA - STELLENBOSCH - FROM KHAYELITSHA TAXI RANK INTO BADEN POWEL DRIVE ALONG BADEN POWELL DRIVE RIGHT ONTO ANNADALE ROAD LEFT ONTO BOULEVARD ROAD R44 ALONG BOULEVARD R44 RIGHT INTO DORP STREET ALONG DORP STREET TO TAXI RANK IN STELLENBOSCH AND RETURN ALONG THE SAME ROUTE.

P27 - KHAYELITSHA - STELLENBOSCH - FROM KHAYELITSHA TAXI RANK LEFT INTO BADEN POWELL DRIVE ALONG BADEN POWELL RIGHT INTO ADAMS TAS ROAD ALONG ADAM TAS ROAD RIGHT INTO DORP STREET TO TAXI RANK IN STELLENBOSCH AND RETURN ALONG THE SAME ROUTE.

P51 - BELLVILLE - LANGA - FROM BELLVILLE TAXI RANK, CHARL MALAN STREET, LEFT VOORTREKKER ROAD, LEFT VANGUARD DRIVE, RIGHT TO LANGA TAXI RANK AND RETURN ALONG THE SAME ROUTE.

R96 - KHAYELITSHA - SOMERSET WEST VIA SOMERSET MALL - FROM KHAYELITSHA MINIBUS TAXI RANK (MAKHAZA) SITUATED ON TH C/O LANSDOWNE ROAD AND TUTU AVENUEM LEFT INTO LANSDOWNE ROAD, LEFT INTO BADEN POWELL ROAD, PROCEED ALONG BADEN POWELL ROAD, RIGHT ONTO THE N2 PROCEED STRAIGHT ALONG THE N2 THEN TURN LEFT ONTO R44 (BROADWAY ROAD) OFF-RAMP RIGHT INTO BROADWAY ROAD, LEFT INTO SOMERSET MALL (DROP OFF ONLY) PROCEED INTO DE BEERS AVENUE, OVER DE BEERS AVENUE STRAIGHT INTO LINK ROAD, RIGHT INTO VICTORIA ROAD PROCEED STRAIGHT ALONG VICTORIA ROAD, RIGHT INTO REITZ STREET, LEFT INTO CHURCH STREET TO SOMERSET WEST PUBLIC TRANSPORT INTERCHANGE (DROP OFF ONLY). SUBJECT TO THE CONDITION THAT NO LOADI OR RANKING TAKES PLACE IN SOMERSET WEST AREA.

S18 - KHAYELITSHA - STELLENBOSCH - From Khayelitsha taxi rank left to Baden Powell Drive, right to Adam Tas road, right to Merriman Street, right to Bird Street into Meul Street, left to Piet Retief Street, right into Vrede Street and left into Koch Street into Van Reed Street, left into R44 and right into Annandale joining Baden Powell Drive then return to Khayelitsha.

# Long Distance (Unscheduled)

536 - KHAYELITSHA - UMTATA - From the Trek Garage in Lansdowne Road Khayelitsha, left into Mew Way, left onto N2, left onto R300, onto N1, along N1 until Beaufort West, right into R61, along R61 until Umtata, R61 becomes Main Road Umtata to Taxi Rank in Main Road Umtata and return along the same route.

537 - KHAYELITSHA - EAST LONDON - From the Trek Garage in Lansdowne Road Khayelitsha, left into Mew Way, left onto N2, left onto R300, onto N1, along N1 until Beaufort West, right into R61, along R61 towards Graaff Reinette, turn right to Port Elizabeth, through Jansenville, Somerset East, Adelaide, Fort Beaufort, Madala, Alice, King Williams Town to East London and return along the same route.

C38 - KHAYELITSHA - QUEENSTOWN - From the Taxi Rank at the Trek Garage in Lansdowne Road Khayelitsha, left into Mew Way, left onto R300, onto N1, along N1 to Beaufort West, into Donkin Street, right into Voortrekker Street, into R61, along R61 to Aberdeen, left onto R57 to Graaff Reinet, then along the R61 to Queenstown, right into Robertson Road, right into Calderwood Street to Taxi Rank in Calderwood Street Queenstown and return along the same route.

E20 - KHAYELITSHA - TSOLO - From Taxi Rank at The Trek Garage Khayelitsha, into Lansdowne Road, left into Mew Way, left onto N2, along N2, left onto R300 towards N1, onto N1, along N1 to Richmond, right onto R398, along R398 to Middelburg, onto R56, along R56 to Indwe, right onto R396, along R396 to Taxi Rank at Tsolo and return along the same route.

E8 - KHAYELITSHA - EAST LONDON - From Taxi Rank at The Trek Garage in Khayelitsha, into Lansdowne Road, left into Mew Way, right onto N2, along N2 to Port Elizabeth, into R72, along R72 to Taxi Rank in East London and return along the same route.

E9 - KHAYELITSHA - EAST LONDON - From Taxi Rank at The Trek Garage in Khayelitsha, into Lansdowne Road, left into Mew Way, right onto N2, along N2 to King Williamstown, along N2 to the Amalinda off-ramp inEast London, proceed along the off-ramp to the Stop Street, turn right into Voortrekker Road and proceed along Voortrekker Road which becomes Amalinda Main Road to the Frere Hospital, turn right into Lennox Road and proceed to the 4 Way stop at the Oriental Plaza, proceed along Milner Road to the Stop Street, turn right into St. John's Road to the robot, then turn left into Nort West Express Way, proceed along North West Express Way which becomes Buffalo Street, turn into East London taxi City rank and return along the same route.

E97 - KHAYELITSHA - MDANTSANE - From Taxi Rank at The Trek Garage in Khayelitsha, into Lansdowne Road, left into Mew Way, right onto N2, along N2 to Port Elizabeth, into R72, along R72 to Taxi Rank in Mdantsane and return along the same route subject to the condition that on the forward journey no passengers are picked -up after leaving Khayelitsha and on the return journey no passengers are dropped-off before reaching Khayelitsha.

E98 - KHAYELITSHA - UMTATA - From the Taxi Rank at the Trek Garage in Lansdowne Road Khayelitsha, left into Mew Way, left onto R300, onto N1, along N1 to Beaufort West, into Donkin Street, right into Voortrekker Street, into R61, along R61 to Aberdeen, left onto R57 to Graaff Reinet, then along the R61 to Queenstown, right into Robertson Road, right into Calderwood Street to Taxi Rank in Calderwood Street Queenstown, into R61 to Taxi Rank in Umtata and return along the same route.

E99 - KHAYELITSHA - MDANTSANE - From the Trek Garage in Lansdowne Road Khayelitsha, left into Mew Way, left onto N2, left onto R300, onto N1, along N1 to Beaufort West, right into R61, along R61 towards Graaff Reinette, turn right to Port Elizabeth, through Jansenville, Somerset East, Adelaide, Fort Beaufort, Madala, Alice, King Williams Town to Mdantsane and return along the same route subject to the condition that on the forward journey no passengers are picked -up after leaving Khayelitsha and on the return journey no passengers are dropped-off before reaching Khayelitsha.

F44 - KHAYELITSHA - IDUTYWA - From Taxi Rank at Trek Garage in Lansdowne Road Khayelitsha, left into Mew Way, left onto N2, along N2 to R300, onto R300 to N1, onto N1 to Worcester, right onto R60 through Robertson and Ashton, right to Swellendam, left onto N2, along N2 to Colchester, right into R72 to East London, left onto N2 to Idutywa and return along the same route.

F55 - KHAYELITSHA - KING WILLIAMSTOWN - From Taxi Rank at The Trek Garage in Khayelitsha, into Lansdowne Road, left into Mew Way, right onto N2, along N2 to King Williamstown and return along the same route.

F61 - KHAYELITSHA - TELLE BRIDGE - From Taxi Rank at Trek Garage in Lansdowne Road Khayelitsha, left into Mew Way, left onto N2, along N2 to R300, onto R300 to N1, onto N1 to to Colesberg, right onto R58 to Lady Grey, right onto R393 to Sterkspruit onto Palmiet at Telle Bridge and return along the same route.

L79 - KHAYELITSHA - LADY FRERE - From taxi rank at the Trek Garage in Lansdowne Road, Khayelitsha, left into Mew Way, left onto R300, onto N1 along N1 to Beaufort West into Donkin Street, right into Voortrekker Street, into R61, along R61 to Aberdeen, left onto R57 to Graaf Reinet, then along the R61 to queenstown straight to Lady Frere and return.

L80 - KHAYELITSHA - WILLOWVALE - FROM TAXI RANK AT THE TREK GARAGE IN LANSDOWNE ROAD KHAYELITSHA, LEFT INTO MEW WAY, LEFT ONTO R300, ONTO N1 ALONG N1 TO BEAUFORT WEST, INTO DONKIN STREET, RIGHT INTO VOORTREKKER STREET, INTO R61, ALONG R61 TO ABERDEEN, LEFT ONTO R57 TO GRAAFF REINET, THEN ALONG THE R61 TO QUEENSTOWN, COFIMVABA, TSOMO, NGQAMAKHWE, BUTTERWORTH, IDUTYWA STRAIGHT TO WILLOWVALE AND RETURN.

M38 - KHAYELITSHA - UMTATA - FROM KHAYELITSHA TO UMTATA VIA PAARL, WORCESTER, TOUWSRIVER, LEEU GAMKA, BEAUFORT WEST, ABERDEEN, GRAAFF REINET, CRADOCK, TARKASTAD, QUEENSTOWN AND RETURN SUBJECT TO THE CONDITION THAT NO PERSONS MAY BE PICKED UP ON THE FORWARD JOURNEY AFTER LEAVING KHAYELITSHA AND ON THE RETURN JOURNEY NO PASSENGERS MAY BE PICKED UP AFTER LEAVING UMTATA AND NOT BE SET DOWN BEFORE REACHING KHAYELITSHA.

M39 - KHAYELITSHA - EAST LONDON - FROM KHAYELITSHA VIA SOMERSET WEST, SWELLENDAM, RIVERSDALE, GEORGE, KNYSNA, HUMANSDORP, PORT ELIZABETH, GRAHAMSTOWN, PEDDIE, KING WILLIAMS TOWN TO EAST LONDON AND RETURN SUBJECT TO THE CONDITION THAT NO PERSONS MAY BE PICKED UP ON THE FORWARD JOURNEY AFTER LEAVING KHAYELITSHA AND ON THE RETURN JOURNEY NO PERSONS TO BE PICKED UP AFTER LEAVING EAST LONDON AND NOT SET DOWN BEFORE REACHING KHAYELITSHA.

M40 - KHAYELITSHA - ST MARKS - FROM KHAYELITSHA VIA PAARL, WORCESTER, TOUWSRIVER, LEEU GAMKA, BEAUFORT WEST, ABERDEEN, GRAAFF REINET, CRADOCK, TARKASTAD, QUEENSTOWN TO ST MARKS AND RETURN SUBJECT TO THE CONDITION THAT NO PERSONS MAY BE PICKED UP ON THE FORWARD JOURNEY AFTER LEAVING KHAYELITSHA AND ON THE RETURN JOURNEY NO PERSONS MAY BE SET DOWN BEFORE REACHING KHAYELITSHA.

M41 - KHAYELITSHA - EAST LONDON - FROM KHAYELITSHA VIA PAARL, WORCESTER, TOUWSRIVER, LAINGSBURG, LEEU GAMKA, BEAUFORT WEST, ABERDEEN, PEARSTON, SOMERSET EAST, COOKHOUSE, ADELAIDE, FORT BEAUFORT TO MDALA AND FROM TANDALA TO EAST LONDON VIA KING WILLIAMS TOWN AND RETURN SUBJECT TO THE CONDITION THAT NO PERSONS MAY BE PICKED UP ON THE FORWARD JOURNEY AFTER LEAVING KHAYELITSHA AND ON THE RETURN JOURNEY NO PERSONS MAY BE SET DOWN BEFORE REACHING KHAYELITSHA.

M44 - KHAYELITSHA - MATATIELE - FROM THE TAXI RANK AT THE TREK GARAGE IN LANSDOWNE ROAD KHAYELITSHA, LEFT INTO MEW WAY, LEFT ONTO R300, ONTO N1 ALONG N1 TO BEAUFORT WEST, INTO DONKIN STREET, RIGHT INTO VOORTREKKER STREET, INTO R61 TO ABERDEEN, LEFT ONTO R57 TO GRAAF REINETT, LEFT ONTO N10 TO MIDDELBURG, LEFT ONTO R58 TO STEYNSBURG, MOLTENO, DORDRECHT, ELLIOT, INDWE, MACLEAR, MOUNT FLETCHER STRAIGHT TO MATATIELE AND RETURN THE SAME ROUTE.

M51 - KHAYELITSHA - MATATIELE - FROM TAXI RANK AT THE TREK GARAGE IN LANSDOWNE ROAD KHAYELITSHA, LEFT INTO MEW-WAY, LEFT ONTO R300, ONTO N1 ALONF N1 TO BEAUFORT WEST, INTO DONKIN STREET, RIGHT INTO VOORTREKKER STREET, INTO R61 TO ABERDEEN, LEFT ONTO R57 TO GRAAF REINET, LEFT ONTO N10 TO MIDDELBURG, LEFT ONTO R58 TO STEYNSBURG, MOLTENO, DORDRECHT, ELLIOT, INDWE, MACLAER, MOUNT FLETCHER STRAIGHT TO MATATIELE AND RETURN THE SAME ROUTE.

N89 - KHAYELITSHA - CALA - FROM TAXI RANK AT THE TREK GARAGE IN LANSDOWNE ROAD KHAYELITSHA LEFT INTO MEW WAY ONTO R300, ONTO N1 ALONG N1 VIA BEAUFORT WEST INTO DONKIN STREET, RIGHT INTO VOORTREKKER ROAD STREET, INTO R61 ALONG R61 VIA ABERDEEN LEFT ONTO R57 VIA GRAAF REINET, LEFT ONTO N10 VIA MIDDLEBURG, LEFT ONTO R58 VIA STEYNSBURG, MOLTENO, DORDRECHT, ELLIOT, INDWE TO CALA AND RETURN ALONG THE SAME ROUTE.

O60 - KHAYELITSHA - MDANTSANE - FROM KHAYELITSHA LEFT INTO MEW WAY, LEFT ONTO R300, RIGHT ONTO N1 ALONG N1 TO BEAUFORT WEST RIGHT ONTO R61 TO ABERDEEN, RIGHT ONTO R63 TO KEISKAMMAHOEK, PROCEED ALONG R352 TO TANDALA, LEFT ONTO N2 TO KING WILLIAMS TOWN, RIGHT INTO WELLINGTON STREET TO TAXI RANK IN KING WILLIAMS TOWN, MDANTSANE AND RETURN THE SAME ROUTE.

O61 - KHAYELITSHA - MDANTSANE - FROM KHAYELITSHA LEFT INTO MEW WAY, RIGHT ONTO N2, PAST SOMERSET WEST, GRABOUW, CALEDON, SWELLENDAM, RIVERSDALE, GEORGE, KNYSNA, HUMANSDORP, PORT ELIZABETH, GRAHAMSTOWN TO FISH RIVER NEAR PEDDIE AND RAY, TO KING WILLIAMS TOWN MDANTSANE AND RETURN THE SAME ROUTE.

O62 - KHAYELITSHA - UMATA - FROM KHAYELITSHA LEFT ONTO R300, ONTO N1 ALONG N1 TO BEAUFORT WEST, RIGHT INTO R61 TOWARDS GRAAFF REINET, PEARSTON THROUGH JANSENVILLE, SOMERSET EAST, ADELAIDE, FORT BEAUFORT, MADALA, ALICE, KING WILLIAMSTOWN, BISHO, KOMGA, BUTTERWORTH, IDUTYWA, UMTATA AND RETURN THE SAME ROUTE.

O63 - KHAYELISTHA - QUEENSTOWN - FROM KHAYELITSHA LEFT ONTO R300 ONTO N1, ALONG N1 TO BEAUFORT WEST, RIGHT INTO R61 TOWARDS GRAAFF REINET, PEARSTON, THROUGH JANSENVILLE, SOMERSET EAST, ADELAIDE, FORT BEAUFORT, TURN LEFT SEYMOUR, SADA, WHITTLESEA, CATHCART, QUEENSTOWN AND RETURN THE SAME ROUTE.

O64 - KHAYELITSHA - EAST LONDON - FROM KHAYELITSHA LEFT INTO MEW WAY, RIGHT ONTO N2, PAST SOMERSET WEST, GRABOUW, CALEDON, SWELLENDAM, RIVERSDALE, GEORGE, KNYSNA, HUMANSDORP, PORT ELIZABETH, GRAHAMSTOWN, FORT BEAUFORT, ALICE, KING WILLIAMS TOWN, MDANTSANE TO EAST LONDON AND RETURN THE SAME ROUTE.

P74 - KHAYELITSHA - EAST LONDON - FROM KHAYELITSHA LEFT INTO MEW WAY RIGHT ONTO N2, PAST SOMERSET WEST, GRABOUW, CALEDON, SWELLENDAM, RIVERDALE, GEORGE, KNYSNA, HUMANSDORP, PORT ELIZABETH, GRAHAMSTOWN, FORT BEAUFORT, ALICE, KING WILLIAMS TOWN, MDANTSANE TO EAST LONDON AND RETURN THE SAME ROUTE.

R28 - KHAYELITSHA - TSOLO - FROM KHAYELITSHA, LEFT INTO LANSDOWNE ROAD, LEFT INTO MEW WAY, LEFT ONTO N2 OFF - RAMP TO THE R300, ONTO N1 TO BEAUFORT WEST INTO DONKIN STREET, RIGHT INTO VOORTREKKER INTO R61 TO ABERDEEN, LEFT ONTO R57 TO GRAAF REINET LEFT ONTO N10 TO MIDDELBURG, LEFT ONTO R58 TO STEYNBURG, MOLTENO, DORDRECHT, ELLIOT, MACLEAR, TSOLO AND RETURN ALONG THE SAME ROUTE.

R29 - KHAYELITSHA - EAST LONDON - FROM KHAYELITSHA, LEFT INTO LANSDOWNE ROAD, LEFT INTO MEW WAY, RIGHT ONTO N2 PROCEED ALONG THE N2 PAST SOMERSET WEST, GRABOUW, CALEDON, SWELLENDAM, RIVERSDAL, GEORGE, KNYSNA, HUMANSDORP, PORT ELIZABETH, GRAHAMSTOWN, FORT BEAUFORT, ALICE, KING WILLIAMS TOWN, MDANTSANE, EAST LONDON AND RETURN ALONG THE SAME ROUTE.

R30 - KHAYELITSHA - UMTATA - FROM KHAYELITSHA LEFT INTO LANSDOWNE ROAD, LEFT INTO MEW WAY, LEFT ONTO N2 OFF - RAMP TO THE R300 ONTO N1 TO BEAUFORT WEST RIGHT ONTO R61 TOWARDS GRAAF REINET, PEARSTON THROUGH JANSENSVILLE, SOMERSET EAST, ADELAIDE, ALICE, FORT BEAUFORT, MADALA, KING WILLIAMS TOWN, BISHO, MDANTSANE, EAST LONDON AND RETURN ALONG THE SAME ROUTE.

S37 - KHAYELITSHA - EAST LONDON - FROM KHAYELITSHA, LEFT INTO LANSDOWNE ROAD, LEFT INTO MEW WAY, LEFT ONTO N2 OFF-RAMP TO THE R300, ONTO THE N1 PROCEED ALONG THE N1 TO BEAUFORT WEST, RIGHT INTO R61 TOWARDS GRAAF REINET, PEARSTON THROUGH JANSENVILLE, SOMERSET EAST, ADELAIDE, ALICE, FORT BEAUFORT, MADALA, KING WILLIAMS TOWN, BISHO, MDANTSANE, EAST LONDON AND RETURN ALONG THE SAME ROUTE.

S38 - KHAYELITSHA - TELLE BRIDGE - FROM KHAYELITSHA, LEFT INTO LANSDOWNE ROAD, LEFT INTO MEW WAY, LEFT ONTO N2 OFF-RAMP TO THE R300, ONTO THE N1 PROCEED ALONG THE N1 TO BEAUFORT WEST, THREE SISTERS, RICHMOND, HANOVER, COLESBURG, VENTERSTAD, BURGERSDORP, ALIWAL NORTH, LADY GREY RIGHT ONTO R393 TO STERKSPRUIT, PALMIET AT TELLE BRIDGE AND RETURN.

S39 - KHAYELITSHA - UMTATA - FROM KHAYELITSHA, LEFT INTO LANSDOWNE ROAD, LEFT INTO MEW WAY, LEFT ONTO N2 OFF-RAMP TO THE R300, ONTO N1 TO BEAUFORT WEST INTO DONKIN STREET, RIGHT INTO VOORTREKKER ROAD INTO R61 ALONG R61 TO ABERDEEN, LEFT ONTO R57 TO GRAAF REINET THEN ALONG THE R61 TO QUEENSTOWN, COFIMVABA, ENGCOBO STRAIGHT TO UMTATA AND RETURN.

S52 - KHAYELITSHA - EAST LONDON - From Khayelitsha , left into Lansdowne Road, left into Mew Way, left onto N2 off-ramp to the R300, onto the N1 procered along the N1 to Beayfort West, right into R61 towards Graaf Reinet, Pearston through Jansenville, Somerset East, Adelaide, Alice, Fort Beaufort, Madala, King Williams Town, Bisho, Mdantsane, East London and return along the same route.

S61 - KHAYELITSHA - TSOLO - From Khayelitsha, left into Lansdowne Road, left into Mew Way, left onto N2 off-ramp to the R300, onto N1 to Beaufort West into Donkin Street, right into Voortrekker Road into R61 to Aberdeen, left onto R57 to Graaf Reinet left onto N10 to Middelburg, left onto R58 to Steynburg, Molteno, Dordrecht, Elliot, Indwe, Maclear, Tsolo and return along the same route.

S74 - KHAYELITSHA - TELLE BRIDGE - From Khayelitsha, left into Lansdowne Road, left into Mew Way, left onto N2 off-ramp to the R300, onto the N1 proceed along the N1 to Beaufort West, Three Sisters, Richmond, Hanover, Colesburg, Venterstad, Burgersdorp, Aliwal North, Lady Grey, right onto R393 to Sterkspruit, Palmiet at Telle Bridge and return.

S75 - KHAYELITSHA - UMTATA - FROM KHAYELITSHA, LEFT INTO LANSDOWNE ROAD, LEFT INTO MEW WAY, LEFT ONTO N2 OFF-RAMP TO THE R300, ONTO N1 TO BEAUFORT WEST INTO DONKIN STREET, RIGHT INTO VOORTREKKER ROAD INTO R61 ALONG R61 TO ABERDEEN, LEFT ONTO R57 TO GRAAF REINET THEN ALONG THE R61 TO QUEENSTOWN, COFIMVABA, ENGCOBO STRAIGHT TO UMTATA AND RETURN.

W24 - KHAYELITSHA - UMTATA - From Khayelitsha Site C Long Distance Minibus Taxi Rank, situated off Solomon Tshuku Avenue, left into Solomon Tshuku, left into Jephta K Mosemela Road, left onto Mew Way, left onto N2 off-ramp onto the N2, proceed straight along the N2, right onto R300 off-ramp straight onto the R300, right onto N1 off-ramp, proceed straight onto the N1 Off-ramp, proceed straight onto the N1 towards Beaufort West, Aberdeen, Graaff-Reinet, Cradock, Sada, Queenstown, Cofimvaba, Engcobo to Umtata and return along the same route.

W25 - KHAYELITSHA - UMTATA - From Khayelitsha Site C Long Distance Minibus Taxi Rank, situated off Solomon Tshuku Avenue, left into Solomon Tshuku, left into Jephta K Masemola Road, left onto Mew Way, left onto N2 Off-Ramp onto the N2, proceed straight along the N2, right onto R300 off-ramp straight onto the R300, right onto N1 off-ramp, proceed straight onto the N1 towards Beaufort West, Aberdeen, Graaff-Reinet, Cradock, Sada, Queenstown, Cofimvaba, Tsomo, Butterworth, Idutywa, Centane, Willowvale to Umtata and return along the same route.

App. No:	2020-01-1136	Арр. Туре:	Apply to Amend an Operating Licence
Applicant:	MRIBA, FW	Seating Capacity:	15
ld No:	4801155695080	Address:	J184 SHAWBANE STREET, KHAYELITSHA, 7784

#### Licence No: 1903552

#### Local Minibus Taxi

131 - KHAYELITSHA - CLAREMONT - From Taxi Rank at Khayelitsha, left into Lansdowne Road, along Lansdowne Road, right into Jan Smuts Drive, left into Turfhall Road, right into Prince Arthur Road, left into Lansdowne Road which becomes Stanhope Road, right into Station Road to Taxi Rank at Claremont Railway Station and return along the same route.

7 - KHAYELITSHA - WYNBERG - From Site C Khayelitsha via Lansdowne Road, into Wetton Road, left into Moron Road to Taxi Rank at Wynberg Railway Station and return as follows: into church Street, right into Egham Road, right into Wetton Road, into Lansdowne Road to Site C Khayelitsha.

E79 - KUWAIT - HARARE - From Taxi Rank in Site C Kuwait, left into Solomon Tshuku Street, left into Maphongwana Ave, right into Lansdowne Road, into Luzuko and Driftsand, into Old Faure Road, back into Lansdowne Road, right into Mew Way, left into Pama Road, right into Kusana Road, right into Makabeni Road, left into Spine Road, left into Ntlazane Road, right into Steve Biko Road, left into Bukwayo Road, right into Ncumo Road, right into Funza Street, into Kuyasa, into Walter Sisulu Road, into Makaya Oscar Mpetha, into Tambo Road, into Batandwa Ndondo Road to Harare and return along the same route.

E80 - KUWAIT - MAKAZA - From Taxi Rank in Site C Kuwait, left into Solomon Tshuku Street, left into Maphongwana Ave, right into Lansdowne Road, into Luzuko and Driftsand, into Old Faure Road, back into Lansdowne Road, right into Mew Way, left into Pama Road, right into Kusana Road, right into Makabeni Road, left into Spine Road, into Lwandle Drive, into Albertina Sisulu, into Mongezi Road, into Lawulo, right into Lansdowne Road, right into Lindela Road to Makaza and return along the same route.

E81 - KUWAIT - MACASSAR - From Taxi Rank in Site C Kuwait, right into Solomon Tshuku Street, left into Lansdowne Road, right into Mew Way, left into Pama Road, left into Bonga Drive (M45), into Sulani Drive, into Nyathi Ave, into Lansdowne Road, right into Fukutha Road, into Cekecha Road to Macassar and return along the same route.

J6 - KHAYELITSHA - FISH HOEK - From Site C taxi rank, turn left into Lansdowne Road, rught into Steve Biko Road, left to Swartklip Road, right to Baden Powell Drive around Traffic Circle at Prince George Drive, into Royal Road, into Beach Road into Atlantic Road Muizenberg, left into Main Road to Fish Hoek Main Road, left into Surray, into Beach Road, left into taxi rank at Fish Hoek Station and return from taxi rank Fish Hoek Station, right into Station Road and right into Main Road to Khayelitsha transversing the same route on the return journey subject to the following condition: no picking up of passengers after leaving the taxi rank on the forward and return journey and no ranking.

X56 - KHAYELITSHA - FISH HOEK VIA BLUEROUTE MALL - From Site C Transport Interchange situated in Khayelitsha, turn left into Govan Mbeki Road, right into Steve Biko Road, left to Swartklip Road, right to Baden Powell Drive around traffic circle at Prince George Drive, into Royal Road, into Beach Road, into Atlantic Road Muizenberg, right into Main Road, left into Steenberg Road, left onto Simon Van Der Stel (M3), left into Tokai offramp, right into Tokai Road to Embayment in Tokai Road, right into Main Road to Fish Hoek Main Road, left into Beach Road, left into Taxi Rank at Fish Hoek Station and return from Taxi Rank Fish Hoek Station, right into Station Road and right into Main Road

Y85 - KHAYELITSHA SITE C - WYNBERG VIA PLANTATION ROAD - From Taxi Rank in Khayelitsha Site C off Soloman Tshuku Avenue, left into Jeff Masemole Road, left intoMew Way, left onto N2 Freeway, left onto R300 Freeway, right into Jakes Gerwel Drive, left into GovanMbeki Road, into Wetton Road, left into Plantation Road, left into Ferness Road, left into Ottery Road,right into Rosmead Avenue, left into Wetton Road, left into Morom Road to Taxi Rank at Wynberg Stationand return along Wetton Road to Govan Mbeki Road, right into Duinefontein Road, left into Jakes GerwelDrive, left into R300 Cape Flats Freeway, right onto N2 Freeway, left onto Mew Way off-ramp, right intoMew Way, right into Jeff Masemola Road, right into Solomon Tshuka Avenue to Taxi Rank in Site CKhayelitsha.

# Long Distance (Unscheduled)

537 - KHAYELITSHA - EAST LONDON - From the Trek Garage in Lansdowne Road Khayelitsha, left into Mew Way, left onto N2, left onto R300, onto N1, along N1 until Beaufort West, right into R61, along R61 towards Graaff Reinette, turn right to Port Elizabeth, through Jansenville, Somerset East, Adelaide, Fort Beaufort, Madala, Alice, King Williams Town to East London and return along the same route.

C38 - KHAYELITSHA - QUEENSTOWN - From the Taxi Rank at the Trek Garage in Lansdowne Road Khayelitsha, left into Mew Way, left onto R300, onto N1, along N1 to Beaufort West, into Donkin Street, right into Voortrekker Street, into R61, along R61 to Aberdeen, left onto R57 to Graaff Reinet, then along the R61 to Queenstown, right into Robertson Road, right into Calderwood Street to Taxi Rank in Calderwood Street Queenstown and return along the same route.

E20 - KHAYELITSHA - TSOLO - From Taxi Rank at The Trek Garage Khayelitsha, into Lansdowne Road, left into Mew Way, left onto N2, along N2, left onto R300 towards N1, onto N1, along N1 to Richmond, right onto R398, along R398 to Middelburg, onto R56, along R56 to Indwe, right onto R396, along R396 to Taxi Rank at Tsolo and return along the same route.

E9 - KHAYELITSHA - EAST LONDON - From Taxi Rank at The Trek Garage in Khayelitsha, into Lansdowne Road, left into Mew Way, right onto N2, along N2 to King Williamstown, along N2 to the Amalinda off-ramp inEast London, proceed along the off-ramp to the Stop Street, turn right into Voortrekker Road and proceed along Voortrekker Road which becomes Amalinda Main Road to the Frere Hospital, turn right into Lennox Road and proceed to the 4 Way stop at the Oriental Plaza, proceed along Milner Road to the Stop Street, turn right into St. John's Road to the robot, then turn left into Nort West Express Way, proceed along North West Express Way which becomes Buffalo Street, turn into East London taxi City rank and return along the same route.

E97 - KHAYELITSHA - MDANTSANE - From Taxi Rank at The Trek Garage in Khayelitsha, into Lansdowne Road, left into Mew Way, right onto N2, along N2 to Port Elizabeth, into R72, along R72 to Taxi Rank in Mdantsane and return along the same route subject to the condition that on the forward journey no passengers are picked -up after leaving Khayelitsha and on the return journey no passengers are dropped-off before reaching Khayelitsha.

E98 - KHAYELITSHA - UMTATA - From the Taxi Rank at the Trek Garage in Lansdowne Road Khayelitsha, left into Mew Way, left onto R300, onto N1, along N1 to Beaufort West, into Donkin Street, right into Voortrekker Street, into R61, along R61 to Aberdeen, left onto R57 to Graaff Reinet, then along the R61 to Queenstown, right into Robertson Road, right into Calderwood Street to Taxi Rank in Calderwood Street Queenstown, into R61 to Taxi Rank in Umtata and return along the same route.

E99 - KHAYELITSHA - MDANTSANE - From the Trek Garage in Lansdowne Road Khayelitsha, left into Mew Way, left onto N2, left onto R300, onto N1, along N1 to Beaufort West, right into R61, along R61 towards Graaff Reinette, turn right to Port Elizabeth, through Jansenville, Somerset East, Adelaide, Fort Beaufort, Madala, Alice, King Williams Town to Mdantsane and return along the same route subject to the condition that on the forward journey no passengers are picked -up after leaving Khayelitsha and on the return journey no passengers are dropped-off before reaching Khayelitsha.

F55 - KHAYELITSHA - KING WILLIAMSTOWN - From Taxi Rank at The Trek Garage in Khayelitsha, into Lansdowne Road, left into Mew Way, right onto N2, along N2 to King Williamstown and return along the same route.

F61 - KHAYELITSHA - TELLE BRIDGE - From Taxi Rank at Trek Garage in Lansdowne Road Khayelitsha, left into Mew Way, left onto N2, along N2 to R300, onto R300 to N1, onto N1 to to Colesberg, right onto R58 to Lady Grey, right onto R393 to Sterkspruit onto Palmiet at Telle Bridge and return along the same route.

L79 - KHAYELITSHA - LADY FRERE - From taxi rank at the Trek Garage in Lansdowne Road, Khayelitsha, left into Mew Way, left onto R300, onto N1 along N1 to Beaufort West into Donkin Street, right into Voortrekker Street, into R61, along R61 to Aberdeen, left onto R57 to Graaf Reinet, then along the R61 to queenstown straight to Lady Frere and return.

L80 - KHAYELITSHA - WILLOWVALE - FROM TAXI RANK AT THE TREK GARAGE IN LANSDOWNE ROAD KHAYELITSHA, LEFT INTO MEW WAY, LEFT ONTO R300, ONTO N1 ALONG N1 TO BEAUFORT WEST, INTO DONKIN STREET, RIGHT INTO VOORTREKKER STREET, INTO R61, ALONG R61 TO ABERDEEN, LEFT ONTO R57 TO GRAAFF REINET, THEN ALONG THE R61 TO QUEENSTOWN, COFIMVABA, TSOMO, NGQAMAKHWE, BUTTERWORTH, IDUTYWA STRAIGHT TO WILLOWVALE AND RETURN.

M51 - KHAYELITSHA - MATATIELE - FROM TAXI RANK AT THE TREK GARAGE IN LANSDOWNE ROAD KHAYELITSHA, LEFT INTO MEW-WAY, LEFT ONTO R300, ONTO N1 ALONF N1 TO BEAUFORT WEST, INTO DONKIN STREET, RIGHT INTO VOORTREKKER STREET, INTO R61 TO ABERDEEN, LEFT ONTO R57 TO GRAAF REINET, LEFT ONTO N10 TO MIDDELBURG, LEFT ONTO R58 TO STEYNSBURG, MOLTENO, DORDRECHT, ELLIOT, INDWE, MACLAER, MOUNT FLETCHER STRAIGHT TO MATATIELE AND RETURN THE SAME ROUTE.

O60 - KHAYELITSHA - MDANTSANE - FROM KHAYELITSHA LEFT INTO MEW WAY, LEFT ONTO R300, RIGHT ONTO N1 ALONG N1 TO BEAUFORT WEST RIGHT ONTO R61 TO ABERDEEN, RIGHT ONTO R63 TO KEISKAMMAHOEK, PROCEED ALONG R352 TO TANDALA, LEFT ONTO N2 TO KING WILLIAMS TOWN, RIGHT INTO WELLINGTON STREET TO TAXI RANK IN KING WILLIAMS TOWN, MDANTSANE AND RETURN THE SAME ROUTE.

App. No:	2020-01-1137	Арр. Туре:	Apply for a New Operating Licence
Applicant:	MKHOHLI, MANDLA	Seating Capacity:	15
ld No:	7502115587089	Address:	42579 Khalima Street, Makhaza, Khavelitsha. 7784

#### Licence No:

#### Local Minibus Taxi

611 - KHAYELITSHA - SOMERSET WEST - From The Taxi Rank in Khayelitsha, left into Baden Powell Drive, along Baden Powell Drive, right onto N2, along N2, left into Victoria Road Somerset West, right into Andries Pretoruis Street to Taxi Rank at O K Bazaars in Somerset West and return along the same route subject to the following conditions: no passengers are loaded at Somerset West and that no ranking takes place in Somerset West.

D98 - KHAYELITSHA - GRABOUW - From Taxi Rank in Site C Khayelitsha, into Hoza Street, left into Lansdowne Road Ext, left into Baden Powell Drive, right onto N2, along N2, left into Ou Kaapse Road Grabouw, into Main Road to Taxi Rank at the Plain Grabouw and return along the same route subject to the condition that no passengers are picked up after leaving Khayelitsh on the forward journey and on the return journey no passengers are dropped off before reaching Khayelitsha.

E77 - KHAYELITSHA - KAYAMANDI - From Taxi Rank in Khayelitsha, right into Hoza Road, left into Lansdowne Road, left into Mew Way, right onto N2, left into R310 (Baden Powell Drive), right into M12, left into Adam Tas Road, left into Bird Road (R304), left into Masithandane Road to Taxi Rank in Kayamandi and return along the same route.

E78 - KHAYELITSHA - MBEKWENI - From Taxi Rank in Khayelitsha, right into Hoza Road, left into Lansdowne Road, left into Mew Way, right onto N2, left into R310 (Baden Powell Drive), right into M12, left into Adam Tas Road, left into Bird Road (R304), left into Masithandane Road, back left into Bird Road (R304), along R304, left onto N1, along N1, left into Jan Van Riebeeck Drive (R301), left into Oosbosch Street, right into Drommedaris Street, into Madikane Street, left into Sun Street to Taxi Rank in Mbekweni and return along the same route.

E79 - KUWAIT - HARARE - From Taxi Rank in Site C Kuwait, left into Solomon Tshuku Street, left into Maphongwana Ave, right into Lansdowne Road, into Luzuko and Driftsand, into Old Faure Road, back into Lansdowne Road, right into Mew Way, left into Pama Road, right into Kusana Road, right into Makabeni Road, left into Spine Road, left into Ntlazane Road, right into Steve Biko Road, left into Bukwayo Road, right into Ncumo Road, right into Funza Street, into Kuyasa, into Walter Sisulu Road, into Makaya Oscar Mpetha, into Tambo Road, into Batandwa Ndondo Road to Harare and return along the same route.

E80 - KUWAIT - MAKAZA - From Taxi Rank in Site C Kuwait, left into Solomon Tshuku Street, left into Maphongwana Ave, right into Lansdowne Road, into Luzuko and Driftsand, into Old Faure Road, back into Lansdowne Road, right into Mew Way, left into Pama Road, right into Kusana Road, right into Makabeni Road, left into Spine Road, into Lwandle Drive, into Albertina Sisulu, into Mongezi Road, into Lawulo, right into Lansdowne Road, right into Lindela Road to Makaza and return along the same route.

E81 - KUWAIT - MACASSAR - From Taxi Rank in Site C Kuwait, right into Solomon Tshuku Street, left into Lansdowne Road, right into Mew Way, left into Pama Road, left into Bonga Drive (M45), into Sulani Drive, into Nyathi Ave, into Lansdowne Road, right into Fukutha Road, into Cekecha Road to Macassar and return along the same route.

H87 - KHAYELITSHA - MBEKWENI VIA KAYAMANDI - From Khayelitsha taxi rank turn right into Hoza Road, left into Lansdowne Road, left into Mew Way, right into N2, left into R310 Baden Powell Drive, right into M12, left into Adam Tas Road, left into Bird Road R304, left into Matsithandane Road to Kayamandi taxi rankproceed to Paarl, , through to Kayamandi turn back left into Bird Road, R304, left tinto N1, left tinto Jan Van Riebeeck Drive, R301, left into Oosbosch Street, right into Drommedaris Street joining Madikane Street, left into Sun Street to Mbekweni taxi rank and return via the same route subject to the conditions: (a) that no passengers to embark in the Stellenbosch areas. (b) not more thatn five (5) vehicles per day on this route. (c) this authority is only valid on Saturdays and Sundays.

I71 - KHAYELITSHA - GRABOUW - From Vuyani taxi rank, turn right into Spine Road, turn right into N2, turn left into South Rock View which becomes the Main Road, turn left into Grabouw taxi rank and return via the same route.

P26 - KHAYELITSHA - STELLENBOSCH - FROM KHAYELITSHA TAXI RANK INTO BADEN POWEL DRIVE ALONG BADEN POWELL DRIVE RIGHT ONTO ANNADALE ROAD LEFT ONTO BOULEVARD ROAD R44 ALONG BOULEVARD R44 RIGHT INTO DORP STREET ALONG DORP STREET TO TAXI RANK IN STELLENBOSCH AND RETURN ALONG THE SAME ROUTE.

P27 - KHAYELITSHA - STELLENBOSCH - FROM KHAYELITSHA TAXI RANK LEFT INTO BADEN POWELL DRIVE ALONG BADEN POWELL RIGHT INTO ADAMS TAS ROAD ALONG ADAM TAS ROAD RIGHT INTO DORP STREET TO TAXI RANK IN STELLENBOSCH AND RETURN ALONG THE SAME ROUTE.

P51 - BELLVILLE - LANGA - FROM BELLVILLE TAXI RANK, CHARL MALAN STREET, LEFT VOORTREKKER ROAD, LEFT VANGUARD DRIVE, RIGHT TO LANGA TAXI RANK AND RETURN ALONG THE SAME ROUTE.

R96 - KHAYELITSHA - SOMERSET WEST VIA SOMERSET MALL - FROM KHAYELITSHA MINIBUS TAXI RANK (MAKHAZA) SITUATED ON TH C/O LANSDOWNE ROAD AND TUTU AVENUEM LEFT INTO LANSDOWNE ROAD, LEFT INTO BADEN POWELL ROAD, PROCEED ALONG BADEN POWELL ROAD, RIGHT ONTO THE N2 PROCEED STRAIGHT ALONG THE N2 THEN TURN LEFT ONTO R44 (BROADWAY ROAD) OFF-RAMP RIGHT INTO BROADWAY ROAD, LEFT INTO SOMERSET MALL (DROP OFF ONLY) PROCEED INTO DE BEERS AVENUE, OVER DE BEERS AVENUE STRAIGHT INTO LINK ROAD, RIGHT INTO VICTORIA ROAD PROCEED STRAIGHT ALONG VICTORIA ROAD, RIGHT INTO REITZ STREET, LEFT INTO CHURCH STREET TO SOMERSET WEST PUBLIC TRANSPORT INTERCHANGE (DROP OFF ONLY). SUBJECT TO THE CONDITION THAT NO LOADI OR RANKING TAKES PLACE IN SOMERSET WEST AREA.

S18 - KHAYELITSHA - STELLENBOSCH - From Khayelitsha taxi rank left to Baden Powell Drive, right to Adam Tas road, right to Merriman Street, right to Bird Street into Meul Street, left to Piet Retief Street, right into Vrede Street and left into Koch Street into Van Reed Street, left into R44 and right into Annandale joining Baden Powell Drive then return to Khayelitsha.

# Long Distance (Unscheduled)

536 - KHAYELITSHA - UMTATA - From the Trek Garage in Lansdowne Road Khayelitsha, left into Mew Way, left onto N2, left onto R300, onto N1, along N1 until Beaufort West, right into R61, along R61 until Umtata, R61 becomes Main Road Umtata to Taxi Rank in Main Road Umtata and return along the same route.

537 - KHAYELITSHA - EAST LONDON - From the Trek Garage in Lansdowne Road Khayelitsha, left into Mew Way, left onto N2, left onto R300, onto N1, along N1 until Beaufort West, right into R61, along R61 towards Graaff Reinette, turn right to Port Elizabeth, through Jansenville, Somerset East, Adelaide, Fort Beaufort, Madala, Alice, King Williams Town to East London and return along the same route.

C38 - KHAYELITSHA - QUEENSTOWN - From the Taxi Rank at the Trek Garage in Lansdowne Road Khayelitsha, left into Mew Way, left onto R300, onto N1, along N1 to Beaufort West, into Donkin Street, right into Voortrekker Street, into R61, along R61 to Aberdeen, left onto R57 to Graaff Reinet, then along the R61 to Queenstown, right into Robertson Road, right into Calderwood Street to Taxi Rank in Calderwood Street Queenstown and return along the same route.

E20 - KHAYELITSHA - TSOLO - From Taxi Rank at The Trek Garage Khayelitsha, into Lansdowne Road, left into Mew Way, left onto N2, along N2, left onto R300 towards N1, onto N1, along N1 to Richmond, right onto R398, along R398 to Middelburg, onto R56, along R56 to Indwe, right onto R396, along R396 to Taxi Rank at Tsolo and return along the same route.

E8 - KHAYELITSHA - EAST LONDON - From Taxi Rank at The Trek Garage in Khayelitsha, into Lansdowne Road, left into Mew Way, right onto N2, along N2 to Port Elizabeth, into R72, along R72 to Taxi Rank in East London and return along the same route.

E9 - KHAYELITSHA - EAST LONDON - From Taxi Rank at The Trek Garage in Khayelitsha, into Lansdowne Road, left into Mew Way, right onto N2, along N2 to King Williamstown, along N2 to the Amalinda off-ramp inEast London, proceed along the off-ramp to the Stop Street, turn right into Voortrekker Road and proceed along Voortrekker Road which becomes Amalinda Main Road to the Frere Hospital, turn right into Lennox Road and proceed to the 4 Way stop at the Oriental Plaza, proceed along Milner Road to the Stop Street, turn right into St. John's Road to the robot, then turn left into Nort West Express Way, proceed along North West Express Way which becomes Buffalo Street, turn into East London taxi City rank and return along the same route.

E97 - KHAYELITSHA - MDANTSANE - From Taxi Rank at The Trek Garage in Khayelitsha, into Lansdowne Road, left into Mew Way, right onto N2, along N2 to Port Elizabeth, into R72, along R72 to Taxi Rank in Mdantsane and return along the same route subject to the condition that on the forward journey no passengers are picked -up after leaving Khayelitsha and on the return journey no passengers are dropped-off before reaching Khayelitsha.

E98 - KHAYELITSHA - UMTATA - From the Taxi Rank at the Trek Garage in Lansdowne Road Khayelitsha, left into Mew Way, left onto R300, onto N1, along N1 to Beaufort West, into Donkin Street, right into Voortrekker Street, into R61, along R61 to Aberdeen, left onto R57 to Graaff Reinet, then along the R61 to Queenstown, right into Robertson Road, right into Calderwood Street to Taxi Rank in Calderwood Street Queenstown, into R61 to Taxi Rank in Umtata and return along the same route.

E99 - KHAYELITSHA - MDANTSANE - From the Trek Garage in Lansdowne Road Khayelitsha, left into Mew Way, left onto N2, left onto R300, onto N1, along N1 to Beaufort West, right into R61, along R61 towards Graaff Reinette, turn right to Port Elizabeth, through Jansenville, Somerset East, Adelaide, Fort Beaufort, Madala, Alice, King Williams Town to Mdantsane and return along the same route subject to the condition that on the forward journey no passengers are picked -up after leaving Khayelitsha and on the return journey no passengers are dropped-off before reaching Khayelitsha.

F44 - KHAYELITSHA - IDUTYWA - From Taxi Rank at Trek Garage in Lansdowne Road Khayelitsha, left into Mew Way, left onto N2, along N2 to R300, onto R300 to N1, onto N1 to Worcester, right onto R60 through Robertson and Ashton, right to Swellendam, left onto N2, along N2 to Colchester, right into R72 to East London, left onto N2 to Idutywa and return along the same route.

F55 - KHAYELITSHA - KING WILLIAMSTOWN - From Taxi Rank at The Trek Garage in Khayelitsha, into Lansdowne Road, left into Mew Way, right onto N2, along N2 to King Williamstown and return along the same route.

F61 - KHAYELITSHA - TELLE BRIDGE - From Taxi Rank at Trek Garage in Lansdowne Road Khayelitsha, left into Mew Way, left onto N2, along N2 to R300, onto R300 to N1, onto N1 to to Colesberg, right onto R58 to Lady Grey, right onto R393 to Sterkspruit onto Palmiet at Telle Bridge and return along the same route.

L79 - KHAYELITSHA - LADY FRERE - From taxi rank at the Trek Garage in Lansdowne Road, Khayelitsha, left into Mew Way, left onto R300, onto N1 along N1 to Beaufort West into Donkin Street, right into Voortrekker Street, into R61, along R61 to Aberdeen, left onto R57 to Graaf Reinet, then along the R61 to queenstown straight to Lady Frere and return.

L80 - KHAYELITSHA - WILLOWVALE - FROM TAXI RANK AT THE TREK GARAGE IN LANSDOWNE ROAD KHAYELITSHA, LEFT INTO MEW WAY, LEFT ONTO R300, ONTO N1 ALONG N1 TO BEAUFORT WEST, INTO DONKIN STREET, RIGHT INTO VOORTREKKER STREET, INTO R61, ALONG R61 TO ABERDEEN, LEFT ONTO R57 TO GRAAFF REINET, THEN ALONG THE R61 TO QUEENSTOWN, COFIMVABA, TSOMO, NGQAMAKHWE, BUTTERWORTH, IDUTYWA STRAIGHT TO WILLOWVALE AND RETURN.

M38 - KHAYELITSHA - UMTATA - FROM KHAYELITSHA TO UMTATA VIA PAARL, WORCESTER, TOUWSRIVER, LEEU GAMKA, BEAUFORT WEST, ABERDEEN, GRAAFF REINET, CRADOCK, TARKASTAD, QUEENSTOWN AND RETURN SUBJECT TO THE CONDITION THAT NO PERSONS MAY BE PICKED UP ON THE FORWARD JOURNEY AFTER LEAVING KHAYELITSHA AND ON THE RETURN JOURNEY NO PASSENGERS MAY BE PICKED UP AFTER LEAVING UMTATA AND NOT BE SET DOWN BEFORE REACHING KHAYELITSHA.

M39 - KHAYELITSHA - EAST LONDON - FROM KHAYELITSHA VIA SOMERSET WEST, SWELLENDAM, RIVERSDALE, GEORGE, KNYSNA, HUMANSDORP, PORT ELIZABETH, GRAHAMSTOWN, PEDDIE, KING WILLIAMS TOWN TO EAST LONDON AND RETURN SUBJECT TO THE CONDITION THAT NO PERSONS MAY BE PICKED UP ON THE FORWARD JOURNEY AFTER LEAVING KHAYELITSHA AND ON THE RETURN JOURNEY NO PERSONS TO BE PICKED UP AFTER LEAVING EAST LONDON AND NOT SET DOWN BEFORE REACHING KHAYELITSHA.

M40 - KHAYELITSHA - ST MARKS - FROM KHAYELITSHA VIA PAARL, WORCESTER, TOUWSRIVER, LEEU GAMKA, BEAUFORT WEST, ABERDEEN, GRAAFF REINET, CRADOCK, TARKASTAD, QUEENSTOWN TO ST MARKS AND RETURN SUBJECT TO THE CONDITION THAT NO PERSONS MAY BE PICKED UP ON THE FORWARD JOURNEY AFTER LEAVING KHAYELITSHA AND ON THE RETURN JOURNEY NO PERSONS MAY BE SET DOWN BEFORE REACHING KHAYELITSHA.

M41 - KHAYELITSHA - EAST LONDON - FROM KHAYELITSHA VIA PAARL, WORCESTER, TOUWSRIVER, LAINGSBURG, LEEU GAMKA, BEAUFORT WEST, ABERDEEN, PEARSTON, SOMERSET EAST, COOKHOUSE, ADELAIDE, FORT BEAUFORT TO MDALA AND FROM TANDALA TO EAST LONDON VIA KING WILLIAMS TOWN AND RETURN SUBJECT TO THE CONDITION THAT NO PERSONS MAY BE PICKED UP ON THE FORWARD JOURNEY AFTER LEAVING KHAYELITSHA AND ON THE RETURN JOURNEY NO PERSONS MAY BE SET DOWN BEFORE REACHING KHAYELITSHA.

M44 - KHAYELITSHA - MATATIELE - FROM THE TAXI RANK AT THE TREK GARAGE IN LANSDOWNE ROAD KHAYELITSHA, LEFT INTO MEW WAY, LEFT ONTO R300, ONTO N1 ALONG N1 TO BEAUFORT WEST, INTO DONKIN STREET, RIGHT INTO VOORTREKKER STREET, INTO R61 TO ABERDEEN, LEFT ONTO R57 TO GRAAF REINETT, LEFT ONTO N10 TO MIDDELBURG, LEFT ONTO R58 TO STEYNSBURG, MOLTENO, DORDRECHT, ELLIOT, INDWE, MACLEAR, MOUNT FLETCHER STRAIGHT TO MATATIELE AND RETURN THE SAME ROUTE.

M51 - KHAYELITSHA - MATATIELE - FROM TAXI RANK AT THE TREK GARAGE IN LANSDOWNE ROAD KHAYELITSHA, LEFT INTO MEW-WAY, LEFT ONTO R300, ONTO N1 ALONF N1 TO BEAUFORT WEST, INTO DONKIN STREET, RIGHT INTO VOORTREKKER STREET, INTO R61 TO ABERDEEN, LEFT ONTO R57 TO GRAAF REINET, LEFT ONTO N10 TO MIDDELBURG, LEFT ONTO R58 TO STEYNSBURG, MOLTENO, DORDRECHT, ELLIOT, INDWE, MACLAER, MOUNT FLETCHER STRAIGHT TO MATATIELE AND RETURN THE SAME ROUTE.

N89 - KHAYELITSHA - CALA - FROM TAXI RANK AT THE TREK GARAGE IN LANSDOWNE ROAD KHAYELITSHA LEFT INTO MEW WAY ONTO R300, ONTO N1 ALONG N1 VIA BEAUFORT WEST INTO DONKIN STREET, RIGHT INTO VOORTREKKER ROAD STREET, INTO R61 ALONG R61 VIA ABERDEEN LEFT ONTO R57 VIA GRAAF REINET, LEFT ONTO N10 VIA MIDDLEBURG, LEFT ONTO R58 VIA STEYNSBURG, MOLTENO, DORDRECHT, ELLIOT, INDWE TO CALA AND RETURN ALONG THE SAME ROUTE.

060 - KHAYELITSHA - MDANTSANE - FROM KHAYELITSHA LEFT INTO MEW WAY, LEFT ONTO R300, RIGHT ONTO N1 ALONG N1 TO BEAUFORT WEST RIGHT ONTO R61 TO ABERDEEN, RIGHT ONTO R63 TO KEISKAMMAHOEK, PROCEED ALONG R352 TO TANDALA, LEFT ONTO N2 TO KING WILLIAMS TOWN, RIGHT INTO WELLINGTON STREET TO TAXI RANK IN KING WILLIAMS TOWN, MDANTSANE AND RETURN THE SAME ROUTE.

O61 - KHAYELITSHA - MDANTSANE - FROM KHAYELITSHA LEFT INTO MEW WAY, RIGHT ONTO N2, PAST SOMERSET WEST, GRABOUW, CALEDON, SWELLENDAM, RIVERSDALE, GEORGE, KNYSNA, HUMANSDORP, PORT ELIZABETH, GRAHAMSTOWN TO FISH RIVER NEAR PEDDIE AND RAY, TO KING WILLIAMS TOWN MDANTSANE AND RETURN THE SAME ROUTE.

O62 - KHAYELITSHA - UMATA - FROM KHAYELITSHA LEFT ONTO R300, ONTO N1 ALONG N1 TO BEAUFORT WEST, RIGHT INTO R61 TOWARDS GRAAFF REINET, PEARSTON THROUGH JANSENVILLE, SOMERSET EAST, ADELAIDE, FORT BEAUFORT, MADALA, ALICE, KING WILLIAMSTOWN, BISHO, KOMGA, BUTTERWORTH, IDUTYWA, UMTATA AND RETURN THE SAME ROUTE.

O63 - KHAYELISTHA - QUEENSTOWN - FROM KHAYELITSHA LEFT ONTO R300 ONTO N1, ALONG N1 TO BEAUFORT WEST, RIGHT INTO R61 TOWARDS GRAAFF REINET, PEARSTON, THROUGH JANSENVILLE, SOMERSET EAST, ADELAIDE, FORT BEAUFORT, TURN LEFT SEYMOUR, SADA, WHITTLESEA, CATHCART, QUEENSTOWN AND RETURN THE SAME ROUTE.

O64 - KHAYELITSHA - EAST LONDON - FROM KHAYELITSHA LEFT INTO MEW WAY, RIGHT ONTO N2, PAST SOMERSET WEST, GRABOUW, CALEDON, SWELLENDAM, RIVERSDALE, GEORGE, KNYSNA, HUMANSDORP, PORT ELIZABETH, GRAHAMSTOWN, FORT BEAUFORT, ALICE, KING WILLIAMS TOWN, MDANTSANE TO EAST LONDON AND RETURN THE SAME ROUTE.

P74 - KHAYELITSHA - EAST LONDON - FROM KHAYELITSHA LEFT INTO MEW WAY RIGHT ONTO N2, PAST SOMERSET WEST, GRABOUW, CALEDON, SWELLENDAM, RIVERDALE, GEORGE, KNYSNA, HUMANSDORP, PORT ELIZABETH, GRAHAMSTOWN, FORT BEAUFORT, ALICE, KING WILLIAMS TOWN, MDANTSANE TO EAST LONDON AND RETURN THE SAME ROUTE.

R28 - KHAYELITSHA - TSOLO - FROM KHAYELITSHA, LEFT INTO LANSDOWNE ROAD, LEFT INTO MEW WAY, LEFT ONTO N2 OFF - RAMP TO THE R300, ONTO N1 TO BEAUFORT WEST INTO DONKIN STREET, RIGHT INTO VOORTREKKER INTO R61 TO ABERDEEN, LEFT ONTO R57 TO GRAAF REINET LEFT ONTO N10 TO MIDDELBURG, LEFT ONTO R58 TO STEYNBURG, MOLTENO, DORDRECHT, ELLIOT, MACLEAR, TSOLO AND RETURN ALONG THE SAME ROUTE.

R29 - KHAYELITSHA - EAST LONDON - FROM KHAYELITSHA, LEFT INTO LANSDOWNE ROAD, LEFT INTO MEW WAY, RIGHT ONTO N2 PROCEED ALONG THE N2 PAST SOMERSET WEST, GRABOUW, CALEDON, SWELLENDAM, RIVERSDAL, GEORGE, KNYSNA, HUMANSDORP, PORT ELIZABETH, GRAHAMSTOWN, FORT BEAUFORT, ALICE, KING WILLIAMS TOWN, MDANTSANE, EAST LONDON AND RETURN ALONG THE SAME ROUTE.

R30 - KHAYELITSHA - UMTATA - FROM KHAYELITSHA LEFT INTO LANSDOWNE ROAD, LEFT INTO MEW WAY, LEFT ONTO N2 OFF - RAMP TO THE R300 ONTO N1 TO BEAUFORT WEST RIGHT ONTO R61 TOWARDS GRAAF REINET, PEARSTON THROUGH JANSENSVILLE, SOMERSET EAST, ADELAIDE, ALICE, FORT BEAUFORT, MADALA, KING WILLIAMS TOWN, BISHO, MDANTSANE, EAST LONDON AND RETURN ALONG THE SAME ROUTE.

S37 - KHAYELITSHA - EAST LONDON - FROM KHAYELITSHA, LEFT INTO LANSDOWNE ROAD, LEFT INTO MEW WAY, LEFT ONTO N2 OFF-RAMP TO THE R300, ONTO THE N1 PROCEED ALONG THE N1 TO BEAUFORT WEST, RIGHT INTO R61 TOWARDS GRAAF REINET, PEARSTON THROUGH JANSENVILLE, SOMERSET EAST, ADELAIDE, ALICE, FORT BEAUFORT, MADALA, KING WILLIAMS TOWN, BISHO, MDANTSANE, EAST LONDON AND RETURN ALONG THE SAME ROUTE.

S38 - KHAYELITSHA - TELLE BRIDGE - FROM KHAYELITSHA, LEFT INTO LANSDOWNE ROAD, LEFT INTO MEW WAY, LEFT ONTO N2 OFF-RAMP TO THE R300, ONTO THE N1 PROCEED ALONG THE N1 TO BEAUFORT WEST, THREE SISTERS, RICHMOND, HANOVER, COLESBURG, VENTERSTAD, BURGERSDORP, ALIWAL NORTH, LADY GREY RIGHT ONTO R393 TO STERKSPRUIT, PALMIET AT TELLE BRIDGE AND RETURN.

S39 - KHAYELITSHA - UMTATA - FROM KHAYELITSHA, LEFT INTO LANSDOWNE ROAD, LEFT INTO MEW WAY, LEFT ONTO N2 OFF-RAMP TO THE R300, ONTO N1 TO BEAUFORT WEST INTO DONKIN STREET, RIGHT INTO VOORTREKKER ROAD INTO R61 ALONG R61 TO ABERDEEN, LEFT ONTO R57 TO GRAAF REINET THEN ALONG THE R61 TO QUEENSTOWN, COFIMVABA, ENGCOBO STRAIGHT TO UMTATA AND RETURN.

S52 - KHAYELITSHA - EAST LONDON - From Khayelitsha , left into Lansdowne Road, left into Mew Way, left onto N2 off-ramp to the R300, onto the N1 procered along the N1 to Beayfort West, right into R61 towards Graaf Reinet, Pearston through Jansenville, Somerset East, Adelaide, Alice, Fort Beaufort, Madala, King Williams Town, Bisho, Mdantsane, East London and return along the same route.

S61 - KHAYELITSHA - TSOLO - From Khayelitsha, left into Lansdowne Road, left into Mew Way, left onto N2 off-ramp to the R300, onto N1 to Beaufort West into Donkin Street, right into Voortrekker Road into R61 to Aberdeen, left onto R57 to Graaf Reinet left onto N10 to Middelburg, left onto R58 to Steynburg, Molteno, Dordrecht, Elliot, Indwe, Maclear, Tsolo and return along the same route.

S74 - KHAYELITSHA - TELLE BRIDGE - From Khayelitsha, left into Lansdowne Road, left into Mew Way, left onto N2 off-ramp to the R300, onto the N1 proceed along the N1 to Beaufort West, Three Sisters, Richmond, Hanover, Colesburg, Venterstad, Burgersdorp, Aliwal North, Lady Grey, right onto R393 to Sterkspruit, Palmiet at Telle Bridge and return.

S75 - KHAYELITSHA - UMTATA - FROM KHAYELITSHA, LEFT INTO LANSDOWNE ROAD, LEFT INTO MEW WAY, LEFT ONTO N2 OFF-RAMP TO THE R300, ONTO N1 TO BEAUFORT WEST INTO DONKIN STREET, RIGHT INTO VOORTREKKER ROAD INTO R61 ALONG R61 TO ABERDEEN, LEFT ONTO R57 TO GRAAF REINET THEN ALONG THE R61 TO QUEENSTOWN, COFIMVABA, ENGCOBO STRAIGHT TO UMTATA AND RETURN.

W24 - KHAYELITSHA - UMTATA - From Khayelitsha Site C Long Distance Minibus Taxi Rank, situated off Solomon Tshuku Avenue, left into Solomon Tshuku, left into Jephta K Mosemela Road, left onto Mew Way, left onto N2 off-ramp onto the N2, proceed straight along the N2, right onto R300 off-ramp straight onto the R300, right onto N1 off-ramp, proceed straight onto the N1 Off-ramp, proceed straight onto the N1 towards Beaufort West, Aberdeen, Graaff-Reinet, Cradock, Sada, Queenstown, Cofimvaba, Engcobo to Umtata and return along the same route.

W25 - KHAYELITSHA - UMTATA - From Khayelitsha Site C Long Distance Minibus Taxi Rank, situated off Solomon Tshuku Avenue, left into Solomon Tshuku, left into Jephta K Masemola Road, left onto Mew Way, left onto N2 Off-Ramp onto the N2, proceed straight along the N2, right onto R300 off-ramp straight onto the R300, right onto N1 off-ramp, proceed straight onto the N1 towards Beaufort West, Aberdeen, Graaff-Reinet, Cradock, Sada, Queenstown, Cofimvaba, Tsomo, Butterworth, Idutywa, Centane, Willowvale to Umtata and return along the same route.

App. No:	2020-01-1138	Арр. Туре:	Apply for a New Operating Licence
Applicant:	DIBELA, MC	Seating Capacity:	15
ld No:	7108235566084	Address:	40596 Tutu Avenue, Makhaza, Khayelitsha, 7784

# Licence No:

#### Local Minibus Taxi

611 - KHAYELITSHA - SOMERSET WEST - From The Taxi Rank in Khayelitsha, left into Baden Powell Drive, along Baden Powell Drive, right onto N2, along N2, left into Victoria Road Somerset West, right into Andries Pretoruis Street to Taxi Rank at O K Bazaars in Somerset West and return along the same route subject to the following conditions: no passengers are loaded at Somerset West and that no ranking takes place in Somerset West.

D98 - KHAYELITSHA - GRABOUW - From Taxi Rank in Site C Khayelitsha, into Hoza Street, left into Lansdowne Road Ext, left into Baden Powell Drive, right onto N2, along N2, left into Ou Kaapse Road Grabouw, into Main Road to Taxi Rank at the Plain Grabouw and return along the same route subject to the condition that no passengers are picked up after leaving Khayelitsh on the forward journey and on the return journey no passengers are dropped off before reaching Khayelitsha.

E77 - KHAYELITSHA - KAYAMANDI - From Taxi Rank in Khayelitsha, right into Hoza Road, left into Lansdowne Road, left into Mew Way, right onto N2, left into R310 (Baden Powell Drive), right into M12, left into Adam Tas Road, left into Bird Road (R304), left into Masithandane Road to Taxi Rank in Kayamandi and return along the same route.

E78 - KHAYELITSHA - MBEKWENI - From Taxi Rank in Khayelitsha, right into Hoza Road, left into Lansdowne Road, left into Mew Way, right onto N2, left into R310 (Baden Powell Drive), right into M12, left into Adam Tas Road, left into Bird Road (R304), left into Masithandane Road, back left into Bird Road (R304), along R304, left onto N1, along N1, left into Jan Van Riebeeck Drive (R301), left into Oosbosch Street, right into Drommedaris Street, into Madikane Street, left into Sun Street to Taxi Rank in Mbekweni and return along the same route.

E79 - KUWAIT - HARARE - From Taxi Rank in Site C Kuwait, left into Solomon Tshuku Street, left into Maphongwana Ave, right into Lansdowne Road, into Luzuko and Driftsand, into Old Faure Road, back into Lansdowne Road, right into Mew Way, left into Pama Road, right into Kusana Road, right into Makabeni Road, left into Spine Road, left into Ntlazane Road, right into Steve Biko Road, left into Bukwayo Road, right into Numo Road, right into Funza Street, into Kuyasa, into Walter Sisulu Road, into Makaya Oscar Mpetha, into Tambo Road, into Batandwa Ndondo Road to Harare and return along the same route.

E80 - KUWAIT - MAKAZA - From Taxi Rank in Site C Kuwait, left into Solomon Tshuku Street, left into Maphongwana Ave, right into Lansdowne Road, into Luzuko and Driftsand, into Old Faure Road, back into Lansdowne Road, right into Mew Way, left into Pama Road, right into Kusana Road, right into Makabeni Road, left into Spine Road, into Lwandle Drive, into Albertina Sisulu, into Mongezi Road, into Lawulo, right into Lansdowne Road, right into Lindela Road to Makaza and return along the same route.

E81 - KUWAIT - MACASSAR - From Taxi Rank in Site C Kuwait, right into Solomon Tshuku Street, left into Lansdowne Road, right into Mew Way, left into Pama Road, left into Bonga Drive (M45), into Sulani Drive, into Nyathi Ave, into Lansdowne Road, right into Fukutha Road, into Cekecha Road to Macassar and return along the same route.

H87 - KHAYELITSHA - MBEKWENI VIA KAYAMANDI - From Khayelitsha taxi rank turn right into Hoza Road, left into Lansdowne Road, left into Mew Way, right into N2, left into R310 Baden Powell Drive, right into M12, left into Adam Tas Road, left into Bird Road R304, left into Matsithandane Road to Kayamandi taxi rankproceed to Paarl, , through to Kayamandi turn back left into Bird Road, R304, left tinto N1, left into Jan Van Riebeeck Drive, R301, left into Oosbosch Street, right into Drommedaris Street joining Madikane Street, left into Sun Street to Mbekweni taxi rank and return via the same route subject to the conditions: (a) that no passengers to embark in the Stellenbosch areas. (b) not more thatn five (5) vehicles per day on this route. (c) this authority is only valid on Saturdays and Sundays.

171 - KHAYELITSHA - GRABOUW - From Vuyani taxi rank, turn right into Spine Road, turn right into N2, turn left into South Rock View which becomes the Main Road, turn left into Grabouw taxi rank and return via the same route.

P26 - KHAYELITSHA - STELLENBOSCH - FROM KHAYELITSHA TAXI RANK INTO BADEN POWEL DRIVE ALONG BADEN POWELL DRIVE RIGHT ONTO ANNADALE ROAD LEFT ONTO BOULEVARD ROAD R44 ALONG BOULEVARD R44 RIGHT INTO DORP STREET ALONG DORP STREET TO TAXI RANK IN STELLENBOSCH AND RETURN ALONG THE SAME ROUTE.

P27 - KHAYELITSHA - STELLENBOSCH - FROM KHAYELITSHA TAXI RANK LEFT INTO BADEN POWELL DRIVE ALONG BADEN POWELL RIGHT INTO ADAMS TAS ROAD ALONG ADAM TAS ROAD RIGHT INTO DORP STREET TO TAXI RANK IN STELLENBOSCH AND RETURN ALONG THE SAME ROUTE.

P51 - BELLVILLE - LANGA - FROM BELLVILLE TAXI RANK, CHARL MALAN STREET, LEFT VOORTREKKER ROAD, LEFT VANGUARD DRIVE, RIGHT TO LANGA TAXI RANK AND RETURN ALONG THE SAME ROUTE.

R96 - KHAYELITSHA - SOMERSET WEST VIA SOMERSET MALL - FROM KHAYELITSHA MINIBUS TAXI RANK (MAKHAZA) SITUATED ON TH C/O LANSDOWNE ROAD AND TUTU AVENUEM LEFT INTO LANSDOWNE ROAD, LEFT INTO BADEN POWELL ROAD, PROCEED ALONG BADEN POWELL ROAD, RIGHT ONTO THE N2 PROCEED STRAIGHT ALONG THE N2 THEN TURN LEFT ONTO R44 (BROADWAY ROAD) OFF-RAMP RIGHT INTO BROADWAY ROAD, LEFT INTO SOMERSET MALL (DROP OFF ONLY) PROCEED INTO DE BEERS AVENUE, OVER DE BEERS AVENUE STRAIGHT INTO LINK ROAD, RIGHT INTO VICTORIA ROAD PROCEED STRAIGHT ALONG VICTORIA ROAD, RIGHT INTO REITZ STREET, LEFT INTO CHURCH STREET TO SOMERSET WEST PUBLIC TRANSPORT INTERCHANGE (DROP OFF ONLY). SUBJECT TO THE CONDITION THAT NO LOADI OR RANKING TAKES PLACE IN SOMERSET WEST AREA.

S18 - KHAYELITSHA - STELLENBOSCH - From Khayelitsha taxi rank left to Baden Powell Drive, right to Adam Tas road, right to Merriman Street, right to Bird Street into Meul Street, left to Piet Retief Street, right into Vrede Street and left into Koch Street into Van Reed Street, left into R44 and right into Annandale joining Baden Powell Drive then return to Khayelitsha.

# Long Distance (Unscheduled)

536 - KHAYELITSHA - UMTATA - From the Trek Garage in Lansdowne Road Khayelitsha, left into Mew Way, left onto N2, left onto R300, onto N1, along N1 until Beaufort West, right into R61, along R61 until Umtata, R61 becomes Main Road Umtata to Taxi Rank in Main Road Umtata and return along the same route.

537 - KHAYELITSHA - EAST LONDON - From the Trek Garage in Lansdowne Road Khayelitsha, left into Mew Way, left onto N2, left onto R300, onto N1, along N1 until Beaufort West, right into R61, along R61 towards Graaff Reinette, turn right to Port Elizabeth, through Jansenville, Somerset East, Adelaide, Fort Beaufort, Madala, Alice, King Williams Town to East London and return along the same route.

C38 - KHAYELITSHA - QUEENSTOWN - From the Taxi Rank at the Trek Garage in Lansdowne Road Khayelitsha, left into Mew Way, left onto R300, onto N1, along N1 to Beaufort West, into Donkin Street, right into Voortrekker Street, into R61, along R61 to Aberdeen, left onto R57 to Graaff Reinet, then along the R61 to Queenstown, right into Robertson Road, right into Calderwood Street to Taxi Rank in Calderwood Street Queenstown and return along the same route.

E20 - KHAYELITSHA - TSOLO - From Taxi Rank at The Trek Garage Khayelitsha, into Lansdowne Road, left into Mew Way, left onto N2, along N2, left onto R300 towards N1, onto N1, along N1 to Richmond, right onto R398, along R398 to Middelburg, onto R56, along R56 to Indwe, right onto R396, along R396 to Taxi Rank at Tsolo and return along the same route.

E8 - KHAYELITSHA - EAST LONDON - From Taxi Rank at The Trek Garage in Khayelitsha, into Lansdowne Road, left into Mew Way, right onto N2, along N2 to Port Elizabeth, into R72, along R72 to Taxi Rank in East London and return along the same route.

E9 - KHAYELITSHA - EAST LONDON - From Taxi Rank at The Trek Garage in Khayelitsha, into Lansdowne Road, left into Mew Way, right onto N2, along N2 to King Williamstown, along N2 to the Amalinda off-ramp inEast London, proceed along the off-ramp to the Stop Street, turn right into Voortrekker Road and proceed along Voortrekker Road which becomes Amalinda Main Road to the Frere Hospital, turn right into Lennox Road and proceed to the 4 Way stop at the Oriental Plaza, proceed along Milner Road to the Stop Street, turn right into St. John's Road to the robot, then turn left into Nort West Express Way, proceed along North West Express Way which becomes Buffalo Street, turn into East London taxi City rank and return along the same route.

E97 - KHAYELITSHA - MDANTSANE - From Taxi Rank at The Trek Garage in Khayelitsha, into Lansdowne Road, left into Mew Way, right onto N2, along N2 to Port Elizabeth, into R72, along R72 to Taxi Rank in Mdantsane and return along the same route subject to the condition that on the forward journey no passengers are picked -up after leaving Khayelitsha and on the return journey no passengers are dropped-off before reaching Khayelitsha.

E98 - KHAYELITSHA - UMTATA - From the Taxi Rank at the Trek Garage in Lansdowne Road Khayelitsha, left into Mew Way, left onto R300, onto N1, along N1 to Beaufort West, into Donkin Street, right into Voortrekker Street, into R61, along R61 to Aberdeen, left onto R57 to Graaff Reinet, then along the R61 to Queenstown, right into Robertson Road, right into Calderwood Street to Taxi Rank in Calderwood Street Queenstown, into R61 to Taxi Rank in Umtata and return along the same route.

E99 - KHAYELITSHA - MDANTSANE - From the Trek Garage in Lansdowne Road Khayelitsha, left into Mew Way, left onto N2, left onto R300, onto N1, along N1 to Beaufort West, right into R61, along R61 towards Graaff Reinette, turn right to Port Elizabeth, through Jansenville, Somerset East, Adelaide, Fort Beaufort, Madala, Alice, King Williams Town to Mdantsane and return along the same route subject to the condition that on the forward journey no passengers are picked -up after leaving Khayelitsha and on the return journey no passengers are dropped-off before reaching Khayelitsha.

F44 - KHAYELITSHA - IDUTYWA - From Taxi Rank at Trek Garage in Lansdowne Road Khayelitsha, left into Mew Way, left onto N2, along N2 to R300, onto R300 to N1, onto N1 to Worcester, right onto R60 through Robertson and Ashton, right to Swellendam, left onto N2, along N2 to Colchester, right into R72 to East London, left onto N2 to Idutywa and return along the same route.

F55 - KHAYELITSHA - KING WILLIAMSTOWN - From Taxi Rank at The Trek Garage in Khayelitsha, into Lansdowne Road, left into Mew Way, right onto N2, along N2 to King Williamstown and return along the same route.

F61 - KHAYELITSHA - TELLE BRIDGE - From Taxi Rank at Trek Garage in Lansdowne Road Khayelitsha, left into Mew Way, left onto N2, along N2 to R300, onto R300 to N1, onto N1 to to Colesberg, right onto R58 to Lady Grey, right onto R393 to Sterkspruit onto Palmiet at Telle Bridge and return along the same route.

L79 - KHAYELITSHA - LADY FRERE - From taxi rank at the Trek Garage in Lansdowne Road, Khayelitsha, left into Mew Way, left onto R300, onto N1 along N1 to Beaufort West into Donkin Street, right into Voortrekker Street, into R61, along R61 to Aberdeen, left onto R57 to Graaf Reinet, then along the R61 to queenstown straight to Lady Frere and return.

L80 - KHAYELITSHA - WILLOWVALE - FROM TAXI RANK AT THE TREK GARAGE IN LANSDOWNE ROAD KHAYELITSHA, LEFT INTO MEW WAY, LEFT ONTO R300, ONTO N1 ALONG N1 TO BEAUFORT WEST, INTO DONKIN STREET, RIGHT INTO VOORTREKKER STREET, INTO R61, ALONG R61 TO ABERDEEN, LEFT ONTO R57 TO GRAAFF REINET, THEN ALONG THE R61 TO QUEENSTOWN, COFIMVABA, TSOMO, NGQAMAKHWE, BUTTERWORTH, IDUTYWA STRAIGHT TO WILLOWVALE AND RETURN.

M38 - KHAYELITSHA - UMTATA - FROM KHAYELITSHA TO UMTATA VIA PAARL, WORCESTER, TOUWSRIVER, LEEU GAMKA, BEAUFORT WEST, ABERDEEN, GRAAFF REINET, CRADOCK, TARKASTAD, QUEENSTOWN AND RETURN SUBJECT TO THE CONDITION THAT NO PERSONS MAY BE PICKED UP ON THE FORWARD JOURNEY AFTER LEAVING KHAYELITSHA AND ON THE RETURN JOURNEY NO PASSENGERS MAY BE PICKED UP AFTER LEAVING UMTATA AND NOT BE SET DOWN BEFORE REACHING KHAYELITSHA.

M39 - KHAYELITSHA - EAST LONDON - FROM KHAYELITSHA VIA SOMERSET WEST, SWELLENDAM, RIVERSDALE, GEORGE, KNYSNA, HUMANSDORP, PORT ELIZABETH, GRAHAMSTOWN, PEDDIE, KING WILLIAMS TOWN TO EAST LONDON AND RETURN SUBJECT TO THE CONDITION THAT NO PERSONS MAY BE PICKED UP ON THE FORWARD JOURNEY AFTER LEAVING KHAYELITSHA AND ON THE RETURN JOURNEY NO PERSONS TO BE PICKED UP AFTER LEAVING EAST LONDON AND NOT SET DOWN BEFORE REACHING KHAYELITSHA.

M40 - KHAYELITSHA - ST MARKS - FROM KHAYELITSHA VIA PAARL, WORCESTER, TOUWSRIVER, LEEU GAMKA, BEAUFORT WEST, ABERDEEN, GRAAFF REINET, CRADOCK, TARKASTAD, QUEENSTOWN TO ST MARKS AND RETURN SUBJECT TO THE CONDITION THAT NO PERSONS MAY BE PICKED UP ON THE FORWARD JOURNEY AFTER LEAVING KHAYELITSHA AND ON THE RETURN JOURNEY NO PERSONS MAY BE SET DOWN BEFORE REACHING KHAYELITSHA.

M41 - KHAYELITSHA - EAST LONDON - FROM KHAYELITSHA VIA PAARL, WORCESTER, TOUWSRIVER, LAINGSBURG, LEEU GAMKA, BEAUFORT WEST, ABERDEEN, PEARSTON, SOMERSET EAST, COOKHOUSE, ADELAIDE, FORT BEAUFORT TO MDALA AND FROM TANDALA TO EAST LONDON VIA KING WILLIAMS TOWN AND RETURN SUBJECT TO THE CONDITION THAT NO PERSONS MAY BE PICKED UP ON THE FORWARD JOURNEY AFTER LEAVING KHAYELITSHA AND ON THE RETURN JOURNEY NO PERSONS MAY BE SET DOWN BEFORE REACHING KHAYELITSHA.

M44 - KHAYELITSHA - MATATIELE - FROM THE TAXI RANK AT THE TREK GARAGE IN LANSDOWNE ROAD KHAYELITSHA, LEFT INTO MEW WAY, LEFT ONTO R300, ONTO N1 ALONG N1 TO BEAUFORT WEST, INTO DONKIN STREET, RIGHT INTO VOORTREKKER STREET, INTO R61 TO ABERDEEN, LEFT ONTO R57 TO GRAAF REINETT, LEFT ONTO N10 TO MIDDELBURG, LEFT ONTO R58 TO STEYNSBURG, MOLTENO, DORDRECHT, ELLIOT, INDWE, MACLEAR, MOUNT FLETCHER STRAIGHT TO MATATIELE AND RETURN THE SAME ROUTE.

M51 - KHAYELITSHA - MATATIELE - FROM TAXI RANK AT THE TREK GARAGE IN LANSDOWNE ROAD KHAYELITSHA, LEFT INTO MEW-WAY, LEFT ONTO R300, ONTO N1 ALONF N1 TO BEAUFORT WEST, INTO DONKIN STREET, RIGHT INTO VOORTREKKER STREET, INTO R61 TO ABERDEEN, LEFT ONTO R57 TO GRAAF REINET, LEFT ONTO N10 TO MIDDELBURG, LEFT ONTO R58 TO STEYNSBURG, MOLTENO, DORDRECHT, ELLIOT, INDWE, MACLAER, MOUNT FLETCHER STRAIGHT TO MATATIELE AND RETURN THE SAME ROUTE.

N89 - KHAYELITSHA - CALA - FROM TAXI RANK AT THE TREK GARAGE IN LANSDOWNE ROAD KHAYELITSHA LEFT INTO MEW WAY ONTO R300, ONTO N1 ALONG N1 VIA BEAUFORT WEST INTO DONKIN STREET, RIGHT INTO VOORTREKKER ROAD STREET, INTO R61 ALONG R61 VIA ABERDEEN LEFT ONTO R57 VIA GRAAF REINET, LEFT ONTO N10 VIA MIDDLEBURG, LEFT ONTO R58 VIA STEYNSBURG, MOLTENO, DORDRECHT, ELLIOT, INDWE TO CALA AND RETURN ALONG THE SAME ROUTE.

O60 - KHAYELITSHA - MDANTSANE - FROM KHAYELITSHA LEFT INTO MEW WAY, LEFT ONTO R300, RIGHT ONTO N1 ALONG N1 TO BEAUFORT WEST RIGHT ONTO R61 TO ABERDEEN, RIGHT ONTO R63 TO KEISKAMMAHOEK, PROCEED ALONG R352 TO TANDALA, LEFT ONTO N2 TO KING WILLIAMS TOWN, RIGHT INTO WELLINGTON STREET TO TAXI RANK IN KING WILLIAMS TOWN, MDANTSANE AND RETURN THE SAME ROUTE.

O61 - KHAYELITSHA - MDANTSANE - FROM KHAYELITSHA LEFT INTO MEW WAY, RIGHT ONTO N2, PAST SOMERSET WEST, GRABOUW, CALEDON, SWELLENDAM, RIVERSDALE, GEORGE, KNYSNA, HUMANSDORP, PORT ELIZABETH, GRAHAMSTOWN TO FISH RIVER NEAR PEDDIE AND RAY, TO KING WILLIAMS TOWN MDANTSANE AND RETURN THE SAME ROUTE.

O62 - KHAYELITSHA - UMATA - FROM KHAYELITSHA LEFT ONTO R300, ONTO N1 ALONG N1 TO BEAUFORT WEST, RIGHT INTO R61 TOWARDS GRAAFF REINET, PEARSTON THROUGH JANSENVILLE, SOMERSET EAST, ADELAIDE, FORT BEAUFORT, MADALA, ALICE, KING WILLIAMSTOWN, BISHO, KOMGA, BUTTERWORTH, IDUTYWA, UMTATA AND RETURN THE SAME ROUTE.

O63 - KHAYELISTHA - QUEENSTOWN - FROM KHAYELITSHA LEFT ONTO R300 ONTO N1, ALONG N1 TO BEAUFORT WEST, RIGHT INTO R61 TOWARDS GRAAFF REINET, PEARSTON, THROUGH JANSENVILLE, SOMERSET EAST, ADELAIDE, FORT BEAUFORT, TURN LEFT SEYMOUR, SADA, WHITTLESEA, CATHCART, QUEENSTOWN AND RETURN THE SAME ROUTE.

O64 - KHAYELITSHA - EAST LONDON - FROM KHAYELITSHA LEFT INTO MEW WAY, RIGHT ONTO N2, PAST SOMERSET WEST, GRABOUW, CALEDON, SWELLENDAM, RIVERSDALE, GEORGE, KNYSNA, HUMANSDORP, PORT ELIZABETH, GRAHAMSTOWN, FORT BEAUFORT, ALICE, KING WILLIAMS TOWN, MDANTSANE TO EAST LONDON AND RETURN THE SAME ROUTE.

P74 - KHAYELITSHA - EAST LONDON - FROM KHAYELITSHA LEFT INTO MEW WAY RIGHT ONTO N2, PAST SOMERSET WEST, GRABOUW, CALEDON, SWELLENDAM, RIVERDALE, GEORGE, KNYSNA, HUMANSDORP, PORT ELIZABETH, GRAHAMSTOWN, FORT BEAUFORT, ALICE, KING WILLIAMS TOWN, MDANTSANE TO EAST LONDON AND RETURN THE SAME ROUTE.

R28 - KHAYELITSHA - TSOLO - FROM KHAYELITSHA, LEFT INTO LANSDOWNE ROAD, LEFT INTO MEW WAY, LEFT ONTO N2 OFF - RAMP TO THE R300, ONTO N1 TO BEAUFORT WEST INTO DONKIN STREET, RIGHT INTO VOORTREKKER INTO R61 TO ABERDEEN, LEFT ONTO R57 TO GRAAF REINET LEFT ONTO N10 TO MIDDELBURG, LEFT ONTO R58 TO STEYNBURG, MOLTENO, DORDRECHT, ELLIOT, MACLEAR, TSOLO AND RETURN ALONG THE SAME ROUTE.

R29 - KHAYELITSHA - EAST LONDON - FROM KHAYELITSHA, LEFT INTO LANSDOWNE ROAD, LEFT INTO MEW WAY, RIGHT ONTO N2 PROCEED ALONG THE N2 PAST SOMERSET WEST, GRABOUW, CALEDON, SWELLENDAM, RIVERSDAL, GEORGE, KNYSNA, HUMANSDORP, PORT ELIZABETH, GRAHAMSTOWN, FORT BEAUFORT, ALICE, KING WILLIAMS TOWN, MDANTSANE, EAST LONDON AND RETURN ALONG THE SAME ROUTE.

R30 - KHAYELITSHA - UMTATA - FROM KHAYELITSHA LEFT INTO LANSDOWNE ROAD, LEFT INTO MEW WAY, LEFT ONTO N2 OFF - RAMP TO THE R300 ONTO N1 TO BEAUFORT WEST RIGHT ONTO R61 TOWARDS GRAAF REINET, PEARSTON THROUGH JANSENSVILLE, SOMERSET EAST, ADELAIDE, ALICE, FORT BEAUFORT, MADALA, KING WILLIAMS TOWN, BISHO, MDANTSANE, EAST LONDON AND RETURN ALONG THE SAME ROUTE.

S37 - KHAYELITSHA - EAST LONDON - FROM KHAYELITSHA, LEFT INTO LANSDOWNE ROAD, LEFT INTO MEW WAY, LEFT ONTO N2 OFF-RAMP TO THE R300, ONTO THE N1 PROCEED ALONG THE N1 TO BEAUFORT WEST, RIGHT INTO R61 TOWARDS GRAAF REINET, PEARSTON THROUGH JANSENVILLE, SOMERSET EAST, ADELAIDE, ALICE, FORT BEAUFORT, MADALA, KING WILLIAMS TOWN, BISHO, MDANTSANE, EAST LONDON AND RETURN ALONG THE SAME ROUTE.

S38 - KHAYELITSHA - TELLE BRIDGE - FROM KHAYELITSHA, LEFT INTO LANSDOWNE ROAD, LEFT INTO MEW WAY, LEFT ONTO N2 OFF-RAMP TO THE R300, ONTO THE N1 PROCEED ALONG THE N1 TO BEAUFORT WEST, THREE SISTERS, RICHMOND, HANOVER, COLESBURG, VENTERSTAD, BURGERSDORP, ALIWAL NORTH, LADY GREY RIGHT ONTO R393 TO STERKSPRUIT, PALMIET AT TELLE BRIDGE AND RETURN.

S39 - KHAYELITSHA - UMTATA - FROM KHAYELITSHA, LEFT INTO LANSDOWNE ROAD, LEFT INTO MEW WAY, LEFT ONTO N2 OFF-RAMP TO THE R300, ONTO N1 TO BEAUFORT WEST INTO DONKIN STREET, RIGHT INTO VOORTREKKER ROAD INTO R61 ALONG R61 TO ABERDEEN, LEFT ONTO R57 TO GRAAF REINET THEN ALONG THE R61 TO QUEENSTOWN, COFIMVABA, ENGCOBO STRAIGHT TO UMTATA AND RETURN.

S52 - KHAYELITSHA - EAST LONDON - From Khayelitsha, left into Lansdowne Road, left into Mew Way, left onto N2 off-ramp to the R300, onto the N1 procered along the N1 to Beayfort West, right into R61 towards Graaf Reinet, Pearston through Jansenville, Somerset East, Adelaide, Alice, Fort Beaufort, Madala, King Williams Town, Bisho, Mdantsane, East London and return along the same route.

S61 - KHAYELITSHA - TSOLO - From Khayelitsha, left into Lansdowne Road, left into Mew Way, left onto N2 off-ramp to the R300, onto N1 to Beaufort West into Donkin Street, right into Voortrekker Road into R61 to Aberdeen, left onto R57 to Graaf Reinet left onto N10 to Middelburg, left onto R58 to Steynburg, Molteno, Dordrecht, Elliot, Indwe, Maclear, Tsolo and return along the same route.

S74 - KHAYELITSHA - TELLE BRIDGE - From Khayelitsha, left into Lansdowne Road, left into Mew Way, left onto N2 off-ramp to the R300, onto the N1 proceed along the N1 to Beaufort West, Three Sisters, Richmond, Hanover, Colesburg, Venterstad, Burgersdorp, Aliwal North, Lady Grey, right onto R393 to Sterkspruit, Palmiet at Telle Bridge and return.

S75 - KHAYELITSHA - UMTATA - FROM KHAYELITSHA, LEFT INTO LANSDOWNE ROAD, LEFT INTO MEW WAY, LEFT ONTO N2 OFF-RAMP TO THE R300, ONTO N1 TO BEAUFORT WEST INTO DONKIN STREET, RIGHT INTO VOORTREKKER ROAD INTO R61 ALONG R61 TO ABERDEEN, LEFT ONTO R57 TO GRAAF REINET THEN ALONG THE R61 TO QUEENSTOWN, COFIMVABA, ENGCOBO STRAIGHT TO UMTATA AND RETURN.

W24 - KHAYELITSHA - UMTATA - From Khayelitsha Site C Long Distance Minibus Taxi Rank, situated off Solomon Tshuku Avenue, left into Solomon Tshuku, left into Jephta K Mosemela Road, left onto Mew Way, left onto N2 off-ramp onto the N2, proceed straight along the N2, right onto R300 off-ramp straight onto the R300, right onto N1 off-ramp, proceed straight onto the N1 Off-ramp, proceed straight onto the N1 towards Beaufort West, Aberdeen, Graaff-Reinet, Cradock, Sada, Queenstown, Cofimvaba, Engcobo to Umtata and return along the same route.

W25 - KHAYELITSHA - UMTATA - From Khayelitsha Site C Long Distance Minibus Taxi Rank, situated off Solomon Tshuku Avenue, left into Solomon Tshuku, left into Jephta K Masemola Road, left onto Mew Way, left onto N2 Off-Ramp onto the N2, proceed straight along the N2, right onto R300 off-ramp straight onto the R300, right onto N1 off-ramp, proceed straight onto the N1 towards Beaufort West, Aberdeen, Graaff-Reinet, Cradock, Sada, Queenstown, Cofimvaba, Tsomo, Butterworth, Idutywa, Centane, Willowvale to Umtata and return along the same route.

App. No:	2020-01-1139	Арр. Туре:	Apply for a New Operating Licence
Applicant:	ZIQU MACEBENKOSI	Seating Capacity:	15
ld No:	8007215807089	Address:	40365 Tutu Avenue, Makhaza, Khayelitsha, 7784

#### Licence No:

# Local Minibus Taxi

611 - KHAYELITSHA - SOMERSET WEST - From The Taxi Rank in Khayelitsha, left into Baden Powell Drive, along Baden Powell Drive, right onto N2, along N2, left into Victoria Road Somerset West, right into Andries Pretoruis Street to Taxi Rank at O K Bazaars in Somerset West and return along the same route subject to the following conditions: no passengers are loaded at Somerset West and that no ranking takes place in Somerset West.

D98 - KHAYELITSHA - GRABOUW - From Taxi Rank in Site C Khayelitsha, into Hoza Street, left into Lansdowne Road Ext, left into Baden Powell Drive, right onto N2, along N2, left into Ou Kaapse Road Grabouw, into Main Road to Taxi Rank at the Plain Grabouw and return along the same route subject to the condition that no passengers are picked up after leaving Khayelitsh on the forward journey and on the return journey no passengers are dropped off before reaching Khayelitsha.

E77 - KHAYELITSHA - KAYAMANDI - From Taxi Rank in Khayelitsha, right into Hoza Road, left into Lansdowne Road, left into Mew Way, right onto N2, left into R310 (Baden Powell Drive), right into M12, left into Adam Tas Road, left into Bird Road (R304), left into Masithandane Road to Taxi Rank in Kayamandi and return along the same route.

E78 - KHAYELITSHA - MBEKWENI - From Taxi Rank in Khayelitsha, right into Hoza Road, left into Lansdowne Road, left into Mew Way, right onto N2, left into R310 (Baden Powell Drive), right into M12, left into Adam Tas Road, left into Bird Road (R304), left into Masithandane Road, back left into Bird Road (R304), along R304, left onto N1, along N1, left into Jan Van Riebeeck Drive (R301), left into Oosbosch Street, right into Drommedaris Street, into Madikane Street, left into Sun Street to Taxi Rank in Mbekweni and return along the same route.

E79 - KUWAIT - HARARE - From Taxi Rank in Site C Kuwait, left into Solomon Tshuku Street, left into Maphongwana Ave, right into Lansdowne Road, into Luzuko and Driftsand, into Old Faure Road, back into Lansdowne Road, right into Mew Way, left into Pama Road, right into Kusana Road, right into Makabeni Road, left into Spine Road, left into Ntlazane Road, right into Steve Biko Road, left into Bukwayo Road, right into Numo Road, right into Funza Street, into Kuyasa, into Walter Sisulu Road, into Makaya Oscar Mpetha, into Tambo Road, into Batandwa Ndondo Road to Harare and return along the same route.

E80 - KUWAIT - MAKAZA - From Taxi Rank in Site C Kuwait, left into Solomon Tshuku Street, left into Maphongwana Ave, right into Lansdowne Road, into Luzuko and Driftsand, into Old Faure Road, back into Lansdowne Road, right into Mew Way, left into Pama Road, right into Kusana Road, right into Makabeni Road, left into Spine Road, into Lwandle Drive, into Albertina Sisulu, into Mongezi Road, into Lawulo, right into Lansdowne Road, right into Lindela Road to Makaza and return along the same route.

E81 - KUWAIT - MACASSAR - From Taxi Rank in Site C Kuwait, right into Solomon Tshuku Street, left into Lansdowne Road, right into Mew Way, left into Pama Road, left into Bonga Drive (M45), into Sulani Drive, into Nyathi Ave, into Lansdowne Road, right into Fukutha Road, into Cekecha Road to Macassar and return along the same route.

H87 - KHAYELITSHA - MBEKWENI VIA KAYAMANDI - From Khayelitsha taxi rank turn right into Hoza Road, left into Lansdowne Road, left into Mew Way, right into N2, left into R310 Baden Powell Drive, right into M12, left into Adam Tas Road, left into Bird Road R304, left into Matsithandane Road to Kayamandi taxi rankproceed to Paarl, , through to Kayamandi turn back left into Bird Road, R304, left tinto N1, left tinto Jan Van Riebeeck Drive, R301, left into Oosbosch Street, right into Drommedaris Street joining Madikane Street, left into Sun Street to Mbekweni taxi rank and return via the same route subject to the conditions: (a) that no passengers to embark in the Stellenbosch areas. (b) not more thatn five (5) vehicles per day on this route. (c) this authority is only valid on Saturdays and Sundays.

171 - KHAYELITSHA - GRABOUW - From Vuyani taxi rank, turn right into Spine Road, turn right into N2, turn left into South Rock View which becomes the Main Road, turn left into Grabouw taxi rank and return via the same route.

P26 - KHAYELITSHA - STELLENBOSCH - FROM KHAYELITSHA TAXI RANK INTO BADEN POWEL DRIVE ALONG BADEN POWELL DRIVE RIGHT ONTO ANNADALE ROAD LEFT ONTO BOULEVARD ROAD R44 ALONG BOULEVARD R44 RIGHT INTO DORP STREET ALONG DORP STREET TO TAXI RANK IN STELLENBOSCH AND RETURN ALONG THE SAME ROUTE.

P27 - KHAYELITSHA - STELLENBOSCH - FROM KHAYELITSHA TAXI RANK LEFT INTO BADEN POWELL DRIVE ALONG BADEN POWELL RIGHT INTO ADAMS TAS ROAD ALONG ADAM TAS ROAD RIGHT INTO DORP STREET TO TAXI RANK IN STELLENBOSCH AND RETURN ALONG THE SAME ROUTE.

P51 - BELLVILLE - LANGA - FROM BELLVILLE TAXI RANK, CHARL MALAN STREET, LEFT VOORTREKKER ROAD, LEFT VANGUARD DRIVE, RIGHT TO LANGA TAXI RANK AND RETURN ALONG THE SAME ROUTE.

R96 - KHAYELITSHA - SOMERSET WEST VIA SOMERSET MALL - FROM KHAYELITSHA MINIBUS TAXI RANK (MAKHAZA) SITUATED ON TH C/O LANSDOWNE ROAD AND TUTU AVENUEM LEFT INTO LANSDOWNE ROAD, LEFT INTO BADEN POWELL ROAD, PROCEED ALONG BADEN POWELL ROAD, RIGHT ONTO THE N2 PROCEED STRAIGHT ALONG THE N2 THEN TURN LEFT ONTO R44 (BROADWAY ROAD) OFF-RAMP RIGHT INTO BROADWAY ROAD, LEFT INTO SOMERSET MALL (DROP OFF ONLY) PROCEED INTO DE BEERS AVENUE, OVER DE BEERS AVENUE STRAIGHT INTO LINK ROAD, RIGHT INTO VICTORIA ROAD PROCEED STRAIGHT ALONG VICTORIA ROAD, RIGHT INTO REITZ STREET, LEFT INTO CHURCH STREET TO SOMERSET WEST PUBLIC TRANSPORT INTERCHANGE (DROP OFF ONLY). SUBJECT TO THE CONDITION THAT NO LOADI OR RANKING TAKES PLACE IN SOMERSET WEST AREA.

S18 - KHAYELITSHA - STELLENBOSCH - From Khayelitsha taxi rank left to Baden Powell Drive, right to Adam Tas road, right to Merriman Street, right to Bird Street into Meul Street, left to Piet Retief Street, right into Vrede Street and left into Koch Street into Van Reed Street, left into R44 and right into Annandale joining Baden Powell Drive then return to Khayelitsha.

# Long Distance (Unscheduled)

536 - KHAYELITSHA - UMTATA - From the Trek Garage in Lansdowne Road Khayelitsha, left into Mew Way, left onto N2, left onto R300, onto N1, along N1 until Beaufort West, right into R61, along R61 until Umtata, R61 becomes Main Road Umtata to Taxi Rank in Main Road Umtata and return along the same route.

537 - KHAYELITSHA - EAST LONDON - From the Trek Garage in Lansdowne Road Khayelitsha, left into Mew Way, left onto N2, left onto R300, onto N1, along N1 until Beaufort West, right into R61, along R61 towards Graaff Reinette, turn right to Port Elizabeth, through Jansenville, Somerset East, Adelaide, Fort Beaufort, Madala, Alice, King Williams Town to East London and return along the same route.

C38 - KHAYELITSHA - QUEENSTOWN - From the Taxi Rank at the Trek Garage in Lansdowne Road Khayelitsha, left into Mew Way, left onto R300, onto N1, along N1 to Beaufort West, into Donkin Street, right into Voortrekker Street, into R61, along R61 to Aberdeen, left onto R57 to Graaff Reinet, then along the R61 to Queenstown, right into Robertson Road, right into Calderwood Street to Taxi Rank in Calderwood Street Queenstown and return along the same route.

E20 - KHAYELITSHA - TSOLO - From Taxi Rank at The Trek Garage Khayelitsha, into Lansdowne Road, left into Mew Way, left onto N2, along N2, left onto R300 towards N1, onto N1, along N1 to Richmond, right onto R398, along R398 to Middelburg, onto R56, along R56 to Indwe, right onto R396, along R396 to Taxi Rank at Tsolo and return along the same route.

E8 - KHAYELITSHA - EAST LONDON - From Taxi Rank at The Trek Garage in Khayelitsha, into Lansdowne Road, left into Mew Way, right onto N2, along N2 to Port Elizabeth, into R72, along R72 to Taxi Rank in East London and return along the same route.

E9 - KHAYELITSHA - EAST LONDON - From Taxi Rank at The Trek Garage in Khayelitsha, into Lansdowne Road, left into Mew Way, right onto N2, along N2 to King Williamstown, along N2 to the Amalinda off-ramp inEast London, proceed along the off-ramp to the Stop Street, turn right into Voortrekker Road and proceed along Voortrekker Road which becomes Amalinda Main Road to the Frere Hospital, turn right into Lennox Road and proceed to the 4 Way stop at the Oriental Plaza, proceed along Milner Road to the Stop Street, turn right into St. John's Road to the robot, then turn left into Nort West Express Way, proceed along North West Express Way which becomes Buffalo Street, turn into East London taxi City rank and return along the same route.

E97 - KHAYELITSHA - MDANTSANE - From Taxi Rank at The Trek Garage in Khayelitsha, into Lansdowne Road, left into Mew Way, right onto N2, along N2 to Port Elizabeth, into R72, along R72 to Taxi Rank in Mdantsane and return along the same route subject to the condition that on the forward journey no passengers are picked -up after leaving Khayelitsha and on the return journey no passengers are dropped-off before reaching Khayelitsha.

E98 - KHAYELITSHA - UMTATA - From the Taxi Rank at the Trek Garage in Lansdowne Road Khayelitsha, left into Mew Way, left onto R300, onto N1, along N1 to Beaufort West, into Donkin Street, right into Voortrekker Street, into R61, along R61 to Aberdeen, left onto R57 to Graaff Reinet, then along the R61 to Queenstown, right into Robertson Road, right into Calderwood Street to Taxi Rank in Calderwood Street Queenstown, into R61 to Taxi Rank in Umtata and return along the same route.

E99 - KHAYELITSHA - MDANTSANE - From the Trek Garage in Lansdowne Road Khayelitsha, left into Mew Way, left onto N2, left onto R300, onto N1, along N1 to Beaufort West, right into R61, along R61 towards Graaff Reinette, turn right to Port Elizabeth, through Jansenville, Somerset East, Adelaide, Fort Beaufort, Madala, Alice, King Williams Town to Mdantsane and return along the same route subject to the condition that on the forward journey no passengers are picked -up after leaving Khayelitsha and on the return journey no passengers are dropped-off before reaching Khayelitsha.

F44 - KHAYELITSHA - IDUTYWA - From Taxi Rank at Trek Garage in Lansdowne Road Khayelitsha, left into Mew Way, left onto N2, along N2 to R300, onto R300 to N1, onto N1 to Worcester, right onto R60 through Robertson and Ashton, right to Swellendam, left onto N2, along N2 to Colchester, right into R72 to East London, left onto N2 to Idutywa and return along the same route.

F55 - KHAYELITSHA - KING WILLIAMSTOWN - From Taxi Rank at The Trek Garage in Khayelitsha, into Lansdowne Road, left into Mew Way, right onto N2, along N2 to King Williamstown and return along the same route.

F61 - KHAYELITSHA - TELLE BRIDGE - From Taxi Rank at Trek Garage in Lansdowne Road Khayelitsha, left into Mew Way, left onto N2, along N2 to R300, onto R300 to N1, onto N1 to to Colesberg, right onto R58 to Lady Grey, right onto R393 to Sterkspruit onto Palmiet at Telle Bridge and return along the same route.

L79 - KHAYELITSHA - LADY FRERE - From taxi rank at the Trek Garage in Lansdowne Road, Khayelitsha, left into Mew Way, left onto R300, onto N1 along N1 to Beaufort West into Donkin Street, right into Voortrekker Street, into R61, along R61 to Aberdeen, left onto R57 to Graaf Reinet, then along the R61 to queenstown straight to Lady Frere and return.

L80 - KHAYELITSHA - WILLOWVALE - FROM TAXI RANK AT THE TREK GARAGE IN LANSDOWNE ROAD KHAYELITSHA, LEFT INTO MEW WAY, LEFT ONTO R300, ONTO N1 ALONG N1 TO BEAUFORT WEST, INTO DONKIN STREET, RIGHT INTO VOORTREKKER STREET, INTO R61, ALONG R61 TO ABERDEEN, LEFT ONTO R57 TO GRAAFF REINET, THEN ALONG THE R61 TO QUEENSTOWN, COFIMVABA, TSOMO, NGQAMAKHWE, BUTTERWORTH, IDUTYWA STRAIGHT TO WILLOWVALE AND RETURN.

M38 - KHAYELITSHA - UMTATA - FROM KHAYELITSHA TO UMTATA VIA PAARL, WORCESTER, TOUWSRIVER, LEEU GAMKA, BEAUFORT WEST, ABERDEEN, GRAAFF REINET, CRADOCK, TARKASTAD, QUEENSTOWN AND RETURN SUBJECT TO THE CONDITION THAT NO PERSONS MAY BE PICKED UP ON THE FORWARD JOURNEY AFTER LEAVING KHAYELITSHA AND ON THE RETURN JOURNEY NO PASSENGERS MAY BE PICKED UP AFTER LEAVING UMTATA AND NOT BE SET DOWN BEFORE REACHING KHAYELITSHA.

M39 - KHAYELITSHA - EAST LONDON - FROM KHAYELITSHA VIA SOMERSET WEST, SWELLENDAM, RIVERSDALE, GEORGE, KNYSNA, HUMANSDORP, PORT ELIZABETH, GRAHAMSTOWN, PEDDIE, KING WILLIAMS TOWN TO EAST LONDON AND RETURN SUBJECT TO THE CONDITION THAT NO PERSONS MAY BE PICKED UP ON THE FORWARD JOURNEY AFTER LEAVING KHAYELITSHA AND ON THE RETURN JOURNEY NO PERSONS TO BE PICKED UP AFTER LEAVING EAST LONDON AND NOT SET DOWN BEFORE REACHING KHAYELITSHA.

M40 - KHAYELITSHA - ST MARKS - FROM KHAYELITSHA VIA PAARL, WORCESTER, TOUWSRIVER, LEEU GAMKA, BEAUFORT WEST, ABERDEEN, GRAAFF REINET, CRADOCK, TARKASTAD, QUEENSTOWN TO ST MARKS AND RETURN SUBJECT TO THE CONDITION THAT NO PERSONS MAY BE PICKED UP ON THE FORWARD JOURNEY AFTER LEAVING KHAYELITSHA AND ON THE RETURN JOURNEY NO PERSONS MAY BE SET DOWN BEFORE REACHING KHAYELITSHA.

M41 - KHAYELITSHA - EAST LONDON - FROM KHAYELITSHA VIA PAARL, WORCESTER, TOUWSRIVER, LAINGSBURG, LEEU GAMKA, BEAUFORT WEST, ABERDEEN, PEARSTON, SOMERSET EAST, COOKHOUSE, ADELAIDE, FORT BEAUFORT TO MDALA AND FROM TANDALA TO EAST LONDON VIA KING WILLIAMS TOWN AND RETURN SUBJECT TO THE CONDITION THAT NO PERSONS MAY BE PICKED UP ON THE FORWARD JOURNEY AFTER LEAVING KHAYELITSHA AND ON THE RETURN JOURNEY NO PERSONS MAY BE SET DOWN BEFORE REACHING KHAYELITSHA.

M44 - KHAYELITSHA - MATATIELE - FROM THE TAXI RANK AT THE TREK GARAGE IN LANSDOWNE ROAD KHAYELITSHA, LEFT INTO MEW WAY, LEFT ONTO R300, ONTO N1 ALONG N1 TO BEAUFORT WEST, INTO DONKIN STREET, RIGHT INTO VOORTREKKER STREET, INTO R61 TO ABERDEEN, LEFT ONTO R57 TO GRAAF REINETT, LEFT ONTO N10 TO MIDDELBURG, LEFT ONTO R58 TO STEYNSBURG, MOLTENO, DORDRECHT, ELLIOT, INDWE, MACLEAR, MOUNT FLETCHER STRAIGHT TO MATATIELE AND RETURN THE SAME ROUTE.

M51 - KHAYELITSHA - MATATIELE - FROM TAXI RANK AT THE TREK GARAGE IN LANSDOWNE ROAD KHAYELITSHA, LEFT INTO MEW-WAY, LEFT ONTO R300, ONTO N1 ALONF N1 TO BEAUFORT WEST, INTO DONKIN STREET, RIGHT INTO VOORTREKKER STREET, INTO R61 TO ABERDEEN, LEFT ONTO R57 TO GRAAF REINET, LEFT ONTO N10 TO MIDDELBURG, LEFT ONTO R58 TO STEYNSBURG, MOLTENO, DORDRECHT, ELLIOT, INDWE, MACLAER, MOUNT FLETCHER STRAIGHT TO MATATIELE AND RETURN THE SAME ROUTE.

N89 - KHAYELITSHA - CALA - FROM TAXI RANK AT THE TREK GARAGE IN LANSDOWNE ROAD KHAYELITSHA LEFT INTO MEW WAY ONTO R300, ONTO N1 ALONG N1 VIA BEAUFORT WEST INTO DONKIN STREET, RIGHT INTO VOORTREKKER ROAD STREET, INTO R61 ALONG R61 VIA ABERDEEN LEFT ONTO R57 VIA GRAAF REINET, LEFT ONTO N10 VIA MIDDLEBURG, LEFT ONTO R58 VIA STEYNSBURG, MOLTENO, DORDRECHT, ELLIOT, INDWE TO CALA AND RETURN ALONG THE SAME ROUTE.

O60 - KHAYELITSHA - MDANTSANE - FROM KHAYELITSHA LEFT INTO MEW WAY, LEFT ONTO R300, RIGHT ONTO N1 ALONG N1 TO BEAUFORT WEST RIGHT ONTO R61 TO ABERDEEN, RIGHT ONTO R63 TO KEISKAMMAHOEK, PROCEED ALONG R352 TO TANDALA, LEFT ONTO N2 TO KING WILLIAMS TOWN, RIGHT INTO WELLINGTON STREET TO TAXI RANK IN KING WILLIAMS TOWN, MDANTSANE AND RETURN THE SAME ROUTE.

O61 - KHAYELITSHA - MDANTSANE - FROM KHAYELITSHA LEFT INTO MEW WAY, RIGHT ONTO N2, PAST SOMERSET WEST, GRABOUW, CALEDON, SWELLENDAM, RIVERSDALE, GEORGE, KNYSNA, HUMANSDORP, PORT ELIZABETH, GRAHAMSTOWN TO FISH RIVER NEAR PEDDIE AND RAY, TO KING WILLIAMS TOWN MDANTSANE AND RETURN THE SAME ROUTE.

O62 - KHAYELITSHA - UMATA - FROM KHAYELITSHA LEFT ONTO R300, ONTO N1 ALONG N1 TO BEAUFORT WEST, RIGHT INTO R61 TOWARDS GRAAFF REINET, PEARSTON THROUGH JANSENVILLE, SOMERSET EAST, ADELAIDE, FORT BEAUFORT, MADALA, ALICE, KING WILLIAMSTOWN, BISHO, KOMGA, BUTTERWORTH, IDUTYWA, UMTATA AND RETURN THE SAME ROUTE.

O63 - KHAYELISTHA - QUEENSTOWN - FROM KHAYELITSHA LEFT ONTO R300 ONTO N1, ALONG N1 TO BEAUFORT WEST, RIGHT INTO R61 TOWARDS GRAAFF REINET, PEARSTON, THROUGH JANSENVILLE, SOMERSET EAST, ADELAIDE, FORT BEAUFORT, TURN LEFT SEYMOUR, SADA, WHITTLESEA, CATHCART, QUEENSTOWN AND RETURN THE SAME ROUTE.

O64 - KHAYELITSHA - EAST LONDON - FROM KHAYELITSHA LEFT INTO MEW WAY, RIGHT ONTO N2, PAST SOMERSET WEST, GRABOUW, CALEDON, SWELLENDAM, RIVERSDALE, GEORGE, KNYSNA, HUMANSDORP, PORT ELIZABETH, GRAHAMSTOWN, FORT BEAUFORT, ALICE, KING WILLIAMS TOWN, MDANTSANE TO EAST LONDON AND RETURN THE SAME ROUTE.

P74 - KHAYELITSHA - EAST LONDON - FROM KHAYELITSHA LEFT INTO MEW WAY RIGHT ONTO N2, PAST SOMERSET WEST, GRABOUW, CALEDON, SWELLENDAM, RIVERDALE, GEORGE, KNYSNA, HUMANSDORP, PORT ELIZABETH, GRAHAMSTOWN, FORT BEAUFORT, ALICE, KING WILLIAMS TOWN, MDANTSANE TO EAST LONDON AND RETURN THE SAME ROUTE.

R28 - KHAYELITSHA - TSOLO - FROM KHAYELITSHA, LEFT INTO LANSDOWNE ROAD, LEFT INTO MEW WAY, LEFT ONTO N2 OFF - RAMP TO THE R300, ONTO N1 TO BEAUFORT WEST INTO DONKIN STREET, RIGHT INTO VOORTREKKER INTO R61 TO ABERDEEN, LEFT ONTO R57 TO GRAAF REINET LEFT ONTO N10 TO MIDDELBURG, LEFT ONTO R58 TO STEYNBURG, MOLTENO, DORDRECHT, ELLIOT, MACLEAR, TSOLO AND RETURN ALONG THE SAME ROUTE.

R29 - KHAYELITSHA - EAST LONDON - FROM KHAYELITSHA, LEFT INTO LANSDOWNE ROAD, LEFT INTO MEW WAY, RIGHT ONTO N2 PROCEED ALONG THE N2 PAST SOMERSET WEST, GRABOUW, CALEDON, SWELLENDAM, RIVERSDAL, GEORGE, KNYSNA, HUMANSDORP, PORT ELIZABETH, GRAHAMSTOWN, FORT BEAUFORT, ALICE, KING WILLIAMS TOWN, MDANTSANE, EAST LONDON AND RETURN ALONG THE SAME ROUTE.

R30 - KHAYELITSHA - UMTATA - FROM KHAYELITSHA LEFT INTO LANSDOWNE ROAD, LEFT INTO MEW WAY, LEFT ONTO N2 OFF - RAMP TO THE R300 ONTO N1 TO BEAUFORT WEST RIGHT ONTO R61 TOWARDS GRAAF REINET, PEARSTON THROUGH JANSENSVILLE, SOMERSET EAST, ADELAIDE, ALICE, FORT BEAUFORT, MADALA, KING WILLIAMS TOWN, BISHO, MDANTSANE, EAST LONDON AND RETURN ALONG THE SAME ROUTE.

S37 - KHAYELITSHA - EAST LONDON - FROM KHAYELITSHA, LEFT INTO LANSDOWNE ROAD, LEFT INTO MEW WAY, LEFT ONTO N2 OFF-RAMP TO THE R300, ONTO THE N1 PROCEED ALONG THE N1 TO BEAUFORT WEST, RIGHT INTO R61 TOWARDS GRAAF REINET, PEARSTON THROUGH JANSENVILLE, SOMERSET EAST, ADELAIDE, ALICE, FORT BEAUFORT, MADALA, KING WILLIAMS TOWN, BISHO, MDANTSANE, EAST LONDON AND RETURN ALONG THE SAME ROUTE.

S38 - KHAYELITSHA - TELLE BRIDGE - FROM KHAYELITSHA, LEFT INTO LANSDOWNE ROAD, LEFT INTO MEW WAY, LEFT ONTO N2 OFF-RAMP TO THE R300, ONTO THE N1 PROCEED ALONG THE N1 TO BEAUFORT WEST, THREE SISTERS, RICHMOND, HANOVER, COLESBURG, VENTERSTAD, BURGERSDORP, ALIWAL NORTH, LADY GREY RIGHT ONTO R393 TO STERKSPRUIT, PALMIET AT TELLE BRIDGE AND RETURN.

S39 - KHAYELITSHA - UMTATA - FROM KHAYELITSHA, LEFT INTO LANSDOWNE ROAD, LEFT INTO MEW WAY, LEFT ONTO N2 OFF-RAMP TO THE R300, ONTO N1 TO BEAUFORT WEST INTO DONKIN STREET, RIGHT INTO VOORTREKKER ROAD INTO R61 ALONG R61 TO ABERDEEN, LEFT ONTO R57 TO GRAAF REINET THEN ALONG THE R61 TO QUEENSTOWN, COFIMVABA, ENGCOBO STRAIGHT TO UMTATA AND RETURN.

S52 - KHAYELITSHA - EAST LONDON - From Khayelitsha, left into Lansdowne Road, left into Mew Way, left onto N2 off-ramp to the R300, onto the N1 procered along the N1 to Beayfort West, right into R61 towards Graaf Reinet, Pearston through Jansenville, Somerset East, Adelaide, Alice, Fort Beaufort, Madala, King Williams Town, Bisho, Mdantsane, East London and return along the same route.

S61 - KHAYELITSHA - TSOLO - From Khayelitsha, left into Lansdowne Road, left into Mew Way, left onto N2 off-ramp to the R300, onto N1 to Beaufort West into Donkin Street, right into Voortrekker Road into R61 to Aberdeen, left onto R57 to Graaf Reinet left onto N10 to Middelburg, left onto R58 to Steynburg, Molteno, Dordrecht, Elliot, Indwe, Maclear, Tsolo and return along the same route.

S74 - KHAYELITSHA - TELLE BRIDGE - From Khayelitsha, left into Lansdowne Road, left into Mew Way, left onto N2 off-ramp to the R300, onto the N1 proceed along the N1 to Beaufort West, Three Sisters, Richmond, Hanover, Colesburg, Venterstad, Burgersdorp, Aliwal North, Lady Grey, right onto R393 to Sterkspruit, Palmiet at Telle Bridge and return.

S75 - KHAYELITSHA - UMTATA - FROM KHAYELITSHA, LEFT INTO LANSDOWNE ROAD, LEFT INTO MEW WAY, LEFT ONTO N2 OFF-RAMP TO THE R300, ONTO N1 TO BEAUFORT WEST INTO DONKIN STREET, RIGHT INTO VOORTREKKER ROAD INTO R61 ALONG R61 TO ABERDEEN, LEFT ONTO R57 TO GRAAF REINET THEN ALONG THE R61 TO QUEENSTOWN, COFIMVABA, ENGCOBO STRAIGHT TO UMTATA AND RETURN.

W24 - KHAYELITSHA - UMTATA - From Khayelitsha Site C Long Distance Minibus Taxi Rank, situated off Solomon Tshuku Avenue, left into Solomon Tshuku, left into Jephta K Mosemela Road, left onto Mew Way, left onto N2 off-ramp onto the N2, proceed straight along the N2, right onto R300 off-ramp straight onto the R300, right onto N1 off-ramp, proceed straight onto the N1 Off-ramp, proceed straight onto the N1 towards Beaufort West, Aberdeen, Graaff-Reinet, Cradock, Sada, Queenstown, Cofimvaba, Engcobo to Umtata and return along the same route.

W25 - KHAYELITSHA - UMTATA - From Khayelitsha Site C Long Distance Minibus Taxi Rank, situated off Solomon Tshuku Avenue, left into Solomon Tshuku, left into Jephta K Masemola Road, left onto Mew Way, left onto N2 Off-Ramp onto the N2, proceed straight along the N2, right onto R300 off-ramp straight onto the R300, right onto N1 off-ramp, proceed straight onto the N1 towards Beaufort West, Aberdeen, Graaff-Reinet, Cradock, Sada, Queenstown, Cofimvaba, Tsomo, Butterworth, Idutywa, Centane, Willowvale to Umtata and return along the same route.

App. No:	2020-01-1143	Арр. Туре:	Apply for a New Operating Licence
Applicant:	MEMEZA, EM	Seating Capacity:	15
ld No:	5608225796080	Address:	38941 HARARE, KHAYELITSHA, 7784
Liconco No:			

Licence No:

#### Local Minibus Taxi

611 - KHAYELITSHA - SOMERSET WEST - From The Taxi Rank in Khayelitsha, left into Baden Powell Drive, along Baden Powell Drive, right onto N2, along N2, left into Victoria Road Somerset West, right into Andries Pretoruis Street to Taxi Rank at O K Bazaars in Somerset West and return along the same route subject to the following conditions: no passengers are loaded at Somerset West and that no ranking takes place in Somerset West.

D98 - KHAYELITSHA - GRABOUW - From Taxi Rank in Site C Khayelitsha, into Hoza Street, left into Lansdowne Road Ext, left into Baden Powell Drive, right onto N2, along N2, left into Ou Kaapse Road Grabouw, into Main Road to Taxi Rank at the Plain Grabouw and return along the same route subject to the condition that no passengers are picked up after leaving Khayelitsh on the forward journey and on the return journey no passengers are dropped off before reaching Khayelitsha.

E77 - KHAYELITSHA - KAYAMANDI - From Taxi Rank in Khayelitsha, right into Hoza Road, left into Lansdowne Road, left into Mew Way, right onto N2, left into R310 (Baden Powell Drive), right into M12, left into Adam Tas Road, left into Bird Road (R304), left into Masithandane Road to Taxi Rank in Kayamandi and return along the same route.

E78 - KHAYELITSHA - MBEKWENI - From Taxi Rank in Khayelitsha, right into Hoza Road, left into Lansdowne Road, left into Mew Way, right onto N2, left into R310 (Baden Powell Drive), right into M12, left into Adam Tas Road, left into Bird Road (R304), left into Masithandane Road, back left into Bird Road (R304), along R304, left onto N1, along N1, left into Jan Van Riebeeck Drive (R301), left into Oosbosch Street, right into Drommedaris Street, into Madikane Street, left into Sun Street to Taxi Rank in Mbekweni and return along the same route.

E79 - KUWAIT - HARARE - From Taxi Rank in Site C Kuwait, left into Solomon Tshuku Street, left into Maphongwana Ave, right into Lansdowne Road, into Luzuko and Driftsand, into Old Faure Road, back into Lansdowne Road, right into Mew Way, left into Pama Road, right into Kusana Road, right into Makabeni Road, left into Spine Road, left into Ntlazane Road, right into Steve Biko Road, left into Bukwayo Road, right into Ncumo Road, right into Funza Street, into Kuyasa, into Walter Sisulu Road, into Makaya Oscar Mpetha, into Tambo Road, into Batandwa Ndondo Road to Harare and return along the same route.

E80 - KUWAIT - MAKAZA - From Taxi Rank in Site C Kuwait, left into Solomon Tshuku Street, left into Maphongwana Ave, right into Lansdowne Road, into Luzuko and Driftsand, into Old Faure Road, back into Lansdowne Road, right into Mew Way, left into Pama Road, right into Kusana Road, right into Makabeni Road, left into Spine Road, into Lwandle Drive, into Albertina Sisulu, into Mongezi Road, into Lawulo, right into Lansdowne Road, right into Lindela Road to Makaza and return along the same route.

E81 - KUWAIT - MACASSAR - From Taxi Rank in Site C Kuwait, right into Solomon Tshuku Street, left into Lansdowne Road, right into Mew Way, left into Pama Road, left into Bonga Drive (M45), into Sulani Drive, into Nyathi Ave, into Lansdowne Road, right into Fukutha Road, into Cekecha Road to Macassar and return along the same route.

H87 - KHAYELITSHA - MBEKWENI VIA KAYAMANDI - From Khayelitsha taxi rank turn right into Hoza Road, left into Lansdowne Road, left into Mew Way, right into N2, left into R310 Baden Powell Drive, right into M12, left into Adam Tas Road, left into Bird Road R304, left into Matsithandane Road to Kayamandi taxi rankproceed to Paarl, , through to Kayamandi turn back left into Bird Road, R304, left tinto N1, left tinto Jan Van Riebeeck Drive, R301, left into Oosbosch Street, right into Drommedaris Street joining Madikane Street, left into Sun Street to Mbekweni taxi rank and return via the same route subject to the conditions: (a) that no passengers to embark in the Stellenbosch areas. (b) not more thatn five (5) vehicles per day on this route. (c) this authority is only valid on Saturdays and Sundays.

171 - KHAYELITSHA - GRABOUW - From Vuyani taxi rank, turn right into Spine Road, turn right into N2, turn left into South Rock View which becomes the Main Road, turn left into Grabouw taxi rank and return via the same route.

P26 - KHAYELITSHA - STELLENBOSCH - FROM KHAYELITSHA TAXI RANK INTO BADEN POWEL DRIVE ALONG BADEN POWELL DRIVE RIGHT ONTO ANNADALE ROAD LEFT ONTO BOULEVARD ROAD R44 ALONG BOULEVARD R44 RIGHT INTO DORP STREET ALONG DORP STREET TO TAXI RANK IN STELLENBOSCH AND RETURN ALONG THE SAME ROUTE.

P27 - KHAYELITSHA - STELLENBOSCH - FROM KHAYELITSHA TAXI RANK LEFT INTO BADEN POWELL DRIVE ALONG BADEN POWELL RIGHT INTO ADAMS TAS ROAD ALONG ADAM TAS ROAD RIGHT INTO DORP STREET TO TAXI RANK IN STELLENBOSCH AND RETURN ALONG THE SAME ROUTE.

P51 - BELLVILLE - LANGA - FROM BELLVILLE TAXI RANK, CHARL MALAN STREET, LEFT VOORTREKKER ROAD, LEFT VANGUARD DRIVE, RIGHT TO LANGA TAXI RANK AND RETURN ALONG THE SAME ROUTE.

R96 - KHAYELITSHA - SOMERSET WEST VIA SOMERSET MALL - FROM KHAYELITSHA MINIBUS TAXI RANK (MAKHAZA) SITUATED ON TH C/O LANSDOWNE ROAD AND TUTU AVENUEM LEFT INTO LANSDOWNE ROAD, LEFT INTO BADEN POWELL ROAD, PROCEED ALONG BADEN POWELL ROAD, RIGHT ONTO THE N2 PROCEED STRAIGHT ALONG THE N2 THEN TURN LEFT ONTO R44 (BROADWAY ROAD) OFF-RAMP RIGHT INTO BROADWAY ROAD, LEFT INTO SOMERSET MALL (DROP OFF ONLY) PROCEED INTO DE BEERS AVENUE, OVER DE BEERS AVENUE STRAIGHT INTO LINK ROAD, RIGHT INTO VICTORIA ROAD PROCEED STRAIGHT ALONG VICTORIA ROAD, RIGHT INTO REITZ STREET, LEFT INTO CHURCH STREET TO SOMERSET WEST PUBLIC TRANSPORT INTERCHANGE (DROP OFF ONLY). SUBJECT TO THE CONDITION THAT NO LOADI OR RANKING TAKES PLACE IN SOMERSET WEST AREA.

S18 - KHAYELITSHA - STELLENBOSCH - From Khayelitsha taxi rank left to Baden Powell Drive, right to Adam Tas road, right to Merriman Street, right to Bird Street into Meul Street, left to Piet Retief Street, right into Vrede Street and left into Koch Street into Van Reed Street, left into R44 and right into Annandale joining Baden Powell Drive then return to Khayelitsha.

#### Long Distance (Unscheduled)

536 - KHAYELITSHA - UMTATA - From the Trek Garage in Lansdowne Road Khayelitsha, left into Mew Way, left onto N2, left onto R300, onto N1, along N1 until Beaufort West, right into R61, along R61 until Umtata, R61 becomes Main Road Umtata to Taxi Rank in Main Road Umtata and return along the same route.

537 - KHAYELITSHA - EAST LONDON - From the Trek Garage in Lansdowne Road Khayelitsha, left into Mew Way, left onto N2, left onto R300, onto N1, along N1 until Beaufort West, right into R61, along R61 towards Graaff Reinette, turn right to Port Elizabeth, through Jansenville, Somerset East, Adelaide, Fort Beaufort, Madala, Alice, King Williams Town to East London and return along the same route.

C38 - KHAYELITSHA - QUEENSTOWN - From the Taxi Rank at the Trek Garage in Lansdowne Road Khayelitsha, left into Mew Way, left onto R300, onto N1, along N1 to Beaufort West, into Donkin Street, right into Voortrekker Street, into R61, along R61 to Aberdeen, left onto R57 to Graaff Reinet, then along the R61 to Queenstown, right into Robertson Road, right into Calderwood Street to Taxi Rank in Calderwood Street Queenstown and return along the same route.

E20 - KHAYELITSHA - TSOLO - From Taxi Rank at The Trek Garage Khayelitsha, into Lansdowne Road, left into Mew Way, left onto N2, along N2, left onto R300 towards N1, onto N1, along N1 to Richmond, right onto R398, along R398 to Middelburg, onto R56, along R56 to Indwe, right onto R396, along R396 to Taxi Rank at Tsolo and return along the same route.

E8 - KHAYELITSHA - EAST LONDON - From Taxi Rank at The Trek Garage in Khayelitsha, into Lansdowne Road, left into Mew Way, right onto N2, along N2 to Port Elizabeth, into R72, along R72 to Taxi Rank in East London and return along the same route.

E9 - KHAYELITSHA - EAST LONDON - From Taxi Rank at The Trek Garage in Khayelitsha, into Lansdowne Road, left into Mew Way, right onto N2, along N2 to King Williamstown, along N2 to the Amalinda off-ramp inEast London, proceed along the off-ramp to the Stop Street, turn right into Voortrekker Road and proceed along Voortrekker Road which becomes Amalinda Main Road to the Frere Hospital, turn right into Lennox Road and proceed to the 4 Way stop at the Oriental Plaza, proceed along Milner Road to the Stop Street, turn right into St. John's Road to the robot, then turn left into Nort West Express Way, proceed along North West Express Way which becomes Buffalo Street, turn into East London taxi City rank and return along the same route.

E97 - KHAYELITSHA - MDANTSANE - From Taxi Rank at The Trek Garage in Khayelitsha, into Lansdowne Road, left into Mew Way, right onto N2, along N2 to Port Elizabeth, into R72, along R72 to Taxi Rank in Mdantsane and return along the same route subject to the condition that on the forward journey no passengers are picked -up after leaving Khayelitsha and on the return journey no passengers are dropped-off before reaching Khayelitsha.

E98 - KHAYELITSHA - UMTATA - From the Taxi Rank at the Trek Garage in Lansdowne Road Khayelitsha, left into Mew Way, left onto R300, onto N1, along N1 to Beaufort West, into Donkin Street, right into Voortrekker Street, into R61, along R61 to Aberdeen, left onto R57 to Graaff Reinet, then along the R61 to Queenstown, right into Robertson Road, right into Calderwood Street to Taxi Rank in Calderwood Street Queenstown, into R61 to Taxi Rank in Umtata and return along the same route.

E99 - KHAYELITSHA - MDANTSANE - From the Trek Garage in Lansdowne Road Khayelitsha, left into Mew Way, left onto N2, left onto R300, onto N1, along N1 to Beaufort West, right into R61, along R61 towards Graaff Reinette, turn right to Port Elizabeth, through Jansenville, Somerset East, Adelaide, Fort Beaufort, Madala, Alice, King Williams Town to Mdantsane and return along the same route subject to the condition that on the forward journey no passengers are picked -up after leaving Khayelitsha and on the return journey no passengers are dropped-off before reaching Khayelitsha.

F44 - KHAYELITSHA - IDUTYWA - From Taxi Rank at Trek Garage in Lansdowne Road Khayelitsha, left into Mew Way, left onto N2, along N2 to R300, onto R300 to N1, onto N1 to Worcester, right onto R60 through Robertson and Ashton, right to Swellendam, left onto N2, along N2 to Colchester, right into R72 to East London, left onto N2 to Idutywa and return along the same route.

F55 - KHAYELITSHA - KING WILLIAMSTOWN - From Taxi Rank at The Trek Garage in Khayelitsha, into Lansdowne Road, left into Mew Way, right onto N2, along N2 to King Williamstown and return along the same route.

F61 - KHAYELITSHA - TELLE BRIDGE - From Taxi Rank at Trek Garage in Lansdowne Road Khayelitsha, left into Mew Way, left onto N2, along N2 to R300, onto R300 to N1, onto N1 to to Colesberg, right onto R58 to Lady Grey, right onto R393 to Sterkspruit onto Palmiet at Telle Bridge and return along the same route.

L79 - KHAYELITSHA - LADY FRERE - From taxi rank at the Trek Garage in Lansdowne Road, Khayelitsha, left into Mew Way, left onto R300, onto N1 along N1 to Beaufort West into Donkin Street, right into Voortrekker Street, into R61, along R61 to Aberdeen, left onto R57 to Graaf Reinet, then along the R61 to queenstown straight to Lady Frere and return.

L80 - KHAYELITSHA - WILLOWVALE - FROM TAXI RANK AT THE TREK GARAGE IN LANSDOWNE ROAD KHAYELITSHA, LEFT INTO MEW WAY, LEFT ONTO R300, ONTO N1 ALONG N1 TO BEAUFORT WEST, INTO DONKIN STREET, RIGHT INTO VOORTREKKER STREET, INTO R61, ALONG R61 TO ABERDEEN, LEFT ONTO R57 TO GRAAFF REINET, THEN ALONG THE R61 TO QUEENSTOWN, COFIMVABA, TSOMO, NGQAMAKHWE, BUTTERWORTH, IDUTYWA STRAIGHT TO WILLOWVALE AND RETURN.

M38 - KHAYELITSHA - UMTATA - FROM KHAYELITSHA TO UMTATA VIA PAARL, WORCESTER, TOUWSRIVER, LEEU GAMKA, BEAUFORT WEST, ABERDEEN, GRAAFF REINET, CRADOCK, TARKASTAD, QUEENSTOWN AND RETURN SUBJECT TO THE CONDITION THAT NO PERSONS MAY BE PICKED UP ON THE FORWARD JOURNEY AFTER LEAVING KHAYELITSHA AND ON THE RETURN JOURNEY NO PASSENGERS MAY BE PICKED UP AFTER LEAVING UMTATA AND NOT BE SET DOWN BEFORE REACHING KHAYELITSHA.

M39 - KHAYELITSHA - EAST LONDON - FROM KHAYELITSHA VIA SOMERSET WEST, SWELLENDAM, RIVERSDALE, GEORGE, KNYSNA, HUMANSDORP, PORT ELIZABETH, GRAHAMSTOWN, PEDDIE, KING WILLIAMS TOWN TO EAST LONDON AND RETURN SUBJECT TO THE CONDITION THAT NO PERSONS MAY BE PICKED UP ON THE FORWARD JOURNEY AFTER LEAVING KHAYELITSHA AND ON THE RETURN JOURNEY NO PERSONS TO BE PICKED UP AFTER LEAVING EAST LONDON AND NOT SET DOWN BEFORE REACHING KHAYELITSHA.

M40 - KHAYELITSHA - ST MARKS - FROM KHAYELITSHA VIA PAARL, WORCESTER, TOUWSRIVER, LEEU GAMKA, BEAUFORT WEST, ABERDEEN, GRAAFF REINET, CRADOCK, TARKASTAD, QUEENSTOWN TO ST MARKS AND RETURN SUBJECT TO THE CONDITION THAT NO PERSONS MAY BE PICKED UP ON THE FORWARD JOURNEY AFTER LEAVING KHAYELITSHA AND ON THE RETURN JOURNEY NO PERSONS MAY BE SET DOWN BEFORE REACHING KHAYELITSHA.

M41 - KHAYELITSHA - EAST LONDON - FROM KHAYELITSHA VIA PAARL, WORCESTER, TOUWSRIVER, LAINGSBURG, LEEU GAMKA, BEAUFORT WEST, ABERDEEN, PEARSTON, SOMERSET EAST, COOKHOUSE, ADELAIDE, FORT BEAUFORT TO MDALA AND FROM TANDALA TO EAST LONDON VIA KING WILLIAMS TOWN AND RETURN SUBJECT TO THE CONDITION THAT NO PERSONS MAY BE PICKED UP ON THE FORWARD JOURNEY AFTER LEAVING KHAYELITSHA AND ON THE RETURN JOURNEY NO PERSONS MAY BE SET DOWN BEFORE REACHING KHAYELITSHA.

M44 - KHAYELITSHA - MATATIELE - FROM THE TAXI RANK AT THE TREK GARAGE IN LANSDOWNE ROAD KHAYELITSHA, LEFT INTO MEW WAY, LEFT ONTO R300, ONTO N1 ALONG N1 TO BEAUFORT WEST, INTO DONKIN STREET, RIGHT INTO VOORTREKKER STREET, INTO R61 TO ABERDEEN, LEFT ONTO R57 TO GRAAF REINETT, LEFT ONTO N10 TO MIDDELBURG, LEFT ONTO R58 TO STEYNSBURG, MOLTENO, DORDRECHT, ELLIOT, INDWE, MACLEAR, MOUNT FLETCHER STRAIGHT TO MATATIELE AND RETURN THE SAME ROUTE.

M51 - KHAYELITSHA - MATATIELE - FROM TAXI RANK AT THE TREK GARAGE IN LANSDOWNE ROAD KHAYELITSHA, LEFT INTO MEW-WAY, LEFT ONTO R300, ONTO N1 ALONF N1 TO BEAUFORT WEST, INTO DONKIN STREET, RIGHT INTO VOORTREKKER STREET, INTO R61 TO ABERDEEN, LEFT ONTO R57 TO GRAAF REINET, LEFT ONTO N10 TO MIDDELBURG, LEFT ONTO R58 TO STEYNSBURG, MOLTENO, DORDRECHT, ELLIOT, INDWE, MACLAER, MOUNT FLETCHER STRAIGHT TO MATATIELE AND RETURN THE SAME ROUTE.

N89 - KHAYELITSHA - CALA - FROM TAXI RANK AT THE TREK GARAGE IN LANSDOWNE ROAD KHAYELITSHA LEFT INTO MEW WAY ONTO R300, ONTO N1 ALONG N1 VIA BEAUFORT WEST INTO DONKIN STREET, RIGHT INTO VOORTREKKER ROAD STREET, INTO R61 ALONG R61 VIA ABERDEEN LEFT ONTO R57 VIA GRAAF REINET, LEFT ONTO N10 VIA MIDDLEBURG, LEFT ONTO R58 VIA STEYNSBURG, MOLTENO, DORDRECHT, ELLIOT, INDWE TO CALA AND RETURN ALONG THE SAME ROUTE.

O60 - KHAYELITSHA - MDANTSANE - FROM KHAYELITSHA LEFT INTO MEW WAY, LEFT ONTO R300, RIGHT ONTO N1 ALONG N1 TO BEAUFORT WEST RIGHT ONTO R61 TO ABERDEEN, RIGHT ONTO R63 TO KEISKAMMAHOEK, PROCEED ALONG R352 TO TANDALA, LEFT ONTO N2 TO KING WILLIAMS TOWN, RIGHT INTO WELLINGTON STREET TO TAXI RANK IN KING WILLIAMS TOWN, MDANTSANE AND RETURN THE SAME ROUTE.

O61 - KHAYELITSHA - MDANTSANE - FROM KHAYELITSHA LEFT INTO MEW WAY, RIGHT ONTO N2, PAST SOMERSET WEST, GRABOUW, CALEDON, SWELLENDAM, RIVERSDALE, GEORGE, KNYSNA, HUMANSDORP, PORT ELIZABETH, GRAHAMSTOWN TO FISH RIVER NEAR PEDDIE AND RAY, TO KING WILLIAMS TOWN MDANTSANE AND RETURN THE SAME ROUTE.

O62 - KHAYELITSHA - UMATA - FROM KHAYELITSHA LEFT ONTO R300, ONTO N1 ALONG N1 TO BEAUFORT WEST, RIGHT INTO R61 TOWARDS GRAAFF REINET, PEARSTON THROUGH JANSENVILLE, SOMERSET EAST, ADELAIDE, FORT BEAUFORT, MADALA, ALICE, KING WILLIAMSTOWN, BISHO, KOMGA, BUTTERWORTH, IDUTYWA, UMTATA AND RETURN THE SAME ROUTE.

O63 - KHAYELISTHA - QUEENSTOWN - FROM KHAYELITSHA LEFT ONTO R300 ONTO N1, ALONG N1 TO BEAUFORT WEST, RIGHT INTO R61 TOWARDS GRAAFF REINET, PEARSTON, THROUGH JANSENVILLE, SOMERSET EAST, ADELAIDE, FORT BEAUFORT, TURN LEFT SEYMOUR, SADA, WHITTLESEA, CATHCART, QUEENSTOWN AND RETURN THE SAME ROUTE.

O64 - KHAYELITSHA - EAST LONDON - FROM KHAYELITSHA LEFT INTO MEW WAY, RIGHT ONTO N2, PAST SOMERSET WEST, GRABOUW, CALEDON, SWELLENDAM, RIVERSDALE, GEORGE, KNYSNA, HUMANSDORP, PORT ELIZABETH, GRAHAMSTOWN, FORT BEAUFORT, ALICE, KING WILLIAMS TOWN, MDANTSANE TO EAST LONDON AND RETURN THE SAME ROUTE.

P74 - KHAYELITSHA - EAST LONDON - FROM KHAYELITSHA LEFT INTO MEW WAY RIGHT ONTO N2, PAST SOMERSET WEST, GRABOUW, CALEDON, SWELLENDAM, RIVERDALE, GEORGE, KNYSNA, HUMANSDORP, PORT ELIZABETH, GRAHAMSTOWN, FORT BEAUFORT, ALICE, KING WILLIAMS TOWN, MDANTSANE TO EAST LONDON AND RETURN THE SAME ROUTE.

R28 - KHAYELITSHA - TSOLO - FROM KHAYELITSHA, LEFT INTO LANSDOWNE ROAD, LEFT INTO MEW WAY, LEFT ONTO N2 OFF - RAMP TO THE R300, ONTO N1 TO BEAUFORT WEST INTO DONKIN STREET, RIGHT INTO VOORTREKKER INTO R61 TO ABERDEEN, LEFT ONTO R57 TO GRAAF REINET LEFT ONTO N10 TO MIDDELBURG, LEFT ONTO R58 TO STEYNBURG, MOLTENO, DORDRECHT, ELLIOT, MACLEAR, TSOLO AND RETURN ALONG THE SAME ROUTE.

R29 - KHAYELITSHA - EAST LONDON - FROM KHAYELITSHA, LEFT INTO LANSDOWNE ROAD, LEFT INTO MEW WAY, RIGHT ONTO N2 PROCEED ALONG THE N2 PAST SOMERSET WEST, GRABOUW, CALEDON, SWELLENDAM, RIVERSDAL, GEORGE, KNYSNA, HUMANSDORP, PORT ELIZABETH, GRAHAMSTOWN, FORT BEAUFORT, ALICE, KING WILLIAMS TOWN, MDANTSANE, EAST LONDON AND RETURN ALONG THE SAME ROUTE.

R30 - KHAYELITSHA - UMTATA - FROM KHAYELITSHA LEFT INTO LANSDOWNE ROAD, LEFT INTO MEW WAY, LEFT ONTO N2 OFF - RAMP TO THE R300 ONTO N1 TO BEAUFORT WEST RIGHT ONTO R61 TOWARDS GRAAF REINET, PEARSTON THROUGH JANSENSVILLE, SOMERSET EAST, ADELAIDE, ALICE, FORT BEAUFORT, MADALA, KING WILLIAMS TOWN, BISHO, MDANTSANE, EAST LONDON AND RETURN ALONG THE SAME ROUTE.

S37 - KHAYELITSHA - EAST LONDON - FROM KHAYELITSHA, LEFT INTO LANSDOWNE ROAD, LEFT INTO MEW WAY, LEFT ONTO N2 OFF-RAMP TO THE R300, ONTO THE N1 PROCEED ALONG THE N1 TO BEAUFORT WEST, RIGHT INTO R61 TOWARDS GRAAF REINET, PEARSTON THROUGH JANSENVILLE, SOMERSET EAST, ADELAIDE, ALICE, FORT BEAUFORT, MADALA, KING WILLIAMS TOWN, BISHO, MDANTSANE, EAST LONDON AND RETURN ALONG THE SAME ROUTE.

S38 - KHAYELITSHA - TELLE BRIDGE - FROM KHAYELITSHA, LEFT INTO LANSDOWNE ROAD, LEFT INTO MEW WAY, LEFT ONTO N2 OFF-RAMP TO THE R300, ONTO THE N1 PROCEED ALONG THE N1 TO BEAUFORT WEST, THREE SISTERS, RICHMOND, HANOVER, COLESBURG, VENTERSTAD, BURGERSDORP, ALIWAL NORTH, LADY GREY RIGHT ONTO R393 TO STERKSPRUIT, PALMIET AT TELLE BRIDGE AND RETURN.

S39 - KHAYELITSHA - UMTATA - FROM KHAYELITSHA, LEFT INTO LANSDOWNE ROAD, LEFT INTO MEW WAY, LEFT ONTO N2 OFF-RAMP TO THE R300, ONTO N1 TO BEAUFORT WEST INTO DONKIN STREET, RIGHT INTO VOORTREKKER ROAD INTO R61 ALONG R61 TO ABERDEEN, LEFT ONTO R57 TO GRAAF REINET THEN ALONG THE R61 TO QUEENSTOWN, COFIMVABA, ENGCOBO STRAIGHT TO UMTATA AND RETURN.

S52 - KHAYELITSHA - EAST LONDON - From Khayelitsha , left into Lansdowne Road, left into Mew Way, left onto N2 off-ramp to the R300, onto the N1 procered along the N1 to Beayfort West, right into R61 towards Graaf Reinet, Pearston through Jansenville, Somerset East, Adelaide, Alice, Fort Beaufort, Madala, King Williams Town, Bisho, Mdantsane, East London and return along the same route.

S61 - KHAYELITSHA - TSOLO - From Khayelitsha, left into Lansdowne Road, left into Mew Way, left onto N2 off-ramp to the R300, onto N1 to Beaufort West into Donkin Street, right into Voortrekker Road into R61 to Aberdeen, left onto R57 to Graaf Reinet left onto N10 to Middelburg, left onto R58 to Steynburg, Molteno, Dordrecht, Elliot, Indwe, Maclear, Tsolo and return along the same route.

S74 - KHAYELITSHA - TELLE BRIDGE - From Khayelitsha, left into Lansdowne Road, left into Mew Way, left onto N2 off-ramp to the R300, onto the N1 proceed along the N1 to Beaufort West, Three Sisters, Richmond, Hanover, Colesburg, Venterstad, Burgersdorp, Aliwal North, Lady Grey, right onto R393 to Sterkspruit, Palmiet at Telle Bridge and return.

S75 - KHAYELITSHA - UMTATA - FROM KHAYELITSHA, LEFT INTO LANSDOWNE ROAD, LEFT INTO MEW WAY, LEFT ONTO N2 OFF-RAMP TO THE R300, ONTO N1 TO BEAUFORT WEST INTO DONKIN STREET, RIGHT INTO VOORTREKKER ROAD INTO R61 ALONG R61 TO ABERDEEN, LEFT ONTO R57 TO GRAAF REINET THEN ALONG THE R61 TO QUEENSTOWN, COFIMVABA, ENGCOBO STRAIGHT TO UMTATA AND RETURN.

W24 - KHAYELITSHA - UMTATA - From Khayelitsha Site C Long Distance Minibus Taxi Rank, situated off Solomon Tshuku Avenue, left into Solomon Tshuku, left into Jephta K Mosemela Road, left onto Mew Way, left onto N2 off-ramp onto the N2, proceed straight along the N2, right onto R300 off-ramp straight onto the R300, right onto N1 off-ramp, proceed straight onto the N1 Off-ramp, proceed straight onto the N1 towards Beaufort West, Aberdeen, Graaff-Reinet, Cradock, Sada, Queenstown, Cofimvaba, Engcobo to Umtata and return along the same route.

W25 - KHAYELITSHA - UMTATA - From Khayelitsha Site C Long Distance Minibus Taxi Rank, situated off Solomon Tshuku Avenue, left into Solomon Tshuku, left into Jephta K Masemola Road, left onto Mew Way, left onto N2 Off-Ramp onto the N2, proceed straight along the N2, right onto R300 off-ramp straight onto the R300, right onto N1 off-ramp, proceed straight onto the N1 towards Beaufort West, Aberdeen, Graaff-Reinet, Cradock, Sada, Queenstown, Cofimvaba, Tsomo, Butterworth, Idutywa, Centane, Willowvale to Umtata and return along the same route.

App. No: Applicant:	2020-01-1167 Henry Johannes	App. Type: Seating Capacity:	Apply for a New Operating Licence
••	Gelant	0 1 9	
ld No:	6808115465080	Address:	1032 Callander Str Hornlee Knysna, 6571

# Licence No:

#### Charter

From holders place of business at 1032 Callander Str, Hornlee, Knysna to points within The Republic of South Africa and return.

#### Scholar

The conveyance of learners from their residences in Hornlee, Fraaisig, Nekkies, Damse bos, Khayalethu to their respective school(s) Knysna PS, Knysna High Scool and return. Timetable --- Mornings: 06h30 - 09h00, Afternoon: 12h00 - 16h00

App. No:	2020-01-1173	App. Type:	Apply for a New Operating Licence
Applicant:	MSUTHUKAZI DLULISA	Seating Capacity:	15
ld No:	7707160749084	Address:	Zone 20 Room 35 Langa, 7455

# Licence No:

# Charter

From holders place of business at Zone 20, Room 35, Langa to points within The Republic of South Africa and return.

App. No:	2020-01-1189	Арр. Туре:	Apply for a New Operating Licence
Applicant:	NTLOKO YONGAMA	Seating Capacity:	15

#### Id No: 8601165911089

Address:

L365 Mkhutshulwa Street Site B Khayelitsha, Site B, Khayelitsha, 7784

# Licence No:

## Charter

From holders place of business at Mkhutshulwa Street Site B Khayelitsha to points within The Republic of South Africa and return.

#### Scholar

The conveyance of learners from their residences in Khayelitsha, Mfuleni, Delft, Nyanga, Gugulethu, Philliphi, to their respective school(s) Kenwyn and return. Timetable --- 06:30-08:30 14:00-16:00

App. No:	2020-01-1190	App. Type:	Apply for a New Operating Licence
Applicant:	SISANDA MYEKI	Seating Capacity:	15
ld No:	9402170606080	Address:	37650 Gala Street Harare Khayelitsha, 7784

## Licence No:

#### Charter

From holders place of business at Gala Street Harare Khayelitsha to points within The Republic of South Africa and return.

#### Scholar

The conveyance of learners from their residences in Khayelitsha, Mfuleni, Delft, Nyanga, Gugulethu to their respective school(s) Windsor Preparatory School and return. Timetable --- 06:30-08:30 14:00-16:00

App. No:	2020-01-1194	Арр. Туре:	Apply to Amend an Operating Licence
Applicant:	TOMELI ARTHUR MLANDELI	Seating Capacity:	15
ld No:	6904215612083	Address:	26 Ngxabangu Street, Island, Lower Cross Roads, 7750
Liconce No.	1019510		

Licence No: 1918519

# Charter

Charter Service

From holders place of business situated at Number 10171 Ngxwabangu Street, Phillipi East to points within the Republic of South Africa and return along the same route.

#### Scholar

Scholar Service

The conveyance of learners from their residences situated in Lower, Nyanga, Phillipi, Gugulethu to their respective schools namely Factreton primary School in Maitland, Wingfield Primary School in Kensington and return along the same route.

# Timetable

Morning : 05h20 - 08h00 Afternoon : 13h00 - 17h00

The conveyance of learners from their residences in NYANGA,LOWER CROSSROADS,GUGULETHU,MONTANA,LANGA to their respective school(s) ELLERTON PRIMARY SCHOOL and return. Timetable --- 06:00-08:30 14:00-16:00

# Staff

The conveyance of staff or employees from their residences in Philliphi,Nyanga,Langa,Delft,Khayelitsha,Mitchels Plain to place(s) of employement at False Bay Hospital, Fishoek and return. Timetable --- 04:00-06:30 18:00-21:00

App. No:	2020-01-1195	App. Type:	Apply for a New Operating Licence
Applicant:	NKALESENG CASWELL LEBOHANG	Seating Capacity:	6
ld No:	7810275829088	Address:	24 Dontsa Street, New Rest, Wellington, 7655

# Licence No:

# Scholar

The conveyance of learners from their residences in Mbekweni, Wellington to their respective school(s) Pauw Gedenk Primary, Imboniselo Primary School, Langabuya primary School and return. Timetable --- Morning:06h00-08h00, Afternoon:12h30-16h00

App. No:	2020-01-1197	App. Type:	Apply for a New Operating Licence 5
Applicant:	JACOBS ISMA-EEL	Seating Capacity:	
Id No: Licence No:	8905315220089	Address:	660 Lansdowne Road, Lansdowne, 7780

# Metered Taxi (Rank)

The provision of rank-based metered taxi services from designated ranks: From taxi rank situated at 66 Lansdowne Road Lansdowne to points within a radius of 35km kilometers and return. Tarrif --- Flag Fall : R2.00, Rate per kilometer : R10.00, Waiting time per hour : R48.00

App. No:	2020-01-1198	Арр. Туре:	Apply for a New Operating Licence
Applicant:	JACOBS ISMA-EEL	Seating Capacity:	5
ld No:	8905315220089	Address:	660 Lansdowne Road, Lansdowne, 7780
Licence No:			

# Metered Taxi (Rank)

The provision of rank-based metered taxi services from designated ranks: From taxi rank situated at 66 Lansdowne Road Lansdowne to points within a radius of 35km kilometers and return. Tarrif --- Flag Fall : R2.00, Rate per kilometer : R10.00, Waiting time per hour : R48.00

App. No:	2020-01-1200	App. Type:	Apply for a New Operating Licence
Applicant:	JACOBS ISMA-EEL	Seating Capacity:	5
ld No:	8905315220089	Address:	660 Lansdowne Road, Lansdowne, 7780

Licence No:

# Metered Taxi (Rank)

The provision of rank-based metered taxi services from designated ranks: From taxi rank situated at 66 Lansdowne Road Lansdowne to points within a radius of 35km kilometers and return. Tarrif --- Flag Fall : R2.00, Rate per kilometer : R10.00, Waiting time per hour : R48.00

			_
App. No:	2020-01-1202	App. Type:	Apply for a New Operating Licence
Applicant:	JACOBS ISMA-EEL	Seating Capacity:	5
ld No:	8905315220089	Address:	660 Lansdowne Road, Lansdowne, 7780

# Licence No:

# Metered Taxi (Rank)

The provision of rank-based metered taxi services from designated ranks: From taxi rank situated at 66 Lansdowne Road Lansdowne to points within a radius of 35km kilometers and return. Tarrif --- Flag Fall : R2.00, Rate per kilometer : R10.00, Waiting time per hour : R48.00

App. No:	2020-01-1203	App. Type:	Apply for a New Operating Licence
----------	--------------	------------	-----------------------------------

Applicant:	JACOBS ISMA-EEL	Seating Capacity:	5
ld No:	8905315220089	Address:	660 Lansdowne Road, Lansdowne, 7780

# Licence No:

# Metered Taxi (Rank)

The provision of rank-based metered taxi services from designated ranks: From taxi rank situated at 66 Lansdowne Road Lansdowne to points within a radius of 35km kilometers and return. Tarrif --- Flag Fall : R2.00, Rate per kilometer : R10.00, Waiting time per hour : R48.00

App. No:	2020-01-1204	Арр. Туре:	Apply for a New Operating Licence
Applicant:	JACOBS ISMA-EEL	Seating Capacity:	5
ld No:	8905315220089	Address:	660 Lansdowne Road, Lansdowne, 7780
Licence No:			

#### \_\_\_\_\_

# Metered Taxi (Rank)

The provision of rank-based metered taxi services from designated ranks: From taxi rank situated at 66 Lansdowne Road Lansdowne to points within a radius of 35km kilometers and return. Tarrif --- Flag Fall : R2.00, Rate per kilometer : R10.00, Waiting time per hour : R48.00

App. No:	2020-01-1214	Арр. Туре:	Apply for a New Operating Licence
Applicant:	KHAN JANAP	Seating Capacity:	15
ld No:	4411040033081	Address:	14A SURBURG WALK, HANOVER PARK, 7764

# Licence No:

# Local Minibus Taxi

325 - CLAREMONT - HANOVER PARK - From Taxi Rank at Claremont, right into Station Road, left into Stanhope Road, around circle, right into Lansdowne Road, right into Cross Cut Road, left into Race Course Road, which becomes Turfhall Road, right into Hanover Park Ave, left into Surran Road, right into Civic Road to Hanover Park Civic Centre Hanover Park and return along the same route.

326 - CLAREMONT - HANOVER PARK - From Taxi Rank at Claremont, right into Station Road, left into Stanhope Road, around circle, right into Lansdowne Road, right into Chichester Road, into Doncaster Road, into Race Course Road, into Turfhall Road, right into Hanover Park Ave, left into Surran Road, right into Hanover Park Civic Centre Hanover Park and return along the same route.

327 - CLAREMONT - HANOVER PARK - From Taxi Rank in Claremont, right into Stanhope Road, around circle, right into Lansdowne Road, right into Cross Cut Road, left into Race Course Road, into Turfhall Road, right into Flamingo Crescent, left into Lansdowne Road, along Lansdowne Road until Wetton Circle, left into Lansdowne Road, left into Hanover Park Ave, right into Civic Road to Hanover Park Civic Centre Hanover Park and return along the same route.

App. No:	2020-01-1233	Арр. Туре:	Apply for a New Operating Licence
Applicant:	Dulila Maria Sao Joao	Seating Capacity:	7
ld No:	6911280016082	Address:	22 Pine Creek Estate Alpine Crescent Somerset West, 7130

# Licence No:

# Charter

From holders place of business at 22 Pine Creek Estate, Alpine Crescent, Somerset West to points within Western Cape and return.

App. No:	2020-01-1234	App. Type:	Apply for a New Operating Licence
Applicant:	Hopstop PTY LTD	Seating Capacity:	7
ld No:	201862614907	Address:	52 Dirkie Uys Street Fransschoek, 7690

# Licence No:

# Charter

From holders place of business at 52 Dirkie Yus Street, Franschhoek to points within Western Cape and return.

App. No:	2020-01-1239	Арр. Туре:	Apply for a New Operating Licence
Applicant:	TELE TRANSPORT	Seating Capacity:	7
ld No:	201519381107	Address:	15 Bronze Road Vanguard Estate, Vanguard Estate, Athlone,

#### Licence No:

# Metered Taxi (eHailing)

The provision of metered taxi services using a proprietary software application that enables electronic hailing (ehailing): From licence holders place of business situated at 15 Bronze Road Vanguard Estate to places within a radius of 35 kilometers and return. Tarrif --- Flag Fall : R15.00, Rate per kilometer : R13.00, Waiting time per hour : R60.00

7764

App. No:	2020-01-1241	App. Type:	Apply for a New Operating Licence
Applicant:	TELE TRANSPORT	Seating Capacity:	
Id No:	201519381107	Address:	15 Bronze Road Vanguard Estate, Vanguard Estate, Athlone, 7764

# Licence No:

# Metered Taxi (eHailing)

The provision of metered taxi services using a proprietary software application that enables electronic hailing (e-hailing): From licence holders place of business situated at 15 Bronze Road Vanguard Estate to places within a radius of 35 kilometers and return. Tarrif --- Flag Fall : R15.00, Rate per kilometer : R13.00, Waiting time per hour : R60.00

App. No:	2020-01-1242	Арр. Туре:	Apply for a New Operating Licence
Applicant:	TELE TRANSPORT	Seating Capacity:	5
ld No:	201519381107	Address:	15 Bronze Road Vanguard Estate, Vanguard Estate, Athlone, 7764

# Licence No:

# Metered Taxi (eHailing)

The provision of metered taxi services using a proprietary software application that enables electronic hailing (e-hailing): From licence holders place of business situated at 15 Bronze Road Vanguard Estate to places within a radius of 35 kilometers and return. Tarrif --- Flag Fall : R15.00, Rate per kilometer : R13.00, Waiting time per hour : R60.00

App. No:	2020-01-1244	App. Type:	Apply for a New Operating Licence 5
Applicant:	TELE TRANSPORT	Seating Capacity:	
ld No:	201519381107	Address:	15 Bronze Road Vanguard Estate, Vanguard Estate, Athlone, 7764

#### Licence No:

### Metered Taxi (eHailing)

The provision of metered taxi services using a proprietary software application that enables electronic hailing (ehailing): From licence holders place of business situated at 15 Bronze Road Vanguard Estate to places within a radius of 35 kilometers and return. Tarrif --- Flag Fall : R15.00, Rate per kilometer : R13.00, Waiting time per hour : R60.00

App. No:	2020-01-1245	App. Type:	Apply for a New Operating Licence
Applicant:	TELE TRANSPORT	Seating Capacity:	5
ld No:	201519381107	Address:	15 Bronze Road Vanguard Estate, Vanguard Estate, Athlone, 7764

Licence No:

# Metered Taxi (eHailing)

The provision of metered taxi services using a proprietary software application that enables electronic hailing (ehailing): From licence holders place of business situated at 15 Bronze Road Vanguard Estate to places within a radius of 35 kilometers and return. Tarrif --- Flag Fall : R15.00, Rate per kilometer : R13.00, Waiting time per hour : R60.00

App. No:	2020-01-1246	App. Type:	Apply for a New Operating Licence
Applicant:	Thabang Magengenene	Seating Capacity:	4
ld No:	8012200465083	Address:	Unit 16, Summerville Northdale Way Parklands. 7441

# Licence No:

# Charter

From holders place of business at unit 16 summerville, northdale way, parklands, 7441 to points within The Republic of South Africa and return.

App. No:	2020-01-1249	Арр. Туре:	Apply for a New Operating Licence
Applicant:	JACOBS	Seating Capacity:	15
ld No:	5011115893085	Address:	2 TANIA CRESCENT, MONTROSE PARK, MITCHELLS PLAIN, 7785

# Licence No:

#### Charter

From holders place of business at 2 Tania Crescent Montrose park MITCHELL'S PLAIN 7785 to points within Western Cape and return.

#### Scholar

The conveyance of learners from their residences in Mitchell's plain to their respective school(s) Good Hope Seminary School and return. Timetable --- Morning 06h00 till 08h30 Afternoon 13h00 till 16h00

App. No:	2020-01-1254	App. Type:	Apply for a New Operating Licence 13
Applicant:	HILCOVE MANDY	Seating Capacity:	
ld No:	7705280061083	Address:	Convenstion Tower 1st Floor, Cnr Heerengracht & Walter Sisulu Street, Cape Town, 8001

# Licence No:

# Charter

From holders place of business at 701 nO 2 sllo Clock Tower Precict 8001 to points within Western Cape and return.

App. No: Applicant:	2020-01-1256 Jo-Anne Cecelia Apollis	App. Type: Seating Capacity:	Apply for a New Operating Licence 6
ld No:	7207050184088	Address:	60 meteren circle avondale, 7349

# Licence No:

# Charter

From holders place of business at 60 meteren circle, avondale, 7349 to points within The Republic of South Africa and return.

# Scholar

The conveyance of learners from their residences in atlantis, saxon sea, avondale, robinvale, protea, extention 13, sherwood park to their respective school(s) protea park primer, sun shine day care, kerria primary school and return. Timetable --- norning shift 06:30 til 08:00 afternoon 12:00 til 16:00

App. No:	2020-01-1259	Арр. Туре:	Apply for a New Operating Licence
Applicant:	HILCOVE MANDY	Seating Capacity:	9

Id No: 7705280061083 Address:

Convenstion Tower 1st Floor, Cnr Heerengracht & Walter Sisulu Street, Cape Town, 8001

kraaifontein, 7570

# Licence No:

#### Charter

From holders place of business at 701 no 2 silo clock tower precinct 8001 to points within Western Cape and return.

App. No:	2020-01-1261	App. Type:	Apply for a New Operating Licence
Applicant:	warren john goliath	Seating Capacity:	6
ld No:	6108065122082	Address:	156 van der merwe street peerless park east

#### Licence No:

#### Scholar

The conveyance of learners from their residences in kraaifontein to their respective school(s) Aristea primary and return. Timetable --- morning shift 06:00 til 08:00 afternoon 12:00 til 16:00

App. No:	2020-01-1273	App. Type:	Apply to Amend an Operating Licence
Applicant:	GAFFLEY'S TRANSPORT (PTY)LTD	Seating Capacity:	19
ld No:	200302220107	Address:	P O Box 145, Grabouw, 7160
Licence No:	1914005		

#### **Contracted - WCED**

Learners Transport Scheme - Route No 117: Transportation of 157 learners from Cannong Croft, Oak Glen, Sunridge, Wintershed, Breedevlei, barkai, Vuki, Grabouw Farm, Nabo, Glen Brae, The Valley en The Valco to De Rust Futura Academy and return.

Contract is valid from the 1 April 2018 until 31 March 2020

# Scholar

The conveyance of learners from their residences in Grabouw, Stellenbosch and Somerset West to their respective school(s) Lochnerhof Primary School, Somerset College, Parel Vallei High School and Strand High School and return. Timetable --- Morning: 06H15 to 07H40 and Afternoon: 13H00 to 15H00

App. No: Applicant:	2020-01-1289 GEQE, NTSIKELELO AUBREY	App. Type: Seating Capacity:	Apply for a New Operating Licence 15
ld No:	7603015486081	Address:	380 Mamali Street, ZWELETEMBA, Worcester, 6852

#### Licence No:

# Local Minibus Taxi

972 - WORCESTER - WORCESTER - Vanaf Taxi Staanplek te Munniksenjinsentrum Worcester, na Blochs in Durbanstraat, na O K Bazaars in Hoostraat, in Greystraat, links in Allisterweg, reguit in Westministerstraat, links in Excelsiorweg, regs in Fischerstraat, regs in Markstraat, regs in Danielstraat, links in Springveldstraat, links Neetlingstraat, links in Van Huysteenstraat, regs in Viljoenstraat, links in Hoogstraat en weer na Munniksenjinsentrum, weer in Durbanstraat, af in Le Seuerstraat, regs in Sampsonstraat, in Villiersdorp Pad, regs in Albatrosstraat, links in Villiersdorp Pad, regs in Durbanstraat en terug na Munniksenjinsentrum.

992 - ZWELENTEMBA - WORCESTER - From Taxi Rank at Zwelentemba, into Pollet Drive, left into High Street, left into Grey Street, right into Russell Street, left into Porter Street, left into Durban Street, right into Grey Street to Taxi Rank at Munniks Engine Centre Worcester and return via Durban Street, left into Van Riebeeck Street, right into High Street, right into Pollet Drive, left into Mayinjana Ave, right into Ndzitshe Road, right into Fulang Street, right into Makoala Road, right into Theoha Ave to Rank at Zwelentemba.

H65 - RAWSONVILLE - SLANGHOEK - Vanaf Rawsonville Poskantoor in Riebeeckstraat, links op roete DR1398 oor ou N1 na Slanghoek en terug.

H66 - RAWSONVILLE - VOORSORG - LOUWSHOEK - Vanaf Rawsonville Poskantoor in Riebeeckstraat op die R43 Worcester pad, regs met DR1389 na Voorsorg en Louwshoek en terug.

H67 - RAWSONVILLE - GOUDINI - Vanaf Rawsonville Poskantoor in Riebeeckstraat oor ou N1 tot Hoofpad 298 na Goudi en terug.

H68 - RAWSONVILLE - WORCESTER - Vanaf Rawsonville Poskantoor in Riebeeckstraat na Worcester met R43 wat Durbanstraat word, regs in Greystraat na hou area te Munniks Engin Sentrum, Worcester en terug.

R86 - WORCESTER - BRANDWACHT - VANAF HOU AREA GELEE TE MUNNIKS ENJIN SENTRUM TE GREYSTRAAT LINKS IN HOOGSTRAAT REGS IN TRAPPERSTRAAT TOT BY N1 AANSLUITING OOR N1 NA BRANDWACHT TOT BY BRANDWACHT EN TERUG.

R87 - WORCESTER - BREERIVIER - VANAF TAXI HOU AREA GELEE TE MUNNIKS ENJIN SENTRUM TE GREYSTRAAT WORCESTER LINKS IN RUSSELLSTRAAT REGS IN NAPPIERSTRAAT, LINKS IN HOOGSTRAAT REGS IN TRAPPERSTRAAT TOT BY N1 AANSLUITING LINKS IN N1 REGS IN R43 NA OLIFANTSBERG GOUDINI BOTHASHALT BREERIVIER EN TERUG.

R88 - WORCESTER - DE WET - VANAF HOU AREA GELEE TE MUNNIKS ENJIN SENTRUM TE GREYSTRAAT WORCESTER IN ADDERLEYSTRAAT REGS IN HOOGSTRAAT LINKS IN N1 TOT BY DE WET EN TERUG LINKS OOR N1 DRAAI LINKS, OOR DIE BRUG EN DIENS DIE NABY GELEE PLASE, OVERHEK PLASE EN TERUG OOR DIESELFDE ROETE NA MUNNIKS ENJIN SENTRUM TE GREYSTRAAT, WORCESTER.

R90 - WORCESTER - BOSSIESVELD - VANAF HOU AREA GELEE TE MUNNIKS ENKIN SENTRUM TE GREYSTRAAT WORCESTER LINKS IN DURBAN STRAAT LINKS IN R43 VILLIERSDORP PAD AANDEDOORNS KWAGGASKLOOF, MODDERGATE STETEIN TOT BY BOSSIESVELD PLASE EN TERUG MET DIESELFDE ROETE.

R91 - WORCESTER - HAMANSHOF WINKEL - VANAF HOU AREA GELEE TE MUNNIKS ENJIN SENTRUM TE GREYSTRAAT, WORCESTER LINKS IN GREYSTRAAT IN AANDEDOORNS PAD, LINKS IN R43 NA VILLIERSDORP LINKS OP DIE PAD P1349 TOT BY HAMANSHOF WINKEL EN TERUG OP DIESELFDE ROETE REGS OP DIE PAD 01357 NA ALFALFA PLASE, HOUMOET PLASE EN TERUG OOR DIESELFDE ROETE.

S10 - WORCESTER - RAWSONVILLE - VANAF WORCESTER MUNNIKS ENGIN SENTRUM HOU AREA, REGS IN GREYSTRAAT, REGS IN DURBAN STRAAT R43 NA HOU AREA IN RIEBEECKSTRAAT, RAWSONVILLE POSKANTOOR EN TERUG OOR DIESELFDE ROETE.

X32 - WORCESTER - VILLIERSDORP - From back of KC Fruits in Durban Street, left into Durban Street, left into R43 to Villiersdorp taxi rank and return on the same route.

App. No:	2020-01-1290	Арр. Туре:	Apply to Amend an Operating Licence
Applicant:	ZINI	Seating Capacity:	15
ld No:	6305075574084	Address:	3245 LUTHANGO STREET, SMUTSVILLE, 6573, 6573

Licence No: 1913869

# Charter

Charter Services --- From holders place of business 3245 Luthango Street, Smutsville to points within the Republic of South Africa and return. Generic Conditions ---

#### Scholar

The conveyance of learners from their residences in Sedgefield to their respective school(s) Knysna Secondary and Ruigtevlei Primary and return. Timetable --- 06h00am- 08h30am, 14h00pm - 16h00pm

#### Staff

The conveyance of staff or employees from their residences in Grace street, Knysna to place(s) of employement at U Save Shoprite, Shoprite Sedgefield and return. Timetable --- 08h00am - 11h00am, 15h00 - 18h30pm

App. No:	2020-01-1291	App. Type:	Apply for a New Operating Licence
Applicant:	SIDLAYI ZUKO	Seating Capacity:	15
ld No:	8407245420087	Address:	1184 Buffalo Street, Witsand, Atlantis, 7349
Liconco No:			

# Licence No:

# Charter

From holders place of business at 1184 Buffalo Street, Atlantis to points within The Republic of South Africa and return.

App. No:	2020-01-1293	Арр. Туре:	Apply for a New Operating Licence
Applicant:	Lance Eugene Potgieter	Seating Capacity:	15
ld No:	8205215184083	Address:	10 Harmonica Street Steenberg, 79454

#### Licence No:

# Charter

From holders place of business at 10 Harmonica Street Steenberg to points within The Republic of South Africa and return.

#### Scholar

The conveyance of learners from their residences in Athlone, Manenberg and Lotus River to their respective school(s) Hyde Park Primary School in Southfield and return. Timetable --- Morning: 06H00 - 08H00 Afternoon: 12H00 - 16H30

App. No:	2020-01-1295	App. Type:	Apply for a New Operating Licence
Applicant:	nozabelo siyo	Seating Capacity:	6
ld No:	8308180826082	Address:	27 canary island street eersterivier, 7100

# Licence No:

#### Scholar

The conveyance of learners from their residences in mfuleni, blue downs , eersterivier, khayelitsha to their respective school(s) fairdale high school and return. Timetable --- morning shift 06:30 til 08:00 afternoon 12:00 til 16:00

App. No:	2020-01-1298	App. Type:	Apply for a New Operating Licence
Applicant:	Sangwi Polwani	Seating Capacity:	15
ld No:	8507165984085	Address:	26501 Thengimfene Street Wallacedene Kraaifontein 7570, 7750

#### Licence No:

#### Charter

From holders place of business at 26501 Thengimfene Street Wallacedene Kraifontein 7570 to points within Western Cape and return.

#### Staff

The conveyance of staff or employees from their residences in Kraaifontein Wallacedene to place(s) of employement at Schoongezicht, P O BOX 88 BRACKENFELL 7561 and return. Timetable --- AFTERNOON 20H00 TILL 00H00

App. No:	2020-01-1304	Арр. Туре:	Apply for a New Operating Licence
Applicant:	RANGAYI ZINGISA	Seating Capacity:	15
ld No:	6003036049086	Address:	2 QHELA CRESCENT, T3V5, KHAYELITSHA, 7784

#### Licence No:

## Charter

From holders place of business at 2 Qhela street KHAYELITSHA 7784 to points within The Republic of South Africa and return.

#### Scholar

The conveyance of learners from their residences in Khayelitsha to their respective school(s) Witterborne High School and return. Timetable --- Morning 06h00 till 08h00 Afternoon 12h00 16h00

App. No:	2020-01-1309	App. Type:	Apply for a New Operating Licence
Applicant:	Marchelian Leatithia Lendor	Seating Capacity:	15
ld No:	9010310115084	Address:	Angelier straat 3 Riversdale, 6670

## Licence No:

# Scholar

The conveyance of learners from their residences in Riversdale to their respective school(s) Volschenk Primary, Voorwaarts Primary, Panorama Primary, Bollie Konyn, Haqua Cresh, Carol's Play Group and return. Timetable --- 06h00am 08h30am, 12h00pm- 14h30pm

App. No: Applicant:	2020-01-1320 KWESABA XOLANI KENNETH	App. Type: Seating Capacity:	Apply for a New Operating Licence 65
ld No:	7312215390081	Address:	NY 57 NO 45, GUGULETU, 7750

#### Licence No:

# Long Distance Bus (Scheduled) - Joe Gqabi

Route 1

From Stock Rd bus rank, Phillipi East via Stock Rd and turn left into R300, turn right into N1, Paarl, Worcester, Laingsburg, Leeu Gamka, Beaufort West, Aberdeen, Graaf Reinet, Pearston, Cookhouse, Somerset West, Bedford, Adelaide, Fort Beaufort, Alice, King William's Town, Market Square to East London and return along the same route.

Route 2 --- From Stock Rd Bus Rank Phillipi East via Stock Road and turn left into R300, turn right into N1, Paarl, Worcester, Laingsburg, Beaufort West, Aberdeen, Graaf Reinet, Cradock, Tarkastad, Queenstown, Cofimvaba, Ngqamakhwe, Tsomo, Butterworth, Idutywa to Willowvale and return along the same route.

Route 3 --- From Stock Road bus rank, Phillipi East via Stock Road and turn left into R300 turn right into N1, Paarl, Worcester, Laingsburg, Leeu Gamka, Beaufort West, Aberdeen, Graaf Reinet, Cradock, Tarkastad, Queenstown, Cofimvaba, Engcobo, Umtata, Tsolo, Qumbu to Mount Frere and return the same route. Route 4 --- From Stock Road Bus rank, Phillipi East via Stock Road and turn left into R300 turn right into N1, Paarl, Worcester, Laingsburg, Leeu Gamka, Beaufort West, Aberdeen, Graaf Reinet, Middleburg, Steynsburg, Molteno, Dordretch, Indwe, Elliot, Ugie, Maclear, Mount Fletcher to Matatiele and return.

Route 5 --- From Stock Road Bus rank, Phillipi East via Stock Road and turn left into R300, turn right into N1, Paarl, Worcester, Laingsburg, Leeu Gamka, Beaufort West, Aberdeen, Graaf Reinet, Middelburg, Steynsburg, Molteno, Dordretch, Indwe, Elliot, Ugie, Maclear, Tsolo, Qumbu, Mount Frere, Libode to Lusikisiki and return. Route 6 --- From Stock Road Bus rank, Phillipi East via Stock Road turn left into R300, turn right into N1, Paarl, Worcester, Laingsburg, Leeu Gamka, Beaufort West, Three Sisters, Richmond, Hanover, Venterstad, Burgersdorp, Aliwa Nort Aliwal North, Herschel, Sterkspruit and return along same route.

Route 7 --- From Stock Road Bus rank Phillipi East via Stock Road and turn left into R300 turn right into N1, Paarl, Worcester, Laingsburg, Leeu Gamka, Beafort West, Aberdeen, Graaf Reinet, Cradock, Tarkastad, Queenstown, Lady Frere to Cala and return.

# Timetable:

# Forward Journey

Joe Gqabi --- Sunday depart 11h00; Monday depart 19h00; Tuesday depart - 19h00; Wednesday depart 19h00; Thursday depart 19h00; Friday depart 19h00; Saturday depart 19h00. Eastern Cape --- Sunday Arrival 06h00 Monday Arrival 10h00 Tuesday Arrival 10h00 Wednesday Arrival 10h00 Thursday Arrival 10h00 Friday Arrival 10h00 Saturday Arrival 10h00

# **Return Journey**

Eastern Cape --- Sunday Depart 10h00 Monday Depart 10h00 Tuesday Depart 10h00 Wednesday Depart 10h00 Thursday Depart 10h00 Friday Depart 10h00 Saturday Depart 10h00 Joe Gqabi --- Sunday Arrival 06h00 Monday Arrival 06h00 Tuesday Arrival 06h00 Wednesday Arrivals 06h00 Thursday Arrival 06h00 Friday Arrival 06h00 Saturday Arrival 06h00

App. No: Applicant:	2020-01-1322 KWESABA XOLANI KENNETH	App. Type: Seating Capacity:	Apply for a New Operating Licence 65
ld No: Licence No:	7312215390081	Address:	NY 57 NO 45, GUGULETU, 7750

# Long Distance Bus (Scheduled) - Joe Gqabi

#### Route 1

From Stock Rd bus rank, Phillipi East via Stock Rd and turn left into R300, turn right into N1, Paarl, Worcester, Laingsburg, Leeu Gamka, Beaufort West, Aberdeen, Graaf Reinet, Pearston, Cookhouse, Somerset West, Bedford, Adelaide, Fort Beaufort, Alice, King William's Town, Market Square to East London and return along the same route.

Route 2 --- From Stock Rd Bus Rank Phillipi East via Stock Road and turn left into R300, turn right into N1, Paarl, Worcester, Laingsburg, Beaufort West, Aberdeen, Graaf Reinet, Cradock, Tarkastad, Queenstown, Cofimvaba, Ngqamakhwe, Tsomo, Butterworth, Idutywa to Willowvale and return along the same route.

Route 3 --- From Stock Road bus rank, Phillipi East via Stock Road and turn left into R300 turn right into N1, Paarl, Worcester, Laingsburg, Leeu Gamka, Beaufort West, Aberdeen, Graaf Reinet, Cradock, Tarkastad, Queenstown, Cofimvaba, Engcobo, Umtata, Tsolo, Qumbu to Mount Frere and return the same route. Route 4 --- From Stock Road Bus rank, Phillipi East via Stock Road and turn left into R300 turn right into N1, Paarl, Worcester, Laingsburg, Leeu Gamka, Beaufort West, Aberdeen, Graaf Reinet, Middleburg, Steynsburg, Molteno, Dordretch, Indwe, Elliot, Ugie, Maclear, Mount Fletcher to Matatiele and return.

Route 5 --- From Stock Road Bus rank, Phillipi East via Stock Road and turn left into R300, turn right into N1, Paarl, Worcester, Laingsburg, Leeu Gamka, Beaufort West, Aberdeen, Graaf Reinet, Middelburg, Steynsburg, Molteno, Dordretch, Indwe, Elliot, Ugie, Maclear, Tsolo, Qumbu, Mount Frere, Libode to Lusikisiki and return. Route 6 --- From Stock Road Bus rank, Phillipi East via Stock Road turn left into R300, turn right into N1, Paarl, Worcester, Laingsburg, Leeu Gamka, Beaufort West, Three Sisters, Richmond, Hanover, Venterstad, Burgersdorp, Aliwa Nort Aliwal North, Herschel, Sterkspruit and return along same route.

Route 7 --- From Stock Road Bus rank Phillipi East via Stock Road and turn left into R300 turn right into N1, Paarl, Worcester, Laingsburg, Leeu Gamka, Beafort West, Aberdeen, Graaf Reinet, Cradock, Tarkastad, Queenstown, Lady Frere to Cala and return.

# Timetable:

# Forward Journey

Joe Gqabi --- Sunday depart 11h00; Monday depart 19h00; Tuesday depart - 19h00; Wednesday depart 19h00; Thursday depart 19h00; Friday depart 19h00; Saturday depart 19h00. Eastern Cape --- Sunday Arrival 06h00 Monday Arrival 10h00 Tuesday Arrival 10h00 Wednesday Arrival 10h00 Thursday Arrival 10h00 Friday Arrival 10h00 Saturday Arrival 10h00

#### Return Journey

Eastern Cape --- Sunday Depart 10h00 Monday Depart 10h00 Tuesday Depart 10h00 Wednesday Depart 10h00 Thursday Depart 10h00 Friday Depart 10h00 Saturday Depart 10h00 Joe Gqabi --- Sunday Arrival 06h00 Monday Arrival 06h00 Tuesday Arrival 06h00 Wednesday Arrivals 06h00 Thursday Arrival 06h00 Friday Arrival 06h00 Saturday Arrival 06h00

App. No:	2020-01-1327	App. Type:	Apply for a New Operating Licence
Applicant:	Nomawethu Majikela	Seating Capacity:	
ld No:	6701130323089	Address:	14 bakers crescent summer greens, 7441

# Licence No:

#### Scholar

The conveyance of learners from their residences in summer greens, bothasig, parklands, edgemead to their respective school(s) bosmansdam high school and return. Timetable --- morning shift 06:00 til 08:00 afternoon 12:00 til 16:00

App. No:	2020-01-1331	App. Type:	Apply for a New Operating Licence
Applicant:	naledi bambiso	Seating Capacity:	15
ld No:	7807260795084	Address:	3 luvuyo drive bongweni khayelitsha, 7784

# Licence No:

# Charter

From holders place of business at 3 luvuyo drive, bongweni, khayelitsha, 7784 to points within The Republic of South Africa and return.

#### Scholar

The conveyance of learners from their residences in phillipi, nyanga, gugulethu, hazeldene to their respective school(s) sunnyside primary school and return. Timetable --- morning shift 06:30 til 08:00 afternoon 12:00 til 16:00

App. No:	2020-01-1332	App. Type:	Apply to Amend an Operating Licence
Applicant:	YILIWE, J	Seating Capacity:	15
ld No:	6201056222084	Address:	26 ZIBONELE AVENUE, NDULI, CERES, 6835

Licence No: 1910829

# Charter

From holders place of business at 26 zibonele avenue, nduli, ceres,6835 to points within The Republic of South Africa and return.

# Local Minibus Taxi

H16 - NDULI - NIEWEDORP (CERES) - From taxi rank in Chris Hani Road Nduli, left Voortrekker, right Vos Street into Nieuwedorp taxi rank, Ceres and return along the same route.

# Long Distance (Unscheduled)

K1 - NDULI - STERKSPRUIT - From Nduli taxi rank Nduli, turn right into Chris Hani Drive, turn left into R46 then into Voortrekker Road, Ceres, then into R46, turn left into R301, turn left into R43, turn left into N1 (near Worcester), proceed with N1 through De Doorns, Touwsriver, Laingsburg, Prince Albert, Leeu-Gamka, via Beaufort West, turn right into R61, turn left into N9 (near Aberdeen), proceed on N9 via Graaff-Reinet, proceed on N9 via Bethesdaweg, turn right into R61 via Cradock, proceed on R61 through Tarkastad, proceed on R61 via Queenstown, turn left into N6 via Jamestown, Aliwal Noord, turn right into R58 via Lady Grey, turn left into R392 to Sterkspruit and return along the same route.

### Scholar

The conveyance of learners from their residences in ceres to their respective school(s) nduli primary school and return. Timetable --- morning shift 06:30 til 08:00 afternoon shift 12:30 til 16:00

App. No:	2020-01-1333	App. Type:	Apply for a New Operating Licence
Applicant:	Likhanji Phatheka	Seating Capacity:	15
ld No:	8805021124080	Address:	19807 Zenzile Street Bloekombos

#### Licence No:

# Charter

From holders place of business at 19807 Zenzile Street Bloekombos 7570 to points within The Republic of South Africa and return.

Kraaifontein, 7570

App. No:	2020-01-1334	Арр. Туре:	Apply for a New Operating Licence
Applicant:	YILIWE, J	Seating Capacity:	22
ld No:	6201056222084	Address:	26 ZIBONELE AVENUE, NDULI, CERES, 6835

# Licence No:

# Charter

From holders place of business at P O BOX 80, CERES, 6835 to points within The Republic of South Africa and return.

# Scholar

The conveyance of learners from their residences in CERES to their respective school(s) NDULI PRIMARY SCHOOL and return. Timetable --- Morning shift 06:30 til 08:00 afternoon 12:00 til 16:30

App. No:	2020-01-1335	App. Type:	Apply for a New Operating Licence
Applicant:	Poloko Kabela Botlholo	Seating Capacity:	4
ld No:	8210085509088	Address:	40 Hobohobo street Khayelitsha, 8001

Licence No:

#### Metered Taxi (eHailing)

The provision of metered taxi services using a proprietary software application that enables electronic hailing (ehailing): From licence holders place of business situated at 40 hobohobo street, khayelitsha, 7784 to places within a radius of 35 kilometers and return. Tarrif --- Flag Fall : R15.00, Rate per kilometer : R13.00, Waiting time per hour : R60.00

App. No:	2020-01-1343	App. Type:	Apply to Amend an Operating Licence
Applicant:	CONJWA, HM	Seating Capacity:	15
ld No:	5408145609087	Address:	P.O. BOX 1372, SOMERSET WEST, 7129
Licence No:	1744870		

# Local Minibus Taxi

340 - LWANDLE - GORDONS BAY - From Taxi Rank in Lwandle, left into Vulindlela Street, right into Broadlands Road, left into Gordons Bay Road, along Gordons Bay Road to Fisheries Gordons Bay and return as follows: left into Sir Lowrys Pass Road, left into N2, left into Vulindlela Street to Lwandle Taxi Rank.

406 - LWANDLE - SOMERSET WEST RAILWAY STATION - From Taxi Rank in Lwandle, right into Vulindlela Street, along Vulindlela Street, left into N2, right into Victoria Street, left into Sargent Street, right into Oak Street, left into Spyker Street, right into Somerset Railway Station Somerset West and return along the same route.

41 - LWANDLE - SOMERSET WEST - From Lwandle left into N2, along N2, right into Victoria Road, right into Andries Pretorius Street, left into Church Street to Taxi Rank at O K Bazaars Somerset West and return along the same route.

42 - LWANDLE - GRABOUW - From Lwandle right into N2, along N2 to Grabouw, left into Ou Kaapseweg, into Main Road, left into Taxi Rank at The Plain Grabouw and return along the same route subject to the condition that passengers are only dropped-off in Grabouw.

43 - LWANDLE - KHAYELITSHA - From Lwandle left into N2, along N2, right into Victoria Street, right into Andries Pretorius Street, left into Church Street to O K Bazaars Somerset West and return via the same route to the N2, right into N2, left into Baden Powel Drive, right into Bongo Drive to Khayelitsha and return subject to the condition that no passengers are dropped-off in Baden Powell Drive.

480 - LWANDLE - STRAND - Vanaf Taxi Staanplek te Lwandle, regs in Broadlandsweg, regs in Elfdestraat, links in Onverwagchtstraat, regs in Gordonsbaaiweg, regs in Hoofweg Strand tot by Strand Spoorwegstasie Strand en terug oor dieselfde roete.

D23 - LWANDLE - GORDONSBAAI - Vanaf Taxi Staanplek te Lwandle, regs in Broadlandsweg, links in Gordonsbaaiweg, langs Gordonsbaaiweg tot by Spar Supermark Gordonsbaai en terug oor dieselfde roete.

F47 - LWANDLE - LOURENSFORD PLAAS SOMERSET WEST - Vanaf Taxi Staanplek te Lwandle, links op N2, links by afrit by Toyota Garage, links in Hoofweg Strang, verby Medi City, regs in Gordonstraat Somerset-Wes, links in Hillcreststraat, regs in Lourensweg tot by Lourensford Plaas Somerset-Wes en terug oor dieselfde roete.

F65 - LWANDLE - SOMERSET WEST VIA MEDI CITY - Vanaf Taxi Staanplek te Lwandle, links op N2, links by afrit by Toyota Garage, links in Hoofweg Strang, verby Medi City, links in Andries Pretoriusstraat, regs in Kerkstraat tot by Taxi Staanplek te Shoprite Somerset - Wes en terug oor dieselfde roete.

L85 - LWANDLE - SOMERSET WES VIA DENNEGEUR - VANAF LWANDLE DRAAI REGS IN VULINDLELA STRAAT TOT BY N2, GAAN AFRIT REGUIT AAN OOR N2 IN AFRIT WAT LEI TOT BY DENNEGEUR WOONGEBIED. VANAF DENNEGEUR DRAAI REGS ON N2, DRAAI WEER REGS VICTORIA STRAAT, WEER REGS IN ANDRIES PRETORIUS STRAAT WEER LINKS IN KERKSTRAAT TOT BY SHOPRITE EN KEER TERUG NA LWANDLE OP DIESELFDE ROETE.

L86 - LWANDLE - HELDERVUE (SOMERSET WES) - VANAF LWANDLE TAXI RANK DRAAI LINKS OP DIE N2, DRAAI WEER LINKS BY TOYOTA GARAGE OP N2, DRAAI WEER LINKS IN HOOFWEG, STRAND, VERBY MEDI CITY WAT LOOP IN HOOFWEG, SOMERSET WES DRAAI WEER REGS BY LINKS GARAGE IN OU STELLENBOSCHWEG TOT BY HELDERVUE WOONGEBIED EN KEER TERUG VIA R44, DRAAI LINKS IN N2 WEER REGS IN VULINDLELA STRAAT TOT BY LWANDLE TAXI RANK.

L87 - LWANDLE - SANDVLEI - VANAF LWANDLE TAI RANK DRAAI LINKS OP DIE N2, DRAAI WEER LINKS IN MACASSARWEG BY FIRGROVE BRUG TOT BY SANDVLEI PLAKKERSKAMP EN WOONGEBIED EN TERUG OP DIESELFDE ROETE (SLEGS AFLAAI).

L88 - LWANDLE - SOMERSET MALL VIA NOMZAMO - VANAF LWANDLE TAXI RANK DRAAI REGS IN NXGOLO STRAAT, DRAAI WEER REGS IN MICHAEL STRAAT, DRAAI WEER REGS IN SIMON STRAAT, NOMZAMO DRAAI WEER LINKS OP DIE N2, DRAAI WEER IN R44, SOMERSET WES TOT BY SOMERSET WES MALL EN KEER TERUG OP DIESELFDE ROETE NA LWANDLE TAXI RANK.

M46 - LWANDLE - SOMERSET WES MALL - VANAF HUURMOTORSTAANPLEK TE LWANDLE DRAAI LINKS OP DIE N2, DRAAI WEER LINKS IN R44 TOT BY SOMERSET WES MALL TAXI RANK EN TERUG.

O22 - LWANDLE - HELDERBERG (HELDERVUE) - FROM LWANDLE TAXI RANK RIGHT INTO VULINDELA ROAD, LEFT INTO N2, CARRY ON RIGHT INTO VICTORIA STREET, LEFT INTO ANDRIES PRETORIUS STREET RIGHT INTO CORONATION LANE, LEFT INTO MAIN ROAD, RIGHT INTO OLD STELLENBOSCH ROAD, RIGHT INTO HELDERBERG COLLEGE ROAD AND LEFT INTO IRENE AVENUE/HAREWOOD AVENUE, RIGHT INTO BEAULLES CR. LEFT INTO BAKKERS KLOOF, LEFT INTO RIESLING STREET, LEFT TO STEYNSRUS ROAD, RIGHT TO ABLIA STREET, LEFT TO MAIN ROAD, RIGHT TO R44 LEFT INTO N2, RIGHT INTO VULINDELA ROAD, LEFT INTO NONQUBELA STREET, TO TAXI RANK IN NOXOLO STREET AND RETURN ALONG THE SAME ROUTE.

U98 - LWANDLE -STELLENBOSCH - From Lwandle Minibus Taxi Terminus corner of Noxoxlo and Vulindela Road, right into Vulindela Road right into Onverwacht Road left into the N2 proceed straight along the N2 left onto R44 Off-Ramp right into Broadway Boulevard (R44) proceed straight along R44, left into Adam Tas Road, right into Dorp Street, left into Mark Street, left into Blom Street, right into Alexander Street, left into Bird Street over Adam Tas Road, left into Du Toit Station and return along the same route. Conditions:Passengers can only disembark with the forward journey until Du Toit Railway Station. No passengers to embark or disembark with the return journey until Lwandle Minibus Taxi Terminus, is reached.

X17 - NOMZAMO - BELLVILLE VIA N2 (R102) - From Nomzamo Public Transport Interchange situated c/o Michael and Maengele Road, left into Michael Street, proceed straight along Michael Street, left into Hlathi Drive, left onto the N2, proceed straight along the N2, turn right into Old Main Road (R102), proceed straight along Old Main Road (R102) which becomes Van Riebeeck Road (R102) which becomes Strand Road (R102) which becomes Voortrekker Road (R102), left into De La Haye Avenue, straight into Belrail Road, Proceed straight along Belrail Road, left into Bellville Station Transport Interchange and return along the same route.

X18 - NOMZAMO - BELLVILLE VIA N2 (R300) - From Nomzamo Public Transport Interchange situated c/o Michael and Maengele Road, left into Michael Street, proceed straight along Michael Street, left into Hlathi Drive, left onto the N2, proceed straight along the N2, turn right onto R300 off-ramp onto Kuilsriver Road (R300), proceed straight along Kuilsriver Road (R300), left onto Kuilsriver Road (R300) off-ramp, left into Strand Road (R102), proceed straight along Strand Road (R102) which becomes Voortrekker Road (R102), left into Charl Malan Street, left into Belrail Road, right into Bellville Station Transport Interchange and return along the same route.

X19 - NOMZAMO - MFULENI - From Nomzamo Public Transport Interchange situated c/o Michael and Maengele Road, left into Michael Street, proceed straight along Michael Street, left into Hlathi Drive, left onto the N2, proceed straight along the N2, turn left onto the N2 off-ramp, right into Spine Road Extension, proceed straight over Old Faure Road into Eerste River Way, left into Mfuleni Public Transport Interchange. Drop off only.

#### Long Distance (Unscheduled)

594 - LWANDLE - TSOLO - Vanaf Taxi Staanplek te Lwandle, links op die N2, regs in die R44, deur Stellenbosch met die R44, regs op die N1, langs N1, verby Paarl , Worcester, Touwsrivier, Laingsburg, Beaufort-Wes tot by Richmondt, regs op R398 tot by Middelburg, in Middelburg op R56 tot by Steynsburg, deur Molteno, Dordrecht, Indwe, Elliot tot by R396, regs op R396, langs R396 deur Maclear tot by Tsolo en keer terug op dieselfde roete.

G31 - LWANDLE - UMTATA - Vanaf Huurmotor Staanplek te Lwandle, links op die N2, regs in R44 deur Stellenbosch, regs op die N1 verby Paarl, Worcester, Touwsrivier, Laingsburg tot by Beaufort Wes, in Beaufort-Wes regs in R61, langs R61 tot by Aberdeen, links op R57, langs R57 tot by Graaff-Rienet, regs in die R61 tot by Cradock, langs R61 tot by Tarkastad, Queenstown tot by Umtata, in Hoofstraat na Taxi Staanplek te Umtata en terug op dieselfde roete.

J49 - LWANDLE - DURBAN - From Lwandle via N1, Worcester, Laingsburg, Beaufort West, Graaff-Reinet, Middelburg, Steynsburg, Molteno, Dordrecht, Elliot, Indwe, Maclear, Tsolo, Mount Frere, Kokstad, Pietermaritzburg to Durban and return.

N20 - LWANDLE - ALICE - FROM LWANDLE VIA R44 TO N1 PASSED WORCESTER, LAINGSBURG, BEAUFORT WEST, GRAAF REINET, PEARSTON, SOMERSET EAST, COOKHOUSE, ADELAIDE, FORT BEAUFORT TO ALICE AND RETURN ALONG THE SAME ROUTE.

N25 - LWANDLE - MOUNT FLETCHER - FROM LWANDLE TAXI RANK VIA N1 DIRECTION WORCESTER, LAINGSBURG, BEAUFORT WEST TURN RIGHT INTO R61 CARRY ON TO GRAAF REINETT UP TO MIDDELBURG THEN TO STEYNSBURG THROUGH TO MOLTENO TO DORDRECHT CARRY ON TO INDWE THROUGH TO ELLIOTT UP TO MACLAIR AND UP TO MOUNT FLETCHER AND RETURN ALONG THE SAME ROUTE.

N39 - LWANDLE - COFIMVABA - FROM LWANDLE VIA N1 PASSED WORCESTER, LAINGSBURG, BEAUFORT WEST, GRAAFF REINET, CRADOCK, QUEENSTOWN, TO COFIMVABA AND RETURN ALONG THE SAME ROUTE.

N75 - LWANDLE - TSOMO - FROM LWANDLE TAXI RANK, RIGHT INTO VULINDLELA ROAD, LEFT INTO N2, ALONG IN R44, PASSED TO STELLENBOSCH, VIA N1 TO PAARL, WORCESTER, TOUWSRIVER, LAINGSBURG, BEAUFORT WEST, R61, ABERDEEN, ALONG R57, GRAAF REINET, CRADOCK, TARKASTAD, QUEENSTOWN, COFIMVABA TO TSOMO TAXI RANK AND RETURN ALONG THE SAME ROUTE.

N76 - LWANDLE - TSOMO - FROM LWANDLE TAXI RANK, RIGHT INTO VULINDLELA ROAD, RIGHT INTO N2, PASSED GRABOUW, BOTRIVIER, CALEDON, RIVIERSONDEREND, SWELLENDAM, HEIDELBERG, ALBERTINIA, MOSSELBAY, GEORGE, KNYSNA, PLETTENBERGBAY, PORT ELIZABETH, GRAHAMSTOWN, KING WILLIAMSTOWN, EAST LONDON, BUTTERWORTH, NGQAMAKWE TO TSOMO TAXI RANK AND RETURN ALONG THE SAME ROUTE.

Q10 - LWANDLE - ALICE - FROM LWANDLE TAXI RANK RIGHT INTO N2 GRABOUW, CALEDON, MOSSEL BAY, SWELLENDAM, TSITSI, KAMA, KNYSNA, PORT ELIZABETH, GRAHAMSTOWN, PEDDIE, BEDFORD, KING WILLIAMS TOWN, STUTTERHEIM, CATOCART TO ALICE AND RETURN VIA THE SAME ROUTE.

V27 - LWANDLE - MATATIELE - From Lwandle Minibus Taxi Terminus right into Vulindlela Road,left onto N2 via Broadway Road (R44) Stellenbosch, Paarl, N1 pass Worcester, Laingsburg, Beaufort West, R61 along R57 Graaff- Reinet, Cradock, Queenstown left into R56 right along R410 Lady Frere, Cala, Elliot, Ugie, Maclear, Mount Fletcher to Matatiel and return along the same route.

App. No:	2020-01-1361	Арр. Туре:	Apply for a New Operating Licence
Applicant:	SALI, MD	Seating Capacity:	15
ld No:	7207045865080	Address:	748 HOBOHOBO STREET, BROWN'S FARM, PHILLIPI, 7785

#### Licence No:

#### Charter

From holders place of business at 748 Hobohobo Street, Browns Farm, Phillip to points within The Republic of South Africa and return.

# Scholar

The conveyance of learners from their residences in Mfuleni, Northpine, Wallacedene, Bloekombos to their respective school(s) Bloekombos Primary School and return. Timetable --- Morning:06h00-08h00, Afternoon:12h00-16h00

App. No:	2020-01-1364	App. Type:	Apply for a New Operating Licence
Applicant:	Phaldie Hoffmeester	Seating Capacity:	6
ld No:	8202185134081	Address:	17 Pinetree Crescent, Pinetree Village, 7460

#### Licence No:

#### Charter

From holders place of business at 17 Pinetree Crescent, Pinetree Village to points within The Republic of South Africa and return.

App. No: Applicant:	2020-01-1366 DWENGA ZUKILE LUCAS	App. Type: Seating Capacity:	Apply for a New Operating Licence 6
ld No:	8210025726081	Address:	58 EAGLE ROCK CRESCENT, PROTEA PINES, SCOTTSDENE, 7560

#### Licence No:

#### Charter

From holders place of business at 58 Eagle rock Protea Pines KRAIFONTEIN 7560 to points within Western Cape and return.

#### Scholar

The conveyance of learners from their residences in Kraifontein, Brackenfell to their respective school(s) Meridian and return. Timetable --- Morning 06h00 till 08h00 Afternoon 13h00 till 18h00

App. No:	2020-01-1368	Арр. Туре:	Apply for a New Operating Licence
Applicant:	Phaldie Hoffmeester	Seating Capacity:	6

# Id No: 8202185134081 Address:

17 Pinetree Crescent, Pinetree Village, 7460

# Licence No:

## Charter

From holders place of business at 17 Pinetree Crescent, Pinetree Village to points within The Republic of South Africa and return.

App. No: Applicant:	2020-01-1391 BECKER CELESTE GRIZELLE	App. Type: Seating Capacity:	Apply for a New Operating Licence 6
ld No:	8008270200087	Address:	28 PETUNIA CRESCENT, UITSIG, RAVENSMEAD, 7493

#### Licence No:

# Charter

From holders place of business at 28 PETUNIA CRESCENT to points within The Republic of South Africa and return.

App. No: Applicant:	2020-01-1398 FRANKLIN CORNELIUS SMIT	App. Type: Seating Capacity:	Apply for a New Operating Licence 15
ld No:	7006145087086	Address:	23 JOHNSON ROAD WESTGATE MITCHELL'S PLAIN , 7785

# Licence No:

## Charter

From holders place of business at 23 Johnson Road, Westgate to points within Western Cape and return.

#### Scholar

The conveyance of learners from their residences in Lentegeur,Lost City, Beqacon Valley, rocklands, Colrado, Westgate, Roudevlei, Portlands, Westridge, Morgan village, Pelican Park, Lotus river, Grassy park to their respective school(s) Tiny Jumping Educare,Eagle's Nest Educare,Witterbome High School, Ralu's Day and Aftercare and return. Timetable --- morning:06am - 08am afternoon:12am- 16:30pm

# Staff

The conveyance of staff or employees from their residences in Lentegeur, portlands, Westridge, Morgan village, Pelican Park, Lotus river, Grassy park to place(s) of employement at Tiny Jumping Dolphins Educare, Ralu's Day and Aftercare, Eagle's Net Educare, Johnston Avenue Westgate,Sea Otter Road, Rocklands, 70 Montagu Drive Rocklands and return. Timetable --- morning:06am-08am, afternoon:12pm-16:30pm

App. No:	2020-01-1399	Арр. Туре:	Apply for a New Operating Licence
Applicant:	FRANKLIN CORNELIUS SMIT	Seating Capacity:	15
ld No:	7006145087086	Address:	23 JOHNSON ROAD WESTGATE MITCHELL'S PLAIN , 7785
Liconco No:			

#### Licence No:

#### Charter

From holders place of business at 23 Johnson Road, Westgate to points within Western Cape and return.

#### Scholar

The conveyance of learners from their residences in Lentegeur,Lost City, Beqacon Valley, rocklands, Colrado, Westgate, Roudevlei, Portlands, Westridge, Morgan village, Pelican Park, Lotus river, Grassy park to their respective school(s) Tiny Jumping Educare,Eagle's Nest Educare,Witterbome High School, Ralu's Day and Aftercare and return. Timetable --- morning:06am - 08am afternoon:12am- 16:30pm

# Staff

The conveyance of staff or employees from their residences in Lentegeur, portlands, Westridge, Morgan village, Pelican Park, Lotus river, Grassy park to place(s) of employement at Tiny Jumping Dolphins Educare, Ralu's Day and Aftercare, Eagle's Net Educare, Johnston Avenue Westgate,Sea Otter Road, Rocklands, 70 Montagu Drive Rocklands and return. Timetable --- morning:06am-08am, afternoon:12pm-16:30pm

App. No:	2020-01-1402	App. Type:	Apply for a New Operating Licence
Applicant:	Cassius Sindayigayi	Seating Capacity:	5
ld No:	7809056242180	Address:	Royal Maitland One 91 Royal Maitland Mitland, 8001

# Licence No:

# Metered Taxi (eHailing)

The provision of metered taxi services using a proprietary software application that enables electronic hailing (ehailing): From licence holders place of business situated at [Address] to places within a radius of 35 kilometers and return. Tarrif --- Flag Fall : R15.00, Rate per kilometer : R13.00, Waiting time per hour : R60.00

App. No: Applicant:	2020-01-1403 SMITTIES FISHERIES GENERAL TRADING	App. Type: Seating Capacity:	Apply for a New Operating Licence 15
ld No:	201111211907	Address:	40 NEPTUNE STREET, NOORDHOEK, VELDDRIF, 7365

# Licence No:

# Charter

From holders place of business at 40 Neptune Street, Noordhoek, Veldrif to points within The Republic of South Africa and return.

App. No:	2020-01-1417	Арр. Туре:	Apply for a New Operating Licence
Applicant:	CABANGILE MDLULI	Seating Capacity:	15
ld No:	9701300982083	Address:	5E B MACHEL HALL RONDEBOSCH , 7700

# Licence No:

# Charter

From holders place of business at 5E 5B Machell Hall, Rondebosch to points within Western Cape and return.

# Scholar

The conveyance of learners from their residences in Khayelitsha to their respective school(s) Windsor preparatory School, Kenwyn Primary School and return. Timetable --- Morning:06:00-08:00, afternoon:12:00-16:00

App. No:	2020-01-1420	App. Type:	Apply to Amend an Operating Licence
Applicant:	TEYISE, VUYISEKA	Seating Capacity:	14
ld No:	8202140590088	Address:	CE 39 Concordia, Knysna, Knysna, 6570
Licence No:	1799272		

# Charter

Authority text to be copied/completed from previous issue of operating licence....

# Local Minibus Taxi

996 - KNYSNA - HORNLEE - Vanaf Taxi Staanplek in Nelsonstraat Knysna, regs in St Georgesstraat, links in Marketstraat, regs in Hoofstraat, wat aansluit met N2, regs met afrit na Hornlee, links in Sunridgestraat, links in Davidsonstraat Hornlee en terug oor dieselfde roete.

998 - KNYSNA - CONCORDIA (KNYSNA) - Vanaf Taxi Staanplek te Nelsonstraat Knysna, regs in St Georgesstraat, regs in Greystraat, regop verby Witlokasie na Concordia (Knysna) en terug oor dieselfde roete.

999 - KNYSNA - KEURHOEK - Vanaf Taxi Staanplek in Nelsonstraat Knysna, regs in St Georgesstraat, regs in Greystraat, links in aansluiting met N2, langs N2 vir 8 Km tot afrit na Keurhoek Woongebied en terug oor dieselfde roete.

#### Long Distance (Unscheduled)

997 - KNYSNA - NEKKIES - Vanaf Taxi Staanplek in Nelsonstraat Knysna, regs in St Georgesstraat, links in Marketstraat, regs in Hoofstraat, wat aansluit met N2, links met N2, links met afrit na Nekkies, links in Unionweg, tot by aflaai punt in Nekkies en terug oor dieselfde roete.

# Scholar

The conveyance of learners from their residences in Nekkies, Damsebos, Bongani, Concordia, White Location to their respective school(s) Fraaisig Primary School and return. Timetable --- Morning : 06h00 - 08h00 Afternoon : 13h00 - 15h00

App. No:	2020-01-1437	App. Type:	Apply for a New Operating Licence
Applicant:	MAHLAMVU, SIBONGILE	Seating Capacity:	15
ld No:	7912125563089	Address:	4461 Ndleko Street, Ext. 5, Mfuleni, 7100
Licence No:			

# Local Minibus Taxi

C99 - WESBANK - KUILSRIVIER - Vanaf Taxi Staanplek te Wesbank, suid in Wesbank Hoofweg, links in Fernkloofsingel, links in Wesbank Hoofweg, regs in Vogenvlei Hoofweg tot by Silversandsweg, links in Wesbank Hoofweg, links in Ouplaas-singel, oor Wesbank Hoofweg, in Rowalliansingel, in Wesbank Hoofweg, regs in Humerialstraat, in Wesbank Hoofweg, links in Wesbank Hoofweg, links in Diepwatersingel, oor Wesbank Hoofweg, links in Diepwatersingel, oor Wesbank Hoofweg, in Candostraat, regs in Candostraat, links in Reindeersingel, regs in Candostraat, regs in Wesbank Hoofweg, links in Beaullahlandsingel, links in Wes-bank Hoofweg, links deur ongenoemde strate in Wesbank, links in Wesbank Hoofstraat, regs in Stellenbosch Arterialweg, links in Nooiensfonteinweg, regs tot by Kuilsrivier Spoorwegstasie, regs in Nooiensfonteinweg, regs in Carinusweg, links in by Taxi Staanplek te Shoprite Kuilsrivier en terug oor dieselfde roete.

F38 - WESBANK - BELLVILLE - From Taxi Rank in Wesbank, in Wesbank Main Road, left in Fernkloof Circle, left in Wesbank Main Road, right into Vogenvlei Main Road to Silversands Road, left in Wesbank Main Road, left into Ou Plaas Circle, in Wesbank Main Road, in Rowallian Circle, in Wesbank Main Road, right into Humerial Street, in Wesbank Main Road, left into Diepwater Circle, over Wesbank Main Road, in Cando Street, left into Wesbank Main Road, left into Diepwater Circle, over Wesbank Main Road, in Cando Street, left into Wesbank Main Road, left into Eaullah Circle, left into Wesbank Main Road, left into Stellenbosch Arterial Road, right onto R300, left onto off-ramp to Voortrekker Road, left into Voortrekker Road, left into Charl Malan Street to Taxi Rank in Bellville and return along the same route.

F93 - WESBANK - EERSTERIVIER - Vanaf Taxi Staanplek te Wesbank, Suid in Wesbank Hoofweg, links in Fernkloofsingel. links in Wesbank hoofweg, regs in Vogensvlei Hoofweg tot by Silversandsweg, links in Wesbank Hoofweg, links in Ou Plaassingel, oor Wesbank Hoofweg, in Rowallansingel, in Wesbank Hoofweg. regs in Humerialstraat in Wesbank Hoofweg, links in Diepwatersingel, oor Wesbank Hoofweg, in Cendostraat, links in Reindeersingel, regs in Cendostraat, regs in Wesbank Hoofweg, links in Beaulalandsingel, links in Wesbank Hoofweg, links deur ongenoemde strate in Wesbank ,regs in Wesbank Hoofweg, links in Hindle Pad, links in Raymond ackermanlaan, regs in Meltonweg, links in Forest Rylaan, regs in by Pick n Pay Sentrum, regs in Strandweg.regs in Pleinstraat, in by Shoprite Parkeerarea, regs in PLeinstraat, links in Reyneveldstraat na Eersterivier Spoorwegstasie Eersterivier en terug oor dieselfde roete.

H23 - WESBANK - ELSIES RIVER STATION - From taxi rank Main Road Wesbank, left into Stellenbosch Arterial, right into Belhar Drive, left into Erica Drive, right into Akkerboom Drive, left into Modderdam Road, right into 35 Street, left into Owen Road, right into Halt Road, straight to Elsies River Railway Station. Pick-up passengers at Elsies River Railway Station and return to Wesbank taxi rank.

K2 - WESBANK - BELLVILLE - From taxi rank in Wesbank Road, turn left into Stellenbosch Arterial, turn right in R300 off-ramp, into R300, turn left into Strand Road, which becomes Voortrekker Road, left into Bellrail Road at Stikland, along Bellrail Road over Modderdam Road into Bellville taxi rank Bellville and return along the same route.

L81 - WESBANK - PAROW STASIE - VANAF WESBANK TAXI STAANPLEK VIA WESBANK HOOFWEG, LINKS STELLENBOSCH ARTERIAL WEG, REGS IN ERICARYLAAN, LINKS AKKERBOOMWEG, KRUIS MODDERDAMWEG VIA DE LA REYWEG, REGS NA SANLAM SENTRUM WAAR PASSASIERS AFGELAAI WORD EN TERUG OOR DE LA REY TOT BY MARKSTRAAT WAAR REGS OPDRAAI WORD REGS IN CONNAUGHT WEG NA PAROW STASIE WAAR PASSASIERS OPGELAAI WORD EN TERUG OOR DIESELFDE ROETE.

P67 - WESBANK - WYNBERG - FROM WESBANK TAXI RANK TO WESBANK MAIN ROAD TO THE ROBOTS TURN RIGHT TO HINDLE ROAD TURN LEFT TO R300 TO THE ROBOTS TURN RIGHT TO VANGUARD DRIVE, TURN LEFT WELTEVREDEN ROAD TO OTTERY ROAD TURN RIGHT TO LANSDOWNE ROAD INTO WETTON ROAD LEFT INTO MORON ROAD TO TAXI RANK AT WYNBERG RAILWAY STATION AT WYNBER RAILWAY STATION AND RETURN THE SAME ROUTE.

P99 - WESBANK - CAPE TOWN - FROM WESBANK MAIN ROAD, ALONG HINDLE ROAD, LEFT INTO R300 ALONG R300 ONTO N2, ALONG N2 WHICH BECOMES SETTLERS WAY, LEFT ONTO OFF-RAMP AT MOWBRAY, RIGHT INTO MAIN ROAD WHICH BECOMES VICTORIA ROAD, INTO SIR LOWRY ROAD RIGHT INTO OSWALD PIROW ROAD, LEFT INTO TOP DECK CAPE TOWN RAILWAY STATION CAPE TOWN AND RETURN ALONG THE SAME ROUTE.

Q26 - WESBANK - CAPE TOWN - FROM WESBANK MAIN ROAD TO TRAFFIC LIGHT AND TURN RIGHT TO HINDLE ROAD TURN TO R300 PROCEES ALING N2, WHICH BECOMES SETTLERS WAY, ALONG SETTLERS WAY, INTO EAST BOULEVARD LEFT INTO OSWALD PIROW STREET, RIGHT INTO TOP DECK CAPE TOWN RAILWAY STATION CAPE TOWN AND RETURN ALONG THE SAME ROUTE.

R23 - WESBANK - ZEVENWACHT MALL - FROM WESBANK MINIBUS TAXI TERMINUS ON C/O MISTY STREET AND WESBANK MAIN ROAD, RIGHT INTO STELLENBOSCH ARTERIAL (M12) PROCEED ALONG STELLENBOSCH ARTERIAL LEFT INTO RIEBEECK STREET, RIGHT INTO AN UNNAMED STREET, RIGHT INTO ZEVENWACHT MALL AND RETURN ALONG THE SAME ROUTE.

V3 - WESBANK - STELLENBOSCH - From Wesbank Minibus Taxi Terminus corner of Misty and Wesbank Main Road, left into Wesbank Main Road, proceed straight along Wesbank Main Road, right into Stellenbosch Road, proceed straight along Stellenbosch Road over Van Riebeeck Road into Polkadraai Road, proceed straight along Polkadraai Road left into Polkadraai Road which becomes Adam Tas Road, right into Dorp Street left into R44 left into Adam Tas Road into parking area (East) at Stellenbosch Railway Station and return along the same way. Subject to the following conditions: Passengers can only disembark with the forward journey until Stellenbosch Railway Station. No passengers to embark or disembark with the return journey until Wesbank Minibus Taxi Terminus is reached.

App. No:	2020-01-1448	App. Type:	Apply for a New Operating Licence
Applicant:	DYALVANE, BONIWE	Seating Capacity:	15
ld No:	6303210856086	Address:	13 Yantolo Street, Phase 3 Lusaka, Nyanga, 7755

# Licence No:

# Local Minibus Taxi

1 - BELLVILLE - DURBANVILLE - From Taxi Rank at Bellville, left into Station Road, right into Durban Road which becomes Willie van Schoor Road, left into Bill Bezuidenhout Road, right into Tyger Valley Centre, right into Old Oak Road, left into Durbanville Road, right into Wellington Road, left into New Street, right into Durbanville Taxi Rank and return along the same route.

2 - BELLVILLE - NYANGA - From Taxi Rank at Bellville, right into Charl Malan Street, right into Belrail Road, right into Modderdam Road, left into Borchards Quarry Road, right into NY 108, left into Owen Road, left into Millers Road, right into Zwelitsha Drive, right into Sithandathu Road to Nyanga Taxi Rank and return along the same route.

40 - BELLVILLE - WALLACEDENE - From Taxi Rank at Bellville Railway Station, right into Charl Malan Street, right into Voortrekker Road, left into Old Paarl Road past Brackenfell, Northpine, Scottsdene to Wallacedene turn-off to Taxi Rank Wallacedene and return along the same route.

404 - BELLVILLE - BLOEKOMBOS - From Bellville Taxi Rank Bellville, into Charl Malan Street, right into Voortrekker Road, left into Old Paarl Road, right into Northpine Drive, into Buitensingel, into Park Ave, into Boesak Street, right into first gate to Wallacedene, into second gate into Bloekombos and return along the same route.

405 - BELLVILLE - BLOEKOMBOS - From Bellville Taxi Rank Bellville, into Charl Malan Street, right into Voortrekker Road, left into Old Paarl Road, right into Botfontein Road, left into Boesak Street, right into first gate at Wallacedene, into second gate at Bloekombos and return along the same route.

602 - BELLVILLE - WELGEMOED - From Taxi Rank at Bellville, into Station Road, right into Durban Road, left into A J West Road, left into Market Street, right into Landros Street, left into Voortrekker Road, right into Lincoln Ave, left into Hendrik Vervoed Road, right into Jip De Jager Drive, right into Van Riebeeckhof Road to Welgedacht Welgemoed to drop-off and pick-up only and return along the same route.

F77 - BELLVILLE - MITCHELL'S PLAIN - From Taxi Rank in Bellville, into Charl Malan Street, right into Voortrekker Road, right into R300, along R300, left into AZ Berman Road, right into Imperial Road, right into First Avenue to Mitchells Plain Taxi Rank Mitchells Plain and return along the same route.

**App. No:** 2020-01-1450

App. Type:

Apply to Amend an Operating Licence

15

 Applicant:
 ABRAHAMS, S

 Id No:
 5511075145087

Seating Capacity: Address:

KROONSTRAAT 5 VICTORIA PARK WORCESTER, VICTORIA PARK, WORCESTER, 6850

## Licence No: 510348

# Charter

From holders place of business at 5 Kroonstraat Victoria Park, Worcester to points within Western Cape and return.

# Local Minibus Taxi

972 - WORCESTER - WORCESTER - Vanaf Taxi Staanplek te Munniksenjinsentrum Worcester, na Blochs in Durbanstraat, na O K Bazaars in Hoostraat, in Greystraat, links in Allisterweg, reguit in Westministerstraat, links in Excelsiorweg, regs in Fischerstraat, regs in Markstraat, regs in Danielstraat, links in Springveldstraat, links Neetlingstraat, links in Van Huysteenstraat, regs in Viljoenstraat, links in Hoogstraat en weer na Munniksenjinsentrum, weer in Durbanstraat, af in Le Seuerstraat, regs in Sampsonstraat, in Villiersdorp Pad, regs in Albatrosstraat, links in Villiersdorp Pad, regs in Durbanstraat en terug na Munniksenjinsentrum.

992 - ZWELENTEMBA - WORCESTER - From Taxi Rank at Zwelentemba, into Pollet Drive, left into High Street, left into Grey Street, right into Russell Street, left into Porter Street, left into Durban Street, right into Grey Street to Taxi Rank at Munniks Engine Centre Worcester and return via Durban Street, left into Van Riebeeck Street, right into Pollet Drive, left into Mayinjana Ave, right into Ndzitshe Road, right into Fulang Street, right into Makoala Road, right into Theoha Ave to Rank at Zwelentemba.

H65 - RAWSONVILLE - SLANGHOEK - Vanaf Rawsonville Poskantoor in Riebeeckstraat, links op roete DR1398 oor ou N1 na Slanghoek en terug.

H66 - RAWSONVILLE - VOORSORG - LOUWSHOEK - Vanaf Rawsonville Poskantoor in Riebeeckstraat op die R43 Worcester pad, regs met DR1389 na Voorsorg en Louwshoek en terug.

H67 - RAWSONVILLE - GOUDINI - Vanaf Rawsonville Poskantoor in Riebeeckstraat oor ou N1 tot Hoofpad 298 na Goudi en terug.

H68 - RAWSONVILLE - WORCESTER - Vanaf Rawsonville Poskantoor in Riebeeckstraat na Worcester met R43 wat Durbanstraat word, regs in Greystraat na hou area te Munniks Engin Sentrum, Worcester en terug.

R85 - WORCESTER - MOUNTAIN MILL - VANAF HOU AREA GELEE TE MUNNIKS ENJIN SENTRUM TE GREYSTRAAT NA BRANDWACHT HOTEL HOEK VAN NAPIER EN HOOGSTRAAT LINKS IN HOOGSTRAAT IN TRAPPERSTRAAT REGS IN MOUNTAIN MILL RYLAAN REGS IN WESTLAKE STRAAT TOT BY TAXI STAAAN PLEK IN MOUNTAIN MILL EN TERUG IN TRAPPERSTRAAT LINK IN NAPPIERSTRAAT LINKS IN DURBANSRAAT TOT BY BLOCK IN DURBANSTRAAT EN TERUG TOT BY BRANDWACHT HOTEL OP DIE HOEK VAN NAPIER EN HOOGSTRAAT EN TERUG.

R86 - WORCESTER - BRANDWACHT - VANAF HOU AREA GELEE TE MUNNIKS ENJIN SENTRUM TE GREYSTRAAT LINKS IN HOOGSTRAAT REGS IN TRAPPERSTRAAT TOT BY N1 AANSLUITING OOR N1 NA BRANDWACHT TOT BY BRANDWACHT EN TERUG.

R87 - WORCESTER - BREERIVIER - VANAF TAXI HOU AREA GELEE TE MUNNIKS ENJIN SENTRUM TE GREYSTRAAT WORCESTER LINKS IN RUSSELLSTRAAT REGS IN NAPPIERSTRAAT, LINKS IN HOOGSTRAAT REGS IN TRAPPERSTRAAT TOT BY N1 AANSLUITING LINKS IN N1 REGS IN R43 NA OLIFANTSBERG GOUDINI BOTHASHALT BREERIVIER EN TERUG.

R88 - WORCESTER - DE WET - VANAF HOU AREA GELEE TE MUNNIKS ENJIN SENTRUM TE GREYSTRAAT WORCESTER IN ADDERLEYSTRAAT REGS IN HOOGSTRAAT LINKS IN N1 TOT BY DE WET EN TERUG LINKS OOR N1 DRAAI LINKS, OOR DIE BRUG EN DIENS DIE NABY GELEE PLASE, OVERHEK PLASE EN TERUG OOR DIESELFDE ROETE NA MUNNIKS ENJIN SENTRUM TE GREYSTRAAT, WORCESTER.

R89 - WORCESTER - NUY - VANAF TAXI HOU AREA GELEE TE MUNNIKS ENJIN SENTRUM TE GREYSTRAAT WORCESTER REGS IN DURBANSTRAAT REGS IN R60 TOT BY NUY, LINKS TOT IN NUY PLASE EN TERUG TOT BY OVERHEK, LINKS TOT BY AANDEDOORNS PLASE, IN R43 REGS IN AANDEDOORNS PAD, GREYSTRAAT LINKS DURBANSTRAAT TOT BY BLOCK IN DURBANSTRAAT EN TERUG.

R90 - WORCESTER - BOSSIESVELD - VANAF HOU AREA GELEE TE MUNNIKS ENKIN SENTRUM TE GREYSTRAAT WORCESTER LINKS IN DURBAN STRAAT LINKS IN R43 VILLIERSDORP PAD AANDEDOORNS KWAGGASKLOOF, MODDERGATE STETEIN TOT BY BOSSIESVELD PLASE EN TERUG MET DIESELFDE ROETE.

R91 - WORCESTER - HAMANSHOF WINKEL - VANAF HOU AREA GELEE TE MUNNIKS ENJIN SENTRUM TE GREYSTRAAT, WORCESTER LINKS IN GREYSTRAAT IN AANDEDOORNS PAD, LINKS IN R43 NA VILLIERSDORP LINKS OP DIE PAD P1349 TOT BY HAMANSHOF WINKEL EN TERUG OP DIESELFDE ROETE REGS OP DIE PAD 01357 NA ALFALFA PLASE, HOUMOET PLASE EN TERUG OOR DIESELFDE ROETE.

S10 - WORCESTER - RAWSONVILLE - VANAF WORCESTER MUNNIKS ENGIN SENTRUM HOU AREA, REGS IN GREYSTRAAT, REGS IN DURBAN STRAAT R43 NA HOU AREA IN RIEBEECKSTRAAT, RAWSONVILLE POSKANTOOR EN TERUG OOR DIESELFDE ROETE.

X32 - WORCESTER - VILLIERSDORP - From back of KC Fruits in Durban Street, left into Durban Street, left into R43 to Villiersdorp taxi rank and return on the same route.

# Long Distance (Unscheduled)

C39 - WORCESTER - QUEENSTOWN - From Taxi rank in Tulbagh Street Worcester, right into Tulbagh Street, left into Baring Street, left into Kerk Street, left into Riebeeck Street, right onto N1, along N1 to Beaufort West, in Donkin Street, right into Voor-tekker Street, into R61, along R61 to Aberdeen, left onto R57 to Graaff Reinet, into Kollege Street to Church Street Graaff Reinet, right to Caledon Street, along R57, then along the R61 to Cradock, into Mortimer Street Cradock, along R32 to Cookhouse, back along R32 to Cradock, then along R61 to Queenstown, right into Robertson Road, right into Calderwood Street to Taxi Rank in Calderwood Street Queenstown and return along the same route.

C40 - WORCESTER - COFFEE BAY - From Taxi rank in Tulbagh Street Worcester, right into Tulbagh Street, left into Baring Street, left into Kerk Street, left into Riebeeck Street, right onto N1, along N1 to Beaufort West, in Donkin Street, right into Voor-tekker Street, into R61, along R61 to Aberdeen, left onto R57 to Graaff Reinet, into Kollege Street to Church Street Graaff Reinet, right to Caledon Street, along R57, then along the R61 to Cradock, into Mortimer Street Cradock, along R32 to Cookhouse, back along R32 to Cradock, then along R61 to Queenstown, right into Robertson Road, right into Calderwood Street to Taxi Rank in Calderwood Street Queenstown, right into Cathcart Road, along R61 through Cofimvaba, Encobo, Umtata to Coffee Bay and return along the same route.

C41 - WORCESTER - CALA - From Taxi rank in Tulbagh Street Worcester, right into Tulbagh Street, left into Baring Street, left into Kerk Street, left into Riebeeck Street, right onto N1, along N1 to Beaufort West, in Donkin Street, right into Voor-tekker Street, into R61, along R61 to Graaff Reinett, along R63 to Dimbaza, onto N2 to King Williams Town, along R30 to Queenstown, along R393 to Cala and return along the same route.

C42 - WORCESTER - MOUNT FLETCHER - From Taxi rank in Tulbagh Street Worcester, right into Tulbagh Street, left into Baring Street, left into Kerk Street, left into Riebeeck Street, right onto N1, along N1 to Hanover, right into R32 to Middleburg, along the R56 to Maclear, right on R396 to Tsolo, left onto N2 to Harding, return onto N 2 to Kokstad, onto R56 to Mount Fletcher and return along the same route.

C43 - WORCESTER - IDUTYWA - From Taxi rank in Tulbagh Street Worcester, right into Tulbagh Street, left into Baring Street, over Kerk Street, left into High Street, right onto R60 through Robertson and Ashton, right to Swellendam, left onto N2, along N2 to Colchester, right into R72 to East London, left onto N2 to Idutywa and return along the same route.

C44 - WORCESTER - DORDRECHT - From Taxi rank in Tulbagh Street Worcester, right into Tulbagh Street, left into Baring Street, left into Kerk Street, left into Riebeeck Street, right onto N1, along N1 to Beaufort West, in Donkin Street, right into Voortekker Street, into R61, along R61 to Aberdeen, left onto R57 to Graaff Reinet, into Kollege Street to Church Street Graaff Reinet, right to Caledon Street, along R57, then along the R61 to Cradock, into Mortimer Street Cradock, along R32 to Cookhouse, left onto R61 through Tarkastad, left into Cathcart Road, left to Dordrecht to Taxi Rank at Dordrecht and return along the same route.

C45 - WORCESTER - INDWE - From Taxi rank in Tulbagh Street Worcester, right into Tulbagh Street, left into Baring Street, left into Kerk Street, left into Riebeeck Street, right onto N1, along N1 to Hanover, right into R32 to Middelburg, into R56 to Lady Frere, into R396 to Taxi Rank in Indwe and return along the same route.

C46 - WORCESTER - KING WILLIAMSTOWN - From Taxi rank in Tulbagh Street Worcester, right into Tulbagh Street, left into Baring Street, over Kerk Street, left into High Street, right onto R60 through Robertson and Ashton, right to Swellendam, left onto N2, along N2 to Taxi Rank in King Williamstown and return along the same route.

C47 - WORCESTER - BUTTERWORTH - From Taxi rank in Tulbagh Street Worcester, right into Tulbagh Street, left into Baring Street, left into Kerk Street, left into Riebeeck Street, right onto N1, along N1 to Beaufort West, in Donkin Street, right into Voortekker Street, into R61, along R61 to Aberdeen, left onto R57 to Graaff-Reinet, along R57 to Taxi Rank in Wellow Valley Street Butterworth and return along the same route.

C48 - WORCESTER - STERKSPRUIT - From Taxi rank in Tulbagh Street Worcester, right into Tulbagh Street, left into Baring Street, left into Kerk Street, left into Riebeeck Street, right onto N1, along N1 to to Colesberg, right onto R58, along R58 to Lady Grey, into R605 to Taxi Rank in Sterkspruit and return along the same Route.

E82 - WORCESTER - UMTATA - From Taxi rank in Tulbagh Street Worcester, left into Tulbagh Street, right into Baring Street, left into Kerk Street, left into Riebeeck Street, right onto N1, along N1 to Beaufort West, in Donkin Street, right into Voor-tekker Street, into R61, along R61 to Aberdeen, left onto R57 to Graaff Reinet, into Kollege Street to Church Street Graaff Reinet, right to Caledon Street, along R57, then along the R61 to Cradock, into Mortimer Street Cradock, along R32 to Cookhouse, back along R32 to Cradock, then along R61 to Queenstown, right into Robertson Road, right into Calderwood Street to Taxi Rank in Calderwood Street Queenstown, right into Cathcart Road, along R61 to Taxi Rank in Umtata and return along the same route.

E83 - WORCESTER - LADY FRERE - From Taxi Rank in Tulbagh Street Worcester, left into Tulbagh Street, right into Baring Street, left into Kerk Street, left into Riebeeck Street, right onto N1, along N1 to Beaufort West, in Donkin Street, right into Voor-tekker Street, into R61, along R61 to Aberdeen, left onto R57 to Graaff Reinet, into Kollege Street to Church Street Graaff Reinet, right to Caledon Street, along R57, then along the R61 to Cradock, into Mortimer Street Cradock, along R32 to Cookhouse, back along R32 to Cradock, then along R61 to Queenstown, right into Robertson Road, right into Calderwood Street to Taxi Rank in Calderwood Street Queenstown, right into Cathcart Road, along R61 to Taxi Rank in Lady Frere and return along the same route.

F5 - WORCESTER - MDANTSANE - From Taxi Rank in Tulbagh Street Worcester, left into Tulbagh Street, right into Baring Street, left into Kerk Street, left into Riebeeck Street, right onto N1, along N1 to Beaufort West, right into R61, along R61 towards Graaff Reinette, turn right to Port Elizabeth, through Jansenville, Somerset East, Adelaide, Fort Beaufort, Madala, Alice, King Williams Town to Mdantsane and return along the same route.

App. No:	2020-01-1460	App. Type:	Apply for a New Operating Licence
Applicant:	MSOPHI, ZOLISA	Seating Capacity:	6
ld No:	8204105777080	Address:	10 Marine Street Masakhane, Masakhane Township, Gansbaai, 7220

#### Licence No:

# Staff

The conveyance of staff or employees from their residences in Masakhane to place(s) of employement at Hik Abalone Farm (PTY) LTD, Bufflejachts and return. Timetable --- Morning: 05H30 - 10H30 Afternoon: 14H00 - 19H00

App. No:	2020-01-1463	App. Type:	Apply for a New Operating Licence 22
Applicant:	Ntomboxolo Simanga	Seating Capacity:	
ld No:	8109141307083	Address:	14143 Rhode Crescent Philliphi Browns Farm

#### Licence No:

# Charter

From holders place of business at 14143 Rhode Crescent Philliphi to points within The Republic of South Africa and return.

, 7750

# Scholar

The conveyance of learners from their residences in Philliphi,Nyanga,Gugulethu,Langa,New Cross Roads to their respective school(s) Woodlands Primary School and return. Timetable --- 06:30-08:30 14:00-17:00

App. No:	2020-01-1464	App. Type:	Apply to Amend an Operating Licence
Applicant:	JALI, BANELE RAYMOND	Seating Capacity:	15
ld No:	6902275624089	Address:	P.O. BOX 2653, KNYSNA, 6570
Licence No:	1903277		

# Local Minibus Taxi

867 - KNYSNA - KNYSNA - From Taxi Rank at Knysna to points within the Municipal Area of Knysna and return.

996 - KNYSNA - HORNLEE - Vanaf Taxi Staanplek in Nelsonstraat Knysna, regs in St Georgesstraat, links in Marketstraat, regs in Hoofstraat, wat aansluit met N2, regs met afrit na Hornlee, links in Sunridgestraat, links in Davidsonstraat Hornlee en terug oor dieselfde roete.

998 - KNYSNA - CONCORDIA (KNYSNA) - Vanaf Taxi Staanplek te Nelsonstraat Knysna, regs in St Georgesstraat, regs in Greystraat, regop verby Witlokasie na Concordia (Knysna) en terug oor dieselfde roete.

999 - KNYSNA - KEURHOEK - Vanaf Taxi Staanplek in Nelsonstraat Knysna, regs in St Georgesstraat, regs in Greystraat, links in aansluiting met N2, langs N2 vir 8 Km tot afrit na Keurhoek Woongebied en terug oor dieselfde roete.

W42 - KNYSNA - SEDGEFIELD - From Knysna Taxi Rank in Nelson Street onto N2 to Sedgefield Taxi Rank in Vink Street and return.

# Long Distance (Unscheduled)

997 - KNYSNA - NEKKIES - Vanaf Taxi Staanplek in Nelsonstraat Knysna, regs in St Georgesstraat, links in Marketstraat, regs in Hoofstraat, wat aansluit met N2, links met N2, links met afrit na Nekkies, links in Unionweg, tot by aflaai punt in Nekkies en terug oor dieselfde roete.

N14 - KNYSNA - KING WILLIAMS TOWN - FROM THE TAXI RANK TO NELSON STREET, TURN RIGHT AT THE ROBOT, TURN RIGHT AGAIN OUT OF TOWN, ON N2, VIA PLETTENBERGBAY, VIA HUMANSDORP, PORT ELIZABETH, GRAHAMSTOWN, PEDDIE AND KING WILLIAMS TOWN, DROP OFF AT THE RANK IN KING WILLIAMS TOWN, COME BACK TO PORT ELIZABETH, LOAD AT THE RANK AND RETURN TO KNYSNA.

P24 - KNYSNA - PLETTENBERG BAY - FROM TAXI RANK IN NELSON STREET, KNYSNA ALONG THE N2 TO PLETTENBERG BAY, TURN OFF FOR KWANOKUTHULA, RIGHT TO SHUBA STREET DROP OFF IN KWANOKUTHULA TAXI RANK AND RETURN TO KNYSNA WITH THE SAME ROUTE NO PASSENGERS TO BE PICKED UP, ONLY DROP OFF AND RETURN BACK.

P81 - KNYSNA SANLAM TAXI RANK - EAST LONDON - FROM SANLAM TAXI RANK IN KNYSNA JOIN THE N2 VIA PLETTENBERG BAY VIA HUMANSDORP VIA JEFFREYS BAY VIA PORT ELIZABETH VIA PORT ALFRED PROCEED TO EAST LONDON TAXI RANK DROP OFF.

P82 - KNYSNA SANLAM RANK - KEISKAMAHOEK - FROM SANLAM TAXI RANK IN KNYSNA JOIN THE N2 PASS PLETTENBERG BAY PASS HUMANSDORP PASS JEFFREYS BAY PASS PORT ELIZABETH PASS GRAHAMSTOWN PASS FORT BEAUFORT PASS ALICE PASS MIDDLEDRIFT PASS DEBENEK TURN LEFT PASS NTABAKANDODA AND PROCEED TO KEISKAMAHOEK TAXI RANK DROP OFF.

P83 - KNYSNA SANLAM TAXI RANK - QUEENSTOWN - FROM SANLAM TAXI RANK IN KNYSNA JOIN N2 PASS PLETTENBERG BAY PASS HUMANSDORP PASS JEFFREYS BAY PASS PORT ELIZABETH PASS GRAHAMSTOWN PASS FORT BEAUFORT PASS SEYMOUR PASS WHITTLESEA PROCEED TO QUEENSTOWN TAXI RANK DROP OFF AND RETURN.

P85 - KNYSNA SANLAM TAXI RANK - UMTATA - FROM SANLAM TAXI RANK IN KNYSNA TURN LEFT TO JOIN THE N2 PASS PLETTENBERG BAY PASS HUMANSDORP PASS JEFFREYS BAY PASS GRAHAMSTOWN PASS FORT BEAUFORT PASS CATHCART PASS COFIMVABA PASS ENGCOBO PROCEED TO UMTATA TAXI RANK DROP OFF AND RETURN.

P86 - KNYSNA SANLAM TAXI RANK - PORT ELIZABETH - FROM SANLAM TAXI RANK IN KNYSNA TURN LEFT TO N2 VIA PLETTENBERG BAY VIA HUMANSDORP VIA JEFFREYS BAY PROCEED TO PORT ELIZABETH TURN LEFT TO STRUANDALE ROAD TO DAKU ROAD TO NJOLI SQUARE TAXI RANK DROP OFF.

U46 - SANLAN TAXI RANK - MATATIELE - From Sanlam Taxi Rank in Knysna turn left join N2 pass Plettenberg Bay pass Humansdorp pass Jeffreys Bay pass Port Elizabeth pass Fort Beaufort pass Seymour pass Whittlesea pass Queenstown pass Lady Frere pass Cala pass Elliot pass Ugie pass Maclear pass Mount Fletcher and proceed to Matatiele drop - off and pick- up and return along the same route.

U47 - SANLAM TAXI RANK - QUMBU - From Sanlam Taxi Rank in Knysna turn left join N2 pass Plettenberg Bay pass Humansdorp pass Jeffreys Bay pass Port Elizabeth pass Grahamstown pass Peddie pass King Williams Town pass Komga pass Butterworth pass Idutywa pass Umtata pass Tsolo proceed to Qumbu drop-off and pick- up and return along the same route.

U48 - SANLAM TAXI RANK - ELLIOT - From Sanlam Taxi Rank in Knysna turn right join N2 pass Wilderness pass George pass Uniondale pass Willowmore pass Aberdeen pass Graaf Reinet pass Cradock pass Tarkastad pass Queenstown pass Lady Frere pass Cala proceed to Elliot drop-off and pick-up and return along the same route.

U49 - SANLAM TAXI RANK - LADY FRERE - From Sanlam Taxi Rank in Knysna turn right join N2 pass Wilderness pass George pass Uniondale pass Willowmore pass Aberdeen pass Graaff-Reinet pass Cradock pass Tarkastad pass Queenstown proceed to Lady Frere drop-off and pick-up and return along the same route.

# Scholar

The conveyance of learners from their residences in Nekkies, White Location, Khayalethu, Damsebos, Concordia to their respective school(s) Fraaisig Primary School, Thembelitsha Primary School, Hornlee Primary School, Concordia High School and return. Timetable --- Morning : 06h30 - 08h00 Afternoon: 13h00 - 15h30

App. No:	2020-01-1467	App. Type:	Apply to Amend an Operating Licence
Applicant:	NOGIXA SAMKELO S	Seating Capacity:	9

Address:

#### ld No: 8510115927089

Licence No: 1880262

# Charter

**Charter Transport Services** 

# Scholar

The conveyance of learners from their residences in wallacedene, bloekombos, to their respective school(s) St Vincent R.C Primary and return. Timetable --- morning shift 06:00 til 08:00 afternoon shift 12:00 til 16:00

# Staff

Staff Transport Services

App. No:	2020-01-1472	App. Type:	Apply to Amend an Operating Licence
Applicant:	JALI, BANELE RAYMOND	Seating Capacity:	15
ld No: Licence No:	6902275624089 1621826	Address:	P.O. BOX 2653, KNYSNA, 6570

# Charter

Authority text to be copied/completed from previous issue of operating licence....

## Local Minibus Taxi

867 - KNYSNA - KNYSNA - From Taxi Rank at Knysna to points within the Municipal Area of Knysna and return.

996 - KNYSNA - HORNLEE - Vanaf Taxi Staanplek in Nelsonstraat Knysna, regs in St Georgesstraat, links in Marketstraat, regs in Hoofstraat, wat aansluit met N2, regs met afrit na Hornlee, links in Sunridgestraat, links in Davidsonstraat Hornlee en terug oor dieselfde roete.

998 - KNYSNA - CONCORDIA (KNYSNA) - Vanaf Taxi Staanplek te Nelsonstraat Knysna, regs in St Georgesstraat, regs in Greystraat, regop verby Witlokasie na Concordia (Knysna) en terug oor dieselfde roete.

999 - KNYSNA - KEURHOEK - Vanaf Taxi Staanplek in Nelsonstraat Knysna, regs in St Georgesstraat, regs in Greystraat, links in aansluiting met N2, langs N2 vir 8 Km tot afrit na Keurhoek Woongebied en terug oor dieselfde roete.

H81 - KNYSNA - WITLOKASIE - Vanaf taxi staanplek te Nelsonstraat, Knysna, regs in St. Georgesstraat, regs in Rawsonstraat, regs in Graystraat wat later Concordiaweg raak, tot by die finale aflaaipunt, wat 'n draai-area is regoor die Munisipale Sub-Brandweerstasie, Witlokasie en terug oor dieselfde roete.

# Long Distance (Unscheduled)

997 - KNYSNA - NEKKIES - Vanaf Taxi Staanplek in Nelsonstraat Knysna, regs in St Georgesstraat, links in Marketstraat, regs in Hoofstraat, wat aansluit met N2, links met N2, links met afrit na Nekkies, links in Unionweg, tot by aflaai punt in Nekkies en terug oor dieselfde roete.

N14 - KNYSNA - KING WILLIAMS TOWN - FROM THE TAXI RANK TO NELSON STREET, TURN RIGHT AT THE ROBOT, TURN RIGHT AGAIN OUT OF TOWN, ON N2, VIA PLETTENBERGBAY, VIA HUMANSDORP, PORT ELIZABETH, GRAHAMSTOWN, PEDDIE AND KING WILLIAMS TOWN, DROP OFF AT THE RANK IN KING WILLIAMS TOWN, COME BACK TO PORT ELIZABETH, LOAD AT THE RANK AND RETURN TO KNYSNA.

P10 - KNYSNA - GEORGE - FROM THE RANK IN NELSON STREET ONTO THE N2 TOWARDS GEORGE ONTO COURTWAY STREET LEFT INTO MEADE STREET RIGHT INTO DONNERAILLE SQUARE, DROP OFF ONLY AND RETURN ALONG THE SAME ROUTE.

P24 - KNYSNA - PLETTENBERG BAY - FROM TAXI RANK IN NELSON STREET, KNYSNA ALONG THE N2 TO PLETTENBERG BAY, TURN OFF FOR KWANOKUTHULA, RIGHT TO SHUBA STREET DROP OFF IN KWANOKUTHULA TAXI RANK AND RETURN TO KNYSNA WITH THE SAME ROUTE NO PASSENGERS TO BE PICKED UP, ONLY DROP OFF AND RETURN BACK.

P81 - KNYSNA SANLAM TAXI RANK - EAST LONDON - FROM SANLAM TAXI RANK IN KNYSNA JOIN THE N2 VIA PLETTENBERG BAY VIA HUMANSDORP VIA JEFFREYS BAY VIA PORT ELIZABETH VIA PORT ALFRED PROCEED TO EAST LONDON TAXI RANK DROP OFF.

P82 - KNYSNA SANLAM RANK - KEISKAMAHOEK - FROM SANLAM TAXI RANK IN KNYSNA JOIN THE N2 PASS PLETTENBERG BAY PASS HUMANSDORP PASS JEFFREYS BAY PASS PORT ELIZABETH PASS GRAHAMSTOWN PASS FORT BEAUFORT PASS ALICE PASS MIDDLEDRIFT PASS DEBENEK TURN LEFT PASS NTABAKANDODA AND PROCEED TO KEISKAMAHOEK TAXI RANK DROP OFF.

www.westerncape.gov.za

20644 Blacki Street, Bloekombos,

Kraaifontein, 7570

P83 - KNYSNA SANLAM TAXI RANK - QUEENSTOWN - FROM SANLAM TAXI RANK IN KNYSNA JOIN N2 PASS PLETTENBERG BAY PASS HUMANSDORP PASS JEFFREYS BAY PASS PORT ELIZABETH PASS GRAHAMSTOWN PASS FORT BEAUFORT PASS SEYMOUR PASS WHITTLESEA PROCEED TO QUEENSTOWN TAXI RANK DROP OFF AND RETURN.

P85 - KNYSNA SANLAM TAXI RANK - UMTATA - FROM SANLAM TAXI RANK IN KNYSNA TURN LEFT TO JOIN THE N2 PASS PLETTENBERG BAY PASS HUMANSDORP PASS JEFFREYS BAY PASS GRAHAMSTOWN PASS FORT BEAUFORT PASS CATHCART PASS COFIMVABA PASS ENGCOBO PROCEED TO UMTATA TAXI RANK DROP OFF AND RETURN.

P86 - KNYSNA SANLAM TAXI RANK - PORT ELIZABETH - FROM SANLAM TAXI RANK IN KNYSNA TURN LEFT TO N2 VIA PLETTENBERG BAY VIA HUMANSDORP VIA JEFFREYS BAY PROCEED TO PORT ELIZABETH TURN LEFT TO STRUANDALE ROAD TO DAKU ROAD TO NJOLI SQUARE TAXI RANK DROP OFF.

T88 - KNYSNA - KHAYELITSHA, SITE B - From Sanlam Taxi Rank in Knysna turn left join N2 via Sedgefield via Wilderness via George via Mosselbay via Albertinia via Riversdale via Swellendam via Riviersonderend via Somerset West and proceed to Khayalitsha Taxi Rank, Site B, drop off and return.

U47 - SANLAM TAXI RANK - QUMBU - From Sanlam Taxi Rank in Knysna turn left join N2 pass Plettenberg Bay pass Humansdorp pass Jeffreys Bay pass Port Elizabeth pass Grahamstown pass Peddie pass King Williams Town pass Komga pass Butterworth pass Idutywa pass Umtata pass Tsolo proceed to Qumbu drop-off and pick- up and return along the same route.

U48 - SANLAM TAXI RANK - ELLIOT - From Sanlam Taxi Rank in Knysna turn right join N2 pass Wilderness pass George pass Uniondale pass Willowmore pass Aberdeen pass Graaf Reinet pass Cradock pass Tarkastad pass Queenstown pass Lady Frere pass Cala proceed to Elliot drop-off and pick-up and return along the same route.

U49 - SANLAM TAXI RANK - LADY FRERE - From Sanlam Taxi Rank in Knysna turn right join N2 pass Wilderness pass George pass Uniondale pass Willowmore pass Aberdeen pass Graaff-Reinet pass Cradock pass Tarkastad pass Queenstown proceed to Lady Frere drop-off and pick-up and return along the same route.

#### Scholar

The conveyance of learners from their residences in Nekkies, White Location, Khayalethu, Damsebos, Concordia to their respective school(s) Fraaisig Primary School, Thembelitsha Primary School, Hornlee Primary School and Concordia High School and return. Timetable --- Morning : 06h30 - 08h00 Afternoon : 13h00 - 15h30

App. No:	2020-01-1475	App. Type:	Apply for a New Operating Licence
Applicant:	BLACK TOP HOLDINGS (PTY) LTD	Seating Capacity:	8
ld No:	201300122007	Address:	13 botmanskop road idas valley stellenbosch, 7600

# Licence No:

# Charter

From holders place of business at 13 botmanskop road, idas valley, stellenbosch, western cape,7600 to points within The Republic of South Africa and return.

App. No:	2020-01-1478	App. Type:	Apply for a New Operating Licence
Applicant:	jean bosco ahishakiye	Seating Capacity:	6
ld No:	7412305849184	Address:	53 santiago way malibu village cape town, 8001

## Licence No:

# Metered Taxi (eHailing)

The provision of metered taxi services using a proprietary software application that enables electronic hailing (ehailing): From licence holders place of business situated at 53 santiago way, malibu village,cape town, 8001 to places within a radius of 35 kilometers and return. Tarrif --- Flag Fall : R15.00, Rate per kilometer : R13.00, Waiting time per hour : R60.00

App. No:	2020-01-1486	Арр. Туре:	Apply for a New Operating Licence
Applicant:	Qum Logistics (PTY) LTD	Seating Capacity:	5

ld No: 201943169807 Address:	
------------------------------	--

Block C NO 32 OLD FLATS LANGA, 7455

# Licence No:

# Metered Taxi (eHailing)

The provision of metered taxi services using a proprietary software application that enables electronic hailing (ehailing): From licence holders place of business situated at NO 32 BLOCK C OLD FLATS LANGA to places within a radius of 35 kilometers and return. Tarrif --- Flag Fall : R15.00, Rate per kilometer : R13.00, Waiting time per hour : R60.00

App. No:	2020-01-1487	App. Type:	Apply for a New Operating Licence
Applicant:	Qum Logistics (PTY) LTD	Seating Capacity:	5
ld No:	201943169807	Address:	Block C NO 32 OLD FLATS LANGA, 7455
Licence No:			

# Metered Taxi (eHailing)

The provision of metered taxi services using a proprietary software application that enables electronic hailing (ehailing): From licence holders place of business situated at NO 32 BLOCK C OLD FLATS LANGA to places within a radius of 35 kilometers and return. Tarrif --- Flag Fall : R15.00, Rate per kilometer : R13.00, Waiting time per hour : R60.00

App. No:	2020-01-1489	App. Type:	Apply for a New Operating Licence
Applicant:	Vuyani Harrison Khutu	Seating Capacity:	15
ld No:	7606105858085	Address:	3656 Sinqolamthi Road, Lower Cross Roads, Philippi, 7750

# Licence No:

# Charter

From holders place of business at 3656 Sinqolamthi Road, Lower Cross Roads, Philippi to points within The Republic of South Africa and return.

# Scholar

The conveyance of learners from their residences in Delft to their respective school(s) Sea Point High School and return. Timetable --- Morning: 06H00 to 08H00 and Afternoon: 12H00 to 16H00

App. No:	2020-01-1496	Арр. Туре:	Apply for a New Operating Licence
Applicant:	Tonono Mbeke	Seating Capacity:	15
ld No:	7110115899080	Address:	25656 Mebeya Street, N2 Gate Way, Delft, 7100

# Licence No:

# Charter

From holders place of business at 25656 Mebeya Street, N2 Gate Way, Delft to points within The Republic of South Africa and return.

# Scholar

The conveyance of learners from their residences in Delft to their respective school(s) Claremont Primary School and Sea Point High School and return. Timetable --- Morning: 06H00 to 08H00 and Afternoon: 12H00 to 16H00

App. No:	2020-01-1498	App. Type:	Apply for a New Operating Licence
Applicant:	ABASS MOEGAMAT	Seating Capacity:	
ld No: Licence No:	NAZIEM 6608025100086	Address:	1190 8th Avenue, Skaapkraal, Ottery, 7945

#### Local Minibus Taxi

325 - CLAREMONT - HANOVER PARK - From Taxi Rank at Claremont, right into Station Road, left into Stanhope Road, around circle, right into Lansdowne Road, right into Cross Cut Road, left into Race Course Road, which becomes Turfhall Road, right into Hanover Park Ave, left into Surran Road, right into Civic Road to Hanover Park Civic Centre Hanover Park and return along the same route.

326 - CLAREMONT - HANOVER PARK - From Taxi Rank at Claremont, right into Station Road, left into Stanhope Road, around circle, right into Lansdowne Road, right into Chichester Road, into Doncaster Road, into Race Course Road, into Turfhall Road, right into Hanover Park Ave, left into Surran Road, right into Hanover Park Civic Centre Hanover Park and return along the same route.

327 - CLAREMONT - HANOVER PARK - From Taxi Rank in Claremont, right into Stanhope Road, around circle, right into Lansdowne Road, right into Cross Cut Road, left into Race Course Road, into Turfhall Road, right into Flamingo Crescent, left into Lansdowne Road, along Lansdowne Road until Wetton Circle, left into Lansdowne Road, left into Hanover Park Ave, right into Civic Road to Hanover Park Civic Centre Hanover Park and return along the same route.

App. No: Applicant:	2020-01-1502 BALISO NOSISA EUNICE	App. Type: Seating Capacity:	Apply to Amend an Operating Licence 15
ld No:	6405170704089	Address:	2565 Machule Street, Phola Park, Mbekweni, 7655
Licence No:	1918341		

#### Charter

From holders place of business at 2565 Machule Street Phola Park Mbekweni to points within The Republic of South Africa and return.

#### Scholar

The conveyance of learners from their places of residence in Mbekweni to Charleston hill primary school and return.

Т	īme	table

Morning: 05h30 - 07h30 Afternoon: 14h30 - 16h30

App. No:	2020-01-1506	App. Type:	Apply for a New Operating Licence
Applicant:	jean bosco ahishakiye	Seating Capacity:	7
ld No:	7412305849184	Address:	53 santiago way malibu village

#### Licence No:

#### Metered Taxi (eHailing)

The provision of metered taxi services using a proprietary software application that enables electronic hailing (ehailing): From licence holders place of business situated at 53 Santiago Way Malibu Village Blue Downs to places within a radius of 35 kilometers and return. Tarrif --- Flag Fall : R15.00, Rate per kilometer : R13.00, Waiting time per hour : R60.00

cape town, 8001

App. No:	2020-01-1508	App. Type:	Apply for a New Operating Licence
Applicant:	jean bosco ahishakiye	Seating Capacity:	7
ld No:	7412305849184	Address:	53 santiago way malibu village cape town, 8001

#### Licence No:

#### Metered Taxi (eHailing)

The provision of metered taxi services using a proprietary software application that enables electronic hailing (e-hailing): From licence holders place of business situated at 53 Santiago Way Malibu Village Bluedowns to places within a radius of 35 kilometers and return. Tarrif --- Flag Fall : R15.00, Rate per kilometer : R13.00, Waiting time per hour : R60.00

App. No:	2020-01-1533	Арр. Туре:	Apply for a New Operating Licence
----------	--------------	------------	-----------------------------------

Lansdowne, 7780

No. 42995	181
-----------	-----

Applicant:	Micato Safaris (PTY) LTD	Seating Capacity:	9
ld No:	2017/039772/07	Address:	3 Kendal Road Crawford

### Licence No:

# Charter

From holders place of business at 3 Kendal Road Crawford, Landsdowne to points within The Republic of South Africa and return.

App. No:	2020-01-1534	App. Type:	Apply for a New Operating Licence
Applicant:	Micato Safaris	Seating Capacity:	9
ld No:	2017/039772/07	Address:	3 Kendal Road Crawford Lansdowne, 7780

### Licence No:

# Charter

From holders place of business at 3 Kendal Road Crawford, Lansdowne to points within The Republic of South Africa and return.

App. No:	2020-01-1541	Арр. Туре:	Apply for a New Operating Licence
Applicant:	ENTILINI OPERATIONS (PTY) LTD	Seating Capacity:	13
ld No:	200300255907	Address:	PO BOX 26170 Hout Bay, HOUT BAY, 7872

### Licence No:

### Staff

The conveyance of staff or employees from their residences in Hout Bay, Imizamo Yethu, Ocean View, Masiphumelele to place(s) of employement at Entilini Operations, Chapmans Peak Toll Road, Chapmans Peak Toll Plaza and return. Timetable --- Morning 06h00 till 14h00, Afternoon 14h00 till 22h00, Night 22h00 till 06h00

App. No:	2020-01-1542	App. Type:	Apply for a New Operating Licence
Applicant:	Barbara Benting	Seating Capacity:	15
ld No:	5611170041080	Address:	12 MARTIN APetersen Avenue Bellville, 7530

### Licence No:

### Charter

From holders place of business at 12 Martin Petersen Avenue, Bellville to points within The Republic of South Africa and return.

### Scholar

The conveyance of learners from their residences in Bellville to their respective school(s) Rietenbosch Primary School and return. Timetable --- 06h00 till 16h00

App. No: Applicant:	2020-01-1543 Leon Witz Tours (PTY) LTD	App. Type: Seating Capacity:	Apply for a New Operating Licence 8
ld No:	2020014585107	Address:	19 Erica Way Pinelands , 7405

# Licence No:

# Charter

From holders place of business at 19 Erica Way, Pinelands to points within The Republic of South Africa and return.

App. No:	2020-01-1544	App. Type:	Apply for a New Operating Licence
Applicant:	Mvuyisi Mqikela	Seating Capacity:	
ld No:	7904235765084	Address:	23 Enoch Sontonga Rd Phillipi, 7785

#### Licence No:

#### Scholar

The conveyance of learners from their residences in Blue Down, Phillippi, Khayelitsha, Mfuleni to their respective school(s) Bardale Primary School and return. Timetable --- Morning:06h30-07h45, Afternoon:14h30- 15h00

App. No: Applicant:	2020-01-1564 ABRAHAMS LISA- ANN	App. Type: Seating Capacity:	Apply for a New Operating Licence 13
ld No:	8107290199087	Address:	16 Lingfield Crescent Ottery, Ottery, 7800

### Licence No:

#### Charter

From holders place of business at 16 Lingfield Crescent, Ottery to points within The Republic of South Africa and return.

#### Scholar

The conveyance of learners from their residences in Ottery, Grassy Park, Lotus River, Pelican Park to their respective school(s) Fernadale primary School and return. Timetable --- Morning:06:00-08:00, afternoon:13:00 - 15:00

#### Staff

The conveyance of staff or employees from their residences in Ottery, Grassy Park, Lotus River, Pelican Park to place(s) of employement at All Driving Solutions, 7 Percy Road, Ottery and return. Timetable --- Morning:09:00 - 10:00; afternoon:16:00 - 18:00

App. No:	2020-01-1576	App. Type:	Apply for a New Operating Licence
Applicant:	Bongeka Nancy Gecelo	Seating Capacity:	7
ld No:	8407120865083	Address:	13083 Matshowa Street Kraaifontein, 7570

#### Licence No:

# Metered Taxi (eHailing)

The provision of metered taxi services using a proprietary software application that enables electronic hailing (ehailing): From licence holders place of business situated at 38 Pearl Street, Fairdale to places within a radius of 35 kilometers and return. Tarrif --- Flag Fall : R15.00, Rate per kilometer : R13.00, Waiting time per hour : R60.00

App. No:	2020-01-1578	Арр. Туре:	Apply for a New Operating Licence
Applicant:	Faqeer Kesayan Govender	Seating Capacity:	13
ld No:	8110075190081	Address:	38 Pieter Wenning New Woodlands Mitchelle's Plain, 7500

### Licence No:

#### Charter

From holders place of business at 38 Pieter Wenning, New Woodlands M/Plain to points within The Republic of South Africa and return.

App. No:	2020-01-1582	Арр. Туре:	Apply for a New Operating Licence
Applicant:	SKIPPERS, ASHLEY	Seating Capacity:	15
ld No:	7503255283083	Address:	19 FORESQUE ROAD, CRAWFORD, ATHLONE, 7764

Licence No:

### Local Minibus Taxi

410 - SILVERSANDS - KUILSRIVER - From Taxi Rank in Silversands, into Hindleberg Road, left into Hockenheim Drive, right into Buchal Road, left into Nooiensfontein Road, across Hindle Road, into Tourmaline Road, left into Ruby Crescent, right into Topaz Road, left into Pearl Crescent, left into Hindle Road, right into Wesbank, left into Hindle Road, right into Klipfontein Road, left into Nile Street, right into Greate circle, right into Antares Lane, left into Regulas Road, right into Hindle Road, left into Faure Street, left into Bardale Drive, left into Joan Street, left into Fiona Street, left into Shireen Street, across Bardale Drive into Sharon Street, left into Desiree Street, right into Daphannie Street, left into Plane Circle, right into Pepper Tree Street, left into Nooiensfontein Road, left into Fieldgate Street, left into Broadgate Road, left into Nooiensfontein Road, right into Sunbird Drive, left into Nooiensfontein Road, left into Sunbird North, left into Pheasant Road, right into Pendragon Street, left into King Arthur Street, right into Cormac Drive, left into Queen Quinevere Street, left into King Arthur Street, left into Sir Percival Street, left into Nooiensfontein Road, right into Bradford Road, left into Wembly Road, left into Nooiensfontein Road, right into Bradford Road, left into Wembly Road to Shoprite and Friendly Store Taxi Rank Kuilsriver and return along the same route.

App. No:	2020-01-1583	App. Type:	Apply for a New Operating Licence
Applicant:	QOLI ASANDA	Seating Capacity:	15
ld No:	8706296037082	Address:	16188 Zandile Street, Bloekombos, Kraaifontein, BLOEKOMBOS, KRAAIFONTEIN, 7570

### Licence No:

### Charter

From holders place of business at 16188 Zandile street Bloekombos 7570 to points within The Republic of South Africa and return.

App. No:	2020-01-1586	App. Type:	Apply for a New Operating Licence
Applicant:	JAFTHAS, TREVOR ARTHUR	Seating Capacity:	29
ld No:	7110295479083	Address:	2 Blossom Street, Groendal, Franschoek, 7690

# Licence No:

### Charter

From holders place of business at 2 blossom street, groendal, franshoek, 7690 to points within The Republic of South Africa and return.

#### Scholar

The conveyance of learners from their residences in franshoek to their respective school(s) franshoek high school, groendal primary school, wemmershoek primary school and return. Timetable --- morning shift 06:00 til 08:00 afternoon shift 12:00 til 16:30

### Staff

The conveyance of staff or employees from their residences in franshoek, klapmuts, stellenbosch, paarl, mbekweni, wellington to place(s) of employement at dew crisp farms, dew crisp western cape (pty) ltd, P O Box 33, lynedoch,7603 and return. Timetable --- morning shift 06:00 til 07:30

App. No:	2020-01-1587	App. Type:	Apply for a New Operating Licence
Applicant:	KARAMA THEOGENE	Seating Capacity:	6
ld No: Licence No:	202968659	Address:	86 CHAD ROAD, 7945

# Metered Taxi (eHailing)

The provision of metered taxi services using a proprietary software application that enables electronic hailing (e-hailing): From licence holders place of business situated at 86 chad road lake view retreat 7945 to places within a radius of 35 kilometers and return. Tarrif --- Flag Fall : R15.00, Rate per kilometer : R13.00, Waiting time per hour : R60.00

App. No:	2020-01-1593	App. Type:	Apply for a New Operating Licence
Applicant:	Radar Enterprises	Seating Capacity:	9

Address:

ld No: 201628036807

47 Radar Road Blouberg Sands Tableview, 7441

### Licence No:

#### Charter

From holders place of business at 47 Radar Road Blouberg Sands Tableview to points within The Republic of South Africa and return.

### Staff

The conveyance of staff or employees from their residences in Ottery,Plumstead,Steenberg,Wynberg,Rondebosch,Lavender hill to place(s) of employement at Winners Faith Centre,Cast Technology in , Paarden Eiland,Ottery and return. Timetable --- 05:30-08:30 15:00-20:00

App. No: Applicant:	2020-01-1600 JAFTHAS, TREVOR ARTHUR	App. Type: Seating Capacity:	Apply for a New Operating Licence 32
ld No:	7110295479083	Address:	2 Blossom Street, Groendal, Franschoek, 7690

### Licence No:

### Charter

From holders place of business at 2 blossom street, groendal, franschhhoek, 7690 to points within The Republic of South Africa and return.

### Scholar

The conveyance of learners from their residences in franschhoek to their respective school(s) wemmershoek primary, groendal primary and franshhoek high school and return. Timetable --- morning shift 06:00 til 08:00 afternoon 12:30 til 16:00

### Staff

The conveyance of staff or employees from their residences in franschhoek, klapmuts, stellenbosch, paarl, mbekweni, wellington to place(s) of employement at dew crisp farms, dew crisp western cape (pty) ltd, P O Box 33, lynedoch, 7603 and return. Timetable --- morning shift 06:00 til 07:30

App. No:	2020-01-1601	Арр. Туре:	Apply for a New Operating Licence
Applicant:	KIM SCHOLTZ	Seating Capacity:	4
ld No:	8109100127084	Address:	23 WOODSIDE ROAD, OTTERY, CAPE TOWN, 7800

### Licence No:

### Metered Taxi (eHailing)

The provision of metered taxi services using a proprietary software application that enables electronic hailing (ehailing): From licence holders place of business situated at 32 Sparow Hawk Road, Eagle Park to places within a radius of 35 kilometers and return. Tarrif --- Flag Fall : R15.00, Rate per kilometer : R13.00, Waiting time per hour : R60.00

App. No:	2020-01-1602	App. Type:	Apply for a New Operating Licence
Applicant:	STANFIELD IVAN	Seating Capacity:	15
ld No:	5504145037087	Address:	16 Frans Maroney Street, Retreat, 7945
Licence No:			

#### Scholar

The conveyance of learners from their residences in Retreat to their respective school(s) Heathfield Primary and Kingdom Kidz Educare and return. Timetable --- Morning: 06H00 - 08H30 Afternoon; 12H00 - 16H30

App. No: Applicant:	2020-01-1606 Funani Hermanus Windvoel	App. Type: Seating Capacity:	Apply for a New Operating Licence 13
ld No:	6905185428087	Address:	164 Nekkies Knysna , 6570

# Licence No:

# Charter

From holders place of business at 164 Nekkies Knysna to points within The Republic of South Africa and return.

### Scholar

The conveyance of learners from their residences in Nekkies to their respective school(s) Fraaisig Primary, Hornlee Primary, Sunridge Primary School and return. Timetable --- Morning : 06h00 - 08h00 Afternoon: 13h00 - 15h00

App. No: Applicant:	2020-01-1608 ndumiso Goodman Killa	App. Type: Seating Capacity:	Apply for a New Operating Licence 7
ld No:	5004035742086	Address:	2 Luvuyo Road, Malunga park Gugulethu, 7750

# Licence No:

# Scholar

The conveyance of learners from their residences in Crossroads, Nyanga, Montana, Montevideo, Charlesville, Gugulethu, New Cross to their respective school(s) Heildeveld Primary School, Incy Wincy College and return. Timetable --- Morning:06:00-08:00, Afternoon:12:30 - 17:30

App. No: Applicant:	2020-01-1610 JAFTHAS, TREVOR ARTHUR	App. Type: Seating Capacity:	Apply for a New Operating Licence 13
ld No:	7110295479083	Address:	2 Blossom Street, Groendal, Franschoek, 7690

### Licence No:

### Charter

From holders place of business at 2 BLOSSOM STREET, GROENDAL, FRANSCHHOEK, 7690 to points within The Republic of South Africa and return.

#### Scholar

The conveyance of learners from their residences in Franschhoek to their respective school(s) franschhoek high, groendal primary school, wemmershoek primary school and return. Timetable --- morning shift 06:00 til 08:00 afternoon shift 12:30 til 16:00

### Staff

The conveyance of staff or employees from their residences in franschhoek, klapmuts , stellenbosch, paarl, mbekweni, wellington to place(s) of employement at dew crisp farms, dew crisp western cape ( pty) ltd PO Box 33 Lynedoch, 7603 and return. Timetable --- morning shift 06:00 til 07:30

App. No: Applicant:	2020-01-1621 JAFTHAS, TREVOR	App. Type: Seating Capacity:	Apply for a New Operating Licence 13
ld No:	ARTHUR 7110295479083	Address:	2 Blossom Street, Groendal, Franschoek,
			7690

#### Licence No:

#### Charter

From holders place of business at 2 blossom street, groendal, franschhoek, 7690 to points within The Republic of South Africa and return.

#### Scholar

The conveyance of learners from their residences in franschhoek to their respective school(s) franshhoek high school, wemmershoek primary, groendal primary school and return. Timetable --- morning shift 06:00 til 08:00 afternoon 12:00 til 16:00

### Staff

The conveyance of staff or employees from their residences in franschhoek, klapmuts, stellenbosch, paarl, mbekweni, wellington to place(s) of employement at dew crisp farms, dew crisp western cape ( plty) ltd, PO BOX 33, Lynedoch,7603 and return. Timetable --- morning shift 06:00 til 07:30

App. No:	2020-01-1628	App. Type:	Apply for a New Operating Licence
Applicant:	Karen Mercia Van Niekerk	Seating Capacity:	4
ld No:	7403080100083	Address:	4 Tamarisk Street, Wellway Park East, Durbanville, 7550

Licence No:

# Metered Taxi (eHailing)

The provision of metered taxi services using a proprietary software application that enables electronic hailing (ehailing): From licence holders place of business situated at 4 Tamarisk Street, Wellway Park East, Durbanville to places within a radius of 35 kilometers and return. Tarrif --- Flag Fall : R15.00, Rate per kilometer : R13.00, Waiting time per hour : R60.00

App. No:	2020-01-1629	App. Type:	Apply for a New Operating Licence
Applicant:	Ashley Cheswill Simons	Seating Capacity:	15
ld No:	8807105099089	Address:	7 Malibu Slot, Malibu Village Eerste Rivier, 7100

### Licence No:

#### Charter

From holders place of business at 7 Malibu Slot, Malibu Village Eerste Rivier to points within The Republic of South Africa and return.

#### Scholar

The conveyance of learners from their residences in Eerste Rivier, Silversands, and Kuilsrivier to their respective school(s) Kuils River Primary School and return. Timetable --- Morning: 06H00 - 08H00 Afternoon: 14H30 - 16h00

App. No: Applicant:	2020-01-1630 GIGABA, BALANE ABEL	App. Type: Seating Capacity:	Apply to Amend an Operating Licence 15
ld No:	5803205788088	Address:	866 Buhlungu Street, Brown's Farm, Phillipi, 7785
Licence No:	1892997		1105

#### Local Minibus Taxi

S67 - KHAYELITSHA MALL TAXI RANK - ILTHA PARK - From Khayelitsha Mall Taxi Rank turn right in Walter Sisulu Road, right into Steve Biko Road, turn right to Msobomvu Street, turn left to Vukuthu Street, turn left Sinqolamthi Street, and turn left into Baden Powell Drive (M44) and return.

S68 - KHAYELITSHA MALL TAXI RANK - NDLOVINI VIA KHAYELITSHA CEMETERY - TEMBANI - From Khayelitsha Mall Taxi Rank turn right in Walter Sisulu Road, right into Steve Biko Road, turn right into Msobomvu Strreet, turn left into Sinqolamthi Street, turn left next to False Bay College, turn left Baden Powell Drive (M44), turn right into Steve Biko Road, to Khayelitsha Cemetery, return to Baden Powell Drive (M44), turn left to M9 at Kuyasa, turn right to Zola Mtsoni Street, turn left in Ntenetya Street and return.

S69 - KHAYELITSHA MALL TAXI RANK VIA KUYASA FEDERATION - NKANINI - From Khayelitsha Mall Taxi Rank turn right into Walter Sisulu Road, left into Bathandwa Ndondo Road, turn right into Tambo Road in Makhaya, right into Oscar Mpetha Road, turn left into Ntlazane Road, turn right into Mqha Road, turn left into Mpofu Road in Kuyasa Federation, turn left into Hashe Street straight to Mfene Street, turn left into Phimpi Street, turn right into Dima Road turn right into Lidelani Street, turn left into Baden Powell Drive (M44), turn left R310, turn left to M45, turn left Ntlazane Road in Nkanini and return.

S70 - KHAYELITSHA MALL TAXI RANK - MAKHAZA - From Khayelitsha Mall Taxi Rank to Walter Sisulu Road, left into Bathandwa Ndobo Street, right into Tambo Road, turn right into Steve Tshwete Road, turn left into Walter Sisulu Road, turn left into Fukutha Road in Makhaza cross Lansdowne Road, into Desmond Tutu Road, turn right to Lansdowne Road in Makhaza and return.

S71 - KHAYELITSHA MALL TAXI RANK VIA SITE C - LUZUKO - From Khayelitsha Mall Taxi Rank left into Walter Sisulu Road, left into Spine Road, right into Makhabeni Street in Khayelitsha next to Bonjour Total Garage fuel station, turn left in Kusasa Road, left into Victoria Mxenge Road, turn right into Mew Way, turn left to Lansdowne Road, in Site C, turn right in Solomon Tshuku Avenue, turn right into Idada Avenue, turn left into Maphomgwana Avenue, turn right into Lansdowne Road into Luzuko and return.

S72 - KHAYELITSHA MALL TAXI RANK - SITE B TO SITE C - LUZUKO - From Khayelitsha Mall Taxi Rank left into Walter Sisulu Road cross Spine Road straight to Lwandle Road, cross Pama Road to Bonga Drive, turn left into Lansdowne Road, in Site C, turn right in Solomon Tshuku Avenue, turn right into Idada Avenue, turn left into Maphongwana Avenue, turn right into Lansdowne Road into Luzuko and return.

### Long Distance (Unscheduled)

536 - KHAYELITSHA - UMTATA - From the Trek Garage in Lansdowne Road Khayelitsha, left into Mew Way, left onto N2, left onto R300, onto N1, along N1 until Beaufort West, right into R61, along R61 until Umtata, R61 becomes Main Road Umtata to Taxi Rank in Main Road Umtata and return along the same route.

537 - KHAYELITSHA - EAST LONDON - From the Trek Garage in Lansdowne Road Khayelitsha, left into Mew Way, left onto N2, left onto R300, onto N1, along N1 until Beaufort West, right into R61, along R61 towards Graaff Reinette, turn right to Port Elizabeth, through Jansenville, Somerset East, Adelaide, Fort Beaufort, Madala, Alice, King Williams Town to East London and return along the same route.

C38 - KHAYELITSHA - QUEENSTOWN - From the Taxi Rank at the Trek Garage in Lansdowne Road Khayelitsha, left into Mew Way, left onto R300, onto N1, along N1 to Beaufort West, into Donkin Street, right into Voortrekker Street, into R61, along R61 to Aberdeen, left onto R57 to Graaff Reinet, then along the R61 to Queenstown, right into Robertson Road, right into Calderwood Street to Taxi Rank in Calderwood Street Queenstown and return along the same route.

E20 - KHAYELITSHA - TSOLO - From Taxi Rank at The Trek Garage Khayelitsha, into Lansdowne Road, left into Mew Way, left onto N2, along N2, left onto R300 towards N1, onto N1, along N1 to Richmond, right onto R398, along R398 to Middelburg, onto R56, along R56 to Indwe, right onto R396, along R396 to Taxi Rank at Tsolo and return along the same route.

E8 - KHAYELITSHA - EAST LONDON - From Taxi Rank at The Trek Garage in Khayelitsha, into Lansdowne Road, left into Mew Way, right onto N2, along N2 to Port Elizabeth, into R72, along R72 to Taxi Rank in East London and return along the same route.

E9 - KHAYELITSHA - EAST LONDON - From Taxi Rank at The Trek Garage in Khayelitsha, into Lansdowne Road, left into Mew Way, right onto N2, along N2 to King Williamstown, along N2 to the Amalinda off-ramp inEast London, proceed along the off-ramp to the Stop Street, turn right into Voortrekker Road and proceed along Voortrekker Road which becomes Amalinda Main Road to the Frere Hospital, turn right into Lennox Road and proceed to the 4 Way stop at the Oriental Plaza, proceed along Milner Road to the Stop Street, turn right into St. John's Road to the robot, then turn left into Nort West Express Way, proceed along North West Express Way which becomes Buffalo Street, turn into East London taxi City rank and return along the same route.

E97 - KHAYELITSHA - MDANTSANE - From Taxi Rank at The Trek Garage in Khayelitsha, into Lansdowne Road, left into Mew Way, right onto N2, along N2 to Port Elizabeth, into R72, along R72 to Taxi Rank in Mdantsane and return along the same route subject to the condition that on the forward journey no passengers are picked -up after leaving Khayelitsha and on the return journey no passengers are dropped-off before reaching Khayelitsha.

E98 - KHAYELITSHA - UMTATA - From the Taxi Rank at the Trek Garage in Lansdowne Road Khayelitsha, left into Mew Way, left onto R300, onto N1, along N1 to Beaufort West, into Donkin Street, right into Voortrekker Street, into R61, along R61 to Aberdeen, left onto R57 to Graaff Reinet, then along the R61 to Queenstown, right into Robertson Road, right into Calderwood Street to Taxi Rank in Calderwood Street Queenstown, into R61 to Taxi Rank in Umtata and return along the same route.

E99 - KHAYELITSHA - MDANTSANE - From the Trek Garage in Lansdowne Road Khayelitsha, left into Mew Way, left onto N2, left onto R300, onto N1, along N1 to Beaufort West, right into R61, along R61 towards Graaff Reinette, turn right to Port Elizabeth, through Jansenville, Somerset East, Adelaide, Fort Beaufort, Madala, Alice, King Williams Town to Mdantsane and return along the same route subject to the condition that on the forward journey no passengers are picked -up after leaving Khayelitsha and on the return journey no passengers are dropped-off before reaching Khayelitsha.

F44 - KHAYELITSHA - IDUTYWA - From Taxi Rank at Trek Garage in Lansdowne Road Khayelitsha, left into Mew Way, left onto N2, along N2 to R300, onto R300 to N1, onto N1 to Worcester, right onto R60 through Robertson and Ashton, right to Swellendam, left onto N2, along N2 to Colchester, right into R72 to East London, left onto N2 to Idutywa and return along the same route.

F55 - KHAYELITSHA - KING WILLIAMSTOWN - From Taxi Rank at The Trek Garage in Khayelitsha, into Lansdowne Road, left into Mew Way, right onto N2, along N2 to King Williamstown and return along the same route.

F61 - KHAYELITSHA - TELLE BRIDGE - From Taxi Rank at Trek Garage in Lansdowne Road Khayelitsha, left into Mew Way, left onto N2, along N2 to R300, onto R300 to N1, onto N1 to to Colesberg, right onto R58 to Lady Grey, right onto R393 to Sterkspruit onto Palmiet at Telle Bridge and return along the same route.

L79 - KHAYELITSHA - LADY FRERE - From taxi rank at the Trek Garage in Lansdowne Road, Khayelitsha, left into Mew Way, left onto R300, onto N1 along N1 to Beaufort West into Donkin Street, right into Voortrekker Street, into R61, along R61 to Aberdeen, left onto R57 to Graaf Reinet, then along the R61 to queenstown straight to Lady Frere and return.

L80 - KHAYELITSHA - WILLOWVALE - FROM TAXI RANK AT THE TREK GARAGE IN LANSDOWNE ROAD KHAYELITSHA, LEFT INTO MEW WAY, LEFT ONTO R300, ONTO N1 ALONG N1 TO BEAUFORT WEST, INTO DONKIN STREET, RIGHT INTO VOORTREKKER STREET, INTO R61, ALONG R61 TO ABERDEEN, LEFT ONTO R57 TO GRAAFF REINET, THEN ALONG THE R61 TO QUEENSTOWN, COFIMVABA, TSOMO, NGQAMAKHWE, BUTTERWORTH, IDUTYWA STRAIGHT TO WILLOWVALE AND RETURN.

M38 - KHAYELITSHA - UMTATA - FROM KHAYELITSHA TO UMTATA VIA PAARL, WORCESTER, TOUWSRIVER, LEEU GAMKA, BEAUFORT WEST, ABERDEEN, GRAAFF REINET, CRADOCK, TARKASTAD, QUEENSTOWN AND RETURN SUBJECT TO THE CONDITION THAT NO PERSONS MAY BE PICKED UP ON THE FORWARD JOURNEY AFTER LEAVING KHAYELITSHA AND ON THE RETURN JOURNEY NO PASSENGERS MAY BE PICKED UP AFTER LEAVING UMTATA AND NOT BE SET DOWN BEFORE REACHING KHAYELITSHA.

M39 - KHAYELITSHA - EAST LONDON - FROM KHAYELITSHA VIA SOMERSET WEST, SWELLENDAM, RIVERSDALE, GEORGE, KNYSNA, HUMANSDORP, PORT ELIZABETH, GRAHAMSTOWN, PEDDIE, KING WILLIAMS TOWN TO EAST LONDON AND RETURN SUBJECT TO THE CONDITION THAT NO PERSONS MAY BE PICKED UP ON THE FORWARD JOURNEY AFTER LEAVING KHAYELITSHA AND ON THE RETURN JOURNEY NO PERSONS TO BE PICKED UP AFTER LEAVING EAST LONDON AND NOT SET DOWN BEFORE REACHING KHAYELITSHA.

M40 - KHAYELITSHA - ST MARKS - FROM KHAYELITSHA VIA PAARL, WORCESTER, TOUWSRIVER, LEEU GAMKA, BEAUFORT WEST, ABERDEEN, GRAAFF REINET, CRADOCK, TARKASTAD, QUEENSTOWN TO ST MARKS AND RETURN SUBJECT TO THE CONDITION THAT NO PERSONS MAY BE PICKED UP ON THE FORWARD JOURNEY AFTER LEAVING KHAYELITSHA AND ON THE RETURN JOURNEY NO PERSONS MAY BE SET DOWN BEFORE REACHING KHAYELITSHA.

M41 - KHAYELITSHA - EAST LONDON - FROM KHAYELITSHA VIA PAARL, WORCESTER, TOUWSRIVER, LAINGSBURG, LEEU GAMKA, BEAUFORT WEST, ABERDEEN, PEARSTON, SOMERSET EAST, COOKHOUSE, ADELAIDE, FORT BEAUFORT TO MDALA AND FROM TANDALA TO EAST LONDON VIA KING WILLIAMS TOWN AND RETURN SUBJECT TO THE CONDITION THAT NO PERSONS MAY BE PICKED UP ON THE FORWARD JOURNEY AFTER LEAVING KHAYELITSHA AND ON THE RETURN JOURNEY NO PERSONS MAY BE SET DOWN BEFORE REACHING KHAYELITSHA.

M44 - KHAYELITSHA - MATATIELE - FROM THE TAXI RANK AT THE TREK GARAGE IN LANSDOWNE ROAD KHAYELITSHA, LEFT INTO MEW WAY, LEFT ONTO R300, ONTO N1 ALONG N1 TO BEAUFORT WEST, INTO DONKIN STREET, RIGHT INTO VOORTREKKER STREET, INTO R61 TO ABERDEEN, LEFT ONTO R57 TO GRAAF REINETT, LEFT ONTO N10 TO MIDDELBURG, LEFT ONTO R58 TO STEYNSBURG, MOLTENO, DORDRECHT, ELLIOT, INDWE, MACLEAR, MOUNT FLETCHER STRAIGHT TO MATATIELE AND RETURN THE SAME ROUTE.

M51 - KHAYELITSHA - MATATIELE - FROM TAXI RANK AT THE TREK GARAGE IN LANSDOWNE ROAD KHAYELITSHA, LEFT INTO MEW-WAY, LEFT ONTO R300, ONTO N1 ALONF N1 TO BEAUFORT WEST, INTO DONKIN STREET, RIGHT INTO VOORTREKKER STREET, INTO R61 TO ABERDEEN, LEFT ONTO R57 TO GRAAF REINET, LEFT ONTO N10 TO MIDDELBURG, LEFT ONTO R58 TO STEYNSBURG, MOLTENO, DORDRECHT, ELLIOT, INDWE, MACLAER, MOUNT FLETCHER STRAIGHT TO MATATIELE AND RETURN THE SAME ROUTE.

N89 - KHAYELITSHA - CALA - FROM TAXI RANK AT THE TREK GARAGE IN LANSDOWNE ROAD KHAYELITSHA LEFT INTO MEW WAY ONTO R300, ONTO N1 ALONG N1 VIA BEAUFORT WEST INTO DONKIN STREET, RIGHT INTO VOORTREKKER ROAD STREET, INTO R61 ALONG R61 VIA ABERDEEN LEFT ONTO R57 VIA GRAAF REINET, LEFT ONTO N10 VIA MIDDLEBURG, LEFT ONTO R58 VIA STEYNSBURG, MOLTENO, DORDRECHT, ELLIOT, INDWE TO CALA AND RETURN ALONG THE SAME ROUTE.

060 - KHAYELITSHA - MDANTSANE - FROM KHAYELITSHA LEFT INTO MEW WAY, LEFT ONTO R300, RIGHT ONTO N1 ALONG N1 TO BEAUFORT WEST RIGHT ONTO R61 TO ABERDEEN, RIGHT ONTO R63 TO KEISKAMMAHOEK, PROCEED ALONG R352 TO TANDALA, LEFT ONTO N2 TO KING WILLIAMS TOWN, RIGHT INTO WELLINGTON STREET TO TAXI RANK IN KING WILLIAMS TOWN, MDANTSANE AND RETURN THE SAME ROUTE.

O61 - KHAYELITSHA - MDANTSANE - FROM KHAYELITSHA LEFT INTO MEW WAY, RIGHT ONTO N2, PAST SOMERSET WEST, GRABOUW, CALEDON, SWELLENDAM, RIVERSDALE, GEORGE, KNYSNA, HUMANSDORP, PORT ELIZABETH, GRAHAMSTOWN TO FISH RIVER NEAR PEDDIE AND RAY, TO KING WILLIAMS TOWN MDANTSANE AND RETURN THE SAME ROUTE.

O62 - KHAYELITSHA - UMATA - FROM KHAYELITSHA LEFT ONTO R300, ONTO N1 ALONG N1 TO BEAUFORT WEST, RIGHT INTO R61 TOWARDS GRAAFF REINET, PEARSTON THROUGH JANSENVILLE, SOMERSET EAST, ADELAIDE, FORT BEAUFORT, MADALA, ALICE, KING WILLIAMSTOWN, BISHO, KOMGA, BUTTERWORTH, IDUTYWA, UMTATA AND RETURN THE SAME ROUTE.

No. 42995 189

O63 - KHAYELISTHA - QUEENSTOWN - FROM KHAYELITSHA LEFT ONTO R300 ONTO N1, ALONG N1 TO BEAUFORT WEST, RIGHT INTO R61 TOWARDS GRAAFF REINET, PEARSTON, THROUGH JANSENVILLE, SOMERSET EAST, ADELAIDE, FORT BEAUFORT, TURN LEFT SEYMOUR, SADA, WHITTLESEA, CATHCART, QUEENSTOWN AND RETURN THE SAME ROUTE.

O64 - KHAYELITSHA - EAST LONDON - FROM KHAYELITSHA LEFT INTO MEW WAY, RIGHT ONTO N2, PAST SOMERSET WEST, GRABOUW, CALEDON, SWELLENDAM, RIVERSDALE, GEORGE, KNYSNA, HUMANSDORP, PORT ELIZABETH, GRAHAMSTOWN, FORT BEAUFORT, ALICE, KING WILLIAMS TOWN, MDANTSANE TO EAST LONDON AND RETURN THE SAME ROUTE.

P74 - KHAYELITSHA - EAST LONDON - FROM KHAYELITSHA LEFT INTO MEW WAY RIGHT ONTO N2, PAST SOMERSET WEST, GRABOUW, CALEDON, SWELLENDAM, RIVERDALE, GEORGE, KNYSNA, HUMANSDORP, PORT ELIZABETH, GRAHAMSTOWN, FORT BEAUFORT, ALICE, KING WILLIAMS TOWN, MDANTSANE TO EAST LONDON AND RETURN THE SAME ROUTE.

R28 - KHAYELITSHA - TSOLO - FROM KHAYELITSHA, LEFT INTO LANSDOWNE ROAD, LEFT INTO MEW WAY, LEFT ONTO N2 OFF - RAMP TO THE R300, ONTO N1 TO BEAUFORT WEST INTO DONKIN STREET, RIGHT INTO VOORTREKKER INTO R61 TO ABERDEEN, LEFT ONTO R57 TO GRAAF REINET LEFT ONTO N10 TO MIDDELBURG, LEFT ONTO R58 TO STEYNBURG, MOLTENO, DORDRECHT, ELLIOT, MACLEAR, TSOLO AND RETURN ALONG THE SAME ROUTE.

R29 - KHAYELITSHA - EAST LONDON - FROM KHAYELITSHA, LEFT INTO LANSDOWNE ROAD, LEFT INTO MEW WAY, RIGHT ONTO N2 PROCEED ALONG THE N2 PAST SOMERSET WEST, GRABOUW, CALEDON, SWELLENDAM, RIVERSDAL, GEORGE, KNYSNA, HUMANSDORP, PORT ELIZABETH, GRAHAMSTOWN, FORT BEAUFORT, ALICE, KING WILLIAMS TOWN, MDANTSANE, EAST LONDON AND RETURN ALONG THE SAME ROUTE.

R30 - KHAYELITSHA - UMTATA - FROM KHAYELITSHA LEFT INTO LANSDOWNE ROAD, LEFT INTO MEW WAY, LEFT ONTO N2 OFF - RAMP TO THE R300 ONTO N1 TO BEAUFORT WEST RIGHT ONTO R61 TOWARDS GRAAF REINET, PEARSTON THROUGH JANSENSVILLE, SOMERSET EAST, ADELAIDE, ALICE, FORT BEAUFORT, MADALA, KING WILLIAMS TOWN, BISHO, MDANTSANE, EAST LONDON AND RETURN ALONG THE SAME ROUTE.

S37 - KHAYELITSHA - EAST LONDON - FROM KHAYELITSHA, LEFT INTO LANSDOWNE ROAD, LEFT INTO MEW WAY, LEFT ONTO N2 OFF-RAMP TO THE R300, ONTO THE N1 PROCEED ALONG THE N1 TO BEAUFORT WEST, RIGHT INTO R61 TOWARDS GRAAF REINET, PEARSTON THROUGH JANSENVILLE, SOMERSET EAST, ADELAIDE, ALICE, FORT BEAUFORT, MADALA, KING WILLIAMS TOWN, BISHO, MDANTSANE, EAST LONDON AND RETURN ALONG THE SAME ROUTE.

S38 - KHAYELITSHA - TELLE BRIDGE - FROM KHAYELITSHA, LEFT INTO LANSDOWNE ROAD, LEFT INTO MEW WAY, LEFT ONTO N2 OFF-RAMP TO THE R300, ONTO THE N1 PROCEED ALONG THE N1 TO BEAUFORT WEST, THREE SISTERS, RICHMOND, HANOVER, COLESBURG, VENTERSTAD, BURGERSDORP, ALIWAL NORTH, LADY GREY RIGHT ONTO R393 TO STERKSPRUIT, PALMIET AT TELLE BRIDGE AND RETURN.

S39 - KHAYELITSHA - UMTATA - FROM KHAYELITSHA, LEFT INTO LANSDOWNE ROAD, LEFT INTO MEW WAY, LEFT ONTO N2 OFF-RAMP TO THE R300, ONTO N1 TO BEAUFORT WEST INTO DONKIN STREET, RIGHT INTO VOORTREKKER ROAD INTO R61 ALONG R61 TO ABERDEEN, LEFT ONTO R57 TO GRAAF REINET THEN ALONG THE R61 TO QUEENSTOWN, COFIMVABA, ENGCOBO STRAIGHT TO UMTATA AND RETURN.

S52 - KHAYELITSHA - EAST LONDON - From Khayelitsha, left into Lansdowne Road, left into Mew Way, left onto N2 off-ramp to the R300, onto the N1 procered along the N1 to Beayfort West, right into R61 towards Graaf Reinet, Pearston through Jansenville, Somerset East, Adelaide, Alice, Fort Beaufort, Madala, King Williams Town, Bisho, Mdantsane, East London and return along the same route.

S61 - KHAYELITSHA - TSOLO - From Khayelitsha, left into Lansdowne Road, left into Mew Way, left onto N2 off-ramp to the R300, onto N1 to Beaufort West into Donkin Street, right into Voortrekker Road into R61 to Aberdeen, left onto R57 to Graaf Reinet left onto N10 to Middelburg, left onto R58 to Steynburg, Molteno, Dordrecht, Elliot, Indwe, Maclear, Tsolo and return along the same route.

S74 - KHAYELITSHA - TELLE BRIDGE - From Khayelitsha, left into Lansdowne Road, left into Mew Way, left onto N2 off-ramp to the R300, onto the N1 proceed along the N1 to Beaufort West, Three Sisters, Richmond, Hanover, Colesburg, Venterstad, Burgersdorp, Aliwal North, Lady Grey, right onto R393 to Sterkspruit, Palmiet at Telle Bridge and return.

S75 - KHAYELITSHA - UMTATA - FROM KHAYELITSHA, LEFT INTO LANSDOWNE ROAD, LEFT INTO MEW WAY, LEFT ONTO N2 OFF-RAMP TO THE R300, ONTO N1 TO BEAUFORT WEST INTO DONKIN STREET, RIGHT INTO VOORTREKKER ROAD INTO R61 ALONG R61 TO ABERDEEN, LEFT ONTO R57 TO GRAAF REINET THEN ALONG THE R61 TO QUEENSTOWN, COFIMVABA, ENGCOBO STRAIGHT TO UMTATA AND RETURN.

W24 - KHAYELITSHA - UMTATA - From Khayelitsha Site C Long Distance Minibus Taxi Rank, situated off Solomon Tshuku Avenue, left into Solomon Tshuku, left into Jephta K Mosemela Road, left onto Mew Way, left onto N2 off-ramp onto the N2, proceed straight along the N2, right onto R300 off-ramp straight onto the R300, right onto N1 off-ramp, proceed straight onto the N1 Off-ramp, proceed straight onto the N1 towards Beaufort West, Aberdeen, Graaff-Reinet, Cradock, Sada, Queenstown, Cofimvaba, Engcobo to Umtata and return along the same route.

W25 - KHAYELITSHA - UMTATA - From Khayelitsha Site C Long Distance Minibus Taxi Rank, situated off Solomon Tshuku Avenue, left into Solomon Tshuku, left into Jephta K Masemola Road, left onto Mew Way, left onto N2 Off-Ramp onto the N2, proceed straight along the N2, right onto R300 off-ramp straight onto the R300, right onto N1 off-ramp, proceed straight onto the N1 towards Beaufort West, Aberdeen, Graaff-Reinet, Cradock, Sada, Queenstown, Cofimvaba, Tsomo, Butterworth, Idutywa, Centane, Willowvale to Umtata and return along the same route.

App. No: Applicant:	2020-01-1632 Noluthando School	App. Type: Seating Capacity:	Apply for a New Operating Licence 34
	For The Deaf		
ld No:	0106000108	Address:	P O BOX 129 KHAYELITSHA, 7783

# Licence No:

# Charter

From holders place of business at Greenpoint Town Two Khayelitsha to points within The Republic of South Africa and return.

#### Scholar

The conveyance of learners from their residences in Kraaifontein,Mfuleni,Eerste Rivier,,Blue Downs,Stellenbosch,Strand,Makhaza,Kuyasa,Zwelitsha,Luzuko,Lower Cross Roads,Nyanga,Gugulethu,Philliphi,Samora,Vlei,Langa,Du Noon,New Cross Bellville,Parow to their respective school(s) Nouthando School For The Deaf and return. Timetable --- 05:00-08:00 14:30-00

#### Staff

The conveyance of staff or employees from their residences in Khayelitsha,Nyanga,Gugulethu,Goodwood,Eerste Rivier,Paarl,Kraaifontein,Stellenbosch,Strand,Cape Town,Fishoek, to place(s) of employement at Noluthando School For The Deaf, Green Point Town Two Khayelitsha and return. Timetable --- 05:00-08:00 14:30-00-00

App. No: Applicant:	2020-01-1636 Noluthando School For The Deaf	App. Type: Seating Capacity:	Apply for a New Operating Licence 22
ld No:	0106000108	Address:	P O BOX 129 KHAYELITSHA. 7783

### Licence No:

### Charter

From holders place of business at Green Point Town Two Khayelitsha to points within The Republic of South Africa and return.

#### Scholar

The conveyance of learners from their residences in residences Kraaifontein,Mfuleni,Eerste Rivier,,Blue Downs,Stellenbosch,Strand,Makhaza,Kuyasa,Zwelitsha,Luzuko,Lower Cross Roads,Nyanga,Gugulethu,Philliphi,Samora,Vlei,Langa,Du Noon,New Cross Bellville,Parow to their respective school(s) Noluthando School For The Deaf and return. Timetable --- 05:00-08:00 14:30-00:00

### Staff

The conveyance of staff or employees from their residences in Khayelitsha,Nyanga,Gugulethu,Goodwood,Eerste Rivier,Paarl,Kraaifontein,Stellenbosch,Strand,Cape Town,Fishoek to place(s) of employement at Noluthando School For The Deaf, Green Point Town Two Khayelitsha and return. Timetable --- 05:00-08:00 14:00-00:00

App. No:	2020-01-1638	Арр. Туре:	Apply for a New Operating Licence
Applicant:	NTONTELA, ODWA	Seating Capacity:	15
ld No:	8102026401089	Address:	R 437 SITE BKHAYELITSHA, KHAYELITSHA, 7784

Licence No:

#### No. 42995 191

### Charter

From holders place of business at R437 SITE B, KHAYELITSHA, CAPE TOWN, 7784 to points within The Republic of South Africa and return.

App. No:	2020-01-1643	Арр. Туре:	Apply for a New Operating Licence
Applicant:	NTONTELA, ODWA	Seating Capacity:	15
ld No:	8102026401089	Address:	R 437 SITE BKHAYELITSHA, KHAYELITSHA, 7784

### Licence No:

### Charter

From holders place of business at R437 SITE B, KHAYELITSHA, 7784 to points within The Republic of South Africa and return.

App. No: Applicant:	2020-01-1645 Noluthando School For The Deaf	App. Type: Seating Capacity:	Apply for a New Operating Licence 22
ld No:	0106000108	Address:	P O BOX 129 KHAYELITSHA, 7783

# Licence No:

### Charter

From holders place of business at Green Point Town Two Khayelitsha to points within The Republic of South Africa and return.

#### Scholar

The conveyance of learners from their residences in residences Kraaifontein,Mfuleni,Eerste Rivier,,Blue Downs,Stellenbosch,Strand,Makhaza,Kuyasa,Zwelitsha,Luzuko,Lower Cross Roads,Nyanga,Gugulethu,Philliphi,Samora,Vlei,Langa,Du Noon,New Cross Bellville,Parow to their respective school(s) Noluthando School For The Deaf and return. Timetable --- 05:00-08:00 14:00-00:00

### Staff

The conveyance of staff or employees from their residences in in Khayelitsha,Nyanga,Gugulethu,Goodwood,Eerste Rivier,Paarl,Kraaifontein,Stellenbosch,Strand,Cape Town,Fishoek to place(s) of employement at Noluthando School For The Deaf, Green Point Town Two Khayelitsha and return. Timetable --- 05:00-08:00 14:00-00:00

App. No: Applicant:	2020-01-1648 TYESI BENNET LULAMA	App. Type: Seating Capacity:	Apply for a New Operating Licence 15
ld No:	5805065839083	Address:	B1002A Ngwenye Street, Site C, Khayelitsha, 7784

### Licence No:

### Charter

From holders place of business at B1002A Ngwenya Street, site C Khayelitsha to points within The Republic of South Africa and return.

App. No: Applicant:	2020-01-1659 Xhasikaya Noqonqqolo	App. Type: Seating Capacity:	Apply for a New Operating Licence 15
ld No:	7903145647085	Address:	287 Site B Khayelitsha, 7785

# Licence No:

### Scholar

The conveyance of learners from their residences in Samora Machel to their respective school(s) Ridgeville Primary,Rocklands Primary,Duneside Primary,Portlands Primary,Harvester Primary,Westpoort Primary,Cedar High School,Rocklands High School and return. Timetable --- 06:00-09:00 12:00-17:00

App. No:	2020-01-1663	App. Type:	Apply for a New Operating Licence
Applicant:	The Redeemers Transport	Seating Capacity:	13
ld No:	200709335423	Address:	40 Washington Crescent Weltevreden Valley, 7785

### Licence No:

### Charter

From holders place of business at 40 Washington Crescent, Weltreveden Valley to points within The Republic of South Africa and return.

#### Scholar

The conveyance of learners from their residences in Mitchell's Plain and Strandfontein to their respective school (s) Groote Schuur high School and return. Timetable --- Morning:06:15 -07:30, Afternoon: 15:30-16:30

#### Staff

The conveyance of staff or employees from their residences in Mithell's Plain, Strandfontein, Ottery, Woodstock, Bellville, Mfuleni, Khayelitsha, Blackheath, Elsies River, Bishop Lavis, Parow, Delft, Kuilsriver, Eerster river, Kraaifontein, Mandalay, Hanover park, Lavender hill, Seawind, Crawford, Samora Machel, Gugulethu, Cross roads, Luzuko, Browns farm, Manenberg, Philliph to place(s) of employement at Artscape, D.F.Malan Street, Cape Town and return. Timetable --- Evenings:20:00 -23:30

App. No: Applicant:	2020-01-1667 CARELSE, SHAUN PATRICK	App. Type: Seating Capacity:	Apply for a New Operating Licence 15
ld No: Licence No:	7110265322081	Address:	3 PROTEA ROAD, THORNTON, 7405

### Local Minibus Taxi

101 - CAPE TOWN - WYNBERG - From Taxi Rank at Top Deck Cape Town Railway Station, right into Oswald Pirow Road, left into Sir Lowry Road, along Sir Lowry Road which becomes Victoria Road, which becomes Main Road to Main Road Wynberg, into Thomas Road, into Moram Road to drop-off passengers only in Moram Road Wynberg and return as follows: into Church Street, into Egham Road with the rest of the route the reverse of the forward journey subject to the condition that no passengers are picked-up within a radius of 400m of any Taxi Rank in Wynberg.

102 - CAPE TOWN - HIGH LEVEL ROAD - HOUT BAY - From Taxi Rank at Top Deck Cape Town Railway Station, left into Oswald Pirow Road, left into Hertzog Boulevard, left into Heerengracht, right into Hans Strydom, left into Buitenkant Street, right into Strand Street, through De Waterkant, continue along High Level Road, right into De Ave, left into Fir Road, left into Brompton Road, which becomes Ravine Road, right into Victoria Road, continue along Victoria Road through Bantry Bay, Clifton, Camps Bay, Bakoven, passing Llandudno, continue along M6 to Hout Bay Harbour and return along the same route.

103 - CAPE TOWN - MAIN ROAD - HOUT BAY - From Taxi Rank at Top Deck Cape Town Railway Station, left into Oswald Pirow Road, left into Hertzog Boulevard, left into Heerengracht, right into Hans Strydom, left into Buitenkant Street, right into Somerset Road, which becomes Main Road Green Point, through Sea Point, taking righthand fork which is Regent Street, left into Queens Road, right into Victoria Road Bantry Bay, continue along Victoria Road through Clifton, Camps Bay, Bakoven, passing Llandudno, continue along M6 to Hout Bay Harbour and return along the same route.

104 - CAPE TOWN - KLOOF ROAD - HOUT BAY - From Taxi Rank at Top Deck Cape Town Railway Station, left into Oswald Pirow Road, left into Hertzog Boulevard, left into Heerengracht, right into Hans Strydom, left into Buitenkant Street, continue along New Church Street, over Kloof Neck to Camps Bay Drive, along Camps Bay Drive to Victoria Drive through Bantry Bay, Clifton, Camps Bay, passing Llandudno, continue along M6 to Hout Bay Harbour and return along the same route.

105 - CAPE TOWN - WESTERN BOULEVARD - HOUT BAY - FROM TAXI RANK AT TOP DECK CAPE TOWN RAILWAY STATION, LEFT INTO OSWALD PIROW ROAD, LEFT INTO HEERENGRACHT, RIGHT INTO HANS STRYDOM, ALONG PORT ROAD WHICH BECOMES WESTERN BOULEVARD, WHICH BECOMES BEACH ROAD THROUGH THREE ANCHOR BAY, CONTINUE ALONG BEACH ROAD, LEFT INTO QUEENS ROAD, RIGHT INTO VICTORIA ROAD, THROUGH BANTRY BAY, CLIFTON, CAMPS BAY, BAKOVEN, PASSING LLANDUDNO, CONTINUE ALONG M6 TO HOUT BAY HARBOUR AND RETURN ALONG THE SAME ROUTE.

130 - CAPE TOWN - SOMERSET HOSPITAL - From Taxi Rank in Old Marine Drive Cape Town, along Adderley Street, right into Hans Strydom Road, along Western Boulevard, right into Portwood Road, left into Beach Road drop-off Green Point and return along the same route.

211 - CAPE TOWN - HEIDEVELD - From Taxi Rank at Top Deck Cape Town Railway Station Cape Town, right into Oswald Pirow Road, left into Eastern Boulevard, along Eastern boulevard to Settlers Way, along Settlers Way to the Modderdam Road Off-ramp, proceed along Modderdam Road which becomes Duinefontein Road, right into Ascension Road, right into Heideveld Road Heideveld and return as follows: left into Vanguard Drive, right into Klipfontein Road which becomes Durban Road, right into Main Road Mowbray, along Main Road which becomes Victoria Road, becoming Sir Lowry Road, right into Oswald Pirow Road, left into Top Deck Cape Town Railway Station Cape Town subject to the condition that passengers may only be dropped-off within a 400m radius of any Taxi Rank in Heideveld.

214 - CAPE TOWN HIGH LEVEL ROAD - CAMPS BAY - From Taxi Rank at Top Deck Cape Town Railway Station, left into Oswald Pirow Road, left into Hertzog Boulevard, left into Heerengracht, right into Hans Strydom, left into Buitengracht Street, right into Strand Street, through De Waterkant, continue along High Level Road, right into De Ave, left into Kloof Road, right into Fir Road, left into Brompton Road which becomes Ravine Road, right into Victoria Road, continue along Victoria Road through Bantry Bay, Clifton to Camps Bay and return along the same route.

215 - CAPE TOWN MAIN ROAD - CAMPS BAY - From Taxi Rank at Top Deck Cape Town Railway Station, left into Oswald Pirow Road, left into Hertzog Boulevard, left into Heerengracht, right into Hans Strydom, left into Buitengracht Street, right into Somerset Road which becomes Main Road Green Point, through Sea Point taking right hand fork which becomes Regent Street, left into Queens Road, right into Victoria Road Bantry Bay, continue along Victoria Road through Clifton to Camps Bay and return along the same route.

216 - CAPE TOWN KLOOF ROAD - CAMPS BAY - From Taxi Rank at Top Deck Cape Town Railway Station, lef into Oswald Pirow Road, left into Hertzog Boulevard, left into Heerengraght, right into Hans Strydom, left into Buitengracht Street, continue along New Church Street, over Kloof Nek to Camps Bay Drive, along Camps Bay Drive to Victoria Road through Bantry Bay, Clifton to Camps Bay and return along the same route.

217 - CAPE TOWN WESTERN BOULEVARD - CAMPS BAY - From Taxi Rank at Top Deck Cape Town Railway Station, left into Oswald Pirow Road, left into Hertzog Boulevard, left into Heerengraght, right into Hans Strydom, along Port Road which becomes Western Boulevard, which becomes Beach Road, through Three Anchor Bay, continue along Beach Road, left into Queens Road, right into Victoria Road, through Bantry Bay, Clifton to Camps Bay and return along the same route.

22 - CAPE TOWN - HOUT BAY - From Top Deck Cape Town Railway Station, left into Oswald Pirow Road, left into Hertzog Boulevard, left into Adderley Street, left into Hans Stydom, left into Buitengraght Street, right into Somerset Road, which becomes Main Road, along Main Road through Green Point, Sea Point, Bantry Bay, Clifton, Victoria Road, Camps Bay, Bakoven to Hout Bay and return along the same route.

226 - CAPE TOWN - GARDENS - From Taxi Rank at Top Deck Cape Town Railway Station, right into Oswald Pirow Road, right into Sir Lowry Road, along Darling Street, left into Adderley Street, right into Wale Street, left into Long Street, along Long Street which becomes Kloof Street, right into Bellevue Street, right into Kew Street Gardens and return as follows: right into Constantia Street which becomes Firdale Street, left into Kloof Street, left into Buitensingel. Right into Loop Street, right into Riebeeck Street, right into Adderley Street, into Darling Street, into Sir Lowry Road, left into Oswald Pirow Street, left into Top Deck Cape Town Railway Station.

227 - CAPE TOWN - ORANJEZICHT - From Taxi Rank at Top Deck Cape Town Railway Station , right into Oswald Pirow Road, right into Sir Lowry Road, along Darling Street, left into Adderley Street, left into Bureau Street, right into Plein Street which becomes Hatfield Street, along Upper Orange Street, right into Montrose Street, left into Marmion Street to Terminus in Oranjezicht and return as follows: down Marmion Street, left into Montrose Street, right into Molteno Street, left into Rayden Street, left into Hoff Street, right into Kloof Street, left into Buitensingel, right into Loop Street, right into Riebeeck Street, right into Adderley Street, into Darling Street, into Sir Lowry Road, left into Oswald Pirow Street, left into Top Deck Cape Town Railway Station.

228 - CAPE TOWN - CABLE WAY STATION - From Taxi Rank at Top Deck Cape Town Railway Station, right into Oswald Pirow Road, right into Sir Lowry Road, along Darling Street, left into Adderley Street, right into Wale Street, left into Buitengracht Street, along Buitengracht Street which becomes New Church Street, continue along New Church Street which becomes Kloof Neck, along Kloof Neck, left into Tafelberg Road to Lower Cable Way Station and return along the same route.

243 - CAPE TOWN - WYNBERG VIA M3 - From Taxi Rank at Top Deck Cape Town Railway Station, left into Oswald Pirow Road, right onto Eastern Boulevard, along Eastern Boulevard taking the M3, along M3, left at Wolsac Drive Rondebosh, right into Main Road Rondebosch, along Main Road through Rondebosch, Newlands, Claremont, Harfield, Kenilworth to Wynberg, into Thomas Road, into Moram Road to drop-off passengers only in Moram Road Wynberg and return as follows: into Church Street, into Egham Road with the rest of the route the reverse of the forward journey subject to the condition that no passengers are picked-up within a radius of 400m of any Taxi Rank in Wynberg.

297 - CAPE TOWN - VREDEHOEK - From Taxi Rank at Corporation Street Cape Town, right into Buitenkant Street, left into Davenport Road, left into St James Street, right into Chelmsford Street, Disa Park, Vredehoek and return as follows: into Deer Park Drive, into Highlands Ave, into Buitenkant Street, left into Albertus Street, right into Corporation Street.

298 - CAPE TOWN - WALMER ESTATE - From Taxi Rank at Corporation Street Cape Town, right into Darling Street, into Keizergracht Street, into Chester Street, into Coronation Road, into Mountain Road Walmer Estate and return as follows: right into Upper Cambridge Street, right into Melbourne Street, left into Coronation Road, into Darling Street, left into Corporation Street.

343 - CAPE TOWN - ORANJEZICHT - From Taxi Rank in Corporation Street Cape Town, right into Darling Street, right into Buitekant Street, right into Myrtle Street, left into Breda Street, right into Prince Street, left into Upper Orange Street, right into Montrose Street, left into Marmon Street to Terminus in Oranjezicht and return as follows: left into Beulah Street, left into Sidmouth Street, right into Gorge Road, left into Buitekasnt Street, into Corporation Street Cape Town.

352 - CAPE TOWN - ORANJEZICHT - From Taxi Rank in Corporation Street Cape Town, into Caledon Street, right into Buitekant Street, into Gorge Road, into Homeleigh Ave, into Sidmouth Ave, into Upper Orange Street, right into Montrose Street, left into Marmion Street to Terminus in Oranjezicht and return as follows: down Marmion Street, into Upper Orange Street, into Belmont Street, into Sophia Street, into Cluver Street, into Buitenkant Street, into Albertus Street to Corporation Street Cape Town.

36 - CAPE TOWN - HEIDEVELD - From Taxi Rank at Top Deck Cape Town Railway Station, left into Oswald Pirow Road, right into Eastern Boulevard, into Settlers Way, along Settlers Way to Heideveld turn-off, right into Modderdam Road, along Modderdam Road, right into Ascention Road, right into Heideveld Road to Taxi Rank at Heideveld and return along the same route subject to the condition that no passengers are picked-up within a 400m radius of any Taxi Rank in Heideveld.

448 - CAPE TOWN STATION DECK - MANENBERG - From Top Deck Cape Town Railway Station Cape Town, left into Oswald Pirow, right into Eastern Boulevard, into Settelers Way, left into Modderdam Road, right into Duinefontein Road, right into Jordaan Street, left into Ruimte Road, right into Manenberg Avenue, into George Street Manenberg and return as follows: George Street, into Manenberg Avenue, left into Ruimte Road, right into Jordaan Street, left into Klipfontein Road which becomes Durban Road Mowbray, right into Main Road M4, along Main Road through Observatory, Salt River, Woodstock, into Sir Lowry Road, right into Oswald Pirow, left into Top Deck Cape Town Railway Station Cape Town subject to the condition that no passengers are picked-up within a radius of 400m of any Taxi Rank in Manenberg.

449 - CAPE TOWN STATION DECK - MANENBERG - From Top Deck Cape Town Railway Station Cape Town, left into Oswald Pirow, right into Eastern Boulevard, into Settelers Way, left into M5 Freeway, left into Rondebosch / Red Cross turn off which becomes Klipfontein Road, along Klipfontein Road through Athlone, Gatesville, right into Duinefontien Road, right into Jordaan Street, left into Ruimte Road, right into Manenberg Avenue, into George Street, Manenberg and return as follows: George Street, into Manenberg Avenue, left into Duinefontein Road, left into Klipfontein Road, along Klipfontein Road which becomes Durban Road Mowbray, right into Main Road M4, along Main Road through Observatory, Salt River, Woodstock , into Sir Lowry Road, right into Oswald Pirow, left into Top Deck Cape Town Railway Station Cape Town subject to the condition that passengers are picked-up within a radius of 400m of any Taxi Rank in Manenberg.

603 - CAPE TOWN - BONTEHEUWEL - From Taxi Rank at Top Deck Cape Town Railway Station Cape Town, left into Oswald Pirow Road, right into Hertzog Boulevard which becomes Eastern Boulevard, into N2, along N2, left into Vanguard Drive, right into Bluegum Street, right into Bonteheuwel Ave, along Bonteheuwel Ave, right into Jakkelsvlei Ave Bonteheuwel and return along the same route subject to the condition that no passengers are picked up in Bonteheuwel.

618 - CAPE TOWN - DOCK ROAD CAPE TOWN - From Old Marine Drive Cape Town, into Adderley Street, around Fountain Circle, left into Hans Strijdom Road, into Western Boulevard, along Western Boulevard, right into Portswood Road, left into Dock Road Green Point and return along the same route.

619 - CAPE TOWN - GREEN POINT - From Old Marine Drive Cape Town, into Adderley Street, around Fountain Circle left into lower Buitengracht Street, right into Coen Steytler Road, into Dock Road, into Breakwater Boulevard Green Point and return along the same route.

624 - CAPE TOWN - WYNBERG - From Taxi Rank at Top Deck Cape Town Railway Station Cape Town, left into Oswald Pirow Street, right into Eastern Boulevard, onto M3, along M3, left into Klipper Road, right into Newlands Ave, left into Dean Street, right into Main Road, along Main Road through Newlands, Claremont, Kenilworth, left into Kenilworth Road, right into Thomas Road, into Moram Road to Taxi Rank at Wynberg Railway Station Wynberg and return along the same route subject to the condition that passengers may only be dropped-off in Moram Road and further subject to the condition that no passengers are picked-up within a radius of 400m of any Taxi Rank in Wynberg.

625 - CAPE TOWN - CAMPS BAY - From Taxi Rank at Top Deck Cape Town Railway Station Cape Town, right into Oswald Pirow Street, right into Sir Lowry Road, into Darling Street, right into Adderley Street, pick-up at Woolworths only, left into Strand Street, right into Chiappini Street, left into Waterkant Street, right into Hudson Street, left into Somerset Road, into Main Road, along Main Road, left into Queens Road, right into Victoria Road to Taxi Rank in Main Road Camps Bay and return along the same route.

A1 - CAPE TOWN - BONTEHEUWEL - From Taxi Rank at Top Deck Cape Town Railway Station Cape Town, left into Oswald Pirow Street, right into Eastern Boulevard, into Settlers Way which becomes N2, along N2, left at Vanguard Drive, right into Bluegum Street, right into Kiaat Road, left into Bonteheuwel Ave, left into Jakkalsvlei Road Bonteheuwel and return as follows: right into Honeysuckle Road, right into Bluegum Street, left into Vanguard Drive, right into Klipfontein Road, along Klipfontein Road which becomes Durban Road, right into Main Road Mowbray, along Main Road which becomes Victoria Road, into Sir Lowry Road, right into Oswald Pirow Street, left into Top Deck Cape Town Railway Station Cape Town subject to the condition that no passengers are picked-up in Bonteheuwel.

A2 - CAPE TOWN - BONTEHEUWEL - From Taxi Rank at Top Deck Cape Town Railway Station Cape Town, right into Oswald Pirow Street, left into Sir Lowry Road, into Victoria Road which becomes Main Road, left onto Settlers Way, left onto Black River Park Way, left into Klipfontein Road, along Klipfontein Road, left into Vanguard Drive, right into Bluegum Street, right into Bonteheuwel Ave, right into Jakkalsvlei Road Bonteheuwel and return as follows: left into Vanguard Drive, right into Klipfontein, right into Black River Park Way, onto M5, left onto N2, left onto Mowbray off-ramp, right into Main Road which becomes Victoria Road, into Sir Lowry Road, right into Oswald Pirow Street, left into Top Deck Cape Town Railway Station Cape Town subject to the condition that no passengers are picked-up in Bonteheuwel.

C33 - WOODSTOCK - TOP DECK CAPE TOWN RAILWAY STATION CAPE TOWN - From Chester Road Woodstock, into Keizergracht, right into Tennant Street, across Sir Lowry Road, into Oswald Pirow Street, left into Top Deck Cape Town Railway Station Cape Town and return along the same route.

C63 - CAPE TOWN - HEIDEVELD - From Taxi Rank at Top Deck Cape Town Railway Station Cape Town, left into Oswald Pirow Street, right into Eastern Boulevard, into Settlers Way, left at Athlone Power Station off-ramp, into Jan Smuts Drive, left into Klipfontein Road, left into Calendula Street, right into Dr Abduraghman Ave, into Cornflower Street, into Blossom Street, left into Klipfontein Road, along Klipfontein Road, left into 5th Ave, right into Heideveld Road, right into Ascension Road, across Duinefontein Road, into Bamboes Street, right into Laingsburg Road, left into Jonkershoek Road Heideveld and return along the same route subject to the condition that no passengers are picked up within a 400m radius of any rank in Heideveld.

C64 - CAPE TOWN - BRIDGETOWN - From Taxi Rank at Top Deck Cape Town Railway Station Cape Town, left into Oswald Pirow Street, right into Eastern Boulevard, into Settlers Way, left at Athlone Power Station offramp, into Jan Smuts Drive, left into Eland Street, right into Protea Street, left into Dr Abduraghman Ave, right into Cross Street, left into Springbok Street, left into Hickory Street, right into Dr Abduraghman Ave, into Cornflower Street, into Blossom Street, into Klifontein Street to Bridgetown and return along the same route subject to the condition that no passengers are picked up within a radius of 400m at any Taxi Rank in Bridgetown.

C65 - CAPE TOWN - BRIDGETOWN - From Taxi Rank at Top Deck Cape Town Railway Station Cape Town, left into Oswald Pirow Street, right into Eastern Boulevard, into Settlers Way, left at Athlone Power Station offramp, into Jan Smuts Drive, left into Eland Street, right into Protea Street, left into Dr Abduraghman Ave, right into Cross Street, left into Springbok Street, left into Hickory Street, right into Dr Abduraghman Ave, into Cornflower Street, into Blossom Street, into Klifontein Street to Bridgetown and return as follows: left into Klipfontein Road, left into Vanguard Drive, left onto N2, into De Wall Drive, into Eastern Boulevard, left into Oswald Pirow Street, right into Top Deck Cape Town Railway Station Cape Town subject to the condition that no passengers are picked up within a radius of 400m at any Taxi Rank in Bridgetown.

D48 - CAPE TOWN - SEA POINT - From Taxi Rank at Top Deck Cape Town Railway Station Cape Town, right into Oswald Pirow Street, right into Sir Lowry Road, into Darling Street, right into Buitenkant Street, left into Strand Street, right into Rose Street, left into Waterkant Street, right into Chiappini Street, left into Somerset Road, into Main Road, along Main Road, into Regent Street Sea Point to Circle in Sea Point and return along the same route.

F50 - CAPE TOWN - SALT RIVER - From Taxi Rank at Top Deck Cape Town Railway Station Cape Town, right into Oswald Pirow Street, left into Victoria Road, left into Russel Street, right into Lower Main Road, left into Coleridge Road to Salt River Railway Station, into London Road, right into Lower Main Road, left into Durham Ave, right into Aubrey Road, left into Queens Park Ave, left into Factory Road, right into Brickfield Road Salt River and return along the same route.

H15 - CAPE TOWN - VREDEHOEK - From taxi rank Corporation Street, Cape Town, left into Caledon Street, right into Buitekant Street, right into Myrtle Street, left into Breda Street, left into Jagersfontein Road, into Vriende Street, right into Buitekant Street, left into Davenport Street, right into Florida Street, left into Exner Road, right ino Escombe Street, left into St. James, left into Derry Street, right into Chelsea into Crussula, left into Winburg Road, right into Barham Road, into Gardinia, into Noordelik Avenue, left into Derry Street, right into Chelmsford Road and return into Clairwood, right into Deer Park Drive, left into Highlands Avenue into Buitekant Street, left into Albertas Street, right into Coporation Street subject that the vehicle is not allowed to be stationary for more than 5 (five) minutes at Corporation Street.

K17 - CAPE TOWN - BELLVILLE - From taxi rank Top Deck Cape Atown Railway Station, right into Oswald Pirow Street, left into Sir Lowry Road into Russel Street, Salt River, Maitland, Goodwood, Parow along Voortrekker Road, right into Charl Malan Street to Bellville Interchange drop-off only and return along the same ro

K62 - CAPE TOWN - GARDENS - FROM TAXI RANK AT LOWER PLEIN STREET, CAPE TOWN, RIGHT INTO DARLING STREET, LEFT INTO ADDERLEY STREET OR CONTINUE UP PLEIN STREET, TURN RIGHT INTO BUREAU STREET, LEFT INTO ADDERLEY STREET, RIGHT INTO WALE STREET, LEFT INTO LONG STREET, ALONG LONG STREET WHICH BECOMES KLOOF STREET, RIGHT INTO BELLEVUE STREET, RIGHT INTO KEW STREET GARDENS, LEFT AND RETURN AS FOLLOWS: RIGHT INTO CONSTANTIA STREET WHICH BECOMES FIR DALE STREET, RIGHT INTO RIEBEECK STREET, INTO ADDERLEY STREET, LEFT INTO STRAND STREET AND RIGHT INTO LOWER PLEIN STREET, CAPE TOWN.

K63 - CAPE TOWN - ORANJEZICHT - FROM LOWER PLEIN STREET TAXI RANK, CAPE TOWN, INTO DARLING STREET, LEFT INTO ADDERLEY STREET, LEFT INTO BUREAU STREET, RIGHT INTO PLEIN STREET WHICH BECOMES HATFIELD STREET, ALONG UPPER ONGE STREET, RIGHT INTO MONTROSE STREET, LEFT INTO MARMION STREET TO TERMINUS STREET IN ORANJEZICHT AND RETURN AS FOLLOWS: DOWN MARMION STREET, RIGHT INTO MOLTENO STREET, LEFT INTO RAYDEN STREET, LEFT INTO LOFF STREET, LEFT INTO BUITENSINGEL, RIGHT INTO LOOP STREET, RIGHT INTO RIEBEECK STREET, INTO ADDERLEY STREET, LEFT INTO STRAND STREET AND RIGHT INTO LOWER PLEIN STREET, CAPE TOWN.

K64 - CAPE TOWN - CABLE WAY STATION - DEPART FROM TAXI RANK AT LOWER PLEIN STREET, CAPE TOWN, TURN RIGHT INTO DARLING STREET, LEFT INTO ADDERLY STREET WHICH RUNS INTO WALE STREET, LEFT INTO BUITENGRACHT STREET, ALONG BUITENGRACHT STREET WHICH BECOMES NEW CHURCH STREET, CONTINUE ALONG NEW CHURCH STREET WHICH BECOMES KLOOF NEK, LEFT INTO TAFELBERG ROAD TO LOWER CABLE WAY AND RETURN OR

DEPART FROM TAXI RANK AT LOWER PLEIN STREET, TURN RIGHT INTO BARBAU STREET, LEFT INTO ADDERLEY STREET WHICH BECOMES WALE STREET, LEFT INTO BUITENGRACHT STREET WHICH BECOMES NEW CHURCH STREET CONTINUE, ALONG NEW CHURCH STREET WHICH BECOMES KLOOF NEK, LEFT INTO TAFELBERG ROAD TO LOWER CABLE WAY AND RETURN DOWN TAFELBERG ROAD INTO KLOOF NEK ROAD WHICH BECOMES NEW CHURCH STREET WHICH BECOMES BUITENGRACHT STREET CONTINUE TILL WALE STREETINTERSECTION, TURN RIGHT INTO WALE STREET THEN LEFT INTO LOOF STREET TILL THE STRAND STREET INTERSECTION TURN RIGHT INTO STRAND STREET AND CONTINUE TILL LOWER PLEIN STREET TURN RIGHT AND STOP AT THE TAXI RANK.

L23 - CAPE TOWN STATION DECK - MELKBOSSTRAND - FROM CAPE TOWN STATION TOP DECK LEFT INTO OSWALD PIROW AT ROBOTS TURN RIGHT INTO N1, LEFT INTO KOEBERG ROAD ALONG KOEBERG ROAD TOWARDS KILLARNEY, LEFT INTO BLAAUBERG ROAD, ALONG BLAAUBERG ROAD UNTIL OTTO DU PLESSIS TURN-OFF, RIGHT INTO OTTO DU PLESSIS ROAD, ALONG OTTO DU PLESSIS DRIIVE, CONTINUE ALONG OTTO DU PLESSIS DRIVE TOWARD MELKBOSSTRAND, ONTO M14, CONTINUE OVER WEST COAST ROAD, INTO M18, RIGHT INTO POTSDAM ROAD TO KILLARNEY INTERCHANGE, INTO KOEBERG ROAD, LEFT INTO MONTAGUE DRIVE, ALONG MONTAGUE DRIVE INTO SUMMER GREENS MAIN ROAD, TO THE STATION AND RETURN INTO BOSMANSDAM ROAD, LEFT INTO KOEBERG ROAD, RIGHT INTO SECTION ROAD, LEFT INTO PAARDEN EILAND ROAD TO PAARDEN EILAND AND RETURN INTO SECTION ROAD, RIGHT INTO KOEBERG ROAD, RIGHT INTO VOORTREKKER ROAD, ALONG VOORTREKKER ROAD, INTO ALBERT STREET, LEFT INTO RUSSEL STREET, RIGHT INTO SIR LOWRY ROAD, RIGHT INTO OSWALD PIROW ROAD, LEFT INTO TOP DECK CAPE RAILWAY STATION

L24 - CAPE TOWN STATION TOP DECK - FRANKDALE - FROM TOP DECK INTERCHANGE LEFT INTO OSWALD PIROW ROAD, AT LAST ROBOT TURN RIGHT INTO THE N1 FREEWAY, CONTINUE TILL BROOKLY TURN-OFF, TURN RIGHT INTO SECTION STREET AND THEN LEFT INTO KOEBERG ROAD, RIGHT INTO BOSMANDAM ROAD, RIGHT INTO SUMMER GREENS MAIN ROAD TOWARDS CENTURY CITY AND RETURN ALONG MAIN ROAD, INTO RAILWAY ROAD MONTAGUE GARDENS, LEFT INTO LINK ROAD, LEFT INTO MONTAGUE DRIVE, RIGHT INTO MARCONI ROAD, LEFT INTO MONTAGUE DRIVE, RIGHT INTO KOEBERG ROAD, ALONG KOEBERG ROAD, INTO POTSDAM ROAD THROUGH KILLARNEY GARDENS, DU NOON, LEFT INTO N7, ALONG N7 PAST FRANKDALE AND MORNIGSTAR, RETURN AS FOLLOWS: LEFT INTO M19, ALONG M19 LEFT INTO WEST COAST ROAD, RIGHT INTO SANDOWN ROAD, TURN BACK INTO WEST COAST ROAD, RIGHT INTO OTTO DU PLESSIS DRIVE, LEFT INTO ZASTRON ROAD RIGHT INTO ASCOT ROAD, INTO UNION ROAD, LEFT INTO BOUNDARY ROAD, RIGHT KOEBERG ROAD, RIGHT INTO VOORTREKKER ROAD, CONTINUE INTO ALBERT ROAD LEFT INTO RUSSUELL STREET, RIGHT INTO SIR LOWRY ROAD, RIGHT INTO OSWALD PIROW LEFT ONTO TOP DECK CAPE TOWN STATION.

L25 - CAPE TOWN STATION DECK - SANDRIFT - MONTAGUE GARDENS - DEPART CAPE TOWN STATION TOP DECK TURN LEFT INTO OSWALD PIROW ROAD, PROCEED TILL THE LAST SET OF ROBOTS THEN TURN RIGHT TO PROCEED ALONG THE N1 UNTIL THE KOEBERG ROAD TURN OFF AT BROOKLYN, PROCEED ALONG KOEBERG ROAD, TURN RIGHT INTO BOSMANSDAM ROAD VIA SANDRIFT, LEFT INTO MONTAGUE DRIVE MONTAGUE GARDENS AND RETURN AS FOLLOWS: LEFT INTO FREEDOM ROAD OR RACE COURSE ROAD, LEFT INTO KOEBERG ROAD VIA CAMBRIDGE TAXI RANK, PROCEED ALONG KOEBERG ROAD TO CAPE TOWN AND TURN LEFT ONTO N1 AND PROCEED UNTIL OSWALD PIROW ROAD TURN-OFF AND TURN ONTO THE TOP DECK CAPE TOWN STATION.

L26 - CAPE TOWN STATION - MILNERTON - FROM TOP DECK TAXI RANK LEFT INTO OSWALD PIROW, AT ROBOT TURN RIGHT INTO THE N1 CONTINUE ALONG THE N1 UNTIL EXIT R27 ONTO MARINE DRIVE CONTINUE THROUGH PAARDEN EILAND TURN RIGHT INTO SECTION STREET THEN LEFT INTO KOEBERG ROAD AND PROCEED ALONG AS FOLLOWS: TURN LEFT INTO ZASTRON ROADLEFT INTO ASCOT ROAD, LEFT INTO LOXTON ROAD, RIGHT INTO KOEBERG ROAD VIA CAMBRIDGE TAXI RANK, PROCEED ALONG KOEBERG ROAD UNTIL VOORTREKKER ROAD MAITLAND TURN RIGHT INTO VOORTREKKER ROAD INTO ALBERT ROAD INTO RUSSELL STREET, RIGHT INTO SIR LOWRY ROAD RIGHT INTO OSWALD PIROW ROAD, LEFT INTO TOP DECK CAPE TOWN STATION TAXI INTERCHANGE.

L27 - CAPE TOWN - TABLE VIEW - FROM CAPE TOWN STATION TOP DECK, LEFT AT OSWALD PIROW DRIVE INTO DOCK ROAD TO PAARDEN EILAND THEN INTO MARINE DRIVE RIGHT INTO BOUNDARY ROAD, LEFT INTO KOEBERG ROAD, LEFT INTO BLAAUBERG ROAD TO PARKLANDS ESTATE, SUNNYDALE, TABLE VIEW LEFT OTTO DU PLESSIS DRIVE INTO MARINE DRIVE TO CAPE TOWN STATION TOP DECK.

L28 - CAPE TOWN - KOEBERG POWER STATION - FROM CAPE TOWN STATION DECK, LEFT INTO OSWALD PIROW DRIVE, INTO DOCK ROAD AND OVER MARINE DRIVE, THROUGH PAARDEN EILAND RIGHT AT SECTION STREET, LEFT INTO KOEBERG ROAD, RIGHT AT BLAAUWBERG ROAD INTO TABLE VIEW BAYSIDE, CONTINUE TO OTTO DU PLESSIS DRIVE TO KOEBERG POWER STATION AND RETURN AS FOLLOWS ONTO WEST COAST ROAD, LEFT INTO BLAAUWBERG ROAD, RIGHT KOEBERG ROAD, LEFT CORONATION ROAD, ROYAL OR VOORTREKKER ROAD, RIGHT STATION ROAD, VIA MAITLAND STATION THEN ONTO VOORTREKKER ROAD TOWARDS SALTRIVER ROAD TRAFFIC CIRCLE INTO ALBERT ROAD, LEFT INTO RUSSEL STREET, RIGHT INTO SIR LOWRY ROAD, RIGHT OSWALD PIROW DRIVE, LEFT INTO THE CAPE TOWN STATION DECK AND RETURN.

L29 - CAPE TOWN - TABLEVIEW - MELKBOSSTRAND - DEPART CAPE TOWN STATION DECK LEFT INTO OSWALD PIROW, RIGHT ONTO THE N1, LEFT INTO SECTION STREET, LEFT INTO KINGS ROAD ALONG KINGS ROAD, RIGHT INTO WEMYSS STREET, LEFT INTO KOEBERG ROAD, LEFT INTO BOUNDARY ROAD OR LOXTON ROAD OR RACE COURSE ROAD, RIGHT INTO OTTO DU PLESSIS ROAD, RIGHT INTO BLAAUWBERG ROAD, INTO SERVICE ROAD INTO MARINE CIRCLE, RIGHT INTO BEACH ROAD, INTO PERLEMOEN STREET, LEFT INTO WAVE STREET, INTO OTTO DU PLESSIS DRIVE, ALONG OTTO DU PLESSIS DRIVE, TO MELKBOSSTRAND AND RETURN AS FOLLOWS: OTTO DU PLESSIS DRIVE, LEFT INTO BLAAUWBERG BOULEVARD, BAYSIDE CENTRE TABLE VIEW PICK-UP POINT LEFT INTO RAATZ DRIVE, INTO JANSENS AVENUE, LEFT INTO BLAAUWBERG ROAD, ALONG BLAAUWBERG ROAD, RIGHT KOEBERG ROAD, LEFT INTO FREEDOM ROAD, RETURN INTO KOEBERG ROAD, LEFT INTO TYGERHOF ROAD, RIGHT INTO DANIEL ROAD, INTO CHEPTOWE ROAD, RIGHT INTO GANNET ROAD, LEFT INTO CLUCKMANN ROAD, LEFT INTO NAHUM ROAD, INTO WILLIAM MASON ROAD, LEFT INTO KOEBERG ROAD, ALONG KOEBERG ROAD, LEFT INTO PIET GROBELR ROAD, RIGHT INTO PRINCESS ALICE ROAD, LEFT INTO CLARENDON STREET OR LADY ANNE ROAD, LEFT INTO KOEBERG ROAD, RIGHT INTO CORONATION ROAD OR VOORTREKKER ROAD TO SALT RIVER CIRCLE INTO ALBERT ROAD. LEFT INTO RUSSEL STREET, RIGHT INTO SIR LOWRY ROAD RIGHT INTO OSWALD PIROW, LEFT ONTO TOP DECK TAXI INTERCHANGE.

M12 - CAPE TOWN - PHOENIX, JOE SLOVO, SUMMER GREENS, CENTURY CITY SHUTTLE STOP -DEPART CAPE TOWN STATION TOP DECK, LEFT INTO OSWALD PIROW RIGHT ONTO THE N1, LEFT ONTO MARINE DRIVE AT EXIT R27 CONTINUE ALONG MARINE DRIVE THROUGH PAARDEN EILAND INTO OTTO DU PLESSIS DRIVE THEN TURN RIGHT INTO BORDER ROAD WHICH BECOMES ZASTRON STREET OR TURN RIGHT INTO LOXTON ROAD, LEFT INTO ASCOT ROAD INTO BORDER ROAD INTO ZASTRON STREET, THEN LEFT INTO KOEBERG ROAD, THEN RIGHT INTO SCHOOL STREET WHICH BECOMES MILKY WAY, RIGHT INTO FREEDOM WAY, RIGHT INTO MONTAGUE DRIVE INTO SUMMER GREENS DRIVE DROPPING PASENGERS OFF ALONG THE WAY WITH THE JOURNEY TERMINATING AT 7-ELEVEN TAXI DROP OFF POINT IN SUMMER GREENS. RETURN JOURNEY IS AS FOLLOWS: DEPART SUMMER GREENS INTO MONTAGUE DRIVE INTO FREEDOM WAY, LEFT INTO KOEBERG ROAD TO N1 TURN-OFF TO CAPE TOWN STATION TAXI INTERCHANGE.

M13 - CAPE TOWN - SUMMER GREENS - FROM CAPE TOWN STATION TOP DECK, TURN LEFT INTO OSWALD PIROW STREET, AT OFF-RAMP TO N1 TURN RIGHT AND PROCEED ALONG THE N1 TILL THE EXIT 10 FOR THE N7 CONTINUE ALONG N7 AND TURN LEFT INTO BOSMANSDAMRAOD AND LEFT INTO SUMMER GREENS DRIVE TERMINATE JOURNEY AT THE TAXI DROP OFF POINT AT 7-ELEVEN. RETURN TO CAPE TOWN AS FOLLOWS: PROCESS ALONG SUMMER GREENS DRIVE TURN RIGHT INTO MONTAGUE DRIVE LEFT INTO FREEDOM WAY LEFT INTO KOEBERG ROAD, LEFT INTO VOORTREKKER ROAD RIGHT INTO STATION ROAD DROP OFF PASSENGERS AT MAITLAND STATION AND RETURN TO VOORTREKKER ROAD INTO ALBERT ROAD, LEFT INTO RUSSEL STREET, RIGHT INTO OSWALD PIROW STREET TURN LEFT ONTO TOP DECK TAXI INTERCHANGE CAPE TOWN STATION.

M14 - CAPE TOWN - BROOKLYN, RUGBY, CAMBRIDGE - DEPART CAPE TOWN STATION DECK, LEFT INTO OSWALD PIROW, RIGHT ONTO N1, LEFT INTO SECTION STREET, LEFT INTO KINGS ROAD, RIGHT INTO VAN RIEBEEECK ROAD, LEFT INTO KOEBERGS ROAD OR CONTINUE ALONG KINGS ROAD, TURN RIGHT INTO JUSTIN STREET, LEFT INTO KOEBERG ROAD, CONTINUE ALONG KOERBERG ROAD TILL CAMBRIDGE CENTRE POINT AND RETURN ALONG KOERBERG ROAD TO MAITLAND STATION, TURN LEFT INTO CORONATION ROAD OR ROYAL ROAD OR VOORTEKKER ROAD, TURN RIGHT INTO STATION ROAD. DROP OFF PASSENGERS AND RETURN EITHER VIA VOORTREKKER ROAD INTO ALBERT ROAD AT SALT RIVER TRAFFIC CIRCLE INTO ALBERT ROAD, LEFT INTO RUSSEL STREET RIGHT INTO OSWALD PIROW STREET, LEFT ONTO CAPE TOWN STATION DECK TAXI INTERCHANGE.

Q1 - CAPE TOWN - BELLVILLE VOORTREKKER ROAD - FROM CAPE TOWN STATION DECK, LEFT INTO OSWALD PIROW STREET, ON THE N1 HIGHWAY, TURN RIGHT INTO VANGUARD DRIVE, TURN LEFT INTO VOORTREKKER CONTINUE ALONG VOORTREKKER ROAD, DROP OFF AND PICK UPS RIGHT INTO CHARL MALAN STREET TO RANK AT BELLVILLE RAILWAY STATION. DROP OFF ONLY AND RETURN ALONG VOORTREKKER ROAD TO CAPE TOWN STATION DECK.

Q2 - CAPE TOWN - BELLVILLE VIA N1 ROUTE (FULL LOAD) - FROM CAPE TOWN STATION DECK, LEFT INTO OSWALD PIROW STREET, RIGHT INTO N1 HIGHWAY, LEFT INTO DURBAN ROAD RAMP, RIGHT INTO DURBAN ROAD - DROP OFF ONLY, LEFT INTO VOORTREKKER ROAD, RIGHT INTO CHARL MALAN STREET TO RANK AT BELLVILLE RAILWAY STATION AND RETURN ALONG VOORTREKKER ROAD (NO LOADING OF PASSENGERS ON DURBAN ROAD TO BELLVILLE OR FROM BELLVILLE STATION TRANSPORT INTERCHANGE OR VOORTREKKER ROAD TO OTHER BELLVILLE/TYGER VALLEY AREAS.

R78 - CAPE TOWN - CENTURY CITY - FROM CAPE TOWN STATION TRANSPORT INTERCHANGE OFF OSWALD PIROW ROAD, LEFT INTO OSWALD PIROW ROAD, RIGHT ONTO THE N1, ALONG THE N1, LEFT ONTO THE SABLE ROAD OFF-RAMP TURN LEFT INTO SABLE WHICH BECOMES RATANGA ROAD, RIGHT INTO CENTURY CITY PUBLIC TRANSPORT INTERCHANGE OFF RATANGA ROAD AND RETURN ALONG THE SAME ROUTE.

App. No: Applicant:	2020-01-1673 DLALUHLAZA, LUNCEDO	App. Type: Seating Capacity:	Apply for a New Operating Licence 16
ld No:	8409145872086	Address:	HOUSE 14723 MALIFA STREET, BLOEKOMBOS, KRAAIFONTEIN, 7570

Licence No:

#### Scholar

The conveyance of learners from their residences in Paarl, Mbekweni, Wellington, Kraaifontein, Stellenbosch to their respective school(s) West Coast College in Malmesbury & Masibambane Secondary School and return. Timetable --- Morning: 06H00 - 08H30 Afternoon: 12H00 - 16H30

App. No:	2020-01-1680	App. Type:	Apply to Amend an Operating Licence
Applicant:	PETERSEN, CALVYN EDWARD REGINALD	Seating Capacity:	15
ld No:	8102255270080	Address:	Po Box 867, Eikenfontein, Kraaifontein, , 7570

Licence No: 1885647

#### Charter

From holders place of business at 247 3rd Avenue, Eikendal, Kraaifintein to points within The Republic of South Africa and return.

#### Scholar

Conveyance of scholars from their residences in Paarl, Wellington, Mbekweni, Fisantekraal and Kraaifontein to their respective school West Coast College and return.

Timetable:

Morning: 05h30 - 07h50 Afternoon: 15h00 - 17h00

App. No:	2020-01-1685	Арр. Туре:	Apply for a New Operating Licence
Applicant:	PETERSEN, CALVYN EDWARD REGINALD	Seating Capacity:	16

7570

Po Box 867, Eikenfontein, Kraaifontein,

### ld No: 8102255270080

### Licence No:

### Charter

From holders place of business at 247 3rd Avenue, Eikendal to points within The Republic of South Africa and return.

Address:

## Scholar

The conveyance of learners from their residences in Paarl, Mbekweni, Wellington, Agter Paarl, Kraaifontein, Stellenbosch to their respective school(s) West Coast College in Malmesbury and return. Timetable --- Morning: 06H00 - 08H30 Afternoon: 12H00 - 16H30

App. No:	2020-01-1689	App. Type:	Apply for a New Operating Licence
Applicant:	NOBULELANI XAKEKA	Seating Capacity:	15
ld No:	7204260661088	Address:	14697 MALEFA STREET BLOEKOMBOS KRAAIFONTEIN, 7570

### Licence No:

#### Charter

From holders place of business at 14697 MALEFA STREET BLOEKOMBOS KRAAIFONTEIN to points within The Republic of South Africa and return.

App. No: Applicant:	2020-01-1699 MAROBELE, BULELWA	App. Type: Seating Capacity:	Apply for a New Operating Licence 15
ld No:	7309130680083	Address:	14358 Bharu Street, Wallacedene, Kraaifontein, 7570

# Licence No:

#### Charter

From holders place of business at 14358 Bharu Street, Wallacedene, Kraaifontein to points within The Republic of South Africa and return.

A NI.	0000 04 4704	A <b>T</b>	
App. No:	2020-01-1704	Арр. Туре:	Apply to Amend an Operating Licence
Applicant:	NDAWUNI, NONTOYAKHE MIRRIAM	Seating Capacity:	15
ld No:	6110090514085	Address:	22 Gijima street, White Location, Knysna, 6570
Licence No:	1871413		

# Local Minibus Taxi

867 - KNYSNA - KNYSNA - From Taxi Rank at Knysna to points within the Municipal Area of Knysna and return.

996 - KNYSNA - HORNLEE - Vanaf Taxi Staanplek in Nelsonstraat Knysna, regs in St Georgesstraat, links in Marketstraat, regs in Hoofstraat, wat aansluit met N2, regs met afrit na Hornlee, links in Sunridgestraat, links in Davidsonstraat Hornlee en terug oor dieselfde roete.

998 - KNYSNA - CONCORDIA (KNYSNA) - Vanaf Taxi Staanplek te Nelsonstraat Knysna, regs in St Georgesstraat, regs in Greystraat, regop verby Witlokasie na Concordia (Knysna) en terug oor dieselfde roete.

999 - KNYSNA - KEURHOEK - Vanaf Taxi Staanplek in Nelsonstraat Knysna, regs in St Georgesstraat, regs in Greystraat, links in aansluiting met N2, langs N2 vir 8 Km tot afrit na Keurhoek Woongebied en terug oor dieselfde roete.

W42 - KNYSNA - SEDGEFIELD - From Knysna Taxi Rank in Nelson Street onto N2 to Sedgefield Taxi Rank in Vink Street and return.

### Long Distance (Unscheduled)

997 - KNYSNA - NEKKIES - Vanaf Taxi Staanplek in Nelsonstraat Knysna, regs in St Georgesstraat, links in Marketstraat, regs in Hoofstraat, wat aansluit met N2, links met N2, links met afrit na Nekkies, links in Unionweg, tot by aflaai punt in Nekkies en terug oor dieselfde roete.

P24 - KNYSNA - PLETTENBERG BAY - FROM TAXI RANK IN NELSON STREET, KNYSNA ALONG THE N2 TO PLETTENBERG BAY, TURN OFF FOR KWANOKUTHULA, RIGHT TO SHUBA STREET DROP OFF IN KWANOKUTHULA TAXI RANK AND RETURN TO KNYSNA WITH THE SAME ROUTE NO PASSENGERS TO BE PICKED UP, ONLY DROP OFF AND RETURN BACK.

P81 - KNYSNA SANLAM TAXI RANK - EAST LONDON - FROM SANLAM TAXI RANK IN KNYSNA JOIN THE N2 VIA PLETTENBERG BAY VIA HUMANSDORP VIA JEFFREYS BAY VIA PORT ELIZABETH VIA PORT ALFRED PROCEED TO EAST LONDON TAXI RANK DROP OFF.

P83 - KNYSNA SANLAM TAXI RANK - QUEENSTOWN - FROM SANLAM TAXI RANK IN KNYSNA JOIN N2 PASS PLETTENBERG BAY PASS HUMANSDORP PASS JEFFREYS BAY PASS PORT ELIZABETH PASS GRAHAMSTOWN PASS FORT BEAUFORT PASS SEYMOUR PASS WHITTLESEA PROCEED TO QUEENSTOWN TAXI RANK DROP OFF AND RETURN.

P85 - KNYSNA SANLAM TAXI RANK - UMTATA - FROM SANLAM TAXI RANK IN KNYSNA TURN LEFT TO JOIN THE N2 PASS PLETTENBERG BAY PASS HUMANSDORP PASS JEFFREYS BAY PASS GRAHAMSTOWN PASS FORT BEAUFORT PASS CATHCART PASS COFIMVABA PASS ENGCOBO PROCEED TO UMTATA TAXI RANK DROP OFF AND RETURN.

P86 - KNYSNA SANLAM TAXI RANK - PORT ELIZABETH - FROM SANLAM TAXI RANK IN KNYSNA TURN LEFT TO N2 VIA PLETTENBERG BAY VIA HUMANSDORP VIA JEFFREYS BAY PROCEED TO PORT ELIZABETH TURN LEFT TO STRUANDALE ROAD TO DAKU ROAD TO NJOLI SQUARE TAXI RANK DROP OFF.

T88 - KNYSNA - KHAYELITSHA, SITE B - From Sanlam Taxi Rank in Knysna turn left join N2 via Sedgefield via Wilderness via George via Mosselbay via Albertinia via Riversdale via Swellendam via Riviersonderend via Somerset West and proceed to Khayalitsha Taxi Rank, Site B, drop off and return.

U47 - SANLAM TAXI RANK - QUMBU - From Sanlam Taxi Rank in Knysna turn left join N2 pass Plettenberg Bay pass Humansdorp pass Jeffreys Bay pass Port Elizabeth pass Grahamstown pass Peddie pass King Williams Town pass Komga pass Butterworth pass Idutywa pass Umtata pass Tsolo proceed to Qumbu drop-off and pick- up and return along the same route.

U49 - SANLAM TAXI RANK - LADY FRERE - From Sanlam Taxi Rank in Knysna turn right join N2 pass Wilderness pass George pass Uniondale pass Willowmore pass Aberdeen pass Graaff-Reinet pass Cradock pass Tarkastad pass Queenstown proceed to Lady Frere drop-off and pick-up and return along the same route.

#### Scholar

The conveyance of learners from their residences in Concordia, White Location to their respective school(s) Thembelitsha Primary, Fraaisig Primary School and return. Timetable --- Morning : 07h00 - 08h00 Afternoon : 13h00 - 16h00

App. No:	2020-01-1708	Арр. Туре:	Apply for a New Operating Licence
Applicant:	MGANGENI, BEN	Seating Capacity:	15
ld No:	6404046820088	Address:	NY 61 - No.79, Guguletu, 7750
Licence No:			

### Charter

From holders place of business at NY 61- NO 79, GUGULETHU, 7750 to points within The Republic of South Africa and return.

App. No: Applicant:	2020-01-1710 MAROBELE, JUSTICE LEFU	App. Type: Seating Capacity:	Apply for a New Operating Licence 15
ld No:	7004215636080	Address:	14358 BARU STREET, WALLACEDENE, KRAAIFONTEIN, 7576

### Licence No:

#### Charter

From holders place of business at 14358 Bharu Street, Wallacedene, Kraaifontein to points within The Republic of South Africa and return.

App. No: Applicant:	2020-01-1716 RIVVER TRANSPORT (PYT) LTD	App. Type: Seating Capacity:	Apply to Amend an Operating Licence 15
ld No:	201854202807	Address:	72 5TH AVENUE, RETREAT, CAPE TOWN, 7945

### Licence No: 1908408

# Charter

Authority text to be copied/completed from previous issue of operating licence....

# Staff

Authority text to be copied/completed from previous issue of operating licence....

The conveyance of staff or employees from their residences in Gugulethu, Cross roads, Khayelitsha, Delft, Belhar, Macassar, Samora Machel, Capricon, Mannenberg, Mitchells Plain, Paarl Ravensmead, Retreat, Steenberg, Grassy park, Strandfontein, Pelican Park, Parklands, Green Point, Sea Point, Brooklyn, Maitland, Cape Town Goodwwod, Lotus River Fish Hook, Simons Town, lavender Hill, Athlone, and Muizenberg to place(s of employement at Life and Branf Portfolio, 119 Roodebloem Road, Woodstock, Cape Town and return. Timetable --- Monday to Sunday: Pick Up 23H00 and drop off 01H00

App. No:	2020-01-1718	Арр. Туре:	Apply for a New Operating Licence
Applicant:	GOQA, EDWARD	Seating Capacity:	15
ld No:	8009225990087	Address:	16367 Babalaza Street, Bloekombos, Kraaifontein, 7570

### Licence No:

# Charter

From holders place of business at 16367 Babaloza Street, Bloekombos to points within The Republic of South Africa and return.

### Scholar

The conveyance of learners from their residences in Paarl, Mbekweni, Wellington, Agter Paarl, Kraaifontein, Stellenbosch to their respective school(s) West Coast College in Malmesbury and return. Timetable --- Morning: 06H00 - 08H30 Afternoon: 12H00 - 16H30

App. No:	2020-01-1720	App. Type:	Apply for a New Operating Licence
Applicant:	RIVVER TRANSPORT	Seating Capacity:	7
ld No:	(PYT) LTD 201854202807	Address:	72 5TH AVENUE, RETREAT, CAPE TOWN, 7945

# Licence No:

### Charter

From holders place of business at 72 5th Avenue, Retreat to points within The Republic of South Africa and return.

### Staff

The conveyance of staff or employees from their residences in Gugulethu, Cross roads, Khayelitsha, Delft, Belhar, Macassar, Samora Machel, Capricon, Mannenberg, Mitchells Plain, Paarl Ravensmead, Retreat, Steenberg, Grassy park, Strandfontein, Pelican Park, Parklands, Green Point, Sea Point, Brooklyn, Maitland, Cape Town Goodwwod, Lotus River Fish Hook, Simons Town, lavender Hill, Athlone, and Muizenberg to place(s of employement at Life and Brand Portfolio, 119 Roodebloem Road, Woodstock, Cape Town and return. Timetable --- Monday to Sunday: Pick Up 23H00 and drop off 01H00

App. No:	2020-01-1721	Арр. Туре:	Apply to Amend an Operating Licence
Applicant:	GOQA, EDWARD	Seating Capacity:	15
ld No:	8009225990087	Address:	16367 Babalaza Street, Bloekombos, Kraaifontein, 7570

Licence No: 1791059

# Local Minibus Taxi

1 - BELLVILLE - DURBANVILLE - From Taxi Rank at Bellville, left into Station Road, right into Durban Road which becomes Willie van Schoor Road, left into Bill Bezuidenhout Road, right into Tyger Valley Centre, right into Old Oak Road, left into Durbanville Road, right into Wellington Road, left into New Street, right into Durbanville Taxi Rank and return along the same route.

175 - BELLVILLE - EVERSDAL - Vanaf Taxi Staanplek te Bellville, in Charl Malanstraat, regs in Voortrekkerweg, links met Ou Paarlweg, links in Bill Bezuidenhout Rylaan, regs in Suikerbossiestraat, links in Old Oakweg, regs in Panoramaweg, links in Mountainview, regs in Edelweisstraat, regs in Kendalweg, regs in Sondal oor Eversdalweg in Mopaniestraat, links in Bethaniestraat, regs in Vyeboomstraat Eversdal en terug soos volg: regs in Hebronstraat, oor Eversdalweg, in Chanteleur oor Mountainview in Panoramaweg, oor Old Oakweg, in Sonneblomstraat, links in Bill Bezuidenhout Rylaan, regs in Ou Paarlweg, regs in Voortrekkerweg, links in Charl Malanstraat na Staanplek te Bellville Spoorwegstasie.

2 - BELLVILLE - NYANGA - From Taxi Rank at Bellville, right into Charl Malan Street, right into Belrail Road, right into Modderdam Road, left into Borchards Quarry Road, right into NY 108, left into Owen Road, left into Millers Road, right into Zwelitsha Drive, right into Sithandathu Road to Nyanga Taxi Rank and return along the same route.

4 - BELLVILLE - MOWBRAY - From the Taxi Rank at Bellville, right into Charl Malan Street, right into Belrail Road, right into Modderdam Road which becomes Duinefontein Road, right into Klipfontein Road, along Klipfontein Road which becomes Durban Road to Taxi Rank at Mowbray Railway Station and return along the same route.

40 - BELLVILLE - WALLACEDENE - From Taxi Rank at Bellville Railway Station, right into Charl Malan Street, right into Voortrekker Road, left into Old Paarl Road past Brackenfell, Northpine, Scottsdene to Wallacedene turn-off to Taxi Rank Wallacedene and return along the same route.

404 - BELLVILLE - BLOEKOMBOS - From Bellville Taxi Rank Bellville, into Charl Malan Street, right into Voortrekker Road, left into Old Paarl Road, right into Northpine Drive, into Buitensingel, into Park Ave, into Boesak Street, right into first gate to Wallacedene, into second gate into Bloekombos and return along the same route.

405 - BELLVILLE - BLOEKOMBOS - From Bellville Taxi Rank Bellville, into Charl Malan Street, right into Voortrekker Road, left into Old Paarl Road, right into Botfontein Road, left into Boesak Street, right into first gate at Wallacedene, into second gate at Bloekombos and return along the same route.

601 - BELLVILLE - WELGEMOED - From Taxi Rank at Bellville, into Station Road, right into Durban Road, left into A J West Road, left into Market Street, right into Landros Street, left into Voortrekker Road, right into Lincoln Ave, left into Frans Conradie Drive, right into Mike Pienaar Drive, left at Karl Bremer to drop-off and pick-up, left into Mike Pienaar, into Jip De Jager Drive, right into Van Riebeeckhof Road to Welgedacht Welgemoed to drop-off and pick-up only and return along the same route.

602 - BELLVILLE - WELGEMOED - From Taxi Rank at Bellville, into Station Road, right into Durban Road, left into A J West Road, left into Market Street, right into Landros Street, left into Voortrekker Road, right into Lincoln Ave, left into Hendrik Vervoed Road, right into Jip De Jager Drive, right into Van Riebeeckhof Road to Welgedacht Welgemoed to drop-off and pick-up only and return along the same route.

F77 - BELLVILLE - MITCHELL'S PLAIN - From Taxi Rank in Bellville, into Charl Malan Street, right into Voortrekker Road, right into R300, along R300, left into AZ Berman Road, right into Imperial Road, right into First Avenue to Mitchells Plain Taxi Rank Mitchells Plain and return along the same route.

H56 - BELLVILLE - HERMANUS - Vanaf huurmotorstaanplek te Bellville, Charl Malanstraat regs in Voortrekkerstraat, regs in R300 links N2, gaan voort op N2 na Somerset Wes, Grabouw, Botrivier links in Hawston, Zwelihle na Hermanus huurmotorstaanplek en terug.

H57 - BELLVILLE - WORCESTER - Vanaf huurmotorstaanplek te Bellville, links in Charl Malanstraat regs in Voortrekkerstraat, links in R300, Kuilsrivier Snelweg regs N1 verby Paarl tot by eerste robot by Worcester waar regs gedraai word in Brandwaghtweg, langs Rabielaan, links in Tulbaghstraat tot by huurmotorstaanplek te hoek van Baring & Tulbaghstrate te Worcester en terug.

K57 - BELLVILLE - LOWER CROSS ROADS - FROM TAXI RANK AT BELLVILLE, RIGHT INTO CHARL MALAN STREET, RIGHT INTO BELRAIL ROAD RIGHT INTO MODDERDAM ROAD, LEFT INTO BORCHARDS QUARRY ROAD, RIGHT INTO NY108, LEFT INTO OWEN ROAD, LEFT INTO M5 DRIVE PROCEED TO PHILLIP NGULUBE ROAD, LEFT SYMPHONY ROAD, PROCEED RIGHT STOCK ROAD, LEFT NGWEBEBA ROAD AND RETURN THE SAME ROUTE.

K91 - BELLVILLE - GEORGE - FROM BELLVILLE INTERCHANGE, RIGHT INTO VOORTREKKER ROAD, R300, N2, SOMERSET WEST, GRABOUW, CALEDON, HEIDELBERG, MOSSELBAY TO GEORGE TAXI RANF AND RETURN ALONG THE SAME ROUTE.

K92 - BELLVILLE - STELLENBOSCH - FROM BELLVILLE INTERCHANGE LEFT INTO MODDERDAM ROAD, RIGHT INTO VOORTREKKER ROAD, THAT BECOMES STRAND STREET, LEFT INTO LABELLA ROAD, RIGHT INTO BOTTELARY ROAD, RIGHT INTO R304, JOINS BIRD ROAD, TO TAXI RANK AND RETURN ALONG THE SAME ROUTE.

N88 - BELLVILLE - WORCESTER - FROM BELLVILLE INTERCHANGE, VOORTREKKER, RIGHT DURBAN ROAD VIA N1, PAARL, WORCESTER, ROBERTSON, MONTAGUE TO ASHTON TAXI RANK AND RETURN ALONG THE SAME ROUTE.

P51 - BELLVILLE - LANGA - FROM BELLVILLE TAXI RANK, CHARL MALAN STREET, LEFT VOORTREKKER ROAD, LEFT VANGUARD DRIVE, RIGHT TO LANGA TAXI RANK AND RETURN ALONG THE SAME ROUTE.

P54 - BELLVILLE - CAPE GATE MALL - FROM BELLVILLE PUBLIC TRANSPORT INTERCHANGE, RIGHT INTO CHARL MALAN LEFT VOORTREKKER RIGHT INTO DURBAN ROAD, RIGHT INTO N1, LEFT INTO OKAVANGO ROAD, RIGHT INTO CAPE GATE CENTRE AND RETURN ALONG THE SAME ROUTE.

P55 - BELLVILLE - TYGERVALLEY CENTRE - FROM BELLVILLE PUBLIC TRANSPORT INTERCHANGE, LEFT INTO BELRAIL ROAD, RIGHT INTO CHARL MALAN, LEFTINTO VOORTREKKER ROAD, RIGHT INTO DURBAN ROAD, PROCEED ALONG DURBAN ROAD WHICH BECOMES WILLIE VAN SCHOOR AVENUE, LEFT INTO BILL BEZUIDENHOUT RIGHT INTO TYGERBERG VALLEI ROAD, STRAIGHT INTO BRIDAL CLOSE (DROP OFF ONLY) AT TYGER FALLS WATERFRONT PROCEED TO WILLOWBRIDGE SHOPPING CENTRE (DROP OFF ONLY) AND RIGHT INTO TYGERVALLEY MALL AND RETURN ALONG THE SAME ROUTE..

P56 - BELLVILLE - VREDEKLOOF - FROM BELLVILLE PUBLIC TRANSPORT INTERCHANGE, BELLRAIL ROAD, LEFT MODDERDAM ROAD, RIGHT VOORTREKKER ROAD, LEFT INTO OLD PAARL, LEFT INTO BILL BEZUIDENHOUT, RIGHT INTO SUIKERBOSSIE ROAD, LEFT INTO OLD OAK, RIGHT INTO EVERSDAL/STELLENRYK, RIGHT INTO DE BRON, RIGHT INTO VREDEKLOOF, LEFT INTO BOULEVARD ROAD RIGHT INTO DE BRON ROAD AND RETURN ALONG THE SAME ROUTE.

P72 - BELLVILLE - SAMORA - FROM BELLVILLE INTERCHANGE RIGHT INTO BELLRAIL ROAD, MODDERDAM ROAD, LEFT INTO BORCHARDS QUARRY, RIGHT MILLER N5, RIGHT NY6 LEFT NY 108, LEFT INTO NY1, RIGHT LANSDOWNE LEFT IN DUINEFONTEIN EXT, LEFT INTO VANGUARD DRIVE, LEFT INTO OLIVER TAMBO DRIVE TO RANK AND RETURN ALONG THE SAME ROUTE.

Q56 - BELLVILLE - LOWER CROSS ROADS - FROM BELLVILLE INTERCHANGE MODDERDAM ROAD, LEFT STELLENBOSCH ROAD, RIGHT TO M171 TO SYMPHONY WAY TURN LEFT NONDLWANA ROAD NTLOYIYA ROAD RIGHT QAQNZI STREET, LEFT TO LOWER CROSS ROADS TAXI RANK.

Q74 - BELLVILLE - CERES - FROM BELLVILLE TAXI RANK CHARL MALAN ROAD, VOORTREKKER ROAD, R300, N1, KLAPMUTS ROAD TO WELLINGTON ROAD, R303 PAST HERMON, TULBAGH, WOLSELY TO CERES AND RETURN ALONG THE SAME ROUTE. DROP OFF ONLY.

R94 - BELLVILLE - ROBERTSON - FROM BELLVILLE STATION TRANSPORT INTERCHANGE OFF BELLRAIL ROAD, LEFT INTO BELLRAIL ROAD, RIGHT INTO CHARL MALAN STREET, LEFT INTO VOORTREKKER ROAD, RIGHT INTO DURBAN ROAD, (NO PICK UP & DROP OFFS) RIGHT ONTO N1 OFF - RAMP ONTO THE N1, VIA HOOG STREET, LEFT INTO HOOG STREET, VIA WORCESTER, VIA R60 RIGHT INTO ROBERTSON TAXI RANK AND RETURN ALONG THE SAME ROUTE.

U58 - BELLVILLE - VILLIERSDORP - From Bellville Station Transport, right into Bellrail Road, left into Robert Sobukwe Road, right into Voortrekker Road which becomes Strand Road, which becomes Van Riebeeck Road (R102) left onto the N2 proceed straight along the N2 to Grabouw to Villiersdorp and return along the same route

U59 - BELLVILLE - MOORREESBURG - From Bellville Station Transport, left into Bellrail Road, right Charl Malan, left into Voortrekker Road, right into Durban Road, left onto N1 Off - Ramp onto N1 proceed straight along the N1, right onto N7 Off - Ramp onto the N7 proceed straight along the N7 to Malmesbury to Moorreesburg and return along the same route.

U61 - BELLVILLE - BONNIEVALE - From Bellville Station Transport, left into Bellrail Road, right Charl Malan, left into Voortrekker Road, right into Durban Road, right onto N1 Off - Ramp onto N1 proceed straight along the N1 to Paarl, Worcester, Robertson past Ashton turn right to Bonnievale and return along the same route.

V89 - BELLVILLE - VREDENDAL - From Bellville Station Transport Interchange off Bellrail Road, left into Bellrail Road, right into Charl Malan Street, left into Voortrekker Road, right into Durban Road, (No Pick Up & Drop Offs) left onto N1 Off- Ramp onto the N1, proceed along the N1 right onto N7 Off-Ramp onto N7 proceed straight along the N7 towards Malmesbury, Moorreesburg, Piketberg, Citrusdal, Clanwilliams Town, Klawer to Vredendal and return along the same route.

# Long Distance (Unscheduled)

G30 - BELLVILLE - UMTATA - Vanaf Taxi Staanplek te Bellville, in Charl Malanstraat, regs in Voortrekkerstraat, links in R300, regs in N1, langs N1 tot by Beaufort-Wes, regs in R61, langs R61 tot by Aberdeen, links in R57 tot by Graaff-Reinet, regs in R62, in R61 tot by Taxi Staanplek te Umtata en terug oor dieselfde roete.

H56 - BELLVILLE - HERMANUS - Vanaf huurmotorstaanplek te Bellville, Charl Malanstraat regs in Voortrekkerstraat, regs in R300 links N2, gaan voort op N2 na Somerset Wes, Grabouw, Botrivier links in Hawston, Zwelihle na Hermanus huurmotorstaanplek en terug.

H57 - BELLVILLE - WORCESTER - Vanaf huurmotorstaanplek te Bellville, links in Charl Malanstraat regs in Voortrekkerstraat, links in R300, Kuilsrivier Snelweg regs N1 verby Paarl tot by eerste robot by Worcester waar regs gedraai word in Brandwaghtweg, langs Rabielaan, links in Tulbaghstraat tot by huurmotorstaanplek te hoek van Baring & Tulbaghstrate te Worcester en terug.

J23 - BELLVILLE - EAST LONDON - From Bellville taxi rank into Charl Malan, right Voortrekker Road, right R300, left N2, proceed on N2 past Somerst West, Grabouw, Caledon, Riviersonderend, Riversdal, Mossel Bay, George, Knysna, Plettenberg Bay, Humansdorp, Port Elizabeth, Grahamstown into R72, along R72 to taxi rank in East London and return along the same route.

K90 - BELLVILLE - KING WILLIAM'S TOWN - BELLVILLE - CHARL MALAN (RT) VOORTREKKER ROAD (LT) R300 - (RT) N1 PROCEED OVER N1 PAST PAARL, WORCESTER, DE DOORNS, TOUWSRIVER, LAINGSBURG, BEAUFORT WEST, (RT) INTO R61 PAST ABERDEEN, GRAAFF REINET, PROCEED PAST BEDFORD, ADELAIDE, FORT BEAUFORT, PROCEED OVER R63 TURN - (LT) HIGH STREET TO ALICE TAXI RANK. (LT) R63 TO KEISKAMMAHOEK TAXI RANK OPPOSITE POST OFFICE. PROCEED WITH R352 TO TANDALA - (LT) N2. PROCEED ALONG N2 (RT) TO WELLINGTON STREET TO KING WILLIAMS TOWN TAXI RANK. RETURN ALONG THE SAME ROUTE.

K91 - BELLVILLE - GEORGE - FROM BELLVILLE INTERCHANGE, RIGHT INTO VOORTREKKER ROAD, R300, N2, SOMERSET WEST, GRABOUW, CALEDON, HEIDELBERG, MOSSELBAY TO GEORGE TAXI RAN⊬ AND RETURN ALONG THE SAME ROUTE.

K92 - BELLVILLE - STELLENBOSCH - FROM BELLVILLE INTERCHANGE LEFT INTO MODDERDAM ROAD, RIGHT INTO VOORTREKKER ROAD, THAT BECOMES STRAND STREET, LEFT INTO LABELLA ROAD, RIGHT INTO BOTTELARY ROAD, RIGHT INTO R304, JOINS BIRD ROAD, TO TAXI RANK AND RETURN ALONG THE SAME ROUTE.

N88 - BELLVILLE - WORCESTER - FROM BELLVILLE INTERCHANGE, VOORTREKKER, RIGHT DURBAN ROAD VIA N1, PAARL, WORCESTER, ROBERTSON, MONTAGUE TO ASHTON TAXI RANK AND RETURN ALONG THE SAME ROUTE.

Q74 - BELLVILLE - CERES - FROM BELLVILLE TAXI RANK CHARL MALAN ROAD, VOORTREKKER ROAD, R300, N1, KLAPMUTS ROAD TO WELLINGTON ROAD, R303 PAST HERMON, TULBAGH, WOLSELY TO CERES AND RETURN ALONG THE SAME ROUTE. DROP OFF ONLY.

R93 - BELLVILLE - MALMESBURY - FROM BELLVILLE STATION TRANSPORT INTERCHANGE OFF BELLRAIL ROAD, LEFT INTO BELLRAIL ROAD, RIGHT INTO CHARL MALAN STREET, LEFT INTO VOORTREKKER ROAD, RIGHT INTO DURBAN ROAD, (NO PICK UP & DROP OFFS) LEFT ONTO N1 OFF -RAMP ONTO THE N1 PROCEED ALONG THE N1 RIGHT ONTO N7 OFF - RAMP ONTO N7 PROCEED STRAIGHT ALONG THE N7 TOWARDS MALMESBURY TAXI RANK AND RETURN ALONG THE SAME ROUTE.

R94 - BELLVILLE - ROBERTSON - FROM BELLVILLE STATION TRANSPORT INTERCHANGE OFF BELLRAIL ROAD, LEFT INTO BELLRAIL ROAD, RIGHT INTO CHARL MALAN STREET, LEFT INTO VOORTREKKER ROAD, RIGHT INTO DURBAN ROAD, (NO PICK UP & DROP OFFS) RIGHT ONTO N1 OFF - RAMP ONTO THE N1, VIA HOOG STREET, LEFT INTO HOOG STREET, VIA WORCESTER, VIA R60 RIGHT INTO ROBERTSON TAXI RANK AND RETURN ALONG THE SAME ROUTE.

T10 - BELLVILLE - IDUTYWA - From Bellville Station Transport Interchange off Bellrail Road, left into Bellrail Road, right into Charl Malan Street, left into Voortrekker Road, right into Durban Road, (No pick up and drop offs) right onto N1 off-ramp onto the N1, via Paarl, Worcester, Laingsburg, Beaufort West, Aberdeen, Graaf Reinet, Cradock, Tarkastad, Queenstown, Cofimvaba, Tsomo, Ngqamakwe, Butterworth to Idutywa and return along the same route.

T11 - BELLVILLE - MATATIELE - From Bellville Station Transport Interchange off Bellrail Road, left into Bellrail Road, right into Charl Malan Street, left into Voortrekker Road, right into Durban Road, (No pick up and drop offs) right onto N1 off-ramp onto the N1, via Paarl, Worcester, Laingsburg, Beaufort West, Three Sisters, Richmond, Hanover, Middelburg, Steynsburg, Molteno, Dordrecht, Elliot, Ugie, Maclear, Mount Fletcher to Matatiele and return along the same route.

T12 - BELLVILLE - CALA - From Bellville Station Transport Interchange off Bellrail Road, left into Bellrail Road, right into Charl Malan Street, left into Voortrekker Road, right into Durban Road, (No pick up and drop offs) right onto N1 off-ramp onto the N1, via Paarl, Worcester, Laingsburg, Beaufort West, Aberdeen, Graaf Reinet, Cradock, Tarkastad, Queenstown, Lady Frere to Cala and return alont the same route.

T13 - BELLVILLE - WILLOWVALE - From Bellville Station Transport Interchange off Bellrail Road, left into Bellrail Road, right into Charl Malan Street, left into Voortrekker Road, right into Durban Road, (No pick up and drop offs) right onto N1 off-ramp onto the N1, via Paarl, Worcester, Laingsburg, Beaufort West, Aberdeen, Graaf Reinet, Cradock, Tarkastad, Queenstown, Cofimvaba, Tsomo, Ngqamakwe, Centane to Willowvale and return along the same route.

T14 - BELLVILLE - UMTATA - From Bellville Station Transport Interchange off Bellrail Road, left into Bellrail Road, right into Charl Malan Street, left into Voortrekker Road, right into Durban Road, (No pick up and drop offs) right onto N1 off-ramp onto the N1, via Paarl, Worcester, Laingsburg, Beaufort West, Aberdeen, Graaf Reinet, Cradock, Tarkastad, Queenstown, Cofimvaba, Tsomo, Ngqamakwe, Centane, Willowvale, Idutywa, Elliotdale, Mqanduli to Umtata and return along the same route.

T16 - BELLVILLE - PORT ELIZABETH - From Bellville Station Transport Interchange off Bellrail Road, left into Bellrail Road, right into Charl Malan Street, left into Voortrekker Road, right into Durban Road, (No pick up and drop offs) right onto N1 off-ramp onto the N1, via Paarl, Worcester, Ashton, Swellendam, Heidelberg, George, Knysna, Plettenberg Bay to Port Elizabeth and return along the same route.

T3 - BELLVILLE MATATIELE - From Bellville station Transport interchange off Bellrail Road, left into Bellrail Road, right into Charl Malan Street, left into Voortrekker Road, right into Durban Road, (No pick up and drop offs) right onto N1 off-ramp onto the N1via Paarl, Worcester, Laingsburg, Beaufort West, aberdeen, Graaf Reinet, Middelburg, Steynsburg, Molteno, Dordrecht, Indwe, Elliot, Ugie, Maclear, Mount Fletcher to Matatiele and return along the same route.

T4 - BELLVILLE - MATATIELE - From Bellville Station Transport Interchange off Bellrail Road, left into Bellrail Road, right into Charl Malan Street, left into Voortrekker Road, right into Durban Road, (No pick up and drop offs) right onto N1 off-ramp onto the N1, via Paarl, Worcester, Laingsburg, Beaufort West, Aberdeen, Graaf Reinet, Cradock, Tarkastad, Queenstown, Lady Frere, Cala, Elliot, Ugie, Maclear, Mount Fletcher to Matatiele and returm along the same route.

T5 - BELLVILLE - UMTATA - From Bellville Station Transport Interchange off Bellrail Road, left into Bellrail Road, right into Charl Malan Street, left into Voortrekker Road, right into Durban Road, (No pick up and drop offs) right onto N1 off-ramp onto the N1, via Paarl, Worcester, Laingsburg, Beaufort West, Aberdeen, Graaf Reinet, Middelburg, Steynsburg, Cradock, Sada, queenstown, Lady Frere, Cofimvaba, Tsomo, Engcobo, Dordrecht, Indwe, Ugie, Maclear, Tsolo, Qumbu, Mount Frere, Mount Fletcher, Matatiele, Kokstad, Pearston, Adelaide, Fort Beaufort, Alice, Peddie, King Williamstown, East London, Butterworth, Centane, Idutywa, Willowvale to Umtata and return along the same route.

T6 - BELLVILLE - KING WILLIAMS TOWN - From Bellville Station Transport Interchange off Bellrail Road, left into Bellrail Road, right into Charl Malan Street, left into Voortrekker Road, right into Durban Road, (No pick up and drop offs) right onto N1 off-ramp onto the N1, via Paarl, Worcester, Laingsburg, Beaufort West, Aberdeen, Graaf Reinet, Cradock, Tarkastad, Queenstown, Cathcart, Stutterheim to King Williams Town and return along the same route.

T7 - BELLVILLE - STERKSPRUIT - From Bellville Station Transport Interchange off Bellrail Road, left into Bellrail Road, right into Charl Malan Street, left into Voortrekker Road, right into Durban Road, (No pick up and drop offs) right onto N1 off-ramp onto the N1, via Paarl, Worcester, Laingsburg, Beaufort West, Three Sisters, Richmond, Hanover, Venterstad, Burgersdorp, Aliwal North to Sterkspruit and return along the same route.

T8 - BELLVILLE - LADY FRERE - From Bellville Station Transport Interchange off Bellrail Road, left into Bellrail Road, right into Charl Malan Street, left into Voortrekker Road, right into Durban Road, (No pick up and drop offs) right onto N1 off-ramp onto the N1, via Paarl, Worcester, Laingsburg, Beaufort West, Aberdeen, Graaf Reinet, Cradock, Tarkastad, Queenstown to Lady Frere and return along the same route.

U58 - BELLVILLE - VILLIERSDORP - From Bellville Station Transport, right into Bellrail Road, left into Robert Sobukwe Road, right into Voortrekker Road which becomes Strand Road, which becomes Van Riebeeck Road (R102) left onto the N2 proceed straight along the N2 to Grabouw to Villiersdorp and return along the same route.

U59 - BELLVILLE - MOORREESBURG - From Bellville Station Transport, left into Bellrail Road, right Charl Malan, left into Voortrekker Road, right into Durban Road, left onto N1 Off - Ramp onto N1 proceed straight along the N1, right onto N7 Off - Ramp onto the N7 proceed straight along the N7 to Malmesbury to Moorreesburg and return along the same route.

U61 - BELLVILLE - BONNIEVALE - From Bellville Station Transport, left into Bellrail Road, right Charl Malan, left into Voortrekker Road, right into Durban Road, right onto N1 Off - Ramp onto N1 proceed straight along the N1 to Paarl, Worcester, Robertson past Ashton turn right to Bonnievale and return along the same route.

U63 - BELLVILLE - POLOKWANE - From Bellville Station Transport, left into Bellrail Road, right Charl Malan, left into Voortrekker Road, right into Durban Road, right onto N1 Off - Ramp onto N1 proceed straight along the N1 to Paarl, Worcester, Laingsburg, Beaufort West, Three Sisters, Richmond, Hanover, Colesburg, Bloemfontein, Kroonstad, Johannesburg, Pretoria to Polokwane and return along the same route.

U64 - BELLVILLE - DURBAN - From Bellville Station Transport, left into Bellrail Road, right Charl Malan, left into Voortrekker Road, right into Durban Road, right onto N1 Off - Ramp onto N1 proceed straight along the N1 to Paarl, Worcester, Laingsburg, Beaufort West, Richmond, Hanover, Middelburg, Steynsburg, Molteno, Dodrecht, Indwe, Elliot, Ugie, Maclear, Mount Fletcher, Matatiele, Kokstad to Durban and return along the same route.

V89 - BELLVILLE - VREDENDAL - From Bellville Station Transport Interchange off Bellrail Road, left into Bellrail Road, right into Charl Malan Street, left into Voortrekker Road, right into Durban Road, (No Pick Up & Drop Offs) left onto N1 Off- Ramp onto the N1, proceed along the N1 right onto N7 Off-Ramp onto N7 proceed straight along the N7 towards Malmesbury, Moorreesburg, Piketberg, Citrusdal, Clanwilliams Town, Klawer to Vredendal and return along the same route.

#### Scholar

The conveyance of learners from their residences in Paarl, Mbekweni, Wellington, Agter Paarl, Kraaifontein, Stellenbosch to their respective school(s) West Coast College in Malmesbury and return. Timetable --- Morning: 06H00 - 08H30 Afternoon: 12H00 - 16H30

App. No:	2020-01-1722	App. Type:	Apply to Amend an Operating Licence
Applicant:	DU PLOOY, TASWELL WARREN	Seating Capacity:	15
ld No: Licence No:	8410135167081 1827944	Address:	72 Fifth Avenue, Retreat, 7945

# Charter

**Charter Transport Services** 

#### Local Minibus Taxi

20 - WYNBERG MAIN ROAD - CAPE TOWN - From Taxi Rank at Wynberg Railway Station, into Maynard Road, right into Main Road, along Main Road through Kenilworth, Claremont, Newlands, Rondebosch, Rosebank, Mowbray, Observatory, Salt River, along Victoria Road Woodstock, Sir Lowry Road, right into Oswald Pirow Road, left into Top Deck Cape Town Railway Station drop off only and return.

#### Staff

The conveyance of staff or employees from their residences in Gugulethu, Cross roads, Khayelitsha, Delft, Belhar, Macassar, Samora Machel, Capricon, Mannenberg, Mitchells Plain, Paarl Ravensmead, Retreat, Steenberg, Grassy park, Strandfontein, Pelican Park, Parklands, Green Point, Sea Point, Brooklyn, Maitland, Cape Town Goodwwod, Lotus River Fish Hook, Simons Town, lavender Hill, Athlone, and Muizenberg to place (s) of employement at Life and Brand Portfolio, 119 Roodebloem Road, Woodstock, Cape Town and return. Timetable --- Monday to Sunday: Pick Up 23H00 and drop off 01H00

App. No:	2020-01-1729	Арр. Туре:	Apply for a New Operating Licence
Applicant:	NTONTELA, ODWA	Seating Capacity:	15
ld No:	8102026401089	Address:	R 437 SITE BKHAYELITSHA, KHAYELITSHA, 7784

#### Licence No:

#### Charter

From holders place of business at R437 Site B, Khayelitsha to points within The Republic of South Africa and return.

App. No:	2020-01-1731 BIZIMANA IBRAHIM	App. Type: Seating Capacity:	Apply for a New Operating Licence
Applicant: Id No:	7712195919264	Address:	4 5 Deoar Street, Forest Village, Cape Town, 7100

#### Licence No:

# Metered Taxi (eHailing)

The provision of metered taxi services using a proprietary software application that enables electronic hailing (ehailing): From licence holders place of business situated at 5 DEODAR STREET, FOREST VILLAGE, EERSTE RIVER, CAPE TOWN, 8001 to places within a radius of 35 kilometers and return. Tarrif --- Flag Fall : R15.00, Rate per kilometer : R13.00, Waiting time per hour : R60.00

App. No:	2020-01-1736	Арр. Туре:	Apply for a New Operating Licence
Applicant:	THANDUXOLO GAWUZELA	Seating Capacity:	15
ld No:	7510165857088	Address:	13654 Du Doon Du Doon, 7441

# Licence No:

#### Charter

From holders place of business at 31654 Du Doon to points within The Republic of South Africa and return.

No:	2020-01-1737 <b>Ap</b>	p. Type: A	Apply for a New Operating Licence	
No:	2020-01-1737 <b>Ap</b>	р. Туре: А	Apply for a New Operating Licence	

Du Doon, 7441

Applicant:	THANDUXOLO GAWUZELA	Seating Capacity:	15
ld No:	7510165857088	Address:	13654 Du Doon

Licence No:

#### Charter

From holders place of business at 31654 Du Doon to points within The Republic of South Africa and return.

App. No:	2020-01-1739	App. Type:	Apply to Amend an Operating Licence 13
Applicant:	GXAGXA, MTHOBELI	Seating Capacity:	
ld No: Licence No:	8010095596087 1885121	Address:	CK 52 Concordia, , Knysna, 6570

### Charter

From holders place of business at 25 Concordia Knysna to points within The Republic of South Africa and return.

### Local Minibus Taxi

996 - KNYSNA - HORNLEE - Vanaf Taxi Staanplek in Nelsonstraat Knysna, regs in St Georgesstraat, links in Marketstraat, regs in Hoofstraat, wat aansluit met N2, regs met afrit na Hornlee, links in Sunridgestraat, links in Davidsonstraat Hornlee en terug oor dieselfde roete.

997 - KNYSNA - NEKKIES - Vanaf Taxi Staanplek in Nelsonstraat Knysna, regs in St Georgesstraat, links in Marketstraat, regs in Hoofstraat, wat aansluit met N2, links met N2, links met afrit na Nekkies, links in Unionweg, tot by aflaai punt in Nekkies en terug oor dieselfde roete.

998 - KNYSNA - CONCORDIA (KNYSNA) - Vanaf Taxi Staanplek te Nelsonstraat Knysna, regs in St Georgesstraat, regs in Greystraat, regop verby Witlokasie na Concordia (Knysna) en terug oor dieselfde roete.

### Long Distance (Unscheduled)

N14 - KNYSNA - KING WILLIAMS TOWN - FROM THE TAXI RANK TO NELSON STREET, TURN RIGHT AT THE ROBOT, TURN RIGHT AGAIN OUT OF TOWN, ON N2, VIA PLETTENBERGBAY, VIA HUMANSDORP, PORT ELIZABETH, GRAHAMSTOWN, PEDDIE AND KING WILLIAMS TOWN, DROP OFF AT THE RANK IN KING WILLIAMS TOWN, COME BACK TO PORT ELIZABETH, LOAD AT THE RANK AND RETURN TO KNYSNA.

P80 - KNYSNA SAMLAM TAXI RANK - CAPE TOWN - FROM SANLAM TAXI RANK IN KNYSNA JOIN THE N2 VIA SEDGEFIELD VIA WILDERNESS VIA GEORGE VIA MOSSEL BAY VIA ALBERTINIA VIA RIVERSDALE VIA SWELLENDAM VIA RIVIERSONDEREND VIA SOMERSET WEST PROCEED TO CAPE TOWN TAXI RANK DROP OFF, NYANGA TAXI RANK DROPP OFF, KHAYELITSHA RANK DROP OFF, AND BELLVILLE TAXI RANK DROP OFF AND COME BACK SAME ROUTE.

P81 - KNYSNA SANLAM TAXI RANK - EAST LONDON - FROM SANLAM TAXI RANK IN KNYSNA JOIN THE N2 VIA PLETTENBERG BAY VIA HUMANSDORP VIA JEFFREYS BAY VIA PORT ELIZABETH VIA PORT ALFRED PROCEED TO EAST LONDON TAXI RANK DROP OFF.

P82 - KNYSNA SANLAM RANK - KEISKAMAHOEK - FROM SANLAM TAXI RANK IN KNYSNA JOIN THE N2 PASS PLETTENBERG BAY PASS HUMANSDORP PASS JEFFREYS BAY PASS PORT ELIZABETH PASS GRAHAMSTOWN PASS FORT BEAUFORT PASS ALICE PASS MIDDLEDRIFT PASS DEBENEK TURN LEFT PASS NTABAKANDODA AND PROCEED TO KEISKAMAHOEK TAXI RANK DROP OFF.

P83 - KNYSNA SANLAM TAXI RANK - QUEENSTOWN - FROM SANLAM TAXI RANK IN KNYSNA JOIN N2 PASS PLETTENBERG BAY PASS HUMANSDORP PASS JEFFREYS BAY PASS PORT ELIZABETH PASS GRAHAMSTOWN PASS FORT BEAUFORT PASS SEYMOUR PASS WHITTLESEA PROCEED TO QUEENSTOWN TAXI RANK DROP OFF AND RETURN.

P84 - KNYSNA SANLAM TAXI RANK - LUSIKISIKI - FROM SANLAM TAXI RANK IN KNYSNA TURN LEFT TO JOIN N2 VIA PLETTENBERG BAY VIA HUMANSDORP VIA JEFFREYS BAY VIA PORT ELIZABETH VIA GRAHAMSTOWN VIA PEDDIE VIA KING WILLIAMS TOWN VIA KOMGA VIA BUTTERWORTH VIA IDUTYWA VIA UMTATA VIA LIBODE VIA PORT ST. JOHNS PROCEED TO LUSIKISIKI TAXI RANK DROP OFF AND RETURN.

P85 - KNYSNA SANLAM TAXI RANK - UMTATA - FROM SANLAM TAXI RANK IN KNYSNA TURN LEFT TO JOIN THE N2 PASS PLETTENBERG BAY PASS HUMANSDORP PASS JEFFREYS BAY PASS GRAHAMSTOWN PASS FORT BEAUFORT PASS CATHCART PASS COFIMVABA PASS ENGCOBO PROCEED TO UMTATA TAXI RANK DROP OFF AND RETURN.

P86 - KNYSNA SANLAM TAXI RANK - PORT ELIZABETH - FROM SANLAM TAXI RANK IN KNYSNA TURN LEFT TO N2 VIA PLETTENBERG BAY VIA HUMANSDORP VIA JEFFREYS BAY PROCEED TO PORT ELIZABETH TURN LEFT TO STRUANDALE ROAD TO DAKU ROAD TO NJOLI SQUARE TAXI RANK DROP OFF.

U46 - SANLAN TAXI RANK - MATATIELE - From Sanlam Taxi Rank in Knysna turn left join N2 pass Plettenberg Bay pass Humansdorp pass Jeffreys Bay pass Port Elizabeth pass Fort Beaufort pass Seymour pass Whittlesea pass Queenstown pass Lady Frere pass Cala pass Elliot pass Ugie pass Maclear pass Mount Fletcher and proceed to Matatiele drop - off and pick- up and return along the same route.

U47 - SANLAM TAXI RANK - QUMBU - From Sanlam Taxi Rank in Knysna turn left join N2 pass Plettenberg Bay pass Humansdorp pass Jeffreys Bay pass Port Elizabeth pass Grahamstown pass Peddie pass King Williams Town pass Komga pass Butterworth pass Idutywa pass Umtata pass Tsolo proceed to Qumbu drop-off and pick- up and return along the same route.

U48 - SANLAM TAXI RANK - ELLIOT - From Sanlam Taxi Rank in Knysna turn right join N2 pass Wilderness pass George pass Uniondale pass Willowmore pass Aberdeen pass Graaf Reinet pass Cradock pass Tarkastad pass Queenstown pass Lady Frere pass Cala proceed to Elliot drop-off and pick-up and return along the same route.

App. No:	2020-01-1761 SOLOMONS SAMUEL	App. Type:	Apply to Amend an Operating Licence
Applicant:	JOHN	Seating Capacity:	15
ld No:	6906305029086	Address:	Hse N51 De Novo, Old Paarl Road, Kraaifontein, 7570
	1010100		

Licence No: 1918430

#### Charter

From holder's place of business situated at House N51 De Nova, Kraaifontein to points within the Republic of South Africa and return.

#### Scholar

The conveyance of learners from their place of residence situated in Kraaifontein, De Nova and Eikendal to their respective school namely Eikendal Primary School and return as per timetable.

Timetable

Morning : 06h00 - 08h00

Afternoon : 12h00 - 16h00

The conveyance of learners from their residences in Paarl, Kraaifontein, Stellenbosch to their respective school (s) West Coast College and return. Timetable --- Morning 06h00 till 08h30 Afternoon 12h00 till 16h30

App. No:	2020-01-1769	Арр. Туре:	Apply for a New Operating Licence
Applicant:	Vusumzi Moyo	Seating Capacity:	5
ld No:	7308115954182	Address:	2 p Midmar Street Groenvallei BELLVILE 7530, 7530

Licence No:

### Metered Taxi (eHailing)

The provision of metered taxi services using a proprietary software application that enables electronic hailing (ehailing): From licence holders place of business situated at 2P Midmar street Groenvallei BELLVILLE 7530 to places within a radius of 35 kilometers and return. Tarrif --- Flag Fall : R15.00, Rate per kilometer : R13.00, Waiting time per hour : R60.00

App. No:	2020-01-1780	App. Type:	Apply for a New Operating Licence
Applicant:	KHONJWAYO, MD	Seating Capacity:	
ld No:	7008125493086	Address:	ESIKHAWINI NO 9, NEW REST, WELLINGTON, 7622

Licence No:

### Charter

From holders place of business at 29896 Nontakana Street, Mbekweni to points within The Republic of South Africa and return.

#### Local Minibus Taxi

767 - MBEKWENI - PAARL - Vanaf Taxi Staanplek te Mbekweni, in Mphakalasistraat, in Phokengstraat, links in Drommedarisstraat, regs in Oosboschstraat, links in Bergrivier Boulevard, regs in Lady Greystraat, links in Waterkantstraat tot by optelpunt by Shoprite, in Nuwestraat, regs in Bredastraat, links in Lady Greystraat, regs in Hoofstraat, regs in Brugstraat, links in Bergrivier Boulevard, links in Van Der Lingenstraat, regs na Shoprite Optel Punt Paarl en terug soos volg: links in Van der Lingenstraat, links in Bergrivier Boulevard, regs to by Huguenot Spoorwegstasie, links in Klein Drakensteinweg tot by Huguenot Spoorwegstasie, links in Klein Drakensteinweg, links met Huguenot Verby Pad, links met Jan Van Riebeeckweg tot by Max Garage na Mbekweni Taxi Staanplek.

993 - MBEKWENI - PAARL - Vanaf Taxi Staanplek te Mbekweni na Max Garage, regs in Jan Van Riebeeckweg tot by Lady Greystraat, regs in Waterkantstraat, links in by Staanplek te Shoprite Paarl en terug soos volg: Bergrivier Boulevard, Oosboschstraat, weer in Jan Van Riebeeckweg.

O18 - MBEKWENI - PAARL MALL - FROM RANK LEFT WITH MOHAJANI STREET, LEFT WITH MADIKANI STREET, RIGHT WITH SAND STREET, RIGHT WITH JAN VAN RIEBEECK DRIVE PROCEED TO TRAFFIC CIRCLE LEFT WITH PARYS ROAD, RIGHT WITH ABORETUM AVENUE AT CIRCLE, LEFT TO ENTRANCE OF MALL TO PARKING LOT ON EASTLY SIDE OF MALL BUILDING AND RETURN VIA THE SAME ROUTE.

App. No:	2020-01-1783	App. Type:	Apply for a New Operating Licence
Applicant:	NKANTSHU, MLUNGISI	Seating Capacity:	15
ld No:	5407125752081	Address:	127 West Lake, Squater Camp, West Lake, 7966

### Licence No:

# Local Minibus Taxi

R52 - WESTLAKE - WYNBERG (CONSTANTIA) - FROM THE CORNER OF LYNX WAY AND STIBITZ STREET, IN WESTLAKE, RIGHT INTO WESTLAKE DRIVE, RIGHT INTO STEENBERG ROAD WHICH BECOMES ORPEN ROAD AND BECOMES SPAANSCHEMAT RIVER ROAD, RIGHT INTO FIRGROVE WAY, LEFT INTO LADIES MILE ROAD, RIGHT INTO HUXLEY WAY, LEFT INTO EDISON DRIVE, LEFT ITNO KENDAL ROAD, RIGHT INTO WALLOON ROAD, WHICH BECOMES VAN RYN STREET, RIGHT INTO DOORDRIFT ROAD, LEFT INTO GABRIEL ROAD, RIGHT DESSIE ROAD, LEFT INTO MAIN ROAD RIGHT INTO STATION ROAD TO WYNBERG STATION TRANSPORT INTERCHANGE (WESTERN SIDE) AND RETURN ALONG THE SAME ROUTE.

U94 - WESTLAKE - WYNBERG (CONSTANTIA) - From the corner of Lynx Way and Stibitz Street in Westlake, right into Westlake Drive, right into Steenberg Road, right into Tokai Road, left onto Simon Van Der Stel Freeway (M3), proceed straight along the Simon Van Der Stel Freeway (M3) left onto M3 Off - Ramp into Ladies Mile Road, right into Spaanschemat River Road, right into Doordrift Road, left into Gabriel Road, right into Dessie Road, left into the Main Road, right into Station Road to Wynberg Station Transport Interchange (Western Side) and return along the same route.

W83 - WESTLAKE - FISH HOEK - From the corner of Lynx Way and Stibitz Street in Westlake, right into Westlake Drive left into Steenberg Road, right into Main Road M4 to Fish Hoek, left into Sunray Road to Fish Hoek Station Transport Interchange and return along the same route.

App. No:	2020-01-1785	App. Type:	Apply to Amend an Operating Licence
Applicant:	NGUBENI, BONGINKOSI EMMANUEL	Seating Capacity:	15
ld No:	7101255796087	Address:	P.O. BOX 804, KHAYALETHU, KNYSNA, 6570
Licence No:	1865417		

### Local Minibus Taxi

867 - KNYSNA - KNYSNA - From Taxi Rank at Knysna to points within the Municipal Area of Knysna and return.

974 - KNYSNA - DAMSEBOS - From Taxi Rank in Nelson Street Knysna, right into George Street, left into Market Street, right into Main Road, straight into N2 to turn-off for Damsebos to Damsebos and return along the same route.

996 - KNYSNA - HORNLEE - Vanaf Taxi Staanplek in Nelsonstraat Knysna, regs in St Georgesstraat, links in Marketstraat, regs in Hoofstraat, wat aansluit met N2, regs met afrit na Hornlee, links in Sunridgestraat, links in Davidsonstraat Hornlee en terug oor dieselfde roete.

998 - KNYSNA - CONCORDIA (KNYSNA) - Vanaf Taxi Staanplek te Nelsonstraat Knysna, regs in St Georgesstraat, regs in Greystraat, regop verby Witlokasie na Concordia (Knysna) en terug oor dieselfde roete.

999 - KNYSNA - KEURHOEK - Vanaf Taxi Staanplek in Nelsonstraat Knysna, regs in St Georgesstraat, regs in Greystraat, links in aansluiting met N2, langs N2 vir 8 Km tot afrit na Keurhoek Woongebied en terug oor dieselfde roete.

H81 - KNYSNA - WITLOKASIE - Vanaf taxi staanplek te Nelsonstraat, Knysna, regs in St. Georgesstraat, regs in Rawsonstraat, regs in Graystraat wat later Concordiaweg raak, tot by die finale aflaaipunt, wat 'n draai-area is regoor die Munisipale Sub-Brandweerstasie, Witlokasie en terug oor dieselfde roete.

P10 - KNYSNA - GEORGE - FROM THE RANK IN NELSON STREET ONTO THE N2 TOWARDS GEORGE ONTO COURTWAY STREET LEFT INTO MEADE STREET RIGHT INTO DONNERAILLE SQUARE, DROP OFF ONLY AND RETURN ALONG THE SAME ROUTE.

P24 - KNYSNA - PLETTENBERG BAY - FROM TAXI RANK IN NELSON STREET, KNYSNA ALONG THE N2 TO PLETTENBERG BAY, TURN OFF FOR KWANOKUTHULA, RIGHT TO SHUBA STREET DROP OFF IN KWANOKUTHULA TAXI RANK AND RETURN TO KNYSNA WITH THE SAME ROUTE NO PASSENGERS TO BE PICKED UP, ONLY DROP OFF AND RETURN BACK.

P88 - GEORGE - SEDGEFIELD - FROM SEDGEFIELD TAXI RANK TO N2 VIA KLEINKRANS VIA WILDERNESS PROCEED TO CRADOCK STREET, GEORGE TAXI RANK DROP OFF AND PICK UP AND RETURN VIA THE SAME ROUTE.

P89 - KNYSNA - SEDGEFIELD - FROM NELSON STREET, KNYSNA RIGHT TO ST GEORGE STREET RIGHT ARWOSN STREET LEFT TO N2 STRAIGHT SEDGEFIELD AND RETURN.

T88 - KNYSNA - KHAYELITSHA, SITE B - From Sanlam Taxi Rank in Knysna turn left join N2 via Sedgefield via Wilderness via George via Mosselbay via Albertinia via Riversdale via Swellendam via Riviersonderend via Somerset West and proceed to Khayalitsha Taxi Rank, Site B, drop off and return.

W42 - KNYSNA - SEDGEFIELD - From Knysna Taxi Rank in Nelson Street onto N2 to Sedgefield Taxi Rank in Vink Street and return.

X25 - KNYSNA - MOSSELBAY - From Sanlan taxi rank via Knysna town, Sedgefield, Wilderness, George to long distance taxi rank Kwanonquaba and Mikeva long distance taxi rank and return via same route.

#### Long Distance (Unscheduled)

997 - KNYSNA - NEKKIES - Vanaf Taxi Staanplek in Nelsonstraat Knysna, regs in St Georgesstraat, links in Marketstraat, regs in Hoofstraat, wat aansluit met N2, links met N2, links met afrit na Nekkies, links in Unionweg, tot by aflaai punt in Nekkies en terug oor dieselfde roete.

N14 - KNYSNA - KING WILLIAMS TOWN - FROM THE TAXI RANK TO NELSON STREET, TURN RIGHT AT THE ROBOT, TURN RIGHT AGAIN OUT OF TOWN, ON N2, VIA PLETTENBERGBAY, VIA HUMANSDORP, PORT ELIZABETH, GRAHAMSTOWN, PEDDIE AND KING WILLIAMS TOWN, DROP OFF AT THE RANK IN KING WILLIAMS TOWN, COME BACK TO PORT ELIZABETH, LOAD AT THE RANK AND RETURN TO KNYSNA.

P81 - KNYSNA SANLAM TAXI RANK - EAST LONDON - FROM SANLAM TAXI RANK IN KNYSNA JOIN THE N2 VIA PLETTENBERG BAY VIA HUMANSDORP VIA JEFFREYS BAY VIA PORT ELIZABETH VIA PORT ALFRED PROCEED TO EAST LONDON TAXI RANK DROP OFF.

P82 - KNYSNA SANLAM RANK - KEISKAMAHOEK - FROM SANLAM TAXI RANK IN KNYSNA JOIN THE N2 PASS PLETTENBERG BAY PASS HUMANSDORP PASS JEFFREYS BAY PASS PORT ELIZABETH PASS GRAHAMSTOWN PASS FORT BEAUFORT PASS ALICE PASS MIDDLEDRIFT PASS DEBENEK TURN LEFT PASS NTABAKANDODA AND PROCEED TO KEISKAMAHOEK TAXI RANK DROP OFF.

P83 - KNYSNA SANLAM TAXI RANK - QUEENSTOWN - FROM SANLAM TAXI RANK IN KNYSNA JOIN N2 PASS PLETTENBERG BAY PASS HUMANSDORP PASS JEFFREYS BAY PASS PORT ELIZABETH PASS GRAHAMSTOWN PASS FORT BEAUFORT PASS SEYMOUR PASS WHITTLESEA PROCEED TO QUEENSTOWN TAXI RANK DROP OFF AND RETURN.

P84 - KNYSNA SANLAM TAXI RANK - LUSIKISIKI - FROM SANLAM TAXI RANK IN KNYSNA TURN LEFT TO JOIN N2 VIA PLETTENBERG BAY VIA HUMANSDORP VIA JEFFREYS BAY VIA PORT ELIZABETH VIA GRAHAMSTOWN VIA PEDDIE VIA KING WILLIAMS TOWN VIA KOMGA VIA BUTTERWORTH VIA IDUTYWA VIA UMTATA VIA LIBODE VIA PORT ST. JOHNS PROCEED TO LUSIKISIKI TAXI RANK DROP OFF AND RETURN.

P85 - KNYSNA SANLAM TAXI RANK - UMTATA - FROM SANLAM TAXI RANK IN KNYSNA TURN LEFT TO JOIN THE N2 PASS PLETTENBERG BAY PASS HUMANSDORP PASS JEFFREYS BAY PASS GRAHAMSTOWN PASS FORT BEAUFORT PASS CATHCART PASS COFIMVABA PASS ENGCOBO PROCEED TO UMTATA TAXI RANK DROP OFF AND RETURN.

P86 - KNYSNA SANLAM TAXI RANK - PORT ELIZABETH - FROM SANLAM TAXI RANK IN KNYSNA TURN LEFT TO N2 VIA PLETTENBERG BAY VIA HUMANSDORP VIA JEFFREYS BAY PROCEED TO PORT ELIZABETH TURN LEFT TO STRUANDALE ROAD TO DAKU ROAD TO NJOLI SQUARE TAXI RANK DROP OFF.

U46 - SANLAN TAXI RANK - MATATIELE - From Sanlam Taxi Rank in Knysna turn left join N2 pass Plettenberg Bay pass Humansdorp pass Jeffreys Bay pass Port Elizabeth pass Fort Beaufort pass Seymour pass Whittlesea pass Queenstown pass Lady Frere pass Cala pass Elliot pass Ugie pass Maclear pass Mount Fletcher and proceed to Matatiele drop - off and pick- up and return along the same route.

U47 - SANLAM TAXI RANK - QUMBU - From Sanlam Taxi Rank in Knysna turn left join N2 pass Plettenberg Bay pass Humansdorp pass Jeffreys Bay pass Port Elizabeth pass Grahamstown pass Peddie pass King Williams Town pass Komga pass Butterworth pass Idutywa pass Umtata pass Tsolo proceed to Qumbu drop-off and pick- up and return along the same route.

U48 - SANLAM TAXI RANK - ELLIOT - From Sanlam Taxi Rank in Knysna turn right join N2 pass Wilderness pass George pass Uniondale pass Willowmore pass Aberdeen pass Graaf Reinet pass Cradock pass Tarkastad pass Queenstown pass Lady Frere pass Cala proceed to Elliot drop-off and pick-up and return along the same route.

### Scholar

The conveyance of learners from their residences in Khayalethu , Bongani, Concordia, Hornlee, White Location, to their respective school(s) Knysna Primary and return. Timetable --- Morning : 06h00 - 08h00 Afternoon: 12h00 - 16h00

App. No:	2020-01-1790	App. Type:	Apply to Amend an Operating Licence
Applicant:	NGUBENI, BONGINKOSI EMMANUEL	Seating Capacity:	13
ld No:	7101255796087	Address:	P.O. BOX 804, KHAYALETHU, KNYSNA, 6570

Licence No: 1868278

### Charter

Authority text to be copied/completed from previous issue of operating licence....

### Local Minibus Taxi

867 - KNYSNA - KNYSNA - From Taxi Rank at Knysna to points within the Municipal Area of Knysna and return.

974 - KNYSNA - DAMSEBOS - From Taxi Rank in Nelson Street Knysna, right into George Street, left into Market Street, right into Main Road, straight into N2 to turn-off for Damsebos to Damsebos and return along the same route.

996 - KNYSNA - HORNLEE - Vanaf Taxi Staanplek in Nelsonstraat Knysna, regs in St Georgesstraat, links in Marketstraat, regs in Hoofstraat, wat aansluit met N2, regs met afrit na Hornlee, links in Sunridgestraat, links in Davidsonstraat Hornlee en terug oor dieselfde roete.

997 - KNYSNA - NEKKIES - Vanaf Taxi Staanplek in Nelsonstraat Knysna, regs in St Georgesstraat, links in Marketstraat, regs in Hoofstraat, wat aansluit met N2, links met N2, links met afrit na Nekkies, links in Unionweg, tot by aflaai punt in Nekkies en terug oor dieselfde roete.

998 - KNYSNA - CONCORDIA (KNYSNA) - Vanaf Taxi Staanplek te Nelsonstraat Knysna, regs in St Georgesstraat, regs in Greystraat, regop verby Witlokasie na Concordia (Knysna) en terug oor dieselfde roete.

999 - KNYSNA - KEURHOEK - Vanaf Taxi Staanplek in Nelsonstraat Knysna, regs in St Georgesstraat, regs in Greystraat, links in aansluiting met N2, langs N2 vir 8 Km tot afrit na Keurhoek Woongebied en terug oor dieselfde roete.

H81 - KNYSNA - WITLOKASIE - Vanaf taxi staanplek te Nelsonstraat, Knysna, regs in St. Georgesstraat, regs in Rawsonstraat, regs in Graystraat wat later Concordiaweg raak, tot by die finale aflaaipunt, wat 'n draai-area is regoor die Munisipale Sub-Brandweerstasie, Witlokasie en terug oor dieselfde roete.

P88 - GEORGE - SEDGEFIELD - FROM SEDGEFIELD TAXI RANK TO N2 VIA KLEINKRANS VIA WILDERNESS PROCEED TO CRADOCK STREET, GEORGE TAXI RANK DROP OFF AND PICK UP AND RETURN VIA THE SAME ROUTE.

P89 - KNYSNA - SEDGEFIELD - FROM NELSON STREET, KNYSNA RIGHT TO ST GEORGE STREET RIGHT ARWOSN STREET LEFT TO N2 STRAIGHT SEDGEFIELD AND RETURN.

T88 - KNYSNA - KHAYELITSHA, SITE B - From Sanlam Taxi Rank in Knysna turn left join N2 via Sedgefield via Wilderness via George via Mosselbay via Albertinia via Riversdale via Swellendam via Riviersonderend via Somerset West and proceed to Khayalitsha Taxi Rank, Site B, drop off and return.

W42 - KNYSNA - SEDGEFIELD - From Knysna Taxi Rank in Nelson Street onto N2 to Sedgefield Taxi Rank in Vink Street and return.

X25 - KNYSNA - MOSSELBAY - From Sanlan taxi rank via Knysna town, Sedgefield, Wilderness, George to long distance taxi rank Kwanonquaba and Mikeva long distance taxi rank and return via same route.

#### Long Distance (Unscheduled)

N14 - KNYSNA - KING WILLIAMS TOWN - FROM THE TAXI RANK TO NELSON STREET, TURN RIGHT AT THE ROBOT, TURN RIGHT AGAIN OUT OF TOWN, ON N2, VIA PLETTENBERGBAY, VIA HUMANSDORP, PORT ELIZABETH, GRAHAMSTOWN, PEDDIE AND KING WILLIAMS TOWN, DROP OFF AT THE RANK IN KING WILLIAMS TOWN, COME BACK TO PORT ELIZABETH, LOAD AT THE RANK AND RETURN TO KNYSNA.

P10 - KNYSNA - GEORGE - FROM THE RANK IN NELSON STREET ONTO THE N2 TOWARDS GEORGE ONTO COURTWAY STREET LEFT INTO MEADE STREET RIGHT INTO DONNERAILLE SQUARE, DROP OFF ONLY AND RETURN ALONG THE SAME ROUTE.

P24 - KNYSNA - PLETTENBERG BAY - FROM TAXI RANK IN NELSON STREET, KNYSNA ALONG THE N2 TO PLETTENBERG BAY, TURN OFF FOR KWANOKUTHULA, RIGHT TO SHUBA STREET DROP OFF IN KWANOKUTHULA TAXI RANK AND RETURN TO KNYSNA WITH THE SAME ROUTE NO PASSENGERS TO BE PICKED UP, ONLY DROP OFF AND RETURN BACK.

P81 - KNYSNA SANLAM TAXI RANK - EAST LONDON - FROM SANLAM TAXI RANK IN KNYSNA JOIN THE N2 VIA PLETTENBERG BAY VIA HUMANSDORP VIA JEFFREYS BAY VIA PORT ELIZABETH VIA PORT ALFRED PROCEED TO EAST LONDON TAXI RANK DROP OFF.

P82 - KNYSNA SANLAM RANK - KEISKAMAHOEK - FROM SANLAM TAXI RANK IN KNYSNA JOIN THE N2 PASS PLETTENBERG BAY PASS HUMANSDORP PASS JEFFREYS BAY PASS PORT ELIZABETH PASS GRAHAMSTOWN PASS FORT BEAUFORT PASS ALICE PASS MIDDLEDRIFT PASS DEBENEK TURN LEFT PASS NTABAKANDODA AND PROCEED TO KEISKAMAHOEK TAXI RANK DROP OFF.

P83 - KNYSNA SANLAM TAXI RANK - QUEENSTOWN - FROM SANLAM TAXI RANK IN KNYSNA JOIN N2 PASS PLETTENBERG BAY PASS HUMANSDORP PASS JEFFREYS BAY PASS PORT ELIZABETH PASS GRAHAMSTOWN PASS FORT BEAUFORT PASS SEYMOUR PASS WHITTLESEA PROCEED TO QUEENSTOWN TAXI RANK DROP OFF AND RETURN.

P84 - KNYSNA SANLAM TAXI RANK - LUSIKISIKI - FROM SANLAM TAXI RANK IN KNYSNA TURN LEFT TO JOIN N2 VIA PLETTENBERG BAY VIA HUMANSDORP VIA JEFFREYS BAY VIA PORT ELIZABETH VIA GRAHAMSTOWN VIA PEDDIE VIA KING WILLIAMS TOWN VIA KOMGA VIA BUTTERWORTH VIA IDUTYWA VIA UMTATA VIA LIBODE VIA PORT ST. JOHNS PROCEED TO LUSIKISIKI TAXI RANK DROP OFF AND RETURN.

P85 - KNYSNA SANLAM TAXI RANK - UMTATA - FROM SANLAM TAXI RANK IN KNYSNA TURN LEFT TO JOIN THE N2 PASS PLETTENBERG BAY PASS HUMANSDORP PASS JEFFREYS BAY PASS GRAHAMSTOWN PASS FORT BEAUFORT PASS CATHCART PASS COFIMVABA PASS ENGCOBO PROCEED TO UMTATA TAXI RANK DROP OFF AND RETURN.

P86 - KNYSNA SANLAM TAXI RANK - PORT ELIZABETH - FROM SANLAM TAXI RANK IN KNYSNA TURN LEFT TO N2 VIA PLETTENBERG BAY VIA HUMANSDORP VIA JEFFREYS BAY PROCEED TO PORT ELIZABETH TURN LEFT TO STRUANDALE ROAD TO DAKU ROAD TO NJOLI SQUARE TAXI RANK DROP OFF.

U46 - SANLAN TAXI RANK - MATATIELE - From Sanlam Taxi Rank in Knysna turn left join N2 pass Plettenberg Bay pass Humansdorp pass Jeffreys Bay pass Port Elizabeth pass Fort Beaufort pass Seymour pass Whittlesea pass Queenstown pass Lady Frere pass Cala pass Elliot pass Ugie pass Maclear pass Mount Fletcher and proceed to Matatiele drop - off and pick- up and return along the same route.

U47 - SANLAM TAXI RANK - QUMBU - From Sanlam Taxi Rank in Knysna turn left join N2 pass Plettenberg Bay pass Humansdorp pass Jeffreys Bay pass Port Elizabeth pass Grahamstown pass Peddie pass King Williams Town pass Komga pass Butterworth pass Idutywa pass Umtata pass Tsolo proceed to Qumbu drop-off and pick- up and return along the same route.

U48 - SANLAM TAXI RANK - ELLIOT - From Sanlam Taxi Rank in Knysna turn right join N2 pass Wilderness pass George pass Uniondale pass Willowmore pass Aberdeen pass Graaf Reinet pass Cradock pass Tarkastad pass Queenstown pass Lady Frere pass Cala proceed to Elliot drop-off and pick-up and return along the same route.

#### Scholar

The conveyance of learners from their residences in Khayalethu, Concordia, Brackenhill, Hornlee, White Location, Nekkies, Oupad, Bongani to their respective school(s) Knysna Primary School and return. Timetable ----Morning : 06h00 - 08h00 Afternoon: 12h00 - 16h00

App. No: 2020-01-1793

App. Type:

Apply for a New Operating Licence

Applicant:	Nuraan Cader	Seating Capacity:	6
ld No:	8304020153084	Address:	24 Dageraad Road Strandfontein, 7798

### Licence No:

# Metered Taxi (eHailing)

The provision of metered taxi services using a proprietary software application that enables electronic hailing (ehailing): From licence holders place of business situated at 24 Dageraad Road Strandfontein to places within a radius of 35 kilometers and return. Tarrif --- Flag Fall : R15.00, Rate per kilometer : R13.00, Waiting time per hour : R60.00

App. No:	2020-01-1796	App. Type:	Apply for a New Operating Licence
Applicant:	Lousis Jacobus Barnard	Seating Capacity:	5
ld No:	6908015018086	Address:	83 Mann Street George, 6529

## Licence No:

#### Charter

From holders place of business at 83 Mann Street, George, 6529 to points within The Republic of South Africa and return.

App. No:	2020-01-1797	App. Type:	Apply for a New Operating Licence
Applicant:	Nosicelo Theodorah Xanga	Seating Capacity:	15
ld No:	5104050342083	Address:	32 Bila Street, Harare, Khayelitsha, 7784
Licence No:			

#### Charter

From holders place of business at 32 Bila Street, Harare, Khayelitsha to points within The Republic of South Africa and return.

App. No:	2020-01-1798	App. Type:	Apply for a New Operating Licence
Applicant:	ADONISI LAKHE	Seating Capacity:	15
ld No:	7607265754080	Address:	31628 Bulelani Street, Du Noon, DU NOON, MILNERTON, 7441

### Licence No:

### Charter

From holders place of business at 31628 Bulelani Street, Du Noon to points within The Republic of South Africa and return.

App. No:	2020-01-1799	Арр. Туре:	Apply for a New Operating Licence
Applicant:	NOYAKAZA BUTISE LIVINGSTONE	Seating Capacity:	15
ld No:	6304125968081	Address:	T 219 Nana Street, Khayelitsha, 7784
Licence No:			

#### Charter

From holders place of business at I 219 Nanana Street, Khayelitsha to points within The Republic of South Africa and return.

App. No:	2020-01-1804	Арр. Туре:	Apply for a New Operating Licence
Applicant:	Tebatso Eric Masitha	Seating Capacity:	15
ld No:	8601246069089	Address:	11305 Zolorna Close Browns Farm, 7750

Licence No:

### Charter

From holders place of business at 11305 Zolorna Close Browns Farm to points within The Republic of South Africa and return.

App. No: Applicant:	2020-01-1806 THANDIWE CYNTHIA NAZO	App. Type: Seating Capacity:	Apply for a New Operating Licence 9
ld No:	7705050983086	Address:	55 ANDRIES PRETORIUS, PAROW WEST, 7500

### Licence No:

### Charter

From holders place of business at 55 Andries Pretorius Street, Parow to points within The Republic of South Africa and return.

App. No:	2020-01-1807	Арр. Туре:	Apply for a New Operating Licence
Applicant:	Clarance Van Roodt	Seating Capacity:	9
ld No:	6807135259085	Address:	125 Sunderland Street, Factreton, 7405
Licence No:			

### Charter

From holders place of business at 125 Sunderland Street, Factreton to points within The Republic of South Africa and return.

### Scholar

The conveyance of learners from their residences in Kensington to their respective school(s) St Johns Primary School, Wingfield Primary School and Kenmere Primary School and return. Timetable --- Morning: 06H00-08H00 and Afternoon: 12H00-16H00

App. No:	2020-01-1813	Арр. Туре:	Apply for a New Operating Licence
Applicant:	MAKANEO TRANSPORT AND PROJECTS(PTY) LTD	Seating Capacity:	9
ld No:	201804909507	Address:	18 HIBISCUS VILLAGE BELLADONNA ESTATE BLUE DOWNS, 7100

# Licence No:

### Scholar

The conveyance of learners from their residences in Belladonna, Bardale, Austine, Conifers, Greenfields, Fountain Heads to their respective school(s) Highbury High School, Soneike High School and Kuilsriver Primary School and return. Timetable --- Morning:06h00- 08h00, afternoon:12h00 -16h00

App. No:	2020-01-1814	Арр. Туре:	Apply for a New Operating Licence
Applicant:	MAKANEO TRANSPORT AND PROJECTS(PTY) LTD	Seating Capacity:	7
ld No:	201804909507	Address:	18 HIBISCUS VILLAGE BELLADONNA ESTATE BLUE DOWNS, 7100

### Licence No:

### Scholar

The conveyance of learners from their residences in Belladonna, Bardale, Austine, Conifers, Greenfields, Fountain Heads to their respective school(s) Highbury High School, Soneike High School and Kuilsriver Primary School and return. Timetable --- Morning:06h00- 08h00, afternoon:12h00 -16h00

App. No:	2020-01-1816	Арр. Туре:	Apply for a New Operating Licence
Applicant:	PETERS, SHUDLEY	Seating Capacity:	16

Id No: 8804025134088

Address:

39 Koornhoop Street, Westridge, Mitchell's Plain, 7785

Licence No:

### Local Minibus Taxi

S2 - MITCHELL'S PLAIN VIA DUINEFONTEIN TO GOODWOOD STATION/MONTAGUE GARDENS- - FROM MITCHELLS PLAIN STATION TRANSPORT INTERCHANGE (NORTHERN TERMINAL) CNR OF 3RD AND 7TH AVENUE, PROCEED DOWN 7TH AVENUE, TURN LEFT INTO 10TH AVENUE, TÚRN RIGHT INTO CHARLIE STREET, TURN LEFT INTO AZ BERMAN DRIVE, TURN LEFT INTO R300 AND TURN RIGHT INTO VANGUARD DRIVE, TURN LEFT INTO WELTEVREDEN DRIVE, PROCEED INTO DUINEFONTEIN ROAD WHICH BECOMES MODDERDAM ROAD, TURN LEFT ONTO N2 FREEWAY, TURN LEFT ONTO VANGUARD DRIVE, TURN RIGHT INTO VOORTREKKER ROAD, RIGHT INTO FITZROY STREET, LEFT INTO STATION STREET, LEFT INTO GOULBURN STREET AND PROCEED TO GOODWOOD STATION, LEFT INTO GOULBURN STREET, TURN LEFT INTO VOORTREKKER ROAD, TURN RIGHT INTO N7, TURN LEFT INTO N1, TURN LEFT INTO RATANGA ROAD, TURN RIGHT INTO CENTURY CITY TERMINUS AND RETURN ALONG THE FOLLOWING ROUTE: LEFT INTO RATANGA ROAD WHICH BECOMES SABLE ROAD, LEFT ONTO N1, LEFT ONTO VANGUARD DRIVE/N7 AND PROCEED ALONG THE SAME ROUTE USED FOR THE FORWARD JOURNEY TO MITCHELLS PLAIN STATION TRANSPORT INTERCHANGE (NORTHERN TERMINAL). SUBJECT TO THE FOLLOWING CONDITIONS: ON THE FORWARD JOURNEY NO PASSENGERS MAY BE LOADED ON DUINEFONTEIN ROAD EN ROUTE TO CENTURY CITY; ON THE RETURN JOURNEY NO PASSENGERS MAY BE LOADED AT THE CENTURY CITY PUBLIC TRANSPORT INTERCHANGE OR MONTAGUE GARDENS AREA THAT WILL DISEMBARK ANYWHERE ALONG DUINEFONTEIN ROAD.

S3 - MITCHELL'S PLAIN VIA DUINEFONTEIN TO GOODWOOD STATION/MONTAGUE GARDENS - - FROM MITCHELLS PLAIN STATION TRANSPORT INTERCHANGE (NORTHERN TERMINAL) CNR 3RD AND 7TH AVENUE, PROCEED DOWN 7TH, TURN LEFT INTO 10TH AVENUE, TURN RIGHT INTO CHARLIE STREET, TURN LEFT INTO A Z BERMAN DRIVE, TURN LEFT INTO R300 AND TURN RIGHT INTO VANGUARD DRIVE, TURN LEFT INTO WELTEVREDEN DRIVE, PROCEED INTO DUINEFONTEIN ROAD WHICH BECOMES MODDERDAM ROAD, TURN LEFT ONTO N2 FREEWAY, TURN LEFT ONTO VANGUARD DRIVE, TURN RIGHT INTO VOORTREKKER ROAD, RIGHT INTO FITZROY STREET, LEFT INTO STATION STREET, LEFT INTO GOULBURN STREET AND PROCEED TO GOODWOOD STATION LEFT INTO GOULBURN STREET, TURN LEFT INTO VOORTREKKER ROAD, TURN RIGHT INTO N7, TURN LEFT INTO N1, TURN LEFT INTO RATANGA ROAD, TURN RIGHT INTO CENTURY CITY TERMINUS AND RETURN ALONG THE FOLLOWING ROUTE, LEFT INTO RATANGA ROAD WHICH BECOMES SABLE ROAD, LEFT ONTO N1, LEFT ONTO N7, PROCEED TO VANGUARD DRIVE, TURN LEFT INTO TURFHALL ROAD, TURN RIGHT INTO DUINEFONTEIN AND PROCEED TO NYANGA JUNCTION, PROCEED TO WELTEVREDEN DRIVE, TURN LEFT INTO VANGUARD DRIVE, TURN LEFT INTO OLIVER TAMBO DRIVE AND PROCEED TO COLORADO DRIVE, TURN LEFT INTO HIGHLANDS DRIVE, TURN RIGHT INTO EISLEBEN DRIVE, TURN LEFT INTO LAVENDER STREET, TURN RIGHT INTO MERRYDALE, TURN RIGHT INTO WESPOORT ROAD, TURN LEFT INTO 7TH AVENUE, TURN LEFT INTO 3RD AVENUE AND PROCEED INTO MITCHELLS PLAIN TRANSPORT INTERCHANGE (NORTHERN TERMINAL). SUBJECT TO THE FOLLOWING CONDITIONS: ON THE FORWARD JOURNEY NO PASSENGERS MAY BE LOADED ON DUINEFONTEIN ROAD EN ROUTE TO CENTURY CITY; ON THE RETURN JOURNEY NO PASSENGERS MAY BE LOADED AT THE CENTURY CITY PUBLIC TRANSPORT INTERCHANGE OR MONTAGUE GARDENS AREA THAT WILL DISEMBARK ANYWHERE ALONG DUINEFONTEIN ROAD.

App. No:	2020-01-1839	Арр. Туре:	Apply for a New Operating Licence
Applicant:	Perseverence Ncebakazi Limba	Seating Capacity:	15
ld No:	8202022779080	Address:	5898 Tutu Street, Sandton Village, Old Cross Roads, 7750

### Licence No:

#### Charter

From holders place of business at 5898 Tutu Street, Sandton Village, Old Cross Roads to points within The Republic of South Africa and return.

App. No:	2020-01-1842	App. Type:	Apply for a New Operating Licence
Applicant:	ADAMS	Seating Capacity:	15
ld No:	5506175107086	Address:	4A UITKYK STREET, NEWTON, 7655
Licence No:			

### Charter

From holders place of business at 36 Durban Street, Darling to points within The Republic of South Africa and return.

### Staff

The conveyance of staff or employees from their residences in Darling, Evita Bezuidenhout Boelevaad to place (s) of employement at Yzerfontein Kwispar, Corner Buitekant and Main road and return. Timetable ---Morning:05:15am , 15:00pm, afternoon: morning - friday 11:45am -12:15pm

App. No:	2020-01-1845	Арр. Туре:	Apply for a New Operating Licence
Applicant:	ISMAIL SORAYA	Seating Capacity:	23
ld No:	6701100182085	Address:	59 Pluto Road Surrey Estate, Surrey Estate, Athlone, 7764

### Licence No:

### Charter

From holders place of business at 59 Pluto Road Surrey Estate to points within The Republic of South Africa and return.

App. No:	2020-01-1847	Арр. Туре:	Apply for a New Operating Licence
Applicant:	ISMAIL SORAYA	Seating Capacity:	23
ld No:	6701100182085	Address:	59 Pluto Road Surrey Estate, Surrey Estate, Athlone, 7764

### Licence No:

### Charter

From holders place of business at 59 Pluto Road Surrey Estate to points within The Republic of South Africa and return.

App. No: Applicant:	2020-01-1849 THE REDEEMERS TRANSPORT	App. Type: Seating Capacity:	Apply to Amend an Operating Licence 13
ld No:	200709335423	Address:	40 WASHINGTON DRIVE, COLORADO PARK, MITCHELLS PLAIN, 7785

Licence No: 1896203

### Charter

From pick up points situated within a radius of 35 kilometres from place of business situated at 40 Washington Drive, Colorado Park, Mitchells Plain to points within the Republic of South Africa and return.

### Scholar

The conveyance of learners from their residences in Mitchell's plain and Strandfontein to their respective school (s) Groote Schuur High School and return. Timetable --- Morning:06:15 -07:30, afternoon:15:30-16:30

### Staff

The conveyance of staff or employees from their residences in Mitchell's palin, Strandfontein, Ottery, Woodstock, Bellville, Mfuleni, khayelitsha, Blackheath, Elsies river, Bishop lavis, Parow, Mfuleni, Delft, Kuilsriver, Eerster river, Kraaifontein, mandalay, Hsnover park, lavender Hill, Seawind, Crawford, Samora machell, Gugulethu, Cross roads, Luzuko, Browns farm, Manenberg, Phillip to place(s) of employement at Artscape, , D.F Malan, Cape Town and return. Timetable --- Evenings:20:00 -23:30

App. No:	2020-01-1850	App. Type:	Apply for a New Operating Licence
Applicant:	Advent 5 (PTY) LTD	Seating Capacity:	4
ld No:	2015/415550/07	Address:	116 Repulse Road Rylands Athlone, 7764

# Licence No:

### Charter

From holders place of business at 116 Repulse Road Rylands Athlone to points within The Republic of South Africa and return.

Athlone, 7764

App. No:	2020-01-1852	App. Type:	Apply for a New Operating Licence
Applicant:	Advent 5 (PTY) LTD	Seating Capacity:	4
ld No:	2015/415550/07	Address:	116 Repulse Road Rylands

### Licence No:

### Charter

From holders place of business at 116 Repulse Road Rylands Athlone to points within The Republic of South Africa and return.

App. No:	2020-01-1854	Арр. Туре:	Apply for a New Operating Licence
Applicant:	Mesuli Fiphaza	Seating Capacity:	14
ld No:	7508225698088	Address:	7506 Itsomo Street, Mfuleni, Ext 6, Eerste River, 7100

### Licence No:

### Charter

From holders place of business at 7506 Itsomo Street, Mfuleni, Ext 6, Eerste River to points within The Republic of South Africa and return.

App. No:	2020-01-1856	App. Type:	Apply to Amend an Operating Licence
Applicant:	WAXA, MTHUTHUZELI	Seating Capacity:	15
ld No:	7001106588081	Address:	07 Winnie Mandela Street Bredasdorp, Bredasdorp, 7280

Licence No: 1916256

### Local Minibus Taxi

766 - PROTEM - BREDASDORP - Vanaf Protem Skemahuise, regs in gruispad tot by Kykoedie no 1, links in R317, langs R317 tot by Kykoedie no 2, regs in gruispad na Klipdale, Soutkuil, Halfaampieskraal, terug na Kykoedie no 2, regs in R317, langs R317 tot by aansluiting met R316, langs R316, in Langstraat Bredasdorp na Friendly Grocer Bredasdorp en terug oor dieselfde roete.

874 - BREDASDORP - BREDASDORP - Vanaf Taxi Staanplek te Langstraat na punte geleë binne die Woongebiede van Bredasdorp en terug.

R79 - BREDASDORP - STRUISBAAI/AGULHAS - VANAF TAXI STAANPLEK TE SEALYSTRAAT, BREDASDORP VERBY SAPS KANTORE OP R319 NA STRUISBAAI, LAAI AF BY TAXI STAANPLEK STRUISBAAI EN DAN NA AGULHAS EN WEER OP DIESELFDE ROETE TERUG.

### Scholar

Scholar Service --- The conveyance of learners from their residences which is situated in Bredasdorp to their respective schools namely Bredasdorp Primary School, Bredasdorp High School, Babbel en Krabbel Kleuterskool and De Heide Primary School and return as per timetable. Timetable --- Morning : 06h00 - 08h00 Afternoon : 13h00 - 15h30 Generic Conditions ---

App. No: Applicant:	2020-01-1862 MOLWANA NOPHUMLA BEAUTY	App. Type: Seating Capacity:	Apply for a New Operating Licence 15
ld No:	6704290567081	Address:	1734 HANI STREET, OLD CROSSROADS, NYANGA, 7753

### Licence No:

### Local Minibus Taxi

1 - BELLVILLE - DURBANVILLE - From Taxi Rank at Bellville, left into Station Road, right into Durban Road which becomes Willie van Schoor Road, left into Bill Bezuidenhout Road, right into Tyger Valley Centre, right into Old Oak Road, left into Durbanville Road, right into Wellington Road, left into New Street, right into Durbanville Taxi Rank and return along the same route.

175 - BELLVILLE - EVERSDAL - Vanaf Taxi Staanplek te Bellville, in Charl Malanstraat, regs in Voortrekkerweg, links met Ou Paarlweg, links in Bill Bezuidenhout Rylaan, regs in Suikerbossiestraat, links in Old Oakweg, regs in Panoramaweg, links in Mountainview, regs in Edelweisstraat, regs in Kendalweg, regs in Sondal oor Eversdalweg in Mopaniestraat, links in Bethaniestraat, regs in Vyeboomstraat Eversdal en terug soos volg: regs in Hebronstraat, oor Eversdalweg, in Chanteleur oor Mountainview in Panoramaweg, oor Old Oakweg, in Sonneblomstraat, links in Bill Bezuidenhout Rylaan, regs in Ou Paarlweg, regs in Voortrekkerweg, links in Charl Malanstraat na Staanplek te Bellville Spoorwegstasie.

3 - BELLVILLE - KHAYELITSHA - From Taxi Rank at Bellville, right into Charl Malan Street, right into Voortrekker Road, along Voortrekker Road which becomes Strand Road, right into R300, left onto N2, along N2, left at Khayelitsha off-ramp, right into Steve Biko Drive to Site C and Site B Khayelitsha and return along the same route.

4 - BELLVILLE - MOWBRAY - From the Taxi Rank at Bellville, right into Charl Malan Street, right into Belrail Road, right into Modderdam Road which becomes Duinefontein Road, right into Klipfontein Road, along Klipfontein Road which becomes Durban Road to Taxi Rank at Mowbray Railway Station and return along the same route.

601 - BELLVILLE - WELGEMOED - From Taxi Rank at Bellville, into Station Road, right into Durban Road, left into A J West Road, left into Market Street, right into Landros Street, left into Voortrekker Road, right into Lincoln Ave, left into Frans Conradie Drive, right into Mike Pienaar Drive, left at Karl Bremer to drop-off and pick-up, left into Mike Pienaar, into Jip De Jager Drive, right into Van Riebeeckhof Road to Welgedacht Welgemoed to dropoff and pick-up only and return along the same route.

F77 - BELLVILLE - MITCHELL'S PLAIN - From Taxi Rank in Bellville, into Charl Malan Street, right into Voortrekker Road, right into R300, along R300, left into AZ Berman Road, right into Imperial Road, right into First Avenue to Mitchells Plain Taxi Rank Mitchells Plain and return along the same route.

K93 - BELLVILLE - DU NOON - FROM BELLVILLE INTERCHANGE, CHARL MALAN STREET, LEFT INTO VOORTREKKER ROAD, RIGHT DURBAN ROAD, LEFT MIKE PIENAAR STREET, LEFT FRANS CONRADIE DRIVE, RIGHT GILL HAROM, LEFT INTO FRANS CONRADIE, RIGHT INTO VASCO BOULEVARD, LEFT WINFIELD PHASE WHICH JOIN MONTAGUE AVENUE, JOIN EDGEMEAD DRIVE, LEFT BOSMANDAM ROAD ONTO MONTAGUE AVENUE, RIGHT INTO KOEBERG ROAD, BLOUBERG DRIVE, LEFT INTO KOEBERG ROAD TO DU-NOON TAXI RANK AND RETURN ALONG THE SAME ROUTE.

P55 - BELLVILLE - TYGERVALLEY CENTRE - FROM BELLVILLE PUBLIC TRANSPORT INTERCHANGE, LEFT INTO BELRAIL ROAD, RIGHT INTO CHARL MALAN, LEFTINTO VOORTREKKER ROAD, RIGHT INTO DURBAN ROAD, PROCEED ALONG DURBAN ROAD WHICH BECOMES WILLIE VAN SCHOOR AVENUE, LEFT INTO BILL BEZUIDENHOUT RIGHT INTO TYGERBERG VALLEI ROAD, STRAIGHT INTO BRIDAL CLOSE (DROP OFF ONLY) AT TYGER FALLS WATERFRONT PROCEED TO WILLOWBRIDGE SHOPPING CENTRE (DROP OFF ONLY) AND RIGHT INTO TYGERVALLEY MALL AND RETURN ALONG THE SAME ROUTE ..

P56 - BELLVILLE - VREDEKLOOF - FROM BELLVILLE PUBLIC TRANSPORT INTERCHANGE, BELLRAIL ROAD, LEFT MODDERDAM ROAD, RIGHT VOORTREKKER ROAD, LEFT INTO OLD PAARL, LEFT INTO BILL BEZUIDENHOUT, RIGHT INTO SUIKERBOSSIE ROAD, LEFT INTO OLD OAK, RIGHT INTO EVERSDAL/STELLENRYK, RIGHT INTO DE BRON, RIGHT INTO VREDEKLOOF, LEFT INTO BOULEVARD ROAD RIGHT INTO DE BRON ROAD AND RETURN ALONG THE SAME ROUTE.

P72 - BELLVILLE - SAMORA - FROM BELLVILLE INTERCHANGE RIGHT INTO BELLRAIL ROAD, MODDERDAM ROAD, LEFT INTO BORCHARDS QUARRY, RIGHT MILLER N5, RIGHT NY6 LEFT NY 108, LEFT INTO NY1, RIGHT LANSDOWNE LEFT IN DUINEFONTEIN EXT, LEFT INTO VANGUARD DRIVE, LEFT INTO OLIVER TAMBO DRIVE TO RANK AND RETURN ALONG THE SAME ROUTE.

P73 - BELLVILLE - GUGULETU - FROM BELLVILLE INTERCHANGE, RIGHT BELLRAIL ROAD, MODDERDAM ROAD, LEFT BORCHARDS QUARRY RIGHT NY5, NY6, LEFT NY108, LEFT NY1 TO GUGULETU TAXI RANK AND RETURN ALONG THE ROUTE.

Q56 - BELLVILLE - LOWER CROSS ROADS - FROM BELLVILLE INTERCHANGE MODDERDAM ROAD, LEFT STELLENBOSCH ROAD, RIGHT TO M171 TO SYMPHONY WAY TURN LEFT NONDLWANA ROAD NTLOYIYA ROAD RIGHT QAQNZI STREET, LEFT TO LOWER CROSS ROADS TAXI RANK.

App. No: 2020-01-1863 Applicant: Id No: 5611265708080

metshane wellington

App. Type: Seating Capacity: Address:

Apply for a New Operating Licence 15 no 10 sekuqala street kayamnadi stellenbosch, 7600

Licence No:

### Charter

From holders place of business at no 10 sokuqala street, kayamnadi, stellenbosch, 7600 to points within The Republic of South Africa and return.

App. No: Applicant:	2020-01-1869 HERRINGER KEITH CHARLES	App. Type: Seating Capacity:	Apply for a New Operating Licence 61
ld No:	6104165140082	Address:	HILLSTRAAT 64 Oudtshoorn North Oudtshoorn, OUDTSHOORN, 6620

# Licence No:

### Charter

From holders place of business at 64 Hill street, Oudtshoorn to points within The Republic of South Africa and return.

### Scholar

The conveyance of learners from their residences in Oudtshoorn to their respective school(s) Sacred Heart and De Villiers Primary School and return. Timetable --- 06h30am- 08h00, 13h00pm - 15h00pm

App. No:	2020-01-1871	Арр. Туре:	Apply for a New Operating Licence
Applicant:	MOLWANA NOPHUMLA BEAUTY	Seating Capacity:	15
ld No:	6704290567081	Address:	1734 HANI STREET, OLD CROSSROADS, NYANGA, 7753

### Licence No:

### Local Minibus Taxi

1 - BELLVILLE - DURBANVILLE - From Taxi Rank at Bellville, left into Station Road, right into Durban Road which becomes Willie van Schoor Road, left into Bill Bezuidenhout Road, right into Tyger Valley Centre, right into Old Oak Road, left into Durbanville Road, right into Wellington Road, left into New Street, right into Durbanville Taxi Rank and return along the same route.

124 - BELLVILLE - CAPE TOWN - From taxi rank in Suid Street Bellville, right into Charl Malan Street, left into Voortrekker Road, along Voortrekker Road through Parow, Goodwood, Maitland and Salt River, into Russel Street, right into Sir Lowry Road, right into Oswald Parow Street to Top Deck Cape Town railway station Cape Town and return along the same route. (Drop-Off only)

175 - BELLVILLE - EVERSDAL - Vanaf Taxi Staanplek te Bellville, in Charl Malanstraat, regs in Voortrekkerweg, links met Ou Paarlweg, links in Bill Bezuidenhout Rylaan, regs in Suikerbossiestraat, links in Old Oakweg, regs in Panoramaweg, links in Mountainview, regs in Edelweisstraat, regs in Kendalweg, regs in Sondal oor Eversdalweg in Mopaniestraat, links in Bethaniestraat, regs in Vyeboomstraat Eversdal en terug soos volg: regs in Hebronstraat, oor Eversdalweg, in Chanteleur oor Mountainview in Panoramaweg, oor Old Oakweg, in Sonneblomstraat, links in Bill Bezuidenhout Rylaan, regs in Ou Paarlweg, regs in Voortrekkerweg, links in Charl Malanstraat na Staanplek te Bellville Spoorwegstasie.

2 - BELLVILLE - NYANGA - From Taxi Rank at Bellville, right into Charl Malan Street, right into Belrail Road, right into Modderdam Road, left into Borchards Quarry Road, right into NY 108, left into Owen Road, left into Millers Road, right into Zwelitsha Drive, right into Sithandathu Road to Nyanga Taxi Rank and return along the same route.

3 - BELLVILLE - KHAYELITSHA - From Taxi Rank at Bellville, right into Charl Malan Street, right into Voortrekker Road, along Voortrekker Road which becomes Strand Road, right into R300, left onto N2, along N2, left at Khayelitsha off-ramp, right into Steve Biko Drive to Site C and Site B Khayelitsha and return along the same route.

4 - BELLVILLE - MOWBRAY - From the Taxi Rank at Bellville, right into Charl Malan Street, right into Belrail Road, right into Modderdam Road which becomes Duinefontein Road, right into Klipfontein Road, along Klipfontein Road which becomes Durban Road to Taxi Rank at Mowbray Railway Station and return along the same route.

601 - BELLVILLE - WELGEMOED - From Taxi Rank at Bellville, into Station Road, right into Durban Road, left into A J West Road, left into Market Street, right into Landros Street, left into Voortrekker Road, right into Lincoln Ave, left into Frans Conradie Drive, right into Mike Pienaar Drive, left at Karl Bremer to drop-off and pick-up, left into Mike Pienaar, into Jip De Jager Drive, right into Van Riebeeckhof Road to Welgedacht Welgemoed to drop-off and pick-up only and return along the same route.

602 - BELLVILLE - WELGEMOED - From Taxi Rank at Bellville, into Station Road, right into Durban Road, left into A J West Road, left into Market Street, right into Landros Street, left into Voortrekker Road, right into Lincoln Ave, left into Hendrik Vervoed Road, right into Jip De Jager Drive, right into Van Riebeeckhof Road to Welgedacht Welgemoed to drop-off and pick-up only and return along the same route.

F41 - BELLVILLE - DURBANVILLE - From Taxi Rank at Bellville, into Station Road, right into Durban Road, Into Willie Van Schoor Drive, along Willie Van Schoor Drive which becomes Durbanville Drive, along Durbanville Drive, right into Wellington Road, left into New Street to Taxi Rank in Durbanville and return along the same route subject to the condition that vehicle may only rank for 10 minutes at any given time.

F77 - BELLVILLE - MITCHELL'S PLAIN - From Taxi Rank in Bellville, into Charl Malan Street, right into Voortrekker Road, right into R300, along R300, left into AZ Berman Road, right into Imperial Road, right into First Avenue to Mitchells Plain Taxi Rank Mitchells Plain and return along the same route.

K93 - BELLVILLE - DU NOON - FROM BELLVILLE INTERCHANGE, CHARL MALAN STREET, LEFT INTO VOORTREKKER ROAD, RIGHT DURBAN ROAD, LEFT MIKE PIENAAR STREET, LEFT FRANS CONRADIE DRIVE, RIGHT GILL HAROM, LEFT INTO FRANS CONRADIE, RIGHT INTO VASCO BOULEVARD, LEFT WINFIELD PHASE WHICH JOIN MONTAGUE AVENUE, JOIN EDGEMEAD DRIVE, LEFT BOSMANDAM ROAD ONTO MONTAGUE AVENUE, RIGHT INTO KOEBERG ROAD, BLOUBERG DRIVE, LEFT INTO KOEBERG ROAD TO DU-NOON TAXI RANK AND RETURN ALONG THE SAME ROUTE.

P55 - BELLVILLE - TYGERVALLEY CENTRE - FROM BELLVILLE PUBLIC TRANSPORT INTERCHANGE, LEFT INTO BELRAIL ROAD, RIGHT INTO CHARL MALAN, LEFTINTO VOORTREKKER ROAD, RIGHT INTO DURBAN ROAD, PROCEED ALONG DURBAN ROAD WHICH BECOMES WILLIE VAN SCHOOR AVENUE, LEFT INTO BILL BEZUIDENHOUT RIGHT INTO TYGERBERG VALLEI ROAD, STRAIGHT INTO BRIDAL CLOSE (DROP OFF ONLY) AT TYGER FALLS WATERFRONT PROCEED TO WILLOWBRIDGE SHOPPING CENTRE (DROP OFF ONLY) AND RIGHT INTO TYGERVALLEY MALL AND RETURN ALONG THE SAME ROUTE..

P56 - BELLVILLE - VREDEKLOOF - FROM BELLVILLE PUBLIC TRANSPORT INTERCHANGE, BELLRAIL ROAD, LEFT MODDERDAM ROAD, RIGHT VOORTREKKER ROAD, LEFT INTO OLD PAARL, LEFT INTO BILL BEZUIDENHOUT, RIGHT INTO SUIKERBOSSIE ROAD, LEFT INTO OLD OAK, RIGHT INTO EVERSDAL/STELLENRYK, RIGHT INTO DE BRON, RIGHT INTO VREDEKLOOF, LEFT INTO BOULEVARD ROAD RIGHT INTO DE BRON ROAD AND RETURN ALONG THE SAME ROUTE.

P72 - BELLVILLE - SAMORA - FROM BELLVILLE INTERCHANGE RIGHT INTO BELLRAIL ROAD, MODDERDAM ROAD, LEFT INTO BORCHARDS QUARRY, RIGHT MILLER N5, RIGHT NY6 LEFT NY 108, LEFT INTO NY1, RIGHT LANSDOWNE LEFT IN DUINEFONTEIN EXT, LEFT INTO VANGUARD DRIVE, LEFT INTO OLIVER TAMBO DRIVE TO RANK AND RETURN ALONG THE SAME ROUTE.

P73 - BELLVILLE - GUGULETU - FROM BELLVILLE INTERCHANGE, RIGHT BELLRAIL ROAD, MODDERDAM ROAD, LEFT BORCHARDS QUARRY RIGHT NY5, NY6, LEFT NY108, LEFT NY1 TO GUGULETU TAXI RANK AND RETURN ALONG THE ROUTE.

Q56 - BELLVILLE - LOWER CROSS ROADS - FROM BELLVILLE INTERCHANGE MODDERDAM ROAD, LEFT STELLENBOSCH ROAD, RIGHT TO M171 TO SYMPHONY WAY TURN LEFT NONDLWANA ROAD NTLOYIYA ROAD RIGHT QAQNZI STREET, LEFT TO LOWER CROSS ROADS TAXI RANK.

App. No:	2020-01-1874	App. Type:	Apply for a New Operating Licence
Applicant:	MOLWANA NOPHUMLA BEAUTY	Seating Capacity:	15
ld No:	6704290567081	Address:	1734 HANI STREET, OLD CROSSROADS, NYANGA, 7753

### Licence No:

#### Local Minibus Taxi

1 - BELLVILLE - DURBANVILLE - From Taxi Rank at Bellville, left into Station Road, right into Durban Road which becomes Willie van Schoor Road, left into Bill Bezuidenhout Road, right into Tyger Valley Centre, right into Old Oak Road, left into Durbanville Road, right into Wellington Road, left into New Street, right into Durbanville Taxi Rank and return along the same route.

124 - BELLVILLE - CAPE TOWN - From taxi rank in Suid Street Bellville, right into Charl Malan Street, left into Voortrekker Road, along Voortrekker Road through Parow, Goodwood, Maitland and Salt River, into Russel Street, right into Sir Lowry Road, right into Oswald Parow Street to Top Deck Cape Town railway station Cape Town and return along the same route. (Drop-Off only)

www.westerncape.gov.za

This gazette is also available free online at www.gpwonline.co.za

175 - BELLVILLE - EVERSDAL - Vanaf Taxi Staanplek te Bellville, in Charl Malanstraat, regs in Voortrekkerweg, links met Ou Paarlweg, links in Bill Bezuidenhout Rylaan, regs in Suikerbossiestraat, links in Old Oakweg, regs in Panoramaweg, links in Mountainview, regs in Edelweisstraat, regs in Kendalweg, regs in Sondal oor Eversdalweg in Mopaniestraat, links in Bethaniestraat, regs in Vyeboomstraat Eversdal en terug soos volg: regs in Hebronstraat, oor Eversdalweg, in Chanteleur oor Mountainview in Panoramaweg, oor Old Oakweg, in Sonneblomstraat, links in Bill Bezuidenhout Rylaan, regs in Ou Paarlweg, regs in Voortrekkerweg, links in Charl Malanstraat na Staanplek te Bellville Spoorwegstasie.

2 - BELLVILLE - NYANGA - From Taxi Rank at Bellville, right into Charl Malan Street, right into Belrail Road, right into Modderdam Road, left into Borchards Quarry Road, right into NY 108, left into Owen Road, left into Millers Road, right into Zwelitsha Drive, right into Sithandathu Road to Nyanga Taxi Rank and return along the same route.

3 - BELLVILLE - KHAYELITSHA - From Taxi Rank at Bellville, right into Charl Malan Street, right into Voortrekker Road, along Voortrekker Road which becomes Strand Road, right into R300, left onto N2, along N2, left at Khayelitsha off-ramp, right into Steve Biko Drive to Site C and Site B Khayelitsha and return along the same route.

319 - BELLVILLE - EVERSDAL - From Taxi loading / off-loading facility at Charl Malan Street Bellville, right into Voortrekker Road, left into Old Paarl Road, left into Bill Bezuidenhout Drive, right into Suikerbossie Street, left into Old Oak Road, right into Panorama Road, left into Mountainview Road, right into Edelweis Street, right into Kendal Road, right into Sondal Road crossing Eversdal Road into Mopanie Street, left into Bethane Street, right into Vygeboom Street Eversdal and return via the same route along the same route.

4 - BELLVILLE - MOWBRAY - From the Taxi Rank at Bellville, right into Charl Malan Street, right into Belrail Road, right into Modderdam Road which becomes Duinefontein Road, right into Klipfontein Road, along Klipfontein Road which becomes Durban Road to Taxi Rank at Mowbray Railway Station and return along the same route.

601 - BELLVILLE - WELGEMOED - From Taxi Rank at Bellville, into Station Road, right into Durban Road, left into A J West Road, left into Market Street, right into Landros Street, left into Voortrekker Road, right into Lincoln Ave, left into Frans Conradie Drive, right into Mike Pienaar Drive, left at Karl Bremer to drop-off and pick-up, left into Mike Pienaar, into Jip De Jager Drive, right into Van Riebeeckhof Road to Welgedacht Welgemoed to drop-off and pick-up only and return along the same route.

602 - BELLVILLE - WELGEMOED - From Taxi Rank at Bellville, into Station Road, right into Durban Road, left into A J West Road, left into Market Street, right into Landros Street, left into Voortrekker Road, right into Lincoln Ave, left into Hendrik Vervoed Road, right into Jip De Jager Drive, right into Van Riebeeckhof Road to Welgedacht Welgemoed to drop-off and pick-up only and return along the same route.

F41 - BELLVILLE - DURBANVILLE - From Taxi Rank at Bellville, into Station Road, right into Durban Road, Into Willie Van Schoor Drive, along Willie Van Schoor Drive which becomes Durbanville Drive, along Durbanville Drive, right into Wellington Road, left into New Street to Taxi Rank in Durbanville and return along the same route subject to the condition that vehicle may only rank for 10 minutes at any given time.

F77 - BELLVILLE - MITCHELL'S PLAIN - From Taxi Rank in Bellville, into Charl Malan Street, right into Voortrekker Road, right into R300, along R300, left into AZ Berman Road, right into Imperial Road, right into First Avenue to Mitchells Plain Taxi Rank Mitchells Plain and return along the same route.

K93 - BELLVILLE - DU NOON - FROM BELLVILLE INTERCHANGE, CHARL MALAN STREET, LEFT INTO VOORTREKKER ROAD, RIGHT DURBAN ROAD, LEFT MIKE PIENAAR STREET, LEFT FRANS CONRADIE DRIVE, RIGHT GILL HAROM, LEFT INTO FRANS CONRADIE, RIGHT INTO VASCO BOULEVARD, LEFT WINFIELD PHASE WHICH JOIN MONTAGUE AVENUE, JOIN EDGEMEAD DRIVE, LEFT BOSMANDAM ROAD ONTO MONTAGUE AVENUE, RIGHT INTO KOEBERG ROAD, BLOUBERG DRIVE, LEFT INTO KOEBERG ROAD TO DU-NOON TAXI RANK AND RETURN ALONG THE SAME ROUTE.

P55 - BELLVILLE - TYGERVALLEY CENTRE - FROM BELLVILLE PUBLIC TRANSPORT INTERCHANGE, LEFT INTO BELRAIL ROAD, RIGHT INTO CHARL MALAN, LEFTINTO VOORTREKKER ROAD, RIGHT INTO DURBAN ROAD, PROCEED ALONG DURBAN ROAD WHICH BECOMES WILLIE VAN SCHOOR AVENUE, LEFT INTO BILL BEZUIDENHOUT RIGHT INTO TYGERBERG VALLEI ROAD, STRAIGHT INTO BRIDAL CLOSE (DROP OFF ONLY) AT TYGER FALLS WATERFRONT PROCEED TO WILLOWBRIDGE SHOPPING CENTRE (DROP OFF ONLY) AND RIGHT INTO TYGERVALLEY MALL AND RETURN ALONG THE SAME ROUTE..

P56 - BELLVILLE - VREDEKLOOF - FROM BELLVILLE PUBLIC TRANSPORT INTERCHANGE, BELLRAIL ROAD, LEFT MODDERDAM ROAD, RIGHT VOORTREKKER ROAD, LEFT INTO OLD PAARL, LEFT INTO BILL BEZUIDENHOUT, RIGHT INTO SUIKERBOSSIE ROAD, LEFT INTO OLD OAK, RIGHT INTO EVERSDAL/STELLENRYK, RIGHT INTO DE BRON, RIGHT INTO VREDEKLOOF, LEFT INTO BOULEVARD ROAD RIGHT INTO DE BRON ROAD AND RETURN ALONG THE SAME ROUTE.

P72 - BELLVILLE - SAMORA - FROM BELLVILLE INTERCHANGE RIGHT INTO BELLRAIL ROAD, MODDERDAM ROAD, LEFT INTO BORCHARDS QUARRY, RIGHT MILLER N5, RIGHT NY6 LEFT NY 108, LEFT INTO NY1, RIGHT LANSDOWNE LEFT IN DUINEFONTEIN EXT, LEFT INTO VANGUARD DRIVE, LEFT INTO OLIVER TAMBO DRIVE TO RANK AND RETURN ALONG THE SAME ROUTE.

P73 - BELLVILLE - GUGULETU - FROM BELLVILLE INTERCHANGE, RIGHT BELLRAIL ROAD, MODDERDAM ROAD, LEFT BORCHARDS QUARRY RIGHT NY5, NY6, LEFT NY108, LEFT NY1 TO GUGULETU TAXI RANK AND RETURN ALONG THE ROUTE.

Q56 - BELLVILLE - LOWER CROSS ROADS - FROM BELLVILLE INTERCHANGE MODDERDAM ROAD, LEFT STELLENBOSCH ROAD, RIGHT TO M171 TO SYMPHONY WAY TURN LEFT NONDLWANA ROAD NTLOYIYA ROAD RIGHT QAQNZI STREET, LEFT TO LOWER CROSS ROADS TAXI RANK.

App. No:	2020-01-1877	Арр. Туре:	Apply for a New Operating Licence
Applicant:	MDO THEMBILE	Seating Capacity:	15
ld No:	8309265584083	Address:	12 Watford Street, Westbank, KUILSRIVER, 7580

#### Licence No:

#### Charter

From holders place of business at 15771 Zandile Street Bloekombos to points within The Republic of South Africa and return.

App. No:	2020-01-1878	Арр. Туре:	Apply for a New Operating Licence
Applicant:	MDO THEMBILE	Seating Capacity:	15
ld No:	8309265584083	Address:	12 Watford Street, Westbank, KUILSRIVER, 7580

# Licence No:

### Charter

From holders place of business at [Address] to points within The Republic of South Africa and return.

App. No:	2020-01-1879	Арр. Туре:	Apply for a New Operating Licence
Applicant:	MDO THEMBILE	Seating Capacity:	15
ld No:	8309265584083	Address:	12 Watford Street, Westbank, KUILSRIVER, 7580

#### Licence No:

#### Charter

From holders place of business at ZANDILE STREET BLOEKOMBOS KRAAIFONTEIN to points within The Republic of South Africa and return.

App. No:	2020-01-1880	Арр. Туре:	Apply for a New Operating Licence
Applicant:	LWANYANA, BONGILE VINCENT	Seating Capacity:	15
ld No:	7906275587088	Address:	10 Mayflower Road Houghton Place Eerste River, Houghton Place, Eerster Rivier, 7100

### Licence No:

#### Charter

From holders place of business at 10 MAY FLOWER ROAD, HOUGHTON PLACE, EERSTERIVIER, 7100 to points within The Republic of South Africa and return.

App. No:	2020-01-1882	Арр. Туре:	Apply for a New Operating Licence
Applicant:	Isaac Janse	Seating Capacity:	9
ld No:	7909155180081	Address:	6 Hercules Street George, 6529
Licence No:			

### Charter

From holders place of business at 6 Hercules Street George to points within The Republic of South Africa and return.

### Staff

The conveyance of staff or employees from their residences in Pacaltsdorp, Parkdene, Conville, Borchards,Rosemore, Protea Park to place(s) of employement at Groenkloof George Care Unit, Groenkloof Avenue and return. Timetable --- Morning: 05h00 - 08h00 Afternoon : 18h00 - 21h00

App. No:	2020-01-1888	App. Type:	Apply for a New Operating Licence
Applicant:	Phumela Siswana	Seating Capacity:	15
ld No:	9009101229088	Address:	28455 Mbeli Street Wallacedene Kraaifontein, 7570

# Licence No:

### Charter

From holders place of business at Mbeli Street Wallacedene Kraaifontein to points within The Republic of South Africa and return.

App. No: Applicant:	2020-01-1894 Enrico Storm Jean-	App. Type: Seating Capacity:	Apply for a New Operating Licence
Applicant.	Pierre Nel	Sealing Capacity.	15
ld No:	9703255293086	Address:	27 Jupiter Street Rocklands, Mitchells Plain, 7785

### Licence No:

### Charter

From holders place of business at 27 Jupiter Street, Rocklands, mitchells Plain to points within The Republic of South Africa and return.

#### Scholar

The conveyance of learners from their residences in Ottery, Lotus River, Pelican Park to their respective school (s) Mount View High School and return. Timetable --- Morning: 06H00 - 08H30 Afternoon: 12H30 - 17H30

App. No:	2020-01-1926	App. Type:	Apply for a New Operating Licence
Applicant:	DIKANA, ZUZIWE NO GIRL	Seating Capacity:	15
ld No:	6612140689080	Address:	58 Tokwana Street, Mfuleni, 7100
Licence No:			

#### Charter

From holders place of business at 58 TOKWANA STREET MFULENI to points within The Republic of South Africa and return.

App. No:	2020-01-1930	App. Type:	Apply for a New Operating Licence
Applicant:	ELLE PRIVATE TOURS AND AIRPORT TRANSFER ( PTY) LTD	Seating Capacity:	4
ld No:	201900279707	Address:	118 broad road wynberg, 7800

### Licence No:

### Charter

From holders place of business at 118 broad road, wynberg, 7800 to points within The Republic of South Africa and return.

App. No:	2020-01-1931	App. Type:	Apply for a New Operating Licence
----------	--------------	------------	-----------------------------------

Applicant:	PIETERSEN CHARLES	Seating Capacity:	15
ld No:	6009075266085	Address:	P O BOX 129 PNIEL, 7681

#### Licence No:

### Charter

From holders place of business at PNIEL to points within The Republic of South Africa and return.

#### Scholar

The conveyance of learners from their residences in Pniel to their respective school(s) Pniel Primer Skool and return. Timetable --- 06:30-08:30 13:30-16:00

App. No:	2020-01-1935	App. Type:	Apply for a New Operating Licence
Applicant:	ELLE PRIVATE TOURS AND AIRPORT TRANSFERS (PTY) LTD	Seating Capacity:	4
ld No:	201900279707	Address:	118 broad way road wynberg, 7800

# Licence No:

# Charter

From holders place of business at 118 broad way road, wynberg, 7800 to points within The Republic of South Africa and return.

App. No:	2020-01-1940	App. Type:	Apply for a New Operating Licence 5
Applicant:	ANDREW CHIUNYE	Seating Capacity:	
ld No:	CTRZWEE008690911	Address:	55 THANDABANTU STREET DU NOON MILNERTON, 8001

### Licence No:

### Metered Taxi (eHailing)

The provision of metered taxi services using a proprietary software application that enables electronic hailing (ehailing): From licence holders place of business situated at 55 THANDABANTU STREET DU NOON MILNERTON to places within a radius of 35 kilometers and return. Tarrif --- Flag Fall : R15.00, Rate per kilometer : R13.00, Waiting time per hour : R60.00

App. No:	2020-01-1943	App. Type:	Apply for a New Operating Licence
Applicant:	ZAMMIMBA BLESSING	Seating Capacity:	4
ld No:	MA004501	Address:	NY 109 gugulethu cape town, Gugulethu, Cape Town, 7750

#### Licence No:

# Metered Taxi (eHailing)

The provision of metered taxi services using a proprietary software application that enables electronic hailing (e-hailing): From licence holders place of business situated at NY 109 GUGULETHU, CAPE TOWN, 7750 to places within a radius of 35 kilometers and return. Tarrif --- Flag Fall : R15.00, Rate per kilometer : R13.00, Waiting time per hour : R60.00

App. No:	2020-01-1945	Арр. Туре:	Apply to Amend an Operating Licence
Applicant:	NGCONGCO, ABONGILE THEOPHILUS	Seating Capacity:	15
ld No:	9306156217087	Address:	141 MBETHANE STREET, KHAYELETHU, KNYSNA, 6571
Licence No:	1805123		

# Charter

Authority text to be copied/completed from previous issue of operating licence....

From holders place of business at 141 Mbethane street, KHAYALETHU SOUTH kNYSNA to points within The Republic of South Africa and return.

### Local Minibus Taxi

867 - KNYSNA - KNYSNA - From Taxi Rank at Knysna to points within the Municipal Area of Knysna and return.

974 - KNYSNA - DAMSEBOS - From Taxi Rank in Nelson Street Knysna, right into George Street, left into Market Street, right into Main Road, straight into N2 to turn-off for Damsebos to Damsebos and return along the same route.

998 - KNYSNA - CONCORDIA (KNYSNA) - Vanaf Taxi Staanplek te Nelsonstraat Knysna, regs in St Georgesstraat, regs in Greystraat, regop verby Witlokasie na Concordia (Knysna) en terug oor dieselfde roete.

999 - KNYSNA - KEURHOEK - Vanaf Taxi Staanplek in Nelsonstraat Knysna, regs in St Georgesstraat, regs in Greystraat, links in aansluiting met N2, langs N2 vir 8 Km tot afrit na Keurhoek Woongebied en terug oor dieselfde roete.

P88 - GEORGE - SEDGEFIELD - FROM SEDGEFIELD TAXI RANK TO N2 VIA KLEINKRANS VIA WILDERNESS PROCEED TO CRADOCK STREET, GEORGE TAXI RANK DROP OFF AND PICK UP AND RETURN VIA THE SAME ROUTE.

# Long Distance (Unscheduled)

997 - KNYSNA - NEKKIES - Vanaf Taxi Staanplek in Nelsonstraat Knysna, regs in St Georgesstraat, links in Marketstraat, regs in Hoofstraat, wat aansluit met N2, links met N2, links met afrit na Nekkies, links in Unionweg, tot by aflaai punt in Nekkies en terug oor dieselfde roete.

N14 - KNYSNA - KING WILLIAMS TOWN - FROM THE TAXI RANK TO NELSON STREET, TURN RIGHT AT THE ROBOT, TURN RIGHT AGAIN OUT OF TOWN, ON N2, VIA PLETTENBERGBAY, VIA HUMANSDORP, PORT ELIZABETH, GRAHAMSTOWN, PEDDIE AND KING WILLIAMS TOWN, DROP OFF AT THE RANK IN KING WILLIAMS TOWN, COME BACK TO PORT ELIZABETH, LOAD AT THE RANK AND RETURN TO KNYSNA.

P10 - KNYSNA - GEORGE - FROM THE RANK IN NELSON STREET ONTO THE N2 TOWARDS GEORGE ONTO COURTWAY STREET LEFT INTO MEADE STREET RIGHT INTO DONNERAILLE SQUARE, DROP OFF ONLY AND RETURN ALONG THE SAME ROUTE.

P24 - KNYSNA - PLETTENBERG BAY - FROM TAXI RANK IN NELSON STREET, KNYSNA ALONG THE N2 TO PLETTENBERG BAY, TURN OFF FOR KWANOKUTHULA, RIGHT TO SHUBA STREET DROP OFF IN KWANOKUTHULA TAXI RANK AND RETURN TO KNYSNA WITH THE SAME ROUTE NO PASSENGERS TO BE PICKED UP, ONLY DROP OFF AND RETURN BACK.

P81 - KNYSNA SANLAM TAXI RANK - EAST LONDON - FROM SANLAM TAXI RANK IN KNYSNA JOIN THE N2 VIA PLETTENBERG BAY VIA HUMANSDORP VIA JEFFREYS BAY VIA PORT ELIZABETH VIA PORT ALFRED PROCEED TO EAST LONDON TAXI RANK DROP OFF.

P82 - KNYSNA SANLAM RANK - KEISKAMAHOEK - FROM SANLAM TAXI RANK IN KNYSNA JOIN THE N2 PASS PLETTENBERG BAY PASS HUMANSDORP PASS JEFFREYS BAY PASS PORT ELIZABETH PASS GRAHAMSTOWN PASS FORT BEAUFORT PASS ALICE PASS MIDDLEDRIFT PASS DEBENEK TURN LEFT PASS NTABAKANDODA AND PROCEED TO KEISKAMAHOEK TAXI RANK DROP OFF.

P83 - KNYSNA SANLAM TAXI RANK - QUEENSTOWN - FROM SANLAM TAXI RANK IN KNYSNA JOIN N2 PASS PLETTENBERG BAY PASS HUMANSDORP PASS JEFFREYS BAY PASS PORT ELIZABETH PASS GRAHAMSTOWN PASS FORT BEAUFORT PASS SEYMOUR PASS WHITTLESEA PROCEED TO QUEENSTOWN TAXI RANK DROP OFF AND RETURN.

P84 - KNYSNA SANLAM TAXI RANK - LUSIKISIKI - FROM SANLAM TAXI RANK IN KNYSNA TURN LEFT TO JOIN N2 VIA PLETTENBERG BAY VIA HUMANSDORP VIA JEFFREYS BAY VIA PORT ELIZABETH VIA GRAHAMSTOWN VIA PEDDIE VIA KING WILLIAMS TOWN VIA KOMGA VIA BUTTERWORTH VIA IDUTYWA VIA UMTATA VIA LIBODE VIA PORT ST. JOHNS PROCEED TO LUSIKISIKI TAXI RANK DROP OFF AND RETURN.

P85 - KNYSNA SANLAM TAXI RANK - UMTATA - FROM SANLAM TAXI RANK IN KNYSNA TURN LEFT TO JOIN THE N2 PASS PLETTENBERG BAY PASS HUMANSDORP PASS JEFFREYS BAY PASS GRAHAMSTOWN PASS FORT BEAUFORT PASS CATHCART PASS COFIMVABA PASS ENGCOBO PROCEED TO UMTATA TAXI RANK DROP OFF AND RETURN.

P86 - KNYSNA SANLAM TAXI RANK - PORT ELIZABETH - FROM SANLAM TAXI RANK IN KNYSNA TURN LEFT TO N2 VIA PLETTENBERG BAY VIA HUMANSDORP VIA JEFFREYS BAY PROCEED TO PORT ELIZABETH TURN LEFT TO STRUANDALE ROAD TO DAKU ROAD TO NJOLI SQUARE TAXI RANK DROP OFF.

T88 - KNYSNA - KHAYELITSHA, SITE B - From Sanlam Taxi Rank in Knysna turn left join N2 via Sedgefield via Wilderness via George via Mosselbay via Albertinia via Riversdale via Swellendam via Riviersonderend via Somerset West and proceed to Khayalitsha Taxi Rank, Site B, drop off and return.

U38 - MOSSEL BAY - KING WILLIAMSTOWN - From Kwa Nonqaba taxi rank in Mossel Bay via N2 via George via Knysna via Plettenberg Bay via Humansdorp via Port Elizabeth via Grahamstown to King Williamstown and return along the same route.

U46 - SANLAN TAXI RANK - MATATIELE - From Sanlam Taxi Rank in Knysna turn left join N2 pass Plettenberg Bay pass Humansdorp pass Jeffreys Bay pass Port Elizabeth pass Fort Beaufort pass Seymour pass Whittlesea pass Queenstown pass Lady Frere pass Cala pass Elliot pass Ugie pass Maclear pass Mount Fletcher and proceed to Matatiele drop - off and pick- up and return along the same route.

U47 - SANLAM TAXI RANK - QUMBU - From Sanlam Taxi Rank in Knysna turn left join N2 pass Plettenberg Bay pass Humansdorp pass Jeffreys Bay pass Port Elizabeth pass Grahamstown pass Peddie pass King Williams Town pass Komga pass Butterworth pass Idutywa pass Umtata pass Tsolo proceed to Qumbu drop-off and pick- up and return along the same route.

U48 - SANLAM TAXI RANK - ELLIOT - From Sanlam Taxi Rank in Knysna turn right join N2 pass Wilderness pass George pass Uniondale pass Willowmore pass Aberdeen pass Graaf Reinet pass Cradock pass Tarkastad pass Queenstown pass Lady Frere pass Cala proceed to Elliot drop-off and pick-up and return along the same route.

U49 - SANLAM TAXI RANK - LADY FRERE - From Sanlam Taxi Rank in Knysna turn right join N2 pass Wilderness pass George pass Uniondale pass Willowmore pass Aberdeen pass Graaff-Reinet pass Cradock pass Tarkastad pass Queenstown proceed to Lady Frere drop-off and pick-up and return along the same route.

Y4 - KNYSNA - OUDTSHOORN - From Sanlam Taxi Rank in Knysna, onto N2, via Wilderness, via George, over Outeniqua Pass, proceed to Union Square Oudtshoorn Taxi Rank and return along the same route.

#### Scholar

Authority text to be copied/completed from previous issue of operating licence....

The conveyance of learners from their residences in Hornlee, ou pad, Nekkies, Dam se Bos, Khayalethu, Bongani, Concordia, Joods se Kamp, White Location, Sedgefield to their respective school(s) Percy Mdala, Pacalsdorp High School, South Cape College and return. Timetable --- 06h00am - 08h00am, 12h00pm-16h00pm

#### Staff

Authority text to be copied/completed from previous issue of operating licence....

App. No:	2020-01-1948	App. Type:	Apply to Amend an Operating Licence
Applicant:	NGCONGCO, ABONGILE THEOPHILUS	Seating Capacity:	15
ld No:	9306156217087	Address:	141 MBETHANE STREET, KHAYELETHU, KNYSNA, 6571

Licence No: 1868604

#### Charter

From holders place of business at 141 Mbethane street, Khayalethu south Knysna to points within The Republic of South Africa and return.

### Local Minibus Taxi

867 - KNYSNA - KNYSNA - From Taxi Rank at Knysna to points within the Municipal Area of Knysna and return.

974 - KNYSNA - DAMSEBOS - From Taxi Rank in Nelson Street Knysna, right into George Street, left into Market Street, right into Main Road, straight into N2 to turn-off for Damsebos to Damsebos and return along the same route.

996 - KNYSNA - HORNLEE - Vanaf Taxi Staanplek in Nelsonstraat Knysna, regs in St Georgesstraat, links in Marketstraat, regs in Hoofstraat, wat aansluit met N2, regs met afrit na Hornlee, links in Sunridgestraat, links in Davidsonstraat Hornlee en terug oor dieselfde roete.

998 - KNYSNA - CONCORDIA (KNYSNA) - Vanaf Taxi Staanplek te Nelsonstraat Knysna, regs in St Georgesstraat, regs in Greystraat, regop verby Witlokasie na Concordia (Knysna) en terug oor dieselfde roete.

999 - KNYSNA - KEURHOEK - Vanaf Taxi Staanplek in Nelsonstraat Knysna, regs in St Georgesstraat, regs in Greystraat, links in aansluiting met N2, langs N2 vir 8 Km tot afrit na Keurhoek Woongebied en terug oor dieselfde roete.

H81 - KNYSNA - WITLOKASIE - Vanaf taxi staanplek te Nelsonstraat, Knysna, regs in St. Georgesstraat, regs in Rawsonstraat, regs in Graystraat wat later Concordiaweg raak, tot by die finale aflaaipunt, wat 'n draai-area is regoor die Munisipale Sub-Brandweerstasie, Witlokasie en terug oor dieselfde roete.

P10 - KNYSNA - GEORGE - FROM THE RANK IN NELSON STREET ONTO THE N2 TOWARDS GEORGE ONTO COURTWAY STREET LEFT INTO MEADE STREET RIGHT INTO DONNERAILLE SQUARE, DROP OFF ONLY AND RETURN ALONG THE SAME ROUTE.

P88 - GEORGE - SEDGEFIELD - FROM SEDGEFIELD TAXI RANK TO N2 VIA KLEINKRANS VIA WILDERNESS PROCEED TO CRADOCK STREET, GEORGE TAXI RANK DROP OFF AND PICK UP AND RETURN VIA THE SAME ROUTE.

W42 - KNYSNA - SEDGEFIELD - From Knysna Taxi Rank in Nelson Street onto N2 to Sedgefield Taxi Rank in Vink Street and return.

#### Long Distance (Unscheduled)

997 - KNYSNA - NEKKIES - Vanaf Taxi Staanplek in Nelsonstraat Knysna, regs in St Georgesstraat, links in Marketstraat, regs in Hoofstraat, wat aansluit met N2, links met N2, links met afrit na Nekkies, links in Unionweg, tot by aflaai punt in Nekkies en terug oor dieselfde roete.

N14 - KNYSNA - KING WILLIAMS TOWN - FROM THE TAXI RANK TO NELSON STREET, TURN RIGHT AT THE ROBOT, TURN RIGHT AGAIN OUT OF TOWN, ON N2, VIA PLETTENBERGBAY, VIA HUMANSDORP, PORT ELIZABETH, GRAHAMSTOWN, PEDDIE AND KING WILLIAMS TOWN, DROP OFF AT THE RANK IN KING WILLIAMS TOWN, COME BACK TO PORT ELIZABETH, LOAD AT THE RANK AND RETURN TO KNYSNA.

P24 - KNYSNA - PLETTENBERG BAY - FROM TAXI RANK IN NELSON STREET, KNYSNA ALONG THE N2 TO PLETTENBERG BAY, TURN OFF FOR KWANOKUTHULA, RIGHT TO SHUBA STREET DROP OFF IN KWANOKUTHULA TAXI RANK AND RETURN TO KNYSNA WITH THE SAME ROUTE NO PASSENGERS TO BE PICKED UP, ONLY DROP OFF AND RETURN BACK.

P81 - KNYSNA SANLAM TAXI RANK - EAST LONDON - FROM SANLAM TAXI RANK IN KNYSNA JOIN THE N2 VIA PLETTENBERG BAY VIA HUMANSDORP VIA JEFFREYS BAY VIA PORT ELIZABETH VIA PORT ALFRED PROCEED TO EAST LONDON TAXI RANK DROP OFF.

P82 - KNYSNA SANLAM RANK - KEISKAMAHOEK - FROM SANLAM TAXI RANK IN KNYSNA JOIN THE N2 PASS PLETTENBERG BAY PASS HUMANSDORP PASS JEFFREYS BAY PASS PORT ELIZABETH PASS GRAHAMSTOWN PASS FORT BEAUFORT PASS ALICE PASS MIDDLEDRIFT PASS DEBENEK TURN LEFT PASS NTABAKANDODA AND PROCEED TO KEISKAMAHOEK TAXI RANK DROP OFF.

P83 - KNYSNA SANLAM TAXI RANK - QUEENSTOWN - FROM SANLAM TAXI RANK IN KNYSNA JOIN N2 PASS PLETTENBERG BAY PASS HUMANSDORP PASS JEFFREYS BAY PASS PORT ELIZABETH PASS GRAHAMSTOWN PASS FORT BEAUFORT PASS SEYMOUR PASS WHITTLESEA PROCEED TO QUEENSTOWN TAXI RANK DROP OFF AND RETURN.

P85 - KNYSNA SANLAM TAXI RANK - UMTATA - FROM SANLAM TAXI RANK IN KNYSNA TURN LEFT TO JOIN THE N2 PASS PLETTENBERG BAY PASS HUMANSDORP PASS JEFFREYS BAY PASS GRAHAMSTOWN PASS FORT BEAUFORT PASS CATHCART PASS COFIMVABA PASS ENGCOBO PROCEED TO UMTATA TAXI RANK DROP OFF AND RETURN.

P86 - KNYSNA SANLAM TAXI RANK - PORT ELIZABETH - FROM SANLAM TAXI RANK IN KNYSNA TURN LEFT TO N2 VIA PLETTENBERG BAY VIA HUMANSDORP VIA JEFFREYS BAY PROCEED TO PORT ELIZABETH TURN LEFT TO STRUANDALE ROAD TO DAKU ROAD TO NJOLI SQUARE TAXI RANK DROP OFF.

T88 - KNYSNA - KHAYELITSHA, SITE B - From Sanlam Taxi Rank in Knysna turn left join N2 via Sedgefield via Wilderness via George via Mosselbay via Albertinia via Riversdale via Swellendam via Riviersonderend via Somerset West and proceed to Khayalitsha Taxi Rank, Site B, drop off and return.

U46 - SANLAN TAXI RANK - MATATIELE - From Sanlam Taxi Rank in Knysna turn left join N2 pass Plettenberg Bay pass Humansdorp pass Jeffreys Bay pass Port Elizabeth pass Fort Beaufort pass Seymour pass Whittlesea pass Queenstown pass Lady Frere pass Cala pass Elliot pass Ugie pass Maclear pass Mount Fletcher and proceed to Matatiele drop - off and pick- up and return along the same route.

U47 - SANLAM TAXI RANK - QUMBU - From Sanlam Taxi Rank in Knysna turn left join N2 pass Plettenberg Bay pass Humansdorp pass Jeffreys Bay pass Port Elizabeth pass Grahamstown pass Peddie pass King Williams Town pass Komga pass Butterworth pass Idutywa pass Umtata pass Tsolo proceed to Qumbu drop-off and pick- up and return along the same route.

U48 - SANLAM TAXI RANK - ELLIOT - From Sanlam Taxi Rank in Knysna turn right join N2 pass Wilderness pass George pass Uniondale pass Willowmore pass Aberdeen pass Graaf Reinet pass Cradock pass Tarkastad pass Queenstown pass Lady Frere pass Cala proceed to Elliot drop-off and pick-up and return along the same route.

### Scholar

The conveyance of learners from their residences in Hornlee, ou pad, Nekkies, Dam se Bos, Khayalethu, Bongani, Concordia, Joods se Kamp, White Location, Sedgefield to their respective school(s) Percy Mdala High School, Pacaltsdorp High School, South Cape College and return. Timetable --- 06h00pm- 08h00am, 12h00pm - 16h00pm

App. No:	2020-01-1972	App. Type:	Apply to Amend an Operating Licence
Applicant:	HURLING, NIZAAM	Seating Capacity:	15
ld No:	8106265102084	Address:	VALKLAAN 328 Bridgeton Oudtshoorn, BRIDGTON, OUDTSHOORN, 6625

## Licence No: 1892259

### Charter

From holders place of business at Valk Avenue 328 Bridgton, Oudtshoorn 6625 to points within The Republic of South Africa and return.

### Local Minibus Taxi

781 - OUDTSHOORN - OUDTSHOORN -NOORD - Vanaf Taxi Staanplek te Unie Plein Oudtshoorn na punte geleë binne die Munisipale Gebied van Oudtshoorn en terug op die voorwaarde dat hierdie vervoer op hierdie roete slegs tussen die volgende tye mag plaasvind: 1. Maandae tot Donderdae tussen 1) 08h30 en 12hoo, 2) 14h00 en 16h30 en 3) 17h30 en 07h30. 2. Vrydae 08h30 tot Maandae 07h00.

X45 - OUDTSHOORN - KNYSNA - From Oudtshoorn Taxi Rank at Union Square, Bond Street, Oudtshoorn, right into Adderley Street, right into Voortrekker Road, left into Main Street, left into Langenhoven Road, onto N12, right to Unknown Gravel Road to Klipdrif, Doringrivier, Paardebont, return along the same route till R62, alon R62, left into Langenhoven Road, right into Hibernia Street, right into Craddock Street, straight to N2 to Knysna Taxi Rank. Drop off and Pick up passengers and return along the same route.

X46 - OUDTSHOORN - PLETTENBERG BAY - From Oudtshoorn Taxi Rank at Union Square, Bond Street, Oudtshoorn, right into Adderley Street, right into Voortrekker Road, left into Main Street, left into Langenhoven Road, onto N12, right to Unknown Gravel Road to Klipdrif, Doringrivier, Paardebont, return along the same route till R62, alon R62, left into Langenhoven Road, right into Hibernia Street, right into Craddock Street, straight to N2 via Knysna to Plettenberg Bay Taxi Rank. Drop off and Pick up passengers and return along the same route.

X49 - OUDTSHOORN - MOSSELBAY - From Taxi Rank at Union Square, Oudtshoorn, cross Robinson Pass, into Fourie Avenue, left into George Road, right into Kerk Street, left Marsh Street, right into Zietsman Street, right into Matfield Street, into Ernest Robinson Street to Mossel Bay Taxi Rank and return along the same route.

Y7 - OUDTSHOORN - MOSSEL BAY VIA GEORGE, GREAT BRAK RIVER - From taxi rank at Union Square, Bond Street, Oudtshoorn right into Adderley Street, right into Voortrekker Road, left into Main Street, left into Langenhoven Road onto N12, right into unknown gravel road to Klipdrif, Doringrivier, Paardebont and return with the same route till R62 along R62, left into Langehoven Road, right into Hibernia Street, right into Craddock Street till rank at George, from George taxi rank turn right into Marx Street, left into York Street, left into R102, turn right into Great Brak River, proceed until Great Brak River, right in N2, right onto Louise Fourie Road, left into Marsh Street, left into Matfield Street in taxi rank Mossel Bay and return along the same route.

### Long Distance (Unscheduled)

W95 - OUDTSHOORN - PORT ELIZABETH - From taxi rank at Union Square Oudtshoorn into Bond Street, right into Adderley Street left Voortrekker Road, N12 to De rust, right in R341, right in R339 to Uniondale, Haarlem, Louterwater, Krakeel, left in R62 to Joubertina to Kareedouw, left into N2 to Humansdorp left onto N2 to Jeffrey's bay, Uitenhage, Port Elizabeth and left of the N2 Agoepark, Mitchell Vill, Injoli Square and return.

Y8 - OUDTSHOORN - UPINGTON - From rank at Oudtshoorn to Dysseldorp, De Rust. Beaufort West, Victoria West, N10 Upington and return along the same route.

App. No: Applicant:	8436232 RINKWEST, KENNETH MERCUM	App. Type: Seating Capacity:	Apply for a New Operating Licence 15
ld No:	5509115210085	Address:	9 Lantana Street, Wesbank, Malmesbury, 7300

# Licence No:

# Charter

From holders place of business situated in Malmesbury to points within within the Republic of South Africa and return.

### Scholar

The conveyance of scholars from their residences in Malmesbury to their respective schools namely Swartland Primary, Swartland High School, St, thomas Primary, Liebenberg Primary, Wesbank High, Schoonspruit Secondary High and return.

### Timetable

Morning : 06h00 - 08h00 Afternoon : 13h00 - 15h30

#### Staff

The conveyance of staff from their places of residence situated in Darling to Mooreesburg to Swartland Investments and return. Timetable Morning : 05h30 - 06h45 Afternoon : 16h30 - 18h00 The conveyance of staff from their places of residence situated in Malmesbury to Atlatis to their place of employment namely Swartland Investments and return. Timetable Morning : 06h30 - 07h45

Morning : 19h30 - 20h15 :

Evening : 19h30 - 20h15 The conveyance of staff from their places of residence situated esbank Malmesbury to their place of employment namely Pick-a-Pay Malmesbury and return

in Wesbank Malmesbury to their place of employment namely Pick-a-Pay Malmesbury and return. Timetable Morning : 04h00 - 0700 Evening : 20h30 - 21h30

App. No:	8438043	App. Type:	Apply for a New Operating Licence
Applicant:	CCA SHUTTLE TOURS AND TRANSFERS	Seating Capacity:	15
ld No:	201514493707	Address:	410 FOURTH AVENUE, LOTUS RIVER, LOTUS RIVER, 7941

### Licence No:

### Charter

From pick up points situated within a radius of 35 kilometres from place of business situated at 410 Fourth Avenue, Lotus River to points within the Western and Eastern Cape and return.

App. No:	8438059	Арр. Туре:	Apply for a New Operating Licence
Applicant:	J316 EXECUTIVE TOURS AND TRANSFERS	Seating Capacity:	15
ld No:	201930085907	Address:	,
Licence No:			

### Charter

From place of residence situated 2 Burnly Close, 1st Avenue, Grassy Park to points within the RSA and return.

App. No:	8438190	App. Type:	Apply for a New Operating Licence
Applicant:	LITSISANE, MASEBAKI LUDYCIA	Seating Capacity:	15
ld No: Licence No:	8109111168085	Address:	F68 PHASE 5, PA HAMLET, 6840

#### Charter

From holders place of business situated at 68 Piet My Vrou Street, Prince Alfred Hamlet to points within the Republic of South Africa return.

App. No:	8438393	App. Type:	Apply for a New Operating Licence
Applicant:	LALO COLLEEN	Seating Capacity:	15
ld No:	8008140824082	Address:	,
Licence No:			

### Scholar

The conveyance of learners from their place of residences situated in Joe Slovo and Langa to their respective schools namely Prestwich Street Primary School and St Paul's Primary School and return along the same route.

Timetable 06h00 - 08h30 Afternoon : 12h00 - 17h00 Morning :

www.westerncape.gov.za

This gazette is also available free online at www.gpwonline.co.za

# **JOHANNESBURG**

Address to which representations must be submitted: The Secretary, Local Road Transportation Board, Private Bag X12, Johannesburg, 2000, and the respective applicant.

Adres waarheen vertoë gerig moet word: Die Sekretaris, Plaaslike Padvervoerraad, Privaat Sak X12, Johannesburg, 2000, en die betrokke applikant.

Full particulars in respect of each application are open to inspection at the Local Road Transportation Board's office.

Volle besonderhede ten opsigte van elke aansoek lê ter insae by die Plaaslike Padvervoerraad se kantoor.

# **GPGTSHW954**

- 1) AOGPGP0110861 2) LM OLIFANT 7207250384082
- 3) 7222 SECTION 4, MAMELODI WEST, PTA, 0122 MAMELODI AMALGAMATED TAXI ASSOCIATION
   5) 1 x 14 (Seating)

Gazette Number: GPGTSHW954 (31 Jan 2020)

- 4) not available New OL
- 6)

4

- 7.1.) Proposed List of Routes
- 7.1.1.) Minibus taxi-type service
- 7.1.1.1. DENNEBOOM STATION MAIN TAXI RANK (Origin), PRETORIA BLOED STREET MAIN TAXI RANK (Destination) -GPTSHMATA1901(1001MY1001OL00052037)FROM DENNEBOOM/MAMELODI EAST TAXI RANK, LOAD, TURN LEFT INTO TSAMAYA ROAD,PROCEED TO WATLOO ROAD, TURN RIGHT INTO OLD PRETORIA ROAD, PROCEED INTO CHURCH STREET, PROCEED AND TURN LEFT INTO PRINSLOO STREET,TURN RIGHT INTO PRETORIUS STREET, TURN RIGHT INTO VANDER WALT STREET, PROCEED AND TURN RIGHT INTO BLOED STREET TAXI RANK, OFFLOAD AND LOAD. OFFLOAD AND LOAD ALL THE WAY.

**RETURN ROUTE:** 

FROM BLOED STREET MAIN TAXI RANK, LOAD, TURN RIGHT INTO PRINSLOO STREET, PROCEED AND TURN LEFT INTO VERMELEUN STREET, PROCEED INTO CHURCH STREET, PROCEED TO OLD PRETORIA ROAD, PROCEED AND TURN LEFT INTO WATLOO ROAD, TURN INTO ZASM STREET, TURN INTO MASAKHANE ROAD, PROCEED AND ENTER DENNEBOOM/ MAMELODI EAST TAXI RANK, OFFLOAD AND LOAD ALL THE WAY.

7.1.1.2. DENNEBOOM\MAMELODI MAIN TAXI RANK (Origin), PRETORIA CBD (Destination) -GPTSHMATA1901A1(1001MY1001OL00052038)ALTERNATIVE 1. FROM DENNEBOOM STATION MAIN TAXI RANK, PROCEED AND JOIN PRETORIUS STREET, COLBAYN, PROCEED AND TURN LEFT INTO HEMILTON ROAD, TURN RIGHT IN EASLYN STREET, PROCEED TO SUNNYSIDE, JOIN SKINNER STREET, TURN RIGHT VAN DER WALT STRET, PROCEED INTO BLOED STREET, PROCEED TO BLOED STREET MAIN TAXI RANK, OFFLOAD ONLY,

RETURN ROUTE:

FROM BLOED STREET MAIN TAXI RANK, TURN RIGHT INTO BOOM STREET, TURN RIGHT INTO PRINSLOO STREET, LOAD, PROCEED AND TURN LEFT INTO SCHOEMAN STREET, PROCEED STRAIGHT INTO N4 EAST, TURN LEFT INTO WATERMEYER STREET, PROCEED STRAIGHT INTO WATLOO ROAD, PROCEED AND TURN LEFT INTO ZASM STREET, PROCEED AND TURN RIGHT INTO MASAKHANE STREET, PROCEED AND ENTER DENNEBOOM STATION MAIN TAXI RANK. OFFLOAD AND LOAD.

7.1.1.3. DENNEBOOM STATION MAIN TAXI RANK (Origin), BOSMAN STATION TAXI RANK (Destination) -GPTSHMATA1902(1001MY1001K100052041)FROM DENNEBOOM STATION MAIN TAXI RANK, LOAD, PROCEED STRAIGHT INTO MASAKHANE ROAD, PROCEED STRAIGHT INTO WATLOO ROAD, PROCEED STRAIGHT INTO WATERMEYER ROAD, PROCEED AND TURN RIGHT INTO N4 WEST, PROCEED STRAIGHT INTO PRETORIUS STREET, PROCEED AND TURN LEFT INTO GORDON ROAD, LOAD AND OFFLOAD, PROCEED AND TURN RIGHT INTO DUNCAN STREET, OFFLOAD ONLY, PROCEED AND TURN RIGHT INTO LYNWOOD ROAD, LOAD AND OFFLOAD, PROCEED AND TURN RIGHT INTO PARK STREET, OFFLOAD, PROCEED AND PASS LOFTUS STADIUM, PROCEED AND TURN LEFT INTO ANDRIES STREET OFFLOAD PROCEED AND TURN RIGHT INTO BOSMAN STATION MAIN TAXI RANK, LOAD AND OFFLOAD.

**RETURN USING SAME ROUTE:** 

7.1.1.4. DENNEBOOM/MAMELODI EAST TAXI RANK (Origin), MARABASTAD VIA GEZINA/SOUTPAN/CHAMBELIN (Destination) - GPTSHMATA1903(1001MY1001IF00052042)(A) FROM DENNEBOOM TAXI RANK, LOAD, TURN LEFT INTO TSAMAYA ROAD, PROCEED TO STORMVEOL ROAD, PROCEED TO MICHAEL BRINK STREET, TURN LEFT INTO D.F. MALAN, TURN RIGHT INTO H.F VERWOED DRIVE, PROCEED AND TURN RIGHT INTO DR SALVAGE ROAD, PROCEED TURN LEFT INTO BLOED STREET, PROCEED TURN RIGHT INTO JERUSALEM STREET, PROCEED AND ENTER JERUSALEM TAXI RANK, OFFLOAD AND LOAD ALL THE WAY.

**RETURN ROUTE:** 

FROM JERUSALEM TAXI RANK, LOAD, PROCEED TO BOOM STREET, PROCEED AND TURN LEFT INTO DR SALVAGE STREET, PROCEED AND TURN LEFT INTO VOORTREKKER ROAD, PROCEED TURN RIGHT INTO FREDERIKA STREET, PROCEED AND STURN RIGHT INTO FRATES STREET, PROCED AND TURN LEFT INTO MICHAEL BRIK, PROCEED TO STORMVOEL ROAD, PROCEED AND TURN RIGHT INTO MASAKHANE ROAD, PROCEED AND TURN RIGHT INTO ZASM STREET, TURN RIGHT INTO MASAKHANE STREET, PROCEED AND ENTER DENNEBOOM TAXI RANK, OFFLOAD AND LOAD ALL THE WAY.

7.1.1.5. DENNEBOOM/MAMELODI EAST TAXI RANK (Origin), MARABASTAD VIA GEZINA/SOUTPAN/CHAMBELIN (Destination) - GPTSHMATA1903A1(1001MY1001IF00052044)FROM DENNEBOOM TAXI RANK, LOAD, TURN LEFT INTO TSAMAYA ROAD, PROCEED TO STORMVOEL, PROCEED AND TURN LEFT INTO SOUTPAN ROAD, PROCEED TO BLOED STREET, OFFLOAD ONLY, TURN RIGHT INTO JERUSALEM STREET, PROCEED AND ENTER JERUSALEM TAXI RANK, OFFLOAD AND LOAD ALL THE WAY. RETURN ROUTE:

FROM JERUSALEM TAXI RANK, LOAD, TURN RIGHT INTO BOOM STREET, PROCEED TO DR SALVAGE, PROCEED TO SOUTPAN ROAD, PROCEED AND TURN LEFT INTO SOUTPAN, PROCEED INTO MICHAEL BRINK, PROCEED TO STORMVOEL, PROCEED TO MASAKHANE ROAD, PROCEED AND TURN RIGHT INTO ZASM STREET, TURN RIGHT INTO MASAKHANE STREET, PROCEED AND ENTER DENNEBOOM TAXI RANK, OFFLOAD AND LOAD ALL THE WAY.

7.1.1.6. DENNEBOOM/MAMELODI EAST TAXI RANK (Origin), MARABASTAD VIA GEZINA/SOUTPAN/CHAMBELIN (Destination) - GPTSHMATA1903A2(1001MY1001IF00052045)FROM DENNEBOOM TAXI RANK, TURN RIGHT INTO TSAMAYA ROAD, PROCEED TO STORMVOEL ROAD,PROCEED TO MICHAEL BRINK, TURN LEFT INTO CHAMBERLIAN ROAD, PROCEED TURN RIGHT INTO SOUTPAN ROAD,PROCEED TO BLOED STREET, OFFLOAD ONLY, TURN RIGHT INTO JERUSALEM STREET, PROCEED AND ENTER JERUSALEM TAXI RANK, OFFLOAD AND LOAD ALL THE WAY.

#### **RETURN ROUTE:**

FROM JERUSALEM TAXI RANK, LOAD, TURN RIGHT INTO BOOM STREET, PROCEED TO DR SALVAGE, PROCEED TO SOUTPAN ROAD, PROCEED AND TURN LEFT INTO SOUTPAN, PROCEED TO STORMVOEL, PROCEED TO MASAKHANE ROAD, PROCEED AND TURN RIGHT INTO ZASM STREET, TURN RIGHT INTO MASAKHANE STREET, PROCEED AND ENTER DENNEBOOM TAXI RANK, OFFLOAD AND LOAD ALL THE WAY

7.1.1.7. DENNEBOOM/MAMELODI EAST TAXI RANK (Origin), MARABASTAD VIA GEZINA/SOUTPAN/CHAMBELIN (Destination) - GPTSHMATA1903A3(1001MY1001IF00052051)FROM MAMELODI EAST TAXI RANK, LOAD, TURN LEFT INTO TSAMAYA ROAD, TURN RIGHT INTO CROSS ROAD, PROCEED INTO LEDWABA STREET, PROCEED INTO SIBANDA STREET, TURN RIGHT INTO TSAMAYA ROAD, PASS DENNEBOOM TAXI RANK, PROCEED TO STORMVEOL ROAD, PROCEED TO MICHAEL BRINK STREET, TURN LEFT INTO D.F. MALAN, TURN RIGHT INTO H.F VERWOED DRIVE, PROCEED AND TURN RIGHT INTO DR SALVAGE ROAD, PROCEED TURN LEFT INTO BLOED STREET, PROCEED TURN RIGHT INTO JERUSALEM STREET, PROCEED AND ENTER JERUSALEM TAXI RANK, OFFLOAD AND LOAD ALL THE WAY.

#### **RETURN ROUTE:**

FROM JERUSALEM TAXI RANK, LOAD, PROCEED TO BOOM STREET, PROCEED AND TURN LEFT INTO DR SALVAGE STREET, PROCEED AND TURN LEFT INTO VOORTREKKER ROAD, PROCEED TURN RIGHT INTO FREDERIKA STREET, PROCEED AND TURN RIGHT INTO FRATES STREET, PROCEED AND TURN LEFT INTO MICHAEL BRINK, PROCEED TO STORMVOEL ROAD, PROCEED AND TURN RIGHT INTO MASAKHANE ROAD, PROCEED INTO TSAMAYA ROAD, TURN LEFT INTO SIBANDA STREET, TURN RIGHT INTO LEDWABA STREET, PROCEED INTO CROSS ROAD, PROCEED AND TURN LEFT INTO TSAMAYA ROAD, PROCEED AND ENTER MAMELODI EAST TAXI RANK, OFFLOAD AND ALL THE WAY.

7.1.1.8. DENNEBOOM/MAMELODI EAST TAXI RANK (Origin), MARABASTAD VIA GEZINA/SOUTPAN/CHAMBELIN (Destination) - GPTSHMATA1903A4(1001MY1001IF00052052)FROM MAMELODI EAST TAXI RANK, LOAD, TURN LEFT INTO TSAMAYA ROAD, TURN RIGHT INTO CROSS ROAD, PROCEED INTO LEDWABA STREET, PROCEED INTO SIBANDA STREET, TURN RIGHT INTO TSAMAYA ROAD, PASS DENNEBOOM TAXI RANK, PROCEED TO STORMVEOL ROAD, TURN LEFT INTO SOUTPAN ROAD, PROCEED TO DR SALVAGE ROAD, PROCEED STRAIGHT INTO BLOED STREET, OFFLOAD AND LOAD, PROCEED AND TURN RIGHT INTO JERUSALEM STREET, PROCEED AND ENTER MARABASTAD MAIN TAXI RANK, OFFLOAD AND LOAD.

RETURN USING SAME ROUTE

7.1.1.9. NELLMAPIUS TAXI RANK (Origin), MARABASTAD\JERUSELEM TAXI RANK (Destination) -GPTSHMATA1904(1000PO1001IF00052069)FROM NELLMAPIUS TOWNSHIP MAIN TAXI RANK, LOAD, PROCEED TO ALWYN STREET, TURN RIGHT INTO OLD PRETORIA STREET,TURN RIGHT INTO HANS STRYDOM, TURN RIGHT INTO N4 WEST,PROCEED TO PRETORIUS STREET, PROCEED AND TURN RIGHT INTO BOSMAN STREET,PROCEED TURN LEFT INTO BLOEDSTREET, PROCEED TURN RIGHT INTO JERUSALEM STREET, PROCEED AND ENTER JERUSALEM TAXI RANK, OFFLOAD AND LOAD.

#### **RETURN ROUTE:**

FROM JERUSALEM TAXI RANK, LOAD, PROCEED TO BOOM STREET, PROCEED AND TURN RIGHTY INTO ANDRIES STREET, PROCEED AND TUR NLEFT INTO SCHOEMAN STREET, PROCEED TO N2 EAST, PROCEED, TURN HANS STRYDOM STREET, PROCEED AND TURN LEFT INTO OLD PRETORIA ROAD, PROCEED AND TURN ALWYN STREET, PROCEED AND ENTER NELLMAPIUS TOWN, OFFLAOD AND LOAD ALL THE WAY.

7.1.1.1 NELLMAPIUS MAIN TAXI RANK (Origin), PRINSLOO TEMPORARY ALLOCATED TAXI RANK (Destination) -GPTSHMATA1905(1000PN1000LT00052070)FROM NELLMAPIUS MAIN TAXI RANK, LOAD, PROCEED TO ALWYN

STREET, TURN RIGHT INTO OLD PRETORIA ROAD, PROCEED TO CHURCH STREET, PROCEED AND TUR NLEFT IJNTO PRINSLOO STREET, TURN RIGHT INTO PRETORIA STREET, PROCEED AND TURN RIGHT INTO VANDERWALT STREET, PROCEED TO BLOED TAXI RANK, OFFLOAD, PROCEED AND TURN RIGHT INTO BOOM STREET, PROCEED INTO PRINSLOO STREET, AND ENTER PRINSLOO STREET TEMPORARY RANK, OFFLOAD AND LOAD ALL THE WAY.

#### **RETURN ROUTE:**

FROM PRINSLOO STREET TEMPORARY TAXI RANK, LOAD, PROCEED AND TURN LEFT INTO CHURCH STREET, PROCEED TO OLD PRETORIA ROAD, PROCEED AND TURN LEFT INTO ALWYN STREET, AND ENTER NELLMAPIUS TAXI RANK, OFFLOAD AND LOAD ALL THE WAY.

#### 7.1.1.1 NELLMAPIUS MAIN TAXI RANK (Origin), BOSMAN STATION TAXI RANK (Destination) -GPTSHMATA1906(1000PN10012J00052071)FROM NELLMAPIUS TAXI RANK, LOAD, PROCEED TO ALWYN STREET, TURN LEFT INTO LESEDI STREET, PROCEED TO OLD PRETORIA ROAD, TURN LEFT INTO SIMON VERMOTEN, PROCEED AND TURN RIGHT INTO N4, PROCEED TO PRETORIUS STREET, TURN LEFT INTO PAUL KRUGER STREET,TURN RIGHT INTO SCHIDING STREET,PROCEED TO BOSMAN STATION, OFFLOAD,

RETURN BY TURNING RIGHT INTO JACOB MAREE STREET, TURN RIGHT INTO SCHOEMAN STREET, BACK INTO N4 EAST, PROCEED TURN LEFT INTO SIMON VERMOTEN, PROCEED AND TURN RIGHT INTO OLD PRETORIA ROAD, PROCEED AND ENTER NELLMAPIUS TAXI RANK, OFFLOAD AND LOAD ALL THE WAY.

7.1.1.1 NELLMAPIUS MAIN TAXI RANK (Origin), PRETORIA BLOED STREET MAIN TAXI RANK (Destination) -GPTSHMATA1907(1000PN1001OL00052072)FROM NELLMIPIUS TAXI RANK, LOAD, PROCEED INTO ALWYN STREET, TURN RIGHT INTO OLD PRETORIA ROAD, PROCEED AND TURN LEFT INTO WATERMEYER ROAD, PROCEED AND TURN RIGHT INTO N4 WEST, PROCEED TO PRETORIA STREET, PROCEED AND TURN RIGHT INTO BEATRICE STREET, PROCEEDAND TURN LEFT INTO DR SALVAGE ROAD, PROCEED TO BLOED STREET, OFFLOAD AND LOAD ALL THE WAY.

#### RETURN ROUTE:

FROM BLOED STREET, LOAD, TURN RIGHT INTO BOOM STREET, PROCEED AND TURN RIGHT INTO PRINSLOO STREET, PROCEED AND TURN RIGHT INOT PRINSLOO STREET, PROCEED AND TURN LEFT INTO WATERMEYER ROAD, PROCEED AND TURN RIGHT INTO PRETORIA ROAD, PROCEED AND TURN LEFT INTO ALWYN STREET, PROCEED AND ENTER NELLMAPIUS TAXI RANK, OFFLOAD AND LOAD ALL THE WAY.

7.1.1.1 NELLMAPIUS MAIN TAXI RANK (Origin), PRETORIA BLOED STREET MAIN TAXI RANK (Destination) -GPTSHMATA1907A1(1000PN10010L00052073)FROM NELLMIPIUS TAXI RANK, LOAD, PROCEED ALWYN STREET, TURN RIGHT INTO OLD PRETORIA ROAD, PROCEED TRURN RIGHT INTO SILVERTON OAKLAND ROAD, PROCEED TO STORMVOEL ROAD, PROCEED TO MICHAEL BRINK ROAD, PROCEED AND TURN LEFT INTO H.F. VERWOED DRIVE, PROCEED AND TURN RIGHT INTO DOCTOR SAVAGE ROAD, PROCEDD TO BLOED STREET RANK OFFLOAD AND LOAD ALL THE WAY.

#### RETURN ROUTE:

FROM BLOED STREET TAXI RANK, TURN RIGHT INTO BOOM STREET, PROCEED TO DR SALVAGE ROAD, TURN LEFT INOT VOORTREKKER ROAD, PROCEED TURN RIGHT INTO FREDERIKA STREET, PROCEED AND TURN RIGHT INTO FRATES DRIVE, TURN LEFT INTO MICHAEL BRINK STREET, PROCEED TO STORMVOEL ROAD, PROCEED AND TURN RIGHT INTO SILVERTON AUCKLAND ROAD, PROCEED AND TURN RIGHT INTO PRETORIA ROAD, PROCEED AND TURN LEFT INTO ALWYN ROAD, PROCEED AND ENTER NELLMAPIUS TAXI RANK, OFFLOAD AND LOAD ALL THE WAY.

7.1.1.1 DENNEBOOM STATION MAIN TAXI RANK (Origin), BUFFERZONE/IKAGENG/PHOMOLONG/MAMELODI EXTENSION 6 TEMPORARY ALLOCATED TAXI RANK (Destination) -GPTSHMATA1908(1001MY1000GX00052074)FROM DENNEBOOM STATION MAIN TAXI RANK, LOAD, TURN RIGHT INTO TSAMAYA ROAD PROCEED INTO SERAPENG STREET, PASS MAMELODI DAY HOSPITAL PROCEED ,TURN LEFT INTO MOTIMALENYORA STREET, DROP OFF AND LOAD,PROCEED AND TURN RIGHT INTO POLOMETSI STREET, DROP OFF AND LOAD,TURN RIGHT INTO MOLOKOLOKO STREET DROP OFF AND LOAD ,PROCEED TURN RIGHT INTO HINTER LAND DRIVE,PROCEED AND PASS HANS STRYDOM ROAD, DROP OFF AND LOAD,PROCEED AND CHANGE INTO MOHWELERENG STREET PROCEED UP TO HANS STRYDOM ROAD DROP OFF AND LOAD.

RETURN BACK USING THE SAME ROUTES LOAD.

7.1.1.1 DENNEBOOM STATION MAIN TAXI RANK (Origin), SHELL GARAGE\PHOMOLONG\EXT 6 TEMPORARY ALLOCATED TAXI RANK (Destination) - GPTSHMATA1909(1001MY1000GX00052075)FROM DENNEBOOM STATION MAIN TAXI RANK, LOAD, TURN RIGHT INTO TSAMAYA ROAD PROCEED AND TURN RIGHT INTO HINTER LAND DRIVE PROCEED AND PASS HANS STRYDOM ROAD, DROP OFF AND LOAD,PROCEED AND CHANGE INTO

MOHWELERENG STREET PROCEED UP TO HANS STRYDOM ROAD DROP OFF AND LOAD.

RETURN1:

FROM MAHWELERENG TURN LEFT INTO HANS STRYDOM ROAD, PROCEED TURN RIGHT INTO HINTER LAND DRIVE, PROCEED TURN LEFT INTO TSAMAYA ROAD PROCEED TURN LEFT INTO DENNEBOOM MAIN TAXI RANK, DROP OFF AND LOAD.

- 7.1.1.1 DENNEBOOM STATION MAIN TAXI RANK (Origin), LION BRIDGE\MOTIMALENYORA\EXT 4 TEMPORARY ALLOCATED TAXI RANK (Destination) - GPTSHMATA1910(1001MY1001MY00052076)FROM DENNEBOOM STATION MAIN TAXI RANK .TURN RIGHT INTO TSAMAYA ROAD PROCEED AND TURN RIGHT INTO PHIRI STREET PROCEED TURN LEFT INTO HINTER LAND DRIVE PROCEED AND TURN LEFT INTO BROADWAY DRIVE ,PROCEED AND JOIN PHATUDI STREET,PROCEED TURN LEFT INTO TSAMAYA ROAD ,PROCEED NAD TURN LEFT INTO THE DENNEBOOM MAIN TAXI RANK.DROP OFF AND LOAD.
- 7.1.1.1 DENNEBOOM STATION MAIN TAXI RANK (Origin), PHASE 5\RDP\LUSAKA\EXT1\EXT 5 TEMPORARY ALLOACTED TAXI RANK (Destination) - GPTSHMATA1911(1001MY1205RN00052079)FROM DENNEBOOM STATION MAIN TAXI RANK .TURN RIGHT INTO TSAMAYA ROAD PROCEED AND TURN RIGHT INTO SHILOBANE STREET DROP OFF AND LOAD,PROCEED TURN LEFT INTO HANS STRYDOM ROAD,PROCEED AND TURN RIGHT INTO HECTOR PIETERSON DRIVE DROP OFF AND LOAD.

RETURN BACK USING THE SAME ROUTES.

- 7.1.1.1 DENNEBOOM STATION MAIN TAXI RANK (Origin), MAHUBE\EXT10\EXT17 TEMPORARY ALLOCATED TAXI RANK (Destination) - GPTSHMATA1912(1001MY1000NP00052081)FROM DENNEBOOM STATION MAIN TAXI RANK .TURN RIGHT INTO TSAMAYA ROAD PROCEED AND TURN RIGHT INTO MALULEKE STREET, JOIN HANS STRYDOM,TURN LEFT IN TSAMAYA ROAD PROCEED AND TURN LEFT INTO DENNEBOOM STATION MAIN TAXI RANK.
- 7.1.1.1 DENNEBOOM STATION MAIN TAXI RANK (Origin), SANDS\MASEKO TEMPORARY ALLOCATED TAXI RANK (Destination) - GPTSHMATA1913(1001MY138EEQ00052086)FROM DENNEBOOM STATION MAIN TAXI RANK .TURN RIGHT INTO TSAMAYA ROAD PROCEED AND TURN LEFT INTO DR REBEIRO DRIVE, TURN RIGHT INTO SHABANGU STREET, AND PROCEED PASS MASEKO SHOPPING CENTRE, PROCEED AND JOIN TSOMO STREET, TURN LEFT INTO SIBANDA STREET, DROP OFF AND LOAD PROCEED TO WATERKLOOF STREET.THEN JOIN TSAMAYA ROAD, DROP OFF AND LOAD, THE PROCEED TO DENNEBOOM STATION MAIN TAXI RANK,

RETURN BACK USING THE SAME ROUTES.

7.1.1.2 DENNEBOOM STATION MAIN TAXI RANK (Origin), SANDS\KUBONE TEMPORARY ALLOCATED TAXI RANK (Destination) - GPTSHMATA1914(1001MY138AP600052094)FROM DENNEBOOM STATION MAIN TAXI RANK .TURN LEFT INTO TSAMAYA ROAD ,TURN RIGHT INTO MAKHUBELA STREET,DROP OFF AND LOAD ,JOIN KUBONE STREET,PROCEED INTO H.M PITJE STREET,TURN LEFT INTO TSOMO STREET DROP OFF AND LOAD,PROCEED TO BALEBOGENG CENTRE,DROP OFF AND LOAD.

RETURN BACK USING THE SAME ROUTES.

7.1.1.2 DENNEBOOM STATION MAIN TAXI RANK (Origin), NEW ROAD\B3 TEMPORARY ALLOCATED TAXI RANK (Destination) - GPTSHMATA1915(1001MY13743Y00052095)FROM DENNEBOOM STATION MAIN TAXI RANK LOAD, TURN LEFT INTO TSAMAYA ROAD, TURN RIGHT INTO MAKHUBELA STREET, DROP OFF AND LOAD,TURN LEFT INTO SHABANGU STREET, DROP OFF AND LOAD, TURN RIGHT INTO SIBANDA STREET, DROP OFF AND LOAD, PROCEED AND TURN RIGHT INTO MASEHLE STREET, DROP OFF AND LOAD, TURN RIGHT INTO KUBONE STREET, DROP OFF AND LOAD,

RETURN

FROM KUBONE STREET, PROCEED INTO MAKHUBELA STREET, DROP OFF AND LOAD, PROCEED AND TURN LEFT INTO TSAMAYA ROAD, DROP OFF AND LOAD, TURN RIGHT INTO DENNEBOOM STATION MAIN TAXI RANK.DROP OFF AND LOAD.

7.1.1.2 DENNEBOOM/MAMELODI EAST TAXI RANK (Origin), WATERKLOOF VIA HYPERAMA (INFORMALTAXI RANK) (Destination) - GPTSHMATA1917(1001MY1205O400052097)FROM DENNEBOOM/MAMELODI EAST TAXI RANK LOAD, PROCEED INTO MASAKHANE ROAD, DROP OFF AND LOAD PROCEED AND JOIN WATLOO ROAD, DROP OFF AND LOAD, PROCEED AND JOIN WATER MEYER STREET, DROP OFF AND LOAD, TURN LEFT INTO

GLENWOOD ROAD, DROP OFF AND LOAD PROCEED AND TURN RIGHT INTO INGERSOL ROAD DROP OFF AND LOAD, PROCEED AND JOIN LOIS AVENUE DROP OFF AND LOAD, PROCEED STRAIGHT AND TURN RIGHT INTO HYPERAMA SHOPPING CENTRE DROP OFF AND LOAD.

RETURN BACK THE SAME ROUTE TO DENNEBOOM/ MAMELODI EAST TAXI RANK DROP OFF AND LOAD.

7.1.1.2 DENNEBOOM/MAMELODI EAST TAXI RANK (Origin), WATERKLOOF VIA LYNWOOD ROAD (BROOKLYN SHOPPING CENTRE) (Destination) - GPTSHMATA1918(1001MY1205O400052098)FROM DENNEBOOM/MAMELODI EAST TAXI RANK LOAD, PROCEED INTO MASAKHANE ROAD, PROCEED AND JOIN WATLOO ROAD, PROCEED AND JOIN WATER MEYER ROAD DROP OFF AND LOAD, PROCEED AND JOIN LYNBURG STREET DROP OFF AND LOAD, PROCEED AND TURN LEFT INTO GLENWOOD ROAD DROP OFF AND LOAD, TURN RIGHT INTO LYNWOOD ROAD DROP OFF AND LOAD, PROCEED STRAIGHT AND TURN LEFT INTO DUNCAN ROAD DROP OFF AND LOAD, TURN LEFT INTO CROWN STREET DROP OFF AND LOAD, PROCEED AND TURN RIGHT INTO BROOKLYN SHOPPING CENTRE DROP OFF AND LOAD.

RETURN BACK THE SAME ROUTE, DROP OFF AND LOAD.

7.1.1.2 DENNEBOOM/MAMELODI EAST TAXI RANK (Origin), ERASMUS KLOOF TAXI RANK (Destination) -GPTSHMATA1919(1001MY10011Q00052099)FROM DENNEBOOM/MAMELODI EAST TAXI RANK LOAD, PROCEED INTO MASAKHANE ROAD, TURN LEFT INTO SIMON VER MOOTEN ROAD DROP OFF AND LOAD, PROCEED STRAIGHT AND TURN LEFT INTO LYNWOOD ROAD DROP OFF AND LOAD, TURN RIGHT INTO HANS STRYDOM ROAD DROP OFF AND LOAD, PROCEED AND TURN LEFT INTO DELFY STREET DROP OFF AND LOAD, PROCEED AND TURN RIGHT INTO RUBEN STEIN ROAD DROP OFF AND LOAD, PROCEED STRAIGHT INTO ERASMUS KLOOF TAXI RANK DROP OFF AND LOAD.

RETURN BACK THE SAME ROUTE, AND DROPPING OFF AND LOAD.

7.1.1.2 DENNEBOOM/MAMELODI EAST TAXI RANK (Origin), SILVERLAKE TEMORARY ALLOCATED TAXI RANK (Destination) - GPTSHMATA1920(1001MY1000MM00052112)FROM DENNEBOOM/MAMELODI EAST TAXI RANK LOAD, PROCEED AND JOIN MASAKHANE ROAD, PROCEED AND JOIN SIMON VER MOOTEN ROAD DROP OFF AND LOAD, PROCEED AND TURN LEFT INTO LYNWOOD ROAD DROP OFF AND LOAD, PROCEED AND PASS HANSDRIJDOM ROAD, PROCEED STRAIGHT INTO SILVERLAKE TEMPORARY ALLOCATED TAXI RANK DROP OFF AND LOAD.

RETURN

FROM SILVERLAKE TEMPORARY ALLOCATED TAXI RANK LOAD, PROCEED AND JOIN LYNWOOD ROAD, PROCEED STRAIGHT AND TURN RIGHT INTO SIMON VER MOOTEN ROAD DROP OFF AND LOAD, PROCEED AND JOIN ZASAM STREET DROP OFF AND LOAD, PROCEED AND TURN RIGHT INTO MASAKHANE ROAD, PROCEED INTO DENNEBOOM/MAMELODI EAST TAXI RANK.

7.1.1.2 DENNEBOOM/MAMELODI EAST TAXI RANK (Origin), SILVERLAKE TEMORARY ALLOCATED TAXI RANK (Destination) - GPTSHMATA1920A1(1001MY1000MM00052113)FROM DENNEBOOM/MAMELODI EAST TAXI RANK LOAD, PROCEED INTO MASAKHANE ROAD, PROCEED AND JOIN SIMON VER MOOTEN ROAD DROP OFF AND LOAD, PROCEED AND TURN LEFT INTO OLD PRETORIA ROAD DROP OFF AND LOAD, PROCEED AND TURN RIGHT INTO LIBERTAS ROAD DROP OFF AND LOAD, PROCEED AND TURN LEFT INTO STELLENBERG ROAD DROP OFF AND LOAD, PROCEED AND PASS HANSDRIJDOM ROAD, PROCEED INTO TRADE CENTRE DROP OFF AND LOAD.

RETURN BACK THE SAME ROUTE, DROP OFF AND LOAD.

7.1.1.2 DENNEBOOM/MAMELODI EAST TAXI RANK (Origin), CONSTANTIA PARK TEMPORARY ALLOCATED TAXI RANK (Destination) - GPTSHMATA1921(1001MY1205OE00052114)FROM DENNEBOOM/MAMELODI EAST TAXI RANK LOAD, PROCEED AND JOIN MASAKHANE ROAD, PROCEED AND JOIN SIMON VER MOOTEN ROAD DROP OFF AND LOAD, PROCEED AND TURN RIGHT INTO LYNWOOD ROAD DROP OFF AND LOAD, PROCEED AND TURN LEFT INTO GENERAL LOUIS BOTHA AVENUE DROP OFF AND LOAD, PROCEED STRAIGHT AND TURN LEFT INTO ATTER BURY ROAD DROP OFF AND LOAD, PROCEED TURN RIGHT INTO JAQUELINE STREET DROP OFF AND LOAD, PROCEED TURN LEFT INTO SERENE STREET DROP OFF AND LOAD, PROCEED AND TURN LEFT INTO SERENE STREET DROP OFF AND LOAD, PROCEED TURN STREET DROP OFF AND LOAD, PROCEED TURN STREET DROP OFF AND LOAD, PROCEED TURN LEFT INTO SERENE STREET DROP OFF AND LOAD, PROCEED AND TURN LEFT INTO SERENE STREET DROP OFF AND LOAD, PROCEED AND TURN LEFT INTO SERENE STREET DROP OFF AND LOAD, PROCEED AND TURN LEFT INTO SERENE STREET DROP OFF AND LOAD, PROCEED AND TURN LEFT INTO SERENE STREET DROP OFF AND LOAD, PROCEED AND TURN LEFT INTO SERENE STREET DROP OFF AND LOAD, PROCEED AND TURN LEFT INTO SERENE STREET DROP OFF AND LOAD, PROCEED AND TURN LEFT INTO DUVERNOY STREET DROP OFF AND LOAD, PROCEED AND TURN LEFT INTO DUVERNOY STREET DROP OFF AND LOAD.

RETURN BACK THE SAME ROUTE, DROP OFF AND LOAD.

7.1.1.2 DENNEBOOM/MAMELODI EAST TAXI RANK (Origin), ELARDUSPARK VIA MORELETA PARK TEMPORARY

ALLOCATED TAXI RANK (Destination) - GPTSHMATA1922(1001MY1205MT00052115)FROM DENNEBOOM/MAMELODI EAST TAXI RANK LOAD, PROCEED AND JOIN MASAKHANE ROAD, PROCEED AND JOIN WATLOO ROAD, PROCEED AND JOIN WATER MEYER STREET DROP OFF AND LOAD, PROCEED AND TURN RIGHT INTO CUSSONIA STREET DROP OFF AND LOAD, PROCEED AND TURN LEFT INTO MEIRING NAUDE STREET DROP OFF AND LOAD, PROCEED AND CROSS LYNWOOD ROAD, PROCEED STRAIGHT INTO N1 SOUTH, PROCEED STRIAGHT AND TURN LEFT INTO DELMAS OFF RAMP, TURN RIGHT INTO ELARDUS PARK SHOPPING CENTRE DROP OFF AND LOAD.

RETURN BACK THE SAME ROUTE, DROP OFF AND LOAD.

7.1.1.2 DENNEBOOM/MAMELODI EAST TAXI RANK (Origin), WOODLOANDS/MORELETA EAST TEMPORARY ALLOCATED TAXI RANK (Destination) - GPTSHMATA1923(1001MY1205MW00052116)FROM DENNEBOOM/MAMELODI EAST TAXI RANK LOAD, PROCEED AND JOIN MASAKHANE ROAD, TURN LEFT INTO SIMON VER MOOTEN ROAD DROP OFF AND LOAD, PROCEED AND TURN LEFT INTO OLD PRETORIA ROAD DROP OFF AND LOAD, PROCEED TURN RIGHT INTO LIBERTAS ROAD DROP OFF AND LOAD, PROCEED TURN LEFT INTO STELLENBERG AVENUE DROP OFF AND LOAD, PROCEED AND TURN RIGHT INTO HANS STRYDOM ROAD DROP OFF AND LOAD, PROCEED AND TURN LEFT INTO OLYMPUS DRIVE DROP OFF AND LOAD, PROCEED AND JOIN DEVILLE BOIS MARVIL DRIVE DROP OFF AND LOAD, PROCEED AND PROCEED AND PROCEED AND S BOULEVARD AND GOLF COURT DROP OFF AND LOAD, PROCEED STRAIGHT UPTO OLIVEWOOD CENTRE DROP OFF AND LOAD, PROCEED STRAIGHT UPTO ELARDUS PARK SHOPPING CENTRE DROP OFF AND LOAD.

RETURN BACK THE SAME ROUTE, DROP OFF AND LOAD.

7.1.1.3 DENNEBOOM/MAMELODI EAST TAXI RANK (Origin), ONBEKEND/WELBEKEND TEMPORARY ALLOCATED TAXI RANK (Destination) - GPTSHMATA1924(1001MY1205UD00052118)FROM DENNEBOOM/MAMELODI EAST TAXI RANK LOAD, PROCEED AND JOIN MASAKHANE ROAD, PROCEED AND JOIN SIMON VER MOOTEN ROAD DROP OFF AND LOAD, PROCEED AND TURN LEFT INTO LYWOOD ROAD DROP OFF AND LOAD, PROCEED AND TURN RIGHT INTO HANS STRYDOM ROAD DROP OFF AND LOAD, PROCEED AND TURN LEFT INTO GARSFONTEIN ROAD DROP OFF AND LOAD, PROCEED AND PASS PRETORIA EAST HOSPITAL DROP OFF AND LOAD, PASS WOODLANDS BOULEVARD, MOOIKLOOF, RIETFONTIEN, GROOTFONTEIN, TIERPOORT, PROCEED AND TURN LEFT INTO R25 TO BRONKHORSPRUIT, PROCEED AND TURN LEFT INTO M6(LYNWOOD ROAD) DROP OFF AND LOAD.

RETURN BACK THE SAME ROUTE, DROP OFF AND LOAD.

7.1.1.3 DENNEBOOM/MAMELODI EAST TAXI RANK (Origin), BROOKLYN TAXI RANK (Destination) -GPTSHMATA1925(1001MY1000L300052119)FROM DENNEBOOM/MAMELODI EAST TAXI RANK LOAD, PROCEED AND JOIN MASAKHANE ROAD, PROCEED AND JOIN SIMON VER MOOTEN ROAD DROP OFF AND LOAD, PROCEED AND TURN RIGHT INTO N4, TO PRETORIA, PROCEED AND TURN LEFT INTO GORDON ROAD DROP OFF AND LOAD, PROCEED AND JOIN DUNCAN ROAD DROP OFF AND LOAD, PROCEED UPTO BROOKLYN SHOPPING CENTRE TAXI RANK DROP OFF AND LOAD.

#### RETURN ROUTE:

FROM BROOKLYN SHOPPING CENTRE TAXI RANK LOAD, PROCEED INTO DUNCAN STREET, PROCEED AND TURN RIGHT INTO LYNWOOD ROAD DROP OFF AND LOAD, PROCEED AND TURN LEFT INTO LYNBURN ROAD DROP OFF AND LOAD, PROCEED TURN RIGHT INTO WATER MEYER STREET DROP OFF AND LOAD, PROCEED AND JOIN WATLOO ROAD, TURN LEFT INTO ZASM ROAD, PROCEED STRAIGHT INTO DENNEBOOM/MAMELODI EAST TAXI RANK.

7.1.1.3 DENNEBOOM/MAMELODI EAST TAXI RANK (Origin), CENTURION TAXI RANK (Destination) -GPTSHMATA1926(1001MY1001KT00052120)FROM DENNEBOOM/MAMELODI EAST MAIN TAXI RANK, LOAD, PROCEED INTO MASAKHANE ROAD, PROCEED INTO WATLOO ROAD, PROCEED INTO WATERMEYER ROAD, PROCEED AND TURN RIGHT INTO N4 WEST, PROCEED ANDD TURN LEFT INTO N1 SOUTH, PROCEED AND OFFRAMP LEFT INTO JOHN VOSTER DRIVE, PROCEED AND TURN RIGHT INTO LENCHEN AVENUE, TURN LEFT INTO SOUTH STREET, TURN LEFT INTO CENTURION MAIN TAXI RANK, OFFLOAD AND LOAD.

#### RETURN TRIP.

FROM CENTURION MAIN TAXI RANK, LOAD, TURN RIGHT INTO SOUTH STREET, PROCEED AND TURN RIGHT INTO HEUEEL STREET, PROCEED AND TURN LEFT INTO JOHN VOSTER DRIVE, PROCEED AND TURN LEFT INTO N1 NORTH, PROCEED AND TURN LEFT INTO N4 EAST, PROCEED AND TURN LEFT INTO WATERMEYER ROAD, PROCEED AINTO WATLOO ROAD, TURN LEFT INTO ZASM STREET, PROCEED AND TURN RIGHT INTO MASAKHANE ROAD, PROCEED AND ENTER DENNEBOOM STATION MAIN TAXI RANK, OFFLOAD AND LOAD,

7.1.1.3 DENNEBOOM/MAMELODI EAST TAXI RANK (Origin), MIDRAND/ALEXANDRA/SANDTON CITY (Destination) -

GPTSHMATA1927(1001MY1001KO10052121)FROM DENNEBOOM/MAMELODI EAST MAIN TAXI RANK. LOAD. PROCEED INTO MASAKHANE ROAD, PROCEED INTO WATLOO ROAD, PROCEED STRAIGHT INTO WATERMEYER ROAD, PROCEED AND TURN RIGHT INTO N4 WEST, PROCEED AND TURN LEFT N1 SOUTH, PROCEED AND PASS CENTURION, PROCEED TURN LEFT INTO OLD JOHANNESBURG ROAD, PROCEED AND TURN RIGHT INTO BRAKFONTEIN ROAD, PROCEED AND TURN LEFT INTO OLD JOHANNESBURG ROAD, PROCEED AND TURN RIGHT INTO R562 WEST, TURN LEFT INTO NOORDWYK LEYER ROAD, PLROCEED AND TURN LEFT INTO VODACOM BOULEVARD, OFFLOAD ONLY, TURN BACK INTO BOULEVARD ROAD, PROCEED AND TURN LEFT INTO NOORDWYK LEYER ROAD, PROCEED AND TURN LEFT INTO NEW ROAD AVENUE, PROCEED AND TURN RIGHT INTO OLD PRETORIA MAIN ROAD, PROCEED AND TURN LEFT INTO SUID STREET, PROCEED INTO MIDRAND TAXI RANK, OFFLOAD ONLY, TURN RIGHT INTO SUID STREET, TURN LEFT INTO OLD PRETORIA MAIN ROAD, PROCEED AND TURN RIGHT INTO ALLENDALE ROAD, TURN LEFT MI SOUTH, PROCEED AND OFFRAMP LEFT INTO WOODMEAD ROAD, PROCEED AND TURN LEFT INTO WOODMEAD DRIVE, PROCEED AND TURN RIGHT INTO PRETORIA MAIN ROAD, PROCEED AND TURN LEFT INTO WATT AVENUE, PROCEED AND TURN LEFT INTO THIRD AVENUE, PROCEED INTO ALEXANDER MAIN TAXI RANK, OFFLOAD ONLY, PROCEED AND TURN RIGHT INTO THIRD AVENUE, PROCEED AND TURN LEFT INTO OLD PRETORIA MAIN ROAD, PROCEED AND TURN RIGHT INTO M85 (ARTRIGHT DRIVE), PROCEED AND TURN LEFT INTO KATHERINE AVENUE, TURN RIGHT SANDTON CITY MAIN TAXI RANK, OFFLOAD AND LOAD.

RETURN BACK USING SAME ROUTE.

7.1.1.3 DENNEBOOM/MAMELODI EAST TAXI RANK (Origin), HAMMANSKRAAL/KOPANONG MAIN TAXI RANK (Destination) - GPTSHMATA1928(1001MY1001N100052122)FROM DENNEBOOM STATION MAIN TAXI RANK, LOAD, TURN LEFT INTO TSAMAYA ROAD, PROCEED STRAIGHT INTO STORMVOEL STREET, PROCEED AND TURN RIGHT INTO N1 NORTH, PROCEED TURN LEFT AT WALLMANSTHAL OFF RAMP, TURN RIGHT INTO R101 NORTH, PROCEED AND CROSS DOUGLAS ROAD, PROCEED AND TURN LEFT INTO HAMMANSKRAAL/KOPANONG MAIN TAXI RANK.

FROM HAMMANSKRAAL KOPANONG MAIN TAXI RANK, LOAD, TURN RIGHT INTO HERMAN STREET, TURN RIGHT INTO R101, TURN LEFT TOWARDS WALLMANSTHAL ROAD, PROCEED AND TURN RIGHT INTO N1 SOUTH, PROCEED AND TURN LEFT INTO STORMVOEL/MAMELODI OFF RAMP, PROCEED AND TURN LEFT STORMVOEL ROAD, PROCEED AND TURN RIGHT INTO MASAKHANE ROAD, TURN RIGHT INTO ZASM STREET, PROCEE INTO DENNEBOOM MAIN TAXI RANK. OFFLOAD AND LOAD

7.1.1.3 DENNEBOOM STATION MAIN TAXI RANK (Origin), EKANGALA TEMPORARY ALLOCATED TAXI RANK (Destination) - GPTSHMATA1929(1001MY1201D410052123)FROM DENNEBOOM STATION LOAD, TURN RIGHT INTO TSAMAYA ROAD, PROCEED AND TURN LEFT INTO BAVIAAN ROAD,PROCEED AND RIGHT INTO CULLINAN ROAD, PROCEED AND PASS CULLINAN SHOPPING CENTRE, PROCEED AND TURN LEFT INTO BRONKORSPRUIT ROAD, PROCEED AND TURN RIGHT INTO EKANGALA TAXI RANK, OFFLOAD AND LOAD.

#### RETURN SAME ROUTE

7.1.1.3 DENNEBOOM/MAMELODI EAST TAXI RANK (Origin), WONDERBOOM STATION/WONDERPARK/ROSSLYN (Destination) - GPTSHMATA1931(1001MY1000N800052124)FROM DENNEBOOM/MAMELODI EAST TAXI RANK LOAD, INTO TSAMAYA ROAD PROCEED AND JOIN STORMVOEL PROCEED TURN RIGHT INTO N1 TO PIETERSBURG PROCEED TURN LEFT INTO ZAMBESI DRIVE PROCEED PASS KOLONADE, SINOVILLE PROCEED AND TURN RIGHT INTO LAVENDER ROAD, TURN LEFT INTO ONDERSTEPOORT ROAD TURN LEFT INTO M1 TO PRETORIA PROCEED UPTO WONDERBOOM STATION DROP OFF AND LOAD, TURN RIGHT INTO RACHEL DE BEER STREET PROCEED PASS THERESA PARK DROP OFF, PROCEED ON RACHEL DE BEER, PROCEED AND JOIN BRITS ROAD, CROSS OVER (R80) MABOPANE HIGHWAY TURN RIGHT INTO HEINRICH AVENUE TURN RIGHT INTO WONDERPARK SHOPPING CENTRE DROP OFF AND LOAD, FROM WONDERPARK SHOPPING CENTRE TURN LEFT INTO HEINRICH AVENUE TURN LEFT INTO BRITS ROAD PROCEED AND TURN LEFT INTO R80 MABOPANE HIGHWAY PROCEED UNTIL AT ROSSLYN OFF RAMP TURN LEFT INTO BRITS ROAD PROCEED AND JOIN ROSSLYN ROAD INTO ROSSLYN SHOPPING CENTRE DROP OFF AND LOAD,

RETURN BACK SAME ROUTE TO WONDERBOOM STATION, TURN RIGHT INTO ONDERSTEPOORT ROAD PROCEED AND TURN RIGHT INTO LAVENDER ROAD PROCEED AND TURN LEFT INTO ZAMBESI ROAD PROCEED, PASS SINOVILLE, PASS KOLONADE PROCEED AND TURN RIGHT INTO N1 SOUTH PROCEED AND TURN LEFT INTO STORNVOEL / MAMELODI OFF RAMP PROCEED AND TURN LEFT STORMVOEL ROAD TURN RIGHT INTO MASAKHANE ROAD TURN RIGHT INTO ZASM STREET, TURN RIGHT INTO DENNEBOOM STATION DROP OFF.

7.1.1.3 DENNEBOOM/MAMELODI EAST TAXI RANK (Origin), WONDERBOOM STATION/WONDERPARK/ROSSLYN (Destination) - GPTSHMATA1931A1(1001MY1000N900052125)FROM DENNEBOOM/MAMELODI EAST TAXI RANK LOAD, INTO TSAMAYA ROAD PROCEED AND JOIN STORMVOEL PROCEED TURN RIGHT INTO N1 TO PIETERSBURG PROCEED TURN LEFT INTO ZAMBESI DRIVE PROCEED PASS KOLONADE, SINOVILLE PROCEED AND TURN RIGHT INTO LAVENDER ROAD, TURN LEFT INTO ONDERSTEPOORT, PROCEED AND PASS AKASIA,

PROCEED AND JOIN BRITS ROAD PROCEED AND JOIN ROSSELYN ROAD, PROCEED STRAIGHT INTO ROSSLYN TAXI RANK DROP OFF AND LOAD.

RETURN BACK THE SAME ROUTE. DROP OFF AND LOAD.

7.1.1.3 DENNEBOOM/MAMELODI EAST TAXI RANK (Origin), TEMBISA OAKMOOR TAXI RANK (Destination) -GPTSHMATA1932(1001MY1001MK10052126)FROM DENNEBOOM/MAMELODI EAST TAXI RANK LOAD, PROCEED AND JOIN MASAKHANE ROAD, PROCEED AND JOIN WATLOO ROAD, PROCEED AND JOIN WATER MEYER ROAD, TURN RIGHT INTO N4 WEST, PROCEED AND TURN LEFT INTO N1 SOUTH, PROCEED TURN LEFT INTO JAN SMUTS OFF RAMP (R21) PROCEED AND TURN LEFT INTO OLIFANTSFONTEIN OFF RAMP, TURN RIGHT OLD KEMPTON PARK ROAD DROP OFF, PROCEED STRAIGHT AND TURN LEFT INTO OLD KEMPTON PARK DROP OFF ROAD, TURN RIGHT INTO TEMBISA SOUTH ROAD DROP OFF, PROCEED AND TURN LEFT INTO BRIAN MAZIBUKO STREET DROP OFF, PROCEED STRAIGHT INTO TEMBISA OAKMOOR TAXI RANK DROP OFF AND LOAD.

RETURN BACK THE SAME ROUTE.

7.1.1.3 DENNEBOOM/MAMELODI EAST TAXI RANK (Origin), TEMBISA OAKMOOR TAXI RANK (Destination) -GPTSHMATA1932A1(1001MY1001MK10052127)FROM DENNEBOOM/MAMELODI EAST TAXI RANK LOAD, PROCEED AND JOIN MASAKHANE ROAD, PROCEED AND JOIN WATLOO ROAD, PROCEED AND JOIN WATER MEYER ROAD, TURN RIGHT INTO N4 WEST, PROCEED AND TURN LEFT INTO N1 SOUTH, PROCEED TURN LEFT INTO BOTHA AVENUE, DROP OFF AT IRENE STATION, PROCEED AND JOIN IRENE ROAD, PROCEED STRAIGHT UNTIL AT OLIFANTS FONTEIN ROAD DROP OFF, PROCEED AND PASS TEMBISA HOSPITAL DROP OFF, PROCEED AND JOIN BRIAN MAZIBUKO STREET, PROCEED STRAIGHT INTO TEMBISA OAKMOOR TAXI RANK DROP OFF AND LOAD.

RETURN BACK THE SAME ROUTE.

7.1.1.4 DENNEBOOM STATION MAIN TAXI RANK (Origin), NELLMAPIUS\EXT1,2,3,4 (Destination) -GPTSHMATA1916(1001MY1001PO00052312)FROM DENNEBOOM STATION MAIN TAXI RANK .TURN LEFT INTO MASAKHANE ROAD,JOIN SIMON VERMOOTEN ROAD,DROP OFF AND LOAD,TURN LEFT INTO PRETORIA ROAD,TURN LEFT INTO LOV DRIVE AVENUE INTO NELLMAPIUS. DROP OFF AND LOAD.

RETURN BACK THE SAME ROUTES.

- 7.1.1.4 DENNEBOOM/MAMELODI EAST TAXI RANK (Origin), Cullinan (Oak Ave & R513) (Destination) -GPTSH(MATA)1930(1001QA1000Q210120460)FROM DENNEBOOM/ MAMELODI EAST TAXI RANK LOAD, TURN RIGHT INTO TSAMAYA ROAD, PROCEED AND TURN LEFT INTO BAVIAAN ROAD, PROCEED AND RIGHT INTO CULLINAN ROAD, PROCEED STRAIGHT INTO CULLINAN SHOPPING CENTRE DROP OFF AND LOAD, AND RETURN BACK SAME ROUTE TO DENNEBOOM /MAMELODI EAST TAXI RANK.
- 7.1.1.4 DENNEBOOM STATION MAIN TAXI RANK (Origin), DENNILTON MAIN TAXI RANK\* (Destination) -GPSTH(MATA)1933 (1001MY10020G00170533)FROM DENNEBOOM/ MAMELODI EAST TAXI RANK LOAD, TURN RIGHT INTO TSAMAYA ROAD, PROCEED AND TURN LEFT INTO BAVIAAN ROAD, PROCEED STRAIGHT AND JOIN MOLOTO, PROCEED AND PASS MOLOTO VILLAGE, PROCEED AND TURN LEFT INTO KWAMHLANGA TAXI RANK, OFF LOAD AND RETURN BACK TO MOLOTO ROAD, PROCEED AND TURN RIGHT INTO DENNILTON ROAD, PROCEED AND OFFF LOAD AT MOTHETSI SHOPPING CENTER, PHILADELPHIA HOSPITAL, TURN RIGHT INTO VERINA ROAD, TURN LEFT INTO DENNILTON TAXI RANK, OFFLOAD AND LOAD.

RETURN BACK SAME ROUTE TO DENNEBOOM /MAMELODI EAST TAXI RANK.

- 7.1.1.4 DENNEBOOM STATION MAIN TAXI RANK (Origin), Gapamadi (Greater Groblersdal Rural) (Destination) -GPSTH(MATA)1934 (1001MY52096L10170534)DENNEBOOM /MAMELODI EAST TAXI RANK. GA-GAPANE MAIN TAXI RANK FROM DENNEBOOM/MAMELODI EAST TAXI RANK, LOAD, TURN LEFT INTO TSAMAYA ROAD, PROCEED STRAIGHT AND JOIN STORMVOEL ROAD, TURN RIGHT INTO N1 NORTH, OFFRAMP INTO TZANEEN ROAD, PROCEED AND PASS PIETERSBURG, TURN RIGHT INTO SOLOMON DALE ROAD, PROCEED AND PASS MOEKETSI RAILWAY STATION, JOIN DUIWELKLOOF ROAD, TURN LEFT INTO MODJADJI DRIVE , TURN LEFT INTO GA-KGAPANE MAIN TAXI RANK. OFF-LOAD AND LOAD. RETURN BACK SAME ROUTE TO DENNEBOOM /MAMELODI EAST TAXI RANK.
- 7.1.1.4 DENNEBOOM\MAMELODI MAIN TAXI RANK (Origin), CENTURION TAXI RANK (Destination) -GPTSH(MATA)1935(1001P91001KT00170561)ALTERNATIVE: From N1 turn left into Rigel Avenue, turn right into Rigel Avenue proceed straight and turn left into Nepture street proceed and turn left into Orion street and turn right into Muskejaad street proceed turn right into Cliff street proceed into Skilpal street proceed and turn left into Elephant street

proceed and turn left into Cliff street.

Proceed and off rand into Delmas Road turn right into Hans strydom proceed and join M10 Sunderland Ridge turn left into Kruger Avenue turn right into Hofmeyer turn left into Botha Avenue proceed and turn right into M19 Cantonment Road.

Proceed and join Rabie proceed and turn left into Jean Avenue proceed and turn right into Hendrick Verwoed Avenue. Proceed and turn left into Embarkment road proceed and turn right into Gordon Hood and turn left into Heuwel Avenue proceed and turn right into Mike Crawford street proceed into Centurion taxi rank. RETURN ROUTE FROM CENTURION TO MAMELODI

Nellmapius to John Voster.

From Centurion main taxi rank proceed and turn right into South street proceed and turn right into Heuwel street proceed and turn left into John Voster proceed and turn left into Nellmapius road proceed straight pass R21 proceed and turn left into Delmas Road proceed and turn right into N1 north proceed and join N4 proceed and turn left into Water Meyer proceed and join Watloo Road proceed and turn right into Tsamaya Road, proceed and turn right into Denneboom main taxi rank.

7.1.1.4 Silverton (Old Pretoria Rd) (Origin), EASTLYN PLAZA MAIN TAXI RANK (Destination) -

GPTSH(MATA)1936(1000PH1001TZ00170565)From Silverton station on Moreleta street proceed straight towards west turn right into Dykor street proceed straight, turn left into Stormvoel street proceed straight turn right into Malgas road and turn left into East Lynn taxi rank. Drop off and load all the way.

B. From Silverton station on Moreleta street towards west proceed straight turn right into Cresswell street proceed turn left into koedoespoort street proceed straight into Baviaanspoort road and turn left into Malgas street and turn left into East Lynn taxi tank. Drop off and load all the way.

#### 7.1.1.4 Silverton (Old Pretoria Rd) (Origin), Silverton (Old Pretoria Rd) (Destination) -

GPTSH(MATA)1937(1000PH1000PH00170570)FROM SILVERTON RAILWAY STATION TO AROUND SILVERTON AREA

From Silverton station on Moreleta street towards west proceed straight turn left into Cresswell street proceed turn right into Pretoria Road proceed straight turn left into Cussonia street proceed straight turn left into Onida street proceed join Fakkel street proceed straight turn left into Moreleta street to Silverton station load and off load. Drop off and load all the way.

B. From Silverton station on Moreleta street toward west into Dykor street proceed straight turn left into Pretoria street proceed and turn right into Fakkel street proceed and turn left into President street proceed straight turn left into Van wyk street proceed straight turn left into Jansmyn street proceed and turn right into Fountain street proceed turn left into Moreleta street. Proceed up to Silverton station informal taxi rank, drop off and load all the way.

#### 7.1.1.4 DENNEBOOM/MAMELODI MAIN TAXI RANK (Origin), DE LA REY (Lyttleton Manor) (Destination) -

GPTSH(MATA)1938(1001P91372YD00170574)ALTERNATIVE

From Denneboom – Simon Ver Mooten turn left proceed – drop and load on corner Hans Strydom (M10) and R104 ( Bronkhorstpruit) proceed straight drop and load into Mooiplaas A.H. proceed into Pienaarspoort A.H. area drop and load proceed and turn right on R515 (R25) Kempton park.

Proceed into Bapsfontein A.H. Road. Proceed drop & load in Donkerhoek A.H. area proceed drop/load in Boschkop A.H. area proceed drop/load in Kanana informal settlement area.

Proceed and turn left into R25 drop/load on Rietfontein A.H. area proceed drop/load in Dorstfontein A.H. area proceed drop/load in Vaalbank A.H. area. Proceed and turn left into Dela Ray street proceed turn right into Lamhan street informal taxi rank.

Return the same route drop off and load all the way.

**RETURN ROUTE** 

From Onbekend informal taxi rank proceed straight on R25 Bronkhorstpruit Road proceed and pass corner M6 and R25 informal taxi rank proceed on R25 north and turn left into R515 (R25) proceed and turn left into R104 proceed and turn right into Hans Strydom proceed into Mamelodi East taxi rank drop off and load all the way.

### 7.1.1.4 DENNEBOOM/MAMELODI EAST TAXI RANK (Origin), SOSHANGUVE (SOSHANGUVE) (Destination) -

GPTSH(MATA)1936A(1001QA1000MW00170899)From Denneboom Taxi Rank in Mamelodi via Stormvoel Road into N1 High way join to Bakwena Platinum Road- join Mabopane High Way (R80) – join Commissioner Street- proceed and turn right into Buitekant Street – proceed and turn left into Rietgat Taxi Rank and back to Mamelodi using the same route off loading only.

From Rietgat Taxi rank in Soshanguve- turn right into Buitekant Street- proceed into Commissioner Street – join Mabopane High Way (R80) join Bakwena Platinum Road join N1 High Way into Stormvoel Road turn right into Denneboom Taxi rank off loading only and return back to Soshanguve using the same route. ALTERNATIVE ROUTE

From Denneboom Taxi Rank in Mamelodi turn left into Stormvoel road, proceed with Stormvoel road, turn right into N1 Pietersburg High Way proceed and turn left into Walmanstal R163 road proceed and turn right into Hammanskraal R101 road, turn right into Rooival R101 road proceed and turn right into Soutpans M35 road, proceed and turn left into Soshanguve road and turn right into Commissioner road proceed and turn right into Buitekant Street proceed and turn left into Rietgat Taxi Rank in Soshanguve and return using the same route( back to denneboom taxi rank) in Mamelodi.

7.1.1.4 MAMELODI EAST TEMPORARY ALLOCATED TAXI RANK (Origin), ROSSLYN MAIN TAXI RANK (Destination) -GPTSH(MATA)1931A1(10024D1001Q600170903)From Mamelodi East informal Taxi Rank join Baviaan Road proceed and turn left into Zambezi/ cullinan Road proceed, drop and load at Baviaanspoort, kameeldrift, Zambezi Shopping mall, kolonade, Sinoville proceed and turn right into Lavender road, turn left into Onderstepoort, proceed and pass Akasia

proceed and join Brits Road proceed and join Rosslyn road proceed and turn left into Rosslyn Shopping Centre proceed and turn left into Rosslyn Taxi Rank drop and load all the way.

5) 1 x 16 (Seating)

3) PO BOX 94223, BOORDFONTEIN, TSHWANE, 0201

ELARDUS PARK TAXI ASSOCIATION

Gazette Number: GPGTSHW954 (31 Jan 2020)

1) AOGPGP0115510 2) WS JIANA 7410065967089

4) not available New OL

6)

8

- 7.1.) Proposed List of Routes
- 7.1.1.) Minibus taxi-type service
- 7.1.1.1. DR SAVAGE MAIN TAXI RANK. (Origin). ELARDUS PARK 7 ELEVEN SHOPPING CENTER INFORMAL TAXI RANK. (Destination) - GPTSH(EPTA)1001(1001U41001U500054799)FROM DOCTOR SAVAGE MAIN TAXI RANK, LOAD, TURN RIGHT INTO PRINSLOO STREET, PROCEED AND TURN LEFT INTO JACOB MAREE STREET, OFFLOAD AND LOAD, PROCEED INTO RISSIK STREET, OFFLOAD AND LOAD, PROCEED TO WALKER STREET, OFFLOAD AND LOAD , TURN RIGHT INTO QUEEN WELLEMINAH STREET, PROCEED STRAGHT AND TURN RIGHT INTO TITUS STREET, OFFLOAD AND LOAD, PROCEED AND TURN LEFT INTO GEORGE STORER STREET, OFFLOAD AND LOAD, PROCEED AND TURN RIGHT INTO QUEEN WILLEMINAH, OFFLOAD AND LOAD, PROCEED AND TURN LEFT RIGEL AVENUE, OFFLOAD AND LOAD , PROCEED AND TURN RIGHT INTO ERIDANUS STREET OFFLOAD AND LOAD , PROCEED AND TURN RIGHT INTO SKILPAD STREET, OFFLOAD AND LOAD , PROCEED AND TURN LEFT INTO ELEPHANT STREET , PROCEED AND TURN RIGHT INTO ORION STREET , PROCEED AND TURN RIGHT INTO MUSKETJAAT, OFFLOAD AND LOAD, PROCEED AND TURN LEFT INTO CLIFF AVENUE OFFLOAD AND LOAD , PROCEED AND TURN RIGHT KOEDOESNEK STREET , OFFLOAD AND LOAD , PROCEED AND TURN LEFT INTO HANS STRYDOM DRIVE, OFFLOAD AND LOAD, PROCEED AND TURN RIGHT INTO BOEING STREET, OFFLOAD AND LOAD, PROCEED AND TURN LEFT INTO ALLEN DALE STREET, OFFLOAD AND LOAD , PROCEED AND TURN LEFT INTO ALOETE STREET, OFFLOAD AND LOAD , PROCEED AND TURN LEFT VISCOT STREET, OFFLOAD AND LOAD, PROCEED AND TURN LEFT INTO PIERING STREET, OFFLOAD AND LOAD , PROCEED INTO DEVILLEBOSMAREE STREET , DROP OFF AND LOAD , PROCEED AND TURN RIGHT INTO 7 ELVEN SHOPPING CENTRE INFORMAL TAXI RANK IN ELARDUS PARK, OFFLOAD AND LOAD .

RETURN TO DR SAVAGE USING THE SAME ROUTE.

7.1.1.2. DR SAVAGE MAIN TAXI RANK. (Origin), ELARDUS PARK 7 ELEVEN SHOPPING CENTER INFORMAL TAXI RANK. (Destination) - GPTSH(EPTA)1001.A1(1001U41001U500054800)FROM DOCTOR SAVAGE MAIN TAXI RANK, LOAD, TURN RIGHT INTO PRINSLOO STREET, TURN LEFT INTO DOCTOR MANDELA DRIVE, TURN LEFT INTO R21, PROCEED AND TURN LEFT INTO HANS STRYDOM DRIVE, OFFLOAD AND LOAD, PROCEED STRAIGHT WITH HANS STRYDOM AND TURN LEFT INTO ELARDUS PARK INFORMAL TAXI RANK, OFFLOAD AND LOAD.

RETURN USING SAME ROUTE

7.1.1.3. DR SAVAGE MAIN TAXI RANK. (Origin), ERUSMASKLOOF BARNARD STREET INFORMAL TAXI RANK. (Destination) - GPTSH(EPTA)1002(1001U41001U600054801)FROM DR SAVAGE TAXI RANK, TURN RIGHT INTO PRINSLOO STREET, TURN LEFT INTO JACOB MARE, OFFLOAD AND LOAD, PROCEED INTO RISSIK STREET, PROCEED INTO WALKER STREET, OFFLOAD AND LOAD, PROCEED AND TURN RIGHT INTO QUEEN WELLEMINA ,PROCEED AND TURN RIGHT INTO TOTIUS STREET, OFFLOAD AND LOAD, PROCEED AND TURN LEFT INTO GEORGE STORRAR, OFFLOAD AND LOAD, PROCEED AND TURN RIGHT INTO QUEEN WILLEMIAH, OFFLOAD AND LOAD, PROCEED AND TURN LEFT INTO RIGEL AVENUE NORTH, OFFLOAD AND LOAD PROCEED AND TURN RIGHT INTO NOSOB STREET, PROCEED AND TURN RIGHT INTO LOUIS STREET OFF LOAD AND LOAD, PROCEED INTO REUBEN STEYN, PROCEED AND TURN RIGHT INTO PEDI STREET, OFFLOAD AND LOAD, PROCEED AND TURN RIGHT INTO KLIPBANK STREET, OFFLOAD AND LOAD, PROCEED AND TURN LEFT INTO BARNARD STREET, OFFLOAD AND LOAD.

RETURN ROUTE ERUSMASKLOOF TO DR SAVAGE. RETURN USING THE SAME ROUTE

7.1.1.4. DR SAVAGE MAIN TAXI RANK. (Origin), PIERRE VAN REYNEVELD INFORMAL TAXI RANK (Destination) -GPTSH(EPTA)1003(1001U41001U700054802)FROM DR SAVAGE TAXI RANK,LOAD, TURN RIGHT INTO PRINSLOO STREET, PROCEED AND TURN LEFT INTO JACOB MAREE STREET, OFFLOAD AND LOAD, PROCEED AND JOIN RISSIK STREET, OFFLOAD AND LOAD, PROCEED TO WALKER STREET, OFFLOAD AND LOAD, PROCEED AND TURN RIGHT INTO QUEEN WILLEMINAH STREET, OFFLOAD AND LOAD, PROCEED AND TURN RIGHT INTO TITUS STREET, OFFLOAD AND LOAD, PROCEED AND TURN LEFT INTO GEORGE STORER ROAD, OFFLOAD AND LOAD, PROCEED AND TURN RIGHT INTO QUEEN WILLEMINAH, OFFLOAD AND LOAD, PROCEED AND TURN LEFT INTO RIGEL STREET, OFFLOAD AND LOAD, PROCEED AND TURN RIGHT INTO RIGHT INTO RIGEL STREET, OFFLOAD AND LOAD, PROCEED AND TURN RIGHT INTO RIDANUS, OFFLOAD AND LOAD, PROCEED AND TURN RIGHT INTO SKILPAD STREET, OFFLOAD AND LOAD,

PROCEED TO CLIFF STREET, OFFLOAD AND LOAD, PROCEED AND TURN TO THE RIGHT INTO KIERRIE KLAPPER STREET, OFFLOAD AND LOAD, PROCEED INTO PIERIE VAN RYNEVELD ROAD, OFFLOAD AND LOAD, PROCEED TURN RIGHT INTO HERTZOG STREET, OFFLOAD AND LOAD, PROCEED AND TURN LEFT INTO DANIE PIENAAR STREET, OFFLOAD AND LOAD, PROCEED AND TURN LEFT INTO PIERRE VAN RYNEVELD TEMPORARY TAXI RANK, OFFLOAD AND LOAD.

RETURN BACK TO DR SAVAGE TAXI RANK USING THE SAME ROUTE

7.1.1.5. DR SAVAGE MAIN TAXI RANK. (Origin), PIERRE VAN REYNEVELD INFORMAL TAXI RANK (Destination) -GPTSH(EPTA)1003.A1(1001U41001U700054803)ALTERNATIVE ROUTE A1: FROM DR SAVAGE TAXI RANK ,LOAD, TURN RIGHT INTO PRINSLOO, PROCEED AND TURN LEFT INTO JACOB MAREE STREET , OFFLOAD AND LOAD , PROCEED AND JOIN RISSIK STREET , OFFLOAD AND LOAD , PROCEED TO WALKER STREET , OFFLOAD AND LOAD , PROCEED AND TURN RIGHT INTO QUEEN WILLEMINAH STREET, OFFLOAD AND LOAD , PROCEED AND TURN RIGHT INTO QUEEN WILLEMINAH STREET , OFFLOAD AND LOAD , PROCEED AND TURN RIGHT INTO TITUS STREET , OFFLOAD AND LOAD , PROCEED AND TURN LEFT INTO GEORGE STORER ROAD , OFFLOAD AND LOAD , PROCEED AND TURN RIGHT INTO QUEEN WILLEMINAH STREET , OFFLOAD AND LOAD , PROCEED AND TURN LEFT INTO RIGEL STREET , OFFLOAD AND LOAD , PROCEEDAND TURN RIGHT INTO ERIDANUS STREET , OFFLOAD AND LOAD , PROCEED AND TURN RIGHT INTO SKILPAD STREET , OFFLOAD AND LOAD , PROCEED AND TURN LEFT INTO ELEPHANT STREET , OFFLOAD AND LOAD , PROCEED AND TURN RIGHT INTO ORION STREET , OFFLOAD AND LOAD , PROCEED AND TURN RIGHT INTO MUSKEJAAT STREET , OFFLOAD AND LOAD, PROCEED AND TURN LEFT INTO CLIFF ROAD , OFFLOAD AND LOAD , PROCEED AND TURN RIGHT KIERRIE KLAPPER STREET , OFFLOAD AND LOAD , PROCEED INTO PIERRE VAN RYNEVELD ROAD TEMPORARY TAXI RANK , OFFLOAD AND LOAD .

RETURN BACK TO DR SAVAGE USING THE SAME ROUTE

7.1.1.6. DR SAVAGE MAIN TAXI RANK. (Origin), WATERKLOOF HEIGHTS CLUB STREET INFORMAL TAXI RANK (Destination) - GPTSH(EPTA)1004(1001U41001U800054804)FROM DR SAVAGE TAXI RANK LOAD, TURN RIGHT INTO PRINSLOO STREET , PROCEED TO JACOB MAREE , OFFLOAD AND LOAD , PROCEED AND JOIN RISSIK STREET , OFFLOAD AND LOAD , PROCEED INTO WALKER STREET , OFFLOAD AND LOAD , PROCEED AND TURN RIGHT INTO QUEEN WILLEMINAH STREET , OFFLOAD AND LOAD , PROCEED AND TURN RIGHT INTO TITUS STREET , OFFLOAD AND LOAD , PROCEED AND TURN LEFT INTO GEORGE STORER STREET, OFFLOAD AND LOAD , PROCEED AND TURN RIGHT INTO QUEEN WILLEMINAH STREET , OFFLOAD AND LOAD , PROCEED AND TURN LEFT INTO GEORGE STORER STREET, OFFLOAD AND LOAD , PROCEED AND TURN RIGHT INTO QUEEN WILLEMINAH STREET , OFFLOAD AND LOAD , PROCEED AND TURN LEFT INTO RIGEL STREET , OFFLOAD AND LOAD , PROCEED AND TURN LEFT INTO ERIDINUS STREET , OFFLOAD AND LOAD , PROCEED INTO TAURUS STREET , OFFLOAD AND LOAD , PROCEED AND TURN RIGHT INTO FORBES STREET , OFFLOAD AND LOAD , PROCEED INTO CLUB STREET INFORMAL TAXI RANK , OFFLOAD AND LOAD .

RETURN ROUTE FROM CLUB STREET INFORMAL RANK TO DR SAVAGE TAXI RANK

RETURN USING THE SAME ROUTE

7.1.1.7. DR SAVAGE MAIN TAXI RANK. (Origin), Delmas NU (Delmas Rural) (Destination) -GPTSH(EPTA)1005(1001U48205RV10166817) DR SAVAGE MAIN TAXI RANK to MBALENHLE TAXI RANK (DELMAS) FROM DR. SAVAGE TAXI RANK TO PRINSLOO, STRAIGHT TO OR. TAMBO HIGH WAY, TURN LEFT TO HANSTRYDOM, TURN RIGHT INTO DELMAS ROAD OFFLOAD AND LOAD, PROCEED TO BAPSTONTEIN OFFLOAD AND LOAD, PROCEED STRAIGHT TO DELMAS OFFLOADD AND LOAD, PROCEED TO MBALENHLE AND RETURN BACK THE SAME ROUTE.

1) AOGPGP0115554 2) SM SHABA 6911090314081	3) 223 CENTRAL HOUSE, PRETORIA, PRETORIA, 0002
9	PRETORIA LONG DISTANCE TAXI ASSOCIATION
<ul><li>4) not available New OL</li><li>6)</li></ul>	5) 1 x 19 (Seating) Gazette Number: GPGTSHW954 (31 Jan 2020)

7.1.) Proposed List of Routes

7.1.1.) Minibus taxi-type service

7.1.1.1. DENNEBOOM STATION MAIN TAXI RANK (Origin), polokwane (Destination) -

GPTSH(PLDTA)2602(1001MY5100P710153032)FROM DENNEBOOM TAXI RANK TURN LEFT INTO TSAMAYA ROAD, PROCEED AND JOIN STORMVOEL, TURN RIGHT INTO N1, PROCEED STRAIGHT AND TURN LEFT INTO NABOOMSPRUIT R101, OFF LOAD ONLY, PROCEED INTO MOKOPANE, OFF LOAD ONLY, PROCEED STRAIGHT AND ENTER GROBBLER STREET, TURN LEFT INTO CHURCH STREET, OFF LOAD AT DEVINISH STREET, PROCEED AND TURN LEFT INTO ELXESIOR STREET, TURN LEFT INTO PRES. KRUGER STREET, AND PROCEED AND TURN RIGHT INTO PICK N PAY TAXI RANK, OFF LOAD AND LOAD. RETURN BACK THE SAME WAY. 7.1.1.2. BOSMAN STATION TAXI RANK (Origin), polokwane (Destination) -

GPTSH(PLDTA)2603(1001PF5100P710153034)FROM BOSMAN STATION TAXI RANK LOAD, TURN RIGHT INTO JACOB MARE STREET, TURN LEFT INTO BOSMAN STREET, TURN RIGHT INTO SCHOEMAN STREET, TURN LEFT AND PROCEED STRAIGHT INTO N4 AND TURN LEFT INTO N1 NORTH, OFF RAMP R102 INTO MOKGOPONG, PROCEED STRAIGHT INTO MOKOPANE, PROCEED STRAIGHT INTO N1 NORTH, OFF RAMP INTO R71, PASS BOYNE TO HANNESBURG, PROCEED STRAIGHT INTO MAKGOBASKLOOF, PROCEED STRAIGHT INTO TZANEEN AND TURN LEFT INTO AGATTA STREET, TURN RIGHT INTO CLAUDE WHEATLEY STREET, TURN RIGHT INTO PICK'N PAY PUSELA TAXI RANK OFF LOAD AND LOAD AND RETURN BACK SAME ROUTE THROUGH GEORGES VALLEY AND RETURN BACK TO BOSMAN STATION TAXI RANK.

7.1.1.3. PRETORIA STATION MAIN TAXI RANK (Origin), polokwane (Destination) -GPTSH(PLDTA)2601(1001RO5100P710153036)FROM PRETORIA STATION/DAIRY MALL TAXI RANK, LOAD, PROCEED INTO BOSMAN STREET, TURN RIGHT INTO SCHOEMAN STREET, PROCEED STRAIGHT AND ENTER INTO N4, TURN LEFT INTO N1, PROCEED STRAIGHT AND TURN LEFT INTO NABOOMSPRUIT R101, OFF LOAD ONLY, PROCEED INTO MOKOPANE, OFF LOAD ONLY, PROCEED STRAIGHT AND ENTER GROBBLER STREET, TURN LEFT INTO CHURCH STREET, OFF LOAD AT DEVINISH STREET, PROCEED AND TURN LEFT INTO ELXESIOR STREET, TURN LEFT INTO PRES. KRUGER STREET, AND PROCEED AND TURN RIGHT INTO PICK N PAY TAXI RANK, OFF LOAD AND LOAD. RETURN BACK THE SAME WAY.

### ALTERNATIVE A:

FROM PRETORIA STATION/DAIRY MALL TAXI RANK, LOAD, PROCEED INTO BOSMAN STREET, TURN RIGHT INTO SCHOEMAN STREET, PROCEED STRAIGHT AND ENTER INTO N4, TURN LEFT INTO N1, PROCEED STRAIGHT AND ENTER GROBBLER STREET, TURN LEFT INTO CHURCH STREET, OFF LOAD AT DEVINISH STREET, PROCEED AND TURN LEFT INTO ELXESIOR STREET, TURN LEFT INTO PRES. KRUGER STREET, AND PROCEED AND TURN RIGHT INTO PICK N PAY TAXI RANK, OFF LOAD AND LOAD. RETURNS BACK THE SAME WAY. RETURN ROUTE : FROM PICK'N' PAY TAXI RANK, NGUER STREET TURN RIGHT INTO MBEKI STREET PROCEED STRAIGHT INTO N1, TURN LEFT INTI R101, PASS MOKOPANE, PASS MOKGOPONG, TURN RIGHT INTO N1 SOUTH, OFF RAMP AT EAST LYN, OFF LOAD, TURN RIGHT INTO STORMVOEL TURN LEFT INTO C.R.SWART TURN RIGHT INTO SOUTPAN STREET, PROCEED STRAIGHT INTO BLOED STREET OFF LOAD, TURN LEFT INTO ANDRIES STREET TURN LEFT INTO SCHEIDING STREET, TURN RIGHT INTO BOSMAN STREET ANDTURN LEFT INTO DAIRY MALL TAXI RANK OFF LOAD AND LOAD.

7.1.1.4. BOSMAN STATION TAXI RANK (Origin), Tzaneen (Tzaneen) (Destination) - GPTSH (PLDTA)2604(1001PF5208Q010153037)FROM BOSMAN STATION TAXI RANK LOAD, TURN RIGHT INTO JACOB MARE STREET, TURN LEFT INTO BOSMAN STREET, TURN RIGHT INTO SCHOEMAN STREET, TURN LEFT AND PROCEED STRAIGHT INTO N4 AND TURN LEFT INTO N1 NORTH, OFF RAMP R102 INTO MOKGOPONG, PROCEED STRAIGHT INTO MOKOPANE, PROCEED STRAIGHT INTO N1 NORTH , OFF RAMP INTO R71, PASS BOYNE TO HANNESBURG, PROCEED STRAIGHT INTO MAKGOBASKLOOF, PROCEED STRAIGHT INTO TZANEEN AND TURN LEFT INTO AGATTA STREET, TURN RIGHT INTO CLAUDE WHEATLEY STREET, TURN RIGHT INTO PICK'N PAY PUSELA TAXI RANK OFF LOAD AND LOAD AND RETURN BACK SAME ROUTE THROUGH GEORGES VALLEY AND RETURN BACK TO BOSMAN STATION TAXI RANK.

7.1.1.5. BOSMAN STATION TAXI RANK (Origin), Apel (Fetakgomo Rural) (Destination) -GPTSH(PLDTA)2605(1001PF5208YE10153115)2602 FROM BOSMAN STATION TAXI RANK LOAD, TURN LEFT INTO BOSMAN STREET TURN RIGHT INTO SCHOEMA STREET PTOCEED STRAIGHT AND ENTER N4, TURN LEFT INTO N1, OFF RAMP AT ZAMBEZI TOLL PLAZA , TURN RIGHT INTO ZAMBEZI , TURN LEFT INTO MOLOTO ROAD,R573, PROCEED STRAIGHT INTO MARBLE HALL, PASS ARABIRE DAM INTO TOMPIE SELEKA STREET OFF LOAD TURN LEFT INTO APEL CROSS, PROCEED STRAIGHT INTO TSWAING OFF LOAD, PROCEED STRAIGHT BINTO APEL TAXI RANK OFF LOAD AND LOAD AND RETURN BACK SAME ROUTE TO BOSMAN TAXI RANK.

STREET, WESPARK, PRETORIA,
xi Association
PGTSHW954 (31 Jan 2020)
2

7.1.) Proposed List of Routes

7.1.1.) Minibus taxi-type service

7.1.1.1. MARABASTAD/ BELLE OMBRE MAIN TAXI RANK (Origin), PINE DENE RAILWAY STATION TAXI RANK (Destination) - GPTSH(CETA)0803(1001UA1001UC00055079)FROM MARABASTAD/ BELLE OMBRE TAXI RANK, LOAD, TUR NLEFT ITO BOOM STREET, PROCEED TO BLOED STREET RETAIL PARK TAXI RANK,OFFLOAD AND LOAD, PROCEED AND TURN LEFT INTO ANDRIES STREET TAXI RANK, OFFLOAD AND LAOD, PROCEED AND TURN RIGHT INTO MINAAR STEET, OFFLOAD AND LOAD, TURN LEFT INTO PAUL KRUGER STREET, OFFLOAD AND LOAD, PROCEED AND TURN RIGHT INTO ANDRIES STREET, TURN RIGHT INTO NELSON MANDELA DRIVE, OFFLOAD AND LOAD, PROCEED TO M18, OFFLOAD AT FOUNTAIN, PROCEED TO BOTHA AVENUE, OFFLOAD

AND LOAD, PROCEED TO CENTURION STATION TAXI RANK, OFFLOAD AND LOAD, PROCEED TO DOREENKLOOF TAXI RANK, OFFLOAD AND LOAD, PROCEED TO IRENE STATION TAXI RANK, OFFLOAD AND LAOD, PROCEED AND ENTER PINEDENE RAILWAY STATION TAXI RANK, OFFLOAD AND LOAD. RETURN BACK TO MARABASTAD/ BELLE OMBRE TAXI RANK.

- 7.1.1.2. MARABASTAD/ BELLE OMBRE MAIN TAXI RANK (Origin), PIERRE VAN RYN SHOPPING CENTRE TAXI RANK (Destination) - GPTSH (CETA)0802(1001UA1001UB00055076)FROM MARABASTAD/ BELLE OMBRE, LOAD, TURN LEFT INTO BOOM STREET, TURN LEFT INTO POTGIETER STREET, PROCEED AND TURN RIGHT INTO BELLE OMBRE TAXI RANK, OFFLOAD AND LOAD, TURN LEFT INTO BOOM STREET, PROCEED AND TURN RIGHT INTO BLOED STREET RETAIL PARK TAXI RANK, OFFLOAD AND LOAD. RETURN BACK TO BLOED STREET, TURN LEFT INTO ANDRIES STREET, LOAD, PROCEED WITH ANDRIES STREET, TURN RIGHT INTO MINAAR, PROCEED AND TURN LEFT INTO PAUL KRUGER STREET, PROCEED TO SCHIEDING STREET, PROCED TO ANDRIES STREET, PROCEED TO NELSON MANDELA DRIVE/R21, PROCEED TO MONUMENT PARK, OFFLOAD AND LOAD, TURN LEFT INTO HANS STRIJDOM DRIVE, PROCEED AND TURN RIGHT INTO KIRRIE KLAPPER STREET, OFFLOAD AND LOAD, PROCEED TO PIERRE VAN RYNEVELDT SHOPPING CENTRE,OFFLOAD AND LOAD, PROCEED TO NELMAPIUS DRIVE AND BACK WITH RYNEVELD STREET, TURN RIGHT INTO DAN PIENAAR, OFFLOAD AND LOAD, AND TURN LEFT INTO KIRKNEST AND RETURN BACK TO MARABASTAD/ BELLE OMBRE TAXI RANK.
- 7.1.1.3. CENTURION CBD MAIN TAXI RANK (Origin), PRETORIA BLOED STREET RETAIL PARK MAIN TAXI RANK (Destination) - GPTSH(CETA)0801(1001U91001MX00055073)FROM CENTURION CBD MAIN TAXI RANK, LOAD, TURN LEFT INTO SOUTH STREET, PROCEED AND TURN RIGHT INTO GEHARD STREET, OFFLOAD AND LAOD, PROCEED AND TUN LEFT INTO JEAN AVENUE, OFFLOAD AND LAOD, PROCEED AND TURN RIGHT INTO RABIE STREET, OFFLOAD AND LAOD, PROCEED TO CANTONMENT, OFFLOAD AND LOAD, PROCEED AND TURN NLEFT INTO BOTHA AVENUE, OFFLOAD AND LAOD, PROCEED WITH M18 TO PRETORIA, OFFLOAD AND LOAD, PROCEED TO RAILWAY STREET, PROCEED AND TURN LEFT INTO SCHEIDING STREET, OFFLOAD AND LOAD, PROCEEDANND TUR NRIGHT INTO BOSMAN STREET, OFFFLOAD AND LOAD, PROCEED AND TURN LEFT INTO BLOED STREET, OFFLPOAD AND LOAD, PROCEEDAND TURN RIGHT INTO POTGIETER STREET, OFFLOAD AND LAOD, TURN LEFT INTO BELLE OMBRE STATION, OFFLOAD, TURN LEFT INTO BOOM STREET. TURN LDFT INTO POTGIETER STREET, PROCEEDAND TURN RIGHT INTO BELLE OMBRE TAXI RANK, OFFLOAD AND LOAD, TURN LEFT INTO BOOM STREET, PROCEED AND TURN RIGHT INTO BLOED STREET RETAIL PARK TAXI RANK, OFFLOAD AND LOAD. RETURN BACK TO BLOED STREET, TURN LEFT INTO ANDRIES STREET, LOAD, PROCEED WITH ANDRIES STREET, TURN RIGHT INTO MINAAR, PROCEED AND TURN LEFT INTO PAUL KRUGER STREET, PROCEED TO SCHIEDING STREET, LOAD, PROCEED BACK TO CENTURION CBD MAIN TAXI RANK WITH THE SAME ROUTE. ROUTE 'A' WITHIN THE MUNICIPALITY BOUNDARIES OF CENTURION.
- 7.1.1.4. CENTURION CBD MAIN TAXI RANK (Origin), CENTURION STATION TAXI RANK (Destination) -GPTSH(CETA)0804-A1(1001U91001UD00055084)ALTERNATIVE A1: FROM CENTURION STATION TAXI RANK, LOAD, TURN LEFT INTO LENCHEN STREET, PROCEED STRAIGHT WITH LENCHEN STREET, OFFLOAD AND LOAD ALL THE WAY, TURN LEDT INTO CLIFTEN STREET, TURN RIGHT INTO STATION ROAD, OFFLOAD AND LOAD, PROCEED STRAIGHT AND ENTER CENTURION STATION TAXI RANK, OFFLOAD AND LOAD.

RETURN BACK WITH THE SAME ROUTE TO CENTURION CBD MAIN TAXI RANK.

7.1.1.5. CENTURION CBD MAIN TAXI RANK (Origin), CENTURION STATION TAXI RANK (Destination) -GPTSH(CETA)0804(1001U91001UD00055082)FROM CENTURION CBD MAIN TAXI RANK, LOAD, TURN LEFT INTO SOUTH STREET, TURN RIGHT INTO GEHARD STREET,OFFLOAD AND LAOD, PROCEED TO STATION ROAD,OFFLOAD AND LOAD, PROCEE AND ENTER CENTURION STATION TAXI RANK, OFFLOAD AND LOAD.

RETURN BACK WITH THE SAME ROUTE TO CENTURION CBD MAIN TAXI RANK.

7.1.1.6. CENTURION CBD MAIN TAXI RANK (Origin), OLIVENHOUTBOSCH TAXI RANK (Destination) -GPTSH(CETA)0806.A1(1001U91001QK00055092)ALTERNATIVE A1: FROM CENTURION CBD MAIN TAXI RANK, LOAD, TURN LEFT INTO SOUTH EAST STREET, TURN LEFT INTO HENDRICK VERWOED DRIVE, OFFLOAD AND LOAD, PROCEED AND TURN RIGHT INTO WILLEM BOTHA STREET, OFFLOAD AND LOAD, PROCEED TURN LEFT INTO RUIMTE AND ROOIHUSKRAAL, OFFLOAD AND LOAD, PROCEED AND TURN LEFT INTO R55, OFFLOAD AN LOAD, PROCEED TO OLIVENHOUTBOSCH EXT. 12 & 13, OFFLOAD AND LOAD, PROCEED AND ENTER OLIVENHOUTBOSCH TAXI RANK, OFFLOAD AND LOAD.

RETURN BACK TO OLIVENHOUTBOSCH TAXI RANK WITH THE SAME ROUTE.

7.1.1.7. IRENE RAILWAY STATION TAXI RANK (Origin), HIGHVELD /TEKNOPARK (Destination) -GPTSH(CETA)0807(1000KT1001UF00055093)FROM IRENE RAILWAY STATION TAXI RANK, LOAD, TURN LEFT INTO M18, TURN RIGHT INTO NELMAPIUS DRIVE, TURN RIHGT INTO JIHN VORSTER DRIVE, OFFLOAD AND LOAD, TURN LEFT INTO OAK AVENUE, OFFLOAD AND LOAD, PROCEED TO 91 OAK AVENUE, OFFLOAD AND LOAD, RETURN BACK WITH OAK AVENUE, TURN LEFT INTO WITCH HEZEL AVENUE, OFFLOAD AND LOAD, PROCEED TO ECO SHOPPING COMPLEX, OFFLOAD AND LOAD.

RETURN WITH THE SAME ROUTE BACK TO IRENE RAILWAY STATION TAXI RANK.

7.1.1.8. IRENE RAILWAY STATION TAXI RANK (Origin), BRACKFONTEIN INFORMAL TAXI RANK (Destination) -GPTSH(CETA)0808(1000KT1001UG00055094)FROM IRENE RAILWAY STATION TAXI RANK, LOAD, TURN LEFT INTO M18, TURN RIGHT INTO NELMAPIUS DRIVE,OFFLOAD AND LOAD, PROCEED AND TURN LEFT INTO OLD JOHANNESBURG ROAD,OFFLOAD ND LOAD, TURN LEFT INTO BRACKFONTEIN, OFFLOAD AND LOAD, PROCEED AND TURN RIGHTOLIVENHOUTBOSCH M36, OFFLOAD AND LOAD, PROCEED TO CHECKERS WAREHOUSE, OFFLOAD AND LOAD.

RETURN BACK WITH THE SAME ROUTE, OLD JOHANNESBURG ROAD, PROCEED AND PASS NELMAPIUS, PROCEED TO GATEWAY INDUSTRIAL PARK, OFFLOAD AND LOAD, PROCEED STRAIGHT AND ENTER IRENE RAILWAY STATION TAXI RANK.

7.1.1.9. CENTURION CBD MAIN TAXI RANK (Origin), WIERDAPARK MAIN TAXI RANK (Destination) -GPTSH(CETA)0809(1001U91001QL00055095)FROM CENTURION CBD MAIN TAXI RANK, LOAD, TURN LEFT INTO SOUTH EAST STREET, TURN LEFT INTO HENDRICK VERWOED DRIVE, OFFLOAD AND LOAD, PROCEED AND TURN RIGHT INTO WILLEM BOTHA STREET, OFFLOAD AND LOAD, PROCEED TURN LEFT INTO RUIMTE AND ROOIHUSKRAAL, OFFLOAD AND LOAD, PROCEED AND ENTER WIERDA PARK TAXI RANK, OFFLOADA ND LOAD.

RETURN BACK TO CENTURION CBD MAIN TAXI RANK USING THE SAME ROUTE.

- 7.1.1.1 CENTURION CBD MAIN TAXI RANK (Origin), R21 BUSINESS PARK (Destination) -GPTSH(CETA)0805(1001U91001UE00055086)FROM CENTURION CBD MAIN TAXI RANK, LOAD, TURN RIGHT INTO SOUTH STREET, LEFT INTO JOHN VORSTER DRIVE, OFFLOAD AND LOAD, PROCED AND TUR NLEFT INTO NELMAPIUS ROAD, OFFFLOAD AND LOAD, PROCEED TO IRENE STATION TAXI RANK, OFFLOAD AND LOAD, TURN LEFT INTO NELMAPIUS ROAD, PROCEED STRAIGHT WHILE OFFLOAD AND LOADING ONT THE WAY, TURN LEFT INTO RELMAPIUS ROAD, PROCEED, OFFLOAD AND LOAD, PROCEED TO RYNEVELDT SHOPPING CENTRE, OFFLOAD AND LOAD, RETURN BACK BY TURNING LEFT INTO NELMAPIUS STREET, OFFLOADING AND LOADING ALL THE WAY BACK TO CENTURION CBD MAIN TAXI RANK
- 7.1.1.1 CENTURION CBD MAIN TAXI RANK (Origin), OLIVENHOUTBOSCH TAXI RANK (Destination) -GPTSH(CETA)0806(1001U91001QK00055091)FROM CENTURION CBD MAIN TAXI RANK, LOAD, TURN LEFT INTO SOUTH EAST STREET, TURN RIGHT INTO LENCHEN STREET, TUR NLEFT INTO JOHN VORSTER DRIVE, TURN RIGHT INTO N1/KRUGERSDORP FREEWAY, TURN LEFT INTO R55, TURN RIGHT INTO OLIVENHOUTBOSCH EXT. 12 & 13, OFFLOAD AND LOAD, PROCEED AND ENTER OLIVENHOUTBOSCH TAXI RANK, OFFLOAD AND LOAD

RETURN BACK TO OLIVENHOUTBOSCH TAXI RANK WITH THE SAME ROUTE.

- 1) AOGPGP0116121 2) MD LEFAO 7612245311084
- 4) not available New OL

6)

3) 3266 SECTION F, EKANGALA, PRETORIA, 1021 SAKHILE EKANGALA TAXI ASSOCIATION
5) 1 x 15 (Seating)
Gazette Number: GPGTSHW954 (31 Jan 2020)

- 7.1.) Proposed List of Routes
- 7.1.1.) Minibus taxi-type service
- 7.1.1.1. EKANGALA TEMPORARY ALLOCATED TAXI RANK (Origin), Kwamhlanga (Kwamahlanga) (Destination) -GPTSH(SETA)3215.INP(1002088201D610119571)FROM KWAMHLANGA MAIN TAXI RANK, LOAD, TURN LEFT INTO EKANGALA MAIN ROAD, TURN RIGHT INTO R568, LOAD AND OFFLOAD, PROCEED STRAIGHT AND PASS MOLOTO ROAD FOUR WAY STOP, TURN RIGHT INTO KWA MHLANGA FOURWAY STOP. OFFLOAD AND LOAD.

RETURN BACK USING THE SAME ROUTE.

7.1.1.2. BRONKHORSPRUIT MAIN TAXI RANK (Origin), Dennilton (Greater Groblersdal Rural) (Destination) -GPTSH(SETA)3208.INP(1002088200UX10119565)FROM BRONKHORSPRUIT MAIN TAXI RANK, LOAD, TURN LEFT INTO LANHAM STREET, PROCEED AND TURN LEFT INTO CHURCH STREET, TURN LEFT INTO R25, OFFLOAD AND LOAD, PROCEED STRAIGHT TO DENNILTON MAIN TAXI RANK, OFFLOAD AND LOAD,

RETURN BACK THE SAME ROUTE.

7.1.1.3. BRONKHORSPRUIT MAIN TAXI RANK (Origin), Witbank (Witbank) (Destination) -

GPTSH(SETA)3210.INP(1002088203FF10119568)3210 FROM BRONKHORSPRUIT MAIN TAXI RANK, LOAD, TURN LEFT INTO LANHAM STREET, TURN LEFT INTO DELAREY STREET, TURN RIGHT INTO R25, TURN LEFT INTO N4 EAST, PROCEED AND OFFRAMP LEFT INTO OGIES WERENA ROAD, PROCEED INTO EDDES STREET, PROCEED AND TURN RIGHT INTI WITBANK MAIN TAXI RANK. OFFLOAD AND LOAD.

RETURN USING SAME ROUTE.

7.1.1.4. BRONKHORSPRUIT MAIN TAXI RANK (Origin), Delmas (Delmas) (Destination) -GPTSH(SETA)3209.INP(1002088205RT10119567)FROM BRONKHOSPRUIT MAIN TAXI RANK, LOAD, TURN LEFT INTO LANHAM STREET, TURN LEFT INTO DELAREY STREET, TURN RIGHT INTO R25, PROCEED AND TURN LEFT INTO R42, PROCEED STRAIGHT TO WAAIKRAAL FOUR–WAY STOP, OFFLOAD, PROCEED TURN LEFT INTO R50, OFFLOAD ONLY, PROCEED AND TURN RIGHT INTO SAREL CILLIERS STREET, OFFLOAD ONLY, PROCEED AND TURN RIGHT INTO DELMAS MAIN TAXI RANK.

RETURN THE SAME ROUTE.

FROM DELMAS MAIN TAXI RANK, LOAD, TURN LEFT INTO SAMUEL ROAD, TURN RIGHT VAN DER WALT STREET, PROCEED STRAIGHT INTO R42, OFFLOAD AND LOAD, PROCEED AND TURN RIGHT INTO R24, OFFLOAD AND LOAD, PROCEED AND TURN LET INTO DELAREY STREET, OFFLOAD, TURN RIGHT INTO LENHAM STREET, OFFLOAD, PROCEED AND TURN LEFT INTO SHORT STREET, PROCEED AND TURN RIGHT INTO DELMAS MAIN TAXI RANK. OFFLOAD AND LOAD.

7.1.1.5. BRONKHORSPRUIT MAIN TAXI RANK (Origin), Kwamhlanga (Kwamahlanga) (Destination) -GPTSH(SETA)3216(1002088201D610119573)FROM BRONKHOSPRUIT MAIN TAXI RANK, LOAD, TURN LEFT INTO LANHAM STREET, PROCEED INTO R513, PROCEED AND TURN RIGHT INTO R568, PROCEED STRAIGHT AND PASS MOLOTO ROAD FOUR WAY STOP, TURN RIGHT INTO KWA MHLANGA FOURWAY STOP. OFFLOAD AND LOAD.

RETURN USING SAME ROUTE.

7.1.1.6. BRONKHORSPRUIT MAIN TAXI RANK (Origin), KAALFONTEIN MAIN TAXI RANK (Destination) -GPTSH(SETA)3201(10020810020700057412)FROM BRONKOSTPRUIT MAIN TAXI RANK, LOAD TURN LEFT INTO LANHAM STREET, TURN LEFT INTO DELAREY STREET, TURN RIGHT INTO R25, PROCEED STRAIGHT TO BABSFONTEIN ROAD, OFFLOAD AND LOAD, PROCEED TO FOUR-WAY STOP JUNCTION TURN RIGHT INTO R50, OFFLOAD ONLY, TURN LEFT INTO R25 (KEMPTON PARK ROAD), TUNR LEFT INTO OLD PRETORIA ROAD, OFFLOAD ONLY, PROCEED AND TURN RIGHT INTO KAALFONTEIN STATION MAIN TAXI RANK, PICK UP AND DROP OFF.

RETURN BACK THE SAME ROUTE.

7.1.1.7. BRONKHORSPRUIT MAIN TAXI RANK (Origin), PRETORIA BLOED STREET RETAIL PARK MAIN TAXI RANK (Destination) - GPTSH(SETA)3202(1002081001MX00057413)FROM BRONKHORSPRUIT MAIN TAXI RANK, LOAD, TURN RIGHT INTO LANHAM STREET, TURN RIGHT INTO CHURCH STREET, PROCEED INTO R104, PROCEED INTO SILVERTON, OFFOAD ONLY, PROCEED INTO CHURCH STREET, DROP OFF ONLY, TURN LEFT INTO PRINSLOO STREET, DROP OFF, TURN RIGHT INTO PRETORIUS STREET, OFFLOAD, TURN RIGHT INTO VAN DER WALT STREET, DROP OFF, TURN RIGHT INTO BOOM STREET, OFFLOAD, TURN RIGHT INTO BLOED STREET, PROCEED AND ENTER PRETORIA BLOED STREET RETAIL PARK MAIN TAXI RANK. OFFLOAD AND LOAD.

RETURN:

FROM PRETORIA BLOED STREET RETAIL MAIN TAXI RANK, LOAD, TURN RIGHT INTO BLOED STREET, TURN RIGHT INTO VANDER WALT STREET, TURN RIGHT INTO BOOM STREET, TURN RIGHT INTO PRINSLOO STREET, TURN RIGHT INTO CHURCH STREET, PROCEED STRAIGHT TO SILVERTON, OFFLOAD AND LOAD, PROCEED STRAIGHT INTO R104, PROCEED STRAIGHT TO BRONKHOSPRUIT, PROCEED INTO CHURCH STREET, PROCEED AND TURN LEFT INTO LENHAM STREET, TURN LEFT INTO SHORT STREET, TURN RIGHT BRONKHOSPRUIT MAIN TAXI RANK

7.1.1.8. EKANGALA TEMPORARY ALLOCATED RANK (Origin), PRETORIA BLOED STREET RETAIL PARK MAIN TAXI RANK (Destination) - GPTSH(SETA)3203(10022W1001MX00057415)FROM EKANGALA TEMPORARY ALLOCATED TAXI RANK, LOAD, TURN LEFT INTO EKANGALA MAIN ROAD, TURN LEFT INTO R568, PROCEED AND PASS RETHABISENG FOUR-WAY STOP, PROCEED AND TURN RIGHT INTO N4 WEST, PROCEED INTO PRETORIUS STREET, OFFLOAD ONLY, TURN RIGHT INTO VAN DER WALT STREET, DROP OFF, TURN RIGHT INTO BOOM

STREET, DROP OFF, TURN RIGHT INTO BLOED STREET, DROP OFF, PROCEED AND ENTER PRETORIA BLOED STREET RETAIL PARK MAIN TAXI RANK. OFFLOAD AND LOAD

RETURN:

FROM PRETORIA BLOED STREET RETAIL MAIN TAXI RANK, LOAD, TURN RIGHT INTO BLOED STREET, TURN RIGHT INTO VANDER WALT STREET, TURN RIGHT INTO BOOM STREET, TURN RIGHT INTO PRINSLOO STREET, TURN LEFT INTO SCHOEMAN STREET, PROCEED INTO N4 EAST, PROCEED AND OFFF-RAMP INTO R568, OFFLOAD AND LOAD, TURN RIGHT INTO R104, OFFLOAD AND LOAD, PROCEED STRAIGHT INTO CHURCH STREET, TURN LEFT INTO LANHAM STREET, DRPOP OFF, PROCEED INTO R513 (EKANDUSTRIAL ROAD), PROCEED, TURN RIGHT INTO R568, PROCEED TO RETHABISENG TOWNSHIP, OFFLOAD AND LOAD, ROAD(R568), PROCEED AND TURN RIGHT INTO ENNKANGALA MAIN ROAD, OFFLOAD AND LOAD, PROCEED AND TURN RIGHT INTO EKANGALA TEMPORARY ALLOCATED TAXI RANK. OFFLOAD AND LOAD.

7.1.1.9. EKANGALA TEMPORARY ALLOCATED RANK (Origin), DENNEBOOM STATION MAIN TAXI RANK (Destination) -GPTSH(SETA)3204(10022W1001MY00057416)FROM EKANGALA TEMPORARY ALLOCATED MAIN TAXI RANK, LOAD, TURN LEFT INTO R568, PROCEED TO RETHABISENG FOUR–WAYS STOP AND TURN RIGHT INTO R513, PROCEED TO CULLINAN FOUR-WAY STOP, OFFLOAD ONLY, TURN LEFT INTO M10, PROCEED AND TURN RIGHT INTO TSAMAYA ROAD, OFFFLOAD , PROCEED AND ENTER DENNEBOOM STATION MAIN TAXI RANK.

RETURN USING THE SAME ROUTE. PICK UP AT CULLINAN FOUR-WAY STOP ON RETURN TO EKANGALA TEMPORARY ALLOCATED TAXI RANK.

7.1.1.1 EKANGALA TEMPORARY ALLOCATED RANK (Origin), JOHANNESBURG NOORD STREET TEMPORARY ALLOCATED TAXI RANK (Destination) - GPTSH(SETA)3205(10022W1001ND10057417)FROM ENKANGALA TEMPORARY ALLOCATED RANK, LOAD, TURN LEFT INTO ENKANGALA MAIN ROAD, TURN LEFT INTO R568, PROCEED STRAIGHT PASS RETHABISENG TOWNSHIP, TURN RIGHT INTO R25, PROCEED AND PASS BAPSFONTEIN, TURN RIGHT INTO R50, TURN LEFT INTO R25, PROCEED STRAIGHT R24, PROCEED AND TURN LEFT INTO WEST N12, PROCEED AND TURN LEFT INTO EASTGATE SHOPPING MALL, DROP OFF, PROCEED AND JOIN BEZUIDENHOUT ROAD, DROP OFF, TURN RIGHT INTO CORNELIUS STREET, DROP OFF, PROCEED TO JEPPE STATION, OFFLOAD, PROCEED STRAIGHT AND JOIN COMMISIONER STREET, DROP OFF, TURN RIGHT INTO VAN WELIG STREET, PROCEED AND ENTER JOHANNESBURG NOORT STREET MAIN TAXI RANK/JACK MINCER MAIN TAXI RANK. OFFLOAD AND LOAD.

#### RETURN :

FROM JOHANNESBURG NOORD STREET/JACK MINCER MAIN TAXI RANK, LOAD, TURN LEFT INTO KLEIM STREET, PROCEED AND TURN LEFT INTO PRESIDENT STREET, PICK UP AT CORNER PRESIDENT AND MOOI STREETS, PROCEED AND TURN RIGHT INTO MARKET STREET, TURN LEFT CORNELIUS STREET, PROCEED AND TURN LEFT INTO BEZUIDENHOUT STREET, PROCEED AND PASS EASTGATE SHOPPING MALL, PROCEED AND JOIN N12 EAST ,TURN LEFT INTO R24, PROCEED AND CROSS ISANDO HIGH WAY, TURN LEFT INTO R25, PROCEED TO BAPSFONTEIN, OFFLOAD AND LOAD, TURN RIGHT INTO R50, OFFLOAD AND LOAD, TURN LEFT INTO R25, DROP OFF AND LOAD, TURN LEFT INTO R568, DROP OFF AND LOAD, PROCEED TO RETHABISENG, OFFLOAD AND LOAD, PROCEED AND TURN RIGHT INTO EKANGALA MAIN ROAD, PROCEED AND TURN RIGHT INTO EKANGALA TEMPORARY ALLOCATED TAXI RANK.

7.1.1.1 BRONKHORSPRUIT MAIN TAXI RANK (Origin), EKANGALA TEMPORARY ALLOCATED RANK (Destination) -GPTSH(SETA)3206(10020810022W00057418)FROM BRONKHORSPRUIT MAIN TAXI RANK, LOAD, TURN RIGHT INTO SHORT STREET, TURN LEFT INTO LANHAM STREET, PROCEED TO R513 (INDUSTRIAL ROAD), PROCEED AND TURN RIGHT INTO R568, DROP OFF AND LOAD, PROCEED TO RETHABISENG FOUR-WAY STOP, OFFLOAD AND LAOD, TURN RIGHT INTO EKANGALA ROAD, OFFLOAD AND LOAD, PROCEED TO EXTENTION 1,F,H,G,I, OFFLOAD AND LOAD, PROCEED AND TURN LEFT INTO R568, TURN LEFT INTO EKANGALA MAIN ROAD, PROCEED AND TURN RIGHT INTO EKANAGALA TEMPORARY ALLOCATED TAXI RANK

RETURN BACK THE SAME ROUTE

7.1.1.1 BRONKHORSPRUIT MAIN TAXI RANK (Origin), BENONI PHELI MAIN TAXI RANK (Destination) -GPTSH(SETA)3207(1002081001QR10057420)FROM BRONKHORSPRUIT MAIN TAXI RANK, LOAD, TURN LEFT INTO LANHAM ROAD, TURN LEFT INTO DELAREY STREET, TURN RIGHT INTO R25, PROCEED TO BABSFONTEIN, OFFLOAD, PROCEED STRAIGHT AND JOIN R51, OFFLOAD ONLY, PROCEED STRAIGHT AND JOIN PRETORIA ROAD, OFFLOAD, PROCEED STRAIGHT INTO M45, OFFLOAD, TURN RIGHT INTO VOORTREKKER STREET, OFFLOAD, TURN LEFT INTO THE BENONI (PHELI) MAIN TAXI RANK. OFFLOAD AND LOAD. RETURN USING THE SAME ROUTE.

1) AOGPO 0	GP0119117	2) Jossias Lucky Tsotetsi 710705599208	, , ,	MABOPANE, TSHWANE, 0190 terveldt Klipgat Taxi Association	
4) LNWN// 6)	A13224	Amendment of Route	5) 1 x 15 (Seating)		
,	osed List of	Poutos			
, ,	inibus taxi-t				
B IN H S A	BRCNWMAN NTO ROSS IAARTEBEI WARTRUG NLTERNATI	ailway Station Taxi Rank(Brits) (Origin), Ma WIKTA07(6000ZC61000I10054639)FROM LYN ROAD AT GA RANKUWA T JUNCTIO ES ROAD TURN RIGHT INTO BAKWENA GGENS, ZEERUST TO MAFIKENG TAXI F VE ROUTE DPANE RAILWAY STATION TRHOUGH N	MABOPANE RAILŴ DN, TURN RIGHT INT PLATINUM MINE HI ANK AND BACK.	AY STATION THROUGH M17, TURN LE O BRITS ROAD,TURN LEFT INTO GHWAY THROUGH RUSTERNBURG,	
11	NTO OLD R	FURN RIGHT INTO BRITS ROAD,HARTEI USTERNBURG ROAD,REX ROADD,TUR LICHTERNBURG,ROOIGROND TO MAFII	N LEFT INTO DERB	Y ROAD, RIGHT INTO KOSTER ROAD	
В	BRCNWMA	ailway Station Taxi Rank(Brits) (Origin), Bri VIKTA06(6000ZC6000Z800047428)From I turn right into Brits road to Brits taxi Rank	Mabopane Railway S		)
F		VE ROUTE ane Railway station through Morula Sun, F Brits Taxi rank and back.	lebron,Ga Rankuwa,	through Zone 16, Ramogodi turn right inte	to
В	BRCNWMA	ailway Station Taxi Rank(Brits) (Origin), Ro VIKTA05(6000ZC1000MV10047306)From I, to Rosslyn taxi rank and back.			)
B ai A F	RCNWMAN Ind back.	ane railway station taxi rank through Ipeler	Mabopane railway st	ation taxi rank through Odi prison to Klipg	
В	BRCNEMAV	ailway Station Taxi Rank(Brits) (Origin), Wi /IKTA02(6000ZC1100MW10047258)From ats,Nkuna,Checkers to Makaunyane and b	Mabopane Railway S		
	LTERNATI	VE 1 ane railway taxi rank through Manamelong	School,Pinkies,Selo	ane,Mabitsela,Phalama, slovo and back.	
	LTERNATI	VE 2 ane ailway station taxi rank through Jakala	s,Maloka,Nonyane a	nd back	
F		VE 3 ane railway taxi rank through Cosmos,Boe t,Beirut,Slovo,Lebanon,Block U through Ma			
B F	RCNWMA	ailway Station Taxi Rank(Brits) (Origin), Ga VIKTA01(6000ZC6201FP00047255) ane railway station taxi rank through Winte	rveld at Ipeleng,turn	left into Mangope highway to Zone Morul	la
S	Sun,Hebron,	Zone 16,Ramogodi,Zone 1 to George Mol	khari hospital and bac	ck.	
F		VE 1 ane railway station taxi rank through Odi p va shopping complex, Sakkies road, Zone			е
	LTERNATI	VE 2 ane railway station taxi rank through Sosh	anguve, M17 at Geor	ge Mokhari hospital and back.	
				17	

#### 7.2.) Current List of Routes

#### 7.2.1.) Minibus taxi-type service

7.2.1.1. Mabopane railway Station Taxi Rank(Brits) (Origin), Ga-Rankuwa NU (Brits Rural) (Destination) -BRCNWMAWIKTA01(6000ZC6201FP00047255) From Mabopane railway station taxi rank through Winterveld at Ipeleng, turn left into Mangope highway to Zone Morula Sun, Hebron, Zone 16, Ramogodi, Zone 1 to George Mokhari hospital and back.

#### ALTERNATIVE 1

From Mabopane railway station taxi rank through Odi prison, Extention U,oDI hospital turn right into Hebron road, Zone 15,Garankuwa shopping complex, Sakkies road, Zone 2 to George Mokhari hospital and back.

#### **ALTERNATIVE 2**

From Mabopane railway station taxi rank through Soshanguve, M17 at George Mokhari hospital and back.

1) AOGPGP0120238 2) Johannes Linda Masinda 6006265866088) 1356 BLOCK U, MABOPANE, TSHWANE, 0190 Mabopane Winterveldt Klipgat Taxi Association 5 4) LNWN/A78173 Amendment of Route 5) 1 x 15 (Seating) Gazette Number: GPGTSHW954 (31 Jan 2020) 6) 7.1.) Proposed List of Routes 7.1.1.) Minibus taxi-type service 7.1.1.1. Mabopane railway Station Taxi Rank(Brits) (Origin), Klipgat (Brits Rural) (Destination) -BRCNWMAWIKTA03(6000ZC62062N00047261)From Mabopane railway station taxi rank through Odi prison to Klipgat and back. **ALTERNATIVE** From Mabopane railway station taxi rank through Ipeleng Multipurpose Centre, Morula Sun turn right to Odi hospital to Klipgat and back. 7.1.1.2. Mabopane railway Station Taxi Rank(Brits) (Origin), Winterveld (Destination) -BRCNEMAWIKTA02(6000ZC1100MW10047258)From Mabopane Railway Station Taxi Rank through Makgatho, Flats, Nkuna, Checkers to Makaunyane and back. **ALTERNATIVE 1** From Mabopane railway taxi rank through Manamelong School, Pinkies, Seloane, Mabitsela, Phalama, slovo and back. ALTERNATIVE 2 From Mabopane ailway station taxi rank through Jakalas, Maloka, Nonyane and back **ALTERNATIVE 3** From Mabopane railway taxi rank through Cosmos, Boekenhout office, turn right at Anglican church straight toWinterveldt,Beirut,Slovo,Lebanon,Block U through Malatlheng to Terminus and back. 7.1.1.3. Mabopane railway Station Taxi Rank(Brits) (Origin), Ga-Rankuwa NU (Brits Rural) (Destination) -BRCNWMAWIKTA01(6000ZC6201FP00047255) From Mabopane railway station taxi rank through Winterveld at Ipeleng turn left into Mangope highway to Zone Morula Sun, Hebron, Zone 16, Ramogodi, Zone 1 to George Mokhari hospital and back. **ALTERNATIVE 1** From Mabopane railway station taxi rank through Odi prison, Extention U,oDI hospital turn right into Hebron road, Zone 15,Garankuwa shopping complex, Sakkies road, Zone 2 to George Mokhari hospital and back. ALTERNATIVE 2 From Mabopane railway station taxi rank through Soshanguve, M17 at George Mokhari hospital and back. 7.1.1.4. Mabopane railway Station Taxi Rank(Brits) (Origin), Brits Taxi Rank (Destination) -BRCNWMAWIKTA06(6000ZC6000Z800047428)From Mabopane Railway Station taxi rank through M17 Turn left into Rosslyn road turn right into Brits road to Brits taxi Rank. ALTERNATIVE ROUTE From Mabopane Railway station through Morula Sun, Hebron, Ga Rankuwa, through Zone 16, Ramogodi turn right into Brits road to Brits Taxi rank and back. 7.1.1.5. Mabopane railway Station Taxi Rank(Brits) (Origin), Rosslyn(Main Rank) (Piet Pretorius) (Destination) -BRCNWMAWIKTA05(6000ZC1000MV10047306)From Mabopane Railway Station taxi rank through M17, turn left into Rosslyn road, to Rosslyn taxi rank and back. 18

7.1.1.6. Mabopane railway Station Taxi Rank(Brits) (Origin), Mafikeng (Destination) -

BRCNWMAWIKTA07(6000ZC61000110054639)FROM MABOPANE RAILWAY STATION THROUGH M17, TURN LEFT INTO ROSSLYN ROAD AT GA RANKUWA T JUNCTION, TURN RIGHT INTO BRITS ROAD, TURN LEFT INTO HAARTEBEES ROAD TURN RIGHT INTO BAKWENA PLATINUM MINE HIGHWAY THROUGH RUSTERNBURG, SWARTRUGGENS, ZEERUST TO MAFIKENG TAXI RANK AND BACK. ALTERNATIVE ROUTE FROM MABOPANE RAILWAY STATION TRHOUGH M17 TURN LEFT INTO ROSSLYN ROAD AT GA-RANKUWA T JUNCTION.TURN RIGHT INTO BRITS ROAD.HARTEBEES ROAD.BAKWENA PLATINUM HIGHWAY.TURN LEFT INTO OLD RUSTERNBURG ROAD, REX ROADD, TURN LEFT INTO DERBY ROAD, RIGHT INTO KOSTER ROAD THROUGH LICHTERNBURG, ROOIGROND TO MAFIKENG TAXI RANK AND BACK. 7.2.) Current List of Routes 7.2.1.) Minibus taxi-type service 7.2.1.1. Mabopane railway Station Taxi Rank(Brits) (Origin), Ga-Rankuwa NU (Brits Rural) (Destination) -BRCNWMAWIKTA01(6000ZC6201FP00047255) From Mabopane railway station taxi rank through Winterveld at Ipeleng turn left into Mangope highway to Zone Morula Sun, Hebron, Zone 16, Ramogodi, Zone 1 to George Mokhari hospital and back. **ALTERNATIVE 1** From Mabopane railway station taxi rank through Odi prison, Extention U,oDI hospital turn right into Hebron road, Zone 15, Garankuwa shopping complex, Sakkies road, Zone 2 to George Mokhari hospital and back. AI TERNATIVE 2

From Mabopane railway station taxi rank through Soshanguve, M17 at George Mokhari hospital and back.

1) AOGPGP0121008 6	3 2) S MATENCHI 7010135417089	<ol> <li>12092 MAMELODI EAST, MAMELODI, TSHWANE, 0122 Mamelodi Local Long Distance Taxi Association</li> </ol>
<ol> <li>4) not available</li> <li>6)</li> </ol>	New OL	5) 1 x 15 (Seating) Gazette Number: GPGTSHW954 (31 Jan 2020)

#### 7.1.) Proposed List of Routes

- 7.1.1.) Minibus taxi-type service
- 7.1.1.1. MAMELODI DENNEBOOM TAXI RANK (Origin), Daveyton Square (Daveyton Square) (Destination) -GPTSH(MALLDTA) 2113(1001KB1000P610195630)From Mahube Maxcity Taxi Rank turn left into M8 proceed to Hans Strydom (Solomon Mahlangu ) M10 road load and offload, pass Vista University load and offload proceed to Nellmaphius load and offload proceed to Trade Centre Six Fountains load and offload , proceed turn left into Graham road M6 (Onbekend), proceed pass Silverlakes offload and turn into R25 load and offload, proceed pass Wellbekend Police Station load and offload, turn left into R50 Delmas road proceed and turn right into Hollfontein road proceed into Ethwathwa proceed into Esselen street load and offload, proceed into the Circle turn left and proceed into SquareTaxi Rank load and offload using the same route back to Mamelodi Maxcity Taxi Rank.

On return: From Square Mall Taxi Rank turn right into Esselen street straight to the Circle Jan Heald street proceed straight to Kingsway road and turn right into Pretoria R51, proceed straight into M44 Bronkhorspruit road and turn left into Pamona M32, proceed straight into R24 and turn right, proceed into R21 to N1 North, proceed into N4 East ramp, proceed into Watermeyer off ramp North, proceed straight into Watloo road over Masakhane Bridge into Tsamaya turn right into Denneboom Taxi Rank load and offload, proceed into Tsamaya turn right and proceed to Mahube Maxcity Taxi Rank, turn back using the same route to Daveyton Square Taxi Rank. Alternative Route

From Square Mall Taxi Rank turn right into Esselen street straight to the Circle Jan Heald street proceed straight to Kingsway road and turn right straight to Springs road R51 turn right into M44 Bronkhorspruit road, turn left into M32 Pamona road, proceed into R23 and proceed into R21 to N1 North, proceed into Stormvoel offramp, proceed and turn right into Stormvoel road, proceed into baviaanspoort and turn left and proceed turn right into Eastlynn Satelite Taxi rank load and offload, proceed into Stormvoel road proceed load and offload pass Eersterust load and offload, proceed into Denlyn Satelite Taxi Rank load and offload, proceed into Tsamaya road turn right into Denneboom Taxi Rank load and offload, proceed into Tsamaya and turn right, proceed to Mahube Maxcity Taxi Rank.

#### 7.1.1.2. MAHUBE VALLEY (MAMELODI EAST) (Origin), CENTURION CBD MAIN TAXI RANK (Destination) -

GPTSH(MALLDTA)2114(1000PR1001U900195631)From Mahube Maxcity Taxi Rank turn left to Hans Strydjom Road proceed turn left into Hector Peterson Avenue proceed to Lusaka at Trafic Circle on Konyane Street offload and load and get back to Hector Peterson Road proceed into Hector Peterson Avenue proceed past Kgarara Avenue on the left proceed past Tepanyeko Avenue on the right proceed pick – up at corner at Tshukudu street next to Victory General Dealer proceed past Meetsee – A – Bophelo Primary School on the right proceed past Benjamin Seema street proceed past Maswanganye street proceed past Benjamin Seema street on the right proceed Shubane Street on the left past Napasadi Street on the right proceed past the clinic on the left past Ndwandwa Street on the right past Rev. Smith Street on the right turn left into Hans Strydjom proceed past Shilovane Street proceed past Mohwelere street / Hintercand

Avenue and Vista University Campus on the right proceed past Hartherland Landfill Road on the left proceed past Nellmapuis on the right proceed past Alwyn street on the right proceed past Pretoria road (104) proceed and turn right into the N4 Pretoria highway past Gateway industrial park on the right proceed to Simon Vermooten drive off- ramp on the left past Rousseau road off – ramp on the left past Watermeyer street off –ramp on the left proceed past CSIR on the left and turn left into the (N1) Johannesburg proceed past the King highway bridge proceed past Meiring Nause (M6) off – ramp on the laft proceed past Lynnwood road off- ramp on the left past Garsfontein road bridge (M10) proceed past Rigel Avenue off-ramp on the left proceed past OR Tambo International Airport (21) proceed at (M18) Botha Avenue. From (N1) Johannesburg South proceed on (M18) Botha Avenue and turn right into Alexandra roads proceed past Jean Avenue proceed past Agri company offices on the right offload and load proceed and turn left into john Vooster Drive (M17) proceed past Golf Estate on the left offload and load proceed past Golf Estate on the left offload and load past Damelin College on the right on the right and proceed past Nellmapius Raod and turn right into South downs Mall drop off RETURN JOURNEY

Pick- up from the CBD Taxi Rank in Centurion turn right into Lechen Avenue and turn right into South Street past Continental Tyres and Tiger Wheel and tyre and turn right into Heuwel Street proceed and turn left into John Vooster Drive 0(M17) proceed past the Centurion gate Mall and turn left into (N1) Polokwane Highway and proceed in the same route in reverse and drop – off Lusaka at the Traffic Circle on Kenyana street.

# 7.1.1.3. MAHUBE VALLEY (MAMELODI EAST) (Origin), Akasia (Northern Pretoria) (Destination) -

GPTSH(MALLDTA)2012A1(1000PR1201GG00195633)From Mamelodi East Taxi Rank (Mahube) turn left into Tsamaya Drive proceed at Balebogeng turn right into Cross Street proceed turn left into Ledwaba street proceed turn left into Sibande street proceed turn left into Tsomo Street proceed at the Traffic Circle turn left into Shabangu Street proceed at Maseko temporary allocated Taxi Rank load and turn right into Pitje Street proceed at Traffic Circle turn left into Sekhukhune Street proceed at Traffic Circle turn right into Kubone Street proceed at Traffic Circle turn left into Maphalla Street proceed at Traffic Circle load and turn left into Denneboom Drive proceed turn right at Stormvoel Road proceed turn right Jan Cotzee Street proceed at Spar Shopping Centre offload proceed at Baviaan Road turn right proceed turn left into Zambezi Drive using our original Road to Akasia and back.

- 7.1.1.4. DENNEBOOM/MAMELODI EAST TAXI RANK (Origin), DENNEBOOM/MAMELODI MAIN TAXI RANK (Destination) -GPTSH(MALLDTA)2115(1001QA1001P900195634)Dennboom into Tsamaya road and turn left and proceed into Stormvoel road proceed and pass Eersterus load and offload and proceed straight to East Lynn load and offload and proceed into Traffic Circle turn right into Fry Street proceed and turn left into Benswart Street proceed into Cordonia street offload and load proceed into Waverley Mall load and offload turn left into Heritzog proceed into Frates road and turn left load and offload proceed into Benswart Street turn right load and offload proceed into D. F. Malan Drive proceed into Mayville mall load and offload using Van Rensberg road turn right Mansfield Ave proceed into Fred Nicholson Street load and offload proceed pass Eugen Marais Hospital load and offload proceed cross Voortrekker road load and offload turn right into Hendrick Verwoed Drive proceed and turn left into Benswart road load and offload proceed and turn left into Stormvoel road load and offload proceed pass EastLynn load and offload pass Eersterus load and offload proceed into Tree Into Denneboom.
- 7.1.1.5. Eerste Fabrieke (Eerste Fabrieke Station) (Origin), NELLMAPIUS MAIN TAXI RANK (Destination) -GPTSH(MALLDTA)2116(1000PP1001Q900195635)EERSTE FABRIEKE TAXI RANK TO LUSAKA VIA NELLMAPUIS From Eerste Fabrieke Taxi rank proceed turn left into Alwyn Street load and offload proceed into Traffic circle load and offload turn left into Hanstrydom road load and offload proceed turn right into Hatherley road load and offload proceed into Hatherley Cemetry and surrounding sections (Areas) load and offload turn and return back to Hanstrydom turn right proceed load and offload proceed turn right into Mohwelere Street load and offload proceed turn right to Hanstrydom proceed load and offload into Mahube Valley Maxcity proceed to StoffelPark load and offload return using the same route to Eerste Fabrieke Station.
- 7.1.1.6. DENNEBOOM STATION MAIN TAXI RANK (Origin), CENTURION CBD MAIN TAXI RANK (Destination) -GPTSH(MALLDTA)2117(1001MY1001U900195637)From DenneboomTaxi rank turn left into Tsamaya Road proceed at Masakhane Bridge ¡V turn left into Watloo road proceed and join Watermeyer road, turn right into N4 highway proceed and turn left into N1 Johannesburg highway ¡V proceed until John Vorster Drive offramp ¡V proceed until Lenchen Avenue North ¡V turn right and turn left into Centurion Taxi Rank and return (Back to Denneboom) turn into South street and turn left into Hendrick Verwoed (R25)street change into John Vorster drive Witbank and proceed / turn left into Watermeyer road ¡V change into Watloo road and turn left into Zasm road into Denneboom Taxi Rank. fæ ALTENATIVE ROAD FROM DENNEBOOM TO CENTURION TAXI RANK

From Denneboom Taxi rank turn left to Tsamaya road, proceed straight to Sternvoort Road ¡V turn left into Petrolium road, proceed, turn right to Watloo Road, turn left into Pretoria Road proceed and turn right into Hans Strydjom road ¡V proceed straight and join Delmas road join Littleton road ¡V turn right into Centurion Taxi rank ¡V offload and load turn right into Botha street, again go back to Denneboom Taxi Rank in Mamelodi using the same route.

Turn left into Botha Ave, proceed turn right into M10, left into Sunderland Ridge, proceed to M10 Garsfontein, proceed pass R21, proceed pass M29 proceed pass M57, proceed pass M50 Delmas Road, proceed pass M33 into Lynwood Ridge, proceed pass M30 into Menlyn proceed pass Gildah Street proceed pass S. T. Barnard Road proceed pass M11 Atterbury Road proceed pass M6 Onbekend Road, proceed pass Silverlake, proceed to Circle pass over N4 Witbank Highway turn into Pretoria Road, proceed turn left into Simon Vermoeten Road ¡V proceed into Watlooo Road and turn

into right into Tsamaya Road into Denneboom Taxi Rank.

- 7.1.1.7. MAMELODI DENNEBOOM TAXI RANK (Origin), Akasia (Northern Pretoria) (Destination) -GPTSH(MALLDTA)2012(1001KB1201GG00170129)MAMELODI TO WONDERPARK FROM MAMELODI EAST TAXI RANK(MAHUBE) TURN RIGHT INTO HANS STRYDJOM, TURN LEFT INTO BAVIAANSPOORT WEG, PROCEED INTO ZAMBESI DRIVE, PROCEED PASS KOLONADE SHOPPING COMPLEX OFFLOADING, PROCEED PASS SINOVILLE. OFFLOAD AND PROCEED PASS WONDERBOOM STATION, OFFLOAD AND TURN LEFT INTO GERITZ MARITZ STREET, PROCEED AND TURN LEFT INTO BRITS ROAD, PROCEED AND TURN RIGHT INTO WONDERPARK SHOPPING CENTRE. OFFLOAD AND LOAD, RETURN BACK TO MAMELODI EAST (MAHUBE) TAXI RANK USING THE SAME ROUTE.
- 7.1.1.8. DENNEBOOM STATION MAIN TAXI RANK (Origin), Monsterloos (Greater Groblersdal Rural) (Destination) -GPTSH(MALLDTA)2011(1001MY520B5S10170127)FROM DENNEBOOM TAXI RANK VIA TSAMAYA ROAD, TURN LEFT AT HANS STRYDJOM ROAD, PROCEED AND JOIN R573 ROAD, TURN RIGHT AT MOLOTO ROAD, PROCEED STRAIGHT PAST KWAMHLANGA, TURN RIGHT AT MOTETI ROAD PAST PHILADELPHIA HOSPITAL. TURN LEFT AT R25 ROAD, PROCEED RIGHT AT R33 ROAD AND PROCEED PAST GROBLERSOAL THROUGH JAN VAN RIEBECK STREET, TURN LEFT AT MOTETEMA ROAD, PROCEED PAST MOTETEMA, PROCEED PAST TAFELKOP, TURN RIGHT AT R759 ROAD PROCEED AND GET INTO MONSERLUS TAXI RANK, OFFLOAD AND LOAD RETURN BACK TO DENNEBOOM TAXI RANK USING THE SAME ROUTE.
- 7.1.1.9. DENNEBOOM STATION MAIN TAXI RANK (Origin), BELLE OMBRE MAIN TAXI RANK (Destination) -GPTSH(MALLDTA)2001.A1(1001MY1001R900056746)FROM DENNEBOOM STATION MAIN TAXI RANK, LOAD, TURN LEFT INTO TSAMAYA ROAD, PROCEED INTO STORMVOEL ROAD, PROCEED TO WATLOO STATION, OFFLOAD AND LOAD, PROCEED TO EERSTERUS STATION, OFFLOAD AND LOAD, PROCEED TO EASTLY SHOPPING CENTER, OFFLOAD AND LOAD, PROCEED AND TURN LEFT INTO C.R SWART AVENUE, PROCEED INTO MICHEAL BRINK STREET, PROCEED TO VILLERIA, DROP OFF AN DLOAD, PROCEED TO GEZINA, DROP OFF AND LOAD, PROCEED AND TURN LEFT INTO HF VERWOERD 9TH AVENUE, DROP OFF AND LOAD, TURN RIGHT INTO DOCTOR SAVAGE ROAD, PROCEED TO HF VERWOERD HOSPITAL, DROP OFF AND LOAD, PROCEED AND TURN RIGHT INTO BLOED STREET, PROCEED TO PRINSLOO TAXI RANK, OFFLOA, PROCEED AND TURN RIGHT INTO JERUSALEM STREET, PROCEED AND TURN RIGHT INTO BOOM STREET, OFFLOAD, PROCEED TO MARABASTAD/BELLE OMBRE MAIN TAXI RANK, OFFLOAD AND LOAD,

#### **RETURN ROUTE:**

FROM MARABASTAD/BELLE OMBRE MAIN TAXI RANK, LOAD, TURN LEFT INTO BOOM STREET, TURN LEFT INTO VOORTEKKER ROAD, PROCEED AND TURN RIGHT INTO FREDERIKA STREET, OFFLOAD AND LOAD, TURN RIGHT INTO FRATES STRET, PROCEED AND TURN LEFT INTO MICHAEL BRINK STREET, OFFLOAD AND LOAD,...CONTINUE USING SAME ROUTE AS TAKEN WHEN COMING TO BELLE OMBRE, ALL THE WAY BACK TO DENNEBOOM STATIO MAIN TAXI RANK.

7.1.1.1 DENNEBOOM STATION MAIN TAXI RANK (Origin), Pretorius & Van Der Waldt (Pretorius & Van Der Waldt) (Destination) - GPTSH(MALLDTA)2002(1001MY1000L800056748)FROM DENNEBOOM STATION MAIN TAXI RANK, LOAD, TURN LEFT INTO MASAKHANE ROAD, PROCEED STRAIGHT INTO WATLOO ROAD, TURN RIGHT INTO PRETORIA STREET, PROCEED TO SILVERTON, OFFLOAD AND LOAD, PROCEED STRAIGHT INTO CHURCH STREET, OFFLOAD AND LOAD, PROCEED AND TURN RIGHT INTO VAN DER WALT STREET, OFFLOAD AND LOAD.

#### RETURN ROUTE:

FROM PRETORIA VAN DER WALT STREET INFORMAL TAXI, LOAD, TURN RIGHT INTO BOOM STREET, TURN RIGHT INTO PRINSLOO STREET, PROCEED AND TURN LEFT INTO CHURCH STREET,...PROCEED USING THE SAME ROUTE BACK TO DENNEBOOM STATION MAIN TAXI RANK.

7.1.1.1 DENNEBOOM STATION MAIN TAXI RANK (Origin), MAMELODI DENNEBOOM TAXI RANK (Destination) -GPTSH(MALLDTA)2003(1001MY1001KB00056749)FROM DENNEBOOM TAXI RANK LOAD AND PROCEED AND TURN RIGHT INTO TSAMAYA, PROCEED AND TURN RIGHT INTO BUFFERZONE SECTION, OFFLOAD AND LOAD, PROCEED TO IKAGENG SECTION, OFFLOAD AND LOAD, PROCEED TO EXTENTION 6, OFFLOAD AND LOAD ALL THE WAY, PROCEED TO EXTENTION 5, OFFLOAD AND LOAD.

RETURN ROUTE, FROM EXTENTION 5 TO DENNEBOOOM, FROM EXTENTION FIVE LOAD, RETURN USING THE SAME ROUTE, LOADING AND OFFLOADNG ALL THE WAY.

7.1.1.1 DENNEBOOM STATION MAIN TAXI RANK (Origin), MAMELODI DENNEBOOM TAXI RANK (Destination) -GPTSH(MALLDTA)2004(1001MY1001KB00056750)FROM DENNEBOOM TAXI RANK , LOAD AND TURN RIGHT INTO TSAMAYA ROAD , OFFLOAD AND LOAD , PROCEED TO MAHUBE VALLEY , TURN RIGHT INTO BOKAMOSO ROAD , OFFLOAD AND LOAD , PROCEED AND TURN RIGHT INTO HECTOR PETERSON STREET , OFFLOAD AND LOAD , PROCEED AND TURN LEFT INTO TSAMAYA ROAD , OFFLOADN AND LOAD ALONG THE WAY ,AND

TURN LEFT INTO DENNEBOOM TAXI RANK, OFFLOAD AND LOAD.

RETURN USING SAME ROUTE

- 7.1.1.1 DENNEBOOM STATION MAIN TAXI RANK (Origin), MAMELODI DENNEBOOM TAXI RANK (Destination) -GPTSH(MALLDTA)2005(1001MY1001KB00056751)FROM DENNEBOOM TAXI RANK TURN RIGHT INTO TSAMAYA ROAD, PROCEED AND TURN RIGHT INTO SHILOVANE STREET, PROCEED AND TURN LEFT INTO HANS STRYDOM STREET, PROCEED AND TURN RIGHT INTO HECTOR PETERSON, PROCEED AND PASS PHASE 5 SECTION, PROCEED TO SECTION 11, OFFLOAD AND LOAD, PROCEED TO SECTION EXTENTION 22, OFFLOAD AND LOAD AFTER TRAFFIC CIRCLE MAKE A U-TURN INTO HECTOR PETERSON AND RETURN USING THE SAME ROUTE.
- 7.1.1.1 DENNEBOOM STATION MAIN TAXI RANK (Origin), MACHIDING MAIN TAXI RANK\* (Destination) -GPTSH(MALLDTA)2006.INP(1001MY10021Q00056755)FROM DENNEBOOM STATION MAIN TAXI RANK, LOAD, TURN RIGHT INTO TSAMAYA ROAD, TURN LEFT INTO HANS STRYDOM ROAD, PROCEED STRAIGHT INTO R573, PROCEED AND TURN RIGHT INTO MOLOTO ROAD, PROCEED AND PASS KWA MHLANGA, PROCEED AND TURN RIGHT INTO DENILTON TAXI RANK, OFFLOAD ONLY, PROCEED AND TURN RIGHT INTO MOLOTO ROAD, PROCEED AND TURN LEFT INTO MACHIDING ROAD, PROCEED AND TURN RIGHT INTO MOLOTO ROAD, RIGHT INTO DENILTON TAXI RANK, OFFLOAD ONLY, PROCEED AND TURN RIGHT INTO MACHIDING MAIN TAXI RANK, OFFLOAD AND LOAD.

RETURN BACK USING SAME ROUTE:

7.1.1.1 DENNEBOOM STATION MAIN TAXI RANK (Origin), KWANDEBELE – KWA MHLANGA MAIN TAXI RANK\* (Destination) - GPTSH(MALLDTA)2007.INP(1001MY10021R00056758)FROM DENNEBOOM STATION MAIN TAXI RANK, LOAD, TURN RIGHT INTO TSAMAYA ROAD, PROCEED AND TURN LEFT INTO HANS STRYDOM ROAD, PROCEED STRAIGHT R573, PROCEED AND TURN RIGHT INTO MOLOTO ROAD, PROCEED AND TURN LEFT INTO KWA MHLANGA TAXI RANK, OFFLOAD AND LOAD.

RETURN BACK USING SAME ROUTE.

7.1.1.1 DENNEBOOM STATION MAIN TAXI RANK (Origin), FALBANK MAIN TAXI RANK\* (Destination) -GPTSH(MALLDTA)2008.INP(1001MY10021S00056759)FROM DENNEBOOM STATION MAIN TAXI RANK, LOAD, TURN RIGHT INTO TSAMAYA ROAD, PROCEED AND TURN LEFT INTO HANS STRYDOM STREET, PROCEED STRAIGHT INTO R573, PROCEED AND TURN RIGHT INTO MOLOTO ROAD, PROCEED TO MOLOTO VILLAGE, OFFLOAD, PROCEED AND TURN INTO R568, PROCEED AND TURN LEFT INTO VALBANK ROAD, PROCEED AND TURN RIGHT INTO VALBANK MAIN TAXI RANK. OFFLOAD AND LOAD.

RETURN BACK USING SAME ROUTE

7.1.1.1 DENNEBOOM STATION MAIN TAXI RANK (Origin), BRONKHORSPRUIT MAIN TAXI RANK (Destination) -GPTSH(MALLDTA)2010.INP(1001MY10020800056761)FROM DENNEBOOM STATION MAIN TAXI RANK, LOAD, TURN LEFT INTO MASAKHANE ROAD, PROCEED STRAIGHT INTO WATLOO ROAD, TURN LEFT INTO CHURCH STREET, PROCEED SILVERTON, PROCEED INTO PRETORIA STREET, LOAD, PROCEED AND TURN LEFT INTO KRUGER STREET, PROCEED AND TURN RIGHT INTO BRONKHOSPRUIT MAIN TAXI RANK, OFFLAOD AND LOAD,

RETURN USING THE SAME ROUTE.

7.1.1.1 DENNEBOOM STATION MAIN TAXI RANK (Origin), BELLE OMBRE MAIN TAXI RANK (Destination) -GPTSH(MALLDTA)2001(1001MY1001R900056743)FROM DENNEBOOM STATION MAIN TAXI RANK, LOAD, TURN LEFT INTO TSAMAYA ROAD, PROCEED INTO STORMVOEL ROAD, PROCEED TO WATLOO STATION, OFFLOAD AND LOAD, PROCEED TO EERSTERUS STATION, OFFLOAD AND LOAD, PROCEED TO EASTLY SHOPPING CENTER, OFFLOAD AND LOAD, PROCEED AND TURN LEFT INTO C.R SWART AVENUE, PROCEED TO KILNER PARK SHOPPING CENTER, OFFLOAD AND LOAD, PROCEED AND TURN RIGHT INTO SOUTPANSBERG ROAD, OFFLOAD AND LOAD, PROCEED TO QUEENSWOOD SHOPPING CENTER, OFFLOAD AND LOAD, PROCEED TO RIETEN DALE OLD AGE HOSPITAL, OFFLOAD AND LOAD, PROCEED STRAIGHT INTO DOCTOR SAVAGE ROAD, TURN RIGHT INTO BLOED STREET, PROCEED TO BLOED STREET TAXI RANK, OFFLOAD, PROCEED AND TURN RIGHT INTO JERUSALEM STREET, OFFLOAD, TURN RIGHT INTO BOOM STREET, OFFLOAD, PROCEED TO MARABASTAD/BELLE OMBRE MAIN TAXI RANK, OFFLOAD AND LOAD, RETURN BACK USING THE SAME ROUTE.

- 1) AOGPGP0129024 2) VUSIMUZI SIWELA 8006166629088
- 8
- 4) not available New OL

3) 1124 BLOCK TT, SOSHANGUVE, TSHWANE, 0152 Soshanguve Taxi Owners Association

6)

- 5) 1 x 15 (Seating)
- Gazette Number: GPGTSHW954 (31 Jan 2020)

- 7.1.) Proposed List of Routes
- 7.1.1.) Minibus taxi-type service
- 7.1.1.1. SOSHANGUVE RIETGAT MAIN TAXI RANK (Origin), GA-RANKUWA GEORGE MUKHARI HOSPITAL TAXI RANK (Destination) - GPTSHSOTOA3603(1000MW1000MP00051941)FROM SOSHANGUVE TRANSFER TAXI RANK, LOAD, PROCEED INTO COMMISSIONER STREET, PASS BUITEKANT STREET, PROCEED AND TURN LEFT AT WALTER'S GARAGE, LOAD AND OFFLOAD ALL THE WAY, TURN LEFT INTO LOVEDAY STREET, TURN RIGHT IN BETWEEN BLOCK C AND UX, PROCEED AND TURN LEFT INTO LUCAS MANGOPE HIGHWAY, PROCEED STRAIGHT INTO ZONE 16, PROCEED AND TURN LEFT INTO ZONE 1, TURN LEFT INTO GA-RANKUWA GEORGE MUKHARI HOSPITAL TAXI RANK, OFFLOAD AND LOAD.

RETURN BACK USING THE SAME ROUTE......UP UNTIL SOSHANGUVE TRANSFER TEMPORARY TAXI RANK.

7.1.1.2. SOSHANGUVE RIETGAT MAIN TAXI RANK (Origin), GA-RANKUWA GEORGE MUKHARI HOSPITAL TAXI RANK (Destination) - GPTSHSOTOA3604(1000MW1000MP00051942)FROM SOSHANGUVE TRANSFER TAXI RANK, LOAD, TURN RIGHT INTO BUITEKANT STREET, TURN RIGHT INTO RUTH FIRST STREET, LEFT INTO M17, PROCEED STRAIGHT BETWEEN BLOCK TT AND EXT 1, PASS M20, PROCEED STRAIGHT BETWEEN EXT 8 AND 11, AND FUTURE EXT 15, OFFLOAD AND LOAD ALL THE WAY, TURN RIGHT INTO GA-RANKUWA/ GEORGE MUKHARI HOSPITAL TAXI RANK, OFFLOAD AND LOAD.

RETURN BACK THE SAME ROUTE ... UP UNTIL SOSHANGUVE RIETGAT MAIN TAXI RANK.

7.1.1.3. SOSHANGUVE RIETGAT MAIN TAXI RANK (Origin), PRETORIA BLOED STREET MAIN TAXI RANK (Destination) -GPTSHSOTOA3601(1000MW1001FJ00051943)FROM SOSHANGUVE RIETGART MAIN TAXI RANK, LOAD, TURN RIGHT INTO BUITEKANT STREET, PROCEED AND TURN LEFT INTO COMMISSIONER STREET, LOAD, PROCEED INTO R80, PROCEED AND WONDERPARK SHOPPING COMPLEX, PROCEED AND TURN RIGHT INTO D.F MALAN ROAD, LOAD AND OFFLOD, TURN LEFT INTO BOOM STREET, LOAD AND OFFLOAD, PROCEED AND TURN RIGHT INTO SCHUBBART STREET, LOAD AND OFFLOAD, TURN LEFT INTO VERMUELEN STREET, OFFLOAD AND LOAD, TURN LEFT INTO DU TOIT STREET, OFFLOAD AND LOAD, TURN RIGHT INTO BLOED STREET MAIN TAXI RANK. DROP OFF AND LOAD.

## **RETURN ROUTE**

FROM PRETORIA BLOED STREET MAIN TAXI RANK, LOAD, TURN RIGHT INTO BLOED STREET, RIGHT INTO D.F. MALAN, PROCEED ON THE SAME ROUTE AS TAKEN ON FORWARD JOURNEY.

7.1.1.4. SOSHANGUVE RIETGAT MAIN TAXI RANK (Origin), PRETORIA BLOED STREET MAIN TAXI RANK (Destination) -GPTSHSOTOA3601A4(1000MW1001MX00051945)FROM SOSHANGUVE REIGART MAIN TAXI RANK, LOAD, TURN LEFT INTO BUITEKANT STREET, PROCEED TO BLOCK BB, OFF LOAD AND LOAD, PROCEED TO BLOCK FF, LOAD AND OFF LOAD, PROCEED TO BLOCK NN, OFFLOAD AND LOAD, PROCEED TO BLOCK GG AND LL, OFFLOAD AND LOAD, PROCEED AND PASS MANGOPE HIGHWAY, PROCEED TO BLOCK JJ AND HH, LOAD AND OFFLOAD, PROCEED STRAIGHT BETWEEN APLA AND BLOCK HH, OFFLOAD AND LOAD, PROCEED STRAIGHT ALONGSIDE BLOCK HH AND ACA JOE, OFFLOAD AND LOAD, PROCEED TO KOPANONG POLICE STATION, OFFLOAD AND LOAD, PROCEED STRAIGHT ALONG BLOCK GG, OFFLOAD AND LOAD, PROCEED ALONG BLOCK FF, OFFLOAD AND LOAD, PROCEED ALONG BLOCK BB AND BLOCK DD, OFFLOAD AND LOAD, PROCEED STRAIGHT BETWEEN BLOCK AA AND CC, OFFLOAD AND LOAD, PROCEED TO BLOCK G AND F, OFFLOAD AND LOAD, PROCEED BETWEEN BLOCK F ND H, OFFLOAD AND LOAD, TURN LEFT INTO TOTAL GARAGE, OFF LOAD AND LOAD, TURN LEFT INTO COMMISSIONER STREET, OFFLOAD AND LOAD, PROCEED TO TRANSFER TAXI RANK , OFFLOAD AND LOAD, TURN RIGHT INTO R80, PROCEED AND PASS WONDERPARK SHOPPING COMPLEX, PROCEED AND TURN RIGHT INTO D.F MALAN ROAD, LOAD AND OFFLOD, TURN LEFT INTO BOOM STREET, LOAD AND OFFLOAD, PROCEED AND TURN RIGHT INTO SCHUBBART STREET, LOAD AND OFFLOAD, TURN LEFT INTO VERMUELEN STREET, OFFLOAD AND LOAD, PROCEED STRAIGHT AND TURN LEFT INTO BEATRICE STREET, OFFLOAD AND LOAD, TURN LEFT INTO SOUTSPANBERG ROAD, OFFLOAD AND LOAD, PROCEED INTO DR SALVAGE ROAD, TURN RIGHT INTO BLOED STREET, PROCEED AND TURN RIGHT INTO PRETORIA BLOED STREET MAIN TAXI RANK OFF LOAD AND LOAD.

## RETURN ROUTE:

FROM PRETORIA BLOED STREETMAIN TAXI RANK, LOAD, TURN RIGHT INTO BLOED STREET, PROCEED AND TURN RIGHT INTO DF MALAN DRIVE, PROCEED ON SAME ROUTE AS TAKEN WHEN COMING, UP TO RIETGAT TAXI RANK.

7.1.1.5. SOSHANGUVE RIETGAT MAIN TAXI RANK (Origin), PRETORIA BLOED STREET MAIN TAXI RANK (Destination) -GPTSHSOTOA3601A1(1000MW1001MX00051946)ALTERNATIVE ROUTE:A1

FROM MABOPANE STATION REITGART TAXI RANK, LOAD, TURN LEFT INTO BUITEKANT STREET, TURN RIGHT INTO MASHAMAITE FOURWAY STOP, PROCEED TO BLOCK BB AND FF, LOAD AND OFFLOAD, PROCEED TO BLOCK KK, LOAD AND OFFLOAD, TURN LEFT INTO SOUTPAN ROAD,LOAD AND OFFLOAD, PROCEED AND TURN RIGHT INTO SOSHANGUVE BLOCK T, LOAD AND OFFLOAD, PROCEED TO BLOCK V, LOAD AND OFFLOAD, TURN RIGHT INTO LUCAS MANGOPE HIGHWAY, TURN LEFT INTO BLOCK V AND BLOCK S, PROCEED STRAIGHT BETWEEN BLOCK X AND BLOCK R, LOAD AND OFFLOAD, PROCEED TO BLOCK Y AND BLOCK P, LOAD AND OFFLOAD, TURN RIGHT BETWEEN BLOCK X AND BLOCK R, LOAD AND OFFLOAD, PROCEED TO BLOCK Y AND BLOCK P, LOAD AND OFFLOAD, TURN RIGHT BETWEEN BLOCK MA AND BLOCK P, LOAD AND OFFLOAD, TURN LEFT INTO M35 (SOUTPAN ROAD), LOAD AND OFFLOAD, PROCEED AND TURN LEFT INTO R566, LOAD AND OFFLOAD, TURN RIGHT INTO LAVENDER STREET, LOAD AND OFFLOAD, TURN RIGHT INTO VOORTREKKER STREET, LOAD AND OFFLOAD, TURN RIGHT INTO DOCTOR SAVAGE ROAD, OFFLOAD AND LOAD, TURN RIGHT INTO PRETORIA BLOED STREET MAIN TAXI RANK. LOAD AND OFFLOAD.

#### RETURN ROUTE

FROM BLOED STREET MAIN TAXI RANK. LOAD, TURN RIGHT INTO BLOED STREET, TURN RIGHT INTO VAN DER WALT STREET, TURN RIGHT INTO BOOM STREET, TURN LEFT INTO DOCTOR SAVAGE STREET, CONTINUE ON SAME ROUTE AS TAKEN WHEN COMING LOADING AND OFFLOADING FROM THIS POINT.

7.1.1.6. SOSHANGUVE RIETGAT MAIN TAXI RANK (Origin), PRETORIA BLOED STREET MAIN TAXI RANK (Destination) -GPTSHSOTOA3601A3(1000MW1001MX00051947)ALTERNATIVE ROUTE: A3 FROM SOSHANGUVE RIETGAT MAIN TAXI RANK, LOAD, TURN RIGHT INTO BUITEKANT STREET, PROCEED AND PASS COMMISSIONER STREET, TURN RIGHT INTO RUTH FIRST STREET, OFFLOAD AND LOAD, TURN LEFT INTO M17, OFFLOAD AND LOAD, PROCEED AND TURN LEFT INTO M20, PROCEED TO BLOCK XX, LOAD AND OFFLOAD, AND TURN LEFT INTO R80, PROCEED AND TURN LEFT INTO BREMMER STREET, OFFLOAD ONLY, TURN LEFT INTO WILHELEM STREET, OFFLOAD ONLY, TURN LEFT INTO CLEREMONT STREET, OFFLOAD ONLY, TURN RIGHT INTO MOET STREET, OFFLOAD, TURN RIGHT INTO D.F MALAN STREET, OFFLOAD, TURN LEFT INTO BOOM STREET, OFFLOAD AND LOAD, PROCEED AND TURN RIGHT INTO BLOE STREET, PROCEED AND TURN RIGHT INTO BLOED STREET MAIN TAXI RANK, OFFLOAD AND LOAD.

#### **RETURN ROUTE:**

FORM PRETORIA BLOED STREET MAIN TAXI RANK, LOAD, TURN RIGHT INTO BLOED STREET, TURN RIGHT INTO D.F MALAN STREET,.....PROCEED ON THE SOME ROUTE AS TAKEN WHEN COMING, UP UNTIL SOSHANGUVE REITGAT MAIN TAXI RANK,

7.1.1.7. SOSHANGUVE RIETGAT MAIN TAXI RANK (Origin), PRETORIA BLOED STREET MAIN TAXI RANK (Destination) -GPTSHSOTOA3601A2(1000MW1001MX00051948)ALTERNATIVE ROUTE A2: FROM SOSHANGUVE RIETGAT MAIN TAXI RANK, LOAD, TURN RIGHT INTO BUITEKANT STREET, PROCEED AND PASS COMMISSIONER STREET, PROCEED ALONG SIDE BLOCK M, OFFLOAD AND LOAD, TURN RIGHT INTO RUTH FIRST, OFFLOAD AND LOAD, TURN LEFT INTO M17 CENTRAL HOUSE ROAD, OFF LOAD AND LOAD, PROCEEDAND TURN LEFT INTO M20 BETWEEN EXT.8 AND 3, PROCEED AND TURN RIGHT INTO M20, BETWEEN EXT.4,5, AND 9, PROCEED STRAIGHT INTO ROSSLYN, PASS R566 INTO DOREEN STREET, OFFLOAD AND LOAD, TURN LEFT INTO FIRST ROAD, TURN RIGHT INTO HENDRICH STREET, PROCEED AND ENTER WONERPARK SHOPPING COMPLEX, OFFLOAD AND LOAD, TURN LEFT INTO HENDRICH STREET, PROCEED AND TURN LEFT INTO R513, PROCEED STRAIGHT INTO PRETORIA NORTH, OFFLOAD AND LOAD, TURN LEFT DAN DE WIT NEL, OFFLOAD AND LOAD, TURN RIGHT INTO GERT MARITZ STREET, LOAD AND OFFLOAD, TURN LEFT INTO EMILY HOPHOUSE STREET, TURN RIGHT PRETORIA NORTH SHOPRITE CHECKERS TEMPORARY ALLOCATED TAXI RANK, OFFLOAD AND LOAD, TURN LEFT INTO FERT MARITZ STREET, TURN RIGHT INTO KOOS DE LA REY STREET, OFFLOAD AND LOAD, TURN LEFT INTO RACHEL DE BEER, PROCEED STRAIGHT INTO WONDERBOOM INFORMAL TAXI RANK, DROP OFF AND LOAD, PROCEED INTO PAUL KRUGER STREET. TURN LEFT INTO BOOM STREET, OFFLOAD ONLY, TURN RIGHT INTO ADRIES STREET, OFFLOAD ONLY, LEFT INTO VERMUELEN, OFFFLOAD ONLY, TURN LEFT INTO VAN DER WALT STREET, OFFLOAD ONLY, TURN RIGHT INTO BOOM STREET, OFFLOAD ONLY, TURN RIGHT INTO BLOED STREET, PROCEED AND TURN RIGHT INTO BLOED STREET TAXI RANK, OFFLOAD AND LOAD,


RETURN ROUTE: FROM BLOED STREET MAIN TAXI RANK, LOAD, TURN RIGHT INTO BLOED STREET, TURN RIGHT INTO PAUL KRUGER STREET, PROCEED ON SAME ROUTE AS TAKEN WHEN COMING, UP UNTIL SOSHANGUVE REITGAT MAIN TAXI RANK.

7.1.1.8. SOSHANGUVE TRANSFER TEMPORARY TAXI RANK (Origin), WINTERVELD CHECKERS SHOPPING CENTRE (Destination) - GPTSHSOTOA3602(1001OM12056F00052053)FROM SOSHANGUVE TRANSFER TEMPORARY TAXI RANK, LOAD, PROCEED STRAIGHT INTO COMMISSIONER STREET, OFFLOAD AND LOAD, PROCEED TO WALTER, OFFLOAD AND LOAD, PROCEED ALONG BLOCK E AND LEWATE POLICE STATION, OFFLOAD AND LOAD, PROCEED TO MAGATOE, OFFLOAD AND LOAD, PROCEED INTO CHECKERS SHOPPING CENTRE, OFFLOAD AND LOAD.

RETURN BACK USING THE SAME ROUTE.

# **CONTINUES ON PAGE 258 - PART 3**

This gazette is also available free online at www.gpwonline.co.za



7.1.1.9. SOSHANGUVE RIETGAT MAIN TAXI RANK (Origin), WONDERPARK SHOPPING COMPLEX TAXI RANK (Destination) - GPTSH(SOTOA)3607.A1(10010K1001UM00055570)FROM SOSHANGUVE RIETGAT MAIN TAXI RANK, LOAD, TURN RIGHT INTO BUITEKANT STREET, PROCEED AND PASS COMMISSIONER STREET, PROCEED ALONG SIDE BLOCK M, OFFLOAD AND LOAD, PROCEED STAIGHT BETWENN BLOCK UU AND WW, OFFLOAD AND LOAD. TURN LEFT INTO M20, TURN RIGHT INTO BLOCK XX, PROCEED INTO BLOCK XX INFORMAL TAXI RANK, LOAD AND OFFLOAD, PROCEED AND TURN LEFT INTO M20, TURN LEFT INTO M20 BETWEEN EXT.4,5, AND 9, PROCEED STRAIGHT INTO TURN RIGHT INTO PIET PRETORIUS STREET, TURN RIGHT INTO ROSSLYN TAXI RANK, LOAD AND OFFLOAD, PROCEED AND TURN RIGHT INTO PIET PRETORIUS STREET, TURN LEFT INTO R566, TURN RIGHT INTO DOREEN STREET, OFFLOAD AND LOAD, TURN LEFT INTO FIRST ROAD, TURN RIGHT INTO HENDRICH STREET, PROCEED AND ENTER WONERPARK SHOPPING COMPLEX INFORMAL TAXI RANK. OFFLOAD AND LOAD.

RETURN USING SAME ROUTE

7.1.1.1 SOSHANGUVE RIETGAT MAIN TAXI RANK (Origin), ALL LOCAL OPERATIONS (Destination) -GPTSH(SOTOA)3608(1001OK1001UN00055571)FROM ALL SECTIONS OF SOSHNGUVE i.e. BLOCKS AA, BB, CC, DD, FF, GG, HH, JJ, KK, MM, NN, SS, TT, XX, UU, YY, WW, F, G, L, M, N, P, R, S, T, U, V, W, X, Y AND EXTENSIONS 1 – 13 AND ALL FUTURE EXTENSIONS AND RETURN.

1) AOGPGP012902 1	25 2) VUSIMUZI SIWELA 8006166629088	<ol> <li>1124 BLOCK TT, SOSHANGUVE, TSHWANE, 0152 Soshanguve Taxi Owners Association</li> </ol>
<ol> <li>4) not available</li> <li>6)</li> </ol>	New OL	5) 1 x 15 (Seating) Gazette Number: GPGTSHW954 (31 Jan 2020)
0)		

7.1.) Proposed List of Routes

7.1.1.) Minibus taxi-type service

- 7.1.1.1. SOSHANGUVE RIETGAT MAIN TAXI RANK (Origin), ALL LOCAL OPERATIONS (Destination) -GPTSH(SOTOA)3608(1001OK1001UN00055571)FROM ALL SECTIONS OF SOSHNGUVE i.e. BLOCKS AA, BB, CC, DD, FF, GG, HH, JJ, KK, MM, NN, SS, TT, XX, UU, YY, WW, F, G, L, M, N, P, R, S, T, U, V, W, X, Y AND EXTENSIONS 1 – 13 AND ALL FUTURE EXTENSIONS AND RETURN.
- 7.1.1.2. SOSHANGUVE RIETGAT MAIN TAXI RANK (Origin), GA-RANKUWA GEORGE MUKHARI HOSPITAL TAXI RANK (Destination) - GPTSHSOTOA3604(1000MW1000MP00051942)FROM SOSHANGUVE TRANSFER TAXI RANK, LOAD, TURN RIGHT INTO BUITEKANT STREET,TURN RIGHT INTO RUTH FIRST STREET, LEFT INTO M17, PROCEED STRAIGHT BETWEEN BLOCK TT AND EXT 1, PASS M20, PROCEED STRAIGHT BETWEEN EXT 8 AND 11, AND FUTURE EXT 15, OFFLOAD AND LOAD ALL THE WAY, TURN RIGHT INTO GA-RANKUWA/ GEORGE MUKHARI HOSPITAL TAXI RANK, OFFLOAD AND LOAD.

RETURN BACK THE SAME ROUTE ... UP UNTIL SOSHANGUVE RIETGAT MAIN TAXI RANK.

7.1.1.3. SOSHANGUVE RIETGAT MAIN TAXI RANK (Origin), PRETORIA BLOED STREET MAIN TAXI RANK (Destination) -GPTSHSOTOA3601(1000MW1001FJ00051943)FROM SOSHANGUVE RIETGART MAIN TAXI RANK, LOAD, TURN RIGHT INTO BUITEKANT STREET, PROCEED AND TURN LEFT INTO COMMISSIONER STREET, LOAD, PROCEED INTO R80, PROCEED AND WONDERPARK SHOPPING COMPLEX, PROCEED AND TURN RIGHT INTO D.F MALAN ROAD, LOAD AND OFFLOD, TURN LEFT INTO BOOM STREET, LOAD AND OFFLOAD, PROCEED AND TURN RIGHT INTO SCHUBBART STREET, LOAD AND OFFLOAD, TURN LEFT INTO VERMUELEN STREET, OFFLOAD AND LOAD, TURN LEFT INTO DU TOIT STREET, OFFLOAD AND LOAD, TURN RIGHT INTO BLOED STREET MAIN TAXI RANK. DROP OFF AND LOAD.

RETURN ROUTE FROM PRETORIA BLOED STREET MAIN TAXI RANK, LOAD, TURN RIGHT INTO BLOED STREET, RIGHT INTO D.F MALAN, PROCEED ON THE SAME ROUTE AS TAKEN ON FORWARD JOURNEY.

7.1.1.4. SOSHANGUVE RIETGAT MAIN TAXI RANK (Origin), PRETORIA BLOED STREET MAIN TAXI RANK (Destination) -GPTSHSOTOA3601A4(1000MW1001MX00051945)FROM SOSHANGUVE REIGART MAIN TAXI RANK, LOAD, TURN LEFT INTO BUITEKANT STREET,PROCEED TO BLOCK BB, OFF LOAD AND LOAD, PROCEED TO BLOCK FF,LOAD AND OFF LOAD, PROCEED TO BLOCK NN, OFFLOAD AND LOAD, PROCEED TO BLOCK GG AND LL, OFFLOAD AND LOAD, PROCEED AND PASS MANGOPE HIGHWAY, PROCEED TO BLOCK JJ AND HH, LOAD AND OFFLOAD, PROCEED STRAIGHT BETWEEN APLA AND BLOCK HH,OFFLOAD AND LOAD, PROCEED STRAIGHT ALONGSIDE BLOCK HH AND ACA JOE, OFFLOAD AND LOAD, PROCEED TO KOPANONG POLICE STATION, OFFLOAD AND LOAD, PROCEED STRAIGHT ALONG BLOCK GG, OFFLOAD AND LOAD, PROCEED ALONG BLOCK FF, OFFLOAD AND LOAD, PROCEED ALONG BLOCK BB AND BLOCK DD, OFFLOAD AND LOAD, PROCEED STRAIGHT BETWEEN BLOCK AA AND CC, OFFLOAD AND LOAD, PROCEED TO BLOCK G AND F, OFFLOAD AND LOAD,

PROCEED BETWEEN BLOCK F ND H, OFFLOAD AND LOAD, TURN LEFT INTO TOTAL GARAGE, OFF LOAD AND LOAD, TURN LEFT INTO COMMISSIONER STREET, OFFLOAD AND LOAD, PROCEED TO TRANSFER TAXI RANK, OFFLOAD AND LOAD, TURN RIGHT INTO R80, PROCEED AND PASS WONDERPARK SHOPPING COMPLEX, PROCEED AND TURN RIGHT INTO D.F MALAN ROAD, LOAD AND OFFLOD, TURN LEFT INTO BOOM STREET, LOAD AND OFFLOAD, PROCEED AND TURN RIGHT INTO SCHUBBART STREET, LOAD AND OFFLOAD, TURN LEFT INTO BEATRICE STREET, OFFLOAD AND LOAD, TURN LEFT INTO BEATRICE STREET, OFFLOAD AND LOAD, TURN LEFT INTO SOUTSPANBERG ROAD, OFFLOAD AND LOAD, PROCEED INTO DR SALVAGE ROAD,TURN RIGHT INTO BLOED STREET, PROCEED AND TURN RIGHT INTO PRETORIA BLOED STREET MAIN TAXI RANK OFF LOAD AND LOAD.

#### RETURN ROUTE:

FROM PRETORIA BLOED STREETMAIN TAXI RANK, LOAD, TURN RIGHT INTO BLOED STREET, PROCEED AND TURN RIGHT INTO DF MALAN DRIVE, PROCEED ON SAME ROUTE AS TAKEN WHEN COMING, UP TO RIETGAT TAXI RANK.

7.1.1.5. SOSHANGUVE RIETGAT MAIN TAXI RANK (Origin), PRETORIA BLOED STREET MAIN TAXI RANK (Destination) -GPTSHSOTOA3601A1(1000MW1001MX00051946)ALTERNATIVE ROUTE:A1 FROM MABOPANE STATION REITGART TAXI RANK, LOAD, TURN LEFT INTO BUITEKANT STREET, TURN RIGHT INTO MASHAMAITE FOURWAY STOP, PROCEED TO BLOCK BB AND FF, LOAD AND OFFLOAD, PROCEED TO BLOCK KK, LOAD AND OFFLOAD, TURN LEFT INTO SOUTPAN ROAD,LOAD AND OFFLOAD, PROCEED AND TURN RIGHT INTO SOSHANGUVE BLOCK T, LOAD AND OFFLOAD, PROCEED TO BLOCK V, LOAD AND OFFLOAD, TURN RIGHT INTO LUCAS MANGOPE HIGHWAY, TURN LEFT INTO BLOCK W AND BLOCK S, PROCEED STRAIGHT BETWEEN BLOCK X AND BLOCK R, LOAD AND OFFLOAD, PROCEED TO BLOCK Y AND BLOCK P, LOAD AND OFFLOAD, TURN RIGHT BETWEEN BLOCK MM AND BLOCK P, LOAD AND OFFLOAD, TURN LEFT INTO M35 (SOUTPAN ROAD), LOAD AND OFFLOAD, PROCEED AND TURN LEFT INTO R566, LOAD AND OFFLOAD, TURN RIGHT INTO LAVENDER STREET, LOAD AND OFFLOAD, TURN LEFT INTO VOORTREKKER STREET, LOAD AND OFFLOAD, TURN RIGHT INTO DOCTOR SAVAGE ROAD, OFFLOAD AND LOAD, TURN RIGHT INTO PRETORIA BLOED STREET MAIN TAXI RANK. LOAD AND OFFLOAD.

## **RETURN ROUTE**

FROM BLOED STREET MAIN TAXI RANK. LOAD, TURN RIGHT INTO BLOED STREET, TURN RIGHT INTO VAN DER WALT STREET, TURN RIGHT INTO BOOM STREET, TURN LEFT INTO DOCTOR SAVAGE STREET, CONTINUE ON SAME ROUTE AS TAKEN WHEN COMING LOADING AND OFFLOADING FROM THIS POINT.

7.1.1.6. SOSHANGUVE RIETGAT MAIN TAXI RANK (Origin), PRETORIA BLOED STREET MAIN TAXI RANK (Destination) -GPTSHSOTOA3601A3(1000MW1001MX00051947)ALTERNATIVE ROUTE: A3 FROM SOSHANGUVE RIETGAT MAIN TAXI RANK, LOAD, TURN RIGHT INTO BUITEKANT STREET, PROCEED AND PASS COMMISSIONER STREET, TURN RIGHT INTO RUTH FIRST STREET, OFFLOAD AND LOAD, TURN LEFT INTO M17, OFFLOAD AND LOAD, PROCEED AND TURN LEFT INTO M20, PROCEED TO BLOCK XX, LOAD AND OFFLOAD, AND TURN LEFT INTO R80, PROCEED AND TURN LEFT INTO BREMMER STREET, OFFLOAD ONLY, TURN LEFT INTO R80, PROCEED AND TURN LEFT INTO CLEREMONT STREET, OFFLOAD ONLY, TURN RIGHT INTO MOET STREET, OFFLOAD ONLY, TURN LEFT INTO D.F MALAN STREET, OFFLOAD, TURN RIGHT INTO MOET STREET, OFFLOAD, TURN RIGHT INTO D.F MALAN STREET, OFFLOAD, TURN LEFT INTO BOOM STREET, OFFLOAD AND LOAD, PROCEED AND TURN RIGHT INTO BLOE STREET, PROCEED AND TURN RIGHT INTO BLOED STREET MAIN TAXI RANK, OFFLOAD AND LOAD.

## RETURN ROUTE:

FORM PRETORIA BLOED STREET MAIN TAXI RANK, LOAD, TURN RIGHT INTO BLOED STREET, TURN RIGHT INTO D.F MALAN STREET,.....PROCEED ON THE SOME ROUTE AS TAKEN WHEN COMING, UP UNTIL SOSHANGUVE REITGAT MAIN TAXI RANK,

7.1.1.7. SOSHANGUVE RIETGAT MAIN TAXI RANK (Origin), PRETORIA BLOED STREET MAIN TAXI RANK (Destination) -GPTSHSOTOA3601A2(1000MW1001MX00051948)ALTERNATIVE ROUTE A2: FROM SOSHANGUVE RIETGAT MAIN TAXI RANK, LOAD, TURN RIGHT INTO BUITEKANT STREET, PROCEED AND PASS COMMISSIONER STREET, PROCEED ALONG SIDE BLOCK M, OFFLOAD AND LOAD, TURN RIGHT INTO RUTH FIRST, OFFLOAD AND LOAD, TURN LEFT INTO M17 CENTRAL HOUSE ROAD, OFF LOAD AND LOAD, PROCEEDAND TURN LEFT INTO M20 BETWEEN EXT.8 AND 3, PROCEED AND TURN RIGHT INTO M20, BETWEEN EXT.4,5, AND 9, PROCEED STRAIGHT INTO ROSSLYN, PASS R566 INTO DOREEN STREET, OFFLOAD AND LOAD, TURN LEFT INTO FIRST ROAD, TURN RIGHT INTO HENDRICH STREET, PROCEED AND ENTER WONERPARK SHOPPING COMPLEX, OFFLOAD AND LOAD, TURN LEFT INTO HENDRICH STREET, PROCEED AND TURN LEFT INTO R513, PROCEED STRAIGHT INTO PRETORIA NORTH, OFFLOAD AND LOAD, TURN LEFT DAN DE WIT NEL, OFFLOAD AND LOAD, TURN RIGHT INTO GERT MARITZ STREET, LOAD AND OFFLOAD, TURN LEFT INTO EMILY HOPHOUSE STREET, TURN RIGHT PRETORIA NORTH SHOPRITE CHECKERS TEMPORARY ALLOCATED TAXI RANK, OFFLOAD AND LOAD, TURN LEFT INTO FERT MARITZ STREET, TURN RIGHT INTO KOOS DE LA REY STREET, OFFLOAD AND LOAD, TURN LEFT INTO RACHEL DE BEER, PROCEED STRAIGHT INTO WONDERBOOM INFORMAL TAXI RANK, DROP OFF AND LOAD, PROCEED INTO PAUL KRUGER STREET, TURN LEFT INTO BOOM STREET, OFFLOAD ONLY, TURN RIGHT INTO ADRIES STREET, OFFLOAD ONLY, LEFT INTO VERMUELEN, OFFFLOAD ONLY, TURN LEFT INTO VAN DER WALT STREET, OFFLOAD ONLY, TURN RIGHT

INTO BOOM STREET, OFFLOAD ONLY, TURN RIGHT INTO BLOED STREET, PROCEED AND TURN RIGHT INTO BLOED STREET TAXI RANK, OFFLOAD AND LOAD,

## RETURN ROUTE:

FROM BLOED STREET MAIN TAXI RANK, LOAD, TURN RIGHT INTO BLOED STREET, TURN RIGHT INTO PAUL KRUGER STREET, PROCEED ON SAME ROUTE AS TAKEN WHEN COMING, UP UNTIL SOSHANGUVE REITGAT MAIN TAXI RANK.

7.1.1.8. SOSHANGUVE TRANSFER TEMPORARY TAXI RANK (Origin), WINTERVELD CHECKERS SHOPPING CENTRE (Destination) - GPTSHSOTOA3602(10010M12056F00052053)FROM SOSHANGUVE TRANSFER TEMPORARY TAXI RANK, LOAD, PROCEED STRAIGHT INTO COMMISSIONER STREET, OFFLOAD AND LOAD, PROCEED TO WALTER, OFFLOAD AND LOAD,PROCEED ALONG BLOCK E AND LEWATE POLICE STATION, OFFLOAD AND LOAD, PROCEED TO MAGATOE, OFFLOAD AND LOAD, PROCEED INTO CHECKERS SHOPPING CENTRE, OFFLOAD AND LOAD.

RETURN BACK USING THE SAME ROUTE.

7.1.1.9. SOSHANGUVE RIETGAT MAIN TAXI RANK (Origin), GA-RANKUWA GEORGE MUKHARI HOSPITAL TAXI RANK (Destination) - GPTSHSOTOA3603(1000MW1000MP00051941)FROM SOSHANGUVE TRANSFER TAXI RANK, LOAD, PROCEED INTO COMMISSIONER STREET, PASS BUITEKANT STREET, PROCEED AND TURN LEFT AT WALTER'S GARAGE, LOAD AND OFFLOAD ALL THE WAY, TURN LEFT INTO LOVEDAY STREET, TURN RIGHT IN BETWEEN BLOCK C AND UX, PROCEED AND TURN LEFT INTO LUCAS MANGOPE HIGHWAY, PROCEED STRAIGHT INTO ZONE 16, PROCEED AND TURN LEFT INTO ZONE 1, TURN LEFT INTO GA-RANKUWA GEORGE MUKHARI HOSPITAL TAXI RANK, OFFLOAD AND LOAD.

RETURN BACK USING THE SAME ROUTE......UP UNTIL SOSHANGUVE TRANSFER TEMPORARY TAXI RANK.

7.1.1.1 SOSHANGUVE RIETGAT MAIN TAXI RANK (Origin), WONDERPARK SHOPPING COMPLEX TAXI RANK (Destination) - GPTSH(SOTOA)3607.A1(10010K1001UM00055570)FROM SOSHANGUVE RIETGAT MAIN TAXI RANK, LOAD, TURN RIGHT INTO BUITEKANT STREET, PROCEED AND PASS COMMISSIONER STREET, PROCEED ALONG SIDE BLOCK M, OFFLOAD AND LOAD, PROCEED STAIGHT BETWENN BLOCK UU AND WW, OFFLOAD AND LOAD. TURN LEFT INTO M20, TURN RIGHT INTO BLOCK XX, PROCEED INTO BLOCK XX INFORMAL TAXI RANK, LOAD AND OFFLOAD, PROCEED AND TURN LEFT INTO M20, TURN LEFT INTO M20 BETWEEN EXT.4,5, AND 9, PROCEED STRAIGHT INTO TURN RIGHT INTO PIET PRETORIUS STREET, TURN RIGHT INTO ROSSLYN TAXI RANK, LOAD AND OFFLOAD, PROCEED AND TURN RIGHT INTO PIET PRETORIUS STREET, TURN LEFT INTO R566, TURN RIGHT INTO DOREEN STREET, OFFLOAD AND LOAD, TURN LEFT INTO FIRST ROAD, TURN RIGHT INTO HENDRICH STREET, PROCEED AND ENTER WONERPARK SHOPPING COMPLEX INFORMAL TAXI RANK. OFFLOAD AND LOAD.

RETURN USING SAME ROUTE

1) AOGPGP0129249 2) CHUENE JOHANNES TALA 6 7507235692081	3) 392 MAGADIELA STREET, MAMELODI WEST, TSHWANE, 0122 MAMELODI AMALGAMATED TAXI ASSOCIATION
<ul><li>4) not available New OL</li><li>6)</li></ul>	5) 1 x 15 (Seating) Gazette Number: GPGTSHW954 (31 Jan 2020)

7.1.) Proposed List of Routes

7.1.1.) Minibus taxi-type service

7.1.1.1. DENNEBOOM STATION MAIN TAXI RANK (Origin), PRETORIA BLOED STREET MAIN TAXI RANK (Destination) -GPTSHMATA1901(1001MY1001OL00052037)FROM DENNEBOOM/MAMELODI EAST TAXI RANK, LOAD, TURN LEFT INTO TSAMAYA ROAD,PROCEED TO WATLOO ROAD, TURN RIGHT INTO OLD PRETORIA ROAD, PROCEED INTO CHURCH STREET, PROCEED AND TURN LEFT INTO PRINSLOO STREET,TURN RIGHT INTO PRETORIUS STREET, TURN RIGHT INTO VANDER WALT STREET, PROCEED AND TURN RIGHT INTO BLOED STREET TAXI RANK, OFFLOAD AND LOAD. OFFLOAD AND LOAD ALL THE WAY.

RETURN ROUTE:

FROM BLOED STREET MAIN TAXI RANK, LOAD, TURN RIGHT INTO PRINSLOO STREET, PROCEED AND TURN LEFT INTO VERMELEUN STREET, PROCEED INTO CHURCH STREET, PROCEED TO OLD PRETORIA ROAD, PROCEED AND TURN LEFT INTO WATLOO ROAD, TURN INTO ZASM STREET, TURN INTO MASAKHANE ROAD, PROCEED AND ENTER DENNEBOOM/ MAMELODI EAST TAXI RANK, OFFLOAD AND LOAD ALL THE WAY.

7.1.1.2. DENNEBOOM/MAMELODI MAIN TAXI RANK (Origin), PRETORIA CBD (Destination) -

## GPTSHMATA1901A1(1001MY1001OL00052038)ALTERNATIVE 1.

FROM DENNEBOOM STATION MAIN TAXI RANK, PROCEED AND JOIN PRETORIUS STREET, COLBAYN, PROCEED AND TURN LEFT INTO HEMILTON ROAD, TURN RIGHT IN EASLYN STREET, PROCEED TO SUNNYSIDE, JOIN SKINNER STREET, TURN RIGHT VAN DER WALT STRET, PROCEED INTO BLOED STREET, PROCEED TO BLOED STREET MAIN TAXI RANK, OFFLOAD ONLY,

## RETURN ROUTE:

FROM BLOED STREET MAIN TAXI RANK, TURN RIGHT INTO BOOM STREET, TURN RIGHT INTO PRINSLOO STREET, LOAD, PROCEED AND TURN LEFT INTO SCHOEMAN STREET, PROCEED STRAIGHT INTO N4 EAST, TURN LEFT INTO WATERMEYER STREET, PROCEED STRAIGHT INTO WATLOO ROAD, PROCEED AND TURN LEFT INTO ZASM STREET, PROCEED AND TURN RIGHT INTO MASAKHANE STREET, PROCEED AND ENTER DENNEBOOM STATION MAIN TAXI RANK. OFFLOAD AND LOAD.

7.1.1.3. DENNEBOOM STATION MAIN TAXI RANK (Origin), BOSMAN STATION TAXI RANK (Destination) -GPTSHMATA1902(1001MY1001K100052041)FROM DENNEBOOM STATION MAIN TAXI RANK, LOAD, PROCEED STRAIGHT INTO MASAKHANE ROAD, PROCEED STRAIGHT INTO WATLOO ROAD, PROCEED STRAIGHT INTO WATERMEYER ROAD, PROCEED AND TURN RIGHT INTO N4 WEST, PROCEED STRAIGHT INTO PRETORIUS STREET, PROCEED AND TURN LEFT INTO GORDON ROAD, LOAD AND OFFLOAD, PROCEED AND TURN RIGHT INTO DUNCAN STREET, OFFLOAD ONLY, PROCEED AND TURN RIGHT INTO LYNWOOD ROAD, LOAD AND OFFLOAD, PROCEED AND TURN RIGHT INTO PARK STREET, OFFLOAD, PROCEED AND PASS LOFTUS STADIUM, PROCEED AND TURN LEFT INTO ANDRIES STREET OFFLOAD PROCEED AND TURN RIGHT INTO BOSMAN STATION MAIN TAXI RANK, LOAD AND OFFLOAD.

RETURN USING SAME ROUTE:

7.1.1.4. DENNEBOOM/MAMELODI EAST TAXI RANK (Origin), MARABASTAD VIA GEZINA/SOUTPAN/CHAMBELIN (Destination) - GPTSHMATA1903(1001MY1001IF00052042)(A) FROM DENNEBOOM TAXI RANK, LOAD, TURN LEFT INTO TSAMAYA ROAD, PROCEED TO STORMVEOL ROAD, PROCEED TO MICHAEL BRINK STREET, TURN LEFT INTO D.F. MALAN, TURN RIGHT INTO H.F VERWOED DRIVE, PROCEED AND TURN RIGHT INTO DR SALVAGE ROAD, PROCEED TURN LEFT INTO BLOED STREET, PROCEED TURN RIGHT INTO JERUSALEM STREET, PROCEED AND ENTER JERUSALEM TAXI RANK, OFFLOAD AND LOAD ALL THE WAY.

## **RETURN ROUTE:**

FROM JERUSALEM TAXI RANK, LOAD, PROCEED TO BOOM STREET, PROCEED AND TURN LEFT INTO DR SALVAGE STREET, PROCEED AND TURN LEFT INTO VOORTREKKER ROAD, PROCEED TURN RIGHT INTO FREDERIKA STREET, PROCEED AND STURN RIGHT INTO FRATES STREET, PROCED AND TURN LEFT INTO MICHAEL BRIK, PROCEED TO STORMVOEL ROAD, PROCEED AND TURN RIGHT INTO MASAKHANE ROAD, PROCEED AND TURN RIGHT INTO ZASM STREET, TURN RIGHT INTO MASAKHANE STREET, PROCEED AND ENTER DENNEBOOM TAXI RANK, OFFLOAD AND LOAD ALL THE WAY.

7.1.1.5. DENNEBOOM/MAMELODI EAST TAXI RANK (Origin), MARABASTAD VIA GEZINA/SOUTPAN/CHAMBELIN (Destination) - GPTSHMATA1903A1(1001MY1001IF00052044)FROM DENNEBOOM TAXI RANK, LOAD, TURN LEFT INTO TSAMAYA ROAD, PROCEED TO STORMVOEL, PROCEED AND TURN LEFT INTO SOUTPAN ROAD, PROCEED TO BLOED STREET, OFFLOAD ONLY, TURN RIGHT INTO JERUSALEM STREET, PROCEED AND ENTER JERUSALEM TAXI RANK, OFFLOAD AND LOAD ALL THE WAY.

## RETURN ROUTE:

FROM JERUSALEM TAXI RANK, LOAD, TURN RIGHT INTO BOOM STREET, PROCEED TO DR SALVAGE, PROCEED TO SOUTPAN ROAD, PROCEED AND TURN LEFT INTO SOUTPAN, PROCEED INTO MICHAEL BRINK, PROCEED TO STORMVOEL, PROCEED TO MASAKHANE ROAD, PROCEED AND TURN RIGHT INTO ZASM STREET, TURN RIGHT INTO MASAKHANE STREET, PROCEED AND ENTER DENNEBOOM TAXI RANK, OFFLOAD AND LOAD ALL THE WAY.

7.1.1.6. DENNEBOOM/MAMELODI EAST TAXI RANK (Origin), MARABASTAD VIA GEZINA/SOUTPAN/CHAMBELIN (Destination) - GPTSHMATA1903A2(1001MY1001IF00052045)FROM DENNEBOOM TAXI RANK, TURN RIGHT INTO TSAMAYA ROAD, PROCEED TO STORMVOEL ROAD,PROCEED TO MICHAEL BRINK, TURN LEFT INTO CHAMBERLIAN ROAD, PROCEED TURN RIGHT INTO SOUTPAN ROAD,PROCEED TO BLOED STREET, OFFLOAD ONLY, TURN RIGHT INTO JERUSALEM STREET, PROCEED AND ENTER JERUSALEM TAXI RANK, OFFLOAD AND LOAD ALL THE WAY.

## **RETURN ROUTE:**

FROM JERUSALEM TAXI RANK, LOAD, TURN RIGHT INTO BOOM STREET, PROCEED TO DR SALVAGE, PROCEED TO SOUTPAN ROAD, PROCEED AND TURN LEFT INTO SOUTPAN, PROCEED TO STORMVOEL, PROCEED TO MASAKHANE ROAD, PROCEED AND TURN RIGHT INTO ZASM STREET, TURN RIGHT INTO MASAKHANE STREET, PROCEED AND ENTER DENNEBOOM TAXI RANK, OFFLOAD AND LOAD ALL THE WAY 7.1.1.7. DENNEBOOM/MAMELODI EAST TAXI RANK (Origin), MARABASTAD VIA GEZINA/SOUTPAN/CHAMBELIN (Destination) - GPTSHMATA1903A3(1001MY1001IF00052051)FROM MAMELODI EAST TAXI RANK, LOAD, TURN LEFT INTO TSAMAYA ROAD, TURN RIGHT INTO CROSS ROAD, PROCEED INTO LEDWABA STREET, PROCEED INTO SIBANDA STREET, TURN RIGHT INTO TSAMAYA ROAD, PASS DENNEBOOM TAXI RANK, PROCEED TO STORMVEOL ROAD, PROCEED TO MICHAEL BRINK STREET, TURN LEFT INTO D.F. MALAN, TURN RIGHT INTO H.F VERWOED DRIVE, PROCEED AND TURN RIGHT INTO DR SALVAGE ROAD, PROCEED TURN LEFT INTO BLOED STREET, PROCEED TURN RIGHT INTO JERUSALEM STREET, PROCEED AND ENTER JERUSALEM TAXI RANK, OFFLOAD AND LOAD ALL THE WAY.

**RETURN ROUTE:** 

FROM JERUSALEM TAXI RANK, LOAD, PROCEED TO BOOM STREET, PROCEED AND TURN LEFT INTO DR SALVAGE STREET, PROCEED AND TURN LEFT INTO VOORTREKKER ROAD, PROCEED TURN RIGHT INTO FREDERIKA STREET, PROCEED AND TURN RIGHT INTO FRATES STREET, PROCEED AND TURN LEFT INTO MICHAEL BRINK, PROCEED TO STORMVOEL ROAD, PROCEED AND TURN RIGHT INTO MASAKHANE ROAD, PROCEED INTO TSAMAYA ROAD, TURN LEFT INTO SIBANDA STREET, TURN RIGHT INTO LEDWABA STREET, PROCEED INTO CROSS ROAD, PROCEED AND TURN LEFT INTO TSAMAYA ROAD, PROCEED AND ENTER MAMELODI EAST TAXI RANK, OFFLOAD AND ALL THE WAY.

7.1.1.8. DENNEBOOM/MAMELODI EAST TAXI RANK (Origin), MARABASTAD VIA GEZINA/SOUTPAN/CHAMBELIN (Destination) - GPTSHMATA1903A4(1001MY1001IF00052052)FROM MAMELODI EAST TAXI RANK, LOAD, TURN LEFT INTO TSAMAYA ROAD, TURN RIGHT INTO CROSS ROAD, PROCEED INTO LEDWABA STREET, PROCEED INTO SIBANDA STREET, TURN RIGHT INTO TSAMAYA ROAD, PASS DENNEBOOM TAXI RANK, PROCEED TO STORMVEOL ROAD, TURN LEFT INTO SOUTPAN ROAD, PROCEED TO DR SALVAGE ROAD, PROCEED STRAIGHT INTO BLOED STREET, OFFLOAD AND LOAD, PROCEED AND TURN RIGHT INTO JERUSALEM STREET, PROCEED AND ENTER MARABASTAD MAIN TAXI RANK, OFFLOAD AND LOAD.

RETURN USING SAME ROUTE

7.1.1.9. NELLMAPIUS TAXI RANK (Origin), MARABASTAD\JERUSELEM TAXI RANK (Destination) -GPTSHMATA1904(1000PO1001)F00052069)FROM NELLMAPIUS TOWNSHIP MAIN TAXI RANK, LOAD, PROCEED TO ALWYN STREET, TURN RIGHT INTO OLD PRETORIA STREET,TURN RIGHT INTO HANS STRYDOM, TURN RIGHT INTO N4 WEST,PROCEED TO PRETORIUS STREET, PROCEED AND TURN RIGHT INTO BOSMAN STREET,PROCEED TURN LEFT INTO BLOEDSTREET, PROCEED TURN RIGHT INTO JERUSALEM STREET, PROCEED AND ENTER JERUSALEM TAXI RANK, OFFLOAD AND LOAD.

**RETURN ROUTE:** 

FROM JERUSALEM TAXI RANK, LOAD, PROCEED TO BOOM STREET, PROCEED AND TURN RIGHTY INTO ANDRIES STREET, PROCEED AND TUR NLEFT INTO SCHOEMAN STREET, PROCEED TO N2 EAST, PROCEED, TURN HANS STRYDOM STREET, PROCEED AND TURN LEFT INTO OLD PRETORIA ROAD, PROCEED AND TURN ALWYN STREET, PROCEED AND ENTER NELLMAPIUS TOWN, OFFLAOD AND LOAD ALL THE WAY.

7.1.1.1 NELLMAPIUS MAIN TAXI RANK (Origin), PRINSLOO TEMPORARY ALLOCATED TAXI RANK (Destination) -GPTSHMATA1905(1000PN1000LT00052070)FROM NELLMAPIUS MAIN TAXI RANK, LOAD, PROCEED TO ALWYN STREET, TURN RIGHT INTO OLD PRETORIA ROAD, PROCEED TO CHURCH STREET, PROCEED AND TUR NLEFT IJNTO PRINSLOO STREET, TURN RIGHT INTO PRETORIA STREET, PROCEED AND TURN RIGHT INTO VANDERWALT STREET, PROCEED TO BLOED TAXI RANK, OFFLOAD, PROCEED AND TURN RIGHT INTO BOOM STREET, PROCEED INTO PRINSLOO STREET, AND ENTER PRINSLOO STREET TEMPORARY RANK, OFFLOAD AND LOAD ALL THE WAY.

## **RETURN ROUTE:**

FROM PRINSLOO STREET TEMPORARY TAXI RANK, LOAD, PROCEED AND TURN LEFT INTO CHURCH STREET, PROCEED TO OLD PRETORIA ROAD, PROCEED AND TURN LEFT INTO ALWYN STREET, AND ENTER NELLMAPIUS TAXI RANK, OFFLOAD AND LOAD ALL THE WAY.

7.1.1.1 NELLMAPIUS MAIN TAXI RANK (Origin), BOSMAN STATION TAXI RANK (Destination) -GPTSHMATA1906(1000PN10012J00052071)FROM NELLMAPIUS TAXI RANK, LOAD, PROCEED TO ALWYN STREET, TURN LEFT INTO LESEDI STREET, PROCEED TO OLD PRETORIA ROAD, TURN LEFT INTO SIMON VERMOTEN, PROCEED AND TURN RIGHT INTO N4, PROCEED TO PRETORIUS STREET, TURN LEFT INTO PAUL KRUGER STREET,TURN RIGHT INTO SCHIDING STREET,PROCEED TO BOSMAN STATION, OFFLOAD,

RETURN BY TURNING RIGHT INTO JACOB MAREE STREET, TURN RIGHT INTO SCHOEMAN STREET, BACK INTO N4 EAST, PROCEED TURN LEFT INTO SIMON VERMOTEN, PROCEED AND TURN RIGHT INTO OLD PRETORIA ROAD, PROCEED AND ENTER NELLMAPIUS TAXI RANK, OFFLOAD AND LOAD ALL THE WAY. 7.1.1.1 NELLMAPIUS MAIN TAXI RANK (Origin), PRETORIA BLOED STREET MAIN TAXI RANK (Destination) -GPTSHMATA1907(1000PN1001OL00052072)FROM NELLMIPIUS TAXI RANK, LOAD, PROCEED INTO ALWYN STREET, TURN RIGHT INTO OLD PRETORIA ROAD, PROCEED AND TURN LEFT INTO WATERMEYER ROAD, PROCEED AND TURN RIGHT INTO N4 WEST, PROCEED TO PRETORIA STREET, PROCEED AND TURN RIGHT INTO BEATRICE STREET, PROCEEDAND TURN LEFT INTO DR SALVAGE ROAD, PROCEED TO BLOED STREET, OFFLOAD AND LOAD ALL THE WAY.

## **RETURN ROUTE:**

FROM BLOED STREET, LOAD, TURN RIGHT INTO BOOM STREET, PROCEED AND TURN RIGHT INTO PRINSLOO STREET, PROCEED AND TURN RIGHT INOT PRINSLOO STREET, PROCEED AND TURN LEFT INTO WATERMEYER ROAD, PROCEED AND TURN RIGHT INTO PRETORIA ROAD, PROCEED AND TURN LEFT INTO ALWYN STREET, PROCEED AND ENTER NELLMAPIUS TAXI RANK, OFFLOAD AND LOAD ALL THE WAY.

7.1.1.1 NELLMAPIUS MAIN TAXI RANK (Origin), PRETORIA BLOED STREET MAIN TAXI RANK (Destination) -GPTSHMATA1907A1(1000PN10010L00052073)FROM NELLMIPIUS TAXI RANK, LOAD, PROCEED ALWYN STREET, TURN RIGHT INTO OLD PRETORIA ROAD, PROCEED TRURN RIGHT INTO SILVERTON OAKLAND ROAD, PROCEED TO STORMVOEL ROAD, PROCEED TO MICHAEL BRINK ROAD, PROCEED AND TURN LEFT INTO H.F. VERWOED DRIVE, PROCEED AND TURN RIGHT INTO DOCTOR SAVAGE ROAD, PROCEDD TO BLOED STREET RANK OFFLOAD AND LOAD ALL THE WAY.

RETURN ROUTE:

FROM BLOED STREET TAXI RANK, TURN RIGHT INTO BOOM STREET, PROCEED TO DR SALVAGE ROAD, TURN LEFT INOT VOORTREKKER ROAD, PROCEED TURN RIGHT INTO FREDERIKA STREET, PROCEED AND TURN RIGHT INTO FRATES DRIVE, TURN LEFT INTO MICHAEL BRINK STREET, PROCEED TO STORMVOEL ROAD, PROCEED AND TURN RIGHT INTO SILVERTON AUCKLAND ROAD, PROCEED AND TURN RIGHT INTO PRETORIA ROAD, PROCEED AND TURN LEFT INTO ALWYN ROAD, PROCEED AND ENTER NELLMAPIUS TAXI RANK, OFFLOAD AND LOAD ALL THE WAY.

7.1.1.1 DENNEBOOM STATION MAIN TAXI RANK (Origin), BUFFERZONE/IKAGENG/PHOMOLONG/MAMELODI EXTENSION 6 TEMPORARY ALLOCATED TAXI RANK (Destination) -GPTSHMATA1908(1001MY1000GX00052074)FROM DENNEBOOM STATION MAIN TAXI RANK, LOAD, TURN RIGHT INTO TSAMAYA ROAD PROCEED INTO SERAPENG STREET, PASS MAMELODI DAY HOSPITAL PROCEED ,TURN LEFT INTO MOTIMALENYORA STREET, DROP OFF AND LOAD,PROCEED AND TURN RIGHT INTO POLOMETSI STREET, DROP OFF AND LOAD,TURN RIGHT INTO MOLOKOLOKO STREET DROP OFF AND LOAD ,PROCEED TURN RIGHT INTO HINTER LAND DRIVE,PROCEED AND PASS HANS STRYDOM ROAD, DROP OFF AND LOAD,PROCEED AND CHANGE INTO MOHWELERENG STREET PROCEED UP TO HANS STRYDOM ROAD DROP OFF AND LOAD.

RETURN BACK USING THE SAME ROUTES LOAD.

7.1.1.1 DENNEBOOM STATION MAIN TAXI RANK (Origin), SHELL GARAGE\PHOMOLONG\EXT 6 TEMPORARY ALLOCATED TAXI RANK (Destination) - GPTSHMATA1909(1001MY1000GX00052075)FROM DENNEBOOM STATION MAIN TAXI RANK, LOAD, TURN RIGHT INTO TSAMAYA ROAD PROCEED AND TURN RIGHT INTO HINTER LAND DRIVE PROCEED AND PASS HANS STRYDOM ROAD, DROP OFF AND LOAD,PROCEED AND CHANGE INTO MOHWELERENG STREET PROCEED UP TO HANS STRYDOM ROAD DROP OFF AND LOAD.

RETURN1:

FROM MAHWELERENG TURN LEFT INTO HANS STRYDOM ROAD, PROCEED TURN RIGHT INTO HINTER LAND DRIVE, PROCEED TURN LEFT INTO TSAMAYA ROAD PROCEED TURN LEFT INTO DENNEBOOM MAIN TAXI RANK, DROP OFF AND LOAD.

- 7.1.1.1 DENNEBOOM STATION MAIN TAXI RANK (Origin), LION BRIDGE\MOTIMALENYORA\EXT 4 TEMPORARY ALLOCATED TAXI RANK (Destination) - GPTSHMATA1910(1001MY1001MY00052076)FROM DENNEBOOM STATION MAIN TAXI RANK .TURN RIGHT INTO TSAMAYA ROAD PROCEED AND TURN RIGHT INTO PHIRI STREET PROCEED TURN LEFT INTO HINTER LAND DRIVE PROCEED AND TURN LEFT INTO BROADWAY DRIVE ,PROCEED AND JOIN PHATUDI STREET,PROCEED TURN LEFT INTO TSAMAYA ROAD ,PROCEED NAD TURN LEFT INTO THE DENNEBOOM MAIN TAXI RANK.DROP OFF AND LOAD.
- 7.1.1.1 DENNEBOOM STATION MAIN TAXI RANK (Origin), PHASE 5\RDP\LUSAKA\EXT1\EXT 5 TEMPORARY ALLOACTED TAXI RANK (Destination) - GPTSHMATA1911(1001MY1205RN00052079)FROM DENNEBOOM STATION MAIN TAXI RANK .TURN RIGHT INTO TSAMAYA ROAD PROCEED AND TURN RIGHT INTO SHILOBANE STREET DROP OFF AND LOAD,PROCEED TURN LEFT INTO HANS STRYDOM ROAD,PROCEED AND TURN RIGHT INTO HECTOR PIETERSON DRIVE DROP OFF AND LOAD.

RETURN BACK USING THE SAME ROUTES.

- 7.1.1.1 DENNEBOOM STATION MAIN TAXI RANK (Origin), MAHUBE\EXT10\EXT17 TEMPORARY ALLOCATED TAXI RANK (Destination) - GPTSHMATA1912(1001MY1000NP00052081)FROM DENNEBOOM STATION MAIN TAXI RANK .TURN RIGHT INTO TSAMAYA ROAD PROCEED AND TURN RIGHT INTO MALULEKE STREET, JOIN HANS STRYDOM,TURN LEFT IN TSAMAYA ROAD PROCEED AND TURN LEFT INTO DENNEBOOM STATION MAIN TAXI RANK.
- 7.1.1.1 DENNEBOOM STATION MAIN TAXI RANK (Origin), SANDS\MASEKO TEMPORARY ALLOCATED TAXI RANK (Destination) - GPTSHMATA1913(1001MY138EEQ00052086)FROM DENNEBOOM STATION MAIN TAXI RANK .TURN RIGHT INTO TSAMAYA ROAD PROCEED AND TURN LEFT INTO DR REBEIRO DRIVE, TURN RIGHT INTO SHABANGU STREET, AND PROCEED PASS MASEKO SHOPPING CENTRE, PROCEED AND JOIN TSOMO STREET, TURN LEFT INTO SIBANDA STREET, DROP OFF AND LOAD PROCEED TO WATERKLOOF STREET.THEN JOIN TSAMAYA ROAD, DROP OFF AND LOAD, THE PROCEED TO DENNEBOOM STATION MAIN TAXI RANK,

RETURN BACK USING THE SAME ROUTES.

7.1.1.2 DENNEBOOM STATION MAIN TAXI RANK (Origin), SANDS\KUBONE TEMPORARY ALLOCATED TAXI RANK (Destination) - GPTSHMATA1914(1001MY138AP600052094)FROM DENNEBOOM STATION MAIN TAXI RANK .TURN LEFT INTO TSAMAYA ROAD ,TURN RIGHT INTO MAKHUBELA STREET,DROP OFF AND LOAD ,JOIN KUBONE STREET,PROCEED INTO H.M PITJE STREET,TURN LEFT INTO TSOMO STREET DROP OFF AND LOAD,PROCEED TO BALEBOGENG CENTRE,DROP OFF AND LOAD.

RETURN BACK USING THE SAME ROUTES.

7.1.1.2 DENNEBOOM STATION MAIN TAXI RANK (Origin), NEW ROAD\B3 TEMPORARY ALLOCATED TAXI RANK (Destination) - GPTSHMATA1915(1001MY13743Y00052095)FROM DENNEBOOM STATION MAIN TAXI RANK LOAD, TURN LEFT INTO TSAMAYA ROAD ,TURN RIGHT INTO MAKHUBELA STREET, DROP OFF AND LOAD,TURN LEFT INTO SHABANGU STREET, DROP OFF AND LOAD, TURN RIGHT INTO SIBANDA STREET, DROP OFF AND LOAD, PROCEED AND TURN RIGHT INTO MASEHLE STREET, DROP OFF AND LOAD, TURN RIGHT INTO KUBONE STREET, DROP OFF AND LOAD,

RETURN

FROM KUBONE STREET, PROCEED INTO MAKHUBELA STREET, DROP OFF AND LOAD, PROCEED AND TURN LEFT INTO TSAMAYA ROAD, DROP OFF AND LOAD, TURN RIGHT INTO DENNEBOOM STATION MAIN TAXI RANK.DROP OFF AND LOAD.

7.1.1.2 DENNEBOOM/MAMELODI EAST TAXI RANK (Origin), WATERKLOOF VIA HYPERAMA (INFORMALTAXI RANK) (Destination) - GPTSHMATA1917(1001MY1205O400052097)FROM DENNEBOOM/MAMELODI EAST TAXI RANK LOAD, PROCEED INTO MASAKHANE ROAD, DROP OFF AND LOAD PROCEED AND JOIN WATLOO ROAD, DROP OFF AND LOAD, PROCEED AND JOIN WATER MEYER STREET, DROP OFF AND LOAD, TURN LEFT INTO GLENWOOD ROAD, DROP OFF AND LOAD PROCEED AND TURN RIGHT INTO INGERSOL ROAD DROP OFF AND LOAD, PROCEED AND JOIN LOIS AVENUE DROP OFF AND LOAD, PROCEED STRAIGHT AND TURN RIGHT INTO HYPERAMA SHOPPING CENTRE DROP OFF AND LOAD.

RETURN BACK THE SAME ROUTE TO DENNEBOOM/ MAMELODI EAST TAXI RANK DROP OFF AND LOAD.

7.1.1.2 DENNEBOOM/MAMELODI EAST TAXI RANK (Origin), WATERKLOOF VIA LYNWOOD ROAD (BROOKLYN SHOPPING CENTRE) (Destination) - GPTSHMATA1918(1001MY1205O400052098)FROM DENNEBOOM/MAMELODI EAST TAXI RANK LOAD, PROCEED INTO MASAKHANE ROAD, PROCEED AND JOIN WATLOO ROAD, PROCEED AND JOIN WATER MEYER ROAD DROP OFF AND LOAD, PROCEED AND JOIN LYNBURG STREET DROP OFF AND LOAD, PROCEED AND TURN LEFT INTO GLENWOOD ROAD DROP OFF AND LOAD, TURN RIGHT INTO LYNWOOD ROAD DROP OFF AND LOAD, PROCEED STRAIGHT AND TURN LEFT INTO DUNCAN ROAD DROP OFF AND LOAD, TURN LEFT INTO CROWN STREET DROP OFF AND LOAD, PROCEED AND TURN RIGHT INTO BROOKLYN SHOPPING CENTRE DROP OFF AND LOAD.

RETURN BACK THE SAME ROUTE, DROP OFF AND LOAD.

7.1.1.2 DENNEBOOM/MAMELODI EAST TAXI RANK (Origin), ERASMUS KLOOF TAXI RANK (Destination) -GPTSHMATA1919(1001MY10011Q00052099)FROM DENNEBOOM/MAMELODI EAST TAXI RANK LOAD, PROCEED INTO MASAKHANE ROAD, TURN LEFT INTO SIMON VER MOOTEN ROAD DROP OFF AND LOAD, PROCEED STRAIGHT AND TURN LEFT INTO LYNWOOD ROAD DROP OFF AND LOAD, TURN RIGHT INTO HANS STRYDOM

ROAD DROP OFF AND LOAD, PROCEED AND TURN LEFT INTO DELFY STREET DROP OFF AND LOAD, PROCEED AND TURN RIGHT INTO RUBEN STEIN ROAD DROP OFF AND LOAD, PROCEED STRAIGHT INTO ERASMUS KLOOF TAXI RANK DROP OFF AND LOAD.

RETURN BACK THE SAME ROUTE, AND DROPPING OFF AND LOAD.

7.1.1.2 DENNEBOOM/MAMELODI EAST TAXI RANK (Origin), SILVERLAKE TEMORARY ALLOCATED TAXI RANK (Destination) - GPTSHMATA1920(1001MY1000MM00052112)FROM DENNEBOOM/MAMELODI EAST TAXI RANK LOAD, PROCEED AND JOIN MASAKHANE ROAD, PROCEED AND JOIN SIMON VER MOOTEN ROAD DROP OFF AND LOAD, PROCEED AND TURN LEFT INTO LYNWOOD ROAD DROP OFF AND LOAD, PROCEED AND PASS HANSDRIJDOM ROAD, PROCEED STRAIGHT INTO SILVERLAKE TEMPORARY ALLOCATED TAXI RANK DROP OFF AND LOAD.

RETURN

FROM SILVERLAKE TEMPORARY ALLOCATED TAXI RANK LOAD, PROCEED AND JOIN LYNWOOD ROAD, PROCEED STRAIGHT AND TURN RIGHT INTO SIMON VER MOOTEN ROAD DROP OFF AND LOAD, PROCEED AND JOIN ZASAM STREET DROP OFF AND LOAD, PROCEED AND TURN RIGHT INTO MASAKHANE ROAD, PROCEED INTO DENNEBOOM/MAMELODI EAST TAXI RANK.

7.1.1.2 DENNEBOOM/MAMELODI EAST TAXI RANK (Origin), SILVERLAKE TEMORARY ALLOCATED TAXI RANK (Destination) - GPTSHMATA1920A1(1001MY1000MM00052113)FROM DENNEBOOM/MAMELODI EAST TAXI RANK LOAD, PROCEED INTO MASAKHANE ROAD, PROCEED AND JOIN SIMON VER MOOTEN ROAD DROP OFF AND LOAD, PROCEED AND TURN LEFT INTO OLD PRETORIA ROAD DROP OFF AND LOAD, PROCEED AND TURN RIGHT INTO LIBERTAS ROAD DROP OFF AND LOAD, PROCEED AND TURN LEFT INTO STELLENBERG ROAD DROP OFF AND LOAD, PROCEED AND PASS HANSDRIJDOM ROAD, PROCEED INTO TRADE CENTRE DROP OFF AND LOAD.

RETURN BACK THE SAME ROUTE, DROP OFF AND LOAD.

7.1.1.2 DENNEBOOM/MAMELODI EAST TAXI RANK (Origin), CONSTANTIA PARK TEMPORARY ALLOCATED TAXI RANK (Destination) - GPTSHMATA1921(1001MY1205OE00052114)FROM DENNEBOOM/MAMELODI EAST TAXI RANK LOAD, PROCEED AND JOIN MASAKHANE ROAD, PROCEED AND JOIN SIMON VER MOOTEN ROAD DROP OFF AND LOAD, PROCEED AND TURN RIGHT INTO LYNWOOD ROAD DROP OFF AND LOAD, PROCEED AND TURN LEFT INTO GENERAL LOUIS BOTHA AVENUE DROP OFF AND LOAD, PROCEED STRAIGHT AND TURN LEFT INTO ATTER BURY ROAD DROP OFF AND LOAD, PROCEED TURN RIGHT INTO WINDSOR DRIVE DROP OFF AND LOAD, PROCEED AND TURN RIGHT INTO JAQUELINE STREET DROP OFF AND LOAD, PROCEED TURN LEFT INTO SERENE STREET DROP OFF AND LOAD, PROCEED AND TURN LEFT INTO SERENE STREET DROP OFF AND LOAD, PROCEED AND TURN LEFT INTO SERENE STREET DROP OFF AND LOAD, PROCEED AND TURN LEFT INTO DUVERNOY STREET DROP OFF AND LOAD, PROCEED STRAIGHT INTO CONSTANTIA PARK TEMPORARY ALLOCATED TAXI RANK DROP OFF AND LOAD.

RETURN BACK THE SAME ROUTE, DROP OFF AND LOAD.

7.1.1.2 DENNEBOOM/MAMELODI EAST TAXI RANK (Origin), ELARDUSPARK VIA MORELETA PARK TEMPORARY ALLOCATED TAXI RANK (Destination) - GPTSHMATA1922(1001MY1205MT00052115)FROM DENNEBOOM/MAMELODI EAST TAXI RANK LOAD, PROCEED AND JOIN MASAKHANE ROAD, PROCEED AND JOIN WATLOO ROAD, PROCEED AND JOIN WATER MEYER STREET DROP OFF AND LOAD, PROCEED AND TURN RIGHT INTO CUSSONIA STREET DROP OFF AND LOAD, PROCEED AND TURN LEFT INTO MEIRING NAUDE STREET DROP OFF AND LOAD, PROCEED AND CROSS LYNWOOD ROAD, PROCEED STRAIGHT INTO N1 SOUTH, PROCEED STRIAGHT AND TURN LEFT INTO DELMAS OFF RAMP, TURN RIGHT INTO ELARDUS PARK SHOPPING CENTRE DROP OFF AND LOAD.

RETURN BACK THE SAME ROUTE, DROP OFF AND LOAD.

7.1.1.2 DENNEBOOM/MAMELODI EAST TAXI RANK (Origin), WOODLOANDS/MORELETA EAST TEMPORARY ALLOCATED TAXI RANK (Destination) - GPTSHMATA1923(1001MY1205MW00052116)FROM DENNEBOOM/MAMELODI EAST TAXI RANK LOAD, PROCEED AND JOIN MASAKHANE ROAD, TURN LEFT INTO SIMON VER MOOTEN ROAD DROP OFF AND LOAD, PROCEED AND TURN LEFT INTO OLD PRETORIA ROAD DROP OFF AND LOAD, PROCEED TURN RIGHT INTO LIBERTAS ROAD DROP OFF AND LOAD, PROCEED TURN LEFT INTO STELLENBERG AVENUE DROP OFF AND LOAD, PROCEED AND TURN RIGHT INTO HANS STRYDOM ROAD DROP OFF AND LOAD, PROCEED AND TURN LEFT INTO OLYMPUS DRIVE DROP OFF AND LOAD, PROCEED AND JOIN DEVILLE BOIS MARVIL DRIVE DROP OFF AND LOAD, PROCEED AND PASS WOOD LANDS BOULEVARD AND GOLF COURT DROP OFF AND LOAD, PROCEED STRAIGHT UPTO OLIVEWOOD CENTRE DROP OFF AND LOAD, PROCEED STRAIGHT UPTO ELARDUS PARK SHOPPING CENTRE DROP OFF AND LOAD.

RETURN BACK THE SAME ROUTE, DROP OFF AND LOAD.

7.1.1.3 DENNEBOOM/MAMELODI EAST TAXI RANK (Origin), ONBEKEND/WELBEKEND TEMPORARY ALLOCATED TAXI RANK (Destination) - GPTSHMATA1924(1001MY1205UD00052118)FROM DENNEBOOM/MAMELODI EAST TAXI RANK LOAD, PROCEED AND JOIN MASAKHANE ROAD, PROCEED AND JOIN SIMON VER MOOTEN ROAD DROP OFF AND LOAD, PROCEED AND TURN LEFT INTO LYWOOD ROAD DROP OFF AND LOAD, PROCEED AND TURN RIGHT INTO HANS STRYDOM ROAD DROP OFF AND LOAD, PROCEED AND TURN LEFT INTO GARSFONTEIN ROAD DROP OFF AND LOAD, PROCEED AND PASS PRETORIA EAST HOSPITAL DROP OFF AND LOAD, PASS WOODLANDS BOULEVARD, MOOIKLOOF, RIETFONTIEN, GROOTFONTEIN, TIERPOORT, PROCEED AND TURN LEFT INTO R25 TO BRONKHORSPRUIT, PROCEED AND TURN LEFT INTO M6(LYNWOOD ROAD) DROP OFF AND LOAD.

RETURN BACK THE SAME ROUTE, DROP OFF AND LOAD.

7.1.1.3 DENNEBOOM/MAMELODI EAST TAXI RANK (Origin), BROOKLYN TAXI RANK (Destination) -

GPTSHMATA1925(1001MY1000L300052119) FROM DENNEBOOM/MAMELODI EAST TAXI RANK LOAD, PROCEED AND JOIN MASAKHANE ROAD, PROCEED AND JOIN SIMON VER MOOTEN ROAD DROP OFF AND LOAD, PROCEED AND TURN RIGHT INTO N4, TO PRETORIA, PROCEED AND TURN LEFT INTO GORDON ROAD DROP OFF AND LOAD, PROCEED AND JOIN DUNCAN ROAD DROP OFF AND LOAD, PROCEED UPTO BROOKLYN SHOPPING CENTRE TAXI RANK DROP OFF AND LOAD.

RETURN ROUTE:

FROM BROOKLYN SHOPPING CENTRE TAXI RANK LOAD, PROCEED INTO DUNCAN STREET, PROCEED AND TURN RIGHT INTO LYNWOOD ROAD DROP OFF AND LOAD, PROCEED AND TURN LEFT INTO LYNBURN ROAD DROP OFF AND LOAD, PROCEED TURN RIGHT INTO WATER MEYER STREET DROP OFF AND LOAD, PROCEED AND JOIN WATLOO ROAD, TURN LEFT INTO ZASM ROAD, PROCEED STRAIGHT INTO DENNEBOOM/MAMELODI EAST TAXI RANK.

7.1.1.3 DENNEBOOM/MAMELODI EAST TAXI RANK (Origin), CENTURION TAXI RANK (Destination) -GPTSHMATA1926(1001MY1001KT00052120)FROM DENNEBOOM/MAMELODI EAST MAIN TAXI RANK, LOAD, PROCEED INTO MASAKHANE ROAD, PROCEED INTO WATLOO ROAD, PROCEED INTO WATERMEYER ROAD, PROCEED AND TURN RIGHT INTO N4 WEST, PROCEED ANDD TURN LEFT INTO N1 SOUTH, PROCEED AND OFFRAMP LEFT INTO JOHN VOSTER DRIVE, PROCEED AND TURN RIGHT INTO LENCHEN AVENUE, TURN LEFT INTO SOUTH STREET, TURN LEFT INTO CENTURION MAIN TAXI RANK, OFFLOAD AND LOAD.

## RETURN TRIP.

FROM CENTURION MAIN TAXI RANK, LOAD, TURN RIGHT INTO SOUTH STREET, PROCEED AND TURN RIGHT INTO HEUEEL STREET, PROCEED AND TURN LEFT INTO JOHN VOSTER DRIVE, PROCEED AND TURN LEFT INTO N1 NORTH, PROCEED AND TURN LEFT INTO N4 EAST, PROCEED AND TURN LEFT INTO WATERMEYER ROAD, PROCEED AINTO WATLOO ROAD, TURN LEFT INTO ZASM STREET, PROCEED AND TURN RIGHT INTO MASAKHANE ROAD, PROCEED AND ENTER DENNEBOOM STATION MAIN TAXI RANK, OFFLOAD AND LOAD,

7.1.1.3 DENNEBOOM/MAMELODI EAST TAXI RANK (Origin), MIDRAND/ALEXANDRA/SANDTON CITY (Destination) -GPTSHMATA1927(1001MY1001KO10052121)FROM DENNEBOOM/MAMELODI EAST MAIN TAXI RANK, LOAD, PROCEED INTO MASAKHANE ROAD, PROCEED INTO WATLOO ROAD, PROCEED STRAIGHT INTO WATERMEYER ROAD, PROCEED AND TURN RIGHT INTO N4 WEST, PROCEED AND TURN LEFT N1 SOUTH, PROCEED AND PASS CENTURION, PROCEED TURN LEFT INTO OLD JOHANNESBURG ROAD, PROCEED AND TURN RIGHT INTO BRAKFONTEIN ROAD, PROCEED AND TURN LEFT INTO OLD JOHANNESBURG ROAD, PROCEED AND TURN RIGHT INTO R562 WEST, TURN LEFT INTO NOORDWYK LEYER ROAD, PLROCEED AND TURN LEFT INTO VODACOM BOULEVARD, OFFLOAD ONLY, TURN BACK INTO BOULEVARD ROAD, PROCEED AND TURN LEFT INTO NOORDWYK LEYER ROAD, PROCEED AND TURN LEFT INTO NEW ROAD AVENUE, PROCEED AND TURN RIGHT INTO OLD PRETORIA MAIN ROAD, PROCEED AND TURN LEFT INTO SUID STREET, PROCEED INTO MIDRAND TAXI RANK, OFFLOAD ONLY, TURN RIGHT INTO SUID STREET, TURN LEFT INTO OLD PRETORIA MAIN ROAD, PROCEED AND TURN RIGHT INTO ALLENDALE ROAD, TURN LEFT MI SOUTH, PROCEED AND OFFRAMP LEFT INTO WOODMEAD ROAD, PROCEED AND TURN LEFT INTO WOODMEAD DRIVE, PROCEED AND TURN RIGHT INTO PRETORIA MAIN ROAD, PROCEED AND TURN LEFT INTO WATT AVENUE, PROCEED AND TURN LEFT INTO THIRD AVENUE, PROCEED INTO ALEXANDER MAIN TAXI RANK, OFFLOAD ONLY, PROCEED AND TURN RIGHT INTO THIRD AVENUE, PROCEED AND TURN LEFT INTO OLD PRETORIA MAIN ROAD, PROCEED AND TURN RIGHT INTO M85 (ARTRIGHT DRIVE), PROCEED AND TURN LEFT INTO KATHERINE AVENUE, TURN RIGHT SANDTON CITY MAIN TAXI RANK, OFFLOAD AND LOAD.

#### RETURN BACK USING SAME ROUTE.

7.1.1.3 DENNEBOOM/MAMELODI EAST TAXI RANK (Origin), HAMMANSKRAAL/KOPANONG MAIN TAXI RANK (Destination) - GPTSHMATA1928(1001MY1001N100052122)FROM DENNEBOOM STATION MAIN TAXI RANK, LOAD, TURN LEFT

INTO TSAMAYA ROAD, PROCEED STRAIGHT INTO STORMVOEL STREET, PROCEED AND TURN RIGHT INTO N1 NORTH, PROCEED TURN LEFT AT WALLMANSTHAL OFF RAMP, TURN RIGHT INTO R101 NORTH, PROCEED AND CROSS DOUGLAS ROAD, PROCEED AND TURN LEFT INTO HAMMANSKRAAL/KOPANONG MAIN TAXI RANK.

FROM HAMMANSKRAAL KOPANONG MAIN TAXI RANK, LOAD, TURN RIGHT INTO HERMAN STREET, TURN RIGHT INTO R101, TURN LEFT TOWARDS WALLMANSTHAL ROAD, PROCEED AND TURN RIGHT INTO N1 SOUTH, PROCEED AND TURN LEFT INTO STORMVOEL/MAMELODI OFF RAMP, PROCEED AND TURN LEFT STORMVOEL ROAD, PROCEED AND TURN RIGHT INTO MASAKHANE ROAD, TURN RIGHT INTO ZASM STREET, PROCEE INTO DENNEBOOM MAIN TAXI RANK. OFFLOAD AND LOAD

7.1.1.3 DENNEBOOM STATION MAIN TAXI RANK (Origin), EKANGALA TEMPORARY ALLOCATED TAXI RANK (Destination) - GPTSHMATA1929(1001MY1201D410052123)FROM DENNEBOOM STATION LOAD, TURN RIGHT INTO TSAMAYA ROAD, PROCEED AND TURN LEFT INTO BAVIAAN ROAD,PROCEED AND RIGHT INTO CULLINAN ROAD, PROCEED AND PASS CULLINAN SHOPPING CENTRE, PROCEED AND TURN LEFT INTO BRONKORSPRUIT ROAD, PROCEED AND TURN RIGHT INTO EKANGALA TAXI RANK, OFFLOAD AND LOAD.

RETURN SAME ROUTE

7.1.1.3 DENNEBOOM/MAMELODI EAST TAXI RANK (Origin), WONDERBOOM STATION/WONDERPARK/ROSSLYN (Destination) - GPTSHMATA1931(1001MY1000N800052124)FROM DENNEBOOM/MAMELODI EAST TAXI RANK LOAD, INTO TSAMAYA ROAD PROCEED AND JOIN STORMVOEL PROCEED TURN RIGHT INTO N1 TO PIETERSBURG PROCEED TURN LEFT INTO ZAMBESI DRIVE PROCEED PASS KOLONADE, SINOVILLE PROCEED AND TURN RIGHT INTO LAVENDER ROAD, TURN LEFT INTO ONDERSTEPOORT ROAD TURN LEFT INTO M1 TO PRETORIA PROCEED UPTO WONDERBOOM STATION DROP OFF AND LOAD, TURN RIGHT INTO RACHEL DE BEER STREET PROCEED PASS THERESA PARK DROP OFF, PROCEED ON RACHEL DE BEER, PROCEED AND JOIN BRITS ROAD, CROSS OVER (R80) MABOPANE HIGHWAY TURN RIGHT INTO HEINRICH AVENUE TURN RIGHT INTO WONDERPARK SHOPPING CENTRE DROP OFF AND LOAD, FROM WONDERPARK SHOPPING CENTRE TURN LEFT INTO HEINRICH AVENUE TURN LEFT INTO BRITS ROAD PROCEED AND TURN LEFT INTO R80 MABOPANE HIGHWAY PROCEED UNTIL AT ROSSLYN OFF RAMP TURN LEFT INTO BRITS ROAD PROCEED AND JOIN ROSSLYN ROAD INTO ROSSLYN SHOPPING CENTRE DROP OFF AND LOAD,

RETURN BACK SAME ROUTE TO WONDERBOOM STATION, TURN RIGHT INTO ONDERSTEPOORT ROAD PROCEED AND TURN RIGHT INTO LAVENDER ROAD PROCEED AND TURN LEFT INTO ZAMBESI ROAD PROCEED, PASS SINOVILLE, PASS KOLONADE PROCEED AND TURN RIGHT INTO N1 SOUTH PROCEED AND TURN LEFT INTO STORNVOEL / MAMELODI OFF RAMP PROCEED AND TURN LEFT STORMVOEL ROAD TURN RIGHT INTO MASAKHANE ROAD TURN RIGHT INTO ZASM STREET, TURN RIGHT INTO DENNEBOOM STATION DROP OFF.

7.1.1.3 DENNEBOOM/MAMELODI EAST TAXI RANK (Origin), WONDERBOOM STATION/WONDERPARK/ROSSLYN (Destination) - GPTSHMATA1931A1(1001MY1000N900052125)FROM DENNEBOOM/MAMELODI EAST TAXI RANK LOAD, INTO TSAMAYA ROAD PROCEED AND JOIN STORMVOEL PROCEED TURN RIGHT INTO N1 TO PIETERSBURG PROCEED TURN LEFT INTO ZAMBESI DRIVE PROCEED PASS KOLONADE, SINOVILLE PROCEED AND TURN RIGHT INTO LAVENDER ROAD, TURN LEFT INTO ONDERSTEPOORT, PROCEED AND PASS AKASIA, PROCEED AND JOIN BRITS ROAD PROCEED AND JOIN ROSSELYN ROAD, PROCEED STRAIGHT INTO ROSSLYN TAXI RANK DROP OFF AND LOAD.

RETURN BACK THE SAME ROUTE. DROP OFF AND LOAD.

7.1.1.3 DENNEBOOM/MAMELODI EAST TAXI RANK (Origin), TEMBISA OAKMOOR TAXI RANK (Destination) -GPTSHMATA1932(1001MY1001MK10052126)FROM DENNEBOOM/MAMELODI EAST TAXI RANK LOAD, PROCEED AND JOIN MASAKHANE ROAD, PROCEED AND JOIN WATLOO ROAD, PROCEED AND JOIN WATER MEYER ROAD, TURN RIGHT INTO N4 WEST, PROCEED AND TURN LEFT INTO N1 SOUTH, PROCEED TURN LEFT INTO JAN SMUTS OFF RAMP (R21) PROCEED AND TURN LEFT INTO OLIFANTSFONTEIN OFF RAMP, TURN RIGHT OLD KEMPTON PARK ROAD DROP OFF, PROCEED STRAIGHT AND TURN LEFT INTO OLD KEMPTON PARK DROP OFF ROAD, TURN RIGHT INTO TEMBISA SOUTH ROAD DROP OFF, PROCEED AND TURN LEFT INTO BRIAN MAZIBUKO STREET DROP OFF, PROCEED STRAIGHT INTO TEMBISA OAKMOOR TAXI RANK DROP OFF AND LOAD.

RETURN BACK THE SAME ROUTE.

7.1.1.3 DENNEBOOM/MAMELODI EAST TAXI RANK (Origin), TEMBISA OAKMOOR TAXI RANK (Destination) -GPTSHMATA1932A1(1001MY1001MK10052127)FROM DENNEBOOM/MAMELODI EAST TAXI RANK LOAD, PROCEED AND JOIN MASAKHANE ROAD, PROCEED AND JOIN WATLOO ROAD, PROCEED AND JOIN WATER

MEYER ROAD, TURN RIGHT INTO N4 WEST, PROCEED AND TURN LEFT INTO N1 SOUTH, PROCEED TURN LEFT INTO BOTHA AVENUE, DROP OFF AT IRENE STATION, PROCEED AND JOIN IRENE ROAD, PROCEED STRAIGHT UNTIL AT OLIFANTS FONTEIN ROAD DROP OFF, PROCEED AND PASS TEMBISA HOSPITAL DROP OFF, PROCEED AND JOIN BRIAN MAZIBUKO STREET, PROCEED STRAIGHT INTO TEMBISA OAKMOOR TAXI RANK DROP OFF AND LOAD.

RETURN BACK THE SAME ROUTE.

7.1.1.4 DENNEBOOM STATION MAIN TAXI RANK (Origin), NELLMAPIUS\EXT1,2,3,4 (Destination) -GPTSHMATA1916(1001MY1001PO00052312)FROM DENNEBOOM STATION MAIN TAXI RANK .TURN LEFT INTO MASAKHANE ROAD,JOIN SIMON VERMOOTEN ROAD,DROP OFF AND LOAD,TURN LEFT INTO PRETORIA ROAD,TURN LEFT INTO LOV DRIVE AVENUE INTO NELLMAPIUS. DROP OFF AND LOAD.

RETURN BACK THE SAME ROUTES.

- 7.1.1.4 DENNEBOOM/MAMELODI EAST TAXI RANK (Origin), Cullinan (Oak Ave & R513) (Destination) -GPTSH(MATA)1930(1001QA1000Q210120460)FROM DENNEBOOM/ MAMELODI EAST TAXI RANK LOAD, TURN RIGHT INTO TSAMAYA ROAD, PROCEED AND TURN LEFT INTO BAVIAAN ROAD, PROCEED AND RIGHT INTO CULLINAN ROAD, PROCEED STRAIGHT INTO CULLINAN SHOPPING CENTRE DROP OFF AND LOAD,AND RETURN BACK SAME ROUTE TO DENNEBOOM /MAMELODI EAST TAXI RANK.
- 7.1.1.4 DENNEBOOM STATION MAIN TAXI RANK (Origin), DENNILTON MAIN TAXI RANK\* (Destination) -GPSTH(MATA)1933 (1001MY10020G00170533)FROM DENNEBOOM/ MAMELODI EAST TAXI RANK LOAD, TURN RIGHT INTO TSAMAYA ROAD, PROCEED AND TURN LEFT INTO BAVIAAN ROAD, PROCEED STRAIGHT AND JOIN MOLOTO, PROCEED AND PASS MOLOTO VILLAGE, PROCEED AND TURN LEFT INTO KWAMHLANGA TAXI RANK, OFF LOAD AND RETURN BACK TO MOLOTO ROAD, PROCEED AND TURN RIGHT INTO DENNILTON ROAD, PROCEED AND OFFF LOAD AT MOTHETSI SHOPPING CENTER, PHILADELPHIA HOSPITAL, TURN RIGHT INTO VERINA ROAD, TURN LEFT INTO DENNILTON TAXI RANK, OFFLOAD AND LOAD.

RETURN BACK SAME ROUTE TO DENNEBOOM /MAMELODI EAST TAXI RANK.

7.1.1.4 DENNEBOOM\MAMELODI MAIN TAXI RANK (Origin), CENTURION TAXI RANK (Destination) -GPTSH(MATA)1935(1001P91001KT00170561)ALTERNATIVE: From N1 turn left into Rigel Avenue, turn right into Rigel Avenue proceed straight and turn left into Nepture street proceed and turn left into Orion street and turn right into Muskejaad street proceed turn right into Cliff street proceed into Skilpal street proceed and turn left into Elephant street proceed and turn left into Cliff street.

Proceed and off rand into Delmas Road turn right into Hans strydom proceed and join M10 Sunderland Ridge turn left into Kruger Avenue turn right into Hofmeyer turn left into Botha Avenue proceed and turn right into M19 Cantonment Road.

Proceed and join Rabie proceed and turn left into Jean Avenue proceed and turn right into Hendrick Verwoed Avenue. Proceed and turn left into Embarkment road proceed and turn right into Gordon Hood and turn left into Heuwel Avenue proceed and turn right into Mike Crawford street proceed into Centurion taxi rank. RETURN ROUTE FROM CENTURION TO MAMELODI

Nellmapius to John Voster.

From Centurion main taxi rank proceed and turn right into South street proceed and turn right into Heuwel street proceed and turn left into John Voster proceed and turn left into Nellmapius road proceed straight pass R21 proceed and turn left into Delmas Road proceed and turn right into N1 north proceed and join N4 proceed and turn left into Water Meyer proceed and join Watloo Road proceed and turn right into Tsamaya Road, proceed and turn right into Denneboom main taxi rank.

7.1.1.4 Silverton (Old Pretoria Rd) (Origin), EASTLYN PLAZA MAIN TAXI RANK (Destination) -

GPTSH(MATA)1936(1000PH1001TZ00170565)From Silverton station on Moreleta street proceed straight towards west turn right into Dykor street proceed straight, turn left into Stormvoel street proceed straight turn right into Malgas road and turn left into East Lynn taxi rank. Drop off and load all the way.

B. From Silverton station on Moreleta street towards west proceed straight turn right into Cresswell street proceed turn left into koedoespoort street proceed straight into Baviaanspoort road and turn left into Malgas street and turn left into East Lynn taxi tank. Drop off and load all the way.

7.1.1.4 Silverton (Old Pretoria Rd) (Origin), Silverton (Old Pretoria Rd) (Destination) -

GPTSH(MATA)1937(1000PH1000PH00170570)FROM SILVERTON RAILWAY STATION TO AROUND SILVERTON AREA

From Silverton station on Moreleta street towards west proceed straight turn left into Cresswell street proceed turn right into Pretoria Road proceed straight turn left into Cussonia street proceed straight turn left into Onida street proceed join Fakkel street proceed straight turn left into Moreleta street to Silverton station load and off load. Drop off and load all the way.

B. From Silverton station on Moreleta street toward west into Dykor street proceed straight turn left into Pretoria street proceed and turn right into Fakkel street proceed and turn left into President street proceed straight turn left into Van wyk

street proceed straight turn left into Jansmyn street proceed and turn right into Fountain street proceed turn left into Moreleta street. Proceed up to Silverton station informal taxi rank, drop off and load all the way.

7.1.1.4 DENNEBOOM\MAMELODI MAIN TAXI RANK (Origin), DE LA REY (Lyttleton Manor) (Destination) -

GPTSH(MATA)1938(1001P91372YD00170574)ALTERNATIVE From Denneboom - Simon Ver Mooten turn left proceed - drop and load on corner Hans Strydom (M10) and R104 ( Bronkhorstpruit) proceed straight drop and load into Mooiplaas A.H. proceed into Pienaarspoort A.H. area drop and load proceed and turn right on R515 (R25) Kempton park.

Proceed into Bapsfontein A.H. Road. Proceed drop & load in Donkerhoek A.H. area proceed drop/load in Boschkop A.H. area proceed drop/load in Kanana informal settlement area.

Proceed and turn left into R25 drop/load on Rietfontein A.H. area proceed drop/load in Dorstfontein A.H. area proceed drop/load in Vaalbank A.H. area. Proceed and turn left into Dela Ray street proceed turn right into Lamhan street informal taxi rank.

Return the same route drop off and load all the way.

**RETURN ROUTE** 

From Onbekend informal taxi rank proceed straight on R25 Bronkhorstpruit Road proceed and pass corner M6 and R25 informal taxi rank proceed on R25 north and turn left into R515 (R25) proceed and turn left into R104 proceed and turn right into Hans Strydom proceed into Mamelodi East taxi rank drop off and load all the way.

7.1.1.4 DENNEBOOM/MAMELODI EAST TAXI RANK (Origin), SOSHANGUVE (SOSHANGUVE) (Destination) -GPTSH(MATA)1936A(1001QA1000MW00170899)From Denneboom Taxi Rank in Mamelodi via Stormvoel Road into N1 High way join to Bakwena Platinum Road- join Mabopane High Way (R80) – join Commissioner Street- proceed and turn right into Buitekant Street – proceed and turn left into Rietgat Taxi Rank and back to Mamelodi using the same route off loading only.

From Rietgat Taxi rank in Soshanguve- turn right into Buitekant Street- proceed into Commissioner Street - join Mabopane High Way (R80) join Bakwena Platinum Road join N1 High Way into Stormvoel Road turn right into Denneboom Taxi rank off loading only and return back to Soshanguve using the same route. ALTERNATIVE ROUTE

From Denneboom Taxi Rank in Mamelodi turn left into Stormvoel road, proceed with Stormvoel road, turn right into N1 Pietersburg High Way proceed and turn left into Walmanstal R163 road proceed and turn right into Hammanskraal R101 road, turn right into Rooival R101 road proceed and turn right into Soutpans M35 road, proceed and turn left into Soshanguve road and turn right into Commissioner road proceed and turn right into Buitekant Street proceed and turn left into Rietgat Taxi Rank in Soshanguve and return using the same route( back to denneboom taxi rank) in Mamelodi.

- 7.1.1.4 MAMELODI EAST TEMPORARY ALLOCATED TAXI RANK (Origin), ROSSLYN MAIN TAXI RANK (Destination) -GPTSH(MATA)1931A1(10024D1001Q600170903)From Mamelodi East informal Taxi Rank join Baviaan Road proceed and turn left into Zambezi/ cullinan Road proceed, drop and load at Baviaanspoort, kameeldrift, Zambezi Shopping mall, kolonade, Sinoville proceed and turn right into Lavender road, turn left into Onderstepoort, proceed and pass Akasia proceed and join Brits Road proceed and join Rosslyn road proceed and turn left into Rosslyn Shopping Centre proceed and turn left into Rosslyn Taxi Rank drop and load all the way.
- 7.1.1.4 DENNEBOOM STATION MAIN TAXI RANK (Origin), Ga-Kgapane (Duiwelskloof) (Destination) GPTSH(MATA)1939(1001MY1208Q810278267)DENNEBOOM /MAMELODI EAST TAXI RANK. GA-KGAPANE MAIN TAXI RÀNK FROM DENNEBOOM/MAMELODI EAST TAXI RANK, LOAD, TURN LEFT INTO TSAMAYA ROAD, PROCEED STRAIGHT AND JOIN STORMVOEL ROAD, TURN RIGHT INTO N1 NORTH, OFFRAMP INTO TZANEEN ROAD, PROCEED AND PASS PIETERSBURG, TURN RIGHT INTO SOLOMON DALE ROAD, PROCEED AND PASS MOEKETSI RAILWAY STATION, JOIN DUIWELKLOOF ROAD, TURN LEFT INTO MODJADJI DRIVE TURN LEFT INTO GA-KGAPANE MAIN TAXI RANK. OFF-LOAD AND LOAD. RETURN BACK SAME ROUTE TO DENNEBOOM /MAMELODI EAST TAXI RANK.

1) AOGPGP01292	51 2) Frans Norman Lebethe 4307195464	0813) 7288 ZONE 6, GARANKUWA, PRETORIA, 02	208
3		Ga-Rankuwa United Taxi Association	
<ol><li>not available</li></ol>	New OL	5) 1 x 15 (Seating)	
6)		Gazette Number: GPGTSHW954 (31 Jan 2020	))

7.1.) Proposed List of Routes

7.1.1.2. GA-RANKUWA MAIN TAXI RANK (Origin), Bloed Street Taxi Rank(Pretoria) (Destination) -

<sup>7.1.1.)</sup> Minibus taxi-type service

<sup>7.1.1.1.</sup> Ga-Rankuwa Zone1 (Ga Rankuwa) (Origin), Soshanguve (Northern Pretoria) (Destination) -GPTSH(GUTA)4006(12062012055T00202094)GARĂNKUWA TAXI RANK TO SOSHANGUVE:FROM GARANKUWA TAXI RANK AND GEORGE MUKHARI HOSPITAL LOAD AND TURN LEFT PASS MEDUNSA AND MEDUNSA STATION.PROCEED AND TURN LEFT INTO (M17) DROP OFF/LOAD.PROCEED INTO EXTENSION 10 AND 11 DROP OFF/LOAD. PROCEED INTO T.T EXTENSIÓN DROP OFF/LOAD. PROCEED INTO SOSHANGUVE EXT UU AND WW DROP OFF/LOAD. PROCEED TURN LEFT INTO BUITEKANT ROAD (LEBALENG) DROP OFF/LOAD PROCEED, TURN LEFT INTO SOSHANGUVE BLUE MAIN TAXI RANK DROP OFF/LOAD TURN BACK SAME ROUTE TO GARANKUWA TAXI RANK AND GEORGE MUKHARI HOSPITAL.

GPTSH(GUTA)4013(10021A10010O00202146)From Ga-rankuwa taxi rank to Pretoria Bloed Street Taxi rank via Rosslyn, Orchards, Chantelle, WonderPark, Tereza Park, PTA North, Wonderboom, Park town, DF Malan, Capital Park, Paul Kruger St, Andries St, Vermeulen St, Du Toit St, Bloed Street Taxi Rank and Back.

- 7.1.1.3. Ga-Rankuwa Taxi Rank(Ga-Rankuwa) (Origin), Van Der Waldt & Bloed (Van Der Waldt & Bloed) (Destination) -GPTSH(GUTA)4014(1000ZJ1000LF00202147)From Ga-Rankuwa taxi Rank to Pretoria Taxi Rank (Van der Walt Street) via Rosslyn, Orchards, WonderPark via R80, VanderHoff St, Marabastad to Pretoria Taxi Rank-Van Der Walt Street and return.ALTERNATIVE 1. From Ga-Rankuwa taxi Rank through Klersroord, Wonderboom, D.F. Malan drive, Boom Street, Schubart street, Paul Kruger, Andries street, into Vermeulen Street, Beatrix Street, Du Toit street into Bloed Street to Bloede Street Taxi Rank and Back.
- 7.1.1.4. Ga-Rankuwa NU (Brits Rural) (Origin), Mahikeng Taxi Rank (Destination) -GPTSH(GUTA)4001(1201FP6000YX10152885)FROM GA-RANKUWA TAXI RANK TURN LEFT INTO PILANE STREET. PROCEED STRAIHGT AND TURN LEFT INTO KGWARE ROAD (M21), TURN RIGHT INTO (OLD N4) ROAD, PROCEED TO SPOORWEG R566,TURN RIGHT HERWOED(R511),TURN LEFT PIENAAR STREET,TURN LEFT DEWITS STREET INTO BRITS TAXI RANK OFFLOAD/LOAD BACK INTO RUGTER STREET, TURN RIGHT INTO(N4) PROCEEDTHROUGH SHELL ULTRA CITY MARIKANA TOLL PLAZA OFF RAMP(R30), NELSON MANDELA DRIVE,TURN RIGHT BOSCH STREET,PROCEED TURN LEFT.PRESS MBEKI STREET STRAIGHT INTO RUSTERNBURG TAXI RANK OFFLOAD /LOAD AND BACK INTO WATSONIA STREET, BACK INTO RUSTERNBURG KLOOF(N4), PROCEED STRAIGHT MOGWASE (R566)HIGHWAY LOST CITY (R566) PROCEED STRAIGHT INTO SWARTRUGENS (N4), TURN INTO (R509) PROCEED STRAIGHT TO TAXI RANK OFFLOAD, PROCEED STRAIGHT INTO (N4) HIGHWAY MAIN STREET TO MAFIKENG TURN LEFT GERRIT MARITS , TURN LEFT TO SHIPPART STREET (R49) TURN RIGHT INTO RISSIK STREET INTO MAFIKENG TAXI RANK AND RETURN THE SAME THE SAME ROUTE.
- 7.1.1.5. Ga-Rankuwa NU (Brits Rural) (Origin), Mahikeng Taxi Rank (Destination) -GPTSH(GUTA)4001A1(1201FP6000YX10152886)FROM GARANKUWA TAXI RANK THROUGH PILANE STREET TURN LEFT KGWARE ROAD ,JUMP OLD (N4) HIGHWAY ,DE WILD (R566) ROAD PROCEED STRAIGHT BRITS (R512) ROAD PROCEED STRAIGHT MARIKANA TOLL PLAZA ,PROCEED STRAIGHT RUSTERNBURG (R513) TURN LEFT KOSTER ROAD (R52) PROCEED STRAIGHT LICHTENBURG(R503) TURN RIGHT RISSIK STREET TURN RIGHT GERRIT MARITS(R18) DRIVE PROCEED STRAIGHT TURN LEFT ROOIGROUND (ITSOSENG)DRIVE TURN RIGHT BAKERVILLE (505) ROAD TURN RIGHT INTO SHIPPORT (R49) TURN LEFT INTO SLURRY ROAD INTO MAFIKENG TAXI RANK OFFLOAD/LOAD BACK INTO MOFOLO STREET LEFT INTO VALLEY STRAIGHT PROCEED TO MMABATHO TAXI RANK OFFLOAD/LOAD RETURN THE SAME ROUTE.
- 7.1.1.6. Ga-Rankuwa NU (Brits Rural) (Origin), Rustenburg Taxi Rank(Rustenburg) (Destination) -GPTSH(GUTA)4002(1201FP6000YJ10152887)FROM GARANKUWA TAXI RANK TURN LEFT INTO PILANE STREET TURN LEFT INTO KGWARI ROAD (M21),TURN RIGHT INTO DE WILD (R566) ROAD PROCEED STRAIGHT BOKFONTEIN STREET TURN LEFT(R30) ROAD TURN RIGHT INTO (N4) FREEWAY NEXT TO SHELL GARAGE POROCEED STRAIGHT MOOI NOOI TOLL PLAZA,PROCEED INTO (N4) HIGHWAY INTO (R30) ROAD TURN LEFT ENGINE GARAGE ,LEFT INTO NELSON MANDELA DRIVE, STRAIGHT BETWEEN TWO BP GARAGE TURN LEFT,INTO MALAN STREET LEFT INTO RUSTERNBURG TAXI RANK OFFLOAD/LOAD AND RETURN THE SAME ROUTE.
- 7.1.1.7. Ga-Rankuwa NU (Brits Rural) (Origin), Rustenburg Taxi Rank(Rustenburg) (Destination) -GPTSH(GUTA)4002A1(1201FP6000YJ10152888)FROM GARANKUWA TAXI RANK MOLOTLE STREET TURN LEFT PILANE STREET, TURN LEFT INTO KWARI ROAD(M21) PROCEED UP TO SKIETFONTEIN BUTCHERY TURN RIGHT INTO SILKAATSNEK STREET TURN LEFT XANADU ROAD(R512) PELINDABA TOLL PLAZA BROEDESTROOM ROAD(R512) TURN LEFT INTO (R512) TUNNEL PROCEED STRAIGHT NEXT TO IFAFA MALL TURN LEFT ECO-PARK STREET TURN RIGHT INTO (R512) TUNNEL PROCEED STRAIGHT NEXT TO IFAFA MALL TURN LEFT ECO-PARK STREET) TURN RIGHT WESTLAKE STREET PROCEED STRAIGHT INTO RIETFONTEIN(CHARLES STREET) TURN RIGHT INTO BYEKOS STREET (R514) BEETHOVEN STREET (R511) TURN LEFT RUSTERNBURG ROAD THEN INTO SCOTT STREET HAKUNA MATATA TUNNEL NEXT TO ENGINE GARAGE PROCEED STRAIGHT(R512) ROAD TYHEN INTO MOOI NOOI ROAD(R104),BUFFELSFONTEIN STREET INTO MAJAKANENI STREET STRAIGHT INTO ELANDSDRIF ROAD (R104) AND PROCEED ALONG (R104) INTO (N4) FREEWAY OFFRAMP.TURN INTO VALENCIA STREET(R24) TURN RIGHT WATERVAL ROAD (R30) TURN LEFT MOLEM STREET INTO NELSON MANDELA DRIVE TURN RIGHT MALAN STREET LEFT INTO RUSTERNBURG TAXI RANK OFFLOAD/LOAD RETURN THE SAME ROUTE.
- 7.1.1.8. Ga-Rankuwa NU (Brits Rural) (Origin), Brits Taxi Rank (Destination) -GPTSH(GUTA)4004(1201FP1000Z800152889)FROM GOERGE MUKHARI HOSPITAL TAXI RANK LOAD, TURN RIGHT INTO PILANE STREET AND LEFT PROCEED STRAIGHT AND TURN LEFT INTO KGWARE ROAD PROCEED AND TURN RIGHT INTO (R566) PROCEED STRAIGHT INTO INDUSTRIAL SITE TURN RIGHT INTO KROKODIL DRIFT AVENUE PROCEED AND TURN RIGHT INTO PIET-PRETORIUS STREET PROCEED AND TURN LEFT INTO TARF STREET PROCEED AND TURN LEFT INTO MARTHINUS RUS STREET DROP OFF PROCEED TURN RIGHT INTO BRITS HENDRICK VERWOED AVENUE PROCEED STRAIGHT AND TURN RIGHT INTO BRITS MAIN TAXI RANK DROP OFF GO BACK AND JOIN CROCODILE, TURN RIGHT PROCEED, TURN LEFT INTO PIENAAR STREET BRITS C.B.D DROP OFF PROCEED AND TURN LEFT INTO BEHRENSSTREET PROCEED TURN RIGHT INTO BEHRENS GARAGE ,TAXI RANK DROP OFF/LOAD TURN RIGHT INTO BEHRENS STREET TURN LEFT INTO RAILWAY STREET PROCEED AND TURN RIGHT INTO RAILWAY LINE, TURN LEFT INTO TOM STREET

PROCEED, STOP SIGN TURN INTO CAREL STREET PROCEED AND TURN LEFT INTO CROCODILE STREET PROCEED, ROBOT TURN RIGHT INTO HENDRIK VERWOED AVENUE GO BACK TO GARANKUWA USING THE SAME ROUTE.

- 7.1.1.9. Ga-Rankuwa NU (Brits Rural) (Origin), Mabopane railway Station Taxi Rank(Brits) (Destination) -GPTSH(GUTA)4005(1201FP1000ZC00152890)FROM GARANKUWA TAXI RANK, LOAD, TURN LEFT INTO MOLOTLEGI STREET, TURN RIGHT INTO GARANKUWA SHOPPING COMPLEX. DROPOFF/LOAD, TURN INTO Various ZONES (1,2,3,4,5,6,7,8,15RDP,16 & 20) TURN BACK INTO MOLOTLEGI STREET PROCEED AND TURN RIGHT INTO LUCAS MANGOPE DRIVE (M21) DROP OFF/LOAD PROCEED THROUGH TSUNAMI VILLAGE.DROP OFF/LOAD PROCEED INTO UNIT 17 DROP OFF/LOAD PROCEED INTO GARANKUWA INDUSTRIAL SITE DOP OFF/LOAD.PROCEED INTO HEBRON DROP OFF/LOAD PROCEED INTO ODI HOSPITAL DROP OFF/LOAD. PROCEED STRAIGHT WITH ODINBURG ROAD, PROCEED TO KLIPGAT TAXI RAK OFFLOAD, BACK TO ODINBURG ROAD TURN LEFT TO ODI PRESON STREET, TURN BACK INTO LUCAS MANGOPE DRIVE PROCEED INTO MORULA SUN DROP OFF/LOAD,PROCEED INTO MABOPANE TOWNSHIP DROP OFF/LOAD PROCEED TURN LEFT INTO LUCAS MANGOPE ROAD DROP OFF/LOAD PROCEED TO LEBANON STREET. TURN RIGHT INTO MORULA SUN DROP OFF/LOAD,PROCEED INTO MABOPANE TOWNSHIP DROP OFF/LOAD PROCEED TURN LEFT INTO LUCAS MANGOPE ROAD DROP OFF/LOAD PROCEED TO LEBANON STREET. TURN RIGHT INTO NGAKA MASEKO HIGH SCHOOL, DROP OFF/LOAD PROCEED TURN RIGHT MATHLENG STREET ,DROP OFF/LOAD PROCEED INTO SIAMISANG PRIMARY SCHOOL DROP OFF/LOAD. PROCEED AND TURN RIGHT AND LEFT DROP OFF/LOAD PROCEED INTO MABOPANE SHOPPING COMPLEX DROP OFF. PROCEED AND TURN RIGHT INTO MABOPANE STATION TAXI RANK.DROP OFF/LOAD TURN BACK THE SAME ROUTE TO GARANKUWA.
- 7.1.1.1 Ga-Rankuwa NU (Brits Rural) (Origin), BLOED STREET TAXI RANK (Destination) -GPTSH(GUTA)4007(1201FP1001O510152891)FROM GARANKUWA HOSPITAL TAXI RANK INTO PILANE PILANE STREET,TURN RIGHT INTO MOLOTLEGI,TURN RIGHT INTO(R566)ROSSLYN ROAD PROCEED STRAIGHT,TURN RIGHT INTO DOREEN ROAD(M20) SPAR COMPLEX.TURN LEFT TO DAAN DE WET NEL DRIVE INTO FIRST STREET TO PRETORIA NORTH INTO GERRIT MARITZ, TURN RIGHT KOOS DE LANEY DROP OFF/LOAD TURN LEFT PRESIDENT STEYN,TURN RIGHT TO RACHEL DE BEER STREET DROP OFF/LOAD,PAUL KRUGER TO WONDERBOOM DROP OFF/LOAD, DF MALAN(M1) DRIVE.TURN LEFT TO LAVENDER DRIVE,MAKRO TO LOUIS TRIECHARTT STREET, TO FRED NICHOLSON STREET, FRANCINAHSTREET, VOORTREKKER STREET, Y-JUNCTION,HF VERWOED STREET TO VOORTREKKER STREET(M5), DR SAVAGE STREET,SOUTPANSBERG STREET,BOOM STREET DROP OFF/LOAD AND TURN RIGHT INTO PRINSLOO STREET,TURN LEFT TO VAN DER WALDT STREET AND TO BLOED STREET TAXI RANK.

7.1.1.1 Ga-Rankuwa NU (Brits Rural) (Origin), Mothutlung Taxi Rank(Brits) (Destination) -GPTSH(GUTA)4003(1201FP10010C00152892)FROM GARANKUWA OK TAXI RANK,LOAD,TURN RIGHT AND LEFT INTO KGWARE ROAD PROCEED STRAIGHT INTO ZONE 16,JEALOUS DOWN TURN RIGHT PROCEED-STRAIGHT INTO MMAKAU DROP OFF AND LOAD,PROCEED STRAIGHT TO MOUMONG DROP OFF/LOAD TURN RIGHT INTO MOTHUTLUNG DROPOFF/LOAD,PROCEED TO ENGEN GARAGE TURN LEFT DROP OFF/LOAD. PROCEED STRAIGHT AND TURN RIGHT DROP OFF/ LOAD,PROCEED STRAIGHT TO STOP SIGN,TURN RIGHT DROP OFF/LOAD.PROCEED STRAIGHT BACK TO GARANKUWA SAME ROUTE.

3) STAND NO 4055, WINTERVELDT, TSHWANE, 0198

Gazette Number: GPGTSHW954 (31 Jan 2020)

SIMUNYE TAXI ASSOCIATION

5) 1 x 15 (Seating)

1) AOGPGP0129251 2) EZEKIEL TSHEPO MASANGO 6 7002055702087

4) not available New OL

6)

7.1.) Proposed List of Routes

7.1.1.) Minibus taxi-type service

- 7.1.1.1 PRETORIA BLOED STREET MAIN TAXI RANK (Origin), Marapyane (Dr J S Moroka Rural) (Destination) -GPTSH(SITA)3403(10010L8201M610120853)FROM PRETORIA BLOED WEST TAXI RANK LOAD, TURN LEFT INTO VAN DER WALT AND TURN RIGHT INTO BOOM STREET, TURN LEFT INTO DR SALVAGE, PROCEED STRAIGHT INTO SOUTPAN ROAD, TURN LEFT INTO C.R. SWART AVENUE, TURN RIGHT INTO STORMVOEL, TURN LEFT INTO N1 NORTH, OFF RAMP INTO PIENAARS RIVER TURN RIGHT INTO RUST DER VENTER, TURN LEFT INTO PANKOP VILLAGE, OFF LOAD, PROCEED STRAIGHT UNTIL PHAKE VILLAGE, OFF LOAD PROCEED STRAIGHT UNTIL MAMEHLAKE VILLAGE, OFF LOAD PROCEED STRAIGHT UNTIL NOKANENG VILLAGE OFF LOAD, PROCEED UNTIL SIABE VILLAGE OFF LOAD PROCEED STRAIGHT AND TURN RIGHT INTO MARAPIYANE TAXI RANK, OFF LOAD AND LAOD AND RETURN BACK THE SAME ROUT UNTIL PRINSLOO STREET. TURN RIGHT INTO BLOED STREET TURN RIGHT INTO RIET STREET, TURN RIGHTI INTO WALKER STREET TURN INTO SCHEIDING STREET AND PROCEED STRAIGHT INTO BOSMAN STREET OFF LOAD AND TURN LEFT INTO BLOED STREET PROCEED STRAIGHT AND TURN RIGHT INTO JERUSALEM STREET OFF LOAD AND TURN RIGHT INTO BOOM STRRET TURN LEFT INTO POTGIETER STREET, PROCEED INTO BELL OMBRE STREET OFF LOAD AND RETURN TO BOOM STREET TURN RIGHT INTO BLOED WEST TAXI RANK.
- 7.1.1.2. BELLE OMBRE MAIN TAXI RANK (Origin), Giyani Taxi Rank (Destination) -

GPTSH(SITA)3402(1001R95001EP10120852)FROM GIYANE TAXI RANK LOAD, TURN RIGHT INTO SHIRBART

STREET, TURN LEFT INTO SCHOEMAN STREET, JOIN N1 NORTH, PROCEED STRAIGHT INTO BAKWENA PLAZA TOLL GATE, PROCEED STRAIGHT INTO CAROUSEL PLAZA, TURN LEFT INTO R101 IN VAN RENSBURG, PROCEED STRAIGHT INTO PHIPHIRUST, PROCEED ON N1 THROUGH PIETERSBURG, OFF RAMP INTO GROBLERS STREET TURN LEFT INTO MARKET STEET, JOIN N1 STREET TO MATOKS, OFF LOAD AT MASUBELELE TAXI RANK PROCEED STRAIGHT INTO RAMOKGOPA ROAD, OFF RAMP INTO MOEKETSI ROAD, JOIN R81, PROCEED STRAIGHT INTO GIYANE SHELL GARAGE AND PROCEED STRAIGHT INTO GIYANE TAXI RANK OFF LOAD AND LOAD AND RETURN BACK SAME ROUTE UNTIL N1, JOIN N2 NORTH PRETORIA STREET AND TURN LEFT INTO NELSON MANDELA DRIVE, TURN RIGHT INTO SKINNER STREET, TURN LEFT INTO ANDRIES STREET, TURN RIGHT INTO SCHEIDING STREET, TURN RIGH INTO BOSMAN STREET OFF LOAD, TURN LEFT INTO PRETIORIUS STREET, TURN RIGHT INTO POTGIETER STREET, OFF LOAD AT BELLE OMBRE TAXI RANK.

- 7.1.1.3. BELLE OMBRE MAIN TAXI RANK (Origin), Burgersfort Taxi Rank (Destination) -GPTSH(SITA)3401(1001R95000ZA10120851)FROM BELLE OMBRE RANK LOAD, TURN RIGHT INTO SHUBART STREET, TURN LEFT INTO SCHOEMAN STREET AND JOIN N4, PROCEED STRAIGHTAND OFF RAMP IN MIDDLEBURG R35, TURN RIGHT INTO ROSENEKAL OFF LOAD, PROCEED STRAIGHT ON R555, TO STEEL POORT OFF LOAD, TURN RIGHT INTO R37, PROCEED STRAIGHT AND TURN LEFT INTO BURGERSFORT TAXI RANK DROP OFF AND LOAD AND RETURN BACK SAME ROUTE STRAIGHT INTO PRETORUIS STREET TURN LEFT INTO MANDELA STREET AND TURN RIGHT INTO SKINNER STREET, AND TURN RIGHT INTO ANDRIES STREET, TURN RIGHT INTO SCHEIDING STREET,AND TURN RIGHT INTO BOSMAN STREET, OFF LOAD AND TURN LEFT INTO PRETORIUS STREET, TURN RIGHT INTO POTGIETER STREET AND PROCEED STRAIGHT INTO POTGIETER STREET AND PROCEED STRAIGHT INTO BELLE OMBRE TAXI RANK
- 7.1.1.4. HAMMANSKRAAL/KOPANONG MAIN TAXI RANK (Origin), Marapyane (Dr J S Moroka Rural) (Destination) -GPTSH(SITA)3304(1001Q08201M610195969)FROM HAMMANSKRAAL TAXI RANK TURN LEFT INTO MAMAKARA ROAD. TURN LEFT INTO RUSTE IWTER ROAD, TURN RIGHT INTO PANKOP ROAD, OFFLOAD AND PROCEED AND OFFLOAD IN PHAKE, PROCEED TO MAMETHLAKE AND OFFLOAD, PROCEED TO NOKENG AND OFFLOAD, TURN LEFT TOWARDS GA-SEABE AND OFFLOAD, TURN RIGHT TOWARDS GREENSIDE OFFLOAD AND PROCEED TO MARAPYANE, TURN RIGHT INTO MARAPYANE TAXI RANK OOFLOAD AND LOAD. RETURN THE SAME WAY BACK TO HAMMANSKRAAL TAXI RANK.
- 7.1.1.5. BELLE OMBRE MAIN TAXI RANK (Origin), Giyani Taxi Rank (Destination) -GPTSH(SITA)3305(1001R95001EP10195971)FROM BELLE OMBRE TAXI RANK LOAD, TURN RIGHT INTO SCHUBART STREET, TURN LEFT INTO SCHOEMAN STREET, PROCEED STRAIGHT AND JOIN N1 NORTH, PROCEED STRAIGHT INTO BAKWENA PLAZA TOLL GATE, PROCEED STAIGHT INTO CAROUSEL PLAZA, TURNLEFT INMTO R101, IN VAN RENSBURG, PROCEED STRAIGHT INTO PHIPHIRUST, PROCEED STRAIGHT ON N1 THROUGH PIETERSBURG, OFF RAMP INTO GROBLERS STREET, TURTNNLEFT INTO MARKET STREET, PROCEED STAIGHT AND JOIN N1, TO MATOKS DROP OFF, AT MASUBELELE TAXI RANK, PROCEED STRAIGHT WITH RAMPOKGOPA ROAD.OFF RAMP INTO MOEKETSI ROAD PROCEED STRAIGHT AND JOIN R81, PROCEED STRAIGHT INTO GIYANE SHELL GARAGE DROP OFF, PROCEED STRAIGHT INTO GIYANE TAXI RANK DROP OFF AND LOAD. RETURN ROUTE: RETURN BACK SAME ROUTE UNTIL N1, PROCEED STRAIGHT AND JOIN N1, PROCEED STRAIGHT AND JOIN TO BELLE NM2 NORTH, NORTH PRETORIA STREET, TURN LEFT INTY ONELSON MANDELA DRIVE, TURN RIGHT INTO SKINNERT STREET, TURN LEFT INTO ANDRIES STREET, TURN RIGHT INTO SCHEIDING STREET.TURN RIGHT INTO BOSMAN STREET.DROP OFF.TURN LEFT INTO PRETOIUS
- 7.1.1.6. BELLE OMBRE MAIN TAXI RANK (Origin), Hoedspruit (Drakensberg Rural) (Destination) -GPTSH(SITA)3302(1001R95209C510195973)FROM BELLE OMBRE TAXI RANK LOAD, TURN LEFT INTO BOOM STREET, PROCEED AND JOIN EDMOND STREET, TURN RIGHT INTO MANDELA DRIVE, TURN LEFT INTO SCHOEMAN STREET AD JOIN N14 HIGH WAY TOWARDS WITBANK AND TURN LEFT INTO BELLFAST AND RIHGT INTO DULLSTROOM ROAD AND PROCEED LYDENBURG, PROCEED TO OHRIGSTAD, PROCEED AND PASS THROUGH JG STRYDOM TUNNEL AND LEFT INTO TZANEEN ROAD, TURN LEFT INTO THE OAKS TAXI RANK FOOLOAD AND LOAD, RETURN THE SAME ROUTE UNTIL N4 AND JOIN PRETORIA STREET, TURN LEFT INTO PRISLOO STREET, TURN RIHGT NITO READ STREET, TURN RIGHT INTO WALKER STREET STREET THEN PROCEED INTO AND RIGHT INTO SCHEDING STREET, PROCEED INTO BOSMAN STREET, OFFLOAD AND TURN LEFT INTOBLOED STREET AND RIGHT INTO JERUSALEM STREET, OFFLOAD AND TURN RIGHT INTO BOOM STREET, TURN LEFT INTO POTGIETER STREET AND STRAIGHT INTO BELLE OMBRE TAXI RANK OFFLOAD AND LOAD.

STREET, TURN RIGHT INTO POT GIETER STREET, DROP OFF AT BELLE OMBRE TAXI RANK.

- 7.1.1.7. HAMMANSKRAAL/KOPANONG MAIN TAXI RANK (Origin), Marapyane (Dr J S Moroka Rural) (Destination) -GPTSH(SITA)3304A(1001Q08201M610196053)FROM HAMMANSKRAAL TAXI RANK TURN LEFT INTO MAMAKARA ROAD. TURN RIGHT INTO R101, PROCEED STRAIGHT AND JOIN PIENAARS, TURN RIGHT INTO RUST DE WINTER ROAD, TURN LEFT INTO PANKOP ROAD, PROCEED STRAIGHT OFF LOADING AND LOAD ALL THE WAY UNTIL MARAPYANE TAXI RANK OFF-LOAD AND LOAD AND BACK THE SAME ROUTE.
- 7.1.1.8. BLOED STREET TAXI RANK (Origin), NATALSPRUIT HOSPITAL TAXI RANK (Destination) -GTSH(SITA)3306(10010510024510197754)FROM BLOED MALL TAXI RANK TURN RIGHT INTO BLOED STR, AND

TURN LEFT INTO THABO SEHUME (ANDRIES) STR. PROCEED INTO NELSON MANDELA DRIVE, JOIN M3, JOIN N14 AT THE TRAFFIC LIGHTS TURN RIGHT, IMMEDIATELY TURN LEFT INTO N14. PROCEED INTO N1(JHB) PROCEED ALONG N1 (JHB) INTO N3, TURN LEFT INTO OLD HEIDELBURG RD, AND TURN RIGHT INTO BLACK REEF RD. TURN RIGHT, PROCEED WITH BLACK REEF RD. JOIN KGOTSO STR, PROCEED INTO NATALSPRUIT TAXI RANK DROP –OFF AND LOAD. RETURN THE SAME ROUTE.

ALTERNATIVE ROUTE: FROM BLOED MALL TAXI RANK TURN RIGHT INTO BLOED STR, AND LEFT INTO THABO SEHUME (ANDRIES) STR. PROCEED INTO NELSON MANDELA DRIVE, JOIN R21. PROCEED AND JOIN R24 (JHB) JOIN N3. TURN LEFT INTO OLD HEIDELBURG RD, AND TURN RIGHT INTO BLACK REEF RD, TURN RIGHT . PROCEED WITH BLACK REEF RD. JOIN KGOTSO STR, PROCEED INTO NATALSPRUIT TAXI RANK DROP-OFF AND LOAD.

## 7.1.1.9. BLOED STREET TAXI RANK (Origin), Esangweni (Esangweni) (Destination) -

GTSH(SITA)3307(1001051000JB10197755)FROM BLOED MALL TAXI RANK TURN RIGHT INTO BLOED STR, AND TURN LEFT INTO SCHUBART STR. PROCEED TO CORRECTIONAL SERVICES. PROCEED WITH BEN SCHOEMAN HIGHWAY. JOIN N14, PROCEED INTO N1(JHB) OFF –RAMP INTO ALLAN ROAD. PROCEED INTO MODDERFONTEIN RD. PROCEED AND TURN LEFT INTO E.T MDAKA AVENUE, TURN LEFT INTO MADUNA DRIVE. TURN LEFT INTO NYATHI STR. TURN LEFT INTO ANDREW MAPHETO DRIVE. TURN RIGHT INTO BENDI STR. TURN LEFT INTO THITENG / ESANGWENI TAXI RANK. DROP-OFF AND LOAD.RETURN THE SAME ROUTE.

FROM BLOED TAXI RANK TURN RIGHT INTO BLOED STR, TURN LEFT INTO ANDRIES STR. PROCEED AND TURN RIGHT INTO NELSON MANDELA DRIVE. PROCEED INTO M18 (CENTURION). TURN RIGHT INTO EUFEES RD (M7) IMMEDIATELY TURN LEFT INTO M14. PROCEED INTO N1 (JHB) OFF-RAMP INTO ERASMUS (OLD JHB RD). PROCEED AND TURN RIGHT INTO BRAKFONTEIN RD. (R562). PROCEED AND TURN RIGHT INTO MODDERFONTEIN RD. PROCEED AND TURN LEFT INTO E.T MDAKA AVENUE. TURN LEFT INTO MADUNA DRIVE . TURN LEFT INTO NYATHI STR. TURN LEFT INTO ANDREW MAPHETO DRIVE . TURN RIGHT INTO BENDI STR. TURN LEFT INTO THITENG / ESANGWENI TAXI RANK DROP –OFF AND LOAD.

ALTERNATIVE ROUTE: FROM BLOED MALL TAXI RANK TURN RIGHT INTO BLOED STR, TURN LEFT INTO THABO SEHUME (ANDRIES) STR. PROCEED TO M18 (OLIFANTSFONTEIN RD) TURN RIGHT INTO R562 (MIDRAND). PROCEED AND TURN LEFT INTO INDUSTRIAL RD. PROCEED INTO RTJ NAMANE DR. PROCEED AND RIGHT INTO ANDREW MAPHETO DR. PROCEED AND TURN LEFT INTO BENJAMIN STR. PROCEED AND TURN LEFT INTO THITENG TAXI RANK DROP-OFF AND LOAD.

1) AOGPGP0129252 2) SS MATHIBELA 6712275544082 5	3) 33 MAPHANGA STR, KWAMHLANGA, MPUMALANGA, 0458 MAMELODI AMALGAMATED TAXI ASSOCIATION
<ul><li>4) not available New OL</li><li>6)</li></ul>	5) 1 x 15 (Seating) Gazette Number: GPGTSHW954 (31 Jan 2020)

7.1.) Proposed List of Routes

7.1.1.) Minibus taxi-type service

7.1.1.1. DENNEBOOM/MAMELODI EAST TAXI RANK (Origin), MIDRAND/ALEXANDRA/SANDTON CITY (Destination) -GPTSHMATA1927(1001MY1001KO10052121)FROM DENNEBOOM/MAMELODI EAST MAIN TAXI RANK, LOAD, PROCEED INTO MASAKHANE ROAD, PROCEED INTO WATLOO ROAD, PROCEED STRAIGHT INTO WATERMEYER ROAD, PROCEED AND TURN RIGHT INTO N4 WEST, PROCEED AND TURN LEFT N1 SOUTH, PROCEED AND PASS CENTURION, PROCEED TURN LEFT INTO OLD JOHANNESBURG ROAD, PROCEED AND TURN RIGHT INTO BRAKFONTEIN ROAD, PROCEED AND TURN LEFT INTO OLD JOHANNESBURG ROAD, PROCEED AND TURN RIGHT INTO R562 WEST, TURN LEFT INTO NOORDWYK LEYER ROAD, PLROCEED AND TURN LEFT INTO VODACOM BOULEVARD, OFFLOAD ONLY, TURN BACK INTO BOULEVARD ROAD, PROCEED AND TURN LEFT INTO NOORDWYK LEYER ROAD, PROCEED AND TURN LEFT INTO NEW ROAD AVENUE, PROCEED AND TURN RIGHT INTO OLD PRETORIA MAIN ROAD, PROCEED AND TURN LEFT INTO SUID STREET, PROCEED INTO MIDRAND TAXI RANK, OFFLOAD ONLY, TURN RIGHT INTO SUID STREET, TURN LEFT INTO OLD PRETORIA MAIN ROAD, PROCEED AND TURN RIGHT INTO ALLENDALE ROAD, TURN LEFT MI SOUTH, PROCEED AND OFFRAMP LEFT INTO WOODMEAD ROAD, PROCEED AND TURN LEFT INTO WOODMEAD DRIVE, PROCEED AND TURN RIGHT INTO PRETORIA MAIN ROAD, PROCEED AND TURN LEFT INTO WATT AVENUE, PROCEED AND TURN LEFT INTO THIRD AVENUE, PROCEED INTO ALEXANDER MAIN TAXI RANK, OFFLOAD ONLY, PROCEED AND TURN RIGHT INTO THIRD AVENUE, PROCEED AND TURN LEFT INTO OLD PRETORIA MAIN ROAD, PROCEED AND TURN RIGHT INTO M85 (ARTRIGHT DRIVE), PROCEED AND TURN LEFT INTO KATHERINE AVENUE, TURN RIGHT SANDTON CITY MAIN TAXI RANK, OFFLOAD AND LOAD.

RETURN BACK USING SAME ROUTE.

7.1.1.2. DENNEBOOM STATION MAIN TAXI RANK (Origin), PRETORIA BLOED STREET MAIN TAXI RANK (Destination) -GPTSHMATA1901(1001MY1001OL00052037)FROM DENNEBOOM/MAMELODI EAST TAXI RANK, LOAD, TURN LEFT INTO TSAMAYA ROAD,PROCEED TO WATLOO ROAD, TURN RIGHT INTO OLD PRETORIA ROAD, PROCEED INTO CHURCH STREET, PROCEED AND TURN LEFT INTO PRINSLOO STREET,TURN RIGHT INTO PRETORIUS STREET, TURN RIGHT INTO VANDER WALT STREET, PROCEED AND TURN RIGHT INTO BLOED STREET TAXI RANK, OFFLOAD AND LOAD. OFFLOAD AND LOAD ALL THE WAY.

#### RETURN ROUTE:

FROM BLOED STREET MAIN TAXI RANK, LOAD, TURN RIGHT INTO PRINSLOO STREET, PROCEED AND TURN LEFT INTO VERMELEUN STREET, PROCEED INTO CHURCH STREET, PROCEED TO OLD PRETORIA ROAD, PROCEED AND TURN LEFT INTO WATLOO ROAD, TURN INTO ZASM STREET, TURN INTO MASAKHANE ROAD, PROCEED AND ENTER DENNEBOOM/ MAMELODI EAST TAXI RANK, OFFLOAD AND LOAD ALL THE WAY.

7.1.1.3. DENNEBOOM\MAMELODI MAIN TAXI RANK (Origin), PRETORIA CBD (Destination) -

GPTSHMATA1901A1(1001MY1001OL00052038)ALTERNATIVE 1. FROM DENNEBOOM STATION MAIN TAXI RANK, PROCEED AND JOIN PRETORIUS STREET, COLBAYN, PROCEED AND TURN LEFT INTO HEMILTON ROAD, TURN RIGHT IN EASLYN STREET, PROCEED TO SUNNYSIDE, JOIN SKINNER STREET, TURN RIGHT VAN DER WALT STRET, PROCEED INTO BLOED STREET, PROCEED TO BLOED STREET MAIN TAXI RANK, OFFLOAD ONLY,

## **RETURN ROUTE:**

FROM BLOED STREET MAIN TAXI RANK, TURN RIGHT INTO BOOM STREET, TURN RIGHT INTO PRINSLOO STREET, LOAD, PROCEED AND TURN LEFT INTO SCHOEMAN STREET, PROCEED STRAIGHT INTO N4 EAST, TURN LEFT INTO WATERMEYER STREET, PROCEED STRAIGHT INTO WATLOO ROAD, PROCEED AND TURN LEFT INTO ZASM STREET, PROCEED AND TURN RIGHT INTO MASAKHANE STREET, PROCEED AND ENTER DENNEBOOM STATION MAIN TAXI RANK. OFFLOAD AND LOAD.

7.1.1.4. DENNEBOOM STATION MAIN TAXI RANK (Origin), BOSMAN STATION TAXI RANK (Destination) -GPTSHMATA1902(1001MY1001K100052041)FROM DENNEBOOM STATION MAIN TAXI RANK, LOAD, PROCEED STRAIGHT INTO MASAKHANE ROAD, PROCEED STRAIGHT INTO WATLOO ROAD, PROCEED STRAIGHT INTO WATERMEYER ROAD, PROCEED AND TURN RIGHT INTO N4 WEST, PROCEED STRAIGHT INTO PRETORIUS STREET, PROCEED AND TURN LEFT INTO GORDON ROAD, LOAD AND OFFLOAD, PROCEED AND TURN RIGHT INTO DUNCAN STREET, OFFLOAD ONLY, PROCEED AND TURN RIGHT INTO LYNWOOD ROAD, LOAD AND OFFLOAD, PROCEED AND TURN RIGHT INTO PARK STREET, OFFLOAD, PROCEED AND PASS LOFTUS STADIUM, PROCEED AND TURN LEFT INTO ANDRIES STREET OFFLOAD PROCEED AND TURN RIGHT INTO BOSMAN STATION MAIN TAXI RANK, LOAD AND OFFLOAD.

**RETURN USING SAME ROUTE:** 

7.1.1.5. DENNEBOOM/MAMELODI EAST TAXI RANK (Origin), MARABASTAD VIA GEZINA/SOUTPAN/CHAMBELIN (Destination) - GPTSHMATA1903(1001MY1001IF00052042)(A) FROM DENNEBOOM TAXI RANK, LOAD, TURN LEFT INTO TSAMAYA ROAD, PROCEED TO STORMVEOL ROAD, PROCEED TO MICHAEL BRINK STREET, TURN LEFT INTO D.F. MALAN, TURN RIGHT INTO H.F VERWOED DRIVE, PROCEED AND TURN RIGHT INTO DR SALVAGE ROAD, PROCEED TURN LEFT INTO BLOED STREET, PROCEED TURN RIGHT INTO JERUSALEM STREET, PROCEED AND ENTER JERUSALEM TAXI RANK, OFFLOAD AND LOAD ALL THE WAY.

RETURN ROUTE:

FROM JERUSALEM TAXI RANK, LOAD, PROCEED TO BOOM STREET, PROCEED AND TURN LEFT INTO DR SALVAGE STREET, PROCEED AND TURN LEFT INTO VOORTREKKER ROAD, PROCEED TURN RIGHT INTO FREDERIKA STREET, PROCEED AND STURN RIGHT INTO FRATES STREET, PROCED AND TURN LEFT INTO MICHAEL BRIK, PROCEED TO STORMVOEL ROAD, PROCEED AND TURN RIGHT INTO MASAKHANE ROAD, PROCEED AND TURN RIGHT INTO ZASM STREET, TURN RIGHT INTO MASAKHANE STREET, PROCEED AND ENTER DENNEBOOM TAXI RANK, OFFLOAD AND LOAD ALL THE WAY.

7.1.1.6. DENNEBOOM/MAMELODI EAST TAXI RANK (Origin), MARABASTAD VIA GEZINA/SOUTPAN/CHAMBELIN (Destination) - GPTSHMATA1903A1(1001MY1001IF00052044)FROM DENNEBOOM TAXI RANK, LOAD, TURN LEFT INTO TSAMAYA ROAD, PROCEED TO STORMVOEL, PROCEED AND TURN LEFT INTO SOUTPAN ROAD, PROCEED TO BLOED STREET, OFFLOAD ONLY, TURN RIGHT INTO JERUSALEM STREET, PROCEED AND ENTER JERUSALEM TAXI RANK, OFFLOAD AND LOAD ALL THE WAY.

#### RETURN ROUTE:

FROM JERUSALEM TAXI RANK, LOAD, TURN RIGHT INTO BOOM STREET, PROCEED TO DR SALVAGE, PROCEED TO SOUTPAN ROAD, PROCEED AND TURN LEFT INTO SOUTPAN, PROCEED INTO MICHAEL BRINK, PROCEED TO STORMVOEL, PROCEED TO MASAKHANE ROAD, PROCEED AND TURN RIGHT INTO ZASM STREET, TURN RIGHT INTO MASAKHANE STREET, PROCEED AND ENTER DENNEBOOM TAXI RANK, OFFLOAD AND LOAD ALL THE WAY. 7.1.1.7. DENNEBOOM/MAMELODI EAST TAXI RANK (Origin), MARABASTAD VIA GEZINA/SOUTPAN/CHAMBELIN (Destination) - GPTSHMATA1903A2(1001MY1001IF00052045)FROM DENNEBOOM TAXI RANK, TURN RIGHT INTO TSAMAYA ROAD, PROCEED TO STORMVOEL ROAD,PROCEED TO MICHAEL BRINK, TURN LEFT INTO CHAMBERLIAN ROAD, PROCEED TURN RIGHT INTO SOUTPAN ROAD,PROCEED TO BLOED STREET, OFFLOAD ONLY, TURN RIGHT INTO JERUSALEM STREET, PROCEED AND ENTER JERUSALEM TAXI RANK, OFFLOAD AND LOAD ALL THE WAY.

## **RETURN ROUTE:**

FROM JERUSALEM TAXI RANK, LOAD, TURN RIGHT INTO BOOM STREET, PROCEED TO DR SALVAGE, PROCEED TO SOUTPAN ROAD, PROCEED AND TURN LEFT INTO SOUTPAN, PROCEED TO STORMVOEL, PROCEED TO MASAKHANE ROAD, PROCEED AND TURN RIGHT INTO ZASM STREET, TURN RIGHT INTO MASAKHANE STREET, PROCEED AND ENTER DENNEBOOM TAXI RANK, OFFLOAD AND LOAD ALL THE WAY

7.1.1.8. DENNEBOOM/MAMELODI EAST TAXI RANK (Origin), MARABASTAD VIA GEZINA/SOUTPAN/CHAMBELIN (Destination) - GPTSHMATA1903A3(1001MY1001IF00052051)FROM MAMELODI EAST TAXI RANK, LOAD, TURN LEFT INTO TSAMAYA ROAD, TURN RIGHT INTO CROSS ROAD, PROCEED INTO LEDWABA STREET, PROCEED INTO SIBANDA STREET, TURN RIGHT INTO TSAMAYA ROAD, PASS DENNEBOOM TAXI RANK, PROCEED TO STORMVEOL ROAD, PROCEED TO MICHAEL BRINK STREET, TURN LEFT INTO D.F. MALAN, TURN RIGHT INTO H.F VERWOED DRIVE, PROCEED AND TURN RIGHT INTO DR SALVAGE ROAD, PROCEED TURN LEFT INTO BLOED STREET, PROCEED TURN RIGHT INTO JERUSALEM STREET, PROCEED AND ENTER JERUSALEM TAXI RANK, OFFLOAD AND LOAD ALL THE WAY.

## **RETURN ROUTE:**

FROM JERUSALEM TAXI RANK, LOAD, PROCEED TO BOOM STREET, PROCEED AND TURN LEFT INTO DR SALVAGE STREET, PROCEED AND TURN LEFT INTO VOORTREKKER ROAD, PROCEED TURN RIGHT INTO FREDERIKA STREET, PROCEED AND TURN RIGHT INTO FRATES STREET, PROCEED AND TURN LEFT INTO MICHAEL BRINK, PROCEED TO STORMVOEL ROAD, PROCEED AND TURN RIGHT INTO MASAKHANE ROAD, PROCEED INTO TSAMAYA ROAD, TURN LEFT INTO SIBANDA STREET, TURN RIGHT INTO LEDWABA STREET, PROCEED INTO CROSS ROAD, PROCEED AND TURN LEFT INTO TSAMAYA ROAD, PROCEED AND ENTER MAMELODI EAST TAXI RANK, OFFLOAD AND ALL THE WAY.

7.1.1.9. DENNEBOOM/MAMELODI EAST TAXI RANK (Origin), MARABASTAD VIA GEZINA/SOUTPAN/CHAMBELIN (Destination) - GPTSHMATA1903A4(1001MY1001IF00052052)FROM MAMELODI EAST TAXI RANK, LOAD, TURN LEFT INTO TSAMAYA ROAD, TURN RIGHT INTO CROSS ROAD, PROCEED INTO LEDWABA STREET, PROCEED INTO SIBANDA STREET, TURN RIGHT INTO TSAMAYA ROAD, PASS DENNEBOOM TAXI RANK, PROCEED TO STORMVEOL ROAD, TURN LEFT INTO SOUTPAN ROAD, PROCEED TO DR SALVAGE ROAD, PROCEED STRAIGHT INTO BLOED STREET, OFFLOAD AND LOAD, PROCEED AND TURN RIGHT INTO JERUSALEM STREET, PROCEED AND ENTER MARABASTAD MAIN TAXI RANK, OFFLOAD AND LOAD.

## RETURN USING SAME ROUTE

7.1.1.1 NELLMAPIUS TAXI RANK (Origin), MARABASTAD\JERUSELEM TAXI RANK (Destination) -GPTSHMATA1904(1000PO1001IF00052069)FROM NELLMAPIUS TOWNSHIP MAIN TAXI RANK, LOAD, PROCEED TO ALWYN STREET, TURN RIGHT INTO OLD PRETORIA STREET,TURN RIGHT INTO HANS STRYDOM, TURN RIGHT INTO N4 WEST,PROCEED TO PRETORIUS STREET, PROCEED AND TURN RIGHT INTO BOSMAN STREET,PROCEED TURN LEFT INTO BLOEDSTREET, PROCEED TURN RIGHT INTO JERUSALEM STREET, PROCEED AND ENTER JERUSALEM TAXI RANK, OFFLOAD AND LOAD.

#### RETURN ROUTE:

FROM JERUSALEM TAXI RANK, LOAD, PROCEED TO BOOM STREET, PROCEED AND TURN RIGHTY INTO ANDRIES STREET, PROCEED AND TUR NLEFT INTO SCHOEMAN STREET, PROCEED TO N2 EAST, PROCEED, TURN HANS STRYDOM STREET, PROCEED AN D TURN LEFT INTO OLD PRETORIA ROAD, PROCEED AND TURN ALWYN STREET, PROCEED AND ENTER NELLMAPIUS TOWN, OFFLAOD AND LOAD ALL THE WAY.

7.1.1.1 NELLMAPIUS MAIN TAXI RANK (Origin), PRINSLOO TEMPORARY ALLOCATED TAXI RANK (Destination) -GPTSHMATA1905(1000PN1000LT00052070)FROM NELLMAPIUS MAIN TAXI RANK, LOAD, PROCEED TO ALWYN STREET, TURN RIGHT INTO OLD PRETORIA ROAD, PROCEED TO CHURCH STREET, PROCEED AND TUR NLEFT IJNTO PRINSLOO STREET, TURN RIGHT INTO PRETORIA STREET, PROCEED AND TURN RIGHT INTO VANDERWALT STREET, PROCEED TO BLOED TAXI RANK, OFFLOAD, PROCEED AND TURN RIGHT INTO BOOM STREET, PROCEED INTO PRINSLOO STREET, AND ENTER PRINSLOO STREET TEMPORARY RANK, OFFLOAD AND LOAD ALL THE WAY.

#### **RETURN ROUTE:**

FROM PRINSLOO STREET TEMPORARY TAXI RANK, LOAD, PROCEED AND TURN LEFT INTO CHURCH STREET, PROCEED TO OLD PRETORIA ROAD, PROCEED AND TURN LEFT INTO ALWYN STREET, AND ENTER NELLMAPIUS TAXI RANK, OFFLOAD AND LOAD ALL THE WAY.

7.1.1.1 NELLMAPIUS MAIN TAXI RANK (Origin), BOSMAN STATION TAXI RANK (Destination) -GPTSHMATA1906(1000PN10012J00052071)FROM NELLMAPIUS TAXI RANK, LOAD, PROCEED TO ALWYN STREET, TURN LEFT INTO LESEDI STREET, PROCEED TO OLD PRETORIA ROAD, TURN LEFT INTO SIMON VERMOTEN, PROCEED AND TURN RIGHT INTO N4, PROCEED TO PRETORIUS STREET, TURN LEFT INTO PAUL KRUGER STREET,TURN RIGHT INTO SCHIDING STREET,PROCEED TO BOSMAN STATION, OFFLOAD,

RETURN BY TURNING RIGHT INTO JACOB MAREE STREET, TURN RIGHT INTO SCHOEMAN STREET, BACK INTO N4 EAST, PROCEED TURN LEFT INTO SIMON VERMOTEN, PROCEED AND TURN RIGHT INTO OLD PRETORIA ROAD, PROCEED AND ENTER NELLMAPIUS TAXI RANK, OFFLOAD AND LOAD ALL THE WAY.

7.1.1.1 NELLMAPIUS MAIN TAXI RANK (Origin), PRETORIA BLOED STREET MAIN TAXI RANK (Destination) -GPTSHMATA1907(1000PN10010L00052072)FROM NELLMIPIUS TAXI RANK, LOAD, PROCEED INTO ALWYN STREET, TURN RIGHT INTO OLD PRETORIA ROAD, PROCEED AND TURN LEFT INTO WATERMEYER ROAD, PROCEED AND TURN RIGHT INTO N4 WEST, PROCEED TO PRETORIA STREET, PROCEED AND TURN RIGHT INTO BEATRICE STREET, PROCEEDAND TURN LEFT INTO DR SALVAGE ROAD, PROCEED TO BLOED STREET, OFFLOAD AND LOAD ALL THE WAY.

## RETURN ROUTE:

FROM BLOED STREET, LOAD, TURN RIGHT INTO BOOM STREET, PROCEED AND TURN RIGHT INTO PRINSLOO STREET, PROCEED AND TURN RIGHT INOT PRINSLOO STREET, PROCEED AND TURN LEFT INTO WATERMEYER ROAD, PROCEED AND TURN RIGHT INTO PRETORIA ROAD, PROCEED AND TURN LEFT INTO ALWYN STREET, PROCEED AND ENTER NELLMAPIUS TAXI RANK, OFFLOAD AND LOAD ALL THE WAY.

7.1.1.1 NELLMAPIUS MAIN TAXI RANK (Origin), PRETORIA BLOED STREET MAIN TAXI RANK (Destination) -GPTSHMATA1907A1(1000PN10010L00052073)FROM NELLMIPIUS TAXI RANK, LOAD, PROCEED ALWYN STREET, TURN RIGHT INTO OLD PRETORIA ROAD, PROCEED TRURN RIGHT INTO SILVERTON OAKLAND ROAD, PROCEED TO STORMVOEL ROAD, PROCEED TO MICHAEL BRINK ROAD, PROCEED AND TURN LEFT INTO H.F. VERWOED DRIVE, PROCEED AND TURN RIGHT INTO DOCTOR SAVAGE ROAD, PROCEDD TO BLOED STREET RANK OFFLOAD AND LOAD ALL THE WAY.

## **RETURN ROUTE:**

FROM BLOED STREET TAXI RANK, TURN RIGHT INTO BOOM STREET, PROCEED TO DR SALVAGE ROAD, TURN LEFT INOT VOORTREKKER ROAD, PROCEED TURN RIGHT INTO FREDERIKA STREET, PROCEED AND TURN RIGHT INTO FRATES DRIVE, TURN LEFT INTO MICHAEL BRINK STREET, PROCEED TO STORMVOEL ROAD, PROCEED AND TURN RIGHT INTO SILVERTON AUCKLAND ROAD, PROCEED AND TURN RIGHT INTO PRETORIA ROAD, PROCEED AND TURN LEFT INTO ALWYN ROAD, PROCEED AND ENTER NELLMAPIUS TAXI RANK, OFFLOAD AND LOAD ALL THE WAY.

7.1.1.1 DENNEBOOM STATION MAIN TAXI RANK (Origin), BUFFERZONE/IKAGENG/PHOMOLONG/MAMELODI EXTENSION 6 TEMPORARY ALLOCATED TAXI RANK (Destination) -GPTSHMATA1908(1001MY1000GX00052074)FROM DENNEBOOM STATION MAIN TAXI RANK, LOAD, TURN RIGHT INTO TSAMAYA ROAD PROCEED INTO SERAPENG STREET, PASS MAMELODI DAY HOSPITAL PROCEED ,TURN LEFT INTO MOTIMALENYORA STREET, DROP OFF AND LOAD,PROCEED AND TURN RIGHT INTO POLOMETSI STREET, DROP OFF AND LOAD,TURN RIGHT INTO MOLOKOLOKO STREET DROP OFF AND LOAD ,PROCEED TURN RIGHT INTO HINTER LAND DRIVE,PROCEED AND PASS HANS STRYDOM ROAD, DROP OFF AND LOAD,PROCEED AND CHANGE INTO MOHWELERENG STREET PROCEED UP TO HANS STRYDOM ROAD DROP OFF AND LOAD.

RETURN BACK USING THE SAME ROUTES LOAD.

7.1.1.1 DENNEBOOM STATION MAIN TAXI RANK (Origin), SHELL GARAGE\PHOMOLONG\EXT 6 TEMPORARY ALLOCATED TAXI RANK (Destination) - GPTSHMATA1909(1001MY1000GX00052075)FROM DENNEBOOM STATION MAIN TAXI RANK, LOAD, TURN RIGHT INTO TSAMAYA ROAD PROCEED AND TURN RIGHT INTO HINTER LAND DRIVE PROCEED AND PASS HANS STRYDOM ROAD, DROP OFF AND LOAD,PROCEED AND CHANGE INTO MOHWELERENG STREET PROCEED UP TO HANS STRYDOM ROAD DROP OFF AND LOAD.

RETURN1:

FROM MAHWELERENG TURN LEFT INTO HANS STRYDOM ROAD, PROCEED TURN RIGHT INTO HINTER LAND DRIVE, PROCEED TURN LEFT INTO TSAMAYA ROAD PROCEED TURN LEFT INTO DENNEBOOM MAIN TAXI RANK, DROP OFF AND LOAD.

- 7.1.1.1 DENNEBOOM STATION MAIN TAXI RANK (Origin), LION BRIDGE\MOTIMALENYORA\EXT 4 TEMPORARY ALLOCATED TAXI RANK (Destination) - GPTSHMATA1910(1001MY1001MY00052076)FROM DENNEBOOM STATION MAIN TAXI RANK .TURN RIGHT INTO TSAMAYA ROAD PROCEED AND TURN RIGHT INTO PHIRI STREET PROCEED TURN LEFT INTO HINTER LAND DRIVE PROCEED AND TURN LEFT INTO BROADWAY DRIVE ,PROCEED AND JOIN PHATUDI STREET,PROCEED TURN LEFT INTO TSAMAYA ROAD ,PROCEED NAD TURN LEFT INTO THE DENNEBOOM MAIN TAXI RANK.DROP OFF AND LOAD.
- 7.1.1.1 DENNEBOOM STATION MAIN TAXI RANK (Origin), PHASE 5\RDP\LUSAKA\EXT1\EXT 5 TEMPORARY ALLOACTED TAXI RANK (Destination) - GPTSHMATA1911(1001MY1205RN00052079)FROM DENNEBOOM STATION MAIN TAXI RANK .TURN RIGHT INTO TSAMAYA ROAD PROCEED AND TURN RIGHT INTO SHILOBANE STREET DROP OFF AND LOAD,PROCEED TURN LEFT INTO HANS STRYDOM ROAD,PROCEED AND TURN RIGHT INTO HECTOR PIETERSON DRIVE DROP OFF AND LOAD.

RETURN BACK USING THE SAME ROUTES.

- 7.1.1.1 DENNEBOOM STATION MAIN TAXI RANK (Origin), MAHUBE\EXT10\EXT17 TEMPORARY ALLOCATED TAXI RANK (Destination) - GPTSHMATA1912(1001MY1000NP00052081)FROM DENNEBOOM STATION MAIN TAXI RANK .TURN RIGHT INTO TSAMAYA ROAD PROCEED AND TURN RIGHT INTO MALULEKE STREET, JOIN HANS STRYDOM,TURN LEFT IN TSAMAYA ROAD PROCEED AND TURN LEFT INTO DENNEBOOM STATION MAIN TAXI RANK.
- 7.1.1.2 DENNEBOOM STATION MAIN TAXI RANK (Origin), SANDS\MASEKO TEMPORARY ALLOCATED TAXI RANK (Destination) - GPTSHMATA1913(1001MY138EEQ00052086)FROM DENNEBOOM STATION MAIN TAXI RANK .TURN RIGHT INTO TSAMAYA ROAD PROCEED AND TURN LEFT INTO DR REBEIRO DRIVE, TURN RIGHT INTO SHABANGU STREET, AND PROCEED PASS MASEKO SHOPPING CENTRE, PROCEED AND JOIN TSOMO STREET, TURN LEFT INTO SIBANDA STREET, DROP OFF AND LOAD PROCEED TO WATERKLOOF STREET.THEN JOIN TSAMAYA ROAD, DROP OFF AND LOAD, THE PROCEED TO DENNEBOOM STATION MAIN TAXI RANK,

RETURN BACK USING THE SAME ROUTES.

7.1.1.2 DENNEBOOM STATION MAIN TAXI RANK (Origin), SANDS\KUBONE TEMPORARY ALLOCATED TAXI RANK (Destination) - GPTSHMATA1914(1001MY138AP600052094)FROM DENNEBOOM STATION MAIN TAXI RANK .TURN LEFT INTO TSAMAYA ROAD ,TURN RIGHT INTO MAKHUBELA STREET,DROP OFF AND LOAD ,JOIN KUBONE STREET,PROCEED INTO H.M PITJE STREET,TURN LEFT INTO TSOMO STREET DROP OFF AND LOAD,PROCEED TO BALEBOGENG CENTRE,DROP OFF AND LOAD.

RETURN BACK USING THE SAME ROUTES.

7.1.1.2 DENNEBOOM STATION MAIN TAXI RANK (Origin), NEW ROAD\B3 TEMPORARY ALLOCATED TAXI RANK (Destination) - GPTSHMATA1915(1001MY13743Y00052095)FROM DENNEBOOM STATION MAIN TAXI RANK LOAD, TURN LEFT INTO TSAMAYA ROAD ,TURN RIGHT INTO MAKHUBELA STREET, DROP OFF AND LOAD,TURN LEFT INTO SHABANGU STREET, DROP OFF AND LOAD, TURN RIGHT INTO SIBANDA STREET, DROP OFF AND LOAD, PROCEED AND TURN RIGHT INTO MASEHLE STREET, DROP OFF AND LOAD, TURN RIGHT INTO KUBONE STREET, DROP OFF AND LOAD,

RETURN

FROM KUBONE STREET, PROCEED INTO MAKHUBELA STREET, DROP OFF AND LOAD, PROCEED AND TURN LEFT INTO TSAMAYA ROAD, DROP OFF AND LOAD, TURN RIGHT INTO DENNEBOOM STATION MAIN TAXI RANK.DROP OFF AND LOAD.

7.1.1.2 DENNEBOOM/MAMELODI EAST TAXI RANK (Origin), WATERKLOOF VIA HYPERAMA (INFORMALTAXI RANK) (Destination) - GPTSHMATA1917(1001MY1205O400052097)FROM DENNEBOOM/MAMELODI EAST TAXI RANK LOAD, PROCEED INTO MASAKHANE ROAD, DROP OFF AND LOAD PROCEED AND JOIN WATLOO ROAD, DROP OFF AND LOAD, PROCEED AND JOIN WATER MEYER STREET, DROP OFF AND LOAD, TURN LEFT INTO GLENWOOD ROAD, DROP OFF AND LOAD PROCEED AND TURN RIGHT INTO INGERSOL ROAD DROP OFF AND LOAD, PROCEED AND JOIN LOIS AVENUE DROP OFF AND LOAD, PROCEED STRAIGHT AND TURN RIGHT INTO HYPERAMA SHOPPING CENTRE DROP OFF AND LOAD.

RETURN BACK THE SAME ROUTE TO DENNEBOOM/ MAMELODI EAST TAXI RANK DROP OFF AND LOAD.

7.1.1.2 DENNEBOOM/MAMELODI EAST TAXI RANK (Origin), WATERKLOOF VIA LYNWOOD ROAD (BROOKLYN SHOPPING CENTRE) (Destination) - GPTSHMATA1918(1001MY1205O400052098)FROM DENNEBOOM/MAMELODI EAST TAXI RANK LOAD, PROCEED INTO MASAKHANE ROAD, PROCEED AND JOIN WATLOO ROAD, PROCEED AND JOIN WATER MEYER ROAD DROP OFF AND LOAD, PROCEED AND JOIN LYNBURG STREET DROP OFF AND LOAD, PROCEED AND TURN LEFT INTO GLENWOOD ROAD DROP OFF AND LOAD, TURN RIGHT INTO LYNWOOD ROAD DROP OFF AND LOAD, PROCEED STRAIGHT AND TURN LEFT INTO DUNCAN ROAD DROP OFF AND LOAD, TURN LEFT INTO CROWN STREET DROP OFF AND LOAD, PROCEED AND TURN RIGHT INTO BROOKLYN SHOPPING CENTRE DROP OFF AND LOAD.

RETURN BACK THE SAME ROUTE, DROP OFF AND LOAD.

7.1.1.2 DENNEBOOM/MAMELODI EAST TAXI RANK (Origin), ERASMUS KLOOF TAXI RANK (Destination) -GPTSHMATA1919(1001MY10011Q00052099)FROM DENNEBOOM/MAMELODI EAST TAXI RANK LOAD, PROCEED INTO MASAKHANE ROAD, TURN LEFT INTO SIMON VER MOOTEN ROAD DROP OFF AND LOAD, PROCEED STRAIGHT AND TURN LEFT INTO LYNWOOD ROAD DROP OFF AND LOAD, TURN RIGHT INTO HANS STRYDOM ROAD DROP OFF AND LOAD, PROCEED AND TURN LEFT INTO DELFY STREET DROP OFF AND LOAD, PROCEED AND TURN RIGHT INTO RUBEN STEIN ROAD DROP OFF AND LOAD, PROCEED STRAIGHT INTO ERASMUS KLOOF TAXI RANK DROP OFF AND LOAD.

RETURN BACK THE SAME ROUTE, AND DROPPING OFF AND LOAD.

7.1.1.2 DENNEBOOM/MAMELODI EAST TAXI RANK (Origin), SILVERLAKE TEMORARY ALLOCATED TAXI RANK (Destination) - GPTSHMATA1920(1001MY1000MM00052112)FROM DENNEBOOM/MAMELODI EAST TAXI RANK LOAD, PROCEED AND JOIN MASAKHANE ROAD, PROCEED AND JOIN SIMON VER MOOTEN ROAD DROP OFF AND LOAD, PROCEED AND TURN LEFT INTO LYNWOOD ROAD DROP OFF AND LOAD, PROCEED AND PASS HANSDRIJDOM ROAD, PROCEED STRAIGHT INTO SILVERLAKE TEMPORARY ALLOCATED TAXI RANK DROP OFF AND LOAD.

RETURN

FROM SILVERLAKE TEMPORARY ALLOCATED TAXI RANK LOAD, PROCEED AND JOIN LYNWOOD ROAD, PROCEED STRAIGHT AND TURN RIGHT INTO SIMON VER MOOTEN ROAD DROP OFF AND LOAD, PROCEED AND JOIN ZASAM STREET DROP OFF AND LOAD, PROCEED AND TURN RIGHT INTO MASAKHANE ROAD, PROCEED INTO DENNEBOOM/MAMELODI EAST TAXI RANK.

7.1.1.2 DENNEBOOM/MAMELODI EAST TAXI RANK (Origin), SILVERLAKE TEMORARY ALLOCATED TAXI RANK (Destination) - GPTSHMATA1920A1(1001MY1000MM00052113)FROM DENNEBOOM/MAMELODI EAST TAXI RANK LOAD, PROCEED INTO MASAKHANE ROAD, PROCEED AND JOIN SIMON VER MOOTEN ROAD DROP OFF AND LOAD, PROCEED AND TURN LEFT INTO OLD PRETORIA ROAD DROP OFF AND LOAD, PROCEED AND TURN RIGHT INTO LIBERTAS ROAD DROP OFF AND LOAD, PROCEED AND TURN LEFT INTO STELLENBERG ROAD DROP OFF AND LOAD, PROCEED AND PASS HANSDRIJDOM ROAD, PROCEED INTO TRADE CENTRE DROP OFF AND LOAD.

RETURN BACK THE SAME ROUTE, DROP OFF AND LOAD.

7.1.1.2 DENNEBOOM/MAMELODI EAST TAXI RANK (Origin), CONSTANTIA PARK TEMPORARY ALLOCATED TAXI RANK (Destination) - GPTSHMATA1921(1001MY1205OE00052114)FROM DENNEBOOM/MAMELODI EAST TAXI RANK LOAD, PROCEED AND JOIN MASAKHANE ROAD, PROCEED AND JOIN SIMON VER MOOTEN ROAD DROP OFF AND LOAD, PROCEED AND TURN RIGHT INTO LYNWOOD ROAD DROP OFF AND LOAD, PROCEED AND TURN LEFT INTO GENERAL LOUIS BOTHA AVENUE DROP OFF AND LOAD, PROCEED STRAIGHT AND TURN LEFT INTO ATTER BURY ROAD DROP OFF AND LOAD, PROCEED TURN RIGHT INTO JAQUELINE STREET DROP OFF AND LOAD, PROCEED TURN LEFT INTO SERENE STREET DROP OFF AND LOAD, PROCEED AND TURN LEFT INTO SERENE STREET DROP OFF AND LOAD, PROCEED TURN LEFT INTO SERENE STREET DROP OFF AND LOAD, PROCEED TURN LEFT INTO SERENE STREET DROP OFF AND LOAD, PROCEED TURN LEFT INTO SERENE STREET DROP OFF AND LOAD, PROCEED AND TURN LEFT INTO SERENE STREET DROP OFF AND LOAD, PROCEED AND TURN LEFT INTO SERENE STREET DROP OFF AND LOAD, PROCEED AND TURN LEFT INTO SERENE STREET DROP OFF AND LOAD, PROCEED AND TURN LEFT INTO SERENE STREET DROP OFF AND LOAD, PROCEED AND TURN LEFT INTO DUVERNOY STREET DROP OFF AND LOAD, PROCEED AND TURN LEFT INTO DUVERNOY STREET DROP OFF AND LOAD, PROCEED STRAIGHT INTO CONSTANTIA PARK TEMPORARY ALLOCATED TAXI RANK DROP OFF AND LOAD.

RETURN BACK THE SAME ROUTE, DROP OFF AND LOAD.

7.1.1.2 DENNEBOOM/MAMELODI EAST TAXI RANK (Origin), ELARDUSPARK VIA MORELETA PARK TEMPORARY ALLOCATED TAXI RANK (Destination) - GPTSHMATA1922(1001MY1205MT00052115)FROM DENNEBOOM/MAMELODI EAST TAXI RANK LOAD, PROCEED AND JOIN MASAKHANE ROAD, PROCEED AND JOIN WATLOO ROAD, PROCEED AND JOIN WATER MEYER STREET DROP OFF AND LOAD, PROCEED AND TURN RIGHT INTO CUSSONIA STREET DROP OFF AND LOAD, PROCEED AND TURN LEFT INTO MEIRING NAUDE STREET DROP OFF AND LOAD, PROCEED AND CROSS LYNWOOD ROAD, PROCEED STRAIGHT INTO N1 SOUTH, PROCEED STRIAGHT AND TURN LEFT INTO DELMAS OFF RAMP, TURN RIGHT INTO ELARDUS PARK SHOPPING CENTRE DROP OFF AND LOAD.

RETURN BACK THE SAME ROUTE, DROP OFF AND LOAD.

7.1.1.3 DENNEBOOM/MAMELODI EAST TAXI RANK (Origin), WOODLOANDS/MORELETA EAST TEMPORARY ALLOCATED TAXI RANK (Destination) - GPTSHMATA1923(1001MY1205MW00052116)FROM DENNEBOOM/MAMELODI EAST TAXI RANK LOAD, PROCEED AND JOIN MASAKHANE ROAD, TURN LEFT INTO SIMON VER MOOTEN ROAD DROP OFF AND LOAD, PROCEED AND TURN LEFT INTO OLD PRETORIA ROAD DROP OFF AND LOAD, PROCEED TURN RIGHT INTO LIBERTAS ROAD DROP OFF AND LOAD, PROCEED TURN LEFT INTO STELLENBERG AVENUE DROP OFF AND LOAD, PROCEED AND TURN RIGHT INTO HANS STRYDOM ROAD DROP OFF AND LOAD, PROCEED AND TURN LEFT INTO OLYMPUS DRIVE DROP OFF AND LOAD, PROCEED AND JOIN DEVILLE BOIS MARVIL DRIVE DROP OFF AND LOAD, PROCEED AND PROSEED AND PROSEED AND S BOULEVARD AND GOLF COURT DROP OFF AND LOAD, PROCEED STRAIGHT UPTO OLIVEWOOD CENTRE DROP OFF AND LOAD, PROCEED STRAIGHT UPTO ELARDUS PARK SHOPPING CENTRE DROP OFF AND LOAD.

RETURN BACK THE SAME ROUTE, DROP OFF AND LOAD.

7.1.1.3 DENNEBOOM/MAMELODI EAST TAXI RANK (Origin), ONBEKEND/WELBEKEND TEMPORARY ALLOCATED TAXI RANK (Destination) - GPTSHMATA1924(1001MY1205UD00052118)FROM DENNEBOOM/MAMELODI EAST TAXI RANK LOAD, PROCEED AND JOIN MASAKHANE ROAD, PROCEED AND JOIN SIMON VER MOOTEN ROAD DROP OFF AND LOAD, PROCEED AND TURN LEFT INTO LYWOOD ROAD DROP OFF AND LOAD, PROCEED AND TURN RIGHT INTO HANS STRYDOM ROAD DROP OFF AND LOAD, PROCEED AND TURN LEFT INTO GARSFONTEIN ROAD DROP OFF AND LOAD, PROCEED AND PASS PRETORIA EAST HOSPITAL DROP OFF AND LOAD, PASS WOODLANDS BOULEVARD, MOOIKLOOF, RIETFONTIEN, GROOTFONTEIN, TIERPOORT, PROCEED AND TURN LEFT INTO R25 TO BRONKHORSPRUIT, PROCEED AND TURN LEFT INTO M6(LYNWOOD ROAD) DROP OFF AND LOAD.

RETURN BACK THE SAME ROUTE, DROP OFF AND LOAD.

7.1.1.3 DENNEBOOM/MAMELODI EAST TAXI RANK (Origin), BROOKLYN TAXI RANK (Destination) -GPTSHMATA1925(1001MY1000L300052119)FROM DENNEBOOM/MAMELODI EAST TAXI RANK LOAD, PROCEED AND JOIN MASAKHANE ROAD, PROCEED AND JOIN SIMON VER MOOTEN ROAD DROP OFF AND LOAD, PROCEED AND TURN RIGHT INTO N4, TO PRETORIA, PROCEED AND TURN LEFT INTO GORDON ROAD DROP OFF AND LOAD, PROCEED AND JOIN DUNCAN ROAD DROP OFF AND LOAD, PROCEED UPTO BROOKLYN SHOPPING CENTRE TAXI RANK DROP OFF AND LOAD.

## **RETURN ROUTE:**

FROM BROOKLYN SHOPPING CENTRE TAXI RANK LOAD, PROCEED INTO DUNCAN STREET, PROCEED AND TURN RIGHT INTO LYNWOOD ROAD DROP OFF AND LOAD, PROCEED AND TURN LEFT INTO LYNBURN ROAD DROP OFF AND LOAD, PROCEED TURN RIGHT INTO WATER MEYER STREET DROP OFF AND LOAD, PROCEED AND JOIN WATLOO ROAD, TURN LEFT INTO ZASM ROAD, PROCEED STRAIGHT INTO DENNEBOOM/MAMELODI EAST TAXI RANK.

7.1.1.3 DENNEBOOM/MAMELODI EAST TAXI RANK (Origin), CENTURION TAXI RANK (Destination) -GPTSHMATA1926(1001MY1001KT00052120)FROM DENNEBOOM/MAMELODI EAST MAIN TAXI RANK, LOAD, PROCEED INTO MASAKHANE ROAD, PROCEED INTO WATLOO ROAD, PROCEED INTO WATERMEYER ROAD, PROCEED AND TURN RIGHT INTO N4 WEST, PROCEED ANDD TURN LEFT INTO N1 SOUTH, PROCEED AND OFFRAMP LEFT INTO JOHN VOSTER DRIVE, PROCEED AND TURN RIGHT INTO LENCHEN AVENUE, TURN LEFT INTO SOUTH STREET, TURN LEFT INTO CENTURION MAIN TAXI RANK, OFFLOAD AND LOAD.

## RETURN TRIP.

FROM CENTURION MAIN TAXI RANK, LOAD, TURN RIGHT INTO SOUTH STREET, PROCEED AND TURN RIGHT INTO HEUEEL STREET, PROCEED AND TURN LEFT INTO JOHN VOSTER DRIVE, PROCEED AND TURN LEFT INTO N1 NORTH, PROCEED AND TURN LEFT INTO N4 EAST, PROCEED AND TURN LEFT INTO WATERMEYER ROAD, PROCEED AINTO WATLOO ROAD, TURN LEFT INTO ZASM STREET, PROCEED AND TURN RIGHT INTO MASAKHANE ROAD, PROCEED AND ENTER DENNEBOOM STATION MAIN TAXI RANK, OFFLOAD AND LOAD,

7.1.1.3 DENNEBOOM/MAMELODI EAST TAXI RANK (Origin), HAMMANSKRAAL/KOPANONG MAIN TAXI RANK (Destination) - GPTSHMATA1928(1001MY1001N100052122)FROM DENNEBOOM STATION MAIN TAXI RANK, LOAD, TURN LEFT INTO TSAMAYA ROAD, PROCEED STRAIGHT INTO STORMVOEL STREET, PROCEED AND TURN RIGHT INTO N1 NORTH, PROCEED TURN LEFT AT WALLMANSTHAL OFF RAMP, TURN RIGHT INTO R101 NORTH, PROCEED AND CROSS DOUGLAS ROAD, PROCEED AND TURN LEFT INTO HAMMANSKRAAL/KOPANONG MAIN TAXI RANK.

FROM HAMMANSKRAAL KOPANONG MAIN TAXI RANK, LOAD, TURN RIGHT INTO HERMAN STREET, TURN

RIGHT INTO R101, TURN LEFT TOWARDS WALLMANSTHAL ROAD, PROCEED AND TURN RIGHT INTO N1 SOUTH, PROCEED AND TURN LEFT INTO STORMVOEL/MAMELODI OFF RAMP, PROCEED AND TURN LEFT STORMVOEL ROAD, PROCEED AND TURN RIGHT INTO MASAKHANE ROAD, TURN RIGHT INTO ZASM STREET, PROCEE INTO DENNEBOOM MAIN TAXI RANK. OFFLOAD AND LOAD

7.1.1.3 DENNEBOOM STATION MAIN TAXI RANK (Origin), EKANGALA TEMPORARY ALLOCATED TAXI RANK (Destination) - GPTSHMATA1929(1001MY1201D410052123)FROM DENNEBOOM STATION LOAD, TURN RIGHT INTO TSAMAYA ROAD, PROCEED AND TURN LEFT INTO BAVIAAN ROAD,PROCEED AND RIGHT INTO CULLINAN ROAD, PROCEED AND PASS CULLINAN SHOPPING CENTRE, PROCEED AND TURN LEFT INTO BRONKORSPRUIT ROAD, PROCEED AND TURN RIGHT INTO EKANGALA TAXI RANK, OFFLOAD AND LOAD.

## RETURN SAME ROUTE

7.1.1.3 DENNEBOOM/MAMELODI EAST TAXI RANK (Origin), WONDERBOOM STATION/WONDERPARK/ROSSLYN (Destination) - GPTSHMATA1931(1001MY1000N800052124)FROM DENNEBOOM/MAMELODI EAST TAXI RANK LOAD, INTO TSAMAYA ROAD PROCEED AND JOIN STORMVOEL PROCEED TURN RIGHT INTO N1 TO PIETERSBURG PROCEED TURN LEFT INTO ZAMBESI DRIVE PROCEED PASS KOLONADE, SINOVILLE PROCEED AND TURN RIGHT INTO LAVENDER ROAD, TURN LEFT INTO ONDERSTEPOORT ROAD TURN LEFT INTO M1 TO PRETORIA PROCEED UPTO WONDERBOOM STATION DROP OFF AND LOAD, TURN RIGHT INTO RACHEL DE BEER STREET PROCEED PASS THERESA PARK DROP OFF, PROCEED ON RACHEL DE BEER, PROCEED AND JOIN BRITS ROAD, CROSS OVER (R80) MABOPANE HIGHWAY TURN RIGHT INTO HEINRICH AVENUE TURN RIGHT INTO WONDERPARK SHOPPING CENTRE DROP OFF AND LOAD, FROM WONDERPARK SHOPPING CENTRE TURN LEFT INTO HEINRICH AVENUE TURN LEFT INTO BRITS ROAD PROCEED AND TURN LEFT INTO R80 MABOPANE HIGHWAY PROCEED UNTIL AT ROSSLYN OFF RAMP TURN LEFT INTO BRITS ROAD PROCEED AND JOIN ROSSLYN ROAD INTO ROSSLYN SHOPPING CENTRE DROP OFF AND LOAD,

RETURN BACK SAME ROUTE TO WONDERBOOM STATION, TURN RIGHT INTO ONDERSTEPOORT ROAD PROCEED AND TURN RIGHT INTO LAVENDER ROAD PROCEED AND TURN LEFT INTO ZAMBESI ROAD PROCEED, PASS SINOVILLE, PASS KOLONADE PROCEED AND TURN RIGHT INTO N1 SOUTH PROCEED AND TURN LEFT INTO STORNVOEL / MAMELODI OFF RAMP PROCEED AND TURN LEFT STORMVOEL ROAD TURN RIGHT INTO MASAKHANE ROAD TURN RIGHT INTO ZASM STREET, TURN RIGHT INTO DENNEBOOM STATION DROP OFF.

7.1.1.3 DENNEBOOM/MAMELODI EAST TAXI RANK (Origin), WONDERBOOM STATION/WONDERPARK/ROSSLYN (Destination) - GPTSHMATA1931A1(1001MY1000N900052125)FROM DENNEBOOM/MAMELODI EAST TAXI RANK LOAD, INTO TSAMAYA ROAD PROCEED AND JOIN STORMVOEL PROCEED TURN RIGHT INTO N1 TO PIETERSBURG PROCEED TURN LEFT INTO ZAMBESI DRIVE PROCEED PASS KOLONADE, SINOVILLE PROCEED AND TURN RIGHT INTO LAVENDER ROAD, TURN LEFT INTO ONDERSTEPOORT, PROCEED AND PASS AKASIA, PROCEED AND JOIN BRITS ROAD PROCEED AND JOIN ROSSELYN ROAD, PROCEED STRAIGHT INTO ROSSLYN TAXI RANK DROP OFF AND LOAD.

RETURN BACK THE SAME ROUTE. DROP OFF AND LOAD.

7.1.1.3 DENNEBOOM/MAMELODI EAST TAXI RANK (Origin), TEMBISA OAKMOOR TAXI RANK (Destination) -GPTSHMATA1932(1001MY1001MK10052126)FROM DENNEBOOM/MAMELODI EAST TAXI RANK LOAD, PROCEED AND JOIN MASAKHANE ROAD, PROCEED AND JOIN WATLOO ROAD, PROCEED AND JOIN WATER MEYER ROAD, TURN RIGHT INTO N4 WEST, PROCEED AND TURN LEFT INTO N1 SOUTH, PROCEED TURN LEFT INTO JAN SMUTS OFF RAMP (R21) PROCEED AND TURN LEFT INTO OLIFANTSFONTEIN OFF RAMP, TURN RIGHT OLD KEMPTON PARK ROAD DROP OFF, PROCEED STRAIGHT AND TURN LEFT INTO OLD KEMPTON PARK DROP OFF ROAD, TURN RIGHT INTO TEMBISA SOUTH ROAD DROP OFF, PROCEED AND TURN LEFT INTO BRIAN MAZIBUKO STREET DROP OFF, PROCEED STRAIGHT INTO TEMBISA OAKMOOR TAXI RANK DROP OFF AND LOAD.

RETURN BACK THE SAME ROUTE.

7.1.1.3 DENNEBOOM/MAMELODI EAST TAXI RANK (Origin), TEMBISA OAKMOOR TAXI RANK (Destination) -GPTSHMATA1932A1(1001MY1001MK10052127)FROM DENNEBOOM/MAMELODI EAST TAXI RANK LOAD, PROCEED AND JOIN MASAKHANE ROAD, PROCEED AND JOIN WATLOO ROAD, PROCEED AND JOIN WATER MEYER ROAD, TURN RIGHT INTO N4 WEST, PROCEED AND TURN LEFT INTO N1 SOUTH, PROCEED TURN LEFT INTO BOTHA AVENUE, DROP OFF AT IRENE STATION, PROCEED AND JOIN IRENE ROAD, PROCEED STRAIGHT UNTIL AT OLIFANTS FONTEIN ROAD DROP OFF, PROCEED AND PASS TEMBISA HOSPITAL DROP OFF, PROCEED AND JOIN BRIAN MAZIBUKO STREET, PROCEED STRAIGHT INTO TEMBISA OAKMOOR TAXI RANK DROP OFF AND LOAD. RETURN BACK THE SAME ROUTE.

7.1.1.4 DENNEBOOM STATION MAIN TAXI RANK (Origin), NELLMAPIUS\EXT1,2,3,4 (Destination) -GPTSHMATA1916(1001MY1001PO00052312)FROM DENNEBOOM STATION MAIN TAXI RANK .TURN LEFT INTO MASAKHANE ROAD,JOIN SIMON VERMOOTEN ROAD,DROP OFF AND LOAD,TURN LEFT INTO PRETORIA ROAD,TURN LEFT INTO LOV DRIVE AVENUE INTO NELLMAPIUS. DROP OFF AND LOAD.

RETURN BACK THE SAME ROUTES.

- 7.1.1.4 DENNEBOOM/MAMELODI EAST TAXI RANK (Origin), Cullinan (Oak Ave & R513) (Destination) -GPTSH(MATA)1930(1001QA1000Q210120460)FROM DENNEBOOM/ MAMELODI EAST TAXI RANK LOAD, TURN RIGHT INTO TSAMAYA ROAD, PROCEED AND TURN LEFT INTO BAVIAAN ROAD, PROCEED AND RIGHT INTO CULLINAN ROAD, PROCEED STRAIGHT INTO CULLINAN SHOPPING CENTRE DROP OFF AND LOAD, AND RETURN BACK SAME ROUTE TO DENNEBOOM /MAMELODI EAST TAXI RANK.
- 7.1.1.4 DENNEBOOM STATION MAIN TAXI RANK (Origin), DENNILTON MAIN TAXI RANK\* (Destination) -GPSTH(MATA)1933 (1001MY10020G00170533)FROM DENNEBOOM/ MAMELODI EAST TAXI RANK LOAD, TURN RIGHT INTO TSAMAYA ROAD, PROCEED AND TURN LEFT INTO BAVIAAN ROAD, PROCEED STRAIGHT AND JOIN MOLOTO, PROCEED AND PASS MOLOTO VILLAGE, PROCEED AND TURN LEFT INTO KWAMHLANGA TAXI RANK, OFF LOAD AND RETURN BACK TO MOLOTO ROAD, PROCEED AND TURN RIGHT INTO DENNILTON ROAD, PROCEED AND OFFF LOAD AT MOTHETSI SHOPPING CENTER, PHILADELPHIA HOSPITAL, TURN RIGHT INTO VERINA ROAD, TURN LEFT INTO DENNILTON TAXI RANK, OFFLOAD AND LOAD.

RETURN BACK SAME ROUTE TO DENNEBOOM /MAMELODI EAST TAXI RANK.

7.1.1.4 DENNEBOOM\MAMELODI MAIN TAXI RANK (Origin), CENTURION TAXI RANK (Destination) -GPTSH(MATA)1935(1001P91001KT00170561)ALTERNATIVE: From N1 turn left into Rigel Avenue, turn right into Rigel Avenue proceed straight and turn left into Nepture street proceed and turn left into Orion street and turn right into Muskejaad street proceed turn right into Cliff street proceed into Skilpal street proceed and turn left into Elephant street proceed and turn left into Cliff street.

Proceed and off rand into Delmas Road turn right into Hans strydom proceed and join M10 Sunderland Ridge turn left into Kruger Avenue turn right into Hofmeyer turn left into Botha Avenue proceed and turn right into M19 Cantonment Road.

Proceed and join Rabie proceed and turn left into Jean Avenue proceed and turn right into Hendrick Verwoed Avenue. Proceed and turn left into Embarkment road proceed and turn right into Gordon Hood and turn left into Heuwel Avenue proceed and turn right into Mike Crawford street proceed into Centurion taxi rank. RETURN ROUTE FROM CENTURION TO MAMELODI

Nellmapius to John Voster.

From Centurion main taxi rank proceed and turn right into South street proceed and turn right into Heuwel street proceed and turn left into John Voster proceed and turn left into Nellmapius road proceed straight pass R21 proceed and turn left into Delmas Road proceed and turn right into N1 north proceed and join N4 proceed and turn left into Water Meyer proceed and join Watloo Road proceed and turn right into Tsamaya Road, proceed and turn right into Denneboom main taxi rank.

7.1.1.4 Silverton (Old Pretoria Rd) (Origin), EASTLYN PLAZA MAIN TAXI RANK (Destination) -

GPTSH(MATA)1936(1000PH1001TZ00170565)From Silverton station on Moreleta street proceed straight towards west turn right into Dykor street proceed straight, turn left into Stormvoel street proceed straight turn right into Malgas road and turn left into East Lynn taxi rank. Drop off and load all the way.

B. From Silverton station on Moreleta street towards west proceed straight turn right into Cresswell street proceed turn left into koedoespoort street proceed straight into Baviaanspoort road and turn left into Malgas street and turn left into East Lynn taxi tank. Drop off and load all the way.

## 7.1.1.4 Silverton (Old Pretoria Rd) (Origin), Silverton (Old Pretoria Rd) (Destination) -

GPTSH(MATA)1937(1000PH1000PH00170570)FROM SILVERTON RAILWAY STATION TO AROUND SILVERTON AREA

From Silverton station on Moreleta street towards west proceed straight turn left into Cresswell street proceed turn right into Pretoria Road proceed straight turn left into Cussonia street proceed straight turn left into Onida street proceed join Fakkel street proceed straight turn left into Moreleta street to Silverton station load and off load. Drop off and load all the way.

B. From Silverton station on Moreleta street toward west into Dykor street proceed straight turn left into Pretoria street proceed and turn right into Fakkel street proceed and turn left into President street proceed straight turn left into Van wyk street proceed straight turn left into Jansmyn street proceed and turn right into Fountain street proceed turn left into Moreleta street. Proceed up to Silverton station informal taxi rank, drop off and load all the way.

# 7.1.1.4 DENNEBOOM\MAMELODI MAIN TAXI RANK (Origin), DE LA REY (Lyttleton Manor) (Destination) -GPTSH(MATA)1938(1001P91372YD00170574)ALTERNATIVE

From Denneboom – Simon Ver Mooten turn left proceed – drop and load on corner Hans Strydom (M10) and R104 (

Bronkhorstpruit) proceed straight drop and load into Mooiplaas A.H. proceed into Pienaarspoort A.H. area drop and load proceed and turn right on R515 (R25) Kempton park.

Proceed into Bapsfontein A.H. Road. Proceed drop & load in Donkerhoek A.H. area proceed drop/load in Boschkop A.H. area proceed drop/load in Kanana informal settlement area.

Proceed and turn left into R25 drop/load on Rietfontein A.H. area proceed drop/load in Dorstfontein A.H. area proceed drop/load in Vaalbank A.H. area. Proceed and turn left into Dela Ray street proceed turn right into Lamhan street informal taxi rank.

Return the same route drop off and load all the way.

RETURN ROUTE

From Onbekend informal taxi rank proceed straight on R25 Bronkhorstpruit Road proceed and pass corner M6 and R25 informal taxi rank proceed on R25 north and turn left into R515 (R25) proceed and turn left into R104 proceed and turn right into Hans Strydom proceed into Mamelodi East taxi rank drop off and load all the way.

# 7.1.1.4 DENNEBOOM/MAMELODI EAST TAXI RANK (Origin), SOSHANGUVE (SOSHANGUVE) (Destination) -

GPTSH(MATA)1936A(1001QA1000MW00170899)From Denneboom Taxi Rank in Mamelodi via Stormvoel Road into N1 High way join to Bakwena Platinum Road- join Mabopane High Way (R80) – join Commissioner Street- proceed and turn right into Buitekant Street – proceed and turn left into Rietgat Taxi Rank and back to Mamelodi using the same route off loading only.

From Rietgat Taxi rank in Soshanguve- turn right into Buitekant Street- proceed into Commissioner Street – join Mabopane High Way (R80) join Bakwena Platinum Road join N1 High Way into Stormvoel Road turn right into Denneboom Taxi rank off loading only and return back to Soshanguve using the same route. ALTERNATIVE ROUTE

From Denneboom Taxi Rank in Mamelodi turn left into Stormvoel road, proceed with Stormvoel road, turn right into N1 Pietersburg High Way proceed and turn left into Walmanstal R163 road proceed and turn right into Hammanskraal R101 road, turn right into Rooival R101 road proceed and turn right into Soutpans M35 road, proceed and turn left into Soshanguve road and turn right into Commissioner road proceed and turn right into Buitekant Street proceed and turn left into Rietgat Taxi Rank in Soshanguve and return using the same route( back to denneboom taxi rank) in Mamelodi.

7.1.1.4 MAMELODI EAST TEMPORARY ALLOCATED TAXI RANK (Origin), ROSSLYN MAIN TAXI RANK (Destination) -GPTSH(MATA)1931A1(10024D1001Q600170903)From Mamelodi East informal Taxi Rank join Baviaan Road proceed and turn left into Zambezi/ cullinan Road proceed, drop and load at Baviaanspoort, kameeldrift, Zambezi Shopping mall, kolonade, Sinoville proceed and turn right into Lavender road, turn left into Onderstepoort, proceed and pass Akasia proceed and join Brits Road proceed and join Rosslyn road proceed and turn left into Rosslyn Shopping Centre proceed and turn left into Rosslyn Taxi Rank drop and load all the way.

7.1.1.4 DENNEBOOM STATION MAIN TAXI RANK (Origin), Ga-Kgapane (Duiwelskloof) (Destination) -GPTSH(MATA)1939(1001MY1208Q810278267)DENNEBOOM /MAMELODI EAST TAXI RANK. GA-KGAPANE MAIN TAXI RANK FROM DENNEBOOM/MAMELODI EAST TAXI RANK, LOAD, TURN LEFT INTO TSAMAYA ROAD, PROCEED STRAIGHT AND JOIN STORMVOEL ROAD, TURN RIGHT INTO N1 NORTH, OFFRAMP INTO TZANEEN ROAD, PROCEED AND PASS PIETERSBURG, TURN RIGHT INTO SOLOMON DALE ROAD, PROCEED AND PASS MOEKETSI RAILWAY STATION, JOIN DUIWELKLOOF ROAD, TURN LEFT INTO MODJADJI DRIVE , TURN LEFT INTO GA-KGAPANE MAIN TAXI RANK. OFF-LOAD AND LOAD. RETURN BACK SAME ROUTE TO DENNEBOOM /MAMELODI EAST TAXI RANK.

1) AOGPGP0129252 2) SP MAKWELA 59 8	<ul> <li>7030660089</li> <li>3) MPILELE MTHOMBENI, EXT 3 ATTERIDGEVILLE, TSHWANE, 0008 Atteridgeville Saulsville Taxi Owners Association</li> </ul>
<ol> <li>4) not available New OL</li> <li>6)</li> </ol>	5) 1 x 15 (Seating) Gazette Number: GPGTSHW954 (31 Jan 2020)

7.1.) Proposed List of Routes

7.1.1.) Minibus taxi-type service

7.1.1.1. MPHALANE MAIN TAXI RANK (Origin), BLOED STREET RETAIL PARK MAIN TAXI RANK (Destination) -GPTSHASTOA0201(1000K01001Q500052573)FROM MPHALANE MAIN TAXI RANK,LOAD,TURN INTO RIGHT INTO MAUNDE STREET,TURN LEFT INTO HLAHLA STREET,TURN RIGHT INTO MAREKA STREET,JOIN SEISO STREET,TURN RIGHT INTO R104, PROCEED ,DROP OFF AND LOAD,TURN LEFT INTO BOOM STREET,TURN LEFT INTO ANDRIES STREET,TURN RIGHT INTO VERMEULIN STREET,TURN LEFT INTO DU-TOIT STREET, ENTER BLOED STREET RETAIL PARK MAIN TAXI RANK.

RETURN:

FROM PRETORIA RETAIL PARK MAIN TAXI RANK,LOAD,TURN LEFT INTO BLOED STREET,TURN LEFT INTO DF MALAN ROAD,TURN RIGHT INTO R104, DROP OFF AND LOAD,PROCEED STRAIGHT,TURN LEFT INTO SEISO STREET,JOIN MAREKA STREET,TURN LEFT INTO HLAHLA STREET, TURN RIGHT MAUNDE STREET,DROP OFF AND LOAD,PROCEED INTO EXTENTION 6,7,17 DROP OFF ONLY,RETURN BACK TO MPHALANE MAIN TAXI RANK.

7.1.1.2. MPHALANE MAIN TAXI RANK (Origin), BLOED STREET RETAIL PARK MAIN TAXI RANK (Destination) -

## GPTSHASTOA0201A1(1000K01001Q500052574)ALTERNATIVE:A1

FROM MPHALANE MAIN TAXI RANK,LOAD,TURN RIGHT INTO R104,TURN LEFT INTO PAND ROAD,DROP OFF AND LOAD,PROCEED TO LUITUS TURN RIGHT INTO ARCADIAN,OFFRAMP INTO N4 TO KWAGAA PLAZA,JOIN VOM HAGEN STREET,TURN RIGHT DF MALN ,TURN LEFT INTO STRUBEN STREET,TURN RIGHT INTO SHURBAT STREET,TURN LEFT INTO VERMEULIN STREET,TURN LEFT INTO DU-TOIT STREET,ENTER BLOED STREET RETAIL PARK MAIN TAXI RANK.

RETURN:

FROM PRETORIA RETAIL PARK MAIN TAXI RANK,LOAD,TURN LEFT INTO BLOED STREET,TURN LEFT INTO DF MALAN ROAD,TURN LEFT INTO VOM-HAGEN STREET,JOIN N4,OFF-RAMP JOIN ARCADIAN STREET,PROCEED TURN LEFT INTO LAUTUS STREET,PASS LUITUS SECTION JOIN R104,DROP OFF,TURN LEFT INTO MASUPA STREET,ENTRE MPHALANE MAIN TAXI RANK.

7.1.1.3. MPHALANE MAIN TAXI RANK (Origin), VANDERWALT STREET TAXI RANK (Destination) -GPTSHASTOA0202(1000K01000LC00052575)FROM MPHALANE MAIN TAXI RANK,LOAD,TURN RIGHT INTO MAUNDE STREET,TURN LEFT INTO KWAGGA ROAD,TURN RIGHT INTO SOUTER STREET,DROP OFF AND LOAD,JOIN SCHUMAN STREET,DROP OFF ONLY,PROCEED ,TURN LEFT INTO DU-TOIT STREET,DROP OFF,TURN LEFT INTO PRETORIUS STREET,TURN RIGHT INTO WANDER-WALT STREET, WANDER WALT TAXI RANK.

RETURN:

FROM WANDER- WALT MAIN TAXI RANK,LOAD,TURN LEFT INTO PROES STREET,TURN LEFT INTO SCHURBAT STREET,TURN RIGHT INTO SKINNNER STREET, JOIN MICHEL STREET,DROP OFF AND LOAD,TURN LEFT INTO KWAGGA ROAD,DROP OFF AND LOAD,TURN RIHGT INTO MAUNDE STREET,ENTER MPHALANE MAIN TAXI RANK.

## ALTERNATIVE RETURN:

FROM WANDER- WALT MAIN TAXI RANK,LOAD,TURN LEFT INTO PROES STREET,RIGHT INTO DF MALAN ROAD TURN LEFT INTO VOM-HAGEN STREET,JOIN N4 PROCEED INTO KWAGGA PLAZAAR,OFF-RAMP AND JOIN ACADIAN STREET,PROCEED INTO KALAFONG HOSPITAL ,DROP OFF ONLY,TURN RIGHT INTO MORWE STREET,TURN LEFT INTO KOMANE STREET,TURN RIGHT INTO RAMUSHU STREET,DROP OFF ONLY,TURN LEFT INTO SEKHU STREET,TURN RIGHT INTO RAMOKGOPA STREET,ENTER MPHALANE MAIN TAXI RANK.

7.1.1.4. ATTERIDGEVILLE MPHALANE MAIN TAXI RANK (Origin), LAUDIUM MAIN TAXI RANK (Destination) -GPTSHASTOA0203(1000JT1001QF00052576)FROM MPHALANE MAIN TAXI RANK,LOAD,TURN RIGHT INTO MAUNDE STREET,PROCEED STRAIGHT INTO ISCOR TAXI RANK DROP ONLY,ALONG THE ROUTE OF DROP OFF AND LOAD,TURN LEFT INTO KWAGA ROAD,TURN RIGHT INTO TRANSORANGE STREET,DROP OFF AND LOAD,TURN LEFT INTO KWAGA ROAD,TURN RIGHT INTO JEWEL STREET,TURN RIGHT INTO TANGERINE STREET,PROCEED STRAIGHT TO 9TH STREET,ENTER LAUDIUM MAIN TAXI RANK.

RETURN:

FROM LAUDIUM MAIN TAXI RANK,LOAD,TURN LEFT INTO JEWEL STREET,PROCEED AND TURN LEFT INTO KWAGA ROAD,TURN LEFT INTO ISCOR TAXI RANK DROP OFF AND LOAD,TURN RIGHT INTO MAUNDE STREET,DROP OFF ONLY,PROCEED AND DROP OFF INTO BRAZAVILLE,EXTENTION 6,DROP OFF ONLY,EXTERNTION 17, PHOMOLONG DROP OFF ONLY,JOIN MAUNDE STREET, ENTER MPHALANE MAIN TAXI RANK.

- 7.1.1.5. MPHALANE MAIN TAXI RANK (Origin), ISCOR MAIN TAXI RANK (Destination) -GPTSHASTOA0204(1000K01000K900052581)FROM MPHALANE MAIN TAXI RANK,TURN RIGHT INTO MAUNDE STREET,PROCEED STRAIGHT TURN LEFT INTO SEKHU STREET,TURN RIGHT INTO MORWE STREET,TURN LEFT INTO TLOU STREET,TURN RIGHT INTO R104,TURN LEFT INTO CITRON STREET,TURN LEFT INTO MAKHOSONKE STREET,TURN LEFT INTO RUTH FIRST,JOIN CITRON STREET,TURN LEFT INTO TLOU STREET,TURN RIGHT INTO MORWE STREET,TURN LEFT INTO SEKHU STREET,TURN LEFT INTO MAUNDE STREET,PROCEED STRAIGHT INTO ISCOR MAIN TAXI RANK, RETURN SAME ROUTE
- 7.1.1.6. ATTERIDGEVILLE MPHALANE MAIN TAXI RANK (Origin), SAUSVILLE STATION MAIN TAXI RANK (Destination) -GPTSHASTOA0205(1000JT1000K100052583)FROM ATTRIDGEVILLE MAIN TAXI RANK,LOAD,TURN LEFT INTO MAUNDE STREET,TURN RIGHT INTO MASUPA STREET,PROCEED STRAIGHT,PASS SAULSVILLE STATION,DROP OFF AND LOAD,TURN RIGHT INTO SEKHU STREET,DROP OFF AND LOAD,TURN RIGHT INTO MAUNDE STREET,ENTRE MPHALANE MAIN TAXI RANK.RETURN BACK USING THE SAME ROUTE
- 7.1.1.7. ATTERIDGEVILLE MPHALANE MAIN TAXI RANK (Origin), SAUSVILLE STATION MAIN TAXI RANK (Destination) -GPSHASTOA0205A1(1000JS1000K100052586)ALTERNATIVE:A1 FROM MPHALANE MAIN TAXI RANK ,LOAD,TURN LEFT INTO MAUNDE STREET,PROCEED STRAIGHT INTO PHOMOLONG SECTION,DROP OFF AND LOAD ,BRAZAVILLE, DROP OFF AND LOAD MABUNDA SECTION,DROP OFF AND LOAD,EXTENTION 17,DROP OFF AND LOAD,SUPERMAKET DROP OFF AND LOAD,TURN LEFT INTO

MOJAJI STREET, TURN LEFT INTO TLHAKOLE STREET, TURN RIGHT INTO CHAUKE STREET, PROCEED TURN LEFT INTO MASUPA STREET, PROCEED STRAIGHT INTO SAUSVILLE STATION.RETUN BACK SAME ROUTE. BACK TO MPHALANE MAIN TAXI RANK.

- 7.1.1.8. MPHALANE MAIN TAXI RANK (Origin), KALAFONG HOSPITAL TAXI RANK (Destination) -GPTSHASTOA0206(1000K01000K300052588)FROM MPHALANE MAIN TAXI RANK, ,TURN LEFT INTO MAUNDE STREET,TURN LEFT INTO KHOZA STREET,DROP OFF AND LOAD,PROCEED STRAIGHT TO TECHNICAL,DROP OFF AND LOAD,TURN RIGHT INTO KALAFONG MAIN TAXI RANK,RETURN BACK SAME ROUTE TO MPHALANE MAIN TAXI RANK
- 7.1.1.9. MPHALANE MAIN TAXI RANK (Origin), KALAFONG HOSPITAL TAXI RANK (Destination) -GPTSHASTOA0206A1(1000K01000K300052589)ALTERNATIVE A1: FROM MPHALANE MAIN TAXI RANK,LOAD,TURN RIGHT INTO MAUNDE STREET,DROP OFF AND LOAD,TURN LEFT INTO HLAHLA STREET,TURN RIGHT INTO MAREKA STREET,JOIN SEEISO STREET,DFROP OFF AND LOAD,TURN RIGHT INTO KALAFONG HOSPITAL,DROP OFF AND LOAD,RETURN BACK SAME ROUTE TO MPHALANE MAIN TAXI RANK
- 7.1.1.1 MPHALANE MAIN TAXI RANK (Origin), LAUDIUM MAIN TAXI RANK (Destination) -GPTSHASTOA0207(1000K01001QF00052590)FROM MPHALANE MAIN TAXI RANK,LOAD,TURN INTO RIGHT INTO MAUNDE STREET,DROP OFF AND LOAD,TURN RIGHT INTO KWAGA ROAD,TURN RIGHT INTO SCHURINEBERG STREET,ENTRE LADIUM MAIN TAXI RANK

RETURN:

FROM LAUDIUM MAIN TAXI RANK,LOAD,TURN RIGHT INTO SCHURINEBERG STREET,TURN LEFT INTO KWAGA ROAD,TURN LEFT INTO MAUNDE STREET,DROP OFF AND LOAD,PROCEED INTO EXTENTION 6,7,17,DROP OFF AND LOAD,RETURN BACK TO MPHALANE MAIN TAXI RANK.

- 7.1.1.1 MPHALANE MAIN TAXI RANK (Origin), ATTERIDGEVILLE STATION TAXI RANK (Destination) -GPTSHASTOA0208(1000K01000JT00052592)FROM MPHALANE MAIN TAXI RANK,TURN RIGHT INTO MAUNDE STREET,TURN RIGHT INTO HLAHLA STREER,PROCEED STRAIGHT TURN LEFT INTO LETSWALO STREET,TURN LEFT INTO MADIBA STREET,DROP OFF AND LOAD,TURN RIGHT INTO MAGOMBANE STREET,TURN LEFT INTO MAUNDE STREET,TURN RIGHT INTO HLAHLA STREET,PROCEED STRIAGHT INTO MORWE STREET,TURN RIGHT ENTER ATTRIDGEVILLE STATION,DROP OFF AND LOAD,RETURN BACK SAME ROUTE BACK TO MPHALANE MAIN TAXI RANK.
- 7.1.1.1 MPHALANE MAIN TAXI RANK (Origin), EXTENSION 6,7&17;RAZAVILLE;PHOMOLONG (Destination) -GPTSHASTOA0209(1000K01000GX00052593)FROM MPHALANE MAIN TAXI RANK,TURN LEFT INTO MAUNDE STREET,PROCEED,PASS PHOMOLONG SECTION,DROP OFF AND LOAD,BRAZAVILLE,SUPERMARKET DROP OFF AND LOAD,TURN LEFT INTO MASUPA STREET,TURN RIGHT INTO RAMOKGOPA STREET DROP OFF AND LOAD,TURN LEFT INTO KOMANE STREET,TURN RIGHT INTO MORWE STREET,RETURN BACK SAME ROUTE TO MPHALANE MAIN TAXI RANK.
- 7.1.1.1 MPHALANE MAIN TAXI RANK (Origin), PRETORIA RETAIL PARK MAIN TAXI RANK (Destination) -GPTSHASTOA0210(1000K01001MX00052594)FROM MPHALANE MAIN TAXI RANK,TURN LEFT INTO MASUPA STREET,TURN RIGHT INTO CHURCH STREET (R104),TURN LEFT INTO DF MALAN ROAD,TURN RIGHT INTO BOOM STREET,TURN LEFT INTO MARABASTARD MAIN TAXI RANK,DROP OFF ONLY,TURN RIGHT INTO ANDRIES STREET,TURN LEFT INTO VERMEULIN STREET,TURN LEFT INTO VANDER-WALT MAIN TAXI RANK.

RETURN:

FROM WANDER- WALT MAIN TAXI RANK,LOAD,TURN LEFT INTO PROED STREET,RIGHT INTO DF MALAN ROAD,OFF-RAMP INTO T.U.T,TURN LEFT INTO VAN-DEMBERG STREET,TURN RIGHT INTO STAATSARTILLERIE STREET,TURN LEFT INTO DUPLESSI STREET,TURN LEFT INTO ALBERTINO STREET,TURN RIGHT INTO MOKEL STREET,TURN LEFT INTO SECHARACHANG STREET,TURN RIGHT INTO N4,OFFRAMP INTO ARCADIAN STREET,TURN LEFT INTO LAUTUS STREET,PROCEED TO LAUTUAS EXTENTION,TURN RIGHT JOIN R104,TURN LEFT INTO MASUPA STREET,TURN RIGHT INTO MAUNDE STREET,JOIN R511,TURN LEFT INTO R512,TURN LEFT INTO R104, PROCEED INTO BROEDERSTROOM TAXI RANK,DROP OFF AND LOAD,PROCEED AND TURN RIGHT INTO MPHALANE MAIN TAXI RANK.

1) AOGPGP0129252 2) SP MAKWELA 5907030660089 9	<ol> <li>MPILELE MTHOMBENI, EXT 3 ATTERIDGEVILLE, TSHWANE, 0008 Atteridgeville Saulsville Taxi Owners Association</li> </ol>
<ul><li>4) not available New OL</li><li>6)</li></ul>	5) 1 x 15 (Seating) Gazette Number:  GPGTSHW954 (31 Jan 2020)

- 7.1.) Proposed List of Routes
- 7.1.1.) Minibus taxi-type service
- 7.1.1.1. ATTERIDGEVILLE MPHALANE MAIN TAXI RANK (Origin), SAUSVILLE STATION MAIN TAXI RANK (Destination) -GPTSHASTOA0205(1000JT1000K100052583)FROM ATTRIDGEVILLE MAIN TAXI RANK,LOAD,TURN LEFT INTO MAUNDE STREET,TURN RIGHT INTO MASUPA STREET,PROCEED STRAIGHT,PASS SAULSVILLE STATION,DROP OFF AND LOAD,TURN RIGHT INTO SEKHU STREET,DROP OFF AND LOAD,TURN RIGHT INTO MAUNDE STREET,ENTRE MPHALANE MAIN TAXI RANK.RETURN BACK USING THE SAME ROUTE
- 7.1.1.2. ATTERIDGEVILLE MPHALANE MAIN TAXI RANK (Origin), SAUSVILLE STATION MAIN TAXI RANK (Destination) -GPSHASTOA0205A1(1000JS1000K100052586)ALTERNATIVE:A1 FROM MPHALANE MAIN TAXI RANK ,LOAD,TURN LEFT INTO MAUNDE STREET,PROCEED STRAIGHT INTO PHOMOLONG SECTION,DROP OFF AND LOAD ,BRAZAVILLE, DROP OFF AND LOAD MABUNDA SECTION,DROP OFF AND LOAD,EXTENTION 17,DROP OFF AND LOAD,SUPERMAKET DROP OFF AND LOAD,TURN LEFT INTO MOJAJI STREET,TURN LEFT INTO TLHAKOLE STREET,TURN RIGHT INTO CHAUKE STREET, PROCEED TURN LEFT INTO MASUPA STREET,PROCEED STRAIGHT INTO SAUSVILLE STATION.RETUN BACK SAME ROUTE. BACK TO MPHALANE MAIN TAXI RANK.
- 7.1.1.3. MPHALANE MAIN TAXI RANK (Origin), BLOED STREET RETAIL PARK MAIN TAXI RANK (Destination) -GPTSHASTOA0201(1000K01001Q500052573)FROM MPHALANE MAIN TAXI RANK,LOAD,TURN INTO RIGHT INTO MAUNDE STREET,TURN LEFT INTO HLAHLA STREET,TURN RIGHT INTO MAREKA STREET,JOIN SEISO STREET,TURN RIGHT INTO R104, PROCEED ,DROP OFF AND LOAD,TURN LEFT INTO BOOM STREET,TURN LEFT INTO ANDRIES STREET,TURN RIGHT INTO VERMEULIN STREET,TURN LEFT INTO DU-TOIT STREET, ENTER BLOED STREET RETAIL PARK MAIN TAXI RANK.

RETURN:

FROM PRETORIA RETAIL PARK MAIN TAXI RANK,LOAD,TURN LEFT INTO BLOED STREET,TURN LEFT INTO DF MALAN ROAD,TURN RIGHT INTO R104, DROP OFF AND LOAD,PROCEED STRAIGHT,TURN LEFT INTO SEISO STREET,JOIN MAREKA STREET,TURN LEFT INTO HLAHLA STREET, TURN RIGHT MAUNDE STREET,DROP OFF AND LOAD,PROCEED INTO EXTENTION 6,7,17 DROP OFF ONLY,RETURN BACK TO MPHALANE MAIN TAXI RANK.

7.1.1.4. MPHALANE MAIN TAXI RANK (Origin), BLOED STREET RETAIL PARK MAIN TAXI RANK (Destination) -GPTSHASTOA0201A1(1000K01001Q500052574)ALTERNATIVE:A1 FROM MPHALANE MAIN TAXI RANK,LOAD,TURN RIGHT INTO R104,TURN LEFT INTO PAND ROAD,DROP OFF AND LOAD,PROCEED TO LUITUS TURN RIGHT INTO ARCADIAN,OFFRAMP INTO N4 TO KWAGAA PLAZA,JOIN VOM HAGEN STREET,TURN RIGHT DF MALN ,TURN LEFT INTO STRUBEN STREET,TURN RIGHT INTO SHURBAT STREET,TURN LEFT INTO VERMEULIN STREET,TURN LEFT INTO DU-TOIT STREET,ENTER BLOED STREET RETAIL PARK MAIN TAXI RANK.

RETURN:

FROM PRETORIA RETAIL PARK MAIN TAXI RANK,LOAD,TURN LEFT INTO BLOED STREET,TURN LEFT INTO DF MALAN ROAD,TURN LEFT INTO VOM-HAGEN STREET,JOIN N4,OFF-RAMP JOIN ARCADIAN STREET,PROCEED TURN LEFT INTO LAUTUS STREET,PASS LUITUS SECTION JOIN R104,DROP OFF,TURN LEFT INTO MASUPA STREET,ENTRE MPHALANE MAIN TAXI RANK.

7.1.1.5. MPHALANE MAIN TAXI RANK (Origin), VANDERWALT STREET TAXI RANK (Destination) -

GPTSHASTOA0202(1000K01000LC00052575)FROM MPHALANE MAIN TAXI RANK,LOAD,TURN RIGHT INTO MAUNDE STREET,TURN LEFT INTO KWAGGA ROAD,TURN RIGHT INTO SOUTER STREET,DROP OFF AND LOAD,JOIN SCHUMAN STREET,DROP OFF ONLY,PROCEED ,TURN LEFT INTO DU-TOIT STREET,DROP OFF,TURN LEFT INTO PRETORIUS STREET,TURN RIGHT INTO WANDER-WALT STREET, WANDER WALT TAXI RANK.

RETURN:

FROM WANDER- WALT MAIN TAXI RANK,LOAD,TURN LEFT INTO PROES STREET,TURN LEFT INTO SCHURBAT STREET,TURN RIGHT INTO SKINNNER STREET, JOIN MICHEL STREET,DROP OFF AND LOAD,TURN LEFT INTO KWAGGA ROAD,DROP OFF AND LOAD,TURN RIHGT INTO MAUNDE STREET,ENTER MPHALANE MAIN TAXI RANK.

## ALTERNATIVE RETURN:

FROM WANDER- WALT MAIN TAXI RANK,LOAD,TURN LEFT INTO PROES STREET,RIGHT INTO DF MALAN ROAD TURN LEFT INTO VOM-HAGEN STREET,JOIN N4 PROCEED INTO KWAGGA PLAZAAR,OFF-RAMP AND JOIN ACADIAN STREET,PROCEED INTO KALAFONG HOSPITAL ,DROP OFF ONLY,TURN RIGHT INTO MORWE STREET,TURN LEFT INTO KOMANE STREET,TURN RIGHT INTO RAMUSHU STREET,DROP OFF ONLY,TURN LEFT INTO SEKHU STREET,TURN RIGHT INTO RAMOKGOPA STREET,ENTER MPHALANE MAIN TAXI RANK.

7.1.1.6. ATTERIDGEVILLE MPHALANE MAIN TAXI RANK (Origin), LAUDIUM MAIN TAXI RANK (Destination) -GPTSHASTOA0203(1000JT1001QF00052576)FROM MPHALANE MAIN TAXI RANK,LOAD,TURN RIGHT INTO MAUNDE STREET,PROCEED STRAIGHT INTO ISCOR TAXI RANK DROP ONLY,ALONG THE ROUTE OF DROP

OFF AND LOAD, TURN LEFT INTO KWAGA ROAD, TURN RIGHT INTO TRANSORANGE STREET, DROP OFF AND LOAD, TURN LEFT INTO KWAGA ROAD, TURN RIGHT INTO JEWEL STREET, TURN RIGHT INTO TANGERINE STREET, PROCEED STRAIGHT TO 9TH STREET, ENTER LAUDIUM MAIN TAXI RANK.

RETURN:

FROM LAUDIUM MAIN TAXI RANK,LOAD,TURN LEFT INTO JEWEL STREET,PROCEED AND TURN LEFT INTO KWAGA ROAD,TURN LEFT INTO ISCOR TAXI RANK DROP OFF AND LOAD,TURN RIGHT INTO MAUNDE STREET,DROP OFF ONLY,PROCEED AND DROP OFF INTO BRAZAVILLE,EXTENTION 6,DROP OFF ONLY,EXTERNTION 17, PHOMOLONG DROP OFF ONLY,JOIN MAUNDE STREET, ENTER MPHALANE MAIN TAXI RANK.

- 7.1.1.7. MPHALANE MAIN TAXI RANK (Origin), ISCOR MAIN TAXI RANK (Destination) -GPTSHASTOA0204(1000K01000K900052581)FROM MPHALANE MAIN TAXI RANK,TURN RIGHT INTO MAUNDE STREET,PROCEED STRAIGHT TURN LEFT INTO SEKHU STREET,TURN RIGHT INTO MORWE STREET,TURN LEFT INTO TLOU STREET,TURN RIGHT INTO R104,TURN LEFT INTO CITRON STREET,TURN LEFT INTO MAKHOSONKE STREET,TURN LEFT INTO RUTH FIRST,JOIN CITRON STREET,TURN LEFT INTO TLOU STREET,TURN RIGHT INTO MORWE STREET,TURN LEFT INTO SEKHU STREET,TURN LEFT INTO MAUNDE STREET,PROCEED STRAIGHT INTO ISCOR MAIN TAXI RANK, RETURN SAME ROUTE
- 7.1.1.8. MPHALANE MAIN TAXI RANK (Origin), EXTENSION 6,7&17;RAZAVILLE;PHOMOLONG (Destination) -GPTSHASTOA0209(1000K01000GX00052593)FROM MPHALANE MAIN TAXI RANK,TURN LEFT INTO MAUNDE STREET,PROCEED,PASS PHOMOLONG SECTION,DROP OFF AND LOAD,BRAZAVILLE,SUPERMARKET DROP OFF AND LOAD,TURN LEFT INTO MASUPA STREET,TURN RIGHT INTO RAMOKGOPA STREET DROP OFF AND LOAD,TURN LEFT INTO KOMANE STREET,TURN RIGHT INTO MORWE STREET,RETURN BACK SAME ROUTE TO MPHALANE MAIN TAXI RANK.
- 7.1.1.9. MPHALANE MAIN TAXI RANK (Origin), PRETORIA RETAIL PARK MAIN TAXI RANK (Destination) -GPTSHASTOA0210(1000K01001MX00052594)FROM MPHALANE MAIN TAXI RANK,TURN LEFT INTO MASUPA STREET,TURN RIGHT INTO CHURCH STREET (R104),TURN LEFT INTO DF MALAN ROAD,TURN RIGHT INTO BOOM STREET,TURN LEFT INTO MARABASTARD MAIN TAXI RANK,DROP OFF ONLY,TURN RIGHT INTO ANDRIES STREET,TURN LEFT INTO VERMEULIN STREET,TURN LEFT INTO VANDER-WALT MAIN TAXI RANK.

RETURN:

FROM WANDER- WALT MAIN TAXI RANK,LOAD,TURN LEFT INTO PROED STREET,RIGHT INTO DF MALAN ROAD,OFF-RAMP INTO T.U.T,TURN LEFT INTO VAN-DEMBERG STREET,TURN RIGHT INTO STAATSARTILLERIE STREET,TURN LEFT INTO DUPLESSI STREET,TURN LEFT INTO ALBERTINO STREET,TURN RIGHT INTO MOKEL STREET,TURN LEFT INTO SECHARACHANG STREET,TURN RIGHT INTO N4,OFFRAMP INTO ARCADIAN STREET,TURN LEFT INTO LAUTUS STREET,PROCEED TO LAUTUAS EXTENTION,TURN RIGHT JOIN R104,TURN LEFT INTO MASUPA STREET,TURN RIGHT INTO MAUNDE STREET,JOIN R511,TURN LEFT INTO R512,TURN LEFT INTO R104, PROCEED INTO BROEDERSTROOM TAXI RANK,DROP OFF AND LOAD,PROCEED AND TURN RIGHT INTO MPHALANE MAIN TAXI RANK.

- 7.1.1.1 MPHALANE MAIN TAXI RANK (Origin), KALAFONG HOSPITAL TAXI RANK (Destination) -GPTSHASTOA0206(1000K01000K300052588)FROM MPHALANE MAIN TAXI RANK, ,TURN LEFT INTO MAUNDE STREET,TURN LEFT INTO KHOZA STREET,DROP OFF AND LOAD,PROCEED STRAIGHT TO TECHNICAL,DROP OFF AND LOAD,TURN RIGHT INTO KALAFONG MAIN TAXI RANK,RETURN BACK SAME ROUTE TO MPHALANE MAIN TAXI RANK
- 7.1.1.1 MPHALANE MAIN TAXI RANK (Origin), KALAFONG HOSPITAL TAXI RANK (Destination) -GPTSHASTOA0206A1(1000K01000K300052589)ALTERNATIVE A1: FROM MPHALANE MAIN TAXI RANK,LOAD,TURN RIGHT INTO MAUNDE STREET,DROP OFF AND LOAD,TURN LEFT INTO HLAHLA STREET,TURN RIGHT INTO MAREKA STREET,JOIN SEEISO STREET,DFROP OFF AND LOAD,TURN RIGHT INTO KALAFONG HOSPITAL,DROP OFF AND LOAD,RETURN BACK SAME ROUTE TO MPHALANE MAIN TAXI RANK
- 7.1.1.1 MPHALANE MAIN TAXI RANK (Origin), LAUDIUM MAIN TAXI RANK (Destination) -GPTSHASTOA0207(1000K01001QF00052590)FROM MPHALANE MAIN TAXI RANK,LOAD,TURN INTO RIGHT INTO MAUNDE STREET,DROP OFF AND LOAD,TURN RIGHT INTO KWAGA ROAD,TURN RIGHT INTO SCHURINEBERG STREET,ENTRE LADIUM MAIN TAXI RANK

RETURN:

FROM LAUDIUM MAIN TAXI RANK,LOAD,TURN RIGHT INTO SCHURINEBERG STREET,TURN LEFT INTO KWAGA ROAD,TURN LEFT INTO MAUNDE STREET,DROP OFF AND LOAD,PROCEED INTO EXTENTION 6,7,17,DROP OFF AND LOAD,RETURN BACK TO MPHALANE MAIN TAXI RANK.

7.1.1.1 MPHALANE MAIN TAXI RANK (Origin), ATTERIDGEVILLE STATION TAXI RANK (Destination) -GPTSHASTOA0208(1000K01000JT00052592)FROM MPHALANE MAIN TAXI RANK,TURN RIGHT INTO MAUNDE STREET,TURN RIGHT INTO HLAHLA STREER,PROCEED STRAIGHT TURN LEFT INTO LETSWALO STREET,TURN LEFT INTO MADIBA STREET,DROP OFF AND LOAD,TURN RIGHT INTO MAGOMBANE STREET,TURN LEFT INTO MAUNDE STREET,TURN RIGHT INTO HLAHLA STREET,PROCEED STRIAGHT INTO MORWE STREET,TURN RIGHT ENTER ATTRIDGEVILLE STATION,DROP OFF AND LOAD,RETURN BACK SAME ROUTE BACK TO MPHALANE MAIN TAXI RANK.

1) AOGPGP0129253 2) SP MAKWELA 5907030660089 0	<ol> <li>MPILELE MTHOMBENI, EXT 3 ATTERIDGEVILLE, TSHWANE, 0008 Atteridgeville Saulsville Taxi Owners Association</li> </ol>
<ol> <li>4) not available New OL</li> <li>6)</li> </ol>	5) 1 x 15 (Seating) Gazette Number: GPGTSHW954 (31 Jan 2020)

## 7.1.) Proposed List of Routes

7.1.1.) Minibus taxi-type service

7.1.1.1. MPHALANE MAIN TAXI RANK (Origin), BLOED STREET RETAIL PARK MAIN TAXI RANK (Destination) -GPTSHASTOA0201A1(1000K01001Q500052574)ALTERNATIVE:A1

FROM MPHALANE MAIN TAXI RANK,LOAD,TURN RIGHT INTO R104,TURN LEFT INTO PAND ROAD,DROP OFF AND LOAD,PROCEED TO LUITUS TURN RIGHT INTO ARCADIAN,OFFRAMP INTO N4 TO KWAGAA PLAZA,JOIN VOM HAGEN STREET,TURN RIGHT DF MALN ,TURN LEFT INTO STRUBEN STREET,TURN RIGHT INTO SHURBAT STREET,TURN LEFT INTO VERMEULIN STREET,TURN LEFT INTO DU-TOIT STREET,ENTER BLOED STREET RETAIL PARK MAIN TAXI RANK.

## RETURN:

FROM PRETORIA RETAIL PARK MAIN TAXI RANK,LOAD,TURN LEFT INTO BLOED STREET,TURN LEFT INTO DF MALAN ROAD,TURN LEFT INTO VOM-HAGEN STREET,JOIN N4,OFF-RAMP JOIN ARCADIAN STREET,PROCEED TURN LEFT INTO LAUTUS STREET,PASS LUITUS SECTION JOIN R104,DROP OFF,TURN LEFT INTO MASUPA STREET,ENTRE MPHALANE MAIN TAXI RANK.

7.1.1.2. MPHALANE MAIN TAXI RANK (Origin), VANDERWALT STREET TAXI RANK (Destination) -GPTSHASTOA0202(1000K01000LC00052575)FROM MPHALANE MAIN TAXI RANK,LOAD,TURN RIGHT INTO MAUNDE STREET,TURN LEFT INTO KWAGGA ROAD,TURN RIGHT INTO SOUTER STREET,DROP OFF AND LOAD,JOIN SCHUMAN STREET,DROP OFF ONLY,PROCEED ,TURN LEFT INTO DU-TOIT STREET,DROP OFF,TURN LEFT INTO PRETORIUS STREET,TURN RIGHT INTO WANDER-WALT STREET, WANDER WALT TAXI RANK.

RETURN:

FROM WANDER- WALT MAIN TAXI RANK,LOAD,TURN LEFT INTO PROES STREET,TURN LEFT INTO SCHURBAT STREET,TURN RIGHT INTO SKINNNER STREET, JOIN MICHEL STREET,DROP OFF AND LOAD,TURN LEFT INTO KWAGGA ROAD,DROP OFF AND LOAD,TURN RIHGT INTO MAUNDE STREET,ENTER MPHALANE MAIN TAXI RANK.

## ALTERNATIVE RETURN:

FROM WANDER- WALT MAIN TAXI RANK,LOAD,TURN LEFT INTO PROES STREET,RIGHT INTO DF MALAN ROAD TURN LEFT INTO VOM-HAGEN STREET,JOIN N4 PROCEED INTO KWAGGA PLAZAAR,OFF-RAMP AND JOIN ACADIAN STREET,PROCEED INTO KALAFONG HOSPITAL ,DROP OFF ONLY,TURN RIGHT INTO MORWE STREET,TURN LEFT INTO KOMANE STREET,TURN RIGHT INTO RAMUSHU STREET,DROP OFF ONLY,TURN LEFT INTO SEKHU STREET,TURN RIGHT INTO RAMOKGOPA STREET,ENTER MPHALANE MAIN TAXI RANK.

7.1.1.3. ATTERIDGEVILLE MPHALANE MAIN TAXI RANK (Origin), LAUDIUM MAIN TAXI RANK (Destination) -GPTSHASTOA0203(1000JT1001QF00052576)FROM MPHALANE MAIN TAXI RANK,LOAD,TURN RIGHT INTO MAUNDE STREET,PROCEED STRAIGHT INTO ISCOR TAXI RANK DROP ONLY,ALONG THE ROUTE OF DROP OFF AND LOAD,TURN LEFT INTO KWAGA ROAD,TURN RIGHT INTO TRANSORANGE STREET,DROP OFF AND LOAD,TURN LEFT INTO KWAGA ROAD,TURN RIGHT INTO JEWEL STREET,TURN RIGHT INTO TANGERINE STREET,PROCEED STRAIGHT TO 9TH STREET,ENTER LAUDIUM MAIN TAXI RANK.

RETURN:

FROM LAUDIUM MAIN TAXI RANK,LOAD,TURN LEFT INTO JEWEL STREET,PROCEED AND TURN LEFT INTO KWAGA ROAD,TURN LEFT INTO ISCOR TAXI RANK DROP OFF AND LOAD,TURN RIGHT INTO MAUNDE STREET,DROP OFF ONLY,PROCEED AND DROP OFF INTO BRAZAVILLE,EXTENTION 6,DROP OFF ONLY,EXTERNTION 17, PHOMOLONG DROP OFF ONLY,JOIN MAUNDE STREET, ENTER MPHALANE MAIN TAXI RANK.

- 7.1.1.4. MPHALANE MAIN TAXI RANK (Origin), ISCOR MAIN TAXI RANK (Destination) -GPTSHASTOA0204(1000K01000K900052581)FROM MPHALANE MAIN TAXI RANK, TURN RIGHT INTO MAUNDE STREET, PROCEED STRAIGHT TURN LEFT INTO SEKHU STREET, TURN RIGHT INTO MORWE STREET, TURN LEFT INTO TLOU STREET, TURN RIGHT INTO R104, TURN LEFT INTO CITRON STREET, TURN LEFT INTO MAKHOSONKE STREET, TURN LEFT INTO RUTH FIRST, JOIN CITRON STREET, TURN LEFT INTO TLOU STREET, TURN RIGHT INTO MORWE STREET, TURN LEFT INTO SEKHU STREET, TURN LEFT INTO MAUNDE STREET, TURN RIGHT INTO MORWE STREET, TURN LEFT INTO SEKHU STREET, TURN LEFT INTO MAUNDE STREET, PROCEED STRAIGHT INTO ISCOR MAIN TAXI RANK, RETURN SAME ROUTE
- 7.1.1.5. ATTERIDGEVILLE MPHALANE MAIN TAXI RANK (Origin), SAUSVILLE STATION MAIN TAXI RANK (Destination) -GPTSHASTOA0205(1000JT1000K100052583)FROM ATTRIDGEVILLE MAIN TAXI RANK,LOAD,TURN LEFT INTO MAUNDE STREET,TURN RIGHT INTO MASUPA STREET,PROCEED STRAIGHT,PASS SAULSVILLE STATION,DROP OFF AND LOAD,TURN RIGHT INTO SEKHU STREET,DROP OFF AND LOAD,TURN RIGHT INTO MAUNDE STREET,ENTRE MPHALANE MAIN TAXI RANK.RETURN BACK USING THE SAME ROUTE
- 7.1.1.6. ATTERIDGEVILLE MPHALANE MAIN TAXI RANK (Origin), SAUSVILLE STATION MAIN TAXI RANK (Destination) -GPSHASTOA0205A1(1000JS1000K100052586)ALTERNATIVE:A1 FROM MPHALANE MAIN TAXI RANK ,LOAD,TURN LEFT INTO MAUNDE STREET,PROCEED STRAIGHT INTO PHOMOLONG SECTION,DROP OFF AND LOAD ,BRAZAVILLE, DROP OFF AND LOAD MABUNDA SECTION,DROP OFF AND LOAD,EXTENTION 17,DROP OFF AND LOAD,SUPERMAKET DROP OFF AND LOAD,TURN LEFT INTO MOJAJI STREET,TURN LEFT INTO TLHAKOLE STREET,TURN RIGHT INTO CHAUKE STREET, PROCEED TURN LEFT INTO MASUPA STREET,PROCEED STRAIGHT INTO SAUSVILLE STATION.RETUN BACK SAME ROUTE. BACK TO MPHALANE MAIN TAXI RANK.
- 7.1.1.7. MPHALANE MAIN TAXI RANK (Origin), KALAFONG HOSPITAL TAXI RANK (Destination) -GPTSHASTOA0206(1000K01000K300052588)FROM MPHALANE MAIN TAXI RANK, ,TURN LEFT INTO MAUNDE STREET,TURN LEFT INTO KHOZA STREET,DROP OFF AND LOAD,PROCEED STRAIGHT TO TECHNICAL,DROP OFF AND LOAD,TURN RIGHT INTO KALAFONG MAIN TAXI RANK,RETURN BACK SAME ROUTE TO MPHALANE MAIN TAXI RANK
- 7.1.1.8. MPHALANE MAIN TAXI RANK (Origin), BLOED STREET RETAIL PARK MAIN TAXI RANK (Destination) -GPTSHASTOA0201(1000K01001Q500052573)FROM MPHALANE MAIN TAXI RANK,LOAD,TURN INTO RIGHT INTO MAUNDE STREET,TURN LEFT INTO HLAHLA STREET,TURN RIGHT INTO MAREKA STREET,JOIN SEISO STREET,TURN RIGHT INTO R104, PROCEED ,DROP OFF AND LOAD,TURN LEFT INTO BOOM STREET,TURN LEFT INTO ANDRIES STREET,TURN RIGHT INTO VERMEULIN STREET,TURN LEFT INTO DU-TOIT STREET, ENTER BLOED STREET RETAIL PARK MAIN TAXI RANK.

RETURN:

FROM PRETORIA RETAIL PARK MAIN TAXI RANK,LOAD,TURN LEFT INTO BLOED STREET,TURN LEFT INTO DF MALAN ROAD,TURN RIGHT INTO R104, DROP OFF AND LOAD,PROCEED STRAIGHT,TURN LEFT INTO SEISO STREET,JOIN MAREKA STREET,TURN LEFT INTO HLAHLA STREET, TURN RIGHT MAUNDE STREET,DROP OFF AND LOAD ,PROCEED INTO EXTENTION 6,7,17 DROP OFF ONLY,RETURN BACK TO MPHALANE MAIN TAXI RANK.

- 7.1.1.9. MPHALANE MAIN TAXI RANK (Origin), KALAFONG HOSPITAL TAXI RANK (Destination) -GPTSHASTOA0206A1(1000K01000K300052589)ALTERNATIVE A1: FROM MPHALANE MAIN TAXI RANK,LOAD,TURN RIGHT INTO MAUNDE STREET,DROP OFF AND LOAD,TURN LEFT INTO HLAHLA STREET,TURN RIGHT INTO MAREKA STREET,JOIN SEEISO STREET,DFROP OFF AND LOAD,TURN RIGHT INTO KALAFONG HOSPITAL,DROP OFF AND LOAD,RETURN BACK SAME ROUTE TO MPHALANE MAIN TAXI RANK
- 7.1.1.1 MPHALANE MAIN TAXI RANK (Origin), LAUDIUM MAIN TAXI RANK (Destination) -GPTSHASTOA0207(1000K01001QF00052590)FROM MPHALANE MAIN TAXI RANK,LOAD,TURN INTO RIGHT INTO MAUNDE STREET,DROP OFF AND LOAD,TURN RIGHT INTO KWAGA ROAD,TURN RIGHT INTO SCHURINEBERG STREET,ENTRE LADIUM MAIN TAXI RANK

RETURN:

FROM LAUDIUM MAIN TAXI RANK,LOAD,TURN RIGHT INTO SCHURINEBERG STREET,TURN LEFT INTO KWAGA ROAD,TURN LEFT INTO MAUNDE STREET,DROP OFF AND LOAD,PROCEED INTO EXTENTION 6,7,17,DROP OFF AND LOAD,RETURN BACK TO MPHALANE MAIN TAXI RANK.

7.1.1.1 MPHALANE MAIN TAXI RANK (Origin), ATTERIDGEVILLE STATION TAXI RANK (Destination) -GPTSHASTOA0208(1000K01000JT00052592)FROM MPHALANE MAIN TAXI RANK,TURN RIGHT INTO MAUNDE STREET,TURN RIGHT INTO HLAHLA STREER,PROCEED STRAIGHT TURN LEFT INTO LETSWALO STREET,TURN LEFT INTO MADIBA STREET,DROP OFF AND LOAD,TURN RIGHT INTO MAGOMBANE STREET,TURN LEFT INTO MAUNDE STREET,TURN RIGHT INTO HLAHLA STREET,PROCEED STRIAGHT INTO MORWE STREET,TURN RIGHT ENTER ATTRIDGEVILLE STATION,DROP OFF AND LOAD,RETURN BACK SAME ROUTE BACK TO

MPHALANE MAIN TAXI RANK.

- 7.1.1.1 MPHALANE MAIN TAXI RANK (Origin), EXTENSION 6,7&17;RAZAVILLE;PHOMOLONG (Destination) -GPTSHASTOA0209(1000K01000GX00052593)FROM MPHALANE MAIN TAXI RANK,TURN LEFT INTO MAUNDE STREET,PROCEED,PASS PHOMOLONG SECTION,DROP OFF AND LOAD,BRAZAVILLE,SUPERMARKET DROP OFF AND LOAD,TURN LEFT INTO MASUPA STREET,TURN RIGHT INTO RAMOKGOPA STREET DROP OFF AND LOAD,TURN LEFT INTO KOMANE STREET,TURN RIGHT INTO MORWE STREET,RETURN BACK SAME ROUTE TO MPHALANE MAIN TAXI RANK.
- 7.1.1.1 MPHALANE MAIN TAXI RANK (Origin), PRETORIA RETAIL PARK MAIN TAXI RANK (Destination) -GPTSHASTOA0210(1000K01001MX00052594)FROM MPHALANE MAIN TAXI RANK,TURN LEFT INTO MASUPA STREET,TURN RIGHT INTO CHURCH STREET (R104),TURN LEFT INTO DF MALAN ROAD,TURN RIGHT INTO BOOM STREET,TURN LEFT INTO MARABASTARD MAIN TAXI RANK,DROP OFF ONLY,TURN RIGHT INTO ANDRIES STREET,TURN LEFT INTO VERMEULIN STREET,TURN LEFT INTO VANDER-WALT MAIN TAXI RANK.

RETURN:

FROM WANDER- WALT MAIN TAXI RANK,LOAD,TURN LEFT INTO PROED STREET,RIGHT INTO DF MALAN ROAD,OFF-RAMP INTO T.U.T,TURN LEFT INTO VAN-DEMBERG STREET,TURN RIGHT INTO STAATSARTILLERIE STREET,TURN LEFT INTO DUPLESSI STREET,TURN LEFT INTO ALBERTINO STREET,TURN RIGHT INTO MOKEL STREET,TURN LEFT INTO SECHARACHANG STREET,TURN RIGHT INTO N4,OFFRAMP INTO ARCADIAN STREET,TURN LEFT INTO LAUTUS STREET,PROCEED TO LAUTUAS EXTENTION,TURN RIGHT JOIN R104,TURN LEFT INTO MASUPA STREET,TURN RIGHT INTO MAUNDE STREET,JOIN R511,TURN LEFT INTO R512,TURN LEFT INTO R104, PROCEED INTO BROEDERSTROOM TAXI RANK,DROP OFF AND LOAD,PROCEED AND TURN RIGHT INTO MPHALANE MAIN TAXI RANK.

1) AOGPGP0129253 2) ML MASEKO 5204045783084 2	3) 20403 BUFFERZONE, MAMELODI EAST, TSHWANE, 0122 MAMELODI AMALGAMATED TAXI ASSOCIATION	
<ul><li>4) not available New OL</li><li>6)</li></ul>	5) 1 x 15 (Seating) Gazette Number: GPGTSHW954 (31 Jan 2020)	

- 7.1.) Proposed List of Routes
- 7.1.1.) Minibus taxi-type service
- 7.1.1.1. DENNEBOOM/MAMELODI EAST TAXI RANK (Origin), MIDRAND/ALEXANDRA/SANDTON CITY (Destination) -GPTSHMATA1927(1001MY1001KO10052121)FROM DENNEBOOM/MAMELODI EAST MAIN TAXI RANK, LOAD, PROCEED INTO MASAKHANE ROAD, PROCEED INTO WATLOO ROAD, PROCEED STRAIGHT INTO WATERMEYER ROAD, PROCEED AND TURN RIGHT INTO N4 WEST, PROCEED AND TURN LEFT N1 SOUTH, PROCEED AND PASS CENTURION, PROCEED TURN LEFT INTO OLD JOHANNESBURG ROAD, PROCEED AND TURN RIGHT INTO BRAKFONTEIN ROAD, PROCEED AND TURN LEFT INTO OLD JOHANNESBURG ROAD, PROCEED AND TURN RIGHT INTO R562 WEST, TURN LEFT INTO NOORDWYK LEYER ROAD, PLROCEED AND TURN LEFT INTO VODACOM BOULEVARD, OFFLOAD ONLY, TURN BACK INTO BOULEVARD ROAD, PROCEED AND TURN LEFT INTO NOORDWYK LEYER ROAD. PROCEED AND TURN LEFT INTO NEW ROAD AVENUE PROCEED AND TURN RIGHT INTO OLD PRETORIA MAIN ROAD, PROCEED AND TURN LEFT INTO SUID STREET, PROCEED INTO MIDRAND TAXI RANK, OFFLOAD ONLY, TURN RIGHT INTO SUID STREET, TURN LEFT INTO OLD PRETORIA MAIN ROAD, PROCEED AND TURN RIGHT INTO ALLENDALE ROAD, TURN LEFT MI SOUTH, PROCEED AND OFFRAMP LEFT INTO WOODMEAD ROAD, PROCEED AND TURN LEFT INTO WOODMEAD DRIVE, PROCEED AND TURN RIGHT INTO PRETORIA MAIN ROAD, PROCEED AND TURN LEFT INTO WATT AVENUE, PROCEED AND TURN LEFT INTO THIRD AVENUE, PROCEED INTO ALEXANDER MAIN TAXI RANK, OFFLOAD ONLY, PROCEED AND TURN RIGHT INTO THIRD AVENUE, PROCEED AND TURN LEFT INTO OLD PRETORIA MAIN ROAD, PROCEED AND TURN RIGHT INTO M85 (ARTRIGHT DRIVE), PROCEED AND TURN LEFT INTO KATHERINE AVENUE, TURN RIGHT SANDTON CITY MAIN TAXI RANK, OFFLOAD AND LOAD.

RETURN BACK USING SAME ROUTE.

7.1.1.2. DENNEBOOM/MAMELODI EAST TAXI RANK (Origin), HAMMANSKRAAL/KOPANONG MAIN TAXI RANK (Destination) - GPTSHMATA1928(1001MY1001N100052122)FROM DENNEBOOM STATION MAIN TAXI RANK, LOAD, TURN LEFT INTO TSAMAYA ROAD, PROCEED STRAIGHT INTO STORMVOEL STREET, PROCEED AND TURN RIGHT INTO N1 NORTH, PROCEED TURN LEFT AT WALLMANSTHAL OFF RAMP, TURN RIGHT INTO R101 NORTH, PROCEED AND CROSS DOUGLAS ROAD, PROCEED AND TURN LEFT INTO HAMMANSKRAAL/KOPANONG MAIN TAXI RANK.

FROM HAMMANSKRAAL KOPANONG MAIN TAXI RANK, LOAD, TURN RIGHT INTO HERMAN STREET, TURN RIGHT INTO R101, TURN LEFT TOWARDS WALLMANSTHAL ROAD, PROCEED AND TURN RIGHT INTO N1

SOUTH, PROCEED AND TURN LEFT INTO STORMVOEL/MAMELODI OFF RAMP, PROCEED AND TURN LEFT STORMVOEL ROAD, PROCEED AND TURN RIGHT INTO MASAKHANE ROAD, TURN RIGHT INTO ZASM STREET, PROCEE INTO DENNEBOOM MAIN TAXI RANK. OFFLOAD AND LOAD

7.1.1.3. DENNEBOOM STATION MAIN TAXI RANK (Origin), EKANGALA TEMPORARY ALLOCATED TAXI RANK (Destination) - GPTSHMATA1929(1001MY1201D410052123)FROM DENNEBOOM STATION LOAD, TURN RIGHT INTO TSAMAYA ROAD, PROCEED AND TURN LEFT INTO BAVIAAN ROAD,PROCEED AND RIGHT INTO CULLINAN ROAD, PROCEED AND PASS CULLINAN SHOPPING CENTRE, PROCEED AND TURN LEFT INTO BRONKORSPRUIT ROAD, PROCEED AND TURN RIGHT INTO EKANGALA TAXI RANK, OFFLOAD AND LOAD.

RETURN SAME ROUTE

7.1.1.4. DENNEBOOM/MAMELODI EAST TAXI RANK (Origin), WONDERBOOM STATION/WONDERPARK/ROSSLYN (Destination) - GPTSHMATA1931(1001MY1000N800052124)FROM DENNEBOOM/MAMELODI EAST TAXI RANK LOAD, INTO TSAMAYA ROAD PROCEED AND JOIN STORMVOEL PROCEED TURN RIGHT INTO N1 TO PIETERSBURG PROCEED TURN LEFT INTO ZAMBESI DRIVE PROCEED PASS KOLONADE, SINOVILLE PROCEED AND TURN RIGHT INTO LAVENDER ROAD, TURN LEFT INTO ONDERSTEPOORT ROAD TURN LEFT INTO M1 TO PRETORIA PROCEED UPTO WONDERBOOM STATION DROP OFF AND LOAD, TURN RIGHT INTO RACHEL DE BEER STREET PROCEED PASS THERESA PARK DROP OFF, PROCEED ON RACHEL DE BEER, PROCEED AND JOIN BRITS ROAD, CROSS OVER (R80) MABOPANE HIGHWAY TURN RIGHT INTO HEINRICH AVENUE TURN RIGHT INTO WONDERPARK SHOPPING CENTRE DROP OFF AND LOAD, FROM WONDERPARK SHOPPING CENTRE TURN LEFT INTO HEINRICH AVENUE TURN LEFT INTO BRITS ROAD PROCEED AND TURN LEFT INTO R80 MABOPANE HIGHWAY PROCEED UNTIL AT ROSSLYN OFF RAMP TURN LEFT INTO BRITS ROAD PROCEED AND JOIN ROSSLYN ROAD INTO ROSSLYN SHOPPING CENTRE DROP OFF AND LOAD,

RETURN BACK SAME ROUTE TO WONDERBOOM STATION, TURN RIGHT INTO ONDERSTEPOORT ROAD PROCEED AND TURN RIGHT INTO LAVENDER ROAD PROCEED AND TURN LEFT INTO ZAMBESI ROAD PROCEED, PASS SINOVILLE, PASS KOLONADE PROCEED AND TURN RIGHT INTO N1 SOUTH PROCEED AND TURN LEFT INTO STORNVOEL / MAMELODI OFF RAMP PROCEED AND TURN LEFT STORMVOEL ROAD TURN RIGHT INTO MASAKHANE ROAD TURN RIGHT INTO ZASM STREET, TURN RIGHT INTO DENNEBOOM STATION DROP OFF.

7.1.1.5. DENNEBOOM/MAMELODI EAST TAXI RANK (Origin), WONDERBOOM STATION/WONDERPARK/ROSSLYN (Destination) - GPTSHMATA1931A1(1001MY1000N900052125)FROM DENNEBOOM/MAMELODI EAST TAXI RANK LOAD, INTO TSAMAYA ROAD PROCEED AND JOIN STORMVOEL PROCEED TURN RIGHT INTO N1 TO PIETERSBURG PROCEED TURN LEFT INTO ZAMBESI DRIVE PROCEED PASS KOLONADE, SINOVILLE PROCEED AND TURN RIGHT INTO LAVENDER ROAD, TURN LEFT INTO ONDERSTEPOORT, PROCEED AND PASS AKASIA, PROCEED AND JOIN BRITS ROAD PROCEED AND JOIN ROSSELYN ROAD, PROCEED STRAIGHT INTO ROSSLYN TAXI RANK DROP OFF AND LOAD.

RETURN BACK THE SAME ROUTE. DROP OFF AND LOAD.

7.1.1.6. DENNEBOOM/MAMELODI EAST TAXI RANK (Origin), TEMBISA OAKMOOR TAXI RANK (Destination) -GPTSHMATA1932(1001MY1001MK10052126)FROM DENNEBOOM/MAMELODI EAST TAXI RANK LOAD, PROCEED AND JOIN MASAKHANE ROAD, PROCEED AND JOIN WATLOO ROAD, PROCEED AND JOIN WATER MEYER ROAD, TURN RIGHT INTO N4 WEST, PROCEED AND TURN LEFT INTO N1 SOUTH, PROCEED TURN LEFT INTO JAN SMUTS OFF RAMP (R21) PROCEED AND TURN LEFT INTO OLIFANTSFONTEIN OFF RAMP, TURN RIGHT OLD KEMPTON PARK ROAD DROP OFF, PROCEED STRAIGHT AND TURN LEFT INTO OLD KEMPTON PARK DROP OFF ROAD, TURN RIGHT INTO TEMBISA SOUTH ROAD DROP OFF, PROCEED AND TURN LEFT INTO BRIAN MAZIBUKO STREET DROP OFF, PROCEED STRAIGHT INTO TEMBISA OAKMOOR TAXI RANK DROP OFF AND LOAD.

RETURN BACK THE SAME ROUTE.

7.1.1.7. DENNEBOOM/MAMELODI EAST TAXI RANK (Origin), TEMBISA OAKMOOR TAXI RANK (Destination) -GPTSHMATA1932A1(1001MY1001MK10052127)FROM DENNEBOOM/MAMELODI EAST TAXI RANK LOAD, PROCEED AND JOIN MASAKHANE ROAD, PROCEED AND JOIN WATLOO ROAD, PROCEED AND JOIN WATER MEYER ROAD, TURN RIGHT INTO N4 WEST, PROCEED AND TURN LEFT INTO N1 SOUTH, PROCEED TURN LEFT INTO BOTHA AVENUE, DROP OFF AT IRENE STATION, PROCEED AND JOIN IRENE ROAD, PROCEED STRAIGHT UNTIL AT OLIFANTS FONTEIN ROAD DROP OFF, PROCEED AND PASS TEMBISA HOSPITAL DROP OFF, PROCEED AND JOIN BRIAN MAZIBUKO STREET, PROCEED STRAIGHT INTO TEMBISA OAKMOOR TAXI RANK DROP OFF AND LOAD.

RETURN BACK THE SAME ROUTE.

7.1.1.8. DENNEBOOM STATION MAIN TAXI RANK (Origin), NELLMAPIUS\EXT1,2,3,4 (Destination) -GPTSHMATA1916(1001MY1001PO00052312)FROM DENNEBOOM STATION MAIN TAXI RANK .TURN LEFT INTO MASAKHANE ROAD, JOIN SIMON VERMOOTEN ROAD, DROP OFF AND LOAD, TURN LEFT INTO PRETORIA ROAD, TURN LEFT INTO LOV DRIVE AVENUE INTO NELLMAPIUS. DROP OFF AND LOAD.

RETURN BACK THE SAME ROUTES.

- 7.1.1.9. DENNEBOOM/MAMELODI EAST TAXI RANK (Origin), Cullinan (Oak Ave & R513) (Destination) -GPTSH(MATA)1930(1001QA1000Q210120460)FROM DENNEBOOM/ MAMELODI EAST TAXI RANK LOAD, TURN RIGHT INTO TSAMAYA ROAD. PROCEED AND TURN LEFT INTO BAVIAAN ROAD. PROCEED AND RIGHT INTO CULLINAN ROAD, PROCEED STRAIGHT INTO CULLINAN SHOPPING CENTRE DROP OFF AND LOAD, AND RETURN BACK SAME ROUTE TO DENNEBOOM /MAMELODI EAST TAXI RANK.
- 7.1.1.1 DENNEBOOM STATION MAIN TAXI RANK (Origin), DENNILTON MAIN TAXI RANK\* (Destination) -GPSTH(MATA)1933 (1001MY10020G00170533) FROM DENNEBOOM/ MAMELODI EAST TAXI RANK LOAD, TURN RIGHT INTO TSAMAYA ROAD, PROCEED AND TURN LEFT INTO BAVIAAN ROAD, PROCEED STRAIGHT AND JOIN MOLOTO, PROCEED AND PASS MOLOTO VILLAGE, PROCEED AND TURN LEFT INTO KWAMHLANGA TAXI RANK, OFF LOAD AND RETURN BACK TO MOLOTO ROAD, PROCEED AND TURN RIGHT INTO DENNILTON ROAD, PROCEED AND OFFF LOAD AT MOTHETSI SHOPPING CENTER, PHILADELPHIA HOSPITAL, TURN RIGHT INTO VERINA ROAD, TURN LEFT INTO DENNILTON TAXI RANK, OFFLOAD AND LOAD

RETURN BACK SAME ROUTE TO DENNEBOOM /MAMELODI EAST TAXI RANK.

7.1.1.1 DENNEBOOM\MAMELODI MAIN TAXI RANK (Origin), CENTURION TAXI RANK (Destination) -

GPTSH(MATA)1935(1001P91001KT00170561)ALTERNATIVE: From N1 turn left into Rigel Avenue, turn right into Rigel Avenue proceed straight and turn left into Nepture street proceed and turn left into Orion street and turn right into Muskejaad street proceed turn right into Cliff street proceed into Skilpal street proceed and turn left into Elephant street proceed and turn left into Cliff street.

Proceed and off rand into Delmas Road turn right into Hans strydom proceed and join M10 Sunderland Ridge turn left into Kruger Avenue turn right into Hofmeyer turn left into Botha Avenue proceed and turn right into M19 Cantonment Road.

Proceed and join Rabie proceed and turn left into Jean Avenue proceed and turn right into Hendrick Verwoed Avenue. Proceed and turn left into Embarkment road proceed and turn right into Gordon Hood and turn left into Heuwel Avenue proceed and turn right into Mike Crawford street proceed into Centurion taxi rank. RETURN ROUTE FROM CENTURION TO MAMELODI

Nellmapius to John Voster.

From Centurion main taxi rank proceed and turn right into South street proceed and turn right into Heuwel street proceed and turn left into John Voster proceed and turn left into Nellmapius road proceed straight pass R21 proceed and turn left into Delmas Road proceed and turn right into N1 north proceed and join N4 proceed and turn left into Water Mever proceed and join Watloo Road proceed and turn right into Tsamaya Road, proceed and turn right into Denneboom main taxi rank.

7.1.1.1 Silverton (Old Pretoria Rd) (Origin), EASTLYN PLAZA MAIN TAXI RANK (Destination) -

GPTSH(MATA)1936(1000PH1001TZ00170565)From Silverton station on Moreleta street proceed straight towards west turn right into Dykor street proceed straight, turn left into Stormvoel street proceed straight turn right into Malgas road and turn left into East Lynn taxi rank. Drop off and load all the way.

B. From Silverton station on Moreleta street towards west proceed straight turn right into Cresswell street proceed turn left into koedoespoort street proceed straight into Baviaanspoort road and turn left into Malgas street and turn left into East Lynn taxi tank. Drop off and load all the way.

7.1.1.1 Silverton (Old Pretoria Rd) (Origin), Silverton (Old Pretoria Rd) (Destination) -

GPTSH(MATA)1937(1000PH1000PH00170570)FROM SILVERTON RAILWAY STATION TO AROUND SILVERTON AREA

From Silverton station on Moreleta street towards west proceed straight turn left into Cresswell street proceed turn right into Pretoria Road proceed straight turn left into Cussonia street proceed straight turn left into Onida street proceed join Fakkel street proceed straight turn left into Moreleta street to Silverton station load and off load. Drop off and load all the wav

B. From Silverton station on Moreleta street toward west into Dykor street proceed straight turn left into Pretoria street proceed and turn right into Fakkel street proceed and turn left into President street proceed straight turn left into Van wyk street proceed straight turn left into Jansmyn street proceed and turn right into Fountain street proceed turn left into Moreleta street. Proceed up to Silverton station informal taxi rank, drop off and load all the way.

7.1.1.1 DENNEBOOM\MAMELODI MAIN TAXI RANK (Origin), DE LA REY (Lyttleton Manor) (Destination) -GPTSH(MATA)1938(1001P91372YD00170574)ALTERNATIVE

From Denneboom - Simon Ver Mooten turn left proceed - drop and load on corner Hans Strydom (M10) and R104 ( Bronkhorstpruit) proceed straight drop and load into Mooiplaas A.H. proceed into Pienaarspoort A.H. area drop and load

proceed and turn right on R515 (R25) Kempton park.

Proceed into Bapsfontein A.H. Road. Proceed drop & load in Donkerhoek A.H. area proceed drop/load in Boschkop A.H. area proceed drop/load in Kanana informal settlement area.

Proceed and turn left into R25 drop/load on Rietfontein A.H. area proceed drop/load in Dorstfontein A.H. area proceed drop/load in Vaalbank A.H. area. Proceed and turn left into Dela Ray street proceed turn right into Lamhan street informal taxi rank.

Return the same route drop off and load all the way.

**RETURN ROUTE** 

From Onbekend informal taxi rank proceed straight on R25 Bronkhorstpruit Road proceed and pass corner M6 and R25 informal taxi rank proceed on R25 north and turn left into R515 (R25) proceed and turn left into R104 proceed and turn right into Hans Strydom proceed into Mamelodi East taxi rank drop off and load all the way.

7.1.1.1 DENNEBOOM/MAMELODI EAST TAXI RANK (Origin), SOSHANGUVE (SOSHANGUVE) (Destination) -GPTSH(MATA)1936A(1001QA1000MW00170899)From Denneboom Taxi Rank in Mamelodi via Stormvoel Road into N1 High way join to Bakwena Platinum Road- join Mabopane High Way (R80) – join Commissioner Street- proceed and turn right into Buitekant Street – proceed and turn left into Rietgat Taxi Rank and back to Mamelodi using the same route off loading only.

From Rietgat Taxi rank in Soshanguve- turn right into Buitekant Street- proceed into Commissioner Street – join Mabopane High Way (R80) join Bakwena Platinum Road join N1 High Way into Stormvoel Road turn right into Denneboom Taxi rank off loading only and return back to Soshanguve using the same route. ALTERNATIVE ROUTE

From Denneboom Taxi Rank in Mamelodi turn left into Stormvoel road, proceed with Stormvoel road, turn right into N1 Pietersburg High Way proceed and turn left into Walmanstal R163 road proceed and turn right into Hammanskraal R101 road, turn right into Rooival R101 road proceed and turn right into Soutpans M35 road, proceed and turn left into Soshanguve road and turn right into Commissioner road proceed and turn right into Buitekant Street proceed and turn left into Rietgat Taxi Rank in Soshanguve and return using the same route( back to denneboom taxi rank) in Mamelodi.

- 7.1.1.1 MAMELODI EAST TEMPORARY ALLOCATED TAXI RANK (Origin), ROSSLYN MAIN TAXI RANK (Destination) -GPTSH(MATA)1931A1(10024D1001Q600170903)From Mamelodi East informal Taxi Rank join Baviaan Road proceed and turn left into Zambezi/ cullinan Road proceed, drop and load at Baviaanspoort, kameeldrift, Zambezi Shopping mall, kolonade, Sinoville proceed and turn right into Lavender road, turn left into Onderstepoort, proceed and pass Akasia proceed and join Brits Road proceed and join Rosslyn road proceed and turn left into Rosslyn Shopping Centre proceed and turn left into Rosslyn Taxi Rank drop and load all the way.
- 7.1.1.1 DENNEBOOM STATION MAIN TAXI RANK (Origin), Ga-Kgapane (Duiwelskloof) (Destination) -GPTSH(MATA)1939(1001MY1208Q810278267)DENNEBOOM /MAMELODI EAST TAXI RANK. GA-KGAPANE MAIN TAXI RANK FROM DENNEBOOM/MAMELODI EAST TAXI RANK, LOAD, TURN LEFT INTO TSAMAYA ROAD, PROCEED STRAIGHT AND JOIN STORMVOEL ROAD, TURN RIGHT INTO N1 NORTH, OFFRAMP INTO TZANEEN ROAD, PROCEED AND PASS PIETERSBURG, TURN RIGHT INTO SOLOMON DALE ROAD, PROCEED AND PASS MOEKETSI RAILWAY STATION, JOIN DUIWELKLOOF ROAD, TURN LEFT INTO MODJADJI DRIVE , TURN LEFT INTO GA-KGAPANE MAIN TAXI RANK. OFF-LOAD AND LOAD. RETURN BACK SAME ROUTE TO DENNEBOOM /MAMELODI EAST TAXI RANK.
- 7.1.1.1 DENNEBOOM STATION MAIN TAXI RANK (Origin), PRETORIA BLOED STREET MAIN TAXI RANK (Destination) -GPTSHMATA1901(1001MY1001OL00052037)FROM DENNEBOOM/MAMELODI EAST TAXI RANK, LOAD, TURN LEFT INTO TSAMAYA ROAD,PROCEED TO WATLOO ROAD, TURN RIGHT INTO OLD PRETORIA ROAD, PROCEED INTO CHURCH STREET, PROCEED AND TURN LEFT INTO PRINSLOO STREET,TURN RIGHT INTO PRETORIUS STREET, TURN RIGHT INTO VANDER WALT STREET, PROCEED AND TURN RIGHT INTO BLOED STREET TAXI RANK, OFFLOAD AND LOAD. OFFLOAD AND LOAD ALL THE WAY.

RETURN ROUTE:

FROM BLOED STREET MAIN TAXI RANK, LOAD, TURN RIGHT INTO PRINSLOO STREET, PROCEED AND TURN LEFT INTO VERMELEUN STREET, PROCEED INTO CHURCH STREET, PROCEED TO OLD PRETORIA ROAD, PROCEED AND TURN LEFT INTO WATLOO ROAD, TURN INTO ZASM STREET, TURN INTO MASAKHANE ROAD, PROCEED AND ENTER DENNEBOOM/ MAMELODI EAST TAXI RANK, OFFLOAD AND LOAD ALL THE WAY.

7.1.1.1 DENNEBOOM\MAMELODI MAIN TAXI RANK (Origin), PRETORIA CBD (Destination) -GPTSHMATA1901A1(1001MY1001OL00052038)ALTERNATIVE 1. FROM DENNEBOOM STATION MAIN TAXI RANK, PROCEED AND JOIN PRETORIUS STREET, COLBAYN, PROCEED AND TURN LEFT INTO HEMILTON ROAD, TURN RIGHT IN EASLYN STREET, PROCEED TO SUNNYSIDE, JOIN SKINNER STREET, TURN RIGHT VAN DER WALT STRET, PROCEED INTO BLOED STREET, PROCEED TO BLOED STREET MAIN TAXI RANK, OFFLOAD ONLY,

# RETURN ROUTE:

FROM BLOED STREET MAIN TAXI RANK, TURN RIGHT INTO BOOM STREET, TURN RIGHT INTO PRINSLOO STREET, LOAD, PROCEED AND TURN LEFT INTO SCHOEMAN STREET, PROCEED STRAIGHT INTO N4 EAST, TURN LEFT INTO WATERMEYER STREET, PROCEED STRAIGHT INTO WATLOO ROAD, PROCEED AND TURN LEFT INTO ZASM STREET, PROCEED AND TURN RIGHT INTO MASAKHANE STREET, PROCEED AND ENTER DENNEBOOM STATION MAIN TAXI RANK. OFFLOAD AND LOAD.

7.1.1.2 DENNEBOOM STATION MAIN TAXI RANK (Origin), BOSMAN STATION TAXI RANK (Destination) -GPTSHMATA1902(1001MY1001K100052041)FROM DENNEBOOM STATION MAIN TAXI RANK, LOAD, PROCEED STRAIGHT INTO MASAKHANE ROAD, PROCEED STRAIGHT INTO WATLOO ROAD, PROCEED STRAIGHT INTO WATERMEYER ROAD, PROCEED AND TURN RIGHT INTO N4 WEST, PROCEED STRAIGHT INTO PRETORIUS STREET, PROCEED AND TURN LEFT INTO GORDON ROAD, LOAD AND OFFLOAD, PROCEED AND TURN RIGHT INTO DUNCAN STREET, OFFLOAD ONLY, PROCEED AND TURN RIGHT INTO LYNWOOD ROAD, LOAD AND OFFLOAD, PROCEED AND TURN RIGHT INTO PARK STREET, OFFLOAD, PROCEED AND TURN RIGHT STADIUM, PROCEED AND TURN LEFT INTO ANDRIES STREET OFFLOAD PROCEED AND TURN RIGHT INTO BOSMAN STATION MAIN TAXI RANK, LOAD AND OFFLOAD.

**RETURN USING SAME ROUTE:** 

7.1.1.2 DENNEBOOM/MAMELODI EAST TAXI RANK (Origin), MARABASTAD VIA GEZINA/SOUTPAN/CHAMBELIN (Destination) - GPTSHMATA1903(1001MY1001IF00052042)(A) FROM DENNEBOOM TAXI RANK, LOAD, TURN LEFT INTO TSAMAYA ROAD, PROCEED TO STORMVEOL ROAD, PROCEED TO MICHAEL BRINK STREET, TURN LEFT INTO D.F. MALAN, TURN RIGHT INTO H.F VERWOED DRIVE, PROCEED AND TURN RIGHT INTO DR SALVAGE ROAD, PROCEED TURN LEFT INTO BLOED STREET, PROCEED TURN RIGHT INTO JERUSALEM STREET, PROCEED AND ENTER JERUSALEM TAXI RANK, OFFLOAD AND LOAD ALL THE WAY.

## RETURN ROUTE:

FROM JERUSALEM TAXI RANK, LOAD, PROCEED TO BOOM STREET, PROCEED AND TURN LEFT INTO DR SALVAGE STREET, PROCEED AND TURN LEFT INTO VOORTREKKER ROAD, PROCEED TURN RIGHT INTO FREDERIKA STREET, PROCEED AND STURN RIGHT INTO FRATES STREET, PROCED AND TURN LEFT INTO MICHAEL BRIK, PROCEED TO STORMVOEL ROAD, PROCEED AND TURN RIGHT INTO MASAKHANE ROAD, PROCEED AND TURN RIGHT INTO ZASM STREET, TURN RIGHT INTO MASAKHANE STREET, PROCEED AND ENTER DENNEBOOM TAXI RANK, OFFLOAD AND LOAD ALL THE WAY.

7.1.1.2 DENNEBOOM/MAMELODI EAST TAXI RANK (Origin), MARABASTAD VIA GEZINA/SOUTPAN/CHAMBELIN (Destination) - GPTSHMATA1903A1(1001MY1001IF00052044)FROM DENNEBOOM TAXI RANK, LOAD, TURN LEFT INTO TSAMAYA ROAD, PROCEED TO STORMVOEL, PROCEED AND TURN LEFT INTO SOUTPAN ROAD, PROCEED TO BLOED STREET, OFFLOAD ONLY, TURN RIGHT INTO JERUSALEM STREET, PROCEED AND ENTER JERUSALEM TAXI RANK, OFFLOAD AND LOAD ALL THE WAY.

#### RETURN ROUTE:

FROM JERUSALEM TAXI RANK, LOAD, TURN RIGHT INTO BOOM STREET, PROCEED TO DR SALVAGE, PROCEED TO SOUTPAN ROAD, PROCEED AND TURN LEFT INTO SOUTPAN, PROCEED INTO MICHAEL BRINK, PROCEED TO STORMVOEL, PROCEED TO MASAKHANE ROAD, PROCEED AND TURN RIGHT INTO ZASM STREET, TURN RIGHT INTO MASAKHANE STREET, PROCEED AND ENTER DENNEBOOM TAXI RANK, OFFLOAD AND LOAD ALL THE WAY.

7.1.1.2 DENNEBOOM/MAMELODI EAST TAXI RANK (Origin), MARABASTAD VIA GEZINA/SOUTPAN/CHAMBELIN (Destination) - GPTSHMATA1903A2(1001MY1001IF00052045)FROM DENNEBOOM TAXI RANK, TURN RIGHT INTO TSAMAYA ROAD, PROCEED TO STORMVOEL ROAD,PROCEED TO MICHAEL BRINK, TURN LEFT INTO CHAMBERLIAN ROAD, PROCEED TURN RIGHT INTO SOUTPAN ROAD,PROCEED TO BLOED STREET, OFFLOAD ONLY, TURN RIGHT INTO JERUSALEM STREET, PROCEED AND ENTER JERUSALEM TAXI RANK, OFFLOAD AND LOAD ALL THE WAY.

#### RETURN ROUTE:

FROM JERUSALEM TAXI RANK, LOAD, TURN RIGHT INTO BOOM STREET, PROCEED TO DR SALVAGE, PROCEED TO SOUTPAN ROAD, PROCEED AND TURN LEFT INTO SOUTPAN, PROCEED TO STORMVOEL, PROCEED TO MASAKHANE ROAD, PROCEED AND TURN RIGHT INTO ZASM STREET, TURN RIGHT INTO MASAKHANE STREET, PROCEED AND ENTER DENNEBOOM TAXI RANK, OFFLOAD AND LOAD ALL THE WAY

7.1.1.2 DENNEBOOM/MAMELODI EAST TAXI RANK (Origin), MARABASTAD VIA GEZINA/SOUTPAN/CHAMBELIN (Destination) - GPTSHMATA1903A3(1001MY1001IF00052051)FROM MAMELODI EAST TAXI RANK, LOAD, TURN LEFT INTO TSAMAYA ROAD, TURN RIGHT INTO CROSS ROAD, PROCEED INTO LEDWABA STREET, PROCEED INTO SIBANDA STREET, TURN RIGHT INTO TSAMAYA ROAD, PASS DENNEBOOM TAXI RANK, PROCEED TO STORMVEOL ROAD, PROCEED TO MICHAEL BRINK STREET, TURN LEFT INTO D.F. MALAN, TURN RIGHT INTO H.F VERWOED DRIVE, PROCEED AND TURN RIGHT INTO DR SALVAGE ROAD, PROCEED TURN LEFT INTO BLOED STREET, PROCEED TURN RIGHT INTO JERUSALEM STREET, PROCEED AND ENTER JERUSALEM TAXI RANK, OFFLOAD AND LOAD ALL THE WAY.

# **RETURN ROUTE:**

FROM JERUSALEM TAXI RANK, LOAD, PROCEED TO BOOM STREET, PROCEED AND TURN LEFT INTO DR

SALVAGE STREET, PROCEED AND TURN LEFT INTO VOORTREKKER ROAD, PROCEED TURN RIGHT INTO FREDERIKA STREET, PROCEED AND TURN RIGHT INTO FRATES STREET, PROCEED AND TURN LEFT INTO MICHAEL BRINK, PROCEED TO STORMVOEL ROAD, PROCEED AND TURN RIGHT INTO MASAKHANE ROAD, PROCEED INTO TSAMAYA ROAD, TURN LEFT INTO SIBANDA STREET, TURN RIGHT INTO LEDWABA STREET, PROCEED INTO CROSS ROAD, PROCEED AND TURN LEFT INTO TSAMAYA ROAD, PROCEED AND ENTER MAMELODI EAST TAXI RANK, OFFLOAD AND ALL THE WAY.

7.1.1.2 DENNEBOOM/MAMELODI EAST TAXI RANK (Origin), MARABASTAD VIA GEZINA/SOUTPAN/CHAMBELIN (Destination) - GPTSHMATA1903A4(1001MY1001IF00052052)FROM MAMELODI EAST TAXI RANK, LOAD, TURN LEFT INTO TSAMAYA ROAD, TURN RIGHT INTO CROSS ROAD, PROCEED INTO LEDWABA STREET, PROCEED INTO SIBANDA STREET, TURN RIGHT INTO TSAMAYA ROAD, PASS DENNEBOOM TAXI RANK, PROCEED TO STORMVEOL ROAD, TURN LEFT INTO SOUTPAN ROAD, PROCEED TO DR SALVAGE ROAD, PROCEED STRAIGHT INTO BLOED STREET, OFFLOAD AND LOAD, PROCEED AND TURN RIGHT INTO JERUSALEM STREET, PROCEED AND ENTER MARABASTAD MAIN TAXI RANK, OFFLOAD AND LOAD.

## RETURN USING SAME ROUTE

7.1.1.2 NELLMAPIUS TAXI RANK (Origin), MARABASTAD\JERUSELEM TAXI RANK (Destination) -GPTSHMATA1904(1000PO1001IF00052069)FROM NELLMAPIUS TOWNSHIP MAIN TAXI RANK, LOAD, PROCEED TO ALWYN STREET, TURN RIGHT INTO OLD PRETORIA STREET,TURN RIGHT INTO HANS STRYDOM, TURN RIGHT INTO N4 WEST,PROCEED TO PRETORIUS STREET, PROCEED AND TURN RIGHT INTO BOSMAN STREET,PROCEED TURN LEFT INTO BLOEDSTREET, PROCEED TURN RIGHT INTO JERUSALEM STREET, PROCEED AND ENTER JERUSALEM TAXI RANK, OFFLOAD AND LOAD.

#### **RETURN ROUTE:**

FROM JERUSALEM TAXI RANK, LOAD, PROCEED TO BOOM STREET, PROCEED AND TURN RIGHTY INTO ANDRIES STREET, PROCEED AND TUR NLEFT INTO SCHOEMAN STREET, PROCEED TO N2 EAST, PROCEED, TURN HANS STRYDOM STREET, PROCEED AND TURN LEFT INTO OLD PRETORIA ROAD, PROCEED AND TURN ALWYN STREET, PROCEED AND ENTER NELLMAPIUS TOWN, OFFLAOD AND LOAD ALL THE WAY.

7.1.1.2 NELLMAPIUS MAIN TAXI RANK (Origin), PRINSLOO TEMPORARY ALLOCATED TAXI RANK (Destination) -GPTSHMATA1905(1000PN1000LT00052070)FROM NELLMAPIUS MAIN TAXI RANK, LOAD, PROCEED TO ALWYN STREET, TURN RIGHT INTO OLD PRETORIA ROAD, PROCEED TO CHURCH STREET, PROCEED AND TUR NLEFT IJNTO PRINSLOO STREET, TURN RIGHT INTO PRETORIA STREET, PROCEED AND TURN RIGHT INTO VANDERWALT STREET, PROCEED TO BLOED TAXI RANK, OFFLOAD, PROCEED AND TURN RIGHT INTO BOOM STREET, PROCEED INTO PRINSLOO STREET, AND ENTER PRINSLOO STREET TEMPORARY RANK, OFFLOAD AND LOAD ALL THE WAY.

#### RETURN ROUTE:

FROM PRINSLOO STREET TEMPORARY TAXI RANK, LOAD, PROCEED AND TURN LEFT INTO CHURCH STREET, PROCEED TO OLD PRETORIA ROAD, PROCEED AND TURN LEFT INTO ALWYN STREET, AND ENTER NELLMAPIUS TAXI RANK, OFFLOAD AND LOAD ALL THE WAY.

7.1.1.2 NELLMAPIUS MAIN TAXI RANK (Origin), BOSMAN STATION TAXI RANK (Destination) -GPTSHMATA1906(1000PN10012J00052071)FROM NELLMAPIUS TAXI RANK, LOAD, PROCEED TO ALWYN STREET, TURN LEFT INTO LESEDI STREET, PROCEED TO OLD PRETORIA ROAD, TURN LEFT INTO SIMON VERMOTEN, PROCEED AND TURN RIGHT INTO N4, PROCEED TO PRETORIUS STREET, TURN LEFT INTO PAUL KRUGER STREET,TURN RIGHT INTO SCHIDING STREET,PROCEED TO BOSMAN STATION, OFFLOAD,

RETURN BY TURNING RIGHT INTO JACOB MAREE STREET, TURN RIGHT INTO SCHOEMAN STREET, BACK INTO N4 EAST, PROCEED TURN LEFT INTO SIMON VERMOTEN, PROCEED AND TURN RIGHT INTO OLD PRETORIA ROAD, PROCEED AND ENTER NELLMAPIUS TAXI RANK, OFFLOAD AND LOAD ALL THE WAY.

7.1.1.2 NELLMAPIUS MAIN TAXI RANK (Origin), PRETORIA BLOED STREET MAIN TAXI RANK (Destination) -GPTSHMATA1907(1000PN1001OL00052072)FROM NELLMIPIUS TAXI RANK, LOAD, PROCEED INTO ALWYN STREET, TURN RIGHT INTO OLD PRETORIA ROAD, PROCEED AND TURN LEFT INTO WATERMEYER ROAD, PROCEED AND TURN RIGHT INTO N4 WEST, PROCEED TO PRETORIA STREET, PROCEED AND TURN RIGHT INTO BEATRICE STREET, PROCEEDAND TURN LEFT INTO DR SALVAGE ROAD, PROCEED TO BLOED STREET, OFFLOAD AND LOAD ALL THE WAY.

#### **RETURN ROUTE:**

FROM BLOED STREET, LOAD, TURN RIGHT INTO BOOM STREET, PROCEED AND TURN RIGHT INTO PRINSLOO STREET, PROCEED AND TURN RIGHT INOT PRINSLOO STREET, PROCEED AND TURN LEFT INTO WATERMEYER ROAD, PROCEED AND TURN RIGHT INTO PRETORIA ROAD, PROCEED AND TURN LEFT INTO ALWYN STREET, PROCEED AND ENTER NELLMAPIUS TAXI RANK, OFFLOAD AND LOAD ALL THE WAY.

7.1.1.3 NELLMAPIUS MAIN TAXI RANK (Origin), PRETORIA BLOED STREET MAIN TAXI RANK (Destination) -GPTSHMATA1907A1(1000PN10010L00052073)FROM NELLMIPIUS TAXI RANK, LOAD, PROCEED ALWYN STREET, TURN RIGHT INTO OLD PRETORIA ROAD, PROCEED TRURN RIGHT INTO SILVERTON OAKLAND ROAD, PROCEED TO STORMVOEL ROAD, PROCEED TO MICHAEL BRINK ROAD, PROCEED AND TURN LEFT INTO H.F. VERWOED DRIVE, PROCEED AND TURN RIGHT INTO DOCTOR SAVAGE ROAD, PROCEDD TO BLOED STREET RANK OFFLOAD AND LOAD ALL THE WAY.

RETURN ROUTE:

FROM BLOED STREET TAXI RANK, TURN RIGHT INTO BOOM STREET, PROCEED TO DR SALVAGE ROAD, TURN LEFT INOT VOORTREKKER ROAD, PROCEED TURN RIGHT INTO FREDERIKA STREET, PROCEED AND TURN RIGHT INTO FRATES DRIVE, TURN LEFT INTO MICHAEL BRINK STREET, PROCEED TO STORMVOEL ROAD, PROCEED AND TURN RIGHT INTO SILVERTON AUCKLAND ROAD, PROCEED AND TURN RIGHT INTO PRETORIA ROAD, PROCEED AND TURN LEFT INTO ALWYN ROAD, PROCEED AND ENTER NELLMAPIUS TAXI RANK, OFFLOAD AND LOAD ALL THE WAY.

7.1.1.3 DENNEBOOM STATION MAIN TAXI RANK (Origin), BUFFERZONE/IKAGENG/PHOMOLONG/MAMELODI EXTENSION 6 TEMPORARY ALLOCATED TAXI RANK (Destination) -GPTSHMATA1908(1001MY1000GX00052074)FROM DENNEBOOM STATION MAIN TAXI RANK, LOAD, TURN RIGHT INTO TSAMAYA ROAD PROCEED INTO SERAPENG STREET, PASS MAMELODI DAY HOSPITAL PROCEED ,TURN LEFT INTO MOTIMALENYORA STREET, DROP OFF AND LOAD,PROCEED AND TURN RIGHT INTO POLOMETSI STREET, DROP OFF AND LOAD,TURN RIGHT INTO MOLOKOLOKO STREET DROP OFF AND LOAD ,PROCEED TURN RIGHT INTO HINTER LAND DRIVE,PROCEED AND PASS HANS STRYDOM ROAD, DROP OFF AND LOAD,PROCEED AND CHANGE INTO MOHWELERENG STREET PROCEED UP TO HANS STRYDOM ROAD DROP OFF AND LOAD.

RETURN BACK USING THE SAME ROUTES LOAD.

7.1.1.3 DENNEBOOM STATION MAIN TAXI RANK (Origin), SHELL GARAGE\PHOMOLONG\EXT 6 TEMPORARY ALLOCATED TAXI RANK (Destination) - GPTSHMATA1909(1001MY1000GX00052075)FROM DENNEBOOM STATION MAIN TAXI RANK, LOAD, TURN RIGHT INTO TSAMAYA ROAD PROCEED AND TURN RIGHT INTO HINTER LAND DRIVE PROCEED AND PASS HANS STRYDOM ROAD, DROP OFF AND LOAD,PROCEED AND CHANGE INTO MOHWELERENG STREET PROCEED UP TO HANS STRYDOM ROAD DROP OFF AND LOAD.

# RETURN1:

FROM MAHWELERENG TURN LEFT INTO HANS STRYDOM ROAD, PROCEED TURN RIGHT INTO HINTER LAND DRIVE, PROCEED TURN LEFT INTO TSAMAYA ROAD PROCEED TURN LEFT INTO DENNEBOOM MAIN TAXI RANK, DROP OFF AND LOAD.

- 7.1.1.3 DENNEBOOM STATION MAIN TAXI RANK (Origin), LION BRIDGE\MOTIMALENYORA\EXT 4 TEMPORARY ALLOCATED TAXI RANK (Destination) - GPTSHMATA1910(1001MY1001MY00052076)FROM DENNEBOOM STATION MAIN TAXI RANK .TURN RIGHT INTO TSAMAYA ROAD PROCEED AND TURN RIGHT INTO PHIRI STREET PROCEED TURN LEFT INTO HINTER LAND DRIVE PROCEED AND TURN LEFT INTO BROADWAY DRIVE ,PROCEED AND JOIN PHATUDI STREET,PROCEED TURN LEFT INTO TSAMAYA ROAD ,PROCEED NAD TURN LEFT INTO THE DENNEBOOM MAIN TAXI RANK.DROP OFF AND LOAD.
- 7.1.1.3 DENNEBOOM STATION MAIN TAXI RANK (Origin), PHASE 5\RDP\LUSAKA\EXT1\EXT 5 TEMPORARY ALLOACTED TAXI RANK (Destination) - GPTSHMATA1911(1001MY1205RN00052079)FROM DENNEBOOM STATION MAIN TAXI RANK .TURN RIGHT INTO TSAMAYA ROAD PROCEED AND TURN RIGHT INTO SHILOBANE STREET DROP OFF AND LOAD,PROCEED TURN LEFT INTO HANS STRYDOM ROAD,PROCEED AND TURN RIGHT INTO HECTOR PIETERSON DRIVE DROP OFF AND LOAD.

RETURN BACK USING THE SAME ROUTES.

- 7.1.1.3 DENNEBOOM STATION MAIN TAXI RANK (Origin), MAHUBE\EXT10\EXT17 TEMPORARY ALLOCATED TAXI RANK (Destination) - GPTSHMATA1912(1001MY1000NP00052081)FROM DENNEBOOM STATION MAIN TAXI RANK .TURN RIGHT INTO TSAMAYA ROAD PROCEED AND TURN RIGHT INTO MALULEKE STREET, JOIN HANS STRYDOM,TURN LEFT IN TSAMAYA ROAD PROCEED AND TURN LEFT INTO DENNEBOOM STATION MAIN TAXI RANK.
- 7.1.1.3 DENNEBOOM STATION MAIN TAXI RANK (Origin), SANDS\MASEKO TEMPORARY ALLOCATED TAXI RANK (Destination) - GPTSHMATA1913(1001MY138EEQ00052086)FROM DENNEBOOM STATION MAIN TAXI RANK .TURN RIGHT INTO TSAMAYA ROAD PROCEED AND TURN LEFT INTO DR REBEIRO DRIVE, TURN RIGHT INTO

SHABANGU STREET, AND PROCEED PASS MASEKO SHOPPING CENTRE, PROCEED AND JOIN TSOMO STREET, TURN LEFT INTO SIBANDA STREET, DROP OFF AND LOAD PROCEED TO WATERKLOOF STREET.THEN JOIN TSAMAYA ROAD, DROP OFF AND LOAD, THE PROCEED TO DENNEBOOM STATION MAIN TAXI RANK,

RETURN BACK USING THE SAME ROUTES.

7.1.1.3 DENNEBOOM STATION MAIN TAXI RANK (Origin), SANDS\KUBONE TEMPORARY ALLOCATED TAXI RANK (Destination) - GPTSHMATA1914(1001MY138AP600052094)FROM DENNEBOOM STATION MAIN TAXI RANK .TURN LEFT INTO TSAMAYA ROAD ,TURN RIGHT INTO MAKHUBELA STREET,DROP OFF AND LOAD ,JOIN KUBONE STREET,PROCEED INTO H.M PITJE STREET,TURN LEFT INTO TSOMO STREET DROP OFF AND LOAD,PROCEED TO BALEBOGENG CENTRE,DROP OFF AND LOAD.

RETURN BACK USING THE SAME ROUTES.

7.1.1.3 DENNEBOOM STATION MAIN TAXI RANK (Origin), NEW ROAD\B3 TEMPORARY ALLOCATED TAXI RANK (Destination) - GPTSHMATA1915(1001MY13743Y00052095)FROM DENNEBOOM STATION MAIN TAXI RANK LOAD, TURN LEFT INTO TSAMAYA ROAD ,TURN RIGHT INTO MAKHUBELA STREET, DROP OFF AND LOAD,TURN LEFT INTO SHABANGU STREET, DROP OFF AND LOAD, TURN RIGHT INTO SIBANDA STREET, DROP OFF AND LOAD, PROCEED AND TURN RIGHT INTO MASEHLE STREET, DROP OFF AND LOAD, TURN RIGHT INTO KUBONE STREET, DROP OFF AND LOAD,

RETURN

FROM KUBONE STREET, PROCEED INTO MAKHUBELA STREET, DROP OFF AND LOAD, PROCEED AND TURN LEFT INTO TSAMAYA ROAD, DROP OFF AND LOAD, TURN RIGHT INTO DENNEBOOM STATION MAIN TAXI RANK.DROP OFF AND LOAD.

7.1.1.3 DENNEBOOM/MAMELODI EAST TAXI RANK (Origin), WATERKLOOF VIA HYPERAMA (INFORMALTAXI RANK) (Destination) - GPTSHMATA1917(1001MY1205O400052097)FROM DENNEBOOM/MAMELODI EAST TAXI RANK LOAD, PROCEED INTO MASAKHANE ROAD, DROP OFF AND LOAD PROCEED AND JOIN WATLOO ROAD, DROP OFF AND LOAD, PROCEED AND JOIN WATER MEYER STREET, DROP OFF AND LOAD, TURN LEFT INTO GLENWOOD ROAD, DROP OFF AND LOAD PROCEED AND TURN RIGHT INTO INGERSOL ROAD DROP OFF AND LOAD, PROCEED AND JOIN LOIS AVENUE DROP OFF AND LOAD, PROCEED STRAIGHT AND TURN RIGHT INTO HYPERAMA SHOPPING CENTRE DROP OFF AND LOAD.

RETURN BACK THE SAME ROUTE TO DENNEBOOM/ MAMELODI EAST TAXI RANK DROP OFF AND LOAD.

7.1.1.4 DENNEBOOM/MAMELODI EAST TAXI RANK (Origin), WATERKLOOF VIA LYNWOOD ROAD (BROOKLYN SHOPPING CENTRE) (Destination) - GPTSHMATA1918(1001MY1205O400052098)FROM DENNEBOOM/MAMELODI EAST TAXI RANK LOAD, PROCEED INTO MASAKHANE ROAD, PROCEED AND JOIN WATLOO ROAD, PROCEED AND JOIN WATER MEYER ROAD DROP OFF AND LOAD, PROCEED AND JOIN LYNBURG STREET DROP OFF AND LOAD, PROCEED AND TURN LEFT INTO GLENWOOD ROAD DROP OFF AND LOAD, TURN RIGHT INTO LYNWOOD ROAD DROP OFF AND LOAD, PROCEED STRAIGHT AND TURN LEFT INTO DUNCAN ROAD DROP OFF AND LOAD, TURN LEFT INTO CROWN STREET DROP OFF AND LOAD, PROCEED AND TURN RIGHT INTO BROOKLYN SHOPPING CENTRE DROP OFF AND LOAD.

RETURN BACK THE SAME ROUTE, DROP OFF AND LOAD.

7.1.1.4 DENNEBOOM/MAMELODI EAST TAXI RANK (Origin), ERASMUS KLOOF TAXI RANK (Destination) -GPTSHMATA1919(1001MY10011Q00052099)FROM DENNEBOOM/MAMELODI EAST TAXI RANK LOAD, PROCEED INTO MASAKHANE ROAD, TURN LEFT INTO SIMON VER MOOTEN ROAD DROP OFF AND LOAD, PROCEED STRAIGHT AND TURN LEFT INTO LYNWOOD ROAD DROP OFF AND LOAD, TURN RIGHT INTO HANS STRYDOM ROAD DROP OFF AND LOAD, PROCEED AND TURN LEFT INTO DELFY STREET DROP OFF AND LOAD, PROCEED AND TURN RIGHT INTO RUBEN STEIN ROAD DROP OFF AND LOAD, PROCEED STRAIGHT INTO ERASMUS KLOOF TAXI RANK DROP OFF AND LOAD.

RETURN BACK THE SAME ROUTE, AND DROPPING OFF AND LOAD.

7.1.1.4 DENNEBOOM/MAMELODI EAST TAXI RANK (Origin), SILVERLAKE TEMORARY ALLOCATED TAXI RANK (Destination) - GPTSHMATA1920(1001MY1000MM00052112)FROM DENNEBOOM/MAMELODI EAST TAXI RANK LOAD, PROCEED AND JOIN MASAKHANE ROAD, PROCEED AND JOIN SIMON VER MOOTEN ROAD DROP OFF AND LOAD, PROCEED AND TURN LEFT INTO LYNWOOD ROAD DROP OFF AND LOAD, PROCEED AND PASS HANSDRIJDOM ROAD, PROCEED STRAIGHT INTO SILVERLAKE TEMPORARY ALLOCATED TAXI RANK DROP

OFF AND LOAD.

RETURN

FROM SILVERLAKE TEMPORARY ALLOCATED TAXI RANK LOAD, PROCEED AND JOIN LYNWOOD ROAD, PROCEED STRAIGHT AND TURN RIGHT INTO SIMON VER MOOTEN ROAD DROP OFF AND LOAD, PROCEED AND JOIN ZASAM STREET DROP OFF AND LOAD, PROCEED AND TURN RIGHT INTO MASAKHANE ROAD, PROCEED INTO DENNEBOOM/MAMELODI EAST TAXI RANK.

7.1.1.4 DENNEBOOM/MAMELODI EAST TAXI RANK (Origin), SILVERLAKE TEMORARY ALLOCATED TAXI RANK (Destination) - GPTSHMATA1920A1(1001MY1000MM00052113)FROM DENNEBOOM/MAMELODI EAST TAXI RANK LOAD, PROCEED INTO MASAKHANE ROAD, PROCEED AND JOIN SIMON VER MOOTEN ROAD DROP OFF AND LOAD, PROCEED AND TURN LEFT INTO OLD PRETORIA ROAD DROP OFF AND LOAD, PROCEED AND TURN RIGHT INTO LIBERTAS ROAD DROP OFF AND LOAD, PROCEED AND TURN LEFT INTO STELLENBERG ROAD DROP OFF AND LOAD, PROCEED AND PASS HANSDRIJDOM ROAD, PROCEED INTO TRADE CENTRE DROP OFF AND LOAD.

RETURN BACK THE SAME ROUTE, DROP OFF AND LOAD.

7.1.1.4 DENNEBOOM/MAMELODI EAST TAXI RANK (Origin), CONSTANTIA PARK TEMPORARY ALLOCATED TAXI RANK (Destination) - GPTSHMATA1921(1001MY1205OE00052114)FROM DENNEBOOM/MAMELODI EAST TAXI RANK LOAD, PROCEED AND JOIN MASAKHANE ROAD, PROCEED AND JOIN SIMON VER MOOTEN ROAD DROP OFF AND LOAD, PROCEED AND TURN RIGHT INTO LYNWOOD ROAD DROP OFF AND LOAD, PROCEED AND TURN LEFT INTO GENERAL LOUIS BOTHA AVENUE DROP OFF AND LOAD, PROCEED STRAIGHT AND TURN LEFT INTO ATTER BURY ROAD DROP OFF AND LOAD, PROCEED TURN RIGHT INTO WINDSOR DRIVE DROP OFF AND LOAD, PROCEED AND TURN RIGHT INTO JAQUELINE STREET DROP OFF AND LOAD, PROCEED TURN LEFT INTO SERENE STREET DROP OFF AND LOAD, PROCEED AND TURN LEFT INTO SERENE STREET DROP OFF AND LOAD, PROCEED AND TURN LEFT INTO SERENE STREET DROP OFF AND LOAD, PROCEED AND TURN LEFT DROP OFF AND LOAD, PROCEED AND TURN LEFT INTO DUVERNOY STREET DROP OFF AND LOAD, PROCEED STRAIGHT INTO CONSTANTIA PARK TEMPORARY ALLOCATED TAXI RANK DROP OFF AND LOAD.

RETURN BACK THE SAME ROUTE, DROP OFF AND LOAD.

7.1.1.4 DENNEBOOM/MAMELODI EAST TAXI RANK (Origin), ELARDUSPARK VIA MORELETA PARK TEMPORARY ALLOCATED TAXI RANK (Destination) - GPTSHMATA1922(1001MY1205MT00052115)FROM DENNEBOOM/MAMELODI EAST TAXI RANK LOAD, PROCEED AND JOIN MASAKHANE ROAD, PROCEED AND JOIN WATLOO ROAD, PROCEED AND JOIN WATER MEYER STREET DROP OFF AND LOAD, PROCEED AND TURN RIGHT INTO CUSSONIA STREET DROP OFF AND LOAD, PROCEED AND TURN LEFT INTO MEIRING NAUDE STREET DROP OFF AND LOAD, PROCEED AND CROSS LYNWOOD ROAD, PROCEED STRAIGHT INTO N1 SOUTH, PROCEED STRIAGHT AND TURN LEFT INTO DELMAS OFF RAMP, TURN RIGHT INTO ELARDUS PARK SHOPPING CENTRE DROP OFF AND LOAD.

RETURN BACK THE SAME ROUTE, DROP OFF AND LOAD.

7.1.1.4 DENNEBOOM/MAMELODI EAST TAXI RANK (Origin), WOODLOANDS/MORELETA EAST TEMPORARY ALLOCATED TAXI RANK (Destination) - GPTSHMATA1923(1001MY1205MW00052116)FROM DENNEBOOM/MAMELODI EAST TAXI RANK LOAD, PROCEED AND JOIN MASAKHANE ROAD, TURN LEFT INTO SIMON VER MOOTEN ROAD DROP OFF AND LOAD, PROCEED AND TURN LEFT INTO OLD PRETORIA ROAD DROP OFF AND LOAD, PROCEED TURN RIGHT INTO LIBERTAS ROAD DROP OFF AND LOAD, PROCEED TURN LEFT INTO STELLENBERG AVENUE DROP OFF AND LOAD, PROCEED AND TURN RIGHT INTO HANS STRYDOM ROAD DROP OFF AND LOAD, PROCEED AND TURN LEFT INTO OLYMPUS DRIVE DROP OFF AND LOAD, PROCEED AND JOIN DEVILLE BOIS MARVIL DRIVE DROP OFF AND LOAD, PROCEED AND PASS WOOD LANDS BOULEVARD AND GOLF COURT DROP OFF AND LOAD, PROCEED STRAIGHT UPTO OLIVEWOOD CENTRE DROP OFF AND LOAD, PROCEED STRAIGHT UPTO ELARDUS PARK SHOPPING CENTRE DROP OFF AND LOAD.

RETURN BACK THE SAME ROUTE, DROP OFF AND LOAD.

7.1.1.4 DENNEBOOM/MAMELODI EAST TAXI RANK (Origin), ONBEKEND/WELBEKEND TEMPORARY ALLOCATED TAXI RANK (Destination) - GPTSHMATA1924(1001MY1205UD00052118)FROM DENNEBOOM/MAMELODI EAST TAXI RANK LOAD, PROCEED AND JOIN MASAKHANE ROAD, PROCEED AND JOIN SIMON VER MOOTEN ROAD DROP OFF AND LOAD, PROCEED AND TURN LEFT INTO LYWOOD ROAD DROP OFF AND LOAD, PROCEED AND TURN RIGHT INTO HANS STRYDOM ROAD DROP OFF AND LOAD, PROCEED AND TURN LEFT INTO GARSFONTEIN ROAD DROP OFF AND LOAD, PROCEED AND PASS PRETORIA EAST HOSPITAL DROP OFF AND LOAD, PASS WOODLANDS BOULEVARD, MOOIKLOOF, RIETFONTIEN, GROOTFONTEIN, TIERPOORT, PROCEED AND TURN LEFT INTO R25 TO BRONKHORSPRUIT, PROCEED AND TURN LEFT INTO M6(LYNWOOD ROAD) DROP OFF AND LOAD.

RETURN BACK THE SAME ROUTE, DROP OFF AND LOAD.

7.1.1.4 DENNEBOOM/MAMELODI EAST TAXI RANK (Origin), BROOKLYN TAXI RANK (Destination) -GPTSHMATA1925(1001MY1000L300052119)FROM DENNEBOOM/MAMELODI EAST TAXI RANK LOAD, PROCEED AND JOIN MASAKHANE ROAD, PROCEED AND JOIN SIMON VER MOOTEN ROAD DROP OFF AND LOAD, PROCEED AND TURN RIGHT INTO N4, TO PRETORIA, PROCEED AND TURN LEFT INTO GORDON ROAD DROP OFF AND LOAD, PROCEED AND JOIN DUNCAN ROAD DROP OFF AND LOAD, PROCEED UPTO BROOKLYN SHOPPING CENTRE TAXI RANK DROP OFF AND LOAD.

# **RETURN ROUTE:**

FROM BROOKLYN SHOPPING CENTRE TAXI RANK LOAD, PROCEED INTO DUNCAN STREET, PROCEED AND TURN RIGHT INTO LYNWOOD ROAD DROP OFF AND LOAD, PROCEED AND TURN LEFT INTO LYNBURN ROAD DROP OFF AND LOAD, PROCEED TURN RIGHT INTO WATER MEYER STREET DROP OFF AND LOAD, PROCEED AND JOIN WATLOO ROAD, TURN LEFT INTO ZASM ROAD, PROCEED STRAIGHT INTO DENNEBOOM/MAMELODI EAST TAXI RANK.

#### 7.1.1.4 DENNEBOOM/MAMELODI EAST TAXI RANK (Origin), CENTURION TAXI RANK (Destination) -

GPTSHMATA1926(1001MY1001KT00052120)FROM DENNEBOOM/MAMELODI EAST MAIN TAXI RANK, LOAD, PROCEED INTO MASAKHANE ROAD, PROCEED INTO WATLOO ROAD, PROCEED INTO WATERMEYER ROAD, PROCEED AND TURN RIGHT INTO N4 WEST, PROCEED ANDD TURN LEFT INTO N1 SOUTH, PROCEED AND OFFRAMP LEFT INTO JOHN VOSTER DRIVE, PROCEED AND TURN RIGHT INTO LENCHEN AVENUE, TURN LEFT INTO SOUTH STREET, TURN LEFT INTO CENTURION MAIN TAXI RANK, OFFLOAD AND LOAD.

#### **RETURN TRIP**

FROM CENTURION MAIN TAXI RANK, LOAD, TURN RIGHT INTO SOUTH STREET, PROCEED AND TURN RIGHT INTO HEUEEL STREET, PROCEED AND TURN LEFT INTO JOHN VOSTER DRIVE, PROCEED AND TURN LEFT INTO N1 NORTH, PROCEED AND TURN LEFT INTO N4 EAST, PROCEED AND TURN LEFT INTO WATERMEYER ROAD, PROCEED AINTO WATLOO ROAD, TURN LEFT INTO ZASM STREET, PROCEED AND TURN RIGHT INTO MASAKHANE ROAD, PROCEED AND ENTER DENNEBOOM STATION MAIN TAXI RANK, OFFLOAD AND LOAD,

- 1) AOGPGP0129253 2) THABO COLLINS APHANE 8301017630082 3
- 4) not available

6)

New OL

- Soshanguve Taxi Owners Association 5) 1 x 15 (Seating) Gazette Number: GPGTSHW954 (31 Jan 2020)

3) STAND 3975, MABOPANE, TSHWANE, 0190

- 7.1.) Proposed List of Routes
- 7.1.1.) Minibus taxi-type service
- 7.1.1.1. SOSHANGUVE RIETGAT MAIN TAXI RANK (Origin), GA-RANKUWA GEORGE MUKHARI HOSPITAL TAXI RANK (Destination) - GPTSHSOTOA3603(1000MW1000MP00051941)FROM SOSHANGUVE TRANSFER TAXI RANK, LOAD, PROCEED INTO COMMISSIONER STREET, PASS BUITEKANT STREET, PROCEED AND TURN LEFT AT WALTER'S GARAGE, LOAD AND OFFLOAD ALL THE WAY, TURN LEFT INTO LOVEDAY STREET, TURN RIGHT IN BETWEEN BLOCK C AND UX, PROCEED AND TURN LEFT INTO LUCAS MANGOPE HIGHWAY, PROCEED STRAIGHT INTO ZONE 16, PROCEED AND TURN LEFT INTO ZONE 1, TURN LEFT INTO GA-RANKUWA GEORGE MUKHARI HOSPITAL TAXI RANK, OFFLOAD AND LOAD.

RETURN BACK USING THE SAME ROUTE ...... UP UNTIL SOSHANGUVE TRANSFER TEMPORARY TAXI RANK.

7.1.1.2. SOSHANGUVE RIETGAT MAIN TAXI RANK (Origin), GA-RANKUWA GEORGE MUKHARI HOSPITAL TAXI RANK (Destination) - GPTSHSOTOA3604(1000MW1000MP00051942)FROM SOSHANGUVE TRANSFER TAXI RANK, LOAD, TURN RIGHT INTO BUITEKANT STREET, TURN RIGHT INTO RUTH FIRST STREET, LEFT INTO M17, PROCEED STRAIGHT BETWEEN BLOCK TT AND EXT 1, PASS M20, PROCEED STRAIGHT BETWEEN EXT 8 AND 11, AND FUTURE EXT 15, OFFLOAD AND LOAD ALL THE WAY, TURN RIGHT INTO GA-RANKUWA/ GEORGE MUKHARI HOSPITAL TAXI RANK, OFFLOAD AND LOAD.

RETURN BACK THE SAME ROUTE ... UP UNTIL SOSHANGUVE RIETGAT MAIN TAXI RANK.

7.1.1.3. SOSHANGUVE RIETGAT MAIN TAXI RANK (Origin), PRETORIA BLOED STREET MAIN TAXI RANK (Destination) -GPTSHSOTOA3601(1000MW1001FJ00051943)FROM SOSHANGUVE RIETGART MAIN TAXI RANK, LOAD, TURN RIGHT INTO BUITEKANT STREET, PROCEED AND TURN LEFT INTO COMMISSIONER STREET, LOAD, PROCEED INTO R80, PROCEED AND WONDERPARK SHOPPING COMPLEX, PROCEED AND TURN RIGHT INTO D.F MALAN ROAD, LOAD AND OFFLOD, TURN LEFT INTO BOOM STREET, LOAD AND OFFLOAD, PROCEED AND TURN RIGHT INTO SCHUBBART STREET, LOAD AND OFFLOAD, TURN LEFT INTO VERMUELEN STREET, OFFLOAD

AND LOAD, TURN LEFT INTO DU TOIT STREET, OFFLOAD AND LOAD, TURN RIGHT INTO BLOED STREET MAIN TAXI RANK. DROP OFF AND LOAD.

## RETURN ROUTE

FROM PRETORIA BLOED STREET MAIN TAXI RANK, LOAD, TURN RIGHT INTO BLOED STREET, RIGHT INTO D.F. MALAN, PROCEED ON THE SAME ROUTE AS TAKEN ON FORWARD JOURNEY.

7.1.1.4. SOSHANGUVE RIETGAT MAIN TAXI RANK (Origin), PRETORIA BLOED STREET MAIN TAXI RANK (Destination) GPTSHSOTOA3601A4(1000MW1001MX00051945)FROM SOSHANGUVE REIGART MAIN TAXI RANK, LOAD, TÚRN LEFT INTO BUITEKANT STREET, PROCEED TO BLOCK BB, OFF LOAD AND LOAD, PROCEED TO BLOCK FF, LOAD AND OFF LOAD, PROCEED TO BLOCK NN, OFFLOAD AND LOAD, PROCEED TO BLOCK GG AND LL, OFFLOAD AND LOAD, PROCEED AND PASS MANGOPE HIGHWAY, PROCEED TO BLOCK JJ AND HH, LOAD AND OFFLOAD, PROCEED STRAIGHT BETWEEN APLA AND BLOCK HH, OFFLOAD AND LOAD, PROCEED STRAIGHT ALONGSIDE BLOCK HH AND ACA JOE, OFFLOAD AND LOAD, PROCEED TO KOPANONG POLICE STATION, OFFLOAD AND LOAD, PROCEED STRAIGHT ALONG BLOCK GG, OFFLOAD AND LOAD, PROCEED ALONG BLOCK FF, OFFLOAD AND LOAD, PROCEED ALONG BLOCK BB AND BLOCK DD, OFFLOAD AND LOAD, PROCEED STRAIGHT BETWEEN BLOCK AA AND CC, OFFLOAD AND LOAD, PROCEED TO BLOCK G AND F, OFFLOAD AND LOAD PROCEED BETWEEN BLOCK F ND H, OFFLOAD AND LOAD, TURN LEFT INTO TOTAL GARAGE, OFF LOAD AND LOAD, TURN LEFT INTO COMMISSIONER STREET, OFFLOAD AND LOAD, PROCEED TO TRANSFER TAXI RANK, OFFLOAD AND LOAD, TURN RIGHT INTO R80, PROCEED AND PASS WONDERPARK SHOPPING COMPLEX, PROCEED AND TURN RIGHT INTO D.F MALAN ROAD, LOAD AND OFFLOD, TURN LEFT INTO BOOM STREET, LOAD AND OFFLOAD, PROCEED AND TURN RIGHT INTO SCHUBBART STREET, LOAD AND OFFLOAD, TURN LEFT INTO VERMUELEN STREET, OFFLOAD AND LOAD, PROCEED STRAIGHT AND TURN LEFT INTO BEATRICE STREET, OFFLOAD AND LOAD, TURN LEFT INTO SOUTSPANBERG ROAD, OFFLOAD AND LOAD, PROCEED INTO DR SALVAGE ROAD, TURN RIGHT INTO BLOED STREET, PROCEED AND TURN RIGHT INTO PRETORIA BLOED STREET MAIN TAXI RANK OFF LOAD AND LOAD.

# RETURN ROUTE:

FROM PRETORIA BLOED STREETMAIN TAXI RANK, LOAD, TURN RIGHT INTO BLOED STREET, PROCEED AND TURN RIGHT INTO DF MALAN DRIVE, PROCEED ON SAME ROUTE AS TAKEN WHEN COMING, UP TO RIETGAT TAXI RANK.

7.1.1.5. SOSHANGUVE RIETGAT MAIN TAXI RANK (Origin), PRETORIA BLOED STREET MAIN TAXI RANK (Destination) -GPTSHSOTOA3601A1(1000MW1001MX00051946)ALTERNATIVE ROUTE:A1 FROM MABOPANE STATION REITGART TAXI RANK, LOAD, TURN LEFT INTO BUITEKANT STREET, TURN RIGHT INTO MASHAMAITE FOURWAY STOP, PROCEED TO BLOCK BB AND FF, LOAD AND OFFLOAD, PROCEED TO BLOCK KK, LOAD AND OFFLOAD, TURN LEFT INTO SOUTPAN ROAD,LOAD AND OFFLOAD, PROCEED AND TURN RIGHT INTO SOSHANGUVE BLOCK T, LOAD AND OFFLOAD, PROCEED TO BLOCK V, LOAD AND OFFLOAD, TURN RIGHT INTO LUCAS MANGOPE HIGHWAY, TURN LEFT INTO BLOCK W AND BLOCK P, LOAD AND OFFLOAD, TURN RIGHT BETWEEN BLOCK R, LOAD AND OFFLOAD, PROCEED TO BLOCK Y AND BLOCK P, LOAD AND OFFLOAD, TURN RIGHT BETWEEN BLOCK R, LOAD AND OFFLOAD, PROCEED TO BLOCK Y AND OFFLOAD, TURN RIGHT INTO LAVENDER STREET, LOAD AND OFFLOAD, TURN LEFT INTO VOORTREKKER STREET, LOAD AND OFFLOAD, TURN RIGHT INTO DOCTOR SAVAGE ROAD, OFFLOAD AND LOAD, TURN RIGHT INTO PRETORIA BLOED STREET MAIN TAXI RANK. LOAD AND OFFLOAD.

#### **RETURN ROUTE**

FROM BLOED STREET MAIN TAXI RANK. LOAD, TURN RIGHT INTO BLOED STREET, TURN RIGHT INTO VAN DER WALT STREET, TURN RIGHT INTO BOOM STREET, TURN LEFT INTO DOCTOR SAVAGE STREET, CONTINUE ON SAME ROUTE AS TAKEN WHEN COMING LOADING AND OFFLOADING FROM THIS POINT.

7.1.1.6. SOSHANGUVE RIETGAT MAIN TAXI RANK (Origin), PRETORIA BLOED STREET MAIN TAXI RANK (Destination) -GPTSHSOTOA3601A3(1000MW1001MX00051947)ALTERNATIVE ROUTE: A3 FROM SOSHANGUVE RIETGAT MAIN TAXI RANK, LOAD, TURN RIGHT INTO BUITEKANT STREET, PROCEED AND PASS COMMISSIONER STREET, TURN RIGHT INTO RUTH FIRST STREET, OFFLOAD AND LOAD, TURN LEFT INTO M17, OFFLOAD AND LOAD, PROCEED AND TURN LEFT INTO M20, PROCEED TO BLOCK XX, LOAD AND OFFLOAD, AND TURN LEFT INTO R80, PROCEED AND TURN LEFT INTO BREMMER STREET, OFFLOAD ONLY, TURN LEFT INTO WILHELEM STREET, OFFLOAD ONLY, TURN LEFT INTO CLEREMONT STREET, OFFLOAD ONLY, TURN RIGHT INTO MOET STREET, OFFLOAD, TURN RIGHT INTO D.F MALAN STREET, OFFLOAD, TURN LEFT INTO BOOM STREET, OFFLOAD AND LOAD, PROCEED AND TURN RIGHT INTO BLOE STREET, PROCEED AND TURN RIGHT INTO BLOED STREET MAIN TAXI RANK, OFFLOAD AND LOAD.

#### RETURN ROUTE:

FORM PRETORIA BLOED STREET MAIN TAXI RANK, LOAD, TURN RIGHT INTO BLOED STREET, TURN RIGHT INTO D.F MALAN STREET,.....PROCEED ON THE SOME ROUTE AS TAKEN WHEN COMING, UP UNTIL SOSHANGUVE REITGAT MAIN TAXI RANK,

7.1.1.7. SOSHANGUVE RIETGAT MAIN TAXI RANK (Origin), PRETORIA BLOED STREET MAIN TAXI RANK (Destination) - GPTSHSOTOA3601A2(1000MW1001MX00051948)ALTERNATIVE ROUTE A2:

FROM SOSHANGUVE RIETGAT MAIN TAXI RANK, LOAD, TURN RIGHT INTO BUITEKANT STREET, PROCEED AND PASS COMMISSIONER STREET, PROCEED ALONG SIDE BLOCK M, OFFLOAD AND LOAD, TURN RIGHT INTO RUTH FIRST, OFFLOAD AND LOAD, TURN LEFT INTO M17 CENTRAL HOUSE ROAD, OFF LOAD AND LOAD, PROCEEDAND TURN LEFT INTO M20 BETWEEN EXT.8 AND 3, PROCEED AND TURN RIGHT INTO M20, BETWEEN EXT.4,5, AND 9, PROCEED STRAIGHT INTO ROSSLYN, PASS R566 INTO DOREEN STREET, OFFLOAD AND LOAD, TURN LEFT INTO FIRST ROAD, TURN RIGHT INTO HENDRICH STREET, PROCEED AND ENTER WONERPARK SHOPPING COMPLEX, OFFLOAD AND LOAD, TURN LEFT INTO HENDRICH STREET, PROCEED AND TURN LEFT INTO R513, PROCEED STRAIGHT INTO PRETORIA NORTH, OFFLOAD AND LOAD, TURN LEFT DAN DE WIT NEL, OFFLOAD AND LOAD, TURN RIGHT INTO GERT MARITZ STREET, LOAD AND OFFLOAD, TURN LEFT INTO EMILY HOPHOUSE STREET, TURN RIGHT PRETORIA NORTH SHOPRITE CHECKERS TEMPORARY ALLOCATED TAXI RANK, OFFLOAD AND LOAD, TURN LEFT INTO FERT MARITZ STREET, TURN RIGHT INTO KOOS DE LA REY STREET, OFFLOAD AND LOAD, TURN LEFT INTO RACHEL DE BEER, PROCEED STRAIGHT INTO WONDERBOOM INFORMAL TAXI RANK, DROP OFF AND LOAD, PROCEED INTO PAUL KRUGER STREET, TURN LEFT INTO BOOM STREET, OFFLOAD ONLY, TURN RIGHT INTO ADRIES STREET, OFFLOAD ONLY, LEFT INTO VERMUELEN, OFFFLOAD ONLY, TURN LEFT INTO VAN DER WALT STREET, OFFLOAD ONLY, TURN RIGHT INTO BOOM STREET, OFFLOAD ONLY, TURN RIGHT INTO BLOED STREET, PROCEED AND TURN RIGHT INTO BLOED STREET TAXI RANK, OFFLOAD AND LOAD,

## **RETURN ROUTE:**

FROM BLOED STREET MAIN TAXI RANK, LOAD, TURN RIGHT INTO BLOED STREET, TURN RIGHT INTO PAUL KRUGER STREET, PROCEED ON SAME ROUTE AS TAKEN WHEN COMING, UP UNTIL SOSHANGUVE REITGAT MAIN TAXI RANK.

7.1.1.8. SOSHANGUVE TRANSFER TEMPORARY TAXI RANK (Origin), WINTERVELD CHECKERS SHOPPING CENTRE (Destination) - GPTSHSOTOA3602(10010M12056F00052053)FROM SOSHANGUVE TRANSFER TEMPORARY TAXI RANK, LOAD, PROCEED STRAIGHT INTO COMMISSIONER STREET, OFFLOAD AND LOAD, PROCEED TO WALTER, OFFLOAD AND LOAD, PROCEED ALONG BLOCK E AND LEWATE POLICE STATION, OFFLOAD AND LOAD, PROCEED TO MAGATOE, OFFLOAD AND LOAD, PROCEED INTO CHECKERS SHOPPING CENTRE, OFFLOAD AND LOAD.

RETURN BACK USING THE SAME ROUTE.

7.1.1.9. SOSHANGUVE RIETGAT MAIN TAXI RANK (Origin), WONDERPARK SHOPPING COMPLEX TAXI RANK (Destination) - GPTSH(SOTOA)3607.A1(10010K1001UM00055570)FROM SOSHANGUVE RIETGAT MAIN TAXI RANK, LOAD, TURN RIGHT INTO BUITEKANT STREET, PROCEED AND PASS COMMISSIONER STREET, PROCEED ALONG SIDE BLOCK M, OFFLOAD AND LOAD, PROCEED STAIGHT BETWENN BLOCK UU AND WW, OFFLOAD AND LOAD. TURN LEFT INTO M20, TURN RIGHT INTO BLOCK XX, PROCEED INTO BLOCK XX INFORMAL TAXI RANK, LOAD AND OFFLOAD, PROCEED AND TURN LEFT INTO M20, TURN LEFT INTO M20 BETWEEN EXT.4,5, AND 9, PROCEED STRAIGHT INTO TURN RIGHT INTO PIET PRETORIUS STREET, TURN RIGHT INTO ROSSLYN TAXI RANK, LOAD AND OFFLOAD, PROCEED AND TURN RIGHT INTO PIET PRETORIUS STREET, TURN LEFT INTO R566, TURN RIGHT INTO DOREEN STREET, OFFLOAD AND LOAD, TURN LEFT INTO FIRST ROAD, TURN RIGHT INTO HENDRICH STREET, PROCEED AND ENTER WONERPARK SHOPPING COMPLEX INFORMAL TAXI RANK. OFFLOAD AND LOAD.

# RETURN USING SAME ROUTE

7.1.1.1 SOSHANGUVE RIETGAT MAIN TAXI RANK (Origin), ALL LOCAL OPERATIONS (Destination) -GPTSH(SOTOA)3608(1001OK1001UN00055571)FROM ALL SECTIONS OF SOSHNGUVE i.e. BLOCKS AA, BB, CC, DD, FF, GG, HH, JJ, KK, MM, NN, SS, TT, XX, UU, YY, WW, F, G, L, M, N, P, R, S, T, U, V, W, X, Y AND EXTENSIONS 1 – 13 AND ALL FUTURE EXTENSIONS AND RETURN.

1) AOGPGP0129253 2) MASESE NORAH MALEFANE 4 5010160750083

4) not available New OL

6)

7.1.) Proposed List of Routes

7.1.1.) Minibus taxi-type service

Ga-Rankuwa United Taxi Association 5) 1 x 15 (Seating) Gazette Number: GPGTSHW954 (31 Jan 2020)

3) 2589 ZONE 2, GA-RANKUWA, TSHWANE, 0208

7.1.1.1. Ga-Rankuwa NU (Brits Rural) (Origin), Mahikeng Taxi Rank (Destination) -GPTSH(GUTA)4001(1201FP6000YX10152885)FROM GA-RANKUWA TAXI RANK TURN LEFT INTO PILANE STREET. PROCEED STRAIHGT AND TURN LEFT INTO KGWARE ROAD (M21), TURN RIGHT INTO (OLD N4) ROAD,

PROCEED TO SPOORWEG R566, TURN RIGHT HERWOED (R511), TURN LEFT PIENAAR STREET, TURN LEFT DEWITS STREET INTO BRITS TAXI RANK OFFLOAD/LOAD BACK INTO RUGTER STREET, TURN RIGHT INTO(N4) PROCEED THROUGH SHELL ULTRA CITY MARIKANA TOLL PLAZA OFF RAMP(R30), NELSON MANDELA DRIVE, TURN RIGHT BOSCH STREET, PROCEED TURN LEFT. PRESS MBEKI STREET STRAIGHT INTO RUSTERNBURG TAXI RANK OFFLOAD /LOAD AND BACK INTO WATSONIA STREET, BACK INTO RUSTERNBURG KLOOF(N4), PROCEED STRAIGHT MOGWASE (R566)HIGHWAY LOST CITY (R566) PROCEED STRAIGHT INTO SWARTRUGENS (N4), TURN INTO (R509) PROCEED STRAIGHT TO TAXI RANK OFFLOAD, PROCEED STRAIGHT INTO INTO (N4) HIGHWAY MAIN STREET TO MAFIKENG TURN LEFT GERRIT MARITS, TURN LEFT TO SHIPPART STREET (R49) TURN RIGHT INTO RISSIK STREET INTO MAFIKENG TAXI RANK AND RETURN THE SAME THE SAME ROUTE.

- 7.1.1.2. Ga-Rankuwa NU (Brits Rural) (Origin), Mahikeng Taxi Rank (Destination) -GPTSH(GUTA)4001A1(1201FP6000YX10152886)FROM GARANKUWA TAXI RANK THROUGH PILANE STREET TURN LEFT KGWARE ROAD ,JUMP OLD (N4) HIGHWAY ,DE WILD (R566) ROAD PROCEED STRAIGHT BRITS (R512) ROAD PROCEED STRAIGHT MARIKANA TOLL PLAZA ,PROCEED STRAIGHT RUSTERNBURG (R513) TURN LEFT KOSTER ROAD (R52) PROCEED STRAIGHT LICHTENBURG(R503) TURN RIGHT RISSIK STREET TURN RIGHT GERRIT MARITS(R18) DRIVE PROCEED STRAIGHT TURN LEFT ROOIGROUND (ITSOSENG)DRIVE TURN RIGHT BAKERVILLE (505) ROAD TURN RIGHT INTO SHIPPORT (R49) TURN LEFT INTO SLURRY ROAD INTO MAFIKENG TAXI RANK OFFLOAD/LOAD BACK INTO MOFOLO STREET LEFT INTO VALLEY STRAIGHT PROCEED TO MMABATHO TAXI RANK OFFLOAD/LOAD RETURN THE SAME ROUTE.
- 7.1.1.3. Ga-Rankuwa NU (Brits Rural) (Origin), Rustenburg Taxi Rank(Rustenburg) (Destination) -GPTSH(GUTA)4002(1201FP6000YJ10152887)FROM GARANKUWA TAXI RANK TURN LEFT INTO PILANE STREET TURN LEFT INTO KGWARI ROAD (M21),TURN RIGHT INTO DE WILD (R566) ROAD PROCEED STRAIGHT BOKFONTEIN STREET TURN LEFT(R30) ROAD TURN RIGHT INTO (N4) FREEWAY NEXT TO SHELL GARAGE POROCEED STRAIGHT MOOI NOOI TOLL PLAZA,PROCEED INTO (N4) HIGHWAY INTO (R30) ROAD TURN LEFT ENGINE GARAGE ,LEFT INTO NELSON MANDELA DRIVE, STRAIGHT BETWEEN TWO BP GARAGE TURN LEFT,INTO MALAN STREET LEFT INTO RUSTERNBURG TAXI RANK OFFLOAD/LOAD AND RETURN THE SAME ROUTE.
- 7.1.1.4. Ga-Rankuwa NU (Brits Rural) (Origin), Rustenburg Taxi Rank(Rustenburg) (Destination) -GPTSH(GUTA)4002A1(1201FP6000YJ10152888)FROM GARANKUWA TAXI RANK MOLOTLE STREET TURN LEFT PILANE STREET, TURN LEFT INTO KWARI ROAD(M21) PROCEED UP TO SKIETFONTEIN BUTCHERY TURN RIGHT INTO SILKAATSNEK STREET TURN LEFT XANADU ROAD(R512) PELINDABA TOLL PLAZA BROEDESTROOM ROAD(R512) TURN LEFT INTO (R512) TUNNEL PROCEED STRAIGHT NEXT TO IFAFA MALL TURN LEFT ECO-PARK STREET TURN RIGHT WESTLAKE STREET PROCEED STRAIGHT NEXT TO IFAFA MALL TURN LEFT ECO-PARK STREET) TURN RIGHT INTO BYEKOS STREET (R514) BEETHOVEN STREET (R511) TURN LEFT RUSTERNBURG ROAD THEN INTO SCOTT STREET HAKUNA MATATA TUNNEL NEXT TO ENGINE GARAGE PROCEED STRAIGHT(R512) ROAD TYHEN INTO MOOI NOOI ROAD(R104),BUFFELSFONTEIN STREET INTO MAJAKANENI STREET STRAIGHT INTO ELANDSDRIF ROAD (R104) AND PROCEED ALONG (R104) INTO (N4) FREEWAY OFFRAMP.TURN INTO VALENCIA STREET(R24) TURN RIGHT WATERVAL ROAD (R30) TURN LEFT MOLEM STREET INTO NELSON MANDELA DRIVE TURN RIGHT MALAN STREET LEFT INTO RUSTERNBURG TAXI RANK OFFLOAD/LOAD RETURN THE SAME ROUTE.
- 7.1.1.5. Ga-Rankuwa NU (Brits Rural) (Origin), Brits Taxi Rank (Destination) -GPTSH(GUTA)4004(1201FP1000Z800152889)FROM GOERGE MUKHARI HOSPITAL TAXI RANK LOAD,TURN RIGHT INTO PILANE STREET AND LEFT PROCEED STRAIGHT AND TURN LEFT INTO KGWARE ROAD PROCEED AND TURN RIGHT INTO (R566) PROCEED STRAIGHT INTO INDUSTRIAL SITE TURN RIGHT INTO KROKODIL DRIFT AVENUE PROCEED AND TURN RIGHT INTO PIET-PRETORIUS STREET PROCEED AND TURN LEFT INTO TARF STREET PROCEED AND TURN LEFT INTO MARTHINUS RUS STREET DROP OFF PROCEED TURN RIGHT INTO BRITS HENDRICK VERWOED AVENUE PROCEED STRAIGHT AND TURN RIGHT INTO BRITS MAIN TAXI RANK DROP OFF GO BACK AND JOIN CROCODILE,TURN RIGHT PROCEED,TURN LEFT INTO PIENAAR STREET BRITS C.B.D DROP OFF PROCEED AND TURN LEFT INTO BEHRENSSTREET PROCEED TURN RIGHT INTO BEHRENS GARAGE ,TAXI RANK DROP OFF/LOAD TURN RIGHT INTO BEHRENS STREET TURN LEFT INTO RAILWAY STREET PROCEED AND TURN RIGHT INTO RAILWAY LINE,TURN LEFT INTO TOM STREET PROCEED,STOP SIGN TURN INTO CAREL STREET PROCEED AND TURN LEFT INTO CROCODILE STREET PROCEED,ROBOT TURN RIGHT INTO HENDRIK VERWOED AVENUE GO BACK TO GARANKUWA USING THE SAME ROUTE.
- 7.1.1.6. Ga-Rankuwa NU (Brits Rural) (Origin), Mabopane railway Station Taxi Rank(Brits) (Destination) -GPTSH(GUTA)4005(1201FP1000ZC00152890)FROM GARANKUWA TAXI RANK, LOAD, TURN LEFT INTO MOLOTLEGI STREET, TURN RIGHT INTO GARANKUWA SHOPPING COMPLEX. DROPOFF/LOAD, TURN INTO Various ZONES (1,2,3,4,5,6,7,8,15RDP,16 & 20) TURN BACK INTO MOLOTLEGI STREET PROCEED AND TURN RIGHT INTO LUCAS MANGOPE DRIVE (M21) DROP OFF/LOAD PROCEED THROUGH TSUNAMI VILLAGE.DROP OFF/LOAD PROCEED INTO UNIT 17 DROP OFF/LOAD PROCEED INTO GARANKUWA INDUSTRIAL SITE DOP OFF/LOAD.PROCEED INTO HEBRON DROP OFF/LOAD PROCEED INTO ODI HOSPITAL DROP OFF/LOAD. PROCEED STRAIGHT WITH ODINBURG ROAD, PROCEED TO KLIPGAT TAXI RAK OFFLOAD, BACK TO ODINBURG ROAD TURN LEFT TO ODI PRESON STREET, TURN BACK INTO LUCAS MANGOPE DRIVE PROCEED INTO MORULA SUN DROP OFF/LOAD,PROCEED INTO MABOPANE TOWNSHIP DROP OFF/LOAD PROCEED

TURN LEFT INTO LUCAS MANGOPE ROAD DROP OFF/LOAD PROCEED TO LEBANON STREET. TURN RIGHT INTO NGAKA MASEKO HIGH SCHOOL, DROP OFF/LOAD PROCEED TURN RIGHT MATHLENG STREET, DROP OFF/LOAD PROCEED INTO SIAMISANG PRIMARY SCHOOL DROP OFF/LOAD. PROCEED AND TURN RIGHT AND LEFT DROP OFF/LOAD PROCEED INTO MABOPANE SHOPPING COMPLEX DROP OFF. PROCEED AND TURN RIGHT INTO MABOPANE STATION TAXI RANK.DROP OFF/LOAD TURN BACK THE SAME ROUTE TO GARANKUWA.

7.1.1.7. Ga-Rankuwa NU (Brits Rural) (Origin), BLOED STREET TAXI RANK (Destination) -GPTSH(GUTA)4007(1201FP1001O510152891)FROM GARANKUWA HOSPITAL TAXI RANK INTO PILANE PILANE STREET,TURN RIGHT INTO MOLOTLEGI,TURN RIGHT INTO(R566)ROSSLYN ROAD PROCEED STRAIGHT,TURN RIGHT INTO DOREEN ROAD(M20) SPAR COMPLEX.TURN LEFT TO DAAN DE WET NEL DRIVE INTO FIRST STREET TO PRETORIA NORTH INTO GERRIT MARITZ, TURN RIGHT KOOS DE LANEY DROP OFF/LOAD TURN LEFT PRESIDENT STEYN,TURN RIGHT TO RACHEL DE BEER STREET DROP OFF/LOAD,PAUL KRUGER TO WONDERBOOM DROP OFF/LOAD, DF MALAN(M1) DRIVE.TURN LEFT TO LAVENDER DRIVE,MAKRO TO LOUIS TRIECHARTT STREET, TO FRED NICHOLSON STREET, FRANCINAHSTREET, VOORTREKKER STREET, Y-JUNCTION,HF VERWOED STREET TO VOORTREKKER STREET(M5), DR SAVAGE STREET,SOUTPANSBERG STREET,BOOM STREET DROP OFF/LOAD AND TURN RIGHT INTO PRINSLOO STREET,TURN LEFT TO VAN DER WALDT STREET AND TO BLOED STREET TAXI RANK.

- 7.1.1.8. Ga-Rankuwa NU (Brits Rural) (Origin), Mothutlung Taxi Rank(Brits) (Destination) -GPTSH(GUTA)4003(1201FP10010C00152892)FROM GARANKUWA OK TAXI RANK,LOAD,TURN RIGHT AND LEFT INTO KGWARE ROAD PROCEED STRAIGHT INTO ZONE 16,JEALOUS DOWN TURN RIGHT PROCEED-STRAIGHT INTO MMAKAU DROP OFF AND LOAD,PROCEED STRAIGHT TO MOUMONG DROP OFF/LOAD TURN RIGHT INTO MOTHUTLUNG DROPOFF/LOAD,PROCEED TO ENGEN GARAGE TURN LEFT DROP OFF/LOAD. PROCEED STRAIGHT AND TURN RIGHT DROP OFF/ LOAD,PROCEED STRAIGHT TO STOP SIGN,TURN RIGHT DROP OFF/LOAD.PROCEED STRAIGHT BACK TO GARANKUWA SAME ROUTE.
- 7.1.1.9. GA-RANKUWA MAIN TAXI RANK (Origin), Bloed Street Taxi Rank(Pretoria) (Destination) -GPTSH(GUTA)4013(10021A10010O00202146)From Ga-rankuwa taxi rank to Pretoria Bloed Street Taxi rank via Rosslyn, Orchards,Chantelle,WonderPark,Tereza Park,PTA North, Wonderboom, Park town, DF Malan,Capital Park, Paul Kruger St, Andries St, Vermeulen St, Du Toit St, Bloed Street Taxi Rank and Back.
- 7.1.1.1 Ga-Rankuwa Taxi Rank(Ga-Rankuwa) (Origin), Van Der Waldt & Bloed (Van Der Waldt & Bloed) (Destination) -GPTSH(GUTA)4014(1000ZJ1000LF00202147)From Ga-Rankuwa taxi Rank to Pretoria Taxi Rank (Van der Walt Street) via Rosslyn, Orchards, WonderPark via R80, VanderHoff St, Marabastad to Pretoria Taxi Rank-Van Der Walt Street and return.ALTERNATIVE 1. From Ga-Rankuwa taxi Rank through Klersroord, Wonderboom, D.F. Malan drive, Boom Street, Schubart street, Paul Kruger, Andries street, into Vermeulen Street, Beatrix Street, Du Toit street into Bloed Street to Bloede Street Taxi Rank and Back.
- 7.1.1.1 Ga-Rankuwa Zone1 (Ga Rankuwa) (Origin), Soshanguve (Northern Pretoria) (Destination) -GPTSH(GUTA)4006(12062012055T00202094)GARANKUWA TAXI RANK TO SOSHANGUVE:FROM GARANKUWA TAXI RANK AND GEORGE MUKHARI HOSPITAL LOAD AND TURN LEFT PASS MEDUNSA AND MEDUNSA STATION.PROCEED AND TURN LEFT INTO (M17) DROP OFF/LOAD.PROCEED INTO EXTENSION 10 AND 11 DROP OFF/LOAD. PROCEED INTO T.T EXTENSION DROP OFF/LOAD. PROCEED INTO SOSHANGUVE EXT UU AND WW DROP OFF/LOAD. PROCEED TURN LEFT INTO BUITEKANT ROAD (LEBALENG) DROP OFF/LOAD PROCEED, TURN LEFT INTO SOSHANGUVE BLUE MAIN TAXI RANK DROP OFF/LOAD TURN BACK SAME ROUTE TO GARANKUWA TAXI RANK AND GEORGE MUKHARI HOSPITAL.

1) AOGPGP0129253 2) JOB BONGANI MALAZA 8312145514080) 99 MORETELE VIEW, MAMELODI WEST, TSHWANE, 9 0122 MAMELODI AMALGAMATED TAXI ASSOCIATION

		//0000////014
<ol><li>not available</li></ol>	New OL	5) 1 x 15 (Seating)
6)		Gazette Number: GPGTSHW954 (31 Jan 2020)

7.1.) Proposed List of Routes

7.1.1.) Minibus taxi-type service

7.1.1.1. DENNEBOOM STATION MAIN TAXI RANK (Origin), PRETORIA BLOED STREET MAIN TAXI RANK (Destination) -GPTSHMATA1901(1001MY1001OL00052037)FROM DENNEBOOM/MAMELODI EAST TAXI RANK, LOAD, TURN LEFT INTO TSAMAYA ROAD,PROCEED TO WATLOO ROAD, TURN RIGHT INTO OLD PRETORIA ROAD, PROCEED INTO CHURCH STREET, PROCEED AND TURN LEFT INTO PRINSLOO STREET,TURN RIGHT INTO PRETORIUS STREET, TURN RIGHT INTO VANDER WALT STREET, PROCEED AND TURN RIGHT INTO BLOED STREET TAXI RANK, OFFLOAD AND LOAD. OFFLOAD AND LOAD ALL THE WAY.

RETURN ROUTE:

FROM BLOED STREET MAIN TAXI RANK, LOAD, TURN RIGHT INTO PRINSLOO STREET, PROCEED AND TURN LEFT INTO VERMELEUN STREET, PROCEED INTO CHURCH STREET, PROCEED TO OLD PRETORIA ROAD,

PROCEED AND TURN LEFT INTO WATLOO ROAD, TURN INTO ZASM STREET, TURN INTO MASAKHANE ROAD, PROCEED AND ENTER DENNEBOOM/ MAMELODI EAST TAXI RANK, OFFLOAD AND LOAD ALL THE WAY.

7.1.1.2. DENNEBOOM\MAMELODI MAIN TAXI RANK (Origin), PRETORIA CBD (Destination) -GPTSHMATA1901A1(1001MY1001OL00052038)ALTERNATIVE 1. FROM DENNEBOOM STATION MAIN TAXI RANK, PROCEED AND JOIN PRETORIUS STREET, COLBAYN, PROCEED AND TURN LEFT INTO HEMILTON ROAD, TURN RIGHT IN EASLYN STREET, PROCEED TO SUNNYSIDE, JOIN SKINNER STREET, TURN RIGHT VAN DER WALT STRET, PROCEED INTO BLOED STREET, PROCEED TO BLOED STREET MAIN TAXI RANK, OFFLOAD ONLY,

RETURN ROUTE:

FROM BLOED STREET MAIN TAXI RANK, TURN RIGHT INTO BOOM STREET, TURN RIGHT INTO PRINSLOO STREET, LOAD, PROCEED AND TURN LEFT INTO SCHOEMAN STREET, PROCEED STRAIGHT INTO N4 EAST, TURN LEFT INTO WATERMEYER STREET, PROCEED STRAIGHT INTO WATLOO ROAD, PROCEED AND TURN LEFT INTO ZASM STREET, PROCEED AND TURN RIGHT INTO MASAKHANE STREET, PROCEED AND ENTER DENNEBOOM STATION MAIN TAXI RANK. OFFLOAD AND LOAD.

7.1.1.3. DENNEBOOM STATION MAIN TAXI RANK (Origin), BOSMAN STATION TAXI RANK (Destination) -GPTSHMATA1902(1001MY1001K100052041)FROM DENNEBOOM STATION MAIN TAXI RANK, LOAD, PROCEED STRAIGHT INTO MASAKHANE ROAD, PROCEED STRAIGHT INTO WATLOO ROAD, PROCEED STRAIGHT INTO WATERMEYER ROAD, PROCEED AND TURN RIGHT INTO N4 WEST, PROCEED STRAIGHT INTO PRETORIUS STREET, PROCEED AND TURN LEFT INTO GORDON ROAD, LOAD AND OFFLOAD, PROCEED AND TURN RIGHT INTO DUNCAN STREET, OFFLOAD ONLY, PROCEED AND TURN RIGHT INTO LYNWOOD ROAD, LOAD AND OFFLOAD, PROCEED AND TURN RIGHT INTO PARK STREET, OFFLOAD, PROCEED AND PASS LOFTUS STADIUM, PROCEED AND TURN LEFT INTO ANDRIES STREET OFFLOAD PROCEED AND TURN RIGHT INTO BOSMAN STATION MAIN TAXI RANK, LOAD AND OFFLOAD.

RETURN USING SAME ROUTE:

7.1.1.4. DENNEBOOM/MAMELODI EAST TAXI RANK (Origin), MARABASTAD VIA GEZINA/SOUTPAN/CHAMBELIN (Destination) - GPTSHMATA1903(1001MY1001IF00052042)(A) FROM DENNEBOOM TAXI RANK, LOAD, TURN LEFT INTO TSAMAYA ROAD, PROCEED TO STORMVEOL ROAD, PROCEED TO MICHAEL BRINK STREET, TURN LEFT INTO D.F. MALAN, TURN RIGHT INTO H.F VERWOED DRIVE, PROCEED AND TURN RIGHT INTO DR SALVAGE ROAD, PROCEED TURN LEFT INTO BLOED STREET, PROCEED TURN RIGHT INTO JERUSALEM STREET, PROCEED AND ENTER JERUSALEM TAXI RANK, OFFLOAD AND LOAD ALL THE WAY.

RETURN ROUTE:

FROM JERUSALEM TAXI RANK, LOAD, PROCEED TO BOOM STREET, PROCEED AND TURN LEFT INTO DR SALVAGE STREET, PROCEED AND TURN LEFT INTO VOORTREKKER ROAD, PROCEED TURN RIGHT INTO FREDERIKA STREET, PROCEED AND STURN RIGHT INTO FRATES STREET, PROCED AND TURN LEFT INTO MICHAEL BRIK, PROCEED TO STORMVOEL ROAD, PROCEED AND TURN RIGHT INTO MASAKHANE ROAD, PROCEED AND TURN RIGHT INTO ZASM STREET, TURN RIGHT INTO MASAKHANE STREET, PROCEED AND ENTER DENNEBOOM TAXI RANK, OFFLOAD AND LOAD ALL THE WAY.

7.1.1.5. DENNEBOOM/MAMELODI EAST TAXI RANK (Origin), MARABASTAD VIA GEZINA/SOUTPAN/CHAMBELIN (Destination) - GPTSHMATA1903A1(1001MY1001IF00052044)FROM DENNEBOOM TAXI RANK, LOAD, TURN LEFT INTO TSAMAYA ROAD, PROCEED TO STORMVOEL, PROCEED AND TURN LEFT INTO SOUTPAN ROAD, PROCEED TO BLOED STREET, OFFLOAD ONLY, TURN RIGHT INTO JERUSALEM STREET, PROCEED AND ENTER JERUSALEM TAXI RANK, OFFLOAD AND LOAD ALL THE WAY.

### RETURN ROUTE:

FROM JERUSALEM TAXI RANK, LOAD, TURN RIGHT INTO BOOM STREET, PROCEED TO DR SALVAGE, PROCEED TO SOUTPAN ROAD, PROCEED AND TURN LEFT INTO SOUTPAN, PROCEED INTO MICHAEL BRINK, PROCEED TO STORMVOEL, PROCEED TO MASAKHANE ROAD, PROCEED AND TURN RIGHT INTO ZASM STREET, TURN RIGHT INTO MASAKHANE STREET, PROCEED AND ENTER DENNEBOOM TAXI RANK, OFFLOAD AND LOAD ALL THE WAY.

7.1.1.6. DENNEBOOM/MAMELODI EAST TAXI RANK (Origin), MARABASTAD VIA GEZINA/SOUTPAN/CHAMBELIN (Destination) - GPTSHMATA1903A2(1001MY1001IF00052045)FROM DENNEBOOM TAXI RANK, TURN RIGHT INTO TSAMAYA ROAD, PROCEED TO STORMVOEL ROAD,PROCEED TO MICHAEL BRINK, TURN LEFT INTO CHAMBERLIAN ROAD, PROCEED TURN RIGHT INTO SOUTPAN ROAD,PROCEED TO BLOED STREET, OFFLOAD ONLY, TURN RIGHT INTO JERUSALEM STREET, PROCEED AND ENTER JERUSALEM TAXI RANK, OFFLOAD AND LOAD ALL THE WAY.

RETURN ROUTE: FROM JERUSALEM TAXI RANK, LOAD, TURN RIGHT INTO BOOM STREET, PROCEED TO DR SALVAGE,

PROCEED TO SOUTPAN ROAD, PROCEED AND TURN LEFT INTO SOUTPAN, PROCEED TO STORMVOEL, PROCEED TO MASAKHANE ROAD, PROCEED AND TURN RIGHT INTO ZASM STREET, TURN RIGHT INTO MASAKHANE STREET, PROCEED AND ENTER DENNEBOOM TAXI RANK, OFFLOAD AND LOAD ALL THE WAY

7.1.1.7. DENNEBOOM/MAMELODI EAST TAXI RANK (Origin), MARABASTAD VIA GEZINA/SOUTPAN/CHAMBELIN (Destination) - GPTSHMATA1903A3(1001MY1001IF00052051)FROM MAMELODI EAST TAXI RANK, LOAD, TURN LEFT INTO TSAMAYA ROAD, TURN RIGHT INTO CROSS ROAD, PROCEED INTO LEDWABA STREET, PROCEED INTO SIBANDA STREET, TURN RIGHT INTO TSAMAYA ROAD, PASS DENNEBOOM TAXI RANK, PROCEED TO STORMVEOL ROAD, PROCEED TO MICHAEL BRINK STREET, TURN LEFT INTO D.F. MALAN, TURN RIGHT INTO H.F VERWOED DRIVE, PROCEED AND TURN RIGHT INTO DR SALVAGE ROAD, PROCEED TURN LEFT INTO BLOED STREET, PROCEED TURN RIGHT INTO JERUSALEM STREET, PROCEED AND ENTER JERUSALEM TAXI RANK, OFFLOAD AND LOAD ALL THE WAY.

### **RETURN ROUTE:**

FROM JERUSALEM TAXI RANK, LOAD, PROCEED TO BOOM STREET, PROCEED AND TURN LEFT INTO DR SALVAGE STREET, PROCEED AND TURN LEFT INTO VOORTREKKER ROAD, PROCEED TURN RIGHT INTO FREDERIKA STREET, PROCEED AND TURN RIGHT INTO FRATES STREET, PROCEED AND TURN LEFT INTO MICHAEL BRINK, PROCEED TO STORMVOEL ROAD, PROCEED AND TURN RIGHT INTO MASAKHANE ROAD, PROCEED INTO TSAMAYA ROAD, TURN LEFT INTO SIBANDA STREET, TURN RIGHT INTO LEDWABA STREET, PROCEED INTO CROSS ROAD, PROCEED AND TURN LEFT INTO TSAMAYA ROAD, PROCEED AND ENTER MAMELODI EAST TAXI RANK, OFFLOAD AND ALL THE WAY.

7.1.1.8. DENNEBOOM/MAMELODI EAST TAXI RANK (Origin), MARABASTAD VIA GEZINA/SOUTPAN/CHAMBELIN (Destination) - GPTSHMATA1903A4(1001MY1001IF00052052)FROM MAMELODI EAST TAXI RANK, LOAD, TURN LEFT INTO TSAMAYA ROAD, TURN RIGHT INTO CROSS ROAD, PROCEED INTO LEDWABA STREET, PROCEED INTO SIBANDA STREET, TURN RIGHT INTO TSAMAYA ROAD, PASS DENNEBOOM TAXI RANK, PROCEED TO STORMVEOL ROAD, TURN LEFT INTO SOUTPAN ROAD, PROCEED TO DR SALVAGE ROAD, PROCEED STRAIGHT INTO BLOED STREET, OFFLOAD AND LOAD, PROCEED AND TURN RIGHT INTO JERUSALEM STREET, PROCEED AND ENTER MARABASTAD MAIN TAXI RANK, OFFLOAD AND LOAD.

## RETURN USING SAME ROUTE

7.1.1.9. NELLMAPIUS TAXI RANK (Origin), MARABASTAD\JERUSELEM TAXI RANK (Destination) -GPTSHMATA1904(1000PO1001IF00052069)FROM NELLMAPIUS TOWNSHIP MAIN TAXI RANK, LOAD, PROCEED TO ALWYN STREET, TURN RIGHT INTO OLD PRETORIA STREET,TURN RIGHT INTO HANS STRYDOM, TURN RIGHT INTO N4 WEST,PROCEED TO PRETORIUS STREET, PROCEED AND TURN RIGHT INTO BOSMAN STREET,PROCEED TURN LEFT INTO BLOEDSTREET, PROCEED TURN RIGHT INTO JERUSALEM STREET, PROCEED AND ENTER JERUSALEM TAXI RANK, OFFLOAD AND LOAD.

# RETURN ROUTE:

FROM JERUSALEM TAXI RANK, LOAD, PROCEED TO BOOM STREET, PROCEED AND TURN RIGHTY INTO ANDRIES STREET, PROCEED AND TUR NLEFT INTO SCHOEMAN STREET, PROCEED TO N2 EAST, PROCEED, TURN HANS STRYDOM STREET, PROCEED AN D TURN LEFT INTO OLD PRETORIA ROAD, PROCEED AND TURN ALWYN STREET, PROCEED AND ENTER NELLMAPIUS TOWN, OFFLAOD AND LOAD ALL THE WAY.

7.1.1.1 NELLMAPIUS MAIN TAXI RANK (Origin), PRINSLOO TEMPORARY ALLOCATED TAXI RANK (Destination) -GPTSHMATA1905(1000PN1000LT00052070)FROM NELLMAPIUS MAIN TAXI RANK, LOAD, PROCEED TO ALWYN STREET, TURN RIGHT INTO OLD PRETORIA ROAD, PROCEED TO CHURCH STREET, PROCEED AND TUR NLEFT IJNTO PRINSLOO STREET, TURN RIGHT INTO PRETORIA STREET, PROCEED AND TURN RIGHT INTO VANDERWALT STREET, PROCEED TO BLOED TAXI RANK, OFFLOAD, PROCEED AND TURN RIGHT INTO BOOM STREET, PROCEED INTO PRINSLOO STREET, AND ENTER PRINSLOO STREET TEMPORARY RANK, OFFLOAD AND LOAD ALL THE WAY.

#### **RETURN ROUTE:**

FROM PRINSLOO STREET TEMPORARY TAXI RANK, LOAD, PROCEED AND TURN LEFT INTO CHURCH STREET, PROCEED TO OLD PRETORIA ROAD, PROCEED AND TURN LEFT INTO ALWYN STREET, AND ENTER NELLMAPIUS TAXI RANK, OFFLOAD AND LOAD ALL THE WAY.

7.1.1.1 NELLMAPIUS MAIN TAXI RANK (Origin), BOSMAN STATION TAXI RANK (Destination) -GPTSHMATA1906(1000PN10012J00052071)FROM NELLMAPIUS TAXI RANK, LOAD, PROCEED TO ALWYN STREET, TURN LEFT INTO LESEDI STREET, PROCEED TO OLD PRETORIA ROAD, TURN LEFT INTO SIMON VERMOTEN, PROCEED AND TURN RIGHT INTO N4, PROCEED TO PRETORIUS STREET, TURN LEFT INTO PAUL KRUGER STREET,TURN RIGHT INTO SCHIDING STREET,PROCEED TO BOSMAN STATION, OFFLOAD, RETURN BY TURNING RIGHT INTO JACOB MAREE STREET, TURN RIGHT INTO SCHOEMAN STREET, BACK INTO N4 EAST, PROCEED TURN LEFT INTO SIMON VERMOTEN, PROCEED AND TURN RIGHT INTO OLD PRETORIA ROAD, PROCEED AND ENTER NELLMAPIUS TAXI RANK, OFFLOAD AND LOAD ALL THE WAY.

7.1.1.1 NELLMAPIUS MAIN TAXI RANK (Origin), PRETORIA BLOED STREET MAIN TAXI RANK (Destination) -GPTSHMATA1907(1000PN1001OL00052072)FROM NELLMIPIUS TAXI RANK, LOAD, PROCEED INTO ALWYN STREET, TURN RIGHT INTO OLD PRETORIA ROAD, PROCEED AND TURN LEFT INTO WATERMEYER ROAD, PROCEED AND TURN RIGHT INTO N4 WEST, PROCEED TO PRETORIA STREET, PROCEED AND TURN RIGHT INTO BEATRICE STREET, PROCEEDAND TURN LEFT INTO DR SALVAGE ROAD, PROCEED TO BLOED STREET, OFFLOAD AND LOAD ALL THE WAY.

#### **RETURN ROUTE:**

FROM BLOED STREET, LOAD, TURN RIGHT INTO BOOM STREET, PROCEED AND TURN RIGHT INTO PRINSLOO STREET, PROCEED AND TURN RIGHT INOT PRINSLOO STREET, PROCEED AND TURN LEFT INTO WATERMEYER ROAD, PROCEED AND TURN RIGHT INTO PRETORIA ROAD, PROCEED AND TURN LEFT INTO ALWYN STREET, PROCEED AND ENTER NELLMAPIUS TAXI RANK, OFFLOAD AND LOAD ALL THE WAY.

7.1.1.1 NELLMAPIUS MAIN TAXI RANK (Origin), PRETORIA BLOED STREET MAIN TAXI RANK (Destination) -GPTSHMATA1907A1(1000PN10010L00052073)FROM NELLMIPIUS TAXI RANK, LOAD, PROCEED ALWYN STREET, TURN RIGHT INTO OLD PRETORIA ROAD, PROCEED TRURN RIGHT INTO SILVERTON OAKLAND ROAD, PROCEED TO STORMVOEL ROAD, PROCEED TO MICHAEL BRINK ROAD, PROCEED AND TURN LEFT INTO H.F. VERWOED DRIVE, PROCEED AND TURN RIGHT INTO DOCTOR SAVAGE ROAD, PROCEDD TO BLOED STREET RANK OFFLOAD AND LOAD ALL THE WAY.

**RETURN ROUTE:** 

FROM BLOED STREET TAXI RANK, TURN RIGHT INTO BOOM STREET, PROCEED TO DR SALVAGE ROAD, TURN LEFT INOT VOORTREKKER ROAD, PROCEED TURN RIGHT INTO FREDERIKA STREET, PROCEED AND TURN RIGHT INTO FRATES DRIVE, TURN LEFT INTO MICHAEL BRINK STREET, PROCEED TO STORMVOEL ROAD, PROCEED AND TURN RIGHT INTO SILVERTON AUCKLAND ROAD, PROCEED AND TURN RIGHT INTO PRETORIA ROAD, PROCEED AND TURN LEFT INTO ALWYN ROAD, PROCEED AND ENTER NELLMAPIUS TAXI RANK, OFFLOAD AND LOAD ALL THE WAY.

7.1.1.1 DENNEBOOM STATION MAIN TAXI RANK (Origin), BUFFERZONE/IKAGENG/PHOMOLONG/MAMELODI EXTENSION 6 TEMPORARY ALLOCATED TAXI RANK (Destination) -GPTSHMATA1908(1001MY1000GX00052074)FROM DENNEBOOM STATION MAIN TAXI RANK, LOAD, TURN RIGHT INTO TSAMAYA ROAD PROCEED INTO SERAPENG STREET, PASS MAMELODI DAY HOSPITAL PROCEED, TURN LEFT INTO MOTIMALENYORA STREET, DROP OFF AND LOAD,PROCEED AND TURN RIGHT INTO POLOMETSI STREET, DROP OFF AND LOAD,TURN RIGHT INTO MOLOKOLOKO STREET DROP OFF AND LOAD,PROCEED TURN RIGHT INTO HINTER LAND DRIVE,PROCEED AND PASS HANS STRYDOM ROAD, DROP OFF AND LOAD,PROCEED AND CHANGE INTO MOHWELERENG STREET PROCEED UP TO HANS STRYDOM ROAD DROP OFF AND LOAD.

RETURN BACK USING THE SAME ROUTES LOAD.

7.1.1.1 DENNEBOOM STATION MAIN TAXI RANK (Origin), SHELL GARAGE\PHOMOLONG\EXT 6 TEMPORARY ALLOCATED TAXI RANK (Destination) - GPTSHMATA1909(1001MY1000GX00052075)FROM DENNEBOOM STATION MAIN TAXI RANK, LOAD, TURN RIGHT INTO TSAMAYA ROAD PROCEED AND TURN RIGHT INTO HINTER LAND DRIVE PROCEED AND PASS HANS STRYDOM ROAD, DROP OFF AND LOAD,PROCEED AND CHANGE INTO MOHWELERENG STREET PROCEED UP TO HANS STRYDOM ROAD DROP OFF AND LOAD.

RETURN1:

FROM MAHWELERENG TURN LEFT INTO HANS STRYDOM ROAD, PROCEED TURN RIGHT INTO HINTER LAND DRIVE, PROCEED TURN LEFT INTO TSAMAYA ROAD PROCEED TURN LEFT INTO DENNEBOOM MAIN TAXI RANK, DROP OFF AND LOAD.

- 7.1.1.1 DENNEBOOM STATION MAIN TAXI RANK (Origin), LION BRIDGE\MOTIMALENYORA\EXT 4 TEMPORARY ALLOCATED TAXI RANK (Destination) - GPTSHMATA1910(1001MY1001MY00052076)FROM DENNEBOOM STATION MAIN TAXI RANK .TURN RIGHT INTO TSAMAYA ROAD PROCEED AND TURN RIGHT INTO PHIRI STREET PROCEED TURN LEFT INTO HINTER LAND DRIVE PROCEED AND TURN LEFT INTO BROADWAY DRIVE ,PROCEED AND JOIN PHATUDI STREET,PROCEED TURN LEFT INTO TSAMAYA ROAD ,PROCEED NAD TURN LEFT INTO THE DENNEBOOM MAIN TAXI RANK.DROP OFF AND LOAD.
- 7.1.1.1 DENNEBOOM STATION MAIN TAXI RANK (Origin), PHASE 5\RDP\LUSAKA\EXT11\EXT 5 TEMPORARY ALLOACTED TAXI RANK (Destination) GPTSHMATA1911(1001MY1205RN00052079)FROM DENNEBOOM STATION MAIN TAXI

RANK .TURN RIGHT INTO TSAMAYA ROAD PROCEED AND TURN RIGHT INTO SHILOBANE STREET DROP OFF AND LOAD,PROCEED TURN LEFT INTO HANS STRYDOM ROAD,PROCEED AND TURN RIGHT INTO HECTOR PIETERSON DRIVE DROP OFF AND LOAD.

RETURN BACK USING THE SAME ROUTES.

- 7.1.1.1 DENNEBOOM STATION MAIN TAXI RANK (Origin), MAHUBE\EXT10\EXT17 TEMPORARY ALLOCATED TAXI RANK (Destination) - GPTSHMATA1912(1001MY1000NP00052081)FROM DENNEBOOM STATION MAIN TAXI RANK .TURN RIGHT INTO TSAMAYA ROAD PROCEED AND TURN RIGHT INTO MALULEKE STREET, JOIN HANS STRYDOM,TURN LEFT IN TSAMAYA ROAD PROCEED AND TURN LEFT INTO DENNEBOOM STATION MAIN TAXI RANK.
- 7.1.1.1 DENNEBOOM STATION MAIN TAXI RANK (Origin), SANDS\MASEKO TEMPORARY ALLOCATED TAXI RANK (Destination) - GPTSHMATA1913(1001MY138EEQ00052086)FROM DENNEBOOM STATION MAIN TAXI RANK .TURN RIGHT INTO TSAMAYA ROAD PROCEED AND TURN LEFT INTO DR REBEIRO DRIVE, TURN RIGHT INTO SHABANGU STREET, AND PROCEED PASS MASEKO SHOPPING CENTRE, PROCEED AND JOIN TSOMO STREET, TURN LEFT INTO SIBANDA STREET, DROP OFF AND LOAD PROCEED TO WATERKLOOF STREET.THEN JOIN TSAMAYA ROAD, DROP OFF AND LOAD, THE PROCEED TO DENNEBOOM STATION MAIN TAXI RANK,

RETURN BACK USING THE SAME ROUTES.

7.1.1.2 DENNEBOOM STATION MAIN TAXI RANK (Origin), SANDS\KUBONE TEMPORARY ALLOCATED TAXI RANK (Destination) - GPTSHMATA1914(1001MY138AP600052094)FROM DENNEBOOM STATION MAIN TAXI RANK .TURN LEFT INTO TSAMAYA ROAD ,TURN RIGHT INTO MAKHUBELA STREET,DROP OFF AND LOAD ,JOIN KUBONE STREET,PROCEED INTO H.M PITJE STREET,TURN LEFT INTO TSOMO STREET DROP OFF AND LOAD,PROCEED TO BALEBOGENG CENTRE,DROP OFF AND LOAD.

RETURN BACK USING THE SAME ROUTES.

7.1.1.2 DENNEBOOM STATION MAIN TAXI RANK (Origin), NEW ROAD\B3 TEMPORARY ALLOCATED TAXI RANK (Destination) - GPTSHMATA1915(1001MY13743Y00052095)FROM DENNEBOOM STATION MAIN TAXI RANK LOAD, TURN LEFT INTO TSAMAYA ROAD ,TURN RIGHT INTO MAKHUBELA STREET, DROP OFF AND LOAD,TURN LEFT INTO SHABANGU STREET, DROP OFF AND LOAD, TURN RIGHT INTO SIBANDA STREET, DROP OFF AND LOAD, PROCEED AND TURN RIGHT INTO MASEHLE STREET, DROP OFF AND LOAD, TURN RIGHT INTO KUBONE STREET, DROP OFF AND LOAD,

RETURN

FROM KUBONE STREET, PROCEED INTO MAKHUBELA STREET, DROP OFF AND LOAD, PROCEED AND TURN LEFT INTO TSAMAYA ROAD, DROP OFF AND LOAD, TURN RIGHT INTO DENNEBOOM STATION MAIN TAXI RANK.DROP OFF AND LOAD.

7.1.1.2 DENNEBOOM/MAMELODI EAST TAXI RANK (Origin), WATERKLOOF VIA HYPERAMA (INFORMALTAXI RANK) (Destination) - GPTSHMATA1917(1001MY1205O400052097)FROM DENNEBOOM/MAMELODI EAST TAXI RANK LOAD, PROCEED INTO MASAKHANE ROAD, DROP OFF AND LOAD PROCEED AND JOIN WATLOO ROAD, DROP OFF AND LOAD, PROCEED AND JOIN WATER MEYER STREET, DROP OFF AND LOAD, TURN LEFT INTO GLENWOOD ROAD, DROP OFF AND LOAD PROCEED AND TURN RIGHT INTO INGERSOL ROAD DROP OFF AND LOAD, PROCEED AND JOIN LOIS AVENUE DROP OFF AND LOAD, PROCEED STRAIGHT AND TURN RIGHT INTO HYPERAMA SHOPPING CENTRE DROP OFF AND LOAD.

RETURN BACK THE SAME ROUTE TO DENNEBOOM/ MAMELODI EAST TAXI RANK DROP OFF AND LOAD.

7.1.1.2 DENNEBOOM/MAMELODI EAST TAXI RANK (Origin), WATERKLOOF VIA LYNWOOD ROAD (BROOKLYN SHOPPING CENTRE) (Destination) - GPTSHMATA1918(1001MY1205O400052098)FROM DENNEBOOM/MAMELODI EAST TAXI RANK LOAD, PROCEED INTO MASAKHANE ROAD, PROCEED AND JOIN WATLOO ROAD, PROCEED AND JOIN WATER MEYER ROAD DROP OFF AND LOAD, PROCEED AND JOIN LYNBURG STREET DROP OFF AND LOAD, PROCEED AND TURN LEFT INTO GLENWOOD ROAD DROP OFF AND LOAD, TURN RIGHT INTO LYNWOOD ROAD DROP OFF AND LOAD, PROCEED STRAIGHT AND TURN LEFT INTO DUNCAN ROAD DROP OFF AND LOAD, TURN LEFT INTO CROWN STREET DROP OFF AND LOAD, PROCEED AND TURN RIGHT INTO BROOKLYN SHOPPING CENTRE DROP OFF AND LOAD.

RETURN BACK THE SAME ROUTE, DROP OFF AND LOAD.

7.1.1.2 DENNEBOOM/MAMELODI EAST TAXI RANK (Origin), ERASMUS KLOOF TAXI RANK (Destination) -GPTSHMATA1919(1001MY10011Q00052099)FROM DENNEBOOM/MAMELODI EAST TAXI RANK LOAD, PROCEED INTO MASAKHANE ROAD, TURN LEFT INTO SIMON VER MOOTEN ROAD DROP OFF AND LOAD, PROCEED STRAIGHT AND TURN LEFT INTO LYNWOOD ROAD DROP OFF AND LOAD, TURN RIGHT INTO HANS STRYDOM ROAD DROP OFF AND LOAD, PROCEED AND TURN LEFT INTO DELFY STREET DROP OFF AND LOAD, PROCEED AND TURN RIGHT INTO RUBEN STEIN ROAD DROP OFF AND LOAD, PROCEED STRAIGHT INTO ERASMUS KLOOF TAXI RANK DROP OFF AND LOAD.

RETURN BACK THE SAME ROUTE, AND DROPPING OFF AND LOAD.

7.1.1.2 DENNEBOOM/MAMELODI EAST TAXI RANK (Origin), SILVERLAKE TEMORARY ALLOCATED TAXI RANK (Destination) - GPTSHMATA1920(1001MY1000MM00052112)FROM DENNEBOOM/MAMELODI EAST TAXI RANK LOAD, PROCEED AND JOIN MASAKHANE ROAD, PROCEED AND JOIN SIMON VER MOOTEN ROAD DROP OFF AND LOAD, PROCEED AND TURN LEFT INTO LYNWOOD ROAD DROP OFF AND LOAD, PROCEED AND PASS HANSDRIJDOM ROAD, PROCEED STRAIGHT INTO SILVERLAKE TEMPORARY ALLOCATED TAXI RANK DROP OFF AND LOAD.

RETURN

FROM SILVERLAKE TEMPORARY ALLOCATED TAXI RANK LOAD, PROCEED AND JOIN LYNWOOD ROAD, PROCEED STRAIGHT AND TURN RIGHT INTO SIMON VER MOOTEN ROAD DROP OFF AND LOAD, PROCEED AND JOIN ZASAM STREET DROP OFF AND LOAD, PROCEED AND TURN RIGHT INTO MASAKHANE ROAD, PROCEED INTO DENNEBOOM/MAMELODI EAST TAXI RANK.

7.1.1.2 DENNEBOOM/MAMELODI EAST TAXI RANK (Origin), SILVERLAKE TEMORARY ALLOCATED TAXI RANK (Destination) - GPTSHMATA1920A1(1001MY1000MM00052113)FROM DENNEBOOM/MAMELODI EAST TAXI RANK LOAD, PROCEED INTO MASAKHANE ROAD, PROCEED AND JOIN SIMON VER MOOTEN ROAD DROP OFF AND LOAD, PROCEED AND TURN LEFT INTO OLD PRETORIA ROAD DROP OFF AND LOAD, PROCEED AND TURN RIGHT INTO LIBERTAS ROAD DROP OFF AND LOAD, PROCEED AND TURN LEFT INTO STELLENBERG ROAD DROP OFF AND LOAD, PROCEED AND PASS HANSDRIJDOM ROAD, PROCEED INTO TRADE CENTRE DROP OFF AND LOAD.

RETURN BACK THE SAME ROUTE, DROP OFF AND LOAD.

7.1.1.2 DENNEBOOM/MAMELODI EAST TAXI RANK (Origin), CONSTANTIA PARK TEMPORARY ALLOCATED TAXI RANK (Destination) - GPTSHMATA1921(1001MY1205OE00052114)FROM DENNEBOOM/MAMELODI EAST TAXI RANK LOAD, PROCEED AND JOIN MASAKHANE ROAD, PROCEED AND JOIN SIMON VER MOOTEN ROAD DROP OFF AND LOAD, PROCEED AND TURN RIGHT INTO LYNWOOD ROAD DROP OFF AND LOAD, PROCEED AND TURN LEFT INTO GENERAL LOUIS BOTHA AVENUE DROP OFF AND LOAD, PROCEED STRAIGHT AND TURN LEFT INTO ATTER BURY ROAD DROP OFF AND LOAD, PROCEED TURN RIGHT INTO WINDSOR DRIVE DROP OFF AND LOAD, PROCEED AND TURN RIGHT INTO JAQUELINE STREET DROP OFF AND LOAD, PROCEED TURN LEFT INTO SERENE STREET DROP OFF AND LOAD, PROCEED AND TURN LEFT INTO SERENE STREET DROP OFF AND LOAD, PROCEED AND TURN LEFT DROP OFF AND LOAD, PROCEED AND TURN LEFT INTO DUVERNOY STREET DROP OFF AND LOAD, PROCEED STRAIGHT INTO CONSTANTIA PARK TEMPORARY ALLOCATED TAXI RANK DROP OFF AND LOAD.

RETURN BACK THE SAME ROUTE, DROP OFF AND LOAD.

7.1.1.2 DENNEBOOM/MAMELODI EAST TAXI RANK (Origin), ELARDUSPARK VIA MORELETA PARK TEMPORARY ALLOCATED TAXI RANK (Destination) - GPTSHMATA1922(1001MY1205MT00052115)FROM DENNEBOOM/MAMELODI EAST TAXI RANK LOAD, PROCEED AND JOIN MASAKHANE ROAD, PROCEED AND JOIN WATLOO ROAD, PROCEED AND JOIN WATER MEYER STREET DROP OFF AND LOAD, PROCEED AND TURN RIGHT INTO CUSSONIA STREET DROP OFF AND LOAD, PROCEED AND TURN LEFT INTO MEIRING NAUDE STREET DROP OFF AND LOAD, PROCEED AND CROSS LYNWOOD ROAD, PROCEED STRAIGHT INTO N1 SOUTH, PROCEED STRIAGHT AND TURN LEFT INTO DELMAS OFF RAMP, TURN RIGHT INTO ELARDUS PARK SHOPPING CENTRE DROP OFF AND LOAD.

RETURN BACK THE SAME ROUTE, DROP OFF AND LOAD.

7.1.1.2 DENNEBOOM/MAMELODI EAST TAXI RANK (Origin), WOODLOANDS/MORELETA EAST TEMPORARY ALLOCATED TAXI RANK (Destination) - GPTSHMATA1923(1001MY1205MW00052116)FROM DENNEBOOM/MAMELODI EAST TAXI RANK LOAD, PROCEED AND JOIN MASAKHANE ROAD, TURN LEFT INTO SIMON VER MOOTEN ROAD DROP OFF AND LOAD, PROCEED AND TURN LEFT INTO OLD PRETORIA ROAD DROP OFF AND LOAD, PROCEED TURN RIGHT INTO LIBERTAS ROAD DROP OFF AND LOAD, PROCEED TURN LEFT INTO STELLENBERG AVENUE DROP OFF AND LOAD, PROCEED AND TURN RIGHT INTO HANS STRYDOM ROAD DROP OFF AND LOAD, PROCEED AND TURN LEFT INTO OLYMPUS DRIVE DROP OFF AND LOAD, PROCEED

AND JOIN DEVILLE BOIS MARVIL DRIVE DROP OFF AND LOAD, PROCEED AND PASS WOOD LANDS BOULEVARD AND GOLF COURT DROP OFF AND LOAD, PROCEED STRAIGHT UPTO OLIVEWOOD CENTRE DROP OFF AND LOAD, PROCEED STRAIGHT UPTO ELARDUS PARK SHOPPING CENTRE DROP OFF AND LOAD.

RETURN BACK THE SAME ROUTE, DROP OFF AND LOAD.

7.1.1.3 DENNEBOOM/MAMELODI EAST TAXI RANK (Origin), ONBEKEND/WELBEKEND TEMPORARY ALLOCATED TAXI RANK (Destination) - GPTSHMATA1924(1001MY1205UD00052118)FROM DENNEBOOM/MAMELODI EAST TAXI RANK LOAD, PROCEED AND JOIN MASAKHANE ROAD, PROCEED AND JOIN SIMON VER MOOTEN ROAD DROP OFF AND LOAD, PROCEED AND TURN LEFT INTO LYWOOD ROAD DROP OFF AND LOAD, PROCEED AND TURN RIGHT INTO HANS STRYDOM ROAD DROP OFF AND LOAD, PROCEED AND TURN LEFT INTO GARSFONTEIN ROAD DROP OFF AND LOAD, PROCEED AND PASS PRETORIA EAST HOSPITAL DROP OFF AND LOAD, PASS WOODLANDS BOULEVARD, MOOIKLOOF, RIETFONTIEN, GROOTFONTEIN, TIERPOORT, PROCEED AND TURN LEFT INTO R25 TO BRONKHORSPRUIT, PROCEED AND TURN LEFT INTO M6(LYNWOOD ROAD) DROP OFF AND LOAD.

RETURN BACK THE SAME ROUTE, DROP OFF AND LOAD.

7.1.1.3 DENNEBOOM/MAMELODI EAST TAXI RANK (Origin), BROOKLYN TAXI RANK (Destination) -GPTSHMATA1925(1001MY1000L300052119)FROM DENNEBOOM/MAMELODI EAST TAXI RANK LOAD, PROCEED AND JOIN MASAKHANE ROAD, PROCEED AND JOIN SIMON VER MOOTEN ROAD DROP OFF AND LOAD, PROCEED AND TURN RIGHT INTO N4, TO PRETORIA, PROCEED AND TURN LEFT INTO GORDON ROAD DROP OFF AND LOAD, PROCEED AND JOIN DUNCAN ROAD DROP OFF AND LOAD, PROCEED UPTO BROOKLYN SHOPPING CENTRE TAXI RANK DROP OFF AND LOAD.

**RETURN ROUTE:** 

FROM BROOKLYN SHOPPING CENTRE TAXI RANK LOAD, PROCEED INTO DUNCAN STREET, PROCEED AND TURN RIGHT INTO LYNWOOD ROAD DROP OFF AND LOAD, PROCEED AND TURN LEFT INTO LYNBURN ROAD DROP OFF AND LOAD, PROCEED TURN RIGHT INTO WATER MEYER STREET DROP OFF AND LOAD, PROCEED AND JOIN WATLOO ROAD, TURN LEFT INTO ZASM ROAD, PROCEED STRAIGHT INTO DENNEBOOM/MAMELODI EAST TAXI RANK.

7.1.1.3 DENNEBOOM/MAMELODI EAST TAXI RANK (Origin), CENTURION TAXI RANK (Destination) -GPTSHMATA1926(1001MY1001KT00052120)FROM DENNEBOOM/MAMELODI EAST MAIN TAXI RANK, LOAD, PROCEED INTO MASAKHANE ROAD, PROCEED INTO WATLOO ROAD, PROCEED INTO WATERMEYER ROAD, PROCEED AND TURN RIGHT INTO N4 WEST, PROCEED ANDD TURN LEFT INTO N1 SOUTH, PROCEED AND OFFRAMP LEFT INTO JOHN VOSTER DRIVE, PROCEED AND TURN RIGHT INTO LENCHEN AVENUE, TURN LEFT INTO SOUTH STREET, TURN LEFT INTO CENTURION MAIN TAXI RANK, OFFLOAD AND LOAD.

RETURN TRIP.

FROM CENTURION MAIN TAXI RANK, LOAD, TURN RIGHT INTO SOUTH STREET, PROCEED AND TURN RIGHT INTO HEUEEL STREET, PROCEED AND TURN LEFT INTO JOHN VOSTER DRIVE, PROCEED AND TURN LEFT INTO N1 NORTH, PROCEED AND TURN LEFT INTO N4 EAST, PROCEED AND TURN LEFT INTO WATERMEYER ROAD, PROCEED AINTO WATLOO ROAD, TURN LEFT INTO ZASM STREET, PROCEED AND TURN RIGHT INTO MASAKHANE ROAD, PROCEED AND ENTER DENNEBOOM STATION MAIN TAXI RANK, OFFLOAD AND LOAD,

7.1.1.3 DENNEBOOM/MAMELODI EAST TAXI RANK (Origin), MIDRAND/ALEXANDRA/SANDTON CITY (Destination) -GPTSHMATA1927(1001MY1001KO10052121)FROM DENNEBOOM/MAMELODI EAST MAIN TAXI RANK, LOAD, PROCEED INTO MASAKHANE ROAD, PROCEED INTO WATLOO ROAD, PROCEED STRAIGHT INTO WATERMEYER ROAD, PROCEED AND TURN RIGHT INTO N4 WEST, PROCEED AND TURN LEFT N1 SOUTH, PROCEED AND PASS CENTURION, PROCEED TURN LEFT INTO OLD JOHANNESBURG ROAD, PROCEED AND TURN RIGHT INTO BRAKFONTEIN ROAD, PROCEED AND TURN LEFT INTO OLD JOHANNESBURG ROAD, PROCEED AND TURN RIGHT INTO R562 WEST, TURN LEFT INTO NOORDWYK LEYER ROAD, PLROCEED AND TURN LEFT INTO VODACOM BOULEVARD, OFFLOAD ONLY, TURN BACK INTO BOULEVARD ROAD, PROCEED AND TURN LEFT INTO NOORDWYK LEYER ROAD, PROCEED AND TURN LEFT INTO NEW ROAD AVENUE PROCEED AND TURN RIGHT INTO OLD PRETORIA MAIN ROAD, PROCEED AND TURN LEFT INTO SUID STREET, PROCEED INTO MIDRAND TAXI RANK, OFFLOAD ONLY, TURN RIGHT INTO SUID STREET, TURN LEFT INTO OLD PRETORIA MAIN ROAD, PROCEED AND TURN RIGHT INTO ALLENDALE ROAD, TURN LEFT MI SOUTH, PROCEED AND OFFRAMP LEFT INTO WOODMEAD ROAD, PROCEED AND TURN LEFT INTO WOODMEAD DRIVE, PROCEED AND TURN RIGHT INTO PRETORIA MAIN ROAD, PROCEED AND TURN LEFT INTO WATT AVENUE, PROCEED AND TURN LEFT INTO THIRD AVENUE, PROCEED INTO ALEXANDER MAIN TAXI RANK, OFFLOAD ONLY, PROCEED AND TURN RIGHT INTO THIRD AVENUE, PROCEED AND TURN LEFT INTO OLD PRETORIA MAIN ROAD, PROCEED AND TURN RIGHT INTO M85 (ARTRIGHT DRIVE), PROCEED AND TURN LEFT INTO KATHERINE AVENUE, TURN RIGHT SANDTON CITY MAIN TAXI RANK, OFFLOAD AND LOAD.

RETURN BACK USING SAME ROUTE.

7.1.1.3 DENNEBOOM/MAMELODI EAST TAXI RANK (Origin), HAMMANSKRAAL/KOPANONG MAIN TAXI RANK (Destination) - GPTSHMATA1928(1001MY1001N100052122)FROM DENNEBOOM STATION MAIN TAXI RANK, LOAD, TURN LEFT INTO TSAMAYA ROAD, PROCEED STRAIGHT INTO STORMVOEL STREET, PROCEED AND TURN RIGHT INTO N1 NORTH, PROCEED TURN LEFT AT WALLMANSTHAL OFF RAMP, TURN RIGHT INTO R101 NORTH, PROCEED AND CROSS DOUGLAS ROAD, PROCEED AND TURN LEFT INTO HAMMANSKRAAL/KOPANONG MAIN TAXI RANK.

FROM HAMMANSKRAAL KOPANONG MAIN TAXI RANK, LOAD, TURN RIGHT INTO HERMAN STREET, TURN RIGHT INTO R101, TURN LEFT TOWARDS WALLMANSTHAL ROAD, PROCEED AND TURN RIGHT INTO N1 SOUTH, PROCEED AND TURN LEFT INTO STORMVOEL/MAMELODI OFF RAMP, PROCEED AND TURN LEFT STORMVOEL ROAD, PROCEED AND TURN RIGHT INTO MASAKHANE ROAD, TURN RIGHT INTO ZASM STREET, PROCEE INTO DENNEBOOM MAIN TAXI RANK. OFFLOAD AND LOAD

7.1.1.3 DENNEBOOM STATION MAIN TAXI RANK (Origin), EKANGALA TEMPORARY ALLOCATED TAXI RANK (Destination) - GPTSHMATA1929(1001MY1201D410052123)FROM DENNEBOOM STATION LOAD, TURN RIGHT INTO TSAMAYA ROAD, PROCEED AND TURN LEFT INTO BAVIAAN ROAD,PROCEED AND RIGHT INTO CULLINAN ROAD, PROCEED AND PASS CULLINAN SHOPPING CENTRE, PROCEED AND TURN LEFT INTO BRONKORSPRUIT ROAD, PROCEED AND TURN RIGHT INTO EKANGALA TAXI RANK, OFFLOAD AND LOAD.

RETURN SAME ROUTE

7.1.1.3 DENNEBOOM/MAMELODI EAST TAXI RANK (Origin), WONDERBOOM STATION/WONDERPARK/ROSSLYN (Destination) - GPTSHMATA1931(1001MY1000N800052124)FROM DENNEBOOM/MAMELODI EAST TAXI RANK LOAD, INTO TSAMAYA ROAD PROCEED AND JOIN STORMVOEL PROCEED TURN RIGHT INTO N1 TO PIETERSBURG PROCEED TURN LEFT INTO ZAMBESI DRIVE PROCEED PASS KOLONADE, SINOVILLE PROCEED AND TURN RIGHT INTO LAVENDER ROAD, TURN LEFT INTO ONDERSTEPOORT ROAD TURN LEFT INTO M1 TO PRETORIA PROCEED UPTO WONDERBOOM STATION DROP OFF AND LOAD, TURN RIGHT INTO RACHEL DE BEER STREET PROCEED PASS THERESA PARK DROP OFF, PROCEED ON RACHEL DE BEER, PROCEED AND JOIN BRITS ROAD, CROSS OVER (R80) MABOPANE HIGHWAY TURN RIGHT INTO HEINRICH AVENUE TURN RIGHT INTO WONDERPARK SHOPPING CENTRE DROP OFF AND LOAD, FROM WONDERPARK SHOPPING CENTRE TURN LEFT INTO HEINRICH AVENUE TURN LEFT INTO BRITS ROAD PROCEED AND TURN LEFT INTO R80 MABOPANE HIGHWAY PROCEED UNTIL AT ROSSLYN OFF RAMP TURN LEFT INTO BRITS ROAD PROCEED AND JOIN ROSSLYN ROAD INTO ROSSLYN SHOPPING CENTRE DROP OFF AND LOAD,

RETURN BACK SAME ROUTE TO WONDERBOOM STATION, TURN RIGHT INTO ONDERSTEPOORT ROAD PROCEED AND TURN RIGHT INTO LAVENDER ROAD PROCEED AND TURN LEFT INTO ZAMBESI ROAD PROCEED, PASS SINOVILLE, PASS KOLONADE PROCEED AND TURN RIGHT INTO N1 SOUTH PROCEED AND TURN LEFT INTO STORNVOEL / MAMELODI OFF RAMP PROCEED AND TURN LEFT STORMVOEL ROAD TURN RIGHT INTO MASAKHANE ROAD TURN RIGHT INTO ZASM STREET, TURN RIGHT INTO DENNEBOOM STATION DROP OFF.

7.1.1.3 DENNEBOOM/MAMELODI EAST TAXI RANK (Origin), WONDERBOOM STATION/WONDERPARK/ROSSLYN (Destination) - GPTSHMATA1931A1(1001MY1000N900052125)FROM DENNEBOOM/MAMELODI EAST TAXI RANK LOAD, INTO TSAMAYA ROAD PROCEED AND JOIN STORMVOEL PROCEED TURN RIGHT INTO N1 TO PIETERSBURG PROCEED TURN LEFT INTO ZAMBESI DRIVE PROCEED PASS KOLONADE, SINOVILLE PROCEED AND TURN RIGHT INTO LAVENDER ROAD, TURN LEFT INTO ONDERSTEPOORT, PROCEED AND PASS AKASIA, PROCEED AND JOIN BRITS ROAD PROCEED AND JOIN ROSSELYN ROAD, PROCEED STRAIGHT INTO ROSSLYN TAXI RANK DROP OFF AND LOAD.

RETURN BACK THE SAME ROUTE. DROP OFF AND LOAD.

7.1.1.3 DENNEBOOM/MAMELODI EAST TAXI RANK (Origin), TEMBISA OAKMOOR TAXI RANK (Destination) -GPTSHMATA1932(1001MY1001MK10052126)FROM DENNEBOOM/MAMELODI EAST TAXI RANK LOAD, PROCEED AND JOIN MASAKHANE ROAD, PROCEED AND JOIN WATLOO ROAD, PROCEED AND JOIN WATER MEYER ROAD, TURN RIGHT INTO N4 WEST, PROCEED AND TURN LEFT INTO N1 SOUTH, PROCEED TURN LEFT INTO JAN SMUTS OFF RAMP (R21) PROCEED AND TURN LEFT INTO OLIFANTSFONTEIN OFF RAMP, TURN RIGHT OLD KEMPTON PARK ROAD DROP OFF, PROCEED STRAIGHT AND TURN LEFT INTO OLD KEMPTON PARK DROP OFF ROAD, TURN RIGHT INTO TEMBISA SOUTH ROAD DROP OFF, PROCEED AND TURN LEFT INTO BRIAN MAZIBUKO STREET DROP OFF, PROCEED STRAIGHT INTO TEMBISA OAKMOOR TAXI RANK DROP OFF AND LOAD.

RETURN BACK THE SAME ROUTE.

7.1.1.3 DENNEBOOM/MAMELODI EAST TAXI RANK (Origin), TEMBISA OAKMOOR TAXI RANK (Destination) -GPTSHMATA1932A1(1001MY1001MK10052127)FROM DENNEBOOM/MAMELODI EAST TAXI RANK LOAD, PROCEED AND JOIN MASAKHANE ROAD, PROCEED AND JOIN WATLOO ROAD, PROCEED AND JOIN WATER MEYER ROAD, TURN RIGHT INTO N4 WEST, PROCEED AND TURN LEFT INTO N1 SOUTH, PROCEED TURN LEFT INTO BOTHA AVENUE, DROP OFF AT IRENE STATION, PROCEED AND JOIN IRENE ROAD, PROCEED STRAIGHT UNTIL AT OLIFANTS FONTEIN ROAD DROP OFF, PROCEED AND PASS TEMBISA HOSPITAL DROP OFF, PROCEED AND JOIN BRIAN MAZIBUKO STREET, PROCEED STRAIGHT INTO TEMBISA OAKMOOR TAXI RANK DROP OFF AND LOAD.

RETURN BACK THE SAME ROUTE.

7.1.1.4 DENNEBOOM STATION MAIN TAXI RANK (Origin), NELLMAPIUS\EXT1,2,3,4 (Destination) -GPTSHMATA1916(1001MY1001PO00052312)FROM DENNEBOOM STATION MAIN TAXI RANK .TURN LEFT INTO MASAKHANE ROAD,JOIN SIMON VERMOOTEN ROAD,DROP OFF AND LOAD,TURN LEFT INTO PRETORIA ROAD,TURN LEFT INTO LOV DRIVE AVENUE INTO NELLMAPIUS. DROP OFF AND LOAD.

RETURN BACK THE SAME ROUTES.

- 7.1.1.4 DENNEBOOM/MAMELODI EAST TAXI RANK (Origin), Cullinan (Oak Ave & R513) (Destination) -GPTSH(MATA)1930(1001QA1000Q210120460)FROM DENNEBOOM/ MAMELODI EAST TAXI RANK LOAD, TURN RIGHT INTO TSAMAYA ROAD, PROCEED AND TURN LEFT INTO BAVIAAN ROAD, PROCEED AND RIGHT INTO CULLINAN ROAD, PROCEED STRAIGHT INTO CULLINAN SHOPPING CENTRE DROP OFF AND LOAD, AND RETURN BACK SAME ROUTE TO DENNEBOOM /MAMELODI EAST TAXI RANK.
- 7.1.1.4 DENNEBOOM STATION MAIN TAXI RANK (Origin), DENNILTON MAIN TAXI RANK\* (Destination) -GPSTH(MATA)1933 (1001MY10020G00170533)FROM DENNEBOOM/ MAMELODI EAST TAXI RANK LOAD, TURN RIGHT INTO TSAMAYA ROAD, PROCEED AND TURN LEFT INTO BAVIAAN ROAD, PROCEED STRAIGHT AND JOIN MOLOTO, PROCEED AND PASS MOLOTO VILLAGE, PROCEED AND TURN LEFT INTO KWAMHLANGA TAXI RANK, OFF LOAD AND RETURN BACK TO MOLOTO ROAD, PROCEED AND TURN RIGHT INTO DENNILTON ROAD, PROCEED AND OFFF LOAD AT MOTHETSI SHOPPING CENTER, PHILADELPHIA HOSPITAL, TURN RIGHT INTO VERINA ROAD, TURN LEFT INTO DENNILTON TAXI RANK, OFFLOAD AND LOAD.

RETURN BACK SAME ROUTE TO DENNEBOOM /MAMELODI EAST TAXI RANK.

7.1.1.4 DENNEBOOM\MAMELODI MAIN TAXI RANK (Origin), CENTURION TAXI RANK (Destination) -GPTSH(MATA)1935(1001P91001KT00170561)ALTERNATIVE: From N1 turn left into Rigel Avenue, turn right into Rigel Avenue proceed straight and turn left into Nepture street proceed and turn left into Orion street and turn right into Muskejaad street proceed turn right into Cliff street proceed into Skilpal street proceed and turn left into Elephant street proceed and turn left into Cliff street.

Proceed and off rand into Delmas Road turn right into Hans strydom proceed and join M10 Sunderland Ridge turn left into Kruger Avenue turn right into Hofmeyer turn left into Botha Avenue proceed and turn right into M19 Cantonment Road.

Proceed and join Rabie proceed and turn left into Jean Avenue proceed and turn right into Hendrick Verwoed Avenue. Proceed and turn left into Embarkment road proceed and turn right into Gordon Hood and turn left into Heuwel Avenue proceed and turn right into Mike Crawford street proceed into Centurion taxi rank. RETURN ROUTE FROM CENTURION TO MAMELODI

Nellmapius to John Voster.

From Centurion main taxi rank proceed and turn right into South street proceed and turn right into Heuwel street proceed and turn left into John Voster proceed and turn left into Nellmapius road proceed straight pass R21 proceed and turn left into Delmas Road proceed and turn right into N1 north proceed and join N4 proceed and turn left into Water Meyer proceed and join Watloo Road proceed and turn right into Tsamaya Road, proceed and turn right into Denneboom main taxi rank.

7.1.1.4 Silverton (Old Pretoria Rd) (Origin), EASTLYN PLAZA MAIN TAXI RANK (Destination) -GPTSH(MATA)1936(1000PH1001TZ00170565)From Silverton station on Moreleta street proceed straight towards west turn right into Dykor street proceed straight, turn left into Stormvoel street proceed straight turn right into Malgas road and turn left into East Lynn taxi rank. Drop off and load all the way.
B. From Silverton station on Moreleta street towards west proceed straight turn right into Cresswell street proceed turn left into koedoespoort street proceed straight into Baviaanspoort road and turn left into Malgas street and turn left into East Lynn taxi tank. Drop off and load all the way.

7.1.1.4 Silverton (Old Pretoria Rd) (Origin), Silverton (Old Pretoria Rd) (Destination) -GPTSH(MATA)1937(1000PH1000PH00170570)FROM SILVERTON RAILWAY STATION TO AROUND SILVERTON AREA

From Silverton station on Moreleta street towards west proceed straight turn left into Cresswell street proceed turn right

into Pretoria Road proceed straight turn left into Cussonia street proceed straight turn left into Onida street proceed ioin Fakkel street proceed straight turn left into Moreleta street to Silverton station load and off load. Drop off and load all the wav.

B. From Silverton station on Moreleta street toward west into Dykor street proceed straight turn left into Pretoria street proceed and turn right into Fakkel street proceed and turn left into President street proceed straight turn left into Van wyk street proceed straight turn left into Jansmyn street proceed and turn right into Fountain street proceed turn left into Moreleta street. Proceed up to Silverton station informal taxi rank, drop off and load all the way.

7.1.1.4 DENNEBOOM\MAMELODI MAIN TAXI RANK (Origin), DE LA REY (Lyttleton Manor) (Destination) -

# GPTSH(MATA)1938(1001P91372YD00170574)ALTERNATIVE

From Denneboom - Simon Ver Mooten turn left proceed - drop and load on corner Hans Strydom (M10) and R104 ( Bronkhorstpruit) proceed straight drop and load into Mooiplaas A.H. proceed into Pienaarspoort A.H. area drop and load proceed and turn right on R515 (R25) Kempton park. Proceed into Bapsfontein A.H. Road. Proceed drop & load in Donkerhoek A.H. area proceed drop/load in Boschkop A.H.

area proceed drop/load in Kanana informal settlement area.

Proceed and turn left into R25 drop/load on Rietfontein A.H. area proceed drop/load in Dorstfontein A.H. area proceed drop/load in Vaalbank A.H. area. Proceed and turn left into Dela Ray street proceed turn right into Lamhan street informal taxi rank.

Return the same route drop off and load all the way.

RETURN ROUTE

From Onbekend informal taxi rank proceed straight on R25 Bronkhorstpruit Road proceed and pass corner M6 and R25 informal taxi rank proceed on R25 north and turn left into R515 (R25) proceed and turn left into R104 proceed and turn right into Hans Strydom proceed into Mamelodi East taxi rank drop off and load all the way.

7.1.1.4 DENNEBOOM/MAMELODI EAST TAXI RANK (Origin), SOSHANGUVE (SOSHANGUVE) (Destination) -

GPTSH(MATA)1936A(1001QA1000MW00170899)From Denneboom Taxi Rank in Mamelodi via Stormvoel Road into N1 High way join to Bakwena Platinum Road- join Mabopane High Way (R80) - join Commissioner Street- proceed and turn right into Buitekant Street - proceed and turn left into Rietgat Taxi Rank and back to Mamelodi using the same route off loading only.

From Rietgat Taxi rank in Soshanguve- turn right into Buitekant Street- proceed into Commissioner Street - join Mabopane High Way (R80) join Bakwena Platinum Road join N1 High Way into Stormvoel Road turn right into Denneboom Taxi rank off loading only and return back to Soshanguve using the same route. ALTERNATIVE ROUTE

From Denneboom Taxi Rank in Mamelodi turn left into Stormvoel road, proceed with Stormvoel road, turn right into N1 Pietersburg High Way proceed and turn left into Walmanstal R163 road proceed and turn right into Hammanskraal R101 road, turn right into Rooival R101 road proceed and turn right into Soutpans M35 road, proceed and turn left into Soshanguve road and turn right into Commissioner road proceed and turn right into Buitekant Street proceed and turn left into Rietgat Taxi Rank in Soshanguve and return using the same route( back to denneboom taxi rank) in Mamelodi.

7.1.1.4 MAMELODI EAST TEMPORARY ALLOCATED TAXI RANK (Origin), ROSSLYN MAIN TAXI RANK (Destination) -GPTSH(MATA)1931A1(10024D1001Q600170903)From Mamelodi East informal Taxi Rank join Baviaan Road proceed and turn left into Zambezi/ cullinan Road proceed, drop and load at Baviaanspoort, kameeldrift, Zambezi Shopping mall, kolonade. Sinoville proceed and turn right into Lavender road, turn left into Onderstepoort, proceed and pass Akasia proceed and join Brits Road proceed and join Rosslyn road proceed and turn left into Rosslyn Shopping Centre proceed and turn left into Rosslyn Taxi Rank drop and load all the way.

# 7.1.1.4 DENNEBOOM STATION MAIN TAXI RANK (Origin), Ga-Kgapane (Duiwelskloof) (Destination) -GPTSH(MATA)1939(1001MY1208Q810278267)DENNEBOOM /MAMELODI EAST TAXI RANK. GA-KGAPANE MAIN TAXI RANK FROM DENNEBOOM/MAMELODI EAST TAXI RANK, LOAD, TURN LEFT INTO TSAMAYA ROAD. PROCEED STRAIGHT AND JOIN STORMVOEL ROAD, TURN RIGHT INTO N1 NORTH, OFFRAMP INTO TZANEEN ROAD, PROCEED AND PASS PIETERSBURG, TURN RIGHT INTO SOLOMON DALE ROAD, PROCEED AND PASS MOEKETSI RAILWAY STATION, JOIN DUIWELKLOOF ROAD, TURN LEFT INTO MODJADJI DRIVE TURN LEFT INTO GA-KGAPANE MAIN TAXI RANK. OFF-LOAD AND LOAD. RETURN BACK SAME ROUTE TO DENNEBOOM /MAMELODI EAST TAXI RANK.

1) AOGPGP0129254 2) JOB BONGANI MALAZA 8312145514083) 99 MORETELE VIEW, MAMELODI WEST, TSHWANE, 0122 MAMELODI AMALGAMATED TAXI Ω ASSOCIATION 4) not available New OL 5) 1 x 15 (Seating) 6) Gazette Number: GPGTSHW954 (31 Jan 2020)

7.1.) Proposed List of Routes

7.1.1.) Minibus taxi-type service

7.1.1.1. DENNEBOOM STATION MAIN TAXI RANK (Origin), Ga-Kgapane (Duiwelskloof) (Destination) -GPTSH(MATA)1939(1001MY1208Q810278267)DENNEBOOM /MAMELODI EAST TAXI RANK. GA-KGAPANE MAIN TAXI RANK FROM DENNEBOOM/MAMELODI EAST TAXI RANK, LOAD, TURN LEFT INTO TSAMAYA ROAD, PROCEED STRAIGHT AND JOIN STORMVOEL ROAD, TURN RIGHT INTO N1 NORTH, OFFRAMP INTO TZANEEN

ROAD, PROCEED AND PASS PIETERSBURG, TURN RIGHT INTO SOLOMON DALE ROAD, PROCEED AND PASS MOEKETSI RAILWAY STATION, JOIN DUIWELKLOOF ROAD, TURN LEFT INTO MODJADJI DRIVE, TURN LEFT INTO GA-KGAPANE MAIN TAXI RANK. OFF-LOAD AND LOAD. RETURN BACK SAME ROUTE TO DENNEBOOM /MAMELODI EAST TAXI RANK.

7.1.1.2. DENNEBOOM STATION MAIN TAXI RANK (Origin), PRETORIA BLOED STREET MAIN TAXI RANK (Destination) -GPTSHMATA1901(1001MY1001OL00052037)FROM DENNEBOOM/MAMELODI EAST TAXI RANK, LOAD, TURN LEFT INTO TSAMAYA ROAD,PROCEED TO WATLOO ROAD, TURN RIGHT INTO OLD PRETORIA ROAD, PROCEED INTO CHURCH STREET, PROCEED AND TURN LEFT INTO PRINSLOO STREET,TURN RIGHT INTO PRETORIUS STREET, TURN RIGHT INTO VANDER WALT STREET, PROCEED AND TURN RIGHT INTO BLOED STREET TAXI RANK, OFFLOAD AND LOAD. OFFLOAD AND LOAD ALL THE WAY.

#### **RETURN ROUTE:**

FROM BLOED STREET MAIN TAXI RANK, LOAD, TURN RIGHT INTO PRINSLOO STREET, PROCEED AND TURN LEFT INTO VERMELEUN STREET, PROCEED INTO CHURCH STREET, PROCEED TO OLD PRETORIA ROAD, PROCEED AND TURN LEFT INTO WATLOO ROAD, TURN INTO ZASM STREET, TURN INTO MASAKHANE ROAD, PROCEED AND ENTER DENNEBOOM/ MAMELODI EAST TAXI RANK, OFFLOAD AND LOAD ALL THE WAY.

7.1.1.3. DENNEBOOM\MAMELODI MAIN TAXI RANK (Origin), PRETORIA CBD (Destination) -GPTSHMATA1901A1(1001MY1001OL00052038)ALTERNATIVE 1. FROM DENNEBOOM STATION MAIN TAXI RANK, PROCEED AND JOIN PRETORIUS STREET, COLBAYN, PROCEED AND TURN LEFT INTO HEMILTON ROAD, TURN RIGHT IN EASLYN STREET, PROCEED TO SUNNYSIDE, JOIN SKINNER STREET, TURN RIGHT VAN DER WALT STRET, PROCEED INTO BLOED STREET, PROCEED TO BLOED STREET MAIN TAXI RANK, OFFLOAD ONLY,

RETURN ROUTE:

FROM BLOED STREET MAIN TAXI RANK, TURN RIGHT INTO BOOM STREET, TURN RIGHT INTO PRINSLOO STREET, LOAD, PROCEED AND TURN LEFT INTO SCHOEMAN STREET, PROCEED STRAIGHT INTO N4 EAST, TURN LEFT INTO WATERMEYER STREET, PROCEED STRAIGHT INTO WATLOO ROAD, PROCEED AND TURN LEFT INTO ZASM STREET, PROCEED AND TURN RIGHT INTO MASAKHANE STREET, PROCEED AND ENTER DENNEBOOM STATION MAIN TAXI RANK. OFFLOAD AND LOAD.

7.1.1.4. DENNEBOOM STATION MAIN TAXI RANK (Origin), BOSMAN STATION TAXI RANK (Destination) -GPTSHMATA1902(1001MY1001K100052041)FROM DENNEBOOM STATION MAIN TAXI RANK, LOAD, PROCEED STRAIGHT INTO MASAKHANE ROAD, PROCEED STRAIGHT INTO WATLOO ROAD, PROCEED STRAIGHT INTO WATERMEYER ROAD, PROCEED AND TURN RIGHT INTO N4 WEST, PROCEED STRAIGHT INTO PRETORIUS STREET, PROCEED AND TURN LEFT INTO GORDON ROAD, LOAD AND OFFLOAD, PROCEED AND TURN RIGHT INTO DUNCAN STREET, OFFLOAD ONLY, PROCEED AND TURN RIGHT INTO LYNWOOD ROAD, LOAD AND OFFLOAD, PROCEED AND TURN RIGHT INTO PARK STREET, OFFLOAD, PROCEED AND PASS LOFTUS STADIUM, PROCEED AND TURN LEFT INTO ANDRIES STREET OFFLOAD PROCEED AND TURN RIGHT INTO BOSMAN STATION MAIN TAXI RANK, LOAD AND OFFLOAD.

RETURN USING SAME ROUTE:

7.1.1.5. DENNEBOOM/MAMELODI EAST TAXI RANK (Origin), MARABASTAD VIA GEZINA/SOUTPAN/CHAMBELIN (Destination) - GPTSHMATA1903(1001MY1001IF00052042)(A) FROM DENNEBOOM TAXI RANK, LOAD, TURN LEFT INTO TSAMAYA ROAD, PROCEED TO STORMVEOL ROAD, PROCEED TO MICHAEL BRINK STREET, TURN LEFT INTO D.F. MALAN, TURN RIGHT INTO H.F VERWOED DRIVE, PROCEED AND TURN RIGHT INTO DR SALVAGE ROAD, PROCEED TURN LEFT INTO BLOED STREET, PROCEED TURN RIGHT INTO JERUSALEM STREET, PROCEED AND ENTER JERUSALEM TAXI RANK, OFFLOAD AND LOAD ALL THE WAY.

RETURN ROUTE:

FROM JERUSALEM TAXI RANK, LOAD, PROCEED TO BOOM STREET, PROCEED AND TURN LEFT INTO DR SALVAGE STREET, PROCEED AND TURN LEFT INTO VOORTREKKER ROAD, PROCEED TURN RIGHT INTO FREDERIKA STREET, PROCEED AND STURN RIGHT INTO FRATES STREET, PROCED AND TURN LEFT INTO MICHAEL BRIK, PROCEED TO STORMVOEL ROAD, PROCEED AND TURN RIGHT INTO MASAKHANE ROAD, PROCEED AND TURN RIGHT INTO ZASM STREET, TURN RIGHT INTO MASAKHANE STREET, PROCEED AND ENTER DENNEBOOM TAXI RANK, OFFLOAD AND LOAD ALL THE WAY.

7.1.1.6. DENNEBOOM/MAMELODI EAST TAXI RANK (Origin), MARABASTAD VIA GEZINA/SOUTPAN/CHAMBELIN (Destination) - GPTSHMATA1903A1(1001MY1001IF00052044)FROM DENNEBOOM TAXI RANK, LOAD, TURN LEFT INTO TSAMAYA ROAD, PROCEED TO STORMVOEL, PROCEED AND TURN LEFT INTO SOUTPAN ROAD, PROCEED TO BLOED STREET, OFFLOAD ONLY, TURN RIGHT INTO JERUSALEM STREET, PROCEED AND ENTER JERUSALEM TAXI RANK, OFFLOAD AND LOAD ALL THE WAY.

RETURN ROUTE: FROM JERUSALEM TAXI RANK, LOAD, TURN RIGHT INTO BOOM STREET, PROCEED TO DR SALVAGE,

PROCEED TO SOUTPAN ROAD, PROCEED AND TURN LEFT INTO SOUTPAN, PROCEED INTO MICHAEL BRINK, PROCEED TO STORMVOEL, PROCEED TO MASAKHANE ROAD, PROCEED AND TURN RIGHT INTO ZASM STREET, TURN RIGHT INTO MASAKHANE STREET, PROCEED AND ENTER DENNEBOOM TAXI RANK, OFFLOAD AND LOAD ALL THE WAY.

7.1.1.7. DENNEBOOM/MAMELODI EAST TAXI RANK (Origin), MARABASTAD VIA GEZINA/SOUTPAN/CHAMBELIN (Destination) - GPTSHMATA1903A2(1001MY1001IF00052045)FROM DENNEBOOM TAXI RANK, TURN RIGHT INTO TSAMAYA ROAD, PROCEED TO STORMVOEL ROAD,PROCEED TO MICHAEL BRINK, TURN LEFT INTO CHAMBERLIAN ROAD, PROCEED TURN RIGHT INTO SOUTPAN ROAD,PROCEED TO BLOED STREET, OFFLOAD ONLY, TURN RIGHT INTO JERUSALEM STREET, PROCEED AND ENTER JERUSALEM TAXI RANK, OFFLOAD AND LOAD ALL THE WAY.

#### RETURN ROUTE:

FROM JERUSALEM TAXI RANK, LOAD, TURN RIGHT INTO BOOM STREET, PROCEED TO DR SALVAGE, PROCEED TO SOUTPAN ROAD, PROCEED AND TURN LEFT INTO SOUTPAN, PROCEED TO STORMVOEL, PROCEED TO MASAKHANE ROAD, PROCEED AND TURN RIGHT INTO ZASM STREET, TURN RIGHT INTO MASAKHANE STREET, PROCEED AND ENTER DENNEBOOM TAXI RANK, OFFLOAD AND LOAD ALL THE WAY

7.1.1.8. DENNEBOOM/MAMELODI EAST TAXI RANK (Origin), MARABASTAD VIA GEZINA/SOUTPAN/CHAMBELIN (Destination) - GPTSHMATA1903A3(1001MY1001IF00052051)FROM MAMELODI EAST TAXI RANK, LOAD, TURN LEFT INTO TSAMAYA ROAD, TURN RIGHT INTO CROSS ROAD, PROCEED INTO LEDWABA STREET, PROCEED INTO SIBANDA STREET, TURN RIGHT INTO TSAMAYA ROAD, PASS DENNEBOOM TAXI RANK, PROCEED TO STORMVEOL ROAD, PROCEED TO MICHAEL BRINK STREET, TURN LEFT INTO D.F. MALAN, TURN RIGHT INTO H.F VERWOED DRIVE, PROCEED AND TURN RIGHT INTO DR SALVAGE ROAD, PROCEED TURN LEFT INTO BLOED STREET, PROCEED TURN RIGHT INTO JERUSALEM STREET, PROCEED AND ENTER JERUSALEM TAXI RANK, OFFLOAD AND LOAD ALL THE WAY.

#### **RETURN ROUTE:**

FROM JERUSALEM TAXI RANK, LOAD, PROCEED TO BOOM STREET, PROCEED AND TURN LEFT INTO DR SALVAGE STREET, PROCEED AND TURN LEFT INTO VOORTREKKER ROAD, PROCEED TURN RIGHT INTO FREDERIKA STREET, PROCEED AND TURN RIGHT INTO FRATES STREET, PROCEED AND TURN LEFT INTO MICHAEL BRINK, PROCEED TO STORMVOEL ROAD, PROCEED AND TURN RIGHT INTO MASAKHANE ROAD, PROCEED INTO TSAMAYA ROAD, TURN LEFT INTO SIBANDA STREET, TURN RIGHT INTO LEDWABA STREET, PROCEED INTO CROSS ROAD, PROCEED AND TURN LEFT INTO TSAMAYA ROAD, PROCEED AND ENTER MAMELODI EAST TAXI RANK, OFFLOAD AND ALL THE WAY.

7.1.1.9. DENNEBOOM/MAMELODI EAST TAXI RANK (Origin), MARABASTAD VIA GEZINA/SOUTPAN/CHAMBELIN (Destination) - GPTSHMATA1903A4(1001MY1001IF00052052)FROM MAMELODI EAST TAXI RANK, LOAD, TURN LEFT INTO TSAMAYA ROAD, TURN RIGHT INTO CROSS ROAD, PROCEED INTO LEDWABA STREET, PROCEED INTO SIBANDA STREET, TURN RIGHT INTO TSAMAYA ROAD, PASS DENNEBOOM TAXI RANK, PROCEED TO STORMVEOL ROAD, TURN LEFT INTO SOUTPAN ROAD, PROCEED TO DR SALVAGE ROAD, PROCEED STRAIGHT INTO BLOED STREET, OFFLOAD AND LOAD, PROCEED AND TURN RIGHT INTO JERUSALEM STREET, PROCEED AND ENTER MARABASTAD MAIN TAXI RANK, OFFLOAD AND LOAD.

# RETURN USING SAME ROUTE

7.1.1.1 NELLMAPIUS TAXI RANK (Origin), MARABASTAD\JERUSELEM TAXI RANK (Destination) -GPTSHMATA1904(1000PO1001IF00052069)FROM NELLMAPIUS TOWNSHIP MAIN TAXI RANK, LOAD, PROCEED TO ALWYN STREET, TURN RIGHT INTO OLD PRETORIA STREET,TURN RIGHT INTO HANS STRYDOM, TURN RIGHT INTO N4 WEST,PROCEED TO PRETORIUS STREET, PROCEED AND TURN RIGHT INTO BOSMAN STREET,PROCEED TURN LEFT INTO BLOEDSTREET, PROCEED TURN RIGHT INTO JERUSALEM STREET, PROCEED AND ENTER JERUSALEM TAXI RANK, OFFLOAD AND LOAD.

### **RETURN ROUTE:**

FROM JERUSALEM TAXI RANK, LOAD, PROCEED TO BOOM STREET, PROCEED AND TURN RIGHTY INTO ANDRIES STREET, PROCEED AND TUR NLEFT INTO SCHOEMAN STREET, PROCEED TO N2 EAST, PROCEED, TURN HANS STRYDOM STREET, PROCEED AN D TURN LEFT INTO OLD PRETORIA ROAD, PROCEED AND TURN ALWYN STREET, PROCEED AND ENTER NELLMAPIUS TOWN, OFFLAOD AND LOAD ALL THE WAY.

7.1.1.1 NELLMAPIUS MAIN TAXI RANK (Origin), PRINSLOO TEMPORARY ALLOCATED TAXI RANK (Destination) -GPTSHMATA1905(1000PN1000LT00052070)FROM NELLMAPIUS MAIN TAXI RANK, LOAD, PROCEED TO ALWYN STREET, TURN RIGHT INTO OLD PRETORIA ROAD, PROCEED TO CHURCH STREET, PROCEED AND TUR NLEFT IJNTO PRINSLOO STREET, TURN RIGHT INTO PRETORIA STREET, PROCEED AND TURN RIGHT INTO VANDERWALT STREET, PROCEED TO BLOED TAXI RANK, OFFLOAD, PROCEED AND TURN RIGHT INTO BOOM

STREET, PROCEED INTO PRINSLOO STREET, AND ENTER PRINSLOO STREET TEMPORARY RANK, OFFLOAD AND LOAD ALL THE WAY.

RETURN ROUTE:

FROM PRINSLOO STREET TEMPORARY TAXI RANK, LOAD, PROCEED AND TURN LEFT INTO CHURCH STREET, PROCEED TO OLD PRETORIA ROAD, PROCEED AND TURN LEFT INTO ALWYN STREET, AND ENTER NELLMAPIUS TAXI RANK, OFFLOAD AND LOAD ALL THE WAY.

7.1.1.1 NELLMAPIUS MAIN TAXI RANK (Origin), BOSMAN STATION TAXI RANK (Destination) -GPTSHMATA1906(1000PN10012J00052071)FROM NELLMAPIUS TAXI RANK, LOAD, PROCEED TO ALWYN STREET, TURN LEFT INTO LESEDI STREET, PROCEED TO OLD PRETORIA ROAD, TURN LEFT INTO SIMON VERMOTEN, PROCEED AND TURN RIGHT INTO N4, PROCEED TO PRETORIUS STREET, TURN LEFT INTO PAUL KRUGER STREET,TURN RIGHT INTO SCHIDING STREET,PROCEED TO BOSMAN STATION, OFFLOAD,

RETURN BY TURNING RIGHT INTO JACOB MAREE STREET, TURN RIGHT INTO SCHOEMAN STREET, BACK INTO N4 EAST, PROCEED TURN LEFT INTO SIMON VERMOTEN, PROCEED AND TURN RIGHT INTO OLD PRETORIA ROAD, PROCEED AND ENTER NELLMAPIUS TAXI RANK, OFFLOAD AND LOAD ALL THE WAY.

7.1.1.1 NELLMAPIUS MAIN TAXI RANK (Origin), PRETORIA BLOED STREET MAIN TAXI RANK (Destination) -GPTSHMATA1907(1000PN1001OL00052072)FROM NELLMIPIUS TAXI RANK, LOAD, PROCEED INTO ALWYN STREET, TURN RIGHT INTO OLD PRETORIA ROAD, PROCEED AND TURN LEFT INTO WATERMEYER ROAD, PROCEED AND TURN RIGHT INTO N4 WEST, PROCEED TO PRETORIA STREET, PROCEED AND TURN RIGHT INTO BEATRICE STREET, PROCEEDAND TURN LEFT INTO DR SALVAGE ROAD, PROCEED TO BLOED STREET, OFFLOAD AND LOAD ALL THE WAY.

#### **RETURN ROUTE:**

FROM BLOED STREET, LOAD, TURN RIGHT INTO BOOM STREET, PROCEED AND TURN RIGHT INTO PRINSLOO STREET, PROCEED AND TURN RIGHT INOT PRINSLOO STREET, PROCEED AND TURN LEFT INTO WATERMEYER ROAD, PROCEED AND TURN RIGHT INTO PRETORIA ROAD, PROCEED AND TURN LEFT INTO ALWYN STREET, PROCEED AND ENTER NELLMAPIUS TAXI RANK, OFFLOAD AND LOAD ALL THE WAY.

7.1.1.1 NELLMAPIUS MAIN TAXI RANK (Origin), PRETORIA BLOED STREET MAIN TAXI RANK (Destination) -GPTSHMATA1907A1(1000PN10010L00052073)FROM NELLMIPIUS TAXI RANK, LOAD, PROCEED ALWYN STREET, TURN RIGHT INTO OLD PRETORIA ROAD, PROCEED TRURN RIGHT INTO SILVERTON OAKLAND ROAD, PROCEED TO STORMVOEL ROAD, PROCEED TO MICHAEL BRINK ROAD, PROCEED AND TURN LEFT INTO H.F. VERWOED DRIVE, PROCEED AND TURN RIGHT INTO DOCTOR SAVAGE ROAD, PROCEDD TO BLOED STREET RANK OFFLOAD AND LOAD ALL THE WAY.

**RETURN ROUTE:** 

FROM BLOED STREET TAXI RANK, TURN RIGHT INTO BOOM STREET, PROCEED TO DR SALVAGE ROAD, TURN LEFT INOT VOORTREKKER ROAD, PROCEED TURN RIGHT INTO FREDERIKA STREET, PROCEED AND TURN RIGHT INTO FRATES DRIVE, TURN LEFT INTO MICHAEL BRINK STREET, PROCEED TO STORMVOEL ROAD, PROCEED AND TURN RIGHT INTO SILVERTON AUCKLAND ROAD, PROCEED AND TURN RIGHT INTO PRETORIA ROAD, PROCEED AND TURN LEFT INTO ALWYN ROAD, PROCEED AND ENTER NELLMAPIUS TAXI RANK, OFFLOAD AND LOAD ALL THE WAY.

7.1.1.1 DENNEBOOM STATION MAIN TAXI RANK (Origin), BUFFERZONE/IKAGENG/PHOMOLONG/MAMELODI EXTENSION 6 TEMPORARY ALLOCATED TAXI RANK (Destination) -GPTSHMATA1908(1001MY1000GX00052074)FROM DENNEBOOM STATION MAIN TAXI RANK, LOAD, TURN RIGHT INTO TSAMAYA ROAD PROCEED INTO SERAPENG STREET, PASS MAMELODI DAY HOSPITAL PROCEED ,TURN LEFT INTO MOTIMALENYORA STREET, DROP OFF AND LOAD,PROCEED AND TURN RIGHT INTO POLOMETSI STREET, DROP OFF AND LOAD,TURN RIGHT INTO MOLOKOLOKO STREET DROP OFF AND LOAD ,PROCEED TURN RIGHT INTO HINTER LAND DRIVE,PROCEED AND PASS HANS STRYDOM ROAD, DROP OFF AND LOAD,PROCEED AND CHANGE INTO MOHWELERENG STREET PROCEED UP TO HANS STRYDOM ROAD DROP OFF AND LOAD.

RETURN BACK USING THE SAME ROUTES LOAD.

7.1.1.1 DENNEBOOM STATION MAIN TAXI RANK (Origin), SHELL GARAGE\PHOMOLONG\EXT 6 TEMPORARY ALLOCATED TAXI RANK (Destination) - GPTSHMATA1909(1001MY1000GX00052075)FROM DENNEBOOM STATION MAIN TAXI RANK, LOAD, TURN RIGHT INTO TSAMAYA ROAD PROCEED AND TURN RIGHT INTO HINTER LAND DRIVE PROCEED AND PASS HANS STRYDOM ROAD, DROP OFF AND LOAD,PROCEED AND CHANGE INTO MOHWELERENG STREET PROCEED UP TO HANS STRYDOM ROAD DROP OFF AND LOAD.

RETURN1:

FROM MAHWELERENG TURN LEFT INTO HANS STRYDOM ROAD, PROCEED TURN RIGHT INTO HINTER LAND DRIVE, PROCEED TURN LEFT INTO TSAMAYA ROAD PROCEED TURN LEFT INTO DENNEBOOM MAIN TAXI RANK, DROP OFF AND LOAD.

- 7.1.1.1 DENNEBOOM STATION MAIN TAXI RANK (Origin), LION BRIDGE\MOTIMALENYORA\EXT 4 TEMPORARY ALLOCATED TAXI RANK (Destination) - GPTSHMATA1910(1001MY1001MY00052076)FROM DENNEBOOM STATION MAIN TAXI RANK .TURN RIGHT INTO TSAMAYA ROAD PROCEED AND TURN RIGHT INTO PHIRI STREET PROCEED TURN LEFT INTO HINTER LAND DRIVE PROCEED AND TURN LEFT INTO BROADWAY DRIVE ,PROCEED AND JOIN PHATUDI STREET,PROCEED TURN LEFT INTO TSAMAYA ROAD ,PROCEED NAD TURN LEFT INTO THE DENNEBOOM MAIN TAXI RANK.DROP OFF AND LOAD.
- 7.1.1.1 DENNEBOOM STATION MAIN TAXI RANK (Origin), PHASE 5\RDP\LUSAKA\EXT1\EXT 5 TEMPORARY ALLOACTED TAXI RANK (Destination) - GPTSHMATA1911(1001MY1205RN00052079)FROM DENNEBOOM STATION MAIN TAXI RANK .TURN RIGHT INTO TSAMAYA ROAD PROCEED AND TURN RIGHT INTO SHILOBANE STREET DROP OFF AND LOAD,PROCEED TURN LEFT INTO HANS STRYDOM ROAD,PROCEED AND TURN RIGHT INTO HECTOR PIETERSON DRIVE DROP OFF AND LOAD.

RETURN BACK USING THE SAME ROUTES.

- 7.1.1.1 DENNEBOOM STATION MAIN TAXI RANK (Origin), MAHUBE\EXT10\EXT17 TEMPORARY ALLOCATED TAXI RANK (Destination) - GPTSHMATA1912(1001MY1000NP00052081)FROM DENNEBOOM STATION MAIN TAXI RANK .TURN RIGHT INTO TSAMAYA ROAD PROCEED AND TURN RIGHT INTO MALULEKE STREET, JOIN HANS STRYDOM,TURN LEFT IN TSAMAYA ROAD PROCEED AND TURN LEFT INTO DENNEBOOM STATION MAIN TAXI RANK.
- 7.1.1.2 DENNEBOOM STATION MAIN TAXI RANK (Origin), SANDS\MASEKO TEMPORARY ALLOCATED TAXI RANK (Destination) - GPTSHMATA1913(1001MY138EEQ00052086)FROM DENNEBOOM STATION MAIN TAXI RANK .TURN RIGHT INTO TSAMAYA ROAD PROCEED AND TURN LEFT INTO DR REBEIRO DRIVE, TURN RIGHT INTO SHABANGU STREET, AND PROCEED PASS MASEKO SHOPPING CENTRE, PROCEED AND JOIN TSOMO STREET, TURN LEFT INTO SIBANDA STREET, DROP OFF AND LOAD PROCEED TO WATERKLOOF STREET.THEN JOIN TSAMAYA ROAD, DROP OFF AND LOAD, THE PROCEED TO DENNEBOOM STATION MAIN TAXI RANK,

RETURN BACK USING THE SAME ROUTES.

7.1.1.2 DENNEBOOM STATION MAIN TAXI RANK (Origin), SANDS\KUBONE TEMPORARY ALLOCATED TAXI RANK (Destination) - GPTSHMATA1914(1001MY138AP600052094)FROM DENNEBOOM STATION MAIN TAXI RANK .TURN LEFT INTO TSAMAYA ROAD ,TURN RIGHT INTO MAKHUBELA STREET,DROP OFF AND LOAD ,JOIN KUBONE STREET,PROCEED INTO H.M PITJE STREET,TURN LEFT INTO TSOMO STREET DROP OFF AND LOAD,PROCEED TO BALEBOGENG CENTRE,DROP OFF AND LOAD.

RETURN BACK USING THE SAME ROUTES.

7.1.1.2 DENNEBOOM STATION MAIN TAXI RANK (Origin), NEW ROAD\B3 TEMPORARY ALLOCATED TAXI RANK (Destination) - GPTSHMATA1915(1001MY13743Y00052095)FROM DENNEBOOM STATION MAIN TAXI RANK LOAD, TURN LEFT INTO TSAMAYA ROAD, TURN RIGHT INTO MAKHUBELA STREET, DROP OFF AND LOAD, TURN LEFT INTO SHABANGU STREET, DROP OFF AND LOAD, TURN RIGHT INTO SIBANDA STREET, DROP OFF AND LOAD, PROCEED AND TURN RIGHT INTO MASEHLE STREET, DROP OFF AND LOAD, TURN RIGHT INTO KUBONE STREET, DROP OFF AND LOAD,

RETURN

FROM KUBONE STREET, PROCEED INTO MAKHUBELA STREET, DROP OFF AND LOAD, PROCEED AND TURN LEFT INTO TSAMAYA ROAD, DROP OFF AND LOAD, TURN RIGHT INTO DENNEBOOM STATION MAIN TAXI RANK.DROP OFF AND LOAD.

7.1.1.2 DENNEBOOM/MAMELODI EAST TAXI RANK (Origin), WATERKLOOF VIA HYPERAMA (INFORMALTAXI RANK) (Destination) - GPTSHMATA1917(1001MY1205O400052097)FROM DENNEBOOM/MAMELODI EAST TAXI RANK LOAD, PROCEED INTO MASAKHANE ROAD, DROP OFF AND LOAD PROCEED AND JOIN WATLOO ROAD, DROP OFF AND LOAD, PROCEED AND JOIN WATER MEYER STREET, DROP OFF AND LOAD, TURN LEFT INTO GLENWOOD ROAD, DROP OFF AND LOAD PROCEED AND TURN RIGHT INTO INGERSOL ROAD DROP OFF AND LOAD, PROCEED AND JOIN LOIS AVENUE DROP OFF AND LOAD, PROCEED STRAIGHT AND TURN RIGHT INTO HYPERAMA SHOPPING CENTRE DROP OFF AND LOAD.

RETURN BACK THE SAME ROUTE TO DENNEBOOM/ MAMELODI EAST TAXI RANK DROP OFF AND LOAD.

7.1.1.2 DENNEBOOM/MAMELODI EAST TAXI RANK (Origin), WATERKLOOF VIA LYNWOOD ROAD (BROOKLYN SHOPPING CENTRE) (Destination) - GPTSHMATA1918(1001MY1205O400052098)FROM DENNEBOOM/MAMELODI EAST TAXI RANK LOAD, PROCEED INTO MASAKHANE ROAD, PROCEED AND JOIN WATLOO ROAD, PROCEED AND JOIN WATLOO ROAD, PROCEED AND JOIN WATLOO ROAD, PROCEED AND JOIN WATER MEYER ROAD DROP OFF AND LOAD, PROCEED AND JOIN LYNBURG STREET DROP OFF AND LOAD, PROCEED AND LOAD, PROCEED AND LOAD, TURN RIGHT INTO LYNWOOD ROAD DROP OFF AND LOAD, PROCEED STRAIGHT AND TURN LEFT INTO DUNCAN ROAD DROP OFF AND LOAD, TURN LEFT INTO CROWN STREET DROP OFF AND LOAD, PROCEED AND TURN RIGHT INTO BROOKLYN SHOPPING CENTRE DROP OFF AND LOAD.

RETURN BACK THE SAME ROUTE, DROP OFF AND LOAD.

7.1.1.2 DENNEBOOM/MAMELODI EAST TAXI RANK (Origin), ERASMUS KLOOF TAXI RANK (Destination) -GPTSHMATA1919(1001MY10011Q00052099)FROM DENNEBOOM/MAMELODI EAST TAXI RANK LOAD, PROCEED INTO MASAKHANE ROAD, TURN LEFT INTO SIMON VER MOOTEN ROAD DROP OFF AND LOAD, PROCEED STRAIGHT AND TURN LEFT INTO LYNWOOD ROAD DROP OFF AND LOAD, TURN RIGHT INTO HANS STRYDOM ROAD DROP OFF AND LOAD, PROCEED AND TURN LEFT INTO DELFY STREET DROP OFF AND LOAD, PROCEED AND TURN RIGHT INTO RUBEN STEIN ROAD DROP OFF AND LOAD, PROCEED STRAIGHT INTO ERASMUS KLOOF TAXI RANK DROP OFF AND LOAD.

RETURN BACK THE SAME ROUTE, AND DROPPING OFF AND LOAD.

7.1.1.2 DENNEBOOM/MAMELODI EAST TAXI RANK (Origin), SILVERLAKE TEMORARY ALLOCATED TAXI RANK (Destination) - GPTSHMATA1920(1001MY1000MM00052112)FROM DENNEBOOM/MAMELODI EAST TAXI RANK LOAD, PROCEED AND JOIN MASAKHANE ROAD, PROCEED AND JOIN SIMON VER MOOTEN ROAD DROP OFF AND LOAD, PROCEED AND TURN LEFT INTO LYNWOOD ROAD DROP OFF AND LOAD, PROCEED AND PASS HANSDRIJDOM ROAD, PROCEED STRAIGHT INTO SILVERLAKE TEMPORARY ALLOCATED TAXI RANK DROP OFF AND LOAD.

RETURN

FROM SILVERLAKE TEMPORARY ALLOCATED TAXI RANK LOAD, PROCEED AND JOIN LYNWOOD ROAD, PROCEED STRAIGHT AND TURN RIGHT INTO SIMON VER MOOTEN ROAD DROP OFF AND LOAD, PROCEED AND JOIN ZASAM STREET DROP OFF AND LOAD, PROCEED AND TURN RIGHT INTO MASAKHANE ROAD, PROCEED INTO DENNEBOOM/MAMELODI EAST TAXI RANK.

7.1.1.2 DENNEBOOM/MAMELODI EAST TAXI RANK (Origin), SILVERLAKE TEMORARY ALLOCATED TAXI RANK (Destination) - GPTSHMATA1920A1(1001MY1000MM00052113)FROM DENNEBOOM/MAMELODI EAST TAXI RANK LOAD, PROCEED INTO MASAKHANE ROAD, PROCEED AND JOIN SIMON VER MOOTEN ROAD DROP OFF AND LOAD, PROCEED AND TURN LEFT INTO OLD PRETORIA ROAD DROP OFF AND LOAD, PROCEED AND TURN RIGHT INTO LIBERTAS ROAD DROP OFF AND LOAD, PROCEED AND TURN LEFT INTO STELLENBERG ROAD DROP OFF AND LOAD, PROCEED AND PASS HANSDRIJDOM ROAD, PROCEED INTO TRADE CENTRE DROP OFF AND LOAD.

RETURN BACK THE SAME ROUTE, DROP OFF AND LOAD.

7.1.1.2 DENNEBOOM/MAMELODI EAST TAXI RANK (Origin), CONSTANTIA PARK TEMPORARY ALLOCATED TAXI RANK (Destination) - GPTSHMATA1921(1001MY1205OE00052114)FROM DENNEBOOM/MAMELODI EAST TAXI RANK LOAD, PROCEED AND JOIN MASAKHANE ROAD, PROCEED AND JOIN SIMON VER MOOTEN ROAD DROP OFF AND LOAD, PROCEED AND TURN RIGHT INTO LYNWOOD ROAD DROP OFF AND LOAD, PROCEED AND TURN LEFT INTO GENERAL LOUIS BOTHA AVENUE DROP OFF AND LOAD, PROCEED STRAIGHT AND TURN LEFT INTO ATTER BURY ROAD DROP OFF AND LOAD, PROCEED TURN RIGHT INTO WINDSOR DRIVE DROP OFF AND LOAD, PROCEED AND TURN RIGHT INTO JAQUELINE STREET DROP OFF AND LOAD, PROCEED TURN LEFT INTO SERENE STREET DROP OFF AND LOAD, PROCEED AND TURN LEFT INTO SERENE STREET DROP OFF AND LOAD, PROCEED AND TURN LEFT INTO SERENE STREET DROP OFF AND LOAD, PROCEED AND TURN LEFT INTO DUVERNOY STREET DROP OFF AND LOAD, PROCEED STRAIGHT INTO CONSTANTIA PARK TEMPORARY ALLOCATED TAXI RANK DROP OFF AND LOAD.

RETURN BACK THE SAME ROUTE, DROP OFF AND LOAD.

7.1.1.2 DENNEBOOM/MAMELODI EAST TAXI RANK (Origin), ELARDUSPARK VIA MORELETA PARK TEMPORARY ALLOCATED TAXI RANK (Destination) - GPTSHMATA1922(1001MY1205MT00052115)FROM DENNEBOOM/MAMELODI EAST TAXI RANK LOAD, PROCEED AND JOIN MASAKHANE ROAD, PROCEED AND JOIN WATLOO ROAD, PROCEED AND JOIN WATER MEYER STREET DROP OFF AND LOAD, PROCEED AND

TURN RIGHT INTO CUSSONIA STREET DROP OFF AND LOAD, PROCEED AND TURN LEFT INTO MEIRING NAUDE STREET DROP OFF AND LOAD, PROCEED AND CROSS LYNWOOD ROAD, PROCEED STRAIGHT INTO N1 SOUTH, PROCEED STRIAGHT AND TURN LEFT INTO DELMAS OFF RAMP, TURN RIGHT INTO ELARDUS PARK SHOPPING CENTRE DROP OFF AND LOAD.

RETURN BACK THE SAME ROUTE, DROP OFF AND LOAD.

7.1.1.3 DENNEBOOM/MAMELODI EAST TAXI RANK (Origin), WOODLOANDS/MORELETA EAST TEMPORARY ALLOCATED TAXI RANK (Destination) - GPTSHMATA1923(1001MY1205MW00052116)FROM DENNEBOOM/MAMELODI EAST TAXI RANK LOAD, PROCEED AND JOIN MASAKHANE ROAD, TURN LEFT INTO SIMON VER MOOTEN ROAD DROP OFF AND LOAD, PROCEED AND TURN LEFT INTO OLD PRETORIA ROAD DROP OFF AND LOAD, PROCEED AND TURN LEFT INTO OLD PRETORIA ROAD DROP OFF AND LOAD, PROCEED TURN RIGHT INTO LIBERTAS ROAD DROP OFF AND LOAD, PROCEED TURN RIGHT INTO LIBERTAS ROAD DROP OFF AND LOAD, PROCEED TURN LEFT INTO STELLENBERG AVENUE DROP OFF AND LOAD, PROCEED AND TURN RIGHT INTO HANS STRYDOM ROAD DROP OFF AND LOAD, PROCEED AND TURN LEFT INTO OLYMPUS DRIVE DROP OFF AND LOAD, PROCEED AND JOIN DEVILLE BOIS MARVIL DRIVE DROP OFF AND LOAD, PROCEED STRAIGHT UPTO OLIVEWOOD CENTRE DROP OFF AND LOAD, PROCEED STRAIGHT UPTO ELARDUS PARK SHOPPING CENTRE DROP OFF AND LOAD.

RETURN BACK THE SAME ROUTE, DROP OFF AND LOAD.

7.1.1.3 DENNEBOOM/MAMELODI EAST TAXI RANK (Origin), ONBEKEND/WELBEKEND TEMPORARY ALLOCATED TAXI RANK (Destination) - GPTSHMATA1924(1001MY1205UD00052118)FROM DENNEBOOM/MAMELODI EAST TAXI RANK LOAD, PROCEED AND JOIN MASAKHANE ROAD, PROCEED AND JOIN SIMON VER MOOTEN ROAD DROP OFF AND LOAD, PROCEED AND TURN LEFT INTO LYWOOD ROAD DROP OFF AND LOAD, PROCEED AND TURN RIGHT INTO HANS STRYDOM ROAD DROP OFF AND LOAD, PROCEED AND TURN LEFT INTO GARSFONTEIN ROAD DROP OFF AND LOAD, PROCEED AND PASS PRETORIA EAST HOSPITAL DROP OFF AND LOAD, PASS WOODLANDS BOULEVARD, MOOIKLOOF, RIETFONTIEN, GROOTFONTEIN, TIERPOORT, PROCEED AND TURN LEFT INTO R25 TO BRONKHORSPRUIT, PROCEED AND TURN LEFT INTO M6(LYNWOOD ROAD) DROP OFF AND LOAD.

RETURN BACK THE SAME ROUTE, DROP OFF AND LOAD.

7.1.1.3 DENNEBOOM/MAMELODI EAST TAXI RANK (Origin), BROOKLYN TAXI RANK (Destination) -GPTSHMATA1925(1001MY1000L300052119)FROM DENNEBOOM/MAMELODI EAST TAXI RANK LOAD, PROCEED AND JOIN MASAKHANE ROAD, PROCEED AND JOIN SIMON VER MOOTEN ROAD DROP OFF AND LOAD, PROCEED AND TURN RIGHT INTO N4, TO PRETORIA, PROCEED AND TURN LEFT INTO GORDON ROAD DROP OFF AND LOAD, PROCEED AND JOIN DUNCAN ROAD DROP OFF AND LOAD, PROCEED UPTO BROOKLYN SHOPPING CENTRE TAXI RANK DROP OFF AND LOAD.

RETURN ROUTE:

FROM BROOKLYN SHOPPING CENTRE TAXI RANK LOAD, PROCEED INTO DUNCAN STREET, PROCEED AND TURN RIGHT INTO LYNWOOD ROAD DROP OFF AND LOAD, PROCEED AND TURN LEFT INTO LYNBURN ROAD DROP OFF AND LOAD, PROCEED TURN RIGHT INTO WATER MEYER STREET DROP OFF AND LOAD, PROCEED AND JOIN WATLOO ROAD, TURN LEFT INTO ZASM ROAD, PROCEED STRAIGHT INTO DENNEBOOM/MAMELODI EAST TAXI RANK.

7.1.1.3 DENNEBOOM/MAMELODI EAST TAXI RANK (Origin), CENTURION TAXI RANK (Destination) -GPTSHMATA1926(1001MY1001KT00052120)FROM DENNEBOOM/MAMELODI EAST MAIN TAXI RANK, LOAD, PROCEED INTO MASAKHANE ROAD, PROCEED INTO WATLOO ROAD, PROCEED INTO WATERMEYER ROAD, PROCEED AND TURN RIGHT INTO N4 WEST, PROCEED ANDD TURN LEFT INTO N1 SOUTH, PROCEED AND OFFRAMP LEFT INTO JOHN VOSTER DRIVE, PROCEED AND TURN RIGHT INTO LENCHEN AVENUE, TURN LEFT INTO SOUTH STREET, TURN LEFT INTO CENTURION MAIN TAXI RANK, OFFLOAD AND LOAD.

RETURN TRIP.

FROM CENTURION MAIN TAXI RANK, LOAD, TURN RIGHT INTO SOUTH STREET, PROCEED AND TURN RIGHT INTO HEUEEL STREET, PROCEED AND TURN LEFT INTO JOHN VOSTER DRIVE, PROCEED AND TURN LEFT INTO N1 NORTH, PROCEED AND TURN LEFT INTO N4 EAST, PROCEED AND TURN LEFT INTO WATERMEYER ROAD, PROCEED AINTO WATLOO ROAD, TURN LEFT INTO ZASM STREET, PROCEED AND TURN RIGHT INTO MASAKHANE ROAD, PROCEED AND ENTER DENNEBOOM STATION MAIN TAXI RANK, OFFLOAD AND LOAD,

7.1.1.3 DENNEBOOM/MAMELODI EAST TAXI RANK (Origin), MIDRAND/ALEXANDRA/SANDTON CITY (Destination) -GPTSHMATA1927(1001MY1001KO10052121)FROM DENNEBOOM/MAMELODI EAST MAIN TAXI RANK, LOAD, PROCEED INTO MASAKHANE ROAD, PROCEED INTO WATLOO ROAD, PROCEED STRAIGHT INTO WATERMEYER ROAD, PROCEED AND TURN RIGHT INTO N4 WEST, PROCEED AND TURN LEFT N1 SOUTH,

PROCEED AND PASS CENTURION, PROCEED TURN LEFT INTO OLD JOHANNESBURG ROAD, PROCEED AND TURN RIGHT INTO BRAKFONTEIN ROAD, PROCEED AND TURN LEFT INTO OLD JOHANNESBURG ROAD, PROCEED AND TURN RIGHT INTO R562 WEST, TURN LEFT INTO NOORDWYK LEYER ROAD, PLROCEED AND TURN LEFT INTO VODACOM BOULEVARD, OFFLOAD ONLY, TURN BACK INTO BOULEVARD ROAD, PROCEED AND TURN LEFT INTO NOORDWYK LEYER ROAD, PROCEED AND TURN LEFT INTO NEW ROAD AVENUE, PROCEED AND TURN RIGHT INTO OLD PRETORIA MAIN ROAD, PROCEED AND TURN LEFT INTO SUID STREET, PROCEED INTO MIDRAND TAXI RANK, OFFLOAD ONLY, TURN RIGHT INTO SUID STREET, TURN LEFT INTO OLD PRETORIA MAIN ROAD, PROCEED AND TURN LEFT INTO WOODMEAD DRIVE, PROCEED AND TURN RIGHT INTO WOODMEAD ROAD, PROCEED AND TURN LEFT INTO WOODMEAD DRIVE, PROCEED AND TURN RIGHT INTO PRETORIA MAIN ROAD, PROCEED AND TURN LEFT INTO WATT AVENUE, PROCEED AND TURN RIGHT INTO PRETORIA MAIN ROAD, PROCEED AND TURN LEFT INTO WATT AVENUE, PROCEED AND TURN RIGHT INTO THIRD AVENUE, PROCEED AND TURN LEFT INTO OLD PRETORIA MAIN ROAD, PROCEED AND TURN LEFT INTO OLD PRETORIA MAIN ROAD, PROCEED AND TURN LEFT INTO OLD PRETORIA MAIN ROAD, PROCEED AND TURN LEFT INTO WATT AVENUE, PROCEED AND TURN RIGHT INTO THIRD AVENUE, PROCEED AND TURN LEFT INTO OLD PRETORIA MAIN ROAD, PROCEED AND TURN LEFT INTO OLD PRETORIA MAIN ROAD, PROCEED AND TURN LEFT INTO OLD PRETORIA MAIN ROAD, PROCEED AND TURN LEFT INTO OLD PRETORIA MAIN ROAD, PROCEED AND TURN LEFT INTO OLD PRETORIA MAIN ROAD, PROCEED AND TURN LEFT INTO OLD PRETORIA MAIN ROAD, PROCEED AND TURN LEFT INTO OLD PRETORIA MAIN ROAD, PROCEED AND TURN LEFT INTO OLD PRETORIA MAIN ROAD, PROCEED AND TURN LEFT INTO OLD PRETORIA MAIN ROAD, PROCEED AND TURN LEFT INTO OLD PRETORIA MAIN ROAD, PROCEED AND TURN LEFT INTO OLD PRETORIA MAIN ROAD, PROCEED AND TURN LEFT INTO OLD PRETORIA MAIN ROAD, PROCEED AND TURN LEFT INTO OLD PRETORIA

RETURN BACK USING SAME ROUTE.

7.1.1.3 DENNEBOOM/MAMELODI EAST TAXI RANK (Origin), HAMMANSKRAAL/KOPANONG MAIN TAXI RANK (Destination) - GPTSHMATA1928(1001MY1001N100052122)FROM DENNEBOOM STATION MAIN TAXI RANK, LOAD, TURN LEFT INTO TSAMAYA ROAD, PROCEED STRAIGHT INTO STORMVOEL STREET, PROCEED AND TURN RIGHT INTO N1 NORTH, PROCEED TURN LEFT AT WALLMANSTHAL OFF RAMP, TURN RIGHT INTO R101 NORTH, PROCEED AND CROSS DOUGLAS ROAD, PROCEED AND TURN LEFT INTO HAMMANSKRAAL/KOPANONG MAIN TAXI RANK.

FROM HAMMANSKRAAL KOPANONG MAIN TAXI RANK, LOAD, TURN RIGHT INTO HERMAN STREET, TURN RIGHT INTO R101, TURN LEFT TOWARDS WALLMANSTHAL ROAD, PROCEED AND TURN RIGHT INTO N1 SOUTH, PROCEED AND TURN LEFT INTO STORMVOEL/MAMELODI OFF RAMP, PROCEED AND TURN LEFT STORMVOEL ROAD, PROCEED AND TURN RIGHT INTO MASAKHANE ROAD, TURN RIGHT INTO ZASM STREET, PROCEE INTO DENNEBOOM MAIN TAXI RANK. OFFLOAD AND LOAD

7.1.1.3 DENNEBOOM STATION MAIN TAXI RANK (Origin), EKANGALA TEMPORARY ALLOCATED TAXI RANK (Destination) - GPTSHMATA1929(1001MY1201D410052123)FROM DENNEBOOM STATION LOAD, TURN RIGHT INTO TSAMAYA ROAD, PROCEED AND TURN LEFT INTO BAVIAAN ROAD,PROCEED AND RIGHT INTO CULLINAN ROAD, PROCEED AND PASS CULLINAN SHOPPING CENTRE, PROCEED AND TURN LEFT INTO BRONKORSPRUIT ROAD, PROCEED AND TURN RIGHT INTO EKANGALA TAXI RANK, OFFLOAD AND LOAD.

# RETURN SAME ROUTE

7.1.1.3 DENNEBOOM/MAMELODI EAST TAXI RANK (Origin), WONDERBOOM STATION/WONDERPARK/ROSSLYN (Destination) - GPTSHMATA1931(1001MY1000N800052124)FROM DENNEBOOM/MAMELODI EAST TAXI RANK LOAD, INTO TSAMAYA ROAD PROCEED AND JOIN STORMVOEL PROCEED TURN RIGHT INTO N1 TO PIETERSBURG PROCEED TURN LEFT INTO ZAMBESI DRIVE PROCEED PASS KOLONADE, SINOVILLE PROCEED AND TURN RIGHT INTO LAVENDER ROAD, TURN LEFT INTO ONDERSTEPOORT ROAD TURN LEFT INTO M1 TO PRETORIA PROCEED UPTO WONDERBOOM STATION DROP OFF AND LOAD, TURN RIGHT INTO RACHEL DE BEER STREET PROCEED PASS THERESA PARK DROP OFF, PROCEED ON RACHEL DE BEER, PROCEED AND JOIN BRITS ROAD, CROSS OVER (R80) MABOPANE HIGHWAY TURN RIGHT INTO HEINRICH AVENUE TURN RIGHT INTO WONDERPARK SHOPPING CENTRE DROP OFF AND LOAD, FROM WONDERPARK SHOPPING CENTRE TURN LEFT INTO HEINRICH AVENUE TURN LEFT INTO BRITS ROAD PROCEED AND TURN LEFT INTO R80 MABOPANE HIGHWAY PROCEED UNTIL AT ROSSLYN OFF RAMP TURN LEFT INTO BRITS ROAD PROCEED AND JOIN ROSSLYN ROAD INTO ROSSLYN SHOPPING CENTRE DROP OFF AND LOAD,

RETURN BACK SAME ROUTE TO WONDERBOOM STATION, TURN RIGHT INTO ONDERSTEPOORT ROAD PROCEED AND TURN RIGHT INTO LAVENDER ROAD PROCEED AND TURN LEFT INTO ZAMBESI ROAD PROCEED, PASS SINOVILLE, PASS KOLONADE PROCEED AND TURN RIGHT INTO N1 SOUTH PROCEED AND TURN LEFT INTO STORNVOEL / MAMELODI OFF RAMP PROCEED AND TURN LEFT STORMVOEL ROAD TURN RIGHT INTO MASAKHANE ROAD TURN RIGHT INTO ZASM STREET, TURN RIGHT INTO DENNEBOOM STATION DROP OFF.

7.1.1.3 DENNEBOOM/MAMELODI EAST TAXI RANK (Origin), WONDERBOOM STATION/WONDERPARK/ROSSLYN (Destination) - GPTSHMATA1931A1(1001MY1000N900052125)FROM DENNEBOOM/MAMELODI EAST TAXI RANK LOAD, INTO TSAMAYA ROAD PROCEED AND JOIN STORMVOEL PROCEED TURN RIGHT INTO N1 TO PIETERSBURG PROCEED TURN LEFT INTO ZAMBESI DRIVE PROCEED PASS KOLONADE, SINOVILLE PROCEED AND TURN RIGHT INTO LAVENDER ROAD, TURN LEFT INTO ONDERSTEPOORT, PROCEED AND PASS AKASIA, PROCEED AND JOIN BRITS ROAD PROCEED AND JOIN ROSSELYN ROAD, PROCEED STRAIGHT INTO ROSSLYN TAXI RANK DROP OFF AND LOAD. RETURN BACK THE SAME ROUTE. DROP OFF AND LOAD.

7.1.1.3 DENNEBOOM/MAMELODI EAST TAXI RANK (Origin), TEMBISA OAKMOOR TAXI RANK (Destination) -GPTSHMATA1932(1001MY1001MK10052126)FROM DENNEBOOM/MAMELODI EAST TAXI RANK LOAD, PROCEED AND JOIN MASAKHANE ROAD, PROCEED AND JOIN WATLOO ROAD, PROCEED AND JOIN WATER MEYER ROAD, TURN RIGHT INTO N4 WEST, PROCEED AND TURN LEFT INTO N1 SOUTH, PROCEED TURN LEFT INTO JAN SMUTS OFF RAMP (R21) PROCEED AND TURN LEFT INTO OLIFANTSFONTEIN OFF RAMP, TURN RIGHT OLD KEMPTON PARK ROAD DROP OFF, PROCEED STRAIGHT AND TURN LEFT INTO OLD KEMPTON PARK DROP OFF ROAD, TURN RIGHT INTO TEMBISA SOUTH ROAD DROP OFF, PROCEED AND TURN LEFT INTO BRIAN MAZIBUKO STREET DROP OFF, PROCEED STRAIGHT INTO TEMBISA OAKMOOR TAXI RANK DROP OFF AND LOAD.

RETURN BACK THE SAME ROUTE.

7.1.1.4 DENNEBOOM/MAMELODI EAST TAXI RANK (Origin), TEMBISA OAKMOOR TAXI RANK (Destination) -GPTSHMATA1932A1(1001MY1001MK10052127)FROM DENNEBOOM/MAMELODI EAST TAXI RANK LOAD, PROCEED AND JOIN MASAKHANE ROAD, PROCEED AND JOIN WATLOO ROAD, PROCEED AND JOIN WATER MEYER ROAD, TURN RIGHT INTO N4 WEST, PROCEED AND TURN LEFT INTO N1 SOUTH, PROCEED TURN LEFT INTO BOTHA AVENUE, DROP OFF AT IRENE STATION, PROCEED AND JOIN IRENE ROAD, PROCEED STRAIGHT UNTIL AT OLIFANTS FONTEIN ROAD DROP OFF, PROCEED AND PASS TEMBISA HOSPITAL DROP OFF, PROCEED AND JOIN BRIAN MAZIBUKO STREET, PROCEED STRAIGHT INTO TEMBISA OAKMOOR TAXI RANK DROP OFF AND LOAD.

RETURN BACK THE SAME ROUTE.

7.1.1.4 DENNEBOOM STATION MAIN TAXI RANK (Origin), NELLMAPIUS\EXT1,2,3,4 (Destination) -GPTSHMATA1916(1001MY1001PO00052312)FROM DENNEBOOM STATION MAIN TAXI RANK .TURN LEFT INTO MASAKHANE ROAD,JOIN SIMON VERMOOTEN ROAD,DROP OFF AND LOAD,TURN LEFT INTO PRETORIA ROAD,TURN LEFT INTO LOV DRIVE AVENUE INTO NELLMAPIUS. DROP OFF AND LOAD.

RETURN BACK THE SAME ROUTES.

- 7.1.1.4 DENNEBOOM/MAMELODI EAST TAXI RANK (Origin), Cullinan (Oak Ave & R513) (Destination) -GPTSH(MATA)1930(1001QA1000Q210120460)FROM DENNEBOOM/ MAMELODI EAST TAXI RANK LOAD, TURN RIGHT INTO TSAMAYA ROAD, PROCEED AND TURN LEFT INTO BAVIAAN ROAD, PROCEED AND RIGHT INTO CULLINAN ROAD, PROCEED STRAIGHT INTO CULLINAN SHOPPING CENTRE DROP OFF AND LOAD, AND RETURN BACK SAME ROUTE TO DENNEBOOM /MAMELODI EAST TAXI RANK.
- 7.1.1.4 DENNEBOOM STATION MAIN TAXI RANK (Origin), DENNILTON MAIN TAXI RANK\* (Destination) -GPSTH(MATA)1933 (1001MY10020G00170533)FROM DENNEBOOM/ MAMELODI EAST TAXI RANK LOAD, TURN RIGHT INTO TSAMAYA ROAD, PROCEED AND TURN LEFT INTO BAVIAAN ROAD, PROCEED STRAIGHT AND JOIN MOLOTO, PROCEED AND PASS MOLOTO VILLAGE, PROCEED AND TURN LEFT INTO KWAMHLANGA TAXI RANK, OFF LOAD AND RETURN BACK TO MOLOTO ROAD, PROCEED AND TURN RIGHT INTO DENNILTON ROAD, PROCEED AND OFFF LOAD AT MOTHETSI SHOPPING CENTER, PHILADELPHIA HOSPITAL, TURN RIGHT INTO VERINA ROAD, TURN LEFT INTO DENNILTON TAXI RANK, OFFLOAD AND LOAD.

RETURN BACK SAME ROUTE TO DENNEBOOM /MAMELODI EAST TAXI RANK.

7.1.1.4 DENNEBOOM/MAMELODI EAST TAXI RANK (Origin), SOSHANGUVE (SOSHANGUVE) (Destination) -GPTSH(MATA)1936A(1001QA1000MW00170899)From Denneboom Taxi Rank in Mamelodi via Stormvoel Road into N1 High way join to Bakwena Platinum Road- join Mabopane High Way (R80) – join Commissioner Street- proceed and turn right into Buitekant Street – proceed and turn left into Rietgat Taxi Rank and back to Mamelodi using the same route off loading only.
From Rietgat Taxi rank in Soshanguve- turn right into Buitekant Street- proceed into Commissioner Street – join Mabopane High Way (R80) join Bakwena Platinum Road join N1 High Way into Stormvoel Road turn right into Denneboom Taxi rank off loading only and return back to Soshanguve using the same route.
ALTERNATIVE ROUTE From Denneboom Taxi Rank in Mamelodi turn left into Stormvoel road, proceed with Stormvoel road, turn right into N1 Diatorehura High Way (Pathan and turn left into Walmanatal P162 road proceed and turn right into Hammangkroal P101

Pietersburg High Way proceed and turn left into Walmanstal R163 road proceed and turn right into Hammanskraal R101 road, turn right into Rooival R101 road proceed and turn right into Soutpans M35 road, proceed and turn left into Soshanguve road and turn right into Commissioner road proceed and turn right into Buitekant Street proceed and turn left into Rietgat Taxi Rank in Soshanguve and return using the same route( back to denneboom taxi rank) in Mamelodi.

7.1.1.4 MAMELODI EAST TEMPORARY ALLOCATED TAXI RANK (Origin), ROSSLYN MAIN TAXI RANK (Destination) -

GPTSH(MATA)1931A1(10024D1001Q600170903)From Mamelodi East informal Taxi Rank join Baviaan Road proceed and turn left into Zambezi/ cullinan Road proceed, drop and load at Baviaanspoort, kameeldrift, Zambezi Shopping mall, kolonade, Sinoville proceed and turn right into Lavender road, turn left into Onderstepoort, proceed and pass Akasia proceed and join Brits Road proceed and join Rosslyn road proceed and turn left into Rosslyn Shopping Centre proceed and turn left into Rosslyn Taxi Rank drop and load all the way.

# 7.1.1.4 DENNEBOOM\MAMELODI MAIN TAXI RANK (Origin), CENTURION TAXI RANK (Destination) -

GPTSH(MATA)1935(1001P91001KT00170561)ALTERNATIVE: From N1 turn left into Rigel Avenue, turn right into Rigel Avenue proceed straight and turn left into Nepture street proceed and turn left into Orion street and turn right into Muskejaad street proceed turn right into Cliff street proceed into Skilpal street proceed and turn left into Elephant street proceed and turn left into Cliff street.

Proceed and off rand into Delmas Road turn right into Hans strydom proceed and join M10 Sunderland Ridge turn left into Kruger Avenue turn right into Hofmeyer turn left into Botha Avenue proceed and turn right into M19 Cantonment Road.

Proceed and join Rabie proceed and turn left into Jean Avenue proceed and turn right into Hendrick Verwoed Avenue. Proceed and turn left into Embarkment road proceed and turn right into Gordon Hood and turn left into Heuwel Avenue proceed and turn right into Mike Crawford street proceed into Centurion taxi rank.

RETURN ROUTE FROM CENTURION TO MAMELODI

Nellmapius to John Voster.

From Centurion main taxi rank proceed and turn right into South street proceed and turn right into Heuwel street proceed and turn left into John Voster proceed and turn left into Nellmapius road proceed straight pass R21 proceed and turn left into Delmas Road proceed and turn right into N1 north proceed and join N4 proceed and turn left into Water Meyer proceed and join Watloo Road proceed and turn right into Tsamaya Road, proceed and turn right into Denneboom main taxi rank.

# 7.1.1.4 Silverton (Old Pretoria Rd) (Origin), EASTLYN PLAZA MAIN TAXI RANK (Destination) -

GPTSH(MATA)1936(1000PH1001TZ00170565)From Silverton station on Moreleta street proceed straight towards west turn right into Dykor street proceed straight, turn left into Stormvoel street proceed straight turn right into Malgas road and turn left into East Lynn taxi rank. Drop off and load all the way.

B. From Silverton station on Moreleta street towards west proceed straight turn right into Cresswell street proceed turn left into koedoespoort street proceed straight into Baviaanspoort road and turn left into Malgas street and turn left into East Lynn taxi tank. Drop off and load all the way.

# 7.1.1.4 Silverton (Old Pretoria Rd) (Origin), Silverton (Old Pretoria Rd) (Destination) -

GPTSH(MATA)1937(1000PH1000PH00170570)FROM SILVERTON RAILWAY STATION TO AROUND SILVERTON AREA

From Silverton station on Moreleta street towards west proceed straight turn left into Cresswell street proceed turn right into Pretoria Road proceed straight turn left into Cussonia street proceed straight turn left into Onida street proceed join Fakkel street proceed straight turn left into Moreleta street to Silverton station load and off load. Drop off and load all the way.

B. From Silverton station on Moreleta street toward west into Dykor street proceed straight turn left into Pretoria street proceed and turn right into Fakkel street proceed and turn left into President street proceed straight turn left into Van wyk street proceed straight turn left into Jansmyn street proceed and turn right into Fountain street proceed turn left into Moreleta street. Proceed up to Silverton station informal taxi rank, drop off and load all the way.

# 7.1.1.4 DENNEBOOM\MAMELODI MAIN TAXI RANK (Origin), DE LA REY (Lyttleton Manor) (Destination) -

GPTSH(MATA)1938(1001P91372YD00170574)ALTERNATIVE

From Denneboom – Simon Ver Mooten turn left proceed – drop and load on corner Hans Strydom (M10) and R104 ( Bronkhorstpruit) proceed straight drop and load into Mooiplaas A.H. proceed into Pienaarspoort A.H. area drop and load proceed and turn right on R515 (R25) Kempton park.

Proceed into Bapsfontein A.H. Road. Proceed drop & load in Donkerhoek A.H. area proceed drop/load in Boschkop A.H. area proceed drop/load in Kanana informal settlement area.

Proceed and turn left into R25 drop/load on Rietfontein A.H. area proceed drop/load in Dorstfontein A.H. area proceed drop/load in Vaalbank A.H. area. Proceed and turn left into Dela Ray street proceed turn right into Lamhan street informal taxi rank.

Return the same route drop off and load all the way.

RETURN ROUTE

From Onbekend informal taxi rank proceed straight on R25 Bronkhorstpruit Road proceed and pass corner M6 and R25 informal taxi rank proceed on R25 north and turn left into R515 (R25) proceed and turn left into R104 proceed and turn right into Hans Strydom proceed into Mamelodi East taxi rank drop off and load all the way.

# 1) AOGPGP0129256 2) KOKETSO KNOWLEGE MASHABA 8 8804305570084

- 4) not available New OL
- 6)
- 7.1.) Proposed List of Routes

3) 1516 SECTION I, KEKANA GARDANS, HAMMANSKRAAL, 0407 Mamelodi Local Long Distance Taxi Association
5) 1 x 15 (Seating)

- Gazette Number: GPGTSHW954 (31 Jan 2020)
- 87

- 7.1.1.) Minibus taxi-type service
- 7.1.1.1. DENNEBOOM STATION MAIN TAXI RANK (Origin), BELLE OMBRE MAIN TAXI RANK (Destination) -GPTSH(MALLDTA)2001(1001MY1001R900056743)FROM DENNEBOOM STATION MAIN TAXI RANK, LOAD, TURN LEFT INTO TSAMAYA ROAD, PROCEED INTO STORMVOEL ROAD, PROCEED TO WATLOO STATION, OFFLOAD AND LOAD, PROCEED TO EERSTERUS STATION, OFFLOAD AND LOAD, PROCEED TO EASTLY SHOPPING CENTER, OFFLOAD AND LOAD, PROCEED AND TURN LEFT INTO C.R SWART AVENUE, PROCEED TO KILNER PARK SHOPPING CENTER, OFFLOAD AND LOAD, PROCEED AND TURN RIGHT INTO SOUTPANSBERG ROAD, OFFLOAD AND LOAD, PROCEED TO QUEENSWOOD SHOPPING CENTER, OFFLOAD AND LOAD, PROCEED TO RIETEN DALE OLD AGE HOSPITAL, OFFLOAD AND LOAD, PROCEED STRAIGHT INTO DOCTOR SAVAGE ROAD, TURN RIGHT INTO BLOED STREET, PROCEED TO BLOED STREET TAXI RANK, OFFLOAD, PROCEED AND TURN RIGHT INTO JERUSALEM STREET, OFFLOAD, TURN RIGHT INTO BOOM STREET, OFFLOAD, PROCEED TO MARABASTAD/BELLE OMBRE MAIN TAXI RANK, OFFLOAD AND LOAD, RETURN BACK USING THE SAME ROUTE.
- 7.1.1.2. DENNEBOOM STATION MAIN TAXI RANK (Origin), BELLE OMBRE MAIN TAXI RANK (Destination) -GPTSH(MALLDTA)2001.A1(1001MY1001R900056746)FROM DENNEBOOM STATION MAIN TAXI RANK, LOAD, TURN LEFT INTO TSAMAYA ROAD, PROCEED INTO STORMVOEL ROAD, PROCEED TO WATLOO STATION, OFFLOAD AND LOAD, PROCEED TO EERSTERUS STATION, OFFLOAD AND LOAD, PROCEED TO EASTLY SHOPPING CENTER, OFFLOAD AND LOAD, PROCEED AND TURN LEFT INTO C.R SWART AVENUE, PROCEED INTO MICHEAL BRINK STREET, PROCEED TO VILLERIA, DROP OFF AN DLOAD, PROCEED TO GEZINA, DROP OFF AND LOAD, PROCEED AND TURN LEFT INTO HVERWOERD 9TH AVENUE, DROP OFF AND LOAD, TURN RIGHT INTO DOCTOR SAVAGE ROAD, PROCEED TO HF VERWOERD HOSPITAL, DROP OFF AND LOAD, PROCEED AND TURN RIGHT INTO BLOED STREET, PROCEED TO PRINSLOO TAXI RANK, OFFLOAD, AND TURN RIGHT INTO JERUSALEM STREET, PROCEED AND TURN RIGHT INTO BOOM STREET, OFFLOAD, PROCEED TO MARABASTAD/BELLE OMBRE MAIN TAXI RANK, OFFLOAD AND LOAD,

#### **RETURN ROUTE:**

FROM MARABASTAD/BELLE OMBRE MAIN TAXI RANK, LOAD, TURN LEFT INTO BOOM STREET, TURN LEFT INTO VOORTEKKER ROAD, PROCEED AND TURN RIGHT INTO FREDERIKA STREET, OFFLOAD AND LOAD, TURN RIGHT INTO FRATES STRET, PROCEED AND TURN LEFT INTO MICHAEL BRINK STREET, OFFLOAD AND LOAD,...CONTINUE USING SAME ROUTE AS TAKEN WHEN COMING TO BELLE OMBRE, ALL THE WAY BACK TO DENNEBOOM STATIO MAIN TAXI RANK.

7.1.1.3. DENNEBOOM STATION MAIN TAXI RANK (Origin), Pretorius & Van Der Waldt (Pretorius & Van Der Waldt) (Destination) - GPTSH(MALLDTA)2002(1001MY1000L800056748)FROM DENNEBOOM STATION MAIN TAXI RANK, LOAD, TURN LEFT INTO MASAKHANE ROAD, PROCEED STRAIGHT INTO WATLOO ROAD, TURN RIGHT INTO PRETORIA STREET, PROCEED TO SILVERTON, OFFLOAD AND LOAD, PROCEED STRAIGHT INTO CHURCH STREET, OFFLOAD AND LOAD, PROCEED AND TURN RIGHT INTO VAN DER WALT STREET, OFFLOAD AND LOAD.

#### **RETURN ROUTE:**

FROM PRETORIA VAN DER WALT STREET INFORMAL TAXI, LOAD, TURN RIGHT INTO BOOM STREET, TURN RIGHT INTO PRINSLOO STREET, PROCEED AND TURN LEFT INTO CHURCH STREET,...PROCEED USING THE SAME ROUTE BACK TO DENNEBOOM STATION MAIN TAXI RANK.

7.1.1.4. DENNEBOOM STATION MAIN TAXI RANK (Origin), MAMELODI DENNEBOOM TAXI RANK (Destination) -GPTSH(MALLDTA)2003(1001MY1001KB00056749)FROM DENNEBOOM TAXI RANK LOAD AND PROCEED AND TURN RIGHT INTO TSAMAYA, PROCEED AND TURN RIGHT INTO BUFFERZONE SECTION, OFFLOAD AND LOAD, PROCEED TO IKAGENG SECTION, OFFLOAD AND LOAD, PROCEED TO EXTENTION 6, OFFLOAD AND LOAD ALL THE WAY, PROCEED TO EXTENTION 5, OFFLOAD AND LOAD.

RETURN ROUTE, FROM EXTENTION 5 TO DENNEBOOOM, FROM EXTENTION FIVE LOAD, RETURN USING THE SAME ROUTE, LOADING AND OFFLOADNG ALL THE WAY.

7.1.1.5. DENNEBOOM STATION MAIN TAXI RANK (Origin), MAMELODI DENNEBOOM TAXI RANK (Destination) -GPTSH(MALLDTA)2004(1001MY1001KB00056750)FROM DENNEBOOM TAXI RANK , LOAD AND TURN RIGHT INTO TSAMAYA ROAD , OFFLOAD AND LOAD , PROCEED TO MAHUBE VALLEY , TURN RIGHT INTO BOKAMOSO ROAD , OFFLOAD AND LOAD , PROCEED AND TURN RIGHT INTO HECTOR PETERSON STREET , OFFLOAD AND LOAD , PROCEED AND TURN LEFT INTO TSAMAYA ROAD , OFFLOADN AND LOAD ALONG THE WAY ,AND TURN LEFT INTO DENNEBOOM TAXI RANK , OFFLOAD AND LOAD.

#### RETURN USING SAME ROUTE

7.1.1.6. DENNEBOOM STATION MAIN TAXI RANK (Origin), MAMELODI DENNEBOOM TAXI RANK (Destination) -GPTSH(MALLDTA)2005(1001MY1001KB00056751)FROM DENNEBOOM TAXI RANK TURN RIGHT INTO TSAMAYA

ROAD , PROCEED AND TURN RIGHT INTO SHILOVANE STREET , PROCEED AND TURN LEFT INTO HANS STRYDOM STREET , PROCEED AND TURN RIGHT INTO HECTOR PETERSON , PROCEED AND PASS PHASE 5 SECTION , PROCEED TO SECTION 11 ,OFFLOAD AND LOAD , PROCEED TO SECTION EXTENTION 22 , OFFLOAD AND LOAD AFTER TRAFFIC CIRCLE MAKE A U-TURN INTO HECTOR PETERSON AND RETURN USING THE SAME ROUTE.

7.1.1.7. DENNEBOOM STATION MAIN TAXI RANK (Origin), MACHIDING MAIN TAXI RANK\* (Destination) -GPTSH(MALLDTA)2006.INP(1001MY10021Q00056755)FROM DENNEBOOM STATION MAIN TAXI RANK, LOAD, TURN RIGHT INTO TSAMAYA ROAD, TURN LEFT INTO HANS STRYDOM ROAD, PROCEED STRAIGHT INTO R573, PROCEED AND TURN RIGHT INTO MOLOTO ROAD, PROCEED AND PASS KWA MHLANGA, PROCEED AND TURN RIGHT INTO DENILTON TAXI RANK, OFFLOAD ONLY, PROCEED AND TURN RIGHT INTO MOLOTO ROAD, PROCEED AND TURN LEFT INTO MACHIDING ROAD, PROCEED AND TURN RIGHT INTO MOLOTO ROAD, RIGHT INTO DENILTON TAXI RANK, OFFLOAD ONLY, PROCEED AND TURN RIGHT INTO MACHIDING MAIN TAXI RANK, OFFLOAD AND LOAD.

RETURN BACK USING SAME ROUTE:

7.1.1.8. DENNEBOOM STATION MAIN TAXI RANK (Origin), KWANDEBELE – KWA MHLANGA MAIN TAXI RANK\* (Destination) - GPTSH(MALLDTA)2007.INP(1001MY10021R00056758)FROM DENNEBOOM STATION MAIN TAXI RANK, LOAD, TURN RIGHT INTO TSAMAYA ROAD, PROCEED AND TURN LEFT INTO HANS STRYDOM ROAD, PROCEED STRAIGHT R573, PROCEED AND TURN RIGHT INTO MOLOTO ROAD, PROCEED AND TURN LEFT INTO KWA MHLANGA TAXI RANK, OFFLOAD AND LOAD.

RETURN BACK USING SAME ROUTE.

7.1.1.9. DENNEBOOM STATION MAIN TAXI RANK (Origin), FALBANK MAIN TAXI RANK\* (Destination) -GPTSH(MALLDTA)2008.INP(1001MY10021S00056759)FROM DENNEBOOM STATION MAIN TAXI RANK, LOAD, TURN RIGHT INTO TSAMAYA ROAD, PROCEED AND TURN LEFT INTO HANS STRYDOM STREET, PROCEED STRAIGHT INTO R573, PROCEED AND TURN RIGHT INTO MOLOTO ROAD, PROCEED TO MOLOTO VILLAGE, OFFLOAD, PROCEED AND TURN INTO R568, PROCEED AND TURN LEFT INTO VALBANK ROAD, PROCEED AND TURN RIGHT INTO VALBANK MAIN TAXI RANK. OFFLOAD AND LOAD.

RETURN BACK USING SAME ROUTE

7.1.1.1 DENNEBOOM STATION MAIN TAXI RANK (Origin), BRONKHORSPRUIT MAIN TAXI RANK (Destination) -GPTSH(MALLDTA)2010.INP(1001MY10020800056761)FROM DENNEBOOM STATION MAIN TAXI RANK, LOAD, TURN LEFT INTO MASAKHANE ROAD, PROCEED STRAIGHT INTO WATLOO ROAD, TURN LEFT INTO CHURCH STREET, PROCEED SILVERTON, PROCEED INTO PRETORIA STREET, LOAD, PROCEED AND TURN LEFT INTO KRUGER STREET, PROCEED AND TURN RIGHT INTO BRONKHOSPRUIT MAIN TAXI RANK, OFFLAOD AND LOAD,

RETURN USING THE SAME ROUTE.

7.1.1.1 DENNEBOOM STATION MAIN TAXI RANK (Origin), Monsterloos (Greater Groblersdal Rural) (Destination) -GPTSH(MALLDTA)2011(1001MY520B5S10170127)FROM DENNEBOOM TAXI RANK VIA TSAMAYA ROAD, TURN LEFT AT HANS STRYDJOM ROAD, PROCEED AND JOIN R573 ROAD, TURN RIGHT AT MOLOTO ROAD, PROCEED STRAIGHT PAST KWAMHLANGA, TURN RIGHT AT MOTETI ROAD PAST PHILADELPHIA HOSPITAL. TURN LEFT AT R25 ROAD, PROCEED RIGHT AT R33 ROAD AND PROCEED PAST GROBLERSOAL THROUGH JAN VAN RIEBECK STREET, TURN LEFT AT MOTETEMA ROAD, PROCEED PAST MOTETEMA, PROCEED PAST TAFELKOP, TURN RIGHT AT R759 ROAD PROCEED AND GET INTO MONSERLUS TAXI RANK, OFFLOAD AND LOAD RETURN BACK TO DENNEBOOM TAXI RANK USING THE SAME ROUTE.

- 7.1.1.1 MAMELODI DENNEBOOM TAXI RANK (Origin), Akasia (Northern Pretoria) (Destination) -GPTSH(MALLDTA)2012(1001KB1201GG00170129)MAMELODI TO WONDERPARK FROM MAMELODI EAST TAXI RANK(MAHUBE) TURN RIGHT INTO HANS STRYDJOM, TURN LEFT INTO BAVIAANSPOORT WEG, PROCEED INTO ZAMBESI DRIVE, PROCEED PASS KOLONADE SHOPPING COMPLEX OFFLOADING, PROCEED PASS SINOVILLE. OFFLOAD AND PROCEED PASS WONDERBOOM STATION, OFFLOAD AND TURN LEFT INTO GERITZ MARITZ STREET, PROCEED AND TURN LEFT INTO BRITS ROAD, PROCEED AND TURN RIGHT INTO WONDERPARK SHOPPING CENTRE. OFFLOAD AND LOAD, RETURN BACK TO MAMELODI EAST (MAHUBE) TAXI RANK USING THE SAME ROUTE.
- 7.1.1.1 MAMELODI DENNEBOOM TAXI RANK (Origin), Daveyton Square (Daveyton Square) (Destination) -GPTSH(MALLDTA) 2113(1001KB1000P610195630)From Mahube Maxcity Taxi Rank turn left into M8 proceed to Hans

Strydom (Solomon Mahlangu ) M10 road load and offload, pass Vista University load and offload proceed to Nellmaphius load and offload proceed to Trade Centre Six Fountains load and offload , proceed turn left into Graham road M6 (Onbekend), proceed pass Silverlakes offload and turn into R25 load and offload , proceed pass Wellbekend Police Station load and offload, turn left into R50 Delmas road proceed and turn right into Hollfontein road proceed into Ethwathwa proceed into Esselen street load and offload, proceed into the Circle turn left and proceed into SquareTaxi Rank load and offload using the same route back to Mamelodi Maxcity Taxi Rank.

On return:From Square Mall Taxi Rank turn right into Esselen street straight to the Circle Jan Heald street proceed straight to Kingsway road and turn right into Pretoria R51, proceed straight into M44 Bronkhorspruit road and turn left into Pamona M32, proceed straight into R24 and turn right, proceed into R21 to N1 North, proceed into N4 East ramp, proceed into Watermeyer off ramp North, proceed straight into Watloo road over Masakhane Bridge into Tsamaya turn right into Denneboom Taxi Rank load and offload, proceed into Tsamaya turn right and proceed to Mahube Maxcity Taxi Rank, turn back using the same route to Daveyton Square Taxi Rank.

From Square Mall Taxi Rank turn right into Esselen street straight to the Circle Jan Heald street proceed straight to Kingsway road and turn right straight to Springs road R51 turn right into M44 Bronkhorspruit road, turn left into M32 Pamona road, proceed into R23 and proceed into R21 to N1 North, proceed into Stormvoel offramp, proceed and turn right into Stormvoel road, proceed into baviaanspoort and turn left and proceed turn right into Eastlynn Satelite Taxi rank load and offload, proceed into Stormvoel road proceed load and offload pass Eersterust load and offload, proceed into Denlyn Satelite Taxi Rank load and offload, proceed into Tsamaya road turn right into Denneboom Taxi Rank load and offload, proceed to Mahube Maxcity Taxi Rank.

# 7.1.1.1 MAHUBE VALLEY (MAMELODI EAST) (Origin), CENTURION CBD MAIN TAXI RANK (Destination) -

GPTSH(MALLDTA)2114(1000PR1001U900195631)From Mahube Maxcity Taxi Rank turn left to Hans Strydjom Road proceed turn left into Hector Peterson Avenue proceed to Lusaka at Trafic Circle on Konyane Street offload and load and get back to Hector Peterson Road proceed into Hector Peterson Avenue proceed past Kgarara Avenue on the left proceed past Tepanyeko Avenue on the right proceed pick - up at corner at Tshukudu street next to Victory General Dealer proceed past Meetsee - A - Bophelo Primary School on the right proceed past Benjamin Seema street proceed past Maswanganye street proceed past Benjamin Seema street on the right proceed Shubane Street on the left past Napasadi Street on the right proceed past the clinic on the left past Ndwandwa Street on the right past Rev. Smith Street on the right turn left into Hans Strydjom proceed past Shilovane Street proceed past Mohwelere street / Hintercand Avenue and Vista University Campus on the right proceed past Hartherland Landfill Road on the left proceed past Nellmapuis on the right proceed past Alwyn street on the right proceed past Pretoria road (104) proceed and turn right into the N4 Pretoria highway past Gateway industrial park on the right proceed to Simon Vermooten drive off- ramp on the left past Rousseau road off - ramp on the left past Watermeyer street off -ramp on the left proceed past CSIR on the left and turn left into the (N1) Johannesburg proceed past the King highway bridge proceed past Meiring Nause (M6) off - ramp on the laft proceed past Lynnwood road off- ramp on the left past Garsfontein road bridge (M10) proceed past Rigel Avenue off-ramp on the left proceed past OR Tambo International Airport (21) proceed at (M18) Botha Avenue. From (N1) Johannesburg South proceed on (M18) Botha Avenue and turn right into Alexandra roads proceed past Jean Avenue proceed past Agri company offices on the right offload and load proceed and turn left into john Vooster Drive (M17) proceed past the engine garage on the right proceed past the highveld Spar shopping centre on the right offload and load proceed past Golf Estate on the left offload and load proceed past Golf Estate on the left offload and load past Damelin College on the right on the right and proceed past Nellmapius Raod and turn right into South downs Mall drop off and load proceed and back with John Vooster Drive (M17) to the CBD Taxi Rank, Centurion Drop Off. RETURN JOURNEY

Pick- up from the CBD Taxi Rank in Centurion turn right into Lechen Avenue and turn right into South Street past Continental Tyres and Tiger Wheel and tyre and turn right into Heuwel Street proceed and turn left into John Vooster Drive 0(M17) proceed past the Centurion gate Mall and turn left into (N1) Polokwane Highway and proceed in the same route in reverse and drop – off Lusaka at the Traffic Circle on Kenyana street.

# 7.1.1.1 MAHUBE VALLEY (MAMELODI EAST) (Origin), Akasia (Northern Pretoria) (Destination) -

GPTSH(MALLDTA)2012A1(1000PR1201GG00195633)From Mamelodi East Taxi Rank (Mahube) turn left into Tsamaya Drive proceed at Balebogeng turn right into Cross Street proceed turn left into Ledwaba street proceed turn left into Sibande street proceed turn left into Tsomo Street proceed at the Traffic Circle turn left into Shabangu Street proceed at Maseko temporary allocated Taxi Rank load and turn right into Pitje Street proceed at Traffic Circle turn left into Sekhukhune Street proceed at Traffic Circle turn left into Maphalla Street proceed at Traffic Circle load and turn left into Denneboom Drive proceed turn right at Stormvoel Road proceed turn right Jan Cotzee Street proceed at Spar Shopping Centre offload proceed at Baviaan Road turn right proceed turn left into Zambezi Drive using our original Road to Akasia and back.

7.1.1.1 DENNEBOOM/MAMELODI EAST TAXI RANK (Origin), DENNEBOOM/MAMELODI MAIN TAXI RANK (Destination) -GPTSH(MALLDTA)2115(1001QA1001P900195634)Dennboom into Tsamaya road and turn left and proceed into Stormvoel road proceed and pass Eersterus load and offload and proceed straight to East Lynn load and offload and proceed into Traffic Circle turn right into Fry Street proceed and turn left into Benswart Street proceed into Cordonia street offload and load proceed into Waverley Mall load and offload turn left into Heritzog proceed into Frates road and turn left load and offload proceed into Benswart Street turn right load and offload proceed into Voortrekker road load and offload proceed into Lavender road pass Wonderboom Junction load and offload proceed into D. F. Malan Drive proceed into Mayville mall load and offload using Van Rensberg road turn right Mansfield Ave proceed into Fred Nicholson Street load and offload proceed pass Eugen Marais Hospital load and offload proceed cross Voortrekker road load and offload turn right into Hendrick Verwoed Drive proceed and turn left into Benswart road load and offload proceed and turn left into Stormvoel road load and offload proceed pass EastLynn load and offload pass Eersterus load and offload proceed into

# Denneboom.

- 7.1.1.1 Eerste Fabrieke (Eerste Fabrieke Station) (Origin), NELLMAPIUS MAIN TAXI RANK (Destination) -GPTSH(MALLDTA)2116(1000PP1001Q900195635)EERSTE FABRIEKE TAXI RANK TO LUSAKA VIA NELLMAPUIS From Eerste Fabrieke Taxi rank proceed turn left into Alwyn Street load and offload proceed into Traffic circle load and offload turn left into Hanstrydom road load and offload proceed turn right into Hatherley road load and offload proceed into Hatherley Cemetry and surrounding sections (Areas) load and offload turn and return back to Hanstrydom turn right proceed load and offload proceed turn right into Mohwelere Street load and offload proceed turn right to Hanstrydom proceed load and offload into Mahube Valley Maxcity proceed to StoffelPark load and offload return using the same route to Eerste Fabrieke Station.
- 7.1.1.1 DENNEBOOM STATION MAIN TAXI RANK (Origin), CENTURION CBD MAIN TAXI RANK (Destination) -GPTSH(MALLDTA)2117(1001MY1001U900195637)From DenneboomTaxi rank turn left into Tsamaya Road proceed at Masakhane Bridge ¡V turn left into Watloo road proceed and join Watermeyer road, turn right into N4 highway proceed and turn left into N1 Johannesburg highway ¡V proceed until John Vorster Drive offramp ¡V proceed until Lenchen Avenue North ¡V turn right and turn left into Centurion Taxi Rank and return (Back to Denneboom) turn into South street and turn left into Hendrick Verwoed (R25)street change into John Vorster drive Witbank and proceed / turn left into Watermeyer road ¡V change into Watloo road and turn left into Zasm road into Denneboom Taxi Rank. fæ ALTENATIVE ROAD FROM DENNEBOOM TO CENTURION TAXI RANK

From Denneboom Taxi rank turn left to Tsamaya road, proceed straight to Sternvoort Road <sub>i</sub>V turn left into Petrolium road, proceed, turn right to Watloo Road, turn left into Pretoria Road proceed and turn right into Hans Strydjom road <sub>i</sub>V proceed straight and join Delmas road join Littleton road <sub>i</sub>V turn right into Centurion Taxi rank <sub>i</sub>V offload and load turn right into Botha street, again go back to Denneboom Taxi Rank in Mamelodi using the same route. *fæ* ALTENATIVE ROAD FROM CENTURION TO DENNEBOOM TAXI RANK

Turn left into Botha Ave, proceed turn right into M10, left into Sunderland Ridge, proceed to M10 Garsfontein, proceed pass R21, proceed pass M29 proceed pass M57, proceed pass M50 Delmas Road, proceed pass M33 into Lynwood Ridge, proceed pass M30 into Menlyn proceed pass Gildah Street proceed pass S. T. Barnard Road proceed pass M11 Atterbury Road proceed pass M6 Onbekend Road, proceed pass Silverlake, proceed to Circle pass over N4 Witbank Highway turn into Pretoria Road, proceed turn left into Simon Vermoeten Road ¡V proceed into Watlooo Road and turn into right into Tsamaya Road into Denneboom Taxi Rank.

- 1) AOGPGP0129258 2) MB RIKHOTSO 7104295626082<br/>63) 2156 BLOCK P, SOSHANGUVE, TSHWANE, 0152<br/>Bazaar Pretoria Local and Long Distance Taxi<br/>Association4) not availableNew OL5) 1 x 15 (Seating)<br/>Gazette Number:6)GPGTSHW954 (31 Jan 2020)
- 7.1.) Proposed List of Routes
- 7.1.1.) Minibus taxi-type service
- 7.1.1.1. MARABASTAD MAIN TAXI RANK (Origin), Marble Hall (Marblehall) (Via Point 1), Marble Hall (Marblehall) (Destination) -GPTSH(BPLALDTA)0303.INP(1001IF8201N610058112)0304 FROM MARABASTAD TAXI RANK, LOAD TURN LEFT INTO BOOM STREET, TURN LEFT INTO SOUTPAN ROAD, PROCEED AND ENTER THE CIRCLE, TURN LEFT INTO BAVIANSPOORT ROAD, PROCEED INTO MOLOTO ROAD, PROCEED INTO R573 IN MHLANGA, TURN LEFT INTO 15 BATALION ROAD, TURN RIGHT INTO VALBANK ROAD, PROCEED AND TURN LEFT INTO R573, PROCEED AND TURN LEFT INTO MARBLE HALL TAXI RANK.

RETURN USING SAME ROUTE

7.1.1.2. MARABASTAD MAIN TAXI RANK (Origin), Brits Taxi Rank (Destination) -

GPTSH(BPLALDTA)0303a.INP(1001IF6000Z810058114)0303 FROM PRETORIA MARABASTAD TAXI RANK, LOAD, TURN LEFT INTO COWIE STREET, PROCEED AND PASS BOOM STREET, TURN RIGHT INTO DF MALAN, OFFRAMP INTO VAN DER HOF ROAD, PROCEED STRAIGHT PASS SWARTSPRUIT, PROCEED AND PASS BOKENHOUTKLOOF ROAD, PROCEED AND PASS R511, PROCEED STRAIGHT INTO N4, PROCEED PASS R566, TURN RIGHT INTO CROCODILE STREET, PROCEED STRAIGHT INTO BRITS TAXI RANK. DROP OFF AND LOAD.

RETURN BACK USING THE SAME ROUTE.

ON RETURN: FROM VAN DER HOF ROAD, TURN LEFT INTO BAZAAR STREET, TURN RIGHT INTO COWIE STREET, PROCEED AND ENTER PRETORIA MARABASTAD TAXI RANK.

7.1.1.3. MARABASTAD MAIN TAXI RANK (Origin), SOSHANGUVE BLOCK T AND V (Destination) -GPTSH(BPLLDTA)0302(1001IF10021800058454)FROM PRETORIA MARABASTAD TAXI RANK, LOAD, TURN LEFT INTO COWIE STREET, PROCEED AND PASS BOOM STREET, TURN RIGHT INTO DF MALAN, PROCEED AND TURN LEFT INTO PAUL KRUGER STREET, PROCEED TO WONDERBOOM ROAD, TURN LEFT INTO R566, AT THE

ROBBOT TURN RIGHT INTO ONDERSTEPOORT RD, PROCEED AND ENTER SOSHANGUVE BLOCK MM, ENTER BLOCK P, ENTER BLOCK Y, R, X, W, S, T, V AND BLOCK KK, DROP OFF ONLY, TURN AT BLOCK T, DROP OFF AND LOAD AND RETURN BACK THE SAME ROUTE TO PRETORIA MARABASTAD TAXI RANK. PICK UP ALL THE WAY UP TO PRETORIA MARABASTAD TAXI RANK

ALTERNATIVELY: FROM DF MALAN TURN LEFT INTO MABOPANE HIGHWAY, PROCEED AND PASS BLOCK XX, PROCEED AND PASS BLOCK L, TURN RIGHT AT TOTAL GARAGE, PROCEED STRAIGHT INTO BLOCK H, G, F, BB, GG. DROP OFF, PROCEED UNTIL BLOCK JJ DROP OFF AND LOAD. RETURN BACK THE SAME ROUTE

7.1.1.4. MARABASTAD MAIN TAXI RANK (Origin), MABOPANE STATION MAIN TAXI RANK (Destination) -GPTSH(BPLLDTA)0304(1001IF1001T900058456)FROM MARABASTAD MAIN TAXI RANK, LOAD, TURN LEFT INTO MABOPANE HIGHWAY, PROCEED STRAIGHT INTO COMMISSIONER STREET, PROCEED AND TURN RIGHT INTO BUITEKANT STREET, PROCEED AND TURN LEFT INTO MABOPANE STATION, OFFLOAD AND LOAD.

RETURN BACK THE SAME ROUTE

- 7.1.1.5. MARABASTAD MAIN TAXI RANK (Origin), Brits Taxi Rank (Destination) -GPTSH(BPLALDTA)0303(1001IF6000Z810198844)FROM PRETORIA MARABASTAD TAXI RANK, LOAD, TURN LEFT INTO COWIE STREET, PROCEED AND PASS BOOM STREET, TURN RIGHT INTO DF MALAN, OFFRAMP INTO VAN DER HOF ROAD, PROCEED STRAIGHT PASS SWARTSPRUIT, PROCEED AND PASS BOKENHOUTKLOOF ROAD DROP OFF AND LOAD AND PASS R566, TURN RIGHT INTO CROCODILE STREET, PROCEED STRAIGHT INTO BRITS TAXI RANK DROP OFF AND RETURN INTO, TURN R511, TURN LEFT INTO PIENAAR STREET, PROCEED INTO HYPER TRUNK TAXI RANK DROP OFF AND LOAD. ON RETURN: FROM VAN DER HOF ROAD, TURN LEFT INTO BAZAAR STREET, TURN RIGHT INTO COWIE STREET, PROCEED AND ENTER PRETORIA MARABASTAD TAXI RANK.
- 7.1.1.6. MARABASTAD MAIN TAXI RANK (Origin), modimolle (Nylstroom) (Destination) -GPTSH(BPLALDTA)0301(1001IF520ANG10198845)FROM MARABASTAD TAXI RANK, LOAD TURN LEFT INTO BOOM STREET, TURN LEFT INTO SOUTPAN ROAD, PROCEED AND ENTER THE CIRCLE, TURN RIGHT INTO N1. PROCEED STRAIGHT AND OFF RAMP INTO MARBLE HALL ROAD R33, PROCEED STRAIGHT INTO MODIMOLLE PLAZA TAXI RANK OFFLOAD AND LOAD AND RETURN BACK THE SAME ROUTE.

ALTINATIVE:MODIMOLLE B ROUTE: FROM MARABASTAD TAXI RANK, LOAD AND TURN LEFT INTO COWIE STREET, PROCEED STRAIGHT AND TURN RIHGT INTO BLOED STREET, TURN RIGHT INTO DF MALAN, PROCEED TO WONDERBOOM ROAD AND TURN RIGHT INTO R566, PRCEED AND TURN LEFT INTO R101 AND THEN RIGHT INTO MODIMOLLE TAXI RANK OFFLOAD AND LOAD, RETURN BACK THE SAME ROUTE

- 7.1.1.7. MARABASTAD MAIN TAXI RANK (Origin), JANE FURSE MAIN TAXI RANK\* (Destination) -GPTSH(BPLALDTA)0305(1001IF1001ZA10198846)FROM PRETORIA MARABASTAD TAXI RANK LOAD, TURN LEFT INTO BOOM STREET, TURN RIGHT INTO SCHUBERT STREET, PROCEED AND TURN LEFT INTO SCHOEMAN STREET, PROCEED STRAIGHT AND JOIN N4 TO BRONKORSTPRUIT, PROCEED AND JOIN R25 PROCEED STRAIGHT AND TURN RIGHT INTO R25, AT THE FOURWAYS STOP TURN LEFT TO BRONKONSPRUIT, PROCEED STRAIGHT ON R25, PASS BRONKONSPRUIT, VERENA, DENNILTON UP TO GROBLERSDAL DROP OFF, PROCEED STRAIGHT ON R25, PROCEED AND TURN LEFT AND DROP OFF AT THE FOLLOWING TOWNS: MOTETEMA, TAFELKOP, EENSGEVONDEN, ZUIKERBOSCPLAAS, LUCKAU, VRISCHGEWAAS, GEMSOBOKSPRUIT, KLIPSPRUIT, VERFONTEIN, VLEESCHBOOM, NEBO, RIETFONTEIN, UITKYK, GLENCOWIE, OUDE STAD, MASELEROEM STAD, VERGELEGEN, PROCEED STRAIGHT AND TURN RIGHT INTO JANE FURSE TAXI RANK DROP OFF AND LOAD, RETURN BACK THE SAME ROUTE TO PRETORIA MARABASTAD TAXI RANK.
- 7.1.1.8. MARABASTAD MAIN TAXI RANK (Origin), WONDERKOP TAXI RANK (Destination) -GPTSH(BPLALDTA)0306(1001IF10024N00198849)FROM BAZAAR TAXI RANK LOADTURN LEFT INTO COWIE STREET, RIGHT INTO BLOED STREET, PROCEED AND TURN RIGHT INTO DF MALAN, PROCEED AND JOIN R511, PROCEED THROUGH HARTEBEES TO MAJAKANENG, TURN RIGHT NITO PILANES R566 THROUGH TO BAPONG, TURN LEFT INTO SEGWAILANE TO WONDERKOP TAXI RANK OFFLOAD AND LOAD, RETURN BACK THE SAME ROUTE TO BAZAAR TAXI RANK. ALTINATIVE: FROM BAZAAR TAXI RANK LOADTURN LEFT INTO COWIE STREET, RIGHT INTO BLOED STREET, PROCEED AND TURN RIGHT INTO DF MALAN, PROCEED AND JOIN R511, PROCEED THROUGH HARTEBEES ROAD TURN LEFT INTO R104, PROCEED TO DAMDORAIN OFFLOAD AND PROCEED TO MAJAKANENG, TURN RIGHT INTO PILANES R566 THROUGH TO BAPONG, TURN LEFT INTO BOP MINE OFFLOAD AND RETURN TO WONDERKOP ROAD, PROCEED AND TURN LEFT INTO SEGWAILANE OFFLOAD AND LOAD AND PROCEED TO WONDERKOP TAXI RANK OFFLOD AND LOAD AND RETURN BACK THE SAME ROUTE.
- 7.1.1.9. BELLE OMBRE MAIN TAXI RANK (Origin), Northam (Thabazimbi Rural) (Destination) -GPTSH(BPLADTA)0307(1001R91201J810278341)FROM PRETORIA BELLE-OMBRE TAXI RANK, LOAD TURN LEFT

INTO COWIE STREET, PROCEED AND PASS BOOM STREET, TURN RIGHT INTO BLOED STREET, TURN RIGHT INTO DF MALAN ROAD, OFF RAMP INTO VAN DER HOF ROAD, PROCEED STRAIGHT PASS SWARTSPRUIT, PROCEED INTO BOKENHOUTKLOOF ROAD DROP OFF AND LOAD, PROCEED AND PASS R55, TURN RIGHT INTO CROCODILE STREET, PROCEED STRAIGHT INTO BRITS TAXI RANK, DROP OFF AND LOAD. RETURN TO R511 PROCEED AND PASS WOLWELKRANS ROAD, PASS BETHABIE ROAD, PROCEED TO KLIPOP OFF LOAD AND LOAD, PROCEED IN R511 TO SANDDRIFT OFF AND LOAD, PROCEED PASS KAMEEL DRIFT ROAD, KLIP PLAAT ROAD, PASS R530, PASS LEEUPORT ROAD, TURN LEFT INTO R510 PROCEED PASS PYLKOP ROAD PASS BESTERKRAAL ROAD, PASS KOEDOESKOPP ROAD TURN LEFT INTO BOTHA STREET PROCEED AND TURN LEFT INTO NORTHAM TAXI RANK, DROP OFF AND LOAD. RETURN THE SAME ROUTE TO BELLE-OMBRE TAXI RANK IN PRETORIA.

7.1.1.1 BELLE OMBRE MAIN TAXI RANK (Origin), Northam (Thabazimbi Rural) (Destination) -GPTSH(BPLALDTA)0307A(1001R91201J810278344)FROM BELLE-OMBRE TAXI RANK IN PRETORIA, PROCEED INTO N4, PROCEED TO R511 THROUGH HARTEBEESPOORT TO MAJAKANENG, TURN RIGHT INTO PILANESBERG R566 ROAD THROUGH BAPONG, DROP OFF AND LOAD, PROCEED ON R566 PASS SEGWAILANE PASS WONDERKOP, PASS MOLOKWANE VILLAGE, BARSEBE, RANKELENYANE, MODIKWEW, LESUNG AT TSITSING TURN AT TSITSING TURN RIGHT INTO R510, PROCEED PASSING FONTEIN, MOGWASE, GA-RAMOKOKA, PROCEED AND TURN RIGHT INTO NORTHAM TAXI RANK TO DROP OFF AND LOAD. RETURN THE SAME ROUTE TO BELLE-OMBRE TAXI RANK IN PRETORIA.

7.1.1.1 MARABASTAD MAIN TAXI RANK (Origin), Marblehall (Destination) -GPTSH(BPLALDTA)0303.A(1001IF1100CX10318831)FROM MARABASTAD TAXI RANK, LOAD TURN LEFT INTO BOOM STREET, TURN LEFT INTO SOUTPAN ROAD, PROCEED AND ENTER THE CIRCLE, TURN LEFT INTO BAVIANSPOORT ROAD, PROCEED INTO MOLOTO ROAD, PROCEED INTO R573 IN MHLANGA, TURN LEFT INTO 115 BATALION ROAD, TURN RIGHT INTO R573, PROCEED STRAIGHT AND TURN LEFT INTO MARBLE HALL TAXI RANK. RETURN BACK THE SAME ROUTE. ALTERNATIVE: FROM MARABASTAD TAXI RANK, LOAD TURN LEFT INTO BOOM STREET, TURN LEFT INTO SOUTPAN ROAD, PROCEED AND ENTER THE CIRCLE, TURN LEFT INTO BAVIANSPOORT ROAD, PROCEED INTO MOLOTO ROAD, PROCEED INTO R573 IN MHLANGA, PROCEED ON R573 TURN LEFT INTO MARBLE HALL TAXI RANK AND BACK THE SAME ROUTE.

1) AOGPGP0129258 2) MB RIKHOTSO 7104295626082

New OL

4) not available

6)

- 7.1.) Proposed List of Routes
- 7.1.1.) Minibus taxi-type service
- 7.1.1.1. MARABASTAD MAIN TAXI RANK (Origin), Marblehall (Destination) -

GPTSH(BPLALDTA)0303.A(1001IF1100CX10318831)FROM MARABASTAD TAXI RANK, LOAD TURN LEFT INTO BOOM STREET, TURN LEFT INTO SOUTPAN ROAD, PROCEED AND ENTER THE CIRCLE, TURN LEFT INTO BAVIANSPOORT ROAD, PROCEED INTO MOLOTO ROAD, PROCEED INTO R573 IN MHLANGA, TURN LEFT INTO 115 BATALION ROAD, TURN RIGHT INTO R573, PROCEED STRAIGHT AND TURN LEFT INTO MARBLE HALL TAXI RANK. RETURN BACK THE SAME ROUTE.

Association 5) 1 x 15 (Seating)

3) 2156 BLOCK P, SOSHANGUVE, TSHWANE, 0152 Bazaar Pretoria Local and Long Distance Taxi

Gazette Number: GPGTSHW954 (31 Jan 2020)

ALTERNATIVE: FROM MARABASTAD TAXI RANK, LOAD TURN LEFT INTO BOOM STREET, TURN LEFT INTO SOUTPAN ROAD, PROCEED AND ENTER THE CIRCLE, TURN LEFT INTO BAVIANSPOORT ROAD, PROCEED INTO MOLOTO ROAD, PROCEED INTO R573 IN MHLANGA, PROCEED ON R573 TURN LEFT INTO MARBLE HALL TAXI RANK AND BACK THE SAME ROUTE.

7.1.1.2. BELLE OMBRE MAIN TAXI RANK (Origin), Northam (Thabazimbi Rural) (Destination) -

GPTSH(BPLADTA)0307(1001R91201J810278341)FROM PRETORIA BELLE-OMBRE TAXI RANK, LOAD TURN LEFT INTO COWIE STREET, PROCEED AND PASS BOOM STREET, TURN RIGHT INTO BLOED STREET, TURN RIGHT INTO DF MALAN ROAD, OFF RAMP INTO VAN DER HOF ROAD, PROCEED STRAIGHT PASS SWARTSPRUIT, PROCEED INTO BOKENHOUTKLOOF ROAD DROP OFF AND LOAD, PROCEED AND PASS R55, TURN RIGHT INTO CROCODILE STREET, PROCEED STRAIGHT INTO BRITS TAXI RANK, DROP OFF AND LOAD. RETURN TO R511 PROCEED AND PASS WOLWELKRANS ROAD, PASS BETHABIE ROAD, PROCEED TO KLIPOP OFF LOAD AND LOAD, PROCEED IN R511 TO SANDDRIFT OFF AND LOAD, PROCEED PASS KAMEEL DRIFT ROAD, KLIP PLAAT ROAD, PASS R530, PASS LEEUPORT ROAD, TURN LEFT INTO R510 PROCEED PASS PYLKOP ROAD PASS BESTERKRAAL ROAD, PASS KOEDOESKOPP ROAD TURN LEFT INTO BOTHA STREET PROCEED AND TURN LEFT INTO NORTHAM TAXI RANK, DROP OFF AND LOAD. RETURN THE SAME ROUTE TO BELLE-OMBRE TAXI RANK IN PRETORIA.

7.1.1.3. BELLE OMBRE MAIN TAXI RANK (Origin), Northam (Thabazimbi Rural) (Destination) -GPTSH(BPLALDTA)0307A(1001R91201J810278344)FROM BELLE-OMBRE TAXI RANK IN PRETORIA, PROCEED INTO N4, PROCEED TO R511 THROUGH HARTEBEESPOORT TO MAJAKANENG, TURN RIGHT INTO PILANESBERG R566 ROAD THROUGH BAPONG, DROP OFF AND LOAD, PROCEED ON R566 PASS SEGWAILANE

PASS WONDERKOP, PASS MOLOKWANE VILLAGE, BARSEBE, RANKELENYANE, MODIKWEW, LESUNG AT TSITSING TURN AT TSITSING TURN RIGHT INTO R510, PROCEED PASSING FONTEIN, MOGWASE, GA-RAMOKOKA, PROCEED AND TURN RIGHT INTO NORTHAM TAXI RANK TO DROP OFF AND LOAD. RETURN THE SAME ROUTE TO BELLE-OMBRE TAXI RANK IN PRETORIA.

7.1.1.4. MARABASTAD MAIN TAXI RANK (Origin), Marble Hall (Marblehall) (Via Point 1), Marble Hall (Marblehall) (Destination) -GPTSH(BPLALDTA)0303.INP(1001IF8201N610058112)0304 FROM MARABASTAD TAXI RANK, LOAD TURN LEFT INTO BOOM STREET, TURN LEFT INTO SOUTPAN ROAD, PROCEED AND ENTER THE CIRCLE, TURN LEFT INTO BAVIANSPOORT ROAD, PROCEED INTO MOLOTO ROAD, PROCEED INTO R573 IN MHLANGA, TURN LEFT INTO 15 BATALION ROAD, TURN RIGHT INTO VALBANK ROAD, PROCEED AND TURN LEFT INTO R573, PROCEED AND TURN LEFT INTO MARBLE HALL TAXI RANK.

RETURN USING SAME ROUTE

7.1.1.5. MARABASTAD MAIN TAXI RANK (Origin), Brits Taxi Rank (Destination) -GPTSH(BPLALDTA)0303a.INP(1001IF6000Z810058114)0303 FROM PRETORIA MARABASTAD TAXI RANK, LOAD, TURN LEFT INTO COWIE STREET, PROCEED AND PASS BOOM STREET, TURN RIGHT INTO DF MALAN, OFFRAMP INTO VAN DER HOF ROAD, PROCEED STRAIGHT PASS SWARTSPRUIT, PROCEED AND PASS BOKENHOUTKLOOF ROAD, PROCEED AND PASS R511, PROCEED STRAIGHT INTO N4, PROCEED PASS R566, TURN RIGHT INTO CROCODILE STREET, PROCEED STRAIGHT INTO BRITS TAXI RANK. DROP OFF AND LOAD.

RETURN BACK USING THE SAME ROUTE.

ON RETURN: FROM VAN DER HOF ROAD, TURN LEFT INTO BAZAAR STREET, TURN RIGHT INTO COWIE STREET, PROCEED AND ENTER PRETORIA MARABASTAD TAXI RANK.

7.1.1.6. MARABASTAD MAIN TAXI RANK (Origin), SOSHANGUVE BLOCK T AND V (Destination) -

GPTSH(BPLLDTA)0302(1001IF10021800058454)FROM PRETORIA MARABÀSTAD TAXÍ RANK, LOAD, TURN LEFT INTO COWIE STREET, PROCEED AND PASS BOOM STREET, TURN RIGHT INTO DF MALAN, PROCEED AND TURN LEFT INTO PAUL KRUGER STREET, PROCEED TO WONDERBOOM ROAD, TURN LEFT INTO R566, AT THE ROBBOT TURN RIGHT INTO ONDERSTEPOORT RD, PROCEED AND ENTER SOSHANGUVE BLOCK MM, ENTER BLOCK P, ENTER BLOCK Y, R, X, W, S, T, V AND BLOCK KK, DROP OFF ONLY, TURN AT BLOCK T, DROP OFF AND LOAD AND RETURN BACK THE SAME ROUTE TO PRETORIA MARABASTAD TAXI RANK. PICK UP ALL THE WAY UP TO PRETORIA MARABASTAD TAXI RANK

#### ALTERNATIVELY:

FROM DF MALAN TURN LEFT INTO MABOPANE HIGHWAY, PROCEED AND PASS BLOCK XX, PROCEED AND PASS BLOCK L, TURN RIGHT AT TOTAL GARAGE, PROCEED STRAIGHT INTO BLOCK H, G, F, BB, GG. DROP OFF, PROCEED UNTIL BLOCK JJ DROP OFF AND LOAD. RETURN BACK THE SAME ROUTE

7.1.1.7. MARABASTAD MAIN TAXI RANK (Origin), MABOPANE STATION MAIN TAXI RANK (Destination) -GPTSH(BPLLDTA)0304(1001IF1001T900058456)FROM MARABASTAD MAIN TAXI RANK, LOAD, TURN LEFT INTO MABOPANE HIGHWAY,PROCEED STRAIGHT INTO COMMISSIONER STREET, PROCEED AND TURN RIGHT INTO BUITEKANT STREET, PROCEED AND TURN LEFT INTO MABOPANE STATION, OFFLOAD AND LOAD.

RETURN BACK THE SAME ROUTE

- 7.1.1.8. MARABASTAD MAIN TAXI RANK (Origin), JANE FURSE MAIN TAXI RANK\* (Destination) -GPTSH(BPLALDTA)0305(1001IF1001ZA10198846)FROM PRETORIA MARABASTAD TAXI RANK LOAD, TURN LEFT INTO BOOM STREET, TURN RIGHT INTO SCHUBERT STREET, PROCEED AND TURN LEFT INTO SCHOEMAN STREET, PROCEED STRAIGHT AND JOIN N4 TO BRONKORSTPRUIT, PROCEED AND JOIN R25 PROCEED STRAIGHT AND TURN RIGHT INTO R25, AT THE FOURWAYS STOP TURN LEFT TO BRONKONSPRUIT, PROCEED STRAIGHT ON R25, PASS BRONKONSPRUIT, VERENA, DENNILTON UP TO GROBLERSDAL DROP OFF, PROCEED STRAIGHT ON R25, PROCEED AND TURN LEFT AND DROP OFF AT THE FOLLOWING TOWNS: MOTETEMA, TAFELKOP, EENSGEVONDEN, ZUIKERBOSCPLAAS, LUCKAU, VRISCHGEWAAS, GEMSOBOKSPRUIT, KLIPSPRUIT, VERFONTEIN, VLEESCHBOOM, NEBO, RIETFONTEIN, UITKYK, GLENCOWIE, OUDE STAD, MASELEROEM STAD, VERGELEGEN, PROCEED STRAIGHT AND TURN RIGHT INTO JANE FURSE TAXI RANK DROP OFF AND LOAD, RETURN BACK THE SAME ROUTE TO PRETORIA MARABASTAD TAXI RANK.
- 7.1.1.9. MARABASTAD MAIN TAXI RANK (Origin), WONDERKOP TAXI RANK (Destination) -GPTSH(BPLALDTA)0306(1001IF10024N00198849)FROM BAZAAR TAXI RANK LOADTURN LEFT INTO COWIE STREET, RIGHT INTO BLOED STREET, PROCEED AND TURN RIGHT INTO DF MALAN, PROCEED AND JOIN R511, PROCEED THROUGH HARTEBEES TO MAJAKANENG, TURN RIGHT NITO PILANES R566 THROUGH TO BAPONG, TURN LEFT INTO SEGWAILANE TO WONDERKOP TAXI RANK OFFLOAD AND LOAD, RETURN BACK THE SAME ROUTE TO BAZAAR TAXI RANK.

ALTINATIVE: FROM BAZAAR TAXI RANK LOADTURN LEFT INTO COWIE STREET, RIGHT INTO BLOED STREET, PROCEED AND TURN RIGHT INTO DF MALAN, PROCEED AND JOIN R511, PROCEED THROUGH HARTEBEES ROAD TURN LEFT INTO R104, PROCEED TO DAMDORAIN OFFLOAD AND PROCEED TO MAJAKANENG, TURN RIGHT INTO PILANES R566 THROUGH TO BAPONG, TURN LEFT INTO BOP MINE OFFLOAD AND RETURN TO WONDERKOP ROAD, PROCEED AND TURN LEFT INTO SEGWAILANE OFFLOAD AND LOAD AND PROCEED TO WONDERKOP TAXI RANK OFFLOD AND LOAD AND RETURN BACK THE SAME ROUTE.

7.1.1.1 MARABASTAD MAIN TAXI RANK (Origin), Brits Taxi Rank (Destination) -GPTSH(BPLALDTA)0303(1001IF6000Z810198844)FROM PRETORIA MARABASTAD TAXI RANK, LOAD, TURN LEFT INTO COWIE STREET, PROCEED AND PASS BOOM STREET, TURN RIGHT INTO DF MALAN, OFFRAMP INTO VAN DER HOF ROAD, PROCEED STRAIGHT PASS SWARTSPRUIT, PROCEED AND PASS BOKENHOUTKLOOF ROAD DROP OFF AND LOAD AND PASS R566, TURN RIGHT INTO CROCODILE STREET, PROCEED STRAIGHT INTO BRITS TAXI RANK DROP OFF AND RETURN INTO, TURN R511, TURN LEFT INTO PIENAAR STREET, PROCEED INTO HYPER TRUNK TAXI RANK DROP OFF AND LOAD. ON RETURN: FROM VAN DER HOF ROAD, TURN LEFT INTO BAZAAR STREET, TURN RIGHT INTO COWIE STREET, PROCEED AND ENTER PRETORIA MARABASTAD TAXI RANK.

7.1.1.1 MARABASTAD MAIN TAXI RANK (Origin), modimolle (Nylstroom) (Destination) -GPTSH(BPLALDTA)0301(1001IF520ANG10198845)FROM MARABASTAD TAXI RANK, LOAD TURN LEFT INTO BOOM STREET, TURN LEFT INTO SOUTPAN ROAD, PROCEED AND ENTER THE CIRCLE, TURN RIGHT INTO N1. PROCEED STRAIGHT AND OFF RAMP INTO MARBLE HALL ROAD R33, PROCEED STRAIGHT INTO MODIMOLLE PLAZA TAXI RANK OFFLOAD AND LOAD AND RETURN BACK THE SAME ROUTE.

ALTINATIVE:MODIMOLLE B ROUTE: FROM MARABASTAD TAXI RANK, LOAD AND TURN LEFT INTO COWIE STREET, PROCEED STRAIGHT AND TURN RIHGT INTO BLOED STREET, TURN RIGHT INTO DF MALAN, PROCEED TO WONDERBOOM ROAD AND TURN RIGHT INTO R566, PRCEED AND TURN LEFT INTO R101 AND THEN RIGHT INTO MODIMOLLE TAXI RANK OFFLOAD AND LOAD, RETURN BACK THE SAME ROUTE

1) AOGPGP0129258 2) MB RIKHOTSO 7104295626082 8	<ol> <li>2156 BLOCK P, SOSHANGUVE, TSHWANE, 0152 Bazaar Pretoria Local and Long Distance Taxi Association</li> </ol>
<ul><li>4) not available New OL</li><li>6)</li></ul>	5) 1 x 15 (Seating) Gazette Number: GPGTSHW954 (31 Jan 2020)

- 7.1.) Proposed List of Routes
- 7.1.1.) Minibus taxi-type service
- 7.1.1.1. MARABASTAD MAIN TAXI RANK (Origin), Marble Hall (Marblehall) (Via Point 1), Marble Hall (Marblehall) (Destination) -GPTSH(BPLALDTA)0303.INP(1001IF8201N610058112)0304 FROM MARABASTAD TAXI RANK, LOAD TURN LEFT INTO BOOM STREET, TURN LEFT INTO SOUTPAN ROAD, PROCEED AND ENTER THE CIRCLE, TURN LEFT INTO BAVIANSPOORT ROAD, PROCEED INTO MOLOTO ROAD, PROCEED INTO R573 IN MHLANGA, TURN LEFT INTO 15 BATALION ROAD, TURN RIGHT INTO VALBANK ROAD, PROCEED AND TURN LEFT INTO R573, PROCEED AND TURN LEFT INTO MARBLE HALL TAXI RANK.

RETURN USING SAME ROUTE

7.1.1.2. MARABASTAD MAIN TAXI RANK (Origin), Brits Taxi Rank (Destination) -

GPTSH(BPLALDTA)0303a.INP(1001IF6000Z810058114)0303 FROM PRETORIA MARABASTAD TAXI RANK, LOAD, TURN LEFT INTO COWIE STREET, PROCEED AND PASS BOOM STREET, TURN RIGHT INTO DF MALAN, OFFRAMP INTO VAN DER HOF ROAD, PROCEED STRAIGHT PASS SWARTSPRUIT, PROCEED AND PASS BOKENHOUTKLOOF ROAD, PROCEED AND PASS R511, PROCEED STRAIGHT INTO N4, PROCEED PASS R566, TURN RIGHT INTO CROCODILE STREET, PROCEED STRAIGHT INTO BRITS TAXI RANK. DROP OFF AND LOAD.

RETURN BACK USING THE SAME ROUTE.

ON RETURN: FROM VAN DER HOF ROAD, TURN LEFT INTO BAZAAR STREET, TURN RIGHT INTO COWIE STREET, PROCEED AND ENTER PRETORIA MARABASTAD TAXI RANK.

7.1.1.3. MARABASTAD MAIN TAXI RANK (Origin), SOSHANGUVE BLOCK T AND V (Destination) -GPTSH(BPLLDTA)0302(1001IF10021800058454)FROM PRETORIA MARABASTAD TAXI RANK, LOAD, TURN LEFT INTO COWIE STREET, PROCEED AND PASS BOOM STREET, TURN RIGHT INTO DF MALAN, PROCEED AND TURN LEFT INTO PAUL KRUGER STREET, PROCEED TO WONDERBOOM ROAD, TURN LEFT INTO R566, AT THE ROBBOT TURN RIGHT INTO ONDERSTEPOORT RD, PROCEED AND ENTER SOSHANGUVE BLOCK MM, ENTER BLOCK P, ENTER BLOCK Y, R, X, W, S, T, V AND BLOCK KK, DROP OFF ONLY, TURN AT BLOCK T, DROP OFF

AND LOAD AND RETURN BACK THE SAME ROUTE TO PRETORIA MARABASTAD TAXI RANK. PICK UP ALL THE WAY UP TO PRETORIA MARABASTAD TAXI RANK

ALTERNATIVELY:

FROM DF MALAN TURN LEFT INTO MABOPANE HIGHWAY, PROCEED AND PASS BLOCK XX, PROCEED AND PASS BLOCK L, TURN RIGHT AT TOTAL GARAGE, PROCEED STRAIGHT INTO BLOCK H, G, F, BB, GG. DROP OFF, PROCEED UNTIL BLOCK JJ DROP OFF AND LOAD. RETURN BACK THE SAME ROUTE

7.1.1.4. MARABASTAD MAIN TAXI RANK (Origin), MABOPANE STATION MAIN TAXI RANK (Destination) -GPTSH(BPLLDTA)0304(1001IF1001T900058456)FROM MARABASTAD MAIN TAXI RANK, LOAD, TURN LEFT INTO MABOPANE HIGHWAY,PROCEED STRAIGHT INTO COMMISSIONER STREET, PROCEED AND TURN RIGHT INTO BUITEKANT STREET, PROCEED AND TURN LEFT INTO MABOPANE STATION, OFFLOAD AND LOAD.

RETURN BACK THE SAME ROUTE

7.1.1.5. MARABASTAD MAIN TAXI RANK (Origin), Brits Taxi Rank (Destination) -

GPTSH(BPLALDTA)0303(1001IF6000Z810198844)FROM PRETORIA MARABASTAD TAXI RANK, LOAD, TURN LEFT INTO COWIE STREET, PROCEED

AND PASS BOOM STREET, TURN RIGHT INTO DF MALAN, OFFRAMP INTO VAN DER HOF ROAD, PROCEED STRAIGHT PASS SWARTSPRUIT, PROCEED AND PASS BOKENHOUTKLOOF ROAD DROP OFF AND LOAD AND PASS R566, TURN RIGHT INTO CROCODILE STREET, PROCEED STRAIGHT INTO BRITS TAXI RANK DROP OFF AND RETURN INTO, TURN R511, TURN LEFT INTO PIENAAR STREET, PROCEED INTO HYPER TRUNK TAXI RANK DROP OFF AND LOAD.

ON RETURN: FROM VAN DER HOF ROAD, TURN LEFT INTO BAZAAR STREET, TURN RIGHT INTO COWIE STREET, PROCEED AND ENTER PRETORIA MARABASTAD TAXI RANK.

7.1.1.6. MARABASTAD MAIN TAXI RANK (Origin), modimolle (Nylstroom) (Destination) -GPTSH(BPLALDTA)0301(1001IF520ANG10198845)FROM MARABASTAD TAXI RANK, LOAD TURN LEFT INTO BOOM STREET, TURN LEFT INTO SOUTPAN ROAD, PROCEED AND ENTER THE CIRCLE, TURN RIGHT INTO N1. PROCEED STRAIGHT AND OFF RAMP INTO MARBLE HALL ROAD R33, PROCEED STRAIGHT INTO MODIMOLLE PLAZA TAXI RANK OFFLOAD AND LOAD AND RETURN BACK THE SAME ROUTE.

ALTINATIVE:MODIMOLLE B ROUTE: FROM MARABASTAD TAXI RANK, LOAD AND TURN LEFT INTO COWIE STREET, PROCEED STRAIGHT AND TURN RIHGT INTO BLOED STREET, TURN RIGHT INTO DF MALAN, PROCEED TO WONDERBOOM ROAD AND TURN RIGHT INTO R566, PRCEED AND TURN LEFT INTO R101 AND THEN RIGHT INTO MODIMOLLE TAXI RANK OFFLOAD AND LOAD, RETURN BACK THE SAME ROUTE

- 7.1.1.7. MARABASTAD MAIN TAXI RANK (Origin), JANE FURSE MAIN TAXI RANK\* (Destination) -GPTSH(BPLALDTA)0305(1001IF1001ZA10198846)FROM PRETORIA MARABASTAD TAXI RANK LOAD, TURN LEFT INTO BOOM STREET, TURN RIGHT INTO SCHUBERT STREET, PROCEED AND TURN LEFT INTO SCHOEMAN STREET, PROCEED STRAIGHT AND JOIN N4 TO BRONKORSTPRUIT, PROCEED AND JOIN R25 PROCEED STRAIGHT AND TURN RIGHT INTO R25, AT THE FOURWAYS STOP TURN LEFT TO BRONKONSPRUIT, PROCEED STRAIGHT ON R25, PASS BRONKONSPRUIT, VERENA, DENNILTON UP TO GROBLERSDAL DROP OFF, PROCEED STRAIGHT ON R25, PROCEED AND TURN LEFT AND DROP OFF AT THE FOLLOWING TOWNS: MOTETEMA, TAFELKOP, EENSGEVONDEN, ZUIKERBOSCPLAAS, LUCKAU, VRISCHGEWAAS, GEMSOBOKSPRUIT, KLIPSPRUIT, VERFONTEIN, VLEESCHBOOM, NEBO, RIETFONTEIN, UITKYK, GLENCOWIE, OUDE STAD, MASELEROEM STAD, VERGELEGEN, PROCEED STRAIGHT AND TURN RIGHT INTO JANE FURSE TAXI RANK DROP OFF AND LOAD, RETURN BACK THE SAME ROUTE TO PRETORIA MARABASTAD TAXI RANK.
- 7.1.1.8. MARABASTAD MAIN TAXI RANK (Origin), WONDERKOP TAXI RANK (Destination) -GPTSH(BPLALDTA)0306(1001IF10024N00198849)FROM BAZAAR TAXI RANK LOADTURN LEFT INTO COWIE STREET, RIGHT INTO BLOED STREET, PROCEED AND TURN RIGHT INTO DF MALAN, PROCEED AND JOIN R511, PROCEED THROUGH HARTEBEES TO MAJAKANENG, TURN RIGHT NITO PILANES R566 THROUGH TO BAPONG, TURN LEFT INTO SEGWAILANE TO WONDERKOP TAXI RANK OFFLOAD AND LOAD, RETURN BACK THE SAME ROUTE TO BAZAAR TAXI RANK. ALTINATIVE: FROM BAZAAR TAXI RANK LOADTURN LEFT INTO COWIE STREET, RIGHT INTO BLOED STREET, PROCEED AND TURN RIGHT INTO DF MALAN, PROCEED AND JOIN R511, PROCEED THROUGH HARTEBEES ROAD TURN LEFT INTO R104, PROCEED TO DAMDORAIN OFFLOAD AND PROCEED TO MAJAKANENG, TURN RIGHT INTO PILANES R566 THROUGH TO BAPONG, TURN LEFT INTO BOP MINE OFFLOAD AND RETURN TO WONDERKOP ROAD, PROCEED AND TURN LEAT INTO SEGWAILANE OFFLOAD AND PROCEED TO WONDERKOP TAXI RANK OFFLOD AND LOAD AND RETURN BACK THE SAME ROUTE.
- 7.1.1.9. BELLE OMBRE MAIN TAXI RANK (Origin), Northam (Thabazimbi Rural) (Destination) -GPTSH(BPLADTA)0307(1001R91201J810278341)FROM PRETORIA BELLE-OMBRE TAXI RANK, LOAD TURN LEFT INTO COWIE STREET, PROCEED AND PASS BOOM STREET, TURN RIGHT INTO BLOED STREET, TURN RIGHT INTO DF MALAN ROAD, OFF RAMP INTO VAN DER HOF ROAD, PROCEED STRAIGHT PASS SWARTSPRUIT,

PROCEED INTO BOKENHOUTKLOOF ROAD DROP OFF AND LOAD, PROCEED AND PASS R55, TURN RIGHT INTO CROCODILE STREET, PROCEED STRAIGHT INTO BRITS TAXI RANK, DROP OFF AND LOAD. RETURN TO R511 PROCEED AND PASS WOLWELKRANS ROAD, PASS BETHABIE ROAD, PROCEED TO KLIPOP OFF LOAD AND LOAD, PROCEED IN R511 TO SANDDRIFT OFF AND LOAD, PROCEED PASS KAMEEL DRIFT ROAD, KLIP PLAAT ROAD, PASS R530, PASS LEEUPORT ROAD, TURN LEFT INTO R510 PROCEED PASS PYLKOP ROAD PASS BESTERKRAAL ROAD, PASS KOEDOESKOPP ROAD TURN LEFT INTO BOTHA STREET PROCEED AND TURN LEFT INTO NORTHAM TAXI RANK, DROP OFF AND LOAD. RETURN THE SAME ROUTE TO BELLE-OMBRE TAXI RANK IN PRETORIA.

7.1.1.1 BELLE OMBRE MAIN TAXI RANK (Origin), Northam (Thabazimbi Rural) (Destination) -GPTSH(BPLALDTA)0307A(1001R91201J810278344)FROM BELLE-OMBRE TAXI RANK IN PRETORIA, PROCEED INTO N4, PROCEED TO R511 THROUGH HARTEBEESPOORT TO MAJAKANENG, TURN RIGHT INTO PILANESBERG R566 ROAD THROUGH BAPONG, DROP OFF AND LOAD, PROCEED ON R566 PASS SEGWAILANE PASS WONDERKOP, PASS MOLOKWANE VILLAGE, BARSEBE, RANKELENYANE, MODIKWEW, LESUNG AT TSITSING TURN AT TSITSING TURN RIGHT INTO R510, PROCEED PASSING FONTEIN, MOGWASE, GA-RAMOKOKA, PROCEED AND TURN RIGHT INTO NORTHAM TAXI RANK TO DROP OFF AND LOAD. RETURN THE SAME ROUTE TO BELLE-OMBRE TAXI RANK IN PRETORIA.

7.1.1.1 MARABASTAD MAIN TAXI RANK (Origin), Marblehall (Destination) -GPTSH(BPLALDTA)0303.A(1001IF1100CX10318831)FROM MARABASTAD TAXI RANK, LOAD TURN LEFT INTO BOOM STREET, TURN LEFT INTO SOUTPAN ROAD, PROCEED AND ENTER THE CIRCLE, TURN LEFT INTO BAVIANSPOORT ROAD, PROCEED INTO MOLOTO ROAD, PROCEED INTO R573 IN MHLANGA, TURN LEFT INTO 115 BATALION ROAD, TURN RIGHT INTO R573, PROCEED STRAIGHT AND TURN LEFT INTO MARBLE HALL TAXI RANK. RETURN BACK THE SAME ROUTE. ALTERNATIVE: FROM MARABASTAD TAXI RANK, LOAD TURN LEFT INTO BOOM STREET, TURN LEFT INTO SOUTPAN ROAD, PROCEED AND ENTER THE CIRCLE, TURN LEFT INTO BAVIANSPOORT ROAD, PROCEED INTO MOLOTO ROAD, PROCEED INTO R573 IN MHLANGA, PROCEED ON R573 TURN LEFT INTO MARBLE HALL TAXI RANK AND BACK THE SAME ROUTE.

1) AOGPGP0129259 2) AB CHAUKE 6402026013088 0	3) 44 BLOCK A, MANDELA VILLAGE, HAMMANSKRAAL, 0142 GAMOKONE STINKWATER HAMMANSKRAAL TAXI ASSOCIATION.
<ul><li>4) not available New OL</li><li>6)</li></ul>	5) 1 x 15 (Seating) Gazette Number: GPGTSHW954 (31 Jan 2020)

7.1.) Proposed List of Routes

- 7.1.1.) Minibus taxi-type service
- 7.1.1.1. MARABASTAD MAIN TAXI RANK (Origin), HAMMANSKRAAL/(TEMBA CITY) MAIN TAXI RANK (Destination) -GPTSHGSHTA1201(1001IF1001MW00052375)FROM MARABASTAD TAXI RANK, LOAD, PROCEED TO SEVENTH STREET, TURN RIGHT INTO BLOED STREET, TURN RIGHTI INTO D.F. MALAN STREET, PROCEED AND TURN LEFT INTO PAULKRUGER STREET TURN RIGHT INTO (ROSSLYN ROAD) R101, PROCEED AND TURN LEFT TO HAMMANSKRAAL ROAD, OFFLOAD, , , PROCEED AND TURN LEFT INTO KUDUBE ROAD, PROCEED AND TURN RIGHT INTO JUBILEE ROAD, OFFLOAD, PROCEED TO TEMBA CITY SHOPPING CENTRE TEMPORARY ALLOCATED RANK, OFFLOAD, RETURN BACK TO JUBILEE ROAD AND TURN LEFT INTO KUDUBE ROAD PROCEED AND TURN RIGHT INTO R101, PASS HAMMANSKRAAL TAXI RANK, PROCEED WITH R101 UNTIL ROSSLYN ROAD, OFFLOAD AND LOAD, PROCEED AND TURN LEFT INTO PAUL KRUGER STREET, OFFLOAD AND LOAD, PROCEED TO WONDERBOOM OFFLOAD AND LOAD, PROCEED AND TURN RIGHT INTO D.F MALAN STREET, OFFLOAD AND LAOD, TURN LEFT INTO BOOM STREET, OFFLOAD, PROCEED AND TURN RIGHT INTO SCHURBART STREET, OFFLOOD, PROCEED AND TURN LEFT INTO VERMULEN STREET, OFFLOAD, PROCEED AND TURN LEFT INTO BEATRIX STREET, OFFLOAD, TURN LEFT INTO PROES STREET, PROCEED AND TURN RIGHT INTO DU TOIT STREET, PROCEED AND TURN LEFT INTO BLOED STREET, PROCEED AND TURN RIGHT INTO VADERWALDT STREET, PROCEED AND ENTER BLOED STREET TAXI RANK, OFFLOAD AND LOAD. NO LOADING OF PASSENGERS ON RETURN TRIP AT HAMMANSKRAAL TAXI RANK AND ON THE ROUTE IN HAMMANSKRAAL.
- 7.1.1.2. BAZAAR MAIN TAXI RANK (Origin), MAKAPANSTAD MAIN TAXI RANK (Destination) -GPTSH(GSHTA)1202(1001TA1001T400054323)FROM BAZAAR TAXI RANK,LOAD, PROCEED TO SEVENTH STREET,PROCEED AND TURN LEFT INTO BOOM STREET,PROCEED AND TURN LEFT INTO PAUL KRUGER STREET, PROCEED TO WONDERBOOM, OFFLOAD AND LOAD, PROCEED AND TURN LEFT INTO ROSSLYN ROAD, TURN RIGHT INTO SOUTPAN ROAD,OFFLOAD AND LOAD, PROCEED TO BLOCK R,OFFLOAD AND LOAD,PROCEED TO BLOCK V,OFFLOAD AND LOAD, PROCEED TO MOTLE, OFFLOAD AND LOAD, PROCEED TO SWARTDAM, OFFLOAD AND LOAD, PROCEED TO MAKAPANSTAD TAXI RANK, OFFLOAD AND LOAD.

RETURN BACK THE SAME ROUTE TO BAZAAR.

- 7.1.1.3. KOPANONG TAXI RANK (Origin), MABOPANE STATION MAIN TAXI RANK (Destination) -GPTSH(GSHTA)1205(1001T81001T900054324)FROM KOPANONG TAXI RANK, LOAD, PROCEED AND TURN LEFT INTO R101, TURN LEFT INTO KUDUBE ROAD, PROCEED TO KANAKA, OFFLOAD AND LOAD, PROCEED TO SEKAMPANENG, DROP OFF AND LOAD, PROCEED TO SUURMAN, DROP OFF AND LOAD, PROCEED TO DILOPYE DROP OFF AND LOAD, PROCEED TO STINKWATER ,DROP OFF AND LOAD, PROCEED TO EESTERUS DROP OFF AND LOAD, PROCEED TO F4 DROP OFF AND LOAD PROCEED TO MABOPANE TAXI RANK DROP OFF AND LOAD RETURN BACK THE SAME ROUTE
- 7.1.1.4. SOUTPAN MAIN TAXI RANK (Origin), TEMBA MAGISTRATE COURT TAXI RANK (Destination) -GPTSH(GSHTA)1204(1001T71001T600054325)FROM SOUTPAN TAXI RANK,LOAD, PROCEED TO SOUTPAN ROAD, PROCEED STRAIGHT TO MOTLE,OFFLOAD AND LOAD, PROCEED TO MOGOGELE,OFFLOAD AND LOAD, PROCEEDAND TURN LEFT INTO STINKWATER,OFFLOAD AND LAOD, PROCEED TO DILOPYE,OFFLOAD AND LAOD, PROCEED TO SUURMAN,OFFLOAD AND LOAD, PROCEED TO SEKAMPANENG,OFFLOAD AND LOAD, PROCEED TO TEMBA MAGISTRATE COURT, OFFLOAD AND LOAD.

RETURN THE SAME ROUTE.

7.1.1.5. BLOED STREET TAXI RANK (Origin), STINKWATER (Destination) -

GPTSHGSHTA1203(1001051001T500054683)FROM BLOED STREET MAIN TAXI RANK,LOAD, PROCEED AND TURN RIGHT INTO PAUL KRUGER STREET, OFFLOAD AND LOAD, PROCEED TO WONDERBOOM, OFFLOAD AND LOAD, PROCEED INTO ONDERSTEPOORT, INTO LEFT INTO ROSSLYN ROAD, TURN RIGHT INTO ROSSLYN ROAD ,OFFLOAD AND LOAD, TURN RIGHT INTO SOUTPAN ROAD,PROCEED TO BLOCK R, OFFLOAD AND LOAD, TURN RIGHT INTO KUDUBE ROAD, OFFLOAD AND LOAD, PROCEED TO BLOCK T, OFFLOAD AND LOAD, PROCEED TO F4, PROCEED TO EERSTERUS, OFFLOAD AND LOAD, PROCEED TO MOGOGELO, OFFLOAD AND LOAD, PROCEED TO STINKWATER, OFFLOAD AND LOAD, PROCEED TO REFENTSE RDP SETLEMENT, OFFLOAD AND LOAD, PROCEED TO DILOPYE SUURMAN SKAMPANENG, OFF LOAD AND LOAD, PROCEED TO KANANA OFFLAOD AND LAOD.

RETURN BACK THE SAME WAY TO BLOED STREET MAIN TAXI I RANK.

7.1.1.6. MARABASTAD MAIN TAXI RANK (Origin), Newcastle Taxi Rank (Destination) -

GPTSH(GSHTA)1206-INP(1001IF20018Z10175862)FROM MARABASTAD BAZAAR TAXI RANK LOAD, TURN LEFT TO SEVENTH STREET, TURN LEFT INTO BOOM STREET, TURN RIGHT TO SCHUBART STREET, TURN LEFT TO SKINNER STREET, TURN RIGHT TO PAUL KRUGER STREET, TURN RIGHT TO SCHUBART STREET, PROCEED TO BOSMAN STREET, TURN LEFT TO JACOB MARIE LOAD AT BOSMAN STATION TAXI RANK, PROCEED ON JACOB MARIE AND TURN LEFT TO N1, PROCEED TO M1 SOUTH AND PROCEED TO N1, , TURN LEFT INTO M2 EAST, TURN LEFT INTO N3, PROCEED AND TURN LEFT INTO R26 IN VILLIERS, TURN RIGHT INTO R103, PROCEED AND TURN LEFT INTO R543, TURN RIGHT INTO NEWCASTLE ROAD, PROCEED AND TURN RIGHT INTO VOLKRUST ROAD, TURN RIGHT INTO MURCHISON STREET, TURN RIGHT INTO VOORTREKKER ROAD, PROCEED AND ENTER NEWCASTLE MAIN TAXI RANK, DROP OFF AND LOAD, RETURN BACK USING THE SAME ROUTE

7.1.1.7. MARABASTAD MAIN TAXI RANK (Origin), Umtata Main Rank (Destination) -

GPTSH(GSHTA)1207-INP(1001IF30014B10175863)FROM MARABASTAD BAZAAR TAXI RANK LOAD, TURN LEFT TO SEVENTH STREET, TURN LEFT INTO BOOM STREET, TURN RIGHT TO SCHUBART STREET, TURN LEFT TO SKINNER STREET, TURN RIGHT TO PAUL KRUGER STREET, TURN RIGHT TO SCHUBART STREET, PROCEED TO BOSMAN STREET, TURN LEFT TO JACOB MARIE LOAD AT BOSMAN STATION TAXI RANK, PROCEED ON JACOB MARIE AND TURN LEFT TO N1, PROCEED TO M1 SOUTH AND PROCEED TO JOIN N1. TOWARDS JOHANNESBURG, TAKE THE EXIT TOWARDS EASTERN BYPASS/N3, KEEP LEFT TOWARDS N3 EAST AND JOIN N3 EAST TOWARDS HEIDELBURG/DURBAN/ N17 SPRINGS, PROCEED STRAIGHT AND PASS HEIDELBERG, VILLIERS, WARDEN, HARRISMITH, ESCOURT, MOOI RIVER, HOWICK, PROCEED STRAIGHT AND TURN RIGHT INTO CITY STREET AT PETERMARITZBURG, PROCEED AND TURN LEFT INTO CHURCH STREET, PROCEED AND TURN RIGHT INTO R56, PROCEED STRAIGHT PASS RICHMOND, IXOPO,UMZIMKHULU DROP OFF AND PROCEED STRAIGHT TO KOKSATAD DROP OFF, PROCEED TO MATATIELE DROP OFF, QUMBU DROP OFF, TSOLO DROP OFF PROCEED STRAIGHT INTO MADEIRA STREET, TURN LEFT INTO EAGLE STREET TEMPORALY ALLOCATED TAXI RANK, LOAD AND RETURN THE SAME ROUTE.

7.1.1.8. HAMMANSKRAAL MAIN TAXI RANK (Origin), Thabazimbi (Thabazimbi) (Destination) -GPTSH(GSHTA)1208-INP(1001N15201JO10175864)FROM HAMMANSKRAAL TAXI RANK TO R101 ,PROCEED TURN LEFT AT BONACORD ,PROCEED TURN RIGHT TO N4 ROAD PROCEED,TURN LEFT TO ROSLYN R566 , TURN LEFT AGAIN, PROCEED ROSLYN, PROCEED STRAIGHT TO DE WILDT SETTLEMENT LOAD AND OFF LOAD,PROCEED TO BRITS AND TURN RIGHT AT R512, HENDRICVERVOED AVENUE, TURN RIGHT AT CROCODILE STREET TO BRITS TAXI RANK, LOAD AND OFF LOAD,RETURN SAME ROAD TO R566 PROCEED,TURN LEFT TO N4 ROAD PROCEED ,OFF RAMP AT SUN CITY ROAD,PROCEED, TURN RIGHT TO MAJAKANENG ROAD,PROCEED AND TURN RIGHT AT FOUR WAY STOP,JOIN NORTHEM ROAD, PROCEED TILL

NORTHEM TAXI RANK , LOAD AND OFF LOAD, PROCEED TO THOMELA TAXI RANK , LOAD AND OFF LOAD, PROCEED TO THABAZIMBI TAXI RANK, LOAD AND OFF LOAD. RETURN SAME ROADS LOAD AND OFF LOAD.

7.1.1.9. MARABASTAD MAIN TAXI RANK (Origin), Umtata Main Rank (Destination) -

GPTSH(GSHTA)1207A(1001IF30014B10178613)FROM MARABASTAD BAZAAR TAXI RANK LOAD, TURN LEFT TO SEVENTH STREET, TURN LEFT INTO BOOM STREET, TURN RIGHT TO SCHUBART STREET, TURN LEFT TO SKINNER STREET, TURN RIGHT TO PAUL KRUGER STREET, TURN RIGHT TO SCHEIDING STREET, PROCEED TO BOSMAN STREET, TURN LEFT TO JACOB MARIE LOAD AT BOSMAN STATION TAXI RANK, PROCEED ON JACOB MARIE AND TURN LEFT TO N1, PROCEED TO M1 SOUTH AND PROCEED TO JOIN N1. PROCEED AND PASS KROONSTAD, VENTERSBURG, WELKOM, PROCCED TO WYNBURG, PROCEED TO BLOEMFONTEIN, OFFRAMP AND JOIN N6, PROCEED TO RIEDERSBURG DROP OFF, PROCEED AND PASS SMITHFIELD, ROUXVILLE, ALIWAL NORTH DROP OFF ALL THE WAY, PROCEED AND TURN LEFT INTO R56, PROCEED TO LADYGREY, BARKLEY EAST PROCEED TO ELLIOT OFF RAMP ALL THE WAY, PROCEED TO ENGCOBO, TURN LEFT INTO R61, TURN RIGHT INTO MADEIRA STREET, TURN LEFT INTO EAGLE STREET TEMPORARY ALLOCATED TAXI RANK, OFFLOAD AND LOAD. RETURN BACK THE SAME ROUTE.

7.1.1.1 MARABASTAD MAIN TAXI RANK (Origin), Moria City (Polokwane Rural) (Destination) -GPTSH(GSHTA)1208A(1001IF520Al810178617)FROM MARABASTAD TAXI RANK LOAD, PROCEED AND TURN LEFT INTO SENTH STREET, TURN LEFT TO BOOM STREET, PROCEED AND TURN LEFT INTO PAUL KRUGER STREET, TURN RIGHT INTO ROSSLYN ROAD, TURN LEFT INTO R101, PROCEED AND TURN LEFT INTO HAMMANSKRAAL TAXI RANK, LOAD AND OFFLOAD, PROCEED TO JOIN N1 NORTH, PROCEED TO MOKOPANE TAXI RANK OFFLOAD, PROCEED AND JOIN N1 AGAIN TO POLOKWANE, OFFRAMP INTO GROBLER STREET, PROCEED STRAIGHT TO MORIA CITY AND RETURN BACK THE SAME ROUTE

7.1.1.1 MARABASTAD MAIN TAXI RANK (Origin), Postmasburg Taxi Rank (Destination) -GPTSH(GSHTA)1289INP(1001IF9001DM10181013)FROM MARABASTAD TAXI RANK, LOAD, PROCEED TO SEVENTH STREET, TURN RIGHT INTO BLOED
STREET, TURN RIGHTI INTO N1, TURN LEFT INTO N14 PROCEED STRAIGHT AND TURN RIGHT INTO KRUGERSDORP TO VENTERSDORP (N.WEST)PROCEED WITH N14 TO OLIFANTSHOEK, PROCEED STRAGHT TO POSTMASBURG TAXI RANK.
ALTINATIVE ROUTE: FROM N1 TURN LEFT INTO N12, PROCEED AND OFFRAMP INTO R54, PROCEED TO BLOEMHOFF, PROCEED STRAIGHT TO WARRENTON, PROCEED AND TURN RIGHT INTO R374 TO BAKLY WEST, TURN RIGHT INTO R31 TO KURUMAN, PROCEED TO POSTMASBURG TAXI RANK OFF-LOAD AND LOAD, RETURN BACK THE SAME ROUTE.
No. Route Description Route Name National Route Code Board Route Code Route Nodes Printed

1) AOGPGP0129259 2) AB CHAUKE 6402026013088 1	<ol> <li>44 BLOCK A, MANDELA VILLAGE, HAMMANSKRAAL, 0142 GAMOKONE STINKWATER HAMMANSKRAAL TAXI ASSOCIATION.</li> </ol>
<ul><li>4) not available New OL</li><li>6)</li></ul>	5) 1 x 15 (Seating) Gazette Number: GPGTSHW954 (31 Jan 2020)

7.1.) Proposed List of Routes

7.1.1.) Minibus taxi-type service

- 7.1.1.1. MARABASTAD MAIN TAXI RANK (Origin), HAMMANSKRAAL/(TEMBA CITY) MAIN TAXI RANK (Destination) -GPTSHGSHTA1201(1001IF1001MW00052375)FROM MARABASTAD TAXI RANK, LOAD, PROCEED TO SÉVENTH STREET, TURN RIGHT INTO BLOED STREET, TURN RIGHTI INTO D.F. MALAN STREET, PROCEED AND TURN LEFT INTO PAULKRUGER STREET TURN RIGHT INTO (ROSSLYN ROAD) R101, PROCEED AND TURN LEFT TO HAMMANSKRAAL ROAD, OFFLOAD, , , PROCEED AND TURN LEFT INTO KUDUBE ROAD, PROCEED AND TURN RIGHT INTO JUBILEE ROAD, OFFLOAD, PROCEED TO TEMBA CITY SHOPPING CENTRE TEMPORARY ALLOCATED RANK, OFFLOAD, RETURN BACK TO JUBILEE ROAD AND TURN LEFT INTO KUDUBE ROAD, PROCEED AND TURN RIGHT INTO R101, PASS HAMMANSKRAAL TAXI RANK, PROCEED WITH R101 UNTIL ROSSLYN ROAD, OFFLOAD AND LOAD, PROCEED AND TURN LEFT INTO PAUL KRUGER STREET, OFFLOAD AND LOAD, PROCEED TO WONDERBOOM OFFLOAD AND LOAD, PROCEED AND TURN RIGHT INTO D.F MALAN STREET, OFFLOAD AND LAOD, TURN LEFT INTO BOOM STREET, OFFLOAD, PROCEED AND TURN RIGHT INTO SCHURBART STREET, OFFLAOD, PROCEED AND TURN LEFT INTO VERMULEN STREET, OFFLOAD, PROCEED AND TURN LEFT INTO BEATRIX STREET, OFFLOAD, TURN LEFT INTO PROES STREET, PROCEED AND TURN RIGHT INTO DU TOIT STREET, PROCEED AND TURN LEFT INTO BLOED STREET, PROCEED AND TURN RIGHT INTO VADERWALDT STREET, PROCEED AND ENTER BLOED STREET TAXI RANK, OFFLOAD AND LOAD. NO LOADING OF PASSENGERS ON RETURN TRIP AT HAMMANSKRAAL TAXI RANK AND ON THE ROUTE IN HAMMANSKRAAL.
- 7.1.1.2. BAZAAR MAIN TAXI RANK (Origin), MAKAPANSTAD MAIN TAXI RANK (Destination) -GPTSH(GSHTA)1202(1001TA1001T400054323)FROM BAZAAR TAXI RANK,LOAD, PROCEED TO SEVENTH STREET,PROCEED AND TURN LEFT INTO BOOM STREET,PROCEED AND TURN LEFT INTO PAUL KRUGER

STREET, PROCEED TO WONDERBOOM, OFFLOAD AND LOAD, PROCEED AND TURN LEFT INTO ROSSLYN ROAD, TURN RIGHT INTO SOUTPAN ROAD, OFFLOAD AND LOAD, PROCEED TO BLOCK R, OFFLOAD AND LOAD, PROCEED TO BLOCK V, OFFLOAD AND LOAD, PROCEED TO MOTLE, OFFLOAD AND LOAD, PROCEED TO SWARTDAM, OFFLOAD AND LOAD, PROCEED TO MAKAPANSTAD TAXI RANK, OFFLOAD AND LOAD.

RETURN BACK THE SAME ROUTE TO BAZAAR.

- 7.1.1.3. KOPANONG TAXI RANK (Origin), MABOPANE STATION MAIN TAXI RANK (Destination) -GPTSH(GSHTA)1205(1001T81001T900054324)FROM KOPANONG TAXI RANK, LOAD, PROCEED AND TURN LEFT INTO R101, TURN LEFT INTO KUDUBE ROAD, PROCEED TO KANAKA, OFFLOAD AND LOAD,PROCEED TO SEKAMPANENG, DROP OFF AND LOAD, PROCEED TO SUURMAN, DROP OFF AND LOAD, PROCEED TO DILOPYE DROP OFF AND LOAD, PROCEED TO STINKWATER, DROP OFF AND LOAD, PROCEED TO EESTERUS DROP OFF AND LOAD, PROCEED TO F4 DROP OFF AND LOAD PROCEED TO MABOPANE TAXI RANK DROP OFF AND LOAD RETURN BACK THE SAME ROUTE
- 7.1.1.4. SOUTPAN MAIN TAXI RANK (Origin), TEMBA MAGISTRATE COURT TAXI RANK (Destination) -GPTSH(GSHTA)1204(1001T71001T600054325)FROM SOUTPAN TAXI RANK,LOAD, PROCEED TO SOUTPAN ROAD, PROCEED STRAIGHT TO MOTLE,OFFLOAD AND LOAD, PROCEED TO MOGOGELE,OFFLOAD AND LOAD, PROCEEDAND TURN LEFT INTO STINKWATER,OFFLOAD AND LAOD, PROCEED TO DILOPYE,OFFLOAD AND LAOD, PROCEED TO SUURMAN,OFFLOAD AND LOAD, PROCEED TO SEKAMPANENG,OFFLOAD AND LOAD, PROCEED TO TEMBA MAGISTRATE COURT, OFFLOAD AND LOAD.

RETURN THE SAME ROUTE.

THE SAME ROUTE

7.1.1.5. BLOED STREET TAXI RANK (Origin), STINKWATER (Destination) -

GPTSHGSHTA1203(1001051001T500054683)FROM BLOED STREET MAIN TAXI RANK,LOAD, PROCEED AND TURN RIGHT INTO PAUL KRUGER STREET, OFFLOAD AND LOAD, PROCEED TO WONDERBOOM, OFFLOAD AND LOAD, PROCEED INTO ONDERSTEPOORT, INTO LEFT INTO ROSSLYN ROAD, TURN RIGHT INTO ROSSLYN ROAD ,OFFLOAD AND LOAD, TURN RIGHT INTO SOUTPAN ROAD,PROCEED TO BLOCK R, OFFLOAD AND LOAD, TURN RIGHT INTO KUDUBE ROAD, OFFLOAD AND LOAD, PROCEED TO BLOCK T, OFFLOAD AND LOAD, PROCEED TO F4, PROCEED TO EERSTERUS, OFFLOAD AND LOAD, PROCEED TO MOGOGELO, OFFLOAD AND LOAD, PROCEED TO STINKWATER, OFFLOAD AND LOAD, PROCEED TO REFENTSE RDP SETLEMENT, OFFLOAD AND LOAD, PROCEED TO DILOPYE SUURMAN SKAMPANENG, OFF LOAD AND LOAD, PROCEED TO KANANA OFFLAOD AND LAOD.

RETURN BACK THE SAME WAY TO BLOED STREET MAIN TAXI I RANK.

- 7.1.1.6. MARABASTAD MAIN TAXI RANK (Origin), Newcastle Taxi Rank (Destination) -GPTSH(GSHTA)1206-INP(1001IF20018Z10175862)FROM MARABASTAD BAZAAR TAXI RANK LOAD, TURN LEFT TO SEVENTH STREET, TURN LEFT INTO BOOM STREET, TURN RIGHT TO SCHUBART STREET, TURN LEFT TO SKINNER STREET, TURN RIGHT TO PAUL KRUGER STREET, TURN RIGHT TO SCHEIDING STREET, PROCEED TO BOSMAN STREET, TURN LEFT TO JACOB MARIE LOAD AT BOSMAN STATION TAXI RANK, PROCEED ON JACOB MARIE AND TURN LEFT TO N1, PROCEED TO M1 SOUTH AND PROCEED TO N1, ,TURN LEFT INTO M2 EAST,TURN LEFT INTO N3, PROCEED AND TURN LEFT INTO R26 IN VILLIERS,TURN RIGHT INTO R103,PROCEED AND TURN LEFT INTO R543,TURN RIGHT INTO NEWCASTLE ROAD,PROCEED AND TURN RIGHT INTO VOLKRUST ROAD,TURN RIGHT INTO MURCHISON STREET,TURN RIGHT INTO VOORTREKKER ROAD, PROCEED AND ENTER NEWCASTLE MAIN TAXI RANK,DROP OFF AND LOAD, RETURN BACK USING
- 7.1.1.7. MARABASTAD MAIN TAXI RANK (Origin), Umtata Main Rank (Destination) -GPTSH(GSHTA)1207-INP(1001IF30014B10175863)FROM MARABASTAD BAZAAR TAXI RANK LOAD, TURN LEFT TO SEVENTH STREET, TURN LEFT INTO BOOM STREET, TURN RIGHT TO SCHUBART STREET, TURN LEFT TO SKINNER STREET, TURN RIGHT TO PAUL KRUGER STREET, TURN RIGHT TO SCHEIDING STREET, PROCEED TO BOSMAN STREET, TURN LEFT TO JACOB MARIE LOAD AT BOSMAN STATION TAXI RANK, PROCEED ON JACOB MARIE AND TURN LEFT TO N1, PROCEED TO M1 SOUTH AND PROCEED TO JOIN N1. TOWARDS JOHANNESBURG, TAKE THE EXIT TOWARDS EASTERN BYPASS/N3, KEEP LEFT TOWARDS N3 EAST AND JOIN N3 EAST TOWARDS HEIDELBURG/DURBAN/ N17 SPRINGS, PROCEED STRAIGHT AND PASS HEIDELBERG, VILLIERS, WARDEN, HARRISMITH, ESCOURT, MOOI RIVER, HOWICK, PROCEED STRAIGHT AND TURN RIGHT INTO CITY STREET AT PETERMARITZBURG, PROCEED AND TURN LEFT INTO CHURCH STREET, PROCEED AND TURN RIGHT INTO R56, PROCEED STRAIGHT PASS RICHMOND, IXOPO,UMZIMKHULU DROP OFF AND PROCEED STRAIGHT TO KOKSATAD DROP OFF, PROCEED TO MATATIELE DROP OFF, AND RETURN TO KOKSTAD PROCEED AND JOIN N2 TOWARDS MT AYLIFF DROP OFF, MT FRERE DROP OFF, QUMBU DROP OFF, TSOLO DROP OFF PROCEED STRAIGHT INTO MADEIRA STREET, TURN LEFT INTO EAGLE STREET TEMPORALY ALLOCATED TAXI RANK, LOAD AND RETURN THE SAME ROUTE.

7.1.1.8. HAMMANSKRAAL MAIN TAXI RANK (Origin), Thabazimbi (Thabazimbi) (Destination) -

GPTSH(GSHTA)1208-INP(1001N15201JO10175864)FROM HAMMANSKRAAL TAXÍ RANK TO R101, PROCEED TURN LEFT AT BONACORD, PROCEED TURN RIGHT TO N4 ROAD PROCEED, TURN LEFT TO ROSLYN R566, TURN LEFT AGAIN, PROCEED ROSLYN, PROCEED STRAIGHT TO DE WILDT SETTLEMENT LOAD AND OFF LOAD, PROCEED TO BRITS AND TURN RIGHT AT R512, HENDRICVERVOED AVENUE, TURN RIGHT AT CROCODILE STREET TO BRITS TAXI RANK, LOAD AND OFF LOAD, RETURN SAME ROAD TO R566 PROCEED, TURN LEFT TO N4 ROAD PROCEED, OFF RAMP AT SUN CITY ROAD, PROCEED, TURN RIGHT TO MAJAKANENG ROAD, PROCEED AND TURN RIGHT AT FOUR WAY STOP, JOIN NORTHEM ROAD, PROCEED TILL NORTHEM TAXI RANK, LOAD AND OFF LOAD, RETURN SAME ROADS LOAD AND OFF LOAD, PROCEED TO THABAZIMBI TAXI RANK, LOAD AND OFF LOAD. RETURN SAME ROADS LOAD AND OFF LOAD.

7.1.1.9. MARABASTAD MAIN TAXI RANK (Origin), Umtata Main Rank (Destination) -GPTSH(GSHTA)1207A(1001IF30014B10178613)FROM MARABASTAD BAZAAR TAXI RANK LOAD, TURN LEFT TO SEVENTH STREET, TURN LEFT INTO BOOM STREET, TURN RIGHT TO SCHUBART STREET, TURN LEFT TO SKINNER STREET, TURN RIGHT TO PAUL KRUGER STREET, TURN RIGHT TO SCHEIDING STREET, PROCEED TO BOSMAN STREET, TURN LEFT TO JACOB MARIE LOAD AT BOSMAN STATION TAXI RANK, PROCEED ON JACOB MARIE AND TURN LEFT TO N1, PROCEED TO M1 SOUTH AND PROCEED TO JOIN N1. PROCEED AND PASS KROONSTAD, VENTERSBURG, WELKOM, PROCCED TO WYNBURG, PROCEED TO BLOEMFONTEIN, OFFRAMP AND JOIN N6, PROCEED TO RIEDERSBURG DROP OFF, PROCEED AND PASS SMITHFIELD, ROUXVILLE, ALIWAL NORTH DROP OFF ALL THE WAY, PROCEED AND TURN LEFT INTO R56, PROCEED TO LADYGREY, BARKLEY EAST PROCEED TO ELLIOT OFF RAMP ALL THE WAY, PROCEED TO ENGCOBO, TURN LEFT INTO R61, TURN RIGHT INTO MADEIRA STREET, TURN LEFT INTO EAGLE STREET TEMPORARY ALLOCATED TAXI RANK, OFFLOAD AND LOAD. RETURN BACK THE SAME ROUTE.

7.1.1.1 MARABASTAD MAIN TAXI RANK (Origin), Moria City (Polokwane Rural) (Destination) -GPTSH(GSHTA)1208A(1001IF520AI810178617)FROM MARABASTAD TAXI RANK LOAD, PROCEED AND TURN LEFT INTO SENTH STREET, TURN LEFT TO BOOM STREET, PROCEED AND TURN LEFT INTO PAUL KRUGER STREET, TURN RIGHT INTO ROSSLYN ROAD, TURN LEFT INTO R101, PROCEED AND TURN LEFT INTO HAMMANSKRAAL TAXI RANK, LOAD AND OFFLOAD, PROCEED TO JOIN N1 NORTH, PROCEED TO MOKOPANE TAXI RANK OFFLOAD, PROCEED AND JOIN N1 AGAIN TO POLOKWANE, OFFRAMP INTO GROBLER STREET, PROCEED STRAIGHT TO MORIA CITY AND RETURN BACK THE SAME ROUTE

7.1.1.1 MARABASTAD MAIN TAXI RANK (Origin), Postmasburg Taxi Rank (Destination) -GPTSH(GSHTA)1289INP(1001IF9001DM10181013)FROM MARABASTAD TAXI RANK, LOAD, PROCEED TO SEVENTH STREET, TURN RIGHT INTO BLOED
STREET, TURN RIGHTI INTO N1, TURN LEFT INTO N14 PROCEED STRAIGHT AND TURN RIGHT INTO KRUGERSDORP TO VENTERSDORP (N.WEST)PROCEED WITH N14 TO OLIFANTSHOEK, PROCEED STRAGHT TO POSTMASBURG TAXI RANK.
ALTINATIVE ROUTE: FROM N1 TURN LEFT INTO N12, PROCEED AND OFFRAMP INTO R54, PROCEED TO BLOEMHOFF, PROCEED STRAIGHT TO WARRENTON, PROCEED AND TURN RIGHT INTO R374 TO BAKLY WEST, TURN RIGHT INTO R31 TO KURUMAN, PROCEED TO POSTMASBURG TAXI RANK OFF-LOAD AND LOAD, RETURN BACK THE SAME ROUTE.
No. Route Description Route Name National Route Code Board Route Code Route Nodes Printed

1) AOGPGP0129259 2) GR MAKOPO 6610295645089	3) 104 BLOCK GG, SOSHANGUVE, PRETORIA, 0152		
2	Soshanguve Taxi Owners Association		
4) not available New OL	5) 1 x 15 (Seating)		
6)	Gazette Number: GPGTSHW954 (31 Jan 2020)		

7.1.) Proposed List of Routes

7.1.1.) Minibus taxi-type service

7.1.1.1. SOSHANGUVE RIETGAT MAIN TAXI RANK (Origin), GA-RANKUWA GEORGE MUKHARI HOSPITAL TAXI RANK (Destination) - GPTSHSOTOA3603(1000MW1000MP00051941)FROM SOSHANGUVE TRANSFER TAXI RANK, LOAD, PROCEED INTO COMMISSIONER STREET, PASS BUITEKANT STREET, PROCEED AND TURN LEFT AT WALTER'S GARAGE, LOAD AND OFFLOAD ALL THE WAY, TURN LEFT INTO LOVEDAY STREET, TURN RIGHT IN BETWEEN BLOCK C AND UX, PROCEED AND TURN LEFT INTO LUCAS MANGOPE HIGHWAY, PROCEED STRAIGHT INTO ZONE 16, PROCEED AND TURN LEFT INTO ZONE 1, TURN LEFT INTO GA-RANKUWA GEORGE MUKHARI HOSPITAL TAXI RANK, OFFLOAD AND LOAD.

RETURN BACK USING THE SAME ROUTE......UP UNTIL SOSHANGUVE TRANSFER TEMPORARY TAXI RANK.

7.1.1.2. SOSHANGUVE RIETGAT MAIN TAXI RANK (Origin), GA-RANKUWA GEORGE MUKHARI HOSPITAL TAXI RANK (Destination) - GPTSHSOTOA3604(1000MW1000MP00051942)FROM SOSHANGUVE TRANSFER TAXI RANK, LOAD, TURN RIGHT INTO BUITEKANT STREET,TURN RIGHT INTO RUTH FIRST STREET, LEFT INTO M17, PROCEED STRAIGHT BETWEEN BLOCK TT AND EXT 1, PASS M20, PROCEED STRAIGHT BETWEEN EXT 8 AND 11, AND

FUTURE EXT 15, OFFLOAD AND LOAD ALL THE WAY, TURN RIGHT INTO GA-RANKUWA/ GEORGE MUKHARI HOSPITAL TAXI RANK, OFFLOAD AND LOAD.

RETURN BACK THE SAME ROUTE ... UP UNTIL SOSHANGUVE RIETGAT MAIN TAXI RANK.

7.1.1.3. SOSHANGUVE RIETGAT MAIN TAXI RANK (Origin), PRETORIA BLOED STREET MAIN TAXI RANK (Destination) -GPTSHSOTOA3601(1000MW1001FJ00051943)FROM SOSHANGUVE RIETGART MAIN TAXI RANK, LOAD, TURN RIGHT INTO BUITEKANT STREET, PROCEED AND TURN LEFT INTO COMMISSIONER STREET, LOAD, PROCEED INTO R80, PROCEED AND WONDERPARK SHOPPING COMPLEX, PROCEED AND TURN RIGHT INTO D.F MALAN ROAD, LOAD AND OFFLOD, TURN LEFT INTO BOOM STREET, LOAD AND OFFLOAD, PROCEED AND TURN RIGHT INTO SCHUBBART STREET, LOAD AND OFFLOAD, TURN LEFT INTO VERMUELEN STREET, OFFLOAD AND LOAD, TURN LEFT INTO DU TOIT STREET, OFFLOAD AND LOAD, TURN RIGHT INTO BLOED STREET MAIN TAXI RANK. DROP OFF AND LOAD.

## RETURN ROUTE

FROM PRETORIA BLOED STREET MAIN TAXI RANK, LOAD, TURN RIGHT INTO BLOED STREET, RIGHT INTO D.F. MALAN, PROCEED ON THE SAME ROUTE AS TAKEN ON FORWARD JOURNEY.

7.1.1.4. SOSHANGUVE RIETGAT MAIN TAXI RANK (Origin), PRETORIA BLOED STREET MAIN TAXI RANK (Destination) -GPTSHSOTOA3601A4(1000MW1001MX00051945)FROM SOSHANGUVE REIGART MAIN TAXI RANK, LOAD, TURN LEFT INTO BUITEKANT STREET, PROCEED TO BLOCK BB, OFF LOAD AND LOAD, PROCEED TO BLOCK FF, LOAD AND OFF LOAD, PROCEED TO BLOCK NN, OFFLOAD AND LOAD, PROCEED TO BLOCK GG AND LL, OFFLOAD AND LOAD, PROCEED AND PASS MANGOPE HIGHWAY, PROCEED TO BLOCK JJ AND HH, LOAD AND OFFLOAD, PROCEED STRAIGHT BETWEEN APLA AND BLOCK HH.OFFLOAD AND LOAD, PROCEED STRAIGHT ALONGSIDE BLOCK HH AND ACA JOE, OFFLOAD AND LOAD, PROCEED TO KOPANONG POLICE STATION, OFFLOAD AND LOAD, PROCEED STRAIGHT ALONG BLOCK GG, OFFLOAD AND LOAD, PROCEED ALONG BLOCK FF, OFFLOAD AND LOAD, PROCEED ALONG BLOCK BB AND BLOCK DD, OFFLOAD AND LOAD, PROCEED STRAIGHT BETWEEN BLOCK AA AND CC, OFFLOAD AND LOAD, PROCEED TO BLOCK G AND F, OFFLOAD AND LOAD, PROCEED BETWEEN BLOCK F ND H, OFFLOAD AND LOAD, TURN LEFT INTO TOTAL GARAGE, OFF LOAD AND LOAD, TURN LEFT INTO COMMISSIONER STREET, OFFLOAD AND LOAD, PROCEED TO TRANSFER TAXI RANK, OFFLOAD AND LOAD, TURN RIGHT INTO R80, PROCEED AND PASS WONDERPARK SHOPPING COMPLEX, PROCEED AND TURN RIGHT INTO D.F MALAN ROAD, LOAD AND OFFLOD, TURN LEFT INTO BOOM STREET, LOAD AND OFFLOAD, PROCEED AND TURN RIGHT INTO SCHUBBART STREET, LOAD AND OFFLOAD, TURN LEFT INTO VERMUELEN STREET, OFFLOAD AND LOAD, PROCEED STRAIGHT AND TURN LEFT INTO BEATRICE STREET, OFFLOAD AND LOAD, TURN LEFT INTO SOUTSPANBERG ROAD, OFFLOAD AND LOAD, PROCEED INTO DR SALVAGE ROAD, TURN RIGHT INTO BLOED STREET, PROCEED AND TURN RIGHT INTO PRETORIA BLOED STREET MAIN TAXI RANK OFF LOAD AND LOAD.

#### RETURN ROUTE:

FROM PRETORIA BLOED STREETMAIN TAXI RANK, LOAD, TURN RIGHT INTO BLOED STREET, PROCEED AND TURN RIGHT INTO DF MALAN DRIVE, PROCEED ON SAME ROUTE AS TAKEN WHEN COMING, UP TO RIETGAT TAXI RANK.

7.1.1.5. SOSHANGUVE RIETGAT MAIN TAXI RANK (Origin), PRETORIA BLOED STREET MAIN TAXI RANK (Destination) -GPTSHSOTOA3601A1(1000MW1001MX00051946)ALTERNATIVE ROUTE:A1 FROM MABOPANE STATION REITGART TAXI RANK, LOAD, TURN LEFT INTO BUITEKANT STREET, TURN RIGHT INTO MASHAMAITE FOURWAY STOP, PROCEED TO BLOCK BB AND FF, LOAD AND OFFLOAD, PROCEED TO BLOCK KK, LOAD AND OFFLOAD, TURN LEFT INTO SOUTPAN ROAD,LOAD AND OFFLOAD, PROCEED AND TURN RIGHT INTO SOSHANGUVE BLOCK T, LOAD AND OFFLOAD, PROCEED TO BLOCK V, LOAD AND OFFLOAD, TURN RIGHT INTO LUCAS MANGOPE HIGHWAY, TURN LEFT INTO BLOCK W AND BLOCK P, LOAD AND OFFLOAD, TURN RIGHT BETWEEN BLOCK R, LOAD AND OFFLOAD, PROCEED TO BLOCK Y AND BLOCK P, LOAD AND OFFLOAD, TURN RIGHT BETWEEN BLOCK MM AND BLOCK P, LOAD AND OFFLOAD, TURN LEFT INTO M35 (SOUTPAN ROAD), LOAD AND OFFLOAD, PROCEED AND TURN LEFT INTO R566, LOAD AND OFFLOAD, TURN RIGHT INTO LAVENDER STREET, LOAD AND OFFLOAD, TURN LEFT INTO VOORTREKKER STREET, LOAD AND OFFLOAD, TURN RIGHT INTO DOCTOR SAVAGE ROAD, OFFLOAD AND LOAD, TURN RIGHT INTO PRETORIA BLOED STREET MAIN TAXI RANK. LOAD AND OFFLOAD.

# RETURN ROUTE

FROM BLOED STREET MAIN TAXI RANK. LOAD, TURN RIGHT INTO BLOED STREET, TURN RIGHT INTO VAN DER WALT STREET, TURN RIGHT INTO BOOM STREET, TURN LEFT INTO DOCTOR SAVAGE STREET, CONTINUE ON SAME ROUTE AS TAKEN WHEN COMING LOADING AND OFFLOADING FROM THIS POINT.

7.1.1.6. SOSHANGUVE RIETGAT MAIN TAXI RANK (Origin), PRETORIA BLOED STREET MAIN TAXI RANK (Destination) -GPTSHSOTOA3601A3(1000MW1001MX00051947)ALTERNATIVE ROUTE: A3 FROM SOSHANGUVE RIETGAT MAIN TAXI RANK, LOAD, TURN RIGHT INTO BUITEKANT STREET, PROCEED AND PASS COMMISSIONER STREET, TURN RIGHT INTO RUTH FIRST STREET, OFFLOAD AND LOAD, TURN LEFT INTO M17, OFFLOAD AND LOAD, PROCEED AND TURN LEFT INTO M20, PROCEED TO BLOCK XX, LOAD

AND OFFLOAD, AND TURN LEFT INTO R80, PROCEED AND TURN LEFT INTO BREMMER STREET, OFFLOAD ONLY, TURN LEFT INTO WILHELEM STREET, OFFLOAD ONLY, TURN LEFT INTO CLEREMONT STREET, OFFLOAD ONLY, TURN RIGHT INTO MOET STREET, OFFLOAD, TURN RIGHT INTO D.F MALAN STREET, OFFLOAD, TURN LEFT INTO BOOM STREET, OFFLOAD AND LOAD, PROCEED AND TURN RIGHT INTO BLOE STREET, PROCEED AND TURN RIGHT INTO BLOED STREET MAIN TAXI RANK, OFFLOAD AND LOAD.

#### RETURN ROUTE:

FORM PRETORIA BLOED STREET MAIN TAXI RANK, LOAD, TURN RIGHT INTO BLOED STREET, TURN RIGHT INTO D.F MALAN STREET,.....PROCEED ON THE SOME ROUTE AS TAKEN WHEN COMING, UP UNTIL SOSHANGUVE REITGAT MAIN TAXI RANK,

7.1.1.7. SOSHANGUVE RIETGAT MAIN TAXI RANK (Origin), PRETORIA BLOED STREET MAIN TAXI RANK (Destination) -GPTSHSOTOA3601A2(1000MW1001MX00051948)ALTERNATIVE ROUTE A2: FROM SOSHANGUVE RIETGAT MAIN TAXI RANK, LOAD, TURN RIGHT INTO BUITEKANT STREET, PROCEED AND PASS COMMISSIONER STREET, PROCEED ALONG SIDE BLOCK M, OFFLOAD AND LOAD, TURN RIGHT INTO RUTH FIRST, OFFLOAD AND LOAD, TURN LEFT INTO M17 CENTRAL HOUSE ROAD, OFF LOAD AND LOAD, PROCEEDAND TURN LEFT INTO M20 BETWEEN EXT.8 AND 3, PROCEED AND TURN RIGHT INTO M20, BETWEEN EXT.4.5, AND 9, PROCEED STRAIGHT INTO ROSSLYN, PASS R566 INTO DOREEN STREET, OFFLOAD AND LOAD, TURN LEFT INTO FIRST ROAD, TURN RIGHT INTO HENDRICH STREET, PROCEED AND ENTER WONERPARK SHOPPING COMPLEX, OFFLOAD AND LOAD, TURN LEFT INTO HENDRICH STREET, PROCEED AND TURN LEFT INTO R513, PROCEED STRAIGHT INTO PRETORIA NORTH, OFFLOAD AND LOAD, TURN LEFT DAN DE WIT NEL, OFFLOAD AND LOAD, TURN RIGHT INTO GERT MARITZ STREET, LOAD AND OFFLOAD, TURN LEFT INTO EMILY HOPHOUSE STREET, TURN RIGHT PRETORIA NORTH SHOPRITE CHECKERS TEMPORARY ALLOCATED TAXI RANK, OFFLOAD AND LOAD, TURN LEFT INTO FERT MARITZ STREET, TURN RIGHT INTO KOOS DE LA REY STREET, OFFLOAD AND LOAD, TURN LEFT INTO RACHEL DE BEER, PROCEED STRAIGHT INTO WONDERBOOM INFORMAL TAXI RANK, DROP OFF AND LOAD, PROCEED INTO PAUL KRUGER STREET, TURN LEFT INTO BOOM STREET, OFFLOAD ONLY, TURN RIGHT INTO ADRIES STREET, OFFLOAD ONLY, LEFT INTO VERMUELEN, OFFFLOAD ONLY, TURN LEFT INTO VAN DER WALT STREET, OFFLOAD ONLY, TURN RIGHT INTO BOOM STREET, OFFLOAD ONLY, TURN RIGHT INTO BLOED STREET, PROCEED AND TURN RIGHT INTO BLOED STREET TAXI RANK, OFFLOAD AND LOAD,

#### RETURN ROUTE:

FROM BLOED STREET MAIN TAXI RANK, LOAD, TURN RIGHT INTO BLOED STREET, TURN RIGHT INTO PAUL KRUGER STREET, PROCEED ON SAME ROUTE AS TAKEN WHEN COMING, UP UNTIL SOSHANGUVE REITGAT MAIN TAXI RANK.

7.1.1.8. SOSHANGUVE TRANSFER TEMPORARY TAXI RANK (Origin), WINTERVELD CHECKERS SHOPPING CENTRE (Destination) - GPTSHSOTOA3602(10010M12056F00052053)FROM SOSHANGUVE TRANSFER TEMPORARY TAXI RANK, LOAD, PROCEED STRAIGHT INTO COMMISSIONER STREET, OFFLOAD AND LOAD, PROCEED TO WALTER, OFFLOAD AND LOAD,PROCEED ALONG BLOCK E AND LEWATE POLICE STATION, OFFLOAD AND LOAD, PROCEED TO MAGATOE, OFFLOAD AND LOAD, PROCEED INTO CHECKERS SHOPPING CENTRE, OFFLOAD AND LOAD.

#### RETURN BACK USING THE SAME ROUTE.

7.1.1.9. SOSHANGUVE RIETGAT MAIN TAXI RANK (Origin), WONDERPARK SHOPPING COMPLEX TAXI RANK (Destination) - GPTSH(SOTOA)3607.A1(10010K1001UM00055570)FROM SOSHANGUVE RIETGAT MAIN TAXI RANK, LOAD, TURN RIGHT INTO BUITEKANT STREET, PROCEED AND PASS COMMISSIONER STREET, PROCEED ALONG SIDE BLOCK M, OFFLOAD AND LOAD, PROCEED STAIGHT BETWENN BLOCK UU AND WW, OFFLOAD AND LOAD. TURN LEFT INTO M20, TURN RIGHT INTO BLOCK XX, PROCEED INTO BLOCK XX INFORMAL TAXI RANK, LOAD AND OFFLOAD, PROCEED AND TURN LEFT INTO M20, TURN LEFT INTO M20 BETWEEN EXT.4,5, AND 9, PROCEED STRAIGHT INTO TURN RIGHT INTO PIET PRETORIUS STREET, TURN RIGHT INTO ROSSLYN TAXI RANK, LOAD AND OFFLOAD, PROCEED AND TURN RIGHT INTO PIET PRETORIUS STREET, TURN LEFT INTO ROSSLYN TAXI RANK, LOAD AND OFFLOAD, PROCEED AND TURN RIGHT INTO PIET PRETORIUS STREET, TURN LEFT INTO R566, TURN RIGHT INTO DOREEN STREET, OFFLOAD AND LOAD, TURN LEFT INTO FIRST ROAD, TURN RIGHT INTO HENDRICH STREET, PROCEED AND ENTER WONERPARK SHOPPING COMPLEX INFORMAL TAXI RANK. OFFLOAD AND LOAD.

# RETURN USING SAME ROUTE

7.1.1.1 SOSHANGUVE RIETGAT MAIN TAXI RANK (Origin), ALL LOCAL OPERATIONS (Destination) -GPTSH(SOTOA)3608(1001OK1001UN00055571)FROM ALL SECTIONS OF SOSHNGUVE i.e. BLOCKS AA, BB, CC, DD, FF, GG, HH, JJ, KK, MM, NN, SS, TT, XX, UU, YY, WW, F, G, L, M, N, P, R, S, T, U, V, W, X, Y AND EXTENSIONS 1 – 13 AND ALL FUTURE EXTENSIONS AND RETURN. 5) 1 x 15 (Seating)

- 1) AOGPGP0129259 2) DANS LAZARUS KHOTHETSU 4 CHILOANE 6308195631081
- 3) 4184 DIPOMPONG SECTION MAJANENG, TEMBA, TSHWANE, 0407 HAMMANSKRAAL TAXI ORGANISATION

Gazette Number: GPGTSHW954 (31 Jan 2020)

- 6)
- 7.1.) Proposed List of Routes
- 7.1.1.) Minibus taxi-type service
- 7.1.1.1. HAMMANSKRAAL/(TEMBA CITY) MAIN TAXI RANK (Origin), PRETORIA BLOED STREET RETAIL PARK MAIN TAXI RANK (Destination) - GPTSHHATO1401A2(1000NU1001K100051772)ALTERNATIVE ROUTE: A2 FROM TEMBA CITY\HAMMANSKRAAL MAIN TAXI RANK, LOAD, TURN RIGHT INTO MABOPANE ROAD, PROCEED AND TURN LEFT INTO JUBILEE ROAD, PROCEED INTO KANANA, LOAD ONLY, PROCEED TO MOTSUMI BUSH CAMP, LOAD, TURN RIGHT INTO R101 SOUTH, PROCEED TO PETRONELLA, OFFLOAD AND LOAD, PROCEED TO VASFONTEIN, OFFLOAD AND LOAD, PROCEED TO PYRAMID, OFFLOAD AND LOAD, PROCEED TO BON ACCORD, LOAD AND OFFLOAD, PROCEED INTO LAVENDER ROAD, LOAD AND OFFLOAD, TURN LEFT INTO PAUL KRUGER OR MANSFIELD AVENUE, PROCEED AND TURN LEFT BOOM STREET, TURN RIGHT PRINSLOO STREET, OFFLOAD ONLY, TURN LEFT INTO SCHOEMAN STREET, OFFLOAD ONLY, PROCEED AND TURN LEFT INTO BEATRIX STREET, OFFLOAD ONLY, PROCEED INTO PROES STREET, OFFLOAD, TURN RIGHT DU TOIT STREET, PROCEED INTO BLOED STREET, TURN RIGHT INTO VAN DER WALT STREET, PROCEED AND TURN LEFT INTO BLOED STREET RETAIL PARK MAIN TAXI RANK.OFFLOAD AND LOAD.

# **RETURN ROUTE:**

FROM BLOED STREET RETAI PARK MAIN TAXI RANK, LOAD, TURN RIGHT INTO BLOED STREET, TURN RIGHT INTO PAUL KRUGER STREET/MANSFIELD, PROCEED AND TURN RIGHT INTO ONDERSTEPOORT ROAD, PROCEED AND TURNLEFT INTO R101, OFFLOADING AND LOADING, PROCEED TO BON ACCORD, OFFLOAD AND LOAD, PROCEED TO PYRAMID, OFFLOAD AND LOAD, PROCEED TO VASFONTEIN, OFFLOAD AND LOAD, PROCEED TO PETRONELLA, OFFLOAD AND LOAD, PROCEED AND TURN LEFT INTO MOTSUMI BUSH CAMP ROAD, PROCEED AND TURN RIGHT INTO MABOPANE ROAD, OFFLOAD ONLY, PROCEED TO JUBILEE ROAD, OFFLOAD, TURN RIGHT INTO MABOPANE ROAD, PROCEED AND TURN LEFT INTO HAMMANSKRAAL/TEMBA CITY MAIN TAXI RANK. OFFLOAD AND LOAD.

7.1.1.2. HAMMANSKRAAL/(TEMBA CITY) MAIN TAXI RANK (Origin), PRETORIA BLOED STREET RETAIL PARK MAIN TAXI RANK (Destination) - GPTSHHATO1401A1(1000NU1001K100051773)ALTERNATIVE: A1 FROM HAMMANSKRAAL/TEMBA CITY MAIN TAXI RANK, LOAD, TURN RIGHT INTO MABOPANE ROAD, PROCEED AND TURN LEFT INTO JUBILEE ROAD, LOAD ONLY, TURN LEFT INTO KUDUBE ROAD, PROCEED AND PASS HAMMANSKRAAL POLICE STATION, TURN RIGHT INTO R101, DO NOT LOAD UP TO DOUGLAS RENS STREET, PROCEED TO PETRONELLA, OFFLOAD AND LOAD, PROCEED TO VASFONTEIN, OFFLOAD AND LOAD, PROCEED TO PYRAMID, OFFLOAD AND LOAD, PROCEED TO BON ACCORD, OFFLOAD AND LOAD, PROCEED AND TURN LEFT INTO VOORTREKKER ROAD, PROCEED AND INTO HENDRIK VERWOERD ROAD, TURN RIGHT INTO SOUTPAN ROAD, OFFLOAD ONLY, PROCEED INTO BLOED STREET, PROCEED AND TURN RIGHT INTO VAN DER WALT STREET, PROCEED AND TURN LEFT INTO PRETORIA BLOED STREET RETAIL PARK MAIN TAXI RANK, OFFLOAD AND LOAD.

#### **RETURN ROUTE:**

FROM PRETORIA BLOED STREET RETAIL PARK MAIN TAXI RANK, LOAD, TURN RIGHT INTO BOOM STREET, PROCEED AND TURN LEFT INTO DOCTOR SAVAGE ROAD, PROCEED INTO SOUTPAN ROAD, TURN LEFT INTO VOORTREKKER ROAD, PROCEED LOADING, PROCEED AND JOIN LAVENDER ROAD, PROCEED INTO R101, OFFLOADING AND LOADING, PROCEED TO BON ACCORD, OFFLOAD AND LOAD, PROCEED TO PYRAMID, OFFLOAD AND LOAD, PROCEED TO VASFONTEIN, OFFLOAD AND LOAD, PROCEED TO PETRONELLA, OFFLOAD AND LOAD, PROCEED AND TURN LEFT INTO DOUGLASRENS ROAD, PROCEED AND TURN LEFT INTO KOPANONG TAXI RANK, OFFLOAD ONLY, PROCEED INTO HERMAN STREET, TURN LEFT INTO KUDUBE ROAD, OFFLOAD ONLY, PROCEED AND TURN LEFT INTO JUBILLE ROAD, OFFLOAD ONLY, TURN RIGHT INTO TEMBA CITY\ HAMMANSKRAAL MAIN TAXI RANK. DROP OFF AND LOAD.

7.1.1.3. HAMMANSKRAAL MAIN TAXI RANK (Origin), KEKANA GARDENS TEMPORARY ALLOCATED TAXI RANK (Destination) - GPTSHHATO1405(1000NU1204R300051774)FROM HAMMANSKRAAL MAIN TAXI RANK, LOAD, TURN RIGHT INTO HERMAN STREET, PROCEED AND PASS MANDELA SETTLEMENT, PROCEED AND TURN LEFT INTO RUS DE VENTER ROAD, TURN LEFT INTO KEKANA GARDENS FARM JR90, PORCEED TO DEWITSKRAAL, LOAD AND OFFLOAD.

RETURN USING SAME ROUTE.

7.1.1.4. HAMMANSKRAAL MAIN TAXI RANK (Origin), GERMISTON STATION MAIN TAXI RANK (Destination) -GPTSHHATO1406(1000NU1001MM10051775)FROM HAMMANSKRAAL MAIN TAXI RANK, LOAD, TURN RIGHT INTO

<sup>4)</sup> not available New OL

HERMAN STREET, PROCEED AND TURN RIGHT INTO N1 SOUTH, PROCEED AND TURN LEFT INTO R21, PROCEED TO KALFONTEIN OLD ROAD, PROCEED TO KAALFONTEIN STATION, OFFLOAD ONLY, PROCEED TO KEMPTON PARK, OFFLOAD ONLY, PROCEED INTO R24, PROCEED TO GERMISTON STATION, DROP OFF AND LOAD.

RETURN USING SAME ROUTE LOAD ON RETURN ON ALL OFFLOADING POINTS ON FORWARD JOURNEY.

7.1.1.5. HAMMANSKRAAL/(TEMBA CITY) MAIN TAXI RANK (Origin), MENLYN SHOPPING CENTRE MAIN TAXI RANK (Destination) - GPTSHHATO1403(1000NU1000M800051776)FROM HAMMANSKRAAL/ TEMBA CITY MAIN TAXI RANK, LOAD, TURN RIGHT INTO MABOPANE ROAD, PROCEED AND TURN LEFT INTO JUBILEE ROAD, LOAD ONLY, TURN LEFT INTO KUDUBE ROAD, PROCEED AND PASS HAMMANSKRAAL POLICE STATION, TURN RIGHT INTO R101, DO NOT LOAD UP TO DOUGLAS STREET, PROCEED TO PETRONELLA, OFFLOAD AND LOAD, PROCEED TO VASFONTEIN, OFFLOAD AND LOAD, TURN LEFT INTO WALLMANSTHALL ROAD, LOAD AND OFFLOAD, TURN RIGHT INTO N1 SOUTH, PROCEED AND OFFRAMP INTO WALLMANSTHALL PETROPORT, OFFLOAD AND LOAD, PROCEED BACK INTO N1 SOUTH, PROCEED AND TURN LEFT INTO ATTURBURY ROAD, PROCEED AND ENTER MENLYN SHOPPING MALL MAIN TAXI RANK, OFFLOAD LOAD.

RETURN ROUTE:

FROM MENLYN SHOPPING CENTER MAIN TAXI RANK, LOAD, TURN LEFT INTO ATTERBURY, TURN LEFT INTO N1 NORTH, PROCEED AND OFFRAMP LEFT INTO ZAMBEZI ROAD, LOAD AND OFFLOAD, TURN RIGHT INTO R101, OFFLOAD AND LOAD, PROCEED TO BON ACCORD, OFFLOAD AND LOAD, PROCEED TO PYRAMID, OFFLOAD AND LOAD, PROCEED TO VASFONTEIN, OFFLOAD AND LOAD, PROCEED AND TURN LEFT INTO DOUGLASRENS ROAD, PROCEED AND TURN LEFT INTO KOPANONG TAXI RANK, OFFLOAD ONLY, PROCEED INTO HERMAN STREET, TURN LEFT INTO R101, PROCEED AND TURN LEFT INTO KUDUBE ROAD, OFFLOAD ONLY, PROCEED AND TURN LEFT INTO JUBILLE ROAD, OFFLOAD ONLY, TURN RIGHT INTO JUBILLE ROAD, OFFLOAD ONLY, TURN RIGHT INTO JUBILLE ROAD, OFFLOAD ONLY, TURN RIGHT INTO MABOPANE ROAD, PROCEED AND TURN LEFT INTO HABOPANE ROAD, PROCEED AND TURN LEFT INTO HABOPANE ROAD, OFFLOAD ONLY, PROCEED AND TURN LEFT INTO JUBILLE ROAD, OFFLOAD ONLY, TURN RIGHT INTO JUBILLE ROAD, OFFLOAD ONLY, TURN RIGHT INTO MABOPANE ROAD, PROCEED AND TURN LEFT INTO HABOPANE ROAD, PROCEED AND TURN LEFT INTO HABOPANE ROAD, OFFLOAD ONLY, PROCEED AND TURN LEFT INTO JUBILLE ROAD, OFFLOAD ONLY, TURN RIGHT INTO JUBILLE ROAD, OFFLOAD ONLY, PROCEED AND TURN LEFT INTO HABOPANE ROAD, PROCEED AND TURN LEFT INTO HABOPA

7.1.1.6. HAMMANSKRAAL/(TEMBA CITY) MAIN TAXI RANK (Origin), PRETORIA BLOED STREET RETAIL PARK MAIN TAXI RANK (Destination) - GPTSHHATO1401(1000NU1001K100051777)FROM HAMMANSKRAAL/TEMBA CITY MAIN TAXI RANK, LOAD, TURN LEFT INTO DOUGLASRENS ROAD, PROCEED AND TURN RIGHT INTO R101, PROCEED TO PETRONELLA, OFFLOAD AND LOAD, PROCEED TO VASFONTEIN, OFFLOAD AND LOAD, PROCEED TO PYRAMID, OFFLOAD AND LOAD, PROCEED TO BON ACCORD, LOAD AND OFFLOAD, PROCEED INTO LAVENDER ROAD, LOAD AND OFFLOAD, TURN LEFT INTO PAUL KRUGER OR MANSFIELD AVENUE, PROCEED AND TURN LEFT BOOM STREET, TURN RIGHT ANDRIES STREET, OFFLOAD ONLY, TURN RIGHT SCHEIDING STREET, OFFLOAD ONLY PROCEED TO BOSMAN STATION, OFFLOAD ONLY, PROCEED INTO BOSMAN STREET, TURN RIGHT BOOM STREET, PROCEED AND TURN RIGHT INTO BLOED STREET RETAIL PARK MAIN TAXI RANK.OFFLOAD AND LOAD.

## **RETURN ROUTE**

FROM PRETORIA BLOED STREET RETAIL PARK MAIN TAXI RANK, LOAD, TURN RIGHT INTO BLOED STREET, PROCEED AND TURN RIGHT INTO PAUL KRUGER STREET, PROCEED AND TURN RIGHT INTO ONDERSTEPOORT ROAD (R566), TURN LEFT INTO R101, PROCEED TO BON ACCORD, LOAD AND OFFLOAD, PROCEED TO PYRAMID, OFFLOAD AND LOAD, PROCEED TO PETRONELLA, OFFLOAD AND LOAD, PROCEED AND TURN LEFT INTO DOUGLASRENS ROAD, TURN LEFT INTO KOPANONG TAXI RANK IN HAMMANSKRAAL, OFFLOAD ONLY, PROCEED INTO HERMAN STREET, TURN LEFT INTO R101, PROCEED AND TURN LEFT INTO KUDUBE AVENUE, OFFLOAD ONLY, PROCEED AND TURN RIGHT INTO JUBILEE ROAD, PROCEED AND TURN RIGHT INTO MABOPANE ROAD, PROCEED AND TURN LEFT TO ENTER TEMBA CITY/HAMMANSKRAAL MAIN TAXI RANK, OFFLOAD AND LOAD.

7.1.1.7. HAMMANSKRAAL/(TEMBA CITY) MAIN TAXI RANK (Origin), DENNEBOOM STATION MAIN TAXI RANK (Destination) - GPTSHHATO1402(1000NU1000PM00051778)FROM HAMMANSKRAAL/TEMBA CITY MAIN TAXI RANK, LOAD, TURN RIGHT INTO MABOPANE ROAD, PROCEED AND TURN LEFT INTO JUBILEE ROAD, LOAD ONLY, TURN LEFT INTO KUDUBE ROAD, PROCEED AND PASS HAMMANSKRAAL POLICE STATION, TURN RIGHT INTO R101, DO NOT LOAD UP TO DOUGLAS STREET, PROCEED TO PETRONELLA, OFFLOAD AND LOAD, PROCEED TO VASFONTEIN, OFFLOAD AND LOAD, TURN LEFT INTO WALLMANSTHALL ROAD, LOAD AND OFFLOAD, TURN RIGHT INTO N1 SOUTH, PROCEED AND OFFRAMP INTO WALLMANSTHALL PETROPORT, OFFLOAD AND LOAD, PROCEED BACK INTO N1 SOUTH, PROCEED AND OFFRAMP LEFT INTO ZAMBEZI ROAD, TURN RIGHT INTO KOOS DE LAREY ROAD, TURN RIGHT INTO BAVIANSPOORT ROAD OFFLOAD ONLY, PROCEED TO EASTLYN TAXI RANK, OFFLOAD ONLY, AND TURN LEFT INTO STORMVOEL ROAD, PROCEED INTO TSAMAYA ROAD, TURN RIGHT INTO WATLOO ROAD, PROCEED AND TURN RIGHT INTO ZASM STREET, PROCEED AND ENTER INTO DENNEBOOM TAXI RANK, OFFLOAD AND LOAD.

## **RETURN ROUTE:**

FROM DENNEBOOM STATION MAIN TAXI RANK, LOAD, TURN LEFT INTO ZASM ROAD , TURN LEFT INTO

WATLOO ROAD AND TURN LEFT INTO TSAMAYA ROAD ,PROCEED INTO STORMVOEL ROAD , TURN RIGHT INTO BAVIANSPOORT ROAD, TURN LEFT INTO EASTLYN TAXI RANK, LOAD ONLY, PROCEED AND TURN RIGHT INTO BAVIANSPOORT ROAD, TURN RIGHT INTO STORMVOEL ROAD, TURN RIGHT TOWARDS NI NORTH AND LOAD, PROCEED INTO N1 NORTH, PROCEED AND OFFRAMP INTO WALLMANSTHALL PETROPORT, OFFLOAD AND LOAD, PROCEED BACK ONTO N1 NORTH, PROCEED AND OFFRAMP LEFT INTO WALLMANSTHALL ROAD, TURN RIGHT INTO R101, PROCEED TO VASFONTEIN, OFFLOAD AND LOAD, PROCEED TO PETRONELLA, OFFLOAD AND LOAD, PROCEED AND TURN LEFT INTO DOUGLASRENS ROAD, PROCEED AND ENTER KOPANONG TAXI RANK, OFFLOAD ONLY, PROCEED INTO HERMAN STREET, TURN LEFT INTO R101, PROCEED AND TURN LEFT INTO KUDUBE ROAD, OFFLOADING ONLY, TURN RIGHT INTO JUBILEE ROAD, OFFLOAD ONLY, PROCEED AND TURN RIGHT INTO MABOPANE ROAD, OFFLOAD ONLY ALONG THE WAY, PROCEED AND TURN LEFT INTO TEMBA CITY/HAMMANSKRAAL MAIN TAXI RANK.

7.1.1.8. HAMMANSKRAAL(TEMBA CITY/KOPANONG) (Origin), PRETORIA(MARABASTAD/BELLE OMBRE) MAIN TAXI RANK (Destination) - GPTSHHATO1407(1000NU1001K100051779)FROM TEMBA CITY/HAMMANSKRAAL MAIN TAXI RANK, LOAD, TURN LEFT OR RIGHT INTO MABOPANE ROAD, TURN LEFT INTO JUBILEE ROAD, PROCEED OFFLOADING AND LOADING, TURN LEFT KUDUBE ROAD, TURN RIGHT INTO R101, PROCEED TO PETRONELLA, OFFLOAD AND LOAD, PROCEED TO VASFONTEIN, OFFLOAD AND LOAD, PROCEED TO PYRAMID, OFFLOAD AND LOAD, PROCEED TO BON ACCORD, OFFLOAD AND LOAD, PROCEED INTO LAVENDER STREET, TURN RIGHT INTO ONDERSTEPOORT ROAD, TURN LEFT INTO PAUL KRUGER STREET, OFFLOAD ONLY, PROCEED TO WONDERBOOM STATION, OFFLOAD ONLY, PROCEED AND TURN RIGHT INTO DF MALAN DRIVE, OFFLOAD ONLY, PROCEED AND TURN LEFT INTO BOOM STREET, OFFLOAD ONLY, PROCEED AND TURN LEFT INTO POTGITER STREET, PROCEED AND ENTER BELLE OMBRE MAIN TAXI RANK, OFFLOAD AND LOAD.

# RETURN ROUTE:

FROM PRETORIA MARABASTAD/BELLE OMBRE MAIN TAXI RANK, LOAD, TURN RIGHT INTO SCHUBART STREET, TURN LEFT INTO BOOM STREET, PROCEED AND TURN LEFT INTO PAUL KRUGER STREET, PROCEED WITH PAUL KRUGER STREET OR MANSFIELD STREET, OFFLOAD AND LOAD, PROCEED AND TURN RIGHT INTO ONDERSTEPOORT ROAD (R566), TURN LEFT INTO R101, LOAD AND OFFLOAD, PROCEED TO BON ACCORD, OFFLOAD AND LOAD, PROCEED TO PYRAMID, OFFLOAD AND LOAD, PROCEED TO VASFONTEIN, OFFLOAD AND LOAD, PROCEED TO PETRONELLA, OFFLOAD AND LOAD, PROCEED AND TURN LEFT INTO DOUGLASRENS STREET, PROCEED AND ENTER KOPANONG TAXI RANK, OFFLOAD ONLY, PROCEED INTO HERMAN STREET, TURN LEFT INTO R101, PROCEED AND TURN LEFT INTO KUDUBE ROAD, OFFLOAD, PROCEED AND TURN RIGHT INTO JUBILLE ROAD, OFFLOAD ONLY, PROCEED OFFLOADING AND TURN RIGHT INTO MABOPANE ROAD, OFFLOAD ONLY, PROCEED AND ENTER HAMMANSKRAAL/TEMBA CITY MAIN TAXI RANK. OFFLOAD AND LOAD.

7.1.1.9. PRETORIA BLOED STREET RETAIL PARK MAIN TAXI RANK (Origin), Marapyane (Dr J S Moroka Rural) (Destination) - GPTSHHATO1404INP(1001MX8201M610051891)FROM PRETORIA BLOED STREET RETAIL PARK MAIN TAXI RANK, LOAD, TURN RIGHT INTO BOOM STREET, TURN LEFT INTO DOCTOR SAVAGE ROAD, PROCEED INTO SOUTPAN ROAD, PROCEED AND TURN LEFT INTO C.R SWART ROAD, TURN RIGHT INTO STORMVOEL ROAD, TURN LEFT INTO N1 NORTH, PROCEED AND TURN LEFT INTO WALLMANSTHALL PETROPORT, DROP OFF AND LOAD, PROCEED BACK INTO N1 NORTH, PROCEED AND OFFRAMP LEFT INTO HERMAN STREET, TURN LEFT INTO RUS DE VENTER ROAD, PROCEED AND TURN LEFT INTO PIENAAS RIVIER ROAD, TURN RIGHT INTO PANKOP ROAD, OFFLOAD, PROCEED TO PHAKE 1, OFFLOAD ONLY, PROCEED TO PHAKE 2, OFFLOAD ONLY, PROCEED TO MAMETLAKE, OFFLOAD ONLY, PROCEED AND TURN INTO NOKANENG ROAD, OFFLOAD ONLY, PROCEED TO SEABE, DROP OFF ONLY, PROCEED TO GREENSIDE, OFFLOAD ONLY, PROCEED AND TURN RIGHT INTO MARAPYANE MAIN TAXI RANK. OFFLOAD AND LOAD

#### RETURN ROUTE:

FROM MARAPYANE MAIN TAXI RANK, LOAD, TURN LEFT INTO MARAPYANE ROAD, PROCEED TO GREENSIDE, LOAD, PROCEED TO SEABE, LOAD, PROCEED TO NOKANENG, LOAD, PROCEED AND TURN RIGHT INTO MAMETHLAKE ROAD, LOAD, PROCEED TO PHAKE 2, LOAD AND OFFLOAD, PROCEED TO PHAKE 1, LOAD AND OFFLOAD, PROCEED TO PANKOP, LOAD AND OFFLOAD, PROCEED AND TURN LEFT INTO PINAS RIVIER ROAD, PROCEED AND TURN RIGHT INTO RUS DE VENTER ROAD, PROCEED AND TURN LEFT INTO PINAS RIVIER ROAD, PROCEED TO AND TURN RIGHT INTO RUS DE VENTER ROAD, PROCEED AND OFFRAMP INTO WALLMANSTHALL PETROPORT, OFFLOAD AND LOAD, PROCEED BACK ONTO N1 SOUTH, PROCEED AND OFFRAMP RIGHT INTO SOUTPAN ROAD, OFFLOAD ONLY, PROCEED INTO C.R SWART ROAD, TURN RIGHT INTO SOUTPAN ROAD, OFFLOAD ONLY, PROCEED AND TURN LEFT INTO HEMALTON ROAD, OFFLOAD ONLY, TURN RIGHT INTO PROES STREET, OFFLOAD ONLY, TURN RIGHT INTO VAN DER WALT STREET, OFFLOAD ONLY, PROCEED AND TURN LEFT INTO VAN DER WALT STREET, OFFLOAD ONLY, PROCEED AND TURN LEFT INTO VAN DER WALT STREET, OFFLOAD ONLY, PROCEED AND TURN LEFT INTO VAN DER WALT STREET, OFFLOAD ONLY, PROCEED AND TURN RIGHT INTO VAN DER WALT STREET, OFFLOAD ONLY, PROCEED AND TURN RIGHT INTO VAN DER WALT STREET, OFFLOAD ONLY, PROCEED AND TURN RIGHT INTO VAN DER WALT STREET, OFFLOAD ONLY, PROCEED AND TURN RIGHT INTO VAN DER WALT STREET, OFFLOAD ONLY, PROCEED AND TURN RIGHT INTO VAN DER WALT STREET, OFFLOAD ONLY, PROCEED AND TURN RIGHT INTO VAN DER WALT STREET, OFFLOAD ONLY, PROCEED AND TURN RIGHT INTO VAN DER WALT STREET, OFFLOAD ONLY, PROCEED AND TURN RIGHT INTO VAN DER WALT STREET, OFFLOAD ONLY, PROCEED AND TURN RIGHT INTO VAN DER WALT STREET, OFFLOAD ONLY, PROCEED AND TURN RIGHT INTO VAN DER WALT STREET, OFFLOAD ONLY, PROCEED AND TURN RIGHT INTO VAN DER WALT STREET, OFFLOAD ONLY, PROCEED AND TURN RIGHT INTO VAN DER WALT STREET, OFFLOAD ONLY, PROCEED AND TURN RIGHT INTO VAN DER WALT STREET, OFFLOAD ONLY, PROCEED AND TURN RIGHT INTO VAN DER WALT STREET, OFFLOAD ONLY, PROCEED AND TURN RIGHT INTO VAN DER WALT STREET, OFFLOAD ONLY, PROCEED AND TURN RIGHT INTO VAN DE

7.1.1.1 PRETORIA BLOED STREET RETAIL PARK MAIN TAXI RANK (Origin), Makapanstad Taxi Rank (Destination) -GPTSHHATO1408INP(1001MX60011H10051892)FROM PRETORIA BLOED STREET RETAIL PARK MAIN TAXI RANK, LOAD, TURN RIGHT INTO BLOED STREET, TURN RIGHT INTO PAUL KRUGER STREET, PROCEED AND TURN LEFT INTO ONDERSTEPOORT ROAD, TURN RIGHT INTO SOUTPAN ROAD, PROCEED AND PASS SOSHANGUVE BLOCK XX, PROCEED TO MOTLE VILLAGE OFFLOAD ONLY, PROCEED MOEKA, OFFLOAD,

PROCEED TO SWARTDAM, OFFLOAD, TURN LEFT INTO HAMMANSKRAAL ROAD, OFFLOAD, TURN LEFT INTO MAKAPANSTAD TAXI RANK. DROP OFF AND LOAD.

RETURN ROUTE:

FROM MAKAPANSTAD MAIN TAXI RANK, LOAD, TURN RIGHT INTO SWARTDAM ROAD, LOAD, PROCEED TO MOEKA, LOAD, PROCEED TO MOTLE, LOAD, PROCEED AND PASS SOSHANGUVE BLOCK XX, PROCEED AND TURN LEFT INTO ONDERSTEPOORT, OFFLOAD, TURN RIGHT INTO PAUL KRUGER STREET, OFFLOAD, PROCEED AND TURN LEFT INTO BOOM STREET, PROCEED AND TURN RIGHT INTO BLOED STREET RETAIL PARK MAIN TAXI RANK.LOAD AND OFFLOAD.

7.1.1.1 BLOED STREET TAXI RANK (Origin), Warmbad (Warmbad) (Destination) -GPTSHHATO1409INP(1001055201KC10051893)FROM PRETORIA BLOED STREET RETAIL PARK MAIN TAXI RANK, LOAD, TURN RIGHT INTO BLOED STREET, PROCEED AND TURN RIGHT INTO PAUL KRUGER STREET, PROCEED AND TURN RIGHT ONDERSTEPOORT ROAD, TURN LEFT INTO R101, PROCEED TO BON ACCORD, LOAD AND OFFLOAD, PROCEED TO PYRAMID, LOAD AND OFFLOAD, PROCEED TO VAFONTEIN, LOAD AND OFFLOAD, PROCEED TO PETRONELLA, LOAD AND OFFLOAD, PROCEED AND PASS HAMMANSKRAAL, PROCEED AND PASS MAROKULUNG VILLAGE, PROCEED AND PASS CAROUSELVILLE, PROCEED TO PIENAARSRIVIER, OFFLOAD, PROCEED TO RADIUM, OFFLOAD, PROCEED TO WARMBAD AND TURN LEFT INTO VOORTREKKER ROAD, TURN LEFT INTO BELLA BELLA MAIN TAXI RANK, OFFLOAD AND LAOD.

RETURN USING SAME ROUTE:

7.1.1.1 PRETORIA BLOED STREET RETAIL PARK MAIN TAXI RANK (Origin), Makapanstad Taxi Rank (Destination) -GPTSHHATO1408A1INP(1001MX60011H10051894)ALTERNATIVE ROUTE: A1 FROM PRETORIA BLOED STREET RETAIL PARK MAIN TAXI RANK, LOAD, TURN RIGHT INTO BLOED STREET, PROCEED AND TURN RIGHT INTO PAUL KRUGER STREET, PROCEED ON PAUL KRUGER/MANSFIELD AVENUE, TURN RIGHT INTO ONDERSTEPOORT ROAD (R566), TURN LEFT INTO R101, PROCEED AND PASS BON ACCORD, PASS PYRAMID, PASS VAFONTEIN, PASS PETRONELLA, PASS HAMMANSKRAAL, TURN LEFT INTO, KUDUBE ROAD, PROCEED AND PASS HAMMANSKRAAL POLICE STATION, PASS KANANA, TURN RIGHT INTO MAKAPANSTAD ROAD, PROCEED AND PASS TEMBA EXTENSION D, PROCEED AND PASS MAJANENG, PROCEED AND PASS BOSPLAAS WEST, OFFLOAD, PROCEED TO DANHOUSE, OFFLOAD, PROCEED DERTIG, OFFLOAD, PROCEED TO LEFATHLENG, OFFLOAD ONLY, PROCEED TO MATHIBESTAD, OFFLOAD, PROCEED TO MAKAPANSTAD, OFFLOAD, PROCEED AND ENTER MAKAPANSTAD MAIN TAXI RANK, OFFLOAD AND LOAD

RETURN USING THE SAME ROUTE.

7.1.1.1 HAMMANSKRAAL MAIN TAXI RANK (Origin), Kwamahlanga (Destination) -

GPTSHHATO1410INP(1001N18100BA10051895)FROM HAMMANSKRAAL MAIN TAXI RANK, LOAD, TURN RIGHT INTO DOUGLARENS ROAD, TURN RIGHT INTO HERMAN STREET, TURN LEFT INTO R101, PROCEED INTO PIENAARSRIVIER ROAD, TURN RIGHT INTO RAS DE VENTE ROAD, PROCEED AND TURN RIGHT INTO BRONKHONSPRUIT ROAD, TURN LEFT INTO MOLOTO ROAD, PROCEED AND TURN LEFT INTO KWA-MHLANGA MAIN TAXI RANK, OFFLOAD AND LOAD.

RETURN USING SAME ROUTE

1) AOGPGP0129261 2) KM Maimane 580718587708 6	3) 395 BLOCK BB, SOSHANGUVE, TSHWANE, 0152 MABOPANE WINTERVELDT KLIPGAT TAXI ASSOCIATION
4) not available New OL	5) 1 x 15 (Seating)
6)	Gazette Number: GPGTSHW954 (31 Jan 2020)
<ul><li>7.1.) Proposed List of Routes</li><li>7.1.1.) Minibus taxi-type service</li></ul>	
Rank(Pretoria)From various parts of Winterve	79076)Mabopane railway Station Taxi Rank(Brits) Bloed Street Taxi eldt and Mabopane through Sun valley,M17 into Ruth First into R80 nont street to Moot street, DF Malan street,Schubart street,Vermuelen

ALTERNATIVE 1 From Mabopane to Pretoria through Sun valley,M17 into Ruth First join Bremmer street into Wellen street connecting Claremont street to Moot street,DF Malan street into Bloed street to Bloed street Taxi Rank and back. ALTERNATIVE 2

From mabopane through onderstepoort Pretoria north into DF Malan,Boom street,andries street,du toit street into bloed street to bloed street taxi rank. ALTERNATIVE 3

From Mabopane through onderstepoort into DF Malan, Boom street, paul kruger street, and ries street, du doit street into bloed street to bloed street taxi rank and back.

7.1.1.2. MABOPANE STATION MAIN TAXI RANK (Origin), Mahikeng Taxi Rank (Destination) -

GPTSH(MAWIKTA)4504(1001T96000YX10152755)From Mabopane railway station through M17,turn left into Rosslyn road at Garankuwa T junction, turn right into brits road, turn left into haartebees road turn right into Bakwena Platinum Mine highway through Rusternburg,Swartruggens,Zeerust to Mafikeng taxi Rank and Back. ALTERNATIVE ROUTE

From Mabopane railway station through M17 turn left into rosslyn road at Garankuwa T junction,turn right into Brits road,hartebeest road,bakwena Platinum highway,turn left into old rusternburg road,rex road,turn left into derby road,right into koster road through lichternburg,rooigrond to Mafikeng taxi rank and back.

7.1.1.3. MABOPANE STATION MAIN TAXI RANK (Origin), Brits Taxi Rank (Destination) -GPTSH(PSTA)4502(1001T91000Z810152754)From Mabopane Railway Station taxi rank through M17 Turn left into Rosslyn road turn right into Brits road to Brits taxi rank. ALTERNATIVE ROUTE From Mabopane railway station through Morula Sun,Hebron,Garankuwa through zone 16 Ramogodi turn right into Brits road to Brits Taxi rank and back.

7.1.1.4. Mabopane railway Station Taxi Rank(Brits) (Origin), Winterveldt Ward11 (Winterveld) (Destination) -GPTSH(MAWIKTA)4505(1000ZC12056F10153016)From Mabopane railway taxi rank through Makgatho,Flats,Nkuna, Checkers to Makaunyane and back.

ALTERNATIVE 1

From Mabopane railway taxi rank through Manamelong School,Pinkies,Seloane,Mabitsela,Phalane,Slovo and back ALTERNATIVE 2

From Mabopane railway station taxi rank through Jakalas, Maloka, Nonyane and back

ALTERNATIVE 3

From Mabopane railway station taxi rank through Cosmos,Boekenhout office,turn right at Anglican church straight to winterveldt,Beirut,Slovo,Lebanon,Block U through malathleng to Terminus and back.

7.1.1.5. Mabopane railway Station Taxi Rank(Brits) (Origin), Klipgat (Brits Rural) (Destination) -

GPTSH(MAWIKTA)4503(1000ZC12062N00152893)Mabopane railway Station taxi rank(Brits) Klipgat(Brits rural) From Mabopane railway station taxi rank through Odi prison to klipgat and back.

ALTERNATIVĖ

From Mabopane railway station taxi rank through Ipeleng Multipurpose centre Morula sun turn right into Odi hospital to klipgat and back

1) AOGPGP0129262 2) NE Mathibe 4712115205086

4) LGPGP0176407 Amendment of Route

3) 928 Block 6, Soshanguve, Soshanguve, 0152 Ga-Rankuwa United Taxi Association
5) 1 x 13 (Seating)

Gazette Number: GPGTSHW954 (31 Jan 2020)

6)

7.1.) Proposed List of Routes

7.1.1.) Minibus taxi-type service

- 7.1.1.1. Ga-Rankuwa Taxi Rank(Ga-Rankuwa) (Origin), Van Der Waldt & Bloed (Van Der Waldt & Bloed) (Destination) -GPTSH(GUTA)4014(1000ZJ1000LF00202147)From Ga-Rankuwa taxi Rank to Pretoria Taxi Rank (Van der Walt Street) via Rosslyn, Orchards, WonderPark via R80, VanderHoff St, Marabastad to Pretoria Taxi Rank-Van Der Walt Street and return.ALTERNATIVE 1. From Ga-Rankuwa taxi Rank through Klersroord, Wonderboom, D.F. Malan drive, Boom Street, Schubart street, Paul Kruger, Andries street, into Vermeulen Street, Beatrix Street, Du Toit street into Bloed Street to Bloede Street Taxi Rank and Back.
- 7.1.1.2. GA-RANKUWA MAIN TAXI RANK (Origin), Bloed Street Taxi Rank(Pretoria) (Destination) -GPTSH(GUTA)4013(10021A10010O00202146)From Ga-rankuwa taxi rank to Pretoria Bloed Street Taxi rank via Rosslyn, Orchards,Chantelle,WonderPark,Tereza Park,PTA North, Wonderboom, Park town, DF Malan,Capital Park, Paul Kruger St, Andries St, Vermeulen St, Du Toit St, Bloed Street Taxi Rank and Back.
- 7.1.1.3. Ga-Rankuwa Zone1 (Ga Rankuwa) (Origin), Soshanguve (Northern Pretoria) (Destination) -GPTSH(GUTA)4006(12062012055T00202094)GARANKUWA TAXI RANK TO SOSHANGUVE:FROM GARANKUWA TAXI RANK AND GEORGE MUKHARI HOSPITAL LOAD AND TURN LEFT PASS MEDUNSA AND MEDUNSA STATION.PROCEED AND TURN LEFT INTO (M17) DROP OFF/LOAD.PROCEED INTO EXTENSION 10 AND 11 DROP OFF/LOAD. PROCEED INTO T.T EXTENSION DROP OFF/LOAD. PROCEED INTO SOSHANGUVE EXT UU AND WW DROP OFF/LOAD. PROCEED TURN LEFT INTO BUITEKANT ROAD (LEBALENG) DROP OFF/LOAD PROCEED, TURN LEFT INTO SOSHANGUVE BLUE MAIN TAXI RANK DROP OFF/LOAD TURN BACK SAME ROUTE TO GARANKUWA TAXI RANK AND GEORGE MUKHARI HOSPITAL.

7.1.1.4. Ga-Rankuwa NU (Brits Rural) (Origin), Van Der Waldt & Bloed (Van Der Waldt & Bloed) (Destination) -BRCNWGUTA03(6201FP1000LF10047307)From Ga-Rankuwa Taxi Rank to Pretoria Taxi Rank via Rosslyn, Orchards, Wonderpark via Pretoria North, Wonderboom, Park Town, Marabastad to Pretoria Taxi Rank(Van Der Waldt Street) and return.

ALTERNATIVE 1 From Ga-rankuwa taxi rank through klerksoord, Wonderboom, D.F. Malan drive, Boom street, Schubart street, Paul Kruger street, Andries street, into Vermeulen street, Beatrix street, Du Toit street into Bloed street to Bloed Street taxi rank and back.

- 7.1.1.5. Ga-Rankuwa NU (Brits Rural) (Origin), Mahikeng Taxi Rank (Destination) -GPTSH(GUTA)4001(1201FP6000YX10152885)FROM GA-RANKUWA TAXI RANK TURN LEFT INTO PILANE STREET. PROCEED STRAIHGT AND TURN LEFT INTO KGWARE ROAD (M21), TURN RIGHT INTO (OLD N4) ROAD, PROCEED TO SPOORWEG R566,TURN RIGHT HERWOED(R511),TURN LEFT PIENAAR STREET,TURN LEFT DEWITS STREET INTO BRITS TAXI RANK OFFLOAD/LOAD BACK INTO RUGTER STREET, TURN RIGHT INTO(N4) PROCEEDTHROUGH SHELL ULTRA CITY MARIKANA TOLL PLAZA OFF RAMP(R30), NELSON MANDELA DRIVE,TURN RIGHT BOSCH STREET,PROCEED TURN LEFT.PRESS MBEKI STREET STRAIGHT INTO RUSTERNBURG TAXI RANK OFFLOAD /LOAD AND BACK INTO WATSONIA STREET, BACK INTO RUSTERNBURG KLOOF(N4), PROCEED STRAIGHT MOGWASE (R566)HIGHWAY LOST CITY (R566) PROCEED STRAIGHT INTO SWARTRUGENS (N4), TURN INTO (R509) PROCEED STRAIGHT TO TAXI RANK OFFLOAD, PROCEED STRAIGHT INTO (N4) HIGHWAY MAIN STREET TO MAFIKENG TURN LEFT GERRIT MARITS , TURN LEFT TO SHIPPART STREET (R49) TURN RIGHT INTO RISSIK STREET INTO MAFIKENG TAXI RANK AND RETURN THE SAME THE SAME ROUTE.
- 7.1.1.6. Ga-Rankuwa NU (Brits Rural) (Origin), Mahikeng Taxi Rank (Destination) -GPTSH(GUTA)4001A1(1201FP6000YX10152886)FROM GARANKUWA TAXI RANK THROUGH PILANE STREET TURN LEFT KGWARE ROAD ,JUMP OLD (N4) HIGHWAY ,DE WILD (R566) ROAD PROCEED STRAIGHT BRITS (R512) ROAD PROCEED STRAIGHT MARIKANA TOLL PLAZA ,PROCEED STRAIGHT RUSTERNBURG (R513) TURN LEFT KOSTER ROAD (R52) PROCEED STRAIGHT LICHTENBURG(R503) TURN RIGHT RISSIK STREET TURN RIGHT GERRIT MARITS(R18) DRIVE PROCEED STRAIGHT TURN LEFT ROOIGROUND (ITSOSENG)DRIVE TURN RIGHT BAKERVILLE (505) ROAD TURN RIGHT INTO SHIPPORT (R49) TURN LEFT INTO SLURRY ROAD INTO MAFIKENG TAXI RANK OFFLOAD/LOAD BACK INTO MOFOLO STREET LEFT INTO VALLEY STRAIGHT PROCEED TO MMABATHO TAXI RANK OFFLOAD/LOAD RETURN THE SAME ROUTE.
- 7.1.1.7. Ga-Rankuwa NU (Brits Rural) (Origin), Rustenburg Taxi Rank(Rustenburg) (Destination) -GPTSH(GUTA)4002(1201FP6000YJ10152887)FROM GARANKUWA TAXI RANK TURN LEFT INTO PILANE STREET TURN LEFT INTO KGWARI ROAD (M21),TURN RIGHT INTO DE WILD (R566) ROAD PROCEED STRAIGHT BOKFONTEIN STREET TURN LEFT(R30) ROAD TURN RIGHT INTO (N4) FREEWAY NEXT TO SHELL GARAGE POROCEED STRAIGHT MOOI NOOI TOLL PLAZA,PROCEED INTO (N4) HIGHWAY INTO (R30) ROAD TURN LEFT ENGINE GARAGE ,LEFT INTO NELSON MANDELA DRIVE, STRAIGHT BETWEEN TWO BP GARAGE TURN LEFT,INTO MALAN STREET LEFT INTO RUSTERNBURG TAXI RANK OFFLOAD/LOAD AND RETURN THE SAME ROUTE.
- 7.1.1.8. Ga-Rankuwa NU (Brits Rural) (Origin), Rustenburg Taxi Rank(Rustenburg) (Destination) -GPTSH(GUTA)4002A1(1201FP6000YJ10152888)FROM GARANKUWA TAXI RANK MOLOTLE STREET TURN LEFT PILANE STREET, TURN LEFT INTO KWARI ROAD(M21) PROCEED UP TO SKIETFONTEIN BUTCHERY TURN RIGHT INTO SILKAATSNEK STREET TURN LEFT XANADU ROAD(R512) PELINDABA TOLL PLAZA BROEDESTROOM ROAD(R512) TURN LEFT INTO (R512) TUNNEL PROCEED STRAIGHT NEXT TO IFAFA MALL TURN LEFT ECO-PARK STREET TURN RIGHT WESTLAKE STREET PROCEED STRAIGHT NEXT TO IFAFA MALL TURN LEFT ECO-PARK STREET) TURN RIGHT INTO BYEKOS STREET (R514) BEETHOVEN STREET (R511) TURN LEFT RUSTERNBURG ROAD THEN INTO SCOTT STREET HAKUNA MATATA TUNNEL NEXT TO ENGINE GARAGE PROCEED STRAIGHT(R512) ROAD TYHEN INTO MOOI NOOI ROAD(R104),BUFFELSFONTEIN STREET INTO MAJAKANENI STREET STRAIGHT INTO ELANDSDRIF ROAD (R104) AND PROCEED ALONG (R104) INTO (N4) FREEWAY OFFRAMP.TURN INTO VALENCIA STREET(R24) TURN RIGHT WATERVAL ROAD (R30) TURN LEFT MOLEM STREET INTO NELSON MANDELA DRIVE TURN RIGHT MALAN STREET LEFT INTO RUSTERNBURG TAXI RANK OFFLOAD/LOAD RETURN THE SAME ROUTE.
- 7.1.1.9. Ga-Rankuwa NU (Brits Rural) (Origin), Brits Taxi Rank (Destination) -GPTSH(GUTA)4004(1201FP1000Z800152889)FROM GOERGE MUKHARI HOSPITAL TAXI RANK LOAD, TURN RIGHT INTO PILANE STREET AND LEFT PROCEED STRAIGHT AND TURN LEFT INTO KGWARE ROAD PROCEED AND TURN RIGHT INTO (R566) PROCEED STRAIGHT INTO INDUSTRIAL SITE TURN RIGHT INTO KROKODIL DRIFT AVENUE PROCEED AND TURN RIGHT INTO PIET-PRETORIUS STREET PROCEED AND TURN LEFT INTO TARF STREET PROCEED AND TURN LEFT INTO MARTHINUS RUS STREET DROP OFF PROCEED TURN RIGHT INTO BRITS HENDRICK VERWOED AVENUE PROCEED STRAIGHT AND TURN RIGHT INTO BRITS MAIN TAXI RANK DROP OFF GO BACK AND JOIN CROCODILE, TURN RIGHT PROCEED, TURN LEFT INTO PIENAAR STREET BRITS C.B.D DROP OFF PROCEED AND TURN LEFT INTO BEHRENSSTREET PROCEED TURN RRIGHT INTO BEHRENS GARAGE ,TAXI RANK DROP OFF/LOAD TURN RIGHT INTO BEHRENS STREET TURN LEFT INTO RAILWAY STREET PROCEED AND TURN RIGHT INTO RAILWAY LINE, TURN LEFT INTO TOM STREET PROCEED,STOP SIGN TURN INTO CAREL STREET PROCEED AND TURN LEFT INTO CROCODILE STREET PROCEED,ROBOT TURN RIGHT INTO HENDRIK VERWOED AVENUE GO BACK TO GARANKUWA USING THE 109

This gazette is also available free online at www.gpwonline.co.za

SAME ROUTE.

- 7.1.1.1 Ga-Rankuwa NU (Brits Rural) (Origin), Mabopane railway Station Taxi Rank(Brits) (Destination) -GPTSH(GUTA)4005(1201FP1000ZC00152890)FROM GARANKUWA TAXI RANK, LOAD, TURN LEFT INTO MOLOTLEGI STREET, TURN RIGHT INTO GARANKUWA SHOPPING COMPLEX. DROPOFF/LOAD, TURN INTO Various ZONES (1,2,3,4,5,6,7,8,15RDP,16 & 20) TURN BACK INTO MOLOTLEGI STREET PROCEED AND TURN RIGHT INTO LUCAS MANGOPE DRIVE (M21) DROP OFF/LOAD PROCEED THROUGH TSUNAMI VILLAGE.DROP OFF/LOAD PROCEED INTO UNIT 17 DROP OFF/LOAD PROCEED INTO GARANKUWA INDUSTRIAL SITE DOP OFF/LOAD.PROCEED INTO HEBRON DROP OFF/LOAD PROCEED INTO ODI HOSPITAL DROP OFF/LOAD. PROCEED STRAIGHT WITH ODINBURG ROAD, PROCEED TO KLIPGAT TAXI RAK OFFLOAD, BACK TO ODINBURG ROAD TURN LEFT TO ODI PRESON STREET, TURN BACK INTO LUCAS MANGOPE DRIVE PROCEED INTO MORULA SUN DROP OFF/LOAD, PROCEED INTO MABOPANE TOWNSHIP DROP OFF/LOAD PROCEED TURN LEFT INTO LUCAS MANGOPE ROAD DROP OFF/LOAD PROCEED TO LEBANON STREET. TURN RIGHT INTO NGAKA MASEKO HIGH SCHOOL, DROP OFF/LOAD PROCEED TURN RIGHT MATHLENG STREET ,DROP OFF/LOAD PROCEED INTO SIAMISANG PRIMARY SCHOOL DROP OFF/LOAD. PROCEED AND TURN RIGHT AND LEFT DROP OFF/LOAD PROCEED INTO MABOPANE SHOPPING COMPLEX DROP OFF. PROCEED AND TURN RIGHT INTO MABOPANE STATION TAXI RANK.DROP OFF/LOAD TURN BACK THE SAME ROUTE TO GARANKUWA.
- 7.1.1.1 Ga-Rankuwa NU (Brits Rural) (Origin), BLOED STREET TAXI RANK (Destination) -

GPTSH(GUTA)4007(1201FP10010510152891)FROM GARANKUWA HOSPITAL TAXI RANK INTO PILANE PILANE STREET,TURN RIGHT INTO MOLOTLEGI,TURN RIGHT INTO(R566)ROSSLYN ROAD PROCEED STRAIGHT,TURN RIGHT INTO DOREEN ROAD(M20) SPAR COMPLEX.TURN LEFT TO DAAN DE WET NEL DRIVE INTO FIRST STREET TO PRETORIA NORTH INTO GERRIT MARITZ, TURN RIGHT KOOS DE LANEY DROP OFF/LOAD TURN LEFT PRESIDENT STEYN,TURN RIGHT TO RACHEL DE BEER STREET DROP OFF/LOAD,PAUL KRUGER TO WONDERBOOM DROP OFF/LOAD, DF MALAN(M1) DRIVE.TURN LEFT TO LAVENDER DRIVE,MAKRO TO LOUIS TRIECHARTT STREET, TO FRED NICHOLSON STREET, FRANCINAHSTREET, VOORTREKKER STREET, Y-JUNCTION,HF VERWOED STREET TO VOORTREKKER STREET(M5), DR SAVAGE STREET,SOUTPANSBERG STREET,BOOM STREET DROP OFF/LOAD AND TURN RIGHT INTO PRINSLOO STREET,TURN LEFT TO VAN DER WALDT STREET AND TO BLOED STREET TAXI RANK.

- 7.1.1.1 Ga-Rankuwa NU (Brits Rural) (Origin), Mothutlung Taxi Rank(Brits) (Destination) -GPTSH(GUTA)4003(1201FP10010C00152892)FROM GARANKUWA OK TAXI RANK,LOAD,TURN RIGHT AND LEFT INTO KGWARE ROAD PROCEED STRAIGHT INTO ZONE 16,JEALOUS DOWN TURN RIGHT PROCEED-STRAIGHT INTO MMAKAU DROP OFF AND LOAD,PROCEED STRAIGHT TO MOUMONG DROP OFF/LOAD TURN RIGHT INTO MOTHUTLUNG DROPOFF/LOAD,PROCEED TO ENGEN GARAGE TURN LEFT DROP OFF/LOAD. PROCEED STRAIGHT AND TURN RIGHT DROP OFF/ LOAD,PROCEED STRAIGHT TO STOP SIGN,TURN RIGHT DROP OFF/LOAD.PROCEED STRAIGHT BACK TO GARANKUWA SAME ROUTE.
- 7.2.) Current List of Routes
- 7.2.1.) Minibus taxi-type service
- 7.2.1.1. Ga-Rankuwa NU (Brits Rural) (Origin), Van Der Waldt & Bloed (Van Der Waldt & Bloed) (Destination) -BRCNWGUTA03(6201FP1000LF10047307)From Ga-Rankuwa Taxi Rank to Pretoria Taxi Rank via Rosslyn, Orchards, Wonderpark via Pretoria North, Wonderboom, Park Town, Marabastad to Pretoria Taxi Rank(Van Der Waldt Street) and return.

ALTERNATIVE 1 From Ga-rankuwa taxi rank through klerksoord, Wonderboom, D.F. Malan drive, Boom street, Schubart street, Paul Kruger street, Andries street, into Vermeulen street, Beatrix street, Du Toit street into Bloed street to Bloed Street taxi rank and back.

1) AOGPGP0163028 2) S.J MASEKO 5502085452084	3) 81 BLOCK S, SOSHANGUVE, TSHWANE, 0152 SOSHANGUVE LOCAL & LONG DISTANCE TAXI ASSOCIATION	
4) LGPGP0120457 Change of Particulars	5) 1 x 10 (Seating)	
6)	Gazette Number: GPGTSHW954 (31 Jan 2020)	
7.1.) Proposed List of Routes		
7.1.1.) Minibus taxi-type service		
7.1.1.1. RIET-GAT TAXI RANK (MABOPANE) (Origin), SOSHA	NGUVE BLOCK NN (Destination) -	

GPTSH(SOLLDTA)3512.A1(1001KJ10020Z00057152)ALTERNATIVE:A1 FROM SOSHANGUVE RIETGAT MAIN TAXI RANK, LOAD, PROCEED STRAIGHT INTO CARAVAN ROAD, OFFLOAD AND LOAD, TURN LEFT BETWEEN BLOCK BB AND DD, OFFLOAD AND LOAD, TURN RIGHT INTO BLOCK DD, OFFLOAD AND LOAD, PROCEED AND MAKE A U-TURN AT END OF ROAD CIRCLE, DROP OFF AND LOAD,

RETURN

FROM BLOCK DD END OF ROAD CIRCLE, PROCEED AND TURN RIGHT BETWEEN BLOCK DD AND BB, OFFLOAD AND LOAD, PROCEED AND TURN LEFT INTO MASHAMAITE GARAGE ROAD, OFFLOAD AND LOAD, PROCEED AND TURN LEFT INTO BUITERKANT STREET, PROCEED AND TURN RIGHT INTO RIETGAT MAIN TAXI RANK, OFFLOAD AND LOAD.

7.1.1.2. RIET-GAT TAXI RANK (MABOPANE) (Origin), WONDERPARK SHOPPING COMPLEX TAXI RANK (Destination) -GPTSH(SOLLDTA)3504(1001KJ1001UM00056697)FROM RIETGAT MAIN TAXI RANK, LOAD, TURN RIGHT INTO BUITEKANT STREET, PROCEED AND PASS COMMISIONER STREET, TURN RIGHT INTO RUTH FIRST STREET, TURN LEFT INTO M17, TURN LEFT INTO M20 (HEBRON ROAD), PROCEED AND TURN RIGHT INTO M20 (ROSSLYN ROAD), TURN RIGHT INTO PIET PRETORIUS STREET, PROCEED AND TURN LEFT INTO DE-WAAL STREET, TURN RIGHT INTO DOREEN LAAN STREEET, TURN LEFT INTO FIRST AVENUE, TURN RIGHT INTO REGINALD LAAN STREET, TURN LEFT INTO DALE LAAN, DROP OFF AND LOAD, PROCEED TO AKASIA MUNICIPALITY OFFICES, OFFLOAD AND LOAD, TURN RIGHT INTO HENDRICK STREET, TURN LEFT INTO WONDERPARK SHOPPING COMPLEX, OFFLOAD AND LOAD.

RETURN BACK USING THE SAME ROUTE.

7.1.1.3. RIET-GAT TAXI RANK (MABOPANE) (Origin), AKASIA STATION MAIN TAXI RANK (Destination) -GPTSH(SOLLDTA)3503(1001KJ10020Y00056685)FROM RIETGAT MAIN TAXI RANK, LOAD, TURN RIGHT INTO BUITEKANT STREET, PROCEED AND PASS COMMISIONER STREET, TURN RIGHT INTO RUTH FIRST STREET, TURN LEFT INTO M17, TURN LEFT INTO M20 (HEBRON ROAD), PROCEED AND TURN RIGHT INTO M20 (ROSSLYN ROAD), TURN RIGHT INTO PIET PRETORIUS STREET, PROCEED AND TURN LEFT INTO DE-WAAL STREET, TURN RIGHT INTO DOREEN LAAN STREEET, PROCEED AND TURN LEFT INTO FRED OTTO STREET, PROCEED AND ENTER AKASIA STATION MAIN TAXI RANK, DROP OFF AND LOAD.

RETURN USING SAME ROUTE

7.1.1.4. RIET-GAT TAXI RANK (MABOPANE) (Origin), ROSSLYN MAIN TAXI RANK (Destination) -GPTSH(SOLLDTA)3502(1001KJ1001Q600056680)NO INFORMATION ON ARTA FORM FROM REITGAT MAIN TAXI RANK, LOAD, TURN RIGHT INTO BUITERKANT STREET, PROCEED AND PASS COMMISIONER STREET, TURN RIGHT INTO RUTH FIRST STREET, TURN LEFT INTO M17, TURN LEFT INTO M20 (HEBRON ROAD), PROCEED AND TURN RIGHT INTO M20 (ROSSLYN ROAD), TURN RIGHT INTO KITSHOFF STREET, DROP OFF ONLY, TURN LEFT INTO PIET RAUTERNBACH STREET, DROP OFF ONLY, TURN LEFT INTO R566, DROP OFF, TURN RIGHT INTO HARDIE MULLER STREET, DROP OFF, PROCEED AND TURN RIGHT INTO FRANCE DU TOIT STREET, DROP OFF, PROCEED UNTIL BMW FACTORY, DROP OFF, TURN RIGHT INTO COR DELFOS STREET, DROP OFF, TURN RIGHT INTO HENDRIC VAN ECK STREET, DROP OFF, PROCEED AND TURN RIGHT INTO ERNEST OPPENHEIMER STREET, DROP OFF, PROCEED AND TURN RIGHT INTO PIET PRETORIUS STREET, PROCEED AND TURN RIGHT INTO M20 (ROSSLYN ROAD), PROCEED AND TURN RIGHT INTO PIET PRETORIUS STREET, PROCEED AND TURN RIGHT INTO M20 (ROSSLYN ROAD), PROCEED AND TURN RIGHT INTO PIET PRETORIUS STREET, PROCEED AND TURN RIGHT INTO M20 (ROSSLYN ROAD), PROCEED AND TURN RIGHT INTO PIET PRETORIUS STREET, PROCEED AND TURN RIGHT INTO M20 (ROSSLYN ROAD), PROCEED AND TURN RIGHT INTO PIET PRETORIUS STREET, PROCEED AND TURN RIGHT INTO ROSSLYN MAIN TAXI RANK, DROP OFF AND LOAD. RETURN

FROM ROSSLYN MAIN TAXI RANK, TURN LEFT INTO PIET PRETORIUS STREET, TURN LEFT INTO M20 ROSSLYN ROAD, PROCEED AND TURN LEFT M20 (HEBRON ROAD), TURN RIGHT INTO M17, PROCEED AND TURN RIGHT INTO RUTH FIRST ROAD, TURN LEFT INTO BUITEKANT STREET, PROCEED STRAIGHT TO RIETGAT MAIN TAXI RANK DROP OFF AND LOAD.

7.1.1.5. RIET-GAT TAXI RANK (MABOPANE) (Origin), SOSHANGUVE BLOCK K, L AND M ENDING AT CIRCUIT OFFICE (Destination) - GPTSH(SOLLDTA)3501.A4(1001KJ10020X00056674)ALTERNATIVE:A4 FROM RIETGAT MAIN TAXI RANK, LOAD, TURN RIGHT INTO BUITERKANT STREET, PROCEED AND TURN RIGHT UNTIL BLOCK K (POWER STATION) PROCEED WITHIN BLOCK K, PROCEED AND PASS MASHIGO FUNERAL UNDERTAKER, PROCEED TURN RIGHT AT KALALA SHOPPING CENTRE (HILTOP), PROCEED STRAIGHT UNTIL T.JUNCTION AND TURN LEFT INTO T.U.T ROAD, TURN RIGHT AND PROCEED TOWARDS T.U.T MAIN GATE, PROCEED AND TURN LEFT INTO PHILLIP ROAD, DROP OFF AND LOAD, TURN RIGHT INTO BLOCK V V, PROCEED WITHIN BLOCK V V, TURN RIGHT INTO PHILLIP ROAD, PROCEED UNTIL TRANSFER ROAD, DROP OFF AND LOAD,

PROCEED STRAIGHT AND RETURN BACK TO RIERGAT MAIN TAXI RANK.

7.1.1.6. RIET-GAT TAXI RANK (MABOPANE) (Origin), SOSHANGUVE BLOCK K, L AND M ENDING AT CIRCUIT OFFICE (Destination) - GPTSH(SOLLDTA)3501.A3(1001KJ10020X00056672)ALTERNATIVE:3 FROM RIETGAT MAIN TAXI RANK, LOAD, TURN RIGHT INTO BUITERKANT STREET, PROCEED AND TURN RIGHT INTO BLOCK K, DROP OFF AND LOAD, PROCEED STRAIGHT INTO BLOCK M, DROP OFF AND LOAD, PROCEED UNTIL SOSHANGUVE TSHWANE UNIVERSITY OF TECHNOLOGY, DROP OFF AND LOAD, TURN RIGHT INTO T.U.T ROAD, PROCEED UNTIL CIRCUIT OFFICE, DROP OFF AND LOAD.

RETURN:

FROM CIRUIT OFFICE, LOAD, PROCEED STRAIGHT UNTIL T.U.T MAIN GATE, DROP OFF AND LOAD, PROCEED

AND TURN RIGHT INTO PHILLIP ROAD, TURN RIGHT INTO BLOCK V V, PROCEED WITHIN BLOCK V V, TURN RIGHT INTO PHILLIP ROAD, PROCEED UNTIL TRANSFER ROAD, DROP OFF AND LOAD, PROCEED STRAIGHT AND RETURN BACK TO RIERGAT MAIN TAXI RANK.

7.1.1.7. SOSHANGUVE RIETGAT MAIN TAXI RANK (Origin), SOSHANGUVE BLOCK F, G AND H. (TRANSFER) (Destination) - GPTSH(SOLLDTA)3501.A1(1001OK10020W00056663)ALTERNATIVE :A1

FROM RIETGAT MAIN TAXI RANK, LOAD, PROCEED STRAIGHT INTO CARAVAN ROAD, TURN RIGHT INTO BLOCK AA, DROP OFF AND LOAD, PROCEED INTO NYATHIKAZI ROAD. DROP OFF AND LOAD, PROCEED AND TURN LEFT INTO BUITEKANT STREET, DROP OFF AND LOAD, TURN LEFT INTO F WEST ROAD, DROP OFF AND LOAD, PROCEED STRAIGHT AND TURN LEFT INTO OLD OFFICE ROAD, AT 3 WAY STOP TURN LEFT INTO TOTAL GARAGE ROAD BLOCK F, PROCEED STRAIGHT BETWEEN BLOCK F AND H, PROCEED STRAIGHT PASS FALALA UNTIL ENGEN GARAGE, BLOCK CC. RETURN BACK LOADING AND OFFLOADING, TURN LEFT INTO VILAKAZI ROAD, PROCEED STRAIGHT AND TURN RIGHT INTO COLLEGE ROAD PROCEED STRAIGHT UNTIL TRANSFER, DROP OFF AND LOAD ALONG THE ROUTE.

7.1.1.8. SOSHANGUVE RIETGAT MAIN TAXI RANK (Origin), SOSHANGUVE BLOCK F, G AND H. (TRANSFER) (Destination) -GPTSH(SOLLDTA)3501(1001OK10020W00056661)FROM RIETGAT MAIN TAXI RANK, LOAD, TURN RIGHT INTO BUITEKANT STREET, TURN LEFT INTO F WEST ROUTE, PROCEED STRAIGHT, TURN LEFT INTO OLD OFFICE ROAD, AT 3 WAY STOP TURN LEFT INTO TOTAL GARAGE ROAD BLOCK F, PROCEED STRAIGHT BETWEEN BLOCK F AND H, PROCEED STRAIGHT PASS FALALA UNTIL ENGEN GARAGE, BLOCK CC. RETURN BACK LOADING AND OFFLOADING, TURN LEFT INTO VILAKAZI ROAD, PROCEED STRAIGHT AND TURN RIGHT INTO COLLEGE ROAD PROCEED STRAIGHT UNTIL TRANSFER, DROP OFF AND LOAD ALONG THE ROUTE.

RETURN BACK THE SAME ROUTE TO RIETGAT MAIN TAXI RANK.

7.1.1.9. RIET-GAT TAXI RANK (MABOPANE) (Origin), SOSHANGUVE BLOCK HH (Destination) -GPTSH(SOLLDTA)3510(1001KJ10021100056710)FROM RIETGAT MAIN TAXI RANK, LOAD, TURN LEFT INTO BUITEKANT STREET, PROCEED TO BLOCK IA TO FF, DROP OFF AND LOAD, PROCEED TO BLOCK LL AND GG, OFFLOAD AND LOAD, PROCEED TO BLOCK JJ AND HH, DROP OFF AND LOAD, TURN RIGHT INTO BLOCK HH, DROP OFF AND LOAD,

RETURN:

FROM SOSHANGUVE BLOCK HH, LOAD, PROCEED AND TURN LEFT INTO LERATO BOTTLE STORE ROAD, OFFLOAD AND LOAD, TURN LEFT INTO BUITEKANT STREET, LOAD AND OFFLOAD, PROCEED AND TURN RIGHT INTO RIETGAT MAIN TAXI RANK.

7.1.1.1 SOSHANGUVE RIETGAT MAIN TAXI RANK (Origin), SOSHANGUVE BLOCK F, G AND H. (TRANSFER) (Destination) -GPTSH(SOLLDTA)3501.A2(10010K10020W00056711)ALTERNATIVE : FROM REITGAT MAIN TAXI RANK, LOAD, TURN RIGHT INTO BUITEKANT STREET, TURN LEFT AT GARDEN CENTRE, PROCEED STRAIGHT AND TURN LEFT INTO TOTAL GARAGE ROAD, PROCEED AND TURN RIGHT INTO HALALA ROAD, TURN RIGHT INTO COLLEGE ROAD. PROCEED STRAIGHT UNTIL TRANSFER, DROP OFF AND LOAD ALONG THE ROUTE.

RETURN BACK THE SAME ROUTE TO RIETGAT MAIN TAXI RANK.

7.1.1.1 RIET-GAT TAXI RANK (MABOPANE) (Origin), PRETORIA BLOED STREET RETAIL PARK MAIN TAXI RANK (Destination) - GPTSH(SOLLDTA)3507(1001KJ1001MX00056716)FROM RIETGAT MAIN TAXI RANK, LOAD, TURN RIGHT INTO BUITERKANT STREET, PROCEEED AND TURN LEFT INTO COMMISIONER STREET, PROCEED STRAIGHT INTO R80, TURN LEFT INTO MOPANE ROAD, TURN RIGHT INTO SOUTPAN ROAD (M35), OFFLOAD, PROCEEED TO ONDERSTERPOORT HOSPITAL, OFFLOAD, TURN LEFT INTO R566, PROCEED AND TURN RIGHT INTO M1 SOUTH, PROCEED TO PRETORIA ROAD, DROP OFF AND LOAD, PROCEEED AND TURN RIGHT INTO PAUL KRUGER STREET, OFFLOAD AND LOAD, TURN LEFT INTO BOOM STREET, OFFLOAD, TURN RIGHT INTO PRINSLOO STREET, OFFLOAD, TURN RIGHT INTO BLOED STREET, PROCEED AND TURN RIGHT INTO STREET MAIN TAXI RANK, DROP OFF AND LOAD.

**RETURN**:

FROM BLOED STREET MAIN TAXI RANK, LOAD, TURN RIGHT INTO BLOED STREET, TURN RIGHT INTO PAUL KRUGER STREET, PROCEED STRAIGHT INTO MANSFIELD ROAD OR PAULKRUGER STREET, OFFLOAD, PROCEED AND STRAIGHT INTO DF MALAN ROAD, TURN LEFT INTO R566, TURN RIGHT INTO M35 (SOUTPAN ROAD), OFFLOAD, TURN LEFT INTO MOPANE ROAD, OFFLOAD, TURN RIGHT INTO COMMISIONER STREET, OFFLOAD, PROCEED AND TURN RIGHT INTO BUITERKANT STREET, OFFLOAD, PROCEED AND TURN LEFT INTO RIETGAT MAIN TAXI RANK.

7.1.1.1 RIET-GAT TAXI RANK (MABOPANE) (Origin), PRETORIA BLOED STREET RETAIL PARK MAIN TAXI RANK

# (Destination) - GPTSH(SOLLDTA)3507.A1(1001KJ1001MX00056717)ALTERNATIVE:

FROM RIETGAT MAIN TAXI RANK, LOAD, TURN RIGHT INTO BUITERKANT STREET, PROCEEED, TURN LEFT INTO COMMISIONER STREET, PROCEED STRAIGHT INTO R80, TURN LEFT INTO MOPANE ROAD, TURN RIGHT INTO SOUTPAN ROAD (M35), OFFLOAD, PROCEEED TO ONDERSTERPOORT HOSPITAL, OFFLOAD, TURN LEFT INTO R556, PROCEED AND TURN RIGHT INTO M1, PROCEED AND PASS PRETORIA ROAD, DROP OFF AND LOAD, PROCEED AND TURN RIGHT INTO PAUL KRUGER STREET, DROP OFF AND LOAD, PROCEED AND TURN LEFT INTO VERMEULIN STREET, OFFLOAD, TURN LEFT INTO VAN DER WALT STREET, OFFLOAD, TURN RIGHT INTO BOOM STREET, OFFLOAD, TURN RIGHT INTO PRINSLOO STREET, OFFLOAD, PROCEED AND TURN RIGHT INTO BLOED STREET RETAIL PARK MAIN TAXI RANK, DROP OFF AND LOAD.

#### RETURN:

FROM BLOED STREET MAIN TAXI RANK, LOAD, TURN RIGHT INTO BLOED STREET, TURN RIGHT INTO PAUL KRUGER STREET, PROCEED STRAIGHT INTO MANSFIELD ROAD OR PAUL KRUGER STREET, PROCEED STRAIGHT INTO DF MALAN ROAD, TURN LEFT INTO R566, TURN RIGHT INTO M35 SOUTPAN ROAD, OFFLOAD, TURN LEFT INTO MOPANE ROAD, OFFLOAD, TURN RIGHT INTO COMMISIONER STREET, OFFLOAD, PROCEED AND TURN RIGHT INTO BUITERKANT STREET OFFLOAD, PROCEED AND TURN LEFT INTO RIETGAT MAIN TAXI RANK.

#### ALTERNATIVE RETURN:

FROM BLOED STREET MAIN TAXI RANK, LOAD, TURN RIGHT INTO BLOED STREET, TURN RIGHT INTO PAUL KRUGER STREET, PROCEED STRAIGHT INTO MANSFIELD ROAD OR PAULKRUGER STREET, PROCEED STRAIGHT INTO DF MALAN ROAD, TURN LEFT INTO R566, PROCEED STRAIGHT AND TURN LEFT INTO R80, PROCEED STRAIGHT INTO COMMISINER STREET, OFFLOAD, TURN RIGHT INTO BUITERKANT STREET, OFFLOAD, PROCEED AND TURN LEFT INTO RIETGAT MAIN TAXI RANK.

7.1.1.1 SOSHANGUVE RIETGAT MAIN TAXI RANK (Origin), SOSHANGUVE BLOCK NN (Destination) -GPTSH(SOLLDTA)3508(10010K10020Z00056720)FROM SOSHANGUVE RIETGAT MAIN TAXI RANK, LOAD, TURN LEFT INTO BUITEKANT STREET, PROCEED AND TURN LEFT INTO MASHAMAITE ROAD, TURN RIGHT INTO BUS DEPOT ROAD, TURN LEFT INTO BLOCK NN, DROP OFF AND LOAD,

#### RETURN

FROM SOSHANGUVE BLOCK NN, LOAD, TURN RIGHT INTO LUCAS MANGOPE HIGH-WAY, DROP OFF AND LOAD, TURN RIGHT INTO BUITEKANT STREET, TURN RIGHT INTO SOSHANGUVE RIETGAT MAIN TAXI RANK.

7.1.1.1 SOSHANGUVE RIETGAT MAIN TAXI RANK (Origin), SOSHANGUVE APLA SECTION (Destination) -GPTSH(SOLLDTA)3509(10010K10021000056721)FROM RIETGAT MAIN TAXI RANK, LOAD, TURN LEFT INTO BUITEKANT STREET, PROCEED STRAIGHT TO BLOCK IA AND FF, DROP OFF AND LOAD, PROCEED TO BLOCK LL AND GG, DROP OFF AND LOAD, PROCEED TO BLOCK JJ AND HH, DROP OFF AND LOAD, TURN LEFT INTO BLOCK JJ, PROCEED STRAIGHT UNTIL SOSHANGUVE APLA SECTION, DROP OFF AND LOAD,

# RETURN BACK USING THE SAME ROUTE

7.1.1.1 RIET-GAT TAXI RANK (MABOPANE) (Origin), SOSHANGUVE BLOCK F, G AND H. (TRANSFER) (Destination) -GPTSH(SOLLDTA)3511(1001KJ10020W00056722)3511 FROM REITGAT MAIN TAXI RANK, LOAD, TURN RIGHT INTO BUITERKANT STREET, DROP OFF AND LOAD, TURN LEFT INTO GARDEN CENTER ROAD, OFFLOAD AND LOAD, PROCEED BETWEEN BLOCK AA AND F, OFFLOAD AND LOAD, TURN LEFT INTO TOTAL GARAGE ROAD, OFFLOAD AND LOAD, TURN RIGHT INTO HALALA ROAD, DROP OFF AND LOAD, PROCEED AND TURN RIGHT INTO COLLEGE ROAD, PROCEED UNTIL TRANSFER, OFFLOAD AND LOAD.

#### RETURN BACK THE SAME ROUTE

7.1.1.1 RIET-GAT TAXI RANK (MABOPANE) (Origin), SOSHANGUVE BLOCK F, G AND H. (TRANSFER) (Destination) -GPTSH(SOLLDTA)3512(1001KJ10020W00056726)FROM SOSHANGUVE REITGAT MAIN TAXI RANK, LOAD, PROCEED STRAIGHT INTO CARAVAN ROAD, TURN LEFT INTO SOSHANGUVE BLOCK BB, PROCEED ACROSS FOURWAY STOP, PROCEED INTO BLOCK DD, OFFLOAD AND OFFLOAD, PROCEED AND MAKE A U-TURN AT CIRCLE, OFFLOAD AND LOAD.

# RETURN USING SAME ROUTE:

#### 3512.A1 ALTERNATIVE:A1

FROM SOSHANGUVE RIETGAT MAIN TAXI RANK, LOAD, PROCEED STRAIGHT INTO CARAVAN ROAD, OFFLOAD AND LOAD, TURN LEFT BETWEEN BLOCK BB AND DD, OFFLOAD AND LOAD, TURN RIGHT INTO BLOCK DD, OFFLOAD AND LOAD, PROCEED AND MAKE AU-TURN AT END OF ROAD CIRCLE, DROP OFF AND LOAD,

#### RETURN

FROM BLOCK DD END OF ROAD CIRCLE, PROCEED AND TURN RIGHT BETWEEN BLOCK DD AND BB, OFFLOAD

AND LOAD, PROCEED AND TURN LEFT INTO MASHAMAITE GARAGE ROAD, OFFLOAD AND LOAD, PROCEED AND TURN LEFT INTO BUITERKANT STREET, PROCEED AND TURN RIGHT INTO RIETGAT MAIN TAXI RANK, OFFLOAD AND LOAD.

7.1.1.1 RIET-GAT TAXI RANK (MABOPANE) (Origin), SOSHANGUVE BLOCK P AND Y (Destination) -GPTSH(SOLLDTA)3513(1001KJ10021200056728)FROM SOSHANGUVE RETGAT MAIN TAXI RANK, LOAD, TURN LEFT INTO BUITEKANT STREET, PROCEED AND TURN RIGHT IN TO MASHAMAITE GARAGE ROAD, OFFLOAD AND LOAD, PROCEED AND TURN RIGHT INTO BLOCK SS, OFFLOAD AND LOAD, PROCEED STRAIGHT AND TURN LEFT INTO BLOCK P, OFFLOAD AND LOAD, PROCEED STRAIGHT INTO BLOCK Y, DROP OFF AND LOAD, TURN LEFT WITHIN BLOCK Y, OFFLOAD AND LOAD,

#### RETURN

FROM SOSHANGUVE BLOCK Y, LOAD, PROCEED INTO BLOCK P, TURN LEFT INTO MASHAMAITE ROAD, OFFLOAD AND LOAD, TURN LEFT INTO BUITERKANT STREET, OFFLOAD AND LOAD, PROCEED AND TURN RIGHT INTO RIETGAT MAIN TAXI RANK, DROP OFF AND LOAD.

7.1.1.1 RIET-GAT TAXI RANK (MABOPANE) (Origin), SOSHANGUVE BLOCK MM (Destination) -GPTSH(SOLLDTA)3514(1001KJ10021300056729)FROM SOSHANGUVE RETGAT MAIN TAXI RANK, LOAD, TURN LEFT INTO BUITEKANT STREET, PROCEED AND TURN RIGHT IN TO MASHAMAITE GARAGE ROAD, OFFLOAD AND LOAD, PROCEED AND TURN RIGHT INTO BLOCK SS, OFFLOAD AND LOAD, PROCEED STRAIGHT AND TURN LEFT INTO BLOCK P, OFFLOAD AND LOAD, PROCEED STRAIGHT INTO BLOCK Y, DROP OFF AND LOAD, TURN LEFT WITHIN BLOCK Y, OFFLOAD AND LOAD, PROCEED STRAIGHT AND TURN LEFT AT INTERSECTION, TURN LEFT INTO BLOCK MM, DROP OFF AND LOAD WITHIN BLOCK MM.

RETURN USING SAME ROUTE (OFFLOAD AND LOAD ALL THE WAY)

- 7.1.1.1 RIET-GAT TAXI RANK (MABOPANE) (Origin), SOSHANGUVE BLOCK KK, R, S, X AND P (Destination) -GPTSH(SOLLDTA)3515(1001KJ10021400056731)FROM RIETGAT MAIN TAXI RANK, LOAD, PROCEED AND TURN LEFT INTO BUITEKANT STREET, TURN RIGHT INTO MASHAMAITE ROAD, PROCEED TO BLOCK KK, OFFLOAD AND LOAD, TURN LEFT INTO BLOCK KK, TURN LEFT INTO SOUTPAN ROAD, PROCEED AND TURN RIGHT BETWEEEN BLOCK S AND R, OFFLOAD AND LOAD, PROCEED AND TURN RIGHT BETWEEEN BLOCK R AND X, OFFLOAD AND LOAD, PROCEED AND TURN RIGHT BETWEEEN BLOCK R AND LOAD, PROCEED AND CROSS SOUTPAN ROAD, PROCEED STRAIGHT INTO MASHAMAITE ROAD, TURN LEFT INTO BUITEKANT STREET, OFFLOAD AND LOAD, PROCEED AND TURN RIGHT INTO RIETGAT MAIN TAXI RANK.
- 7.1.1.2 RIET-GAT TAXI RANK (MABOPANE) (Origin), SOSHANGUVE BLOCK X (Destination) -GPTSH(SOLLDTA)3516(1001KJ10021500056733)FROM RIETGAT MAIN TAXI RANK, LOAD, TURN LEFT INTO BUITEKANT STREET, TURN RIGHT INTO MASHAMAITE ROAD, OFFLOAD AND LOAD, PROCEED TO BLOCK KK, OFFLAOD AND LOAD, PROCEED AND TURN LEFT INTO M35, PROCEED AND TURN RIGHT BETWEEN BLOCK S AND R, PROCEED STRAIGHT AND ENTER SOSHANGUVE BLOLCK X, PROCEED AND CIRCULATE WITHIN BLOCK X, OFFLOAD AND LOAD,

RETURN WITH THE SAME ROUTE BACK TO RIETGAT TAXI RANK, OFFLOADING AND LOAD ALL THE WAY.

7.1.1.2 RIET-GAT TAXI RANK (MABOPANE) (Origin), SOSHANGUVE BLOCK S AND W (Destination) -GPTSH(SOLLDTA)3517(1001KJ10021600056734)FROM RIETGAT MAIN TAXI RANK, LOAD, PROCEED AND TURN LEFT INTO BUITEKANT STREET, TURN RIGHT INTO MASHAMAITE ROAD, PROCEED TO KK, OFFLOAD AND LOAD, PROCEED AND TURN LEFT INTO SOUTPAN ROAD (M35), OFFLOAD AND LOAD, TURN RIGHT AND PROCEED BETWEEN BLOCK S AND R, OFFLOAD AND LOAD, TURN LEFT BETWEEN BLOCK S AND W, PROCEED AND TURN RIGHT INTO BLOCK W, OFFLOAD AND LOAD,

RETURN

FROM SOSHANGUVE BLOCK S AND W, LOAD, PROCEED AND TURN RIGHT BETWEEN S AND R, OFFLOAD AND LOAD, PROCEED AND TURN LEFT INTO SOUTPAN ROAD, OFFLOAD AND LOAD, TURN RIGHT INTO MASHAMAITE ROAD, OFFLOAD AND LOAD, TURN RIGHT INTO BUITEKANT ROAD, OFFLOAD AND LOAD, PROCEED AND TURN RIGHT INTO RIETGAT MAIN TAXI RANK, OFFLOAD AND LOAD

7.1.1.2 RIET-GAT TAXI RANK (MABOPANE) (Origin), SOSHANGUVE BLOCK FF, GG AND PP (Destination) -GPTSH(SOLLDTA)3518(1001KJ10021700056735)FROM RIETGAT MAIN TAXI RANK, LOAD, PROCEED AND TURN LEFT INTO BUITEKANT STREET, PROCEED AND TURN RIGHT INTO MASHAMAITE STREET, OFFLOAD AND LOAD, TURN LEFT INTO BLOCK FF, OFFLOAD AND LOAD, PROCEED AND TURN LEFT BETWEEN BLOCK FF AND GG, OFFLOAD AND LAOD, TURN RIGHT INTO BLOCK GG, OFFLOAD AND LOAD, PROCEED AND TURN RIGHT MANGOPE HIGHWAY, PROCEED AND TURN LEFT BETWEEN BLOCK HH AND CHRIS- HANI, OFFLOAD AND LOAD, PROCEED AND TURN RIGHT INTO BLOCK PP, OFFLOAD AND LOAD,

RETURN

FROM SOSHANGUVE CHRIS HANI (BLOCK PP), LOAD, PROCEED TO BLOCK HH, OFFLOAD AND LOAD, TURN LEFT BETWEEN BLOCK HH AND JJ, OFFLOAD AND LOAD, PROCEED STRAIGHT INTO BUITEKANT STREET, OFFLOAD AND LOAD, PROCEED AND TURN RIGHT INTO RIETGAT MAIN TAXI RANK, OFFLOAD AND LOAD.

7.1.1.2 RIET-GAT TAXI RANK (MABOPANE) (Origin), SOSHANGUVE BLOCK T AND V (Destination) -GPTSH(SOLLDTA)3519(1001KJ10021800056736)FROM RIETGAT MAIN TAXI RANK, LOAD, PROCEED AND TURN LEFT INTO BUITEKANT STREET, PROCEED AND TURN RIGHT INTO MASHAMAITE STREET, PROCEED AND TURN LEFT INTO SOUTPAN ROAD, PROCEED STRAIGHT UNTIL STOOTSKOOL, OFFLOAD AND LOAD, TURN RIGHT INTO HAMMANSKRAAL ROAD, TURN LEFT INTO BLOCK T, OFFLOAD AND LOAD, PROCEED AND TURN RIGHT INTO BLOCK V, OFFLOAD AND LOAD,

#### RETURN

FROM SOSHANGUVE BLOCK V, PROCEED AND TURN RIGHT INTO HAMMANSKRAAL ROAD, PROCEED AND TURN LEFT INTO BLOCKS W, R, X, Y, P, S, MM, OFFLOAD AND LOD, TURN RIGHT INTO SOUTPAN ROAD, TURN LEFT INTO MASHAMAITE ROAD, PROCEED STRAIGHT AND TURN RIGHT INTO RIETGAT MAIN TAXI RANK, OFFLOAD AND LOAD, ALL THE WAY.

7.1.1.2 RIET-GAT TAXI RANK (MABOPANE) (Origin), SOSHANGUVE BLOCK T AND V (Destination) -GPTSH(SOLLDTA)3520(1001KJ10021800056737)FROM RIETGAT MAIN TAXI RANK, LOAD, TURN LEFT INTO BUITEKANT STREET, PROCEED AND TURN RIGHT INTO MASHAMAITE ROAD, PROCEED STRAIGHT UNTIL BLOCK DD CROSSROAD, TURN LEFT INTO BLOCK FF OUTLINE, PROCEED AND TURN RIGHT INTO HAMMANSKRAL ROAD, PROCEED AND TURN LEFT INTO BLOCK T, OFFLOAD AND LOAD, PROCEED AND TURN RIGHT INTO BLOCK V, PROCEED AND TURN RIGHT INTO HAMMANSKRAAL ROAD,

## RETURN

ROM SOSHANGUVE BLOCK V, PROCEED AND TURN RIGHT INTO HAMMANSKRAAL ROAD, PROCEED AND TURN LEFT INTO BLOCKS W, R, X, Y, P, S, MM, OFFLOAD AND LOD, TURN RIGHT INTO SOUTPAN ROAD, TURN LEFT INTO MASHAMAITE ROAD, PROCEED STRAIGHT AND TURN RIGHT INTO RIETGAT MAIN TAXI RANK, OFFLOAD AND LOAD, ALL THE WAY.

- 7.1.1.2 RIET-GAT TAXI RANK (MABOPANE) (Origin), SOUTPAN TEMPORARY ALLOCATED TAXI RANK (Destination) -GPTSH(SOLLDTA)3521(1001KJ10021900056738)FROM RIETGAT MAIN TAXI RANK, LOAD, PROCEED AND TURN LEFT INTO BUITEKANT STREET, PROCEED AND TURN RIGHT INTO MASHAMAITE ROAD, PROCEED STRAIGHT UNTIL BLOCK DD CROSSROAD, TURN LEFT INTO BLOCK FF OUTLINE, PROCEED AND TURN RIGHT INTO HAMMANSKRAL ROAD, TURN LEFT INTO M35, PROCEED STRAIGHT UNTIL SOUTPAN TRADING STORE, OFFLOAD AND LOAD, TURN RIGHT INTO SOSHANGUVE SOUTPAN SECTION, PROCEED TO SOUTPAN TEMPORARY ALLOCATED TAXI RANK, DROP OFF AND LOAD. RETURN USING SAME ROUTE:
- 7.1.1.2 RIET-GAT TAXI RANK (MABOPANE) (Origin), GA-RANKUWA MAIN TAXI RANK (Destination) -GPTSH(SOLLDTA)3522(1001KJ10021A00056739)FROM RIETGAT MAIN TAXI RANK, LOAD, TURN RIGHT INTO BUITERKANT STREET, PROCEED AND TURN RIGHT INTO COMMISIONER STREET, PROCEED UNTIL WALTER GARAGE, TURN LEFT BETWEEN BLOCK A AND B, DROP OFF ONLY, PROCEED INTO GARANKUWA ZONE 16, PROCEED TO RAMOGODU SECTION, OFFLOAD, TURN LEFT INTO TAILUS STATION, OFFLOAD, PROCEED AND TURN RIGHT INTO HOSPITAL ROAD, OFFLOAD, PROCEED AND TURN LEFT INTO GEORGE MOKHARI HOSPITAL MAIN TAXI RANK, DROP OFF AND LOAD.

RETURN BACK THE SAME ROUTE.

7.1.1.2 RIET-GAT TAXI RANK (MABOPANE) (Origin), SOSHANGUVE EXTENSION 10 (Destination) -GPTSH(SOLLDTA)3523(1001KJ10021B00056742)FROM REITGAT MAIN TAXI RANK, LOAD, TURN RIGHT INTO BUITEKANT STREET, TURN RIGHT INTO RUTH FIRST ROAD, TURN LEFT INTO M17, TURN LEFT INTO BLOCK TT SHOPPING COMPLEX, PROCEED TO REFITLHILEPELE PRIMARY SCHOOL, OFFLOAD AND LOAD, TURN RIGHT INTO COLLEN TAVERN, OFFLOAD AND LOAD, TURN LEFT INTO MADIBA PRIMARY SCHOOL, OFFLOAD AND LOAD, PROCEED AND PASS DITAUNG SECTION NEXT TO ZCC CHURCH, TURN RIGHT INTO EXTENTION 3, OFFLOAD AND LOAD, PROCEED STRAIGHT UNTIL M20 CROSS ROAD, TURN RIGHT INTO KOPANONG RAILWAY STATION, DROP OFF AND LOAD, TURN RIGHT INTO SOSHANGUVE EXTENTION 4, DROP OFF AND LOAD, PROCEED TO PHOMOLONG STATION, OFFLOAD AND LOAD, TURN LEFT INTO M20, PROCEED UNTIL SOSHANGUVE EXTENTION 5, DROP OFF AND LOAD, TURN LEFT INTO SOSHANGUVE EXTENTION 9, DROP OFF AND LOAD, TURN RIGHT INTO EXTENTION 10, DROP OFF AND LOAD, PROCEED STRAIGHT AND PASS TUMISANG DAY CARE CENTRE, PROCEED TO BOIPELO DAY CARE CENTRE, DROP OFF AND LOAD, PROCEED TO KGETHEGO DAY CARE CENTRE, DROP OFF AND LOAD, PROCEED TO AYANDA PRIMARY SCHOOL. OFFLOAD AND LOAD, PROCEED TO NEW SOUTH AFRICA HARDWARE, OFFLOAD AND LOAD, TURN LEFT INTO SOSHANGUVE EXTENTION 2, OFFLOAD AND LOAD, PROCEED AND TURN RIGHT INTO ITUMELENG PRIMARY 115

SCHOOL ROAD, DROP OFF AND LOAD, TURN LEFT INTO SEKHIKHUNI STREET, PROCEED STRAIGHT AND JOIN M17, DROP OFF AND LOAD,

RETURN BACK THE SAME ROUTE

7.1.1.2 RIET-GAT TAXI RANK (MABOPANE) (Origin), SOSHANGUVE EXTENTION 10, 12 AND 13 (Destination) -GPTSH(SOLLDTA)3523.A1(1001KJ10021C00056744)ALTERNATIVE: FROM RIETGAT MAIN TAXI RANK, LOAD, TURN RIGHT INTO BUITERKANT STREET, TURN RIGHT INTO RUTH FIRST STREET, OFFLOAD AND LOAD, TURN LEFT INTO M17, OFFLOAD AND LOAD, PROCEED STRAIGHT BETWEEN BLOCK TT AND EXTENTION 1, OFFLOAD AND LOAD, PROCEED AND TURN LEFT IKNTO HEBRON ROAD, OFFLOAD AND LOAD, TURN LEFT INTO EXTENTION 13 AND 12, DROP OFF AND LOAD, PROCEED AND TURN LEFT INTO EXTENTION 10, DROP OFF AND LOAD, PROCEED AND TURN RIGHT INTO KGETHEGO DAY CARE CENTRE ROAD, OFFLOAD AND LOAD, PROCEED TO AYANDA DAY CARE CENTRE, OFFLOAD AND LOAD, RETURN BACK USING THE SAME ROUTE.

 7.1.1.2 RIET-GAT TAXI RANK (MABOPANE) (Origin), SOSHANGUVE EXTENTION 1 (Destination) -GPTSH(SOLLDTA)3523.A2(1001KJ10021D00056745)ALTERNATIVE: FROM RIETGAT MAIN TAXI RANK, LOAD, TURN RIGHT INTO BUITERKANT STREET, TURN RIGHT INTO RUTH FIRST ROAD, TURN LEFT INTO M17, TURN RIGHT AT FOURWAY STOP, PROCEED AND ENTER EXTENTION 1, DROP OFF AND LOAD, RETURN: FROM SOSHANGUVE EXTENSION 1, LOAD, PROCEED STRAIGHT INTO HEBRON ROAD, OFFLOAD AND LOAD,

PROCEED AND TURN LEFT INTO M17, PROCEED AND TURN RIGHT INTO RUTH FIRST ROAD, PROCEED AND TURN LEFT INTO BUITEKANT STREET, PROCEED AND TURN LEFT INTO RIETGAT MAIN TAXI RANK,

7.1.1.3 RIET-GAT TAXI RANK (MABOPANE) (Origin), WONDERBOOM STATION MAIN TAXI RANK (Destination) -GPTSH(SOLLDTA)3524(1001KJ1001U300056747)FROM RIETGAT MAIN TAXI RANK, LOAD, TURN RIGHT INTO BUITERKANT STREET, TURN LEFT INTO COMMISIONER STREET, OFF- RAMP INTO R566 (ROSSLYN ROAD), TURN RIGHT INTO WILLEM KRUYWAGEL ROAD, DROP OFF AND LOAD, PROCEED AND TURN LEFT INTO DAAN DEWAT NEL ROAD, OFFLOAD AND LOAD, PROCEED AND TURN LEFT INTO GERRIET MARITZ STREET, OFFLOAD AND LOAD, PROCEED AND TO OK SHOPPING COMPLEX, OFFLOAD AND LOAD, PROCEED INTO GERITZ MARITZ STREET, OFFLOAD AND LOAD, TURN RIGHT INTO KOOS DELAREY STREET, OFFLAOD AND LOAD, TURN LEFT INTO RACHEL- DE BEER STREET, DROP OFF AND LOAD, PROCEED UNTIL WONDERBOOOM STATION MAIN TAXI RANK, DROP OFF AND LOAD.

RETURN:

FROM WONERBOOM MAIN TAXI RANK, LOAD, TURN RIGHT INTO RACHEL DE-BEER STREET, TURN LEFT INTO KOOS DELAREY ROAD, PROCEED AND TURN RIGHT INTO DAAN DE-WET NEL SREET, TURN LEFT INTO WILLEM KRYWAGEL ROAD, TURN RIGHT AND JOIN R566, PROCEED AND ON RAMP LEFT ONTO R80, PROCED INTO COMMISSIONER STREET, OFFLOAD, TURN RIGHT INTO BUITERKANT STREET, OFFLOAD, PROCEED AND TURN LEFT INTO RIETGAT MAIN TAXI RANK, OFFLOAD AND LAOD,

# **JOHANNESBURG**

Address to which representations must be submitted: The Secretary, Local Road Transportation Board, Private Bag X12, Johannesburg, 2000, and the respective applicant.

Adres waarheen vertoë gerig moet word: Die Sekretaris, Plaaslike Padvervoerraad, Privaat Sak X12, Johannesburg, 2000, en die betrokke applikant.

Full particulars in respect of each application are open to inspection at the Local Road Transportation Board's office.

Volle besonderhede ten opsigte van elke aansoek lê ter insae by die Plaaslike Padvervoerraad se kantoor.

# NMBTSHW129

TSHWANE, 0045

5) 1 x 52 (Seating)

3) PO BOX 61204. PIEERE VAN DER RYNEVELD.

Gazette Number: NMBTSHW129 (03 Feb 2020)

1) AOGPGP0128582 2) PHILLIP CHAUKE INTERNATIONAL 6 (PTY)LTD 2019/354642/07

- 4) not available New OL
- 6)
- 7.1.) Proposed List of Routes
- 7.1.1.) Bus-type-service

7.1.1.1. Bosman Station (Pretoria) (Origin), MALAMULELE TAXI RANK (Destination) -

GPBRCBUSCHAUKE01(10012J5001CW10345039)FORWARD JOURNEY: -Depart Pretoria Bosman Station at 08h30. Drive north on Bosman Street, then turn right into Francis Baard Street. Drive east and join N1 north. Drive north on N1. Pass the Kranskop Tollgate. Drive further north until you off-ramp into R101 towards Mookgopong Town. Stop at the Obaro Service Station at about 11h00 to enable passengers to disembark.Depart Obaro Service Station at Mookgopong along R101 northerly and rejoin the N1 towards Polokwane. Drive past Nyl Plaza. Arrive at Polokwane at about 13h00. Turn left into Mangaan Street, then left into Nelson Mandela, right into Doloriet Street, then Polokwane Bus terminal through Silicon, turn right into Doloriet and left into Rissik Street. Drive east past Mall of the North and proceed towardas Mooketsi and stop over at Shell service station at about 14h30. Turn left into R81 drive towards Giyani and stop at Maphalule Fresh Market. Allow passengers to disembark at about 15h15 and resume journey driving further East towards Giyani. At the Masingita Shell service station, turn right and then left at the Greater Giyani municipal offices into the Giyani Bus terminal at about 15h45. Allow passengers to disembark and resume journey back into R81 towards Malamulele town. Turn right at the Malamulele Sasol filling station and then left at the corner of the new Masingita Mall. Drive down until left into the Malamulele Bus Terminal/Rank. Allow passengers to disembark at about 16h30.

RETURN JOURNEY:Depart Malamulele Bus Terminal /Rank at 07h00. Allow passengers to disembark at about 07h00. Turn right and then right Masingita Mall, then left at the Malamulele Sasol filling station and then proceed to Giyani on R81. Left the corner of the Masingita Shell filling station, then left at Giyani Municipal offices and stop at Giyani Bus Rank. Take more passengers, depart at 07h50and drive right in to the main road, left into the R81 towards Mooketsi. Drive past Mooketsi Shell service station at 10:00 west along R81 towards Polokwane Bus Terminal. Then depart Polokwane at 11:00, turn left into Kleinenberg and then proceed on Devenish and then right into Nelson Mandela and right into N1, proceed towards Mookgopong. Take the off-ramp into R101 towards Mookgopong. Stop briefly at Obaro Service Station at 13:00 then proceed west on R101 and then re-join N1 and then proceed south, passing Kranskop Toll Plaza towards Pretoria. Off-ramp at Pretorius Street and drive until you join Nelson Mandela left, then right into Bosman Street and stop at Pretoria Bosman station to allow passengers to disembark as a final stop at 14h30.

1) AOGPGP01285	82 2) PHILLIP CHAUKE INTERNATIONAL	3) PO BOX 61204, PIEERE VAN DER RYNEVELD,
9	(PTY)LTD 2019/354642/07	TSHWANE, 0045
<ol><li>not available</li></ol>	New OL	5) 1 x 22 (Seating)
6)		Gazette Number: NMBTSHW129 (03 Feb 2020)

7.1.) Proposed List of Routes

7.1.1.) Bus-type-service

7.1.1.1. Bosman Station (Pretoria) (Origin), MALAMULELE TAXI RANK (Destination) -

GPBRCBUSCHAUKE01(10012J5001CW10345039)FORWARD JOURNEY: -Depart Pretoria Bosman Station at 08h30. Drive north on Bosman Street, then turn right into Francis Baard Street. Drive east and join N1 north. Drive north on N1. Pass the Kranskop Tollgate. Drive further north until you off-ramp into R101 towards Mookgopong Town. Stop at the Obaro Service Station at about 11h00 to enable passengers to disembark.Depart Obaro Service Station at Mookgopong along R101 northerly and rejoin the N1 towards Polokwane. Drive past Nyl Plaza. Arrive at Polokwane at about 13h00. Turn left into Mangaan Street, then left into Nelson Mandela, right into Doloriet Street, then Polokwane Bus terminal through Silicon, turn right into Doloriet and left into Rissik Street. Drive east past Mall of the North and proceed towardas Mooketsi and stop over at Shell service station at about 15h15. Turn left into R81 drive towards Giyani and stop at Maphalule Fresh Market. Allow passengers to disembark at about 15h15 and resume journey driving further East towards Giyani. At the Masingita Shell service station, turn right and then left at the Greater Giyani municipal offices into the Giyani the Giyani Bus terminal at about 15h45. Allow passengers to disembark and resume journey back into R81 towards Malamulele town. Turn right at the Malamulele Sasol filling station and then left at the corner of the new Masingita Mall. Drive down until left into the Malamulele Bus Terminal/Rank. Allow passengers to disembark at about 16h30.

RETURN JOURNEY:Depart Malamulele Bus Terminal /Rank at 07h00. Allow passengers to disembark at about 07h00. Turn right and then right Masingita Mall, then left at the Malamulele Sasol filling station and then proceed to Giyani on R81. Left the corner of the Masingita Shell filling station, then left at Giyani Municipal offices and stop at Giyani Bus Rank. Take more passengers, depart at 07h50and drive right in to the main road, left into the R81 towards Mooketsi. Drive past Mooketsi Shell service station at 10:00 west along R81 towards Polokwane Bus Terminal. Then depart Polokwane at 11:00, turn left into Kleinenberg and then proceed on Devenish and then right into Nelson Mandela and right into N1, proceed towards Mookgopong. Take the off-ramp into R101 towards Mookgopong. Stop briefly at Obaro Service Station at 13:00 then proceed west on R101 and then rejoin N1 and then proceed south, passing Kranskop Toll Plaza towards Pretoria. Off-ramp at Pretorius Street and drive until you join Nelson Mandela left, then right into Bosman Street and stop at Pretoria Bosman station to allow passengers to disembark as a final stop at 14h30.

.....

1) AOGPGP012900	0 2) FL MSIZA 7002145538087	3) SHACK NO U 78	87, DIEPSLOOT, JHB, 2001
4) not available 6)	New OL	5) 1 x 15 (Seating) Gazette Number:	NMBTSHW129 (03 Feb 2020)
7.1.) Proposed List			
7.1.1.) Charter serv			
CHARTER NATIONAL BOARD RC DESTINAT points withi ORIGIN: Fr DESCRIPT destination points withi TIME-TABL SERVICE ( 1. This ope Land Trans Road Traffi the local au 2. A valid of that is, one 3. The veh Regulatory 4. The distii prescribed. 5. This serv chauffer dri 6. A "specia event, or ar specific cor 7. The vehi 8. In the ca namely, na 9. The auth	year from the date of issue. icle that was approved for the operations sh Entity. nguishing mark issued with the operating lic rice is for the conveyance of groups of passe ven vehicle. al event" means a cultural, marriage, funera	vithin the boundaries of auteng. within the Province of uth Africa and transpo- OVINCIAL REGULAT sions of the National L f Gauteng Public Trar e National Road Traffi on. d to the Gauteng Prov all not be altered with ence must be displayed engers on pre-arranged ls, religious, sporting of show, which is to occu venues. er. st keep in the vehicle a umber and address.	of the Republic of South Africa and back to f Gauteng to points with a common orting the same group back to the starting FORY ENTITY : and Transport Act 05 of 2009, the National asport Regulatory Entity of 2011, National c Act, 1996 and all the by-laws relevant to vincial Regulatory Entity on an annual basis, out the approval of the Gauteng Provincial ed on the vehicle at all times in the manner ed trips including special events with a (supporters or participants), recreational r or be held on a specific day or a number of a complete passenger list as prescribed, e.
1) AOGPGP012912 0	0 2) PIETER BIER FAMILIE TRUST IT140	4130) PO. BOX 855, F	PYRAMID, PRETORIA, 012
<ol> <li>4) not available</li> <li>6)</li> </ol>	New OL	5) 1 x 29 (Seating) Gazette Number:	
7.1.) Proposed List 7.1.1.) Charter serv			
CHARTER NATIONAL BOARD RC DESTINAT points withi ORIGIN: Fr DESCRIPT destination points withi TIME-TABL SERVICE ( 1. This ope Land Trans Road Traffi the local au	rigin), Pretoria (Destination) - GPBRCCHAR TYPE SERVICES. ROUTE CODE: DUTE CODE:GPBRCCHARTER02 ION: To points with a common destination w in the province of Gauteng. om points situated within the Province of Ga ION: Trips must be between points situated within the boundaries of the Republic of Sou in the Province of Gauteng. E: Pre-arranged trips. CONDITIONS IMPOSED BY GAUTENG PR rating license is subject to all relevant provis port Regulations of 2009, the Regulations o c Act 93 of 1996, Regulations in terms of the thority within the applicant's area of operatio pertificate of fitness (COF) must be submittee	vithin the boundaries of auteng. within the Province of uth Africa and transpo OVINCIAL REGULAT sions of the National L f Gauteng Public Trar e National Road Traffi on.	of the Republic of South Africa and back to f Gauteng to points with a common orting the same group back to the starting FORY ENTITY : and Transport Act 05 of 2009, the National hsport Regulatory Entity of 2011, National

that is, one year from the date of issue.

3. The vehicle that was approved for the operations shall not be altered without the approval of the Gauteng Provincial Regulatory Entity.

4. The distinguishing mark issued with the operating licence must be displayed on the vehicle at all times in the manner prescribed.

5. This service is for the conveyance of groups of passengers on pre-arranged trips including special events with a chauffer driven vehicle.

6. A "special event" means a cultural, marriage, funerals, religious, sporting (supporters or participants), recreational event, or any entertainment, conference, exhibition or show, which is to occur or be held on a specific day or a number of specific consecutive days at a predetermined venue or venues.

7. The vehicle must be marked in the prescribed manner.

8. In the case of a long distance service the holder must keep in the vehicle a complete passenger list as prescribed, namely, name of passenger, contact person, contact number and address.

The authority and conditions contained herein may be reviewed at any time.

NOTE: THESE CONDITIONS MUST BE DISPLAYED WITHIN THE VEHICLE AT ALL TIMES.

1) AOGPGP0129120 2) PIETER BIER FAMILIE TRUST IT1404130 PO. BOX 855, PYRAMID, PRETORIA, 012

1 4) not available New OL 5) 1 x 64 (Seating) Gazette Number: NMBTSHW129 (03 Feb 2020) 6) 7.1.) Proposed List of Routes 7.1.1.) Charter service 7.1.1.1. Pretoria (Origin), Pretoria (Destination) - GPBRCCHARTER02(1100HM1100HM00210425)THE CONVEYANCE OF : CHARTER TYPE SERVICES. NATIONAL ROUTE CODE: BOARD ROUTE CODE: GPBRCCHARTER02 DESTINATION: To points with a common destination within the boundaries of the Republic of South Africa and back to points within the province of Gauteng. ORIGIN: From points situated within the Province of Gauteng. DESCRIPTION: Trips must be between points situated within the Province of Gauteng to points with a common destination within the boundaries of the Republic of South Africa and transporting the same group back to the starting points within the Province of Gauteng. TIME-TABLE: Pre-arranged trips. SERVICE CONDITIONS IMPOSED BY GAUTENG PROVINCIAL REGULATORY ENTITY : 1. This operating license is subject to all relevant provisions of the National Land Transport Act 05 of 2009, the National Land Transport Regulations of 2009, the Regulations of Gauteng Public Transport Regulatory Entity of 2011, National Road Traffic Act 93 of 1996, Regulations in terms of the National Road Traffic Act, 1996 and all the by-laws relevant to the local authority within the applicant's area of operation. 2. A valid certificate of fitness (COF) must be submitted to the Gauteng Provincial Regulatory Entity on an annual basis, that is, one year from the date of issue. 3. The vehicle that was approved for the operations shall not be altered without the approval of the Gauteng Provincial Regulatory Entity. 4. The distinguishing mark issued with the operating licence must be displayed on the vehicle at all times in the manner prescribed. 5. This service is for the conveyance of groups of passengers on pre-arranged trips including special events with a chauffer driven vehicle. 6. A "special event" means a cultural, marriage, funerals, religious, sporting (supporters or participants), recreational event, or any entertainment, conference, exhibition or show, which is to occur or be held on a specific day or a number of specific consecutive days at a predetermined venue or venues. 7. The vehicle must be marked in the prescribed manner. 8. In the case of a long distance service the holder must keep in the vehicle a complete passenger list as prescribed, namely, name of passenger, contact person, contact number and address. 9. The authority and conditions contained herein may be reviewed at any time.

NOTE: THESE CONDITIONS MUST BE DISPLAYED WITHIN THE VEHICLE AT ALL TIMES.

1) AOGPGP0129120 2) P BIER BUSDIENSTE 2007/085018/23 3) PO BOX 855, PYRAMID, PRETORIA, 0120

4) not available New OL6)

5) 1 x 22 (Seating) Gazette Number: NMBTSHW129 (03 Feb 2020)

0)

7.1.) Proposed List of Routes

7.1.1.) Charter service

2

7.1.1.1. Pretoria (Origin), Pretoria (Destination) - GPBRCCHARTER02(1100HM1100HM00210425)THE CONVEYANCE OF :

CHARTER TYPE SERVICES.

NATIONAL ROUTE CODE: BOARD ROUTE CODE:GPBRCCHARTER02

DESTINATION: To points with a common destination within the boundaries of the Republic of South Africa and back to points within the province of Gauteng.

ORIGIN: From points situated within the Province of Gauteng.

DESCRIPTION: Trips must be between points situated within the Province of Gauteng to points with a common destination within the boundaries of the Republic of South Africa and transporting the same group back to the starting points within the Province of Gauteng.

TIME-TABLE: Pre-arranged trips.

SERVICE CONDITIONS IMPOSED BY GAUTENG PROVINCIAL REGULATORY ENTITY :

1. This operating license is subject to all relevant provisions of the National Land Transport Act 05 of 2009, the National Land Transport Regulations of 2009, the Regulations of Gauteng Public Transport Regulatory Entity of 2011, National Road Traffic Act 93 of 1996, Regulations in terms of the National Road Traffic Act, 1996 and all the by-laws relevant to the local authority within the applicant's area of operation.

2. A valid certificate of fitness (COF) must be submitted to the Gauteng Provincial Regulatory Entity on an annual basis, that is, one year from the date of issue.

3. The vehicle that was approved for the operations shall not be altered without the approval of the Gauteng Provincial Regulatory Entity.

4. The distinguishing mark issued with the operating licence must be displayed on the vehicle at all times in the manner prescribed.

5. This service is for the conveyance of groups of passengers on pre-arranged trips including special events with a chauffer driven vehicle.

6. A "special event" means a cultural, marriage, funerals, religious, sporting (supporters or participants), recreational event, or any entertainment, conference, exhibition or show, which is to occur or be held on a specific day or a number of specific consecutive days at a predetermined venue or venues.

7. The vehicle must be marked in the prescribed manner.

8. In the case of a long distance service the holder must keep in the vehicle a complete passenger list as prescribed, namely, name of passenger, contact person, contact number and address.

9. The authority and conditions contained herein may be reviewed at any time.

NOTE: THESE CONDITIONS MUST BE DISPLAYED WITHIN THE VEHICLE AT ALL TIMES.

1) AOGPGP0129120 2) APJ MAKGATHOLELA 6305105670084 3) 1167 BLOCK BB, SOSHANGUVE, TSHWANE, 0152 7

4) not available	New OL	5) 1 x 15 (Seating)	)
6)		Gazette Number:	NMBTSHW129 (03 Feb 2020)

# 7.1.) Proposed List of Routes

7.1.1.) Charter service

7.1.1.1. Pretoria (Origin), Pretoria (Destination) - GPBRCCHARTER02(1100HM1100HM00210425)THE CONVEYANCE OF : CHARTER TYPE SERVICES.

NATIONAL ROUTE CODE:

BOARD ROUTE CODE:GPBRCCHARTER02

DESTINATION: To points with a common destination within the boundaries of the Republic of South Africa and back to points within the province of Gauteng.

ORIGIN: From points situated within the Province of Gauteng.

DESCRIPTION: Trips must be between points situated within the Province of Gauteng to points with a common destination within the boundaries of the Republic of South Africa and transporting the same group back to the starting points within the Province of Gauteng.

TIME-TABLE: Pre-arranged trips.

SERVICE CONDITIONS IMPOSED BY GAUTENG PROVINCIAL REGULATORY ENTITY :

1. This operating license is subject to all relevant provisions of the National Land Transport Act 05 of 2009, the National Land Transport Regulations of 2009, the Regulations of Gauteng Public Transport Regulatory Entity of 2011, National Road Traffic Act 93 of 1996, Regulations in terms of the National Road Traffic Act, 1996 and all the by-laws relevant to the local authority within the applicant's area of operation.

2. A valid certificate of fitness (COF) must be submitted to the Gauteng Provincial Regulatory Entity on an annual basis, that is, one year from the date of issue.

3. The vehicle that was approved for the operations shall not be altered without the approval of the Gauteng Provincial Regulatory Entity.

4. The distinguishing mark issued with the operating licence must be displayed on the vehicle at all times in the manner prescribed.

5. This service is for the conveyance of groups of passengers on pre-arranged trips including special events with a chauffer driven vehicle.

6. A "special event" means a cultural, marriage, funerals, religious, sporting (supporters or participants), recreational event, or any entertainment, conference, exhibition or show, which is to occur or be held on a specific day or a number of specific consecutive days at a predetermined venue or venues.

7. The vehicle must be marked in the prescribed manner.

8. In the case of a long distance service the holder must keep in the vehicle a complete passenger list as prescribed, namely, name of passenger, contact person, contact number and address.
9. The authority and conditions contained herein may be reviewed at any time.
NOTE: THESE CONDITIONS MUST BE DISPLAYED WITHIN THE VEHICLE AT ALL TIMES.

1) AOGPGP012912	4 2) NYALUWO BUSINESS CONSULTANG 2008/194983/23	CY3) 6642 CRANNE 0157	STREET, RUA VISTA, TSHWANE,
<ul><li>4) not available</li><li>6)</li></ul>	New OL	5) 1 x 22 (Seating) Gazette Number:	NMBTSHW129 (03 Feb 2020)
7.1.) Proposed List	of Routes	Gazette Number.	NWD TSTIW 123 (05 1 eb 2020)
7.1.1.) Charter serv			
CHARTER NATIONAL BOARD RC	rigin), Pretoria (Destination) - GPBRCCHAR TYPE SERVICES. ROUTE CODE: DUTE CODE:GPBRCCHARTER02 ION: To points with a common destination w		
points within	n the province of Gauteng. om points situated within the Province of Ga		
DESCRIPT destination points within	ION: Trips must be between points situated within the boundaries of the Republic of Sou n the Province of Gauteng. .E: Pre-arranged trips.	within the Province of	
SERVICE C 1. This ope Land Trans Road Traffie	CONDITIONS IMPOSED BY GAUTENG PR rating license is subject to all relevant provis port Regulations of 2009, the Regulations o c Act 93 of 1996, Regulations in terms of the thority within the applicant's area of operatio	ions of the National I f Gauteng Public Tra e National Road Traff	and Transport Act 05 of 2009, the National
<ol><li>A valid c</li></ol>			vincial Regulatory Entity on an annual basis,
	icle that was approved for the operations sh	all not be altered with	nout the approval of the Gauteng Provincial
prescribed.	nguishing mark issued with the operating lic		
chauffer dri	vice is for the conveyance of groups of passe ven vehicle.		
event, or ar specific cor	secutive days at a predetermined venue or	how, which is to occu venues.	(supporters or participants), recreational or or be held on a specific day or a number of
8. In the cas namely, nai	cle must be marked in the prescribed manners se of a long distance service the holder mus me of passenger, contact person, contact nu ority and conditions contained herein may b	t keep in the vehicle umber and address.	
NOTE: TH	ESÉ CONDITIONS MUST BE DISPLAYÉD	WITHIN THE VEHIC	LE AT ALL TIMES.
1) AOGPGP012916 6	8 2) MHLAMULI KLINNSMAN NKOSI 9502286115080		ET DIE HOEWES X 158, CENTURION, 57 CENTURION METERED TAXI
<ol> <li>4) not available</li> <li>6)</li> </ol>	New OL	5) 1 x 4 (Seating) Gazette Number:	NMBTSHW129 (03 Feb 2020)
7.1.) Proposed List ( 7.1.1.) Metered taxi			
7.1.1.1. Area of Operation - THE CONVEYANCE OF METERED TAXI SERVICES.			
NATIONAL ROUTE CODE: BOARD ROUTE CODE:GPBRCMETCENTURION DESTINATION: To any where in the Republic of South Africa. ORIGIN: The operator is allowed to start the journey from a Holding / Parking area in CENTURION MALL in TSHWANE Metropolitan municipality. DESCRIPTION:Conveyance of Metered taxi type services passengers from any point within the boundaries of			
TIME TABL	Metropolitan Municipality to any point withir ES: Not applicable METCENTURION(1205MG1100HM0021283		
NATIONAL	ROUTE CODE: DUTE CODE:GPBRCMETCENTURION		GE GE METERED TAXI DERVICED.
			5

DESTINATION: To any where in the Republic of South Africa. ORIGIN: The operator is allowed to start the journey from a Holding / Parking area in CENTURION MALL in TSHWANE Metropolitan municipality. DESCRIPTION:Conveyance of Metered taxi type services passengers from any point within the boundaries of TSHWANE Metropolitan Municipality to any point within the Boundaries of the Republic of South Africa. TIME TABLES: Not applicable

1) AOGPGP012917 2	0 2) NKGOLELE BASIL SEDIBE 7906095527082	3) STAND NO 6813, MOGALAKWENA STREET, SOSHANGUVE, 0152
4) not available	New OL	5) 1 x 4 (Seating)
6)		Gazette Number: NMBTSHW129 (03 Feb 2020)
7.1.) Proposed List	of Routes	
7.1.1.) Metered tax	i	
NATIONAL BOARD RC DESTINAT ORIGIN: TH STREET) V DESCRIPT available fo within the E TIME TABL TAXI SERV NATIONAL BOARD RC DESTINAT ORIGIN: TH STREET) V DESCRIPT available fo within the E	vithin TSHWANE Metropolitan Municipality. TON: Conveyance of Metered Taxi passenge or hire by hailing, by telephone or by any oth Boundaries of the Republic of South Africa. LES: Not Applicable - GPBRCMETSEDIBE( /ICE. ROUTE CODE: DUTE CODE: DUTE CODE: GPBRCMETSEDIBE ION: To Any Where in the Republic Of South the Operator is allowed to start the journey F vithin TSHWANE Metropolitan Municipality. TON: Conveyance of Metered Taxi passenge	h Africa. rom ERF 1300 SOSHANGUVE-K, (6813 MOGALAKWENA ers may stand for hire at a holding area as defined above and is er communication the Tshwane Metropolitan Area to anywhere GPGPBRCMETSED0342546)THE CONVEYANCE: METERED
	0 2) JOHANNES GERMAN SHABANGU	3) 30112 FETAKGOMO STREET EX, MAMELODI EAST,
5	8510065384083	TSHWANE, 0122
<ol> <li>4) not available</li> <li>6)</li> </ol>	New OL	5) 1 x 4 (Seating) Gazette Number: NMBTSHW129 (03 Feb 2020)
,		
7.1.) Proposed List 7.1.1.) Metered tax		
<ul> <li>7.1.1.1 Middeor data</li> <li>7.1.1.1 Area of Operation - THE CONVEYANCE: METERED TAXI SERVICE. NATIONAL ROUTE CODE: BOARD ROUTE CODE: GPBRCMETGERMAN DESTINATION: To Any Where in the Republic Of South Africa. ORIGIN: The Operator is allowed to start the journey From a Holding / Parking Area ERF 4328 NELLMAPHIUS X04 (1 LOKILE STREET) within TSHWANE Metropolitan Municipality. DESCRIPTION: Conveyance of Metered Taxi passengers may stand for hire at a holding area as defined above and is available for hire by hailing, by telephone or by any other communication the Tshwane Metropolitan Area to anywhere within the Boundaries of the Republic of South Africa - GPBRCMETGERMAN(GPGPBRCMETGER0342876)THE CONVEYANCE: METERED TAXI SERVICE. NATIONAL ROUTE CODE: BOARD ROUTE CODE: GPBRCMETGERMAN DESTINATION: To Any Where in the Republic Of South Africa. ORIGIN: The Operator is allowed to start the journey From a Holding / Parking Area ERF 4328 NELLMAPHIUS X04 (1 LOKILE STREET) within TSHWANE Metropolitan Municipality. DESCRIPTION: Conveyance of Metered Taxi passengers may stand for hire at a holding area as defined above and is available for hire by hailing, by telephone or by any other communication the Tshwane Metropolitan Area to anywhere within the Boundaries of the Republic Of South Africa.</li> <li>ORIGIN: The Operator is allowed to start the journey From a Holding / Parking Area ERF 4328 NELLMAPHIUS X04 (1 LOKILE STREET) within TSHWANE Metropolitan Municipality.</li> <li>DESCRIPTION: Conveyance of Metered Taxi passengers may stand for hire at a holding area as defined above and is available for hire by hailing, by telephone or by any other communication the Tshwane Metropolitan Area to anywhere within the Boundaries of the Republic of South Africa</li> </ul>		

1) AOGPGP0129170 2) JOHANNES GERMAN SHABANGU 3) 30112 FETAKGOMO STREET EX, MAMELODI EAST,

6	8510065384083	TSHWANE, 012	22
4) not available	New OL	5) 1 x 4 (Seating)	
6)		Gazette Number:	NMBTSHW129 (03 Feb 2020)
	h of Douteo		
7.1.) Proposed List			
7.1.1.) Metered tax			
NATIONA BOARD R DESTINA ORIGIN: T LOKILE S DESCRIP available f within the - GPBRC NATIONA BOARD R DESTINA ORIGIN: T LOKILE S	Deration - THE CONVEYANCE: METERED L ROUTE CODE: OUTE CODE: GPBRCMETGERMAN TION: To Any Where in the Republic Of Sou The Operator is allowed to start the journey TREET) within TSHWANE Metropolitan Mu TION: Conveyance of Metered Taxi passen for hire by hailing, by telephone or by any of Boundaries of the Republic of South Africa METGERMAN(GPGPBRCMETGER034287 L ROUTE CODE: OUTE CODE: GPBRCMETGERMAN TION: To Any Where in the Republic Of Sou The Operator is allowed to start the journey TREET) within TSHWANE Metropolitan Mu TION: Conveyance of Metered Taxi passen	uth Africa. From a Holding / Parki nicipality. gers may stand for him her communication the 76)THE CONVEYANC uth Africa. From a Holding / Parki nicipality.	e at a holding area as defined above and is e Tshwane Metropolitan Area to anywhere E: METERED TAXI SERVICE.
available f	or hire by hailing, by telephone or by any ot		
within the	Boundaries of the Republic of South Africa		
	92 2) THABISO VESTER TRUDY		RAAL ROAD, EXT X09.
1	MAPHOLOGELA 8211210618083	ROOIHUISKRA	
4) not available	New OL	5) 1 x 4 (Seating)	
6)		Gazette Number:	NMBTSHW129 (03 Feb 2020)
7.1.) Proposed List			
7.1.1.) Metered tax	xi		
NATIONA BOARD R DESTINA ORIGIN: T within TSH DESCRIP available f within the TIME TAB THE CON NATIONA BOARD R DESTINA ORIGIN: T within TSH DESCRIP available f within the TIME TAB	WANE Metropolitan Municipality. TION: Conveyance of Metered Taxi passen or hire by hailing, by telephone or by any ot Boundaries of the Republic of South Africa. LES: Not Applicable VEYANCE: METERED TAXI SERVICE. L ROUTE CODE: OUTE CODE: GPBRCMETTHABISOV TION: To Any Where in the Republic Of Sou The Operator is allowed to start the journey WANE Metropolitan Municipality. TION: Conveyance of Metered Taxi passen or hire by hailing, by telephone or by any ot Boundaries of the Republic of South Africa.	uth Africa. from ERF 2/2072 THE gers may stand for him her communication the uth Africa. from ERF 2/2072 THE gers may stand for him her communication the	REEDS X09 (33 ROOIHUISKRAAL ROAD ) e at a holding area as defined above and is e Tshwane Metropolitan Area to anywhere
NATIONA BOARD R DESTINA ORIGIN: T within TSH DESCRIP available f within the TIME TAB THE CON	WANE Metropolitan Municipality.	uth Africa. from ERF 2/2072 THE gers may stand for him her communication the	REEDS X09 (33 ROOIHUISKRAAL ROAD ) e at a holding area as defined above and is
			7

BOARD ROUTE CODE: GPBRCMETTHABISOV DESTINATION: To Any Where in the Republic Of South Africa. ORIGIN: The Operator is allowed to start the journey from ERF 2/2072 THE REEDS X09 (33 ROOIHUISKRAAL ROAD ) within TSHWANE Metropolitan Municipality. DESCRIPTION: Conveyance of Metered Taxi passengers may stand for hire at a holding area as defined above and is available for hire by hailing, by telephone or by any other communication the Tshwane Metropolitan Area to anywhere within the Boundaries of the Republic of South Africa. TIME TABLES: Not Applicable 1) AOGPGP0129198 2) FUNZANI MUTSHINYA 89060812390893) 5877 INQWAQWA STREET, OLIEVENHOUBOSCH EXT22, TSHWANE, 0175 8 4) not available 5) 1 x 4 (Seating) New OL 6) Gazette Number: NMBTSHW129 (03 Feb 2020) 7.1.) Proposed List of Routes 7.1.1.) Metered taxi 7.1.1.1. Area of Operation - THE CONVEYANCE: METERED TAXI SERVICE. NATIONAL ROUTE CODE: BOARD ROUTE CODE: GPBRCMETUBER1 DESTINATION: To Any Where in the Republic Of South Africa. ORIGIN: The Operator is allowed to start the journey from Cnr. Eskia Mphahlele and WF Nkomo within TSHWANE Metropolitan Municipality. DESCRIPTION: Conveyance of Metered Taxi passengers may stand for hire at a holding area as defined above and is available for hire by hailing, by telephone or by any other communication the Tshwane Metropolitan Area to anywhere within the Boundaries of the Republic of South Africa. TIME TABLES: Not Applicable - GPBRCMETUBER1(1205N912059J10261158)THE CONVEYANCE: METERED TAXI SERVICE. NATIONAL ROUTE CODE: BOARD ROUTE CODE: GPBRCMETUBER1 DESTINATION: To Any Where in the Republic Of South Africa. ORIGIN: The Operator is allowed to start the journey from Cnr. Eskia Mphahlele and WF Nkomo within TSHWANE Metropolitan Municipality. DESCRIPTION: Conveyance of Metered Taxi passengers may stand for hire at a holding area as defined above and is available for hire by hailing, by telephone or by any other communication the Tshwane Metropolitan Area to anywhere within the Boundaries of the Republic of South Africa. TIME TABLES: Not Applicable 1) AOGPGP0129200 2) RABELANI RODNEY NDOU 3) 47 LOERIES PLACE, 640 3RD ROAD, MONTANA, 8505035817089 0151 CENTURION METERED TAXI ASSOCIATION 0 4) not available New OL 5) 1 x 4 (Seating) 6) Gazette Number: NMBTSHW129 (03 Feb 2020) 7.1.) Proposed List of Routes 7.1.1.) Metered taxi 7.1.1.1. Area of Operation - THE CONVEYANCE OF METERED TAXI SERVICES. NATIONAL ROUTE CODE: BOARD ROUTE CODE: GPBRCMETCENTURION DESTINATION: To any where in the Republic of South Africa. ORIGIN: The operator is allowed to start the journey from a Holding / Parking area in CENTURION MALL in TSHWANE Metropolitan municipality. DESCRIPTION: Conveyance of Metered taxi type services passengers from any point within the boundaries of TSHWANE Metropolitan Municipality to any point within the Boundaries of the Republic of South Africa. TIME TABLES: Not applicable - GPBRCMETCENTURION(1205MG1100HM00212833)THE CONVEYANCE OF METERED TAXI SERVICES. NATIONAL ROUTE CODE: BOARD ROUTE CODE: GPBRCMETCENTURION DESTINATION: To any where in the Republic of South Africa. ORIGIN: The operator is allowed to start the journey from a Holding / Parking area in CENTURION MALL in TSHWANE Metropolitan municipality. DESCRIPTION: Conveyance of Metered taxi type services passengers from any point within the boundaries of TSHWANE Metropolitan Municipality to any point within the Boundaries of the Republic of South Africa. TIME TABLES: Not applicable 8

7.1.1.2. Area of Operation - The conveyance: Metered taxi service.

National Route code:

Board route code:

Destination: To any where in the Republic of South Africa. (This must be in accordance with the application made before the Gauteng Provincial Regulatory Entity. ).

Origin: The operator is allowed to start the journey from HADDINGTON IN CENTURION.

Description:

Time Tables: Not applicable

Service conditions imposed by the Gauteng Provincial Regulatory Entity:

1. This operating license is subject to all relevant provisions of the National Land Transport Act 05 of 2009, the National Land Transport Regulations of 2009, the Regulations of Gauteng Public Transport Regulatory Entity of 2011, National Road Traffic Act 93 of 1996, Regulations in terms of the National Road Traffic Act, 1996 and all the by-laws relevant to the local authorities where the operator operates.

2. A valid certificate of fitness (COF) must be submitted to the Gauteng Provincial Regulatory Entity., on an annual basis, that is, one year from the date of issue.

3. The distinguishing mark issued with the operating licence must be displayed on the vehicle at all times in the manner prescribed.

4. The operator is allowed to operate a public transport service by means of a motor vehicle which is designed, or lawfully adapted, in compliance with the National Road Traffic Act, (Act No. 93 of 1996), to carry fewer than 7 seated persons, including the driver, where that vehicle:

(a) is available for hire by hailing, by telephone or otherwise;

(b) may stand for hire at a rank as defined above; and

(c) is equipped with a sealed meter calibrated to the specific vehicle in use, in good working order, for the purpose of determining the fare payable.

5. Metered taxis may leave their defined areas of operation if:

They carry the same passengers to and from their destinations or if the taxi returns empty.

6. The vehicle must be marked in the prescribed manner.

7. The vehicle that was approved for the operations shall not be altered without the Gauteng Provincial Regulatory Entity's approval.

8. A metered taxi may be operated at a fare not determined by the meter if the fare for the particular journey is agreed before the journey begins.

9. The authority and conditions contained herein may be reviewed at any time.

NOTE: THESE CONDITIONS MUST BE DISPLAYED WITHIN THE VEHICLE AT ALL TIMES. -

GPBRCMETCENTURION1(1205MG1205MG00227465)The conveyance: Metered taxi service.

National Route code:

Board route code:

Destination: To any where in the Republic of South Africa. (This must be in accordance with the application made before the Gauteng Provincial Regulatory Entity. ).

Origin: The operator is allowed to start the journey from HADDINGTON IN CENTURION.

Description:

Time Tables: Not applicable

Service conditions imposed by the Gauteng Provincial Regulatory Entity:

1. This operating license is subject to all relevant provisions of the National Land Transport Act 05 of 2009, the National Land Transport Regulations of 2009, the Regulations of Gauteng Public Transport Regulatory Entity of 2011, National Road Traffic Act 93 of 1996, Regulations in terms of the National Road Traffic Act, 1996 and all the by-laws relevant to the local authorities where the operator operates.

2. A valid certificate of fitness (COF) must be submitted to the Gauteng Provincial Regulatory Entity., on an annual basis, that is, one year from the date of issue.

3. The distinguishing mark issued with the operating licence must be displayed on the vehicle at all times in the manner prescribed.

4. The operator is allowed to operate a public transport service by means of a motor vehicle which is designed, or lawfully adapted, in compliance with the National Road Traffic Act, (Act No. 93 of 1996), to carry fewer than 7 seated persons, including the driver, where that vehicle:

(a) is available for hire by hailing, by telephone or otherwise;

(b) may stand for hire at a rank as defined above; and

(c) is equipped with a sealed meter calibrated to the specific vehicle in use, in good working order, for the purpose of determining the fare payable.

5. Metered taxis may leave their defined areas of operation if:

They carry the same passengers to and from their destinations or if the taxi returns empty.

6. The vehicle must be marked in the prescribed manner.

7. The vehicle that was approved for the operations shall not be altered without the Gauteng Provincial Regulatory Entity's approval.

8. A metered taxi may be operated at a fare not determined by the meter if the fare for the particular journey is agreed before the journey begins.

9. The authority and conditions contained herein may be reviewed at any time.

NOTE: THESE CONDITIONS MUST BE DISPLAYED WITHIN THE VEHICLE AT ALL TIMES.

1) AOGPGP0129212 2) DUDUZILE SANDRA THUZI

3) STAND 644 BLOCK FF, SOSHANGUVE, TSHWANE,

3 4) not available 6)	8903130372086 New OL	0152 5) 1 x 4 (Seating) Gazette Number: NMBTSHW129 (03 Feb 2020)
<ul><li>7.1.) Proposed List of Routes</li><li>7.1.1.) Metered taxi</li></ul>		
7.1.1.1. Area of Op NATIONAI BOARD R DESTINAT ORIGIN: T Metropolita DESCRIP available fo within the I TIME TAB SERVICE. NATIONAI BOARD R DESTINAT ORIGIN: T Metropolita DESCRIP available fo within the I	Deration - THE CONVEYANCE: METERED T L ROUTE CODE: OUTE CODE: GPBRCMETUBER1 FION: To Any Where in the Republic Of Sout the Operator is allowed to start the journey fr an Municipality. TION: Conveyance of Metered Taxi passeng or hire by hailing, by telephone or by any oth Boundaries of the Republic of South Africa. LES: Not Applicable - GPBRCMETUBER1(1 L ROUTE CODE: OUTE CODE: OUTE CODE: GPBRCMETUBER1 FION: To Any Where in the Republic Of South the Operator is allowed to start the journey fr an Municipality. FION: Conveyance of Metered Taxi passeng	n Africa. om Cnr. Eskia Mphahlele and WF Nkomo within TSHWANE ers may stand for hire at a holding area as defined above and is er communication the Tshwane Metropolitan Area to anywhere 205N912059J10261158)THE CONVEYANCE: METERED TAXI
1) AOGPGP01292 <sup>-</sup> 3	14 2) MAROALE CHRISTOPHER MASHILOANE 9012205853084	3) 386 MOGOLODI STREET, MAMELODI WEST, PRETORIA, 0122 TSHWANE METERED TAXI ASSOCIATION
<ol> <li>4) not available</li> <li>6)</li> </ol>	New OL	5) 1 x 4 (Seating) Gazette Number: NMBTSHW129 (03 Feb 2020)
<ul><li>7.1.) Proposed List of Routes</li><li>7.1.1.) Metered taxi</li></ul>		
<ul> <li>7.1.1.1 Area of Operation - The conveyance: Metered taxi service. National Route code: Board route code: Destination: To any where in the Republic of South Africa. (This must be in accordance with the application made before the Gauteng Provincial Regulatory Entity. ). Origin: The operator is allowed to start the journey from CNR JEPPE &amp; ESSELEN STREET(SUNNYSIDE) IN TSHWANE METRO. Description: Time Tables: Not applicable - GPBRCMETPTA5(1205NB1205NB00205151)The conveyance: Metered taxi service. National Route code: Board route code: Destination: To any where in the Republic of South Africa. (This must be in accordance with the application made before the Gauteng Provincial Regulatory Entity. ). Origin: The operator is allowed to start the journey from CNR JEPPE &amp; ESSELEN STREET(SUNNYSIDE) IN TSHWANE METRO. Description: To any where in the Republic of South Africa. (This must be in accordance with the application made before the Gauteng Provincial Regulatory Entity. ). Origin: The operator is allowed to start the journey from CNR JEPPE &amp; ESSELEN STREET(SUNNYSIDE) IN TSHWANE METRO. Description: Time Tables: Not applicable</li> </ul>		
1) AOGPGP01292 <sup>-</sup> 5	14 2) NGUDLAMINILOO (PTY) LTD 2017/331610/07	3) STAND NO 640, SCHOENSDAL, TSHWANE, 1331
<ol> <li>4) not available</li> <li>6)</li> </ol>	New OL	5) 1 x 4 (Seating) Gazette Number: NMBTSHW129 (03 Feb 2020)
<ul><li>7.1.) Proposed List of Routes</li><li>7.1.1.) Charter service</li></ul>		
7.1.1.1. Pretoria (Origin), Pretoria (Destination) - GPBRCCHARTER02(1100HM1100HM00210425)THE CONVEYANCE OF : CHARTER TYPE SERVICES. NATIONAL ROUTE CODE:		
NATIONAL		10

BOARD ROUTE CODE: GPBRCCHARTER02

DESTINATION: To points with a common destination within the boundaries of the Republic of South Africa and back to points within the province of Gauteng.

ORIGIN: From points situated within the Province of Gauteng.

DESCRIPTION: Trips must be between points situated within the Province of Gauteng to points with a common destination within the boundaries of the Republic of South Africa and transporting the same group back to the starting points within the Province of Gauteng.

TIME-TABLE: Pre-arranged trips.

SERVICE CONDITIONS IMPOSED BY GAUTENG PROVINCIAL REGULATORY ENTITY :

1. This operating license is subject to all relevant provisions of the National Land Transport Act 05 of 2009, the National Land Transport Regulations of 2009, the Regulations of Gauteng Public Transport Regulatory Entity of 2011, National Road Traffic Act 93 of 1996, Regulations in terms of the National Road Traffic Act, 1996 and all the by-laws relevant to the local authority within the applicant's area of operation.

2. A valid certificate of fitness (COF) must be submitted to the Gauteng Provincial Regulatory Entity on an annual basis, that is, one year from the date of issue.

3. The vehicle that was approved for the operations shall not be altered without the approval of the Gauteng Provincial Regulatory Entity.

4. The distinguishing mark issued with the operating licence must be displayed on the vehicle at all times in the manner prescribed.

5. This service is for the conveyance of groups of passengers on pre-arranged trips including special events with a chauffer driven vehicle.

6. A "special event" means a cultural, marriage, funerals, religious, sporting (supporters or participants), recreational event, or any entertainment, conference, exhibition or show, which is to occur or be held on a specific day or a number of specific consecutive days at a predetermined venue or venues.

7. The vehicle must be marked in the prescribed manner.

8. In the case of a long distance service the holder must keep in the vehicle a complete passenger list as prescribed, namely, name of passenger, contact person, contact number and address.

9. The authority and conditions contained herein may be reviewed at any time.

NOTE: THESE CONDITIONS MUST BE DISPLAYED WITHIN THE VEHICLE AT ALL TIMES.

1) AOGPGP012921	9 2) NO LIMIT NO REGRET (PTY) LTD	3) 1060 BLOCK XX, SOSHANGUVE, TSHWANE, 0152
2	2019/577921/07	
<ol><li>not available</li></ol>	New OL	5) 1 x 15 (Seating)
6)		Gazette Number: NMBTSHW129 (03 Feb 2020)

7.1.) Proposed List of Routes

7.1.1.) Charter service

7.1.1.1. Pretoria (Origin), Pretoria (Destination) - GPBRCCHARTER02(1100HM1100HM00210425)THE CONVEYANCE OF : CHARTER TYPE SERVICES.

NATIONAL ROUTE CODE:

BOARD ROUTE CODE: GPBRCCHARTER02

DESTINATION: To points with a common destination within the boundaries of the Republic of South Africa and back to points within the province of Gauteng.

ORIGIN: From points situated within the Province of Gauteng.

DESCRIPTION: Trips must be between points situated within the Province of Gauteng to points with a common destination within the boundaries of the Republic of South Africa and transporting the same group back to the starting points within the Province of Gauteng.

TIME-TABLE: Pre-arranged trips

SERVICE CONDITIONS IMPOSED BY GAUTENG PROVINCIAL REGULATORY ENTITY :

1. This operating license is subject to all relevant provisions of the National Land Transport Act 05 of 2009, the National Land Transport Regulations of 2009, the Regulations of Gauteng Public Transport Regulatory Entity of 2011, National Road Traffic Act 93 of 1996, Regulations in terms of the National Road Traffic Act, 1996 and all the by-laws relevant to the local authority within the applicant's area of operation.

2. A valid certificate of fitness (COF) must be submitted to the Gauteng Provincial Regulatory Entity on an annual basis, that is, one year from the date of issue.

3. The vehicle that was approved for the operations shall not be altered without the approval of the Gauteng Provincial Regulatory Entity.

4. The distinguishing mark issued with the operating licence must be displayed on the vehicle at all times in the manner prescribed.

5. This service is for the conveyance of groups of passengers on pre-arranged trips including special events with a chauffer driven vehicle.

6. A "special event" means a cultural, marriage, funerals, religious, sporting (supporters or participants), recreational event, or any entertainment, conference, exhibition or show, which is to occur or be held on a specific day or a number of specific consecutive days at a predetermined venue or venues.

7. The vehicle must be marked in the prescribed manner.

8. In the case of a long distance service the holder must keep in the vehicle a complete passenger list as prescribed, namely, name of passenger, contact person, contact number and address.

9. The authority and conditions contained herein may be reviewed at any time. NOTE: THESE CONDITIONS MUST BE DISPLAYED WITHIN THE VEHICLE AT ALL TIMES.

1) AOGPGP0129224 9	2) DARKY DAGLOUS NKOHLA 5211045208087	<ol> <li>8 MAXWELEL STREET, CW 5, VANDERBIJILPARK, 1911</li> </ol>				
<ol> <li>4) not available</li> <li>6)</li> </ol>	New OL	5) 1 x 15 (Seating) Gazette Number: NMBTSHW129 (03 Feb 2020)				
7.1.) Proposed List o 7.1.1.) Charter servic	7.1.) Proposed List of Routes					
<ul> <li>7.1.1.1. Pretoria (Ori CHARTER T NATIONAL I BOARD ROI DESTINATIO points within ORIGIN: Fro DESCRIPTIO destination v points within TIME-TABLE SERVICE C 1. This opera Land Transp Road Traffic the local auti 2. A valid ce that is, one y 3. The vehic Regulatory E 4. The distin prescribed.</li> <li>5. This servi chauffer driv 6. A "special event, or any specific cons 7. The vehic 8. In the cas namely, nam 9. The author</li> </ul>	gin), Pretoria (Destination) - GPBRCCHART YPE SERVICES. ROUTE CODE: UTE CODE:GPBRCCHARTER02 DN: To points with a common destination wi the province of Gauteng. Im points situated within the Province of Gau ON: Trips must be between points situated within the boundaries of the Republic of Sour the Province of Gauteng. E: Pre-arranged trips. ONDITIONS IMPOSED BY GAUTENG PRO ating license is subject to all relevant provision ort Regulations of 2009, the Regulations of Act 93 of 1996, Regulations in terms of the hority within the applicant's area of operation ertificate of fitness (COF) must be submitted year from the date of issue. I that was approved for the operating lice ce is for the conveyance of groups of passe en vehicle. I event' means a cultural, marriage, funerals y entertainment, conference, exhibition or sh secutive days at a predetermined venue or y le must be marked in the prescribed manne	within the Province of Gauteng to points with a common h Africa and transporting the same group back to the starting WINCIAL REGULATORY ENTITY : ons of the National Land Transport Act 05 of 2009, the National Gauteng Public Transport Regulatory Entity of 2011, National National Road Traffic Act, 1996 and all the by-laws relevant to n. to the Gauteng Provincial Regulatory Entity on an annual basis, Il not be altered without the approval of the Gauteng Provincial nee must be displayed on the vehicle at all times in the manner ngers on pre-arranged trips including special events with a to which is to occur or be held on a specific day or a number of enues. the vehicle a complete passenger list as prescribed, nber and address. reviewed at any time.				
1) AOGPGP0129225 0	2) DARKY DAGLOUS NKOHLA 5211045208087	3) 8 MAXWELEL STREET, CW 5, VANDERBIJILPARK, 1911				
<ol> <li>4) not available</li> <li>6)</li> </ol>	New OL	5) 1 x 9 (Seating) Gazette Number: NMBTSHW129 (03 Feb 2020)				
7.1.) Proposed List o 7.1.1.) Charter service						
CHARTER T NATIONAL I BOARD ROU DESTINATIO points within ORIGIN: Fro DESCRIPTIO destination v points within TIME-TABLE SERVICE C 1. This opera	YPE SERVICES. ROUTE CODE: UTE CODE:GPBRCCHARTER02 DN: To points with a common destination wi the province of Gauteng. om points situated within the Province of Gau ON: Trips must be between points situated within the boundaries of the Republic of Sour the Province of Gauteng. E: Pre-arranged trips. ONDITIONS IMPOSED BY GAUTENG PRO ating license is subject to all relevant provisi	vithin the Province of Gauteng to points with a common h Africa and transporting the same group back to the starting				

Road Traffic Act 93 of 1996. Regulations in terms of the National Road Traffic Act. 1996 and all the by-laws relevant to the local authority within the applicant's area of operation.

2. A valid certificate of fitness (COF) must be submitted to the Gauteng Provincial Regulatory Entity on an annual basis, that is, one year from the date of issue.

3. The vehicle that was approved for the operations shall not be altered without the approval of the Gauteng Provincial Regulatory Entity.

4. The distinguishing mark issued with the operating licence must be displayed on the vehicle at all times in the manner prescribed.

5. This service is for the conveyance of groups of passengers on pre-arranged trips including special events with a chauffer driven vehicle.

6. A "special event" means a cultural, marriage, funerals, religious, sporting (supporters or participants), recreational event, or any entertainment, conference, exhibition or show, which is to occur or be held on a specific day or a number of specific consecutive days at a predetermined venue or venues.

7. The vehicle must be marked in the prescribed manner.

8. In the case of a long distance service the holder must keep in the vehicle a complete passenger list as prescribed, namely, name of passenger, contact person, contact number and address.

9. The authority and conditions contained herein may be reviewed at any time.

NOTE: THESE CONDITIONS MUST BE DISPLAYED WITHIN THE VEHICLE AT ALL TIMES.

1) AOGPGP012922	25 2) KOKETSO SURPRISE BILA	3) 2076 SECTION E, EKANGALA, TSHWANE, 1021
8	9202170731080	
<ol><li>not available</li></ol>	New OL	5) 1 x 15 (Seating)
6)		Gazette Number: NMBTSHW129 (03 Feb 2020)

7.1.) Proposed List of Routes

7.1.1.) Charter service

7.1.1.1. Pretoria (Origin), Pretoria (Destination) - GPBRCCHARTER02(1100HM1100HM00210425)THE CONVEYANCE OF : CHARTER TYPE SERVICES.

NATIONAL ROUTE CODE:

BOARD ROUTE CODE: GPBRCCHARTER02

DESTINATION: To points with a common destination within the boundaries of the Republic of South Africa and back to points within the province of Gauteng.

ORIGIN: From points situated within the Province of Gauteng.

DESCRIPTION: Trips must be between points situated within the Province of Gauteng to points with a common destination within the boundaries of the Republic of South Africa and transporting the same group back to the starting points within the Province of Gauteng.

TIME-TABLE: Pre-arranged trips

SERVICE CONDITIONS IMPOSED BY GAUTENG PROVINCIAL REGULATORY ENTITY :

1. This operating license is subject to all relevant provisions of the National Land Transport Act 05 of 2009, the National Land Transport Regulations of 2009, the Regulations of Gauteng Public Transport Regulatory Entity of 2011, National Road Traffic Act 93 of 1996, Regulations in terms of the National Road Traffic Act, 1996 and all the by-laws relevant to the local authority within the applicant's area of operation.

2. A valid certificate of fitness (COF) must be submitted to the Gauteng Provincial Regulatory Entity on an annual basis, that is, one year from the date of issue.

3. The vehicle that was approved for the operations shall not be altered without the approval of the Gauteng Provincial Regulatory Entity.

4. The distinguishing mark issued with the operating licence must be displayed on the vehicle at all times in the manner prescribed.

5. This service is for the conveyance of groups of passengers on pre-arranged trips including special events with a chauffer driven vehicle.

6. A "special event" means a cultural, marriage, funerals, religious, sporting (supporters or participants), recreational event, or any entertainment, conference, exhibition or show, which is to occur or be held on a specific day or a number of specific consecutive days at a predetermined venue or venues.

7. The vehicle must be marked in the prescribed manner.

8. In the case of a long distance service the holder must keep in the vehicle a complete passenger list as prescribed, namely, name of passenger, contact person, contact number and address.

9. The authority and conditions contained herein may be reviewed at any time.

NOTE: THESE CONDITIONS MUST BE DISPLAYED WITHIN THE VEHICLE AT ALL TIMES.

#### 1) AOGPGP0129232 2) HLOPE'S BUSINESS ENTERPRISES 3) P.O BOX 92670, BOORDFONTEIN, PRETORIA, 0201 2001/051551/23 5 New OL

4) not available

6)

7.1.) Proposed List of Routes

5) 1 x 4 (Seating) NMBTSHW129 (03 Feb 2020) Gazette Number:

## 7.1.1.) Charter service

7.1.1.1. Pretoria (Origin), Pretoria (Destination) - GPBRCCHARTER02(1100HM1100HM00210425)THE CONVEYANCE OF : CHARTER TYPE SERVICES.

NATIONAL ROUTE CODE:

BOARD ROUTE CODE: GPBRCCHARTER02

DESTINATION: To points with a common destination within the boundaries of the Republic of South Africa and back to points within the province of Gauteng.

ORIGIN: From points situated within the Province of Gauteng.

DESCRIPTION: Trips must be between points situated within the Province of Gauteng to points with a common destination within the boundaries of the Republic of South Africa and transporting the same group back to the starting points within the Province of Gauteng.

TIME-TABLE: Pre-arranged trips.

SERVICE CONDITIONS IMPOSED BY GAUTENG PROVINCIAL REGULATORY ENTITY :

1. This operating license is subject to all relevant provisions of the National Land Transport Act 05 of 2009, the National Land Transport Regulations of 2009, the Regulations of Gauteng Public Transport Regulatory Entity of 2011, National Road Traffic Act 93 of 1996, Regulations in terms of the National Road Traffic Act, 1996 and all the by-laws relevant to the local authority within the applicant's area of operation.

2. A valid certificate of fitness (COF) must be submitted to the Gauteng Provincial Regulatory Entity on an annual basis, that is, one year from the date of issue.

3. The vehicle that was approved for the operations shall not be altered without the approval of the Gauteng Provincial Regulatory Entity.

4. The distinguishing mark issued with the operating licence must be displayed on the vehicle at all times in the manner prescribed.

5. This service is for the conveyance of groups of passengers on pre-arranged trips including special events with a chauffer driven vehicle.

6. A "special event" means a cultural, marriage, funerals, religious, sporting (supporters or participants), recreational event, or any entertainment, conference, exhibition or show, which is to occur or be held on a specific day or a number of specific consecutive days at a predetermined venue or venues.

7. The vehicle must be marked in the prescribed manner.

8. In the case of a long distance service the holder must keep in the vehicle a complete passenger list as prescribed, namely, name of passenger, contact person, contact number and address.

9. The authority and conditions contained herein may be reviewed at any time.

NOTE: THESE CONDITIONS MUST BE DISPLAYED WITHIN THE VEHICLE AT ALL TIMES.

## 1) AOGPGP0129232 2) HLOPE'S BUSINESS ENTERPRISES 3) P.O BOX 92670, BOORDFONTEIN, PRETORIA, 0201 6 2001/051551/23

4) not available New OL

5) 1 x 4 (Seating)

Gazette Number: NMBTSHW129 (03 Feb 2020)

## 7.1.) Proposed List of Routes

7.1.1.) Charter service

6)

7.1.1.1. Pretoria (Origin), Pretoria (Destination) - GPBRCCHARTER02(1100HM1100HM00210425)THE CONVEYANCE OF : CHARTER TYPE SERVICES.

NATIONAL ROUTE CODE:

BOARD ROUTE CODE: GPBRCCHARTER02

DESTINATION: To points with a common destination within the boundaries of the Republic of South Africa and back to points within the province of Gauteng.

ORIGIN: From points situated within the Province of Gauteng.

DESCRIPTION: Trips must be between points situated within the Province of Gauteng to points with a common destination within the boundaries of the Republic of South Africa and transporting the same group back to the starting points within the Province of Gauteng.

TIME-TABLE: Pre-arranged trips.

SERVICE CONDITIONS IMPOSED BY GAUTENG PROVINCIAL REGULATORY ENTITY :

1. This operating license is subject to all relevant provisions of the National Land Transport Act 05 of 2009, the National Land Transport Regulations of 2009, the Regulations of Gauteng Public Transport Regulatory Entity of 2011, National Road Traffic Act 93 of 1996, Regulations in terms of the National Road Traffic Act, 1996 and all the by-laws relevant to the local authority within the applicant's area of operation.

2. A valid certificate of fitness (COF) must be submitted to the Gauteng Provincial Regulatory Entity on an annual basis, that is, one year from the date of issue.

3. The vehicle that was approved for the operations shall not be altered without the approval of the Gauteng Provincial Regulatory Entity.

4. The distinguishing mark issued with the operating licence must be displayed on the vehicle at all times in the manner prescribed.

5. This service is for the conveyance of groups of passengers on pre-arranged trips including special events with a chauffer driven vehicle.

6. A "special event" means a cultural, marriage, funerals, religious, sporting (supporters or participants), recreational

event, or any entertainment, conference, exhibition or show, which is to occur or be held on a specific day or a number of specific consecutive days at a predetermined venue or venues.

7. The vehicle must be marked in the prescribed manner.

2001/051551/23

8. In the case of a long distance service the holder must keep in the vehicle a complete passenger list as prescribed,

namely, name of passenger, contact person, contact number and address.

9. The authority and conditions contained herein may be reviewed at any time.

NOTE: THESE CONDITIONS MUST BE DISPLAYED WITHIN THE VEHICLE AT ALL TIMES.

1) AOGPGP0129232 2) HLOPE'S BUSINESS ENTERPRISES 3) P.O BOX 92670, BOORDFONTEIN, PRETORIA, 0201

4) not available New OL 5) 1 x 4 (Seating) 6) Gazette Number: NMBTSHW129 (03 Feb 2020) 7.1.) Proposed List of Routes 7.1.1.) Charter service 7.1.1.1. Pretoria (Origin), Pretoria (Destination) - GPBRCCHARTER02(1100HM1100HM00210425)THE CONVEYANCE OF : CHARTER TYPE SERVICES. NATIONAL ROUTE CODE: BOARD ROUTE CODE: GPBRCCHARTER02 DESTINATION: To points with a common destination within the boundaries of the Republic of South Africa and back to points within the province of Gauteng. ORIGIN: From points situated within the Province of Gauteng. DESCRIPTION: Trips must be between points situated within the Province of Gauteng to points with a common destination within the boundaries of the Republic of South Africa and transporting the same group back to the starting points within the Province of Gauteng. . TIME-TABLE: Pre-arranged trips. SERVICE CONDITIONS IMPOSED BY GAUTENG PROVINCIAL REGULATORY ENTITY : 1. This operating license is subject to all relevant provisions of the National Land Transport Act 05 of 2009, the National Land Transport Regulations of 2009, the Regulations of Gauteng Public Transport Regulatory Entity of 2011, National Road Traffic Act 93 of 1996, Regulations in terms of the National Road Traffic Act, 1996 and all the by-laws relevant to the local authority within the applicant's area of operation. 2. A valid certificate of fitness (COF) must be submitted to the Gauteng Provincial Regulatory Entity on an annual basis, that is, one year from the date of issue. 3. The vehicle that was approved for the operations shall not be altered without the approval of the Gauteng Provincial Regulatory Entity. 4. The distinguishing mark issued with the operating licence must be displayed on the vehicle at all times in the manner prescribed. 5. This service is for the conveyance of groups of passengers on pre-arranged trips including special events with a chauffer driven vehicle. 6. A "special event" means a cultural, marriage, funerals, religious, sporting (supporters or participants), recreational event, or any entertainment, conference, exhibition or show, which is to occur or be held on a specific day or a number of specific consecutive days at a predetermined venue or venues. 7. The vehicle must be marked in the prescribed manner. 8. In the case of a long distance service the holder must keep in the vehicle a complete passenger list as prescribed, namely, name of passenger, contact person, contact number and address. 9. The authority and conditions contained herein may be reviewed at any time. NOTE: THESE CONDITIONS MUST BE DISPLAYED WITHIN THE VEHICLE AT ALL TIMES. 1) AOGPGP0129232 2) HLOPE'S BUSINESS ENTERPRISES 3) P.O BOX 92670, BOORDFONTEIN, PRETORIA, 0201 8 2001/051551/23 4) not available New OL 5) 1 x 4 (Seating) 6) Gazette Number: NMBTSHW129 (03 Feb 2020) 7.1.) Proposed List of Routes 7.1.1.) Charter service 7.1.1.1. Pretoria (Origin), Pretoria (Destination) - GPBRCCHARTER02(1100HM1100HM00210425)THE CONVEYANCE OF : CHARTER TYPE SERVICES. NATIONAL ROUTE CODE: BOARD ROUTE CODE: GPBRCCHARTER02 DESTINATION: To points with a common destination within the boundaries of the Republic of South Africa and back to points within the province of Gauteng. ORIGIN: From points situated within the Province of Gauteng. DESCRIPTION: Trips must be between points situated within the Province of Gauteng to points with a common destination within the boundaries of the Republic of South Africa and transporting the same group back to the starting 15

points within the Province of Gauteng.

TIME-TABLE: Pre-arranged trips.

SERVICE CONDITIONS IMPOSED BY GAUTENG PROVINCIAL REGULATORY ENTITY :

1. This operating license is subject to all relevant provisions of the National Land Transport Act 05 of 2009, the National Land Transport Regulations of 2009, the Regulations of Gauteng Public Transport Regulatory Entity of 2011, National Road Traffic Act 93 of 1996, Regulations in terms of the National Road Traffic Act, 1996 and all the by-laws relevant to the local authority within the applicant's area of operation.

2. A valid certificate of fitness (COF) must be submitted to the Gauteng Provincial Regulatory Entity on an annual basis, that is, one year from the date of issue.

3. The vehicle that was approved for the operations shall not be altered without the approval of the Gauteng Provincial Regulatory Entity.

4. The distinguishing mark issued with the operating licence must be displayed on the vehicle at all times in the manner prescribed.

5. This service is for the conveyance of groups of passengers on pre-arranged trips including special events with a chauffer driven vehicle.

6. A "special event" means a cultural, marriage, funerals, religious, sporting (supporters or participants), recreational event, or any entertainment, conference, exhibition or show, which is to occur or be held on a specific day or a number of specific consecutive days at a predetermined venue or venues.

7. The vehicle must be marked in the prescribed manner.

8. In the case of a long distance service the holder must keep in the vehicle a complete passenger list as prescribed,

namely, name of passenger, contact person, contact number and address.

9. The authority and conditions contained herein may be reviewed at any time.

NOTE: THESE CONDITIONS MUST BE DISPLAYED WITHIN THE VEHICLE AT ALL TIMES.

1) AOGPGP0129232 2) HLOPE'S BUSINESS ENTERPRISES 3) P.O BOX 92670, BOORDFONTEIN, PRETORIA, 0201 9 2001/051551/23

4) not availableNew OL5) 1 x 4 (Seating)6)Gazette Number:NMBTSHW129 (03 Feb 2020)

7.1.) Proposed List of Routes

7.1.1.) Charter service

7.1.1.1. Pretoria (Origin), Pretoria (Destination) - GPBRCCHARTER02(1100HM1100HM00210425)THE CONVEYANCE OF : CHARTER TYPE SERVICES.

NATIONAL ROUTE CODE:

BOARD ROUTE CODE: GPBRCCHARTER02

DESTINATION: To points with a common destination within the boundaries of the Republic of South Africa and back to points within the province of Gauteng.

ORIGIN: From points situated within the Province of Gauteng.

DESCRIPTION: Trips must be between points situated within the Province of Gauteng to points with a common destination within the boundaries of the Republic of South Africa and transporting the same group back to the starting points within the Province of Gauteng.

TIME-TABLE: Pre-arranged trips.

SERVICE CONDITIONS IMPOSED BY GAUTENG PROVINCIAL REGULATORY ENTITY :

1. This operating license is subject to all relevant provisions of the National Land Transport Act 05 of 2009, the National Land Transport Regulations of 2009, the Regulations of Gauteng Public Transport Regulatory Entity of 2011, National Road Traffic Act 93 of 1996, Regulations in terms of the National Road Traffic Act, 1996 and all the by-laws relevant to the local authority within the applicant's area of operation.

2. A valid certificate of fitness (COF) must be submitted to the Gauteng Provincial Regulatory Entity on an annual basis, that is, one year from the date of issue.

3. The vehicle that was approved for the operations shall not be altered without the approval of the Gauteng Provincial Regulatory Entity.

4. The distinguishing mark issued with the operating licence must be displayed on the vehicle at all times in the manner prescribed.

5. This service is for the conveyance of groups of passengers on pre-arranged trips including special events with a chauffer driven vehicle.

6. A "special event" means a cultural, marriage, funerals, religious, sporting (supporters or participants), recreational event, or any entertainment, conference, exhibition or show, which is to occur or be held on a specific day or a number of specific consecutive days at a predetermined venue or venues.

7. The vehicle must be marked in the prescribed manner.

8. In the case of a long distance service the holder must keep in the vehicle a complete passenger list as prescribed,

namely, name of passenger, contact person, contact number and address.

9. The authority and conditions contained herein may be reviewed at any time.

NOTE: THESE CONDITIONS MUST BE DISPLAYED WITHIN THE VEHICLE AT ALL TIMES.

1) AOGPGP0129241 2) MM BAKWA 5707035201081

3) 17 RIVERSIDE, 101 WILD AVENUE, NEWLANDS,

3		0181 PRETOR STATION MET	A PAUL KRUGER GAUTRAIN
<ol> <li>4) not available</li> <li>6)</li> </ol>	New OL	5) 1 x 4 (Seating) Gazette Number:	NMBTSHW129 (03 Feb 2020)
7.1.) Proposed List 7.1.1.) Metered tax			
National R Board rout Destination the Gauter Origin: The TSHWANE Description Time Table National R Board rout Destination the Gauter Origin: The TSHWANE Description Time Table	e code: To any where in the Republic of South Afri perovincial Regulatory Entity. ). e operator is allowed to start the journey from METRO. South applicable - GPBRCMETTMTC1(136 pute code: e code: To any where in the Republic of South Afri perovincial Regulatory Entity. ). e operator is allowed to start the journey from METRO. South Africation South Africation METRO.	ica. (This must be in n CNR SCHEIDING & V34136V340020458 ica. (This must be in n CNR SCHEIDING &	accordance with the application made before
1) AOGPGP012926 8	1 2) DK CHAUKE 8912295824088	, ,	OSHANGUVE, PRETORIA, 0152
<ol> <li>4) not available</li> <li>6)</li> </ol>	New OL	5) 1 x 15 (Seating Gazette Number:	
<ul> <li>7.1.) Proposed List</li> <li>7.1.1.) Charter served</li> <li>7.1.1.1. Pretoria (C)</li> <li>CHARTER</li> <li>NATIONAL</li> <li>BOARD R</li> <li>DESTINAT</li> <li>points with</li> <li>ORIGIN: F</li> <li>DESCRIPT</li> <li>destination</li> <li>points with</li> <li>TIME-TAB</li> <li>SERVICE</li> <li>1. This ope</li> <li>Land Trans</li> <li>Road Traff</li> <li>the local at</li> <li>2. A valid</li> <li>that is, one</li> <li>3. The vef</li> <li>Regulatory</li> <li>4. The dist</li> <li>prescribed</li> <li>5. This ser</li> <li>chauffer dr</li> <li>6. A "speci</li> <li>event, or a</li> <li>specific co</li> <li>7. The veh</li> <li>8. In the ca</li> <li>namely, na</li> <li>9. The autf</li> </ul>	vice rigin), Pretoria (Destination) - GPBRCCHAR TYPE SERVICES. . ROUTE CODE: DUTE CODE:GPBRCCHARTER02 TON: To points with a common destination v in the province of Gauteng. rom points situated within the Province of Ga TON: Trips must be between points situated within the boundaries of the Republic of So in the Province of Gauteng. LE: Pre-arranged trips. CONDITIONS IMPOSED BY GAUTENG PR rating license is subject to all relevant provise sport Regulations of 2009, the Regulations of thority within the applicant's area of operative certificate of fitness (COF) must be submitted year from the date of issue. incle that was approved for the operating licenses is using mark issued with the operating licenses wice is for the conveyance of groups of pass iven vehicle. al event" means a cultural, marriage, funera	RTER02(1100HM110 within the boundaries auteng. within the Province of uth Africa and transp ROVINCIAL REGULA sions of the National of Gauteng Public Tra e National Road Trafon. d to the Gauteng Pro- vall not be altered with ence must be display engers on pre-arrang show, which is to occ venues. er. st keep in the vehicle umber and address.	0HM00210425)THE CONVEYANCE OF : of the Republic of South Africa and back to of Gauteng to points with a common orting the same group back to the starting TORY ENTITY : Land Transport Act 05 of 2009, the National insport Regulatory Entity of 2011, National fic Act, 1996 and all the by-laws relevant to wincial Regulatory Entity on an annual basis, hout the approval of the Gauteng Provincial yed on the vehicle at all times in the manner ged trips including special events with a (supporters or participants), recreational ur or be held on a specific day or a number of a complete passenger list as prescribed, ne.

1) AOGPGP0129264 2) NCANI LWANDLE TRADING 2 ENTERPRISE 2019/101375/07	3) P O BOX 902, PRETORIA, TSHWANE, 0001
4) not available New OL	5) 1 x 9 (Seating)
6)	Gazette Number: NMBTSHW129 (03 Feb 2020)
7.1.) Proposed List of Routes	
7.1.1.) Charter service	
<ul> <li>CHARTER TYPE SERVICES.</li> <li>NATIONAL ROUTE CODE:</li> <li>BOARD ROUTE CODE:GPBRCCHARTER02</li> <li>DESTINATION: To points with a common destina points within the province of Gauteng.</li> <li>ORIGIN: From points situated within the Province DESCRIPTION: Trips must be between points sit destination within the boundaries of the Republic points within the Province of Gauteng.</li> <li>TIME-TABLE: Pre-arranged trips.</li> <li>SERVICE CONDITIONS IMPOSED BY GAUTEN</li> <li>1. This operating license is subject to all relevant Land Transport Regulations of 2009, the Regulat Road Traffic Act 93 of 1996, Regulations in terms the local authority within the applicant's area of o</li> <li>2. A valid certificate of fitness (COF) must be sult that is, one year from the date of issue.</li> <li>3. The vehicle that was approved for the operatio Regulatory Entity.</li> <li>4. The distinguishing mark issued with the operatio prescribed.</li> <li>5. This service is for the conveyance of groups of chauffer driven vehicle.</li> <li>6. A "special event" means a cultural, marriage, fevent, or any entertainment, conference, exhibitit specific consecutive days at a predetermined ver 7. The vehicle must be marked in the prescribed</li> </ul>	tuated within the Province of Gauteng to points with a common of South Africa and transporting the same group back to the starting NG PROVINCIAL REGULATORY ENTITY : provisions of the National Land Transport Act 05 of 2009, the National tions of Gauteng Public Transport Regulatory Entity of 2011, National s of the National Road Traffic Act, 1996 and all the by-laws relevant to peration. bmitted to the Gauteng Provincial Regulatory Entity on an annual basis, ons shall not be altered without the approval of the Gauteng Provincial ting licence must be displayed on the vehicle at all times in the manner f passengers on pre-arranged trips including special events with a funerals, religious, sporting (supporters or participants), recreational on or show, which is to occur or be held on a specific day or a number of nue or venues. manner. er must keep in the vehicle a complete passenger list as prescribed, ttact number and address.

9. The authority and conditions contained herein may be reviewed at any time. NOTE: THESE CONDITIONS MUST BE DISPLAYED WITHIN THE VEHICLE AT ALL TIMES.

## QUEENSTOWN

Address to which representations must be submitted: Department of Roads & Transport, Province of the Eastern Cape, Private Bag X7185, Queenstown, 5320, South Africa.

3

6)

## **CHRIS HANI DISTRICT**

1) AOECCHLB16794 2) Tozama Maxin Mbeteni 56040555160863) 9535 UNATHI MKEFA, EZIBELENI, QUEENSTOWN,

4) not available New OL

5326 QUEENSTOWN UNCEDO TAXI ASSOCIATION 5) 1 x 15 (Seating)

Gazette Number: QTN202001 (20 Feb 2020)

- 7.1.) Proposed List of Routes
- 7.1.1.) Minibus taxi-type service
- 7.1.1.1. Queenstown (Origin), Johannesburg Other (Johannesburg South) (Destination) ecbrcchd135(3100HT12059J10046148)From authorized Queenstown Rank, along N6 via Aliwal North to Bloemfontein, along R30 via Theunissen and Orkney to Klerksdorp, along N12 via Potchefstroom to authorized Johannesburg Rank and return.
- 7.1.1.2. Queenstown (Origin), Umtata (Destination) ecbrcchd136(3100HT3100LI10046149)From authorized Queenstown Rank, along N6, along R61, join Tsomo Raod via Nqamakwe to Ndabakazi junction, join N2, join Tsomo Raod via Nqamakwe to Ndabakazi junction, join N2 via Butterworth to authorized Umtata Rank and return.
- 7.1.1.3. Queenstown (Origin), Umtata (Destination) ecbrcchd137(3100HT3100LI10046150)From authorized Queenstown Rank, along N6, along R61 via Cofimvaba and Engcobo to authorized Umtata Rank and return.
- 7.1.1.4. Queenstown (Origin), Durban CBD (Durban Metro) (Destination) ecbrcchd138(3100HT2206LS10046151)From authorized Queenstown Rank, along N6, along R61 via Cofimvaba to Umtata, along N2 via Qumbu and Mount Frere, bypassing Kokstad, along R56 via Umzimkulu and Pietermaritzburg, along N3 to authorized Durban Rank and return.
- 7.1.1.5. Queenstown Taxi Rank (Origin), Cala (Destination) ecbrcchd1390(30012K31002G10219225)From authorised Queenstown taxi rank along N6 join R396 via Lady Frere to Cala taxi rank Mtata road drop and pickup and return on the same route
- 7.1.1.6. Queenstown Taxi Rank (Origin), Cape Town Taxi Rank(Cape Town) (Destination) ecbrcchd1391(30012K4000WB10219226)From authorised Queenstown taxi rank join R61 via Tarkastad,Cradock,join N9 via Graaf-Reinet,Aberdeen,turn right and join R61 via Beaufort West,join N1 via Laingsburg,Worcester, Wellington,Paarl,Durbanville,Milnerton,Kraaifontein,Kuilsriver,Stellenbosch,or via Fort Beaufort,Grahamstown,on N2,via Port Elizaneth,Humansdorp,Plettenbergbay,Swellendam,join Wilderness,Geoge,Mosselbay,riverdale,Heidelberg,Swellendam,join,R318 via Montagu,Robertson,Aston, Villiersdorp,Caledon,join N2 via Cansbaai, Hermanus, Grabouw,Somerset West,Strand,Ceres,Wellington,Bolalnd areas, Khayelitsha taxi rank drop and pickup,Nyanga taxi rank drop Phillip taxi rank drop,Langa taxi rank drop or join R367 via Molteno,Burgersdorp,Bethuli,join N1 via Richmond,Middleburg join N10 via Hannover,De Aar,Beaufort West to Cape Town Down Station drop and pickup and return on the same route or from ?Queenstown taxi rand alongN6 via Stutterhem join R346 to King Williamstown, along N2 via Port Elizabeth,Mosselbay and Mosselbay and Somerset West to Cape Town Down Station taxi rank drop and pickup and return on the same route
- 7.1.1.7. Queenstown (Origin), Ilinge (Queenstown) (Destination) ecbrcchd109(3100HT320AGM00046120)From authorized Queenstown rank, along N6 to Lessyton, Ezibeleni and Ilinge and return.
- 7.1.1.8. Queenstown (Origin), Queenstown (Destination) ecbrcchd108(3100HT3100HT00046119)From authorized Queenstown Rank, along Victoria Road to Mlungisi and return.
- 7.1.1.9. Queenstown (Origin), Whittlesea/Sada (Destination) ecbrcchd111(3100HT3100MO00046122)From authorized Queenstown Rank, along N6, join R67 to authorized Whittlesea Rank and return.
- 7.1.1.1 Queenstown (Origin), Cofimvaba (Destination) ecbrcchd112(3100HT31003910046123)From authorized Queenstown Rank, along N6, join R61 to Cofimvaba Rank and return.
- 7.1.1.1 Queenstown (Origin), Butterworth (Destination) ecbrcchd113(3100HT31002F10046124)From authorized Queenstown Rank, along N6, along R61, join Tsomo Raod via Nqamakwe to Ndabakazi junction, join N2 to authorized Butterworth Rank and return.
- 7.1.1.1 Queenstown (Origin), Tarkastad (Destination) ecbrcchd114(3100HT3100KJ10046125)From authorized Queenstown Rank, along R61 to Tarkastad and return.
- 7.1.1.1 Queenstown (Origin), Cradock (Destination) ecbrcchd115(3100HT31003H10046126)From authorized Queenstown Rank, along R61 via Tarkastad to Cradock and return.
- 7.1.1.1 Queenstown Taxi Rank (Origin), Durban Taxi Rank (Destination) ecbrcchd1392(30012K20018410219227)From Queenstown taxi rank along N6 join R396 via Lsdy Frere, Cala, join R56 via Elliot, Ugie, Maclear, Mt.Fletcher Matatiele, Cederville, Kokstad, join R56 via UMzimkhulu, Harding, Port Shepstone, Richmond and Durban, Brook street taxi rank drop and pickup and return on the same route
- 7.1.1.1 Queenstown Taxi Rank (Origin), Upington Taxi Rank (Destination) ecbrcchd1393(30012K9001BT10219229)From

Queenstown taxi rank along N6 join R56 via Sterkstroom, Molteno, Steynsburg, middleburg, Colesburg, turn to Hannover, De-Aar, Brixtown, Prieska, Grobelaar Shoop to Uppington taxi rank or along N6 join R61 via Tarkastad, Cradock Middleburg, Colesburg to Uppington taxi rank and return on the same route

- 7.1.1.1 Queenstown Taxi Rank (Origin), Umtata Main Rank (Destination) ecbrcchd1394(30012K30014B10219230)From Queenstown taxi rank along N6 join R61 via Cofimvaba, join Tsomo Road, via Ngqamakwe to Ndabakazi junction join N2 via Butterworth, Idutywa to Umtata taxi rank and back on the same route
- 7.1.1.1 Queenstown Taxi Rank (Origin), Bloemfontein (Destination) ecbrcchd1395(30012K71001G10219231)From Queenstown taxi rank along N6 via Jamestown, Aliwal Noth Rouxville ,Smithfield ,Reddersburg to Bloemfontein Bastioin Square taxi rank drop and pickup and return on the same route
- 7.1.1.1 Queenstown Taxi Rank (Origin), Witbank (Destination) ecbrcchd1396(30012K8100MX10219233)From Queenstown taxi rank,along N6 via Jamestown,Aliwal North,Rouxvile,join Smithfield,Reddersburg,Bloemfontein,drop and pickup at Baston Square taxi or join N8 via Kimberly,join N1 via Ventersburg,Kroonstad,or join R26 via Zastron,Wepener,join N1 via Ventersburg,Kroonstad,or join R26 via Zastron,Wepener,join R10 via Ventersburg,Kroonstad,or join R26 via Zastron,Wepener,join R30 via Virginia,Welkom,Odendaalsrus,Bothaville,Orkney,Stillfontein,Klerksdorp,Ventersdorp,Rustenburg,or via Potchefstroom,Sasolburg,Sebokeng,Vanderbylpark,Litchenburg,Swartruggen,or take R26 via Hobhouse,LadyBrand,Ficksburg,Bethlehem,Harrismith,Vrede,Standerton,Ermelo,take N17,via Batplas,Barberton,Bethal,Secunda drop and pickup at Secunda taxi rank,join R35 via Middleburg,Nelsprui,or join R26 via,Hobhouse,Tweespruit, join R705 via Senekal,Petrustein,Helbron,Vereeniging,Meyerton,Alberton,Germiston,Boksburg,Benoni, Brakpan,Springs,Kempton Park,Tembisa,Sandton,Randburg,Krugersdorp,Roodepoort,Randfontein,Johannesburg,drop and pickup at Park Station,Soweto,Bekkersdaal,Carltonvile,Rustenburg,Marikana, Brits,Garankuwa,Mabopane,Temba,Warmbath,Modimolle, Polokwane,Musina,or join N4 via Komatipoort to Witbank Ulda Road taxi rank drop and pickup and return on the same route
- 7.1.1.1 Queenstown (Origin), Thornhill (Tsolwana Rural) (Destination) ecbrcchd110(3100HT3200IJ10046121)From authorized Queenstown Rank, along R61 to Thornhill Rank and return.
- 7.1.1.2 Queenstown (Origin), King Williams Town (Destination) ecbrcchd116(3100HT31009P10046127)From authorized Queenstown Rank, along N6 to Stutterheim, join R346 to authorized King Williams Town Rank and return.
- 7.1.1.2 Queenstown (Origin), Mdantsane (East London) (Destination) ecbrcchd117(3100HT3204IW10046128)From authorized Queenstown Rank, along N6 to Stutterheim, join R346 to King Williams Town, along N2 to authorized Mdantsane Rank and return.
- 7.1.1.2 Queenstown (Origin), East London (Destination) ecbrcchd118(3100HT31004U10046129)From authorized Queenstown Rank, along N6 via Stutterheim, join Northeast Expressway, along Fitzpatrick Road to authorized East London Rank and return.
- 7.1.1.2 Queenstown (Origin), Lady Frere (Destination) ecbrcchd119(3100HT3100BC10046130)From authorized Queenstown Rank, along N6, join R396 to authorized Lady Frere Rank and return.
- 7.1.1.2 Queenstown (Origin), Dordrecht (Destination) ecbrcchd120(3100HT31004H10046131)From authorized Queenstown Rank, along R392 to authorized Dordrecht Rank and return.
- 7.1.1.2 Queenstown (Origin), Sterkstroom (Destination) ecbrcchd121(3100HT3100K210046132)From authorized Queenstown Rank, along N6, join R56 to authorized Sterkstroom Rank and return.
- 7.1.1.2 Queenstown (Origin), Steynsburg (Destination) ecbrcchd122(3100HT3100K310046133)From authorized Queenstown Rank, along N6, join R56 via Molteno to authorized Steynsburg Rank and return.
- 7.1.1.2 Queenstown (Origin), Burgersdorp (Destination) ecbrcchd123(3100HT31002C10046134)From authorized Queenstown Rank, along N6, join R56 to Molteno, along R397 to authorized Burgersdorp Rank and return.
- 7.1.1.2 Queenstown (Origin), Port Elizabeth (Destination) ecbrcchd124(3100HT3100NP10046135)From authorized Queenstown Rank, along N6 to R61, along R61 to R67, along R67 via Whittlesea, join N2 via Grahamstown to authorized Port Elizabeth Rank and return.
- 7.1.1.2 Queenstown (Origin), George (Destination) ecbrcchd125(3100HT41006410046136)From authorized Queenstown Rank, along N6 to R61, along R61 to R67, along R67 via Whittlesea, join N2 via Grahamstown, Port Elizabeth and Knysna to authorized George Rank and return.
- 7.1.1.3 Queenstown (Origin), George (Destination) ecbrcchd126(3100HT41006410046137)From authorized Queenstown Rank, along N6, along R61 via Cradock, join N9, along N9 via Graaff Reinet and Uniondale, join N12, along N12 to authorized George Rank and return.
- 7.1.1.3 Queenstown (Origin), Mosselbay (Destination) ecbrcchd127(3100HT4100EE10046139)From authorized Queenstown

Rank, along N6 to R61, along R61 to R67, along R67 via Whittlesea, join N2 via Grahamstown, Port Elizabeth and George to authorized Mosselbay Rank and return.

- 7.1.1.3 Queenstown (Origin), Mosselbay (Destination) ecbrcchd128(3100HT4100EE10046140)From authorized Queenstown Rank, along N6, along R61 via Cradock, join N9, along N9 via Graaff Reinet and Uniondale, join N12, along N12 to George, along N2 to authorized Mosselbay Rank and return.
- 7.1.1.3 Queenstown (Origin), Cape Town CBD (City of Cape Town) (Destination) ecbrcchd129(3100HT4209SS10046141)From authorized Queenstown Rank, along N6, join R61, join R67 via Whittlesea, join N2 via Grahamstown and Somerset West to authorized Cape Town Rank and return.
- 7.1.1.3 Queenstown (Origin), Cape Town CBD (City of Cape Town) (Destination) ecbrcchd130(3100HT4209SS10046142)From authorized Queenstown Rank, along N6, join R61 via Cradock, join N9 via Graaff-Reinet and Uniondale, join N12 to Geoge, along N2 via Mossel Bay and Somerset West to authorized Cape Town Rank and return.
- 7.1.1.3 Queenstown (Origin), Cape Town CBD (City of Cape Town) (Destination) ecbrcchd131(3100HT4209SS10046143)From authorized Queenstown Rank, along N6, join R61 via Cradock, join N9 to Aberdeen, along R61 to Beaufort West, along N1 via Laingsburg and Paarl to authorized Cape Town Rank and return.
- 7.1.1.3 Queenstown (Origin), Sterkspruit (Destination) ecbrcchd132(3100HT3100K110046144)From authorized Queenstown Rank, along N6 via Jamestown to Aliwal North, along R58, along R392 via Herschel to authorized Sterkspruit Rank and return.
- 7.1.1.3 Queenstown (Origin), Welkom (Destination) ecbrcchd133(3100HT7100MF10046145)From authorized Queenstown Rank, along N6 via Aliwal North to Bloemfontein, along R30 via Theunissen to authorized Welkom Rank and return.
- 7.1.1.3 Queenstown (Origin), Johannesburg Other (Johannesburg South) (Destination) ecbrcchd134(3100HT12059J10046147)From authorized Queenstown Rank, along N6 via Aliwal North and Smithfield, join the N1 and bypass Bloemfontein, along N1 via Kroonstad and the Kroonval Toll Gate to authorized Johannesburg Rank and return.

1) AOECCHLB168	12 2) NOLULAMO CONSTANCE KANASE	<ol> <li>NGONYAMA VILLAGE, P.O. BOX 1771,</li></ol>
5	6602170723081	QUEENSTOWN, 5320 Vaalbank Taxi Association
<ol> <li>4) not available</li> <li>6)</li> </ol>	New OL	5) 1 x 15 (Seating) Gazette Number: QTN202001 (20 Feb 2020)

7.1.) Proposed List of Routes

- 7.1.1.) Minibus taxi-type service
- 7.1.1.1. Queenstown (Origin), Cofimvaba (Destination) ecbrcchd112(3100HT31003910046123)From authorized Queenstown Rank, along N6, join R61 to Cofimvaba Rank and return.
- 7.1.1.2. Queenstown (Origin), Butterworth (Destination) ecbrcchd113(3100HT31002F10046124)From authorized Queenstown Rank, along N6, along R61, join Tsomo Raod via Nqamakwe to Ndabakazi junction, join N2 to authorized Butterworth Rank and return.
- 7.1.1.3. Queenstown (Origin), Tarkastad (Destination) ecbrcchd114(3100HT3100KJ10046125)From authorized Queenstown Rank, along R61 to Tarkastad and return.
- 7.1.1.4. Queenstown (Origin), King Williams Town (Destination) ecbrcchd116(3100HT31009P10046127)From authorized Queenstown Rank, along N6 to Stutterheim, join R346 to authorized King Williams Town Rank and return.
- 7.1.1.5. Queenstown (Origin), East London (Destination) ecbrcchd118(3100HT31004U10046129)From authorized Queenstown Rank, along N6 via Stutterheim, join Northeast Expressway, along Fitzpatrick Road to authorized East London Rank and return.
- 7.1.1.6. Queenstown (Origin), Lady Frere (Destination) ecbrcchd119(3100HT3100BC10046130)From authorized Queenstown Rank, along N6, join R396 to authorized Lady Frere Rank and return.
- 7.1.1.7. Queenstown (Origin), Sterkstroom (Destination) ecbrcchd121(3100HT3100K210046132)From authorized Queenstown Rank, along N6, join R56 to authorized Sterkstroom Rank and return.
- 7.1.1.8. Queenstown (Origin), Steynsburg (Destination) ecbrcchd122(3100HT3100K310046133)From authorized Queenstown Rank, along N6, join R56 via Molteno to authorized Steynsburg Rank and return.
- 7.1.1.9. Queenstown (Origin), Burgersdorp (Destination) ecbrcchd123(3100HT31002C10046134)From authorized Queenstown Rank, along N6, join R56 to Molteno, along R397 to authorized Burgersdorp Rank and return.

- 7.1.1.1 Queenstown (Origin), Port Elizabeth (Destination) ecbrcchd124(3100HT3100NP10046135)From authorized Queenstown Rank, along N6 to R61, along R61 to R67, along R67 via Whittlesea, join N2 via Grahamstown to authorized Port Elizabeth Rank and return.
- 7.1.1.1 Queenstown (Origin), George (Destination) ecbrcchd125(3100HT41006410046136)From authorized Queenstown Rank, along N6 to R61, along R61 to R67, along R67 via Whittlesea, join N2 via Grahamstown, Port Elizabeth and Knysna to authorized George Rank and return.
- 7.1.1.1 Queenstown (Origin), George (Destination) ecbrcchd126(3100HT41006410046137)From authorized Queenstown Rank, along N6, along R61 via Cradock, join N9, along N9 via Graaff Reinet and Uniondale, join N12, along N12 to authorized George Rank and return.
- 7.1.1.1 Queenstown (Origin), Mosselbay (Destination) ecbrcchd127(3100HT4100EE10046139)From authorized Queenstown Rank, along N6 to R61, along R61 to R67, along R67 via Whittlesea, join N2 via Grahamstown, Port Elizabeth and George to authorized Mosselbay Rank and return.
- 7.1.1.1 Queenstown (Origin), Mosselbay (Destination) ecbrcchd128(3100HT4100EE10046140)From authorized Queenstown Rank, along N6, along R61 via Cradock, join N9, along N9 via Graaff Reinet and Uniondale, join N12, along N12 to George, along N2 to authorized Mosselbay Rank and return.
- 7.1.1.1 Queenstown (Origin), Cape Town CBD (City of Cape Town) (Destination) ecbrcchd129(3100HT4209SS10046141)From authorized Queenstown Rank, along N6, join R61, join R67 via Whittlesea, join N2 via Grahamstown and Somerset West to authorized Cape Town Rank and return.
- 7.1.1.1 Queenstown (Origin), Cape Town CBD (City of Cape Town) (Destination) ecbrcchd130(3100HT4209SS10046142)From authorized Queenstown Rank, along N6, join R61 via Cradock, join N9 via Graaff-Reinet and Uniondale, join N12 to Geoge, along N2 via Mossel Bay and Somerset West to authorized Cape Town Rank and return.
- 7.1.1.1 Queenstown (Origin), Cape Town CBD (City of Cape Town) (Destination) ecbrcchd131(3100HT4209SS10046143)From authorized Queenstown Rank, along N6, join R61 via Cradock, join N9 to Aberdeen, along R61 to Beaufort West, along N1 via Laingsburg and Paarl to authorized Cape Town Rank and return.
- 7.1.1.1 Queenstown (Origin), Sterkspruit (Destination) ecbrcchd132(3100HT3100K110046144)From authorized Queenstown Rank, along N6 via Jamestown to Aliwal North, along R58, along R392 via Herschel to authorized Sterkspruit Rank and return.
- 7.1.1.1 Queenstown (Origin), Welkom (Destination) ecbrcchd133(3100HT7100MF10046145)From authorized Queenstown Rank, along N6 via Aliwal North to Bloemfontein, along R30 via Theunissen to authorized Welkom Rank and return.
- 7.1.1.2 Queenstown (Origin), Johannesburg Other (Johannesburg South) (Destination) ecbrcchd134(3100HT12059J10046147)From authorized Queenstown Rank, along N6 via Aliwal North and Smithfield, join the N1 and bypass Bloemfontein, along N1 via Kroonstad and the Kroonval Toll Gate to authorized Johannesburg Rank and return.
- 7.1.1.2 Queenstown (Origin), Johannesburg Other (Johannesburg South) (Destination) ecbrcchd135(3100HT12059J10046148)From authorized Queenstown Rank, along N6 via Aliwal North to Bloemfontein, along R30 via Theunissen and Orkney to Klerksdorp, along N12 via Potchefstroom to authorized Johannesburg Rank and return.
- 7.1.1.2 Queenstown (Origin), Umtata (Destination) ecbrcchd136(3100HT3100LI10046149)From authorized Queenstown Rank, along N6, along R61, join Tsomo Raod via Nqamakwe to Ndabakazi junction, join N2, join Tsomo Raod via Nqamakwe to Ndabakazi junction, join N2 via Butterworth to authorized Umtata Rank and return.
- 7.1.1.2 Queenstown (Origin), Umtata (Destination) ecbrcchd137(3100HT3100LI10046150)From authorized Queenstown Rank, along N6, along R61 via Cofimvaba and Engcobo to authorized Umtata Rank and return.
- 7.1.1.2 Queenstown (Origin), Durban CBD (Durban Metro) (Destination) ecbrcchd138(3100HT2206LS10046151)From authorized Queenstown Rank, along N6, along R61 via Cofimvaba to Umtata, along N2 via Qumbu and Mount Frere, bypassing Kokstad, along R56 via Umzimkulu and Pietermaritzburg, along N3 to authorized Durban Rank and return.
- 7.1.1.2 Queenstown (Origin), Ezibeleni AA (Queenstown) (Destination) ecbrcchd211(3100HT32041500046233)From authorized Queenstown rank, along N6 to Lessyton and Ezibeleni and return.
- 7.1.1.2 Queenstown (Origin), Molteno (Destination) ecbrcchd213(3100HT3100E510046235)From authorized Queenstown Rank, along N6, join R56 to Molteno and return.
- 7.1.1.2 Queenstown (Origin), Johannesburg Other (Johannesburg South) (Destination) ecbrcchd214(3100HT12059J10046236)From authorized Queenstown Rank, along N6 via Aliwal North to Rouxville, along R26 via Wepener, Bethlehem, Frankfort, Vanderbijlpark and Vereeniging to authorized Johannesburg Rank and return.

- 7.1.1.2 Queenstown (Origin), Vaalbank (Queenstown) (Destination) ecbrcchd212(3100HT320AGR00047758)From authorized Queenstown Rank, along N6 to Vaalbank and return (May operate in reverse direction).
- 7.1.1.2 Lady Frere Taxi Rank (Origin), Cape Town Taxi Rank(Cape Town) (Destination) -

ecbrcchd2120(30014K4000WB10200424)From Vaalbank Taxi Rank via Lady Frere join R396 via Queenstown, take R61 via Tarkastad, Cradock, join N9 via Graaff-Reinet, Aberdeen, or join N6 via Cathcart, Stutterheim, King William's Town, East London, Port Alfred, Alexandria, or join R67 via Whittlesea, Fort Beaufort, Grahamstown, join N2 via Port Elizabeth, Humansdorp, Plettenberg Bay, Knysna, Wilderness, George, Mosselbay, Riversdale, Heideberg, Swellendam, via Montagu, or join R72 via Durbanville, Bellville, Milnerton, Kraaifontein, Kuilsriver, Stellenbosch, or join R318 via Ashton, Villersdorp, join N2 via Caledon, Cansbaai, Grabouw, Somerset West, Strand or join R397 via Molteno, Burgersdorp, Bethuli, join R56 via Steynsburg, Middleburg, De Aar, Britstown, Upington, Springbok, Malmasberry, Houtbay, Simonstown or join N9 via Arbedeen, Willmore, Uniondale, join N12 via Oudtshoorn, join R62 via Ladysmith, or via Ceres, Wellington, Boland Areas, Khayelitsha, Nyanga, Phillipi, Langa to Cape Town and return either way.

- 7.1.1.3 Lady Frere Taxi Rank (Origin), MESSINA TAXI RANK (Destination) ecbrcchd2121(30014K5001CQ10200436)From Vaalbank Taxi Rank via Lady Frere join R396 via Queenstown via Jamestown, Aliwal North, Rouxville, Smithfield, Redderburg, Bloemfontein, or join N8 via Kimberley, join N1 via Ventersburg, Kroonstad, or join R26 via Zastron, Wepener, join R702 via Dewetsdorp or join R26 via Hobhouse, Tweespruit, join R707 via Senekal, Petrustein, Helbrow, Vereeniging, Meyerton, Alberton, Germiston, Boksburg, Benoni, Brakpan, Springs, Kemptonpark, Tembisa, Sandton, Randburg, Krugersdorp, Randfontein, Johannesburg, Soweto, Westonaria, Carletonville, Rustenburg, or join R30 via Virginia, Welkom, Odendaalsrus, Bothaville, Orkney, Stilfontein, Klerksdorp, Potchefstroom, Sasolburg, Sebokeng, Vanderbeilpark, Lichtenburg, Swartruggens, Pretoria, or join R26 via Hobhouse, Lady Brand, Ficksburg, Fouriesburg, Bethlehem, Harrismith, Vrede, Standerton, Ermelo, join N17 via Bethal, Secunda, Middleburg, join N4 via Komatipoort, or join R392 via Dordrecht, Indwe, Cala, join R56 via Elliot, Ugie, Maclear, Mount Fletcher, Matatiele, Kokstad, or join R56 via Cofimvaba, Engcobo, or join R409 via Tsomo, join N2 via Butterworth, Idutywa, Umtata, Tsolo, Qumbu, or join R56 towards Umzimkulu, Harding, Portshepston, Richmond, Durban, Richardsbay, Howick, Escourt, Ladysmith, or via Marikana, Britz, Garankuwa, Mabopane, Themba, Wambath, Modimolle, Polokwane to Musina and return either way.
- 7.1.1.3 Lady Frere AA (Lady Frere) (Origin), Lady Frere Taxi Rank (Destination) ecbrcchd2122(3201IO30014K00200439)From Jojweni, Zigquthu, Zwartwater, Qoqodala, Tsembeyi, Buffeldorrens, Mgqukhwebe, Bankies, Mhlanga, Macubeni, Guba, Maqubela, Greyspan, Cumakala, Ngqanda, Zingcaceni, Manyosi, Bhoqo, Ngonyama, Dubeni, Matyhantya, Makhapusi, Percy, Trust, Hala No. 1, Hala No. 2, or join second road towards Indwe, or unmarked gravel road via Maqashu, Ezingqolweni, Lower Ndonga, Soplan, Lubisi, Askenton, or via Ngcuka, Ngqoko, Bengu, Lanti, Mbinzana, Luqololo, Rwantsana, Tshatshu, Nkolonga, Sikhwanqeni, Nqiningana, Bolotwa, Mpotulo, Xonxa, Kundulu, Gqebenya, Cacadu, Mount Authur to Vaalbank Taxi Rank and return either way.

1) AOECCHLB16884 2) GS Lobi 4808125589087	<ol> <li>P.O.Box 4, Engcobo, Engcobo, 5050 United Engcobo</li></ol>		
9	Taxi Association		
4) not available New OL	5) 1 x 15 (Seating)		
6)	Gazette Number:		

7.1.) Proposed List of Routes

7.1.1.) Minibus taxi-type service

- 7.1.1.1. Engcobo (Origin), Welkom (Via Point 1), Rustenburg (Via Point 2), Klerksdorp (Destination) ecbrcchd244(31005D61009S10047016)From Ngcobo taxi rank join R30 to Welkom, Rusternburg, Klerksdorp and return on the same route
- 7.1.1.2. Engcobo (Origin), Cape Town CBD (City of Cape Town) (Destination) ecbrcchd240(31005D4209SS10047012)From Ngcobo taxi rank join R61 to Umthatha via Mqanduli, join N2 to Idutywa, Butterworth, East London, King Williams'town, Grahamstown, Port Elizabeth, Cape Town and return.
- 7.1.1.3. Engcobo (Origin), Bizana (Destination) ecbrcchd241(31005D31001F10047013)From Ngcobo taxi rank join R61 to Umthatha Lebode, Ngqeleni, Port St Johns, Flagstaff, Bizana and return
- 7.1.1.4. Engcobo (Origin), Pretoria (Destination) ecbrcchd242(31005D1100HM10047014)From Ngcobo taxi rank join N1 to Bloemfontein, Germiston, Johannesburg, Pretoria and return.
- 7.1.1.5. Engcobo (Origin), Pietermaritzburg (PMB/Msunduzi) (Destination) ecbrcchd243(31005D22068T10047015)From Ngcobo taxi rank join R61 to Umthatha join N2 to Umzimkhulu join R56 to Matatiele, Mt'Fletcher, Ixhopo, Richmond, Pietermaritzburg and return
- 7.1.1.6. Engcobo (Origin), JOHANNESBURG PARK CITY MAIN TAXI RANK (Destination) ecbrcchd2442(31005D1001S010200559)From Engcobo via Elliot, Barkly East, Lady Grey, Sterkspruit, Zastron, Wepener, Hobhouse, Tweespruit, Verkeerdevlei, join N1 via Lady Brand, Clocolan, Wellington, Senekal, Heilbron, Sasolburg, Vereeniging, Natalspruit, Germiston, Voslorus, Daveyton, Witbank or via Indwe, Dordrecht, Jamestown, Aliwal North, Rouxville, Smithfield, Redersburg, Bloemfontein, join N1 via Wynburg, Ventersburg, Kroonstad, Pretoria,

Polokwane, or via Brandfort, Theunissen, Welkom, Virginia, Orkney, Klerksdorp, Ventersdorp, Rustenburg, Northern, Thabazimbi, Liphalele, or via Parys, Fochville Carletonville to Johannesburg and return either way

- 7.1.1.7. Engcobo (Origin), Durban Taxi Rank (Destination) ecbrcchd2440(31005D20018410200557)From Engcobo Taxi Rang towards Mqanduli via Idutywa, Port St Johns, Lusikisiki, Flagstaff, Bizana, Port Edward or via Bulwa, Underberg, Bethlehem, Villiers, Standerton or towards Umtata via Tsolo Qumbu, Mount Frere, Mount Ayliff, Kokstad, Umzimkulu, Ixopo, Pietermaritzburg or via Portshepston to Durban and return either way.
- 7.1.1.8. Engcobo (Origin), Cape Town Taxi Rank(Cape Town) (Destination) ecbrcchd2441(31005D4000WB10200558)From Engcobo Taxi Rank via Tsomo, Cofimvaba, Queenstown, take R61 via Tarkastad, Cradock join Graaff-Reinet, Aberdeen, Bloemfontein, Leeu-Gamka, Laingsburg, Toiseriver, Worcester, Paarl take N6 via Cathcart, Stutterheim, King William's Town, East London, Port Alfred, Alexandria, or join R67 via Whittlesea, Fort Beaufort, Grahamstown, join N2 via Port Elizabeth, Humansdorp, Plettenberg bay, Knysna, Wilderness, George, Mosselbay, Riversdale, Heideberg, Swellendam via Montagu or join R72 via Durbanville, Bellville, Milnerton, Kraaifontein, Kuilsriver, Stellenbosch join N2 via Caledon, Campsbay, Grabouw, Somerset west, Strand or join R397 via Molteno, Burgersdorp, Bethuli, Steynsberg, Middleburg or join N9 via Willowmore, Uniondale join N12 via Oudtshoorn, join R62 via Ladysmith, via Ceres, Wellington, Boland area, Khayelitsha, Nyanga, Phillipi, Langa to Cape Town and return either way.
- 7.1.1.9. Engcobo (Origin), Kokstad (Destination) ecbrcchd238(31005D21009Z10047010)Passengers and their personal effects from Ngcobo join R61 to Umthatha join N2 to Tsolo, Qumbu, Mt'Frere, Mt' Ayliff, Kokstad, Mgababa and return
- 7.1.1.1 Engcobo (Origin), Paarl (Destination) ecbrcchd239(31005D4100GH10047011)From Ngcobo taxi rank join R61 to Tsomo, Cofimvaba, Queenstown, Tarkatad, Cradock, Graafreinet, Arbedeen, Beaufort West, Lynsburg, Toiseriver, Wocester, Paarl and return

1) AOECCHLB16897 2) ZM NTAKANA 6109035622086 5	3) P.O.Box 364, Elliot, Elliot, 5460 Elliot Taxi Association
<ul><li>4) not available New OL</li><li>6)</li></ul>	5) 1 x 15 (Seating) Gazette Number: QTN202001 (20 Feb 2020)

7.1.) Proposed List of Routes

7.1.1.) Minibus taxi-type service

- 7.1.1.1. Elliot (Origin), Johannesburg Other (Johannesburg South) (Destination) ecbrcchd010(31005412059J10045988)From authorized Elliot Rank, along R58 via Aliwal North then along N6 through Smithfield, join the N1 and bypass Bloemfontein, along N1 to Kroonstad, along R76 via Orkney to Klerksdorp, along N12 via Potchefstroom to authorized Johannesburg Rank and return.
- 7.1.1.2. Elliot (Origin), Cape Town CBD (City of Cape Town) (Destination) ecbrcchd009(3100544209SS10045987)From authorized Elliot Rank, along R56 via Molteno to Middelburg, along N9 to N10 turn-off to Hanover, then along N1 via Beaufort West and Laingsburg to authorized Cape Town Rank and return.
- 7.1.1.3. Elliot (Origin), Barkly East (Destination) ecbrcchd008(31005431000U10045986)From authorized Elliot Rank, along R58 to Barkly East Rank and return. (May be operated in reverse direction)
- 7.1.1.4. Elliot (Origin), Indwe (Destination) ecbrcchd007(31005431008110045985)From authorized Elliot Rank, along R56 to Indwe Rank and return.
- 7.1.1.5. Elliot (Origin), Engcobo (Destination) ecbrcchd006(31005431005D10045984)From authorized Elliot Rank, unmarked road via Cala Pass to Engcobo and return.
- 7.1.1.6. Elliot (Origin), Ugie (Destination) ecbrcchd005(3100543100L810045983)From authorized Elliot Rank, along R56 to Ugie Rank and return.
- 7.1.1.7. Elliot (Origin), Cala (Destination) ecbrcchd004(31005431002G00045982)From authorized Elliot Rank, along R396 to Cala Rank and return.
- 7.1.1.8. Elliot (Origin), Cape Town CBD (City of Cape Town) (Destination) ecbrcchd247(3100544209SS10048013)From Elliot to Queenstown, Tarkastad, Cradock, Graaff Reinet, Aberdeen, Beaufort West, Cape Town and return.
- 7.1.1.9. Elliot (Origin), Pietermaritzburg (PMB/Msunduzi) (Destination) ecbrcchd245(31005422068T10048012)From Elliot taxi rank to Ugie, Maclear, Tsolo, Ioin N2 to Durban, Pietermaritzburg and return.
- 7.1.1.1 Elliot (Origin), Port Elizabeth (Destination) ecbrcchd248(3100543100NP10048011)From Elliot taxi rank to Queenstown, Fort Beaufort, Grahamstown, Port Elizabeth and return.
- 7.1.1.1 Elliot (Origin), Cape Town CBD (City of Cape Town) (Destination) ecbrcchd246(3100544209SS10048010)From Elliot

Taxi rank to Engcobo, join R61 to Tsomo, Ngqamakwe, join N2 to East London, King William's Town, Grahamstown, Port Elizabeth, Cape Town and return.

7.1.1.1 Elliot (Origin), Rustenburg (Destination) - ecbrcchd249(3100546100IN10048009)From Elliot Taxi rank to Barkley East, Aliwal North, Bloemfontein, Welkom, Klerksdorp, Ventersdorp, Rustenburg and return.

1) AOECCHLB16903 2) ZJ MBOKOTO 6310035792081 8	<ol> <li>P.O.Box 4, Engcobo, Engcobo, 5050 United Engcobo Taxi Association</li> </ol>		
4) not available New OL	5) 1 x 15 (Seating)		
6)	Gazette Number: QTN202001 (20 Feb 2020)		

7.1.) Proposed List of Routes

7.1.1.) Minibus taxi-type service

- 7.1.1.1. Engcobo (Origin), Paarl (Destination) ecbrcchd239(31005D4100GH10047011)From Ngcobo taxi rank join R61 to Tsomo, Cofimvaba, Queenstown, Tarkatad, Cradock, Graafreinet, Arbedeen, Beaufort West, Lynsburg, Toiseriver, Wocester, Paarl and return
- 7.1.1.2. Engcobo (Origin), Cape Town CBD (City of Cape Town) (Destination) ecbrcchd240(31005D4209SS10047012)From Ngcobo taxi rank join R61 to Umthatha via Mqanduli, join N2 to Idutywa, Butterworth, East London, King Williams'town, Grahamstown, Port Elizabeth, Cape Town and return.
- 7.1.1.3. Engcobo (Origin), Kokstad (Destination) ecbrcchd238(31005D21009Z10047010)Passengers and their personal effects from Ngcobo join R61 to Umthatha join N2 to Tsolo, Qumbu, Mt'Frere, Mt' Ayliff, Kokstad, Mgababa and return
- 7.1.1.4. Engcobo (Origin), Cape Town Taxi Rank(Cape Town) (Destination) ecbrcchd2441(31005D4000WB10200558)From Engcobo Taxi Rank via Tsomo, Cofimvaba, Queenstown, take R61 via Tarkastad, Cradock join Graaff-Reinet, Aberdeen, Bloemfontein, Leeu-Gamka, Laingsburg, Toiseriver, Worcester, Paarl take N6 via Cathcart, Stutterheim, King William's Town, East London, Port Alfred, Alexandria, or join R67 via Whittlesea, Fort Beaufort, Grahamstown, join N2 via Port Elizabeth, Humansdorp, Plettenberg bay, Knysna, Wilderness, George, Mosselbay, Riversdale, Heideberg, Swellendam via Montagu or join R72 via Durbanville, Bellville, Milnerton, Kraaifontein, Kuilsriver, Stellenbosch join N2 via Caledon, Campsbay, Grabouw, Somerset west, Strand or join R397 via Molteno, Burgersdorp, Bethuli, Steynsberg, Middleburg or join N9 via Willowmore, Uniondale join N12 via Oudtshoorn, join R62 via Ladysmith, via Ceres, Wellington, Boland area, Khayelitsha, Nyanga, Phillipi, Langa to Cape Town and return either way.
- 7.1.1.5. Engcobo (Origin), JOHANNESBURG PARK CITY MAIN TAXI RANK (Destination) ecbrcchd2442(31005D1001S010200559)From Engcobo via Elliot, Barkly East, Lady Grey, Sterkspruit, Zastron, Wepener, Hobhouse, Tweespruit, Verkeerdevlei, join N1 via Lady Brand, Clocolan, Wellington, Senekal, Heilbron, Sasolburg, Vereeniging, Natalspruit, Germiston, Voslorus, Daveyton, Witbank or via Indwe, Dordrecht, Jamestown, Aliwal North, Rouxville, Smithfield, Redersburg, Bloemfontein, join N1 via Wynburg, Ventersburg, Kroonstad, Pretoria, Polokwane, or via Brandfort, Theunissen, Welkom, Virginia, Orkney, Klerksdorp, Ventersdorp, Rustenburg, Northern, Thabazimbi, Liphalele, or via Parys, Fochville Carletonville to Johannesburg and return either way
- 7.1.1.6. Engcobo (Origin), Pietermaritzburg (PMB/Msunduzi) (Destination) ecbrcchd243(31005D22068T10047015)From Ngcobo taxi rank join R61 to Umthatha join N2 to Umzimkhulu join R56 to Matatiele, Mt'Fletcher, Ixhopo, Richmond, Pietermaritzburg and return
- 7.1.1.7. Engcobo (Origin), Welkom (Via Point 1), Rustenburg (Via Point 2), Klerksdorp (Destination) ecbrcchd244(31005D61009S10047016)From Ngcobo taxi rank join R30 to Welkom, Rusternburg, Klerksdorp and return on the same route
- 7.1.1.8. Engcobo (Origin), Bizana (Destination) ecbrcchd241(31005D31001F10047013)From Ngcobo taxi rank join R61 to Umthatha Lebode, Ngqeleni, Port St Johns, Flagstaff, Bizana and return
- 7.1.1.9. Engcobo (Origin), Pretoria (Destination) ecbrcchd242(31005D1100HM10047014)From Ngcobo taxi rank join N1 to Bloemfontein, Germiston, Johannesburg, Pretoria and return.
- 7.1.1.1 Engcobo (Origin), Durban Taxi Rank (Destination) ecbrcchd2440(31005D20018410200557)From Engcobo Taxi Rang towards Mqanduli via Idutywa, Port St Johns, Lusikisiki, Flagstaff, Bizana, Port Edward or via Bulwa, Underberg, Bethlehem, Villiers, Standerton or towards Umtata via Tsolo Qumbu, Mount Frere, Mount Ayliff, Kokstad, Umzimkulu, Ixopo, Pietermaritzburg or via Portshepston to Durban and return either way.

1)	AOECCHLB16917	2) HM KUBULI 4904115705088	3)	PO BOX 1680,	WESTBOURNE,	QUEENSTOWN,	5320
	0			QUEENSTOWN	N UNCEDO TAXI	ASSOCIATION	
4)	not available	New OL	5)	1 x 15 (Seating)	)		
6)			Ga	zette Number:	QTN202001 (20	) Feb 2020)	

### Culous Hambon. Q ... LOLOS (LO . 05 LOLO)

7.1.) Proposed List of Routes

ς,

7.1.1.) Minibus taxi-type service

- 7.1.1.1. Queenstown (Origin), Durban CBD (Durban Metro) (Destination) ecbrcchd138(3100HT2206LS10046151)From authorized Queenstown Rank, along N6, along R61 via Cofimvaba to Umtata, along N2 via Qumbu and Mount Frere, bypassing Kokstad, along R56 via Umzimkulu and Pietermaritzburg, along N3 to authorized Durban Rank and return.
- 7.1.1.2. Queenstown Taxi Rank (Origin), Cala (Destination) ecbrcchd1390(30012K31002G10219225)From authorised Queenstown taxi rank along N6 join R396 via Lady Frere to Cala taxi rank Mtata road drop and pickup and return on the same route
- 7.1.1.3. Queenstown Taxi Rank (Origin), Cape Town Taxi Rank(Cape Town) (Destination) ecbrcchd1391(30012K4000WB10219226)From authorised Queenstown taxi rank join R61 via Tarkastad,Cradock,join N9 via Graaf-Reinet,Aberdeen,turn right and join R61 via Beaufort West,join N1 via Laingsburg,Worcester, Wellington,Paarl,Durbanville,Milnerton,Kraaifontein,Kuilsriver,Stellenbosch,or via Fort Beaufort,Grahamstown,on N2,via Port Elizaneth,Humansdorp,Plettenbergbay,Swellendam,join Wilderness,Geoge,Mosselbay,riverdale,Heidelberg,Swellendam,join,R318 via Montagu,Robertson,Aston, Villiersdorp,Caledon,join N2 via Cansbaai, Hermanus, Grabouw,Somerset West,Strand,Ceres,Wellington,Bolalnd areas, Khayelitsha taxi rank drop and pickup,Nyanga taxi rank drop Phillip taxi rank drop,Langa taxi rank drop or join R367 via Molteno,Burgersdorp,Bethuli,join N1 via Richmond,Middleburg join N10 via Hannover,De Aar,Beaufort West to Cape Town Down Station drop and pickup and return on the same route or from ?Queenstown taxi rand alongN6 via Stutterhem join R346 to King Williamstown, along N2 via Port Elizabeth,Mosselbay and Mosselbay and Somerset West to Cape Town Down Station taxi rank drop and pickup and return on the same route

7.1.1.4. Queenstown Taxi Rank (Origin), Witbank (Destination) - ecbrcchd1396(30012K8100MX10219233)From Queenstown taxi rank, along N6 via Jamestown, Aliwal North, Rouxvile, join Smithfield, Reddersburg, Bloemfontein, drop and pickup at Baston Square taxi or join N8 via Kimberly, join N1 via Ventersburg, Kroonstad, or join R26 via Zastron, Wepener, join R10 via Ventersburg, Kroonstad, or join R26 via Zastron, Wepener, join R702 via Dewersdorp, or via Brandford, Theunissen, join R30 via Virginia, Welkom, Odendaalsrus, Bothaville, Orkney, Stillfontein, Klerksdorp, Ventersdorp, Rustenburg, or via Potchefstroom, Sasolburg, Sebokeng, Vanderbylpark, Litchenburg, Swartruggen, or take R26 via Hobhouse, LadyBrand, Ficksburg, Bethlehem, Harrismith, Vrede, Standerton, Ermelo, take N17, via Batplas, Barberton, Bethal, Secunda drop and pickup at Secunda taxi rank, join R35 via Middleburg, Nelsprui, or join R26 via, Hobhouse, Tweespruit, join R705 via Senekal, Petrustein, Helbron, Vereeniging, Meyerton, Alberton, Germiston, Boksburg, Benoni, Brakpan, Springs, Kempton Park, Tembisa, Sandton, Randburg, Krugersdorp, Roodepoort, Randfontein, Johannesburg, drop and pickup, at Park Station, Soweto, Bekkersdaal, Carltonvile, Rustenburg, Marikana, Brits, Garankuwa, Mabopane, Temba, Warmbath, Modimolle, Polokwane, Musina, or join N4 via Komatipoort to Witbank Ulda Road taxi rank drop and pickup and return on the same route

- 7.1.1.5. Queenstown Taxi Rank (Origin), Durban Taxi Rank (Destination) ecbrcchd1392(30012K20018410219227)From Queenstown taxi rank along N6 join R396 via Lsdy Frere,Cala, join R56 via Elliot,Ugie, Maclear, Mt.Fletcher Matatiele, Cederville,Kokstad,join R56 via UMzimkhulu,Harding,Port Shepstone,Richmond and Durban,Brook street taxi rank drop and pickup and return on the same route
- 7.1.1.6. Queenstown Taxi Rank (Origin), Upington Taxi Rank (Destination) ecbrcchd1393(30012K9001BT10219229)From Queenstown taxi rank along N6 join R56 via Sterkstroom, Molteno, Steynsburg, middleburg, Colesburg, turn to Hannover, De-Aar, Brixtown, Prieska, Grobelaar Shoop to Uppington taxi rank or along N6 join R61 via Tarkastad, Cradock Middleburg, Colesburg to Uppington taxi rank and return on the same route
- 7.1.1.7. Queenstown Taxi Rank (Origin), Umtata Main Rank (Destination) ecbrcchd1394(30012K30014B10219230)From Queenstown taxi rank along N6 join R61 via Cofimvaba, join Tsomo Road, via Ngqamakwe to Ndabakazi junction join N2 via Butterworth, Idutywa to Umtata taxi rank and back on the same route
- 7.1.1.8. Queenstown Taxi Rank (Origin), Bloemfontein (Destination) ecbrcchd1395(30012K71001G10219231)From Queenstown taxi rank along N6 via Jamestown, Aliwal Noth Rouxville ,Smithfield ,Reddersburg to Bloemfontein Bastioin Square taxi rank drop and pickup and return on the same route
- 7.1.1.9. Queenstown (Origin), Umtata (Destination) ecbrcchd136(3100HT3100LI10046149)From authorized Queenstown Rank, along N6, along R61, join Tsomo Raod via Nqamakwe to Ndabakazi junction, join N2, join Tsomo Raod via Nqamakwe to Ndabakazi junction, join N2 via Butterworth to authorized Umtata Rank and return.
- 7.1.1.1 Queenstown (Origin), Umtata (Destination) ecbrcchd137(3100HT3100LI10046150)From authorized Queenstown Rank, along N6, along R61 via Cofimvaba and Engcobo to authorized Umtata Rank and return.
- 7.1.1.1 Queenstown (Origin), Johannesburg Other (Johannesburg South) (Destination) ecbrcchd134(3100HT12059J10046147)From authorized Queenstown Rank, along N6 via Aliwal North and Smithfield, join the N1 and bypass Bloemfontein, along N1 via Kroonstad and the Kroonval Toll Gate to authorized Johannesburg Rank and return.

- 7.1.1.1 Queenstown (Origin), Johannesburg Other (Johannesburg South) (Destination) ecbrcchd135(3100HT12059J10046148)From authorized Queenstown Rank, along N6 via Aliwal North to Bloemfontein, along R30 via Theunissen and Orkney to Klerksdorp, along N12 via Potchefstroom to authorized Johannesburg Rank and return.
- 7.1.1.1 Queenstown (Origin), Sterkspruit (Destination) ecbrcchd132(3100HT3100K110046144)From authorized Queenstown Rank, along N6 via Jamestown to Aliwal North, along R58, along R392 via Herschel to authorized Sterkspruit Rank and return.
- 7.1.1.1 Queenstown (Origin), Welkom (Destination) ecbrcchd133(3100HT7100MF10046145)From authorized Queenstown Rank, along N6 via Aliwal North to Bloemfontein, along R30 via Theunissen to authorized Welkom Rank and return.
- 7.1.1.1 Queenstown (Origin), Cape Town CBD (City of Cape Town) (Destination) ecbrcchd130(3100HT4209SS10046142)From authorized Queenstown Rank, along N6, join R61 via Cradock, join N9 via Graaff-Reinet and Uniondale, join N12 to Geoge, along N2 via Mossel Bay and Somerset West to authorized Cape Town Rank and return.
- 7.1.1.1 Queenstown (Origin), Cape Town CBD (City of Cape Town) (Destination) ecbrcchd131(3100HT4209SS10046143)From authorized Queenstown Rank, along N6, join R61 via Cradock, join N9 to Aberdeen, along R61 to Beaufort West, along N1 via Laingsburg and Paarl to authorized Cape Town Rank and return.
- 7.1.1.1 Queenstown (Origin), George (Destination) ecbrcchd126(3100HT41006410046137)From authorized Queenstown Rank, along N6, along R61 via Cradock, join N9, along N9 via Graaff Reinet and Uniondale, join N12, along N12 to authorized George Rank and return.
- 7.1.1.1 Queenstown (Origin), Mosselbay (Destination) ecbrcchd127(3100HT4100EE10046139)From authorized Queenstown Rank, along N6 to R61, along R61 to R67, along R67 via Whittlesea, join N2 via Grahamstown, Port Elizabeth and George to authorized Mosselbay Rank and return.
- 7.1.1.1 Queenstown (Origin), Mosselbay (Destination) ecbrcchd128(3100HT4100EE10046140)From authorized Queenstown Rank, along N6, along R61 via Cradock, join N9, along N9 via Graaff Reinet and Uniondale, join N12, along N12 to George, along N2 to authorized Mosselbay Rank and return.
- 7.1.1.2 Queenstown (Origin), Cape Town CBD (City of Cape Town) (Destination) ecbrcchd129(3100HT4209SS10046141)From authorized Queenstown Rank, along N6, join R61, join R67 via Whittlesea, join N2 via Grahamstown and Somerset West to authorized Cape Town Rank and return.
- 7.1.1.2 Queenstown (Origin), Thornhill (Tsolwana Rural) (Destination) ecbrcchd110(3100HT3200IJ10046121)From authorized Queenstown Rank, along R61 to Thornhill Rank and return.
- 7.1.1.2 Queenstown (Origin), Whittlesea/Sada (Destination) ecbrcchd111(3100HT3100MO00046122)From authorized Queenstown Rank, along N6, join R67 to authorized Whittlesea Rank and return.
- 7.1.1.2 Queenstown (Origin), Cofimvaba (Destination) ecbrcchd112(3100HT31003910046123)From authorized Queenstown Rank, along N6, join R61 to Cofimvaba Rank and return.
- 7.1.1.2 Queenstown (Origin), Butterworth (Destination) ecbrcchd113(3100HT31002F10046124)From authorized Queenstown Rank, along N6, along R61, join Tsomo Raod via Nqamakwe to Ndabakazi junction, join N2 to authorized Butterworth Rank and return.
- 7.1.1.2 Queenstown (Origin), Tarkastad (Destination) ecbrcchd114(3100HT3100KJ10046125)From authorized Queenstown Rank, along R61 to Tarkastad and return.
- 7.1.1.2 Queenstown (Origin), Cradock (Destination) ecbrcchd115(3100HT31003H10046126)From authorized Queenstown Rank, along R61 via Tarkastad to Cradock and return.
- 7.1.1.2 Queenstown (Origin), King Williams Town (Destination) ecbrcchd116(3100HT31009P10046127)From authorized Queenstown Rank, along N6 to Stutterheim, join R346 to authorized King Williams Town Rank and return.
- 7.1.1.2 Queenstown (Origin), Mdantsane (East London) (Destination) ecbrcchd117(3100HT3204IW10046128)From authorized Queenstown Rank, along N6 to Stutterheim, join R346 to King Williams Town, along N2 to authorized Mdantsane Rank and return.
- 7.1.1.2 Queenstown (Origin), East London (Destination) ecbrcchd118(3100HT31004U10046129)From authorized Queenstown Rank, along N6 via Stutterheim, join Northeast Expressway, along Fitzpatrick Road to authorized East London Rank and return.
- 7.1.1.3 Queenstown (Origin), Lady Frere (Destination) ecbrcchd119(3100HT3100BC10046130)From authorized Queenstown Rank, along N6, join R396 to authorized Lady Frere Rank and return.

- 7.1.1.3 Queenstown (Origin), Dordrecht (Destination) ecbrcchd120(3100HT31004H10046131)From authorized Queenstown Rank, along R392 to authorized Dordrecht Rank and return.
- 7.1.1.3 Queenstown (Origin), Sterkstroom (Destination) ecbrcchd121(3100HT3100K210046132)From authorized Queenstown Rank, along N6, join R56 to authorized Sterkstroom Rank and return.
- 7.1.1.3 Queenstown (Origin), Steynsburg (Destination) ecbrcchd122(3100HT3100K310046133)From authorized Queenstown Rank, along N6, join R56 via Molteno to authorized Steynsburg Rank and return.
- 7.1.1.3 Queenstown (Origin), Burgersdorp (Destination) ecbrcchd123(3100HT31002C10046134)From authorized Queenstown Rank, along N6, join R56 to Molteno, along R397 to authorized Burgersdorp Rank and return.
- 7.1.1.3 Queenstown (Origin), Port Elizabeth (Destination) ecbrcchd124(3100HT3100NP10046135)From authorized Queenstown Rank, along N6 to R61, along R61 to R67, along R67 via Whittlesea, join N2 via Grahamstown to authorized Port Elizabeth Rank and return.
- 7.1.1.3 Queenstown (Origin), George (Destination) ecbrcchd125(3100HT41006410046136)From authorized Queenstown Rank, along N6 to R61, along R61 to R67, along R67 via Whittlesea, join N2 via Grahamstown, Port Elizabeth and Knysna to authorized George Rank and return.
- 7.1.1.3 Queenstown (Origin), Queenstown (Destination) ecbrcchd108(3100HT3100HT00046119)From authorized Queenstown Rank, along Victoria Road to Mlungisi and return.
- 7.1.1.3 Queenstown (Origin), Ilinge (Queenstown) (Destination) ecbrcchd109(3100HT320AGM00046120)From authorized Queenstown rank, along N6 to Lessyton, Ezibeleni and Ilinge and return.

1) AOECCHLB16918 2) NCAMILE JAMES	3) P.O.BOX 85, WHITTLESEA, QUEENSTOWN, 5360
3 5402135554080	HEWU TAXI ASSOCIATION
4) not available New OL	5) 1 x 15 (Seating)
6)	Gazette Number: QTN202001 (20 Feb 2020)

7.1.) Proposed List of Routes

- 7.1.1.) Minibus taxi-type service
- 7.1.1.1. Whittlesea/Sada (Origin), Whittlesea/Sada (Destination) ecbrcchd011(3100MO3100MO00045989)From authorized Whittlesea Rank, along R67 to Lambo, McBride, Mkula, Kamastone, Didimana, Gonshini, Sada, Dyamala, Engojimi, Enbekweni, Qxton, Yonda, Zweledinga, Hakney, Muswa, Echibini and Eardley and return.
- 7.1.1.2. Whittlesea/Sada (Origin), Queenstown (Destination) ecbrcchd012(3100MO3100HT00045990)From authorized Whittlesea Rank, along R67, join R61 to authorized Queenstown Rank and return.
- 7.1.1.3. Whittlesea/Sada (Origin), King Williams Town (Destination) ecbrcchd013(3100MO31009P10045991)From authorized Whittlesea Rank, along R67, join R345 to Cathcart, along N6 to Stutterheim, along R346 to authorized King Williams Town Rank and return.
- 7.1.1.4. Whittlesea/Sada (Origin), King Williams Town (Destination) ecbrcchd014(3100MO31009P10045992)From authorized Whittlesea Rank, along R67 to Fort Beaufort, along R63 via Alice to authorized King Williams Town Rank and return.
- 7.1.1.5. Whittlesea/Sada (Origin), Johannesburg Other (Johannesburg South) (Destination) ecbrcchd015(3100MO12059J10045993)From authorized Whittlesea Rank, along R67, join R61 to Queenstown, along N6 via Aliwal North and Smithfield, join the N1 and bypass Bloemfontein, along N1 via Kroonstad and the Kroonval Toll Gate to authorized Johannesburg Rank and return.
- 7.1.1.6. Whittlesea/Sada (Origin), Port Elizabeth (Destination) ecbrcchd016(3100MO3100NP10045994)From authorized Whittlesea Rank, along R67 via Fort Beaufort, join N2 via Grahamstown to authorized Port Elizabeth Rank and return.
- 7.1.1.7. Whittlesea/Sada (Origin), Mosselbay (Destination) ecbrcchd017(3100MO4100EE10045995)From authorized Whittlesea Rank, along R67 via Fort Beaufort, join N2 via Grahamstown, Port Elizabeth and George to authorized Mosselbay Rank and return.
- 7.1.1.8. Whittlesea/Sada (Origin), Cape Town CBD (City of Cape Town) (Destination) ecbrcchd018(3100MO4209SS10045996)From authorized Whittlesea Rank, along R67 via Fort Beaufort, join N2 via Grahamstown, Port Elizabeth, Mosselbay and Somerset West to authorized Cape Town Rank and return.
- 7.1.1.9. Whittlesea/Sada (Origin), Cape Town CBD (City of Cape Town) (Destination) ecbrcchd019(3100MO4209SS10045997)From authorized Whittlesea Rank, along R67, join R61, along R61 via Cradock, join N9 to Aberdeen, along R61 to Beaufort West, along N1 via Laingsburg and Paarl to authorized Cape Town Rank and

return.

- 7.1.1.1 Whittlesea (Hewu) (Origin), Cape Town Taxi Rank(Cape Town) (Destination) ecbrcchd0012(3001DS4000WB10190052)From Whittlesea to Cape Town along R67 via Queenstown, Sterkstroom, Molteno, Burgesdorp, Venterstad, Colesburg, Middleburg Cape, or along R61 via Tarkastad, Cradock, Graaf-Reinet, Aberdeen, Willowmore, George, Oudtshoorn, Uniondale, Mosselbay, Riversdale, Stellenbosch, Strand or Beaufort West, Wocerster, Robertson, Paarl, Belville, Khayelitsha, Phillipi, Nyanga, Langa to Cape Town and return either way on the same routes
- 7.1.1.1 Whittlesea (Hewu) (Origin), Rustenburg Taxi Rank(Rustenburg) (Destination) ecbrcchd0011(3001DS6000YJ10190050)From Whittlesea taxi rank to Rustenburg taking R67 towards Queenstown, via Queenstion along N6 towards Jamestown, via Jamestown, Alwal North, Rouxville, along R28 towards Wepenaar, via Wepenaar, Houbhouse, Ladybrandt, Ficksburg, Clocolan, Bethelehem, Waden, Frede, Standerton, Bethalie, Emerlo, Caroline, Nelspruit, Middleberg, Secunda, Witbank, Polokwana or along N6 via Smithfield, Reddersburg, Bloemfontein, join N1 towards Kroonstad via Brandford, Theunesson, Virginia, Welkom, Bothaville, Oddendaalsrust, Klerksdorp, Johannesburg, Pretoria, Orkney, Ventersdorp, Debby to Rustenburg and return either way on the same routes
- 7.1.1.1 Whittlesea (Hewu) (Origin), Durban Taxi Rank (Destination) ecbrcchd0021(3001DS20018410201389)From Whittlesea Taxi Rank join R66 via Queenstown, join R392 via Dordrecht, Maclear, Tsolo, join R61 via Cofimvaba, Engcobo, Umtata, Tsomo, Ngqamakwe, Ndabakazi, join N2 via Butterworth, Idutywa, Tsolo, Qumbu, Mount Frere, Mount Ayliff, Kokstad, join R56 via Umzimkhulu, Harding, Port Shepstone, Umzinto, Ixopo, Amanzimtoti, Isipingo, Umlazi, via Richmnond, Pietermaritzburg to Durban and return either way on the same route.
- 7.1.1.1 Whittlesea (Hewu) (Origin), MESSINA TAXI RANK (Destination) ecbrcchd0022(3001DS5001CQ10201391)From Whittlesea Taxi Rank join R67 via Queenstown, join N6 via Jamestown, Aliwal North, Rouxville, Smithfield, Reddersburg, Bloemfontein, join N1 via Ventersburg, Kroonstad, or join R26 via Zastron, Wepener, join R702 via Dewetsdorp, or via Bramfort, Theunissen, join R30 via Virginia, Welkom, Odendaalsrus, Bothaville, Orkney, Stifontein, Klerksdorp, Ventersdorp, Rustenburg, or via Potchefstroom, Sasolburg, Sebokeng, Vanderbylpark, Lichtenburg, Swartruggens, or take R26 via Hobhouse, Ladybrand, Fickburg, Foriesburg, Bethlehem, Harrismith, Vrede, Standerton, Ermelo, take N17 via Batplas, Barberton, Bethal, Secunda, join R35 via Middelburg, Nelspruit, or join R26 via Hobhouse, Tweespruit, join R707 via Senekal, Petrustein, Helbron, Vereeniging, Meyerton, Alberton, Germiston, Boksburg, Benoni, Brakpan, Springs, Kempton Park, Tembias, Sandton, Randburg, Krugersdorp, Roodepoort, Randfontein, Johannesburg, Soweto, Westonaria, Carletonville, Rustenburg, Marikana, Britz, Garankuwa, Mabopane, Themba, Wambath, Modimolle, Polokwane, to Musina and return either way on the same route.
- 7.1.1.1 Whittlesea (Hewu) (Origin), Cape Town Taxi Rank(Cape Town) (Destination) ecbrcchd0023(3001DS4000WB10201392)From Whittlesea Taxi Rank via Queenstown join R61 via Tarkastad, Cradock, join N9 via Graaff-Reinet, Aberdeen, turn right and join R61 via Beaufort West, join N1 via Laingsburg, Worcester, Wellington, Paarl, Durbanville, Milnerton, Kraaifontein, Kuilsriver, Stellenbosch, or via Fort Beaufort, Grahamstown, join N2 via Port Elizabeth, Humansdorp, Plettenbergbay, Knysna, Wilderness, George, Mosselbay, Riversdale, Heidelberg, Swellendam, join R318 via Montagu, Robertson, Ashton, Villersdorp, Caledon, join N2 via Cansbaai, Hermanus, Grabouw, Somerset West, Strand, Ceres, Wellington, Boland Areas, Khayelitsha, Nyanga, Phillipi, Langa, or join R397 via Molteno, Burgersdorp, Bethuli, join N1 via Richmond, Middleburg, join N10 via Hannover, join N1 via Richmond, De Aar, Beaufort West to Cape Town and return either way on the same route.

<ol> <li>AOECCHLB16918 2) ZWELINZIMA WILSON GENTLEMAN         <ul> <li>4 5610115379084</li> <li>4) not available New OL</li> <li>6)</li> </ul> </li> </ol>	<ol> <li>3) 17 SPRINGG STREET, CRADOCK, EASTERN CAPE, 5880</li> <li>5) 1 x 21 (Seating)</li> <li>Gazette Number: QTN202001 (20 Feb 2020)</li> </ol>
<ul><li>7.1.) Proposed List of Routes</li><li>7.1.1.) Charter service</li></ul>	
7.1.1.1. Cradock (Origin), Cradock (Destination) - ecbrcchdchar their personal effects on pre-arranged trips from Cradoc picked up on the route	009(31003H31003H00135990)The conveyence of persons and ok to points within RSA and return back. No passengers to be
1) AOECCHLB16918 2) Elphin Mninawe magoqoza 5 6003105948085	3) P.O. BOX 246, TSOMO, TSOMO, 5400
4) not available New OL	5) 1 x 15 (Seating)
6)	Gazette Number: QTN202001 (20 Feb 2020)
7.1.) Proposed List of Routes	
7.1.1.) Charter service	
7.1.1.1. Tsomo (Origin), Tsomo (Destination) - ecbrcchdchar004	1/31001 231001 200132882)The conveyence of persons and their
	11

personal effects on pre-arranged trips from Ntsika yethu municipality to points within RSA and return back

1) AOECCHLB169192) HEADMAN MANYINGIZA 571208529108) P.O.Box 727, Queenstown, Queenstown, 5320

4 4) not available New OL 5) 1 x 15 (Seating) 6) Gazette Number: QTN202001 (20 Feb 2020) 7.1.) Proposed List of Routes

7.1.1.) Charter service

7.1.1.1. Queenstown (Origin), Queenstown (Destination) - ecbrcchdchar003(3100HT3100HT00132880)The conveyence of persons and their personal effects on pre-arranged trips from Lukhanji municipality to points within RSA and return back

1) AOECCHLB16920 2) JOHNSON PANA MBANGAYE	3) P.O. BOX 2590, QUEENSTOWN, QUEENSTOWN,
3 6305056393082	5320 Ntabethemba Taxi Association
4) not available New OL	5) 1 x 15 (Seating)
6)	Gazette Number: QTN202001 (20 Feb 2020)

7.1.) Proposed List of Routes

7.1.1.) Minibus taxi-type service

- 7.1.1.1. Thornhill (Tsolwana Rural) (Origin), Queenstown (Destination) ecbrcchd099(3200IJ3100HT10046108)From the 11-interlinked villages within Ntabathemba to Thornhill Rank, along R61 to authorized Queenstown Rank and return.
- 7.1.1.2. Thornhill (Tsolwana Rural) (Origin), Queenstown (Destination) ecbrcchd100(3200IJ3100HT10046109)From Thornhill Rank, along R61 to authorized Queenstown Rank and return.
- 7.1.1.3. Ntabethemba (Origin), Thabazimbi (Destination) ecbrcchd1010(3001DV5100KO10207962)From Thornhill taxi rank along R61 to Queenstown along N6 to Aliwal North, join N1 to Bloemfontein join R30 to Welkom, Klerksdorp, Rustenberg, join R570 to Thabazimbi and return on the same route.
- 7.1.1.4. Ntabethemba (Origin), East London Taxi Rank (Destination) ecbrcchcd1011(3001DV30012M10207967)From Thornhill taxi rank along R61 to Queenstown join N6 to Cathcart,Stutterheim to East London or Join R346 to Kingwilliamstown, to EastLondon and return on the same route
- 7.1.1.5. Ntabethemba (Origin), Kimberley Taxi Rank (Destination) ecbrcchd1012(3001DV90011V10207970)From Thornhill taxi rank along R61 to Queenstown join R6 to Aliwal North, Bloemfontein join r64 to Boshof, Kimberly and return on the same route.
- 7.1.1.6. Ntabethemba (Origin), Durban Taxi Rank (Destination) ecbrcchd1013(3001DV20018410207971)From Thornhill taxi rank along R61 to Queenstown,Engcobo,Umtata, join N2 to Qumbu, Kokstad,Portshepstone, to Durban or Queenstown join R396 or join R3923 via Ladyfrere to Maclear, join R56 to Matatiele, Kokstad join N2 to Durban and return on the same route
- 7.1.1.7. Ntabethemba (Origin), Port Alfred (Destination) ecbrcchd1014(3001DV3100HC10207973)From Thornhill taxi rank along R61 tp Queenstown join N6 to Stutterhem,East London join R75 to Port Alfred, and return on the same route.
- 7.1.1.8. Ntabethemba (Origin), Bloemfontein (Destination) ecbrcchd1015(3001DV71001G10207974)From Thornhill taxi rank join R61 to Queenstown along N6 to Jamestown ,Aliwal North, Smithfield,Redderburg to Bloemfontein and return on the same route.
- 7.1.1.9. Ntabethemba (Origin), MESSINA TAXI RANK (Destination) ecbrcchd1016(3001DV5001CQ10207975)From Thornhill taxi rank along R61 to Queenstown along N6 to Aliwal North, join N1 bypass Bloemfontein join R30 to Klerksdorp. Join N12 to Carltonville, join N1 to Johannesburg to Pretoria, Pietersburg to Messina or join R103 to Warden, join R546 to Standerton, join R547 to Witbank, join N4 to Pretoria join N1 to Messina and return on the same route.
- 7.1.1.1 Thornhill (Tsolwana Rural) (Origin), Port Elizabeth (Destination) ecbrcchd101(3200IJ3100NP10046110)From authorized Thornhill Rank, along R61 to R67, along R67 via Whittlesea and Fort Beaufort, join N2 via Grahamstown to authorized Port Elizabeth Rank and return.
- 7.1.1.1 Thornhill (Tsolwana Rural) (Origin), Ceres (Destination) ecbrcchd102(3200IJ41003010046112)From authorized Thornhill Rank, along R61 via Cradock, join N9 to Aberdeen, along R61 to Beaufort West, along N1 via Laingsburg and Touwsriver, join R46 to authorized Ceres Rank and return.
- 7.1.1.1 Thornhill (Tsolwana Rural) (Origin), Cape Town CBD (City of Cape Town) (Destination) ecbrcchd103(3200IJ4209SS10046113)From authorized Thornhill Rank, along R61 via Cradock, join N9 to Aberdeen,

along R61 to Beaufort West, along N1 via Laingsburg and Paarl, join R300, join N2 to authorized Cape Town Rank and return.

- 7.1.1.1 Thornhill (Tsolwana Rural) (Origin), Sterkspruit AA (Senqu Rural) (Destination) ecbrcchd104(3200IJ3202M910046114)From authorized Thornhill Rank, along R61 to Queenstown, along N6 via Jamestown to Aliwal North, along R58, along R392 via Herschel to authorized Sterkspruit Rank and return.
- 7.1.1.1 Thornhill (Tsolwana Rural) (Origin), Germiston (Destination) ecbrcchd105(3200IJ11006610046116)From authorized Thornhill Rank, along R61 to Queenstown, along N6 via Aliwal North to Rouxville, along R26 via Wepener, Bethlehem, Frankfort, Vanderbijlpark, Vereeniging and Alberton to authorized Germiston Rank and return.
- 7.1.1.1 Thornhill (Tsolwana Rural) (Origin), Johannesburg Other (Johannesburg South) (Destination) ecbrcchd106(3200IJ12059J10046117)From authorized Thornhill Rank, along R61 to Queenstown, along N6 via Aliwal North, join N1 bypassing Bloemfontein via Kroonstad and Vanderbijlpark to authorized Johannesburg Rank and return.
- 7.1.1.1 Thornhill (Tsolwana Rural) (Origin), Johannesburg Other (Johannesburg South) (Destination) ecbrcchd107(3200IJ12059J10046118)From authorized Thornhill Rank, along R61 to Queenstown, along N6 via Aliwal North to Rouxville, along R26 via Wepener, Bethlehem, Frankfort, Vanderbijlpark and Vereeniging to authorized Johannesburg Rank and return.
- 7.1.1.1 Thornhill (Tsolwana Rural) (Origin), Thornhill (Tsolwana Rural) (Destination) ecbrcchd098(3200IJ3200IJ00046087)From the 11-interlinked villages within Ntabathemba, along unmarked gravel roads to Thornhill Rank and return.

1) AOECCHLB16920 2) AE Ganya 7703315391088 6	<ol> <li>P.O.Box 1396, Queenstown, Queenstown, 5320</li> <li>Ntabethemba Taxi Association</li> </ol>
<ul><li>4) not available New OL</li><li>6)</li></ul>	5) 1 x 15 (Seating) Gazette Number: QTN202001 (20 Feb 2020)

7.1.) Proposed List of Routes

7.1.1.) Minibus taxi-type service

- 7.1.1.1. Thornhill (Tsolwana Rural) (Origin), Queenstown (Destination) ecbrcchd099(3200IJ3100HT10046108)From the 11-interlinked villages within Ntabathemba to Thornhill Rank, along R61 to authorized Queenstown Rank and return.
- 7.1.1.2. Thornhill (Tsolwana Rural) (Origin), Queenstown (Destination) ecbrcchd100(3200IJ3100HT10046109)From Thornhill Rank, along R61 to authorized Queenstown Rank and return.
- 7.1.1.3. Thornhill (Tsolwana Rural) (Origin), Port Elizabeth (Destination) ecbrcchd101(3200IJ3100NP10046110)From authorized Thornhill Rank, along R61 to R67, along R67 via Whittlesea and Fort Beaufort, join N2 via Grahamstown to authorized Port Elizabeth Rank and return.
- 7.1.1.4. Thornhill (Tsolwana Rural) (Origin), Ceres (Destination) ecbrcchd102(3200IJ41003010046112)From authorized Thornhill Rank, along R61 via Cradock, join N9 to Aberdeen, along R61 to Beaufort West, along N1 via Laingsburg and Touwsriver, join R46 to authorized Ceres Rank and return.
- 7.1.1.5. Thornhill (Tsolwana Rural) (Origin), Cape Town CBD (City of Cape Town) (Destination) ecbrcchd103(3200IJ4209SS10046113)From authorized Thornhill Rank, along R61 via Cradock, join N9 to Aberdeen, along R61 to Beaufort West, along N1 via Laingsburg and Paarl, join R300, join N2 to authorized Cape Town Rank and return.
- 7.1.1.6. Thornhill (Tsolwana Rural) (Origin), Sterkspruit AA (Senqu Rural) (Destination) ecbrcchd104(3200IJ3202M910046114)From authorized Thornhill Rank, along R61 to Queenstown, along N6 via Jamestown to Aliwal North, along R58, along R392 via Herschel to authorized Sterkspruit Rank and return.
- 7.1.1.7. Thornhill (Tsolwana Rural) (Origin), Germiston (Destination) ecbrcchd105(3200IJ11006610046116)From authorized Thornhill Rank, along R61 to Queenstown, along N6 via Aliwal North to Rouxville, along R26 via Wepener, Bethlehem, Frankfort, Vanderbijlpark, Vereeniging and Alberton to authorized Germiston Rank and return.
- 7.1.1.8. Thornhill (Tsolwana Rural) (Origin), Johannesburg Other (Johannesburg South) (Destination) ecbrcchd106(3200IJ12059J10046117)From authorized Thornhill Rank, along R61 to Queenstown, along N6 via Aliwal North, join N1 bypassing Bloemfontein via Kroonstad and Vanderbijlpark to authorized Johannesburg Rank and return.
- 7.1.1.9. Thornhill (Tsolwana Rural) (Origin), Johannesburg Other (Johannesburg South) (Destination) ecbrcchd107(3200IJ12059J10046118)From authorized Thornhill Rank, along R61 to Queenstown, along N6 via Aliwal North to Rouxville, along R26 via Wepener, Bethlehem, Frankfort, Vanderbijlpark and Vereeniging to authorized Johannesburg Rank and return.

- 7.1.1.1 Thornhill (Tsolwana Rural) (Origin), Thornhill (Tsolwana Rural) (Destination) ecbrcchd098(3200IJ3200IJ00046087)From the 11-interlinked villages within Ntabathemba, along unmarked gravel roads to Thornhill Rank and return.
- 7.1.1.1 Ntabethemba (Origin), Thabazimbi (Destination) ecbrcchd1010(3001DV5100KO10207962)From Thornhill taxi rank along R61 to Queenstown along N6 to Aliwal North, join N1 to Bloemfontein join R30 to Welkom, Klerksdorp, Rustenberg, join R570 to Thabazimbi and return on the same route.
- 7.1.1.1 Ntabethemba (Origin), East London Taxi Rank (Destination) ecbrcchcd1011(3001DV30012M10207967)From Thornhill taxi rank along R61 to Queenstown join N6 to Cathcart, Stutterheim to East London or Join R346 to Kingwilliamstown, to EastLondon and return on the same route
- 7.1.1.1 Ntabethemba (Origin), Kimberley Taxi Rank (Destination) ecbrcchd1012(3001DV90011V10207970)From Thornhill taxi rank along R61 to Queenstown join R6 to Aliwal North, Bloemfontein join r64 to Boshof, Kimberly and return on the same route.
- 7.1.1.1 Ntabethemba (Origin), Durban Taxi Rank (Destination) ecbrcchd1013(3001DV20018410207971)From Thornhill taxi rank along R61 to Queenstown,Engcobo,Umtata, join N2 to Qumbu, Kokstad,Portshepstone, to Durban or Queenstown join R396 or join R3923 via Ladyfrere to Maclear, join R56 to Matatiele, Kokstad join N2 to Durban and return on the same route
- 7.1.1.1 Ntabethemba (Origin), Port Alfred (Destination) ecbrcchd1014(3001DV3100HC10207973)From Thornhill taxi rank along R61 tp Queenstown join N6 to Stutterhem,East London join R75 to Port Alfred, and return on the same route.
- 7.1.1.1 Ntabethemba (Origin), Bloemfontein (Destination) ecbrcchd1015(3001DV71001G10207974)From Thornhill taxi rank join R61 to Queenstown along N6 to Jamestown ,Aliwal North, Smithfield,Redderburg to Bloemfontein and return on the same route.
- 7.1.1.1 Ntabethemba (Origin), MESSINA TAXI RANK (Destination) ecbrcchd1016(3001DV5001CQ10207975)From Thornhill taxi rank along R61 to Queenstown along N6 to Aliwal North, join N1 bypass Bloemfontein join R30 to Klerksdorp. Join N12 to Carltonville, join N1 to Johannesburg to Pretoria, Pietersburg to Messina or join R103 to Warden, join R546 to Standerton, join R547 to Witbank, join N4 to Pretoria join N1 to Messina and return on the same route.

3) P.O.Box 1396, Queenstown, Queenstown, 5320

Gazette Number: QTN202001 (20 Feb 2020)

Ntabethemba Taxi Association

5) 1 x 15 (Seating)

1) AOECCHLB16920 2) AE Ganya 7703315391088 7

4) not available New OL


6)

7.1.) Proposed List of Routes

- 7.1.1.) Minibus taxi-type service
- 7.1.1.1. Thornhill (Tsolwana Rural) (Origin), Queenstown (Destination) ecbrcchd100(3200IJ3100HT10046109)From Thornhill Rank, along R61 to authorized Queenstown Rank and return.
- 7.1.1.2. Thornhill (Tsolwana Rural) (Origin), Port Elizabeth (Destination) ecbrcchd101(3200IJ3100NP10046110)From authorized Thornhill Rank, along R61 to R67, along R67 via Whittlesea and Fort Beaufort, join N2 via Grahamstown to authorized Port Elizabeth Rank and return.
- 7.1.1.3. Thornhill (Tsolwana Rural) (Origin), Thornhill (Tsolwana Rural) (Destination) ecbrcchd098(3200IJ3200IJ00046087)From the 11-interlinked villages within Ntabathemba, along unmarked gravel roads to Thornhill Rank and return.
- 7.1.1.4. Thornhill (Tsolwana Rural) (Origin), Queenstown (Destination) ecbrcchd099(3200IJ3100HT10046108)From the 11-interlinked villages within Ntabathemba to Thornhill Rank, along R61 to authorized Queenstown Rank and return.
- 7.1.1.5. Thornhill (Tsolwana Rural) (Origin), Johannesburg Other (Johannesburg South) (Destination) ecbrcchd106(3200IJ12059J10046117)From authorized Thornhill Rank, along R61 to Queenstown, along N6 via Aliwal North, join N1 bypassing Bloemfontein via Kroonstad and Vanderbijlpark to authorized Johannesburg Rank and return.
- 7.1.1.6. Thornhill (Tsolwana Rural) (Origin), Johannesburg Other (Johannesburg South) (Destination) ecbrcchd107(3200IJ12059J10046118)From authorized Thornhill Rank, along R61 to Queenstown, along N6 via Aliwal North to Rouxville, along R26 via Wepener, Bethlehem, Frankfort, Vanderbijlpark and Vereeniging to authorized Johannesburg Rank and return.
- 7.1.1.7. Thornhill (Tsolwana Rural) (Origin), Sterkspruit AA (Senqu Rural) (Destination) ecbrcchd104(3200IJ3202M910046114)From authorized Thornhill Rank, along R61 to Queenstown, along N6 via Jamestown to Aliwal North, along R58, along R392 via Herschel to authorized Sterkspruit Rank and return.
- 7.1.1.8. Thornhill (Tsolwana Rural) (Origin), Germiston (Destination) ecbrcchd105(3200IJ11006610046116)From authorized

# **CONTINUES ON PAGE 386 - PART 4**

This gazette is also available free online at www.gpwonline.co.za



Thornhill Rank, along R61 to Queenstown, along N6 via Aliwal North to Rouxville, along R26 via Wepener, Bethlehem, Frankfort, Vanderbijlpark, Vereeniging and Alberton to authorized Germiston Rank and return.

- 7.1.1.9. Thornhill (Tsolwana Rural) (Origin), Ceres (Destination) ecbrcchd102(3200IJ41003010046112)From authorized Thornhill Rank, along R61 via Cradock, join N9 to Aberdeen, along R61 to Beaufort West, along N1 via Laingsburg and Touwsriver, join R46 to authorized Ceres Rank and return.
- 7.1.1.1 Thornhill (Tsolwana Rural) (Origin), Cape Town CBD (City of Cape Town) (Destination) ecbrcchd103(3200IJ4209SS10046113)From authorized Thornhill Rank, along R61 via Cradock, join N9 to Aberdeen, along R61 to Beaufort West, along N1 via Laingsburg and Paarl, join R300, join N2 to authorized Cape Town Rank and return.
- 7.1.1.1 Ntabethemba (Origin), MESSINA TAXI RANK (Destination) ecbrcchd1016(3001DV5001CQ10207975)From Thornhill taxi rank along R61 to Queenstown along N6 to Aliwal North, join N1 bypass Bloemfontein join R30 to Klerksdorp. Join N12 to Carltonville, join N1 to Johannesburg to Pretoria, Pietersburg to Messina or join R103 to Warden, join R546 to Standerton, join R547 to Witbank, join N4 to Pretoria join N1 to Messina and return on the same route.
- 7.1.1.1 Ntabethemba (Origin), Port Alfred (Destination) ecbrcchd1014(3001DV3100HC10207973)From Thornhill taxi rank along R61 tp Queenstown join N6 to Stutterhem,East London join R75 to Port Alfred, and return on the same route.
- 7.1.1.1 Ntabethemba (Origin), Bloemfontein (Destination) ecbrcchd1015(3001DV71001G10207974)From Thornhill taxi rank join R61 to Queenstown along N6 to Jamestown ,Aliwal North, Smithfield,Redderburg to Bloemfontein and return on the same route.
- 7.1.1.1 Ntabethemba (Origin), Kimberley Taxi Rank (Destination) ecbrcchd1012(3001DV90011V10207970)From Thornhill taxi rank along R61 to Queenstown join R6 to Aliwal North, Bloemfontein join r64 to Boshof, Kimberly and return on the same route.
- 7.1.1.1 Ntabethemba (Origin), Durban Taxi Rank (Destination) ecbrcchd1013(3001DV20018410207971)From Thornhill taxi rank along R61 to Queenstown,Engcobo,Umtata, join N2 to Qumbu, Kokstad,Portshepstone, to Durban or Queenstown join R396 or join R3923 via Ladyfrere to Maclear, join R56 to Matatiele, Kokstad join N2 to Durban and return on the same route
- 7.1.1.1 Ntabethemba (Origin), Thabazimbi (Destination) ecbrcchd1010(3001DV5100KO10207962)From Thornhill taxi rank along R61 to Queenstown along N6 to Aliwal North, join N1 to Bloemfontein join R30 to Welkom, Klerksdorp, Rustenberg, join R570 to Thabazimbi and return on the same route.
- 7.1.1.1 Ntabethemba (Origin), East London Taxi Rank (Destination) ecbrcchcd1011(3001DV30012M10207967)From Thornhill taxi rank along R61 to Queenstown join N6 to Cathcart,Stutterheim to East London or Join R346 to Kingwilliamstown, to EastLondon and return on the same route

1) AOECCHLB16920 2) KHAYALETHU DYONASE	3) GWATYU FARMS, CATHCART, CATHCART, 5310
9 7302135717083	QUEENSTOWN UNCEDO TAXI ASSOCIATION
4) not available New OL	5) 1 x 15 (Seating)
6)	Gazette Number: QTN202001 (20 Feb 2020)

7.1.) Proposed List of Routes

7.1.1.) Minibus taxi-type service

7.1.1.1. Queenstown Taxi Rank (Origin), Bloemfontein (Destination) - ecbrcchd1395(30012K71001G10219231)From Queenstown taxi rank along N6 via Jamestown, Aliwal Noth Rouxville ,Smithfield ,Reddersburg to Bloemfontein Bastioin Square taxi rank drop and pickup and return on the same route

7.1.1.2. Queenstown Taxi Rank (Origin), Witbank (Destination) - ecbrcchd1396(30012K8100MX10219233)From Queenstown taxi rank, along N6 via Jamestown, Aliwal North, Rouxvile, join Smithfield, Reddersburg, Bloemfontein, drop and pickup at Baston Square taxi or join N8 via Kimberly, join N1 via Ventersburg, Kroonstad, or join R26 via Zastron, Wepener, join N1 via Ventersburg, Kroonstad, or join R26 via Zastron, Wepener, join R702 via Dewersdorp, or via Brandford, Theunissen, join R30 via Virginia, Welkom, Odendaalsrus, Bothaville, Orkney, Stillfontein, Klerksdorp, Ventersdorp, Rustenburg, or via Potchefstroom, Sasolburg, Sebokeng, Vanderbylpark, Litchenburg, Swartruggen, or take R26 via Hobhouse, LadyBrand, Ficksburg, Bethlehem, Harrismith, Vrede, Standerton, Ermelo, take N17, via Batplas, Barberton, Bethal, Secunda drop and pickup at Secunda taxi rank, join R35 via Middleburg, Nelsprui, or join R26 via, Hobhouse, Tweespruit, join R705 via Senekal, Petrustein, Helbron, Vereeniging, Meyerton, Alberton, Germiston, Boksburg, Benoni, Brakpan, Springs, Kempton Park, Tembisa, Sandton, Randburg, Krugersdorp, Roodepoort, Randfontein, Johannesburg, drop and pickup, at Park Station, Soweto, Bekkersdaal, Carltonvile, Rustenburg, Marikana, Brits, Garankuwa, Mabopane, Temba, Warmbath, Modimolle, Polokwane, Musina, or join N4 via Komatipoort to Witbank Ulda Road taxi rank drop and pickup and return on the same route

- 7.1.1.3. Queenstown Taxi Rank (Origin), Upington Taxi Rank (Destination) ecbrcchd1393(30012K9001BT10219229)From Queenstown taxi rank along N6 join R56 via Sterkstroom, Molteno, Steynsburg, middleburg, Colesburg, turn to Hannover, De-Aar, Brixtown, Prieska, Grobelaar Shoop to Uppington taxi rank or along N6 join R61 via Tarkastad, Cradock Middleburg, Colesburg to Uppington taxi rank and return on the same route
- 7.1.1.4. Queenstown Taxi Rank (Origin), Umtata Main Rank (Destination) ecbrcchd1394(30012K30014B10219230)From Queenstown taxi rank along N6 join R61 via Cofimvaba, join Tsomo Road, via Ngqamakwe to Ndabakazi junction join N2 via Butterworth, Idutywa to Umtata taxi rank and back on the same route
- 7.1.1.5. Queenstown Taxi Rank (Origin), Cala (Destination) ecbrcchd1390(30012K31002G10219225)From authorised Queenstown taxi rank along N6 join R396 via Lady Frere to Cala taxi rank Mtata road drop and pickup and return on the same route
- 7.1.1.6. Queenstown Taxi Rank (Origin), Cape Town Taxi Rank(Cape Town) (Destination) ecbrcchd1391(30012K4000WB10219226)From authorised Queenstown taxi rank join R61 via Tarkastad,Cradock,join N9 via Graaf-Reinet,Aberdeen,turn right and join R61 via Beaufort West,join N1 via Laingsburg,Worcester, Wellington,Paarl,Durbanville,Milnerton,Kraaifontein,Kuilsriver,Stellenbosch,or via Fort Beaufort,Grahamstown,on N2,via Port Elizaneth,Humansdorp,Plettenbergbay,Swellendam,join,R318 via Montagu,Robertson,Aston, Villiersdorp,Caledon,join N2 via Cansbaai, Hermanus, Grabouw,Somerset West,Strand,Ceres,Wellington,Bolalnd areas, Khayelitsha taxi rank drop and pickup,Nyanga taxi rank drop Phillip taxi rank drop,Langa taxi rank drop or join R367 via Molteno,Burgersdorp,Bethuli,join N1 via Richmond,Middleburg join N10 via Hannover,De Aar,Beaufort West to Cape Town Down Station drop and pickup and return on the same route or from ?Queenstown taxi rand alongN6 via Stutterhem join R346 to King Williamstown, along N2 via Port Elizabeth,Mosselbay and Mosselbay and Somerset West to Cape Town Down Station taxi rank drop and pickup and return on the same route
- 7.1.1.7. Queenstown Taxi Rank (Origin), Durban Taxi Rank (Destination) ecbrcchd1392(30012K20018410219227)From Queenstown taxi rank along N6 join R396 via Lsdy Frere,Cala, join R56 via Elliot,Ugie, Maclear, Mt.Fletcher Matatiele, Cederville,Kokstad,join R56 via UMzimkhulu,Harding,Port Shepstone,Richmond and Durban,Brook street taxi rank drop and pickup and return on the same route
- 7.1.1.8. Queenstown (Origin), Queenstown (Destination) ecbrcchd108(3100HT3100HT00046119)From authorized Queenstown Rank, along Victoria Road to Mlungisi and return.
- 7.1.1.9. Queenstown (Origin), Ilinge (Queenstown) (Destination) ecbrcchd109(3100HT320AGM00046120)From authorized Queenstown rank, along N6 to Lessyton, Ezibeleni and Ilinge and return.
- 7.1.1.1 Queenstown (Origin), Thornhill (Tsolwana Rural) (Destination) ecbrcchd110(3100HT3200IJ10046121)From authorized Queenstown Rank, along R61 to Thornhill Rank and return.
- 7.1.1.1 Queenstown (Origin), George (Destination) ecbrcchd125(3100HT41006410046136)From authorized Queenstown Rank, along N6 to R61, along R61 to R67, along R67 via Whittlesea, join N2 via Grahamstown, Port Elizabeth and Knysna to authorized George Rank and return.
- 7.1.1.1 Queenstown (Origin), George (Destination) ecbrcchd126(3100HT41006410046137)From authorized Queenstown Rank, along N6, along R61 via Cradock, join N9, along N9 via Graaff Reinet and Uniondale, join N12, along N12 to authorized George Rank and return.
- 7.1.1.1 Queenstown (Origin), Burgersdorp (Destination) ecbrcchd123(3100HT31002C10046134)From authorized Queenstown Rank, along N6, join R56 to Molteno, along R397 to authorized Burgersdorp Rank and return.
- 7.1.1.1 Queenstown (Origin), Port Elizabeth (Destination) ecbrcchd124(3100HT3100NP10046135)From authorized Queenstown Rank, along N6 to R61, along R61 to R67, along R67 via Whittlesea, join N2 via Grahamstown to authorized Port Elizabeth Rank and return.
- 7.1.1.1 Queenstown (Origin), Sterkstroom (Destination) ecbrcchd121(3100HT3100K210046132)From authorized Queenstown Rank, along N6, join R56 to authorized Sterkstroom Rank and return.
- 7.1.1.1 Queenstown (Origin), Steynsburg (Destination) ecbrcchd122(3100HT3100K310046133)From authorized Queenstown Rank, along N6, join R56 via Molteno to authorized Steynsburg Rank and return.
- 7.1.1.1 Queenstown (Origin), Lady Frere (Destination) ecbrcchd119(3100HT3100BC10046130)From authorized Queenstown Rank, along N6, join R396 to authorized Lady Frere Rank and return.
- 7.1.1.1 Queenstown (Origin), Dordrecht (Destination) ecbrcchd120(3100HT31004H10046131)From authorized Queenstown Rank, along R392 to authorized Dordrecht Rank and return.
- 7.1.1.1 Queenstown (Origin), Mdantsane (East London) (Destination) ecbrcchd117(3100HT3204IW10046128)From authorized Queenstown Rank, along N6 to Stutterheim, join R346 to King Williams Town, along N2 to authorized Mdantsane Rank

and return.

- 7.1.1.2 Queenstown (Origin), East London (Destination) ecbrcchd118(3100HT31004U10046129)From authorized Queenstown Rank, along N6 via Stutterheim, join Northeast Expressway, along Fitzpatrick Road to authorized East London Rank and return.
- 7.1.1.2 Queenstown (Origin), Cradock (Destination) ecbrcchd115(3100HT31003H10046126)From authorized Queenstown Rank, along R61 via Tarkastad to Cradock and return.
- 7.1.1.2 Queenstown (Origin), King Williams Town (Destination) ecbrcchd116(3100HT31009P10046127)From authorized Queenstown Rank, along N6 to Stutterheim, join R346 to authorized King Williams Town Rank and return.
- 7.1.1.2 Queenstown (Origin), Butterworth (Destination) ecbrcchd113(3100HT31002F10046124)From authorized Queenstown Rank, along N6, along R61, join Tsomo Raod via Nqamakwe to Ndabakazi junction, join N2 to authorized Butterworth Rank and return.
- 7.1.1.2 Queenstown (Origin), Tarkastad (Destination) ecbrcchd114(3100HT3100KJ10046125)From authorized Queenstown Rank, along R61 to Tarkastad and return.
- 7.1.1.2 Queenstown (Origin), Whittlesea/Sada (Destination) ecbrcchd111(3100HT3100MO00046122)From authorized Queenstown Rank, along N6, join R67 to authorized Whittlesea Rank and return.
- 7.1.1.2 Queenstown (Origin), Cofimvaba (Destination) ecbrcchd112(3100HT31003910046123)From authorized Queenstown Rank, along N6, join R61 to Cofimvaba Rank and return.
- 7.1.1.2 Queenstown (Origin), Cape Town CBD (City of Cape Town) (Destination) ecbrcchd129(3100HT4209SS10046141)From authorized Queenstown Rank, along N6, join R61, join R67 via Whittlesea, join N2 via Grahamstown and Somerset West to authorized Cape Town Rank and return.
- 7.1.1.2 Queenstown (Origin), Cape Town CBD (City of Cape Town) (Destination) ecbrcchd130(3100HT4209SS10046142)From authorized Queenstown Rank, along N6, join R61 via Cradock, join N9 via Graaff-Reinet and Uniondale, join N12 to Geoge, along N2 via Mossel Bay and Somerset West to authorized Cape Town Rank and return.
- 7.1.1.2 Queenstown (Origin), Mosselbay (Destination) ecbrcchd127(3100HT4100EE10046139)From authorized Queenstown Rank, along N6 to R61, along R61 to R67, along R67 via Whittlesea, join N2 via Grahamstown, Port Elizabeth and George to authorized Mosselbay Rank and return.
- 7.1.1.3 Queenstown (Origin), Mosselbay (Destination) ecbrcchd128(3100HT4100EE10046140)From authorized Queenstown Rank, along N6, along R61 via Cradock, join N9, along N9 via Graaff Reinet and Uniondale, join N12, along N12 to George, along N2 to authorized Mosselbay Rank and return.
- 7.1.1.3 Queenstown (Origin), Cape Town CBD (City of Cape Town) (Destination) ecbrcchd131(3100HT4209SS10046143)From authorized Queenstown Rank, along N6, join R61 via Cradock, join N9 to Aberdeen, along R61 to Beaufort West, along N1 via Laingsburg and Paarl to authorized Cape Town Rank and return.
- 7.1.1.3 Queenstown (Origin), Sterkspruit (Destination) ecbrcchd132(3100HT3100K110046144)From authorized Queenstown Rank, along N6 via Jamestown to Aliwal North, along R58, along R392 via Herschel to authorized Sterkspruit Rank and return.
- 7.1.1.3 Queenstown (Origin), Welkom (Destination) ecbrcchd133(3100HT7100MF10046145)From authorized Queenstown Rank, along N6 via Aliwal North to Bloemfontein, along R30 via Theunissen to authorized Welkom Rank and return.
- 7.1.1.3 Queenstown (Origin), Johannesburg Other (Johannesburg South) (Destination) ecbrcchd134(3100HT12059J10046147)From authorized Queenstown Rank, along N6 via Aliwal North and Smithfield, join the N1 and bypass Bloemfontein, along N1 via Kroonstad and the Kroonval Toll Gate to authorized Johannesburg Rank and return.
- 7.1.1.3 Queenstown (Origin), Johannesburg Other (Johannesburg South) (Destination) ecbrcchd135(3100HT12059J10046148)From authorized Queenstown Rank, along N6 via Aliwal North to Bloemfontein, along R30 via Theunissen and Orkney to Klerksdorp, along N12 via Potchefstroom to authorized Johannesburg Rank and return.
- 7.1.1.3 Queenstown (Origin), Umtata (Destination) ecbrcchd136(3100HT3100LI10046149)From authorized Queenstown Rank, along N6, along R61, join Tsomo Raod via Nqamakwe to Ndabakazi junction, join N2, join Tsomo Raod via Nqamakwe to Ndabakazi junction, join N2 via Butterworth to authorized Umtata Rank and return.
- 7.1.1.3 Queenstown (Origin), Umtata (Destination) ecbrcchd137(3100HT3100LI10046150)From authorized Queenstown Rank, along N6, along R61 via Cofimvaba and Engcobo to authorized Umtata Rank and return.

7.1.1.3 Queenstown (Origin), Durban CBD (Durban Metro) (Destination) - ecbrcchd138(3100HT2206LS10046151)From authorized Queenstown Rank, along N6, along R61 via Cofimvaba to Umtata, along N2 via Qumbu and Mount Frere, bypassing Kokstad, along R56 via Umzimkulu and Pietermaritzburg, along N3 to authorized Durban Rank and return.

4) not available New OL

6)

2

5) 1 x 13 (Seating) Gazette Number: QTN202001 (20 Feb 2020)

7.1.) Proposed List of Routes

7.1.1.) Minibus taxi-type service

- 7.1.1.1. Lady Frere (Origin), Cape Town CBD (City of Cape Town) (Destination) ecbrcchd060(3100BC4209SS10046038)From authorized Lady Frere Rank, along R396 to Queenstown, along N6 via Stutterheim, join R346 to King Williams Town, along N2 via Port Elizabeth, Mosselbay and Somerset West to authorized Cape Town Rank and return.
- 7.1.1.2. Lady Frere (Origin), Cape Town CBD (City of Cape Town) (Destination) ecbrcchd061(3100BC4209SS10046039)From authorized Lady Frere Rank, along R396 to Queenstown, along N6, along R61 via Cradock, join N9 to Aberdeen, along R61 to Beaufort West, along N1 via Laingsburg and Paarl to authorized Cape Town Rank and return.
- 7.1.1.3. Lady Frere (Origin), Welkom (Destination) ecbrcchd062(3100BC7100MF10046040)From authorized Lady Frere Rank, along R396 to Elliot, along R58 via Barkley East to Aliwal North, along N6 to Bloemfontein, along R30 via Theunissen to authorized Welkom Rank and return.
- 7.1.1.4. Lady Frere (Origin), Johannesburg Other (Johannesburg South) (Destination) ecbrcchd063(3100BC12059J10046041)From authorized Lady Frere Rank, along R396 to Elliot, along R58 via Barkley East to Aliwal North, along N6, join N1 bypassing Bloemfontein via Kroonstad and Vanderbijlpark to authorized Johannesburg Rank and return.
- 7.1.1.5. Lady Frere (Origin), Johannesburg Other (Johannesburg South) (Destination) ecbrcchd064(3100BC12059J10046042)From authorized Lady Frere Rank, along R396 to Elliot, along R58 via Barkley East to Aliwal North, along N6 to Bloemfontein, along R30 via Theunissen and Orkney to Klerksdorp, along N12 via Potchefstroom to authorized Johannesburg Rank and return.
- 7.1.1.6. Lady Frere (Origin), Durban Metro (Destination) ecbrcchd065(3100BC21004R10046043)From authorized Lady Frere Rank, along unmarked gravel road, along R61 via Cofimvaba to Umtata, along N2 via Port Shepstone to authorized Durban Rank and return.
- 7.1.1.7. Lady Frere (Origin), Musina Rural (Destination) ecbrcchd0650(3100BC5100EP10199027)From Lady Frere Taxi Rank join R396 via Queenstown, join N6 via Jamestown, Aliwal North, Rouxville, Smithfield, Reddersburg, Bloemfontein, or join N8 via Kimberley, join N1 via Ventersburg, Kroonstad, or join R26 via Zastron, Wepener, join R702 vis Dewetsdorp, or join R26 via Hobhouse, Tweespruit, join R707 via Senekal, Petrustein, Helbron, Vereeniging, Meyerton, Alberton, Germiston, Boksburg, Benoni, Brakpan, Springs, Kempton Park, Tembisa, Sandton, Randburg, Krugersdorp, Randfontein, Johannesburg, Soweto, Westonaria, Carletonville, Rustenburg, or join R30 via Virginia, Welkom, Odendaalrus, Bothaville, Orkney, Stilfontein, Kleksdorp, Potchestroom, Sasolburg, Sebokeng, Vandebilpark, Lichtenburg, Swartruggens, Pretoria, or join R26 via Hobhouse, Lady Brand, Ficksburg, Fourisburg, Bethlehem, Harrismith, Vrede, Standerton, Ermelo, join N17 via Bethal, Secunda, Middelburg, join N4 via Komatipoort, or join R392 via Dordrecht, Indwe, Cala, join R56 via Elliot, Ugie, Maclear, Mount Fletcher, Matatiele, Kokstad, or join R61 via Cofimvaba, Engcobo, or join R409 via Tsomo, join N2 via Butterworth, Idutywa, Umtata, Tsolo, Qumbu, Kokstad, join R56 via Umzimkulu, Harding, Port Shepstone, Richmond, Durban, Richards Bay, Howick, Escourt, Ladysmith, or via Marikana, Britz, Garankuwa, Mabopane, Themba, Warmbath, Madimolle, Polokwane, Mokopane to Musina and return either way
- 7.1.1.8. Lady Frere Taxi Rank (Origin), Cape Town Taxi Rank(Cape Town) (Destination) ecbrcchd0651(30014K4000WB10199034)From Lady Frere Taxi Rank join R396 via Queenstown, join R61 via Tarkastad, Cradock, join N9 via GraafF-Reinet, Aberdeen, or join N6 via Cartcath, Stuttereim, King William's Town, Bisho, East London, join R72 via Port Alfred, Alexandria, or join R61 via Beafort West, join N1 via Lainsburg, Worcester, Wellington, Paarl, Durbanville, Bellville, Milnerton, Kraaifontein, Kuilsriver, Stellenbosch, or join R67 via Whittlesea, Fort Beaufort, Grahamstown, join N2 via Port Elizabeth, Humansdorp, Plettenberg Bay, Knysna, Wilderness, George, Mosselbay, Riversdale, Heidelberg, Swellendam, join R60 via Montagu, or join R318 via Ashton, Villiersdorp, join N2 via Caledon, Cansbaai, Hermanus, Grabouw, Somerset West, Strand, or join R397 via Molteno, Burgersdorp, Bethulie, join R56 via Stynsburg, Middelburg, Hanover, De Aar, Britstown, Upington, Springbok, Malmersbury, Houtbay, Simonstown, or join N9 via Arbedeen, Willowmore, Uniondale, join N12 via Oudshoorn, join R62 via Ladysmith or via Ceres, Wellington, Boland Areas, Khayelitsha, Nyanga, Phillipi, Langa to Cape Town and return either way.
- 7.1.1.9. Lady Frere AA (Lady Frere) (Origin), Lady Frere Taxi Rank (Destination) ecbrcchd0652(3201IO30014K00199035)From Percy, Trust, Hala No. 1 Hala No. 2 or join Secondary Road towards Indwe or unmarked gravel road via Maqashu, Ezingqolweni, Lower Ndonga, Seplan, Lubisi, Askeaton, or from Ngcuka, Ngqoko, Bengu, Lanti, Mbinzana, Luqolo, Rwantsana, Tshatshu, Nkolonga, Sikhwanqeni, Nqiningana, Bolotwa, Mpotulo, Xonxa, Kundulu, Gqebenya, Matyantya,

Macibini, Mckaysnek, Dubeni, Mtsheko, or from Cacadu, Mount Arthur, Makapusi, Jojweni, Vaalbank, Zingquthu, Swartwater, Qoqodala, Tsembeyi, Buffeldorrens, Mgqukhwebe, Bankies, Mhlanga, Macubeni, Guba, Maqubela, Greyspan, Cumakala, Ngqanda to Lady Frere and return either way.

- 7.1.1.1 Lady Frere (Origin), Paarl (Destination) ecbrcchd059(3100BC4100GH10046037)From authorized Lady Frere Rank, along R396 to Queenstown, along N6, along R61 via Cradock, join N9 to Aberdeen, along R61 to Beaufort West, along N1 via Laingsburg to authorized Paarl Rank and return.
- 7.1.1.1 Lady Frere (Origin), Mosselbay (Destination) ecbrcchd058(3100BC4100EE10046036)From authorized Lady Frere Rank, along R396 to Queenstown, along N6 via Stutterheim, join R346 to King Williams Town, along N2 via Port Elizabeth and George to authorized Mosselbay Rank and return.
- 7.1.1.1 Lady Frere (Origin), George (Destination) ecbrcchd057(3100BC41006410046035)From authorized Lady Frere Rank, along R396 to Queenstown, along N6 via Stutterheim, join R346 to King Williams Town, along N2 via Grahamstown, Port Elizabeth and Knysna to authorized George Rank and return.
- 7.1.1.1 Lady Frere (Origin), Port Elizabeth (Destination) ecbrcchd056(3100BC3100NP10046034)From authorized Lady Frere Rank, along R396 to Queenstown, along N6 via Stutterheim, join R346 to King Williams Town, along N2 via Grahamstown to authorized Port Elizabeth Rank and return.
- 7.1.1.1 Lady Frere (Origin), Sterkspruit (Destination) ecbrcchd055(3100BC3100K110046033)From authorized Lady Frere Rank, along R396 to Elliot, along R58 via Barkly East, join R392 to authorized Sterkspruit Rank and return.
- 7.1.1.1 Lady Frere (Origin), Umtata (Destination) ecbrcchd054(3100BC3100LI10046032)From authorized Lady Frere Rank, along R396, join unmarked gravel road to R61 via Cofimvaba to authorized Umtata Rank and return.
- 7.1.1.1 Lady Frere (Origin), Cala (Destination) ecbrcchd053(3100BC31002G10046031)From authorized Lady Frere Rank, along R396 to Cala Rank and return.
- 7.1.1.1 Lady Frere (Origin), East London (Destination) ecbrcchd052(3100BC31004U10046030)From authorized Lady Frere Rank, along R396 to Queenstown, along N6, join Northeast Expressway to authorized East London Rank and return.
- 7.1.1.1 Lady Frere (Origin), King Williams Town (Destination) ecbrcchd051(3100BC31009P10046029)From authorized Lady Frere Rank, along R396 to Queenstown, along N6 to Stutterheim, along R346 to authorized King Williams Town Rank and return.
- 7.1.1.1 Lady Frere (Origin), Queenstown (Destination) ecbrcchd050(3100BC3100HT10046028)From authorized Lady Frere Rank, along R396 to authorized Queenstown Rank and return.
- 7.1.1.2 Lady Frere (Origin), Cofimvaba (Destination) ecbrcchd049(3100BC31003910046027)From authorized Lady Frere Rank, along R396, join unmarked gravel road, join R61 to Cofimvaba Rank and return.
- 7.1.1.2 Lady Frere (Origin), Indwe (Destination) ecbrcchd048(3100BC31008I00046026)From authorized Lady Frere Rank, along R396, join secondary road to Indwe Rank and return.
- 7.1.1.2 Lady Frere (Origin), Bolotwa (Destination) ecbrcchd047(3100BC3100NY10046025)From authorized Lady Frere Rank, along R396, join unmarked gravel road to Bolotwa and return.
- 7.1.1.2 Lady Frere (Origin), Askeaton (Emalahleni Rural) (Destination) ecbrcchd046(3100BC320AGP00046024)From authorized Lady Frere Rank, along R396 to Mkapusi, Driver's Drift and Askeaton and return.

3) P.O.BOX 85, WHITTLESEA, EASTERN CAPE, 5360

Gazette Number: QTN202001 (20 Feb 2020)

HEWU TAXI ASSOCIATION

5) 1 x 15 (Seating)

- 1) AOECCHLB16130 2) RICHARD SICELO LUDAKA
  - 8 7102025963080
- 4) not available New OL
- 6)
- 7.1.) Proposed List of Routes
- 7.1.1.) Minibus taxi-type service
- 7.1.1.1. Whittlesea (Hewu) (Origin), Rustenburg Taxi Rank(Rustenburg) (Destination) ecbrcchd0011(3001DS6000YJ10190050)From Whittlesea taxi rank to Rustenburg taking R67 towards Queenstown, via Queenstion along N6 towards Jamestown, via Jamestown, Alwal North, Rouxville, along R28 towards Wepenaar, via Wepenaar, Houbhouse, Ladybrandt, Ficksburg, Clocolan, Bethelehem, Waden, Frede, Standerton, Bethalie, Emerlo, Caroline, Nelspruit, Middleberg, Secunda, Witbank, Polokwana or along N6 via Smithfield, Reddersburg, Bloemfontein, join N1 towards Kroonstad via Brandford, Theunesson, Virginia, Welkom, Bothaville, Oddendaalsrust, Klerksdorp, Johannesburg, Pretoria, Orkney, Ventersdorp, Debby to Rustenburg and return either way on the same routes
- 7.1.1.2. Whittlesea (Hewu) (Origin), Cape Town Taxi Rank(Cape Town) (Destination) ecbrcchd0012(3001DS4000WB10190052)From Whittlesea to Cape Town along R67 via Queenstown, Sterkstroom, Molteno, Burgesdorp, Venterstad, Colesburg, Middleburg Cape, or along R61 via Tarkastad, Cradock, Graaf-Reinet, Aberdeen, Willowmore, George, Oudtshoorn, Uniondale, Mosselbay, Riversdale, Stellenbosch, Strand or Beaufort West, Wocerster, Robertson, Paarl, Belville, Khayelitsha, Phillipi, Nyanga, Langa to Cape Town and return either way on the same routes
- 7.1.1.3. Whittlesea (Hewu) (Origin), Durban Taxi Rank (Destination) ecbrcchd0021(3001DS20018410201389)From Whittlesea Taxi Rank join R66 via Queenstown, join R392 via Dordrecht, Maclear, Tsolo, join R61 via Cofimvaba, Engcobo, Umtata, Tsomo, Ngqamakwe, Ndabakazi, join N2 via Butterworth, Idutywa, Tsolo, Qumbu, Mount Frere, Mount Ayliff, Kokstad, join R56 via Umzimkhulu, Harding, Port Shepstone, Umzinto, Ixopo, Amanzimtoti, Isipingo, Umlazi, via Richmnond, Pietermaritzburg to Durban and return either way on the same route.
- 7.1.1.4. Whittlesea (Hewu) (Origin), MESSINA TAXI RANK (Destination) ecbrcchd0022(3001DS5001CQ10201391)From Whittlesea Taxi Rank join R67 via Queenstown, join N6 via Jamestown, Aliwal North, Rouxville, Smithfield, Reddersburg, Bloemfontein, join N1 via Ventersburg, Kroonstad, or join R26 via Zastron, Wepener, join R702 via Dewetsdorp, or via Bramfort, Theunissen, join R30 via Virginia, Welkom, Odendaalsrus, Bothaville, Orkney, Stifontein, Klerksdorp, Ventersdorp, Rustenburg, or via Potchefstroom, Sasolburg, Sebokeng, Vanderbylpark, Lichtenburg, Swartruggens, or take R26 via Hobhouse, Ladybrand, Fickburg, Foriesburg, Bethlehem, Harrismith, Vrede, Standerton, Ermelo, take N17 via Batplas, Barberton, Bethal, Secunda, join R35 via Middelburg, Nelspruit, or join R26 via Hobhouse, Tweespruit, join R707 via Senekal, Petrustein, Helbron, Vereeniging, Meyerton, Alberton, Germiston, Boksburg, Benni, Brakpan, Springs, Kempton Park, Tembias, Sandton, Randburg, Krugersdorp, Roodepoort, Randfontein, Johannesburg, Soweto, Westonaria, Carletonville, Rustenburg, Marikana, Britz, Garankuwa, Mabopane, Themba, Wambath, Modimolle, Polokwane, to Musina and return either way on the same route.
- 7.1.1.5. Whittlesea (Hewu) (Origin), Cape Town Taxi Rank(Cape Town) (Destination) ecbrcchd0023(3001DS4000WB10201392)From Whittlesea Taxi Rank via Queenstown join R61 via Tarkastad, Cradock, join N9 via Graaff-Reinet, Aberdeen, turn right and join R61 via Beaufort West, join N1 via Laingsburg, Worcester, Wellington, Paarl, Durbanville, Milnerton, Kraaifontein, Kuilsriver, Stellenbosch, or via Fort Beaufort, Grahamstown, join N2 via Port Elizabeth, Humansdorp, Plettenbergbay, Knysna, Wilderness, George, Mosselbay, Riversdale, Heidelberg, Swellendam, join R318 via Montagu, Robertson, Ashton, Villersdorp, Caledon, join N2 via Cansbaai, Hermanus, Grabouw, Somerset West, Strand, Ceres, Wellington, Boland Areas, Khayelitsha, Nyanga, Phillipi, Langa, or join R397 via Molteno, Burgersdorp, Bethuli, join N1 via Richmond, Middleburg, join N10 via Hannover, join N1 via Richmond, De Aar, Beaufort West to Cape Town and return either way on the same route.
- 7.1.1.6. Whittlesea/Sada (Origin), Whittlesea/Sada (Destination) ecbrcchd011(3100MO3100MO00045989)From authorized Whittlesea Rank, along R67 to Lambo, McBride, Mkula, Kamastone, Didimana, Gonshini, Sada, Dyamala, Engojimi, Enbekweni, Qxton, Yonda, Zweledinga, Hakney, Muswa, Echibini and Eardley and return.
- 7.1.1.7. Whittlesea/Sada (Origin), Queenstown (Destination) ecbrcchd012(3100MO3100HT00045990)From authorized Whittlesea Rank, along R67, join R61 to authorized Queenstown Rank and return.
- 7.1.1.8. Whittlesea/Sada (Origin), King Williams Town (Destination) ecbrcchd013(3100MO31009P10045991)From authorized Whittlesea Rank, along R67, join R345 to Cathcart, along N6 to Stutterheim, along R346 to authorized King Williams Town Rank and return.
- 7.1.1.9. Whittlesea/Sada (Origin), King Williams Town (Destination) ecbrcchd014(3100MO31009P10045992)From authorized Whittlesea Rank, along R67 to Fort Beaufort, along R63 via Alice to authorized King Williams Town Rank and return.
- 7.1.1.1 Whittlesea/Sada (Origin), Johannesburg Other (Johannesburg South) (Destination) ecbrcchd015(3100MO12059J10045993)From authorized Whittlesea Rank, along R67, join R61 to Queenstown, along N6 via Aliwal North and Smithfield, join the N1 and bypass Bloemfontein, along N1 via Kroonstad and the Kroonval Toll Gate to authorized Johannesburg Rank and return.

- 7.1.1.1 Whittlesea/Sada (Origin), Port Elizabeth (Destination) ecbrcchd016(3100MO3100NP10045994)From authorized Whittlesea Rank, along R67 via Fort Beaufort, join N2 via Grahamstown to authorized Port Elizabeth Rank and return.
- 7.1.1.1 Whittlesea/Sada (Origin), Mosselbay (Destination) ecbrcchd017(3100MO4100EE10045995)From authorized Whittlesea Rank, along R67 via Fort Beaufort, join N2 via Grahamstown, Port Elizabeth and George to authorized Mosselbay Rank and return.
- 7.1.1.1 Whittlesea/Sada (Origin), Cape Town CBD (City of Cape Town) (Destination) ecbrcchd018(3100MO4209SS10045996)From authorized Whittlesea Rank, along R67 via Fort Beaufort, join N2 via Grahamstown, Port Elizabeth, Mosselbay and Somerset West to authorized Cape Town Rank and return.
- 7.1.1.1 Whittlesea/Sada (Origin), Cape Town CBD (City of Cape Town) (Destination) ecbrcchd019(3100MO4209SS10045997)From authorized Whittlesea Rank, along R67, join R61, along R61 via Cradock, join N9 to Aberdeen, along R61 to Beaufort West, along N1 via Laingsburg and Paarl to authorized Cape Town Rank and return.

1) AOECCHLB1660	,	3) 1039 WHO CAN TELL VILLAGE, QUEENSTOWN,
9	4909095773089	QUEENSTOWN, 5320 QUEENSTOWN UNCEDO TAXI ASSOCIATION
<ol><li>not available</li></ol>	New OL	5) 1 x 15 (Seating)
6)		Gazette Number: QTN202001 (20 Feb 2020)

7.1.) Proposed List of Routes

- 7.1.1.) Minibus taxi-type service
- 7.1.1.1. Queenstown (Origin), Queenstown (Destination) ecbrcchd108(3100HT3100HT00046119)From authorized Queenstown Rank, along Victoria Road to Mlungisi and return.
- 7.1.1.2. Queenstown (Origin), Ilinge (Queenstown) (Destination) ecbrcchd109(3100HT320AGM00046120)From authorized Queenstown rank, along N6 to Lessyton, Ezibeleni and Ilinge and return.
- 7.1.1.3. Queenstown (Origin), Thornhill (Tsolwana Rural) (Destination) ecbrcchd110(3100HT3200IJ10046121)From authorized Queenstown Rank, along R61 to Thornhill Rank and return.
- 7.1.1.4. Queenstown (Origin), Whittlesea/Sada (Destination) ecbrcchd111(3100HT3100MO00046122)From authorized Queenstown Rank, along N6, join R67 to authorized Whittlesea Rank and return.
- 7.1.1.5. Queenstown (Origin), Cofimvaba (Destination) ecbrcchd112(3100HT31003910046123)From authorized Queenstown Rank, along N6, join R61 to Cofimvaba Rank and return.
- 7.1.1.6. Queenstown (Origin), Butterworth (Destination) ecbrcchd113(3100HT31002F10046124)From authorized Queenstown Rank, along N6, along R61, join Tsomo Raod via Nqamakwe to Ndabakazi junction, join N2 to authorized Butterworth Rank and return.
- 7.1.1.7. Queenstown (Origin), Tarkastad (Destination) ecbrcchd114(3100HT3100KJ10046125)From authorized Queenstown Rank, along R61 to Tarkastad and return.
- 7.1.1.8. Queenstown (Origin), Cradock (Destination) ecbrcchd115(3100HT31003H10046126)From authorized Queenstown Rank, along R61 via Tarkastad to Cradock and return.
- 7.1.1.9. Queenstown (Origin), King Williams Town (Destination) ecbrcchd116(3100HT31009P10046127)From authorized Queenstown Rank, along N6 to Stutterheim, join R346 to authorized King Williams Town Rank and return.
- 7.1.1.1 Queenstown (Origin), Mdantsane (East London) (Destination) ecbrcchd117(3100HT3204IW10046128)From authorized Queenstown Rank, along N6 to Stutterheim, join R346 to King Williams Town, along N2 to authorized Mdantsane Rank and return.
- 7.1.1.1 Queenstown (Origin), East London (Destination) ecbrcchd118(3100HT31004U10046129)From authorized Queenstown Rank, along N6 via Stutterheim, join Northeast Expressway, along Fitzpatrick Road to authorized East London Rank and return.
- 7.1.1.1 Queenstown (Origin), Lady Frere (Destination) ecbrcchd119(3100HT3100BC10046130)From authorized Queenstown Rank, along N6, join R396 to authorized Lady Frere Rank and return.
- 7.1.1.1 Queenstown (Origin), Dordrecht (Destination) ecbrcchd120(3100HT31004H10046131)From authorized Queenstown Rank, along R392 to authorized Dordrecht Rank and return.

- 7.1.1.1 Queenstown (Origin), Sterkstroom (Destination) ecbrcchd121(3100HT3100K210046132)From authorized Queenstown Rank, along N6, join R56 to authorized Sterkstroom Rank and return.
- 7.1.1.1 Queenstown (Origin), Steynsburg (Destination) ecbrcchd122(3100HT3100K310046133)From authorized Queenstown Rank, along N6, join R56 via Molteno to authorized Steynsburg Rank and return.
- 7.1.1.1 Queenstown (Origin), Burgersdorp (Destination) ecbrcchd123(3100HT31002C10046134)From authorized Queenstown Rank, along N6, join R56 to Molteno, along R397 to authorized Burgersdorp Rank and return.
- 7.1.1.1 Queenstown (Origin), Port Elizabeth (Destination) ecbrcchd124(3100HT3100NP10046135)From authorized Queenstown Rank, along N6 to R61, along R61 to R67, along R67 via Whittlesea, join N2 via Grahamstown to authorized Port Elizabeth Rank and return.
- 7.1.1.1 Queenstown (Origin), George (Destination) ecbrcchd125(3100HT41006410046136)From authorized Queenstown Rank, along N6 to R61, along R61 to R67, along R67 via Whittlesea, join N2 via Grahamstown, Port Elizabeth and Knysna to authorized George Rank and return.
- 7.1.1.1 Queenstown (Origin), George (Destination) ecbrcchd126(3100HT41006410046137)From authorized Queenstown Rank, along N6, along R61 via Cradock, join N9, along N9 via Graaff Reinet and Uniondale, join N12, along N12 to authorized George Rank and return.
- 7.1.1.2 Queenstown (Origin), Mosselbay (Destination) ecbrcchd127(3100HT4100EE10046139)From authorized Queenstown Rank, along N6 to R61, along R61 to R67, along R67 via Whittlesea, join N2 via Grahamstown, Port Elizabeth and George to authorized Mosselbay Rank and return.
- 7.1.1.2 Queenstown (Origin), Mosselbay (Destination) ecbrcchd128(3100HT4100EE10046140)From authorized Queenstown Rank, along N6, along R61 via Cradock, join N9, along N9 via Graaff Reinet and Uniondale, join N12, along N12 to George, along N2 to authorized Mosselbay Rank and return.
- 7.1.1.2 Queenstown (Origin), Cape Town CBD (City of Cape Town) (Destination) ecbrcchd129(3100HT4209SS10046141)From authorized Queenstown Rank, along N6, join R61, join R67 via Whittlesea, join N2 via Grahamstown and Somerset West to authorized Cape Town Rank and return.
- 7.1.1.2 Queenstown (Origin), Cape Town CBD (City of Cape Town) (Destination) ecbrcchd130(3100HT4209SS10046142)From authorized Queenstown Rank, along N6, join R61 via Cradock, join N9 via Graaff-Reinet and Uniondale, join N12 to Geoge, along N2 via Mossel Bay and Somerset West to authorized Cape Town Rank and return.
- 7.1.1.2 Queenstown (Origin), Cape Town CBD (City of Cape Town) (Destination) ecbrcchd131(3100HT4209SS10046143)From authorized Queenstown Rank, along N6, join R61 via Cradock, join N9 to Aberdeen, along R61 to Beaufort West, along N1 via Laingsburg and Paarl to authorized Cape Town Rank and return.
- 7.1.1.2 Queenstown (Origin), Sterkspruit (Destination) ecbrcchd132(3100HT3100K110046144)From authorized Queenstown Rank, along N6 via Jamestown to Aliwal North, along R58, along R392 via Herschel to authorized Sterkspruit Rank and return.
- 7.1.1.2 Queenstown (Origin), Welkom (Destination) ecbrcchd133(3100HT7100MF10046145)From authorized Queenstown Rank, along N6 via Aliwal North to Bloemfontein, along R30 via Theunissen to authorized Welkom Rank and return.
- 7.1.1.2 Queenstown (Origin), Johannesburg Other (Johannesburg South) (Destination) ecbrcchd134(3100HT12059J10046147)From authorized Queenstown Rank, along N6 via Aliwal North and Smithfield, join the N1 and bypass Bloemfontein, along N1 via Kroonstad and the Kroonval Toll Gate to authorized Johannesburg Rank and return.
- 7.1.1.2 Queenstown (Origin), Johannesburg Other (Johannesburg South) (Destination) ecbrcchd135(3100HT12059J10046148)From authorized Queenstown Rank, along N6 via Aliwal North to Bloemfontein, along R30 via Theunissen and Orkney to Klerksdorp, along N12 via Potchefstroom to authorized Johannesburg Rank and return.
- 7.1.1.2 Queenstown (Origin), Umtata (Destination) ecbrcchd136(3100HT3100LI10046149)From authorized Queenstown Rank, along N6, along R61, join Tsomo Raod via Nqamakwe to Ndabakazi junction, join N2, join Tsomo Raod via Nqamakwe to Ndabakazi junction, join N2 via Butterworth to authorized Umtata Rank and return.
- 7.1.1.3 Queenstown (Origin), Umtata (Destination) ecbrcchd137(3100HT3100LI10046150)From authorized Queenstown Rank, along N6, along R61 via Cofimvaba and Engcobo to authorized Umtata Rank and return.
- 7.1.1.3 Queenstown (Origin), Durban CBD (Durban Metro) (Destination) ecbrcchd138(3100HT2206LS10046151)From authorized Queenstown Rank, along N6, along R61 via Cofimvaba to Umtata, along N2 via Qumbu and Mount Frere, bypassing Kokstad, along R56 via Umzimkulu and Pietermaritzburg, along N3 to authorized Durban Rank and return.

7.1.1.3 Queenstown Taxi Rank (Origin), Witbank (Destination) - ecbrcchd1396(30012K8100MX10219233)From Queenstown taxi rank,along N6 via Jamestown,Aliwal North,Rouxvile,join Smithfield,Reddersburg,Bloemfontein,drop and pickup at Baston Square taxi or join N8 via Kimberly,join N1 via Ventersburg,Kroonstad,or join R26 via Zastron,Wepener,join N1 via Ventersburg,Kroonstad,or join R26 via Zastron,Wepener,join R10 via Ventersburg,Kroonstad,or join R26 via Zastron,Wepener,join R30 via Virginia,Welkom,Odendaalsrus,Bothaville,Orkney,Stillfontein,Klerksdorp,Ventersdorp,Rustenburg,or via Potchefstroom,Sasolburg,Sebokeng,Vanderbylpark,Litchenburg,Swartruggen,or take R26 via Hobhouse,LadyBrand,Ficksburg,Bethlehem,Harrismith,Vrede,Standerton,Ermelo,take N17,via Batplas,Barberton,Bethal,Secunda drop and pickup at Secunda taxi rank,join R35 via Middleburg,Nelsprui,or join R26 via,Hobhouse,Tweespruit, join R705 via Senekal,Petrustein,Helbron,Vereeniging,Meyerton,Alberton,Germiston,Boksburg,Benoni, Brakpan,Springs,Kempton Park,Tembisa,Sandton,Randburg,Krugersdorp,Roodepoort,Randfontein,Johannesburg,drop and pickup,at Park Station,Soweto,Bekkersdaal,Carltonvile,Rustenburg,Marikana, Brits,Garankuwa,Mabopane,Temba,Warmbath,Modimolle, Polokwane,Musina,or join N4 via Komatipoort to Witbank Ulda Road taxi rank drop and pickup and return on the same route

- 7.1.1.3 Queenstown Taxi Rank (Origin), Cala (Destination) ecbrcchd1390(30012K31002G10219225)From authorised Queenstown taxi rank along N6 join R396 via Lady Frere to Cala taxi rank Mtata road drop and pickup and return on the same route
- 7.1.1.3 Queenstown Taxi Rank (Origin), Cape Town Taxi Rank(Cape Town) (Destination) ecbrcchd1391(30012K4000WB10219226)From authorised Queenstown taxi rank join R61 via Tarkastad,Cradock,join N9 via Graaf-Reinet,Aberdeen,turn right and join R61 via Beaufort West,join N1 via Laingsburg,Worcester, Wellington,Paarl,Durbanville,Milnerton,Kraaifontein,Kuilsriver,Stellenbosch,or via Fort Beaufort,Grahamstown,on N2,via Port Elizaneth,Humansdorp,Plettenbergbay,Swellendam,join Wilderness,Geoge,Mosselbay,riverdale,Heidelberg,Swellendam,join,R318 via Montagu,Robertson,Aston, Villiersdorp,Caledon,join N2 via Cansbaai, Hermanus, Grabouw,Somerset West,Strand,Ceres,Wellington,Bolalnd areas, Khayelitsha taxi rank drop and pickup,Nyanga taxi rank drop Phillip taxi rank drop,Langa taxi rank drop or join R367 via Molteno,Burgersdorp,Bethuli,join N1 via Richmond,Middleburg join N10 via Hannover,De Aar,Beaufort West to Cape Town Down Station drop and pickup and return on the same route or from ?Queenstown taxi rand alongN6 via Stutterhem join R346 to King Williamstown, along N2 via Port Elizabeth,Mosselbay and Mosselbay and Somerset West to Cape Town Down Station taxi rank drop and pickup and return on the same route
- 7.1.1.3 Queenstown Taxi Rank (Origin), Durban Taxi Rank (Destination) ecbrcchd1392(30012K20018410219227)From Queenstown taxi rank along N6 join R396 via Lsdy Frere,Cala, join R56 via Elliot,Ugie, Maclear, Mt.Fletcher Matatiele, Cederville,Kokstad,join R56 via UMzimkhulu,Harding,Port Shepstone,Richmond and Durban,Brook street taxi rank drop and pickup and return on the same route
- 7.1.1.3 Queenstown Taxi Rank (Origin), Upington Taxi Rank (Destination) ecbrcchd1393(30012K9001BT10219229)From Queenstown taxi rank along N6 join R56 via Sterkstroom, Molteno, Steynsburg, middleburg, Colesburg, turn to Hannover, De-Aar, Brixtown, Prieska, Grobelaar Shoop to Uppington taxi rank or along N6 join R61 via Tarkastad, Cradock Middleburg, Colesburg to Uppington taxi rank and return on the same route
- 7.1.1.3 Queenstown Taxi Rank (Origin), Umtata Main Rank (Destination) ecbrcchd1394(30012K30014B10219230)From Queenstown taxi rank along N6 join R61 via Cofimvaba, join Tsomo Road, via Ngqamakwe to Ndabakazi junction join N2 via Butterworth, Idutywa to Umtata taxi rank and back on the same route
- 7.1.1.3 Queenstown Taxi Rank (Origin), Bloemfontein (Destination) ecbrcchd1395(30012K71001G10219231)From Queenstown taxi rank along N6 via Jamestown, Aliwal Noth Rouxville ,Smithfield ,Reddersburg to Bloemfontein Bastioin Square taxi rank drop and pickup and return on the same route

1) AOECCHLB16612 2) N E SIZANI 6107015737080	3) P.O. BOX 803, QUEENSTOWN, QUEENSTOWN, 5320
5	QUEENSTOWN UNCEDO TAXI ASSOCIATION
<ul><li>4) not available New OL</li><li>6)</li></ul>	5) 1 x 15 (Seating) Gazette Number: QTN202001 (20 Feb 2020)

7.1.) Proposed List of Routes

7.1.1.) Minibus taxi-type service

- 7.1.1.1. Queenstown Taxi Rank (Origin), Bloemfontein (Destination) ecbrcchd1395(30012K71001G10219231)From Queenstown taxi rank along N6 via Jamestown, Aliwal Noth Rouxville ,Smithfield ,Reddersburg to Bloemfontein Bastioin Square taxi rank drop and pickup and return on the same route
- 7.1.1.2. Queenstown Taxi Rank (Origin), Witbank (Destination) ecbrcchd1396(30012K8100MX10219233)From Queenstown taxi rank,along N6 via Jamestown,Aliwal North,Rouxvile,join Smithfield,Reddersburg,Bloemfontein,drop and pickup at Baston Square taxi or join N8 via Kimberly,join N1 via Ventersburg,Kroonstad,or join R26 via Zastron,Wepener,join N1 via Ventersburg,Kroonstad,or join R26 via Zastron,Wepener,join R30 via Virginia,Welkom,Odendaalsrus,Bothaville,Orkney,Stillfontein,Klerksdorp,Ventersdorp,Rustenburg,or via Potchefstroom,Sasolburg,Sebokeng,Vanderbylpark,Litchenburg,Swartruggen,or take R26 via

Hobhouse,LadyBrand,Ficksburg,Bethlehem,Harrismith,Vrede,Standerton,Ermelo,take N17,via Batplas,Barberton,Bethal,Secunda drop and pickup at Secunda taxi rank,join R35 via Middleburg,Nelsprui,or join R26 via,Hobhouse,Tweespruit, join R705 via

Senekal,Petrustein,Helbron,Vereeniging,Meyerton,Alberton,Germiston,Boksburg,Benoni, Brakpan,Springs,Kempton Park,Tembisa,Sandton,Randburg,Krugersdorp,Roodepoort,Randfontein,Johannesburg,drop and pickup,at Park Station,Soweto,Bekkersdaal,Carltonvile,Rustenburg,Marikana, Brits,Garankuwa,Mabopane,Temba,Warmbath,Modimolle, Polokwane,Musina,or join N4 via Komatipoort to Witbank Ulda Road taxi rank drop and pickup and return on the same route

- 7.1.1.3. Queenstown Taxi Rank (Origin), Upington Taxi Rank (Destination) ecbrcchd1393(30012K9001BT10219229)From Queenstown taxi rank along N6 join R56 via Sterkstroom, Molteno,Steynsburg, middleburg, Colesburg,turn to Hannover, De-Aar, Brixtown, Prieska,Grobelaar Shoop to Uppington taxi rank or along N6 join R61 via Tarkastad,Cradock Middleburg,Colesburg to Uppington taxi rank and return on the same route
- 7.1.1.4. Queenstown Taxi Rank (Origin), Umtata Main Rank (Destination) ecbrcchd1394(30012K30014B10219230)From Queenstown taxi rank along N6 join R61 via Cofimvaba, join Tsomo Road, via Ngqamakwe to Ndabakazi junction join N2 via Butterworth, Idutywa to Umtata taxi rank and back on the same route
- 7.1.1.5. Queenstown Taxi Rank (Origin), Cape Town Taxi Rank(Cape Town) (Destination) ecbrcchd1391(30012K4000WB10219226)From authorised Queenstown taxi rank join R61 via Tarkastad,Cradock,join N9 via Graaf-Reinet,Aberdeen,turn right and join R61 via Beaufort West,join N1 via Laingsburg,Worcester, Wellington,Paarl,Durbanville,Milnerton,Kraaifontein,Kuilsriver,Stellenbosch,or via Fort Beaufort,Grahamstown,on N2,via Port Elizaneth,Humansdorp,Plettenbergbay,Swellendam,join Wilderness,Geoge,Mosselbay,riverdale,Heidelberg,Swellendam,join,R318 via Montagu,Robertson,Aston, Villiersdorp,Caledon,join N2 via Cansbaai, Hermanus, Grabouw,Somerset West,Strand,Ceres,Wellington,Bolalnd areas, Khayelitsha taxi rank drop and pickup,Nyanga taxi rank drop Phillip taxi rank drop,Langa taxi rank drop or join R367 via Molteno,Burgersdorp,Bethuli,join N1 via Richmond,Middleburg join N10 via Hannover,De Aar,Beaufort West to Cape Town Down Station drop and pickup and return on the same route or from ?Queenstown taxi rand alongN6 via Stutterhem join R346 to King Williamstown, along N2 via Port Elizabeth,Mosselbay and Mosselbay and Somerset West to Cape Town Down Station taxi rank drop and pickup and return on the same route
- 7.1.1.6. Queenstown Taxi Rank (Origin), Durban Taxi Rank (Destination) ecbrcchd1392(30012K20018410219227)From Queenstown taxi rank along N6 join R396 via Lsdy Frere,Cala, join R56 via Elliot,Ugie, Maclear, Mt.Fletcher Matatiele, Cederville,Kokstad,join R56 via UMzimkhulu,Harding,Port Shepstone,Richmond and Durban,Brook street taxi rank drop and pickup and return on the same route
- 7.1.1.7. Queenstown Taxi Rank (Origin), Cala (Destination) ecbrcchd1390(30012K31002G10219225)From authorised Queenstown taxi rank along N6 join R396 via Lady Frere to Cala taxi rank Mtata road drop and pickup and return on the same route
- 7.1.1.8. Queenstown (Origin), Durban CBD (Durban Metro) (Destination) ecbrcchd138(3100HT2206LS10046151)From authorized Queenstown Rank, along N6, along R61 via Cofimvaba to Umtata, along N2 via Qumbu and Mount Frere, bypassing Kokstad, along R56 via Umzimkulu and Pietermaritzburg, along N3 to authorized Durban Rank and return.
- 7.1.1.9. Queenstown (Origin), Cape Town CBD (City of Cape Town) (Destination) ecbrcchd131(3100HT4209SS10046143)From authorized Queenstown Rank, along N6, join R61 via Cradock, join N9 to Aberdeen, along R61 to Beaufort West, along N1 via Laingsburg and Paarl to authorized Cape Town Rank and return.
- 7.1.1.1 Queenstown (Origin), Welkom (Destination) ecbrcchd133(3100HT7100MF10046145)From authorized Queenstown Rank, along N6 via Aliwal North to Bloemfontein, along R30 via Theunissen to authorized Welkom Rank and return.
- 7.1.1.1 Queenstown (Origin), Johannesburg Other (Johannesburg South) (Destination) ecbrcchd135(3100HT12059J10046148)From authorized Queenstown Rank, along N6 via Aliwal North to Bloemfontein, along R30 via Theunissen and Orkney to Klerksdorp, along N12 via Potchefstroom to authorized Johannesburg Rank and return.
- 7.1.1.1 Queenstown (Origin), Umtata (Destination) ecbrcchd137(3100HT3100LI10046150)From authorized Queenstown Rank, along N6, along R61 via Cofimvaba and Engcobo to authorized Umtata Rank and return.
- 7.1.1.1 Queenstown (Origin), Umtata (Destination) ecbrcchd136(3100HT3100LI10046149)From authorized Queenstown Rank, along N6, along R61, join Tsomo Raod via Nqamakwe to Ndabakazi junction, join N2, join Tsomo Raod via Nqamakwe to Ndabakazi junction, join N2 via Butterworth to authorized Umtata Rank and return.
- 7.1.1.1 Queenstown (Origin), Johannesburg Other (Johannesburg South) (Destination) ecbrcchd134(3100HT12059J10046147)From authorized Queenstown Rank, along N6 via Aliwal North and Smithfield, join the N1 and bypass Bloemfontein, along N1 via Kroonstad and the Kroonval Toll Gate to authorized Johannesburg Rank and return.
- 7.1.1.1 Queenstown (Origin), Sterkspruit (Destination) ecbrcchd132(3100HT3100K110046144)From authorized Queenstown

Rank, along N6 via Jamestown to Aliwal North, along R58, along R392 via Herschel to authorized Sterkspruit Rank and return.

- 7.1.1.1 Queenstown (Origin), Cape Town CBD (City of Cape Town) (Destination) ecbrcchd130(3100HT4209SS10046142)From authorized Queenstown Rank, along N6, join R61 via Cradock, join N9 via Graaff-Reinet and Uniondale, join N12 to Geoge, along N2 via Mossel Bay and Somerset West to authorized Cape Town Rank and return.
- 7.1.1.1 Queenstown (Origin), Mosselbay (Destination) ecbrcchd128(3100HT4100EE10046140)From authorized Queenstown Rank, along N6, along R61 via Cradock, join N9, along N9 via Graaff Reinet and Uniondale, join N12, along N12 to George, along N2 to authorized Mosselbay Rank and return.
- 7.1.1.1 Queenstown (Origin), Burgersdorp (Destination) ecbrcchd123(3100HT31002C10046134)From authorized Queenstown Rank, along N6, join R56 to Molteno, along R397 to authorized Burgersdorp Rank and return.
- 7.1.1.1 Queenstown (Origin), George (Destination) ecbrcchd125(3100HT41006410046136)From authorized Queenstown Rank, along N6 to R61, along R61 to R67, along R67 via Whittlesea, join N2 via Grahamstown, Port Elizabeth and Knysna to authorized George Rank and return.
- 7.1.1.2 Queenstown (Origin), Mosselbay (Destination) ecbrcchd127(3100HT4100EE10046139)From authorized Queenstown Rank, along N6 to R61, along R61 to R67, along R67 via Whittlesea, join N2 via Grahamstown, Port Elizabeth and George to authorized Mosselbay Rank and return.
- 7.1.1.2 Queenstown (Origin), Cape Town CBD (City of Cape Town) (Destination) ecbrcchd129(3100HT4209SS10046141)From authorized Queenstown Rank, along N6, join R61, join R67 via Whittlesea, join N2 via Grahamstown and Somerset West to authorized Cape Town Rank and return.
- 7.1.1.2 Queenstown (Origin), George (Destination) ecbrcchd126(3100HT41006410046137)From authorized Queenstown Rank, along N6, along R61 via Cradock, join N9, along N9 via Graaff Reinet and Uniondale, join N12, along N12 to authorized George Rank and return.
- 7.1.1.2 Queenstown (Origin), Port Elizabeth (Destination) ecbrcchd124(3100HT3100NP10046135)From authorized Queenstown Rank, along N6 to R61, along R61 to R67, along R67 via Whittlesea, join N2 via Grahamstown to authorized Port Elizabeth Rank and return.
- 7.1.1.2 Queenstown (Origin), Steynsburg (Destination) ecbrcchd122(3100HT3100K310046133)From authorized Queenstown Rank, along N6, join R56 via Molteno to authorized Steynsburg Rank and return.
- 7.1.1.2 Queenstown (Origin), Lady Frere (Destination) ecbrcchd119(3100HT3100BC10046130)From authorized Queenstown Rank, along N6, join R396 to authorized Lady Frere Rank and return.
- 7.1.1.2 Queenstown (Origin), Sterkstroom (Destination) ecbrcchd121(3100HT3100K210046132)From authorized Queenstown Rank, along N6, join R56 to authorized Sterkstroom Rank and return.
- 7.1.1.2 Queenstown (Origin), Dordrecht (Destination) ecbrcchd120(3100HT31004H10046131)From authorized Queenstown Rank, along R392 to authorized Dordrecht Rank and return.
- 7.1.1.2 Queenstown (Origin), Cradock (Destination) ecbrcchd115(3100HT31003H10046126)From authorized Queenstown Rank, along R61 via Tarkastad to Cradock and return.
- 7.1.1.2 Queenstown (Origin), Mdantsane (East London) (Destination) ecbrcchd117(3100HT3204IW10046128)From authorized Queenstown Rank, along N6 to Stutterheim, join R346 to King Williams Town, along N2 to authorized Mdantsane Rank and return.
- 7.1.1.3 Queenstown (Origin), East London (Destination) ecbrcchd118(3100HT31004U10046129)From authorized Queenstown Rank, along N6 via Stutterheim, join Northeast Expressway, along Fitzpatrick Road to authorized East London Rank and return.
- 7.1.1.3 Queenstown (Origin), King Williams Town (Destination) ecbrcchd116(3100HT31009P10046127)From authorized Queenstown Rank, along N6 to Stutterheim, join R346 to authorized King Williams Town Rank and return.
- 7.1.1.3 Queenstown (Origin), Tarkastad (Destination) ecbrcchd114(3100HT3100KJ10046125)From authorized Queenstown Rank, along R61 to Tarkastad and return.
- 7.1.1.3 Queenstown (Origin), Whittlesea/Sada (Destination) ecbrcchd111(3100HT3100MO00046122)From authorized Queenstown Rank, along N6, join R67 to authorized Whittlesea Rank and return.
- 7.1.1.3 Queenstown (Origin), Butterworth (Destination) ecbrcchd113(3100HT31002F10046124)From authorized Queenstown Rank, along N6, along R61, join Tsomo Raod via Nqamakwe to Ndabakazi junction, join N2 to authorized Butterworth Rank and return.

- 7.1.1.3 Queenstown (Origin), Cofimvaba (Destination) ecbrcchd112(3100HT31003910046123)From authorized Queenstown Rank, along N6, join R61 to Cofimvaba Rank and return.
- 7.1.1.3 Queenstown (Origin), Ilinge (Queenstown) (Destination) ecbrcchd109(3100HT320AGM00046120)From authorized Queenstown rank, along N6 to Lessyton, Ezibeleni and Ilinge and return.
- 7.1.1.3 Queenstown (Origin), Thornhill (Tsolwana Rural) (Destination) ecbrcchd110(3100HT3200IJ10046121)From authorized Queenstown Rank, along R61 to Thornhill Rank and return.
- 7.1.1.3 Queenstown (Origin), Queenstown (Destination) ecbrcchd108(3100HT3100HT00046119)From authorized Queenstown Rank, along Victoria Road to Mlungisi and return.

1) AOECCHLB166152) NOMALIZO MAKABA 6704270710081		3) P.O. BOX 1680, QUEENSTOWN, QUEENSTOWN,	
7		5320 QUEENSTOWN UNCEDO TAXI ASSOCIATION	
<ol><li>not available</li></ol>	New OL	5) 1 x 15 (Seating)	
6)		Gazette Number: QTN202001 (20 Feb 2020)	

7.1.) Proposed List of Routes

- 7.1.1.) Minibus taxi-type service
- 7.1.1.1. Queenstown (Origin), Queenstown (Destination) ecbrcchd108(3100HT3100HT00046119)From authorized Queenstown Rank, along Victoria Road to Mlungisi and return.
- 7.1.1.2. Queenstown (Origin), Thornhill (Tsolwana Rural) (Destination) ecbrcchd110(3100HT3200IJ10046121)From authorized Queenstown Rank, along R61 to Thornhill Rank and return.
- 7.1.1.3. Queenstown (Origin), Whittlesea/Sada (Destination) ecbrcchd111(3100HT3100MO00046122)From authorized Queenstown Rank, along N6, join R67 to authorized Whittlesea Rank and return.
- 7.1.1.4. Queenstown (Origin), Ilinge (Queenstown) (Destination) ecbrcchd109(3100HT320AGM00046120)From authorized Queenstown rank, along N6 to Lessyton, Ezibeleni and Ilinge and return.
- 7.1.1.5. Queenstown (Origin), Cofimvaba (Destination) ecbrcchd112(3100HT31003910046123)From authorized Queenstown Rank, along N6, join R61 to Cofimvaba Rank and return.
- 7.1.1.6. Queenstown (Origin), Cradock (Destination) ecbrcchd115(3100HT31003H10046126)From authorized Queenstown Rank, along R61 via Tarkastad to Cradock and return.
- 7.1.1.7. Queenstown (Origin), Butterworth (Destination) ecbrcchd113(3100HT31002F10046124)From authorized Queenstown Rank, along N6, along R61, join Tsomo Raod via Nqamakwe to Ndabakazi junction, join N2 to authorized Butterworth Rank and return.
- 7.1.1.8. Queenstown (Origin), Tarkastad (Destination) ecbrcchd114(3100HT3100KJ10046125)From authorized Queenstown Rank, along R61 to Tarkastad and return.
- 7.1.1.9. Queenstown (Origin), King Williams Town (Destination) ecbrcchd116(3100HT31009P10046127)From authorized Queenstown Rank, along N6 to Stutterheim, join R346 to authorized King Williams Town Rank and return.
- 7.1.1.1 Queenstown (Origin), East London (Destination) ecbrcchd118(3100HT31004U10046129)From authorized Queenstown Rank, along N6 via Stutterheim, join Northeast Expressway, along Fitzpatrick Road to authorized East London Rank and return.
- 7.1.1.1 Queenstown (Origin), Lady Frere (Destination) ecbrcchd119(3100HT3100BC10046130)From authorized Queenstown Rank, along N6, join R396 to authorized Lady Frere Rank and return.
- 7.1.1.1 Queenstown (Origin), Mdantsane (East London) (Destination) ecbrcchd117(3100HT3204IW10046128)From authorized Queenstown Rank, along N6 to Stutterheim, join R346 to King Williams Town, along N2 to authorized Mdantsane Rank and return.
- 7.1.1.1 Queenstown (Origin), Dordrecht (Destination) ecbrcchd120(3100HT31004H10046131)From authorized Queenstown Rank, along R392 to authorized Dordrecht Rank and return.
- 7.1.1.1 Queenstown (Origin), Burgersdorp (Destination) ecbrcchd123(3100HT31002C10046134)From authorized Queenstown Rank, along N6, join R56 to Molteno, along R397 to authorized Burgersdorp Rank and return.
- 7.1.1.1 Queenstown (Origin), Sterkstroom (Destination) ecbrcchd121(3100HT3100K210046132)From authorized Queenstown Rank, along N6, join R56 to authorized Sterkstroom Rank and return.

- 7.1.1.1 Queenstown (Origin), Steynsburg (Destination) ecbrcchd122(3100HT3100K310046133)From authorized Queenstown Rank, along N6, join R56 via Molteno to authorized Steynsburg Rank and return.
- 7.1.1.1 Queenstown (Origin), Port Elizabeth (Destination) ecbrcchd124(3100HT3100NP10046135)From authorized Queenstown Rank, along N6 to R61, along R61 to R67, along R67 via Whittlesea, join N2 via Grahamstown to authorized Port Elizabeth Rank and return.
- 7.1.1.1 Queenstown (Origin), George (Destination) ecbrcchd125(3100HT41006410046136)From authorized Queenstown Rank, along N6 to R61, along R61 to R67, along R67 via Whittlesea, join N2 via Grahamstown, Port Elizabeth and Knysna to authorized George Rank and return.
- 7.1.1.1 Queenstown (Origin), George (Destination) ecbrcchd126(3100HT41006410046137)From authorized Queenstown Rank, along N6, along R61 via Cradock, join N9, along N9 via Graaff Reinet and Uniondale, join N12, along N12 to authorized George Rank and return.
- 7.1.1.2 Queenstown (Origin), Mosselbay (Destination) ecbrcchd127(3100HT4100EE10046139)From authorized Queenstown Rank, along N6 to R61, along R61 to R67, along R67 via Whittlesea, join N2 via Grahamstown, Port Elizabeth and George to authorized Mosselbay Rank and return.
- 7.1.1.2 Queenstown (Origin), Mosselbay (Destination) ecbrcchd128(3100HT4100EE10046140)From authorized Queenstown Rank, along N6, along R61 via Cradock, join N9, along N9 via Graaff Reinet and Uniondale, join N12, along N12 to George, along N2 to authorized Mosselbay Rank and return.
- 7.1.1.2 Queenstown (Origin), Cape Town CBD (City of Cape Town) (Destination) ecbrcchd129(3100HT4209SS10046141)From authorized Queenstown Rank, along N6, join R61, join R67 via Whittlesea, join N2 via Grahamstown and Somerset West to authorized Cape Town Rank and return.
- 7.1.1.2 Queenstown (Origin), Cape Town CBD (City of Cape Town) (Destination) ecbrcchd130(3100HT4209SS10046142)From authorized Queenstown Rank, along N6, join R61 via Cradock, join N9 via Graaff-Reinet and Uniondale, join N12 to Geoge, along N2 via Mossel Bay and Somerset West to authorized Cape Town Rank and return.
- 7.1.1.2 Queenstown (Origin), Cape Town CBD (City of Cape Town) (Destination) ecbrcchd131(3100HT4209SS10046143)From authorized Queenstown Rank, along N6, join R61 via Cradock, join N9 to Aberdeen, along R61 to Beaufort West, along N1 via Laingsburg and Paarl to authorized Cape Town Rank and return.
- 7.1.1.2 Queenstown (Origin), Sterkspruit (Destination) ecbrcchd132(3100HT3100K110046144)From authorized Queenstown Rank, along N6 via Jamestown to Aliwal North, along R58, along R392 via Herschel to authorized Sterkspruit Rank and return.
- 7.1.1.2 Queenstown (Origin), Welkom (Destination) ecbrcchd133(3100HT7100MF10046145)From authorized Queenstown Rank, along N6 via Aliwal North to Bloemfontein, along R30 via Theunissen to authorized Welkom Rank and return.
- 7.1.1.2 Queenstown (Origin), Johannesburg Other (Johannesburg South) (Destination) ecbrcchd134(3100HT12059J10046147)From authorized Queenstown Rank, along N6 via Aliwal North and Smithfield, join the N1 and bypass Bloemfontein, along N1 via Kroonstad and the Kroonval Toll Gate to authorized Johannesburg Rank and return.
- 7.1.1.2 Queenstown (Origin), Johannesburg Other (Johannesburg South) (Destination) ecbrcchd135(3100HT12059J10046148)From authorized Queenstown Rank, along N6 via Aliwal North to Bloemfontein, along R30 via Theunissen and Orkney to Klerksdorp, along N12 via Potchefstroom to authorized Johannesburg Rank and return.
- 7.1.1.2 Queenstown (Origin), Umtata (Destination) ecbrcchd136(3100HT3100LI10046149)From authorized Queenstown Rank, along N6, along R61, join Tsomo Raod via Nqamakwe to Ndabakazi junction, join N2, join Tsomo Raod via Nqamakwe to Ndabakazi junction, join N2 via Butterworth to authorized Umtata Rank and return.
- 7.1.1.3 Queenstown (Origin), Umtata (Destination) ecbrcchd137(3100HT3100L110046150)From authorized Queenstown Rank, along N6, along R61 via Cofimvaba and Engcobo to authorized Umtata Rank and return.
- 7.1.1.3 Queenstown (Origin), Durban CBD (Durban Metro) (Destination) ecbrcchd138(3100HT2206LS10046151)From authorized Queenstown Rank, along N6, along R61 via Cofimvaba to Umtata, along N2 via Qumbu and Mount Frere, bypassing Kokstad, along R56 via Umzimkulu and Pietermaritzburg, along N3 to authorized Durban Rank and return.
- 7.1.1.3 Queenstown Taxi Rank (Origin), Cala (Destination) ecbrcchd1390(30012K31002G10219225)From authorised Queenstown taxi rank along N6 join R396 via Lady Frere to Cala taxi rank Mtata road drop and pickup and return on the same route
- 7.1.1.3 Queenstown Taxi Rank (Origin), Cape Town Taxi Rank(Cape Town) (Destination) ecbrcchd1391(30012K4000WB10219226)From authorised Queenstown taxi rank join R61 via Tarkastad,Cradock,join N9

via Graaf-Reinet,Aberdeen,turn right and join R61 via Beaufort West,join N1 via Laingsburg,Worcester, Wellington,Paarl,Durbanville,Milnerton,Kraaifontein,Kuilsriver,Stellenbosch,or via Fort Beaufort,Grahamstown,on N2,via Port Elizaneth,Humansdorp,Plettenbergbay,Swellendam,join Wilderness,Geoge,Mosselbay,riverdale,Heidelberg,Swellendam,join,R318 via Montagu,Robertson,Aston, Villiersdorp,Caledon,join N2 via Cansbaai, Hermanus, Grabouw,Somerset West,Strand,Ceres,Wellington,Bolalnd areas, Khayelitsha taxi rank drop and pickup,Nyanga taxi rank drop Phillip taxi rank drop,Langa taxi rank drop or join R367 via Molteno,Burgersdorp,Bethuli,join N1 via Richmond,Middleburg join N10 via Hannover,De Aar,Beaufort West to Cape Town Down Station drop and pickup and return on the same route or from ?Queenstown taxi rand alongN6 via Stutterhem join R346 to King Williamstown, along N2 via Port Elizabeth,Mosselbay and Mosselbay and Somerset West to Cape Town Down Station taxi rank drop and pickup and return on the same route

- 7.1.1.3 Queenstown Taxi Rank (Origin), Durban Taxi Rank (Destination) ecbrcchd1392(30012K20018410219227)From Queenstown taxi rank along N6 join R396 via Lsdy Frere, Cala, join R56 via Elliot, Ugie, Maclear, Mt.Fletcher Matatiele, Cederville, Kokstad, join R56 via UMzimkhulu, Harding, Port Shepstone, Richmond and Durban, Brook street taxi rank drop and pickup and return on the same route
- 7.1.1.3 Queenstown Taxi Rank (Origin), Upington Taxi Rank (Destination) ecbrcchd1393(30012K9001BT10219229)From Queenstown taxi rank along N6 join R56 via Sterkstroom, Molteno,Steynsburg, middleburg, Colesburg,turn to Hannover, De-Aar, Brixtown, Prieska,Grobelaar Shoop to Uppington taxi rank or along N6 join R61 via Tarkastad,Cradock Middleburg,Colesburg to Uppington taxi rank and return on the same route
- 7.1.1.3 Queenstown Taxi Rank (Origin), Umtata Main Rank (Destination) ecbrcchd1394(30012K30014B10219230)From Queenstown taxi rank along N6 join R61 via Cofimvaba, join Tsomo Road, via Ngqamakwe to Ndabakazi junction join N2 via Butterworth, Idutywa to Umtata taxi rank and back on the same route
- 7.1.1.3 Queenstown Taxi Rank (Origin), Bloemfontein (Destination) ecbrcchd1395(30012K71001G10219231)From Queenstown taxi rank along N6 via Jamestown, Aliwal Noth Rouxville ,Smithfield ,Reddersburg to Bloemfontein Bastioin Square taxi rank drop and pickup and return on the same route

7.1.1.3 Queenstown Taxi Rank (Origin), Witbank (Destination) - ecbrcchd1396(30012K8100MX10219233)From Queenstown taxi rank,along N6 via Jamestown,Aliwal North,Rouxvile,join Smithfield,Reddersburg,Bloemfontein,drop and pickup at Baston Square taxi or join N8 via Kimberly,join N1 via Ventersburg,Kroonstad,or join R26 via Zastron,Wepener,join N1 via Ventersburg,Kroonstad,or join R26 via Zastron,Wepener,join R10 via Virginia,Welkom,Odendaalsrus,Bothaville,Orkney,Stillfontein,Klerksdorp,Ventersdorp,Rustenburg,or via Potchefstroom,Sasolburg,Sebokeng,Vanderbylpark,Litchenburg,Swartruggen,or take R26 via Hobhouse,LadyBrand,Ficksburg,Bethlehem,Harrismith,Vrede,Standerton,Ermelo,take N17,via Batplas,Barberton,Bethal,Secunda drop and pickup at Secunda taxi rank,join R35 via Middleburg,Nelsprui,or join R26 via Senekal,Petrustein,Helbron,Vereeniging,Meyerton,Alberton,Germiston,Boksburg,Benoni, Brakpan,Springs,Kempton Park,Tembisa,Sandton,Randburg,Krugersdorp,Roodepoort,Randfontein,Johannesburg,drop and pickup,at Park Station,Soweto,Bekkersdaal,Carltonvile,Rustenburg,Marikana, Brits,Garankuwa,Mabopane,Temba,Warmbath,Modimolle, Polokwane,Musina,or join N4 via Komatipoort to Witbank Ulda Road taxi rank drop and pickup and return on the same route

1) AOECCHLB16639 2) H G Cekiso 6501011872083<br/>73) P O BOX 100, BENGU, LADY FRERE, 4610 Lady<br/>Frere Taxi Association4) LECCHLB15859 Amendment of Route<br/>6)5) 1 x 21 (Seating)<br/>Gazette Number: QTN202001 (20 Feb 2020)

- 7.1.) Proposed List of Routes
- 7.1.1.) Minibus taxi-type service
- 7.1.1.1. Lady Frere Taxi Rank (Origin), Cape Town Taxi Rank(Cape Town) (Destination)
  - ecbrcchd0651(30014K4000WB10199034)From Lady Frere Taxi Rank join R396 via Queenstown, join R61 via Tarkastad, Cradock, join N9 via GraafF-Reinet, Aberdeen, or join N6 via Cartcath, Stuttereim, King William's Town, Bisho, East London, join R72 via Port Alfred, Alexandria, or join R61 via Beafort West, join N1 via Lainsburg, Worcester, Wellington, Paarl, Durbanville, Bellville, Milnerton, Kraaifontein, Kuilsriver, Stellenbosch, or join R67 via Whittlesea, Fort Beaufort, Grahamstown, join N2 via Port Elizabeth, Humansdorp, Plettenberg Bay, Knysna, Wilderness, George, Mosselbay, Riversdale, Heidelberg, Swellendam, join R60 via Montagu, or join R318 via Ashton, Villiersdorp, join N2 via Caledon, Cansbaai, Hermanus, Grabouw, Somerset West, Strand, or join R397 via Molteno, Burgersdorp, Bethulie, join R56 via Stynsburg, Middelburg, Hanover, De Aar, Britstown, Upington, Springbok, Malmersbury, Houtbay, Simonstown, or join N9 via Arbedeen, Willowmore, Uniondale, join N12 via Oudshoorn, join R62 via Ladysmith or via Ceres, Wellington, Boland Areas, Khayelitsha, Nyanga, Phillipi, Langa to Cape Town and return either way.
- 7.1.1.2. Lady Frere (Origin), Askeaton (Emalahleni Rural) (Destination) ecbrcchd046(3100BC320AGP00046024)From authorized Lady Frere Rank, along R396 to Mkapusi, Driver's Drift and Askeaton and return.
- 7.1.1.3. Lady Frere (Origin), Bolotwa (Destination) ecbrcchd047(3100BC3100NY10046025)From authorized Lady Frere Rank,

along R396, join unmarked gravel road to Bolotwa and return.

- 7.1.1.4. Lady Frere (Origin), Indwe (Destination) ecbrcchd048(3100BC31008I00046026)From authorized Lady Frere Rank, along R396, join secondary road to Indwe Rank and return.
- 7.1.1.5. Lady Frere (Origin), Cofimvaba (Destination) ecbrcchd049(3100BC31003910046027)From authorized Lady Frere Rank, along R396, join unmarked gravel road, join R61 to Cofimvaba Rank and return.
- 7.1.1.6. Lady Frere (Origin), Queenstown (Destination) ecbrcchd050(3100BC3100HT10046028)From authorized Lady Frere Rank, along R396 to authorized Queenstown Rank and return.
- 7.1.1.7. Lady Frere (Origin), King Williams Town (Destination) ecbrcchd051(3100BC31009P10046029)From authorized Lady Frere Rank, along R396 to Queenstown, along N6 to Stutterheim, along R346 to authorized King Williams Town Rank and return.
- 7.1.1.8. Lady Frere (Origin), East London (Destination) ecbrcchd052(3100BC31004U10046030)From authorized Lady Frere Rank, along R396 to Queenstown, along N6, join Northeast Expressway to authorized East London Rank and return.
- 7.1.1.9. Lady Frere (Origin), Cala (Destination) ecbrcchd053(3100BC31002G10046031)From authorized Lady Frere Rank, along R396 to Cala Rank and return.
- 7.1.1.1 Lady Frere (Origin), Umtata (Destination) ecbrcchd054(3100BC3100LI10046032)From authorized Lady Frere Rank, along R396, join unmarked gravel road to R61 via Cofimvaba to authorized Umtata Rank and return.
- 7.1.1.1 Lady Frere (Origin), Sterkspruit (Destination) ecbrcchd055(3100BC3100K110046033)From authorized Lady Frere Rank, along R396 to Elliot, along R58 via Barkly East, join R392 to authorized Sterkspruit Rank and return.
- 7.1.1.1 Lady Frere (Origin), Port Elizabeth (Destination) ecbrcchd056(3100BC3100NP10046034)From authorized Lady Frere Rank, along R396 to Queenstown, along N6 via Stutterheim, join R346 to King Williams Town, along N2 via Grahamstown to authorized Port Elizabeth Rank and return.
- 7.1.1.1 Lady Frere (Origin), George (Destination) ecbrcchd057(3100BC41006410046035)From authorized Lady Frere Rank, along R396 to Queenstown, along N6 via Stutterheim, join R346 to King Williams Town, along N2 via Grahamstown, Port Elizabeth and Knysna to authorized George Rank and return.
- 7.1.1.1 Lady Frere (Origin), Mosselbay (Destination) ecbrcchd058(3100BC4100EE10046036)From authorized Lady Frere Rank, along R396 to Queenstown, along N6 via Stutterheim, join R346 to King Williams Town, along N2 via Port Elizabeth and George to authorized Mosselbay Rank and return.
- 7.1.1.1 Lady Frere (Origin), Paarl (Destination) ecbrcchd059(3100BC4100GH10046037)From authorized Lady Frere Rank, along R396 to Queenstown, along R61 via Cradock, join N9 to Aberdeen, along R61 to Beaufort West, along N1 via Laingsburg to authorized Paarl Rank and return.
- 7.1.1.1 Lady Frere (Origin), Cape Town CBD (City of Cape Town) (Destination) ecbrcchd060(3100BC4209SS10046038)From authorized Lady Frere Rank, along R396 to Queenstown, along N6 via Stutterheim, join R346 to King Williams Town, along N2 via Port Elizabeth, Mosselbay and Somerset West to authorized Cape Town Rank and return.
- 7.1.1.1 Lady Frere (Origin), Cape Town CBD (City of Cape Town) (Destination) ecbrcchd061(3100BC4209SS10046039)From authorized Lady Frere Rank, along R396 to Queenstown, along N6, along R61 via Cradock, join N9 to Aberdeen, along R61 to Beaufort West, along N1 via Laingsburg and Paarl to authorized Cape Town Rank and return.
- 7.1.1.1 Lady Frere (Origin), Welkom (Destination) ecbrcchd062(3100BC7100MF10046040)From authorized Lady Frere Rank, along R396 to Elliot, along R58 via Barkley East to Aliwal North, along N6 to Bloemfontein, along R30 via Theunissen to authorized Welkom Rank and return.
- 7.1.1.1 Lady Frere (Origin), Johannesburg Other (Johannesburg South) (Destination) ecbrcchd063(3100BC12059J10046041)From authorized Lady Frere Rank, along R396 to Elliot, along R58 via Barkley East to Aliwal North, along N6, join N1 bypassing Bloemfontein via Kroonstad and Vanderbijlpark to authorized Johannesburg Rank and return.
- 7.1.1.2 Lady Frere (Origin), Johannesburg Other (Johannesburg South) (Destination) ecbrcchd064(3100BC12059J10046042)From authorized Lady Frere Rank, along R396 to Elliot, along R58 via Barkley East to Aliwal North, along N6 to Bloemfontein, along R30 via Theunissen and Orkney to Klerksdorp, along N12 via Potchefstroom to authorized Johannesburg Rank and return.
- 7.1.1.2 Lady Frere (Origin), Durban Metro (Destination) ecbrcchd065(3100BC21004R10046043)From authorized Lady Frere Rank, along unmarked gravel road, along R61 via Cofimvaba to Umtata, along N2 via Port Shepstone to authorized Durban Rank and return.

- 7.1.1.2 Lady Frere (Origin), Musina Rural (Destination) ecbrcchd0650(3100BC5100EP10199027)From Lady Frere Taxi Rank join R396 via Queenstown, join N6 via Jamestown, Aliwal North, Rouxville, Smithfield, Reddersburg, Bloemfontein, or join N8 via Kimberley, join N1 via Ventersburg, Kroonstad, or join R26 via Zastron, Wepener, join R702 vis Dewetsdorp, or join R26 via Hobhouse, Tweespruit, join R707 via Senekal, Petrustein, Helbron, Vereeniging, Meyerton, Alberton, Germiston, Boksburg, Benoni, Brakpan, Springs, Kempton Park, Tembisa, Sandton, Randburg, Krugersdorp, Randfontein, Johannesburg, Soweto, Westonaria, Carletonville, Rustenburg, or join R30 via Virginia, Welkom, Odendaalrus, Bothaville, Orkney, Stilfontein, Kleksdorp, Potchestroom, Sasolburg, Sebokeng, Vandebilpark, Lichtenburg, Swartruggens, Pretoria, or join R26 via Hobhouse, Lady Brand, Ficksburg, Fourisburg, Bethlehem, Harrismith, Vrede, Standerton, Ermelo, join N17 via Bethal, Secunda, Middelburg, join N4 via Komatipoort, or join R392 via Dordrecht, Indwe, Cala, join R56 via Elliot, Ugie, Maclear, Mount Fletcher, Matatiele, Kokstad, or join R61 via Cofimvaba, Engcobo, or join R409 via Tsomo, join N2 via Butterworth, Idutywa, Umtata, Tsolo, Qumbu, Kokstad, join R56 via Umzimkulu, Harding, Port Shepstone, Richmond, Durban, Richards Bay, Howick, Escourt, Ladysmith, or via Marikana, Britz, Garankuwa, Mabopane, Themba, Warmbath, Madimolle, Polokwane, Mokopane to Musina and return either way
- 7.1.1.2 Lady Frere AA (Lady Frere) (Origin), Lady Frere Taxi Rank (Destination) ecbrcchd0652(3201IO30014K00199035)From Percy, Trust, Hala No. 1 Hala No. 2 or join Secondary Road towards Indwe or unmarked gravel road via Maqashu, Ezingqolweni, Lower Ndonga, Seplan, Lubisi, Askeaton, or from Ngcuka, Ngqoko, Bengu, Lanti, Mbinzana, Luqolo, Rwantsana, Tshatshu, Nkolonga, Sikhwanqeni, Nqiningana, Bolotwa, Mpotulo, Xonxa, Kundulu, Gqebenya, Matyantya, Macibini, Mckaysnek, Dubeni, Mtsheko, or from Cacadu, Mount Arthur, Makapusi, Jojweni, Vaalbank, Zingquthu, Swartwater, Qoqodala, Tsembeyi, Buffeldorrens, Mgqukhwebe, Bankies, Mhlanga, Macubeni, Guba, Maqubela, Greyspan, Cumakala, Ngqanda to Lady Frere and return either way.

## 7.2.) Current List of Routes

## 7.2.1.) Minibus taxi-type service

- 7.2.1.1. Lady Frere (Origin), Johannesburg Other (Johannesburg South) (Destination) ecbrcchd064(3100BC12059J10046042)From authorized Lady Frere Rank, along R396 to Elliot, along R58 via Barkley East to Aliwal North, along N6 to Bloemfontein, along R30 via Theunissen and Orkney to Klerksdorp, along N12 via Potchefstroom to authorized Johannesburg Rank and return.
- 7.2.1.2. Lady Frere (Origin), Durban Metro (Destination) ecbrcchd065(3100BC21004R10046043)From authorized Lady Frere Rank, along unmarked gravel road, along R61 via Cofimvaba to Umtata, along N2 via Port Shepstone to authorized Durban Rank and return.
- 7.2.1.3. Lady Frere (Origin), Johannesburg Other (Johannesburg South) (Destination) ecbrcchd063(3100BC12059J10046041)From authorized Lady Frere Rank, along R396 to Elliot, along R58 via Barkley East to Aliwal North, along N6, join N1 bypassing Bloemfontein via Kroonstad and Vanderbijlpark to authorized Johannesburg Rank and return.
- 7.2.1.4. Lady Frere (Origin), Port Elizabeth (Destination) ecbrcchd056(3100BC3100NP10046034)From authorized Lady Frere Rank, along R396 to Queenstown, along N6 via Stutterheim, join R346 to King Williams Town, along N2 via Grahamstown to authorized Port Elizabeth Rank and return.
- 7.2.1.5. Lady Frere (Origin), Mosselbay (Destination) ecbrcchd058(3100BC4100EE10046036)From authorized Lady Frere Rank, along R396 to Queenstown, along N6 via Stutterheim, join R346 to King Williams Town, along N2 via Port Elizabeth and George to authorized Mosselbay Rank and return.
- 7.2.1.6. Lady Frere (Origin), Cape Town CBD (City of Cape Town) (Destination) ecbrcchd060(3100BC4209SS10046038)From authorized Lady Frere Rank, along R396 to Queenstown, along N6 via Stutterheim, join R346 to King Williams Town, along N2 via Port Elizabeth, Mosselbay and Somerset West to authorized Cape Town Rank and return.
- 7.2.1.7. Lady Frere (Origin), Welkom (Destination) ecbrcchd062(3100BC7100MF10046040)From authorized Lady Frere Rank, along R396 to Elliot, along R58 via Barkley East to Aliwal North, along N6 to Bloemfontein, along R30 via Theunissen to authorized Welkom Rank and return.
- 7.2.1.8. Lady Frere (Origin), Cape Town CBD (City of Cape Town) (Destination) ecbrcchd061(3100BC4209SS10046039)From authorized Lady Frere Rank, along R396 to Queenstown, along N6, along R61 via Cradock, join N9 to Aberdeen, along R61 to Beaufort West, along N1 via Laingsburg and Paarl to authorized Cape Town Rank and return.
- 7.2.1.9. Lady Frere (Origin), Paarl (Destination) ecbrcchd059(3100BC4100GH10046037)From authorized Lady Frere Rank, along R396 to Queenstown, along N6, along R61 via Cradock, join N9 to Aberdeen, along R61 to Beaufort West, along N1 via Laingsburg to authorized Paarl Rank and return.
- 7.2.1.1 Lady Frere (Origin), George (Destination) ecbrcchd057(3100BC41006410046035)From authorized Lady Frere Rank, along R396 to Queenstown, along N6 via Stutterheim, join R346 to King Williams Town, along N2 via Grahamstown, Port Elizabeth and Knysna to authorized George Rank and return.
- 7.2.1.1 Lady Frere (Origin), Sterkspruit (Destination) ecbrcchd055(3100BC3100K110046033)From authorized Lady Frere

Rank, along R396 to Elliot, along R58 via Barkly East, join R392 to authorized Sterkspruit Rank and return.

- 7.2.1.1 Lady Frere (Origin), Cala (Destination) ecbrcchd053(3100BC31002G10046031)From authorized Lady Frere Rank, along R396 to Cala Rank and return.
- 7.2.1.1 Lady Frere (Origin), Indwe (Destination) ecbrcchd048(3100BC31008I00046026)From authorized Lady Frere Rank, along R396, join secondary road to Indwe Rank and return.
- 7.2.1.1 Lady Frere (Origin), Queenstown (Destination) ecbrcchd050(3100BC3100HT10046028)From authorized Lady Frere Rank, along R396 to authorized Queenstown Rank and return.
- 7.2.1.1 Lady Frere (Origin), East London (Destination) ecbrcchd052(3100BC31004U10046030)From authorized Lady Frere Rank, along R396 to Queenstown, along N6, join Northeast Expressway to authorized East London Rank and return.
- 7.2.1.1 Lady Frere (Origin), Umtata (Destination) ecbrcchd054(3100BC3100LI10046032)From authorized Lady Frere Rank, along R396, join unmarked gravel road to R61 via Cofimvaba to authorized Umtata Rank and return.
- 7.2.1.1 Lady Frere (Origin), King Williams Town (Destination) ecbrcchd051(3100BC31009P10046029)From authorized Lady Frere Rank, along R396 to Queenstown, along N6 to Stutterheim, along R346 to authorized King Williams Town Rank and return.
- 7.2.1.1 Lady Frere (Origin), Cofimvaba (Destination) ecbrcchd049(3100BC31003910046027)From authorized Lady Frere Rank, along R396, join unmarked gravel road, join R61 to Cofimvaba Rank and return.
- 7.2.1.1 Lady Frere (Origin), Bolotwa (Destination) ecbrcchd047(3100BC3100NY10046025)From authorized Lady Frere Rank, along R396, join unmarked gravel road to Bolotwa and return.
- 7.2.1.2 Lady Frere (Origin), Askeaton (Emalahleni Rural) (Destination) ecbrcchd046(3100BC320AGP00046024)From authorized Lady Frere Rank, along R396 to Mkapusi, Driver's Drift and Askeaton and return.

1) AOECCHLB166 2	52 2) TAMSANQA EDWARD MEMA 5512126037083	3) P.O.BOX 7, WHITTLESEA, EASTERN CAPE, 5360 WHITTLESEA UNCEDO SERVICE TAXI ASSOCIATION
<ol> <li>4) not available</li> <li>6)</li> </ol>	New OL	5) 1 x 15 (Seating) Gazette Number: QTN202001 (20 Feb 2020)

7.1.) Proposed List of Routes

- 7.1.1.) Minibus taxi-type service
- 7.1.1.1. Whittlesea/Sada (Origin), PARK CITY MAIN TAXI RANK (Johannesburg) (Destination) ecbrcch510(3100MO1000Z710138491)From authorized whittlesea rank along R67 join R61 towards Queenstown and join N6 towards James town, Alwal North, Rouxville,Smithfield, Reddersburg, bypass Bloemfontein join N1 towards Kroonstad to authorized rank in Johannesburg ONL off-loading WITHOUT loadind enroute and return the same rooute backwards
- 7.1.1.2. Whittlesea/Sada (Origin), Umtata (Destination) ecbrcchd225(3100MO3100LI10046248)From authorized Whittlesea Rank, along R67, join R345 to Cathcart, along R351, join R61 via Engcobo to authorized Umtata Rank and return.
- 7.1.1.3. Whittlesea/Sada (Origin), Umtata (Destination) ecbrcchd224(3100MO3100LI10046247)From authorized Whittlesea Rank, along R67, join R345 to Cathcart, join R351, along R61, join Tsomo Raod via Nqamakwe to Ndabakazi junction, join N2, join Tsomo Raod via Nqamakwe to Ndabakazi junction, join N2 via Butterworth to authorized Umtata Rank and return.
- 7.1.1.4. Whittlesea/Sada (Origin), Cape Town CBD (City of Cape Town) (Destination) ecbrcchd223(3100MO4209SS10046246)From authorized Whittlesea Rank, along R67, join R61 via Cradock, join N9, along N9 via Graaff Reinet and Uniondale, join N12 towards George, join N2 towards Mosselbay, Somerset West to authorized Cape Town Rank ONLY off-loading on demarcated taxi stops WITHOUT loading and return the same route backwards.
- 7.1.1.5. Whittlesea/Sada (Origin), George (Destination) ecbrcchd221(3100MO41006410046245)From authorized Whittlesea Rank, along R67 via Fort Beaufort, join N2 via Grahamstown, Port Elizabeth and Knysna to authorized George Rank and return.
- 7.1.1.6. Whittlesea/Sada (Origin), George (Destination) ecbrcchd222(3100MO41006410046244)From authorized Whittlesea Rank, along R67, join R61 via Cradock, join N9, along N9 via Graaff Reinet and Uniondale, join N12, along N12 to authorized George Rank and return.

- 7.1.1.7. Whittlesea/Sada (Origin), Grahamstown (Destination) ecbrcchd220(3100MO31006E10046243)From authorized Whittlesea Rank, along R67 via Fort Beaufort, join N2 to authorized Grahamstown Rank and return.
- 7.1.1.8. Whittlesea/Sada (Origin), Fort Beaufort (Destination) ecbrcchd219(3100MO31005Q10046242)From authorized Whittlesea Rank, along R67 to authorized Fort Beaufort Rank and return.
- 7.1.1.9. Whittlesea/Sada (Origin), East London (Destination) ecbrcchd218(3100MO31004U10046241)From authorized Whittlesea Rank, along R67, join R345 to Cathcart, along N6, join Northeast Expressway to authorized East London Rank and return.
- 7.1.1.1 Whittlesea/Sada (Origin), Butterworth (Destination) ecbrcchd217(3100MO31002F10046240)From authorized Whittlesea Rank, along R67, join R345 to Cathcart, along R351, join R61 via Tsomo and Nqamakwe, join N2 to authorized Butterworth Rank and return.
- 7.1.1.1 Whittlesea/Sada (Origin), Lady Frere (Destination) ecbrcchd216(3100MO3100BC10046239)From authorized Whittlesea Rank, along R67, join R61 to Queenstown, along R396 to authorized Lady Frere Rank and return.
- 7.1.1.1 Whittlesea/Sada (Origin), Whittlesea/Sada (Destination) ecbrcchd215(3100MO3100MO00046238)From authorized Whittlesea Rank, along R67 to Sada and Ekuphumleni and return.
- 7.1.1.1 Whittlesea (Uncedo) (Origin), King Williams Town (Destination) ecbrccd512(3001DU31009P10138505)From authorized Whittlesea rank, along R67 join R345 towards Carthcart turn right and join N6 towards Stutterheim turn right and join R346 to authorized King William's Town rank ONLY off-loading passengers on demarcated taxi stops WITHOUT loading enroute to the destination and return the same route backwards
- 7.1.1.1 Whittlesea (Hewu) (Origin), Durban Taxi Rank (Destination) ecbrccd501(3001DS20018410201386)From Whittlesea Taxi Rank join R66 via Queenstown, join R392 via Dordrecht, Maclear, Tsolo, join N2, join R61 via Cofimvaba, Engcobo, Umtata, Tsomo, Ngqamakwe, Ndabakazi, join N2 via Butterworth, Idutywa, Tsolo, Qumbu, Mount Frere, Mount Ayliff, Kokstad, join R56 via UMzimkhulu, Harding, Port Shepstone, Umzinto, Ixopo, Amanzimtoti, Isipingo, Umlazi, via Richmond, Pietermaritzburg to Durban and return either way on the same routes.
- 7.1.1.1 Whittlesea (Hewu) (Origin), MESSINA TAXI RANK (Destination) ecbrccd502(3001DS5001CQ10201387)From Whittlesea Taxi Rank join R67 via Queenstown, join N6 via Jamestown, Aliwal North, Rouxville, Smithfield, Reddersburg, Bloemfontein, join N1 via Ventersburg, Kroonstad or join R26 via Zastron, Wepener, join R702 via Dewetsdorp, or via Branford, Theunissen, join R30 via Virginia, Welkom, Odendaalsrus, Bothaville, Orkney, Stilfontein, Klerksdorp, Ventersdorp, Rustenburg or via Potchefstroom, Sasolburg, Sebokeng, Vandebylpark, Lichtenburg, Swartruggens, or take R26 via Hobhouse, Ladybrand, Ficksburg, Fouriesburg, Bethlehem, Harrismith, Vrede, Standerton, Ermelo, take N17 via Batplas, Barberton, Bethal, Secunda, join R35 via Middelburg, Nelspruit, or join R26 via Hobhouse, Tweespruit, join R707 via Senekal, Petrustein, Helbron, Vereeniging, Meyerton, Alberton, Germiston, Boksburg, Benoni, Brakpan, Springs, Kempton Park, Tembisa, Sandton, Randburg, Krugersdorp, Roodepoort, Randfontein, Johannesburg, Soweto, Westonaria, Carletonville, Rustenburg, Marikana, Britz, Garankuwa, Mabopane, Themba, Wambath, Modimolle, Polokwane to Musina and return either way on the same route.
- 7.1.1.1 Whittlesea (Hewu) (Origin), Cape Town Taxi Rank(Cape Town) (Destination) ecbrccd503(3001DS4000WB10201388)From Whittlesea Taxi Rank via Queenstown join R61 via Tarkastad, Cradock, join N9 via Graaff-Reinet, Aberdeen, turn right and join R61 via Beaufort West, join N1 via Laingsburg, Worcester, Wellington, Paarl, Durbanville, Milnerton, Kraaifontein, Kuilsriver, Stellenbosch, or via Fort Beaufort, Grahamstown join N2 via Port Elizabeth, Humansdorp, Plettenbergbay, Knysna, Wilderness, George, Mosselbay, Riversdale, Heidelberg, Swellendam, join R318 via Montagu, Robertson, Ashton, Villersdorp, Caledon, join N2 via Cansbaai, Hermanus, Grabouw, Somerset West, Strand, Ceres, Wellington, Boland Areas, Khayelitsha, Nyanga, Phillipi, Langa or join R397 via Molteno, Burgersdorp, Bethuli, join N1 via Richmond, Middleburg join N10 via Hannover, join N1 via Richmond, De Aar, Beaufort West to Cape Town and return either way on the same route.
- 7.1.1.1 Whittlesea (Uncedo) (Origin), Queenstown Taxi Rank (Destination) ecbrccd511(30012K3100MO00138503)From authorized Whittlesea rank joining R61 to authorized Queenstown rank off-loading and loading passengers on designated taxi stops enroute to the destination and return the same route backwards WITHOUT Loading enroute.

1) AOECCHLB1665 5	2 2) TAMSANQA EDWARD MEMA 5512126037083	3) P.O.BOX 7, WHITTLESEA, EASTERN CAPE, 5360 WHITTLESEA UNCEDO SERVICE TAXI ASSOCIATION
4) not available	New OL	5) 1 x 15 (Seating)
6)		Gazette Number: QTN202001 (20 Feb 2020)
7.1.) Proposed List 7.1.1.) Minibus taxi		
		(Destination) - ecbrccd511(30012K3100MO00138503)From Queenstown rank off-loading and loading passengers on designate

ມgເ 13 taxi stops enroute to the destination and return the same route backwards WITHOUT Loading enroute.

7.1.1.2. Whittlesea (Hewu) (Origin), Cape Town Taxi Rank(Cape Town) (Destination) -

ecbrccd503(3001DS4000WB10201388)From Whittlesea Taxi Rank via Queenstown join R61 via Tarkastad, Cradock, join N9 via Graaff-Reinet, Aberdeen, turn right and join R61 via Beaufort West, join N1 via Laingsburg, Worcester, Wellington, Paarl, Durbanville, Milnerton, Kraaifontein, Kuilsriver, Stellenbosch, or via Fort Beaufort, Grahamstown join N2 via Port Elizabeth, Humansdorp, Plettenbergbay, Knysna, Wilderness, George, Mosselbay, Riversdale, Heidelberg, Swellendam, join R318 via Montagu, Robertson, Ashton, Villersdorp, Caledon, join N2 via Cansbaai, Hermanus, Grabouw, Somerset West, Strand, Ceres, Wellington, Boland Areas, Khayelitsha, Nyanga, Phillipi, Langa or join R397 via Molteno, Burgersdorp, Bethuli, join N1 via Richmond, Middleburg join N10 via Hannover, join N1 via Richmond, De Aar, Beaufort West to Cape Town and return either way on the same route.

- 7.1.1.3. Whittlesea (Hewu) (Origin), MESSINA TAXI RANK (Destination) ecbrccd502(3001DS5001CQ10201387)From Whittlesea Taxi Rank join R67 via Queenstown, join N6 via Jamestown, Aliwal North, Rouxville, Smithfield, Reddersburg, Bloemfontein, join N1 via Ventersburg, Kroonstad or join R26 via Zastron, Wepener, join R702 via Dewetsdorp, or via Branford, Theunissen, join R30 via Virginia, Welkom, Odendaalsrus, Bothaville, Orkney, Stilfontein, Klerksdorp, Ventersdorp, Rustenburg or via Potchefstroom, Sasolburg, Sebokeng, Vandebylpark, Lichtenburg, Swartruggens, or take R26 via Hobhouse, Ladybrand, Ficksburg, Fouriesburg, Bethlehem, Harrismith, Vrede, Standerton, Ermelo, take N17 via Batplas, Barberton, Bethal, Secunda, join R35 via Middelburg, Nelspruit, or join R26 via Hobhouse, Tweespruit, join R707 via Senekal, Petrustein, Helbron, Vereeniging, Meyerton, Alberton, Germiston, Boksburg, Benoni, Brakpan, Springs, Kempton Park, Tembisa, Sandton, Randburg, Krugersdorp, Roodepoort, Randfontein, Johannesburg, Soweto, Westonaria, Carletonville, Rustenburg, Marikana, Britz, Garankuwa, Mabopane, Themba, Wambath, Modimolle, Polokwane to Musina and return either way on the same route.
- 7.1.1.4. Whittlesea (Hewu) (Origin), Durban Taxi Rank (Destination) ecbrccd501(3001DS20018410201386)From Whittlesea Taxi Rank join R66 via Queenstown, join R392 via Dordrecht, Maclear, Tsolo, join N2, join R61 via Cofimvaba, Engcobo, Umtata, Tsomo, Ngqamakwe, Ndabakazi, join N2 via Butterworth, Idutywa, Tsolo, Qumbu, Mount Frere, Mount Ayliff, Kokstad, join R56 via UMzimkhulu, Harding, Port Shepstone, Umzinto, Ixopo, Amanzimtoti, Isipingo, Umlazi, via Richmond, Pietermaritzburg to Durban and return either way on the same routes.
- 7.1.1.5. Whittlesea (Uncedo) (Origin), King Williams Town (Destination) ecbrccd512(3001DU31009P10138505)From authorized Whittlesea rank, along R67 join R345 towards Carthcart turn right and join N6 towards Stutterheim turn right and join R346 to authorized King William's Town rank ONLY off-loading passengers on demarcated taxi stops WITHOUT loading enroute to the destination and return the same route backwards
- 7.1.1.6. Whittlesea/Sada (Origin), PARK CITY MAIN TAXI RANK (Johannesburg) (Destination) ecbrcch510(3100MO1000Z710138491)From authorized whittlesea rank along R67 join R61 towards Queenstown and join N6 towards James town, Alwal North, Rouxville,Smithfield, Reddersburg, bypass Bloemfontein join N1 towards Kroonstad to authorized rank in Johannesburg ONL off-loading WITHOUT loadind enroute and return the same rooute backwards
- 7.1.1.7. Whittlesea/Sada (Origin), George (Destination) ecbrcchd222(3100MO41006410046244)From authorized Whittlesea Rank, along R67, join R61 via Cradock, join N9, along N9 via Graaff Reinet and Uniondale, join N12, along N12 to authorized George Rank and return.
- 7.1.1.8. Whittlesea/Sada (Origin), Umtata (Destination) ecbrcchd225(3100MO3100LI10046248)From authorized Whittlesea Rank, along R67, join R345 to Cathcart, along R351, join R61 via Engcobo to authorized Umtata Rank and return.
- 7.1.1.9. Whittlesea/Sada (Origin), Umtata (Destination) ecbrcchd224(3100MO3100LI10046247)From authorized Whittlesea Rank, along R67, join R345 to Cathcart, join R351, along R61, join Tsomo Raod via Nqamakwe to Ndabakazi junction, join N2, join Tsomo Raod via Nqamakwe to Ndabakazi junction, join N2 via Butterworth to authorized Umtata Rank and return.
- 7.1.1.1 Whittlesea/Sada (Origin), Cape Town CBD (City of Cape Town) (Destination) ecbrcchd223(3100MO4209SS10046246)From authorized Whittlesea Rank, along R67, join R61 via Cradock, join N9, along N9 via Graaff Reinet and Uniondale, join N12 towards George, join N2 towards Mosselbay, Somerset West to authorized Cape Town Rank ONLY off-loading on demarcated taxi stops WITHOUT loading and return the same route backwards.
- 7.1.1.1 Whittlesea/Sada (Origin), George (Destination) ecbrcchd221(3100MO41006410046245)From authorized Whittlesea Rank, along R67 via Fort Beaufort, join N2 via Grahamstown, Port Elizabeth and Knysna to authorized George Rank and return.
- 7.1.1.1 Whittlesea/Sada (Origin), Grahamstown (Destination) ecbrcchd220(3100MO31006E10046243)From authorized Whittlesea Rank, along R67 via Fort Beaufort, join N2 to authorized Grahamstown Rank and return.
- 7.1.1.1 Whittlesea/Sada (Origin), Fort Beaufort (Destination) ecbrcchd219(3100MO31005Q10046242)From authorized Whittlesea Rank, along R67 to authorized Fort Beaufort Rank and return.

- 7.1.1.1 Whittlesea/Sada (Origin), East London (Destination) ecbrcchd218(3100MO31004U10046241)From authorized Whittlesea Rank, along R67, join R345 to Cathcart, along N6, join Northeast Expressway to authorized East London Rank and return.
- 7.1.1.1 Whittlesea/Sada (Origin), Butterworth (Destination) ecbrcchd217(3100MO31002F10046240)From authorized Whittlesea Rank, along R67, join R345 to Cathcart, along R351, join R61 via Tsomo and Nqamakwe, join N2 to authorized Butterworth Rank and return.
- 7.1.1.1 Whittlesea/Sada (Origin), Lady Frere (Destination) ecbrcchd216(3100MO3100BC10046239)From authorized Whittlesea Rank, along R67, join R61 to Queenstown, along R396 to authorized Lady Frere Rank and return.
- 7.1.1.1 Whittlesea/Sada (Origin), Whittlesea/Sada (Destination) ecbrcchd215(3100MO3100MO00046238)From authorized Whittlesea Rank, along R67 to Sada and Ekuphumleni and return.

1) AOECCHLB16656 2) PHETHUKILE PATRICK JIM		3) P.O. BOX 85, WHITTLESEA, WHITTLESEA, 5360	
4	5804085237089	HEWU TAXI ASSOCIATION	
<ol><li>not available</li></ol>	New OL	5) 1 x 15 (Seating)	
6)		Gazette Number: QTN202001 (20 Feb 2020)	

- 7.1.) Proposed List of Routes
- 7.1.1.) Minibus taxi-type service
- 7.1.1.1. Whittlesea/Sada (Origin), Cape Town CBD (City of Cape Town) (Destination) ecbrcchd019(3100MO4209SS10045997)From authorized Whittlesea Rank, along R67, join R61, along R61 via Cradock, join N9 to Aberdeen, along R61 to Beaufort West, along N1 via Laingsburg and Paarl to authorized Cape Town Rank and return.
- 7.1.1.2. Whittlesea/Sada (Origin), Cape Town CBD (City of Cape Town) (Destination) ecbrcchd018(3100MO4209SS10045996)From authorized Whittlesea Rank, along R67 via Fort Beaufort, join N2 via Grahamstown, Port Elizabeth, Mosselbay and Somerset West to authorized Cape Town Rank and return.
- 7.1.1.3. Whittlesea/Sada (Origin), Mosselbay (Destination) ecbrcchd017(3100MO4100EE10045995)From authorized Whittlesea Rank, along R67 via Fort Beaufort, join N2 via Grahamstown, Port Elizabeth and George to authorized Mosselbay Rank and return.
- 7.1.1.4. Whittlesea/Sada (Origin), Port Elizabeth (Destination) ecbrcchd016(3100MO3100NP10045994)From authorized Whittlesea Rank, along R67 via Fort Beaufort, join N2 via Grahamstown to authorized Port Elizabeth Rank and return.
- 7.1.1.5. Whittlesea/Sada (Origin), Johannesburg Other (Johannesburg South) (Destination) ecbrcchd015(3100MO12059J10045993)From authorized Whittlesea Rank, along R67, join R61 to Queenstown, along N6 via Aliwal North and Smithfield, join the N1 and bypass Bloemfontein, along N1 via Kroonstad and the Kroonval Toll Gate to authorized Johannesburg Rank and return.
- 7.1.1.6. Whittlesea/Sada (Origin), King Williams Town (Destination) ecbrcchd014(3100MO31009P10045992)From authorized Whittlesea Rank, along R67 to Fort Beaufort, along R63 via Alice to authorized King Williams Town Rank and return.
- 7.1.1.7. Whittlesea/Sada (Origin), King Williams Town (Destination) ecbrcchd013(3100MO31009P10045991)From authorized Whittlesea Rank, along R67, join R345 to Cathcart, along N6 to Stutterheim, along R346 to authorized King Williams Town Rank and return.
- 7.1.1.8. Whittlesea/Sada (Origin), Queenstown (Destination) ecbrcchd012(3100MO3100HT00045990)From authorized Whittlesea Rank, along R67, join R61 to authorized Queenstown Rank and return.
- 7.1.1.9. Whittlesea/Sada (Origin), Whittlesea/Sada (Destination) ecbrcchd011(3100MO3100MO00045989)From authorized Whittlesea Rank, along R67 to Lambo, McBride, Mkula, Kamastone, Didimana, Gonshini, Sada, Dyamala, Engojimi, Enbekweni, Qxton, Yonda, Zweledinga, Hakney, Muswa, Echibini and Eardley and return.
- 7.1.1.1 Whittlesea (Hewu) (Origin), Cape Town Taxi Rank(Cape Town) (Destination) ecbrcchd0012(3001DS4000WB10190052)From Whittlesea to Cape Town along R67 via Queenstown, Sterkstroom, Molteno, Burgesdorp, Venterstad, Colesburg, Middleburg Cape, or along R61 via Tarkastad, Cradock, Graaf-Reinet, Aberdeen, Willowmore, George, Oudtshoorn, Uniondale, Mosselbay, Riversdale, Stellenbosch, Strand or Beaufort West, Wocerster, Robertson, Paarl, Belville, Khayelitsha, Phillipi, Nyanga, Langa to Cape Town and return either way on the same routes
- 7.1.1.1 Whittlesea (Hewu) (Origin), Rustenburg Taxi Rank(Rustenburg) (Destination) ecbrcchd0011(3001DS6000YJ10190050)From Whittlesea taxi rank to Rustenburg taking R67 towards Queenstown, via Queenstion along N6 towards Jamestown, via Jamestown, Alwal North, Rouxville, along R28 towards Wepenaar, via

Wepenaar, Houbhouse, Ladybrandt, Ficksburg, Clocolan, Bethelehem, Waden, Frede, Standerton, Bethalie, Emerlo, Caroline, Nelspruit, Middleberg, Secunda, Witbank, Polokwana or along N6 via Smithfield, Reddersburg, Bloemfontein, join N1 towards Kroonstad via Brandford, Theunesson, Virginia, Welkom, Bothaville, Oddendaalsrust, Klerksdorp, Johannesburg, Pretoria, Orkney, Ventersdorp, Debby to Rustenburg and return either way on the same routes

- 7.1.1.1 Whittlesea (Hewu) (Origin), MESSINA TAXI RANK (Destination) ecbrcchd0022(3001DS5001CQ10201391)From Whittlesea Taxi Rank join R67 via Queenstown, join N6 via Jamestown, Aliwal North, Rouxville, Smithfield, Reddersburg, Bloemfontein, join N1 via Ventersburg, Kroonstad, or join R26 via Zastron, Wepener, join R702 via Dewetsdorp, or via Bramfort, Theunissen, join R30 via Virginia, Welkom, Odendaalsrus, Bothaville, Orkney, Stifontein, Klerksdorp, Ventersdorp, Rustenburg, or via Potchefstroom, Sasolburg, Sebokeng, Vanderbylpark, Lichtenburg, Swartruggens, or take R26 via Hobhouse, Ladybrand, Fickburg, Foriesburg, Bethlehem, Harrismith, Vrede, Standerton, Ermelo, take N17 via Batplas, Barberton, Bethal, Secunda, join R35 via Middelburg, Nelspruit, or join R26 via Hobhouse, Tweespruit, join R707 via Senekal, Petrustein, Helbron, Vereenging, Meyerton, Alberton, Germiston, Boksburg, Benoni, Brakpan, Springs, Kempton Park, Tembias, Sandton, Randburg, Krugersdorp, Roodepoort, Randfontein, Johannesburg, Soweto, Westonaria, Carletonville, Rustenburg, Marikana, Britz, Garankuwa, Mabopane, Themba, Wambath, Modimolle, Polokwane, to Musina and return either way on the same route.
- 7.1.1.1 Whittlesea (Hewu) (Origin), Cape Town Taxi Rank(Cape Town) (Destination) -
- ecbrcchd0023(3001DS4000WB10201392)From Whittlesea Taxi Rank via Queenstown join R61 via Tarkastad, Cradock, join N9 via Graaff-Reinet, Aberdeen, turn right and join R61 via Beaufort West, join N1 via Laingsburg, Worcester, Wellington, Paarl, Durbanville, Milnerton, Kraaifontein, Kuilsriver, Stellenbosch, or via Fort Beaufort, Grahamstown, join N2 via Port Elizabeth, Humansdorp, Plettenbergbay, Knysna, Wilderness, George, Mosselbay, Riversdale, Heidelberg, Swellendam, join R318 via Montagu, Robertson, Ashton, Villersdorp, Caledon, join N2 via Cansbaai, Hermanus, Grabouw, Somerset West, Strand, Ceres, Wellington, Boland Areas, Khayelitsha, Nyanga, Phillipi, Langa, or join R397 via Molteno, Burgersdorp, Bethuli, join N1 via Richmond, Middleburg, join N10 via Hannover, join N1 via Richmond, De Aar, Beaufort West to Cape Town and return either way on the same route.
- 7.1.1.1 Whittlesea (Hewu) (Origin), Durban Taxi Rank (Destination) ecbrcchd0021(3001DS20018410201389)From Whittlesea Taxi Rank join R66 via Queenstown, join R392 via Dordrecht, Maclear, Tsolo, join R61 via Cofimvaba, Engcobo, Umtata, Tsomo, Ngqamakwe, Ndabakazi, join N2 via Butterworth, Idutywa, Tsolo, Qumbu, Mount Frere, Mount Ayliff, Kokstad, join R56 via Umzimkhulu, Harding, Port Shepstone, Umzinto, Ixopo, Amanzimtoti, Isipingo, Umlazi, via Richmnond, Pietermaritzburg to Durban and return either way on the same route.
- 1) AOECCHLB16657 2) LIVE MATEBESE 9801025729080
   3) CACADU EXT., LADY FRERE, 5410

   2
   3) not available
   New OL

   6)
   5) 1 x 6 (Seating)

   Gazette Number:
   QTN202001 (20 Feb 2020)

7.1.) Proposed List of Routes

7.1.1.) Charter service

7.1.1.1. Lady Frere (Origin), Lady Frere (Destination) - ecbrcchdchar002(3100BC3100BC00132877)The conveyence of persons and their personal effects on pre-arranged trips from Lady Frere to points within RSA and return back

1) AOECCHLB16672 2) K.P Nompume 6304155903081	<ol> <li>2284 UNIFOUND, QUEENSTOWN, QUEENSTOWN,</li></ol>
8	5320 QUEENSTOWN UNCEDO TAXI ASSOCIATION
<ul><li>4) not available New OL</li><li>6)</li></ul>	5) 1 x 15 (Seating) Gazette Number: QTN202001 (20 Feb 2020)

7.1.) Proposed List of Routes

7.1.1.) Minibus taxi-type service

- 7.1.1.1. Queenstown (Origin), Mosselbay (Destination) ecbrcchd127(3100HT4100EE10046139)From authorized Queenstown Rank, along N6 to R61, along R61 to R67, along R67 via Whittlesea, join N2 via Grahamstown, Port Elizabeth and George to authorized Mosselbay Rank and return.
- 7.1.1.2. Queenstown (Origin), George (Destination) ecbrcchd126(3100HT41006410046137)From authorized Queenstown Rank, along N6, along R61 via Cradock, join N9, along N9 via Graaff Reinet and Uniondale, join N12, along N12 to authorized George Rank and return.
- 7.1.1.3. Queenstown (Origin), George (Destination) ecbrcchd125(3100HT41006410046136)From authorized Queenstown Rank, along N6 to R61, along R61 to R67, along R67 via Whittlesea, join N2 via Grahamstown, Port Elizabeth and Knysna to authorized George Rank and return.
- 7.1.1.4. Queenstown (Origin), Port Elizabeth (Destination) ecbrcchd124(3100HT3100NP10046135)From authorized Queenstown Rank, along N6 to R61, along R61 to R67, along R67 via Whittlesea, join N2 via Grahamstown to

authorized Port Elizabeth Rank and return.

- 7.1.1.5. Queenstown (Origin), Burgersdorp (Destination) ecbrcchd123(3100HT31002C10046134)From authorized Queenstown Rank, along N6, join R56 to Molteno, along R397 to authorized Burgersdorp Rank and return.
- 7.1.1.6. Queenstown (Origin), Steynsburg (Destination) ecbrcchd122(3100HT3100K310046133)From authorized Queenstown Rank, along N6, join R56 via Molteno to authorized Steynsburg Rank and return.
- 7.1.1.7. Queenstown (Origin), Sterkstroom (Destination) ecbrcchd121(3100HT3100K210046132)From authorized Queenstown Rank, along N6, join R56 to authorized Sterkstroom Rank and return.
- 7.1.1.8. Queenstown (Origin), Dordrecht (Destination) ecbrcchd120(3100HT31004H10046131)From authorized Queenstown Rank, along R392 to authorized Dordrecht Rank and return.
- 7.1.1.9. Queenstown (Origin), Lady Frere (Destination) ecbrcchd119(3100HT3100BC10046130)From authorized Queenstown Rank, along N6, join R396 to authorized Lady Frere Rank and return.
- 7.1.1.1 Queenstown (Origin), East London (Destination) ecbrcchd118(3100HT31004U10046129)From authorized Queenstown Rank, along N6 via Stutterheim, join Northeast Expressway, along Fitzpatrick Road to authorized East London Rank and return.
- 7.1.1.1 Queenstown (Origin), Mdantsane (East London) (Destination) ecbrcchd117(3100HT3204IW10046128)From authorized Queenstown Rank, along N6 to Stutterheim, join R346 to King Williams Town, along N2 to authorized Mdantsane Rank and return.
- 7.1.1.1 Queenstown (Origin), King Williams Town (Destination) ecbrcchd116(3100HT31009P10046127)From authorized Queenstown Rank, along N6 to Stutterheim, join R346 to authorized King Williams Town Rank and return.
- 7.1.1.1 Queenstown (Origin), Cradock (Destination) ecbrcchd115(3100HT31003H10046126)From authorized Queenstown Rank, along R61 via Tarkastad to Cradock and return.
- 7.1.1.1 Queenstown (Origin), Tarkastad (Destination) ecbrcchd114(3100HT3100KJ10046125)From authorized Queenstown Rank, along R61 to Tarkastad and return.
- 7.1.1.1 Queenstown (Origin), Butterworth (Destination) ecbrcchd113(3100HT31002F10046124)From authorized Queenstown Rank, along N6, along R61, join Tsomo Raod via Nqamakwe to Ndabakazi junction, join N2 to authorized Butterworth Rank and return.
- 7.1.1.1 Queenstown (Origin), Cofimvaba (Destination) ecbrcchd112(3100HT31003910046123)From authorized Queenstown Rank, along N6, join R61 to Cofimvaba Rank and return.
- 7.1.1.1 Queenstown (Origin), Whittlesea/Sada (Destination) ecbrcchd111(3100HT3100MO00046122)From authorized Queenstown Rank, along N6, join R67 to authorized Whittlesea Rank and return.
- 7.1.1.1 Queenstown (Origin), Thornhill (Tsolwana Rural) (Destination) ecbrcchd110(3100HT3200IJ10046121)From authorized Queenstown Rank, along R61 to Thornhill Rank and return.
- 7.1.1.1 Queenstown (Origin), Ilinge (Queenstown) (Destination) ecbrcchd109(3100HT320AGM00046120)From authorized Queenstown rank, along N6 to Lessyton, Ezibeleni and Ilinge and return.
- 7.1.1.2 Queenstown (Origin), Queenstown (Destination) ecbrcchd108(3100HT3100HT00046119)From authorized Queenstown Rank, along Victoria Road to Mlungisi and return.
- 7.1.1.2 Queenstown (Origin), Sterkspruit (Destination) ecbrcchd132(3100HT3100K110046144)From authorized Queenstown Rank, along N6 via Jamestown to Aliwal North, along R58, along R392 via Herschel to authorized Sterkspruit Rank and return.
- 7.1.1.2 Queenstown (Origin), Welkom (Destination) ecbrcchd133(3100HT7100MF10046145)From authorized Queenstown Rank, along N6 via Aliwal North to Bloemfontein, along R30 via Theunissen to authorized Welkom Rank and return.
- 7.1.1.2 Queenstown (Origin), Johannesburg Other (Johannesburg South) (Destination) ecbrcchd134(3100HT12059J10046147)From authorized Queenstown Rank, along N6 via Aliwal North and Smithfield, join the N1 and bypass Bloemfontein, along N1 via Kroonstad and the Kroonval Toll Gate to authorized Johannesburg Rank and return.
- 7.1.1.2 Queenstown (Origin), Johannesburg Other (Johannesburg South) (Destination) ecbrcchd135(3100HT12059J10046148)From authorized Queenstown Rank, along N6 via Aliwal North to Bloemfontein, along R30 via Theunissen and Orkney to Klerksdorp, along N12 via Potchefstroom to authorized Johannesburg Rank and return.

- 7.1.1.2 Queenstown (Origin), Durban CBD (Durban Metro) (Destination) ecbrcchd138(3100HT2206LS10046151)From authorized Queenstown Rank, along N6, along R61 via Cofimvaba to Umtata, along N2 via Qumbu and Mount Frere, bypassing Kokstad, along R56 via Umzimkulu and Pietermaritzburg, along N3 to authorized Durban Rank and return.
- 7.1.1.2 Queenstown (Origin), Umtata (Destination) ecbrcchd136(3100HT3100LI10046149)From authorized Queenstown Rank, along N6, along R61, join Tsomo Raod via Nqamakwe to Ndabakazi junction, join N2, join Tsomo Raod via Nqamakwe to Ndabakazi junction, join N2 via Butterworth to authorized Umtata Rank and return.
- 7.1.1.2 Queenstown (Origin), Umtata (Destination) ecbrcchd137(3100HT3100LI10046150)From authorized Queenstown Rank, along N6, along R61 via Cofimvaba and Engcobo to authorized Umtata Rank and return.
- 7.1.1.2 Queenstown (Origin), Mosselbay (Destination) ecbrcchd128(3100HT4100EE10046140)From authorized Queenstown Rank, along N6, along R61 via Cradock, join N9, along N9 via Graaff Reinet and Uniondale, join N12, along N12 to George, along N2 to authorized Mosselbay Rank and return.
- 7.1.1.2 Queenstown (Origin), Cape Town CBD (City of Cape Town) (Destination) ecbrcchd129(3100HT4209SS10046141)From authorized Queenstown Rank, along N6, join R61, join R67 via Whittlesea, join N2 via Grahamstown and Somerset West to authorized Cape Town Rank and return.
- 7.1.1.3 Queenstown (Origin), Cape Town CBD (City of Cape Town) (Destination) ecbrcchd130(3100HT4209SS10046142)From authorized Queenstown Rank, along N6, join R61 via Cradock, join N9 via Graaff-Reinet and Uniondale, join N12 to Geoge, along N2 via Mossel Bay and Somerset West to authorized Cape Town Rank and return.
- 7.1.1.3 Queenstown (Origin), Cape Town CBD (City of Cape Town) (Destination) ecbrcchd131(3100HT4209SS10046143)From authorized Queenstown Rank, along N6, join R61 via Cradock, join N9 to Aberdeen, along R61 to Beaufort West, along N1 via Laingsburg and Paarl to authorized Cape Town Rank and return.
- 7.1.1.3 Queenstown Taxi Rank (Origin), Bloemfontein (Destination) ecbrcchd1395(30012K71001G10219231)From Queenstown taxi rank along N6 via Jamestown, Aliwal Noth Rouxville ,Smithfield ,Reddersburg to Bloemfontein Bastioin Square taxi rank drop and pickup and return on the same route
- 7.1.1.3 Queenstown Taxi Rank (Origin), Witbank (Destination) ecbrcchd1396(30012K8100MX10219233)From Queenstown taxi rank,along N6 via Jamestown,Aliwal North,Rouxvile,join Smithfield,Reddersburg,Bloemfontein,drop and pickup at Baston Square taxi or join N8 via Kimberly,join N1 via Ventersburg,Kroonstad,or join R26 via Zastron,Wepener,join N1 via Ventersburg,Kroonstad,or join R26 via Zastron,Wepener,join R30 via Virginia,Welkom,Odendaalsrus,Bothaville,Orkney,Stillfontein,Klerksdorp,Ventersdorp,Rustenburg,or via Potchefstroom,Sasolburg,Sebokeng,Vanderbylpark,Litchenburg,Swartruggen,or take R26 via Hobhouse,LadyBrand,Ficksburg,Bethlehem,Harrismith,Vrede,Standerton,Ermelo,take N17,via Batplas,Barberton,Bethal,Secunda drop and pickup at Secunda taxi rank,join R35 via Middleburg,Nelsprui,or join R26 via,Hobhouse,Tweespruit, join R705 via Senekal,Petrustein,Helbron,Vereeniging,Meyerton,Alberton,Germiston,Boksburg,Grop and pickup, at Park Station,Soweto,Bekkersdaal,Carltonvile,Rustenburg,Marikana, Brits,Garankuwa,Mabopane,Temba,Warmbath,Modimolle, Polokwane,Musina,or join N4 via Komatipoort to Witbank Ulda Road taxi rank drop and pickup and return on the same route
- 7.1.1.3 Queenstown Taxi Rank (Origin), Cala (Destination) ecbrcchd1390(30012K31002G10219225)From authorised Queenstown taxi rank along N6 join R396 via Lady Frere to Cala taxi rank Mtata road drop and pickup and return on the same route
- 7.1.1.3 Queenstown Taxi Rank (Origin), Cape Town Taxi Rank(Cape Town) (Destination) ecbrcchd1391(30012K4000WB10219226)From authorised Queenstown taxi rank join R61 via Tarkastad,Cradock,join N9 via Graaf-Reinet,Aberdeen,turn right and join R61 via Beaufort West,join N1 via Laingsburg,Worcester, Wellington,Paarl,Durbanville,Milnerton,Kraaifontein,Kuilsriver,Stellenbosch,or via Fort Beaufort,Grahamstown,on N2,via Port Elizaneth,Humansdorp,Plettenbergbay,Swellendam,join,R318 via Montagu,Robertson,Aston, Villiersdorp,Caledon,join N2 via Cansbaai, Hermanus, Grabouw,Somerset West,Strand,Ceres,Wellington,Bolalnd areas, Khayelitsha taxi rank drop and pickup,Nyanga taxi rank drop Phillip taxi rank drop,Langa taxi rank drop or join R367 via Molteno,Burgersdorp,Bethuli,join N1 via Richmond,Middleburg join N10 via Hannover,De Aar,Beaufort West to Cape Town Down Station drop and pickup and return on the same route or from ?Queenstown taxi rand alongN6 via Stutterhem join R346 to King Williamstown, along N2 via Port Elizabeth,Mosselbay and Mosselbay and Somerset West to Cape Town Down Station taxi rank drop and pickup and return on the same route
- 7.1.1.3 Queenstown Taxi Rank (Origin), Durban Taxi Rank (Destination) ecbrcchd1392(30012K20018410219227)From Queenstown taxi rank along N6 join R396 via Lsdy Frere,Cala, join R56 via Elliot,Ugie, Maclear, Mt.Fletcher Matatiele, Cederville,Kokstad,join R56 via UMzimkhulu,Harding,Port Shepstone,Richmond and Durban,Brook street taxi rank drop and pickup and return on the same route
- 7.1.1.3 Queenstown Taxi Rank (Origin), Upington Taxi Rank (Destination) ecbrcchd1393(30012K9001BT10219229)From

Queenstown taxi rank along N6 join R56 via Sterkstroom, Molteno, Steynsburg, middleburg, Colesburg, turn to Hannover, De-Aar, Brixtown, Prieska, Grobelaar Shoop to Uppington taxi rank or along N6 join R61 via Tarkastad, Cradock Middleburg, Colesburg to Uppington taxi rank and return on the same route

7.1.1.3 Queenstown Taxi Rank (Origin), Umtata Main Rank (Destination) - ecbrcchd1394(30012K30014B10219230)From Queenstown taxi rank along N6 join R61 via Cofimvaba, join Tsomo Road, via Ngqamakwe to Ndabakazi junction join N2 via Butterworth, Idutywa to Umtata taxi rank and back on the same route

1) AOECCHLB16673 2) LUNGISA LIWANI 8007225638086	3) 408 ZONE1, EZIBELENI, QUEENSTOWN, 5320	
0	QUEENSTOWN UNCEDO TAXI ASSOCIATION	
<ul><li>4) not available New OL</li><li>6)</li></ul>	5) 1 x 15 (Seating) Gazette Number: QTN202001 (20 Feb 2020)	

7.1.) Proposed List of Routes

7.1.1.) Minibus taxi-type service

- 7.1.1.1. Queenstown Taxi Rank (Origin), Durban Taxi Rank (Destination) ecbrcchd1392(30012K20018410219227)From Queenstown taxi rank along N6 join R396 via Lsdy Frere,Cala, join R56 via Elliot,Ugie, Maclear, Mt.Fletcher Matatiele, Cederville,Kokstad,join R56 via UMzimkhulu,Harding,Port Shepstone,Richmond and Durban,Brook street taxi rank drop and pickup and return on the same route
- 7.1.1.2. Queenstown Taxi Rank (Origin), Upington Taxi Rank (Destination) ecbrcchd1393(30012K9001BT10219229)From Queenstown taxi rank along N6 join R56 via Sterkstroom, Molteno,Steynsburg, middleburg, Colesburg,turn to Hannover, De-Aar, Brixtown, Prieska,Grobelaar Shoop to Uppington taxi rank or along N6 join R61 via Tarkastad,Cradock Middleburg,Colesburg to Uppington taxi rank and return on the same route
- 7.1.1.3. Queenstown Taxi Rank (Origin), Umtata Main Rank (Destination) ecbrcchd1394(30012K30014B10219230)From Queenstown taxi rank along N6 join R61 via Cofimvaba, join Tsomo Road, via Ngqamakwe to Ndabakazi junction join N2 via Butterworth, Idutywa to Umtata taxi rank and back on the same route
- 7.1.1.4. Queenstown Taxi Rank (Origin), Bloemfontein (Destination) ecbrcchd1395(30012K71001G10219231)From Queenstown taxi rank along N6 via Jamestown, Aliwal Noth Rouxville ,Smithfield ,Reddersburg to Bloemfontein Bastioin Square taxi rank drop and pickup and return on the same route
- 7.1.1.5. Queenstown Taxi Rank (Origin), Witbank (Destination) ecbrcchd1396(30012K8100MX10219233)From Queenstown taxi rank,along N6 via Jamestown,Aliwal North,Rouxvile,join Smithfield,Reddersburg,Bloemfontein,drop and pickup at Baston Square taxi or join N8 via Kimberly,join N1 via Ventersburg,Kroonstad,or join R26 via Zastron,Wepener,join N1 via Ventersburg,Kroonstad,or join R26 via Zastron,Wepener,join R702 via Dewersdorp,or via Brandford, Theunissen,join R30 via Virginia,Welkom,Odendaalsrus,Bothaville,Orkney,Stillfontein,Klerksdorp,Ventersdorp,Rustenburg,or via Potchefstroom,Sasolburg,Sebokeng,Vanderbylpark,Litchenburg,Swartruggen,or take R26 via Hobhouse,LadyBrand,Ficksburg,Bethlehem,Harrismith,Vrede,Standerton,Ermelo,take N17,via Batplas,Barberton,Bethal,Secunda drop and pickup at Secunda taxi rank,join R35 via Middleburg,Nelsprui,or join R26 via,Hobhouse,Tweespruit, join R705 via Senekal,Petrustein,Helbron,Vereeniging,Meyerton,Alberton,Germiston,Boksburg,Benoni, Brakpan,Springs,Kempton Park,Tembisa,Sandton,Randburg,Krugersdorp,Roodepoort,Randfontein,Johannesburg,drop and pickup,at Park Station,Soweto,Bekkersdaal,Carltonvile,Rustenburg,Marikana, Brits,Garankuwa,Mabopane,Temba,Warmbath,Modimolle, Polokwane,Musina,or join N4 via Komatipoort to Witbank Ulda Road taxi rank drop and pickup and return on the same route
- 7.1.1.6. Queenstown Taxi Rank (Origin), Cala (Destination) ecbrcchd1390(30012K31002G10219225)From authorised Queenstown taxi rank along N6 join R396 via Lady Frere to Cala taxi rank Mtata road drop and pickup and return on the same route
- 7.1.1.7. Queenstown Taxi Rank (Origin), Cape Town Taxi Rank(Cape Town) (Destination) ecbrcchd1391(30012K4000WB10219226)From authorised Queenstown taxi rank join R61 via Tarkastad,Cradock,join N9 via Graaf-Reinet,Aberdeen,turn right and join R61 via Beaufort West,join N1 via Laingsburg,Worcester, Wellington,Paarl,Durbanville,Milnerton,Kraaifontein,Kuilsriver,Stellenbosch,or via Fort Beaufort,Grahamstown,on N2,via Port Elizaneth,Humansdorp,Plettenbergbay,Swellendam,join Wilderness,Geoge,Mosselbay,riverdale,Heidelberg,Swellendam,join,R318 via Montagu,Robertson,Aston, Villiersdorp,Caledon,join N2 via Cansbaai, Hermanus, Grabouw,Somerset West,Strand,Ceres,Wellington,Bolalnd areas, Khayelitsha taxi rank drop and pickup,Nyanga taxi rank drop Phillip taxi rank drop,Langa taxi rank drop or join R367 via Molteno,Burgersdorp,Bethuli,join N1 via Richmond,Middleburg join N10 via Hannover,De Aar,Beaufort West to Cape Town Down Station drop and pickup and return on the same route or from ?Queenstown taxi rand alongN6 via Stutterhem join R346 to King Williamstown, along N2 via Port Elizabeth,Mosselbay and Mosselbay and Somerset West to Cape Town Down Station taxi rank drop and pickup and return on the same route
- 7.1.1.8. Queenstown (Origin), Cape Town CBD (City of Cape Town) (Destination) ecbrcchd131(3100HT4209SS10046143)From authorized Queenstown Rank, along N6, join R61 via Cradock, join N9 to Aberdeen, along R61 to Beaufort West, along

N1 via Laingsburg and Paarl to authorized Cape Town Rank and return.

- 7.1.1.9. Queenstown (Origin), Sterkspruit (Destination) ecbrcchd132(3100HT3100K110046144)From authorized Queenstown Rank, along N6 via Jamestown to Aliwal North, along R58, along R392 via Herschel to authorized Sterkspruit Rank and return.
- 7.1.1.1 Queenstown (Origin), Cape Town CBD (City of Cape Town) (Destination) ecbrcchd129(3100HT4209SS10046141)From authorized Queenstown Rank, along N6, join R61, join R67 via Whittlesea, join N2 via Grahamstown and Somerset West to authorized Cape Town Rank and return.
- 7.1.1.1 Queenstown (Origin), Cape Town CBD (City of Cape Town) (Destination) ecbrcchd130(3100HT4209SS10046142)From authorized Queenstown Rank, along N6, join R61 via Cradock, join N9 via Graaff-Reinet and Uniondale, join N12 to Geoge, along N2 via Mossel Bay and Somerset West to authorized Cape Town Rank and return.
- 7.1.1.1 Queenstown (Origin), George (Destination) ecbrcchd125(3100HT41006410046136)From authorized Queenstown Rank, along N6 to R61, along R61 to R67, along R67 via Whittlesea, join N2 via Grahamstown, Port Elizabeth and Knysna to authorized George Rank and return.
- 7.1.1.1 Queenstown (Origin), George (Destination) ecbrcchd126(3100HT41006410046137)From authorized Queenstown Rank, along N6, along R61 via Cradock, join N9, along N9 via Graaff Reinet and Uniondale, join N12, along N12 to authorized George Rank and return.
- 7.1.1.1 Queenstown (Origin), Umtata (Destination) ecbrcchd137(3100HT3100L110046150)From authorized Queenstown Rank, along N6, along R61 via Cofimvaba and Engcobo to authorized Umtata Rank and return.
- 7.1.1.1 Queenstown (Origin), Durban CBD (Durban Metro) (Destination) ecbrcchd138(3100HT2206LS10046151)From authorized Queenstown Rank, along N6, along R61 via Cofimvaba to Umtata, along N2 via Qumbu and Mount Frere, bypassing Kokstad, along R56 via Umzimkulu and Pietermaritzburg, along N3 to authorized Durban Rank and return.
- 7.1.1.1 Queenstown (Origin), Mosselbay (Destination) ecbrcchd127(3100HT4100EE10046139)From authorized Queenstown Rank, along N6 to R61, along R61 to R67, along R67 via Whittlesea, join N2 via Grahamstown, Port Elizabeth and George to authorized Mosselbay Rank and return.
- 7.1.1.1 Queenstown (Origin), Mosselbay (Destination) ecbrcchd128(3100HT4100EE10046140)From authorized Queenstown Rank, along N6, along R61 via Cradock, join N9, along N9 via Graaff Reinet and Uniondale, join N12, along N12 to George, along N2 to authorized Mosselbay Rank and return.
- 7.1.1.1 Queenstown (Origin), Butterworth (Destination) ecbrcchd113(3100HT31002F10046124)From authorized Queenstown Rank, along N6, along R61, join Tsomo Raod via Nqamakwe to Ndabakazi junction, join N2 to authorized Butterworth Rank and return.
- 7.1.1.1 Queenstown (Origin), Tarkastad (Destination) ecbrcchd114(3100HT3100KJ10046125)From authorized Queenstown Rank, along R61 to Tarkastad and return.
- 7.1.1.2 Queenstown (Origin), Umtata (Destination) ecbrcchd136(3100HT3100LI10046149)From authorized Queenstown Rank, along N6, along R61, join Tsomo Raod via Nqamakwe to Ndabakazi junction, join N2, join Tsomo Raod via Nqamakwe to Ndabakazi junction, join N2 via Butterworth to authorized Umtata Rank and return.
- 7.1.1.2 Queenstown (Origin), Port Elizabeth (Destination) ecbrcchd124(3100HT3100NP10046135)From authorized Queenstown Rank, along N6 to R61, along R61 to R67, along R67 via Whittlesea, join N2 via Grahamstown to authorized Port Elizabeth Rank and return.
- 7.1.1.2 Queenstown (Origin), Johannesburg Other (Johannesburg South) (Destination) ecbrcchd135(3100HT12059J10046148)From authorized Queenstown Rank, along N6 via Aliwal North to Bloemfontein, along R30 via Theunissen and Orkney to Klerksdorp, along N12 via Potchefstroom to authorized Johannesburg Rank and return.
- 7.1.1.2 Queenstown (Origin), Welkom (Destination) ecbrcchd133(3100HT7100MF10046145)From authorized Queenstown Rank, along N6 via Aliwal North to Bloemfontein, along R30 via Theunissen to authorized Welkom Rank and return.
- 7.1.1.2 Queenstown (Origin), Johannesburg Other (Johannesburg South) (Destination) ecbrcchd134(3100HT12059J10046147)From authorized Queenstown Rank, along N6 via Aliwal North and Smithfield, join the N1 and bypass Bloemfontein, along N1 via Kroonstad and the Kroonval Toll Gate to authorized Johannesburg Rank and return.
- 7.1.1.2 Queenstown (Origin), Cofimvaba (Destination) ecbrcchd112(3100HT31003910046123)From authorized Queenstown Rank, along N6, join R61 to Cofimvaba Rank and return.
- 7.1.1.2 Queenstown (Origin), Cradock (Destination) ecbrcchd115(3100HT31003H10046126)From authorized Queenstown

Rank, along R61 via Tarkastad to Cradock and return.

- 7.1.1.2 Queenstown (Origin), King Williams Town (Destination) ecbrcchd116(3100HT31009P10046127)From authorized Queenstown Rank, along N6 to Stutterheim, join R346 to authorized King Williams Town Rank and return.
- 7.1.1.2 Queenstown (Origin), Mdantsane (East London) (Destination) ecbrcchd117(3100HT3204IW10046128)From authorized Queenstown Rank, along N6 to Stutterheim, join R346 to King Williams Town, along N2 to authorized Mdantsane Rank and return.
- 7.1.1.2 Queenstown (Origin), East London (Destination) ecbrcchd118(3100HT31004U10046129)From authorized Queenstown Rank, along N6 via Stutterheim, join Northeast Expressway, along Fitzpatrick Road to authorized East London Rank and return.
- 7.1.1.3 Queenstown (Origin), Lady Frere (Destination) ecbrcchd119(3100HT3100BC10046130)From authorized Queenstown Rank, along N6, join R396 to authorized Lady Frere Rank and return.
- 7.1.1.3 Queenstown (Origin), Dordrecht (Destination) ecbrcchd120(3100HT31004H10046131)From authorized Queenstown Rank, along R392 to authorized Dordrecht Rank and return.
- 7.1.1.3 Queenstown (Origin), Sterkstroom (Destination) ecbrcchd121(3100HT3100K210046132)From authorized Queenstown Rank, along N6, join R56 to authorized Sterkstroom Rank and return.
- 7.1.1.3 Queenstown (Origin), Steynsburg (Destination) ecbrcchd122(3100HT3100K310046133)From authorized Queenstown Rank, along N6, join R56 via Molteno to authorized Steynsburg Rank and return.
- 7.1.1.3 Queenstown (Origin), Whittlesea/Sada (Destination) ecbrcchd111(3100HT3100MO00046122)From authorized Queenstown Rank, along N6, join R67 to authorized Whittlesea Rank and return.
- 7.1.1.3 Queenstown (Origin), Thornhill (Tsolwana Rural) (Destination) ecbrcchd110(3100HT3200IJ10046121)From authorized Queenstown Rank, along R61 to Thornhill Rank and return.
- 7.1.1.3 Queenstown (Origin), Ilinge (Queenstown) (Destination) ecbrcchd109(3100HT320AGM00046120)From authorized Queenstown rank, along N6 to Lessyton, Ezibeleni and Ilinge and return.
- 7.1.1.3 Queenstown (Origin), Burgersdorp (Destination) ecbrcchd123(3100HT31002C10046134)From authorized Queenstown Rank, along N6, join R56 to Molteno, along R397 to authorized Burgersdorp Rank and return.
- 7.1.1.3 Queenstown (Origin), Queenstown (Destination) ecbrcchd108(3100HT3100HT00046119)From authorized Queenstown Rank, along Victoria Road to Mlungisi and return.

1) AOECCHLB166	74 2) SINDISWA PHEPHANI 52072907010	813) 1675 DALIWE LOCATION, CATHCART, CATHCART,
2		5310 QUEENSTOWN UNCEDO TAXI ASSOCIATION
<ol><li>not available</li></ol>	New OL	5) 1 x 13 (Seating)
6)		Gazette Number: QTN202001 (20 Feb 2020)

7.1.) Proposed List of Routes

7.1.1.) Minibus taxi-type service

- 7.1.1.1. Queenstown (Origin), Whittlesea/Sada (Destination) ecbrcchd111(3100HT3100MO00046122)From authorized Queenstown Rank, along N6, join R67 to authorized Whittlesea Rank and return.
- 7.1.1.2. Queenstown (Origin), Ilinge (Queenstown) (Destination) ecbrcchd109(3100HT320AGM00046120)From authorized Queenstown rank, along N6 to Lessyton, Ezibeleni and Ilinge and return.
- 7.1.1.3. Queenstown (Origin), Queenstown (Destination) ecbrcchd108(3100HT3100HT00046119)From authorized Queenstown Rank, along Victoria Road to Mlungisi and return.
- 7.1.1.4. Queenstown (Origin), Thornhill (Tsolwana Rural) (Destination) ecbrcchd110(3100HT3200IJ10046121)From authorized Queenstown Rank, along R61 to Thornhill Rank and return.
- 7.1.1.5. Queenstown (Origin), Cofimvaba (Destination) ecbrcchd112(3100HT31003910046123)From authorized Queenstown Rank, along N6, join R61 to Cofimvaba Rank and return.
- 7.1.1.6. Queenstown (Origin), Steynsburg (Destination) ecbrcchd122(3100HT3100K310046133)From authorized Queenstown Rank, along N6, join R56 via Molteno to authorized Steynsburg Rank and return.
- 7.1.1.7. Queenstown (Origin), Burgersdorp (Destination) ecbrcchd123(3100HT31002C10046134) From authorized Queenstown

Rank, along N6, join R56 to Molteno, along R397 to authorized Burgersdorp Rank and return.

- 7.1.1.8. Queenstown (Origin), Dordrecht (Destination) ecbrcchd120(3100HT31004H10046131)From authorized Queenstown Rank, along R392 to authorized Dordrecht Rank and return.
- 7.1.1.9. Queenstown (Origin), Sterkstroom (Destination) ecbrcchd121(3100HT3100K210046132)From authorized Queenstown Rank, along N6, join R56 to authorized Sterkstroom Rank and return.
- 7.1.1.1 Queenstown (Origin), East London (Destination) ecbrcchd118(3100HT31004U10046129)From authorized Queenstown Rank, along N6 via Stutterheim, join Northeast Expressway, along Fitzpatrick Road to authorized East London Rank and return.
- 7.1.1.1 Queenstown (Origin), Lady Frere (Destination) ecbrcchd119(3100HT3100BC10046130)From authorized Queenstown Rank, along N6, join R396 to authorized Lady Frere Rank and return.
- 7.1.1.1 Queenstown (Origin), King Williams Town (Destination) ecbrcchd116(3100HT31009P10046127)From authorized Queenstown Rank, along N6 to Stutterheim, join R346 to authorized King Williams Town Rank and return.
- 7.1.1.1 Queenstown (Origin), Mdantsane (East London) (Destination) ecbrcchd117(3100HT3204IW10046128)From authorized Queenstown Rank, along N6 to Stutterheim, join R346 to King Williams Town, along N2 to authorized Mdantsane Rank and return.
- 7.1.1.1 Queenstown (Origin), Tarkastad (Destination) ecbrcchd114(3100HT3100KJ10046125)From authorized Queenstown Rank, along R61 to Tarkastad and return.
- 7.1.1.1 Queenstown (Origin), Cradock (Destination) ecbrcchd115(3100HT31003H10046126)From authorized Queenstown Rank, along R61 via Tarkastad to Cradock and return.
- 7.1.1.1 Queenstown (Origin), Johannesburg Other (Johannesburg South) (Destination) ecbrcchd134(3100HT12059J10046147)From authorized Queenstown Rank, along N6 via Aliwal North and Smithfield, join the N1 and bypass Bloemfontein, along N1 via Kroonstad and the Kroonval Toll Gate to authorized Johannesburg Rank and return.
- 7.1.1.1 Queenstown (Origin), Welkom (Destination) ecbrcchd133(3100HT7100MF10046145)From authorized Queenstown Rank, along N6 via Aliwal North to Bloemfontein, along R30 via Theunissen to authorized Welkom Rank and return.
- 7.1.1.1 Queenstown (Origin), Johannesburg Other (Johannesburg South) (Destination) ecbrcchd135(3100HT12059J10046148)From authorized Queenstown Rank, along N6 via Aliwal North to Bloemfontein, along R30 via Theunissen and Orkney to Klerksdorp, along N12 via Potchefstroom to authorized Johannesburg Rank and return.
- 7.1.1.1 Queenstown (Origin), Port Elizabeth (Destination) ecbrcchd124(3100HT3100NP10046135)From authorized Queenstown Rank, along N6 to R61, along R61 to R67, along R67 via Whittlesea, join N2 via Grahamstown to authorized Port Elizabeth Rank and return.
- 7.1.1.2 Queenstown (Origin), George (Destination) ecbrcchd125(3100HT41006410046136)From authorized Queenstown Rank, along N6 to R61, along R61 to R67, along R67 via Whittlesea, join N2 via Grahamstown, Port Elizabeth and Knysna to authorized George Rank and return.
- 7.1.1.2 Queenstown (Origin), Umtata (Destination) ecbrcchd136(3100HT3100LI10046149)From authorized Queenstown Rank, along N6, along R61, join Tsomo Raod via Nqamakwe to Ndabakazi junction, join N2, join Tsomo Raod via Nqamakwe to Ndabakazi junction, join N2 via Butterworth to authorized Umtata Rank and return.
- 7.1.1.2 Queenstown (Origin), Umtata (Destination) ecbrcchd137(3100HT3100LI10046150)From authorized Queenstown Rank, along N6, along R61 via Cofimvaba and Engcobo to authorized Umtata Rank and return.
- 7.1.1.2 Queenstown (Origin), Butterworth (Destination) ecbrcchd113(3100HT31002F10046124)From authorized Queenstown Rank, along N6, along R61, join Tsomo Raod via Nqamakwe to Ndabakazi junction, join N2 to authorized Butterworth Rank and return.
- 7.1.1.2 Queenstown (Origin), Mosselbay (Destination) ecbrcchd128(3100HT4100EE10046140)From authorized Queenstown Rank, along N6, along R61 via Cradock, join N9, along N9 via Graaff Reinet and Uniondale, join N12, along N12 to George, along N2 to authorized Mosselbay Rank and return.
- 7.1.1.2 Queenstown (Origin), Durban CBD (Durban Metro) (Destination) ecbrcchd138(3100HT2206LS10046151)From authorized Queenstown Rank, along N6, along R61 via Cofimvaba to Umtata, along N2 via Qumbu and Mount Frere, bypassing Kokstad, along R56 via Umzimkulu and Pietermaritzburg, along N3 to authorized Durban Rank and return.
- 7.1.1.2 Queenstown (Origin), George (Destination) ecbrcchd126(3100HT41006410046137) From authorized Queenstown Rank,

along N6, along R61 via Cradock, join N9, along N9 via Graaff Reinet and Uniondale, join N12, along N12 to authorized George Rank and return.

- 7.1.1.2 Queenstown (Origin), Mosselbay (Destination) ecbrcchd127(3100HT4100EE10046139)From authorized Queenstown Rank, along N6 to R61, along R61 to R67, along R67 via Whittlesea, join N2 via Grahamstown, Port Elizabeth and George to authorized Mosselbay Rank and return.
- 7.1.1.2 Queenstown (Origin), Cape Town CBD (City of Cape Town) (Destination) ecbrcchd130(3100HT4209SS10046142)From authorized Queenstown Rank, along N6, join R61 via Cradock, join N9 via Graaff-Reinet and Uniondale, join N12 to Geoge, along N2 via Mossel Bay and Somerset West to authorized Cape Town Rank and return.
- 7.1.1.2 Queenstown (Origin), Cape Town CBD (City of Cape Town) (Destination) ecbrcchd129(3100HT4209SS10046141)From authorized Queenstown Rank, along N6, join R61, join R67 via Whittlesea, join N2 via Grahamstown and Somerset West to authorized Cape Town Rank and return.
- 7.1.1.3 Queenstown (Origin), Sterkspruit (Destination) ecbrcchd132(3100HT3100K110046144)From authorized Queenstown Rank, along N6 via Jamestown to Aliwal North, along R58, along R392 via Herschel to authorized Sterkspruit Rank and return.
- 7.1.1.3 Queenstown (Origin), Cape Town CBD (City of Cape Town) (Destination) ecbrcchd131(3100HT4209SS10046143)From authorized Queenstown Rank, along N6, join R61 via Cradock, join N9 to Aberdeen, along R61 to Beaufort West, along N1 via Laingsburg and Paarl to authorized Cape Town Rank and return.
- 7.1.1.3 Queenstown Taxi Rank (Origin), Cape Town Taxi Rank(Cape Town) (Destination) ecbrcchd1391(30012K4000WB10219226)From authorised Queenstown taxi rank join R61 via Tarkastad,Cradock,join N9 via Graaf-Reinet,Aberdeen,turn right and join R61 via Beaufort West,join N1 via Laingsburg,Worcester, Wellington,Paarl,Durbanville,Milnerton,Kraaifontein,Kuilsriver,Stellenbosch,or via Fort Beaufort,Grahamstown,on N2,via Port Elizaneth,Humansdorp,Plettenbergbay,Swellendam,join Wilderness,Geoge,Mosselbay,riverdale,Heidelberg,Swellendam,join,R318 via Montagu,Robertson,Aston, Villiersdorp,Caledon,join N2 via Cansbaai, Hermanus, Grabouw,Somerset West,Strand,Ceres,Wellington,Bolalnd areas, Khayelitsha taxi rank drop and pickup,Nyanga taxi rank drop Phillip taxi rank drop,Langa taxi rank drop or join R367 via Molteno,Burgersdorp,Bethuli,join N1 via Richmond,Middleburg join N10 via Hannover,De Aar,Beaufort West to Cape Town Down Station drop and pickup and return on the same route or from ?Queenstown taxi rand alongN6 via Stutterhem join R346 to King Williamstown, along N2 via Port Elizabeth,Mosselbay and Mosselbay and Somerset West to Cape Town Down Station taxi rank drop and pickup and return on the same route
- 7.1.1.3 Queenstown Taxi Rank (Origin), Cala (Destination) ecbrcchd1390(30012K31002G10219225)From authorised Queenstown taxi rank along N6 join R396 via Lady Frere to Cala taxi rank Mtata road drop and pickup and return on the same route
- 7.1.1.3 Queenstown Taxi Rank (Origin), Bloemfontein (Destination) ecbrcchd1395(30012K71001G10219231)From Queenstown taxi rank along N6 via Jamestown, Aliwal Noth Rouxville ,Smithfield ,Reddersburg to Bloemfontein Bastioin Square taxi rank drop and pickup and return on the same route
- 7.1.1.3 Queenstown Taxi Rank (Origin), Witbank (Destination) ecbrcchd1396(30012K8100MX10219233)From Queenstown taxi rank, along N6 via Jamestown, Aliwal North, Rouxvile, join Smithfield, Reddersburg, Bloemfontein, drop and pickup at Baston Square taxi or join N8 via Kimberly, join N1 via Ventersburg, Kroonstad, or join R26 via Zastron, Wepener, join R702 via Dewersdorp, or via Brandford, Theunissen, join R30 via Virginia, Welkom, Odendaalsrus, Bothaville, Orkney, Stillfontein, Klerksdorp, Ventersdorp, Rustenburg, or via Potchefstroom, Sasolburg, Sebokeng, Vanderbylpark, Litchenburg, Swartruggen, or take R26 via Hobhouse, LadyBrand, Ficksburg, Bethlehem, Harrismith, Vrede, Standerton, Ermelo, take N17, via Batplas, Barberton, Bethla, Secunda drop and pickup at Secunda taxi rank, join R35 via Middleburg, Nelsprui, or join R26 via, Hobhouse, Tweespruit, join R705 via Senekal, Petrustein, Helbron, Vereeniging, Meyerton, Alberton, Germiston, Boksburg, Benoni, Brakpan, Springs, Kempton Park, Tembisa, Sandton, Randburg, Krugersdorp, Roodepoort, Randfontein, Johannesburg, drop and pickup, at Park Station, Soweto, Bekkersdaal, Carltonvile, Rustenburg, Marikana, Brits, Garankuwa, Mabopane, Temba, Warmbath, Modimolle, Polokwane, Musina, or join N4 via Komatipoort to Witbank Ulda Road taxi rank drop and pickup and return on the same route
- 7.1.1.3 Queenstown Taxi Rank (Origin), Upington Taxi Rank (Destination) ecbrcchd1393(30012K9001BT10219229)From Queenstown taxi rank along N6 join R56 via Sterkstroom, Molteno,Steynsburg, middleburg, Colesburg,turn to Hannover, De-Aar, Brixtown, Prieska,Grobelaar Shoop to Uppington taxi rank or along N6 join R61 via Tarkastad,Cradock Middleburg,Colesburg to Uppington taxi rank and return on the same route
- 7.1.1.3 Queenstown Taxi Rank (Origin), Umtata Main Rank (Destination) ecbrcchd1394(30012K30014B10219230)From Queenstown taxi rank along N6 join R61 via Cofimvaba, join Tsomo Road, via Ngqamakwe to Ndabakazi junction join N2 via Butterworth, Idutywa to Umtata taxi rank and back on the same route
- 7.1.1.3 Queenstown Taxi Rank (Origin), Durban Taxi Rank (Destination) ecbrcchd1392(30012K20018410219227)From

Queenstown taxi rank along N6 join R396 via Lsdy Frere,Cala, join R56 via Elliot,Ugie, Maclear, Mt.Fletcher Matatiele, Cederville,Kokstad,join R56 via UMzimkhulu,Harding,Port Shepstone,Richmond and Durban,Brook street taxi rank drop and pickup and return on the same route

1) AOECCHLB16731 2) ZIMOSHILE MJOI	BO 5805305671080 3) 818 MANYANO LOCATION, INDWE, INDWE, 5445
9	INDWE TAXI ASSOCIATION
4) not available New OL	5) 1 x 15 (Seating)
6)	Gazette Number: QTN202001 (20 Feb 2020)

7.1.) Proposed List of Routes

7.1.1.) Minibus taxi-type service

7.1.1.1. Indwe Taxi Rank (Origin), Cape Town Taxi Rank(Cape Town) (Destination) -

ecbrcchd0046(30013C4000WB10201398)From Indwe Taxi Rank join R56 towards Dordrecht, Molteno, Steynsburg, Middleburg, join N10 via Hannover, join N1 via Richmond, Three Sisters, Beaufort West, Laingsburg, Worcester, Paarl or join N9 via Graaff-Reinet, Arbedeen or join R392 via Queenstown or join R61 via Tarkastad, Cradock or join R67 via Whittlesea, Fortbeaufort, Grahamstown, join N2 towards Port Elizabeth, Humansdorp, Plettenberg bay, Knysna, Wilderness, George, Mosselbay, Riversdale, Heidelberg, Swellendam, join R318 via Montagu, Robertson, Ashton, Villersdorp, Caledon, Cansbaai, Harmanus, Grabouw, Somerset West, Strand, Ceres, Boland Areas, Khayelitsha, Nyanga, Phillipi, Langa, Mfuleni, Mitchelsplain or join R56 via De Aar, Britstown, Prieska, Upington or join N7 via Malmasberry, Houtbay, Simonstown or join N9 via Willowmore, Uniondale or join N12 via Oudtshoorn, Ladysmith to Cape Town Taxi Rank and return either way on the same route.

- 7.1.1.2. Indwe Taxi Rank (Origin), MESSINA TAXI RANK (Destination) ecbrcchd0047(30013C5001CQ10201400)From Indwe Taxi Rank join R56 via Dordrecht join N6 via Jamestown, Aliwal North, Rouxville, Smithfield, Redersburg, Bloemfontein join N1 via Ventersburg, Kroonstad, Johannesburg or join R56 via Elliot, Barkley East, turn right via Sterkspruit, Zastron, Wepener, Lady Brand, Dewetsdorp, Hobhouse, Tweespruit, Senekal, Petrustein, Helbron, Sasolburg, Vereeniging, Germiston, Meyerton, Alberton, Boksburg, Benoni, Brakpan, Springs, Kempton Park, Tembisa, Sandton, Randburg, Krugersdorp, Roodepoort, Randfontein, Soweto, Westonaria, Carletonville, Rustenburg, Marikana, Brits, Garankuwa, Mabopane, Themba, Modimolle or join R30 via Virginia, Welkom, Odendaalsrus, Bothaville, Orkney, Stilfontein, Klerksdorp, Potchefstroom, Sebokeng, Vanderbeilpark, Lichtenburg, Parys, Foschville, Evaton, Nigel, Springs or join R26 via Lady brand, Ficksburg, Fouriesburg, Bethlehem, Harrismith, Vrede, Standerton, Ermelo join N17 via Bethel, Secunda join R35 via Middleburg join N4 towards via Komatipoort to Musina and return either way on the same route.
- 7.1.1.3. Indwe Taxi Rank (Origin), Durban Taxi Rank (Destination) ecbrcchd0048(30013C20018410201403)From Indwe Taxi Rank join R56 via Elliot, Ugie, Maclear, Mount Fletcher, Matatiele, Kokstad or towards Tsolo join N2 via Engcobo, Umtata, Qumbu, Mount Ayliff or towards UMzimkhulu, Harding, Port Shepstone, Richmond, Pietmaritzburg, join N3 to Durban Taxi Rank and return either way on the same route.
- 7.1.1.4. Indwe Taxi Rank (Origin), Indwe (Indwe) (Destination) ecbrcchd0049(30013C3202NR00201407)From Indwe Taxi Rank via Vukani Village, Guba Farms, Guba Hoek, Platkop, Machibeni, Mhlanga, Mgwalana, Lupapasi, Mceula, Hala No. 1 Hala No. 2, Ida Farms, and all surrounding farms and return back to Indwe Taxi Rank either way.
- 7.1.1.5. Indwe (Origin), Durban Metro (Destination) ecbrcchd045(31008l21004R10046023)From authorized Indwe Rank, along R56 via Elliot, along R396 via Maclear and Tsolo, join N2 via Port Shepstone to authorized Durban Rank and return.
- 7.1.1.6. Indwe (Origin), Johannesburg Other (Johannesburg South) (Destination) ecbrcchd044(31008I12059J10046022)From authorized Indwe Rank, along R56, join N6 via Aliwal North and Smithfield, join the N1 and bypass Bloemfontein, along N1 via Kroonstad to authorized Johannesburg Rank and return.
- 7.1.1.7. Indwe (Origin), Cape Town CBD (City of Cape Town) (Destination) ecbrcchd043(31008l4209SS10046021)From authorized indwe Rank, along R56 via Molteno to Middelburg, along R398 to N1, along N1 via Beaufort West and Laingsburg to authorized Cape Town Rank and return.
- 7.1.1.8. Indwe (Origin), Queenstown (Destination) ecbrcchd042(31008I3100HT10046020)From Indwe Rank, along R56, join R392, join R396 to authorized Queenstown Rank and return.
- 7.1.1.9. Indwe (Origin), Cala (Destination) ecbrcchd041(31008I31002G10046019)From Indwe Rank, along R56, dropping off and picking up passengers at Villages, join R396 to Villages, continue along R396 to Cala Rank and return.
- 7.1.1.1 Indwe (Origin), Elliot (Destination) ecbrcchd040(31008l31005410046018)From Indwe Rank, along R56, dropping off and picking up passengers at Ida, continue along R56 to Elliot Rank and return.
- 7.1.1.1 Indwe (Origin), Lady Frere (Destination) ecbrcchd039(31008I3100BC00046017)From Indwe Rank, along R56, dropping off and picking up passengers at Villages, join R396 to Villages, continue along R396 to Lady Frere Rank and return.
- 7.1.1.1 Indwe (Origin), Dordrecht (Destination) ecbrcchd038(31008I31004H00046016)From Indwe Rank, along R56, dropping off and picking up passengers at Farms, continue along R56 to Dordrecht Rank and return.

3) P.O. BOX 506, COFIMVABA, COFIMVABA, 5380

Gazette Number: QTN202001 (20 Feb 2020)

COFIMVABA TAXI ASSOCIATION

5) 1 x 21 (Seating)

1) AOECCHLB167382) XOLISILE MZOLISA 5906225257081

4) not available New OL

6)

7.1.) Proposed List of Routes

- 7.1.1.) Minibus taxi-type service
- 7.1.1.1. Cofimvaba (Origin), Cape Town CBD (City of Cape Town) (Destination) ecbrcud116(3100394209SS10047001)Taxi passengers and their personal effects from Cofimvaba taxi rank join R61 and N6 to Queenstown, Tarkastad, Cradock, Graafreinet join N9 to Arbdeen, Beaufort West, Langeen, Lainsburg, Tourism, Deperence, Worcester, Paarl, Khayelitsha, Langa, Gugulethu, Nyanga, Capetown and return the same route
- 7.1.1.2. Cofimvaba (Origin), Durban Metro (Destination) ecbrcud117(31003921004R10047002)From Cofimvaba taxi rank join R61 to Ngcobo, Umthatha, join N2 via Tsolo to Qumbu, Mt Frere, Mt'Ayliff, Kokstad, Umzimkhulu join R56 to Durban.
- 7.1.1.3. Cofimvaba (Origin), Pretoria (Destination) ecbrcud118(3100391100HM10047005)From Cofimvaba taxi rank join R61 and N6 to Queenstown, Jamestown Aliwal North, Rouxville, Smithfield, Reedersburg, Bloemfontein, Welkom, Orkney, Klerksdorp, Rustenburg, join N1 to Johannesburg, Kroonstad, Parys, Vereeniging, Sasol, Pretoria and retun.
- 7.1.1.4. Cofimvaba (Origin), East London (Destination) ecbrcud119(31003931004U10047006)From Cofimvaba taxi rank join R61 and T36 to Tsomo, Ngqamakwe, Ndabakazi, join N2 to Kei River to East London and return.
- 7.1.1.5. Cofimvaba (Origin), Butterworth (Destination) ecbrcud120(31003931002F10047007)From Cofimvaba taxi rank join R61 and T36 to Tsomo, NNdabakazi to Butterworth and return.
- 7.1.1.6. Cofimvaba (Origin), King Williams Town (Destination) ecbrcud121(31003931009P10047008)From Cofimvaba taxi rank join R61 and N6 to Cathcart, Stutterheim to King William's town and return
- 7.1.1.7. Cofimvaba (Origin), Port Elizabeth (Destination) ecbrcud122(3100393100NP10047009)From Cofimvaba taxi rank join T61 and N6 to Cathcart, Seymour, Fort Beafort, Grahamstown join N2 to Port Elizabeth and return on the same route with passengers.
- 7.1.1.8. Cofimvaba Taxi Rank (Origin), JOHANNESBURG PARK CITY MAIN TAXI RANK (Destination) ecbrcud12210(3001E61001S010222036)From Cofimvaba Taxi Rank join R61 via Queenstown pick up and drop off then join N6 to Jamestown via Aliwal North, Rouxville, Smithfield, Redersburg, Bloemfontein, turn right to Hayer Road drop off in Bloemfontein Train Station, pick up, turn right and join Raymond Mhlaba Street, join N1 via Winburg, Ventersburg, Kroonstad, join Villiers Street to Johannesburg Park City Taxi Rank, drop off and load and return back the same route to Cofimvaba Taxi Rank or from Cofimvaba join R61 to Ngcobo turn left then proceed to Cala, Elliot, Indwe, join R58 to Barkly East via Lady Gray, turn right to R392 via Herschel, join R726 to Zastrol, Van Standers, Wepener, Hope House, Ladybrand, Clocoland, Fixburg, join R26 via Fouriesburg, Bethlehem, Twelling, Villiers, join N3 via Hidleburg,Germiston, Bosburg, Albarton to Johannesburg Park Station Taxi Rank, drop off and load and return back the same route to Cofimvaba Taxi Rank
- 7.1.1.9. Cofimvaba Taxi Rank (Origin), Cape Town Taxi Rank(Cape Town) (Destination) ecbrcud12211(3001E64000WB10222038)From Cofimvaba Taxi Rank join R61 via Queenstown pick up at BP Garage, join R67 via Sada, pick up and proceed to Seymour, Fort Beaufort, via Grahamstown, join N2 to Port Elizabeth, Humansdorp, Plettenberg Bay, Knysna, George, Moselbay, drop off and pick up via Hiddleburg, drop off via Swelendam drop off, join R60 to Robertson, drop off and pick up join N2 to Caledon, drop off, join R320 via Harimanus drop off via Hawston, join N2 to Board river via Grabouw, Somerset West, Firgrove to Cape Town allocated Taxi Rank drop off and load and return back pick up from all allocated Taxi Ranks to Cofimvaba Taxi Rank.
- 7.1.1.1 Cofimvaba Taxi Rank (Origin), Rustenburg Taxi Rank(Rustenburg) (Destination) ecbrcud12212(3001E66000YJ10222039)From Cofimvaba Taxi Rank join R61 via Queenstown pick up at Train Station, via Jamestown, Aliwal North pick at Engine Garage, Rouxville, Smithfield, pass Riederburg, turn left take N1 via Bloemfontein, turn left join R30 via Brandfort, pass Theunissen, join R73 via Virginia Taxi Rank via Thabong, join R34 via Odendaalsrus, drop off at Taxi Rank via Bothaville, Orkney, drop off at Engine Garage via Kleksdorp Mines drop off, via Ventersdorp, via Derby turn left to R52 Rustenburg Mines, join M4 Marikana, via Brits, Bob Mines, Siza, Jabula, Ntabeni No. 6, No. 8, join R510 Northam drop off and return to Rustenburg Taxi Rank drop off and pick up from all drop offs and return back to Cofimvaba pick up from all Taxi Ranks.
- 7.1.1.1 Cofimvaba Taxi Rank (Origin), Welkom (Destination) ecbrcud12213(3001E67100MF10222040)From Cofimvaba Taxi Rank join R61 via Queenstown, pick up at Rail Way Station, join N6 via Jamestown pick up at Caltex Garage, via Aliwal North, pick at Engine Garage, via Rouxville, Smithfield, Reddersburg, Church Street, drop off Majakathatha Taxi Rank join Havery Road drop off at Rail Way Station, pick up join Raymond Mhlaba, join N1 turn left to R30 via Brandfort, drop off via Theunissen drop off at the Garage via Virginia Taxi Rank drop off, join R73 at Welkom Mines drop off, Thabong drop off, Kutlwanong drop off, Seplas drop off, Welkom Taxi Rank drop off and pick up and return back the same route to

Cofimvaba pick up from all drop off points.

7.1.1.1 Cofimvaba Taxi Rank (Origin), CARLETONVILLE MAIN TAXI RANK (Destination) -

ecbrcud12214(3001E610000M10222042)From Cofimvaba Taxi Rank, join R61 via Queenstown join N6, via Jamestown, Rouxville, Smithfield, Reddersburg, Church Street via Bloemfontein, turn right to Raymond Mhlaba Street, proceed to N1 pass Verkeerdevier, via Winberg, drop off at Total Garage, proceed straight via Venterburg, via Kroonstad, join R721 via Vredefort, proceed to Parys, join R53 via Potchefstroom, join R500 via Vanderbijlpark, proceed and join R59 via Vereeniging, drop off, proceed to Sebokeng, drop off, join N12 via Lenasia, drop off and proceed to Westonaria, drop off and proceed to Fochville, drop off proceed to Carletonville Taxi Rank drop off join R500 Randfontein drop off, join N14 via Roodepoort, drop off and back to Carletonville Taxi Rank load and return to Cofimvaba (load to all pick up points and authorized taxi ranks)

7.1.1.1 Cofimvaba Taxi Rank (Origin), Middelburg - MP (Destination) - ecbrcud12215(3001E68100DN10235551)From Cofimvaba Taxi Rank join R61 via Queenstown pick at BP Garage via Jamestown, Aliwal North, Rouxville turn right R726 via Zastrom, Van Standerson, Wepener, Hobhouse, turn left to R709 via Thabanchu, join M8 Tweespruit, Lady Brand, clocoland, join R703 via Ficksburg, join R26 via Fouriesburg, Bethlehem, join M5 via Harrismith, turn left to Warden, join R34 via Vrede, join R546 via Standerton drop off at Temporary Rank, join R23 to Heidelberg, Nigel, join M17 via Springs, Delmas Taxi Rank drop off join M12 to Ogies Temporary Taxi Rank drop off join R545 to Kriel Taxi Rank drop off join R544 Emalahleni, Middelburg Taxi Rank drop off join N4 Secunda Taxi Rank drop off and pick up and return back to Cofimvaba and pick up from drop offs taxi Rank

1) AOECCHLB16745 5	2) NZIMENI WILLEM TYOBEKA 5604055311082	3) 357 NEW LOCATION, STERKSTROOM, STERKSTROOM, 5425 STERKSTROOM UMANYANO TAXI ASSOCIATION
<ol> <li>4) not available</li> <li>6)</li> </ol>	New OL	5) 1 x 15 (Seating) Gazette Number: QTN202001 (20 Feb 2020)

7.1.) Proposed List of Routes

7.1.1.) Minibus taxi-type service

- 7.1.1.1. Sterkstroom (Origin), Sterkstroom (Destination) ecbrcchd139(3100K23100K200046152)From Sterkstroom Rank to any point within Sterkstroom and return.
- 7.1.1.2. Sterkstroom (Origin), Sterkstroom (Destination) ecbrcchd140(3100K23100K200046153)From Sterkstroom Rank to Old Location, New Location and Hofmansville and return.
- 7.1.1.3. Sterkstroom (Origin), Queenstown (Destination) ecbrcchd141(3100K23100HT10046154)From Sterkstroom Rank, along John Vorster Drive, along R397, join N6 to authorized Queenstown Rank and return.
- 7.1.1.4. Sterkstroom (Origin), Whittlesea/Sada (Destination) ecbrcchd142(3100K23100MO10046155)From Sterkstroom Rank, along John Vorster Drive, along R397, join N6 to Queenstown, along R61, join R67 to Whittlesea Rank and return.
- 7.1.1.5. Sterkstroom (Origin), King Williams Town (Destination) ecbrcchd143(3100K231009P10046156)From authorized Sterkstroom Rank, along R397, join N6 to Stutterheim, along R346 to authorized King Williams Town Rank and return.
- 7.1.1.6. Sterkstroom (Origin), Sterkspruit (Destination) ecbrcchd144(3100K23100K110046157)From Sterkstroom Rank, along John Vorster Drive, along R397, join N6 to Aliwal North, along R58, join R392 to authorized Sterkspruit Rank and return.
- 7.1.1.7. Sterkstroom (Origin), Mdantsane (East London) (Destination) ecbrcchd145(3100K23204IW10046158)From authorized Sterkstroom Rank, along R397, join N6 to Stutterheim, along R346 to King Williams Town Rank, along N2 to Fort Jackson turn-off, along Mdantsane Access Road to authorized Mdantsane Rank and return.
- 7.1.1.8. Sterkstroom (Origin), East London (Destination) ecbrcchd146(3100K231004U10046159)From authorized Sterkstroom Rank, along R397, join N6 via Stutterheim to North East Expressway, Beacon Bay, along Fitzpatrick Road to authorized East London Rank and return.
- 7.1.1.9. Sterkstroom (Origin), East London (Destination) ecbrcchd147(3100K231004U10046160)From authorized Sterkstroom Rank, along R397, join N6 to Queenstown, along R61, along R67 to Fort Beaufort, along R63 to King Williams Town, join N2 to authorized East London Rank and return.
- 7.1.1.1 Sterkstroom (Origin), Port Elizabeth (Destination) ecbrcchd148(3100K23100NP10046161)From authorized Sterkstroom Rank, along R397, join N6 to Queenstown, along R61, along R67 via Whittlesea, along N2 via Grahamstown to authorized Port Elizabeth Rank and return.
- 7.1.1.1 Sterkstroom (Origin), Plettenberg Bay (Greater Plettenberg Bay) (Destination) ecbrcchd149(3100K24200C010046162)From authorized Sterkstroom Rank, along R397, join N6 to Queenstown, along R61, join R67 via Fort Beaufort, join N2 via Port Elizabeth, join R340 to authorized Plettenberg Bay Rank and return.

- 7.1.1.1 Sterkstroom (Origin), George (Destination) ecbrcchd150(3100K241006410046163)From authorized Sterkstroom Rank, along R397, join N6 to Queenstown, along R61, join R67 via Fort Beaufort to N2, along N2 via Port Elizabeth and Knysna to authorized George Rank and return.
- 7.1.1.1 Sterkstroom (Origin), Mosselbay (Destination) ecbrcchd151(3100K24100EE10046164)From authorized Sterkstroom Rank, along R397, join N6 to Queenstown, along R61, join R67 via Fort Beaufort to N2, along N2 via Port Elizabeth and Knysna, join R328 to authorized Mossel Bay Rank and return.
- 7.1.1.1 Sterkstroom (Origin), Cape Town CBD (City of Cape Town) (Destination) ecbrcchd152(3100K24209SS10046165)From authorized Sterkstroom Rank, along R397, join N6 to Queenstown, along R61, along R67 via Whittlesea, along N2 via Grahamstown and Somerset West to authorized Cape Town Rank and return.
- 7.1.1.1 Sterkstroom (Origin), Cape Town CBD (City of Cape Town) (Destination) ecbrcchd153(3100K24209SS10046166)From authorized Sterkstroom Rank, along R397, join R56 via Steynsburg, join N9 to Aberdeen, along R61 to Beaufort West, along N1 to Paarl, join R300 to authorized Cape Town Rank and return.
- 7.1.1.1 Sterkstroom (Origin), Saldanha (West Coast Peninsula) (Destination) ecbrcchd154(3100K24200IP10046167)From authorized Sterkstroom Rank, along R397, join R56 via Steynsburg to N9, along N9 via Graaff-Reinet to Aberdeen, along R61 to Beaufort West, along N1 to Paarl, join R44 via Wellington, along R46 and R45 via Malmesbury, join R27 to authorized Saldanha Bay Rank and return.
- 7.1.1.1 Sterkstroom (Origin), Welkom (Destination) ecbrcchd155(3100K27100MF10046168)From authorized Sterkstroom Rank, along R397, join N6 via Jamestown and Rouxvile to Bloemfontein, along R30 via Virginia to authorized Welkom Rank and return.
- 7.1.1.1 Sterkstroom (Origin), Rustenburg (Destination) ecbrcchd156(3100K26100IN10046169)From authorized Sterkstroom Rank, along R397, join N6 via Jamestown and Rouxville to Bloemfontein, along R30 via Welkom and Klerksdorp and Ventersdorp to authorized Rustenburg Rank and return.
- 7.1.1.1 Sterkstroom (Origin), Johannesburg Other (Johannesburg South) (Destination) ecbrcchd157(3100K212059J10046170)From authorized Sterkstroom Rank, along R344, join N6 via Aliwal North and Smithfield, join the N1 and bypass Bloemfontein, along N1 via Kroonstad to authorized Johannesburg Rank and return.
- 7.1.1.2 Sterkstroom (Origin), Pretoria (Destination) ecbrcchd158(3100K21100HM10046172)From authorized Sterkstroom Rank, along R397, along N6, join N1 and bypass Bloemfontein, along N1 via Johannesburg to authorized Pretoria Rank and return.
- 7.1.1.2 Sterkstroom (Origin), Umtata (Destination) ecbrcchd159(3100K23100L10046173)From authorized Sterkstroom Rank, along R397, join N6 via Queenstown, join R61 via Engcobo to authorized Umtata Rank and return.
- 7.1.1.2 Sterkstroom (Origin), Matatiele (Destination) ecbrcchd160(3100K22100D510046174)From authorized Sterkstroom Rank, along R397, join R56 via Dordrecht and Elliot to authorized Matatiele Rank and return.
- 7.1.1.2 Sterkstroom (Origin), Matatiele (Destination) ecbrcchd161(3100K22100D510046175)From authorized Sterkstroom Rank, along R397, join R56 via Dordrecht and Elliot, join R396 via Maclear and Tsolo, join N2 via Mount Frere, join R56 via Kokstad to authorized Matatiele Rank and return.
- 7.1.1.2 Sterkstroom (Origin), Durban Metro (Destination) ecbrcchd162(3100K221004R10046176)From authorized Sterkstroom Rank, along R397, join N6 to Queenstown, along R61 via Engcobo to Umtata, along R56 via Umzimkhulu to Pietermaritzburg, along N3 to authorized Durban Rank and return.

1) AOECCHLB168432) GM CAMAGU 6007285575089	3) PO BOX 1004, QUEENSTOWN, QUEENSTOWN, 5320
6	MACHIBINI-ILINGE TAXI ORGANISATION
<ul><li>4) not available New OL</li><li>6)</li></ul>	5) 1 x 15 (Seating) Gazette Number: QTN202001 (20 Feb 2020)

- 7.1.) Proposed List of Routes
- 7.1.1.) Minibus taxi-type service
- 7.1.1.1. Machibini (Origin), Messina (Destination) ecbrochd0722(3001DR5100DI10209172)From Machibini taking DR08571 and join N6/R61 via Queenstown, Jamestown, Aliwal North, Rouxville, Smithfield, Reddersberg, via Mangaung, Bloemfontein, join N1 via Kroonstad, Viljoenskroon, Vanderbijlpark, Vereeniging, Sharpville, Sebokeng, Evaton, Helderberg, Nigel, Devos, Alberton, Carletonville, Germiston, Springs, Benoni, Delmas, Johannesburg, join M1 via Soweto, Roodeport, Randfontein, Randburg, Krufersdorp, Britz, Mahikeng, Marikana, Rustenburg, Notham, or join R41 via Lady Frere, Cala join R56 via Elliot, turn left near Spar and join R58 via Barkley East, Lady Grey, Aliwal North, or join R41 and turn right and join R56 towards Dordrecht, Indwe, Elliot, or from R58 turn right towards Herschel, via Sterkspruit, Zastron, or join R30 cia Ventersdorp, Coligny, Koster, Lichtenburg, Bakerville, Mafikeng, Notham, Gambly, Marikana, via Rustenburg,

Makgolwaneng, Thabazimbi, Modintle, or join R21 via Kempton Park, Tembisa, Pretoria, Ga-Rankuwa, Mabopane, Soshanguve, Marokolng, Temba, Bela-Bela, Morgophong, Mokopane, Seshego, Tzaneen, Duivelskloof, Soekmekaar, or via Brandfort, Theunissen, Virginia, Welkom, Oendalsrus, Alanridge, Vredfort, Parys, Vierfontein, Orkney, Klerksdorp, Stilfontein, Potchefstroom, Delmas, Ogies, Westonoria, Orange Farm, Johannesburg, join N1 via Polokwana, Makhado, Thohoyandou or join Road towards Thaba Nchu, via Botshabelo, or join join R26 via Zastron, Wepenaar, join R701 via Hobhouse, Ladybrandt, Chlokolan, Ficksburg, Fourisburg, Clarens, Kestel, Bethelehem, Waden, Reitz, Cornelia, Villiers, Standerton, Morgenza, Emerlo, Bethal, Hendriena, Stoffberg, Globlersdal, Malherble's Halt, Roedlan, Zebediela, Tzaneen, Duivelskloof, Soekmekaar, Makhado, Thohoyandou to Messina, drop off and pick up and return either way on the same route.

- 7.1.1.2. Machibini (Origin), Cape Town Taxi Rank(Cape Town) (Destination) ecbrochd0723(3001DR4000WB10209173)From Machibini taking DR08571 join N6/R61 via Queenstown, via King William's Town, Peddie, Grahamstown, Port Elizabeth, Jeffrey's Bay, Humansdorp, Storms River, Plettenberg Bay, Knysna, Wilderness, George, Mossel Bay, Riversdale, Herdelberg, Swellendam, via Montagu, Robertson, Ashton, Villiersdorp, Gransbaai, Macassar, via Khayelitsha, Phillipi, (Joe Gqabi Rank), via Nyanga Rank, drop off, Gugulethu, Langa Rank drop off or from R61 join R67 towards Whittlesea via Fort Beaufort, Adelaide, Bedford, Cookhouse, Somerset East, join N9 via Abardeen, Graaff-Reinet, Beaufort West, Laingsburg, Worcester, Paarl, Belville, Kuilsrivier, Mfuleni, Delft, Khayelitsha, Phillipi, Nyanga, Gufulethu, Langa or join R61 via Queenstown, Tarkastad, Cradock, join N1 via Graaff-Reinet or join N6 towards Jamestown, turn left and join R397 via Sterkstroom, Molteno, Burgersdorp, Bethulie, join R56 via Steynsburg, Midleburg, join N10 via Hanover, De Aar, Britstown, Priska, Upington, join N14 via Springbok, join N7 via Malmesbury, Danoon, Tygerburg, Milnerton, Houtbay, Simonstown to Cape Town Taxi Rank, drop off and pick up and return either way on the same route.
- 7.1.1.3. Machibini (Origin), Durban Taxi Rank (Destination) ecbrochd0724(3001DR20018410209174)From Machibini taking DR08571 join R61 via Cofimvaba, Ngcobo or via Tsomo, Ngqamakhwe, via Butterworth, Idutywa, Mthatha, Tsolo, Qumbu, Mount Frere, Mount Ayliff, Kokstad, Harding, Portshepstone, Scotburough, Umgababa, Manzimtoti, Cleremont, Umlazi or join R61 Mthatha, via Port St Johns, Lusikisiki, Flagstaff, Bizana, Margate, Port Shepstone or join R54 from Kokstad via Mzimkhulu, Ixopo, Richmond, Pietermaritzburg, join N3 via Pinetown or join R41 via Lady Frere, Cala join R56 via Elliot, Ugie, Maclear, Mount Fletcher, Matatiele, Kokstad, Harding, Port Shepstone, Scotburough, Umgababa, Manzimtoti, Cleremont, Umlazi to Durban Taxi Rank, drop off and pick up and return either way on the same route.
- 7.1.1.4. Machibini (Origin), Queenstown (Destination) ecbrcochd0725(3001DR3100HT00209175)From Machibini, Mamfeneni, Mampondweni, Kopisi, Strongyard, Fransbury, Mtebele, Tyutyutyu taking DR08571, via Ilinge, join R61 to Queenstown drop off and pick up and return on the same route.
- 7.1.1.5. Machibini (Origin), Lady Frere (Destination) ecbrochd0726(3001DR3100BC10209176)From Machibini, Mamfeneni, Mampondweni, Kopisi, Strongyard, Fransbury, Mtebele, Tyutyutyu, taking DR08571 join R41 to Lady Frere, drop off and pick up and return on the same route.

1) AOECCHLB16853 2) NTOYAKHE PETER MEHLOMANE	3) 62 WOODHOUSE, INDWE, EASTERN CAPE, 5445
1 5803185713080	INDWE TAXI ASSOCIATION
4) not available New OL	5) 1 x 14 (Seating)
6)	Gazette Number: QTN202001 (20 Feb 2020)

7.1.) Proposed List of Routes

7.1.1.) Minibus taxi-type service

7.1.1.1. Indwe Taxi Rank (Origin), Cape Town Taxi Rank(Cape Town) (Destination) -

- ecbrcchd0046(30013C4000WB10201398)From Indwe Taxi Rank join R56 towards Dordrecht, Molteno, Steynsburg, Middleburg, join N10 via Hannover, join N1 via Richmond, Three Sisters, Beaufort West, Laingsburg, Worcester, Paarl or join N9 via Graaff-Reinet, Arbedeen or join R392 via Queenstown or join R61 via Tarkastad, Cradock or join R67 via Whittlesea, Fortbeaufort, Grahamstown, join N2 towards Port Elizabeth, Humansdorp, Plettenberg bay, Knysna, Wilderness, George, Mosselbay, Riversdale, Heidelberg, Swellendam, join R318 via Montagu, Robertson, Ashton, Villersdorp, Caledon, Cansbaai, Harmanus, Grabouw, Somerset West, Strand, Ceres, Boland Areas, Khayelitsha, Nyanga, Phillipi, Langa, Mfuleni, Mitchelsplain or join R56 via De Aar, Britstown, Prieska, Upington or join N7 via Malmasberry, Houtbay, Simonstown or join N9 via Willowmore, Uniondale or join N12 via Oudtshoorn, Ladysmith to Cape Town Taxi Rank and return either way on the same route.
- 7.1.1.2. Indwe Taxi Rank (Origin), MESSINA TAXI RANK (Destination) ecbrcchd0047(30013C5001CQ10201400)From Indwe Taxi Rank join R56 via Dordrecht join N6 via Jamestown, Aliwal North, Rouxville, Smithfield, Redersburg, Bloemfontein join N1 via Ventersburg, Kroonstad, Johannesburg or join R56 via Elliot, Barkley East, turn right via Sterkspruit, Zastron, Wepener, Lady Brand, Dewetsdorp, Hobhouse, Tweespruit, Senekal, Petrustein, Helbron, Sasolburg, Vereeniging, Germiston, Meyerton, Alberton, Boksburg, Benoni, Brakpan, Springs, Kempton Park, Tembisa, Sandton, Randburg, Krugersdorp, Roodepoort, Randfontein, Soweto, Westonaria, Carletonville, Rustenburg, Marikana, Brits, Garankuwa, Mabopane, Themba, Modimolle or join R30 via Virginia, Welkom, Odendaalsrus, Bothaville, Orkney, Stilfontein, Klerksdorp, Potchefstroom, Sebokeng, Vanderbeilpark, Lichtenburg, Parys, Foschville, Evaton, Nigel, Springs or join R26 via Lady brand, Ficksburg, Fouriesburg, Bethlehem, Harrismith, Vrede, Standerton, Ermelo join N17 via Bethel, Secunda join R35 via Middleburg join N4 towards via Komatipoort to Musina and return either way on the same route.

- 7.1.1.3. Indwe Taxi Rank (Origin), Durban Taxi Rank (Destination) ecbrcchd0048(30013C20018410201403)From Indwe Taxi Rank join R56 via Elliot, Ugie, Maclear, Mount Fletcher, Matatiele, Kokstad or towards Tsolo join N2 via Engcobo, Umtata, Qumbu, Mount Ayliff or towards UMzimkhulu, Harding, Port Shepstone, Richmond, Pietmaritzburg, join N3 to Durban Taxi Rank and return either way on the same route.
- 7.1.1.4. Indwe Taxi Rank (Origin), Indwe (Indwe) (Destination) ecbrcchd0049(30013C3202NR00201407)From Indwe Taxi Rank via Vukani Village, Guba Farms, Guba Hoek, Platkop, Machibeni, Mhlanga, Mgwalana, Lupapasi, Mceula, Hala No. 1 Hala No. 2, Ida Farms, and all surrounding farms and return back to Indwe Taxi Rank either way.
- 7.1.1.5. Indwe (Origin), Dordrecht (Destination) ecbrcchd038(31008I31004H00046016)From Indwe Rank, along R56, dropping off and picking up passengers at Farms, continue along R56 to Dordrecht Rank and return.
- 7.1.1.6. Indwe (Origin), Lady Frere (Destination) ecbrcchd039(31008I3100BC00046017)From Indwe Rank, along R56, dropping off and picking up passengers at Villages, join R396 to Villages, continue along R396 to Lady Frere Rank and return.
- 7.1.1.7. Indwe (Origin), Elliot (Destination) ecbrcchd040(31008l31005410046018)From Indwe Rank, along R56, dropping off and picking up passengers at Ida, continue along R56 to Elliot Rank and return.
- 7.1.1.8. Indwe (Origin), Cala (Destination) ecbrcchd041(31008I31002G10046019)From Indwe Rank, along R56, dropping off and picking up passengers at Villages, join R396 to Villages, continue along R396 to Cala Rank and return.
- 7.1.1.9. Indwe (Origin), Queenstown (Destination) ecbrcchd042(31008I3100HT10046020)From Indwe Rank, along R56, join R392, join R396 to authorized Queenstown Rank and return.
- 7.1.1.1 Indwe (Origin), Cape Town CBD (City of Cape Town) (Destination) ecbrcchd043(31008l4209SS10046021)From authorized indwe Rank, along R56 via Molteno to Middelburg, along R398 to N1, along N1 via Beaufort West and Laingsburg to authorized Cape Town Rank and return.
- 7.1.1.1 Indwe (Origin), Johannesburg Other (Johannesburg South) (Destination) ecbrcchd044(31008I12059J10046022)From authorized Indwe Rank, along R56, join N6 via Aliwal North and Smithfield, join the N1 and bypass Bloemfontein, along N1 via Kroonstad to authorized Johannesburg Rank and return.
- 7.1.1.1 Indwe (Origin), Durban Metro (Destination) ecbrcchd045(31008I21004R10046023)From authorized Indwe Rank, along R56 via Elliot, along R396 via Maclear and Tsolo, join N2 via Port Shepstone to authorized Durban Rank and return.

1) AOECCHLB1686 9	7 2) CHUMA MNXAKWE 9610115530088	,	A PJS, ENGCOBO, ENGCOBO, 5050 Taxi Association
<ol> <li>4) not available</li> <li>6)</li> </ol>	New OL	5) 1 x 15 (Seating) Gazette Number:	) QTN202001 (20 Feb 2020)

7.1.) Proposed List of Routes

7.1.1.) Minibus taxi-type service

- 7.1.1.1. Engcobo (Origin), Cape Town Taxi Rank(Cape Town) (Destination) ecbrcchd2441(31005D4000WB10200558)From Engcobo Taxi Rank via Tsomo, Cofimvaba, Queenstown, take R61 via Tarkastad, Cradock join Graaff-Reinet, Aberdeen, Bloemfontein, Leeu-Gamka, Laingsburg, Toiseriver, Worcester, Paarl take N6 via Cathcart, Stutterheim, King William's Town, East London, Port Alfred, Alexandria, or join R67 via Whittlesea, Fort Beaufort, Grahamstown, join N2 via Port Elizabeth, Humansdorp, Plettenberg bay, Knysna, Wilderness, George, Mosselbay, Riversdale, Heideberg, Swellendam via Montagu or join R72 via Durbanville, Bellville, Milnerton, Kraaifontein, Kuilsriver, Stellenbosch join N2 via Caledon, Campsbay, Grabouw, Somerset west, Strand or join R397 via Molteno, Burgersdorp, Bethuli, Steynsberg, Middleburg or join N9 via Willowmore, Uniondale join N12 via Oudtshoorn, join R62 via Ladysmith, via Ceres, Wellington, Boland area, Khayelitsha, Nyanga, Phillipi, Langa to Cape Town and return either way.
- 7.1.1.2. Engcobo (Origin), Durban Taxi Rank (Destination) ecbrcchd2440(31005D20018410200557)From Engcobo Taxi Rang towards Mqanduli via Idutywa, Port St Johns, Lusikisiki, Flagstaff, Bizana, Port Edward or via Bulwa, Underberg, Bethlehem, Villiers, Standerton or towards Umtata via Tsolo Qumbu, Mount Frere, Mount Ayliff, Kokstad, Umzimkulu, Ixopo, Pietermaritzburg or via Portshepston to Durban and return either way.
- 7.1.1.3. Engcobo (Origin), JOHANNESBURG PARK CITY MAIN TAXI RANK (Destination) ecbrcchd2442(31005D1001S010200559)From Engcobo via Elliot, Barkly East, Lady Grey, Sterkspruit, Zastron, Wepener, Hobhouse, Tweespruit, Verkeerdevlei, join N1 via Lady Brand, Clocolan, Wellington, Senekal, Heilbron, Sasolburg, Vereeniging, Natalspruit, Germiston, Voslorus, Daveyton, Witbank or via Indwe, Dordrecht, Jamestown, Aliwal North, Rouxville, Smithfield, Redersburg, Bloemfontein, join N1 via Wynburg, Ventersburg, Kroonstad, Pretoria, Polokwane, or via Brandfort, Theunissen, Welkom, Virginia, Orkney, Klerksdorp, Ventersdorp, Rustenburg, Northern, Thabazimbi, Liphalele, or via Parys, Fochville Carletonville to Johannesburg and return either way
- 7.1.1.4. Engcobo (Origin), Kokstad (Destination) ecbrcchd238(31005D21009Z10047010)Passengers and their personal effects

from Ngcobo join R61 to Umthatha join N2 to Tsolo, Qumbu, Mt'Frere, Mt' Ayliff, Kokstad, Mgababa and return

- 7.1.1.5. Engcobo (Origin), Paarl (Destination) ecbrcchd239(31005D4100GH10047011)From Ngcobo taxi rank join R61 to Tsomo, Cofimvaba, Queenstown, Tarkatad, Cradock, Graafreinet, Arbedeen, Beaufort West, Lynsburg, Toiseriver, Wocester, Paarl and return
- 7.1.1.6. Engcobo (Origin), Cape Town CBD (City of Cape Town) (Destination) ecbrcchd240(31005D4209SS10047012)From Ngcobo taxi rank join R61 to Umthatha via Mqanduli, join N2 to Idutywa, Butterworth, East London, King Williams'town, Grahamstown, Port Elizabeth, Cape Town and return.
- 7.1.1.7. Engcobo (Origin), Bizana (Destination) ecbrcchd241(31005D31001F10047013)From Ngcobo taxi rank join R61 to Umthatha Lebode, Ngqeleni, Port St Johns, Flagstaff, Bizana and return
- 7.1.1.8. Engcobo (Origin), Pretoria (Destination) ecbrcchd242(31005D1100HM10047014)From Ngcobo taxi rank join N1 to Bloemfontein, Germiston, Johannesburg, Pretoria and return.
- 7.1.1.9. Engcobo (Origin), Pietermaritzburg (PMB/Msunduzi) (Destination) ecbrcchd243(31005D22068T10047015)From Ngcobo taxi rank join R61 to Umthatha join N2 to Umzimkhulu join R56 to Matatiele, Mt'Fletcher, Ixhopo, Richmond, Pietermaritzburg and return
- 7.1.1.1 Engcobo (Origin), Welkom (Via Point 1), Rustenburg (Via Point 2), Klerksdorp (Destination) ecbrcchd244(31005D61009S10047016)From Ngcobo taxi rank join R30 to Welkom, Rusternburg, Klerksdorp and return on the same route

1) AOECCHLB16873 2) LUDWE NKANTINI 9206015989084	<ol> <li>P.O. BOX 98, LADY FRERE, LADY FRERE, 5410 Lady</li></ol>
5	Frere Taxi Association
<ul><li>4) not available New OL</li><li>6)</li></ul>	5) 1 x 15 (Seating) Gazette Number: QTN202001 (20 Feb 2020)

7.1.) Proposed List of Routes

- 7.1.1.1. Lady Frere (Origin), Musina Rural (Destination) ecbrcchd0650(3100BC5100EP10199027)From Lady Frere Taxi Rank join R396 via Queenstown, join N6 via Jamestown, Aliwal North, Rouxville, Smithfield, Reddersburg, Bloemfontein, or join N8 via Kimberley, join N1 via Ventersburg, Kroonstad, or join R26 via Zastron, Wepener, join R702 vis Dewetsdorp, or join R26 via Hobhouse, Tweespruit, join R707 via Senekal, Petrustein, Helbron, Vereeniging, Meyerton, Alberton, Germiston, Boksburg, Benoni, Brakpan, Springs, Kempton Park, Tembisa, Sandton, Randburg, Krugersdorp, Randfontein, Johannesburg, Soweto, Westonaria, Carletonville, Rustenburg, or join R30 via Virginia, Welkom, Odendaalrus, Bothaville, Orkney, Stilfontein, Kleksdorp, Potchestroom, Sasolburg, Sebokeng, Vandebilpark, Lichtenburg, Swartruggens, Pretoria, or join R26 via Hobhouse, Lady Brand, Ficksburg, Fourisburg, Bethlehem, Harrismith, Vrede, Standerton, Ermelo, join N17 via Bethal, Secunda, Middelburg, join N4 via Komatipoort, or join R392 via Dordrecht, Indwe, Cala, join R56 via Elliot, Ugie, Maclear, Mount Fletcher, Matatiele, Kokstad, or join R56 via Umzimkulu, Harding, Port Shepstone, Richmond, Durban, Richards Bay, Howick, Escourt, Ladysmith, or via Marikana, Britz, Garankuwa, Mabopane, Themba, Warmbath, Madimolle, Polokwane, Mokopane to Musina and return either way
- 7.1.1.2. Lady Frere (Origin), Durban Metro (Destination) ecbrcchd065(3100BC21004R10046043)From authorized Lady Frere Rank, along unmarked gravel road, along R61 via Cofimvaba to Umtata, along N2 via Port Shepstone to authorized Durban Rank and return.
- 7.1.1.3. Lady Frere (Origin), Johannesburg Other (Johannesburg South) (Destination) ecbrcchd063(3100BC12059J10046041)From authorized Lady Frere Rank, along R396 to Elliot, along R58 via Barkley East to Aliwal North, along N6, join N1 bypassing Bloemfontein via Kroonstad and Vanderbijlpark to authorized Johannesburg Rank and return.
- 7.1.1.4. Lady Frere (Origin), Johannesburg Other (Johannesburg South) (Destination) ecbrcchd064(3100BC12059J10046042)From authorized Lady Frere Rank, along R396 to Elliot, along R58 via Barkley East to Aliwal North, along N6 to Bloemfontein, along R30 via Theunissen and Orkney to Klerksdorp, along N12 via Potchefstroom to authorized Johannesburg Rank and return.
- 7.1.1.5. Lady Frere (Origin), Sterkspruit (Destination) ecbrcchd055(3100BC3100K110046033)From authorized Lady Frere Rank, along R396 to Elliot, along R58 via Barkly East, join R392 to authorized Sterkspruit Rank and return.
- 7.1.1.6. Lady Frere (Origin), Port Elizabeth (Destination) ecbrcchd056(3100BC3100NP10046034)From authorized Lady Frere Rank, along R396 to Queenstown, along N6 via Stutterheim, join R346 to King Williams Town, along N2 via Grahamstown to authorized Port Elizabeth Rank and return.

<sup>7.1.1.)</sup> Minibus taxi-type service

- 7.1.1.7. Lady Frere (Origin), George (Destination) ecbrcchd057(3100BC41006410046035)From authorized Lady Frere Rank, along R396 to Queenstown, along N6 via Stutterheim, join R346 to King Williams Town, along N2 via Grahamstown, Port Elizabeth and Knysna to authorized George Rank and return.
- 7.1.1.8. Lady Frere (Origin), Mosselbay (Destination) ecbrcchd058(3100BC4100EE10046036)From authorized Lady Frere Rank, along R396 to Queenstown, along N6 via Stutterheim, join R346 to King Williams Town, along N2 via Port Elizabeth and George to authorized Mosselbay Rank and return.
- 7.1.1.9. Lady Frere (Origin), Paarl (Destination) ecbrcchd059(3100BC4100GH10046037)From authorized Lady Frere Rank, along R396 to Queenstown, along N6, along R61 via Cradock, join N9 to Aberdeen, along R61 to Beaufort West, along N1 via Laingsburg to authorized Paarl Rank and return.
- 7.1.1.1 Lady Frere (Origin), Cape Town CBD (City of Cape Town) (Destination) ecbrcchd060(3100BC4209SS10046038)From authorized Lady Frere Rank, along R396 to Queenstown, along N6 via Stutterheim, join R346 to King Williams Town, along N2 via Port Elizabeth, Mosselbay and Somerset West to authorized Cape Town Rank and return.
- 7.1.1.1 Lady Frere (Origin), Cape Town CBD (City of Cape Town) (Destination) ecbrcchd061(3100BC4209SS10046039)From authorized Lady Frere Rank, along R396 to Queenstown, along N6, along R61 via Cradock, join N9 to Aberdeen, along R61 to Beaufort West, along N1 via Laingsburg and Paarl to authorized Cape Town Rank and return.
- 7.1.1.1 Lady Frere (Origin), Welkom (Destination) ecbrcchd062(3100BC7100MF10046040)From authorized Lady Frere Rank, along R396 to Elliot, along R58 via Barkley East to Aliwal North, along N6 to Bloemfontein, along R30 via Theunissen to authorized Welkom Rank and return.
- 7.1.1.1 Lady Frere AA (Lady Frere) (Origin), Lady Frere Taxi Rank (Destination) ecbrcchd0652(3201IO30014K00199035)From Percy, Trust, Hala No. 1 Hala No. 2 or join Secondary Road towards Indwe or unmarked gravel road via Maqashu, Ezingqolweni, Lower Ndonga, Seplan, Lubisi, Askeaton, or from Ngcuka, Ngqoko, Bengu, Lanti, Mbinzana, Luqolo, Rwantsana, Tshatshu, Nkolonga, Sikhwanqeni, Nqiningana, Bolotwa, Mpotulo, Xonxa, Kundulu, Gqebenya, Matyantya, Macibini, Mckaysnek, Dubeni, Mtsheko, or from Cacadu, Mount Arthur, Makapusi, Jojweni, Vaalbank, Zingquthu, Swartwater, Qoqodala, Tsembeyi, Buffeldorrens, Mgqukhwebe, Bankies, Mhlanga, Macubeni, Guba, Maqubela, Greyspan, Cumakala, Ngqanda to Lady Frere and return either way.
- 7.1.1.1 Lady Frere (Origin), Askeaton (Emalahleni Rural) (Destination) ecbrcchd046(3100BC320AGP00046024)From authorized Lady Frere Rank, along R396 to Mkapusi, Driver's Drift and Askeaton and return.
- 7.1.1.1 Lady Frere (Origin), Bolotwa (Destination) ecbrcchd047(3100BC3100NY10046025)From authorized Lady Frere Rank, along R396, join unmarked gravel road to Bolotwa and return.
- 7.1.1.1 Lady Frere (Origin), Indwe (Destination) ecbrcchd048(3100BC31008I00046026)From authorized Lady Frere Rank, along R396, join secondary road to Indwe Rank and return.
- 7.1.1.1 Lady Frere (Origin), Cofimvaba (Destination) ecbrcchd049(3100BC31003910046027)From authorized Lady Frere Rank, along R396, join unmarked gravel road, join R61 to Cofimvaba Rank and return.
- 7.1.1.1 Lady Frere (Origin), Queenstown (Destination) ecbrcchd050(3100BC3100HT10046028)From authorized Lady Frere Rank, along R396 to authorized Queenstown Rank and return.
- 7.1.1.1 Lady Frere (Origin), King Williams Town (Destination) ecbrcchd051(3100BC31009P10046029)From authorized Lady Frere Rank, along R396 to Queenstown, along N6 to Stutterheim, along R346 to authorized King Williams Town Rank and return.
- 7.1.1.2 Lady Frere (Origin), East London (Destination) ecbrcchd052(3100BC31004U10046030)From authorized Lady Frere Rank, along R396 to Queenstown, along N6, join Northeast Expressway to authorized East London Rank and return.
- 7.1.1.2 Lady Frere (Origin), Cala (Destination) ecbrcchd053(3100BC31002G10046031)From authorized Lady Frere Rank, along R396 to Cala Rank and return.
- 7.1.1.2 Lady Frere (Origin), Umtata (Destination) ecbrcchd054(3100BC3100LI10046032)From authorized Lady Frere Rank, along R396, join unmarked gravel road to R61 via Cofimvaba to authorized Umtata Rank and return.
- 7.1.1.2 Lady Frere Taxi Rank (Origin), Cape Town Taxi Rank(Cape Town) (Destination) ecbrcchd0651(30014K4000WB10199034)From Lady Frere Taxi Rank join R396 via Queenstown, join R61 via Tarkastad, Cradock, join N9 via GraafF-Reinet, Aberdeen, or join N6 via Cartcath, Stuttereim, King William's Town, Bisho, East London, join R72 via Port Alfred, Alexandria, or join R61 via Beafort West, join N1 via Lainsburg, Worcester, Wellington, Paarl, Durbanville, Bellville, Milnerton, Kraaifontein, Kuilsriver, Stellenbosch, or join R67 via Whittlesea, Fort Beaufort, Grahamstown, join N2 via Port Elizabeth, Humansdorp, Plettenberg Bay, Knysna, Wilderness, George, Mosselbay, Riversdale, Heidelberg, Swellendam, join R60 via Montagu, or join R318 via Ashton, Villiersdorp, join N2 via Caledon, Cansbaai, Hermanus, Grabouw, Somerset West, Strand, or join R397 via Molteno, Burgersdorp, Bethulie, join R56 via Stynsburg, Middelburg, Hanover, De Aar, Britstown, Upington, Springbok, Malmersbury, Houtbay, Simonstown, or join N9

via Arbedeen, Willowmore, Uniondale, join N12 via Oudshoorn, join R62 via Ladysmith or via Ceres, Wellington, Boland Areas, Khayelitsha, Nyanga, Phillipi, Langa to Cape Town and return either way.

1) AOE 5	CCHLB1687	4 2) WELLCOME SIKATENI 620707591508		QUEENSTOWN, QUEENSTOWN, 5320 I UNCEDO TAXI ASSOCIATION
4) not a	available	New OL	5) 1 x 15 (Seating)	
6)			Gazette Number:	QTN202001 (20 Feb 2020)
,	roposed List Minibus taxi-			
7.1.1.1.	Queenstow Cederville,ł	n Taxi Rank (Origin), Durban Taxi Rank (Den n taxi rank along N6 join R396 via Lsdy Fren Kokstad,join R56 via UMzimkhulu,Harding,Po and return on the same route	e,Cala, join R56 via I	Elliot, Ugie, Maclear, Mt. Fletcher Matatiele,
7.1.1.2.	Queenstow De-Aar, Bri	n Taxi Rank (Origin), Upington Taxi Rank (D n taxi rank along N6 join R56 via Sterkstroor xtown, Prieska,Grobelaar Shoop to Uppingto ,Colesburg to Uppington taxi rank and return	n, Molteno,Steynsbu on taxi rank or along l	rg, middleburg, Colesburg,turn to Hannover,
7.1.1.3.	Queenstow	n Taxi Rank (Origin), Umtata Main Rank (De n taxi rank along N6 join R61 via Cofimvaba orth, Idutywa to Umtata taxi rank and back or	, join Tsomo Road, v	1394(30012K30014B10219230)From ia Ngqamakwe to Ndabakazi junction join N2
7.1.1.4.	Queenstow	n Taxi Rank (Origin), Bloemfontein (Destinat n taxi rank along N6 via Jamestown, Aliwal N rank drop and pickup and return on the sam	Noth Rouxville ,Smith	
7.1.1.5.		n (Origin), Queenstown (Destination) - ecbro g Victoria Road to Mlungisi and return.	chd108(3100HT310	0HT00046119)From authorized Queenstown
7.1.1.6.		n (Origin), llinge (Queenstown) (Destination) n rank, along N6 to Lessyton, Ezibeleni and		0HT320AGM00046120)From authorized
7.1.1.7.		n (Origin), Thornhill (Tsolwana Rural) (Destir n Rank, along R61 to Thornhill Rank and ret		0(3100HT3200IJ10046121)From authorized
7.1.1.8.		n (Origin), Whittlesea/Sada (Destination) - e n Rank, along N6, join R67 to authorized Wh		
7.1.1.9.		n (Origin), Cofimvaba (Destination) - ecbrccł g N6, join R61 to Cofimvaba Rank and return		910046123)From authorized Queenstown
7.1.1.1		n (Origin), Butterworth (Destination) - ecbrcc g N6, along R61, join Tsomo Raod via Nqam eturn.		
7.1.1.1		n (Origin), Tarkastad (Destination) - ecbrcch g R61 to Tarkastad and return.	d114(3100HT3100K	J10046125)From authorized Queenstown
7.1.1.1		n (Origin), Cradock (Destination) - ecbrcchd <sup>.</sup> g R61 via Tarkastad to Cradock and return.	115(3100HT31003H <sup>-</sup>	10046126)From authorized Queenstown
7.1.1.1		n (Origin), King Williams Town (Destination) n Rank, along N6 to Stutterheim, join R346 t		
7.1.1.1		n (Origin), Mdantsane (East London) (Destin n Rank, along N6 to Stutterheim, join R346 t		7(3100HT3204IW10046128)From authorized n, along N2 to authorized Mdantsane Rank
7.1.1.1				04U10046129)From authorized Queenstown k Road to authorized East London Rank and
7.1.1.1		n (Origin), Lady Frere (Destination) - ecbrcch g N6, join R396 to authorized Lady Frere Rai		3C10046130)From authorized Queenstown

- 7.1.1.1 Queenstown (Origin), Dordrecht (Destination) ecbrcchd120(3100HT31004H10046131)From authorized Queenstown Rank, along R392 to authorized Dordrecht Rank and return.
- 7.1.1.1 Queenstown (Origin), Sterkstroom (Destination) ecbrcchd121(3100HT3100K210046132)From authorized Queenstown Rank, along N6, join R56 to authorized Sterkstroom Rank and return.
- 7.1.1.1 Queenstown (Origin), Steynsburg (Destination) ecbrcchd122(3100HT3100K310046133)From authorized Queenstown Rank, along N6, join R56 via Molteno to authorized Steynsburg Rank and return.
- 7.1.1.2 Queenstown (Origin), Burgersdorp (Destination) ecbrcchd123(3100HT31002C10046134)From authorized Queenstown Rank, along N6, join R56 to Molteno, along R397 to authorized Burgersdorp Rank and return.
- 7.1.1.2 Queenstown (Origin), Port Elizabeth (Destination) ecbrcchd124(3100HT3100NP10046135)From authorized Queenstown Rank, along N6 to R61, along R61 to R67, along R67 via Whittlesea, join N2 via Grahamstown to authorized Port Elizabeth Rank and return.
- 7.1.1.2 Queenstown Taxi Rank (Origin), Cala (Destination) ecbrcchd1390(30012K31002G10219225)From authorised Queenstown taxi rank along N6 join R396 via Lady Frere to Cala taxi rank Mtata road drop and pickup and return on the same route
- 7.1.1.2 Queenstown Taxi Rank (Origin), Cape Town Taxi Rank(Cape Town) (Destination) ecbrcchd1391(30012K4000WB10219226)From authorised Queenstown taxi rank join R61 via Tarkastad,Cradock,join N9 via Graaf-Reinet,Aberdeen,turn right and join R61 via Beaufort West,join N1 via Laingsburg,Worcester, Wellington,Paarl,Durbanville,Milnerton,Kraaifontein,Kuilsriver,Stellenbosch,or via Fort Beaufort,Grahamstown,on N2,via Port Elizaneth,Humansdorp,Plettenbergbay,Swellendam,join,R318 via Montagu,Robertson,Aston, Villiersdorp,Caledon,join N2 via Cansbaai, Hermanus, Grabouw,Somerset West,Strand,Ceres,Wellington,Bolalnd areas, Khayelitsha taxi rank drop and pickup,Nyanga taxi rank drop Phillip taxi rank drop,Langa taxi rank drop or join R367 via Molteno,Burgersdorp,Bethuli,join N1 via Richmond,Middleburg join N10 via Hannover,De Aar,Beaufort West to Cape Town Down Station drop and pickup and return on the same route or from ?Queenstown taxi rand alongN6 via Stutterhem join R346 to King Williamstown, along N2 via Port Elizabeth,Mosselbay and Mosselbay and Somerset West to Cape Town Down Station taxi rank drop and pickup and return on the same route
- 7.1.1.2 Queenstown Taxi Rank (Origin), Witbank (Destination) ecbrcchd1396(30012K8100MX10219233)From Queenstown taxi rank,along N6 via Jamestown,Aliwal North,Rouxvile,join Smithfield,Reddersburg,Bloemfontein,drop and pickup at Baston Square taxi or join N8 via Kimberly,join N1 via Ventersburg,Kroonstad,or join R26 via Zastron,Wepener,join N1 via Ventersburg,Kroonstad,or join R26 via Zastron,Wepener,join R30 via Virginia,Welkom,Odendaalsrus,Bothaville,Orkney,Stillfontein,Klerksdorp,Ventersdorp,Rustenburg,or via Potchefstroom,Sasolburg,Sebokeng,Vanderbylpark,Litchenburg,Swartruggen,or take R26 via Hobhouse,LadyBrand,Ficksburg,Bethlehem,Harrismith,Vrede,Standerton,Ermelo,take N17,via Batplas,Barberton,Bethal,Secunda drop and pickup at Secunda taxi rank,join R35 via Middleburg,Nelsprui,or join R26 via,Hobhouse,Tweespruit, join R705 via Senekal,Petrustein,Helbron,Vereeniging,Meyerton,Alberton,Germiston,Boksburg,Benoni, Brakpan,Springs,Kempton Park,Tembisa,Sandton,Randburg,Krugersdorp,Roodepoort,Randfontein,Johannesburg,drop and pickup, at Park Station,Soweto,Bekkersdaal,Carltonvile,Rustenburg,Marikana, Brits,Garankuwa,Mabopane,Temba,Warmbath,Modimolle, Polokwane,Musina,or join N4 via Komatipoort to Witbank Ulda Road taxi rank drop and pickup and return on the same route
- 7.1.1.2 Queenstown (Origin), George (Destination) ecbrcchd125(3100HT41006410046136)From authorized Queenstown Rank, along N6 to R61, along R61 to R67, along R67 via Whittlesea, join N2 via Grahamstown, Port Elizabeth and Knysna to authorized George Rank and return.
- 7.1.1.2 Queenstown (Origin), George (Destination) ecbrcchd126(3100HT41006410046137)From authorized Queenstown Rank, along N6, along R61 via Cradock, join N9, along N9 via Graaff Reinet and Uniondale, join N12, along N12 to authorized George Rank and return.
- 7.1.1.2 Queenstown (Origin), Mosselbay (Destination) ecbrcchd127(3100HT4100EE10046139)From authorized Queenstown Rank, along N6 to R61, along R61 to R67, along R67 via Whittlesea, join N2 via Grahamstown, Port Elizabeth and George to authorized Mosselbay Rank and return.
- 7.1.1.2 Queenstown (Origin), Mosselbay (Destination) ecbrcchd128(3100HT4100EE10046140)From authorized Queenstown Rank, along N6, along R61 via Cradock, join N9, along N9 via Graaff Reinet and Uniondale, join N12, along N12 to George, along N2 to authorized Mosselbay Rank and return.
- 7.1.1.2 Queenstown (Origin), Cape Town CBD (City of Cape Town) (Destination) ecbrcchd129(3100HT4209SS10046141)From authorized Queenstown Rank, along N6, join R61, join R67 via Whittlesea, join N2 via Grahamstown and Somerset West to authorized Cape Town Rank and return.
- 7.1.1.3 Queenstown (Origin), Cape Town CBD (City of Cape Town) (Destination) ecbrcchd130(3100HT4209SS10046142)From

authorized Queenstown Rank, along N6, join R61 via Cradock, join N9 via Graaff-Reinet and Uniondale, join N12 to Geoge, along N2 via Mossel Bay and Somerset West to authorized Cape Town Rank and return.

- 7.1.1.3 Queenstown (Origin), Cape Town CBD (City of Cape Town) (Destination) ecbrcchd131(3100HT4209SS10046143)From authorized Queenstown Rank, along N6, join R61 via Cradock, join N9 to Aberdeen, along R61 to Beaufort West, along N1 via Laingsburg and Paarl to authorized Cape Town Rank and return.
- 7.1.1.3 Queenstown (Origin), Sterkspruit (Destination) ecbrcchd132(3100HT3100K110046144)From authorized Queenstown Rank, along N6 via Jamestown to Aliwal North, along R58, along R392 via Herschel to authorized Sterkspruit Rank and return.
- 7.1.1.3 Queenstown (Origin), Welkom (Destination) ecbrcchd133(3100HT7100MF10046145)From authorized Queenstown Rank, along N6 via Aliwal North to Bloemfontein, along R30 via Theunissen to authorized Welkom Rank and return.
- 7.1.1.3 Queenstown (Origin), Johannesburg Other (Johannesburg South) (Destination) ecbrcchd134(3100HT12059J10046147)From authorized Queenstown Rank, along N6 via Aliwal North and Smithfield, join the N1 and bypass Bloemfontein, along N1 via Kroonstad and the Kroonval Toll Gate to authorized Johannesburg Rank and return.
- 7.1.1.3 Queenstown (Origin), Johannesburg Other (Johannesburg South) (Destination) ecbrcchd135(3100HT12059J10046148)From authorized Queenstown Rank, along N6 via Aliwal North to Bloemfontein, along R30 via Theunissen and Orkney to Klerksdorp, along N12 via Potchefstroom to authorized Johannesburg Rank and return.
- 7.1.1.3 Queenstown (Origin), Umtata (Destination) ecbrcchd136(3100HT3100LI10046149)From authorized Queenstown Rank, along N6, along R61, join Tsomo Raod via Nqamakwe to Ndabakazi junction, join N2, join Tsomo Raod via Nqamakwe to Ndabakazi junction, join N2 via Butterworth to authorized Umtata Rank and return.
- 7.1.1.3 Queenstown (Origin), Umtata (Destination) ecbrcchd137(3100HT3100LI10046150)From authorized Queenstown Rank, along N6, along R61 via Cofimvaba and Engcobo to authorized Umtata Rank and return.
- 7.1.1.3 Queenstown (Origin), Durban CBD (Durban Metro) (Destination) ecbrcchd138(3100HT2206LS10046151)From authorized Queenstown Rank, along N6, along R61 via Cofimvaba to Umtata, along N2 via Qumbu and Mount Frere, bypassing Kokstad, along R56 via Umzimkulu and Pietermaritzburg, along N3 to authorized Durban Rank and return.

1) AOECCHLB16874 2) M L Bottoman 6104285743088	<ol> <li>P O BOX 4, ENGCOBO, ENGCOBO, 5050 United</li></ol>
6	Engcobo Taxi Association
<ul><li>4) not available New OL</li><li>6)</li></ul>	5) 1 x 15 (Seating) Gazette Number: QTN202001 (20 Feb 2020)

7.1.) Proposed List of Routes

7.1.1.) Minibus taxi-type service

- 7.1.1.1. Engcobo (Origin), Kokstad (Destination) ecbrcchd238(31005D21009Z10047010)Passengers and their personal effects from Ngcobo join R61 to Umthatha join N2 to Tsolo, Qumbu, Mt'Frere, Mt' Ayliff, Kokstad, Mgababa and return
- 7.1.1.2. Engcobo (Origin), Paarl (Destination) ecbrcchd239(31005D4100GH10047011)From Ngcobo taxi rank join R61 to Tsomo, Cofimvaba, Queenstown, Tarkatad, Cradock, Graafreinet, Arbedeen, Beaufort West, Lynsburg, Toiseriver, Wocester, Paarl and return
- 7.1.1.3. Engcobo (Origin), Cape Town CBD (City of Cape Town) (Destination) ecbrcchd240(31005D4209SS10047012)From Ngcobo taxi rank join R61 to Umthatha via Mqanduli, join N2 to Idutywa, Butterworth, East London, King Williams'town, Grahamstown, Port Elizabeth, Cape Town and return.
- 7.1.1.4. Engcobo (Origin), Bizana (Destination) ecbrcchd241(31005D31001F10047013)From Ngcobo taxi rank join R61 to Umthatha Lebode, Ngqeleni, Port St Johns, Flagstaff, Bizana and return
- 7.1.1.5. Engcobo (Origin), Pretoria (Destination) ecbrcchd242(31005D1100HM10047014)From Ngcobo taxi rank join N1 to Bloemfontein, Germiston, Johannesburg, Pretoria and return.
- 7.1.1.6. Engcobo (Origin), JOHANNESBURG PARK CITY MAIN TAXI RANK (Destination) ecbrcchd2442(31005D1001S010200559)From Engcobo via Elliot, Barkly East, Lady Grey, Sterkspruit, Zastron, Wepener, Hobhouse, Tweespruit, Verkeerdevlei, join N1 via Lady Brand, Clocolan, Wellington, Senekal, Heilbron, Sasolburg, Vereeniging, Natalspruit, Germiston, Voslorus, Daveyton, Witbank or via Indwe, Dordrecht, Jamestown, Aliwal North, Rouxville, Smithfield, Redersburg, Bloemfontein, join N1 via Wynburg, Ventersburg, Kroonstad, Pretoria, Polokwane, or via Brandfort, Theunissen, Welkom, Virginia, Orkney, Klerksdorp, Ventersdorp, Rustenburg, Northern, Thabazimbi, Liphalele, or via Parys, Fochville Carletonville to Johannesburg and return either way

- 7.1.1.7. Engcobo (Origin), Pietermaritzburg (PMB/Msunduzi) (Destination) ecbrcchd243(31005D22068T10047015)From Ngcobo taxi rank join R61 to Umthatha join N2 to Umzimkhulu join R56 to Matatiele, Mt'Fletcher, Ixhopo, Richmond, Pietermaritzburg and return
- 7.1.1.8. Engcobo (Origin), Welkom (Via Point 1), Rustenburg (Via Point 2), Klerksdorp (Destination) ecbrcchd244(31005D61009S10047016)From Ngcobo taxi rank join R30 to Welkom, Rusternburg, Klerksdorp and return on the same route
- 7.1.1.9. Engcobo (Origin), Durban Taxi Rank (Destination) ecbrcchd2440(31005D20018410200557)From Engcobo Taxi Rang towards Mqanduli via Idutywa, Port St Johns, Lusikisiki, Flagstaff, Bizana, Port Edward or via Bulwa, Underberg, Bethlehem, Villiers, Standerton or towards Umtata via Tsolo Qumbu, Mount Frere, Mount Ayliff, Kokstad, Umzimkulu, Ixopo, Pietermaritzburg or via Portshepston to Durban and return either way.
- 7.1.1.1 Engcobo (Origin), Cape Town Taxi Rank(Cape Town) (Destination) ecbrcchd2441(31005D4000WB10200558)From Engcobo Taxi Rank via Tsomo, Cofimvaba, Queenstown, take R61 via Tarkastad, Cradock join Graaff-Reinet, Aberdeen, Bloemfontein, Leeu-Gamka, Laingsburg, Toiseriver, Worcester, Paarl take N6 via Cathcart, Stutterheim, King William's Town, East London, Port Alfred, Alexandria, or join R67 via Whittlesea, Fort Beaufort, Grahamstown, join N2 via Port Elizabeth, Humansdorp, Plettenberg bay, Knysna, Wilderness, George, Mosselbay, Riversdale, Heideberg, Swellendam via Montagu or join R72 via Durbanville, Bellville, Milnerton, Kraaifontein, Kuilsriver, Stellenbosch join N2 via Caledon, Campsbay, Grabouw, Somerset west, Strand or join R397 via Molteno, Burgersdorp, Bethuli, Steynsberg, Middleburg or join N9 via Willowmore, Uniondale join N12 via Oudtshoorn, join R62 via Ladysmith, via Ceres, Wellington, Boland area, Khayelitsha, Nyanga, Phillipi, Langa to Cape Town and return either way.

1) AOECCHLB16874 2) T.J Mafuna 4609145487082 8	3) P O Box 481, QUEENSTOWN, QUEENSTOWN, 5320 QUEENSTOWN UNCEDO TAXI ASSOCIATION
4) not available New OL	5) 1 x 13 (Seating)
6)	Gazette Number: QTN202001 (20 Feb 2020)

7.1.) Proposed List of Routes

7.1.1.) Minibus taxi-type service

- 7.1.1.1. Queenstown (Origin), Durban CBD (Durban Metro) (Destination) ecbrcchd138(3100HT2206LS10046151)From authorized Queenstown Rank, along N6, along R61 via Cofimvaba to Umtata, along N2 via Qumbu and Mount Frere, bypassing Kokstad, along R56 via Umzimkulu and Pietermaritzburg, along N3 to authorized Durban Rank and return.
- 7.1.1.2. Queenstown (Origin), Thornhill (Tsolwana Rural) (Destination) ecbrcchd110(3100HT3200IJ10046121)From authorized Queenstown Rank, along R61 to Thornhill Rank and return.
- 7.1.1.3. Queenstown (Origin), Whittlesea/Sada (Destination) ecbrcchd111(3100HT3100MO00046122)From authorized Queenstown Rank, along N6, join R67 to authorized Whittlesea Rank and return.
- 7.1.1.4. Queenstown (Origin), Queenstown (Destination) ecbrcchd108(3100HT3100HT00046119)From authorized Queenstown Rank, along Victoria Road to Mlungisi and return.
- 7.1.1.5. Queenstown (Origin), Ilinge (Queenstown) (Destination) ecbrcchd109(3100HT320AGM00046120)From authorized Queenstown rank, along N6 to Lessyton, Ezibeleni and Ilinge and return.
- 7.1.1.6. Queenstown (Origin), Tarkastad (Destination) ecbrcchd114(3100HT3100KJ10046125)From authorized Queenstown Rank, along R61 to Tarkastad and return.
- 7.1.1.7. Queenstown (Origin), Cradock (Destination) ecbrcchd115(3100HT31003H10046126)From authorized Queenstown Rank, along R61 via Tarkastad to Cradock and return.
- 7.1.1.8. Queenstown (Origin), Cofimvaba (Destination) ecbrcchd112(3100HT31003910046123)From authorized Queenstown Rank, along N6, join R61 to Cofimvaba Rank and return.
- 7.1.1.9. Queenstown (Origin), Butterworth (Destination) ecbrcchd113(3100HT31002F10046124)From authorized Queenstown Rank, along N6, along R61, join Tsomo Raod via Nqamakwe to Ndabakazi junction, join N2 to authorized Butterworth Rank and return.
- 7.1.1.1 Queenstown (Origin), Umtata (Destination) ecbrcchd136(3100HT3100LI10046149)From authorized Queenstown Rank, along N6, along R61, join Tsomo Raod via Nqamakwe to Ndabakazi junction, join N2, join Tsomo Raod via Nqamakwe to Ndabakazi junction, join N2 via Butterworth to authorized Umtata Rank and return.
- 7.1.1.1 Queenstown (Origin), Umtata (Destination) ecbrcchd137(3100HT3100LI10046150)From authorized Queenstown Rank, along N6, along R61 via Cofimvaba and Engcobo to authorized Umtata Rank and return.

- 7.1.1.1 Queenstown (Origin), Johannesburg Other (Johannesburg South) (Destination) ecbrcchd134(3100HT12059J10046147)From authorized Queenstown Rank, along N6 via Aliwal North and Smithfield, join the N1 and bypass Bloemfontein, along N1 via Kroonstad and the Kroonval Toll Gate to authorized Johannesburg Rank and return.
- 7.1.1.1 Queenstown (Origin), Johannesburg Other (Johannesburg South) (Destination) ecbrcchd135(3100HT12059J10046148)From authorized Queenstown Rank, along N6 via Aliwal North to Bloemfontein, along R30 via Theunissen and Orkney to Klerksdorp, along N12 via Potchefstroom to authorized Johannesburg Rank and return.
- 7.1.1.1 Queenstown (Origin), Sterkspruit (Destination) ecbrcchd132(3100HT3100K110046144)From authorized Queenstown Rank, along N6 via Jamestown to Aliwal North, along R58, along R392 via Herschel to authorized Sterkspruit Rank and return.
- 7.1.1.1 Queenstown (Origin), Welkom (Destination) ecbrcchd133(3100HT7100MF10046145)From authorized Queenstown Rank, along N6 via Aliwal North to Bloemfontein, along R30 via Theunissen to authorized Welkom Rank and return.
- 7.1.1.1 Queenstown (Origin), Cape Town CBD (City of Cape Town) (Destination) ecbrcchd130(3100HT4209SS10046142)From authorized Queenstown Rank, along N6, join R61 via Cradock, join N9 via Graaff-Reinet and Uniondale, join N12 to Geoge, along N2 via Mossel Bay and Somerset West to authorized Cape Town Rank and return.
- 7.1.1.1 Queenstown (Origin), Cape Town CBD (City of Cape Town) (Destination) ecbrcchd131(3100HT4209SS10046143)From authorized Queenstown Rank, along N6, join R61 via Cradock, join N9 to Aberdeen, along R61 to Beaufort West, along N1 via Laingsburg and Paarl to authorized Cape Town Rank and return.
- 7.1.1.1 Queenstown (Origin), Mosselbay (Destination) ecbrcchd128(3100HT4100EE10046140)From authorized Queenstown Rank, along N6, along R61 via Cradock, join N9, along N9 via Graaff Reinet and Uniondale, join N12, along N12 to George, along N2 to authorized Mosselbay Rank and return.
- 7.1.1.1 Queenstown (Origin), Cape Town CBD (City of Cape Town) (Destination) ecbrcchd129(3100HT4209SS10046141)From authorized Queenstown Rank, along N6, join R61, join R67 via Whittlesea, join N2 via Grahamstown and Somerset West to authorized Cape Town Rank and return.
- 7.1.1.2 Queenstown (Origin), George (Destination) ecbrcchd126(3100HT41006410046137)From authorized Queenstown Rank, along N6, along R61 via Cradock, join N9, along N9 via Graaff Reinet and Uniondale, join N12, along N12 to authorized George Rank and return.
- 7.1.1.2 Queenstown (Origin), Mosselbay (Destination) ecbrcchd127(3100HT4100EE10046139)From authorized Queenstown Rank, along N6 to R61, along R61 to R67, along R67 via Whittlesea, join N2 via Grahamstown, Port Elizabeth and George to authorized Mosselbay Rank and return.
- 7.1.1.2 Queenstown (Origin), Steynsburg (Destination) ecbrcchd122(3100HT3100K310046133)From authorized Queenstown Rank, along N6, join R56 via Molteno to authorized Steynsburg Rank and return.
- 7.1.1.2 Queenstown (Origin), Burgersdorp (Destination) ecbrcchd123(3100HT31002C10046134)From authorized Queenstown Rank, along N6, join R56 to Molteno, along R397 to authorized Burgersdorp Rank and return.
- 7.1.1.2 Queenstown (Origin), Dordrecht (Destination) ecbrcchd120(3100HT31004H10046131)From authorized Queenstown Rank, along R392 to authorized Dordrecht Rank and return.
- 7.1.1.2 Queenstown (Origin), Sterkstroom (Destination) ecbrcchd121(3100HT3100K210046132)From authorized Queenstown Rank, along N6, join R56 to authorized Sterkstroom Rank and return.
- 7.1.1.2 Queenstown (Origin), East London (Destination) ecbrcchd118(3100HT31004U10046129)From authorized Queenstown Rank, along N6 via Stutterheim, join Northeast Expressway, along Fitzpatrick Road to authorized East London Rank and return.
- 7.1.1.2 Queenstown (Origin), Lady Frere (Destination) ecbrcchd119(3100HT3100BC10046130)From authorized Queenstown Rank, along N6, join R396 to authorized Lady Frere Rank and return.
- 7.1.1.2 Queenstown (Origin), King Williams Town (Destination) ecbrcchd116(3100HT31009P10046127)From authorized Queenstown Rank, along N6 to Stutterheim, join R346 to authorized King Williams Town Rank and return.
- 7.1.1.2 Queenstown (Origin), Mdantsane (East London) (Destination) ecbrcchd117(3100HT3204IW10046128)From authorized Queenstown Rank, along N6 to Stutterheim, join R346 to King Williams Town, along N2 to authorized Mdantsane Rank and return.
- 7.1.1.3 Queenstown Taxi Rank (Origin), Cape Town Taxi Rank(Cape Town) (Destination) ecbrcchd1391(30012K4000WB10219226)From authorised Queenstown taxi rank join R61 via Tarkastad,Cradock,join N9

via Graaf-Reinet,Aberdeen,turn right and join R61 via Beaufort West,join N1 via Laingsburg,Worcester, Wellington,Paarl,Durbanville,Milnerton,Kraaifontein,Kuilsriver,Stellenbosch,or via Fort Beaufort,Grahamstown,on N2,via Port Elizaneth,Humansdorp,Plettenbergbay,Swellendam,join Wilderness,Geoge,Mosselbay,riverdale,Heidelberg,Swellendam,join,R318 via Montagu,Robertson,Aston, Villiersdorp,Caledon,join N2 via Cansbaai, Hermanus, Grabouw,Somerset West,Strand,Ceres,Wellington,Bolalnd areas, Khayelitsha taxi rank drop and pickup,Nyanga taxi rank drop Phillip taxi rank drop,Langa taxi rank drop or join R367 via Molteno,Burgersdorp,Bethuli,join N1 via Richmond,Middleburg join N10 via Hannover,De Aar,Beaufort West to Cape Town Down Station drop and pickup and return on the same route or from ?Queenstown taxi rand alongN6 via Stutterhem join R346 to King Williamstown, along N2 via Port Elizabeth,Mosselbay and Mosselbay and Somerset West to Cape Town Down Station taxi rank drop and pickup and return on the same route

- 7.1.1.3 Queenstown Taxi Rank (Origin), Durban Taxi Rank (Destination) ecbrcchd1392(30012K20018410219227)From Queenstown taxi rank along N6 join R396 via Lsdy Frere,Cala, join R56 via Elliot,Ugie, Maclear, Mt.Fletcher Matatiele, Cederville,Kokstad,join R56 via UMzimkhulu,Harding,Port Shepstone,Richmond and Durban,Brook street taxi rank drop and pickup and return on the same route
- 7.1.1.3 Queenstown Taxi Rank (Origin), Cala (Destination) ecbrcchd1390(30012K31002G10219225)From authorised Queenstown taxi rank along N6 join R396 via Lady Frere to Cala taxi rank Mtata road drop and pickup and return on the same route
- 7.1.1.3 Queenstown (Origin), Port Elizabeth (Destination) ecbrcchd124(3100HT3100NP10046135)From authorized Queenstown Rank, along N6 to R61, along R61 to R67, along R67 via Whittlesea, join N2 via Grahamstown to authorized Port Elizabeth Rank and return.
- 7.1.1.3 Queenstown (Origin), George (Destination) ecbrcchd125(3100HT41006410046136)From authorized Queenstown Rank, along N6 to R61, along R61 to R67, along R67 via Whittlesea, join N2 via Grahamstown, Port Elizabeth and Knysna to authorized George Rank and return.
- 7.1.1.3 Queenstown Taxi Rank (Origin), Bloemfontein (Destination) ecbrcchd1395(30012K71001G10219231)From Queenstown taxi rank along N6 via Jamestown, Aliwal Noth Rouxville ,Smithfield ,Reddersburg to Bloemfontein Bastioin Square taxi rank drop and pickup and return on the same route
- 7.1.1.3 Queenstown Taxi Rank (Origin), Witbank (Destination) ecbrcchd1396(30012K8100MX10219233)From Queenstown taxi rank,along N6 via Jamestown,Aliwal North,Rouxvile,join Smithfield,Reddersburg,Bloemfontein,drop and pickup at Baston Square taxi or join N8 via Kimberly,join N1 via Ventersburg,Kroonstad,or join R26 via Zastron,Wepener,join N1 via Ventersburg,Kroonstad,or join R26 via Zastron,Wepener,join R702 via Dewersdorp,or via Brandford, Theunissen,join R30 via Virginia,Welkom,Odendaalsrus,Bothaville,Orkney,Stillfontein,Klerksdorp,Ventersdorp,Rustenburg,or via Potchefstroom,Sasolburg,Sebokeng,Vanderbylpark,Litchenburg,Swartruggen,or take R26 via Hobhouse,LadyBrand,Ficksburg,Bethlehem,Harrismith,Vrede,Standerton,Ermelo,take N17,via Batplas,Barberton,Bethal,Secunda drop and pickup at Secunda taxi rank,join R35 via Middleburg,Nelsprui,or join R26 via,Hobhouse,Tweespruit, join R705 via Senekal,Petrustein,Helbron,Vereeniging,Meyerton,Alberton,Germiston,Boksburg,Benoni, Brakpan,Springs,Kempton Park,Tembisa,Sandton,Randburg,Krugersdorp,Roodepoort,Randfontein,Johannesburg,drop and pickup, at Park Station,Soweto,Bekkersdaal,Carltonvile,Rustenburg,Marikana, Brits,Garankuwa,Mabopane,Temba,Warmbath,Modimolle, Polokwane,Musina,or join N4 via Komatipoort to Witbank Ulda Road taxi rank drop and pickup and return on the same route
- 7.1.1.3 Queenstown Taxi Rank (Origin), Upington Taxi Rank (Destination) ecbrcchd1393(30012K9001BT10219229)From Queenstown taxi rank along N6 join R56 via Sterkstroom, Molteno,Steynsburg, middleburg, Colesburg,turn to Hannover, De-Aar, Brixtown, Prieska,Grobelaar Shoop to Uppington taxi rank or along N6 join R61 via Tarkastad,Cradock Middleburg,Colesburg to Uppington taxi rank and return on the same route
- 7.1.1.3 Queenstown Taxi Rank (Origin), Umtata Main Rank (Destination) ecbrcchd1394(30012K30014B10219230)From Queenstown taxi rank along N6 join R61 via Cofimvaba, join Tsomo Road, via Ngqamakwe to Ndabakazi junction join N2 via Butterworth, Idutywa to Umtata taxi rank and back on the same route

1) AOECCHLB16875	2) MZUKISI ERNEST NDZINDE	3) P.O. BOX 468, WHITTLESEA, WHITTLESEA, 53	60
0	7102265648086	WHITTLESEA UNCEDO SERVICE TAXI	
		ASSOCIATION	
<ol><li>not available</li></ol>	New OL	5) 1 x 13 (Seating)	
6)		Gazette Number: QTN202001 (20 Feb 2020)	

7.1.) Proposed List of Routes

7.1.1.) Minibus taxi-type service

7.1.1.1. Whittlesea/Sada (Origin), Whittlesea/Sada (Destination) - ecbrcchd215(3100MO3100MO00046238)From authorized Whittlesea Rank, along R67 to Sada and Ekuphumleni and return.

- 7.1.1.2. Whittlesea/Sada (Origin), Lady Frere (Destination) ecbrcchd216(3100MO3100BC10046239)From authorized Whittlesea Rank, along R67, join R61 to Queenstown, along R396 to authorized Lady Frere Rank and return.
- 7.1.1.3. Whittlesea/Sada (Origin), Butterworth (Destination) ecbrcchd217(3100MO31002F10046240)From authorized Whittlesea Rank, along R67, join R345 to Cathcart, along R351, join R61 via Tsomo and Nqamakwe, join N2 to authorized Butterworth Rank and return.
- 7.1.1.4. Whittlesea/Sada (Origin), East London (Destination) ecbrcchd218(3100MO31004U10046241)From authorized Whittlesea Rank, along R67, join R345 to Cathcart, along N6, join Northeast Expressway to authorized East London Rank and return.
- 7.1.1.5. Whittlesea/Sada (Origin), Fort Beaufort (Destination) ecbrcchd219(3100MO31005Q10046242)From authorized Whittlesea Rank, along R67 to authorized Fort Beaufort Rank and return.
- 7.1.1.6. Whittlesea/Sada (Origin), Grahamstown (Destination) ecbrcchd220(3100MO31006E10046243)From authorized Whittlesea Rank, along R67 via Fort Beaufort, join N2 to authorized Grahamstown Rank and return.
- 7.1.1.7. Whittlesea/Sada (Origin), George (Destination) ecbrcchd222(3100MO41006410046244)From authorized Whittlesea Rank, along R67, join R61 via Cradock, join N9, along N9 via Graaff Reinet and Uniondale, join N12, along N12 to authorized George Rank and return.
- 7.1.1.8. Whittlesea/Sada (Origin), George (Destination) ecbrcchd221(3100MO41006410046245)From authorized Whittlesea Rank, along R67 via Fort Beaufort, join N2 via Grahamstown, Port Elizabeth and Knysna to authorized George Rank and return.
- 7.1.1.9. Whittlesea (Hewu) (Origin), Cape Town Taxi Rank(Cape Town) (Destination) ecbrccd503(3001DS4000WB10201388)From Whittlesea Taxi Rank via Queenstown join R61 via Tarkastad, Cradock, join N9 via Graaff-Reinet, Aberdeen, turn right and join R61 via Beaufort West, join N1 via Laingsburg, Worcester, Wellington, Paarl, Durbanville, Milnerton, Kraaifontein, Kuilsriver, Stellenbosch, or via Fort Beaufort, Grahamstown join N2 via Port Elizabeth, Humansdorp, Plettenbergbay, Knysna, Wilderness, George, Mosselbay, Riversdale, Heidelberg, Swellendam, join R318 via Montagu, Robertson, Ashton, Villersdorp, Caledon, join N2 via Cansbaai, Hermanus, Grabouw, Somerset West, Strand, Ceres, Wellington, Boland Areas, Khayelitsha, Nyanga, Phillipi, Langa or join R397 via Molteno, Burgersdorp, Bethuli, join N1 via Richmond, Middleburg join N10 via Hannover, join N1 via Richmond, De Aar, Beaufort West to Cape Town and return either way on the same route.
- 7.1.1.1 Whittlesea (Hewu) (Origin), Durban Taxi Rank (Destination) ecbrccd501(3001DS20018410201386)From Whittlesea Taxi Rank join R66 via Queenstown, join R392 via Dordrecht, Maclear, Tsolo, join N2, join R61 via Cofimvaba, Engcobo, Umtata, Tsomo, Ngqamakwe, Ndabakazi, join N2 via Butterworth, Idutywa, Tsolo, Qumbu, Mount Frere, Mount Ayliff, Kokstad, join R56 via UMzimkhulu, Harding, Port Shepstone, Umzinto, Ixopo, Amanzimtoti, Isipingo, Umlazi, via Richmond, Pietermaritzburg to Durban and return either way on the same routes.
- 7.1.1.1 Whittlesea (Hewu) (Origin), MESSINA TAXI RANK (Destination) ecbrccd502(3001DS5001CQ10201387)From Whittlesea Taxi Rank join R67 via Queenstown, join N6 via Jamestown, Aliwal North, Rouxville, Smithfield, Reddersburg, Bloemfontein, join N1 via Ventersburg, Kroonstad or join R26 via Zastron, Wepener, join R702 via Dewetsdorp, or via Branford, Theunissen, join R30 via Virginia, Welkom, Odendaalsrus, Bothaville, Orkney, Stilfontein, Klerksdorp, Ventersdorp, Rustenburg or via Potchefstroom, Sasolburg, Sebokeng, Vandebylpark, Lichtenburg, Swartruggens, or take R26 via Hobhouse, Ladybrand, Ficksburg, Fouriesburg, Bethlehem, Harrismith, Vrede, Standerton, Ermelo, take N17 via Batplas, Barberton, Bethal, Secunda, join R35 via Middelburg, Nelspruit, or join R26 via Hobhouse, Tweespruit, join R707 via Senekal, Petrustein, Helbron, Vereeniging, Meyerton, Alberton, Germiston, Boksburg, Benoni, Brakpan, Springs, Kempton Park, Tembias, Sandton, Randburg, Krugersdorp, Roodepoort, Randfontein, Johannesburg, Soweto, Westonaria, Carletonville, Rustenburg, Marikana, Britz, Garankuwa, Mabopane, Themba, Wambath, Modimolle, Polokwane to Musina and return either way on the same route.
- 7.1.1.1 Whittlesea (Uncedo) (Origin), Queenstown Taxi Rank (Destination) ecbrccd511(30012K3100MO00138503)From authorized Whittlesea rank joining R61 to authorized Queenstown rank off-loading and loading passengers on designated taxi stops enroute to the destination and return the same route backwards WITHOUT Loading enroute.
- 7.1.1.1 Whittlesea (Uncedo) (Origin), King Williams Town (Destination) ecbrccd512(3001DU31009P10138505)From authorized Whittlesea rank, along R67 join R345 towards Carthcart turn right and join N6 towards Stutterheim turn right and join R346 to authorized King William's Town rank ONLY off-loading passengers on demarcated taxi stops WITHOUT loading enroute to the destination and return the same route backwards
- 7.1.1.1 Whittlesea/Sada (Origin), Umtata (Destination) ecbrcchd225(3100MO3100LI10046248)From authorized Whittlesea Rank, along R67, join R345 to Cathcart, along R351, join R61 via Engcobo to authorized Umtata Rank and return.
- 7.1.1.1 Whittlesea/Sada (Origin), Cape Town CBD (City of Cape Town) (Destination) ecbrcchd223(3100MO4209SS10046246)From authorized Whittlesea Rank, along R67, join R61 via Cradock, join N9, along N9 via Graaff Reinet and Uniondale, join N12 towards George, join N2 towards Mosselbay, Somerset West to authorized Cape Town Rank ONLY off-loading on demarcated taxi stops WITHOUT loading and return the same route

backwards.

- 7.1.1.1 Whittlesea/Sada (Origin), Umtata (Destination) ecbrcchd224(3100MO3100LI10046247)From authorized Whittlesea Rank, along R67, join R345 to Cathcart, join R351, along R61, join Tsomo Raod via Nqamakwe to Ndabakazi junction, join N2, join Tsomo Raod via Nqamakwe to Ndabakazi junction, join N2 via Butterworth to authorized Umtata Rank and return.
- 7.1.1.1 Whittlesea/Sada (Origin), PARK CITY MAIN TAXI RANK (Johannesburg) (Destination) ecbrcch510(3100MO1000Z710138491)From authorized whittlesea rank along R67 join R61 towards Queenstown and join N6 towards James town, Alwal North, Rouxville,Smithfield, Reddersburg, bypass Bloemfontein join N1 towards Kroonstad to authorized rank in Johannesburg ONL off-loading WITHOUT loadind enroute and return the same rooute backwards

1) AOECCHLB16875 2) MZUKISI ERNEST NDZINDE 1 7102265648086	3) P.O. BOX 468, WHITTLESEA, WHITTLESEA, 5360 WHITTLESEA UNCEDO SERVICE TAXI ASSOCIATION
<ul><li>4) not available New OL</li><li>6)</li></ul>	5) 1 x 21 (Seating) Gazette Number: QTN202001 (20 Feb 2020)

7.1.) Proposed List of Routes

- 7.1.1.) Minibus taxi-type service
- 7.1.1.1. Whittlesea/Sada (Origin), PARK CITY MAIN TAXI RANK (Johannesburg) (Destination) ecbrcch510(3100MO1000Z710138491)From authorized whittlesea rank along R67 join R61 towards Queenstown and join N6 towards James town, Alwal North, Rouxville,Smithfield, Reddersburg, bypass Bloemfontein join N1 towards Kroonstad to authorized rank in Johannesburg ONL off-loading WITHOUT loadind enroute and return the same rooute backwards
- 7.1.1.2. Whittlesea/Sada (Origin), Umtata (Destination) ecbrcchd224(3100MO3100L110046247)From authorized Whittlesea Rank, along R67, join R345 to Cathcart, join R351, along R61, join Tsomo Raod via Nqamakwe to Ndabakazi junction, join N2, join Tsomo Raod via Nqamakwe to Ndabakazi junction, join N2 via Butterworth to authorized Umtata Rank and return.
- 7.1.1.3. Whittlesea/Sada (Origin), Umtata (Destination) ecbrcchd225(3100MO3100LI10046248)From authorized Whittlesea Rank, along R67, join R345 to Cathcart, along R351, join R61 via Engcobo to authorized Umtata Rank and return.
- 7.1.1.4. Whittlesea (Uncedo) (Origin), King Williams Town (Destination) ecbrccd512(3001DU31009P10138505)From authorized Whittlesea rank, along R67 join R345 towards Carthcart turn right and join N6 towards Stutterheim turn right and join R346 to authorized King William's Town rank ONLY off-loading passengers on demarcated taxi stops WITHOUT loading enroute to the destination and return the same route backwards
- 7.1.1.5. Whittlesea (Uncedo) (Origin), Queenstown Taxi Rank (Destination) ecbrccd511(30012K3100MO00138503)From authorized Whittlesea rank joining R61 to authorized Queenstown rank off-loading and loading passengers on designated taxi stops enroute to the destination and return the same route backwards WITHOUT Loading enroute.
- 7.1.1.6. Whittlesea (Hewu) (Origin), MESSINA TAXI RANK (Destination) ecbrccd502(3001DS5001CQ10201387)From Whittlesea Taxi Rank join R67 via Queenstown, join N6 via Jamestown, Aliwal North, Rouxville, Smithfield, Reddersburg, Bloemfontein, join N1 via Ventersburg, Kroonstad or join R26 via Zastron, Wepener, join R702 via Dewetsdorp, or via Branford, Theunissen, join R30 via Virginia, Welkom, Odendaalsrus, Bothaville, Orkney, Stilfontein, Klerksdorp, Ventersdorp, Rustenburg or via Potchefstroom, Sasolburg, Sebokeng, Vandebylpark, Lichtenburg, Swartruggens, or take R26 via Hobhouse, Ladybrand, Ficksburg, Fouriesburg, Bethlehem, Harrismith, Vrede, Standerton, Ermelo, take N17 via Batplas, Barberton, Bethal, Secunda, join R35 via Middelburg, Nelspruit, or join R26 via Hobhouse, Tweespruit, join R707 via Senekal, Petrustein, Helbron, Vereeniging, Meyerton, Alberton, Germiston, Boksburg, Benoni, Brakpan, Springs, Kempton Park, Tembisa, Sandton, Randburg, Krugersdorp, Roodepoort, Randfontein, Johannesburg, Soweto, Westonaria, Carletonville, Rustenburg, Marikana, Britz, Garankuwa, Mabopane, Themba, Wambath, Modimolle, Polokwane to Musina and return either way on the same route.
- 7.1.1.7. Whittlesea (Hewu) (Origin), Cape Town Taxi Rank(Cape Town) (Destination) ecbrccd503(3001DS4000WB10201388)From Whittlesea Taxi Rank via Queenstown join R61 via Tarkastad, Cradock, join N9 via Graaff-Reinet, Aberdeen, turn right and join R61 via Beaufort West, join N1 via Laingsburg, Worcester, Wellington, Paarl, Durbanville, Milnerton, Kraaifontein, Kuilsriver, Stellenbosch, or via Fort Beaufort, Grahamstown join N2 via Port Elizabeth, Humansdorp, Plettenbergbay, Knysna, Wilderness, George, Mosselbay, Riversdale, Heidelberg, Swellendam, join R318 via Montagu, Robertson, Ashton, Villersdorp, Caledon, join N2 via Cansbaai, Hermanus, Grabouw, Somerset West, Strand, Ceres, Wellington, Boland Areas, Khayelitsha, Nyanga, Phillipi, Langa or join R397 via Molteno, Burgersdorp, Bethuli, join N1 via Richmond, Middleburg join N10 via Hannover, join N1 via Richmond, De Aar, Beaufort West to Cape Town and return either way on the same route.
- 7.1.1.8. Whittlesea (Hewu) (Origin), Durban Taxi Rank (Destination) ecbrccd501(3001DS20018410201386)From Whittlesea

Taxi Rank join R66 via Queenstown, join R392 via Dordrecht, Maclear, Tsolo, join N2, join R61 via Cofimvaba, Engcobo, Umtata, Tsomo, Ngqamakwe, Ndabakazi, join N2 via Butterworth, Idutywa, Tsolo, Qumbu, Mount Frere, Mount Ayliff, Kokstad, join R56 via UMzimkhulu, Harding, Port Shepstone, Umzinto, Ixopo, Amanzimtoti, Isipingo, Umlazi, via Richmond, Pietermaritzburg to Durban and return either way on the same routes.

- 7.1.1.9. Whittlesea/Sada (Origin), George (Destination) ecbrcchd221(3100MO41006410046245)From authorized Whittlesea Rank, along R67 via Fort Beaufort, join N2 via Grahamstown, Port Elizabeth and Knysna to authorized George Rank and return.
- 7.1.1.1 Whittlesea/Sada (Origin), Cape Town CBD (City of Cape Town) (Destination) ecbrcchd223(3100MO4209SS10046246)From authorized Whittlesea Rank, along R67, join R61 via Cradock, join N9, along N9 via Graaff Reinet and Uniondale, join N12 towards George, join N2 towards Mosselbay, Somerset West to authorized Cape Town Rank ONLY off-loading on demarcated taxi stops WITHOUT loading and return the same route backwards.
- 7.1.1.1 Whittlesea/Sada (Origin), Grahamstown (Destination) ecbrcchd220(3100MO31006E10046243)From authorized Whittlesea Rank, along R67 via Fort Beaufort, join N2 to authorized Grahamstown Rank and return.
- 7.1.1.1 Whittlesea/Sada (Origin), George (Destination) ecbrcchd222(3100MO41006410046244)From authorized Whittlesea Rank, along R67, join R61 via Cradock, join N9, along N9 via Graaff Reinet and Uniondale, join N12, along N12 to authorized George Rank and return.
- 7.1.1.1 Whittlesea/Sada (Origin), East London (Destination) ecbrcchd218(3100MO31004U10046241)From authorized Whittlesea Rank, along R67, join R345 to Cathcart, along N6, join Northeast Expressway to authorized East London Rank and return.
- 7.1.1.1 Whittlesea/Sada (Origin), Fort Beaufort (Destination) ecbrcchd219(3100MO31005Q10046242)From authorized Whittlesea Rank, along R67 to authorized Fort Beaufort Rank and return.
- 7.1.1.1 Whittlesea/Sada (Origin), Lady Frere (Destination) ecbrcchd216(3100MO3100BC10046239)From authorized Whittlesea Rank, along R67, join R61 to Queenstown, along R396 to authorized Lady Frere Rank and return.
- 7.1.1.1 Whittlesea/Sada (Origin), Butterworth (Destination) ecbrcchd217(3100MO31002F10046240)From authorized Whittlesea Rank, along R67, join R345 to Cathcart, along R351, join R61 via Tsomo and Nqamakwe, join N2 to authorized Butterworth Rank and return.
- 7.1.1.1 Whittlesea/Sada (Origin), Whittlesea/Sada (Destination) ecbrcchd215(3100MO3100MO00046238)From authorized Whittlesea Rank, along R67 to Sada and Ekuphumleni and return.

3) 430 MERINO WALK, QUEENSTOWN, 5320
5) 1 x 15 (Seating)
Gazette Number: QTN202001 (20 Feb 2020)
cbrcchdchar026(3100C83100C800146524)The conveyence of ips from Ntabethemba (Lukhanji Municipality) to places within RSA
3) R395 TSHEHARE, WHITE CITY MLUNGISI, KOMANI, 5320
5) 1 x 15 (Seating)
Gazette Number: QTN202001 (20 Feb 2020)

7.1.1.1. Komani (Lukanji Rural) (Origin), Komani (Lukanji Rural) (Destination) - ecbrcchdchar017(320B1S320B1S00136158)The conveyence of persons and their personal effects on pre-arranged trips from from Komani to points within RSA and return back.

1) AOECCHLB16896 2) SIPHO KHONZAPHI 7410265686083 3) NGCOBO, NGCOBO, NGCOBO, 5050 United Engcobo

8 4) not available New OL 6) Taxi Association 5) 1 x 15 (Seating) Gazette Number: QTN202001 (20 Feb 2020)

7.1.) Proposed List of Routes

7.1.1.) Minibus taxi-type service

- 7.1.1.1. Engcobo (Origin), Cape Town Taxi Rank(Cape Town) (Destination) ecbrcchd2441(31005D4000WB10200558)From Engcobo Taxi Rank via Tsomo, Cofimvaba, Queenstown, take R61 via Tarkastad, Cradock join Graaff-Reinet, Aberdeen, Bloemfontein, Leeu-Gamka, Laingsburg, Toiseriver, Worcester, Paarl take N6 via Cathcart, Stutterheim, King William's Town, East London, Port Alfred, Alexandria, or join R67 via Whittlesea, Fort Beaufort, Grahamstown, join N2 via Port Elizabeth, Humansdorp, Plettenberg bay, Knysna, Wilderness, George, Mosselbay, Riversdale, Heideberg, Swellendam via Montagu or join R72 via Durbanville, Bellville, Milnerton, Kraaifontein, Kuilsriver, Stellenbosch join N2 via Caledon, Campsbay, Grabouw, Somerset west, Strand or join R397 via Molteno, Burgersdorp, Bethuli, Steynsberg, Middleburg or join N9 via Willowmore, Uniondale join N12 via Oudtshoorn, join R62 via Ladysmith, via Ceres, Wellington, Boland area, Khayelitsha, Nyanga, Phillipi, Langa to Cape Town and return either way.
- 7.1.1.2. Engcobo (Origin), JOHANNESBURG PARK CITY MAIN TAXI RANK (Destination) ecbrcchd2442(31005D1001S010200559)From Engcobo via Elliot, Barkly East, Lady Grey, Sterkspruit, Zastron, Wepener, Hobhouse, Tweespruit, Verkeerdevlei, join N1 via Lady Brand, Clocolan, Wellington, Senekal, Heilbron, Sasolburg, Vereeniging, Natalspruit, Germiston, Voslorus, Daveyton, Witbank or via Indwe, Dordrecht, Jamestown, Aliwal North, Rouxville, Smithfield, Redersburg, Bloemfontein, join N1 via Wynburg, Ventersburg, Kroonstad, Pretoria, Polokwane, or via Brandfort, Theunissen, Welkom, Virginia, Orkney, Klerksdorp, Ventersdorp, Rustenburg, Northern, Thabazimbi, Liphalele, or via Parys, Fochville Carletonville to Johannesburg and return either way
- 7.1.1.3. Engcobo (Origin), Welkom (Via Point 1), Rustenburg (Via Point 2), Klerksdorp (Destination) ecbrcchd244(31005D61009S10047016)From Ngcobo taxi rank join R30 to Welkom, Rusternburg, Klerksdorp and return on the same route
- 7.1.1.4. Engcobo (Origin), Durban Taxi Rank (Destination) ecbrcchd2440(31005D20018410200557)From Engcobo Taxi Rang towards Mqanduli via Idutywa, Port St Johns, Lusikisiki, Flagstaff, Bizana, Port Edward or via Bulwa, Underberg, Bethlehem, Villiers, Standerton or towards Umtata via Tsolo Qumbu, Mount Frere, Mount Ayliff, Kokstad, Umzimkulu, Ixopo, Pietermaritzburg or via Portshepston to Durban and return either way.
- 7.1.1.5. Engcobo (Origin), Pretoria (Destination) ecbrcchd242(31005D1100HM10047014)From Ngcobo taxi rank join N1 to Bloemfontein, Germiston, Johannesburg, Pretoria and return.
- 7.1.1.6. Engcobo (Origin), Pietermaritzburg (PMB/Msunduzi) (Destination) ecbrcchd243(31005D22068T10047015)From Ngcobo taxi rank join R61 to Umthatha join N2 to Umzimkhulu join R56 to Matatiele, Mt'Fletcher, Ixhopo, Richmond, Pietermaritzburg and return
- 7.1.1.7. Engcobo (Origin), Cape Town CBD (City of Cape Town) (Destination) ecbrcchd240(31005D4209SS10047012)From Ngcobo taxi rank join R61 to Umthatha via Mqanduli, join N2 to Idutywa, Butterworth, East London, King Williams'town, Grahamstown, Port Elizabeth, Cape Town and return.
- 7.1.1.8. Engcobo (Origin), Bizana (Destination) ecbrcchd241(31005D31001F10047013)From Ngcobo taxi rank join R61 to Umthatha Lebode, Ngqeleni, Port St Johns, Flagstaff, Bizana and return
- 7.1.1.9. Engcobo (Origin), Kokstad (Destination) ecbrcchd238(31005D21009Z10047010)Passengers and their personal effects from Ngcobo join R61 to Umthatha join N2 to Tsolo, Qumbu, Mt'Frere, Mt' Ayliff, Kokstad, Mgababa and return
- 7.1.1.1 Engcobo (Origin), Paarl (Destination) ecbrcchd239(31005D4100GH10047011)From Ngcobo taxi rank join R61 to Tsomo, Cofimvaba, Queenstown, Tarkatad, Cradock, Graafreinet, Arbedeen, Beaufort West, Lynsburg, Toiseriver, Wocester, Paarl and return

1) AOECCHLB16921 2) N.E. JONGQO VENFOLO 830217046908 P.O. BOX 9361, QUEENSTOWN, QUEENST	OWN,
3 5320 Lady Frere Taxi Association	
4) not available New OL 5) 1 x 21 (Seating)	
6) Gazette Number: QTN202001 (20 Feb 2020)	

7.1.) Proposed List of Routes

7.1.1.) Minibus taxi-type service

7.1.1.1. Lady Frere (Origin), Musina Rural (Destination) - ecbrcchd0650(3100BC5100EP10199027)From Lady Frere Taxi Rank join R396 via Queenstown, join N6 via Jamestown, Aliwal North, Rouxville, Smithfield, Reddersburg, Bloemfontein, or join N8 via Kimberley, join N1 via Ventersburg, Kroonstad, or join R26 via Zastron, Wepener, join R702 vis Dewetsdorp, or join R26 via Hobhouse, Tweespruit, join R707 via Senekal, Petrustein, Helbron, Vereeniging, Meyerton, Alberton, Germiston, Boksburg, Benoni, Brakpan, Springs, Kempton Park, Tembisa, Sandton, Randburg, Krugersdorp, Randfontein, Johannesburg, Soweto, Westonaria, Carletonville, Rustenburg, or join R30 via Virginia, Welkom, Odendaalrus, Bothaville, Orkney, Stilfontein, Kleksdorp, Potchestroom, Sasolburg, Sebokeng, Vandebilpark, Lichtenburg, Swartruggens, Pretoria, or join R26 via Hobhouse, Lady Brand, Ficksburg, Fourisburg, Bethlehem, Harrismith, Vrede, Standerton, Ermelo, join N17 via Bethal, Secunda, Middelburg, join N4 via Komatipoort, or join R392 via Dordrecht, Indwe, Cala, join R56 via Elliot, Ugie, Maclear, Mount Fletcher, Matatiele, Kokstad, or join R61 via Cofimvaba, Engcobo, or join R409 via Tsomo, join N2 via Butterworth, Idutywa, Umtata, Tsolo, Qumbu, Kokstad, join R56 via Umzimkulu, Harding, Port Shepstone, Richmond, Durban, Richards Bay, Howick, Escourt, Ladysmith, or via Marikana, Britz, Garankuwa, Mabopane, Themba, Warmbath, Madimolle, Polokwane, Mokopane to Musina and return either way

- 7.1.1.2. Lady Frere AA (Lady Frere) (Origin), Lady Frere Taxi Rank (Destination) ecbrcchd0652(3201IO30014K00199035)From Percy, Trust, Hala No. 1 Hala No. 2 or join Secondary Road towards Indwe or unmarked gravel road via Maqashu, Ezingqolweni, Lower Ndonga, Seplan, Lubisi, Askeaton, or from Ngcuka, Ngqoko, Bengu, Lanti, Mbinzana, Luqolo, Rwantsana, Tshatshu, Nkolonga, Sikhwanqeni, Nqiningana, Bolotwa, Mpotulo, Xonxa, Kundulu, Gqebenya, Matyantya, Macibini, Mckaysnek, Dubeni, Mtsheko, or from Cacadu, Mount Arthur, Makapusi, Jojweni, Vaalbank, Zingquthu, Swartwater, Qoqodala, Tsembeyi, Buffeldorrens, Mgqukhwebe, Bankies, Mhlanga, Macubeni, Guba, Maqubela, Greyspan, Cumakala, Ngqanda to Lady Frere and return either way.
- 7.1.1.3. Lady Frere (Origin), Umtata (Destination) ecbrcchd054(3100BC3100LI10046032)From authorized Lady Frere Rank, along R396, join unmarked gravel road to R61 via Cofimvaba to authorized Umtata Rank and return.
- 7.1.1.4. Lady Frere (Origin), Sterkspruit (Destination) ecbrcchd055(3100BC3100K110046033)From authorized Lady Frere Rank, along R396 to Elliot, along R58 via Barkly East, join R392 to authorized Sterkspruit Rank and return.
- 7.1.1.5. Lady Frere (Origin), Port Elizabeth (Destination) ecbrcchd056(3100BC3100NP10046034)From authorized Lady Frere Rank, along R396 to Queenstown, along N6 via Stutterheim, join R346 to King Williams Town, along N2 via Grahamstown to authorized Port Elizabeth Rank and return.
- 7.1.1.6. Lady Frere (Origin), George (Destination) ecbrcchd057(3100BC41006410046035)From authorized Lady Frere Rank, along R396 to Queenstown, along N6 via Stutterheim, join R346 to King Williams Town, along N2 via Grahamstown, Port Elizabeth and Knysna to authorized George Rank and return.
- 7.1.1.7. Lady Frere (Origin), Mosselbay (Destination) ecbrcchd058(3100BC4100EE10046036)From authorized Lady Frere Rank, along R396 to Queenstown, along N6 via Stutterheim, join R346 to King Williams Town, along N2 via Port Elizabeth and George to authorized Mosselbay Rank and return.
- 7.1.1.8. Lady Frere (Origin), Paarl (Destination) ecbrcchd059(3100BC4100GH10046037)From authorized Lady Frere Rank, along R396 to Queenstown, along R61 via Cradock, join N9 to Aberdeen, along R61 to Beaufort West, along N1 via Laingsburg to authorized Paarl Rank and return.
- 7.1.1.9. Lady Frere (Origin), Cape Town CBD (City of Cape Town) (Destination) ecbrcchd060(3100BC4209SS10046038)From authorized Lady Frere Rank, along R396 to Queenstown, along N6 via Stutterheim, join R346 to King Williams Town, along N2 via Port Elizabeth, Mosselbay and Somerset West to authorized Cape Town Rank and return.
- 7.1.1.1 Lady Frere (Origin), Cape Town CBD (City of Cape Town) (Destination) ecbrcchd061(3100BC4209SS10046039)From authorized Lady Frere Rank, along R396 to Queenstown, along N6, along R61 via Cradock, join N9 to Aberdeen, along R61 to Beaufort West, along N1 via Laingsburg and Paarl to authorized Cape Town Rank and return.
- 7.1.1.1 Lady Frere (Origin), Welkom (Destination) ecbrcchd062(3100BC7100MF10046040)From authorized Lady Frere Rank, along R396 to Elliot, along R58 via Barkley East to Aliwal North, along N6 to Bloemfontein, along R30 via Theunissen to authorized Welkom Rank and return.
- 7.1.1.1 Lady Frere (Origin), Johannesburg Other (Johannesburg South) (Destination) ecbrcchd063(3100BC12059J10046041)From authorized Lady Frere Rank, along R396 to Elliot, along R58 via Barkley East to Aliwal North, along N6, join N1 bypassing Bloemfontein via Kroonstad and Vanderbijlpark to authorized Johannesburg Rank and return.
- 7.1.1.1 Lady Frere (Origin), Johannesburg Other (Johannesburg South) (Destination) ecbrcchd064(3100BC12059J10046042)From authorized Lady Frere Rank, along R396 to Elliot, along R58 via Barkley East to Aliwal North, along N6 to Bloemfontein, along R30 via Theunissen and Orkney to Klerksdorp, along N12 via Potchefstroom to authorized Johannesburg Rank and return.
- 7.1.1.1 Lady Frere (Origin), Durban Metro (Destination) ecbrcchd065(3100BC21004R10046043)From authorized Lady Frere Rank, along unmarked gravel road, along R61 via Cofimvaba to Umtata, along N2 via Port Shepstone to authorized Durban Rank and return.
- 7.1.1.1 Lady Frere (Origin), Askeaton (Emalahleni Rural) (Destination) ecbrcchd046(3100BC320AGP00046024)From authorized Lady Frere Rank, along R396 to Mkapusi, Driver's Drift and Askeaton and return.

- 7.1.1.1 Lady Frere (Origin), Bolotwa (Destination) ecbrcchd047(3100BC3100NY10046025)From authorized Lady Frere Rank, along R396, join unmarked gravel road to Bolotwa and return.
- 7.1.1.1 Lady Frere (Origin), Indwe (Destination) ecbrcchd048(3100BC31008I00046026)From authorized Lady Frere Rank, along R396, join secondary road to Indwe Rank and return.
- 7.1.1.1 Lady Frere (Origin), Cofimvaba (Destination) ecbrcchd049(3100BC31003910046027)From authorized Lady Frere Rank, along R396, join unmarked gravel road, join R61 to Cofimvaba Rank and return.
- 7.1.1.1 Lady Frere (Origin), Queenstown (Destination) ecbrcchd050(3100BC3100HT10046028)From authorized Lady Frere Rank, along R396 to authorized Queenstown Rank and return.
- 7.1.1.2 Lady Frere (Origin), King Williams Town (Destination) ecbrcchd051(3100BC31009P10046029)From authorized Lady Frere Rank, along R396 to Queenstown, along N6 to Stutterheim, along R346 to authorized King Williams Town Rank and return.
- 7.1.1.2 Lady Frere (Origin), East London (Destination) ecbrcchd052(3100BC31004U10046030)From authorized Lady Frere Rank, along R396 to Queenstown, along N6, join Northeast Expressway to authorized East London Rank and return.
- 7.1.1.2 Lady Frere (Origin), Cala (Destination) ecbrcchd053(3100BC31002G10046031)From authorized Lady Frere Rank, along R396 to Cala Rank and return.
- 7.1.1.2 Lady Frere Taxi Rank (Origin), Cape Town Taxi Rank(Cape Town) (Destination) -

ecbrcchd0651(30014K4000WB10199034)From Lady Frere Taxi Rank join R396 via Queenstown, join R61 via Tarkastad, Cradock, join N9 via GraafF-Reinet, Aberdeen, or join N6 via Cartcath, Stuttereim, King William's Town, Bisho, East London, join R72 via Port Alfred, Alexandria, or join R61 via Beafort West, join N1 via Lainsburg, Worcester, Wellington, Paarl, Durbanville, Bellville, Minerton, Kraaifontein, Kuilsriver, Stellenbosch, or join R67 via Whittlesea, Fort Beaufort, Grahamstown, join N2 via Port Elizabeth, Humansdorp, Plettenberg Bay, Knysna, Wilderness, George, Mosselbay, Riversdale, Heidelberg, Swellendam, join R60 via Montagu, or join R318 via Ashton, Villiersdorp, join N2 via Caledon, Cansbaai, Hermanus, Grabouw, Somerset West, Strand, or join R397 via Molteno, Burgersdorp, Bethulie, join R56 via Stynsburg, Middelburg, Hanover, De Aar, Britstown, Upington, Springbok, Malmersbury, Houtbay, Simonstown, or join N9 via Arbedeen, Willowmore, Uniondale, join N12 via Oudshoorn, join R62 via Ladysmith or via Ceres, Wellington, Boland Areas, Khayelitsha, Nyanga, Phillipi, Langa to Cape Town and return either way.

1) AOECCHLB1661 7	1 2) PAPA OWEN GOVA 7905205553087	<ol> <li>MBANGA A/A, Engcobo Taxi A</li> </ol>	NGCOBO, NGCOBO, 5050 United
<ol> <li>4) not available</li> <li>6)</li> </ol>	New OL	5) 1 x 6 (Seating) Gazette Number:	QTN202001 (20 Feb 2020)

- 7.1.) Proposed List of Routes
- 7.1.1.) Minibus taxi-type service
- 7.1.1.1. Engcobo (Origin), JOHANNESBURG PARK CITY MAIN TAXI RANK (Destination) ecbrcchd2442(31005D1001S010200559)From Engcobo via Elliot, Barkly East, Lady Grey, Sterkspruit, Zastron, Wepener, Hobhouse, Tweespruit, Verkeerdevlei, join N1 via Lady Brand, Clocolan, Wellington, Senekal, Heilbron, Sasolburg, Vereeniging, Natalspruit, Germiston, Voslorus, Daveyton, Witbank or via Indwe, Dordrecht, Jamestown, Aliwal North, Rouxville, Smithfield, Redersburg, Bloemfontein, join N1 via Wynburg, Ventersburg, Kroonstad, Pretoria, Polokwane, or via Brandfort, Theunissen, Welkom, Virginia, Orkney, Klerksdorp, Ventersdorp, Rustenburg, Northern, Thabazimbi, Liphalele, or via Parys, Fochville Carletonville to Johannesburg and return either way
- 7.1.1.2. Engcobo (Origin), Cape Town Taxi Rank(Cape Town) (Destination) ecbrcchd2441(31005D4000WB10200558)From Engcobo Taxi Rank via Tsomo, Cofimvaba, Queenstown, take R61 via Tarkastad, Cradock join Graaff-Reinet, Aberdeen, Bloemfontein, Leeu-Gamka, Laingsburg, Toiseriver, Worcester, Paarl take N6 via Cathcart, Stutterheim, King William's Town, East London, Port Alfred, Alexandria, or join R67 via Whittlesea, Fort Beaufort, Grahamstown, join N2 via Port Elizabeth, Humansdorp, Plettenberg bay, Knysna, Wilderness, George, Mosselbay, Riversdale, Heideberg, Swellendam via Montagu or join R72 via Durbanville, Bellville, Milnerton, Kraaifontein, Kuilsriver, Stellenbosch join N2 via Caledon, Campsbay, Grabouw, Somerset west, Strand or join R397 via Molteno, Burgersdorp, Bethuli, Steynsberg, Middleburg or join N9 via Willowmore, Uniondale join N12 via Oudtshoorn, join R62 via Ladysmith, via Ceres, Wellington, Boland area, Khayelitsha, Nyanga, Phillipi, Langa to Cape Town and return either way.
- 7.1.1.3. Engcobo (Origin), Durban Taxi Rank (Destination) ecbrcchd2440(31005D20018410200557)From Engcobo Taxi Rang towards Mqanduli via Idutywa, Port St Johns, Lusikisiki, Flagstaff, Bizana, Port Edward or via Bulwa, Underberg, Bethlehem, Villiers, Standerton or towards Umtata via Tsolo Qumbu, Mount Frere, Mount Ayliff, Kokstad, Umzimkulu, Ixopo, Pietermaritzburg or via Portshepston to Durban and return either way.
- 7.1.1.4. Engcobo (Origin), Welkom (Via Point 1), Rustenburg (Via Point 2), Klerksdorp (Destination) ecbrcchd244(31005D61009S10047016)From Ngcobo taxi rank join R30 to Welkom, Rusternburg, Klerksdorp and return on the same route
- 7.1.1.5. Engcobo (Origin), Pietermaritzburg (PMB/Msunduzi) (Destination) ecbrcchd243(31005D22068T10047015)From Ngcobo taxi rank join R61 to Umthatha join N2 to Umzimkhulu join R56 to Matatiele, Mt'Fletcher, Ixhopo, Richmond, Pietermaritzburg and return
- 7.1.1.6. Engcobo (Origin), Pretoria (Destination) ecbrcchd242(31005D1100HM10047014)From Ngcobo taxi rank join N1 to Bloemfontein, Germiston, Johannesburg, Pretoria and return.
- 7.1.1.7. Engcobo (Origin), Bizana (Destination) ecbrcchd241(31005D31001F10047013)From Ngcobo taxi rank join R61 to Umthatha Lebode, Nggeleni, Port St Johns, Flagstaff, Bizana and return
- 7.1.1.8. Engcobo (Origin), Cape Town CBD (City of Cape Town) (Destination) ecbrcchd240(31005D4209SS10047012)From Ngcobo taxi rank join R61 to Umthatha via Mqanduli, join N2 to Idutywa, Butterworth, East London, King Williams'town, Grahamstown, Port Elizabeth, Cape Town and return.
- 7.1.1.9. Engcobo (Origin), Paarl (Destination) ecbrcchd239(31005D4100GH10047011)From Ngcobo taxi rank join R61 to Tsomo, Cofimvaba, Queenstown, Tarkatad, Cradock, Graafreinet, Arbedeen, Beaufort West, Lynsburg, Toiseriver, Wocester, Paarl and return
- 7.1.1.1 Engcobo (Origin), Kokstad (Destination) ecbrcchd238(31005D21009Z10047010)Passengers and their personal effects from Ngcobo join R61 to Umthatha join N2 to Tsolo, Qumbu, Mt'Frere, Mt' Ayliff, Kokstad, Mgababa and return

7.1.1.) Minibus taxi-type service

7.1.1.1. Whittlesea (Hewu) (Origin), Cape Town Taxi Rank(Cape Town) (Destination) ecbrcchd0012(3001DS4000WB10190052)From Whittlesea to Cape Town along R67 via Queenstown, Sterkstroom, Molteno, Burgesdorp, Venterstad, Colesburg, Middleburg Cape, or along R61 via Tarkastad, Cradock, Graaf-Reinet,

 <sup>1)</sup> AOECCHLB16611 2) Hilda Nomgcobo Malgas 5411200893083) 1858 Newzone, Whittlesea, Whittlesea, 5360 HEWU TAXI ASSOCIATION

 9
 TAXI ASSOCIATION

 4) not available
 New OL
 5) 1 x 13 (Seating)

 6)
 Gazette Number: QTN202001 (20 Feb 2020)

Aberdeen, Willowmore, George, Oudtshoorn, Uniondale, Mosselbay, Riversdale, Stellenbosch, Strand or Beaufort West, Wocerster, Robertson, Paarl, Belville, Khayelitsha, Phillipi, Nyanga, Langa to Cape Town and return either way on the same routes

7.1.1.2. Whittlesea (Hewu) (Origin), Rustenburg Taxi Rank(Rustenburg) (Destination) -

ecbrcchd0011(3001DS6000YJ10190050)From Whittlesea taxi rank to Rustenburg taking R67 towards Queenstown, via Queenstion along N6 towards Jamestown, via Jamestown, Alwal North, Rouxville, along R28 towards Wepenaar, via Wepenaar, Houbhouse, Ladybrandt, Ficksburg, Clocolan, Bethelehem, Waden, Frede, Standerton, Bethalie, Emerlo, Caroline, Nelspruit, Middleberg, Secunda, Witbank, Polokwana or along N6 via Smithfield, Reddersburg, Bloemfontein, join N1 towards Kroonstad via Brandford, Theunesson, Virginia, Welkom, Bothaville, Oddendaalsrust, Klerksdorp, Johannesburg, Pretoria, Orkney, Ventersdorp, Debby to Rustenburg and return either way on the same routes

- 7.1.1.3. Whittlesea (Hewu) (Origin), Cape Town Taxi Rank(Cape Town) (Destination) ecbrcchd0023(3001DS4000WB10201392)From Whittlesea Taxi Rank via Queenstown join R61 via Tarkastad, Cradock, join N9 via Graaff-Reinet, Aberdeen, turn right and join R61 via Beaufort West, join N1 via Laingsburg, Worcester, Wellington, Paarl, Durbanville, Milnerton, Kraaifontein, Kuilsriver, Stellenbosch, or via Fort Beaufort, Grahamstown, join N2 via Port Elizabeth, Humansdorp, Plettenbergbay, Knysna, Wilderness, George, Mosselbay, Riversdale, Heidelberg, Swellendam, join R318 via Montagu, Robertson, Ashton, Villersdorp, Caledon, join N2 via Cansbaai, Hermanus, Grabouw, Somerset West, Strand, Ceres, Wellington, Boland Areas, Khayelitsha, Nyanga, Phillipi, Langa, or join R397 via Molteno, Burgersdorp, Bethuli, join N1 via Richmond, Middleburg, join N10 via Hannover, join N1 via Richmond, De Aar, Beaufort West to Cape Town and return either way on the same route.
- 7.1.1.4. Whittlesea (Hewu) (Origin), MESSINA TAXI RANK (Destination) ecbrcchd0022(3001DS5001CQ10201391)From Whittlesea Taxi Rank join R67 via Queenstown, join N6 via Jamestown, Aliwal North, Rouxville, Smithfield, Reddersburg, Bloemfontein, join N1 via Ventersburg, Kroonstad, or join R26 via Zastron, Wepener, join R702 via Dewetsdorp, or via Bramfort, Theunissen, join R30 via Virginia, Welkom, Odendaalsrus, Bothaville, Orkney, Stifontein, Klerksdorp, Ventersdorp, Rustenburg, or via Potchefstroom, Sasolburg, Sebokeng, Vanderbylpark, Lichtenburg, Swartruggens, or take R26 via Hobhouse, Ladybrand, Fickburg, Foriesburg, Bethlehem, Harrismith, Vrede, Standerton, Ermelo, take N17 via Batplas, Barberton, Bethal, Secunda, join R35 via Middelburg, Nelspruit, or join R26 via Hobhouse, Tweespruit, join R707 via Senekal, Petrustein, Helbron, Vereeniging, Meyerton, Alberton, Germiston, Boksburg, Benn, Johannesburg, Soweto, Westonaria, Carletonville, Rustenburg, Marikana, Britz, Garankuwa, Mabopane, Themba, Wambath, Modimolle, Polokwane, to Musina and return either way on the same route.
- 7.1.1.5. Whittlesea (Hewu) (Origin), Durban Taxi Rank (Destination) ecbrcchd0021(3001DS20018410201389)From Whittlesea Taxi Rank join R66 via Queenstown, join R392 via Dordrecht, Maclear, Tsolo, join R61 via Cofimvaba, Engcobo, Umtata, Tsomo, Ngqamakwe, Ndabakazi, join N2 via Butterworth, Idutywa, Tsolo, Qumbu, Mount Frere, Mount Ayliff, Kokstad, join R56 via Umzimkhulu, Harding, Port Shepstone, Umzinto, Ixopo, Amanzimtoti, Isipingo, Umlazi, via Richmnond, Pietermaritzburg to Durban and return either way on the same route.
- 7.1.1.6. Whittlesea/Sada (Origin), Mosselbay (Destination) ecbrcchd017(3100MO4100EE10045995)From authorized Whittlesea Rank, along R67 via Fort Beaufort, join N2 via Grahamstown, Port Elizabeth and George to authorized Mosselbay Rank and return.
- 7.1.1.7. Whittlesea/Sada (Origin), Cape Town CBD (City of Cape Town) (Destination) ecbrcchd018(3100MO4209SS10045996)From authorized Whittlesea Rank, along R67 via Fort Beaufort, join N2 via Grahamstown, Port Elizabeth, Mosselbay and Somerset West to authorized Cape Town Rank and return.
- 7.1.1.8. Whittlesea/Sada (Origin), Cape Town CBD (City of Cape Town) (Destination) ecbrcchd019(3100MO4209SS10045997)From authorized Whittlesea Rank, along R67, join R61, along R61 via Cradock, join N9 to Aberdeen, along R61 to Beaufort West, along N1 via Laingsburg and Paarl to authorized Cape Town Rank and return.
- 7.1.1.9. Whittlesea/Sada (Origin), Whittlesea/Sada (Destination) ecbrcchd011(3100MO3100MO00045989)From authorized Whittlesea Rank, along R67 to Lambo, McBride, Mkula, Kamastone, Didimana, Gonshini, Sada, Dyamala, Engojimi, Enbekweni, Qxton, Yonda, Zweledinga, Hakney, Muswa, Echibini and Eardley and return.
- 7.1.1.1 Whittlesea/Sada (Origin), Queenstown (Destination) ecbrcchd012(3100MO3100HT00045990)From authorized Whittlesea Rank, along R67, join R61 to authorized Queenstown Rank and return.
- 7.1.1.1 Whittlesea/Sada (Origin), King Williams Town (Destination) ecbrcchd013(3100MO31009P10045991)From authorized Whittlesea Rank, along R67, join R345 to Cathcart, along N6 to Stutterheim, along R346 to authorized King Williams Town Rank and return.
- 7.1.1.1 Whittlesea/Sada (Origin), King Williams Town (Destination) ecbrcchd014(3100MO31009P10045992)From authorized Whittlesea Rank, along R67 to Fort Beaufort, along R63 via Alice to authorized King Williams Town Rank and return.
- 7.1.1.1 Whittlesea/Sada (Origin), Johannesburg Other (Johannesburg South) (Destination) ecbrcchd015(3100MO12059J10045993)From authorized Whittlesea Rank, along R67, join R61 to Queenstown, along N6

via Aliwal North and Smithfield, join the N1 and bypass Bloemfontein, along N1 via Kroonstad and the Kroonval Toll Gate to authorized Johannesburg Rank and return.

7.1.1.1 Whittlesea/Sada (Origin), Port Elizabeth (Destination) - ecbrcchd016(3100MO3100NP10045994)From authorized Whittlesea Rank, along R67 via Fort Beaufort, join N2 via Grahamstown to authorized Port Elizabeth Rank and return.

 1) AOECCHLB16612	2) NOBONKE MHLABA 6809290975083	3) P.O BOX 279, C	OFIMVABA, 5380
<ol> <li>4) not available</li> <li>6)</li> </ol>	New OL	5) 1 x 14 (Seating) Gazette Number:	QTN202001 (20 Feb 2020)
7.1.) Proposed List of 7.1.1.) Charter service			
			03900135998)The conveyence of persons hin RSA and return back. No passengers to
 1) AOECCHLB16613	2) S GXEKIWE 5204105216082	3) P O Box2127, Ke Association	omani, Komani, 5605 Vaalbank Taxi
4) not available	New OL	5) 1 x 15 (Seating)	
6)		Gazette Number:	QTN202001 (20 Feb 2020)
7.1.) Proposed List of 7.1.1.) Minibus taxi-ty			
7.1.1.1. Queenstown	(Origin), Ezibeleni AA (Queenstown) (Dest ueenstown rank, along N6 to Lessyton and		
	(Origin), Molteno (Destination) - ecbrcchd2 N6, join R56 to Molteno and return.	213(3100HT3100E51	0046235)From authorized Queenstown
ecbrcchd214	(Origin), Johannesburg Other (Johannesbu (3100HT12059J10046236)From authorized ener, Bethlehem, Frankfort, Vanderbijlpark	d Queenstown Rank,	along N6 via Aliwal North to Rouxville, along
	(Origin), Vaalbank (Queenstown) (Destinat Rank, along N6 to Vaalbank and return (M		100HT320AGR00047758)From authorized etirection).
Vaalbank Tax Redderburg, Wepener, joir Vereeniging, Randburg, Kr Virginia, Welk Vanderbeilpa Bethlehem, H join R392 via	Meyerton, Alberton, Germiston, Boksburg, rugersdorp, Randfontein, Johannesburg, So kom, Odendaalsrus, Bothaville, Orkney, Sti ırk, Lichtenburg, Swartruggens, Pretoria, or	nstown via Jamestown n N1 via Ventersburg, phouse, Tweespruit, ju Benoni, Brakpan, Sp oweto, Westonaria, C Ifontein, Klerksdorp, i join R26 via Hobhou N17 via Bethal, Secu , Ugie, Maclear, Mour	n, Aliwal North, Rouxville, Smithfield, , Kroonstad, or join R26 via Zastron, oin R707 via Senekal, Petrustein, Helbrow, orings, Kemptonpark, Tembisa, Sandton, Carletonville, Rustenburg, or join R30 via Potchefstroom, Sasolburg, Sebokeng, use, Lady Brand, Ficksburg, Fouriesburg, unda, Middleburg, join N4 via Komatipoort, or nt Fletcher, Matatiele, Kokstad, or join R61

7.1.1.6. Lady Frere Taxi Rank (Origin), Cape Town Taxi Rank(Cape Town) (Destination) ecbrcchd2120(30014K4000WB10200424)From Vaalbank Taxi Rank via Lady Frere join R396 via Queenstown, take R61 via Tarkastad, Cradock, join N9 via Graaff-Reinet, Aberdeen, or join N6 via Cathcart, Stutterheim, King William's Town, East London, Port Alfred, Alexandria, or join R67 via Whittlesea, Fort Beaufort, Grahamstown, join N2 via Port Elizabeth, Humansdorp, Plettenberg Bay, Knysna, Wilderness, George, Mosselbay, Riversdale, Heideberg, Swellendam, via Montagu, or join R72 via Durbanville, Bellville, Milnerton, Kraaifontein, Kuilsriver, Stellenbosch, or join R318 via Ashton, Villersdorp, join N2 via Caledon, Cansbaai, Grabouw, Somerset West, Strand or join R397 via Molteno, Burgersdorp, Bethuli, join R56 via Steynsburg, Middleburg, De Aar, Britstown, Upington, Springbok, Malmasberry, Houtbay, Simonstown or join N9 via Arbedeen, Willmore, Uniondale, join N12 via Oudtshoorn, join R62 via Ladysmith, or via Ceres, Wellington, Boland Areas, Khayelitsha, Nyanga, Phillipi, Langa to Cape Town and return either way.

towards Umzimkulu, Harding, Portshepston, Richmond, Durban, Richardsbay, Howick, Escourt, Ladysmith, or via Marikana, Britz, Garankuwa, Mabopane, Themba, Wambath, Modimolle, Polokwane to Musina and return either way.

7.1.1.7. Lady Frere AA (Lady Frere) (Origin), Lady Frere Taxi Rank (Destination) - ecbrcchd2122(3201IO30014K00200439)From Jojweni, Zigquthu, Zwartwater, Qoqodala, Tsembeyi, Buffeldorrens, Mgqukhwebe, Bankies, Mhlanga, Macubeni, Guba,

Maqubela, Greyspan, Cumakala, Ngqanda, Zingcaceni, Manyosi, Bhoqo, Ngonyama, Dubeni, Matyhantya, Makhapusi, Percy, Trust, Hala No. 1, Hala No. 2, or join second road towards Indwe, or unmarked gravel road via Maqashu, Ezingqolweni, Lower Ndonga, Soplan, Lubisi, Askenton, or via Ngcuka, Ngqoko, Bengu, Lanti, Mbinzana, Luqololo, Rwantsana, Tshatshu, Nkolonga, Sikhwanqeni, Nqiningana, Bolotwa, Mpotulo, Xonxa, Kundulu, Gqebenya, Cacadu, Mount Authur to Vaalbank Taxi Rank and return either way.

- 7.1.1.8. Queenstown (Origin), Cofimvaba (Destination) ecbrcchd112(3100HT31003910046123)From authorized Queenstown Rank, along N6, join R61 to Cofimvaba Rank and return.
- 7.1.1.9. Queenstown (Origin), Butterworth (Destination) ecbrcchd113(3100HT31002F10046124)From authorized Queenstown Rank, along N6, along R61, join Tsomo Raod via Nqamakwe to Ndabakazi junction, join N2 to authorized Butterworth Rank and return.
- 7.1.1.1 Queenstown (Origin), Tarkastad (Destination) ecbrcchd114(3100HT3100KJ10046125)From authorized Queenstown Rank, along R61 to Tarkastad and return.
- 7.1.1.1 Queenstown (Origin), King Williams Town (Destination) ecbrcchd116(3100HT31009P10046127)From authorized Queenstown Rank, along N6 to Stutterheim, join R346 to authorized King Williams Town Rank and return.
- 7.1.1.1 Queenstown (Origin), East London (Destination) ecbrcchd118(3100HT31004U10046129)From authorized Queenstown Rank, along N6 via Stutterheim, join Northeast Expressway, along Fitzpatrick Road to authorized East London Rank and return.
- 7.1.1.1 Queenstown (Origin), Lady Frere (Destination) ecbrcchd119(3100HT3100BC10046130)From authorized Queenstown Rank, along N6, join R396 to authorized Lady Frere Rank and return.
- 7.1.1.1 Queenstown (Origin), Sterkstroom (Destination) ecbrcchd121(3100HT3100K210046132)From authorized Queenstown Rank, along N6, join R56 to authorized Sterkstroom Rank and return.
- 7.1.1.1 Queenstown (Origin), Steynsburg (Destination) ecbrcchd122(3100HT3100K310046133)From authorized Queenstown Rank, along N6, join R56 via Molteno to authorized Steynsburg Rank and return.
- 7.1.1.1 Queenstown (Origin), Burgersdorp (Destination) ecbrcchd123(3100HT31002C10046134)From authorized Queenstown Rank, along N6, join R56 to Molteno, along R397 to authorized Burgersdorp Rank and return.
- 7.1.1.1 Queenstown (Origin), Port Elizabeth (Destination) ecbrcchd124(3100HT3100NP10046135)From authorized Queenstown Rank, along N6 to R61, along R61 to R67, along R67 via Whittlesea, join N2 via Grahamstown to authorized Port Elizabeth Rank and return.
- 7.1.1.1 Queenstown (Origin), George (Destination) ecbrcchd125(3100HT41006410046136)From authorized Queenstown Rank, along N6 to R61, along R61 to R67, along R67 via Whittlesea, join N2 via Grahamstown, Port Elizabeth and Knysna to authorized George Rank and return.
- 7.1.1.1 Queenstown (Origin), George (Destination) ecbrcchd126(3100HT41006410046137)From authorized Queenstown Rank, along N6, along R61 via Cradock, join N9, along N9 via Graaff Reinet and Uniondale, join N12, along N12 to authorized George Rank and return.
- 7.1.1.2 Queenstown (Origin), Mosselbay (Destination) ecbrcchd127(3100HT4100EE10046139)From authorized Queenstown Rank, along N6 to R61, along R61 to R67, along R67 via Whittlesea, join N2 via Grahamstown, Port Elizabeth and George to authorized Mosselbay Rank and return.
- 7.1.1.2 Queenstown (Origin), Mosselbay (Destination) ecbrcchd128(3100HT4100EE10046140)From authorized Queenstown Rank, along N6, along R61 via Cradock, join N9, along N9 via Graaff Reinet and Uniondale, join N12, along N12 to George, along N2 to authorized Mosselbay Rank and return.
- 7.1.1.2 Queenstown (Origin), Cape Town CBD (City of Cape Town) (Destination) ecbrcchd129(3100HT4209SS10046141)From authorized Queenstown Rank, along N6, join R61, join R67 via Whittlesea, join N2 via Grahamstown and Somerset West to authorized Cape Town Rank and return.
- 7.1.1.2 Queenstown (Origin), Cape Town CBD (City of Cape Town) (Destination) ecbrcchd130(3100HT4209SS10046142)From authorized Queenstown Rank, along N6, join R61 via Cradock, join N9 via Graaff-Reinet and Uniondale, join N12 to Geoge, along N2 via Mossel Bay and Somerset West to authorized Cape Town Rank and return.
- 7.1.1.2 Queenstown (Origin), Cape Town CBD (City of Cape Town) (Destination) ecbrcchd131(3100HT4209SS10046143)From authorized Queenstown Rank, along N6, join R61 via Cradock, join N9 to Aberdeen, along R61 to Beaufort West, along N1 via Laingsburg and Paarl to authorized Cape Town Rank and return.
- 7.1.1.2 Queenstown (Origin), Sterkspruit (Destination) ecbrcchd132(3100HT3100K110046144)From authorized Queenstown Rank, along N6 via Jamestown to Aliwal North, along R58, along R392 via Herschel to authorized Sterkspruit Rank and

return.

- 7.1.1.2 Queenstown (Origin), Welkom (Destination) ecbrcchd133(3100HT7100MF10046145)From authorized Queenstown Rank, along N6 via Aliwal North to Bloemfontein, along R30 via Theunissen to authorized Welkom Rank and return.
- 7.1.1.2 Queenstown (Origin), Johannesburg Other (Johannesburg South) (Destination) ecbrcchd134(3100HT12059J10046147)From authorized Queenstown Rank, along N6 via Aliwal North and Smithfield, join the N1 and bypass Bloemfontein, along N1 via Kroonstad and the Kroonval Toll Gate to authorized Johannesburg Rank and return.
- 7.1.1.2 Queenstown (Origin), Johannesburg Other (Johannesburg South) (Destination) ecbrcchd135(3100HT12059J10046148)From authorized Queenstown Rank, along N6 via Aliwal North to Bloemfontein, along R30 via Theunissen and Orkney to Klerksdorp, along N12 via Potchefstroom to authorized Johannesburg Rank and return.
- 7.1.1.2 Queenstown (Origin), Umtata (Destination) ecbrcchd136(3100HT3100LI10046149)From authorized Queenstown Rank, along N6, along R61, join Tsomo Raod via Nqamakwe to Ndabakazi junction, join N2, join Tsomo Raod via Nqamakwe to Ndabakazi junction, join N2 via Butterworth to authorized Umtata Rank and return.
- 7.1.1.3 Queenstown (Origin), Umtata (Destination) ecbrcchd137(3100HT3100LI10046150)From authorized Queenstown Rank, along N6, along R61 via Cofimvaba and Engcobo to authorized Umtata Rank and return.
- 7.1.1.3 Queenstown (Origin), Durban CBD (Durban Metro) (Destination) ecbrcchd138(3100HT2206LS10046151)From authorized Queenstown Rank, along N6, along R61 via Cofimvaba to Umtata, along N2 via Qumbu and Mount Frere, bypassing Kokstad, along R56 via Umzimkulu and Pietermaritzburg, along N3 to authorized Durban Rank and return.

1) AOECCHLB16613 2) MC ZWENI 3903195330081 1	3) P O BOX 573, MAVUYA TOWNSHIP, INDWE, 5445 INDWE TAXI ASSOCIATION
4) not available New OL	5) 1 x 10 (Seating)
6)	Gazette Number: QTN202001 (20 Feb 2020)

7.1.) Proposed List of Routes

- 7.1.1.) Minibus taxi-type service
- 7.1.1.1. Indwe Taxi Rank (Origin), Indwe (Indwe) (Destination) ecbrcchd0049(30013C3202NR00201407)From Indwe Taxi Rank via Vukani Village, Guba Farms, Guba Hoek, Platkop, Machibeni, Mhlanga, Mgwalana, Lupapasi, Mceula, Hala No. 1 Hala No. 2, Ida Farms, and all surrounding farms and return back to Indwe Taxi Rank either way.
- 7.1.1.2. Indwe Taxi Rank (Origin), Durban Taxi Rank (Destination) ecbrcchd0048(30013C20018410201403)From Indwe Taxi Rank join R56 via Elliot, Ugie, Maclear, Mount Fletcher, Matatiele, Kokstad or towards Tsolo join N2 via Engcobo, Umtata, Qumbu, Mount Ayliff or towards UMzimkhulu, Harding, Port Shepstone, Richmond, Pietmaritzburg, join N3 to Durban Taxi Rank and return either way on the same route.
- 7.1.1.3. Indwe Taxi Rank (Origin), MESSINA TAXI RANK (Destination) ecbrcchd0047(30013C5001CQ10201400)From Indwe Taxi Rank join R56 via Dordrecht join N6 via Jamestown, Aliwal North, Rouxville, Smithfield, Redersburg, Bloemfontein join N1 via Ventersburg, Kroonstad, Johannesburg or join R56 via Elliot, Barkley East, turn right via Sterkspruit, Zastron, Wepener, Lady Brand, Dewetsdorp, Hobhouse, Tweespruit, Senekal, Petrustein, Helbron, Sasolburg, Vereeniging, Germiston, Meyerton, Alberton, Boksburg, Benoni, Brakpan, Springs, Kempton Park, Tembisa, Sandton, Randburg, Krugersdorp, Roodepoort, Randfontein, Soweto, Westonaria, Carletonville, Rustenburg, Marikana, Brits, Garankuwa, Mabopane, Themba, Modimolle or join R30 via Virginia, Welkom, Odendaalsrus, Bothaville, Orkney, Stilfontein, Klerksdorp, Potchefstroom, Sebokeng, Vanderbeilpark, Lichtenburg, Parys, Foschville, Evaton, Nigel, Springs or join R26 via Lady brand, Ficksburg, Fouriesburg, Bethlehem, Harrismith, Vrede, Standerton, Ermelo join N17 via Bethel, Secunda join R35 via Middleburg join N4 towards via Komatipoort to Musina and return either way on the same route.
- 7.1.1.4. Indwe Taxi Rank (Origin), Cape Town Taxi Rank(Cape Town) (Destination) ecbrcchd0046(30013C4000WB10201398)From Indwe Taxi Rank join R56 towards Dordrecht, Molteno, Steynsburg, Middleburg, join N10 via Hannover, join N1 via Richmond, Three Sisters, Beaufort West, Laingsburg, Worcester, Paarl or join N9 via Graaff-Reinet, Arbedeen or join R392 via Queenstown or join R61 via Tarkastad, Cradock or join R67 via Whittlesea, Fortbeaufort, Grahamstown, join N2 towards Port Elizabeth, Humansdorp, Plettenberg bay, Knysna, Wilderness, George, Mosselbay, Riversdale, Heidelberg, Swellendam, join R318 via Montagu, Robertson, Ashton, Villersdorp, Caledon, Cansbaai, Harmanus, Grabouw, Somerset West, Strand, Ceres, Boland Areas, Khayelitsha, Nyanga, Phillipi, Langa, Mfuleni, Mitchelsplain or join R56 via De Aar, Britstown, Prieska, Upington or join N7 via Malmasberry, Houtbay, Simonstown or join N9 via Willowmore, Uniondale or join N12 via Oudtshoorn, Ladysmith to Cape Town Taxi Rank and return either way on the same route.
- 7.1.1.5. Indwe (Origin), Dordrecht (Destination) ecbrcchd038(31008I31004H00046016)From Indwe Rank, along R56, dropping off and picking up passengers at Farms, continue along R56 to Dordrecht Rank and return.

- 7.1.1.6. Indwe (Origin), Lady Frere (Destination) ecbrcchd039(31008I3100BC00046017)From Indwe Rank, along R56, dropping off and picking up passengers at Villages, join R396 to Villages, continue along R396 to Lady Frere Rank and return.
- 7.1.1.7. Indwe (Origin), Elliot (Destination) ecbrcchd040(31008l31005410046018)From Indwe Rank, along R56, dropping off and picking up passengers at Ida, continue along R56 to Elliot Rank and return.
- 7.1.1.8. Indwe (Origin), Cala (Destination) ecbrcchd041(31008I31002G10046019)From Indwe Rank, along R56, dropping off and picking up passengers at Villages, join R396 to Villages, continue along R396 to Cala Rank and return.
- 7.1.1.9. Indwe (Origin), Queenstown (Destination) ecbrcchd042(31008I3100HT10046020)From Indwe Rank, along R56, join R392, join R396 to authorized Queenstown Rank and return.
- 7.1.1.1 Indwe (Origin), Cape Town CBD (City of Cape Town) (Destination) ecbrcchd043(31008l4209SS10046021)From authorized indwe Rank, along R56 via Molteno to Middelburg, along R398 to N1, along N1 via Beaufort West and Laingsburg to authorized Cape Town Rank and return.
- 7.1.1.1 Indwe (Origin), Johannesburg Other (Johannesburg South) (Destination) ecbrcchd044(31008I12059J10046022)From authorized Indwe Rank, along R56, join N6 via Aliwal North and Smithfield, join the N1 and bypass Bloemfontein, along N1 via Kroonstad to authorized Johannesburg Rank and return.
- 7.1.1.1 Indwe (Origin), Durban Metro (Destination) ecbrcchd045(31008l21004R10046023)From authorized Indwe Rank, along R56 via Elliot, along R396 via Maclear and Tsolo, join N2 via Port Shepstone to authorized Durban Rank and return.

1) AOECCHLB1661	52) ZWELITSHA KATOM 6202055120089	3) QUMANCO A/A, ENGCOBO, ENGCOBO, 5050 United
1		Engcobo Taxi Association
<ol><li>not available</li></ol>	New OL	5) 1 x 15 (Seating)
6)		Gazette Number: QTN202001 (20 Feb 2020)

7.1.1.) Minibus taxi-type service

- 7.1.1.1. Engcobo (Origin), Cape Town CBD (City of Cape Town) (Destination) ecbrcchd240(31005D4209SS10047012)From Ngcobo taxi rank join R61 to Umthatha via Mqanduli, join N2 to Idutywa, Butterworth, East London, King Williams'town, Grahamstown, Port Elizabeth, Cape Town and return.
- 7.1.1.2. Engcobo (Origin), Bizana (Destination) ecbrcchd241(31005D31001F10047013)From Ngcobo taxi rank join R61 to Umthatha Lebode, Ngqeleni, Port St Johns, Flagstaff, Bizana and return
- 7.1.1.3. Engcobo (Origin), Pretoria (Destination) ecbrcchd242(31005D1100HM10047014)From Ngcobo taxi rank join N1 to Bloemfontein, Germiston, Johannesburg, Pretoria and return.
- 7.1.1.4. Engcobo (Origin), Pietermaritzburg (PMB/Msunduzi) (Destination) ecbrcchd243(31005D22068T10047015)From Ngcobo taxi rank join R61 to Umthatha join N2 to Umzimkhulu join R56 to Matatiele, Mt'Fletcher, Ixhopo, Richmond, Pietermaritzburg and return
- 7.1.1.5. Engcobo (Origin), Welkom (Via Point 1), Rustenburg (Via Point 2), Klerksdorp (Destination) ecbrcchd244(31005D61009S10047016)From Ngcobo taxi rank join R30 to Welkom, Rusternburg, Klerksdorp and return on the same route
- 7.1.1.6. Engcobo (Origin), Kokstad (Destination) ecbrcchd238(31005D21009Z10047010)Passengers and their personal effects from Ngcobo join R61 to Umthatha join N2 to Tsolo, Qumbu, Mt'Frere, Mt' Ayliff, Kokstad, Mgababa and return
- 7.1.1.7. Engcobo (Origin), Paarl (Destination) ecbrcchd239(31005D4100GH10047011)From Ngcobo taxi rank join R61 to Tsomo, Cofimvaba, Queenstown, Tarkatad, Cradock, Graafreinet, Arbedeen, Beaufort West, Lynsburg, Toiseriver, Wocester, Paarl and return
- 7.1.1.8. Engcobo (Origin), Durban Taxi Rank (Destination) ecbrcchd2440(31005D20018410200557)From Engcobo Taxi Rang towards Mqanduli via Idutywa, Port St Johns, Lusikisiki, Flagstaff, Bizana, Port Edward or via Bulwa, Underberg, Bethlehem, Villiers, Standerton or towards Umtata via Tsolo Qumbu, Mount Frere, Mount Ayliff, Kokstad, Umzimkulu, Ixopo, Pietermaritzburg or via Portshepston to Durban and return either way.
- 7.1.1.9. Engcobo (Origin), Cape Town Taxi Rank(Cape Town) (Destination) ecbrcchd2441(31005D4000WB10200558)From Engcobo Taxi Rank via Tsomo, Cofimvaba, Queenstown, take R61 via Tarkastad, Cradock join Graaff-Reinet, Aberdeen, Bloemfontein, Leeu-Gamka, Laingsburg, Toiseriver, Worcester, Paarl take N6 via Cathcart, Stutterheim, King William's Town, East London, Port Alfred, Alexandria, or join R67 via Whittlesea, Fort Beaufort, Grahamstown, join N2 via Port Elizabeth, Humansdorp, Plettenberg bay, Knysna, Wilderness, George, Mosselbay, Riversdale, Heideberg, Swellendam via Montagu or join R72 via Durbanville, Bellville, Milnerton, Kraaifontein, Kuilsriver, Stellenbosch join N2 via Caledon,

Campsbay, Grabouw, Somerset west, Strand or join R397 via Molteno, Burgersdorp, Bethuli, Steynsberg, Middleburg or join N9 via Willowmore, Uniondale join N12 via Oudtshoorn, join R62 via Ladysmith, via Ceres, Wellington, Boland area, Khayelitsha, Nyanga, Phillipi, Langa to Cape Town and return either way.

7.1.1.1 Engcobo (Origin), JOHANNESBURG PARK CITY MAIN TAXI RANK (Destination) -

ecbrcchd2442(31005D1001S010200559)From Engcobo via Elliot, Barkly East, Lady Grey, Sterkspruit, Zastron, Wepener, Hobhouse, Tweespruit, Verkeerdevlei, join N1 via Lady Brand, Clocolan, Wellington, Senekal, Heilbron, Sasolburg, Vereeniging, Natalspruit, Germiston, Voslorus, Daveyton, Witbank or via Indwe, Dordrecht, Jamestown, Aliwal North, Rouxville, Smithfield, Redersburg, Bloemfontein, join N1 via Wynburg, Ventersburg, Kroonstad, Pretoria, Polokwane, or via Brandfort, Theunissen, Welkom, Virginia, Orkney, Klerksdorp, Ventersdorp, Rustenburg, Northern, Thabazimbi, Liphalele, or via Parys, Fochville Carletonville to Johannesburg and return either way

1) AOECCHLB166	17 2) . MAYOLI TRADING ENTERPRISES	3) P.O BOX 77, N	GCOBO, 5050
7	2007/147762/23		
<ol><li>not available</li></ol>	New OL	5) 1 x 22 (Seating)	)
6)		Gazette Number:	QTN202001 (20 Feb 2020)
0)			Q111202001 (201 CD 2020)

7.1.) Proposed List of Routes

- 7.1.1.) Educational Transport
- 7.1.1.1. Engcobo Rural (Origin), Engcobo Rural (Destination) ecbrcchdedu176(11005E11005E00262262)The conveyance of leaners and their personal effect from Zadungeni (Engcobo Rural) to Zadungeni P.J.S. and return with the same route
- 7.1.2.) Charter service
- 7.1.2.1. Engcobo (Origin), Engcobo (Destination) ecbrcchdchar019(31005D31005D00136379)The conveyence of persons and their personal effects on pre-arranged trips from From Engcobo to points within RSA and return back.

1)	AOECCHLB16624	2) GCINABANTU SIMON SANDA	3) LUHEWINI A/A, NGCOBO, NGCOBO, 5050 United	
	3	6002046096087	Engcobo Taxi Association	
4)	not available	New OL	5) 1 x 15 (Seating)	
6)			Gazette Number: QTN202001 (20 Feb 2020)	

- 7.1.) Proposed List of Routes
- 7.1.1.) Minibus taxi-type service
- 7.1.1.1. Engcobo (Origin), Cape Town Taxi Rank(Cape Town) (Destination) ecbrcchd2441(31005D4000WB10200558)From Engcobo Taxi Rank via Tsomo, Cofimvaba, Queenstown, take R61 via Tarkastad, Cradock join Graaff-Reinet, Aberdeen, Bloemfontein, Leeu-Gamka, Laingsburg, Toiseriver, Worcester, Paarl take N6 via Cathcart, Stutterheim, King William's Town, East London, Port Alfred, Alexandria, or join R67 via Whittlesea, Fort Beaufort, Grahamstown, join N2 via Port Elizabeth, Humansdorp, Plettenberg bay, Knysna, Wilderness, George, Mosselbay, Riversdale, Heideberg, Swellendam via Montagu or join R72 via Durbanville, Bellville, Milnerton, Kraaifontein, Kuilsriver, Stellenbosch join N2 via Caledon, Campsbay, Grabouw, Somerset west, Strand or join R397 via Molteno, Burgersdorp, Bethuli, Steynsberg, Middleburg or join N9 via Willowmore, Uniondale join N12 via Oudtshoorn, join R62 via Ladysmith, via Ceres, Wellington, Boland area, Khayelitsha, Nyanga, Phillipi, Langa to Cape Town and return either way.
- 7.1.1.2. Engcobo (Origin), Kokstad (Destination) ecbrcchd238(31005D21009Z10047010)Passengers and their personal effects from Ngcobo join R61 to Umthatha join N2 to Tsolo, Qumbu, Mt'Frere, Mt' Ayliff, Kokstad, Mgababa and return
- 7.1.1.3. Engcobo (Origin), Paarl (Destination) ecbrcchd239(31005D4100GH10047011)From Ngcobo taxi rank join R61 to Tsomo, Cofimvaba, Queenstown, Tarkatad, Cradock, Graafreinet, Arbedeen, Beaufort West, Lynsburg, Toiseriver, Wocester, Paarl and return
- 7.1.1.4. Engcobo (Origin), Durban Taxi Rank (Destination) ecbrcchd2440(31005D20018410200557)From Engcobo Taxi Rang towards Mqanduli via Idutywa, Port St Johns, Lusikisiki, Flagstaff, Bizana, Port Edward or via Bulwa, Underberg, Bethlehem, Villiers, Standerton or towards Umtata via Tsolo Qumbu, Mount Frere, Mount Ayliff, Kokstad, Umzimkulu, Ixopo, Pietermaritzburg or via Portshepston to Durban and return either way.
- 7.1.1.5. Engcobo (Origin), JOHANNESBURG PARK CITY MAIN TAXI RANK (Destination) ecbrcchd2442(31005D1001S010200559)From Engcobo via Elliot, Barkly East, Lady Grey, Sterkspruit, Zastron, Wepener, Hobhouse, Tweespruit, Verkeerdevlei, join N1 via Lady Brand, Clocolan, Wellington, Senekal, Heilbron, Sasolburg, Vereeniging, Natalspruit, Germiston, Voslorus, Daveyton, Witbank or via Indwe, Dordrecht, Jamestown, Aliwal North, Rouxville, Smithfield, Redersburg, Bloemfontein, join N1 via Wynburg, Ventersburg, Kroonstad, Pretoria, Polokwane, or via Brandfort, Theunissen, Welkom, Virginia, Orkney, Klerksdorp, Ventersdorp, Rustenburg, Northern, Thabazimbi, Liphalele, or via Parys, Fochville Carletonville to Johannesburg and return either way

- 7.1.1.6. Engcobo (Origin), Welkom (Via Point 1), Rustenburg (Via Point 2), Klerksdorp (Destination) ecbrcchd244(31005D61009S10047016)From Ngcobo taxi rank join R30 to Welkom, Rusternburg, Klerksdorp and return on the same route
- 7.1.1.7. Engcobo (Origin), Pretoria (Destination) ecbrcchd242(31005D1100HM10047014)From Ngcobo taxi rank join N1 to Bloemfontein, Germiston, Johannesburg, Pretoria and return.
- 7.1.1.8. Engcobo (Origin), Pietermaritzburg (PMB/Msunduzi) (Destination) ecbrcchd243(31005D22068T10047015)From Ngcobo taxi rank join R61 to Umthatha join N2 to Umzimkhulu join R56 to Matatiele, Mt'Fletcher, Ixhopo, Richmond, Pietermaritzburg and return
- 7.1.1.9. Engcobo (Origin), Cape Town CBD (City of Cape Town) (Destination) ecbrcchd240(31005D4209SS10047012)From Ngcobo taxi rank join R61 to Umthatha via Mqanduli, join N2 to Idutywa, Butterworth, East London, King Williams'town, Grahamstown, Port Elizabeth, Cape Town and return.
- 7.1.1.1 Engcobo (Origin), Bizana (Destination) ecbrcchd241(31005D31001F10047013)From Ngcobo taxi rank join R61 to Umthatha Lebode, Ngqeleni, Port St Johns, Flagstaff, Bizana and return

1) AOECCHLB166292) LORRAINE SEKELWA MAKATESI	3) 10 HERMANUS STREET, VICTORIA PARK,
1 8709270630088	QUEENSTOWN, 5320 HEWU TAXI ASSOCIATION
4) not available New OL	5) 1 x 15 (Seating)
6)	Gazette Number: QTN202001 (20 Feb 2020)

- 7.1.1.) Minibus taxi-type service
- 7.1.1.1. Whittlesea/Sada (Origin), Whittlesea/Sada (Destination) ecbrcchd011(3100MO3100MO00045989)From authorized Whittlesea Rank, along R67 to Lambo, McBride, Mkula, Kamastone, Didimana, Gonshini, Sada, Dyamala, Engojimi, Enbekweni, Qxton, Yonda, Zweledinga, Hakney, Muswa, Echibini and Eardley and return.
- 7.1.1.2. Whittlesea/Sada (Origin), Queenstown (Destination) ecbrcchd012(3100MO3100HT00045990)From authorized Whittlesea Rank, along R67, join R61 to authorized Queenstown Rank and return.
- 7.1.1.3. Whittlesea/Sada (Origin), King Williams Town (Destination) ecbrcchd013(3100MO31009P10045991)From authorized Whittlesea Rank, along R67, join R345 to Cathcart, along N6 to Stutterheim, along R346 to authorized King Williams Town Rank and return.
- 7.1.1.4. Whittlesea/Sada (Origin), King Williams Town (Destination) ecbrcchd014(3100MO31009P10045992)From authorized Whittlesea Rank, along R67 to Fort Beaufort, along R63 via Alice to authorized King Williams Town Rank and return.
- 7.1.1.5. Whittlesea/Sada (Origin), Johannesburg Other (Johannesburg South) (Destination) ecbrcchd015(3100MO12059J10045993)From authorized Whittlesea Rank, along R67, join R61 to Queenstown, along N6 via Aliwal North and Smithfield, join the N1 and bypass Bloemfontein, along N1 via Kroonstad and the Kroonval Toll Gate to authorized Johannesburg Rank and return.
- 7.1.1.6. Whittlesea/Sada (Origin), Port Elizabeth (Destination) ecbrcchd016(3100MO3100NP10045994)From authorized Whittlesea Rank, along R67 via Fort Beaufort, join N2 via Grahamstown to authorized Port Elizabeth Rank and return.
- 7.1.1.7. Whittlesea/Sada (Origin), Mosselbay (Destination) ecbrcchd017(3100MO4100EE10045995)From authorized Whittlesea Rank, along R67 via Fort Beaufort, join N2 via Grahamstown, Port Elizabeth and George to authorized Mosselbay Rank and return.
- 7.1.1.8. Whittlesea/Sada (Origin), Cape Town CBD (City of Cape Town) (Destination) ecbrcchd018(3100MO4209SS10045996)From authorized Whittlesea Rank, along R67 via Fort Beaufort, join N2 via Grahamstown, Port Elizabeth, Mosselbay and Somerset West to authorized Cape Town Rank and return.
- 7.1.1.9. Whittlesea/Sada (Origin), Cape Town CBD (City of Cape Town) (Destination) ecbrcchd019(3100MO4209SS10045997)From authorized Whittlesea Rank, along R67, join R61, along R61 via Cradock, join N9 to Aberdeen, along R61 to Beaufort West, along N1 via Laingsburg and Paarl to authorized Cape Town Rank and return.
- 7.1.1.1 Whittlesea (Hewu) (Origin), Cape Town Taxi Rank(Cape Town) (Destination) ecbrcchd0023(3001DS4000WB10201392)From Whittlesea Taxi Rank via Queenstown join R61 via Tarkastad, Cradock, join N9 via Graaff-Reinet, Aberdeen, turn right and join R61 via Beaufort West, join N1 via Laingsburg, Worcester, Wellington, Paarl, Durbanville, Milnerton, Kraaifontein, Kuilsriver, Stellenbosch, or via Fort Beaufort, Grahamstown, join N2 via Port Elizabeth, Humansdorp, Plettenbergbay, Knysna, Wilderness, George, Mosselbay, Riversdale, Heidelberg, Swellendam, join R318 via Montagu, Robertson, Ashton, Villersdorp, Caledon, join N2 via Cansbaai, Hermanus,

Grabouw, Somerset West, Strand, Ceres, Wellington, Boland Areas, Khayelitsha, Nyanga, Phillipi, Langa, or join R397 via Molteno, Burgersdorp, Bethuli, join N1 via Richmond, Middleburg, join N10 via Hannover, join N1 via Richmond, De Aar, Beaufort West to Cape Town and return either way on the same route.

- 7.1.1.1 Whittlesea (Hewu) (Origin), MESSINA TAXI RANK (Destination) ecbrcchd0022(3001DS5001CQ10201391)From Whittlesea Taxi Rank join R67 via Queenstown, join N6 via Jamestown, Aliwal North, Rouxville, Smithfield, Reddersburg, Bloemfontein, join N1 via Ventersburg, Kroonstad, or join R26 via Zastron, Wepener, join R702 via Dewetsdorp, or via Bramfort, Theunissen, join R30 via Virginia, Welkom, Odendaalsrus, Bothaville, Orkney, Stifontein, Klerksdorp, Ventersdorp, Rustenburg, or via Potchefstroom, Sasolburg, Sebokeng, Vanderbylpark, Lichtenburg, Swartruggens, or take R26 via Hobhouse, Ladybrand, Fickburg, Foriesburg, Bethlehem, Harrismith, Vrede, Standerton, Ermelo, take N17 via Batplas, Barberton, Bethal, Secunda, join R35 via Middelburg, Nelspruit, or join R26 via Hobhouse, Tweespruit, join R707 via Senekal, Petrustein, Helbron, Vereeniging, Meyerton, Alberton, Germiston, Boksburg, Benoni, Brakpan, Springs, Kempton Park, Tembisa, Sandton, Randburg, Krugersdorp, Roodepoort, Randfontein, Johannesburg, Soweto, Westonaria, Carletonville, Rustenburg, Marikana, Britz, Garankuwa, Mabopane, Themba, Wambath, Modimolle, Polokwane, to Musina and return either way on the same route.
- 7.1.1.1 Whittlesea (Hewu) (Origin), Durban Taxi Rank (Destination) ecbrcchd0021(3001DS20018410201389)From Whittlesea Taxi Rank join R66 via Queenstown, join R392 via Dordrecht, Maclear, Tsolo, join R61 via Cofimvaba, Engcobo, Umtata, Tsomo, Nggamakwe, Ndabakazi, join N2 via Butterworth, Idutywa, Tsolo, Qumbu, Mount Frere, Mount Ayliff, Kokstad, join R56 via Umzimkhulu, Harding, Port Shepstone, Umzinto, Ixopo, Amanzimtoti, Isipingo, Umlazi, via Richmnond, Pietermaritzburg to Durban and return either way on the same route.
- 7.1.1.1 Whittlesea (Hewu) (Origin), Rustenburg Taxi Rank(Rustenburg) (Destination) ecbrcchd0011(3001DS6000YJ10190050)From Whittlesea taxi rank to Rustenburg taking R67 towards Queenstown, via Queenstion along N6 towards Jamestown, via Jamestown, Alwal North, Rouxville, along R28 towards Wepenaar, via Wepenaar, Houbhouse, Ladybrandt, Ficksburg, Clocolan, Bethelehem, Waden, Frede, Standerton, Bethalie, Emerlo, Caroline, Nelspruit, Middleberg, Secunda, Witbank, Polokwana or along N6 via Smithfield, Reddersburg, Bloemfontein, join N1 towards Kroonstad via Brandford, Theunesson, Virginia, Welkom, Bothaville, Oddendaalsrust, Klerksdorp, Johannesburg, Pretoria, Orkney, Ventersdorp, Debby to Rustenburg and return either way on the same routes
- 7.1.1.1 Whittlesea (Hewu) (Origin), Cape Town Taxi Rank(Cape Town) (Destination) ecbrcchd0012(3001DS4000WB10190052)From Whittlesea to Cape Town along R67 via Queenstown, Sterkstroom, Molteno, Burgesdorp, Venterstad, Colesburg, Middleburg Cape, or along R61 via Tarkastad, Cradock, Graaf-Reinet, Aberdeen, Willowmore, George, Oudtshoorn, Uniondale, Mosselbay, Riversdale, Stellenbosch, Strand or Beaufort West, Wocerster, Robertson, Paarl, Belville, Khayelitsha, Phillipi, Nyanga, Langa to Cape Town and return either way on the same routes

1) AOECCHLB16638 2) THEMBILE NQWILISO 7506206048083 3) P.O BOX 108, ENGCOBO, 5050 United Engcobo Taxi Association 4) not available New OL 5) 1 x 15 (Seating) Gazette Number: QTN202001 (20 Feb 2020)

6)

7.1.) Proposed List of Routes

7.1.1.) Minibus taxi-type service

- 7.1.1.1. Engcobo (Origin), Paarl (Destination) ecbrcchd239(31005D4100GH10047011)From Ngcobo taxi rank join R61 to Tsomo, Cofimvaba, Queenstown, Tarkatad, Cradock, Graafreinet, Arbedeen, Beaufort West, Lynsburg, Toiseriver, Wocester, Paarl and return
- 7.1.1.2. Engcobo (Origin), Cape Town CBD (City of Cape Town) (Destination) ecbrcchd240(31005D4209SS10047012)From Ngcobo taxi rank join R61 to Umthatha via Mqanduli, join N2 to Idutywa, Butterworth, East London, King Williams'town, Grahamstown, Port Elizabeth, Cape Town and return.
- 7.1.1.3. Engcobo (Origin), Bizana (Destination) ecbrcchd241(31005D31001F10047013)From Ngcobo taxi rank join R61 to Umthatha Lebode, Nggeleni, Port St Johns, Flagstaff, Bizana and return
- 7.1.1.4. Engcobo (Origin), Pretoria (Destination) ecbrcchd242(31005D1100HM10047014)From Ngcobo taxi rank join N1 to Bloemfontein, Germiston, Johannesburg, Pretoria and return.
- 7.1.1.5. Engcobo (Origin), Pietermaritzburg (PMB/Msunduzi) (Destination) ecbrcchd243(31005D22068T10047015)From Ngcobo taxi rank join R61 to Umthatha join N2 to Umzimkhulu join R56 to Matatiele, Mt'Fletcher, Ixhopo, Richmond, Pietermaritzburg and return
- 7.1.1.6. Engcobo (Origin), Welkom (Via Point 1), Rustenburg (Via Point 2), Klerksdorp (Destination) ecbrcchd244(31005D61009S10047016)From Ngcobo taxi rank join R30 to Welkom, Rusternburg, Klerksdorp and return on the same route
- 7.1.1.7. Engcobo (Origin), Kokstad (Destination) ecbrcchd238(31005D21009Z10047010)Passengers and their personal effects

from Ngcobo join R61 to Umthatha join N2 to Tsolo, Qumbu, Mt'Frere, Mt' Ayliff, Kokstad, Mgababa and return

- 7.1.1.8. Engcobo (Origin), Durban Taxi Rank (Destination) ecbrcchd2440(31005D20018410200557)From Engcobo Taxi Rang towards Mqanduli via Idutywa, Port St Johns, Lusikisiki, Flagstaff, Bizana, Port Edward or via Bulwa, Underberg, Bethlehem, Villiers, Standerton or towards Umtata via Tsolo Qumbu, Mount Frere, Mount Ayliff, Kokstad, Umzimkulu, Ixopo, Pietermaritzburg or via Portshepston to Durban and return either way.
- 7.1.1.9. Engcobo (Origin), Cape Town Taxi Rank(Cape Town) (Destination) ecbrcchd2441(31005D4000WB10200558)From Engcobo Taxi Rank via Tsomo, Cofimvaba, Queenstown, take R61 via Tarkastad, Cradock join Graaff-Reinet, Aberdeen, Bloemfontein, Leeu-Gamka, Laingsburg, Toiseriver, Worcester, Paarl take N6 via Cathcart, Stutterheim, King William's Town, East London, Port Alfred, Alexandria, or join R67 via Whittlesea, Fort Beaufort, Grahamstown, join N2 via Port Elizabeth, Humansdorp, Plettenberg bay, Knysna, Wilderness, George, Mosselbay, Riversdale, Heideberg, Swellendam via Montagu or join R72 via Durbanville, Bellville, Milnerton, Kraaifontein, Kuilsriver, Stellenbosch join N2 via Caledon, Campsbay, Grabouw, Somerset west, Strand or join R397 via Molteno, Burgersdorp, Bethuli, Steynsberg, Middleburg or join N9 via Willowmore, Uniondale join N12 via Oudtshoorn, join R62 via Ladysmith, via Ceres, Wellington, Boland area, Khayelitsha, Nyanga, Phillipi, Langa to Cape Town and return either way.

## 7.1.1.1 Engcobo (Origin), JOHANNESBURG PARK CITY MAIN TAXI RANK (Destination) ecbrcchd2442(31005D1001S010200559)From Engcobo via Elliot, Barkly East, Lady Grey, Sterkspruit, Zastron, Wepener, Hobhouse, Tweespruit, Verkeerdevlei, join N1 via Lady Brand, Clocolan, Wellington, Senekal, Heilbron, Sasolburg, Vereeniging, Natalspruit, Germiston, Voslorus, Daveyton, Witbank or via Indwe, Dordrecht, Jamestown, Aliwal North, Rouxville, Smithfield, Redersburg, Bloemfontein, join N1 via Wynburg, Ventersburg, Kroonstad, Pretoria, Polokwane, or via Brandfort, Theunissen, Welkom, Virginia, Orkney, Klerksdorp, Ventersdorp, Rustenburg, Northern, Thabazimbi, Liphalele, or via Parys, Fochville Carletonville to Johannesburg and return either way

AOECCHLB16649 2) H G Cekiso 6501011872083
 LECCHLB11342 Amendment of Route
 6)

3) P O BOX 100, BENGU, LADY FRERE, 4610 Lady Frere Taxi Association
5) 1 x 15 (Seating)
Gazette Number: QTN202001 (20 Feb 2020)

7.1.) Proposed List of Routes

7.1.1.) Minibus taxi-type service

- 7.1.1.1. Lady Frere Taxi Rank (Origin), Cape Town Taxi Rank(Cape Town) (Destination) ecbrcchd0651(30014K4000WB10199034)From Lady Frere Taxi Rank join R396 via Queenstown, join R61 via Tarkastad, Cradock, join N9 via GraafF-Reinet, Aberdeen, or join N6 via Cartcath, Stuttereim, King William's Town, Bisho, East London, join R72 via Port Alfred, Alexandria, or join R61 via Beafort West, join N1 via Lainsburg, Worcester, Wellington, Paarl, Durbanville, Bellville, Milnerton, Kraaifontein, Kuilsriver, Stellenbosch, or join R67 via Whittlesea, Fort Beaufort, Grahamstown, join N2 via Port Elizabeth, Humansdorp, Plettenberg Bay, Knysna, Wilderness, George, Mosselbay, Riversdale, Heidelberg, Swellendam, join R60 via Montagu, or join R318 via Ashton, Villiersdorp, join N2 via Caledon, Cansbaai, Hermanus, Grabouw, Somerset West, Strand, or join R397 via Molteno, Burgersdorp, Bethulie, join R56 via Stynsburg, Middelburg, Hanover, De Aar, Britstown, Upington, Springbok, Malmersbury, Houtbay, Simonstown, or join N9 via Arbedeen, Willowmore, Uniondale, join N12 via Oudshoorn, join R62 via Ladysmith or via Ceres, Wellington, Boland Areas, Khayelitsha, Nyanga, Phillipi, Langa to Cape Town and return either way.
- 7.1.1.2. Lady Frere (Origin), East London (Destination) ecbrcchd052(3100BC31004U10046030)From authorized Lady Frere Rank, along R396 to Queenstown, along N6, join Northeast Expressway to authorized East London Rank and return.
- 7.1.1.3. Lady Frere AA (Lady Frere) (Origin), Lady Frere Taxi Rank (Destination) ecbrcchd0652(3201IO30014K00199035)From Percy, Trust, Hala No. 1 Hala No. 2 or join Secondary Road towards Indwe or unmarked gravel road via Maqashu, Ezingqolweni, Lower Ndonga, Seplan, Lubisi, Askeaton, or from Ngcuka, Ngqoko, Bengu, Lanti, Mbinzana, Luqolo, Rwantsana, Tshatshu, Nkolonga, Sikhwanqeni, Nqiningana, Bolotwa, Mpotulo, Xonxa, Kundulu, Gqebenya, Matyantya, Macibini, Mckaysnek, Dubeni, Mtsheko, or from Cacadu, Mount Arthur, Makapusi, Jojweni, Vaalbank, Zingquthu, Swartwater, Qoqodala, Tsembeyi, Buffeldorrens, Mgqukhwebe, Bankies, Mhlanga, Macubeni, Guba, Maqubela, Greyspan, Cumakala, Ngqanda to Lady Frere and return either way.
- 7.1.1.4. Lady Frere (Origin), Musina Rural (Destination) ecbrcchd0650(3100BC5100EP10199027)From Lady Frere Taxi Rank join R396 via Queenstown, join N6 via Jamestown, Aliwal North, Rouxville, Smithfield, Reddersburg, Bloemfontein, or join N8 via Kimberley, join N1 via Ventersburg, Kroonstad, or join R26 via Zastron, Wepener, join R702 vis Dewetsdorp, or join R26 via Hobhouse, Tweespruit, join R707 via Senekal, Petrustein, Helbron, Vereeniging, Meyerton, Alberton, Germiston, Boksburg, Benoni, Brakpan, Springs, Kempton Park, Tembisa, Sandton, Randburg, Krugersdorp, Randfontein, Johannesburg, Soweto, Westonaria, Carletonville, Rustenburg, or join R30 via Virginia, Welkom, Odendaalrus, Bothaville, Orkney, Stilfontein, Kleksdorp, Potchestroom, Sasolburg, Sebokeng, Vandebilpark, Lichtenburg, Swartruggens, Pretoria, or join R26 via Hobhouse, Lady Brand, Ficksburg, Fourisburg, Bethlehem, Harrismith, Vrede, Standerton, Ermelo, join N17 via Bethal, Secunda, Middelburg, join N4 via Komatipoort, or join R392 via Dordrecht, Indwe, Cala, join R56 via Elliot, Ugie, Maclear, Mount Fletcher, Matatiele, Kokstad, or join R61 via Cofimvaba, Engcobo, or join R409 via Tsomo, join N2 via Butterworth, Idutywa, Umtata, Tsolo, Qumbu, Kokstad, join R56 via Umzimkulu, Harding, Port Shepstone, Richmond, Durban, Richards Bay, Howick, Escourt, Ladysmith, or via Marikana, Britz,

Garankuwa, Mabopane, Themba, Warmbath, Madimolle, Polokwane, Mokopane to Musina and return either way

- 7.1.1.5. Lady Frere (Origin), Welkom (Destination) ecbrcchd062(3100BC7100MF10046040)From authorized Lady Frere Rank, along R396 to Elliot, along R58 via Barkley East to Aliwal North, along N6 to Bloemfontein, along R30 via Theunissen to authorized Welkom Rank and return.
- 7.1.1.6. Lady Frere (Origin), Johannesburg Other (Johannesburg South) (Destination) ecbrcchd063(3100BC12059J10046041)From authorized Lady Frere Rank, along R396 to Elliot, along R58 via Barkley East to Aliwal North, along N6, join N1 bypassing Bloemfontein via Kroonstad and Vanderbijlpark to authorized Johannesburg Rank and return.
- 7.1.1.7. Lady Frere (Origin), Johannesburg Other (Johannesburg South) (Destination) ecbrcchd064(3100BC12059J10046042)From authorized Lady Frere Rank, along R396 to Elliot, along R58 via Barkley East to Aliwal North, along N6 to Bloemfontein, along R30 via Theunissen and Orkney to Klerksdorp, along N12 via Potchefstroom to authorized Johannesburg Rank and return.
- 7.1.1.8. Lady Frere (Origin), Durban Metro (Destination) ecbrcchd065(3100BC21004R10046043)From authorized Lady Frere Rank, along unmarked gravel road, along R61 via Cofimvaba to Umtata, along N2 via Port Shepstone to authorized Durban Rank and return.
- 7.1.1.9. Lady Frere (Origin), Port Elizabeth (Destination) ecbrcchd056(3100BC3100NP10046034)From authorized Lady Frere Rank, along R396 to Queenstown, along N6 via Stutterheim, join R346 to King Williams Town, along N2 via Grahamstown to authorized Port Elizabeth Rank and return.
- 7.1.1.1 Lady Frere (Origin), Umtata (Destination) ecbrcchd054(3100BC3100LI10046032)From authorized Lady Frere Rank, along R396, join unmarked gravel road to R61 via Cofimvaba to authorized Umtata Rank and return.
- 7.1.1.1 Lady Frere (Origin), Sterkspruit (Destination) ecbrcchd055(3100BC3100K110046033)From authorized Lady Frere Rank, along R396 to Elliot, along R58 via Barkly East, join R392 to authorized Sterkspruit Rank and return.
- 7.1.1.1 Lady Frere (Origin), Cala (Destination) ecbrcchd053(3100BC31002G10046031)From authorized Lady Frere Rank, along R396 to Cala Rank and return.
- 7.1.1.1 Lady Frere (Origin), Askeaton (Emalahleni Rural) (Destination) ecbrcchd046(3100BC320AGP00046024)From authorized Lady Frere Rank, along R396 to Mkapusi, Driver's Drift and Askeaton and return.
- 7.1.1.1 Lady Frere (Origin), Bolotwa (Destination) ecbrcchd047(3100BC3100NY10046025)From authorized Lady Frere Rank, along R396, join unmarked gravel road to Bolotwa and return.
- 7.1.1.1 Lady Frere (Origin), Indwe (Destination) ecbrcchd048(3100BC31008I00046026)From authorized Lady Frere Rank, along R396, join secondary road to Indwe Rank and return.
- 7.1.1.1 Lady Frere (Origin), Cofimvaba (Destination) ecbrcchd049(3100BC31003910046027)From authorized Lady Frere Rank, along R396, join unmarked gravel road, join R61 to Cofimvaba Rank and return.
- 7.1.1.1 Lady Frere (Origin), George (Destination) ecbrcchd057(3100BC41006410046035)From authorized Lady Frere Rank, along R396 to Queenstown, along N6 via Stutterheim, join R346 to King Williams Town, along N2 via Grahamstown, Port Elizabeth and Knysna to authorized George Rank and return.
- 7.1.1.1 Lady Frere (Origin), Queenstown (Destination) ecbrcchd050(3100BC3100HT10046028)From authorized Lady Frere Rank, along R396 to authorized Queenstown Rank and return.
- 7.1.1.1 Lady Frere (Origin), King Williams Town (Destination) ecbrcchd051(3100BC31009P10046029)From authorized Lady Frere Rank, along R396 to Queenstown, along N6 to Stutterheim, along R346 to authorized King Williams Town Rank and return.
- 7.1.1.2 Lady Frere (Origin), Mosselbay (Destination) ecbrcchd058(3100BC4100EE10046036)From authorized Lady Frere Rank, along R396 to Queenstown, along N6 via Stutterheim, join R346 to King Williams Town, along N2 via Port Elizabeth and George to authorized Mosselbay Rank and return.
- 7.1.1.2 Lady Frere (Origin), Paarl (Destination) ecbrcchd059(3100BC4100GH10046037)From authorized Lady Frere Rank, along R396 to Queenstown, along R61 via Cradock, join N9 to Aberdeen, along R61 to Beaufort West, along N1 via Laingsburg to authorized Paarl Rank and return.
- 7.1.1.2 Lady Frere (Origin), Cape Town CBD (City of Cape Town) (Destination) ecbrcchd060(3100BC4209SS10046038)From authorized Lady Frere Rank, along R396 to Queenstown, along N6 via Stutterheim, join R346 to King Williams Town, along N2 via Port Elizabeth, Mosselbay and Somerset West to authorized Cape Town Rank and return.
- 7.1.1.2 Lady Frere (Origin), Cape Town CBD (City of Cape Town) (Destination) ecbrcchd061(3100BC4209SS10046039)From

authorized Lady Frere Rank, along R396 to Queenstown, along N6, along R61 via Cradock, join N9 to Aberdeen, along R61 to Beaufort West, along N1 via Laingsburg and Paarl to authorized Cape Town Rank and return.

- 7.2.) Current List of Routes
- 7.2.1.) Minibus taxi-type service
- 7.2.1.1. Lady Frere (Origin), Cape Town CBD (City of Cape Town) (Destination) ecbrcchd061(3100BC4209SS10046039)From authorized Lady Frere Rank, along R396 to Queenstown, along N6, along R61 via Cradock, join N9 to Aberdeen, along R61 to Beaufort West, along N1 via Laingsburg and Paarl to authorized Cape Town Rank and return.
- 7.2.1.2. Lady Frere (Origin), Welkom (Destination) ecbrcchd062(3100BC7100MF10046040)From authorized Lady Frere Rank, along R396 to Elliot, along R58 via Barkley East to Aliwal North, along N6 to Bloemfontein, along R30 via Theunissen to authorized Welkom Rank and return.
- 7.2.1.3. Lady Frere (Origin), Paarl (Destination) ecbrcchd059(3100BC4100GH10046037)From authorized Lady Frere Rank, along R396 to Queenstown, along N6, along R61 via Cradock, join N9 to Aberdeen, along R61 to Beaufort West, along N1 via Laingsburg to authorized Paarl Rank and return.
- 7.2.1.4. Lady Frere (Origin), Cape Town CBD (City of Cape Town) (Destination) ecbrcchd060(3100BC4209SS10046038)From authorized Lady Frere Rank, along R396 to Queenstown, along N6 via Stutterheim, join R346 to King Williams Town, along N2 via Port Elizabeth, Mosselbay and Somerset West to authorized Cape Town Rank and return.
- 7.2.1.5. Lady Frere (Origin), King Williams Town (Destination) ecbrcchd051(3100BC31009P10046029)From authorized Lady Frere Rank, along R396 to Queenstown, along N6 to Stutterheim, along R346 to authorized King Williams Town Rank and return.
- 7.2.1.6. Lady Frere (Origin), East London (Destination) ecbrcchd052(3100BC31004U10046030)From authorized Lady Frere Rank, along R396 to Queenstown, along N6, join Northeast Expressway to authorized East London Rank and return.
- 7.2.1.7. Lady Frere (Origin), George (Destination) ecbrcchd057(3100BC41006410046035)From authorized Lady Frere Rank, along R396 to Queenstown, along N6 via Stutterheim, join R346 to King Williams Town, along N2 via Grahamstown, Port Elizabeth and Knysna to authorized George Rank and return.
- 7.2.1.8. Lady Frere (Origin), Mosselbay (Destination) ecbrcchd058(3100BC4100EE10046036)From authorized Lady Frere Rank, along R396 to Queenstown, along N6 via Stutterheim, join R346 to King Williams Town, along N2 via Port Elizabeth and George to authorized Mosselbay Rank and return.
- 7.2.1.9. Lady Frere (Origin), Cofimvaba (Destination) ecbrcchd049(3100BC31003910046027)From authorized Lady Frere Rank, along R396, join unmarked gravel road, join R61 to Cofimvaba Rank and return.
- 7.2.1.1 Lady Frere (Origin), Queenstown (Destination) ecbrcchd050(3100BC3100HT10046028)From authorized Lady Frere Rank, along R396 to authorized Queenstown Rank and return.
- 7.2.1.1 Lady Frere (Origin), Bolotwa (Destination) ecbrcchd047(3100BC3100NY10046025)From authorized Lady Frere Rank, along R396, join unmarked gravel road to Bolotwa and return.
- 7.2.1.1 Lady Frere (Origin), Indwe (Destination) ecbrcchd048(3100BC31008I00046026)From authorized Lady Frere Rank, along R396, join secondary road to Indwe Rank and return.
- 7.2.1.1 Lady Frere (Origin), Cala (Destination) ecbrcchd053(3100BC31002G10046031)From authorized Lady Frere Rank, along R396 to Cala Rank and return.
- 7.2.1.1 Lady Frere (Origin), Umtata (Destination) ecbrcchd054(3100BC3100LI10046032)From authorized Lady Frere Rank, along R396, join unmarked gravel road to R61 via Cofimvaba to authorized Umtata Rank and return.
- 7.2.1.1 Lady Frere (Origin), Sterkspruit (Destination) ecbrcchd055(3100BC3100K110046033)From authorized Lady Frere Rank, along R396 to Elliot, along R58 via Barkly East, join R392 to authorized Sterkspruit Rank and return.
- 7.2.1.1 Lady Frere (Origin), Port Elizabeth (Destination) ecbrcchd056(3100BC3100NP10046034)From authorized Lady Frere Rank, along R396 to Queenstown, along N6 via Stutterheim, join R346 to King Williams Town, along N2 via Grahamstown to authorized Port Elizabeth Rank and return.
- 7.2.1.1 Lady Frere (Origin), Askeaton (Emalahleni Rural) (Destination) ecbrcchd046(3100BC320AGP00046024)From authorized Lady Frere Rank, along R396 to Mkapusi, Driver's Drift and Askeaton and return.
- 7.2.1.1 Lady Frere (Origin), Durban Metro (Destination) ecbrcchd065(3100BC21004R10046043)From authorized Lady Frere Rank, along unmarked gravel road, along R61 via Cofimvaba to Umtata, along N2 via Port Shepstone to authorized Durban Rank and return.

- 7.2.1.1 Lady Frere (Origin), Johannesburg Other (Johannesburg South) (Destination) ecbrcchd063(3100BC12059J10046041)From authorized Lady Frere Rank, along R396 to Elliot, along R58 via Barkley East to Aliwal North, along N6, join N1 bypassing Bloemfontein via Kroonstad and Vanderbijlpark to authorized Johannesburg Rank and return.
- 7.2.1.2 Lady Frere (Origin), Johannesburg Other (Johannesburg South) (Destination) ecbrcchd064(3100BC12059J10046042)From authorized Lady Frere Rank, along R396 to Elliot, along R58 via Barkley East to Aliwal North, along N6 to Bloemfontein, along R30 via Theunissen and Orkney to Klerksdorp, along N12 via Potchefstroom to authorized Johannesburg Rank and return.

1) AOECCHLB166	50 2) MANELISI NOFEMELA 580	060759970853) P.O. BOX 803, QUEENSTOWN, QUEENSTOWN, 5320
3		QUEENSTOWN UNCEDO TAXI ASSOCIATION
<ol><li>not available</li></ol>	New OL	5) 1 x 15 (Seating)
6)		Gazette Number: QTN202001 (20 Feb 2020)

7.1.1.) Minibus taxi-type service

- 7.1.1.1. Queenstown (Origin), Mosselbay (Destination) ecbrcchd127(3100HT4100EE10046139)From authorized Queenstown Rank, along N6 to R61, along R61 to R67, along R67 via Whittlesea, join N2 via Grahamstown, Port Elizabeth and George to authorized Mosselbay Rank and return.
- 7.1.1.2. Queenstown (Origin), Mosselbay (Destination) ecbrcchd128(3100HT4100EE10046140)From authorized Queenstown Rank, along N6, along R61 via Cradock, join N9, along N9 via Graaff Reinet and Uniondale, join N12, along N12 to George, along N2 to authorized Mosselbay Rank and return.
- 7.1.1.3. Queenstown (Origin), Cape Town CBD (City of Cape Town) (Destination) ecbrcchd129(3100HT4209SS10046141)From authorized Queenstown Rank, along N6, join R61, join R67 via Whittlesea, join N2 via Grahamstown and Somerset West to authorized Cape Town Rank and return.
- 7.1.1.4. Queenstown (Origin), Cape Town CBD (City of Cape Town) (Destination) ecbrcchd130(3100HT4209SS10046142)From authorized Queenstown Rank, along N6, join R61 via Cradock, join N9 via Graaff-Reinet and Uniondale, join N12 to Geoge, along N2 via Mossel Bay and Somerset West to authorized Cape Town Rank and return.
- 7.1.1.5. Queenstown (Origin), Cape Town CBD (City of Cape Town) (Destination) ecbrcchd131(3100HT4209SS10046143)From authorized Queenstown Rank, along N6, join R61 via Cradock, join N9 to Aberdeen, along R61 to Beaufort West, along N1 via Laingsburg and Paarl to authorized Cape Town Rank and return.
- 7.1.1.6. Queenstown (Origin), Sterkspruit (Destination) ecbrcchd132(3100HT3100K110046144)From authorized Queenstown Rank, along N6 via Jamestown to Aliwal North, along R58, along R392 via Herschel to authorized Sterkspruit Rank and return.
- 7.1.1.7. Queenstown (Origin), Welkom (Destination) ecbrcchd133(3100HT7100MF10046145)From authorized Queenstown Rank, along N6 via Aliwal North to Bloemfontein, along R30 via Theunissen to authorized Welkom Rank and return.
- 7.1.1.8. Queenstown (Origin), Johannesburg Other (Johannesburg South) (Destination) ecbrcchd134(3100HT12059J10046147)From authorized Queenstown Rank, along N6 via Aliwal North and Smithfield, join the N1 and bypass Bloemfontein, along N1 via Kroonstad and the Kroonval Toll Gate to authorized Johannesburg Rank and return.
- 7.1.1.9. Queenstown (Origin), Johannesburg Other (Johannesburg South) (Destination) ecbrcchd135(3100HT12059J10046148)From authorized Queenstown Rank, along N6 via Aliwal North to Bloemfontein, along R30 via Theunissen and Orkney to Klerksdorp, along N12 via Potchefstroom to authorized Johannesburg Rank and return.
- 7.1.1.1 Queenstown (Origin), Umtata (Destination) ecbrcchd136(3100HT3100LI10046149)From authorized Queenstown Rank, along N6, along R61, join Tsomo Raod via Nqamakwe to Ndabakazi junction, join N2, join Tsomo Raod via Nqamakwe to Ndabakazi junction, join N2 via Butterworth to authorized Umtata Rank and return.
- 7.1.1.1 Queenstown (Origin), Umtata (Destination) ecbrcchd137(3100HT3100L110046150)From authorized Queenstown Rank, along N6, along R61 via Cofimvaba and Engcobo to authorized Umtata Rank and return.
- 7.1.1.1 Queenstown (Origin), Durban CBD (Durban Metro) (Destination) ecbrcchd138(3100HT2206LS10046151)From authorized Queenstown Rank, along N6, along R61 via Cofimvaba to Umtata, along N2 via Qumbu and Mount Frere, bypassing Kokstad, along R56 via Umzimkulu and Pietermaritzburg, along N3 to authorized Durban Rank and return.
- 7.1.1.1 Queenstown Taxi Rank (Origin), Cala (Destination) ecbrcchd1390(30012K31002G10219225)From authorised

Queenstown taxi rank along N6 join R396 via Lady Frere to Cala taxi rank Mtata road drop and pickup and return on the same route

- 7.1.1.1 Queenstown Taxi Rank (Origin), Cape Town Taxi Rank(Cape Town) (Destination) ecbrcchd1391(30012K4000WB10219226)From authorised Queenstown taxi rank join R61 via Tarkastad,Cradock,join N9 via Graaf-Reinet,Aberdeen,turn right and join R61 via Beaufort West,join N1 via Laingsburg,Worcester, Wellington,Paarl,Durbanville,Milnerton,Kraaifontein,Kuilsriver,Stellenbosch,or via Fort Beaufort,Grahamstown,on N2,via Port Elizaneth,Humansdorp,Plettenbergbay,Swellendam,join,R318 via Montagu,Robertson,Aston, Villiersdorp,Caledon,join N2 via Cansbaai, Hermanus, Grabouw,Somerset West,Strand,Ceres,Wellington,Bolalnd areas, Khayelitsha taxi rank drop and pickup,Nyanga taxi rank drop Phillip taxi rank drop,Langa taxi rank drop or join R367 via Molteno,Burgersdorp,Bethuli,join N1 via Richmond,Middleburg join N10 via Hannover,De Aar,Beaufort West to Cape Town Down Station drop and pickup and return on the same route or from ?Queenstown taxi rand alongN6 via Stutterhem join R346 to King Williamstown, along N2 via Port Elizabeth,Mosselbay and Mosselbay and Somerset West to Cape Town Down Station taxi rank drop and pickup and return on the same route
- 7.1.1.1 Queenstown Taxi Rank (Origin), Durban Taxi Rank (Destination) ecbrcchd1392(30012K20018410219227)From Queenstown taxi rank along N6 join R396 via Lsdy Frere,Cala, join R56 via Elliot,Ugie, Maclear, Mt.Fletcher Matatiele, Cederville,Kokstad,join R56 via UMzimkhulu,Harding,Port Shepstone,Richmond and Durban,Brook street taxi rank drop and pickup and return on the same route
- 7.1.1.1 Queenstown Taxi Rank (Origin), Upington Taxi Rank (Destination) ecbrcchd1393(30012K9001BT10219229)From Queenstown taxi rank along N6 join R56 via Sterkstroom, Molteno,Steynsburg, middleburg, Colesburg,turn to Hannover, De-Aar, Brixtown, Prieska,Grobelaar Shoop to Uppington taxi rank or along N6 join R61 via Tarkastad,Cradock Middleburg,Colesburg to Uppington taxi rank and return on the same route
- 7.1.1.1 Queenstown Taxi Rank (Origin), Umtata Main Rank (Destination) ecbrcchd1394(30012K30014B10219230)From Queenstown taxi rank along N6 join R61 via Cofimvaba, join Tsomo Road, via Ngqamakwe to Ndabakazi junction join N2 via Butterworth, Idutywa to Umtata taxi rank and back on the same route
- 7.1.1.1 Queenstown (Origin), Queenstown (Destination) ecbrcchd108(3100HT3100HT00046119)From authorized Queenstown Rank, along Victoria Road to Mlungisi and return.
- 7.1.1.1 Queenstown (Origin), Ilinge (Queenstown) (Destination) ecbrcchd109(3100HT320AGM00046120)From authorized Queenstown rank, along N6 to Lessyton, Ezibeleni and Ilinge and return.
- 7.1.1.2 Queenstown (Origin), Thornhill (Tsolwana Rural) (Destination) ecbrcchd110(3100HT3200IJ10046121)From authorized Queenstown Rank, along R61 to Thornhill Rank and return.
- 7.1.1.2 Queenstown (Origin), Whittlesea/Sada (Destination) ecbrcchd111(3100HT3100MO00046122)From authorized Queenstown Rank, along N6, join R67 to authorized Whittlesea Rank and return.
- 7.1.1.2 Queenstown (Origin), Cofimvaba (Destination) ecbrcchd112(3100HT31003910046123)From authorized Queenstown Rank, along N6, join R61 to Cofimvaba Rank and return.
- 7.1.1.2 Queenstown (Origin), Butterworth (Destination) ecbrcchd113(3100HT31002F10046124)From authorized Queenstown Rank, along N6, along R61, join Tsomo Raod via Nqamakwe to Ndabakazi junction, join N2 to authorized Butterworth Rank and return.
- 7.1.1.2 Queenstown (Origin), Tarkastad (Destination) ecbrcchd114(3100HT3100KJ10046125)From authorized Queenstown Rank, along R61 to Tarkastad and return.
- 7.1.1.2 Queenstown (Origin), Cradock (Destination) ecbrcchd115(3100HT31003H10046126)From authorized Queenstown Rank, along R61 via Tarkastad to Cradock and return.
- 7.1.1.2 Queenstown (Origin), King Williams Town (Destination) ecbrcchd116(3100HT31009P10046127)From authorized Queenstown Rank, along N6 to Stutterheim, join R346 to authorized King Williams Town Rank and return.
- 7.1.1.2 Queenstown (Origin), Mdantsane (East London) (Destination) ecbrcchd117(3100HT3204IW10046128)From authorized Queenstown Rank, along N6 to Stutterheim, join R346 to King Williams Town, along N2 to authorized Mdantsane Rank and return.
- 7.1.1.2 Queenstown (Origin), East London (Destination) ecbrcchd118(3100HT31004U10046129)From authorized Queenstown Rank, along N6 via Stutterheim, join Northeast Expressway, along Fitzpatrick Road to authorized East London Rank and return.
- 7.1.1.2 Queenstown (Origin), Lady Frere (Destination) ecbrcchd119(3100HT3100BC10046130)From authorized Queenstown Rank, along N6, join R396 to authorized Lady Frere Rank and return.

- 7.1.1.3 Queenstown (Origin), Dordrecht (Destination) ecbrcchd120(3100HT31004H10046131)From authorized Queenstown Rank, along R392 to authorized Dordrecht Rank and return.
- 7.1.1.3 Queenstown (Origin), Sterkstroom (Destination) ecbrcchd121(3100HT3100K210046132)From authorized Queenstown Rank, along N6, join R56 to authorized Sterkstroom Rank and return.
- 7.1.1.3 Queenstown (Origin), Steynsburg (Destination) ecbrcchd122(3100HT3100K310046133)From authorized Queenstown Rank, along N6, join R56 via Molteno to authorized Steynsburg Rank and return.
- 7.1.1.3 Queenstown (Origin), Burgersdorp (Destination) ecbrcchd123(3100HT31002C10046134)From authorized Queenstown Rank, along N6, join R56 to Molteno, along R397 to authorized Burgersdorp Rank and return.
- 7.1.1.3 Queenstown (Origin), Port Elizabeth (Destination) ecbrcchd124(3100HT3100NP10046135)From authorized Queenstown Rank, along N6 to R61, along R61 to R67, along R67 via Whittlesea, join N2 via Grahamstown to authorized Port Elizabeth Rank and return.
- 7.1.1.3 Queenstown (Origin), George (Destination) ecbrcchd125(3100HT41006410046136)From authorized Queenstown Rank, along N6 to R61, along R61 to R67, along R67 via Whittlesea, join N2 via Grahamstown, Port Elizabeth and Knysna to authorized George Rank and return.
- 7.1.1.3 Queenstown (Origin), George (Destination) ecbrcchd126(3100HT41006410046137)From authorized Queenstown Rank, along N6, along R61 via Cradock, join N9, along N9 via Graaff Reinet and Uniondale, join N12, along N12 to authorized George Rank and return.
- 7.1.1.3 Queenstown Taxi Rank (Origin), Bloemfontein (Destination) ecbrcchd1395(30012K71001G10219231)From Queenstown taxi rank along N6 via Jamestown, Aliwal Noth Rouxville ,Smithfield ,Reddersburg to Bloemfontein Bastioin Square taxi rank drop and pickup and return on the same route

7.1.1.3 Queenstown Taxi Rank (Origin), Witbank (Destination) - ecbrcchd1396(30012K8100MX10219233)From Queenstown taxi rank,along N6 via Jamestown,Aliwal North,Rouxvile,join Smithfield,Reddersburg,Bloemfontein,drop and pickup at Baston Square taxi or join N8 via Kimberly,join N1 via Ventersburg,Kroonstad,or join R26 via Zastron,Wepener,join N1 via Ventersburg,Kroonstad,or join R26 via Zastron,Wepener,join R30 via Virginia,Welkom,Odendaalsrus,Bothaville,Orkney,Stillfontein,Klerksdorp,Ventersdorp,Rustenburg,or via Potchefstroom,Sasolburg,Sebokeng,Vanderbylpark,Litchenburg,Swartruggen,or take R26 via Hobhouse,LadyBrand,Ficksburg,Bethlehem,Harrismith,Vrede,Standerton,Ermelo,take N17,via Batplas,Barberton,Bethal,Secunda drop and pickup at Secunda taxi rank,join R35 via Middleburg,Nelsprui,or join R26 via,Hobhouse,Tweespruit, join R705 via Senekal,Petrustein,Helbron,Vereeniging,Meyerton,Alberton,Germiston,Boksburg,Benoni, Brakpan,Springs,Kempton Park,Tembisa,Sandton,Randburg,Krugersdorp,Roodepoort,Randfontein,Johannesburg,drop and pickup,at Park Station,Soweto,Bekkersdaal,Carltonvile,Rustenburg,Marikana, Brits,Garankuwa,Mabopane,Temba,Warmbath,Modimolle, Polokwane,Musina,or join N4 via Komatipoort to Witbank Ulda Road taxi rank drop and pickup and return on the same

 1) AOECCHLB16655 2) M NKABI 6809295966087
 3) CWECWENI A/A, ENGCOBO, ENGCOBO, 5050 United Engcobo Taxi Association

 4) not available
 New OL
 5) 1 x 15 (Seating)

Gazette Number: QTN202001 (20 Feb 2020)

6)

7.1.) Proposed List of Routes

route

7.1.1.) Minibus taxi-type service

- 7.1.1.1. Engcobo (Origin), JOHANNESBURG PARK CITY MAIN TAXI RANK (Destination) ecbrcchd2442(31005D1001S010200559)From Engcobo via Elliot, Barkly East, Lady Grey, Sterkspruit, Zastron, Wepener, Hobhouse, Tweespruit, Verkeerdevlei, join N1 via Lady Brand, Clocolan, Wellington, Senekal, Heilbron, Sasolburg, Vereeniging, Natalspruit, Germiston, Voslorus, Daveyton, Witbank or via Indwe, Dordrecht, Jamestown, Aliwal North, Rouxville, Smithfield, Redersburg, Bloemfontein, join N1 via Wynburg, Ventersburg, Kroonstad, Pretoria, Polokwane, or via Brandfort, Theunissen, Welkom, Virginia, Orkney, Klerksdorp, Ventersdorp, Rustenburg, Northern, Thabazimbi, Liphalele, or via Parys, Fochville Carletonville to Johannesburg and return either way
- 7.1.1.2. Engcobo (Origin), Durban Taxi Rank (Destination) ecbrcchd2440(31005D20018410200557)From Engcobo Taxi Rang towards Mqanduli via Idutywa, Port St Johns, Lusikisiki, Flagstaff, Bizana, Port Edward or via Bulwa, Underberg, Bethlehem, Villiers, Standerton or towards Umtata via Tsolo Qumbu, Mount Frere, Mount Ayliff, Kokstad, Umzimkulu, Ixopo, Pietermaritzburg or via Portshepston to Durban and return either way.
- 7.1.1.3. Engcobo (Origin), Cape Town Taxi Rank(Cape Town) (Destination) ecbrcchd2441(31005D4000WB10200558)From Engcobo Taxi Rank via Tsomo, Cofimvaba, Queenstown, take R61 via Tarkastad, Cradock join Graaff-Reinet, Aberdeen, Bloemfontein, Leeu-Gamka, Laingsburg, Toiseriver, Worcester, Paarl take N6 via Cathcart, Stutterheim, King William's Town, East London, Port Alfred, Alexandria, or join R67 via Whittlesea, Fort Beaufort, Grahamstown, join N2 via Port

Elizabeth, Humansdorp, Plettenberg bay, Knysna, Wilderness, George, Mosselbay, Riversdale, Heideberg, Swellendam via Montagu or join R72 via Durbanville, Bellville, Milnerton, Kraaifontein, Kuilsriver, Stellenbosch join N2 via Caledon, Campsbay, Grabouw, Somerset west, Strand or join R397 via Molteno, Burgersdorp, Bethuli, Steynsberg, Middleburg or join N9 via Willowmore, Uniondale join N12 via Oudtshoorn, join R62 via Ladysmith, via Ceres, Wellington, Boland area, Khayelitsha, Nyanga, Phillipi, Langa to Cape Town and return either way.

- 7.1.1.4. Engcobo (Origin), Kokstad (Destination) ecbrcchd238(31005D21009Z10047010)Passengers and their personal effects from Ngcobo join R61 to Umthatha join N2 to Tsolo, Qumbu, Mt'Frere, Mt' Ayliff, Kokstad, Mgababa and return
- 7.1.1.5. Engcobo (Origin), Paarl (Destination) ecbrcchd239(31005D4100GH10047011)From Ngcobo taxi rank join R61 to Tsomo, Cofimvaba, Queenstown, Tarkatad, Cradock, Graafreinet, Arbedeen, Beaufort West, Lynsburg, Toiseriver, Wocester, Paarl and return
- 7.1.1.6. Engcobo (Origin), Welkom (Via Point 1), Rustenburg (Via Point 2), Klerksdorp (Destination) ecbrcchd244(31005D61009S10047016)From Ngcobo taxi rank join R30 to Welkom, Rusternburg, Klerksdorp and return on the same route
- 7.1.1.7. Engcobo (Origin), Pietermaritzburg (PMB/Msunduzi) (Destination) ecbrcchd243(31005D22068T10047015)From Ngcobo taxi rank join R61 to Umthatha join N2 to Umzimkhulu join R56 to Matatiele, Mt'Fletcher, Ixhopo, Richmond, Pietermaritzburg and return
- 7.1.1.8. Engcobo (Origin), Pretoria (Destination) ecbrcchd242(31005D1100HM10047014)From Ngcobo taxi rank join N1 to Bloemfontein, Germiston, Johannesburg, Pretoria and return.
- 7.1.1.9. Engcobo (Origin), Bizana (Destination) ecbrcchd241(31005D31001F10047013)From Ngcobo taxi rank join R61 to Umthatha Lebode, Ngqeleni, Port St Johns, Flagstaff, Bizana and return
- 7.1.1.1 Engcobo (Origin), Cape Town CBD (City of Cape Town) (Destination) ecbrcchd240(31005D4209SS10047012)From Ngcobo taxi rank join R61 to Umthatha via Mqanduli, join N2 to Idutywa, Butterworth, East London, King Williams'town, Grahamstown, Port Elizabeth, Cape Town and return.

1) AOECCHLB16674 2) SIYABONGA JUSTICE MJIKELO 0 8407016062084	3) P.O. BOX 509, CALA, CALA, 5455
<ul><li>4) not available New OL</li><li>6)</li></ul>	5) 1 x 15 (Seating) Gazette Number: QTN202001 (20 Feb 2020)
<ul><li>7.1.) Proposed List of Routes</li><li>7.1.1.) Charter service</li></ul>	

7.1.1.1. Cala (Origin), Cala (Destination) - ecbrcchdchar006(31002G31002G00133781)The conveyence of persons and their personal effects on pre-arranged trips from Xalanga municipality to points within RSA and return back , no passengers to be picked up on the route

1) AOECCHLB166	76 2) NOLISINI NOLUTHANDO ALICIA	3) P.O. BOX 1085, CALA, CALA, 5455 Xalanga Taxi
6	JELWANA 7106061526081	Association
<ol><li>not available</li></ol>	New OL	5) 1 x 15 (Seating)
6)		Gazette Number: QTN202001 (20 Feb 2020)

7.1.) Proposed List of Routes

7.1.1.) Minibus taxi-type service

- 7.1.1.1. Cala (Origin), Elliot (Destination) ecbrcchd226(31002G31005400046249)From Cala Rank, along R396 to Elliot Rank and return.
- 7.1.1.2. Cala (Origin), Engcobo (Destination) ecbrcchd230(31002G31005D10046259)From Cala Rank, along R396, join unmarked road via Cala Pass to Engcobo and return.
- 7.1.1.3. Cala (Origin), Lady Frere (Destination) ecbrcchd231(31002G3100BC10046260)From Cala Rank, along R396 to Lady Frere Rank and return.
- 7.1.1.4. Cala (Origin), Indwe (Destination) ecbrcchd232(31002G31008I10046261)From Cala Rank, along R396, join secondary road to Indwe Rank and return.
- 7.1.1.5. Cala (Origin), Dordrecht (Destination) ecbrcchd233(31002G31004H10046262)From Cala Rank, along R396, join secondary road to Indwe, along R56 to Dordrecht Rank and return.

- 7.1.1.6. Cala (Origin), Cape Town CBD (City of Cape Town) (Destination) ecbrcchd234(31002G4209SS10046263)From Cala Rank, along R396 to Queenstown, along N6 via Stutterheim, join R346 to King Williams Town, along N2 via Port Elizabeth, Mosselbay and Somerset West to authorized Cape Town Rank and return.
- 7.1.1.7. Cala (Origin), Johannesburg Other (Johannesburg South) (Destination) ecbrcchd237(31002G12059J10046266)From Cala Rank, along R396 to Elliot, along R58 via Barkley East to Aliwal North, along N6 to Bloemfontein, along R30 via Theunissen and Orkney to Klerksdorp, along N12 via Potchefstroom to authorized Johannesburg Rank and return.
- 7.1.1.8. Cala (Origin), Cape Town CBD (City of Cape Town) (Destination) ecbrcchd235(31002G4209SS10046264)From Cala Rank, along R396 to Queenstown, along N6, along R61 via Cradock, join N9 to Aberdeen, along R61 to Beaufort West, along N1 via Laingsburg and Paarl to authorized Cape Town Rank and return.
- 7.1.1.9. Cala (Origin), Johannesburg Other (Johannesburg South) (Destination) ecbrcchd236(31002G12059J10046265)From Cala Rank, along R396 to Elliot, along R58 via Barkley East to Aliwal North, along N6, join N1 bypassing Bloemfontein via Kroonstad and Vanderbijlpark to authorized Johannesburg Rank and return.
- 7.1.1.1 Cala (Origin), Cala (Destination) ecbrcchd227(31002G31002G00046250)From Cala Rank to Askeaton, Indwana, Seplana, Zuphaphasi, Manzimahle, Langanci, Mthingwevu, Taleni, Nbenge, Nyalasa, Sifondile, Mceula, Zikhonwane, Lafuta, Tsengiwe, Ncora, Mbewula, Manzimdaka, Mnxe, Mgwalana, Rabers and Endwana.
- 7.1.1.1 Cala (Origin), Cofimvaba (Destination) ecbrcchd228(31002G31003910046251)From Cala Rank, along R396, join unmarked gravel road, along R61 to Cofimvaba Rank and return.
- 7.1.1.1 Cala (Origin), Tsomo (Destination) ecbrcchd229(31002G3100L210046252)From Cala Rank, along unmarked road, join R61 to Tsomo and return.
- 7.1.1.1 Cala Taxi Rank (Origin), MESSINA TAXI RANK (Destination) ecbrcchd0238(3001DW5001CQ10201441)From Cala Taxi Rank along R396 via Elliot, via Barkley East, Aliwal North, or via Indwe, Dordrecht, Jamestown, Rouxville, Smithfield, Redersburg, Bloemfontein, or join N8 via Kimberley, join N1 via Ventersburg, Kroonstad, or join R392 via Herschel, Sterkspruit, or join R26 via Zastron, Wepener, join R07 via Senekal, Petrustein, Helbrow, Vereeniging, Meyerton, Alberton, Germiston, Boksburg, Benoni, Brakpan, Springs, Kemptonpark, Tembisa, Sandton, Randburg, Krugersdorp, Randfontein, Johannesburg, Soweto, Westonaria, Carletonville, Rustenburg or join R30 via Virginia, Welkom, Odendaalsrus, Bothaville, Orkney, Stilfontein, Klerksdorp, Potchefstroom, Sasolburg, Sebokeng, Vanderbeilpark, Lichtenburg, Swartruggens, Pretoria or join R26 via Lady Brand, Ficksburg, Fouriesburg, Bethlehem, Harrismith, Vrede, Standerton, Ermelo, join N17 via Bethal, Secunda, Middleburg, join N4 via Komartipoort, or join R392 via Ugie, Maclear, Mount Fletcher, Matatiele, Kokstad, or join R50 towards Umzimkulu, Harding, Portshepston, Richmond, Durban, Richardsbay, Howick, Escourt, Ladysmith, or via Marikana, Brits, Garankuwa, Mabopane, Themba, Wambath, Modimolle, Polokwane to Musina and return either way.
- 7.1.1.1 Cala Taxi Rank (Origin), Cape Town Taxi Rank(Cape Town) (Destination) ecbkrcchd0239(3001DW4000WB10201444)From Cala Taxi Rank via Lady Frere join R396 via Queenstown, take R61 via Tarkastad, Cradock, join N9 via Graaff-Reinet, Aberdeen or join N6 via Cathcart, Stutterheim, King William's Town, East London, Port Alfred, Alexandria or take R67 via Whittlesea, Fortbeaufort, Grahamstown, join N2 via Port Elizabeth, Humansdorp, Plettenberg bay, Knysna, Wilderness, George, Mosselbay, Riversdale, Heideberg, Swellendam, Montagu or join R72 via Durbanville, Bellville, Milnerton, Kraaifontein, Kuilsriver, Stellenbosch or join R318 via Molteno, Burgersdorp, Bethuli, join R56 via Steynsburg, Middleburg, De Aar, Britstown, Upington, Springbok, Malmasberry, Houtbay, Simonstown, or join N9 via Aberdeen, Willmore, Uniondale, join N12 via Oudtshoorn, join R62 via Ladysmith or via Ceres, Wellington, Boland Areas, Khayelitsha, Nyanga, Phillipi, Langa to Cape Town and return either way.

1)	AOECCHLB16677	2) ELIAS HLONIPHILE KEWUTI	3) SITHEBE A/A, NGCOBO, NGCOBO, 5050 United
	7	6401115818084	Engcobo Taxi Association
4)	not available	New OL	5) 1 x 15 (Seating)
6)			Gazette Number: QTN202001 (20 Feb 2020)

7.1.1.) Minibus taxi-type service

- 7.1.1.1. Engcobo (Origin), Pietermaritzburg (PMB/Msunduzi) (Destination) ecbrcchd243(31005D22068T10047015)From Ngcobo taxi rank join R61 to Umthatha join N2 to Umzimkhulu join R56 to Matatiele, Mt'Fletcher, Ixhopo, Richmond, Pietermaritzburg and return
- 7.1.1.2. Engcobo (Origin), Welkom (Via Point 1), Rustenburg (Via Point 2), Klerksdorp (Destination) ecbrcchd244(31005D61009S10047016)From Ngcobo taxi rank join R30 to Welkom, Rusternburg, Klerksdorp and return on the same route
- 7.1.1.3. Engcobo (Origin), Bizana (Destination) ecbrcchd241(31005D31001F10047013)From Ngcobo taxi rank join R61 to Umthatha Lebode, Ngqeleni, Port St Johns, Flagstaff, Bizana and return

- 7.1.1.4. Engcobo (Origin), Pretoria (Destination) ecbrcchd242(31005D1100HM10047014)From Ngcobo taxi rank join N1 to Bloemfontein, Germiston, Johannesburg, Pretoria and return.
- 7.1.1.5. Engcobo (Origin), Kokstad (Destination) ecbrcchd238(31005D21009Z10047010)Passengers and their personal effects from Ngcobo join R61 to Umthatha join N2 to Tsolo, Qumbu, Mt'Frere, Mt' Ayliff, Kokstad, Mgababa and return
- 7.1.1.6. Engcobo (Origin), Paarl (Destination) ecbrcchd239(31005D4100GH10047011)From Ngcobo taxi rank join R61 to Tsomo, Cofimvaba, Queenstown, Tarkatad, Cradock, Graafreinet, Arbedeen, Beaufort West, Lynsburg, Toiseriver, Wocester, Paarl and return
- 7.1.1.7. Engcobo (Origin), Cape Town CBD (City of Cape Town) (Destination) ecbrcchd240(31005D4209SS10047012)From Ngcobo taxi rank join R61 to Umthatha via Mqanduli, join N2 to Idutywa, Butterworth, East London, King Williams'town, Grahamstown, Port Elizabeth, Cape Town and return.
- 7.1.1.8. Engcobo (Origin), JOHANNESBURG PARK CITY MAIN TAXI RANK (Destination) ecbrcchd2442(31005D1001S010200559)From Engcobo via Elliot, Barkly East, Lady Grey, Sterkspruit, Zastron, Wepener, Hobhouse, Tweespruit, Verkeerdevlei, join N1 via Lady Brand, Clocolan, Wellington, Senekal, Heilbron, Sasolburg, Vereeniging, Natalspruit, Germiston, Voslorus, Daveyton, Witbank or via Indwe, Dordrecht, Jamestown, Aliwal North, Rouxville, Smithfield, Redersburg, Bloemfontein, join N1 via Wynburg, Ventersburg, Kroonstad, Pretoria, Polokwane, or via Brandfort, Theunissen, Welkom, Virginia, Orkney, Klerksdorp, Ventersdorp, Rustenburg, Northern, Thabazimbi, Liphalele, or via Parys, Fochville Carletonville to Johannesburg and return either way
- 7.1.1.9. Engcobo (Origin), Durban Taxi Rank (Destination) ecbrcchd2440(31005D20018410200557)From Engcobo Taxi Rang towards Mqanduli via Idutywa, Port St Johns, Lusikisiki, Flagstaff, Bizana, Port Edward or via Bulwa, Underberg, Bethlehem, Villiers, Standerton or towards Umtata via Tsolo Qumbu, Mount Frere, Mount Ayliff, Kokstad, Umzimkulu, Ixopo, Pietermaritzburg or via Portshepston to Durban and return either way.
- 7.1.1.1 Engcobo (Origin), Cape Town Taxi Rank(Cape Town) (Destination) ecbrcchd2441(31005D4000WB10200558)From Engcobo Taxi Rank via Tsomo, Cofimvaba, Queenstown, take R61 via Tarkastad, Cradock join Graaff-Reinet, Aberdeen, Bloemfontein, Leeu-Gamka, Laingsburg, Toiseriver, Worcester, Paarl take N6 via Cathcart, Stutterheim, King William's Town, East London, Port Alfred, Alexandria, or join R67 via Whittlesea, Fort Beaufort, Grahamstown, join N2 via Port Elizabeth, Humansdorp, Plettenberg bay, Knysna, Wilderness, George, Mosselbay, Riversdale, Heideberg, Swellendam via Montagu or join R72 via Durbanville, Bellville, Milnerton, Kraaifontein, Kuilsriver, Stellenbosch join N2 via Caledon, Campsbay, Grabouw, Somerset west, Strand or join R397 via Molteno, Burgersdorp, Bethuli, Steynsberg, Middleburg or join N9 via Willowmore, Uniondale join N12 via Oudtshoorn, join R62 via Ladysmith, via Ceres, Wellington, Boland area, Khayelitsha, Nyanga, Phillipi, Langa to Cape Town and return either way.

1) AOECCHLB16678 2) LIZWE SOBANTU 8212135866088	3) P.O. BOX 4, ENGCOBO, ENGCOBO, 5050 United
0	Engcobo Taxi Association
4) not available New OL	5) 1 x 15 (Seating)
6)	Gazette Number: QTN202001 (20 Feb 2020)

7.1.1.) Minibus taxi-type service

- 7.1.1.1. Engcobo (Origin), Cape Town Taxi Rank(Cape Town) (Destination) ecbrcchd2441(31005D4000WB10200558)From Engcobo Taxi Rank via Tsomo, Cofimvaba, Queenstown, take R61 via Tarkastad, Cradock join Graaff-Reinet, Aberdeen, Bloemfontein, Leeu-Gamka, Laingsburg, Toiseriver, Worcester, Paarl take N6 via Cathcart, Stutterheim, King William's Town, East London, Port Alfred, Alexandria, or join R67 via Whittlesea, Fort Beaufort, Grahamstown, join N2 via Port Elizabeth, Humansdorp, Plettenberg bay, Knysna, Wilderness, George, Mosselbay, Riversdale, Heideberg, Swellendam via Montagu or join R72 via Durbanville, Bellville, Milnerton, Kraaifontein, Kuilsriver, Stellenbosch join N2 via Caledon, Campsbay, Grabouw, Somerset west, Strand or join R397 via Molteno, Burgersdorp, Bethuli, Steynsberg, Middleburg or join N9 via Willowmore, Uniondale join N12 via Oudtshoorn, join R62 via Ladysmith, via Ceres, Wellington, Boland area, Khayelitsha, Nyanga, Phillipi, Langa to Cape Town and return either way.
- 7.1.1.2. Engcobo (Origin), JOHANNESBURG PARK CITY MAIN TAXI RANK (Destination) ecbrcchd2442(31005D1001S010200559)From Engcobo via Elliot, Barkly East, Lady Grey, Sterkspruit, Zastron, Wepener, Hobhouse, Tweespruit, Verkeerdevlei, join N1 via Lady Brand, Clocolan, Wellington, Senekal, Heilbron, Sasolburg, Vereeniging, Natalspruit, Germiston, Voslorus, Daveyton, Witbank or via Indwe, Dordrecht, Jamestown, Aliwal North, Rouxville, Smithfield, Redersburg, Bloemfontein, join N1 via Wynburg, Ventersburg, Kroonstad, Pretoria, Polokwane, or via Brandfort, Theunissen, Welkom, Virginia, Orkney, Klerksdorp, Ventersdorp, Rustenburg, Northern, Thabazimbi, Liphalele, or via Parys, Fochville Carletonville to Johannesburg and return either way
- 7.1.1.3. Engcobo (Origin), Durban Taxi Rank (Destination) ecbrcchd2440(31005D20018410200557)From Engcobo Taxi Rang towards Mqanduli via Idutywa, Port St Johns, Lusikisiki, Flagstaff, Bizana, Port Edward or via Bulwa, Underberg, Bethlehem, Villiers, Standerton or towards Umtata via Tsolo Qumbu, Mount Frere, Mount Ayliff, Kokstad, Umzimkulu, Ixopo, Pietermaritzburg or via Portshepston to Durban and return either way.

- 7.1.1.4. Engcobo (Origin), Cape Town CBD (City of Cape Town) (Destination) ecbrcchd240(31005D4209SS10047012)From Ngcobo taxi rank join R61 to Umthatha via Mqanduli, join N2 to Idutywa, Butterworth, East London, King Williams'town, Grahamstown, Port Elizabeth, Cape Town and return.
- 7.1.1.5. Engcobo (Origin), Bizana (Destination) ecbrcchd241(31005D31001F10047013)From Ngcobo taxi rank join R61 to Umthatha Lebode, Ngqeleni, Port St Johns, Flagstaff, Bizana and return
- 7.1.1.6. Engcobo (Origin), Kokstad (Destination) ecbrcchd238(31005D21009Z10047010)Passengers and their personal effects from Ngcobo join R61 to Umthatha join N2 to Tsolo, Qumbu, Mt'Frere, Mt' Ayliff, Kokstad, Mgababa and return
- 7.1.1.7. Engcobo (Origin), Paarl (Destination) ecbrcchd239(31005D4100GH10047011)From Ngcobo taxi rank join R61 to Tsomo, Cofimvaba, Queenstown, Tarkatad, Cradock, Graafreinet, Arbedeen, Beaufort West, Lynsburg, Toiseriver, Wocester, Paarl and return
- 7.1.1.8. Engcobo (Origin), Pretoria (Destination) ecbrcchd242(31005D1100HM10047014)From Ngcobo taxi rank join N1 to Bloemfontein, Germiston, Johannesburg, Pretoria and return.
- 7.1.1.9. Engcobo (Origin), Pietermaritzburg (PMB/Msunduzi) (Destination) ecbrcchd243(31005D22068T10047015)From Ngcobo taxi rank join R61 to Umthatha join N2 to Umzimkhulu join R56 to Matatiele, Mt'Fletcher, Ixhopo, Richmond, Pietermaritzburg and return
- 7.1.1.1 Engcobo (Origin), Welkom (Via Point 1), Rustenburg (Via Point 2), Klerksdorp (Destination) ecbrcchd244(31005D61009S10047016)From Ngcobo taxi rank join R30 to Welkom, Rusternburg, Klerksdorp and return on the same route

1) AOECCHLB16683 2) SIMON TORONTO MNYUKO	3) 27 FLETCHER STREET, INDWE, INDWE, 5445
1 6404115665083	INDWE TAXI ASSOCIATION
4) not available New OL	5) 1 x 15 (Seating)
6)	Gazette Number: QTN202001 (20 Feb 2020)

7.1.1.) Minibus taxi-type service

- 7.1.1.1. Indwe (Origin), Durban Metro (Destination) ecbrcchd045(31008l21004R10046023)From authorized Indwe Rank, along R56 via Elliot, along R396 via Maclear and Tsolo, join N2 via Port Shepstone to authorized Durban Rank and return.
- 7.1.1.2. Indwe (Origin), Cape Town CBD (City of Cape Town) (Destination) ecbrcchd043(31008l4209SS10046021)From authorized indwe Rank, along R56 via Molteno to Middelburg, along R398 to N1, along N1 via Beaufort West and Laingsburg to authorized Cape Town Rank and return.
- 7.1.1.3. Indwe (Origin), Johannesburg Other (Johannesburg South) (Destination) ecbrcchd044(31008I12059J10046022)From authorized Indwe Rank, along R56, join N6 via Aliwal North and Smithfield, join the N1 and bypass Bloemfontein, along N1 via Kroonstad to authorized Johannesburg Rank and return.
- 7.1.1.4. Indwe (Origin), Dordrecht (Destination) ecbrcchd038(31008I31004H00046016)From Indwe Rank, along R56, dropping off and picking up passengers at Farms, continue along R56 to Dordrecht Rank and return.
- 7.1.1.5. Indwe (Origin), Lady Frere (Destination) ecbrcchd039(31008I3100BC00046017)From Indwe Rank, along R56, dropping off and picking up passengers at Villages, join R396 to Villages, continue along R396 to Lady Frere Rank and return.
- 7.1.1.6. Indwe (Origin), Elliot (Destination) ecbrcchd040(31008l31005410046018)From Indwe Rank, along R56, dropping off and picking up passengers at Ida, continue along R56 to Elliot Rank and return.
- 7.1.1.7. Indwe (Origin), Cala (Destination) ecbrcchd041(31008I31002G10046019)From Indwe Rank, along R56, dropping off and picking up passengers at Villages, join R396 to Villages, continue along R396 to Cala Rank and return.
- 7.1.1.8. Indwe (Origin), Queenstown (Destination) ecbrcchd042(31008I3100HT10046020)From Indwe Rank, along R56, join R392, join R396 to authorized Queenstown Rank and return.
- 7.1.1.9. Indwe Taxi Rank (Origin), Indwe (Indwe) (Destination) ecbrcchd0049(30013C3202NR00201407)From Indwe Taxi Rank via Vukani Village, Guba Farms, Guba Hoek, Platkop, Machibeni, Mhlanga, Mgwalana, Lupapasi, Mceula, Hala No. 1 Hala No. 2, Ida Farms, and all surrounding farms and return back to Indwe Taxi Rank either way.
- 7.1.1.1 Indwe Taxi Rank (Origin), MESSINA TAXI RANK (Destination) ecbrcchd0047(30013C5001CQ10201400)From Indwe Taxi Rank join R56 via Dordrecht join N6 via Jamestown, Aliwal North, Rouxville, Smithfield, Redersburg, Bloemfontein join N1 via Ventersburg, Kroonstad, Johannesburg or join R56 via Elliot, Barkley East, turn right via Sterkspruit, Zastron,

Wepener, Lady Brand, Dewetsdorp, Hobhouse, Tweespruit, Senekal, Petrustein, Helbron, Sasolburg, Vereeniging, Germiston, Meyerton, Alberton, Boksburg, Benoni, Brakpan, Springs, Kempton Park, Tembisa, Sandton, Randburg, Krugersdorp, Roodepoort, Randfontein, Soweto, Westonaria, Carletonville, Rustenburg, Marikana, Brits, Garankuwa, Mabopane, Themba, Modimolle or join R30 via Virginia, Welkom, Odendaalsrus, Bothaville, Orkney, Stilfontein, Klerksdorp, Potchefstroom, Sebokeng, Vanderbeilpark, Lichtenburg, Parys, Foschville, Evaton, Nigel, Springs or join R26 via Lady brand, Ficksburg, Fouriesburg, Bethlehem, Harrismith, Vrede, Standerton, Ermelo join N17 via Bethel, Secunda join R35 via Middleburg join N4 towards via Komatipoort to Musina and return either way on the same route.

- 7.1.1.1 Indwe Taxi Rank (Origin), Durban Taxi Rank (Destination) ecbrcchd0048(30013C20018410201403)From Indwe Taxi Rank join R56 via Elliot, Ugie, Maclear, Mount Fletcher, Matatiele, Kokstad or towards Tsolo join N2 via Engcobo, Umtata, Qumbu, Mount Ayliff or towards UMzimkhulu, Harding, Port Shepstone, Richmond, Pietmaritzburg, join N3 to Durban Taxi Rank and return either way on the same route.
- 7.1.1.1 Indwe Taxi Rank (Origin), Cape Town Taxi Rank(Cape Town) (Destination) ecbrcchd0046(30013C4000WB10201398)From Indwe Taxi Rank join R56 towards Dordrecht, Molteno, Steynsburg, Middleburg, join N10 via Hannover, join N1 via Richmond, Three Sisters, Beaufort West, Laingsburg, Worcester, Paarl or join N9 via Graaff-Reinet, Arbedeen or join R392 via Queenstown or join R61 via Tarkastad, Cradock or join R67 via Whittlesea, Fortbeaufort, Grahamstown, join N2 towards Port Elizabeth, Humansdorp, Plettenberg bay, Knysna, Wilderness, George, Mosselbay, Riversdale, Heidelberg, Swellendam, join R318 via Montagu, Robertson, Ashton, Villersdorp, Caledon, Cansbaai, Harmanus, Grabouw, Somerset West, Strand, Ceres, Boland Areas, Khayelitsha, Nyanga, Phillipi, Langa, Mfuleni, Mitchelsplain or join R56 via De Aar, Britstown, Prieska, Upington or join N7 via Malmasberry, Houtbay, Simonstown or join N9 via Willowmore, Uniondale or join N12 via Oudtshoorn, Ladysmith to Cape Town Taxi Rank and return either way on the same route.

1) AOECCHLB16683 2) SIMON TORONTO MNYUKO	3) 27 FLETCHER STREET, INDWE, INDWE, 5445
3 6404115665083	INDWE TAXI ASSOCIATION
4) not available New OL	5) 1 x 15 (Seating)
6)	Gazette Number: QTN202001 (20 Feb 2020)

7.1.) Proposed List of Routes

- 7.1.1.1. Indwe Taxi Rank (Origin), Durban Taxi Rank (Destination) ecbrcchd0048(30013C20018410201403)From Indwe Taxi Rank join R56 via Elliot, Ugie, Maclear, Mount Fletcher, Matatiele, Kokstad or towards Tsolo join N2 via Engcobo, Umtata, Qumbu, Mount Ayliff or towards UMzimkhulu, Harding, Port Shepstone, Richmond, Pietmaritzburg, join N3 to Durban Taxi Rank and return either way on the same route.
- 7.1.1.2. Indwe Taxi Rank (Origin), Indwe (Indwe) (Destination) ecbrcchd0049(30013C3202NR00201407)From Indwe Taxi Rank via Vukani Village, Guba Farms, Guba Hoek, Platkop, Machibeni, Mhlanga, Mgwalana, Lupapasi, Mceula, Hala No. 1 Hala No. 2, Ida Farms, and all surrounding farms and return back to Indwe Taxi Rank either way.
- 7.1.1.3. Indwe Taxi Rank (Origin), MESSINA TAXI RANK (Destination) ecbrcchd0047(30013C5001CQ10201400)From Indwe Taxi Rank join R56 via Dordrecht join N6 via Jamestown, Aliwal North, Rouxville, Smithfield, Redersburg, Bloemfontein join N1 via Ventersburg, Kroonstad, Johannesburg or join R56 via Elliot, Barkley East, turn right via Sterkspruit, Zastron, Wepener, Lady Brand, Dewetsdorp, Hobhouse, Tweespruit, Senekal, Petrustein, Helbron, Sasolburg, Vereeniging, Germiston, Meyerton, Alberton, Boksburg, Benoni, Brakpan, Springs, Kempton Park, Tembisa, Sandton, Randburg, Krugersdorp, Roodepoort, Randfontein, Soweto, Westonaria, Carletonville, Rustenburg, Marikana, Brits, Garankuwa, Mabopane, Themba, Modimolle or join R30 via Virginia, Welkom, Odendaalsrus, Bothaville, Orkney, Stilfontein, Klerksdorp, Potchefstroom, Sebokeng, Vanderbeilpark, Lichtenburg, Parys, Foschville, Evaton, Nigel, Springs or join R26 via Lady brand, Ficksburg, Fouriesburg, Bethlehem, Harrismith, Vrede, Standerton, Ermelo join N17 via Bethel, Secunda join R35 via Middleburg join N4 towards via Komatipoort to Musina and return either way on the same route.
- 7.1.1.4. Indwe Taxi Rank (Origin), Cape Town Taxi Rank(Cape Town) (Destination) ecbrcchd0046(30013C4000WB10201398)From Indwe Taxi Rank join R56 towards Dordrecht, Molteno, Steynsburg, Middleburg, join N10 via Hannover, join N1 via Richmond, Three Sisters, Beaufort West, Laingsburg, Worcester, Paarl or join N9 via Graaff-Reinet, Arbedeen or join R392 via Queenstown or join R61 via Tarkastad, Cradock or join R67 via Whittlesea, Fortbeaufort, Grahamstown, join N2 towards Port Elizabeth, Humansdorp, Plettenberg bay, Knysna, Wilderness, George, Mosselbay, Riversdale, Heidelberg, Swellendam, join R318 via Montagu, Robertson, Ashton, Villersdorp, Caledon, Cansbaai, Harmanus, Grabouw, Somerset West, Strand, Ceres, Boland Areas, Khayelitsha, Nyanga, Phillipi, Langa, Mfuleni, Mitchelsplain or join R56 via De Aar, Britstown, Prieska, Upington or join N7 via Malmasberry, Houtbay, Simonstown or join N9 via Willowmore, Uniondale or join N12 via Oudtshoorn, Ladysmith to Cape Town Taxi Rank and return either way on the same route.
- 7.1.1.5. Indwe (Origin), Queenstown (Destination) ecbrcchd042(31008I3100HT10046020)From Indwe Rank, along R56, join R392, join R396 to authorized Queenstown Rank and return.
- 7.1.1.6. Indwe (Origin), Cape Town CBD (City of Cape Town) (Destination) ecbrcchd043(31008l4209SS10046021)From authorized indwe Rank, along R56 via Molteno to Middelburg, along R398 to N1, along N1 via Beaufort West and

<sup>7.1.1.)</sup> Minibus taxi-type service

Laingsburg to authorized Cape Town Rank and return.

- 7.1.1.7. Indwe (Origin), Elliot (Destination) ecbrcchd040(31008l31005410046018)From Indwe Rank, along R56, dropping off and picking up passengers at Ida, continue along R56 to Elliot Rank and return.
- 7.1.1.8. Indwe (Origin), Cala (Destination) ecbrcchd041(31008I31002G10046019)From Indwe Rank, along R56, dropping off and picking up passengers at Villages, join R396 to Villages, continue along R396 to Cala Rank and return.
- 7.1.1.9. Indwe (Origin), Dordrecht (Destination) ecbrcchd038(31008I31004H00046016)From Indwe Rank, along R56, dropping off and picking up passengers at Farms, continue along R56 to Dordrecht Rank and return.
- 7.1.1.1 Indwe (Origin), Lady Frere (Destination) ecbrcchd039(31008I3100BC00046017)From Indwe Rank, along R56, dropping off and picking up passengers at Villages, join R396 to Villages, continue along R396 to Lady Frere Rank and return.
- 7.1.1.1 Indwe (Origin), Johannesburg Other (Johannesburg South) (Destination) ecbrcchd044(31008l12059J10046022)From authorized Indwe Rank, along R56, join N6 via Aliwal North and Smithfield, join the N1 and bypass Bloemfontein, along N1 via Kroonstad to authorized Johannesburg Rank and return.
- 7.1.1.1 Indwe (Origin), Durban Metro (Destination) ecbrcchd045(31008l21004R10046023)From authorized Indwe Rank, along R56 via Elliot, along R396 via Maclear and Tsolo, join N2 via Port Shepstone to authorized Durban Rank and return.

1) AOECCHLB166	97 2) SHADRACK NTUTUZELI NDABULA	3) TSENGIWE LOCATION, CALA, CALA, 5455 Xalanga
0	5507275656089	Taxi Association
<ol><li>not available</li></ol>	New OL	5) 1 x 15 (Seating)
6)		Gazette Number: QTN202001 (20 Feb 2020)
,		5) 1 x 15 (Seating)

7.1.) Proposed List of Routes

7.1.1.) Minibus taxi-type service

- 7.1.1.1. Cala (Origin), Cofimvaba (Destination) ecbrcchd228(31002G31003910046251)From Cala Rank, along R396, join unmarked gravel road, along R61 to Cofimvaba Rank and return.
- 7.1.1.2. Cala (Origin), Tsomo (Destination) ecbrcchd229(31002G3100L210046252)From Cala Rank, along unmarked road, join R61 to Tsomo and return.
- 7.1.1.3. Cala (Origin), Johannesburg Other (Johannesburg South) (Destination) ecbrcchd236(31002G12059J10046265)From Cala Rank, along R396 to Elliot, along R58 via Barkley East to Aliwal North, along N6, join N1 bypassing Bloemfontein via Kroonstad and Vanderbijlpark to authorized Johannesburg Rank and return.
- 7.1.1.4. Cala (Origin), Johannesburg Other (Johannesburg South) (Destination) ecbrcchd237(31002G12059J10046266)From Cala Rank, along R396 to Elliot, along R58 via Barkley East to Aliwal North, along N6 to Bloemfontein, along R30 via Theunissen and Orkney to Klerksdorp, along N12 via Potchefstroom to authorized Johannesburg Rank and return.
- 7.1.1.5. Cala (Origin), Elliot (Destination) ecbrcchd226(31002G31005400046249)From Cala Rank, along R396 to Elliot Rank and return.
- 7.1.1.6. Cala (Origin), Cala (Destination) ecbrcchd227(31002G31002G00046250)From Cala Rank to Askeaton, Indwana, Seplana, Zuphaphasi, Manzimahle, Langanci, Mthingwevu, Taleni, Nbenge, Nyalasa, Sifondile, Mceula, Zikhonwane, Lafuta, Tsengiwe, Ncora, Mbewula, Manzimdaka, Mnxe, Mgwalana, Rabers and Endwana.
- 7.1.1.7. Cala (Origin), Cape Town CBD (City of Cape Town) (Destination) ecbrcchd234(31002G4209SS10046263)From Cala Rank, along R396 to Queenstown, along N6 via Stutterheim, join R346 to King Williams Town, along N2 via Port Elizabeth, Mosselbay and Somerset West to authorized Cape Town Rank and return.
- 7.1.1.8. Cala (Origin), Cape Town CBD (City of Cape Town) (Destination) ecbrcchd235(31002G4209SS10046264)From Cala Rank, along R396 to Queenstown, along R61 via Cradock, join N9 to Aberdeen, along R61 to Beaufort West, along N1 via Laingsburg and Paarl to authorized Cape Town Rank and return.
- 7.1.1.9. Cala (Origin), Indwe (Destination) ecbrcchd232(31002G31008I10046261)From Cala Rank, along R396, join secondary road to Indwe Rank and return.
- 7.1.1.1 Cala (Origin), Dordrecht (Destination) ecbrcchd233(31002G31004H10046262)From Cala Rank, along R396, join secondary road to Indwe, along R56 to Dordrecht Rank and return.
- 7.1.1.1 Cala (Origin), Engcobo (Destination) ecbrcchd230(31002G31005D10046259)From Cala Rank, along R396, join unmarked road via Cala Pass to Engcobo and return.

- 7.1.1.1 Cala (Origin), Lady Frere (Destination) ecbrcchd231(31002G3100BC10046260)From Cala Rank, along R396 to Lady Frere Rank and return.
- 7.1.1.1 Cala Taxi Rank (Origin), MESSINA TAXI RANK (Destination) ecbrcchd0238(3001DW5001CQ10201441)From Cala Taxi Rank along R396 via Elliot, via Barkley East, Aliwal North, or via Indwe, Dordrecht, Jamestown, Rouxville, Smithfield, Redersburg, Bloemfontein, or join N8 via Kimberley, join N1 via Ventersburg, Kroonstad, or join R392 via Herschel, Sterkspruit, or join R26 via Zastron, Wepener, join R07 via Senekal, Petrustein, Helbrow, Vereeniging, Meyerton, Alberton, Germiston, Boksburg, Benoni, Brakpan, Springs, Kemptonpark, Tembisa, Sandton, Randburg, Krugersdorp, Randfontein, Johannesburg, Soweto, Westonaria, Carletonville, Rustenburg or join R30 via Virginia, Welkom, Odendaalsrus, Bothaville, Orkney, Stilfontein, Klerksdorp, Potchefstroom, Sasolburg, Sebokeng, Vanderbeilpark, Lichtenburg, Swartruggens, Pretoria or join R26 via Lady Brand, Ficksburg, Fouriesburg, Bethlehem, Harrismith, Vrede, Standerton, Ermelo, join N17 via Bethal, Secunda, Middleburg, join N4 via Komartipoort, or join R392 via Ugie, Maclear, Mount Fletcher, Matatiele, Kokstad, or join R61 via Cofimvaba, Engcobo, Umtata or join R409 via Tsomo, join N2 via Butterworth, Idutywa, Tsolo, Qumbu or join R56 towards Umzimkulu, Harding, Portshepston, Richmond, Durban, Richardsbay, Howick, Escourt, Ladysmith, or via Marikana, Brits, Garankuwa, Mabopane, Themba, Wambath, Modimolle, Polokwane to Musina and return either way.
- 7.1.1.1 Cala Taxi Rank (Origin), Cape Town Taxi Rank(Cape Town) (Destination) -

ecbkrcchd0239(3001D/W4000WB10201444)From Cala Taxi Rank via Lady Frere join R396 via Queenstown, take R61 via Tarkastad, Cradock, join N9 via Graaff-Reinet, Aberdeen or join N6 via Cathcart, Stutterheim, King William's Town, East London, Port Alfred, Alexandria or take R67 via Whittlesea, Fortbeaufort, Grahamstown, join N2 via Port Elizabeth, Humansdorp, Plettenberg bay, Knysna, Wilderness, George, Mosselbay, Riversdale, Heideberg, Swellendam, Montagu or join R72 via Durbanville, Bellville, Milnerton, Kraaifontein, Kuilsriver, Stellenbosch or join R318 via Molteno, Burgersdorp, Bethuli, join R56 via Steynsburg, Middleburg, De Aar, Britstown, Upington, Springbok, Malmasberry, Houtbay, Simonstown, or join N9 via Aberdeen, Willmore, Uniondale, join N12 via Oudtshoorn, join R62 via Ladysmith or via Ceres, Wellington, Boland Areas, Khayelitsha, Nyanga, Phillipi, Langa to Cape Town and return either way.

1) AOECCHLB16717 2) S E MJOLI 5708125267081	3) P.O. BOX 85, WHITTLESEA, WHITTLESEA, 5360
1	HEWU TAXI ASSOCIATION
<ol> <li>4) not available New OL</li> <li>6)</li> </ol>	5) 1 x 14 (Seating) Gazette Number: QTN202001 (20 Feb 2020)

- 7.1.) Proposed List of Routes
- 7.1.1.) Minibus taxi-type service
- 7.1.1.1. Whittlesea/Sada (Origin), Whittlesea/Sada (Destination) ecbrcchd011(3100MO3100MO00045989)From authorized Whittlesea Rank, along R67 to Lambo, McBride, Mkula, Kamastone, Didimana, Gonshini, Sada, Dyamala, Engojimi, Enbekweni, Qxton, Yonda, Zweledinga, Hakney, Muswa, Echibini and Eardley and return.
- 7.1.1.2. Whittlesea/Sada (Origin), Queenstown (Destination) ecbrcchd012(3100MO3100HT00045990)From authorized Whittlesea Rank, along R67, join R61 to authorized Queenstown Rank and return.
- 7.1.1.3. Whittlesea/Sada (Origin), King Williams Town (Destination) ecbrcchd013(3100MO31009P10045991)From authorized Whittlesea Rank, along R67, join R345 to Cathcart, along N6 to Stutterheim, along R346 to authorized King Williams Town Rank and return.
- 7.1.1.4. Whittlesea/Sada (Origin), King Williams Town (Destination) ecbrcchd014(3100MO31009P10045992)From authorized Whittlesea Rank, along R67 to Fort Beaufort, along R63 via Alice to authorized King Williams Town Rank and return.
- 7.1.1.5. Whittlesea/Sada (Origin), Johannesburg Other (Johannesburg South) (Destination) ecbrcchd015(3100MO12059J10045993)From authorized Whittlesea Rank, along R67, join R61 to Queenstown, along N6 via Aliwal North and Smithfield, join the N1 and bypass Bloemfontein, along N1 via Kroonstad and the Kroonval Toll Gate to authorized Johannesburg Rank and return.
- 7.1.1.6. Whittlesea/Sada (Origin), Port Elizabeth (Destination) ecbrcchd016(3100MO3100NP10045994)From authorized Whittlesea Rank, along R67 via Fort Beaufort, join N2 via Grahamstown to authorized Port Elizabeth Rank and return.
- 7.1.1.7. Whittlesea/Sada (Origin), Mosselbay (Destination) ecbrcchd017(3100MO4100EE10045995)From authorized Whittlesea Rank, along R67 via Fort Beaufort, join N2 via Grahamstown, Port Elizabeth and George to authorized Mosselbay Rank and return.
- 7.1.1.8. Whittlesea/Sada (Origin), Cape Town CBD (City of Cape Town) (Destination) ecbrcchd018(3100MO4209SS10045996)From authorized Whittlesea Rank, along R67 via Fort Beaufort, join N2 via Grahamstown, Port Elizabeth, Mosselbay and Somerset West to authorized Cape Town Rank and return.
- 7.1.1.9. Whittlesea/Sada (Origin), Cape Town CBD (City of Cape Town) (Destination) ecbrcchd019(3100MO4209SS10045997)From authorized Whittlesea Rank, along R67, join R61, along R61 via Cradock, join N9 to Aberdeen, along R61 to Beaufort West, along N1 via Laingsburg and Paarl to authorized Cape Town Rank and

return.

- 7.1.1.1 Whittlesea (Hewu) (Origin), Rustenburg Taxi Rank(Rustenburg) (Destination) ecbrcchd0011(3001DS6000YJ10190050)From Whittlesea taxi rank to Rustenburg taking R67 towards Queenstown, via Queenstion along N6 towards Jamestown, via Jamestown, Alwal North, Rouxville, along R28 towards Wepenaar, via Wepenaar, Houbhouse, Ladybrandt, Ficksburg, Clocolan, Bethelehem, Waden, Frede, Standerton, Bethalie, Emerlo, Caroline, Nelspruit, Middleberg, Secunda, Witbank, Polokwana or along N6 via Smithfield, Reddersburg, Bloemfontein, join N1 towards Kroonstad via Brandford, Theunesson, Virginia, Welkom, Bothaville, Oddendaalsrust, Klerksdorp, Johannesburg, Pretoria, Orkney, Ventersdorp, Debby to Rustenburg and return either way on the same routes
- 7.1.1.1 Whittlesea (Hewu) (Origin), Cape Town Taxi Rank(Cape Town) (Destination) ecbrcchd0012(3001DS4000WB10190052)From Whittlesea to Cape Town along R67 via Queenstown, Sterkstroom, Molteno, Burgesdorp, Venterstad, Colesburg, Middleburg Cape, or along R61 via Tarkastad, Cradock, Graaf-Reinet, Aberdeen, Willowmore, George, Oudtshoorn, Uniondale, Mosselbay, Riversdale, Stellenbosch, Strand or Beaufort West, Wocerster, Robertson, Paarl, Belville, Khayelitsha, Phillipi, Nyanga, Langa to Cape Town and return either way on the same routes
- 7.1.1.1 Whittlesea (Hewu) (Origin), Durban Taxi Rank (Destination) ecbrcchd0021(3001DS20018410201389)From Whittlesea Taxi Rank join R66 via Queenstown, join R392 via Dordrecht, Maclear, Tsolo, join R61 via Cofimvaba, Engcobo, Umtata, Tsomo, Ngqamakwe, Ndabakazi, join N2 via Butterworth, Idutywa, Tsolo, Qumbu, Mount Frere, Mount Ayliff, Kokstad, join R56 via Umzimkhulu, Harding, Port Shepstone, Umzinto, Ixopo, Amanzimtoti, Isipingo, Umlazi, via Richmnond, Pietermaritzburg to Durban and return either way on the same route.
- 7.1.1.1 Whittlesea (Hewu) (Origin), MESSINA TAXI RANK (Destination) ecbrcchd0022(3001DS5001CQ10201391)From Whittlesea Taxi Rank join R67 via Queenstown, join N6 via Jamestown, Aliwal North, Rouxville, Smithfield, Reddersburg, Bloemfontein, join N1 via Ventersburg, Kroonstad, or join R26 via Zastron, Wepener, join R702 via Dewetsdorp, or via Bramfort, Theunissen, join R30 via Virginia, Welkom, Odendaalsrus, Bothaville, Orkney, Stifontein, Klerksdorp, Ventersdorp, Rustenburg, or via Potchefstroom, Sasolburg, Sebokeng, Vanderbylpark, Lichtenburg, Swartruggens, or take R26 via Hobhouse, Ladybrand, Fickburg, Foriesburg, Bethlehem, Harrismith, Vrede, Standerton, Ermelo, take N17 via Batplas, Barberton, Bethal, Secunda, join R35 via Middelburg, Nelspruit, or join R26 via Hobhouse, Tweespruit, join R707 via Senekal, Petrustein, Helbron, Vereeniging, Meyerton, Alberton, Germiston, Boksburg, Benni, Brakpan, Springs, Kempton Park, Tembias, Sandton, Randburg, Krugersdorp, Roodepoort, Randfontein, Johannesburg, Soweto, Westonaria, Carletonville, Rustenburg, Marikana, Britz, Garankuwa, Mabopane, Themba, Wambath, Modimolle, Polokwane, to Musina and return either way on the same route.
- 7.1.1.1 Whittlesea (Hewu) (Origin), Cape Town Taxi Rank(Cape Town) (Destination) ecbrcchd0023(3001DS4000WB10201392)From Whittlesea Taxi Rank via Queenstown join R61 via Tarkastad, Cradock, join N9 via Graaff-Reinet, Aberdeen, turn right and join R61 via Beaufort West, join N1 via Laingsburg, Worcester, Wellington, Paarl, Durbanville, Milnerton, Kraaifontein, Kuilsriver, Stellenbosch, or via Fort Beaufort, Grahamstown, join N2 via Port Elizabeth, Humansdorp, Plettenbergbay, Knysna, Wilderness, George, Mosselbay, Riversdale, Heidelberg, Swellendam, join R318 via Montagu, Robertson, Ashton, Villersdorp, Caledon, join N2 via Cansbaai, Hermanus, Grabouw, Somerset West, Strand, Ceres, Wellington, Boland Areas, Khayelitsha, Nyanga, Phillipi, Langa, or join R397 via Molteno, Burgersdorp, Bethuli, join N1 via Richmond, Middleburg, join N10 via Hannover, join N1 via Richmond, De Aar, Beaufort West to Cape Town and return either way on the same route.

1) AOECCHLB16500 2) YOLISWA N 1 6212140721	,	P.O BOX COGH	LAN, ENGCOBO, 5050	
4) not available New OL 6)	5)	) 1 x 15 (Seating) azette Number:	QTN202001 (20 Feb 2020)	
7.1.) Proposed List of Routes 7.1.1.) Charter service				
,			00136379)The conveyence of persons and in RSA and return back.	
1) AOECCHLB16500 2) YOLISWA N 3 6212140721	,	P.O BOX COGH	LAN, ENGCOBO, 5050	
<ul><li>4) not available New OL</li><li>6)</li></ul>	5)	) 1 x 21 (Seating) azette Number:	QTN202001 (20 Feb 2020)	
7.1.) Proposed List of Routes 7.1.1.) Charter service				
,			00136379)The conveyence of persons and n RSA and return back.	
1) AOECCHLB16567 2) WILBY SANE 3		QUEENSTOWN ASSOCIATION	AHO STR, EZIBELENI, , 5320 QUEENSTOWN UNCEDO TAXI	
<ol> <li>4) not available</li> <li>New OL</li> <li>6)</li> </ol>		) 1 x 15 (Seating) azette Number:	QTN202001 (20 Feb 2020)	
7.1.) Proposed List of Routes 7.1.1.) Minibus taxi-type service				
<ul> <li>7.1.1.1. Queenstown Taxi Rank (Origin), Witbank (Destination) - ecbrcchd1396(30012K8100MX10219233)From Queenstown taxi rank, along N6 via Jamestown, Aliwal North, Rouxvile, join Smithfield, Reddersburg, Bloemfontein, drop and pickup at Baston Square taxi or join N8 via Kimberly, join N1 via Ventersburg, Kroonstad, or join R26 via Zastron, Wepener, join N1 via Ventersburg, Kroonstad, or join R26 via Zastron, Wepener, join R30 via Virginia, Welkom, Odendaalsrus, Bothaville, Orkney, Stillfontein, Klerksdorp, Ventersdorp, Rustenburg, or via Brandford, Theunissen, join R30 via Virginia, Welkom, Odendaalsrus, Bothaville, Orkney, Stillfontein, Klerksdorp, Ventersdorp, Rustenburg, or via Potchefstroom, Sasolburg, Sebokeng, Vanderbylpark, Litchenburg, Swartruggen, or take R26 via Hobhouse, LadyBrand, Ficksburg, Bethlehem, Harrismith, Vrede, Standerton, Ermelo, take N17, via Batplas, Barberton, Bethal, Secunda drop and pickup at Secunda taxi rank, join R35 via Middleburg, Nelsprui, or join R26 via, Hobhouse, Tweespruit, join R705 via Senekal, Petrustein, Helbron, Vereeniging, Meyerton, Alberton, Germiston, Boksburg, Benoni, Brakpan, Springs, Kempton Park, Tembisa, Sandton, Randburg, Krugersdorp, Roodepoort, Randfontein, Johannesburg, drop and pickup, at Park Station, Soweto, Bekkersdaal, Carltonvile, Rustenburg, Marikana, Brits, Garankuwa, Mabopane, Temba, Warmbath, Modimolle, Polokwane, Musina, or join N4 via Komatipoort to Witbank Ulda Road taxi rank drop and pickup and return on the same route</li> </ul>				
		h Rouxville ,Smith	30012K71001G10219231)From field ,Reddersburg to Bloemfontein Bastioin	
7.1.1.3. Queenstown Taxi Rank (Orig Queenstown taxi rank along I via Butterworth, Idutywa to U	N6 join R61 via Cofimvaba, joi	in Tsomo Road, vi	1394(30012K30014B10219230)From a Ngqamakwe to Ndabakazi junction join N2	
De-Aar, Brixtown, Prieska,Gr	N6 join R56 via Sterkstroom, N	Molteno, Steynsbur axi rank or along N	11393(30012K9001BT10219229)From g, middleburg, Colesburg,turn to Hannover, l6 join R61 via Tarkastad,Cradock	
7.1.1.5. Queenstown Taxi Rank (Orig Queenstown taxi rank along I Cederville,Kokstad,join R56 v and pickup and return on the	√6 join R396 via Lsdy Frere,C ia UMzimkhulu,Harding,Port \$	ala, join R56 via E	392(30012K20018410219227)From Elliot,Ugie, Maclear, Mt.Fletcher Matatiele, ond and Durban,Brook street taxi rank drop	
7.1.1.6. Queenstown Taxi Rank (Orig ecbrcchd1391(30012K4000W			ation) - rank join R61 via Tarkastad,Cradock,join N9 1	

via Graaf-Reinet,Aberdeen,turn right and join R61 via Beaufort West,join N1 via Laingsburg,Worcester, Wellington,Paarl,Durbanville,Milnerton,Kraaifontein,Kuilsriver,Stellenbosch,or via Fort Beaufort,Grahamstown,on N2,via Port Elizaneth,Humansdorp,Plettenbergbay,Swellendam,join Wilderness,Geoge,Mosselbay,riverdale,Heidelberg,Swellendam,join,R318 via Montagu,Robertson,Aston, Villiersdorp,Caledon,join N2 via Cansbaai, Hermanus, Grabouw,Somerset West,Strand,Ceres,Wellington,Bolalnd areas, Khayelitsha taxi rank drop and pickup,Nyanga taxi rank drop Phillip taxi rank drop,Langa taxi rank drop or join R367 via Molteno,Burgersdorp,Bethuli,join N1 via Richmond,Middleburg join N10 via Hannover,De Aar,Beaufort West to Cape Town Down Station drop and pickup and return on the same route or from ?Queenstown taxi rand alongN6 via

Stutterhem join R346 to King Williamstown, along N2 via Port Elizabeth, Mosselbay and Mosselbay and Somerset West to Cape Town Down Station taxi rank drop and pickup and return on the same route

- 7.1.1.7. Queenstown Taxi Rank (Origin), Cala (Destination) ecbrcchd1390(30012K31002G10219225)From authorised Queenstown taxi rank along N6 join R396 via Lady Frere to Cala taxi rank Mtata road drop and pickup and return on the same route
- 7.1.1.8. Queenstown (Origin), Durban CBD (Durban Metro) (Destination) ecbrcchd138(3100HT2206LS10046151)From authorized Queenstown Rank, along N6, along R61 via Cofimvaba to Umtata, along N2 via Qumbu and Mount Frere, bypassing Kokstad, along R56 via Umzimkulu and Pietermaritzburg, along N3 to authorized Durban Rank and return.
- 7.1.1.9. Queenstown (Origin), Umtata (Destination) ecbrcchd137(3100HT3100L110046150)From authorized Queenstown Rank, along N6, along R61 via Cofimvaba and Engcobo to authorized Umtata Rank and return.
- 7.1.1.1 Queenstown (Origin), Umtata (Destination) ecbrcchd136(3100HT3100LI10046149)From authorized Queenstown Rank, along N6, along R61, join Tsomo Raod via Nqamakwe to Ndabakazi junction, join N2, join Tsomo Raod via Nqamakwe to Ndabakazi junction, join N2 via Butterworth to authorized Umtata Rank and return.
- 7.1.1.1 Queenstown (Origin), Johannesburg Other (Johannesburg South) (Destination) ecbrcchd135(3100HT12059J10046148)From authorized Queenstown Rank, along N6 via Aliwal North to Bloemfontein, along R30 via Theunissen and Orkney to Klerksdorp, along N12 via Potchefstroom to authorized Johannesburg Rank and return.
- 7.1.1.1 Queenstown (Origin), Johannesburg Other (Johannesburg South) (Destination) ecbrcchd134(3100HT12059J10046147)From authorized Queenstown Rank, along N6 via Aliwal North and Smithfield, join the N1 and bypass Bloemfontein, along N1 via Kroonstad and the Kroonval Toll Gate to authorized Johannesburg Rank and return.
- 7.1.1.1 Queenstown (Origin), Welkom (Destination) ecbrcchd133(3100HT7100MF10046145)From authorized Queenstown Rank, along N6 via Aliwal North to Bloemfontein, along R30 via Theunissen to authorized Welkom Rank and return.
- 7.1.1.1 Queenstown (Origin), Sterkspruit (Destination) ecbrcchd132(3100HT3100K110046144)From authorized Queenstown Rank, along N6 via Jamestown to Aliwal North, along R58, along R392 via Herschel to authorized Sterkspruit Rank and return.
- 7.1.1.1 Queenstown (Origin), Cape Town CBD (City of Cape Town) (Destination) ecbrcchd131(3100HT4209SS10046143)From authorized Queenstown Rank, along N6, join R61 via Cradock, join N9 to Aberdeen, along R61 to Beaufort West, along N1 via Laingsburg and Paarl to authorized Cape Town Rank and return.
- 7.1.1.1 Queenstown (Origin), Cape Town CBD (City of Cape Town) (Destination) ecbrcchd130(3100HT4209SS10046142)From authorized Queenstown Rank, along N6, join R61 via Cradock, join N9 via Graaff-Reinet and Uniondale, join N12 to Geoge, along N2 via Mossel Bay and Somerset West to authorized Cape Town Rank and return.
- 7.1.1.1 Queenstown (Origin), Cape Town CBD (City of Cape Town) (Destination) ecbrcchd129(3100HT4209SS10046141)From authorized Queenstown Rank, along N6, join R61, join R67 via Whittlesea, join N2 via Grahamstown and Somerset West to authorized Cape Town Rank and return.
- 7.1.1.1 Queenstown (Origin), Mosselbay (Destination) ecbrcchd128(3100HT4100EE10046140)From authorized Queenstown Rank, along N6, along R61 via Cradock, join N9, along N9 via Graaff Reinet and Uniondale, join N12, along N12 to George, along N2 to authorized Mosselbay Rank and return.
- 7.1.1.1 Queenstown (Origin), Mosselbay (Destination) ecbrcchd127(3100HT4100EE10046139)From authorized Queenstown Rank, along N6 to R61, along R61 to R67, along R67 via Whittlesea, join N2 via Grahamstown, Port Elizabeth and George to authorized Mosselbay Rank and return.
- 7.1.1.2 Queenstown (Origin), George (Destination) ecbrcchd126(3100HT41006410046137)From authorized Queenstown Rank, along N6, along R61 via Cradock, join N9, along N9 via Graaff Reinet and Uniondale, join N12, along N12 to authorized George Rank and return.
- 7.1.1.2 Queenstown (Origin), George (Destination) ecbrcchd125(3100HT41006410046136)From authorized Queenstown Rank, along N6 to R61, along R61 to R67, along R67 via Whittlesea, join N2 via Grahamstown, Port Elizabeth and Knysna to

authorized George Rank and return.

- 7.1.1.2 Queenstown (Origin), Port Elizabeth (Destination) ecbrcchd124(3100HT3100NP10046135)From authorized Queenstown Rank, along N6 to R61, along R61 to R67, along R67 via Whittlesea, join N2 via Grahamstown to authorized Port Elizabeth Rank and return.
- 7.1.1.2 Queenstown (Origin), Burgersdorp (Destination) ecbrcchd123(3100HT31002C10046134)From authorized Queenstown Rank, along N6, join R56 to Molteno, along R397 to authorized Burgersdorp Rank and return.
- 7.1.1.2 Queenstown (Origin), Steynsburg (Destination) ecbrcchd122(3100HT3100K310046133)From authorized Queenstown Rank, along N6, join R56 via Molteno to authorized Steynsburg Rank and return.
- 7.1.1.2 Queenstown (Origin), Sterkstroom (Destination) ecbrcchd121(3100HT3100K210046132)From authorized Queenstown Rank, along N6, join R56 to authorized Sterkstroom Rank and return.
- 7.1.1.2 Queenstown (Origin), Dordrecht (Destination) ecbrcchd120(3100HT31004H10046131)From authorized Queenstown Rank, along R392 to authorized Dordrecht Rank and return.
- 7.1.1.2 Queenstown (Origin), Lady Frere (Destination) ecbrcchd119(3100HT3100BC10046130)From authorized Queenstown Rank, along N6, join R396 to authorized Lady Frere Rank and return.
- 7.1.1.2 Queenstown (Origin), East London (Destination) ecbrcchd118(3100HT31004U10046129)From authorized Queenstown Rank, along N6 via Stutterheim, join Northeast Expressway, along Fitzpatrick Road to authorized East London Rank and return.
- 7.1.1.2 Queenstown (Origin), Mdantsane (East London) (Destination) ecbrcchd117(3100HT3204IW10046128)From authorized Queenstown Rank, along N6 to Stutterheim, join R346 to King Williams Town, along N2 to authorized Mdantsane Rank and return.
- 7.1.1.3 Queenstown (Origin), King Williams Town (Destination) ecbrcchd116(3100HT31009P10046127)From authorized Queenstown Rank, along N6 to Stutterheim, join R346 to authorized King Williams Town Rank and return.
- 7.1.1.3 Queenstown (Origin), Cradock (Destination) ecbrcchd115(3100HT31003H10046126)From authorized Queenstown Rank, along R61 via Tarkastad to Cradock and return.
- 7.1.1.3 Queenstown (Origin), Tarkastad (Destination) ecbrcchd114(3100HT3100KJ10046125)From authorized Queenstown Rank, along R61 to Tarkastad and return.
- 7.1.1.3 Queenstown (Origin), Butterworth (Destination) ecbrcchd113(3100HT31002F10046124)From authorized Queenstown Rank, along N6, along R61, join Tsomo Raod via Nqamakwe to Ndabakazi junction, join N2 to authorized Butterworth Rank and return.
- 7.1.1.3 Queenstown (Origin), Cofimvaba (Destination) ecbrcchd112(3100HT31003910046123)From authorized Queenstown Rank, along N6, join R61 to Cofimvaba Rank and return.
- 7.1.1.3 Queenstown (Origin), Whittlesea/Sada (Destination) ecbrcchd111(3100HT3100MO00046122)From authorized Queenstown Rank, along N6, join R67 to authorized Whittlesea Rank and return.
- 7.1.1.3 Queenstown (Origin), Thornhill (Tsolwana Rural) (Destination) ecbrcchd110(3100HT3200IJ10046121)From authorized Queenstown Rank, along R61 to Thornhill Rank and return.
- 7.1.1.3 Queenstown (Origin), Ilinge (Queenstown) (Destination) ecbrcchd109(3100HT320AGM00046120)From authorized Queenstown rank, along N6 to Lessyton, Ezibeleni and Ilinge and return.
- 7.1.1.3 Queenstown (Origin), Queenstown (Destination) ecbrcchd108(3100HT3100HT00046119)From authorized Queenstown Rank, along Victoria Road to Mlungisi and return.

1) AOECCHLB1656	67 2) Paulus Zakhele Siyoyo 57	06205743088 3) Mcewula admin.	area, Cala, Cala, 5455 INDWE TAXI
4		ASSOCIATION	
4) not available	New OL	5) 1 x 15 (Seating)	
6)		Gazette Number:	QTN202001 (20 Feb 2020)

7.1.) Proposed List of Routes

7.1.1.) Minibus taxi-type service

7.1.1.1. Indwe (Origin), Durban Metro (Destination) - ecbrcchd045(31008l21004R10046023)From authorized Indwe Rank, along R56 via Elliot, along R396 via Maclear and Tsolo, join N2 via Port Shepstone to authorized Durban Rank and return.

- 7.1.1.2. Indwe (Origin), Johannesburg Other (Johannesburg South) (Destination) ecbrcchd044(31008I12059J10046022)From authorized Indwe Rank, along R56, join N6 via Aliwal North and Smithfield, join the N1 and bypass Bloemfontein, along N1 via Kroonstad to authorized Johannesburg Rank and return.
- 7.1.1.3. Indwe (Origin), Cape Town CBD (City of Cape Town) (Destination) ecbrcchd043(31008l4209SS10046021)From authorized indwe Rank, along R56 via Molteno to Middelburg, along R398 to N1, along N1 via Beaufort West and Laingsburg to authorized Cape Town Rank and return.
- 7.1.1.4. Indwe (Origin), Queenstown (Destination) ecbrcchd042(31008I3100HT10046020)From Indwe Rank, along R56, join R392, join R396 to authorized Queenstown Rank and return.
- 7.1.1.5. Indwe (Origin), Cala (Destination) ecbrcchd041(31008I31002G10046019)From Indwe Rank, along R56, dropping off and picking up passengers at Villages, join R396 to Villages, continue along R396 to Cala Rank and return.
- 7.1.1.6. Indwe (Origin), Elliot (Destination) ecbrcchd040(31008l31005410046018)From Indwe Rank, along R56, dropping off and picking up passengers at Ida, continue along R56 to Elliot Rank and return.
- 7.1.1.7. Indwe (Origin), Lady Frere (Destination) ecbrcchd039(31008I3100BC00046017)From Indwe Rank, along R56, dropping off and picking up passengers at Villages, join R396 to Villages, continue along R396 to Lady Frere Rank and return.
- 7.1.1.8. Indwe (Origin), Dordrecht (Destination) ecbrcchd038(31008I31004H00046016)From Indwe Rank, along R56, dropping off and picking up passengers at Farms, continue along R56 to Dordrecht Rank and return.
- 7.1.1.9. Indwe Taxi Rank (Origin), Indwe (Indwe) (Destination) ecbrcchd0049(30013C3202NR00201407)From Indwe Taxi Rank via Vukani Village, Guba Farms, Guba Hoek, Platkop, Machibeni, Mhlanga, Mgwalana, Lupapasi, Mceula, Hala No. 1 Hala No. 2, Ida Farms, and all surrounding farms and return back to Indwe Taxi Rank either way.
- 7.1.1.1 Indwe Taxi Rank (Origin), Durban Taxi Rank (Destination) ecbrcchd0048(30013C20018410201403)From Indwe Taxi Rank join R56 via Elliot, Ugie, Maclear, Mount Fletcher, Matatiele, Kokstad or towards Tsolo join N2 via Engcobo, Umtata, Qumbu, Mount Ayliff or towards UMzimkhulu, Harding, Port Shepstone, Richmond, Pietmaritzburg, join N3 to Durban Taxi Rank and return either way on the same route.
- 7.1.1.1 Indwe Taxi Rank (Origin), MESSINA TAXI RANK (Destination) ecbrcchd0047(30013C5001CQ10201400)From Indwe Taxi Rank join R56 via Dordrecht join N6 via Jamestown, Aliwal North, Rouxville, Smithfield, Redersburg, Bloemfontein join N1 via Ventersburg, Kroonstad, Johannesburg or join R56 via Elliot, Barkley East, turn right via Sterkspruit, Zastron, Wepener, Lady Brand, Dewetsdorp, Hobhouse, Tweespruit, Senekal, Petrustein, Helbron, Sasolburg, Vereeniging, Germiston, Meyerton, Alberton, Boksburg, Benoni, Brakpan, Springs, Kempton Park, Tembisa, Sandton, Randburg, Krugersdorp, Roodepoort, Randfontein, Soweto, Westonaria, Carletonville, Rustenburg, Marikana, Brits, Garankuwa, Mabopane, Themba, Modimolle or join R30 via Virginia, Welkom, Odendaalsrus, Bothaville, Orkney, Stilfontein, Klerksdorp, Potchefstroom, Sebokeng, Vanderbeilpark, Lichtenburg, Parys, Foschville, Evaton, Nigel, Springs or join R26 via Lady brand, Ficksburg, Fouriesburg, Bethlehem, Harrismith, Vrede, Standerton, Ermelo join N17 via Bethel, Secunda join R35 via Middleburg join N4 towards via Komatipoort to Musina and return either way on the same route.
- 7.1.1.1 Indwe Taxi Rank (Origin), Cape Town Taxi Rank(Cape Town) (Destination) ecbrcchd0046(30013C4000WB10201398)From Indwe Taxi Rank join R56 towards Dordrecht, Molteno, Steynsburg, Middleburg, join N10 via Hannover, join N1 via Richmond, Three Sisters, Beaufort West, Laingsburg, Worcester, Paarl or join N9 via Graaff-Reinet, Arbedeen or join R392 via Queenstown or join R61 via Tarkastad, Cradock or join R67 via Whittlesea, Fortbeaufort, Grahamstown, join N2 towards Port Elizabeth, Humansdorp, Plettenberg bay, Knysna, Wilderness, George, Mosselbay, Riversdale, Heidelberg, Swellendam, join R318 via Montagu, Robertson, Ashton, Villersdorp, Caledon, Cansbaai, Harmanus, Grabouw, Somerset West, Strand, Ceres, Boland Areas, Khayelitsha, Nyanga, Phillipi, Langa, Mfuleni, Mitchelsplain or join R56 via De Aar, Britstown, Prieska, Upington or join N7 via Malmasberry, Houtbay, Simonstown or join N9 via Willowmore, Uniondale or join N12 via Oudtshoorn, Ladysmith to Cape Town Taxi Rank and return either way on the same route.

1) AOECCHLB1657 <sup>-</sup> 7	2) CYPRIAN MTETELI DUDA 6311015422087	3) 31 MC BRIDE VILLAGE, QUEEN QUEENSTOWN, 5320 QUEENS ASSOCIATION	-
<ol> <li>4) not available</li> <li>6)</li> </ol>	New OL	5) 1 x 15 (Seating) Gazette Number: QTN202001 (20	) Feb 2020)

- 7.1.) Proposed List of Routes
- 7.1.1.) Minibus taxi-type service
- 7.1.1.1. Queenstown Taxi Rank (Origin), Cala (Destination) ecbrcchd1390(30012K31002G10219225)From authorised Queenstown taxi rank along N6 join R396 via Lady Frere to Cala taxi rank Mtata road drop and pickup and return on the same route

- 7.1.1.2. Queenstown Taxi Rank (Origin), Cape Town Taxi Rank(Cape Town) (Destination) ecbrcchd1391(30012K4000WB10219226)From authorised Queenstown taxi rank join R61 via Tarkastad,Cradock,join N9 via Graaf-Reinet,Aberdeen,turn right and join R61 via Beaufort West,join N1 via Laingsburg,Worcester, Wellington,Paarl,Durbanville,Milnerton,Kraaifontein,Kuilsriver,Stellenbosch,or via Fort Beaufort,Grahamstown,on N2,via Port Elizaneth,Humansdorp,Plettenbergbay,Swellendam,join,R318 via Montagu,Robertson,Aston, Villiersdorp,Caledon,join N2 via Cansbaai, Hermanus, Grabouw,Somerset West,Strand,Ceres,Wellington,Bolalnd areas, Khayelitsha taxi rank drop and pickup,Nyanga taxi rank drop Phillip taxi rank drop,Langa taxi rank drop or join R367 via Molteno,Burgersdorp,Bethuli,join N1 via Richmond,Middleburg join N10 via Hannover,De Aar,Beaufort West to Cape Town Down Station drop and pickup and return on the same route or from ?Queenstown taxi rand alongN6 via Stutterhem join R346 to King Williamstown, along N2 via Port Elizabeth,Mosselbay and Mosselbay and Somerset West to Cape Town Down Station taxi rank drop and pickup and return on the same route
- 7.1.1.3. Queenstown Taxi Rank (Origin), Durban Taxi Rank (Destination) ecbrcchd1392(30012K20018410219227)From Queenstown taxi rank along N6 join R396 via Lsdy Frere, Cala, join R56 via Elliot, Ugie, Maclear, Mt.Fletcher Matatiele, Cederville, Kokstad, join R56 via UMzimkhulu, Harding, Port Shepstone, Richmond and Durban, Brook street taxi rank drop and pickup and return on the same route
- 7.1.1.4. Queenstown Taxi Rank (Origin), Upington Taxi Rank (Destination) ecbrcchd1393(30012K9001BT10219229)From Queenstown taxi rank along N6 join R56 via Sterkstroom, Molteno,Steynsburg, middleburg, Colesburg,turn to Hannover, De-Aar, Brixtown, Prieska,Grobelaar Shoop to Uppington taxi rank or along N6 join R61 via Tarkastad,Cradock Middleburg,Colesburg to Uppington taxi rank and return on the same route
- 7.1.1.5. Queenstown Taxi Rank (Origin), Umtata Main Rank (Destination) ecbrcchd1394(30012K30014B10219230)From Queenstown taxi rank along N6 join R61 via Cofimvaba, join Tsomo Road, via Ngqamakwe to Ndabakazi junction join N2 via Butterworth, Idutywa to Umtata taxi rank and back on the same route
- 7.1.1.6. Queenstown Taxi Rank (Origin), Bloemfontein (Destination) ecbrcchd1395(30012K71001G10219231)From Queenstown taxi rank along N6 via Jamestown, Aliwal Noth Rouxville ,Smithfield ,Reddersburg to Bloemfontein Bastioin Square taxi rank drop and pickup and return on the same route
- 7.1.1.7. Queenstown Taxi Rank (Origin), Witbank (Destination) ecbrcchd1396(30012K8100MX10219233)From Queenstown taxi rank, along N6 via Jamestown, Aliwal North, Rouxvile, join Smithfield, Reddersburg, Bloemfontein, drop and pickup at Baston Square taxi or join N8 via Kimberly, join N1 via Ventersburg, Kroonstad, or join R26 via Zastron, Wepener, join N1 via Ventersburg, Kroonstad, or join R26 via Zastron, Wepener, join R702 via Dewersdorp, or via Brandford, Theunissen, join R30 via Virginia, Welkom, Odendaalsrus, Bothaville, Orkney, Stillfontein, Klerksdorp, Ventersdorp, Rustenburg, or via Potchefstroom, Sasolburg, Sebokeng, Vanderbylpark, Litchenburg, Swartruggen, or take R26 via Hobhouse, LadyBrand, Ficksburg, Bethlehem, Harrismith, Vrede, Standerton, Ermelo, take N17, via Batplas, Barberton, Bethal, Secunda drop and pickup at Secunda taxi rank, join R35 via Middleburg, Nelsprui, or join R26 via, Hobhouse, Tweespruit, join R705 via Senekal, Petrustein, Helbron, Vereeniging, Meyerton, Alberton, Germiston, Boksburg, Benoni, Brakpan, Springs, Kempton Park, Tembisa, Sandton, Randburg, Krugersdorp, Roodepoort, Randfontein, Johannesburg, drop and pickup, at Park Station, Soweto, Bekkersdaal, Carltonvile, Rustenburg, Marikana, Brits, Garankuwa, Mabopane, Temba, Warmbath, Modimolle, Polokwane, Musina, or join N4 via Komatipoort to Witbank Ulda Road taxi rank drop and pickup and return on the same route
- 7.1.1.8. Queenstown (Origin), Butterworth (Destination) ecbrcchd113(3100HT31002F10046124)From authorized Queenstown Rank, along N6, along R61, join Tsomo Raod via Nqamakwe to Ndabakazi junction, join N2 to authorized Butterworth Rank and return.
- 7.1.1.9. Queenstown (Origin), Tarkastad (Destination) ecbrcchd114(3100HT3100KJ10046125)From authorized Queenstown Rank, along R61 to Tarkastad and return.
- 7.1.1.1 Queenstown (Origin), Cradock (Destination) ecbrcchd115(3100HT31003H10046126)From authorized Queenstown Rank, along R61 via Tarkastad to Cradock and return.
- 7.1.1.1 Queenstown (Origin), King Williams Town (Destination) ecbrcchd116(3100HT31009P10046127)From authorized Queenstown Rank, along N6 to Stutterheim, join R346 to authorized King Williams Town Rank and return.
- 7.1.1.1 Queenstown (Origin), Mdantsane (East London) (Destination) ecbrcchd117(3100HT3204IW10046128)From authorized Queenstown Rank, along N6 to Stutterheim, join R346 to King Williams Town, along N2 to authorized Mdantsane Rank and return.
- 7.1.1.1 Queenstown (Origin), East London (Destination) ecbrcchd118(3100HT31004U10046129)From authorized Queenstown Rank, along N6 via Stutterheim, join Northeast Expressway, along Fitzpatrick Road to authorized East London Rank and return.
- 7.1.1.1 Queenstown (Origin), Lady Frere (Destination) ecbrcchd119(3100HT3100BC10046130)From authorized Queenstown Rank, along N6, join R396 to authorized Lady Frere Rank and return.

- 7.1.1.1 Queenstown (Origin), Dordrecht (Destination) ecbrcchd120(3100HT31004H10046131)From authorized Queenstown Rank, along R392 to authorized Dordrecht Rank and return.
- 7.1.1.1 Queenstown (Origin), Sterkstroom (Destination) ecbrcchd121(3100HT3100K210046132)From authorized Queenstown Rank, along N6, join R56 to authorized Sterkstroom Rank and return.
- 7.1.1.1 Queenstown (Origin), Steynsburg (Destination) ecbrcchd122(3100HT3100K310046133)From authorized Queenstown Rank, along N6, join R56 via Molteno to authorized Steynsburg Rank and return.
- 7.1.1.1 Queenstown (Origin), Burgersdorp (Destination) ecbrcchd123(3100HT31002C10046134)From authorized Queenstown Rank, along N6, join R56 to Molteno, along R397 to authorized Burgersdorp Rank and return.
- 7.1.1.1 Queenstown (Origin), Port Elizabeth (Destination) ecbrcchd124(3100HT3100NP10046135)From authorized Queenstown Rank, along N6 to R61, along R61 to R67, along R67 via Whittlesea, join N2 via Grahamstown to authorized Port Elizabeth Rank and return.
- 7.1.1.2 Queenstown (Origin), George (Destination) ecbrcchd125(3100HT41006410046136)From authorized Queenstown Rank, along N6 to R61, along R61 to R67, along R67 via Whittlesea, join N2 via Grahamstown, Port Elizabeth and Knysna to authorized George Rank and return.
- 7.1.1.2 Queenstown (Origin), George (Destination) ecbrcchd126(3100HT41006410046137)From authorized Queenstown Rank, along N6, along R61 via Cradock, join N9, along N9 via Graaff Reinet and Uniondale, join N12, along N12 to authorized George Rank and return.
- 7.1.1.2 Queenstown (Origin), Mosselbay (Destination) ecbrcchd127(3100HT4100EE10046139)From authorized Queenstown Rank, along N6 to R61, along R61 to R67, along R67 via Whittlesea, join N2 via Grahamstown, Port Elizabeth and George to authorized Mosselbay Rank and return.
- 7.1.1.2 Queenstown (Origin), Mosselbay (Destination) ecbrcchd128(3100HT4100EE10046140)From authorized Queenstown Rank, along N6, along R61 via Cradock, join N9, along N9 via Graaff Reinet and Uniondale, join N12, along N12 to George, along N2 to authorized Mosselbay Rank and return.
- 7.1.1.2 Queenstown (Origin), Cape Town CBD (City of Cape Town) (Destination) ecbrcchd129(3100HT4209SS10046141)From authorized Queenstown Rank, along N6, join R61, join R67 via Whittlesea, join N2 via Grahamstown and Somerset West to authorized Cape Town Rank and return.
- 7.1.1.2 Queenstown (Origin), Cape Town CBD (City of Cape Town) (Destination) ecbrcchd130(3100HT4209SS10046142)From authorized Queenstown Rank, along N6, join R61 via Cradock, join N9 via Graaff-Reinet and Uniondale, join N12 to Geoge, along N2 via Mossel Bay and Somerset West to authorized Cape Town Rank and return.
- 7.1.1.2 Queenstown (Origin), Cape Town CBD (City of Cape Town) (Destination) ecbrcchd131(3100HT4209SS10046143)From authorized Queenstown Rank, along N6, join R61 via Cradock, join N9 to Aberdeen, along R61 to Beaufort West, along N1 via Laingsburg and Paarl to authorized Cape Town Rank and return.
- 7.1.1.2 Queenstown (Origin), Sterkspruit (Destination) ecbrcchd132(3100HT3100K110046144)From authorized Queenstown Rank, along N6 via Jamestown to Aliwal North, along R58, along R392 via Herschel to authorized Sterkspruit Rank and return.
- 7.1.1.2 Queenstown (Origin), Welkom (Destination) ecbrcchd133(3100HT7100MF10046145)From authorized Queenstown Rank, along N6 via Aliwal North to Bloemfontein, along R30 via Theunissen to authorized Welkom Rank and return.
- 7.1.1.2 Queenstown (Origin), Johannesburg Other (Johannesburg South) (Destination) ecbrcchd134(3100HT12059J10046147)From authorized Queenstown Rank, along N6 via Aliwal North and Smithfield, join the N1 and bypass Bloemfontein, along N1 via Kroonstad and the Kroonval Toll Gate to authorized Johannesburg Rank and return.
- 7.1.1.3 Queenstown (Origin), Johannesburg Other (Johannesburg South) (Destination) ecbrcchd135(3100HT12059J10046148)From authorized Queenstown Rank, along N6 via Aliwal North to Bloemfontein, along R30 via Theunissen and Orkney to Klerksdorp, along N12 via Potchefstroom to authorized Johannesburg Rank and return.
- 7.1.1.3 Queenstown (Origin), Umtata (Destination) ecbrcchd136(3100HT3100LI10046149)From authorized Queenstown Rank, along N6, along R61, join Tsomo Raod via Nqamakwe to Ndabakazi junction, join N2, join Tsomo Raod via Nqamakwe to Ndabakazi junction, join N2 via Butterworth to authorized Umtata Rank and return.
- 7.1.1.3 Queenstown (Origin), Umtata (Destination) ecbrcchd137(3100HT3100LI10046150)From authorized Queenstown Rank, along N6, along R61 via Cofimvaba and Engcobo to authorized Umtata Rank and return.
- 7.1.1.3 Queenstown (Origin), Durban CBD (Durban Metro) (Destination) ecbrcchd138(3100HT2206LS10046151)From

authorized Queenstown Rank, along N6, along R61 via Cofimvaba to Umtata, along N2 via Qumbu and Mount Frere, bypassing Kokstad, along R56 via Umzimkulu and Pietermaritzburg, along N3 to authorized Durban Rank and return.

- 7.1.1.3 Queenstown (Origin), Queenstown (Destination) ecbrcchd108(3100HT3100HT00046119)From authorized Queenstown Rank, along Victoria Road to Mlungisi and return.
- 7.1.1.3 Queenstown (Origin), Ilinge (Queenstown) (Destination) ecbrcchd109(3100HT320AGM00046120)From authorized Queenstown rank, along N6 to Lessyton, Ezibeleni and Ilinge and return.
- 7.1.1.3 Queenstown (Origin), Thornhill (Tsolwana Rural) (Destination) ecbrcchd110(3100HT3200IJ10046121)From authorized Queenstown Rank, along R61 to Thornhill Rank and return.
- 7.1.1.3 Queenstown (Origin), Whittlesea/Sada (Destination) ecbrcchd111(3100HT3100MO00046122)From authorized Queenstown Rank, along N6, join R67 to authorized Whittlesea Rank and return.
- 7.1.1.3 Queenstown (Origin), Cofimvaba (Destination) ecbrcchd112(3100HT31003910046123)From authorized Queenstown Rank, along N6, join R61 to Cofimvaba Rank and return.

1) AOECCHLB165712)	MNCEDISI ISAAC NDUNA	3) 395 MC BRIDE VILLAGE, QUEENSTOWN,
8	6204115765085	QUEENSTOWN, 5320 QUEENSTOWN UNCEDO TAXI
		ASSOCIATION
4) not available N	ew OL	5) 1 x 15 (Seating)
6)		Gazette Number: QTN202001 (20 Feb 2020)

7.1.) Proposed List of Routes

- 7.1.1.) Minibus taxi-type service
- 7.1.1.1. Queenstown (Origin), Tarkastad (Destination) ecbrcchd114(3100HT3100KJ10046125)From authorized Queenstown Rank, along R61 to Tarkastad and return.
- 7.1.1.2. Queenstown (Origin), Butterworth (Destination) ecbrcchd113(3100HT31002F10046124)From authorized Queenstown Rank, along N6, along R61, join Tsomo Raod via Nqamakwe to Ndabakazi junction, join N2 to authorized Butterworth Rank and return.
- 7.1.1.3. Queenstown (Origin), Cofimvaba (Destination) ecbrcchd112(3100HT31003910046123)From authorized Queenstown Rank, along N6, join R61 to Cofimvaba Rank and return.
- 7.1.1.4. Queenstown (Origin), Whittlesea/Sada (Destination) ecbrcchd111(3100HT3100MO00046122)From authorized Queenstown Rank, along N6, join R67 to authorized Whittlesea Rank and return.
- 7.1.1.5. Queenstown (Origin), Thornhill (Tsolwana Rural) (Destination) ecbrcchd110(3100HT3200IJ10046121)From authorized Queenstown Rank, along R61 to Thornhill Rank and return.
- 7.1.1.6. Queenstown (Origin), Ilinge (Queenstown) (Destination) ecbrcchd109(3100HT320AGM00046120)From authorized Queenstown rank, along N6 to Lessyton, Ezibeleni and Ilinge and return.
- 7.1.1.7. Queenstown (Origin), Queenstown (Destination) ecbrcchd108(3100HT3100HT00046119)From authorized Queenstown Rank, along Victoria Road to Mlungisi and return.
- 7.1.1.8. Queenstown (Origin), Durban CBD (Durban Metro) (Destination) ecbrcchd138(3100HT2206LS10046151)From authorized Queenstown Rank, along N6, along R61 via Cofimvaba to Umtata, along N2 via Qumbu and Mount Frere, bypassing Kokstad, along R56 via Umzimkulu and Pietermaritzburg, along N3 to authorized Durban Rank and return.
- 7.1.1.9. Queenstown (Origin), Cradock (Destination) ecbrcchd115(3100HT31003H10046126)From authorized Queenstown Rank, along R61 via Tarkastad to Cradock and return.
- 7.1.1.1 Queenstown (Origin), King Williams Town (Destination) ecbrcchd116(3100HT31009P10046127)From authorized Queenstown Rank, along N6 to Stutterheim, join R346 to authorized King Williams Town Rank and return.
- 7.1.1.1 Queenstown (Origin), Mdantsane (East London) (Destination) ecbrcchd117(3100HT3204IW10046128)From authorized Queenstown Rank, along N6 to Stutterheim, join R346 to King Williams Town, along N2 to authorized Mdantsane Rank and return.
- 7.1.1.1 Queenstown (Origin), East London (Destination) ecbrcchd118(3100HT31004U10046129)From authorized Queenstown Rank, along N6 via Stutterheim, join Northeast Expressway, along Fitzpatrick Road to authorized East London Rank and return.

- 7.1.1.1 Queenstown (Origin), Lady Frere (Destination) ecbrcchd119(3100HT3100BC10046130)From authorized Queenstown Rank, along N6, join R396 to authorized Lady Frere Rank and return.
- 7.1.1.1 Queenstown (Origin), Dordrecht (Destination) ecbrcchd120(3100HT31004H10046131)From authorized Queenstown Rank, along R392 to authorized Dordrecht Rank and return.
- 7.1.1.1 Queenstown (Origin), Sterkstroom (Destination) ecbrcchd121(3100HT3100K210046132)From authorized Queenstown Rank, along N6, join R56 to authorized Sterkstroom Rank and return.
- 7.1.1.1 Queenstown (Origin), Steynsburg (Destination) ecbrcchd122(3100HT3100K310046133)From authorized Queenstown Rank, along N6, join R56 via Molteno to authorized Steynsburg Rank and return.
- 7.1.1.1 Queenstown (Origin), Burgersdorp (Destination) ecbrcchd123(3100HT31002C10046134)From authorized Queenstown Rank, along N6, join R56 to Molteno, along R397 to authorized Burgersdorp Rank and return.
- 7.1.1.1 Queenstown (Origin), Port Elizabeth (Destination) ecbrcchd124(3100HT3100NP10046135)From authorized Queenstown Rank, along N6 to R61, along R61 to R67, along R67 via Whittlesea, join N2 via Grahamstown to authorized Port Elizabeth Rank and return.
- 7.1.1.1 Queenstown (Origin), Johannesburg Other (Johannesburg South) (Destination) ecbrcchd135(3100HT12059J10046148)From authorized Queenstown Rank, along N6 via Aliwal North to Bloemfontein, along R30 via Theunissen and Orkney to Klerksdorp, along N12 via Potchefstroom to authorized Johannesburg Rank and return.
- 7.1.1.2 Queenstown (Origin), Umtata (Destination) ecbrcchd136(3100HT3100LI10046149)From authorized Queenstown Rank, along N6, along R61, join Tsomo Raod via Nqamakwe to Ndabakazi junction, join N2, join Tsomo Raod via Nqamakwe to Ndabakazi junction, join N2 via Butterworth to authorized Umtata Rank and return.
- 7.1.1.2 Queenstown (Origin), Umtata (Destination) ecbrcchd137(3100HT3100LI10046150)From authorized Queenstown Rank, along N6, along R61 via Cofimvaba and Engcobo to authorized Umtata Rank and return.
- 7.1.1.2 Queenstown (Origin), Johannesburg Other (Johannesburg South) (Destination) ecbrcchd134(3100HT12059J10046147)From authorized Queenstown Rank, along N6 via Aliwal North and Smithfield, join the N1 and bypass Bloemfontein, along N1 via Kroonstad and the Kroonval Toll Gate to authorized Johannesburg Rank and return.
- 7.1.1.2 Queenstown (Origin), Sterkspruit (Destination) ecbrcchd132(3100HT3100K110046144)From authorized Queenstown Rank, along N6 via Jamestown to Aliwal North, along R58, along R392 via Herschel to authorized Sterkspruit Rank and return.
- 7.1.1.2 Queenstown (Origin), Welkom (Destination) ecbrcchd133(3100HT7100MF10046145)From authorized Queenstown Rank, along N6 via Aliwal North to Bloemfontein, along R30 via Theunissen to authorized Welkom Rank and return.
- 7.1.1.2 Queenstown (Origin), Cape Town CBD (City of Cape Town) (Destination) ecbrcchd131(3100HT4209SS10046143)From authorized Queenstown Rank, along N6, join R61 via Cradock, join N9 to Aberdeen, along R61 to Beaufort West, along N1 via Laingsburg and Paarl to authorized Cape Town Rank and return.
- 7.1.1.2 Queenstown (Origin), Cape Town CBD (City of Cape Town) (Destination) ecbrcchd130(3100HT4209SS10046142)From authorized Queenstown Rank, along N6, join R61 via Cradock, join N9 via Graaff-Reinet and Uniondale, join N12 to Geoge, along N2 via Mossel Bay and Somerset West to authorized Cape Town Rank and return.
- 7.1.1.2 Queenstown (Origin), Mosselbay (Destination) ecbrcchd127(3100HT4100EE10046139)From authorized Queenstown Rank, along N6 to R61, along R61 to R67, along R67 via Whittlesea, join N2 via Grahamstown, Port Elizabeth and George to authorized Mosselbay Rank and return.
- 7.1.1.2 Queenstown (Origin), Mosselbay (Destination) ecbrcchd128(3100HT4100EE10046140)From authorized Queenstown Rank, along N6, along R61 via Cradock, join N9, along N9 via Graaff Reinet and Uniondale, join N12, along N12 to George, along N2 to authorized Mosselbay Rank and return.
- 7.1.1.2 Queenstown (Origin), Cape Town CBD (City of Cape Town) (Destination) ecbrcchd129(3100HT4209SS10046141)From authorized Queenstown Rank, along N6, join R61, join R67 via Whittlesea, join N2 via Grahamstown and Somerset West to authorized Cape Town Rank and return.
- 7.1.1.3 Queenstown (Origin), George (Destination) ecbrcchd126(3100HT41006410046137)From authorized Queenstown Rank, along N6, along R61 via Cradock, join N9, along N9 via Graaff Reinet and Uniondale, join N12, along N12 to authorized George Rank and return.
- 7.1.1.3 Queenstown (Origin), George (Destination) ecbrcchd125(3100HT41006410046136)From authorized Queenstown Rank, along N6 to R61, along R61 to R67, along R67 via Whittlesea, join N2 via Grahamstown, Port Elizabeth and Knysna to

authorized George Rank and return.

- 7.1.1.3 Queenstown Taxi Rank (Origin), Bloemfontein (Destination) ecbrcchd1395(30012K71001G10219231)From Queenstown taxi rank along N6 via Jamestown, Aliwal Noth Rouxville ,Smithfield ,Reddersburg to Bloemfontein Bastioin Square taxi rank drop and pickup and return on the same route
- 7.1.1.3 Queenstown Taxi Rank (Origin), Witbank (Destination) ecbrcchd1396(30012K8100MX10219233)From Queenstown taxi rank,along N6 via Jamestown,Aliwal North,Rouxvile,join Smithfield,Reddersburg,Bloemfontein,drop and pickup at Baston Square taxi or join N8 via Kimberly,join N1 via Ventersburg,Kroonstad,or join R26 via Zastron,Wepener,join N1 via Ventersburg,Kroonstad,or join R26 via Zastron,Wepener,join R702 via Dewersdorp,or via Brandford, Theunissen,join R30 via Virginia,Welkom,Odendaalsrus,Bothaville,Orkney,Stillfontein,Klerksdorp,Ventersdorp,Rustenburg,or via Potchefstroom,Sasolburg,Sebokeng,Vanderbylpark,Litchenburg,Swartruggen,or take R26 via Hobhouse,LadyBrand,Ficksburg,Bethlehem,Harrismith,Vrede,Standerton,Ermelo,take N17,via Batplas,Barberton,Bethal,Secunda drop and pickup at Secunda taxi rank,join R35 via Middleburg,Nelsprui,or join R26 via,Hobhouse,Tweespruit, join R705 via Senekal,Petrustein,Helbron,Vereeniging,Meyerton,Alberton,Germiston,Boksburg,Benoni, Brakpan,Springs,Kempton Park,Tembisa,Sandton,Randburg,Krugersdorp,Roodepoort,Randfontein,Johannesburg,drop and pickup,at Park Station,Soweto,Bekkersdaal,Carltonvile,Rustenburg,Marikana, Brits,Garankuwa,Mabopane,Temba,Warmbath,Modimolle, Polokwane,Musina,or join N4 via Komatipoort to Witbank Ulda Road taxi rank drop and pickup and return on the same route
- 7.1.1.3 Queenstown Taxi Rank (Origin), Upington Taxi Rank (Destination) ecbrcchd1393(30012K9001BT10219229)From Queenstown taxi rank along N6 join R56 via Sterkstroom, Molteno,Steynsburg, middleburg, Colesburg,turn to Hannover, De-Aar, Brixtown, Prieska,Grobelaar Shoop to Uppington taxi rank or along N6 join R61 via Tarkastad,Cradock Middleburg,Colesburg to Uppington taxi rank and return on the same route
- 7.1.1.3 Queenstown Taxi Rank (Origin), Umtata Main Rank (Destination) ecbrcchd1394(30012K30014B10219230)From Queenstown taxi rank along N6 join R61 via Cofimvaba, join Tsomo Road, via Ngqamakwe to Ndabakazi junction join N2 via Butterworth, Idutywa to Umtata taxi rank and back on the same route
- 7.1.1.3 Queenstown Taxi Rank (Origin), Cape Town Taxi Rank(Cape Town) (Destination) ecbrcchd1391(30012K4000WB10219226)From authorised Queenstown taxi rank join R61 via Tarkastad,Cradock,join N9 via Graaf-Reinet,Aberdeen,turn right and join R61 via Beaufort West,join N1 via Laingsburg,Worcester, Wellington,Paarl,Durbanville,Milnerton,Kraaifontein,Kuilsriver,Stellenbosch,or via Fort Beaufort,Grahamstown,on N2,via Port Elizaneth,Humansdorp,Plettenbergbay,Swellendam,join,R318 via Montagu,Robertson,Aston, Villiersdorp,Caledon,join N2 via Cansbaai, Hermanus, Grabouw,Somerset West,Strand,Ceres,Wellington,Bolalnd areas, Khayelitsha taxi rank drop and pickup,Nyanga taxi rank drop Phillip taxi rank drop,Langa taxi rank drop or join R367 via Molteno,Burgersdorp,Bethuli,join N1 via Richmond,Middleburg join N10 via Hannover,De Aar,Beaufort West to Cape Town Down Station drop and pickup and return on the same route or from ?Queenstown taxi rand alongN6 via Stutterhem join R346 to King Williamstown, along N2 via Port Elizabeth,Mosselbay and Mosselbay and Somerset West to Cape Town Down Station taxi rank drop and pickup and return on the same route
- 7.1.1.3 Queenstown Taxi Rank (Origin), Durban Taxi Rank (Destination) ecbrcchd1392(30012K20018410219227)From Queenstown taxi rank along N6 join R396 via Lsdy Frere, Cala, join R56 via Elliot, Ugie, Maclear, Mt.Fletcher Matatiele, Cederville, Kokstad, join R56 via UMzimkhulu, Harding, Port Shepstone, Richmond and Durban, Brook street taxi rank drop and pickup and return on the same route
- 7.1.1.3 Queenstown Taxi Rank (Origin), Cala (Destination) ecbrcchd1390(30012K31002G10219225)From authorised Queenstown taxi rank along N6 join R396 via Lady Frere to Cala taxi rank Mtata road drop and pickup and return on the same route

1) AOECCHLB165832) MALUS	SI BRIDGEMAN MDINGI	3) P. O BOX 803,	QUEENSTOWN, QUEENSTOWN, 5320
2 700124	15750089	QUEENSTOW	N UNCEDO TAXI ASSOCIATION
4) not available New OL		5) 1 x 15 (Seating)	)
6)		Gazette Number:	QTN202001 (20 Feb 2020)
,		, ( ),	

7.1.) Proposed List of Routes

7.1.1.) Minibus taxi-type service

- 7.1.1.1. Queenstown Taxi Rank (Origin), Cala (Destination) ecbrcchd1390(30012K31002G10219225)From authorised Queenstown taxi rank along N6 join R396 via Lady Frere to Cala taxi rank Mtata road drop and pickup and return on the same route
- 7.1.1.2. Queenstown Taxi Rank (Origin), Durban Taxi Rank (Destination) ecbrcchd1392(30012K20018410219227)From Queenstown taxi rank along N6 join R396 via Lsdy Frere,Cala, join R56 via Elliot,Ugie, Maclear, Mt.Fletcher Matatiele, Cederville,Kokstad,join R56 via UMzimkhulu,Harding,Port Shepstone,Richmond and Durban,Brook street taxi rank drop and pickup and return on the same route

- 7.1.1.3. Queenstown Taxi Rank (Origin), Cape Town Taxi Rank(Cape Town) (Destination) ecbrcchd1391(30012K4000WB10219226)From authorised Queenstown taxi rank join R61 via Tarkastad,Cradock,join N9 via Graaf-Reinet,Aberdeen,turn right and join R61 via Beaufort West,join N1 via Laingsburg,Worcester, Wellington,Paarl,Durbanville,Milnerton,Kraaifontein,Kuilsriver,Stellenbosch,or via Fort Beaufort,Grahamstown,on N2,via Port Elizaneth,Humansdorp,Plettenbergbay,Swellendam,join,R318 via Montagu,Robertson,Aston, Villiersdorp,Caledon,join N2 via Cansbaai, Hermanus, Grabouw,Somerset West,Strand,Ceres,Wellington,Bolalnd areas, Khayelitsha taxi rank drop and pickup,Nyanga taxi rank drop Phillip taxi rank drop,Langa taxi rank drop or join R367 via Molteno,Burgersdorp,Bethuli,join N1 via Richmond,Middleburg join N10 via Hannover,De Aar,Beaufort West to Cape Town Down Station drop and pickup and return on the same route or from ?Queenstown taxi rand alongN6 via Stutterhem join R346 to King Williamstown, along N2 via Port Elizabeth,Mosselbay and Mosselbay and Somerset West to Cape Town Down Station taxi rank drop and pickup and return on the same route
- 7.1.1.4. Queenstown Taxi Rank (Origin), Umtata Main Rank (Destination) ecbrcchd1394(30012K30014B10219230)From Queenstown taxi rank along N6 join R61 via Cofimvaba, join Tsomo Road, via Ngqamakwe to Ndabakazi junction join N2 via Butterworth, Idutywa to Umtata taxi rank and back on the same route
- 7.1.1.5. Queenstown Taxi Rank (Origin), Upington Taxi Rank (Destination) ecbrcchd1393(30012K9001BT10219229)From Queenstown taxi rank along N6 join R56 via Sterkstroom, Molteno,Steynsburg, middleburg, Colesburg,turn to Hannover, De-Aar, Brixtown, Prieska,Grobelaar Shoop to Uppington taxi rank or along N6 join R61 via Tarkastad,Cradock Middleburg,Colesburg to Uppington taxi rank and return on the same route
- 7.1.1.6. Queenstown Taxi Rank (Origin), Witbank (Destination) ecbrcchd1396(30012K8100MX10219233)From Queenstown taxi rank, along N6 via Jamestown, Aliwal North, Rouxvile, join Smithfield, Reddersburg, Bloemfontein, drop and pickup at Baston Square taxi or join N8 via Kimberly, join N1 via Ventersburg, Kroonstad, or join R26 via Zastron, Wepener, join R702 via Dewersdorp, or via Brandford, Theunissen, join R30 via Virginia, Welkom, Odendaalsrus, Bothaville, Orkney, Stillfontein, Klerksdorp, Ventersdorp, Rustenburg, or via Potchefstroom, Sasolburg, Sebokeng, Vanderbylpark, Litchenburg, Swartruggen, or take R26 via Hobhouse, LadyBrand, Ficksburg, Bethlehem, Harrismith, Vrede, Standerton, Ermelo, take N17, via Batplas, Barberton, Bethal, Secunda drop and pickup at Secunda taxi rank, join R35 via Middleburg, Nelsprui, or join R26 via, Hobhouse, Tweespruit, join R705 via Senekal, Petrustein, Helbron, Vereeniging, Meyerton, Alberton, Germiston, Boksburg, Benoni, Brakpan, Springs, Kempton Park, Tembisa, Sandton, Randburg, Krugersdorp, Roodepoort, Randfontein, Johannesburg, drop and pickup, at Park Station, Soweto, Bekkersdaal, Carltonvile, Rustenburg, Marikana, Brits, Garankuwa, Mabopane, Temba, Warmbath, Modimolle, Polokwane, Musina, or join N4 via Komatipoort to Witbank Ulda Road taxi rank drop and pickup and return on the same route
- 7.1.1.7. Queenstown Taxi Rank (Origin), Bloemfontein (Destination) ecbrcchd1395(30012K71001G10219231)From Queenstown taxi rank along N6 via Jamestown, Aliwal Noth Rouxville ,Smithfield ,Reddersburg to Bloemfontein Bastioin Square taxi rank drop and pickup and return on the same route
- 7.1.1.8. Queenstown (Origin), George (Destination) ecbrcchd125(3100HT41006410046136)From authorized Queenstown Rank, along N6 to R61, along R61 to R67, along R67 via Whittlesea, join N2 via Grahamstown, Port Elizabeth and Knysna to authorized George Rank and return.
- 7.1.1.9. Queenstown (Origin), Sterkstroom (Destination) ecbrcchd121(3100HT3100K210046132)From authorized Queenstown Rank, along N6, join R56 to authorized Sterkstroom Rank and return.
- 7.1.1.1 Queenstown (Origin), Burgersdorp (Destination) ecbrcchd123(3100HT31002C10046134)From authorized Queenstown Rank, along N6, join R56 to Molteno, along R397 to authorized Burgersdorp Rank and return.
- 7.1.1.1 Queenstown (Origin), George (Destination) ecbrcchd126(3100HT41006410046137)From authorized Queenstown Rank, along N6, along R61 via Cradock, join N9, along N9 via Graaff Reinet and Uniondale, join N12, along N12 to authorized George Rank and return.
- 7.1.1.1 Queenstown (Origin), Port Elizabeth (Destination) ecbrcchd124(3100HT3100NP10046135)From authorized Queenstown Rank, along N6 to R61, along R61 to R67, along R67 via Whittlesea, join N2 via Grahamstown to authorized Port Elizabeth Rank and return.
- 7.1.1.1 Queenstown (Origin), Steynsburg (Destination) ecbrcchd122(3100HT3100K310046133)From authorized Queenstown Rank, along N6, join R56 via Molteno to authorized Steynsburg Rank and return.
- 7.1.1.1 Queenstown (Origin), Cape Town CBD (City of Cape Town) (Destination) ecbrcchd129(3100HT4209SS10046141)From authorized Queenstown Rank, along N6, join R61, join R67 via Whittlesea, join N2 via Grahamstown and Somerset West to authorized Cape Town Rank and return.
- 7.1.1.1 Queenstown (Origin), Mosselbay (Destination) ecbrcchd127(3100HT4100EE10046139)From authorized Queenstown Rank, along N6 to R61, along R61 to R67, along R67 via Whittlesea, join N2 via Grahamstown, Port Elizabeth and

George to authorized Mosselbay Rank and return.

- 7.1.1.1 Queenstown (Origin), Mosselbay (Destination) ecbrcchd128(3100HT4100EE10046140)From authorized Queenstown Rank, along N6, along R61 via Cradock, join N9, along N9 via Graaff Reinet and Uniondale, join N12, along N12 to George, along N2 to authorized Mosselbay Rank and return.
- 7.1.1.1 Queenstown (Origin), Cape Town CBD (City of Cape Town) (Destination) ecbrcchd130(3100HT4209SS10046142)From authorized Queenstown Rank, along N6, join R61 via Cradock, join N9 via Graaff-Reinet and Uniondale, join N12 to Geoge, along N2 via Mossel Bay and Somerset West to authorized Cape Town Rank and return.
- 7.1.1.1 Queenstown (Origin), Cape Town CBD (City of Cape Town) (Destination) ecbrcchd131(3100HT4209SS10046143)From authorized Queenstown Rank, along N6, join R61 via Cradock, join N9 to Aberdeen, along R61 to Beaufort West, along N1 via Laingsburg and Paarl to authorized Cape Town Rank and return.
- 7.1.1.1 Queenstown (Origin), Sterkspruit (Destination) ecbrcchd132(3100HT3100K110046144)From authorized Queenstown Rank, along N6 via Jamestown to Aliwal North, along R58, along R392 via Herschel to authorized Sterkspruit Rank and return.
- 7.1.1.2 Queenstown (Origin), Welkom (Destination) ecbrcchd133(3100HT7100MF10046145)From authorized Queenstown Rank, along N6 via Aliwal North to Bloemfontein, along R30 via Theunissen to authorized Welkom Rank and return.
- 7.1.1.2 Queenstown (Origin), Johannesburg Other (Johannesburg South) (Destination) ecbrcchd134(3100HT12059J10046147)From authorized Queenstown Rank, along N6 via Aliwal North and Smithfield, join the N1 and bypass Bloemfontein, along N1 via Kroonstad and the Kroonval Toll Gate to authorized Johannesburg Rank and return.
- 7.1.1.2 Queenstown (Origin), Umtata (Destination) ecbrcchd137(3100HT3100LI10046150)From authorized Queenstown Rank, along N6, along R61 via Cofimvaba and Engcobo to authorized Umtata Rank and return.
- 7.1.1.2 Queenstown (Origin), Johannesburg Other (Johannesburg South) (Destination) ecbrcchd135(3100HT12059J10046148)From authorized Queenstown Rank, along N6 via Aliwal North to Bloemfontein, along R30 via Theunissen and Orkney to Klerksdorp, along N12 via Potchefstroom to authorized Johannesburg Rank and return.
- 7.1.1.2 Queenstown (Origin), Umtata (Destination) ecbrcchd136(3100HT3100LI10046149)From authorized Queenstown Rank, along N6, along R61, join Tsomo Raod via Nqamakwe to Ndabakazi junction, join N2, join Tsomo Raod via Nqamakwe to Ndabakazi junction, join N2 via Butterworth to authorized Umtata Rank and return.
- 7.1.1.2 Queenstown (Origin), Durban CBD (Durban Metro) (Destination) ecbrcchd138(3100HT2206LS10046151)From authorized Queenstown Rank, along N6, along R61 via Cofimvaba to Umtata, along N2 via Qumbu and Mount Frere, bypassing Kokstad, along R56 via Umzimkulu and Pietermaritzburg, along N3 to authorized Durban Rank and return.
- 7.1.1.2 Queenstown (Origin), Queenstown (Destination) ecbrcchd108(3100HT3100HT00046119)From authorized Queenstown Rank, along Victoria Road to Mlungisi and return.
- 7.1.1.2 Queenstown (Origin), Dordrecht (Destination) ecbrcchd120(3100HT31004H10046131)From authorized Queenstown Rank, along R392 to authorized Dordrecht Rank and return.
- 7.1.1.2 Queenstown (Origin), Butterworth (Destination) ecbrcchd113(3100HT31002F10046124)From authorized Queenstown Rank, along N6, along R61, join Tsomo Raod via Nqamakwe to Ndabakazi junction, join N2 to authorized Butterworth Rank and return.
- 7.1.1.2 Queenstown (Origin), Cradock (Destination) ecbrcchd115(3100HT31003H10046126)From authorized Queenstown Rank, along R61 via Tarkastad to Cradock and return.
- 7.1.1.3 Queenstown (Origin), Mdantsane (East London) (Destination) ecbrcchd117(3100HT3204IW10046128)From authorized Queenstown Rank, along N6 to Stutterheim, join R346 to King Williams Town, along N2 to authorized Mdantsane Rank and return.
- 7.1.1.3 Queenstown (Origin), Lady Frere (Destination) ecbrcchd119(3100HT3100BC10046130)From authorized Queenstown Rank, along N6, join R396 to authorized Lady Frere Rank and return.
- 7.1.1.3 Queenstown (Origin), East London (Destination) ecbrcchd118(3100HT31004U10046129)From authorized Queenstown Rank, along N6 via Stutterheim, join Northeast Expressway, along Fitzpatrick Road to authorized East London Rank and return.
- 7.1.1.3 Queenstown (Origin), King Williams Town (Destination) ecbrcchd116(3100HT31009P10046127)From authorized Queenstown Rank, along N6 to Stutterheim, join R346 to authorized King Williams Town Rank and return.

- 7.1.1.3 Queenstown (Origin), Tarkastad (Destination) ecbrcchd114(3100HT3100KJ10046125)From authorized Queenstown Rank, along R61 to Tarkastad and return.
- 7.1.1.3 Queenstown (Origin), Cofimvaba (Destination) ecbrcchd112(3100HT31003910046123)From authorized Queenstown Rank, along N6, join R61 to Cofimvaba Rank and return.
- 7.1.1.3 Queenstown (Origin), Thornhill (Tsolwana Rural) (Destination) ecbrcchd110(3100HT3200IJ10046121)From authorized Queenstown Rank, along R61 to Thornhill Rank and return.
- 7.1.1.3 Queenstown (Origin), Ilinge (Queenstown) (Destination) ecbrcchd109(3100HT320AGM00046120)From authorized Queenstown rank, along N6 to Lessyton, Ezibeleni and Ilinge and return.
- 7.1.1.3 Queenstown (Origin), Whittlesea/Sada (Destination) ecbrcchd111(3100HT3100MO00046122)From authorized Queenstown Rank, along N6, join R67 to authorized Whittlesea Rank and return.

3) P.O. BOX 4, ENGCOBO, ENGCOBO, 5050 United
Engcobo Taxi Association
5) 1 x 15 (Seating)
Gazette Number: QTN202001 (20 Feb 2020)

- 7.1.1.) Minibus taxi-type service
- 7.1.1.1. Engcobo (Origin), Paarl (Destination) ecbrcchd239(31005D4100GH10047011)From Ngcobo taxi rank join R61 to Tsomo, Cofimvaba, Queenstown, Tarkatad, Cradock, Graafreinet, Arbedeen, Beaufort West, Lynsburg, Toiseriver, Wocester, Paarl and return
- 7.1.1.2. Engcobo (Origin), Cape Town CBD (City of Cape Town) (Destination) ecbrcchd240(31005D4209SS10047012)From Ngcobo taxi rank join R61 to Umthatha via Mqanduli, join N2 to Idutywa, Butterworth, East London, King Williams'town, Grahamstown, Port Elizabeth, Cape Town and return.
- 7.1.1.3. Engcobo (Origin), Bizana (Destination) ecbrcchd241(31005D31001F10047013)From Ngcobo taxi rank join R61 to Umthatha Lebode, Ngqeleni, Port St Johns, Flagstaff, Bizana and return
- 7.1.1.4. Engcobo (Origin), Pretoria (Destination) ecbrcchd242(31005D1100HM10047014)From Ngcobo taxi rank join N1 to Bloemfontein, Germiston, Johannesburg, Pretoria and return.
- 7.1.1.5. Engcobo (Origin), Pietermaritzburg (PMB/Msunduzi) (Destination) ecbrcchd243(31005D22068T10047015)From Ngcobo taxi rank join R61 to Umthatha join N2 to Umzimkhulu join R56 to Matatiele, Mt'Fletcher, Ixhopo, Richmond, Pietermaritzburg and return
- 7.1.1.6. Engcobo (Origin), Welkom (Via Point 1), Rustenburg (Via Point 2), Klerksdorp (Destination) ecbrcchd244(31005D61009S10047016)From Ngcobo taxi rank join R30 to Welkom, Rusternburg, Klerksdorp and return on the same route
- 7.1.1.7. Engcobo (Origin), JOHANNESBURG PARK CITY MAIN TAXI RANK (Destination) ecbrcchd2442(31005D1001S010200559)From Engcobo via Elliot, Barkly East, Lady Grey, Sterkspruit, Zastron, Wepener, Hobhouse, Tweespruit, Verkeerdevlei, join N1 via Lady Brand, Clocolan, Wellington, Senekal, Heilbron, Sasolburg, Vereeniging, Natalspruit, Germiston, Voslorus, Daveyton, Witbank or via Indwe, Dordrecht, Jamestown, Aliwal North, Rouxville, Smithfield, Redersburg, Bloemfontein, join N1 via Wynburg, Ventersburg, Kroonstad, Pretoria, Polokwane, or via Brandfort, Theunissen, Welkom, Virginia, Orkney, Klerksdorp, Ventersdorp, Rustenburg, Northern, Thabazimbi, Liphalele, or via Parys, Fochville Carletonville to Johannesburg and return either way
- 7.1.1.8. Engcobo (Origin), Cape Town Taxi Rank(Cape Town) (Destination) ecbrcchd2441(31005D4000WB10200558)From Engcobo Taxi Rank via Tsomo, Cofimvaba, Queenstown, take R61 via Tarkastad, Cradock join Graaff-Reinet, Aberdeen, Bloemfontein, Leeu-Gamka, Laingsburg, Toiseriver, Worcester, Paarl take N6 via Cathcart, Stutterheim, King William's Town, East London, Port Alfred, Alexandria, or join R67 via Whittlesea, Fort Beaufort, Grahamstown, join N2 via Port Elizabeth, Humansdorp, Plettenberg bay, Knysna, Wilderness, George, Mosselbay, Riversdale, Heideberg, Swellendam via Montagu or join R72 via Durbanville, Bellville, Milnerton, Kraaifontein, Kuilsriver, Stellenbosch join N2 via Caledon, Campsbay, Grabouw, Somerset west, Strand or join R397 via Molteno, Burgersdorp, Bethuli, Steynsberg, Middleburg or join N9 via Willowmore, Uniondale join N12 via Oudtshoorn, join R62 via Ladysmith, via Ceres, Wellington, Boland area, Khayelitsha, Nyanga, Phillipi, Langa to Cape Town and return either way.
- 7.1.1.9. Engcobo (Origin), Durban Taxi Rank (Destination) ecbrcchd2440(31005D20018410200557)From Engcobo Taxi Rang towards Mqanduli via Idutywa, Port St Johns, Lusikisiki, Flagstaff, Bizana, Port Edward or via Bulwa, Underberg, Bethlehem, Villiers, Standerton or towards Umtata via Tsolo Qumbu, Mount Frere, Mount Ayliff, Kokstad, Umzimkulu, Ixopo, Pietermaritzburg or via Portshepston to Durban and return either way.

7.1.1.1 Engcobo (Origin), Kokstad (Destination) - ecbrcchd238(31005D21009Z10047010)Passengers and their personal effects from Ngcobo join R61 to Umthatha join N2 to Tsolo, Qumbu, Mt'Frere, Mt' Ayliff, Kokstad, Mgababa and return

´4		6 2) MXOLISI GABRIEL TYIZEKA 6611116286087	5319 QUEENST	TREET, NOMZAMO, QUEENSTOWN, TOWN UNCEDO TAXI ASSOCIATION
4) not a 6)	available	New OL	5) 1 x 15 (Seating) Gazette Number:	QTN202001 (20 Feb 2020)
,	roposed List o Minibus taxi-			
,	Queenstow			0(3100HT3200IJ10046121)From authorized
7.1.1.2.		n (Origin), Whittlesea/Sada (Destination) - e n Rank, along N6, join R67 to authorized Wł		
7.1.1.3.		n (Origin), Cofimvaba (Destination) - ecbrccł J N6, join R61 to Cofimvaba Rank and returr		910046123)From authorized Queenstown
7.1.1.4.		n (Origin), Tarkastad (Destination) - ecbrcch g R61 to Tarkastad and return.	d114(3100HT3100K	J10046125)From authorized Queenstown
7.1.1.5.		n (Origin), Cradock (Destination) - ecbrcchd g R61 via Tarkastad to Cradock and return.	115(3100HT31003H <sup>-</sup>	10046126)From authorized Queenstown
7.1.1.6.		n (Origin), Butterworth (Destination) - ecbrcc g N6, along R61, join Tsomo Raod via Nqam eturn.		
7.1.1.7.		n (Origin), King Williams Town (Destination) n Rank, along N6 to Stutterheim, join R346 t		
7.1.1.8.		n (Origin), Mdantsane (East London) (Destir n Rank, along N6 to Stutterheim, join R346 t		7(3100HT3204IW10046128)From authorized n, along N2 to authorized Mdantsane Rank
7.1.1.9.				04U10046129)From authorized Queenstown k Road to authorized East London Rank and
7.1.1.1		n (Origin), Lady Frere (Destination) - ecbrccl 9 N6, join R396 to authorized Lady Frere Rai		3C10046130)From authorized Queenstown
7.1.1.1		n (Origin), Dordrecht (Destination) - ecbrcch g R392 to authorized Dordrecht Rank and re		H10046131)From authorized Queenstown
7.1.1.1		n (Origin), Sterkstroom (Destination) - ecbro 9 N6, join R56 to authorized Sterkstroom Rai		K210046132)From authorized Queenstown
7.1.1.1		n (Origin), Queenstown (Destination) - ecbro y Victoria Road to Mlungisi and return.	chd108(3100HT310	0HT00046119)From authorized Queenstown
7.1.1.1		n (Origin), Ilinge (Queenstown) (Destination) n rank, along N6 to Lessyton, Ezibeleni and		0HT320AGM00046120)From authorized
7.1.1.1	authorized	n (Origin), Durban CBD (Durban Metro) (De Queenstown Rank, along N6, along R61 via Kokstad, along R56 via Umzimkulu and Piete	Cofimvaba to Umtata	a, along N2 via Qumbu and Mount Frere,
7.1.1.1	along N6, a		o Ndabakazi junctior	046149)From authorized Queenstown Rank, n, join N2, join Tsomo Raod via Nqamakwe to return.

7.1.1.1 Queenstown (Origin), Umtata (Destination) - ecbrcchd137(3100HT3100LI10046150)From authorized Queenstown Rank, along N6, along R61 via Cofimvaba and Engcobo to authorized Umtata Rank and return.

- 7.1.1.1 Queenstown (Origin), Johannesburg Other (Johannesburg South) (Destination) ecbrcchd134(3100HT12059J10046147)From authorized Queenstown Rank, along N6 via Aliwal North and Smithfield, join the N1 and bypass Bloemfontein, along N1 via Kroonstad and the Kroonval Toll Gate to authorized Johannesburg Rank and return.
- 7.1.1.1 Queenstown (Origin), Johannesburg Other (Johannesburg South) (Destination) ecbrcchd135(3100HT12059J10046148)From authorized Queenstown Rank, along N6 via Aliwal North to Bloemfontein, along R30 via Theunissen and Orkney to Klerksdorp, along N12 via Potchefstroom to authorized Johannesburg Rank and return.
- 7.1.1.2 Queenstown (Origin), Sterkspruit (Destination) ecbrcchd132(3100HT3100K110046144)From authorized Queenstown Rank, along N6 via Jamestown to Aliwal North, along R58, along R392 via Herschel to authorized Sterkspruit Rank and return.
- 7.1.1.2 Queenstown (Origin), Welkom (Destination) ecbrcchd133(3100HT7100MF10046145)From authorized Queenstown Rank, along N6 via Aliwal North to Bloemfontein, along R30 via Theunissen to authorized Welkom Rank and return.
- 7.1.1.2 Queenstown (Origin), Cape Town CBD (City of Cape Town) (Destination) ecbrcchd130(3100HT4209SS10046142)From authorized Queenstown Rank, along N6, join R61 via Cradock, join N9 via Graaff-Reinet and Uniondale, join N12 to Geoge, along N2 via Mossel Bay and Somerset West to authorized Cape Town Rank and return.
- 7.1.1.2 Queenstown (Origin), Cape Town CBD (City of Cape Town) (Destination) ecbrcchd131(3100HT4209SS10046143)From authorized Queenstown Rank, along N6, join R61 via Cradock, join N9 to Aberdeen, along R61 to Beaufort West, along N1 via Laingsburg and Paarl to authorized Cape Town Rank and return.
- 7.1.1.2 Queenstown (Origin), Mosselbay (Destination) ecbrcchd128(3100HT4100EE10046140)From authorized Queenstown Rank, along N6, along R61 via Cradock, join N9, along N9 via Graaff Reinet and Uniondale, join N12, along N12 to George, along N2 to authorized Mosselbay Rank and return.
- 7.1.1.2 Queenstown (Origin), Cape Town CBD (City of Cape Town) (Destination) ecbrcchd129(3100HT4209SS10046141)From authorized Queenstown Rank, along N6, join R61, join R67 via Whittlesea, join N2 via Grahamstown and Somerset West to authorized Cape Town Rank and return.
- 7.1.1.2 Queenstown (Origin), Steynsburg (Destination) ecbrcchd122(3100HT3100K310046133)From authorized Queenstown Rank, along N6, join R56 via Molteno to authorized Steynsburg Rank and return.
- 7.1.1.2 Queenstown (Origin), Burgersdorp (Destination) ecbrcchd123(3100HT31002C10046134)From authorized Queenstown Rank, along N6, join R56 to Molteno, along R397 to authorized Burgersdorp Rank and return.
- 7.1.1.2 Queenstown (Origin), Port Elizabeth (Destination) ecbrcchd124(3100HT3100NP10046135)From authorized Queenstown Rank, along N6 to R61, along R61 to R67, along R67 via Whittlesea, join N2 via Grahamstown to authorized Port Elizabeth Rank and return.
- 7.1.1.2 Queenstown (Origin), George (Destination) ecbrcchd125(3100HT41006410046136)From authorized Queenstown Rank, along N6 to R61, along R61 to R67, along R67 via Whittlesea, join N2 via Grahamstown, Port Elizabeth and Knysna to authorized George Rank and return.
- 7.1.1.3 Queenstown (Origin), George (Destination) ecbrcchd126(3100HT41006410046137)From authorized Queenstown Rank, along N6, along R61 via Cradock, join N9, along N9 via Graaff Reinet and Uniondale, join N12, along N12 to authorized George Rank and return.
- 7.1.1.3 Queenstown (Origin), Mosselbay (Destination) ecbrcchd127(3100HT4100EE10046139)From authorized Queenstown Rank, along N6 to R61, along R61 to R67, along R67 via Whittlesea, join N2 via Grahamstown, Port Elizabeth and George to authorized Mosselbay Rank and return.
- 7.1.1.3 Queenstown Taxi Rank (Origin), Cala (Destination) ecbrcchd1390(30012K31002G10219225)From authorised Queenstown taxi rank along N6 join R396 via Lady Frere to Cala taxi rank Mtata road drop and pickup and return on the same route
- 7.1.1.3 Queenstown Taxi Rank (Origin), Cape Town Taxi Rank(Cape Town) (Destination) ecbrcchd1391(30012K4000WB10219226)From authorised Queenstown taxi rank join R61 via Tarkastad,Cradock,join N9 via Graaf-Reinet,Aberdeen,turn right and join R61 via Beaufort West,join N1 via Laingsburg,Worcester, Wellington,Paarl,Durbanville,Milnerton,Kraaifontein,Kuilsriver,Stellenbosch,or via Fort Beaufort,Grahamstown,on N2,via Port Elizaneth,Humansdorp,Plettenbergbay,Swellendam,join Wilderness,Geoge,Mosselbay,riverdale,Heidelberg,Swellendam,join,R318 via Montagu,Robertson,Aston, Villiersdorp,Caledon,join N2 via Cansbaai, Hermanus, Grabouw,Somerset West,Strand,Ceres,Wellington,Bolalnd areas, Khayelitsha taxi rank drop and pickup,Nyanga taxi rank drop Phillip taxi rank drop,Langa taxi rank drop or join R367 via Molteno,Burgersdorp,Bethuli,join N1 via Richmond,Middleburg join N10 via Hannover,De Aar,Beaufort West to Cape Town Down Station drop and pickup and return on the same route or from ?Queenstown taxi rand alongN6 via

Stutterhem join R346 to King Williamstown, along N2 via Port Elizabeth, Mosselbay and Mosselbay and Somerset West to Cape Town Down Station taxi rank drop and pickup and return on the same route

- 7.1.1.3 Queenstown Taxi Rank (Origin), Durban Taxi Rank (Destination) ecbrcchd1392(30012K20018410219227)From Queenstown taxi rank along N6 join R396 via Lsdy Frere,Cala, join R56 via Elliot,Ugie, Maclear, Mt.Fletcher Matatiele, Cederville,Kokstad,join R56 via UMzimkhulu,Harding,Port Shepstone,Richmond and Durban,Brook street taxi rank drop and pickup and return on the same route
- 7.1.1.3 Queenstown Taxi Rank (Origin), Upington Taxi Rank (Destination) ecbrcchd1393(30012K9001BT10219229)From Queenstown taxi rank along N6 join R56 via Sterkstroom, Molteno,Steynsburg, middleburg, Colesburg,turn to Hannover, De-Aar, Brixtown, Prieska,Grobelaar Shoop to Uppington taxi rank or along N6 join R61 via Tarkastad,Cradock Middleburg,Colesburg to Uppington taxi rank and return on the same route
- 7.1.1.3 Queenstown Taxi Rank (Origin), Umtata Main Rank (Destination) ecbrcchd1394(30012K30014B10219230)From Queenstown taxi rank along N6 join R61 via Cofimvaba, join Tsomo Road, via Ngqamakwe to Ndabakazi junction join N2 via Butterworth, Idutywa to Umtata taxi rank and back on the same route
- 7.1.1.3 Queenstown Taxi Rank (Origin), Bloemfontein (Destination) ecbrcchd1395(30012K71001G10219231)From Queenstown taxi rank along N6 via Jamestown, Aliwal Noth Rouxville ,Smithfield ,Reddersburg to Bloemfontein Bastioin Square taxi rank drop and pickup and return on the same route

7.1.1.3 Queenstown Taxi Rank (Origin), Witbank (Destination) - ecbrcchd1396(30012K8100MX10219233)From Queenstown taxi rank,along N6 via Jamestown,Aliwal North,Rouxvile,join Smithfield,Reddersburg,Bloemfontein,drop and pickup at Baston Square taxi or join N8 via Kimberly,join N1 via Ventersburg,Kroonstad,or join R26 via Zastron,Wepener,join N1 via Ventersburg,Kroonstad,or join R26 via Zastron,Wepener,join R30 via Virginia,Welkom,Odendaalsrus,Bothaville,Orkney,Stillfontein,Klerksdorp,Ventersdorp,Rustenburg,or via Potchefstroom,Sasolburg,Sebokeng,Vanderbylpark,Litchenburg,Swartruggen,or take R26 via Hobhouse,LadyBrand,Ficksburg,Bethlehem,Harrismith,Vrede,Standerton,Ermelo,take N17,via Batplas,Barberton,Bethal,Secunda drop and pickup at Secunda taxi rank,join R35 via Middleburg,Nelsprui,or join R26 via,Hobhouse,Tweespruit, join R705 via Senekal,Petrustein,Helbron,Vereenging,Meyerton,Alberton,Germiston,Boksburg,Benoni, Brakpan,Springs,Kempton Park,Tembisa,Sandton,Randburg,Krugersdorp,Roodepoort,Randfontein,Johannesburg,drop and pickup, at Park Station,Soweto,Bekkersdaal,Carltonvile,Rustenburg,Marikana, Brits,Garankuwa,Mabopane,Temba,Warmbath,Modimolle, Polokwane,Musina,or join N4 via Komatipoort to Witbank Ulda Road taxi rank drop and pickup and return on the same route

 1) AOECCHLB16591 2) THANTASWA TONTSI 6209270990089 3) 27 MARKET STREET, INDWE, INDWE, 5445 INDWE

 3
 TAXI ASSOCIATION

 4) not available
 New OL
 5) 1 x 13 (Seating)

 6)
 Gazette Number:
 QTN202001 (20 Feb 2020)

7.1.1.) Minibus taxi-type service

7.1.1.1. Indwe Taxi Rank (Origin), Cape Town Taxi Rank(Cape Town) (Destination) -

ecbrcchd0046(30013C4000WB10201398)From Indwe Taxi Rank join R56 towards Dordrecht, Molteno, Steynsburg, Middleburg, join N10 via Hannover, join N1 via Richmond, Three Sisters, Beaufort West, Laingsburg, Worcester, Paarl or join N9 via Graaff-Reinet, Arbedeen or join R392 via Queenstown or join R61 via Tarkastad, Cradock or join R67 via Whittlesea, Fortbeaufort, Grahamstown, join N2 towards Port Elizabeth, Humansdorp, Plettenberg bay, Knysna, Wilderness, George, Mosselbay, Riversdale, Heidelberg, Swellendam, join R318 via Montagu, Robertson, Ashton, Villersdorp, Caledon, Cansbaai, Harmanus, Grabouw, Somerset West, Strand, Ceres, Boland Areas, Khayelitsha, Nyanga, Phillipi, Langa, Mfuleni, Mitchelsplain or join R56 via De Aar, Britstown, Prieska, Upington or join N7 via Malmasberry, Houtbay, Simonstown or join N9 via Willowmore, Uniondale or join N12 via Oudtshoorn, Ladysmith to Cape Town Taxi Rank and return either way on the same route.

- 7.1.1.2. Indwe Taxi Rank (Origin), MESSINA TAXI RANK (Destination) ecbrcchd0047(30013C5001CQ10201400)From Indwe Taxi Rank join R56 via Dordrecht join N6 via Jamestown, Aliwal North, Rouxville, Smithfield, Redersburg, Bloemfontein join N1 via Ventersburg, Kroonstad, Johannesburg or join R56 via Elliot, Barkley East, turn right via Sterkspruit, Zastron, Wepener, Lady Brand, Dewetsdorp, Hobhouse, Tweespruit, Senekal, Petrustein, Helbron, Sasolburg, Vereeniging, Germiston, Meyerton, Alberton, Boksburg, Benoni, Brakpan, Springs, Kempton Park, Tembisa, Sandton, Randburg, Krugersdorp, Roodepoort, Randfontein, Soweto, Westonaria, Carletonville, Rustenburg, Marikana, Brits, Garankuwa, Mabopane, Themba, Modimolle or join R30 via Virginia, Welkom, Odendaalsrus, Bothaville, Orkney, Stilfontein, Klerksdorp, Potchefstroom, Sebokeng, Vanderbeilpark, Lichtenburg, Parys, Foschville, Evaton, Nigel, Springs or join R26 via Lady brand, Ficksburg, Fouriesburg, Bethlehem, Harrismith, Vrede, Standerton, Ermelo join N17 via Bethel, Secunda join R35 via Middleburg join N4 towards via Komatipoort to Musina and return either way on the same route.
- 7.1.1.3. Indwe Taxi Rank (Origin), Durban Taxi Rank (Destination) ecbrcchd0048(30013C20018410201403)From Indwe Taxi Rank join R56 via Elliot, Ugie, Maclear, Mount Fletcher, Matatiele, Kokstad or towards Tsolo join N2 via Engcobo,

<sup>7.1.)</sup> Proposed List of Routes

Umtata, Qumbu, Mount Ayliff or towards UMzimkhulu, Harding, Port Shepstone, Richmond, Pietmaritzburg, join N3 to Durban Taxi Rank and return either way on the same route.

- 7.1.1.4. Indwe Taxi Rank (Origin), Indwe (Indwe) (Destination) ecbrcchd0049(30013C3202NR00201407)From Indwe Taxi Rank via Vukani Village, Guba Farms, Guba Hoek, Platkop, Machibeni, Mhlanga, Mgwalana, Lupapasi, Mceula, Hala No. 1 Hala No. 2, Ida Farms, and all surrounding farms and return back to Indwe Taxi Rank either way.
- 7.1.1.5. Indwe (Origin), Dordrecht (Destination) ecbrcchd038(31008I31004H00046016)From Indwe Rank, along R56, dropping off and picking up passengers at Farms, continue along R56 to Dordrecht Rank and return.
- 7.1.1.6. Indwe (Origin), Lady Frere (Destination) ecbrcchd039(31008I3100BC00046017)From Indwe Rank, along R56, dropping off and picking up passengers at Villages, join R396 to Villages, continue along R396 to Lady Frere Rank and return.
- 7.1.1.7. Indwe (Origin), Elliot (Destination) ecbrcchd040(31008l31005410046018)From Indwe Rank, along R56, dropping off and picking up passengers at Ida, continue along R56 to Elliot Rank and return.
- 7.1.1.8. Indwe (Origin), Cala (Destination) ecbrcchd041(31008I31002G10046019)From Indwe Rank, along R56, dropping off and picking up passengers at Villages, join R396 to Villages, continue along R396 to Cala Rank and return.
- 7.1.1.9. Indwe (Origin), Queenstown (Destination) ecbrcchd042(31008I3100HT10046020)From Indwe Rank, along R56, join R392, join R396 to authorized Queenstown Rank and return.
- 7.1.1.1 Indwe (Origin), Cape Town CBD (City of Cape Town) (Destination) ecbrcchd043(31008l4209SS10046021)From authorized indwe Rank, along R56 via Molteno to Middelburg, along R398 to N1, along N1 via Beaufort West and Laingsburg to authorized Cape Town Rank and return.
- 7.1.1.1 Indwe (Origin), Johannesburg Other (Johannesburg South) (Destination) ecbrcchd044(31008l12059J10046022)From authorized Indwe Rank, along R56, join N6 via Aliwal North and Smithfield, join the N1 and bypass Bloemfontein, along N1 via Kroonstad to authorized Johannesburg Rank and return.
- 7.1.1.1 Indwe (Origin), Durban Metro (Destination) ecbrcchd045(31008l21004R10046023)From authorized Indwe Rank, along R56 via Elliot, along R396 via Maclear and Tsolo, join N2 via Port Shepstone to authorized Durban Rank and return.

1) AOECCHLB166	12 2) Hilda Nomgcobo Malgas 5411200893	08 <b>3</b> ) 1858 Newzone, Whi	ttlesea, Whittlesea, 5360 HEWU
2		TAXI ASSOCIATION	N
<ol><li>not available</li></ol>	New OL	5) 1 x 15 (Seating)	
6)		Gazette Number: QT	N202001 (20 Feb 2020)

7.1.) Proposed List of Routes

7.1.1.) Minibus taxi-type service

- 7.1.1.1. Whittlesea (Hewu) (Origin), Durban Taxi Rank (Destination) ecbrcchd0021(3001DS20018410201389)From Whittlesea Taxi Rank join R66 via Queenstown, join R392 via Dordrecht, Maclear, Tsolo, join R61 via Cofimvaba, Engcobo, Umtata, Tsomo, Ngqamakwe, Ndabakazi, join N2 via Butterworth, Idutywa, Tsolo, Qumbu, Mount Frere, Mount Ayliff, Kokstad, join R56 via Umzimkhulu, Harding, Port Shepstone, Umzinto, Ixopo, Amanzimtoti, Isipingo, Umlazi, via Richmnond, Pietermaritzburg to Durban and return either way on the same route.
- 7.1.1.2. Whittlesea (Hewu) (Origin), Rustenburg Taxi Rank(Rustenburg) (Destination) ecbrcchd0011(3001DS6000YJ10190050)From Whittlesea taxi rank to Rustenburg taking R67 towards Queenstown, via Queenstion along N6 towards Jamestown, via Jamestown, Alwal North, Rouxville, along R28 towards Wepenaar, via Wepenaar, Houbhouse, Ladybrandt, Ficksburg, Clocolan, Bethelehem, Waden, Frede, Standerton, Bethalie, Emerlo, Caroline, Nelspruit, Middleberg, Secunda, Witbank, Polokwana or along N6 via Smithfield, Reddersburg, Bloemfontein, join N1 towards Kroonstad via Brandford, Theunesson, Virginia, Welkom, Bothaville, Oddendaalsrust, Klerksdorp, Johannesburg, Pretoria, Orkney, Ventersdorp, Debby to Rustenburg and return either way on the same routes
- 7.1.1.3. Whittlesea (Hewu) (Origin), Cape Town Taxi Rank(Cape Town) (Destination) ecbrcchd0012(3001DS4000WB10190052)From Whittlesea to Cape Town along R67 via Queenstown, Sterkstroom, Molteno, Burgesdorp, Venterstad, Colesburg, Middleburg Cape, or along R61 via Tarkastad, Cradock, Graaf-Reinet, Aberdeen, Willowmore, George, Oudtshoorn, Uniondale, Mosselbay, Riversdale, Stellenbosch, Strand or Beaufort West, Wocerster, Robertson, Paarl, Belville, Khayelitsha, Phillipi, Nyanga, Langa to Cape Town and return either way on the same routes
- 7.1.1.4. Whittlesea (Hewu) (Origin), Cape Town Taxi Rank(Cape Town) (Destination) ecbrcchd0023(3001DS4000WB10201392)From Whittlesea Taxi Rank via Queenstown join R61 via Tarkastad, Cradock, join N9 via Graaff-Reinet, Aberdeen, turn right and join R61 via Beaufort West, join N1 via Laingsburg, Worcester, Wellington, Paarl, Durbanville, Milnerton, Kraaifontein, Kuilsriver, Stellenbosch, or via Fort Beaufort, Grahamstown, join N2 via Port Elizabeth, Humansdorp, Plettenbergbay, Knysna, Wilderness, George, Mosselbay, Riversdale, Heidelberg,

Swellendam, join R318 via Montagu, Robertson, Ashton, Villersdorp, Caledon, join N2 via Cansbaai, Hermanus, Grabouw, Somerset West, Strand, Ceres, Wellington, Boland Areas, Khayelitsha, Nyanga, Phillipi, Langa, or join R397 via Molteno, Burgersdorp, Bethuli, join N1 via Richmond, Middleburg, join N10 via Hannover, join N1 via Richmond, De Aar, Beaufort West to Cape Town and return either way on the same route.

- 7.1.1.5. Whittlesea (Hewu) (Origin), MESSINA TAXI RANK (Destination) ecbrcchd0022(3001DS5001CQ10201391)From Whittlesea Taxi Rank join R67 via Queenstown, join N6 via Jamestown, Aliwal North, Rouxville, Smithfield, Reddersburg, Bloemfontein, join N1 via Ventersburg, Kroonstad, or join R26 via Zastron, Wepener, join R702 via Dewetsdorp, or via Bramfort, Theunissen, join R30 via Virginia, Welkom, Odendaalsrus, Bothaville, Orkney, Stifontein, Klerksdorp, Ventersdorp, Rustenburg, or via Potchefstroom, Sasolburg, Sebokeng, Vanderbylpark, Lichtenburg, Swartruggens, or take R26 via Hobhouse, Ladybrand, Fickburg, Foriesburg, Bethlehem, Harrismith, Vrede, Standerton, Ermelo, take N17 via Batplas, Barberton, Bethal, Secunda, join R35 via Middelburg, Nelspruit, or join R26 via Hobhouse, Tweespruit, join R707 via Senekal, Petrustein, Helbron, Vereeniging, Meyerton, Alberton, Germiston, Boksburg, Benoi, Brakpan, Springs, Kempton Park, Tembisa, Sandton, Randburg, Krugersdorp, Roodepoort, Randfontein, Johannesburg, Soweto, Westonaria, Carletonville, Rustenburg, Marikana, Britz, Garankuwa, Mabopane, Themba, Wambath, Modimolle, Polokwane, to Musina and return either way on the same route.
- 7.1.1.6. Whittlesea/Sada (Origin), Whittlesea/Sada (Destination) ecbrcchd011(3100MO3100MO00045989)From authorized Whittlesea Rank, along R67 to Lambo, McBride, Mkula, Kamastone, Didimana, Gonshini, Sada, Dyamala, Engojimi, Enbekweni, Qxton, Yonda, Zweledinga, Hakney, Muswa, Echibini and Eardley and return.
- 7.1.1.7. Whittlesea/Sada (Origin), Queenstown (Destination) ecbrcchd012(3100MO3100HT00045990)From authorized Whittlesea Rank, along R67, join R61 to authorized Queenstown Rank and return.
- 7.1.1.8. Whittlesea/Sada (Origin), King Williams Town (Destination) ecbrcchd013(3100MO31009P10045991)From authorized Whittlesea Rank, along R67, join R345 to Cathcart, along N6 to Stutterheim, along R346 to authorized King Williams Town Rank and return.
- 7.1.1.9. Whittlesea/Sada (Origin), King Williams Town (Destination) ecbrcchd014(3100MO31009P10045992)From authorized Whittlesea Rank, along R67 to Fort Beaufort, along R63 via Alice to authorized King Williams Town Rank and return.
- 7.1.1.1 Whittlesea/Sada (Origin), Johannesburg Other (Johannesburg South) (Destination) ecbrcchd015(3100MO12059J10045993)From authorized Whittlesea Rank, along R67, join R61 to Queenstown, along N6 via Aliwal North and Smithfield, join the N1 and bypass Bloemfontein, along N1 via Kroonstad and the Kroonval Toll Gate to authorized Johannesburg Rank and return.
- 7.1.1.1 Whittlesea/Sada (Origin), Port Elizabeth (Destination) ecbrcchd016(3100MO3100NP10045994)From authorized Whittlesea Rank, along R67 via Fort Beaufort, join N2 via Grahamstown to authorized Port Elizabeth Rank and return.
- 7.1.1.1 Whittlesea/Sada (Origin), Mosselbay (Destination) ecbrcchd017(3100MO4100EE10045995)From authorized Whittlesea Rank, along R67 via Fort Beaufort, join N2 via Grahamstown, Port Elizabeth and George to authorized Mosselbay Rank and return.
- 7.1.1.1 Whittlesea/Sada (Origin), Cape Town CBD (City of Cape Town) (Destination) ecbrcchd018(3100MO4209SS10045996)From authorized Whittlesea Rank, along R67 via Fort Beaufort, join N2 via Grahamstown, Port Elizabeth, Mosselbay and Somerset West to authorized Cape Town Rank and return.
- 7.1.1.1 Whittlesea/Sada (Origin), Cape Town CBD (City of Cape Town) (Destination) ecbrcchd019(3100MO4209SS10045997)From authorized Whittlesea Rank, along R67, join R61, along R61 via Cradock, join N9 to Aberdeen, along R61 to Beaufort West, along N1 via Laingsburg and Paarl to authorized Cape Town Rank and return.

1) AOECCHLB16652 2) YOLISWA NANCY Busakwe 1 6212140721080	3) P.O BOX COGHLAN, ENGCOBO, 5050		
<ol> <li>4) not available New OL</li> <li>6)</li> </ol>	5) 1 x 21 (Seating) Gazette Number: QTN202001 (20 Feb 2020)		
<ul><li>7.1.) Proposed List of Routes</li><li>7.1.1.) Charter service</li></ul>			
7.1.1.1. Engcobo (Origin), Engcobo (Destination) - ecbrcchdcha their personal effects on pre-arranged trips from from E	ar019(31005D31005D00136379)The conveyence of persons and ingcobo to points within RSA and return back.		
1) AOECCHLB16656 2) N KUTANA 6306105788082 8	3) 260A SQUATTER CAMP, EZIBELENI, QUEENSTOWN, 5320 QUEENSTOWN UNCEDO TAXI		

17

ASSOCIATION

<ol><li>not available</li></ol>	New OL	5) 1 x 15 (Seating)	)
6)		Gazette Number:	QTN202001 (20 Feb 2020)

7.1.) Proposed List of Routes

7.1.1.) Minibus taxi-type service

- 7.1.1.1. Queenstown Taxi Rank (Origin), Umtata Main Rank (Destination) ecbrcchd1394(30012K30014B10219230)From Queenstown taxi rank along N6 join R61 via Cofimvaba, join Tsomo Road, via Ngqamakwe to Ndabakazi junction join N2 via Butterworth, Idutywa to Umtata taxi rank and back on the same route
- 7.1.1.2. Queenstown Taxi Rank (Origin), Upington Taxi Rank (Destination) ecbrcchd1393(30012K9001BT10219229)From Queenstown taxi rank along N6 join R56 via Sterkstroom, Molteno,Steynsburg, middleburg, Colesburg,turn to Hannover, De-Aar, Brixtown, Prieska,Grobelaar Shoop to Uppington taxi rank or along N6 join R61 via Tarkastad,Cradock Middleburg,Colesburg to Uppington taxi rank and return on the same route
- 7.1.1.3. Queenstown Taxi Rank (Origin), Durban Taxi Rank (Destination) ecbrcchd1392(30012K20018410219227)From Queenstown taxi rank along N6 join R396 via Lsdy Frere, Cala, join R56 via Elliot, Ugie, Maclear, Mt.Fletcher Matatiele, Cederville, Kokstad, join R56 via UMzimkhulu, Harding, Port Shepstone, Richmond and Durban, Brook street taxi rank drop and pickup and return on the same route
- 7.1.1.4. Queenstown Taxi Rank (Origin), Bloemfontein (Destination) ecbrcchd1395(30012K71001G10219231)From Queenstown taxi rank along N6 via Jamestown, Aliwal Noth Rouxville ,Smithfield ,Reddersburg to Bloemfontein Bastioin Square taxi rank drop and pickup and return on the same route
- 7.1.1.5. Queenstown Taxi Rank (Origin), Witbank (Destination) ecbrcchd1396(30012K8100MX10219233)From Queenstown taxi rank,along N6 via Jamestown,Aliwal North,Rouxvile,join Smithfield,Reddersburg,Bloemfontein,drop and pickup at Baston Square taxi or join N8 via Kimberly,join N1 via Ventersburg,Kroonstad,or join R26 via Zastron,Wepener,join R10 via Ventersburg,Kroonstad,or join R26 via Zastron,Wepener,join R30 via Virginia,Welkom,Odendaalsrus,Bothaville,Orkney,Stillfontein,Klerksdorp,Ventersdorp,Rustenburg,or via Potchefstroom,Sasolburg,Sebokeng,Vanderbylpark,Litchenburg,Swartruggen,or take R26 via Hobhouse,LadyBrand,Ficksburg,Bethlehem,Harrismith,Vrede,Standerton,Ermelo,take N17,via Batplas,Barberton,Bethal,Secunda drop and pickup at Secunda taxi rank,join R35 via Middleburg,Nelsprui,or join R26 via,Hobhouse,Tweespruit, join R705 via Senekal,Petrustein,Helbron,Vereeniging,Meyerton,Alberton,Germiston,Boksburg,Benoni, Brakpan,Springs,Kempton Park,Tembisa,Sandton,Randburg,Krugersdorp,Roodepoort,Randfontein,Johannesburg,drop and pickup, at Park Station,Soweto,Bekkersdaal,Carltonvile,Rustenburg,Marikana, Brits,Garankuwa,Mabopane,Temba,Warmbath,Modimolle, Polokwane,Musina,or join N4 via Komatipoort to Witbank Ulda Road taxi rank drop and pickup and return on the same route
- 7.1.1.6. Queenstown Taxi Rank (Origin), Cape Town Taxi Rank(Cape Town) (Destination) ecbrcchd1391(30012K4000WB10219226)From authorised Queenstown taxi rank join R61 via Tarkastad,Cradock,join N9 via Graaf-Reinet,Aberdeen,turn right and join R61 via Beaufort West,join N1 via Laingsburg,Worcester, Wellington,Paarl,Durbanville,Milnerton,Kraaifontein,Kuilsriver,Stellenbosch,or via Fort Beaufort,Grahamstown,on N2,via Port Elizaneth,Humansdorp,Plettenbergbay,Swellendam,join,R318 via Montagu,Robertson,Aston, Wilderness,Geoge,Mosselbay,riverdale,Heidelberg,Swellendam,join,R318 via Montagu,Robertson,Aston, Villiersdorp,Caledon,join N2 via Cansbaai, Hermanus, Grabouw,Somerset West,Strand,Ceres,Wellington,Bolalnd areas, Khayelitsha taxi rank drop and pickup,Nyanga taxi rank drop Phillip taxi rank drop,Langa taxi rank drop or join R367 via Molteno,Burgersdorp,Bethuli,join N1 via Richmond,Middleburg join N10 via Hannover,De Aar,Beaufort West to Cape Town Down Station drop and pickup and return on the same route or from ?Queenstown taxi rand alongN6 via Stutterhem join R346 to King Williamstown, along N2 via Port Elizabeth,Mosselbay and Mosselbay and Somerset West to Cape Town Down Station taxi rank drop and pickup and return on the same route
- 7.1.1.7. Queenstown Taxi Rank (Origin), Cala (Destination) ecbrcchd1390(30012K31002G10219225)From authorised Queenstown taxi rank along N6 join R396 via Lady Frere to Cala taxi rank Mtata road drop and pickup and return on the same route
- 7.1.1.8. Queenstown (Origin), George (Destination) ecbrcchd126(3100HT41006410046137)From authorized Queenstown Rank, along N6, along R61 via Cradock, join N9, along N9 via Graaff Reinet and Uniondale, join N12, along N12 to authorized George Rank and return.
- 7.1.1.9. Queenstown (Origin), George (Destination) ecbrcchd125(3100HT41006410046136)From authorized Queenstown Rank, along N6 to R61, along R61 to R67, along R67 via Whittlesea, join N2 via Grahamstown, Port Elizabeth and Knysna to authorized George Rank and return.
- 7.1.1.1 Queenstown (Origin), Mosselbay (Destination) ecbrcchd127(3100HT4100EE10046139)From authorized Queenstown Rank, along N6 to R61, along R61 to R67, along R67 via Whittlesea, join N2 via Grahamstown, Port Elizabeth and George to authorized Mosselbay Rank and return.
- 7.1.1.1 Queenstown (Origin), Mosselbay (Destination) ecbrcchd128(3100HT4100EE10046140)From authorized Queenstown

Rank, along N6, along R61 via Cradock, join N9, along N9 via Graaff Reinet and Uniondale, join N12, along N12 to George, along N2 to authorized Mosselbay Rank and return.

- 7.1.1.1 Queenstown (Origin), Cape Town CBD (City of Cape Town) (Destination) ecbrcchd129(3100HT4209SS10046141)From authorized Queenstown Rank, along N6, join R61, join R67 via Whittlesea, join N2 via Grahamstown and Somerset West to authorized Cape Town Rank and return.
- 7.1.1.1 Queenstown (Origin), Cape Town CBD (City of Cape Town) (Destination) ecbrcchd130(3100HT4209SS10046142)From authorized Queenstown Rank, along N6, join R61 via Cradock, join N9 via Graaff-Reinet and Uniondale, join N12 to Geoge, along N2 via Mossel Bay and Somerset West to authorized Cape Town Rank and return.
- 7.1.1.1 Queenstown (Origin), Sterkspruit (Destination) ecbrcchd132(3100HT3100K110046144)From authorized Queenstown Rank, along N6 via Jamestown to Aliwal North, along R58, along R392 via Herschel to authorized Sterkspruit Rank and return.
- 7.1.1.1 Queenstown (Origin), Cape Town CBD (City of Cape Town) (Destination) ecbrcchd131(3100HT4209SS10046143)From authorized Queenstown Rank, along N6, join R61 via Cradock, join N9 to Aberdeen, along R61 to Beaufort West, along N1 via Laingsburg and Paarl to authorized Cape Town Rank and return.
- 7.1.1.1 Queenstown (Origin), Johannesburg Other (Johannesburg South) (Destination) ecbrcchd134(3100HT12059J10046147)From authorized Queenstown Rank, along N6 via Aliwal North and Smithfield, join the N1 and bypass Bloemfontein, along N1 via Kroonstad and the Kroonval Toll Gate to authorized Johannesburg Rank and return.
- 7.1.1.1 Queenstown (Origin), Welkom (Destination) ecbrcchd133(3100HT7100MF10046145)From authorized Queenstown Rank, along N6 via Aliwal North to Bloemfontein, along R30 via Theunissen to authorized Welkom Rank and return.
- 7.1.1.1 Queenstown (Origin), Johannesburg Other (Johannesburg South) (Destination) ecbrcchd135(3100HT12059J10046148)From authorized Queenstown Rank, along N6 via Aliwal North to Bloemfontein, along R30 via Theunissen and Orkney to Klerksdorp, along N12 via Potchefstroom to authorized Johannesburg Rank and return.
- 7.1.1.1 Queenstown (Origin), Umtata (Destination) ecbrcchd136(3100HT3100LI10046149)From authorized Queenstown Rank, along N6, along R61, join Tsomo Raod via Nqamakwe to Ndabakazi junction, join N2, join Tsomo Raod via Nqamakwe to Ndabakazi junction, join N2 via Butterworth to authorized Umtata Rank and return.
- 7.1.1.2 Queenstown (Origin), Umtata (Destination) ecbrcchd137(3100HT3100L110046150)From authorized Queenstown Rank, along N6, along R61 via Cofimvaba and Engcobo to authorized Umtata Rank and return.
- 7.1.1.2 Queenstown (Origin), Durban CBD (Durban Metro) (Destination) ecbrcchd138(3100HT2206LS10046151)From authorized Queenstown Rank, along N6, along R61 via Cofimvaba to Umtata, along N2 via Qumbu and Mount Frere, bypassing Kokstad, along R56 via Umzimkulu and Pietermaritzburg, along N3 to authorized Durban Rank and return.
- 7.1.1.2 Queenstown (Origin), Queenstown (Destination) ecbrcchd108(3100HT3100HT00046119)From authorized Queenstown Rank, along Victoria Road to Mlungisi and return.
- 7.1.1.2 Queenstown (Origin), Ilinge (Queenstown) (Destination) ecbrcchd109(3100HT320AGM00046120)From authorized Queenstown rank, along N6 to Lessyton, Ezibeleni and Ilinge and return.
- 7.1.1.2 Queenstown (Origin), Thornhill (Tsolwana Rural) (Destination) ecbrcchd110(3100HT3200IJ10046121)From authorized Queenstown Rank, along R61 to Thornhill Rank and return.
- 7.1.1.2 Queenstown (Origin), Whittlesea/Sada (Destination) ecbrcchd111(3100HT3100MO00046122)From authorized Queenstown Rank, along N6, join R67 to authorized Whittlesea Rank and return.
- 7.1.1.2 Queenstown (Origin), Cofimvaba (Destination) ecbrcchd112(3100HT31003910046123)From authorized Queenstown Rank, along N6, join R61 to Cofimvaba Rank and return.
- 7.1.1.2 Queenstown (Origin), Tarkastad (Destination) ecbrcchd114(3100HT3100KJ10046125)From authorized Queenstown Rank, along R61 to Tarkastad and return.
- 7.1.1.2 Queenstown (Origin), Butterworth (Destination) ecbrcchd113(3100HT31002F10046124)From authorized Queenstown Rank, along N6, along R61, join Tsomo Raod via Nqamakwe to Ndabakazi junction, join N2 to authorized Butterworth Rank and return.
- 7.1.1.2 Queenstown (Origin), Cradock (Destination) ecbrcchd115(3100HT31003H10046126)From authorized Queenstown Rank, along R61 via Tarkastad to Cradock and return.
- 7.1.1.3 Queenstown (Origin), King Williams Town (Destination) ecbrcchd116(3100HT31009P10046127)From authorized

Queenstown Rank, along N6 to Stutterheim, join R346 to authorized King Williams Town Rank and return.

- 7.1.1.3 Queenstown (Origin), East London (Destination) ecbrcchd118(3100HT31004U10046129)From authorized Queenstown Rank, along N6 via Stutterheim, join Northeast Expressway, along Fitzpatrick Road to authorized East London Rank and return.
- 7.1.1.3 Queenstown (Origin), Mdantsane (East London) (Destination) ecbrcchd117(3100HT3204IW10046128)From authorized Queenstown Rank, along N6 to Stutterheim, join R346 to King Williams Town, along N2 to authorized Mdantsane Rank and return.
- 7.1.1.3 Queenstown (Origin), Lady Frere (Destination) ecbrcchd119(3100HT3100BC10046130)From authorized Queenstown Rank, along N6, join R396 to authorized Lady Frere Rank and return.
- 7.1.1.3 Queenstown (Origin), Dordrecht (Destination) ecbrcchd120(3100HT31004H10046131)From authorized Queenstown Rank, along R392 to authorized Dordrecht Rank and return.
- 7.1.1.3 Queenstown (Origin), Sterkstroom (Destination) ecbrcchd121(3100HT3100K210046132)From authorized Queenstown Rank, along N6, join R56 to authorized Sterkstroom Rank and return.
- 7.1.1.3 Queenstown (Origin), Steynsburg (Destination) ecbrcchd122(3100HT3100K310046133)From authorized Queenstown Rank, along N6, join R56 via Molteno to authorized Steynsburg Rank and return.
- 7.1.1.3 Queenstown (Origin), Port Elizabeth (Destination) ecbrcchd124(3100HT3100NP10046135)From authorized Queenstown Rank, along N6 to R61, along R61 to R67, along R67 via Whittlesea, join N2 via Grahamstown to authorized Port Elizabeth Rank and return.
- 7.1.1.3 Queenstown (Origin), Burgersdorp (Destination) ecbrcchd123(3100HT31002C10046134)From authorized Queenstown Rank, along N6, join R56 to Molteno, along R397 to authorized Burgersdorp Rank and return.

1) AOECCHLB16689 2) ODWA ROJI 8702206036082 0	3) 778 MSENGANE STREET, BONGWENI, QUEENSTOWN, 5320 QUEENSTOWN UNCEDO TAXI	
4) not available New OL	ASSOCIATION 5) 1 x 15 (Seating)	
6)	Gazette Number: QTN202001 (20 Feb 2020)	

- 7.1.) Proposed List of Routes
- 7.1.1.) Minibus taxi-type service
- 7.1.1.1. Queenstown (Origin), Port Elizabeth (Destination) ecbrcchd124(3100HT3100NP10046135)From authorized Queenstown Rank, along N6 to R61, along R61 to R67, along R67 via Whittlesea, join N2 via Grahamstown to authorized Port Elizabeth Rank and return.
- 7.1.1.2. Queenstown (Origin), Steynsburg (Destination) ecbrcchd122(3100HT3100K310046133)From authorized Queenstown Rank, along N6, join R56 via Molteno to authorized Steynsburg Rank and return.
- 7.1.1.3. Queenstown (Origin), Sterkstroom (Destination) ecbrcchd121(3100HT3100K210046132)From authorized Queenstown Rank, along N6, join R56 to authorized Sterkstroom Rank and return.
- 7.1.1.4. Queenstown (Origin), Burgersdorp (Destination) ecbrcchd123(3100HT31002C10046134)From authorized Queenstown Rank, along N6, join R56 to Molteno, along R397 to authorized Burgersdorp Rank and return.
- 7.1.1.5. Queenstown (Origin), Dordrecht (Destination) ecbrcchd120(3100HT31004H10046131)From authorized Queenstown Rank, along R392 to authorized Dordrecht Rank and return.
- 7.1.1.6. Queenstown (Origin), Lady Frere (Destination) ecbrcchd119(3100HT3100BC10046130)From authorized Queenstown Rank, along N6, join R396 to authorized Lady Frere Rank and return.
- 7.1.1.7. Queenstown (Origin), East London (Destination) ecbrcchd118(3100HT31004U10046129)From authorized Queenstown Rank, along N6 via Stutterheim, join Northeast Expressway, along Fitzpatrick Road to authorized East London Rank and return.
- 7.1.1.8. Queenstown (Origin), Mdantsane (East London) (Destination) ecbrcchd117(3100HT3204IW10046128)From authorized Queenstown Rank, along N6 to Stutterheim, join R346 to King Williams Town, along N2 to authorized Mdantsane Rank and return.
- 7.1.1.9. Queenstown (Origin), King Williams Town (Destination) ecbrcchd116(3100HT31009P10046127)From authorized Queenstown Rank, along N6 to Stutterheim, join R346 to authorized King Williams Town Rank and return.

- 7.1.1.1 Queenstown (Origin), Cradock (Destination) ecbrcchd115(3100HT31003H10046126)From authorized Queenstown Rank, along R61 via Tarkastad to Cradock and return.
- 7.1.1.1 Queenstown (Origin), Tarkastad (Destination) ecbrcchd114(3100HT3100KJ10046125)From authorized Queenstown Rank, along R61 to Tarkastad and return.
- 7.1.1.1 Queenstown (Origin), Cofimvaba (Destination) ecbrcchd112(3100HT31003910046123)From authorized Queenstown Rank, along N6, join R61 to Cofimvaba Rank and return.
- 7.1.1.1 Queenstown (Origin), Butterworth (Destination) ecbrcchd113(3100HT31002F10046124)From authorized Queenstown Rank, along N6, along R61, join Tsomo Raod via Nqamakwe to Ndabakazi junction, join N2 to authorized Butterworth Rank and return.
- 7.1.1.1 Queenstown (Origin), Whittlesea/Sada (Destination) ecbrcchd111(3100HT3100MO00046122)From authorized Queenstown Rank, along N6, join R67 to authorized Whittlesea Rank and return.
- 7.1.1.1 Queenstown (Origin), Thornhill (Tsolwana Rural) (Destination) ecbrcchd110(3100HT3200IJ10046121)From authorized Queenstown Rank, along R61 to Thornhill Rank and return.
- 7.1.1.1 Queenstown (Origin), Ilinge (Queenstown) (Destination) ecbrcchd109(3100HT320AGM00046120)From authorized Queenstown rank, along N6 to Lessyton, Ezibeleni and Ilinge and return.
- 7.1.1.1 Queenstown (Origin), Queenstown (Destination) ecbrcchd108(3100HT3100HT00046119)From authorized Queenstown Rank, along Victoria Road to Mlungisi and return.
- 7.1.1.1 Queenstown (Origin), Durban CBD (Durban Metro) (Destination) ecbrcchd138(3100HT2206LS10046151)From authorized Queenstown Rank, along N6, along R61 via Cofimvaba to Umtata, along N2 via Qumbu and Mount Frere, bypassing Kokstad, along R56 via Umzimkulu and Pietermaritzburg, along N3 to authorized Durban Rank and return.
- 7.1.1.1 Queenstown (Origin), Umtata (Destination) ecbrcchd136(3100HT3100LI10046149)From authorized Queenstown Rank, along N6, along R61, join Tsomo Raod via Nqamakwe to Ndabakazi junction, join N2, join Tsomo Raod via Nqamakwe to Ndabakazi junction, join N2 via Butterworth to authorized Umtata Rank and return.
- 7.1.1.2 Queenstown (Origin), Johannesburg Other (Johannesburg South) (Destination) ecbrcchd135(3100HT12059J10046148)From authorized Queenstown Rank, along N6 via Aliwal North to Bloemfontein, along R30 via Theunissen and Orkney to Klerksdorp, along N12 via Potchefstroom to authorized Johannesburg Rank and return.
- 7.1.1.2 Queenstown (Origin), Welkom (Destination) ecbrcchd133(3100HT7100MF10046145)From authorized Queenstown Rank, along N6 via Aliwal North to Bloemfontein, along R30 via Theunissen to authorized Welkom Rank and return.
- 7.1.1.2 Queenstown (Origin), Johannesburg Other (Johannesburg South) (Destination) ecbrcchd134(3100HT12059J10046147)From authorized Queenstown Rank, along N6 via Aliwal North and Smithfield, join the N1 and bypass Bloemfontein, along N1 via Kroonstad and the Kroonval Toll Gate to authorized Johannesburg Rank and return.
- 7.1.1.2 Queenstown (Origin), Sterkspruit (Destination) ecbrcchd132(3100HT3100K110046144)From authorized Queenstown Rank, along N6 via Jamestown to Aliwal North, along R58, along R392 via Herschel to authorized Sterkspruit Rank and return.
- 7.1.1.2 Queenstown (Origin), Cape Town CBD (City of Cape Town) (Destination) ecbrcchd129(3100HT4209SS10046141)From authorized Queenstown Rank, along N6, join R61, join R67 via Whittlesea, join N2 via Grahamstown and Somerset West to authorized Cape Town Rank and return.
- 7.1.1.2 Queenstown (Origin), Cape Town CBD (City of Cape Town) (Destination) ecbrcchd131(3100HT4209SS10046143)From authorized Queenstown Rank, along N6, join R61 via Cradock, join N9 to Aberdeen, along R61 to Beaufort West, along N1 via Laingsburg and Paarl to authorized Cape Town Rank and return.
- 7.1.1.2 Queenstown (Origin), Cape Town CBD (City of Cape Town) (Destination) ecbrcchd130(3100HT4209SS10046142)From authorized Queenstown Rank, along N6, join R61 via Cradock, join N9 via Graaff-Reinet and Uniondale, join N12 to Geoge, along N2 via Mossel Bay and Somerset West to authorized Cape Town Rank and return.
- 7.1.1.2 Queenstown (Origin), Mosselbay (Destination) ecbrcchd128(3100HT4100EE10046140)From authorized Queenstown Rank, along N6, along R61 via Cradock, join N9, along N9 via Graaff Reinet and Uniondale, join N12, along N12 to George, along N2 to authorized Mosselbay Rank and return.
- 7.1.1.2 Queenstown (Origin), Mosselbay (Destination) ecbrcchd127(3100HT4100EE10046139)From authorized Queenstown Rank, along N6 to R61, along R61 to R67, along R67 via Whittlesea, join N2 via Grahamstown, Port Elizabeth and George to authorized Mosselbay Rank and return.

- 7.1.1.2 Queenstown (Origin), George (Destination) ecbrcchd125(3100HT41006410046136)From authorized Queenstown Rank, along N6 to R61, along R61 to R67, along R67 via Whittlesea, join N2 via Grahamstown, Port Elizabeth and Knysna to authorized George Rank and return.
- 7.1.1.3 Queenstown (Origin), George (Destination) ecbrcchd126(3100HT41006410046137)From authorized Queenstown Rank, along N6, along R61 via Cradock, join N9, along N9 via Graaff Reinet and Uniondale, join N12, along N12 to authorized George Rank and return.
- 7.1.1.3 Queenstown (Origin), Umtata (Destination) ecbrcchd137(3100HT3100L110046150)From authorized Queenstown Rank, along N6, along R61 via Cofimvaba and Engcobo to authorized Umtata Rank and return.
- 7.1.1.3 Queenstown Taxi Rank (Origin), Cala (Destination) ecbrcchd1390(30012K31002G10219225)From authorised Queenstown taxi rank along N6 join R396 via Lady Frere to Cala taxi rank Mtata road drop and pickup and return on the same route
- 7.1.1.3 Queenstown Taxi Rank (Origin), Cape Town Taxi Rank(Cape Town) (Destination) ecbrcchd1391(30012K4000WB10219226)From authorised Queenstown taxi rank join R61 via Tarkastad,Cradock,join N9 via Graaf-Reinet,Aberdeen,turn right and join R61 via Beaufort West,join N1 via Laingsburg,Worcester, Wellington,Paarl,Durbanville,Milnerton,Kraaifontein,Kuilsriver,Stellenbosch,or via Fort Beaufort,Grahamstown,on N2,via Port Elizaneth,Humansdorp,Plettenbergbay,Swellendam,join Wilderness,Geoge,Mosselbay,riverdale,Heidelberg,Swellendam,join,R318 via Montagu,Robertson,Aston, Villiersdorp,Caledon,join N2 via Cansbaai, Hermanus, Grabouw,Somerset West,Strand,Ceres,Wellington,Bolalnd areas, Khayelitsha taxi rank drop and pickup,Nyanga taxi rank drop Phillip taxi rank drop,Langa taxi rank drop or join R367 via Molteno,Burgersdorp,Bethuli,join N1 via Richmond,Middleburg join N10 via Hannover,De Aar,Beaufort West to Cape Town Down Station drop and pickup and return on the same route or from ?Queenstown taxi rand alongN6 via Stutterhem join R346 to King Williamstown, along N2 via Port Elizabeth,Mosselbay and Mosselbay and Somerset West to Cape Town Down Station taxi rank drop and pickup and return on the same route
- 7.1.1.3 Queenstown Taxi Rank (Origin), Witbank (Destination) ecbrcchd1396(30012K8100MX10219233)From Queenstown taxi rank,along N6 via Jamestown,Aliwal North,Rouxvile,join Smithfield,Reddersburg,Bloemfontein,drop and pickup at Baston Square taxi or join N8 via Kimberly,join N1 via Ventersburg,Kroonstad,or join R26 via Zastron,Wepener,join N1 via Ventersburg,Kroonstad,or join R26 via Zastron,Wepener,join R30 via Virginia,Welkom,Odendaalsrus,Bothaville,Orkney,Stilfontein,Klerksdorp,Ventersdorp,Rustenburg,or via Potchefstroom,Sasolburg,Sebokeng,Vanderbylpark,Litchenburg,Swartruggen,or take R26 via Hobhouse,LadyBrand,Ficksburg,Bethlehem,Harrismith,Vrede,Standerton,Ermelo,take N17,via Batplas,Barberton,Bethal,Secunda drop and pickup at Secunda taxi rank,join R35 via Middleburg,Nelsprui,or join R26 via,Hobhouse,Tweespruit, join R705 via Senekal,Petrustein,Helbron,Vereenging,Meyerton,Alberton,Germiston,Boksburg,Benoni, Brakpan,Springs,Kempton Park,Tembisa,Sandton,Randburg,Krugersdorp,Roodepoort,Randfontein,Johannesburg,drop and pickup, at Park Station,Soweto,Bekkersdaal,Carltonvile,Rustenburg,Marikana, Brits,Garankuwa,Mabopane,Temba,Warmbath,Modimolle, Polokwane,Musina,or join N4 via Komatipoort to Witbank Ulda Road taxi rank drop and pickup and return on the same route
- 7.1.1.3 Queenstown Taxi Rank (Origin), Bloemfontein (Destination) ecbrcchd1395(30012K71001G10219231)From Queenstown taxi rank along N6 via Jamestown, Aliwal Noth Rouxville ,Smithfield ,Reddersburg to Bloemfontein Bastioin Square taxi rank drop and pickup and return on the same route
- 7.1.1.3 Queenstown Taxi Rank (Origin), Durban Taxi Rank (Destination) ecbrcchd1392(30012K20018410219227)From Queenstown taxi rank along N6 join R396 via Lsdy Frere,Cala, join R56 via Elliot,Ugie, Maclear, Mt.Fletcher Matatiele, Cederville,Kokstad,join R56 via UMzimkhulu,Harding,Port Shepstone,Richmond and Durban,Brook street taxi rank drop and pickup and return on the same route
- 7.1.1.3 Queenstown Taxi Rank (Origin), Upington Taxi Rank (Destination) ecbrcchd1393(30012K9001BT10219229)From Queenstown taxi rank along N6 join R56 via Sterkstroom, Molteno,Steynsburg, middleburg, Colesburg,turn to Hannover, De-Aar, Brixtown, Prieska,Grobelaar Shoop to Uppington taxi rank or along N6 join R61 via Tarkastad,Cradock Middleburg,Colesburg to Uppington taxi rank and return on the same route
- 7.1.1.3 Queenstown Taxi Rank (Origin), Umtata Main Rank (Destination) ecbrcchd1394(30012K30014B10219230)From Queenstown taxi rank along N6 join R61 via Cofimvaba, join Tsomo Road, via Ngqamakwe to Ndabakazi junction join N2 via Butterworth, Idutywa to Umtata taxi rank and back on the same route

7.1.) Proposed List of Routes

## 7.1.1.) Minibus taxi-type service

- 7.1.1.1. Engcobo (Origin), JOHANNESBURG PARK CITY MAIN TAXI RANK (Destination) ecbrcchd2442(31005D1001S010200559)From Engcobo via Elliot, Barkly East, Lady Grey, Sterkspruit, Zastron, Wepener, Hobhouse, Tweespruit, Verkeerdevlei, join N1 via Lady Brand, Clocolan, Wellington, Senekal, Heilbron, Sasolburg, Vereeniging, Natalspruit, Germiston, Voslorus, Daveyton, Witbank or via Indwe, Dordrecht, Jamestown, Aliwal North, Rouxville, Smithfield, Redersburg, Bloemfontein, join N1 via Wynburg, Ventersburg, Kroonstad, Pretoria, Polokwane, or via Brandfort, Theunissen, Welkom, Virginia, Orkney, Klerksdorp, Ventersdorp, Rustenburg, Northern, Thabazimbi, Liphalele, or via Parys, Fochville Carletonville to Johannesburg and return either way
- 7.1.1.2. Engcobo (Origin), Durban Taxi Rank (Destination) ecbrcchd2440(31005D20018410200557)From Engcobo Taxi Rang towards Mqanduli via Idutywa, Port St Johns, Lusikisiki, Flagstaff, Bizana, Port Edward or via Bulwa, Underberg, Bethlehem, Villiers, Standerton or towards Umtata via Tsolo Qumbu, Mount Frere, Mount Ayliff, Kokstad, Umzimkulu, Ixopo, Pietermaritzburg or via Portshepston to Durban and return either way.
- 7.1.1.3. Engcobo (Origin), Cape Town Taxi Rank(Cape Town) (Destination) ecbrcchd2441(31005D4000WB10200558)From Engcobo Taxi Rank via Tsomo, Cofimvaba, Queenstown, take R61 via Tarkastad, Cradock join Graaff-Reinet, Aberdeen, Bloemfontein, Leeu-Gamka, Laingsburg, Toiseriver, Worcester, Paarl take N6 via Cathcart, Stutterheim, King William's Town, East London, Port Alfred, Alexandria, or join R67 via Whittlesea, Fort Beaufort, Grahamstown, join N2 via Port Elizabeth, Humansdorp, Plettenberg bay, Knysna, Wilderness, George, Mosselbay, Riversdale, Heideberg, Swellendam via Montagu or join R72 via Durbanville, Bellville, Milnerton, Kraaifontein, Kuilsriver, Stellenbosch join N2 via Caledon, Campsbay, Grabouw, Somerset west, Strand or join R397 via Molteno, Burgersdorp, Bethuli, Steynsberg, Middleburg or join N9 via Willowmore, Uniondale join N12 via Oudtshoorn, join R62 via Ladysmith, via Ceres, Wellington, Boland area, Khayelitsha, Nyanga, Phillipi, Langa to Cape Town and return either way.
- 7.1.1.4. Engcobo (Origin), Pietermaritzburg (PMB/Msunduzi) (Destination) ecbrcchd243(31005D22068T10047015)From Ngcobo taxi rank join R61 to Umthatha join N2 to Umzimkhulu join R56 to Matatiele, Mt'Fletcher, Ixhopo, Richmond, Pietermaritzburg and return
- 7.1.1.5. Engcobo (Origin), Welkom (Via Point 1), Rustenburg (Via Point 2), Klerksdorp (Destination) ecbrcchd244(31005D61009S10047016)From Ngcobo taxi rank join R30 to Welkom, Rusternburg, Klerksdorp and return on the same route
- 7.1.1.6. Engcobo (Origin), Paarl (Destination) ecbrcchd239(31005D4100GH10047011)From Ngcobo taxi rank join R61 to Tsomo, Cofimvaba, Queenstown, Tarkatad, Cradock, Graafreinet, Arbedeen, Beaufort West, Lynsburg, Toiseriver, Wocester, Paarl and return
- 7.1.1.7. Engcobo (Origin), Cape Town CBD (City of Cape Town) (Destination) ecbrcchd240(31005D4209SS10047012)From Ngcobo taxi rank join R61 to Umthatha via Mqanduli, join N2 to Idutywa, Butterworth, East London, King Williams'town, Grahamstown, Port Elizabeth, Cape Town and return.
- 7.1.1.8. Engcobo (Origin), Bizana (Destination) ecbrcchd241(31005D31001F10047013)From Ngcobo taxi rank join R61 to Umthatha Lebode, Ngqeleni, Port St Johns, Flagstaff, Bizana and return
- 7.1.1.9. Engcobo (Origin), Pretoria (Destination) ecbrcchd242(31005D1100HM10047014)From Ngcobo taxi rank join N1 to Bloemfontein, Germiston, Johannesburg, Pretoria and return.
- 7.1.1.1 Engcobo (Origin), Kokstad (Destination) ecbrcchd238(31005D21009Z10047010)Passengers and their personal effects from Ngcobo join R61 to Umthatha join N2 to Tsolo, Qumbu, Mt'Frere, Mt' Ayliff, Kokstad, Mgababa and return

1) AOECCHLB16690 2)	Kanye Pietform Ncapayi 56122651970843)	P O BOX 4, ENGCOBO, ENGCOBO, 5050 United
6		Engcobo Taxi Association
· · · · · ·		

4) not available New OL	5) 1 x 15 (Seating)
6)	Gazette Number: QTN202001 (20 Feb 2020)
7.1.) Proposed List of Routes	

7.1.1.) Minibus taxi-type service

- 7.1.1.1. Engcobo (Origin), Kokstad (Destination) ecbrcchd238(31005D21009Z10047010)Passengers and their personal effects from Ngcobo join R61 to Umthatha join N2 to Tsolo, Qumbu, Mt'Frere, Mt' Ayliff, Kokstad, Mgababa and return
- 7.1.1.2. Engcobo (Origin), Paarl (Destination) ecbrcchd239(31005D4100GH10047011)From Ngcobo taxi rank join R61 to Tsomo, Cofimvaba, Queenstown, Tarkatad, Cradock, Graafreinet, Arbedeen, Beaufort West, Lynsburg, Toiseriver, Wocester, Paarl and return
- 7.1.1.3. Engcobo (Origin), Pretoria (Destination) ecbrcchd242(31005D1100HM10047014)From Ngcobo taxi rank join N1 to Bloemfontein, Germiston, Johannesburg, Pretoria and return.

- 7.1.1.4. Engcobo (Origin), Pietermaritzburg (PMB/Msunduzi) (Destination) ecbrcchd243(31005D22068T10047015)From Ngcobo taxi rank join R61 to Umthatha join N2 to Umzimkhulu join R56 to Matatiele, Mt'Fletcher, Ixhopo, Richmond, Pietermaritzburg and return
- 7.1.1.5. Engcobo (Origin), Cape Town CBD (City of Cape Town) (Destination) ecbrcchd240(31005D4209SS10047012)From Ngcobo taxi rank join R61 to Umthatha via Mqanduli, join N2 to Idutywa, Butterworth, East London, King Williams'town, Grahamstown, Port Elizabeth, Cape Town and return.
- 7.1.1.6. Engcobo (Origin), Bizana (Destination) ecbrcchd241(31005D31001F10047013)From Ngcobo taxi rank join R61 to Umthatha Lebode, Ngqeleni, Port St Johns, Flagstaff, Bizana and return
- 7.1.1.7. Engcobo (Origin), Welkom (Via Point 1), Rustenburg (Via Point 2), Klerksdorp (Destination) ecbrcchd244(31005D61009S10047016)From Ngcobo taxi rank join R30 to Welkom, Rusternburg, Klerksdorp and return on the same route
- 7.1.1.8. Engcobo (Origin), Cape Town Taxi Rank(Cape Town) (Destination) ecbrcchd2441(31005D4000WB10200558)From Engcobo Taxi Rank via Tsomo, Cofimvaba, Queenstown, take R61 via Tarkastad, Cradock join Graaff-Reinet, Aberdeen, Bloemfontein, Leeu-Gamka, Laingsburg, Toiseriver, Worcester, Paarl take N6 via Cathcart, Stutterheim, King William's Town, East London, Port Alfred, Alexandria, or join R67 via Whittlesea, Fort Beaufort, Grahamstown, join N2 via Port Elizabeth, Humansdorp, Plettenberg bay, Knysna, Wilderness, George, Mosselbay, Riversdale, Heideberg, Swellendam via Montagu or join R72 via Durbanville, Bellville, Milnerton, Kraaifontein, Kuilsriver, Stellenbosch join N2 via Caledon, Campsbay, Grabouw, Somerset west, Strand or join R397 via Molteno, Burgersdorp, Bethuli, Steynsberg, Middleburg or join N9 via Willowmore, Uniondale join N12 via Oudtshoorn, join R62 via Ladysmith, via Ceres, Wellington, Boland area, Khayelitsha, Nyanga, Phillipi, Langa to Cape Town and return either way.
- 7.1.1.9. Engcobo (Origin), JOHANNESBURG PARK CITY MAIN TAXI RANK (Destination) ecbrcchd2442(31005D1001S010200559)From Engcobo via Elliot, Barkly East, Lady Grey, Sterkspruit, Zastron, Wepener, Hobhouse, Tweespruit, Verkeerdevlei, join N1 via Lady Brand, Clocolan, Wellington, Senekal, Heilbron, Sasolburg, Vereeniging, Natalspruit, Germiston, Voslorus, Daveyton, Witbank or via Indwe, Dordrecht, Jamestown, Aliwal North, Rouxville, Smithfield, Redersburg, Bloemfontein, join N1 via Wynburg, Ventersburg, Kroonstad, Pretoria, Polokwane, or via Brandfort, Theunissen, Welkom, Virginia, Orkney, Klerksdorp, Ventersdorp, Rustenburg, Northern, Thabazimbi, Liphalele, or via Parys, Fochville Carletonville to Johannesburg and return either way
- 7.1.1.1 Engcobo (Origin), Durban Taxi Rank (Destination) ecbrcchd2440(31005D20018410200557)From Engcobo Taxi Rang towards Mqanduli via Idutywa, Port St Johns, Lusikisiki, Flagstaff, Bizana, Port Edward or via Bulwa, Underberg, Bethlehem, Villiers, Standerton or towards Umtata via Tsolo Qumbu, Mount Frere, Mount Ayliff, Kokstad, Umzimkulu, Ixopo, Pietermaritzburg or via Portshepston to Durban and return either way.

1) AOECCHLB166992) Sihle Mbam 9309125457081	<li>3) 7 OAK CRESCENT, WESHOF, QUEENSTOWN, 5320</li>	
3	Vaalbank Taxi Association	
<ul><li>4) not available New OL</li><li>6)</li></ul>	5) 1 x 15 (Seating) Gazette Number: QTN202001 (20 Feb 2020)	

7.1.) Proposed List of Routes

7.1.1.) Minibus taxi-type service

- 7.1.1.1. Lady Frere AA (Lady Frere) (Origin), Lady Frere Taxi Rank (Destination) ecbrcchd2122(3201IO30014K00200439)From Jojweni, Zigquthu, Zwartwater, Qoqodala, Tsembeyi, Buffeldorrens, Mgqukhwebe, Bankies, Mhlanga, Macubeni, Guba, Maqubela, Greyspan, Cumakala, Ngqanda, Zingcaceni, Manyosi, Bhoqo, Ngonyama, Dubeni, Matyhantya, Makhapusi, Percy, Trust, Hala No. 1, Hala No. 2, or join second road towards Indwe, or unmarked gravel road via Maqashu, Ezingqolweni, Lower Ndonga, Soplan, Lubisi, Askenton, or via Ngcuka, Ngqoko, Bengu, Lanti, Mbinzana, Luqololo, Rwantsana, Tshatshu, Nkolonga, Sikhwanqeni, Nqiningana, Bolotwa, Mpotulo, Xonxa, Kundulu, Gqebenya, Cacadu, Mount Authur to Vaalbank Taxi Rank and return either way.
- 7.1.1.2. Queenstown (Origin), George (Destination) ecbrcchd126(3100HT41006410046137)From authorized Queenstown Rank, along N6, along R61 via Cradock, join N9, along N9 via Graaff Reinet and Uniondale, join N12, along N12 to authorized George Rank and return.
- 7.1.1.3. Queenstown (Origin), Mosselbay (Destination) ecbrcchd127(3100HT4100EE10046139)From authorized Queenstown Rank, along N6 to R61, along R61 to R67, along R67 via Whittlesea, join N2 via Grahamstown, Port Elizabeth and George to authorized Mosselbay Rank and return.
- 7.1.1.4. Queenstown (Origin), Mosselbay (Destination) ecbrcchd128(3100HT4100EE10046140)From authorized Queenstown Rank, along N6, along R61 via Cradock, join N9, along N9 via Graaff Reinet and Uniondale, join N12, along N12 to George, along N2 to authorized Mosselbay Rank and return.
- 7.1.1.5. Queenstown (Origin), Cape Town CBD (City of Cape Town) (Destination) ecbrcchd130(3100HT4209SS10046142)From authorized Queenstown Rank, along N6, join R61 via Cradock, join N9 via Graaff-Reinet and Uniondale, join N12 to

Geoge, along N2 via Mossel Bay and Somerset West to authorized Cape Town Rank and return.

- 7.1.1.6. Queenstown (Origin), Cape Town CBD (City of Cape Town) (Destination) ecbrcchd129(3100HT4209SS10046141)From authorized Queenstown Rank, along N6, join R61, join R67 via Whittlesea, join N2 via Grahamstown and Somerset West to authorized Cape Town Rank and return.
- 7.1.1.7. Queenstown (Origin), Cape Town CBD (City of Cape Town) (Destination) ecbrcchd131(3100HT4209SS10046143)From authorized Queenstown Rank, along N6, join R61 via Cradock, join N9 to Aberdeen, along R61 to Beaufort West, along N1 via Laingsburg and Paarl to authorized Cape Town Rank and return.
- 7.1.1.8. Queenstown (Origin), Sterkspruit (Destination) ecbrcchd132(3100HT3100K110046144)From authorized Queenstown Rank, along N6 via Jamestown to Aliwal North, along R58, along R392 via Herschel to authorized Sterkspruit Rank and return.
- 7.1.1.9. Queenstown (Origin), Johannesburg Other (Johannesburg South) (Destination) ecbrcchd134(3100HT12059J10046147)From authorized Queenstown Rank, along N6 via Aliwal North and Smithfield, join the N1 and bypass Bloemfontein, along N1 via Kroonstad and the Kroonval Toll Gate to authorized Johannesburg Rank and return.
- 7.1.1.1 Queenstown (Origin), Welkom (Destination) ecbrcchd133(3100HT7100MF10046145)From authorized Queenstown Rank, along N6 via Aliwal North to Bloemfontein, along R30 via Theunissen to authorized Welkom Rank and return.
- 7.1.1.1 Queenstown (Origin), Johannesburg Other (Johannesburg South) (Destination) ecbrcchd135(3100HT12059J10046148)From authorized Queenstown Rank, along N6 via Aliwal North to Bloemfontein, along R30 via Theunissen and Orkney to Klerksdorp, along N12 via Potchefstroom to authorized Johannesburg Rank and return.
- 7.1.1.1 Queenstown (Origin), Umtata (Destination) ecbrcchd136(3100HT3100LI10046149)From authorized Queenstown Rank, along N6, along R61, join Tsomo Raod via Nqamakwe to Ndabakazi junction, join N2, join Tsomo Raod via Nqamakwe to Ndabakazi junction, join N2 via Butterworth to authorized Umtata Rank and return.
- 7.1.1.1 Queenstown (Origin), Umtata (Destination) ecbrcchd137(3100HT3100LI10046150)From authorized Queenstown Rank, along N6, along R61 via Cofimvaba and Engcobo to authorized Umtata Rank and return.
- 7.1.1.1 Queenstown (Origin), Durban CBD (Durban Metro) (Destination) ecbrcchd138(3100HT2206LS10046151)From authorized Queenstown Rank, along N6, along R61 via Cofimvaba to Umtata, along N2 via Qumbu and Mount Frere, bypassing Kokstad, along R56 via Umzimkulu and Pietermaritzburg, along N3 to authorized Durban Rank and return.
- 7.1.1.1 Queenstown (Origin), Ezibeleni AA (Queenstown) (Destination) ecbrcchd211(3100HT32041500046233)From authorized Queenstown rank, along N6 to Lessyton and Ezibeleni and return.
- 7.1.1.1 Queenstown (Origin), Molteno (Destination) ecbrcchd213(3100HT3100E510046235)From authorized Queenstown Rank, along N6, join R56 to Molteno and return.
- 7.1.1.1 Queenstown (Origin), Johannesburg Other (Johannesburg South) (Destination) ecbrcchd214(3100HT12059J10046236)From authorized Queenstown Rank, along N6 via Aliwal North to Rouxville, along R26 via Wepener, Bethlehem, Frankfort, Vanderbijlpark and Vereeniging to authorized Johannesburg Rank and return.
- 7.1.1.1 Queenstown (Origin), Cofimvaba (Destination) ecbrcchd112(3100HT31003910046123)From authorized Queenstown Rank, along N6, join R61 to Cofimvaba Rank and return.
- 7.1.1.1 Queenstown (Origin), Butterworth (Destination) ecbrcchd113(3100HT31002F10046124)From authorized Queenstown Rank, along N6, along R61, join Tsomo Raod via Nqamakwe to Ndabakazi junction, join N2 to authorized Butterworth Rank and return.
- 7.1.1.2 Queenstown (Origin), Tarkastad (Destination) ecbrcchd114(3100HT3100KJ10046125)From authorized Queenstown Rank, along R61 to Tarkastad and return.
- 7.1.1.2 Queenstown (Origin), King Williams Town (Destination) ecbrcchd116(3100HT31009P10046127)From authorized Queenstown Rank, along N6 to Stutterheim, join R346 to authorized King Williams Town Rank and return.
- 7.1.1.2 Queenstown (Origin), East London (Destination) ecbrcchd118(3100HT31004U10046129)From authorized Queenstown Rank, along N6 via Stutterheim, join Northeast Expressway, along Fitzpatrick Road to authorized East London Rank and return.
- 7.1.1.2 Queenstown (Origin), Lady Frere (Destination) ecbrcchd119(3100HT3100BC10046130)From authorized Queenstown Rank, along N6, join R396 to authorized Lady Frere Rank and return.
- 7.1.1.2 Queenstown (Origin), Sterkstroom (Destination) ecbrcchd121(3100HT3100K210046132) From authorized Queenstown

Rank, along N6, join R56 to authorized Sterkstroom Rank and return.

- 7.1.1.2 Queenstown (Origin), Burgersdorp (Destination) ecbrcchd123(3100HT31002C10046134)From authorized Queenstown Rank, along N6, join R56 to Molteno, along R397 to authorized Burgersdorp Rank and return.
- 7.1.1.2 Queenstown (Origin), Steynsburg (Destination) ecbrcchd122(3100HT3100K310046133)From authorized Queenstown Rank, along N6, join R56 via Molteno to authorized Steynsburg Rank and return.
- 7.1.1.2 Queenstown (Origin), Port Elizabeth (Destination) ecbrcchd124(3100HT3100NP10046135)From authorized Queenstown Rank, along N6 to R61, along R61 to R67, along R67 via Whittlesea, join N2 via Grahamstown to authorized Port Elizabeth Rank and return.
- 7.1.1.2 Queenstown (Origin), George (Destination) ecbrcchd125(3100HT41006410046136)From authorized Queenstown Rank, along N6 to R61, along R61 to R67, along R67 via Whittlesea, join N2 via Grahamstown, Port Elizabeth and Knysna to authorized George Rank and return.
- 7.1.1.2 Lady Frere Taxi Rank (Origin), Cape Town Taxi Rank(Cape Town) (Destination) ecbrcchd2120(30014K4000WB10200424)From Vaalbank Taxi Rank via Lady Frere join R396 via Queenstown, take R61 via Tarkastad, Cradock, join N9 via Graaff-Reinet, Aberdeen, or join N6 via Cathcart, Stutterheim, King William's Town, East London, Port Alfred, Alexandria, or join R67 via Whittlesea, Fort Beaufort, Grahamstown, join N2 via Port Elizabeth, Humansdorp, Plettenberg Bay, Knysna, Wilderness, George, Mosselbay, Riversdale, Heideberg, Swellendam, via Montagu, or join R72 via Durbanville, Bellville, Milnerton, Kraaifontein, Kuilsriver, Stellenbosch, or join R318 via Ashton, Villersdorp, join N2 via Caledon, Cansbaai, Grabouw, Somerset West, Strand or join R397 via Molteno, Burgersdorp, Bethuli, join R56 via Steynsburg, Middleburg, De Aar, Britstown, Upington, Springbok, Malmasberry, Houtbay, Simonstown or join N9 via Arbedeen, Willmore, Uniondale, join N12 via Oudtshoorn, join R62 via Ladysmith, or via Ceres, Wellington, Boland Areas, Khayelitsha, Nyanga, Phillipi, Langa to Cape Town and return either way.
- 7.1.1.3 Lady Frere Taxi Rank (Origin), MESSINA TAXI RANK (Destination) ecbrcchd2121(30014K5001CQ10200436)From Vaalbank Taxi Rank via Lady Frere join R396 via Queenstown via Jamestown, Aliwal North, Rouxville, Smithfield, Redderburg, Bloemfontein, or join N8 via Kimberley, join N1 via Ventersburg, Kroonstad, or join R26 via Zastron, Wepener, join R702 via Dewetsdorp or join R26 via Hobhouse, Tweespruit, join R707 via Senekal, Petrustein, Helbrow, Vereeniging, Meyerton, Alberton, Germiston, Boksburg, Benoni, Brakpan, Springs, Kemptonpark, Tembisa, Sandton, Randburg, Krugersdorp, Randfontein, Johannesburg, Soweto, Westonaria, Carletonville, Rustenburg, or join R30 via Virginia, Welkom, Odendaalsrus, Bothaville, Orkney, Stilfontein, Klerksdorp, Potchefstroom, Sasolburg, Sebokeng, Vanderbeilpark, Lichtenburg, Swartruggens, Pretoria, or join R26 via Hobhouse, Lady Brand, Ficksburg, Fouriesburg, Bethlehem, Harrismith, Vrede, Standerton, Ermelo, join N17 via Bethal, Secunda, Middleburg, join N4 via Komatipoort, or join R392 via Dordrecht, Indwe, Cala, join R56 via Elliot, Ugie, Maclear, Mount Fletcher, Matatiele, Kokstad, or join R61 via Cofimvaba, Engcobo, or join R409 via Tsomo, join N2 via Butterworth, Idutywa, Umtata, Tsolo, Qumbu, or join R56 towards Umzimkulu, Harding, Portshepston, Richmond, Durban, Richardsbay, Howick, Escourt, Ladysmith, or via Marikana, Britz, Garankuwa, Mabopane, Themba, Wambath, Modimolle, Polokwane to Musina and return either way.
- 7.1.1.3 Queenstown (Origin), Vaalbank (Queenstown) (Destination) ecbrcchd212(3100HT320AGR00047758)From authorized Queenstown Rank, along N6 to Vaalbank and return (May operate in reverse direction).

1) AOECCHLB16734 2) MW WAYINI 5411025411087 9	3) 2812 HARARE STREET, UNIFOUND EXTENSION, QUEENSTOWN, 5320 QUEENSTOWN UNCEDO TAXI ASSOCIATION
<ul><li>4) not available New OL</li><li>6)</li></ul>	5) 1 x 15 (Seating) Gazette Number: QTN202001 (20 Feb 2020)

7.1.) Proposed List of Routes

7.1.1.) Minibus taxi-type service

- 7.1.1.1. Queenstown Taxi Rank (Origin), Upington Taxi Rank (Destination) ecbrcchd1393(30012K9001BT10219229)From Queenstown taxi rank along N6 join R56 via Sterkstroom, Molteno,Steynsburg, middleburg, Colesburg,turn to Hannover, De-Aar, Brixtown, Prieska,Grobelaar Shoop to Uppington taxi rank or along N6 join R61 via Tarkastad,Cradock Middleburg,Colesburg to Uppington taxi rank and return on the same route
- 7.1.1.2. Queenstown Taxi Rank (Origin), Umtata Main Rank (Destination) ecbrcchd1394(30012K30014B10219230)From Queenstown taxi rank along N6 join R61 via Cofimvaba, join Tsomo Road, via Ngqamakwe to Ndabakazi junction join N2 via Butterworth, Idutywa to Umtata taxi rank and back on the same route
- 7.1.1.3. Queenstown Taxi Rank (Origin), Bloemfontein (Destination) ecbrcchd1395(30012K71001G10219231)From Queenstown taxi rank along N6 via Jamestown, Aliwal Noth Rouxville ,Smithfield ,Reddersburg to Bloemfontein Bastioin Square taxi rank drop and pickup and return on the same route
- 7.1.1.4. Queenstown Taxi Rank (Origin), Witbank (Destination) ecbrcchd1396(30012K8100MX10219233)From Queenstown taxi rank,along N6 via Jamestown,Aliwal North,Rouxvile,join Smithfield,Reddersburg,Bloemfontein,drop and pickup at Baston

Square taxi or join N8 via Kimberly,join N1 via Ventersburg,Kroonstad,or join R26 via Zastron,Wepener,join N1 via Ventersburg,Kroonstad,or join R26 via Zastron,Wepener,join R702 via Dewersdorp,or via Brandford, Theunissen,join R30 via Virginia,Welkom,Odendaalsrus,Bothaville,Orkney,Stillfontein,Klerksdorp,Ventersdorp,Rustenburg,or via Potchefstroom,Sasolburg,Sebokeng,Vanderbylpark,Litchenburg,Swartruggen,or take R26 via Hobhouse,LadyBrand,Ficksburg,Bethlehem,Harrismith,Vrede,Standerton,Ermelo,take N17,via Batplas,Barberton,Bethal,Secunda drop and pickup at Secunda taxi rank,join R35 via Middleburg,Nelsprui,or join R26 via.Hobhouse,Tweespruit, join R705 via

Senekal,Petrustein,Helbron,Vereeniging,Meyerton,Alberton,Germiston,Boksburg,Benoni, Brakpan,Springs,Kempton Park,Tembisa,Sandton,Randburg,Krugersdorp,Roodepoort,Randfontein,Johannesburg,drop and pickup,at Park Station,Soweto,Bekkersdaal,Carltonvile,Rustenburg,Marikana, Brits,Garankuwa,Mabopane,Temba,Warmbath,Modimolle, Polokwane,Musina,or join N4 via Komatipoort to Witbank Ulda Road taxi rank drop and pickup and return on the same route

7.1.1.5. Queenstown Taxi Rank (Origin), Cape Town Taxi Rank(Cape Town) (Destination) ecbrcchd1391(30012K4000WB10219226)From authorised Queenstown taxi rank join R61 via Tarkastad,Cradock,join N9 via Graaf-Reinet,Aberdeen,turn right and join R61 via Beaufort West,join N1 via Laingsburg,Worcester, Wellington,Paarl,Durbanville,Milnerton,Kraaifontein,Kuilsriver,Stellenbosch,or via Fort Beaufort,Grahamstown,on N2,via Port Elizaneth,Humansdorp,Plettenbergbay,Swellendam,join Wilderness,Geoge,Mosselbay,riverdale,Heidelberg,Swellendam,join,R318 via Montagu,Robertson,Aston, Villiersdorp,Caledon,join N2 via Cansbaai, Hermanus, Grabouw,Somerset West,Strand,Ceres,Wellington,Bolalnd areas, Khayelitsha taxi rank drop and pickup,Nyanga taxi rank drop Phillip taxi rank drop,Langa taxi rank drop or join R367 via Molteno,Burgersdorp,Bethuli,join N1 via Richmond,Middleburg join N10 via Hannover,De Aar,Beaufort West to Cape Town Down Station drop and pickup and return on the same route or from ?Queenstown taxi rand alongN6 via Stutterhem join R346 to King Williamstown, along N2 via Port Elizabeth,Mosselbay and Mosselbay and Somerset West to Cape Town Down Station taxi rank drop and pickup and return on the same route

- 7.1.1.6. Queenstown Taxi Rank (Origin), Durban Taxi Rank (Destination) ecbrcchd1392(30012K20018410219227)From Queenstown taxi rank along N6 join R396 via Lsdy Frere,Cala, join R56 via Elliot,Ugie, Maclear, Mt.Fletcher Matatiele, Cederville,Kokstad,join R56 via UMzimkhulu,Harding,Port Shepstone,Richmond and Durban,Brook street taxi rank drop and pickup and return on the same route
- 7.1.1.7. Queenstown Taxi Rank (Origin), Cala (Destination) ecbrcchd1390(30012K31002G10219225)From authorised Queenstown taxi rank along N6 join R396 via Lady Frere to Cala taxi rank Mtata road drop and pickup and return on the same route
- 7.1.1.8. Queenstown (Origin), Burgersdorp (Destination) ecbrcchd123(3100HT31002C10046134)From authorized Queenstown Rank, along N6, join R56 to Molteno, along R397 to authorized Burgersdorp Rank and return.
- 7.1.1.9. Queenstown (Origin), Port Elizabeth (Destination) ecbrcchd124(3100HT3100NP10046135)From authorized Queenstown Rank, along N6 to R61, along R61 to R67, along R67 via Whittlesea, join N2 via Grahamstown to authorized Port Elizabeth Rank and return.
- 7.1.1.1 Queenstown (Origin), Sterkstroom (Destination) ecbrcchd121(3100HT3100K210046132)From authorized Queenstown Rank, along N6, join R56 to authorized Sterkstroom Rank and return.
- 7.1.1.1 Queenstown (Origin), Steynsburg (Destination) ecbrcchd122(3100HT3100K310046133)From authorized Queenstown Rank, along N6, join R56 via Molteno to authorized Steynsburg Rank and return.
- 7.1.1.1 Queenstown (Origin), Mdantsane (East London) (Destination) ecbrcchd117(3100HT3204IW10046128)From authorized Queenstown Rank, along N6 to Stutterheim, join R346 to King Williams Town, along N2 to authorized Mdantsane Rank and return.
- 7.1.1.1 Queenstown (Origin), East London (Destination) ecbrcchd118(3100HT31004U10046129)From authorized Queenstown Rank, along N6 via Stutterheim, join Northeast Expressway, along Fitzpatrick Road to authorized East London Rank and return.
- 7.1.1.1 Queenstown (Origin), Lady Frere (Destination) ecbrcchd119(3100HT3100BC10046130)From authorized Queenstown Rank, along N6, join R396 to authorized Lady Frere Rank and return.
- 7.1.1.1 Queenstown (Origin), Dordrecht (Destination) ecbrcchd120(3100HT31004H10046131)From authorized Queenstown Rank, along R392 to authorized Dordrecht Rank and return.
- 7.1.1.1 Queenstown (Origin), Cradock (Destination) ecbrcchd115(3100HT31003H10046126)From authorized Queenstown Rank, along R61 via Tarkastad to Cradock and return.
- 7.1.1.1 Queenstown (Origin), King Williams Town (Destination) ecbrcchd116(3100HT31009P10046127)From authorized Queenstown Rank, along N6 to Stutterheim, join R346 to authorized King Williams Town Rank and return.
- 7.1.1.1 Queenstown (Origin), Butterworth (Destination) ecbrcchd113(3100HT31002F10046124) From authorized Queenstown

Rank, along N6, along R61, join Tsomo Raod via Nqamakwe to Ndabakazi junction, join N2 to authorized Butterworth Rank and return.

- 7.1.1.1 Queenstown (Origin), Tarkastad (Destination) ecbrcchd114(3100HT3100KJ10046125)From authorized Queenstown Rank, along R61 to Tarkastad and return.
- 7.1.1.2 Queenstown (Origin), Ilinge (Queenstown) (Destination) ecbrcchd109(3100HT320AGM00046120)From authorized Queenstown rank, along N6 to Lessyton, Ezibeleni and Ilinge and return.
- 7.1.1.2 Queenstown (Origin), Thornhill (Tsolwana Rural) (Destination) ecbrcchd110(3100HT3200IJ10046121)From authorized Queenstown Rank, along R61 to Thornhill Rank and return.
- 7.1.1.2 Queenstown (Origin), Whittlesea/Sada (Destination) ecbrcchd111(3100HT3100MO00046122)From authorized Queenstown Rank, along N6, join R67 to authorized Whittlesea Rank and return.
- 7.1.1.2 Queenstown (Origin), Cofimvaba (Destination) ecbrcchd112(3100HT31003910046123)From authorized Queenstown Rank, along N6, join R61 to Cofimvaba Rank and return.
- 7.1.1.2 Queenstown (Origin), Queenstown (Destination) ecbrcchd108(3100HT3100HT00046119)From authorized Queenstown Rank, along Victoria Road to Mlungisi and return.
- 7.1.1.2 Queenstown (Origin), Umtata (Destination) ecbrcchd137(3100HT3100L110046150)From authorized Queenstown Rank, along N6, along R61 via Cofimvaba and Engcobo to authorized Umtata Rank and return.
- 7.1.1.2 Queenstown (Origin), Durban CBD (Durban Metro) (Destination) ecbrcchd138(3100HT2206LS10046151)From authorized Queenstown Rank, along N6, along R61 via Cofimvaba to Umtata, along N2 via Qumbu and Mount Frere, bypassing Kokstad, along R56 via Umzimkulu and Pietermaritzburg, along N3 to authorized Durban Rank and return.
- 7.1.1.2 Queenstown (Origin), Johannesburg Other (Johannesburg South) (Destination) ecbrcchd135(3100HT12059J10046148)From authorized Queenstown Rank, along N6 via Aliwal North to Bloemfontein, along R30 via Theunissen and Orkney to Klerksdorp, along N12 via Potchefstroom to authorized Johannesburg Rank and return.
- 7.1.1.2 Queenstown (Origin), Umtata (Destination) ecbrcchd136(3100HT3100LI10046149)From authorized Queenstown Rank, along N6, along R61, join Tsomo Raod via Nqamakwe to Ndabakazi junction, join N2, join Tsomo Raod via Nqamakwe to Ndabakazi junction, join N2 via Butterworth to authorized Umtata Rank and return.
- 7.1.1.2 Queenstown (Origin), Welkom (Destination) ecbrcchd133(3100HT7100MF10046145)From authorized Queenstown Rank, along N6 via Aliwal North to Bloemfontein, along R30 via Theunissen to authorized Welkom Rank and return.
- 7.1.1.3 Queenstown (Origin), Johannesburg Other (Johannesburg South) (Destination) ecbrcchd134(3100HT12059J10046147)From authorized Queenstown Rank, along N6 via Aliwal North and Smithfield, join the N1 and bypass Bloemfontein, along N1 via Kroonstad and the Kroonval Toll Gate to authorized Johannesburg Rank and return.
- 7.1.1.3 Queenstown (Origin), Cape Town CBD (City of Cape Town) (Destination) ecbrcchd131(3100HT4209SS10046143)From authorized Queenstown Rank, along N6, join R61 via Cradock, join N9 to Aberdeen, along R61 to Beaufort West, along N1 via Laingsburg and Paarl to authorized Cape Town Rank and return.
- 7.1.1.3 Queenstown (Origin), Sterkspruit (Destination) ecbrcchd132(3100HT3100K110046144)From authorized Queenstown Rank, along N6 via Jamestown to Aliwal North, along R58, along R392 via Herschel to authorized Sterkspruit Rank and return.
- 7.1.1.3 Queenstown (Origin), Cape Town CBD (City of Cape Town) (Destination) ecbrcchd129(3100HT4209SS10046141)From authorized Queenstown Rank, along N6, join R61, join R67 via Whittlesea, join N2 via Grahamstown and Somerset West to authorized Cape Town Rank and return.
- 7.1.1.3 Queenstown (Origin), Cape Town CBD (City of Cape Town) (Destination) ecbrcchd130(3100HT4209SS10046142)From authorized Queenstown Rank, along N6, join R61 via Cradock, join N9 via Graaff-Reinet and Uniondale, join N12 to Geoge, along N2 via Mossel Bay and Somerset West to authorized Cape Town Rank and return.
- 7.1.1.3 Queenstown (Origin), Mosselbay (Destination) ecbrcchd127(3100HT4100EE10046139)From authorized Queenstown Rank, along N6 to R61, along R61 to R67, along R67 via Whittlesea, join N2 via Grahamstown, Port Elizabeth and George to authorized Mosselbay Rank and return.
- 7.1.1.3 Queenstown (Origin), Mosselbay (Destination) ecbrcchd128(3100HT4100EE10046140)From authorized Queenstown Rank, along N6, along R61 via Cradock, join N9, along N9 via Graaff Reinet and Uniondale, join N12, along N12 to George, along N2 to authorized Mosselbay Rank and return.

- 7.1.1.3 Queenstown (Origin), George (Destination) ecbrcchd125(3100HT41006410046136)From authorized Queenstown Rank, along N6 to R61, along R61 to R67, along R67 via Whittlesea, join N2 via Grahamstown, Port Elizabeth and Knysna to authorized George Rank and return.
- 7.1.1.3 Queenstown (Origin), George (Destination) ecbrcchd126(3100HT41006410046137)From authorized Queenstown Rank, along N6, along R61 via Cradock, join N9, along N9 via Graaff Reinet and Uniondale, join N12, along N12 to authorized George Rank and return.

 1) AOECCHLB16784 2) ST NIKA 5312025478086
 3) 1496 ZONE 2, EZIBELENI, QUEENSTOWN, 5320

 2) not available
 New OL
 3) 1496 ZONE 2, EZIBELENI, QUEENSTOWN, 5320

 4) not available
 New OL
 5) 1 x 15 (Seating)

 6)
 Gazette Number:
 QTN202001 (20 Feb 2020)

 7.1.) Proposed List of Routes
 Gazette Number:
 QTN202001 (20 Feb 2020)

## 7.1.) Proposed List of Roules

7.1.1.) Minibus taxi-type service

- 7.1.1.1. Queenstown (Origin), Queenstown (Destination) ecbrcchd108(3100HT3100HT00046119)From authorized Queenstown Rank, along Victoria Road to Mlungisi and return.
- 7.1.1.2. Queenstown Taxi Rank (Origin), Cala (Destination) ecbrcchd1390(30012K31002G10219225)From authorised Queenstown taxi rank along N6 join R396 via Lady Frere to Cala taxi rank Mtata road drop and pickup and return on the same route
- 7.1.1.3. Queenstown Taxi Rank (Origin), Cape Town Taxi Rank(Cape Town) (Destination) ecbrcchd1391(30012K4000WB10219226)From authorised Queenstown taxi rank join R61 via Tarkastad,Cradock,join N9 via Graaf-Reinet,Aberdeen,turn right and join R61 via Beaufort West,join N1 via Laingsburg,Worcester, Wellington,Paarl,Durbanville,Milnerton,Kraaifontein,Kuilsriver,Stellenbosch,or via Fort Beaufort,Grahamstown,on N2,via Port Elizaneth,Humansdorp,Plettenbergbay,Swellendam,join,R318 via Montagu,Robertson,Aston, Villiersdorp,Caledon,join N2 via Cansbaai, Hermanus, Grabouw,Somerset West,Strand,Ceres,Wellington,Bolalnd areas, Khayelitsha taxi rank drop and pickup,Nyanga taxi rank drop Phillip taxi rank drop,Langa taxi rank drop or join R367 via Molteno,Burgersdorp,Bethuli,join N1 via Richmond,Middleburg join N10 via Hannover,De Aar,Beaufort West to Cape Town Down Station drop and pickup and return on the same route or from ?Queenstown taxi rand alongN6 via Stutterhem join R346 to King Williamstown, along N2 via Port Elizabeth,Mosselbay and Mosselbay and Somerset West to Cape Town Down Station taxi rank drop and pickup and return on the same route
- 7.1.1.4. Queenstown Taxi Rank (Origin), Durban Taxi Rank (Destination) ecbrcchd1392(30012K20018410219227)From Queenstown taxi rank along N6 join R396 via Lsdy Frere,Cala, join R56 via Elliot,Ugie, Maclear, Mt.Fletcher Matatiele, Cederville,Kokstad,join R56 via UMzimkhulu,Harding,Port Shepstone,Richmond and Durban,Brook street taxi rank drop and pickup and return on the same route
- 7.1.1.5. Queenstown Taxi Rank (Origin), Upington Taxi Rank (Destination) ecbrcchd1393(30012K9001BT10219229)From Queenstown taxi rank along N6 join R56 via Sterkstroom, Molteno,Steynsburg, middleburg, Colesburg,turn to Hannover, De-Aar, Brixtown, Prieska,Grobelaar Shoop to Uppington taxi rank or along N6 join R61 via Tarkastad,Cradock Middleburg,Colesburg to Uppington taxi rank and return on the same route
- 7.1.1.6. Queenstown Taxi Rank (Origin), Umtata Main Rank (Destination) ecbrcchd1394(30012K30014B10219230)From Queenstown taxi rank along N6 join R61 via Cofimvaba, join Tsomo Road, via Ngqamakwe to Ndabakazi junction join N2 via Butterworth, Idutywa to Umtata taxi rank and back on the same route
- 7.1.1.7. Queenstown (Origin), Ilinge (Queenstown) (Destination) ecbrcchd109(3100HT320AGM00046120)From authorized Queenstown rank, along N6 to Lessyton, Ezibeleni and Ilinge and return.
- 7.1.1.8. Queenstown (Origin), Thornhill (Tsolwana Rural) (Destination) ecbrcchd110(3100HT3200IJ10046121)From authorized Queenstown Rank, along R61 to Thornhill Rank and return.
- 7.1.1.9. Queenstown (Origin), Whittlesea/Sada (Destination) ecbrcchd111(3100HT3100MO00046122)From authorized Queenstown Rank, along N6, join R67 to authorized Whittlesea Rank and return.
- 7.1.1.1 Queenstown (Origin), Cofimvaba (Destination) ecbrcchd112(3100HT31003910046123)From authorized Queenstown Rank, along N6, join R61 to Cofimvaba Rank and return.
- 7.1.1.1 Queenstown (Origin), Butterworth (Destination) ecbrcchd113(3100HT31002F10046124)From authorized Queenstown Rank, along N6, along R61, join Tsomo Raod via Nqamakwe to Ndabakazi junction, join N2 to authorized Butterworth Rank and return.
- 7.1.1.1 Queenstown (Origin), Tarkastad (Destination) ecbrcchd114(3100HT3100KJ10046125)From authorized Queenstown

Rank, along R61 to Tarkastad and return.

- 7.1.1.1 Queenstown (Origin), Cradock (Destination) ecbrcchd115(3100HT31003H10046126)From authorized Queenstown Rank, along R61 via Tarkastad to Cradock and return.
- 7.1.1.1 Queenstown (Origin), King Williams Town (Destination) ecbrcchd116(3100HT31009P10046127)From authorized Queenstown Rank, along N6 to Stutterheim, join R346 to authorized King Williams Town Rank and return.
- 7.1.1.1 Queenstown (Origin), Mdantsane (East London) (Destination) ecbrcchd117(3100HT3204IW10046128)From authorized Queenstown Rank, along N6 to Stutterheim, join R346 to King Williams Town, along N2 to authorized Mdantsane Rank and return.
- 7.1.1.1 Queenstown (Origin), East London (Destination) ecbrcchd118(3100HT31004U10046129)From authorized Queenstown Rank, along N6 via Stutterheim, join Northeast Expressway, along Fitzpatrick Road to authorized East London Rank and return.
- 7.1.1.1 Queenstown (Origin), Lady Frere (Destination) ecbrcchd119(3100HT3100BC10046130)From authorized Queenstown Rank, along N6, join R396 to authorized Lady Frere Rank and return.
- 7.1.1.1 Queenstown (Origin), Dordrecht (Destination) ecbrcchd120(3100HT31004H10046131)From authorized Queenstown Rank, along R392 to authorized Dordrecht Rank and return.
- 7.1.1.1 Queenstown (Origin), Sterkstroom (Destination) ecbrcchd121(3100HT3100K210046132)From authorized Queenstown Rank, along N6, join R56 to authorized Sterkstroom Rank and return.
- 7.1.1.2 Queenstown (Origin), Steynsburg (Destination) ecbrcchd122(3100HT3100K310046133)From authorized Queenstown Rank, along N6, join R56 via Molteno to authorized Steynsburg Rank and return.
- 7.1.1.2 Queenstown (Origin), Burgersdorp (Destination) ecbrcchd123(3100HT31002C10046134)From authorized Queenstown Rank, along N6, join R56 to Molteno, along R397 to authorized Burgersdorp Rank and return.
- 7.1.1.2 Queenstown (Origin), Port Elizabeth (Destination) ecbrcchd124(3100HT3100NP10046135)From authorized Queenstown Rank, along N6 to R61, along R61 to R67, along R67 via Whittlesea, join N2 via Grahamstown to authorized Port Elizabeth Rank and return.
- 7.1.1.2 Queenstown Taxi Rank (Origin), Bloemfontein (Destination) ecbrcchd1395(30012K71001G10219231)From Queenstown taxi rank along N6 via Jamestown, Aliwal Noth Rouxville ,Smithfield ,Reddersburg to Bloemfontein Bastioin Square taxi rank drop and pickup and return on the same route
- 7.1.1.2 Queenstown Taxi Rank (Origin), Witbank (Destination) ecbrcchd1396(30012K8100MX10219233)From Queenstown taxi rank,along N6 via Jamestown,Aliwal North,Rouxvile,join Smithfield,Reddersburg,Bloemfontein,drop and pickup at Baston Square taxi or join N8 via Kimberly,join N1 via Ventersburg,Kroonstad,or join R26 via Zastron,Wepener,join N1 via Ventersburg,Kroonstad,or join R26 via Zastron,Wepener,join R702 via Dewersdorp,or via Brandford, Theunissen,join R30 via Virginia,Welkom,Odendaalsrus,Bothaville,Orkney,Stillfontein,Klerksdorp,Ventersdorp,Rustenburg,or via Potchefstroom,Sasolburg,Sebokeng,Vanderbylpark,Litchenburg,Swartruggen,or take R26 via Hobhouse,LadyBrand,Ficksburg,Bethlehem,Harrismith,Vrede,Standerton,Ermelo,take N17,via Batplas,Barberton,Bethal,Secunda drop and pickup at Secunda taxi rank,join R35 via Middleburg,Nelsprui,or join R26 via,Hobhouse,Tweespruit, join R705 via Senekal,Petrustein,Helbron,Vereeniging,Meyerton,Alberton,Germiston,Boksburg,Benoni, Brakpan,Springs,Kempton Park,Tembisa,Sandton,Randburg,Krugersdorp,Roodepoort,Randfontein,Johannesburg,drop and pickup,at Park Station,Soweto,Bekkersdaal,Carltonvile,Rustenburg,Marikana, Brits,Garankuwa,Mabopane,Temba,Warmbath,Modimolle, Polokwane,Musina,or join N4 via Komatipoort to Witbank Ulda Road taxi rank drop and pickup and return on the same route
- 7.1.1.2 Queenstown (Origin), George (Destination) ecbrcchd125(3100HT41006410046136)From authorized Queenstown Rank, along N6 to R61, along R61 to R67, along R67 via Whittlesea, join N2 via Grahamstown, Port Elizabeth and Knysna to authorized George Rank and return.
- 7.1.1.2 Queenstown (Origin), George (Destination) ecbrcchd126(3100HT41006410046137)From authorized Queenstown Rank, along N6, along R61 via Cradock, join N9, along N9 via Graaff Reinet and Uniondale, join N12, along N12 to authorized George Rank and return.
- 7.1.1.2 Queenstown (Origin), Mosselbay (Destination) ecbrcchd127(3100HT4100EE10046139)From authorized Queenstown Rank, along N6 to R61, along R61 to R67, along R67 via Whittlesea, join N2 via Grahamstown, Port Elizabeth and George to authorized Mosselbay Rank and return.
- 7.1.1.2 Queenstown (Origin), Mosselbay (Destination) ecbrcchd128(3100HT4100EE10046140)From authorized Queenstown Rank, along N6, along R61 via Cradock, join N9, along N9 via Graaff Reinet and Uniondale, join N12, along N12 to George, along N2 to authorized Mosselbay Rank and return.

- 7.1.1.2 Queenstown (Origin), Cape Town CBD (City of Cape Town) (Destination) ecbrcchd129(3100HT4209SS10046141)From authorized Queenstown Rank, along N6, join R61, join R67 via Whittlesea, join N2 via Grahamstown and Somerset West to authorized Cape Town Rank and return.
- 7.1.1.3 Queenstown (Origin), Cape Town CBD (City of Cape Town) (Destination) ecbrcchd130(3100HT4209SS10046142)From authorized Queenstown Rank, along N6, join R61 via Cradock, join N9 via Graaff-Reinet and Uniondale, join N12 to Geoge, along N2 via Mossel Bay and Somerset West to authorized Cape Town Rank and return.
- 7.1.1.3 Queenstown (Origin), Cape Town CBD (City of Cape Town) (Destination) ecbrcchd131(3100HT4209SS10046143)From authorized Queenstown Rank, along N6, join R61 via Cradock, join N9 to Aberdeen, along R61 to Beaufort West, along N1 via Laingsburg and Paarl to authorized Cape Town Rank and return.
- 7.1.1.3 Queenstown (Origin), Sterkspruit (Destination) ecbrcchd132(3100HT3100K110046144)From authorized Queenstown Rank, along N6 via Jamestown to Aliwal North, along R58, along R392 via Herschel to authorized Sterkspruit Rank and return.
- 7.1.1.3 Queenstown (Origin), Welkom (Destination) ecbrcchd133(3100HT7100MF10046145)From authorized Queenstown Rank, along N6 via Aliwal North to Bloemfontein, along R30 via Theunissen to authorized Welkom Rank and return.
- 7.1.1.3 Queenstown (Origin), Johannesburg Other (Johannesburg South) (Destination) ecbrcchd134(3100HT12059J10046147)From authorized Queenstown Rank, along N6 via Aliwal North and Smithfield, join the N1 and bypass Bloemfontein, along N1 via Kroonstad and the Kroonval Toll Gate to authorized Johannesburg Rank and return.
- 7.1.1.3 Queenstown (Origin), Johannesburg Other (Johannesburg South) (Destination) ecbrcchd135(3100HT12059J10046148)From authorized Queenstown Rank, along N6 via Aliwal North to Bloemfontein, along R30 via Theunissen and Orkney to Klerksdorp, along N12 via Potchefstroom to authorized Johannesburg Rank and return.
- 7.1.1.3 Queenstown (Origin), Umtata (Destination) ecbrcchd136(3100HT3100LI10046149)From authorized Queenstown Rank, along N6, along R61, join Tsomo Raod via Nqamakwe to Ndabakazi junction, join N2, join Tsomo Raod via Nqamakwe to Ndabakazi junction, join N2 via Butterworth to authorized Umtata Rank and return.
- 7.1.1.3 Queenstown (Origin), Umtata (Destination) ecbrcchd137(3100HT3100LI10046150)From authorized Queenstown Rank, along N6, along R61 via Cofimvaba and Engcobo to authorized Umtata Rank and return.
- 7.1.1.3 Queenstown (Origin), Durban CBD (Durban Metro) (Destination) ecbrcchd138(3100HT2206LS10046151)From authorized Queenstown Rank, along N6, along R61 via Cofimvaba to Umtata, along N2 via Qumbu and Mount Frere, bypassing Kokstad, along R56 via Umzimkulu and Pietermaritzburg, along N3 to authorized Durban Rank and return.

1) AOECCHLB16784 2) JZ QOLO 5807025164081	3) 1941 PAKAMISA PARK, EZIBELENI, 5326
9	QUEENSTOWN UNCEDO TAXI ASSOCIATION
<ul><li>4) not available New OL</li><li>6)</li></ul>	5) 1 x 15 (Seating) Gazette Number: QTN202001 (20 Feb 2020)

7.1.) Proposed List of Routes

7.1.1.) Minibus taxi-type service

7.1.1.1. Queenstown Taxi Rank (Origin), Witbank (Destination) - ecbrcchd1396(30012K8100MX10219233)From Queenstown taxi rank,along N6 via Jamestown,Aliwal North,Rouxvile,join Smithfield,Reddersburg,Bloemfontein,drop and pickup at Baston Square taxi or join N8 via Kimberly,join N1 via Ventersburg,Kroonstad,or join R26 via Zastron,Wepener,join N1 via Ventersburg,Kroonstad,or join R26 via Zastron,Wepener,join R702 via Dewersdorp,or via Brandford, Theunissen,join R30 via Virginia,Welkom,Odendaalsrus,Bothaville,Orkney,Stillfontein,Klerksdorp,Ventersdorp,Rustenburg,or via Potchefstroom,Sasolburg,Sebokeng,Vanderbylpark,Litchenburg,Swartruggen,or take R26 via Hobhouse,LadyBrand,Ficksburg,Bethlehem,Harrismith,Vrede,Standerton,Ermelo,take N17,via Batplas,Barberton,Bethal,Secunda drop and pickup at Secunda taxi rank,join R35 via Middleburg,Nelsprui,or join R26 via,Hobhouse,Tweespruit, join R705 via Senekal,Petrustein,Helbron,Vereeniging,Meyerton,Alberton,Germiston,Boksburg,Benoni, Brakpan,Springs,Kempton Park,Tembisa,Sandton,Randburg,Krugersdorp,Roodepoort,Randfontein,Johannesburg,drop and pickup,at Park Station,Soweto,Bekkersdaal,Carltonvile,Rustenburg,Marikana, Brits,Garankuwa,Mabopane,Temba,Warmbath,Modimolle, Polokwane,Musina,or join N4 via Komatipoort to Witbank Ulda Road taxi rank drop and pickup and return on the same route

7.1.1.2. Queenstown Taxi Rank (Origin), Umtata Main Rank (Destination) - ecbrcchd1394(30012K30014B10219230)From Queenstown taxi rank along N6 join R61 via Cofimvaba, join Tsomo Road, via Ngqamakwe to Ndabakazi junction join N2 via Butterworth, Idutywa to Umtata taxi rank and back on the same route

- 7.1.1.3. Queenstown Taxi Rank (Origin), Bloemfontein (Destination) ecbrcchd1395(30012K71001G10219231)From Queenstown taxi rank along N6 via Jamestown, Aliwal Noth Rouxville ,Smithfield ,Reddersburg to Bloemfontein Bastioin Square taxi rank drop and pickup and return on the same route
- 7.1.1.4. Queenstown Taxi Rank (Origin), Durban Taxi Rank (Destination) ecbrcchd1392(30012K20018410219227)From Queenstown taxi rank along N6 join R396 via Lsdy Frere,Cala, join R56 via Elliot,Ugie, Maclear, Mt.Fletcher Matatiele, Cederville,Kokstad,join R56 via UMzimkhulu,Harding,Port Shepstone,Richmond and Durban,Brook street taxi rank drop and pickup and return on the same route
- 7.1.1.5. Queenstown Taxi Rank (Origin), Upington Taxi Rank (Destination) ecbrcchd1393(30012K9001BT10219229)From Queenstown taxi rank along N6 join R56 via Sterkstroom, Molteno,Steynsburg, middleburg, Colesburg,turn to Hannover, De-Aar, Brixtown, Prieska,Grobelaar Shoop to Uppington taxi rank or along N6 join R61 via Tarkastad,Cradock Middleburg,Colesburg to Uppington taxi rank and return on the same route
- 7.1.1.6. Queenstown Taxi Rank (Origin), Cala (Destination) ecbrcchd1390(30012K31002G10219225)From authorised Queenstown taxi rank along N6 join R396 via Lady Frere to Cala taxi rank Mtata road drop and pickup and return on the same route
- 7.1.1.7. Queenstown Taxi Rank (Origin), Cape Town Taxi Rank(Cape Town) (Destination) ecbrcchd1391(30012K4000WB10219226)From authorised Queenstown taxi rank join R61 via Tarkastad,Cradock,join N9 via Graaf-Reinet,Aberdeen,turn right and join R61 via Beaufort West,join N1 via Laingsburg,Worcester, Wellington,Paarl,Durbanville,Milnerton,Kraaifontein,Kuilsriver,Stellenbosch,or via Fort Beaufort,Grahamstown,on N2,via Port Elizaneth,Humansdorp,Plettenbergbay,Swellendam,join,R318 via Montagu,Robertson,Aston, Villiersdorp,Caledon,join N2 via Cansbaai, Hermanus, Grabouw,Somerset West,Strand,Ceres,Wellington,Bolalnd areas, Khayelitsha taxi rank drop and pickup,Nyanga taxi rank drop Phillip taxi rank drop,Langa taxi rank drop or join R367 via Molteno,Burgersdorp,Bethuli,join N1 via Richmond,Middleburg join N10 via Hannover,De Aar,Beaufort West to Cape Town Down Station drop and pickup and return on the same route or from ?Queenstown taxi rand alongN6 via Stutterhem join R346 to King Williamstown, along N2 via Port Elizabeth,Mosselbay and Mosselbay and Somerset West to Cape Town Down Station taxi rank drop and pickup and return on the same route
- 7.1.1.8. Queenstown (Origin), Ilinge (Queenstown) (Destination) ecbrcchd109(3100HT320AGM00046120)From authorized Queenstown rank, along N6 to Lessyton, Ezibeleni and Ilinge and return.
- 7.1.1.9. Queenstown (Origin), Whittlesea/Sada (Destination) ecbrcchd111(3100HT3100MO00046122)From authorized Queenstown Rank, along N6, join R67 to authorized Whittlesea Rank and return.
- 7.1.1.1 Queenstown (Origin), Thornhill (Tsolwana Rural) (Destination) ecbrcchd110(3100HT3200IJ10046121)From authorized Queenstown Rank, along R61 to Thornhill Rank and return.
- 7.1.1.1 Queenstown (Origin), Queenstown (Destination) ecbrcchd108(3100HT3100HT00046119)From authorized Queenstown Rank, along Victoria Road to Mlungisi and return.
- 7.1.1.1 Queenstown (Origin), Tarkastad (Destination) ecbrcchd114(3100HT3100KJ10046125)From authorized Queenstown Rank, along R61 to Tarkastad and return.
- 7.1.1.1 Queenstown (Origin), Butterworth (Destination) ecbrcchd113(3100HT31002F10046124)From authorized Queenstown Rank, along N6, along R61, join Tsomo Raod via Nqamakwe to Ndabakazi junction, join N2 to authorized Butterworth Rank and return.
- 7.1.1.1 Queenstown (Origin), Cofimvaba (Destination) ecbrcchd112(3100HT31003910046123)From authorized Queenstown Rank, along N6, join R61 to Cofimvaba Rank and return.
- 7.1.1.1 Queenstown (Origin), Cradock (Destination) ecbrcchd115(3100HT31003H10046126)From authorized Queenstown Rank, along R61 via Tarkastad to Cradock and return.
- 7.1.1.1 Queenstown (Origin), King Williams Town (Destination) ecbrcchd116(3100HT31009P10046127)From authorized Queenstown Rank, along N6 to Stutterheim, join R346 to authorized King Williams Town Rank and return.
- 7.1.1.1 Queenstown (Origin), Mdantsane (East London) (Destination) ecbrcchd117(3100HT3204IW10046128)From authorized Queenstown Rank, along N6 to Stutterheim, join R346 to King Williams Town, along N2 to authorized Mdantsane Rank and return.
- 7.1.1.1 Queenstown (Origin), East London (Destination) ecbrcchd118(3100HT31004U10046129)From authorized Queenstown Rank, along N6 via Stutterheim, join Northeast Expressway, along Fitzpatrick Road to authorized East London Rank and return.
- 7.1.1.1 Queenstown (Origin), Lady Frere (Destination) ecbrcchd119(3100HT3100BC10046130)From authorized Queenstown Rank, along N6, join R396 to authorized Lady Frere Rank and return.

- 7.1.1.2 Queenstown (Origin), Sterkstroom (Destination) ecbrcchd121(3100HT3100K210046132)From authorized Queenstown Rank, along N6, join R56 to authorized Sterkstroom Rank and return.
- 7.1.1.2 Queenstown (Origin), Dordrecht (Destination) ecbrcchd120(3100HT31004H10046131)From authorized Queenstown Rank, along R392 to authorized Dordrecht Rank and return.
- 7.1.1.2 Queenstown (Origin), George (Destination) ecbrcchd125(3100HT41006410046136)From authorized Queenstown Rank, along N6 to R61, along R61 to R67, along R67 via Whittlesea, join N2 via Grahamstown, Port Elizabeth and Knysna to authorized George Rank and return.
- 7.1.1.2 Queenstown (Origin), Port Elizabeth (Destination) ecbrcchd124(3100HT3100NP10046135)From authorized Queenstown Rank, along N6 to R61, along R61 to R67, along R67 via Whittlesea, join N2 via Grahamstown to authorized Port Elizabeth Rank and return.
- 7.1.1.2 Queenstown (Origin), Steynsburg (Destination) ecbrcchd122(3100HT3100K310046133)From authorized Queenstown Rank, along N6, join R56 via Molteno to authorized Steynsburg Rank and return.
- 7.1.1.2 Queenstown (Origin), Burgersdorp (Destination) ecbrcchd123(3100HT31002C10046134)From authorized Queenstown Rank, along N6, join R56 to Molteno, along R397 to authorized Burgersdorp Rank and return.
- 7.1.1.2 Queenstown (Origin), Mosselbay (Destination) ecbrcchd127(3100HT4100EE10046139)From authorized Queenstown Rank, along N6 to R61, along R61 to R67, along R67 via Whittlesea, join N2 via Grahamstown, Port Elizabeth and George to authorized Mosselbay Rank and return.
- 7.1.1.2 Queenstown (Origin), George (Destination) ecbrcchd126(3100HT41006410046137)From authorized Queenstown Rank, along N6, along R61 via Cradock, join N9, along N9 via Graaff Reinet and Uniondale, join N12, along N12 to authorized George Rank and return.
- 7.1.1.2 Queenstown (Origin), Mosselbay (Destination) ecbrcchd128(3100HT4100EE10046140)From authorized Queenstown Rank, along N6, along R61 via Cradock, join N9, along N9 via Graaff Reinet and Uniondale, join N12, along N12 to George, along N2 to authorized Mosselbay Rank and return.
- 7.1.1.2 Queenstown (Origin), Cape Town CBD (City of Cape Town) (Destination) ecbrcchd129(3100HT4209SS10046141)From authorized Queenstown Rank, along N6, join R61, join R67 via Whittlesea, join N2 via Grahamstown and Somerset West to authorized Cape Town Rank and return.
- 7.1.1.3 Queenstown (Origin), Cape Town CBD (City of Cape Town) (Destination) ecbrcchd130(3100HT4209SS10046142)From authorized Queenstown Rank, along N6, join R61 via Cradock, join N9 via Graaff-Reinet and Uniondale, join N12 to Geoge, along N2 via Mossel Bay and Somerset West to authorized Cape Town Rank and return.
- 7.1.1.3 Queenstown (Origin), Sterkspruit (Destination) ecbrcchd132(3100HT3100K110046144)From authorized Queenstown Rank, along N6 via Jamestown to Aliwal North, along R58, along R392 via Herschel to authorized Sterkspruit Rank and return.
- 7.1.1.3 Queenstown (Origin), Cape Town CBD (City of Cape Town) (Destination) ecbrcchd131(3100HT4209SS10046143)From authorized Queenstown Rank, along N6, join R61 via Cradock, join N9 to Aberdeen, along R61 to Beaufort West, along N1 via Laingsburg and Paarl to authorized Cape Town Rank and return.
- 7.1.1.3 Queenstown (Origin), Welkom (Destination) ecbrcchd133(3100HT7100MF10046145)From authorized Queenstown Rank, along N6 via Aliwal North to Bloemfontein, along R30 via Theunissen to authorized Welkom Rank and return.
- 7.1.1.3 Queenstown (Origin), Johannesburg Other (Johannesburg South) (Destination) ecbrcchd134(3100HT12059J10046147)From authorized Queenstown Rank, along N6 via Aliwal North and Smithfield, join the N1 and bypass Bloemfontein, along N1 via Kroonstad and the Kroonval Toll Gate to authorized Johannesburg Rank and return.
- 7.1.1.3 Queenstown (Origin), Johannesburg Other (Johannesburg South) (Destination) ecbrcchd135(3100HT12059J10046148)From authorized Queenstown Rank, along N6 via Aliwal North to Bloemfontein, along R30 via Theunissen and Orkney to Klerksdorp, along N12 via Potchefstroom to authorized Johannesburg Rank and return.
- 7.1.1.3 Queenstown (Origin), Umtata (Destination) ecbrcchd137(3100HT3100LI10046150)From authorized Queenstown Rank, along N6, along R61 via Cofimvaba and Engcobo to authorized Umtata Rank and return.
- 7.1.1.3 Queenstown (Origin), Umtata (Destination) ecbrcchd136(3100HT3100LI10046149)From authorized Queenstown Rank, along N6, along R61, join Tsomo Raod via Nqamakwe to Ndabakazi junction, join N2, join Tsomo Raod via Nqamakwe to Ndabakazi junction, join N2 via Butterworth to authorized Umtata Rank and return.
- 7.1.1.3 Queenstown (Origin), Durban CBD (Durban Metro) (Destination) ecbrcchd138(3100HT2206LS10046151)From

authorized Queenstown Rank, along N6, along R61 via Cofimvaba to Umtata, along N2 via Qumbu and Mount Frere, bypassing Kokstad, along R56 via Umzimkulu and Pietermaritzburg, along N3 to authorized Durban Rank and return.

5) 1 x 15 (Seating)

Gazette Number: QTN202001 (20 Feb 2020)

1) AOECCHLB16785 2) Vuyiswa, Reginah Zingato 710502074308# P.O. Box 1396, Zamubuntu Ntabenthemba, Queenstown, 5320 Ntabethemba Taxi Association

4) not available New OI

6)

1

7.1.) Proposed List of Routes

- 7.1.1.) Minibus taxi-type service
- 7.1.1.1. Ntabethemba (Origin), MESSINA TAXI RANK (Destination) ecbrcchd1016(3001DV5001CQ10207975)From Thornhill taxi rank along R61 to Queenstown along N6 to Aliwal North, join N1 bypass Bloemfontein join R30 to Klerksdorp. Join N12 to Carltonville, join N1 to Johannesburg to Pretoria, Pietersburg to Messina or join R103 to Warden, join R546 to Standerton, join R547 to Witbank, join N4 to Pretoria join N1 to Messina and return on the same route.
- 7.1.1.2. Ntabethemba (Origin), Bloemfontein (Destination) ecbrcchd1015(3001DV71001G10207974)From Thornhill taxi rank join R61 to Queenstown along N6 to Jamestown ,Aliwal North, Smithfield Redderburg to Bloemfontein and return on the same route.
- 7.1.1.3. Ntabethemba (Origin), Port Alfred (Destination) ecbrcchd1014(3001DV3100HC10207973)From Thornhill taxi rank along R61 tp Queenstown join N6 to Stutterhem, East London join R75 to Port Alfred, and return on the same route.
- 7.1.1.4. Ntabethemba (Origin), Durban Taxi Rank (Destination) ecbrcchd1013(3001DV20018410207971)From Thornhill taxi rank along R61 to Queenstown, Engcobo, Umtata, join N2 to Qumbu, Kokstad, Portshepstone, to Durban or Queenstown join R396 or join R3923 via Ladyfrere to Maclear, join R56 to Matatiele, Kokstad join N2 to Durban and return on the same route
- 7.1.1.5. Ntabethemba (Origin), Kimberley Taxi Rank (Destination) ecbrcchd1012(3001DV90011V10207970)From Thornhill taxi rank along R61 to Queenstown join R6 to Aliwal North, Bloemfontein join r64 to Boshof, Kimberly and return on the same route.
- 7.1.1.6. Ntabethemba (Origin), East London Taxi Rank (Destination) ecbrcchcd1011(3001DV30012M10207967)From Thornhill taxi rank along R61 to Queenstown join N6 to Cathcart, Stutterheim to East London or Join R346 to Kingwilliamstown, to EastLondon and return on the same route
- 7.1.1.7. Ntabethemba (Origin), Thabazimbi (Destination) ecbrcchd1010(3001DV5100KO10207962)From Thornhill taxi rank along R61 to Queenstown along N6 to Aliwal North, join N1 to Bloemfontein join R30 to Welkom, Klerksdorp, Rustenberg, join R570 to Thabazimbi and return on the same route.
- 7.1.1.8. Thornhill (Tsolwana Rural) (Origin), Thornhill (Tsolwana Rural) (Destination) ecbrcchd098(3200IJ3200IJ00046087)From the 11-interlinked villages within Ntabathemba, along unmarked gravel roads to Thornhill Rank and return.
- 7.1.1.9. Thornhill (Tsolwana Rural) (Origin), Queenstown (Destination) ecbrcchd099(3200IJ3100HT10046108)From the 11-interlinked villages within Ntabathemba to Thornhill Rank, along R61 to authorized Queenstown Rank and return.
- 7.1.1.1 Thornhill (Tsolwana Rural) (Origin), Queenstown (Destination) ecbrcchd100(3200IJ3100HT10046109)From Thornhill Rank, along R61 to authorized Queenstown Rank and return.
- Thornhill (Tsolwana Rural) (Origin), Port Elizabeth (Destination) ecbrcchd101(3200IJ3100NP10046110)From authorized 7.1.1.1 Thornhill Rank, along R61 to R67, along R67 via Whittlesea and Fort Beaufort, join N2 via Grahamstown to authorized Port Elizabeth Rank and return.
- 7.1.1.1 Thornhill (Tsolwana Rural) (Origin), Ceres (Destination) ecbrcchd102(3200IJ41003010046112)From authorized Thornhill Rank, along R61 via Cradock, join N9 to Aberdeen, along R61 to Beaufort West, along N1 via Laingsburg and Touwsriver, join R46 to authorized Ceres Rank and return.
- Thornhill (Tsolwana Rural) (Origin), Cape Town CBD (City of Cape Town) (Destination) -7.1.1.1 ecbrcchd103(3200IJ4209SS10046113)From authorized Thornhill Rank, along R61 via Cradock, join N9 to Aberdeen, along R61 to Beaufort West, along N1 via Laingsburg and Paarl, join R300, join N2 to authorized Cape Town Rank and return
- Thornhill (Tsolwana Rural) (Origin), Sterkspruit AA (Sengu Rural) (Destination) -7.1.1.1 ecbrcchd104(3200IJ3202M910046114)From authorized Thornhill Rank, along R61 to Queenstown, along N6 via Jamestown to Aliwal North, along R58, along R392 via Herschel to authorized Sterkspruit Rank and return.
- 7.1.1.1 Thornhill (Tsolwana Rural) (Origin), Germiston (Destination) ecbrcchd105(3200IJ11006610046116)From authorized

Thornhill Rank, along R61 to Queenstown, along N6 via Aliwal North to Rouxville, along R26 via Wepener, Bethlehem, Frankfort, Vanderbijlpark, Vereeniging and Alberton to authorized Germiston Rank and return.

- 7.1.1.1 Thornhill (Tsolwana Rural) (Origin), Johannesburg Other (Johannesburg South) (Destination) ecbrcchd106(3200IJ12059J10046117)From authorized Thornhill Rank, along R61 to Queenstown, along N6 via Aliwal North, join N1 bypassing Bloemfontein via Kroonstad and Vanderbijlpark to authorized Johannesburg Rank and return.
- 7.1.1.1 Thornhill (Tsolwana Rural) (Origin), Johannesburg Other (Johannesburg South) (Destination) ecbrcchd107(3200IJ12059J10046118)From authorized Thornhill Rank, along R61 to Queenstown, along N6 via Aliwal North to Rouxville, along R26 via Wepener, Bethlehem, Frankfort, Vanderbijlpark and Vereeniging to authorized Johannesburg Rank and return.

1) AOECCHLB1678	5 2) ZWELETHU GIPSIN MALUSI	3) P.O. BOX 196, TSOMO, TSOMO, 5400 TSOMO TAXI
5	7209036281087	ASSOCIATION
<ol><li>not available</li></ol>	New OL	5) 1 x 15 (Seating)
6)		Gazette Number: QTN202001 (20 Feb 2020)

7.1.) Proposed List of Routes

- 7.1.1.) Minibus taxi-type service
- 7.1.1.1. Tsomo (Origin), Tsomo (Destination) ecbrcchd200(3100L23100L200046220)From Tsomo Rank to Gqogqora or Ncora and return.
- 7.1.1.2. Tsomo (Origin), Cofimvaba (Destination) ecbrcchd201(3100L231003900046221)From Tsomo Rank, along T1, along R61 to Cofimvaba Rank and return.
- 7.1.1.3. Tsomo (Origin), Engcobo (Destination) ecbrcchd202(3100L231005D10046222)From Tsomo Rank, along T1, along R61 to Engcobo Rank and return.
- 7.1.1.4. Tsomo (Origin), Butterworth (Destination) ecbrcchd203(3100L231002F10046223)From Tsomo Rank, along T1, join N2 to Butterworth and return.
- 7.1.1.5. Tsomo (Origin), Kentani (Destination) ecbrcchd204(3100L231009G10046224)From Tsomo Rank, along T1, join N2 to Butterworth, along gravel road to Kentani and return.
- 7.1.1.6. Tsomo (Origin), Nqamakwe AA (Mnquma Rural) (Destination) ecbrcchd205(3100L23202OK10046226)From Tsomo Rank, along T1 to Nqamakwe and return.
- 7.1.1.7. Tsomo (Origin), East London (Destination) ecbrcchd206(3100L231004U10046227)From Tsomo Rank, along T1, along N2, join Northeast Expressway to authorized East London Rank and return.
- 7.1.1.8. Tsomo (Origin), Port Elizabeth (Destination) ecbrcchd207(3100L23100NP10046228)From Tsomo Rank, along T1, join N2 to Komga, along R63 to King Williams Town, join N2 to authorized Port Elizabeth Rank and return.
- 7.1.1.9. Tsomo (Origin), Cape Town CBD (City of Cape Town) (Destination) ecbrcchd208(3100L24209SS10046230)From Tsomo Rank, along T1, along R61, along N6 to Queenstown, along R61 via Cradock to N9, along N9 via Graaff-Reinet to Aberdeen, along R61 to Beaufort West, along N1 through Laingsburg and Paarl to authorized Cape Town Rank and return.
- 7.1.1.1 Tsomo (Origin), Johannesburg Other (Johannesburg South) (Destination) ecbrcchd209(3100L212059J10046231)From Tsomo Rank, along T1, along R61, join N6 via Queenstown, join N1 bypassing Bloemfontein via Kroonstad to authorized Johannesburg Rank and return.
- 7.1.1.1 Tsomo (Origin), Durban Metro (Destination) ecbrcchd210(3100L221004R10046232)From Tsomo Rank, along T1, along R61 via Engcobo to Umtata, along N2 via Mount Frere and Port Shepstone to authorized Durban Rank and return.

1) AOECCHLB167852) JZ QOLO 5807025164081 7		3) 1941 PAKAMISA PARK, EZIBELENI, 5326 QUEENSTOWN UNCEDO TAXI ASSOCIATION	
<ol> <li>4) not available</li> <li>6)</li> </ol>	New OL	5) 1 x 15 (Seating) Gazette Number: QTN202001 (20 Feb 2020)	
0)			

7.1.) Proposed List of Routes

7.1.1.) Minibus taxi-type service

7.1.1.1. Queenstown (Origin), Durban CBD (Durban Metro) (Destination) - ecbrcchd138(3100HT2206LS10046151)From authorized Queenstown Rank, along N6, along R61 via Cofimvaba to Umtata, along N2 via Qumbu and Mount Frere,

bypassing Kokstad, along R56 via Umzimkulu and Pietermaritzburg, along N3 to authorized Durban Rank and return.

- 7.1.1.2. Queenstown (Origin), Umtata (Destination) ecbrcchd136(3100HT3100LI10046149)From authorized Queenstown Rank, along N6, along R61, join Tsomo Raod via Nqamakwe to Ndabakazi junction, join N2, join Tsomo Raod via Nqamakwe to Ndabakazi junction, join N2 via Butterworth to authorized Umtata Rank and return.
- 7.1.1.3. Queenstown (Origin), Umtata (Destination) ecbrcchd137(3100HT3100LI10046150)From authorized Queenstown Rank, along N6, along R61 via Cofimvaba and Engcobo to authorized Umtata Rank and return.
- 7.1.1.4. Queenstown (Origin), Johannesburg Other (Johannesburg South) (Destination) ecbrcchd134(3100HT12059J10046147)From authorized Queenstown Rank, along N6 via Aliwal North and Smithfield, join the N1 and bypass Bloemfontein, along N1 via Kroonstad and the Kroonval Toll Gate to authorized Johannesburg Rank and return.
- 7.1.1.5. Queenstown (Origin), Johannesburg Other (Johannesburg South) (Destination) ecbrcchd135(3100HT12059J10046148)From authorized Queenstown Rank, along N6 via Aliwal North to Bloemfontein, along R30 via Theunissen and Orkney to Klerksdorp, along N12 via Potchefstroom to authorized Johannesburg Rank and return.
- 7.1.1.6. Queenstown (Origin), Sterkspruit (Destination) ecbrcchd132(3100HT3100K110046144)From authorized Queenstown Rank, along N6 via Jamestown to Aliwal North, along R58, along R392 via Herschel to authorized Sterkspruit Rank and return.
- 7.1.1.7. Queenstown (Origin), Welkom (Destination) ecbrcchd133(3100HT7100MF10046145)From authorized Queenstown Rank, along N6 via Aliwal North to Bloemfontein, along R30 via Theunissen to authorized Welkom Rank and return.
- 7.1.1.8. Queenstown (Origin), Cape Town CBD (City of Cape Town) (Destination) ecbrcchd130(3100HT4209SS10046142)From authorized Queenstown Rank, along N6, join R61 via Cradock, join N9 via Graaff-Reinet and Uniondale, join N12 to Geoge, along N2 via Mossel Bay and Somerset West to authorized Cape Town Rank and return.
- 7.1.1.9. Queenstown (Origin), Cape Town CBD (City of Cape Town) (Destination) ecbrcchd131(3100HT4209SS10046143)From authorized Queenstown Rank, along N6, join R61 via Cradock, join N9 to Aberdeen, along R61 to Beaufort West, along N1 via Laingsburg and Paarl to authorized Cape Town Rank and return.
- 7.1.1.1 Queenstown (Origin), Mosselbay (Destination) ecbrcchd128(3100HT4100EE10046140)From authorized Queenstown Rank, along N6, along R61 via Cradock, join N9, along N9 via Graaff Reinet and Uniondale, join N12, along N12 to George, along N2 to authorized Mosselbay Rank and return.
- 7.1.1.1 Queenstown (Origin), Cape Town CBD (City of Cape Town) (Destination) ecbrcchd129(3100HT4209SS10046141)From authorized Queenstown Rank, along N6, join R61, join R67 via Whittlesea, join N2 via Grahamstown and Somerset West to authorized Cape Town Rank and return.
- 7.1.1.1 Queenstown (Origin), George (Destination) ecbrcchd126(3100HT41006410046137)From authorized Queenstown Rank, along N6, along R61 via Cradock, join N9, along N9 via Graaff Reinet and Uniondale, join N12, along N12 to authorized George Rank and return.
- 7.1.1.1 Queenstown (Origin), Mosselbay (Destination) ecbrcchd127(3100HT4100EE10046139)From authorized Queenstown Rank, along N6 to R61, along R61 to R67, along R67 via Whittlesea, join N2 via Grahamstown, Port Elizabeth and George to authorized Mosselbay Rank and return.
- 7.1.1.1 Queenstown (Origin), Steynsburg (Destination) ecbrcchd122(3100HT3100K310046133)From authorized Queenstown Rank, along N6, join R56 via Molteno to authorized Steynsburg Rank and return.
- 7.1.1.1 Queenstown (Origin), Burgersdorp (Destination) ecbrcchd123(3100HT31002C10046134)From authorized Queenstown Rank, along N6, join R56 to Molteno, along R397 to authorized Burgersdorp Rank and return.
- 7.1.1.1 Queenstown (Origin), Port Elizabeth (Destination) ecbrcchd124(3100HT3100NP10046135)From authorized Queenstown Rank, along N6 to R61, along R61 to R67, along R67 via Whittlesea, join N2 via Grahamstown to authorized Port Elizabeth Rank and return.
- 7.1.1.1 Queenstown (Origin), George (Destination) ecbrcchd125(3100HT41006410046136)From authorized Queenstown Rank, along N6 to R61, along R61 to R67, along R67 via Whittlesea, join N2 via Grahamstown, Port Elizabeth and Knysna to authorized George Rank and return.
- 7.1.1.1 Queenstown (Origin), Dordrecht (Destination) ecbrcchd120(3100HT31004H10046131)From authorized Queenstown Rank, along R392 to authorized Dordrecht Rank and return.
- 7.1.1.1 Queenstown (Origin), Sterkstroom (Destination) ecbrcchd121(3100HT3100K210046132)From authorized Queenstown Rank, along N6, join R56 to authorized Sterkstroom Rank and return.

- 7.1.1.2 Queenstown (Origin), Lady Frere (Destination) ecbrcchd119(3100HT3100BC10046130)From authorized Queenstown Rank, along N6, join R396 to authorized Lady Frere Rank and return.
- 7.1.1.2 Queenstown (Origin), East London (Destination) ecbrcchd118(3100HT31004U10046129)From authorized Queenstown Rank, along N6 via Stutterheim, join Northeast Expressway, along Fitzpatrick Road to authorized East London Rank and return.
- 7.1.1.2 Queenstown (Origin), Mdantsane (East London) (Destination) ecbrcchd117(3100HT3204IW10046128)From authorized Queenstown Rank, along N6 to Stutterheim, join R346 to King Williams Town, along N2 to authorized Mdantsane Rank and return.
- 7.1.1.2 Queenstown (Origin), King Williams Town (Destination) ecbrcchd116(3100HT31009P10046127)From authorized Queenstown Rank, along N6 to Stutterheim, join R346 to authorized King Williams Town Rank and return.
- 7.1.1.2 Queenstown (Origin), Cofimvaba (Destination) ecbrcchd112(3100HT31003910046123)From authorized Queenstown Rank, along N6, join R61 to Cofimvaba Rank and return.
- 7.1.1.2 Queenstown (Origin), Butterworth (Destination) ecbrcchd113(3100HT31002F10046124)From authorized Queenstown Rank, along N6, along R61, join Tsomo Raod via Nqamakwe to Ndabakazi junction, join N2 to authorized Butterworth Rank and return.
- 7.1.1.2 Queenstown (Origin), Tarkastad (Destination) ecbrcchd114(3100HT3100KJ10046125)From authorized Queenstown Rank, along R61 to Tarkastad and return.
- 7.1.1.2 Queenstown (Origin), Cradock (Destination) ecbrcchd115(3100HT31003H10046126)From authorized Queenstown Rank, along R61 via Tarkastad to Cradock and return.
- 7.1.1.2 Queenstown (Origin), Queenstown (Destination) ecbrcchd108(3100HT3100HT00046119)From authorized Queenstown Rank, along Victoria Road to Mlungisi and return.
- 7.1.1.2 Queenstown (Origin), Thornhill (Tsolwana Rural) (Destination) ecbrcchd110(3100HT3200IJ10046121)From authorized Queenstown Rank, along R61 to Thornhill Rank and return.
- 7.1.1.3 Queenstown (Origin), Whittlesea/Sada (Destination) ecbrcchd111(3100HT3100MO00046122)From authorized Queenstown Rank, along N6, join R67 to authorized Whittlesea Rank and return.
- 7.1.1.3 Queenstown (Origin), Ilinge (Queenstown) (Destination) ecbrcchd109(3100HT320AGM00046120)From authorized Queenstown rank, along N6 to Lessyton, Ezibeleni and Ilinge and return.
- 7.1.1.3 Queenstown Taxi Rank (Origin), Cape Town Taxi Rank(Cape Town) (Destination) ecbrcchd1391(30012K4000WB10219226)From authorised Queenstown taxi rank join R61 via Tarkastad,Cradock,join N9 via Graaf-Reinet,Aberdeen,turn right and join R61 via Beaufort West,join N1 via Laingsburg,Worcester, Wellington,Paarl,Durbanville,Milnerton,Kraaifontein,Kuilsriver,Stellenbosch,or via Fort Beaufort,Grahamstown,on N2,via Port Elizaneth,Humansdorp,Plettenbergbay,Swellendam,join,R318 via Montagu,Robertson,Aston, Villiersdorp,Caledon,join N2 via Cansbaai, Hermanus, Grabouw,Somerset West,Strand,Ceres,Wellington,Bolalnd areas, Khayelitsha taxi rank drop and pickup,Nyanga taxi rank drop Phillip taxi rank drop,Langa taxi rank drop or join R367 via Molteno,Burgersdorp,Bethuli,join N1 via Richmond,Middleburg join N10 via Hannover,De Aar,Beaufort West to Cape Town Down Station drop and pickup and return on the same route or from ?Queenstown taxi rand alongN6 via Stutterhem join R346 to King Williamstown, along N2 via Port Elizabeth,Mosselbay and Mosselbay and Somerset West to Cape Town Down Station taxi rank drop and pickup and return on the same route
- 7.1.1.3 Queenstown Taxi Rank (Origin), Cala (Destination) ecbrcchd1390(30012K31002G10219225)From authorised Queenstown taxi rank along N6 join R396 via Lady Frere to Cala taxi rank Mtata road drop and pickup and return on the same route
- 7.1.1.3 Queenstown Taxi Rank (Origin), Upington Taxi Rank (Destination) ecbrcchd1393(30012K9001BT10219229)From Queenstown taxi rank along N6 join R56 via Sterkstroom, Molteno, Steynsburg, middleburg, Colesburg, turn to Hannover, De-Aar, Brixtown, Prieska, Grobelaar Shoop to Uppington taxi rank or along N6 join R61 via Tarkastad, Cradock Middleburg, Colesburg to Uppington taxi rank and return on the same route
- 7.1.1.3 Queenstown Taxi Rank (Origin), Umtata Main Rank (Destination) ecbrcchd1394(30012K30014B10219230)From Queenstown taxi rank along N6 join R61 via Cofimvaba, join Tsomo Road, via Ngqamakwe to Ndabakazi junction join N2 via Butterworth, Idutywa to Umtata taxi rank and back on the same route
- 7.1.1.3 Queenstown Taxi Rank (Origin), Durban Taxi Rank (Destination) ecbrcchd1392(30012K20018410219227)From Queenstown taxi rank along N6 join R396 via Lsdy Frere,Cala, join R56 via Elliot,Ugie, Maclear, Mt.Fletcher Matatiele, Cederville,Kokstad,join R56 via UMzimkhulu,Harding,Port Shepstone,Richmond and Durban,Brook street taxi rank drop and pickup and return on the same route

- 7.1.1.3 Queenstown Taxi Rank (Origin), Bloemfontein (Destination) ecbrcchd1395(30012K71001G10219231)From Queenstown taxi rank along N6 via Jamestown, Aliwal Noth Rouxville ,Smithfield ,Reddersburg to Bloemfontein Bastioin Square taxi rank drop and pickup and return on the same route
- 7.1.1.3 Queenstown Taxi Rank (Origin), Witbank (Destination) ecbrcchd1396(30012K8100MX10219233)From Queenstown taxi rank,along N6 via Jamestown,Aliwal North,Rouxvile,join Smithfield,Reddersburg,Bloemfontein,drop and pickup at Baston Square taxi or join N8 via Kimberly,join N1 via Ventersburg,Kroonstad,or join R26 via Zastron,Wepener,join N1 via Ventersburg,Kroonstad,or join R26 via Zastron,Wepener,join R30 via Virginia,Welkom,Odendaalsrus,Bothaville,Orkney,Stilfontein,Klerksdorp,Ventersdorp,Rustenburg,or via Potchefstroom,Sasolburg,Sebokeng,Vanderbylpark,Litchenburg,Swartruggen,or take R26 via Hobhouse,LadyBrand,Ficksburg,Bethlehem,Harrismith,Vrede,Standerton,Ermelo,take N17,via Batplas,Barberton,Bethal,Secunda drop and pickup at Secunda taxi rank,join R35 via Middleburg,Nelsprui,or join R26 via,Hobhouse,Tweespruit, join R705 via Senekal,Petrustein,Helbron,Vereeniging,Meyerton,Alberton,Germiston,Boksburg,Benoni, Brakpan,Springs,Kempton Park,Tembisa,Sandton,Randburg,Krugersdorp,Roodepoort,Randfontein,Johannesburg,drop and pickup, at Park Station,Soweto,Bekkersdaal,Carltonvile,Rustenburg,Marikana, Brits,Garankuwa,Mabopane,Temba,Warmbath,Modimolle, Polokwane,Musina,or join N4 via Komatipoort to Witbank Ulda Road taxi rank drop and pickup and return on the same route

1) AOECCHLB16860 2) Falitenjwa Sitemele 5002275400084 1		3) P O BOX 4, ENGCOBO, ENGCOBO, 5050 United Engcobo Taxi Association	
<ol> <li>4) not available</li> <li>6)</li> </ol>	New OL	5) 1 x 15 (Seating) Gazette Number: QTN202001 (20 Feb 2020)	
0)			

- 7.1.) Proposed List of Routes
- 7.1.1.) Minibus taxi-type service
- 7.1.1.1. Engcobo (Origin), Durban Taxi Rank (Destination) ecbrcchd2440(31005D20018410200557)From Engcobo Taxi Rang towards Mqanduli via Idutywa, Port St Johns, Lusikisiki, Flagstaff, Bizana, Port Edward or via Bulwa, Underberg, Bethlehem, Villiers, Standerton or towards Umtata via Tsolo Qumbu, Mount Frere, Mount Ayliff, Kokstad, Umzimkulu, Ixopo, Pietermaritzburg or via Portshepston to Durban and return either way.
- 7.1.1.2. Engcobo (Origin), Cape Town Taxi Rank(Cape Town) (Destination) ecbrcchd2441(31005D4000WB10200558)From Engcobo Taxi Rank via Tsomo, Cofimvaba, Queenstown, take R61 via Tarkastad, Cradock join Graaff-Reinet, Aberdeen, Bloemfontein, Leeu-Gamka, Laingsburg, Toiseriver, Worcester, Paarl take N6 via Cathcart, Stutterheim, King William's Town, East London, Port Alfred, Alexandria, or join R67 via Whittlesea, Fort Beaufort, Grahamstown, join N2 via Port Elizabeth, Humansdorp, Plettenberg bay, Knysna, Wilderness, George, Mosselbay, Riversdale, Heideberg, Swellendam via Montagu or join R72 via Durbanville, Bellville, Milnerton, Kraaifontein, Kuilsriver, Stellenbosch join N2 via Caledon, Campsbay, Grabouw, Somerset west, Strand or join R397 via Molteno, Burgersdorp, Bethuli, Steynsberg, Middleburg or join N9 via Willowmore, Uniondale join N12 via Oudtshoorn, join R62 via Ladysmith, via Ceres, Wellington, Boland area, Khayelitsha, Nyanga, Phillipi, Langa to Cape Town and return either way.
- 7.1.1.3. Engcobo (Origin), JOHANNESBURG PARK CITY MAIN TAXI RANK (Destination) ecbrcchd2442(31005D1001S010200559)From Engcobo via Elliot, Barkly East, Lady Grey, Sterkspruit, Zastron, Wepener, Hobhouse, Tweespruit, Verkeerdevlei, join N1 via Lady Brand, Clocolan, Wellington, Senekal, Heilbron, Sasolburg, Vereeniging, Natalspruit, Germiston, Voslorus, Daveyton, Witbank or via Indwe, Dordrecht, Jamestown, Aliwal North, Rouxville, Smithfield, Redersburg, Bloemfontein, join N1 via Wynburg, Ventersburg, Kroonstad, Pretoria, Polokwane, or via Brandfort, Theunissen, Welkom, Virginia, Orkney, Klerksdorp, Ventersdorp, Rustenburg, Northern, Thabazimbi, Liphalele, or via Parys, Fochville Carletonville to Johannesburg and return either way
- 7.1.1.4. Engcobo (Origin), Kokstad (Destination) ecbrcchd238(31005D21009Z10047010)Passengers and their personal effects from Ngcobo join R61 to Umthatha join N2 to Tsolo, Qumbu, Mt'Frere, Mt' Ayliff, Kokstad, Mgababa and return
- 7.1.1.5. Engcobo (Origin), Paarl (Destination) ecbrcchd239(31005D4100GH10047011)From Ngcobo taxi rank join R61 to Tsomo, Cofimvaba, Queenstown, Tarkatad, Cradock, Graafreinet, Arbedeen, Beaufort West, Lynsburg, Toiseriver, Wocester, Paarl and return
- 7.1.1.6. Engcobo (Origin), Cape Town CBD (City of Cape Town) (Destination) ecbrcchd240(31005D4209SS10047012)From Ngcobo taxi rank join R61 to Umthatha via Mqanduli, join N2 to Idutywa, Butterworth, East London, King Williams'town, Grahamstown, Port Elizabeth, Cape Town and return.
- 7.1.1.7. Engcobo (Origin), Bizana (Destination) ecbrcchd241(31005D31001F10047013)From Ngcobo taxi rank join R61 to Umthatha Lebode, Ngqeleni, Port St Johns, Flagstaff, Bizana and return
- 7.1.1.8. Engcobo (Origin), Welkom (Via Point 1), Rustenburg (Via Point 2), Klerksdorp (Destination) ecbrcchd244(31005D61009S10047016)From Ngcobo taxi rank join R30 to Welkom, Rusternburg, Klerksdorp and return on the same route

- 7.1.1.9. Engcobo (Origin), Pretoria (Destination) ecbrcchd242(31005D1100HM10047014)From Ngcobo taxi rank join N1 to Bloemfontein, Germiston, Johannesburg, Pretoria and return.
- 7.1.1.1 Engcobo (Origin), Pietermaritzburg (PMB/Msunduzi) (Destination) ecbrcchd243(31005D22068T10047015)From Ngcobo taxi rank join R61 to Umthatha join N2 to Umzimkhulu join R56 to Matatiele, Mt'Fletcher, Ixhopo, Richmond, Pietermaritzburg and return

1) AOECCHLB168602) Falitenjwa Sitemele 5002275400084	3) P O BOX 4, ENGCOBO, ENGCOBO, 5050 United	
5	Engcobo Taxi Association	
4) not available New OL	5) 1 x 13 (Seating)	
6)	Gazette Number: QTN202001 (20 Feb 2020)	

7.1.) Proposed List of Routes

7.1.1.) Minibus taxi-type service

- 7.1.1.1. Engcobo (Origin), Pietermaritzburg (PMB/Msunduzi) (Destination) ecbrcchd243(31005D22068T10047015)From Ngcobo taxi rank join R61 to Umthatha join N2 to Umzimkhulu join R56 to Matatiele, Mt'Fletcher, Ixhopo, Richmond, Pietermaritzburg and return
- 7.1.1.2. Engcobo (Origin), Welkom (Via Point 1), Rustenburg (Via Point 2), Klerksdorp (Destination) ecbrcchd244(31005D61009S10047016)From Ngcobo taxi rank join R30 to Welkom, Rusternburg, Klerksdorp and return on the same route
- 7.1.1.3. Engcobo (Origin), Bizana (Destination) ecbrcchd241(31005D31001F10047013)From Ngcobo taxi rank join R61 to Umthatha Lebode, Ngqeleni, Port St Johns, Flagstaff, Bizana and return
- 7.1.1.4. Engcobo (Origin), Pretoria (Destination) ecbrcchd242(31005D1100HM10047014)From Ngcobo taxi rank join N1 to Bloemfontein, Germiston, Johannesburg, Pretoria and return.
- 7.1.1.5. Engcobo (Origin), Paarl (Destination) ecbrcchd239(31005D4100GH10047011)From Ngcobo taxi rank join R61 to Tsomo, Cofimvaba, Queenstown, Tarkatad, Cradock, Graafreinet, Arbedeen, Beaufort West, Lynsburg, Toiseriver, Wocester, Paarl and return
- 7.1.1.6. Engcobo (Origin), Cape Town CBD (City of Cape Town) (Destination) ecbrcchd240(31005D4209SS10047012)From Ngcobo taxi rank join R61 to Umthatha via Mqanduli, join N2 to Idutywa, Butterworth, East London, King Williams'town, Grahamstown, Port Elizabeth, Cape Town and return.
- 7.1.1.7. Engcobo (Origin), JOHANNESBURG PARK CITY MAIN TAXI RANK (Destination) ecbrcchd2442(31005D1001S010200559)From Engcobo via Elliot, Barkly East, Lady Grey, Sterkspruit, Zastron, Wepener, Hobhouse, Tweespruit, Verkeerdevlei, join N1 via Lady Brand, Clocolan, Wellington, Senekal, Heilbron, Sasolburg, Vereeniging, Natalspruit, Germiston, Voslorus, Daveyton, Witbank or via Indwe, Dordrecht, Jamestown, Aliwal North, Rouxville, Smithfield, Redersburg, Bloemfontein, join N1 via Wynburg, Ventersburg, Kroonstad, Pretoria, Polokwane, or via Brandfort, Theunissen, Welkom, Virginia, Orkney, Klerksdorp, Ventersdorp, Rustenburg, Northern, Thabazimbi, Liphalele, or via Parys, Fochville Carletonville to Johannesburg and return either way
- 7.1.1.8. Engcobo (Origin), Kokstad (Destination) ecbrcchd238(31005D21009Z10047010)Passengers and their personal effects from Ngcobo join R61 to Umthatha join N2 to Tsolo, Qumbu, Mt'Frere, Mt' Ayliff, Kokstad, Mgababa and return
- 7.1.1.9. Engcobo (Origin), Durban Taxi Rank (Destination) ecbrcchd2440(31005D20018410200557)From Engcobo Taxi Rang towards Mqanduli via Idutywa, Port St Johns, Lusikisiki, Flagstaff, Bizana, Port Edward or via Bulwa, Underberg, Bethlehem, Villiers, Standerton or towards Umtata via Tsolo Qumbu, Mount Frere, Mount Ayliff, Kokstad, Umzimkulu, Ixopo, Pietermaritzburg or via Portshepston to Durban and return either way.
- 7.1.1.1 Engcobo (Origin), Cape Town Taxi Rank(Cape Town) (Destination) ecbrcchd2441(31005D4000WB10200558)From Engcobo Taxi Rank via Tsomo, Cofimvaba, Queenstown, take R61 via Tarkastad, Cradock join Graaff-Reinet, Aberdeen, Bloemfontein, Leeu-Gamka, Laingsburg, Toiseriver, Worcester, Paarl take N6 via Cathcart, Stutterheim, King William's Town, East London, Port Alfred, Alexandria, or join R67 via Whittlesea, Fort Beaufort, Grahamstown, join N2 via Port Elizabeth, Humansdorp, Plettenberg bay, Knysna, Wilderness, George, Mosselbay, Riversdale, Heideberg, Swellendam via Montagu or join R72 via Durbanville, Bellville, Milnerton, Kraaifontein, Kuilsriver, Stellenbosch join N2 via Caledon, Campsbay, Grabouw, Somerset west, Strand or join R397 via Molteno, Burgersdorp, Bethuli, Steynsberg, Middleburg or join N9 via Willowmore, Uniondale join N12 via Oudtshoorn, join R62 via Ladysmith, via Ceres, Wellington, Boland area, Khayelitsha, Nyanga, Phillipi, Langa to Cape Town and return either way.

1) AOECCHLB16872 2) Z A Lobi 5911195833085 2 3) P O BOX 4, ENGCOBO, ENGCOBO, 5050 United Engcobo Taxi Association

4) not available New OL

6)

5) 1 x 15 (Seating) Gazette Number: QTN202001 (20 Feb 2020)

7.1.) Proposed List of Routes

7.1.1.) Minibus taxi-type service

7.1.1.1. Engcobo (Origin), Cape Town Taxi Rank(Cape Town) (Destination) - ecbrcchd2441(31005D4000WB10200558)From Engcobo Taxi Rank via Tsomo, Cofimvaba, Queenstown, take R61 via Tarkastad, Cradock join Graaff-Reinet, Aberdeen, Bloemfontein, Leeu-Gamka, Laingsburg, Toiseriver, Worcester, Paarl take N6 via Cathcart, Stutterheim, King William's Town, East London, Port Alfred, Alexandria, or join R67 via Whittlesea, Fort Beaufort, Grahamstown, join N2 via Port Elizabeth, Humansdorp, Plettenberg bay, Knysna, Wilderness, George, Mosselbay, Riversdale, Heideberg, Swellendam via Montagu or join R72 via Durbanville, Bellville, Milnerton, Kraaifontein, Kuilsriver, Stellenbosch join N2 via Caledon, Campsbay, Grabouw, Somerset west, Strand or join R397 via Molteno, Burgersdorp, Bethuli, Steynsberg, Middleburg or join N9 via Willowmore, Uniondale join N12 via Oudtshoorn, join R62 via Ladysmith, via Ceres, Wellington, Boland area, Khayelitsha, Nyanga, Phillipi, Langa to Cape Town and return either way.

7.1.1.2. Engcobo (Origin), JOHANNESBURG PARK CITY MAIN TAXI RANK (Destination) ecbrcchd2442(31005D1001S010200559)From Engcobo via Elliot, Barkly East, Lady Grey, Sterkspruit, Zastron, Wepener, Hobhouse, Tweespruit, Verkeerdevlei, join N1 via Lady Brand, Clocolan, Wellington, Senekal, Heilbron, Sasolburg, Vereeniging, Natalspruit, Germiston, Voslorus, Daveyton, Witbank or via Indwe, Dordrecht, Jamestown, Aliwal North, Rouxville, Smithfield, Redersburg, Bloemfontein, join N1 via Wynburg, Ventersburg, Kroonstad, Pretoria, Polokwane, or via Brandfort, Theunissen, Welkom, Virginia, Orkney, Klerksdorp, Ventersdorp, Rustenburg, Northern, Thabazimbi, Liphalele, or via Parys, Fochville Carletonville to Johannesburg and return either way

7.1.1.3. Engcobo (Origin), Durban Taxi Rank (Destination) - ecbrcchd2440(31005D20018410200557)From Engcobo Taxi Rang towards Mqanduli via Idutywa, Port St Johns, Lusikisiki, Flagstaff, Bizana, Port Edward or via Bulwa, Underberg, Bethlehem, Villiers, Standerton or towards Umtata via Tsolo Qumbu, Mount Frere, Mount Ayliff, Kokstad, Umzimkulu, Ixopo, Pietermaritzburg or via Portshepston to Durban and return either way.

- 7.1.1.4. Engcobo (Origin), Kokstad (Destination) ecbrcchd238(31005D21009Z10047010)Passengers and their personal effects from Ngcobo join R61 to Umthatha join N2 to Tsolo, Qumbu, Mt'Frere, Mt' Ayliff, Kokstad, Mgababa and return
- 7.1.1.5. Engcobo (Origin), Cape Town CBD (City of Cape Town) (Destination) ecbrcchd240(31005D4209SS10047012)From Ngcobo taxi rank join R61 to Umthatha via Mqanduli, join N2 to Idutywa, Butterworth, East London, King Williams'town, Grahamstown, Port Elizabeth, Cape Town and return.
- 7.1.1.6. Engcobo (Origin), Paarl (Destination) ecbrcchd239(31005D4100GH10047011)From Ngcobo taxi rank join R61 to Tsomo, Cofimvaba, Queenstown, Tarkatad, Cradock, Graafreinet, Arbedeen, Beaufort West, Lynsburg, Toiseriver, Wocester, Paarl and return
- 7.1.1.7. Engcobo (Origin), Pretoria (Destination) ecbrcchd242(31005D1100HM10047014)From Ngcobo taxi rank join N1 to Bloemfontein, Germiston, Johannesburg, Pretoria and return.
- 7.1.1.8. Engcobo (Origin), Bizana (Destination) ecbrcchd241(31005D31001F10047013)From Ngcobo taxi rank join R61 to Umthatha Lebode, Ngqeleni, Port St Johns, Flagstaff, Bizana and return
- 7.1.1.9. Engcobo (Origin), Welkom (Via Point 1), Rustenburg (Via Point 2), Klerksdorp (Destination) ecbrcchd244(31005D61009S10047016)From Ngcobo taxi rank join R30 to Welkom, Rusternburg, Klerksdorp and return on the same route
- 7.1.1.1 Engcobo (Origin), Pietermaritzburg (PMB/Msunduzi) (Destination) ecbrcchd243(31005D22068T10047015)From Ngcobo taxi rank join R61 to Umthatha join N2 to Umzimkhulu join R56 to Matatiele, Mt'Fletcher, Ixhopo, Richmond, Pietermaritzburg and return

1) AOECCHLB16874 2) NOMVULAZANA BHANTI 7305061033086 P O BOX 506, COFIMVABA, COFIMVABA, 5380			
1		COFIMVABA TA	AXI ASSOCIATION
<ol><li>not available</li></ol>	New OL	5) 1 x 15 (Seating)	
6)		Gazette Number:	QTN202001 (20 Feb 2020)

7.1.) Proposed List of Routes

7.1.1.) Minibus taxi-type service

7.1.1.1. Cofimvaba (Origin), Cape Town CBD (City of Cape Town) (Destination) - ecbrcud116(3100394209SS10047001)Taxi passengers and their personal effects from Cofimvaba taxi rank join R61 and N6 to Queenstown, Tarkastad, Cradock, Graafreinet join N9 to Arbdeen, Beaufort West, Langeen, Lainsburg, Tourism, Deperence, Worcester, Paarl, Khayelitsha, Langa, Gugulethu, Nyanga, Capetown and return the same route

- 7.1.1.2. Cofimvaba (Origin), Durban Metro (Destination) ecbrcud117(31003921004R10047002)From Cofimvaba taxi rank join R61 to Ngcobo, Umthatha, join N2 via Tsolo to Qumbu, Mt Frere, Mt'Ayliff, Kokstad, Umzimkhulu join R56 to Durban.
- 7.1.1.3. Cofimvaba (Origin), Pretoria (Destination) ecbrcud118(3100391100HM10047005)From Cofimvaba taxi rank join R61 and N6 to Queenstown, Jamestown Aliwal North, Rouxville, Smithfield, Reedersburg, Bloemfontein, Welkom, Orkney, Klerksdorp, Rustenburg, join N1 to Johannesburg, Kroonstad, Parys, Vereeniging, Sasol, Pretoria and retun.
- 7.1.1.4. Cofimvaba (Origin), East London (Destination) ecbrcud119(31003931004U10047006)From Cofimvaba taxi rank join R61 and T36 to Tsomo, Nggamakwe, Ndabakazi, join N2 to Kei River to East London and return.
- 7.1.1.5. Cofimvaba (Origin), Butterworth (Destination) ecbrcud120(31003931002F10047007)From Cofimvaba taxi rank join R61 and T36 to Tsomo, NNdabakazi to Butterworth and return.
- 7.1.1.6. Cofimvaba (Origin), King Williams Town (Destination) ecbrcud121(31003931009P10047008)From Cofimvaba taxi rank join R61 and N6 to Cathcart, Stutterheim to King William's town and return
- 7.1.1.7. Cofimvaba (Origin), Port Elizabeth (Destination) ecbrcud122(3100393100NP10047009)From Cofimvaba taxi rank join T61 and N6 to Cathcart, Seymour, Fort Beafort, Grahamstown join N2 to Port Elizabeth and return on the same route with passengers.
- 7.1.1.8. Cofimvaba Taxi Rank (Origin), Middelburg MP (Destination) ecbrcud12215(3001E68100DN10235551)From Cofimvaba Taxi Rank join R61 via Queenstown pick at BP Garage via Jamestown, Aliwal North, Rouxville turn right R726 via Zastrom, Van Standerson, Wepener, Hobhouse, turn left to R709 via Thabanchu, join M8 Tweespruit, Lady Brand, clocoland, join R703 via Ficksburg, join R26 via Fouriesburg, Bethlehem, join M5 via Harrismith, turn left to Warden, join R34 via Vrede, join R546 via Standerton drop off at Temporary Rank, join R23 to Heidelberg, Nigel, join M17 via Springs, Delmas Taxi Rank drop off join M12 to Ogies Temporary Taxi Rank drop off join R545 to Kriel Taxi Rank drop off join R544 Emalahleni, Middelburg Taxi Rank drop off join N4 Secunda Taxi Rank drop off and pick up and return back to Cofimvaba and pick up from drop offs taxi Rank
- 7.1.1.9. Cofimvaba Taxi Rank (Origin), CARLETONVILLE MAIN TAXI RANK (Destination) ecbrcud12214(3001E610000M10222042)From Cofimvaba Taxi Rank, join R61 via Queenstown join N6, via Jamestown, Rouxville, Smithfield, Reddersburg, Church Street via Bloemfontein, turn right to Raymond Mhlaba Street, proceed to N1 pass Verkeerdevier, via Winberg, drop off at Total Garage, proceed straight via Venterburg, via Kroonstad, join R721 via Vredefort, proceed to Parys, join R53 via Potchefstroom, join R500 via Vanderbijlpark, proceed and join R59 via Vereeniging, drop off, proceed to Sebokeng, drop off, join N12 via Lenasia, drop off and proceed to Westonaria, drop off and proceed to Fochville, drop off proceed to Carletonville Taxi Rank drop off join R500 Randfontein drop off, join N14 via Roodepoort, drop off and back to Carletonville Taxi Rank load and return to Cofimvaba (load to all pick up points and authorized taxi ranks)
- 7.1.1.1 Cofimvaba Taxi Rank (Origin), Welkom (Destination) ecbrcud12213(3001E67100MF10222040)From Cofimvaba Taxi Rank join R61 via Queenstown, pick up at Rail Way Station, join N6 via Jamestown pick up at Caltex Garage, via Aliwal North, pick at Engine Garage, via Rouxville, Smithfield, Reddersburg, Church Street, drop off Majakathatha Taxi Rank join Havery Road drop off at Rail Way Station, pick up join Raymond Mhlaba, join N1 turn left to R30 via Brandfort, drop off via Theunissen drop off at the Garage via Virginia Taxi Rank drop off, join R73 at Welkom Mines drop off, Thabong drop off, Kutlwanong drop off, Seplas drop off, Welkom Taxi Rank drop off and pick up and return back the same route to Cofimvaba pick up from all drop off points.
- 7.1.1.1 Cofimvaba Taxi Rank (Origin), Rustenburg Taxi Rank(Rustenburg) (Destination) ecbrcud12212(3001E66000YJ10222039)From Cofimvaba Taxi Rank join R61 via Queenstown pick up at Train Station, via Jamestown, Aliwal North pick at Engine Garage, Rouxville, Smithfield, pass Riederburg, turn left take N1 via Bloemfontein, turn left join R30 via Brandfort, pass Theunissen, join R73 via Virginia Taxi Rank via Thabong, join R34 via Odendaalsrus, drop off at Taxi Rank via Bothaville, Orkney, drop off at Engine Garage via Kleksdorp Mines drop off, via Ventersdorp, via Derby turn left to R52 Rustenburg Mines, join M4 Marikana, via Brits, Bob Mines, Siza, Jabula, Ntabeni No. 6, No. 8, join R510 Northam drop off and return to Rustenburg Taxi Rank drop off and pick up from all drop offs and return back to Cofimvaba pick up from all Taxi Ranks.
- 7.1.1.1 Cofimvaba Taxi Rank (Origin), Cape Town Taxi Rank(Cape Town) (Destination) ecbrcud12211(3001E64000WB10222038)From Cofimvaba Taxi Rank join R61 via Queenstown pick up at BP Garage, join R67 via Sada, pick up and proceed to Seymour, Fort Beaufort, via Grahamstown, join N2 to Port Elizabeth, Humansdorp, Plettenberg Bay, Knysna, George, Moselbay, drop off and pick up via Hiddleburg, drop off via Swelendam drop off, join R60 to Robertson, drop off and pick up join N2 to Caledon, drop off, join R320 via Harimanus drop off via Hawston, join N2 to Board river via Grabouw, Somerset West, Firgrove to Cape Town allocated Taxi Rank drop off and load and return back pick up from all allocated Taxi Ranks to Cofimvaba Taxi Rank.
- 7.1.1.1 Cofimvaba Taxi Rank (Origin), JOHANNESBURG PARK CITY MAIN TAXI RANK (Destination) ecbrcud12210(3001E61001S010222036)From Cofimvaba Taxi Rank join R61 via Queenstown pick up and drop off then join N6 to Jamestown via Aliwal North, Rouxville, Smithfield, Redersburg, Bloemfontein, turn right to Hayer Road drop off in Bloemfontein Train Station, pick up, turn right and join Raymond Mhlaba Street, join N1 via Winburg, Ventersburg, Kroonstad, join Villiers Street to Johannesburg Park City Taxi Rank, drop off and load and return back the same route to

Cofimvaba Taxi Rank or from Cofimvaba join R61 to Ngcobo turn left then proceed to Cala, Elliot, Indwe, join R58 to Barkly East via Lady Gray, turn right to R392 via Herschel, join R726 to Zastrol, Van Standers, Wepener, Hope House, Ladybrand, Clocoland, Fixburg, join R26 via Fouriesburg, Bethlehem, Twelling, Villiers, join N3 via Hidleburg,Germiston, Bosburg, Albarton to Johannesburg Park Station Taxi Rank, drop off and load and return back the same route to Cofimvaba Taxi Rank

1) AOECCHLB16879 2) S MBULI 7105255818080	3) PO BOX 2117, KOMANI, QUEENSTOWN, 5322	
8	QUEENSTOWN UNCEDO TAXI ASSOCIATION	
<ol> <li>4) not available</li> <li>New OL</li> <li>6)</li> </ol>	5) 1 x 15 (Seating) Gazette Number: QTN202001 (20 Feb 2020)	

7.1.) Proposed List of Routes

7.1.1.) Minibus taxi-type service

- 7.1.1.1. Queenstown Taxi Rank (Origin), Umtata Main Rank (Destination) ecbrcchd1394(30012K30014B10219230)From Queenstown taxi rank along N6 join R61 via Cofimvaba, join Tsomo Road, via Ngqamakwe to Ndabakazi junction join N2 via Butterworth, Idutywa to Umtata taxi rank and back on the same route
- 7.1.1.2. Queenstown Taxi Rank (Origin), Bloemfontein (Destination) ecbrcchd1395(30012K71001G10219231)From Queenstown taxi rank along N6 via Jamestown, Aliwal Noth Rouxville ,Smithfield ,Reddersburg to Bloemfontein Bastioin Square taxi rank drop and pickup and return on the same route
- 7.1.1.3. Queenstown Taxi Rank (Origin), Durban Taxi Rank (Destination) ecbrcchd1392(30012K20018410219227)From Queenstown taxi rank along N6 join R396 via Lsdy Frere,Cala, join R56 via Elliot,Ugie, Maclear, Mt.Fletcher Matatiele, Cederville,Kokstad,join R56 via UMzimkhulu,Harding,Port Shepstone,Richmond and Durban,Brook street taxi rank drop and pickup and return on the same route
- 7.1.1.4. Queenstown Taxi Rank (Origin), Upington Taxi Rank (Destination) ecbrcchd1393(30012K9001BT10219229)From Queenstown taxi rank along N6 join R56 via Sterkstroom, Molteno, Steynsburg, middleburg, Colesburg, turn to Hannover, De-Aar, Brixtown, Prieska, Grobelaar Shoop to Uppington taxi rank or along N6 join R61 via Tarkastad, Cradock Middleburg, Colesburg to Uppington taxi rank and return on the same route
- 7.1.1.5. Queenstown (Origin), Queenstown (Destination) ecbrcchd108(3100HT3100HT00046119)From authorized Queenstown Rank, along Victoria Road to Mlungisi and return.
- 7.1.1.6. Queenstown (Origin), Ilinge (Queenstown) (Destination) ecbrcchd109(3100HT320AGM00046120)From authorized Queenstown rank, along N6 to Lessyton, Ezibeleni and Ilinge and return.
- 7.1.1.7. Queenstown (Origin), Port Elizabeth (Destination) ecbrcchd124(3100HT3100NP10046135)From authorized Queenstown Rank, along N6 to R61, along R61 to R67, along R67 via Whittlesea, join N2 via Grahamstown to authorized Port Elizabeth Rank and return.
- 7.1.1.8. Queenstown (Origin), George (Destination) ecbrcchd125(3100HT41006410046136)From authorized Queenstown Rank, along N6 to R61, along R61 to R67, along R67 via Whittlesea, join N2 via Grahamstown, Port Elizabeth and Knysna to authorized George Rank and return.
- 7.1.1.9. Queenstown (Origin), Steynsburg (Destination) ecbrcchd122(3100HT3100K310046133)From authorized Queenstown Rank, along N6, join R56 via Molteno to authorized Steynsburg Rank and return.
- 7.1.1.1 Queenstown (Origin), Burgersdorp (Destination) ecbrcchd123(3100HT31002C10046134)From authorized Queenstown Rank, along N6, join R56 to Molteno, along R397 to authorized Burgersdorp Rank and return.
- 7.1.1.1 Queenstown (Origin), Dordrecht (Destination) ecbrcchd120(3100HT31004H10046131)From authorized Queenstown Rank, along R392 to authorized Dordrecht Rank and return.
- 7.1.1.1 Queenstown (Origin), Sterkstroom (Destination) ecbrcchd121(3100HT3100K210046132)From authorized Queenstown Rank, along N6, join R56 to authorized Sterkstroom Rank and return.
- 7.1.1.1 Queenstown (Origin), East London (Destination) ecbrcchd118(3100HT31004U10046129)From authorized Queenstown Rank, along N6 via Stutterheim, join Northeast Expressway, along Fitzpatrick Road to authorized East London Rank and return.
- 7.1.1.1 Queenstown (Origin), Lady Frere (Destination) ecbrcchd119(3100HT3100BC10046130)From authorized Queenstown Rank, along N6, join R396 to authorized Lady Frere Rank and return.
- 7.1.1.1 Queenstown (Origin), King Williams Town (Destination) ecbrcchd116(3100HT31009P10046127)From authorized Queenstown Rank, along N6 to Stutterheim, join R346 to authorized King Williams Town Rank and return.

- 7.1.1.1 Queenstown (Origin), Mdantsane (East London) (Destination) ecbrcchd117(3100HT3204IW10046128)From authorized Queenstown Rank, along N6 to Stutterheim, join R346 to King Williams Town, along N2 to authorized Mdantsane Rank and return.
- 7.1.1.1 Queenstown (Origin), Tarkastad (Destination) ecbrcchd114(3100HT3100KJ10046125)From authorized Queenstown Rank, along R61 to Tarkastad and return.
- 7.1.1.1 Queenstown (Origin), Cradock (Destination) ecbrcchd115(3100HT31003H10046126)From authorized Queenstown Rank, along R61 via Tarkastad to Cradock and return.
- 7.1.1.1 Queenstown (Origin), Cofimvaba (Destination) ecbrcchd112(3100HT31003910046123)From authorized Queenstown Rank, along N6, join R61 to Cofimvaba Rank and return.
- 7.1.1.2 Queenstown (Origin), Butterworth (Destination) ecbrcchd113(3100HT31002F10046124)From authorized Queenstown Rank, along N6, along R61, join Tsomo Raod via Nqamakwe to Ndabakazi junction, join N2 to authorized Butterworth Rank and return.
- 7.1.1.2 Queenstown (Origin), Thornhill (Tsolwana Rural) (Destination) ecbrcchd110(3100HT3200IJ10046121)From authorized Queenstown Rank, along R61 to Thornhill Rank and return.
- 7.1.1.2 Queenstown (Origin), Whittlesea/Sada (Destination) ecbrcchd111(3100HT3100MO00046122)From authorized Queenstown Rank, along N6, join R67 to authorized Whittlesea Rank and return.
- 7.1.1.2 Queenstown Taxi Rank (Origin), Cala (Destination) ecbrcchd1390(30012K31002G10219225)From authorised Queenstown taxi rank along N6 join R396 via Lady Frere to Cala taxi rank Mtata road drop and pickup and return on the same route

7.1.1.2 Queenstown Taxi Rank (Origin), Cape Town Taxi Rank(Cape Town) (Destination) - ecbrcchd1391(30012K4000WB10219226)From authorised Queenstown taxi rank join R61 via Tarkastad,Cradock,join N9 via Graaf-Reinet,Aberdeen,turn right and join R61 via Beaufort West,join N1 via Laingsburg,Worcester, Wellington,Paarl,Durbanville,Milnerton,Kraaifontein,Kuilsriver,Stellenbosch,or via Fort Beaufort,Grahamstown,on N2,via Port Elizaneth,Humansdorp,Plettenbergbay,Swellendam,join Wilderness,Geoge,Mosselbay,riverdale,Heidelberg,Swellendam,join,R318 via Montagu,Robertson,Aston, Villiersdorp,Caledon,join N2 via Cansbaai, Hermanus, Grabouw,Somerset West,Strand,Ceres,Wellington,Bolalnd areas, Khayelitsha taxi rank drop and pickup,Nyanga taxi rank drop Phillip taxi rank drop,Langa taxi rank drop or join R367 via Molteno,Burgersdorp,Bethuli,join N1 via Richmond,Middleburg join N10 via Hannover,De Aar,Beaufort West to Cape Town Down Station drop and pickup and return on the same route or from ?Queenstown taxi rand alongN6 via Stutterhem join R346 to King Williamstown, along N2 via Port Elizabeth,Mosselbay and Mosselbay and Somerset West to Cape Town Down Station taxi rank drop and pickup and return on the same route

7.1.1.2 Queenstown Taxi Rank (Origin), Witbank (Destination) - ecbrcchd1396(30012K8100MX10219233)From Queenstown taxi rank, along N6 via Jamestown, Aliwal North, Rouxvile, join Smithfield, Reddersburg, Bloemfontein, drop and pickup at Baston Square taxi or join N8 via Kimberly, join N1 via Ventersburg, Kroonstad, or join R26 via Zastron, Wepener, join N1 via Ventersburg, Kroonstad, or join R26 via Zastron, Wepener, join R702 via Dewersdorp, or via Brandford, Theunissen, join R30 via Virginia, Welkom, Odendaalsrus, Bothaville, Orkney, Stillfontein, Klerksdorp, Ventersdorp, Rustenburg, or via Potchefstroom, Sasolburg, Sebokeng, Vanderbylpark, Litchenburg, Swartruggen, or take R26 via Hobhouse, LadyBrand, Ficksburg, Bethlehem, Harrismith, Vrede, Standerton, Ermelo, take N17, via Batplas, Barberton, Bethal, Secunda drop and pickup at Secunda taxi rank, join R35 via Middleburg, Nelsprui, or join R26 via Senekal, Petrustein, Helbron, Vereeniging, Meyerton, Alberton, Germiston, Boksburg, Benoni, Brakpan, Springs, Kempton Park, Tembisa, Sandton, Randburg, Krugersdorp, Roodepoort, Randfontein, Johannesburg, drop and pickup, at Park Station, Soweto, Bekkersdaal, Carltonvile, Rustenburg, Marikana, Brits, Garankuwa, Mabopane, Temba, Warmbath, Modimolle, Polokwane, Musina, or join N4 via Komatipoort to Witbank Ulda Road taxi rank drop and pickup and return on the same route

- 7.1.1.2 Queenstown (Origin), Durban CBD (Durban Metro) (Destination) ecbrcchd138(3100HT2206LS10046151)From authorized Queenstown Rank, along N6, along R61 via Cofimvaba to Umtata, along N2 via Qumbu and Mount Frere, bypassing Kokstad, along R56 via Umzimkulu and Pietermaritzburg, along N3 to authorized Durban Rank and return.
- 7.1.1.2 Queenstown (Origin), Umtata (Destination) ecbrcchd136(3100HT3100LI10046149)From authorized Queenstown Rank, along N6, along R61, join Tsomo Raod via Nqamakwe to Ndabakazi junction, join N2, join Tsomo Raod via Nqamakwe to Ndabakazi junction, join N2 via Butterworth to authorized Umtata Rank and return.
- 7.1.1.2 Queenstown (Origin), Umtata (Destination) ecbrcchd137(3100HT3100LI10046150)From authorized Queenstown Rank, along N6, along R61 via Cofimvaba and Engcobo to authorized Umtata Rank and return.
- 7.1.1.2 Queenstown (Origin), Johannesburg Other (Johannesburg South) (Destination) ecbrcchd134(3100HT12059J10046147)From authorized Queenstown Rank, along N6 via Aliwal North and Smithfield, join the N1 and bypass Bloemfontein, along N1 via Kroonstad and the Kroonval Toll Gate to authorized Johannesburg

Rank and return.

- 7.1.1.3 Queenstown (Origin), Johannesburg Other (Johannesburg South) (Destination) ecbrcchd135(3100HT12059J10046148)From authorized Queenstown Rank, along N6 via Aliwal North to Bloemfontein, along R30 via Theunissen and Orkney to Klerksdorp, along N12 via Potchefstroom to authorized Johannesburg Rank and return.
- 7.1.1.3 Queenstown (Origin), Sterkspruit (Destination) ecbrcchd132(3100HT3100K110046144)From authorized Queenstown Rank, along N6 via Jamestown to Aliwal North, along R58, along R392 via Herschel to authorized Sterkspruit Rank and return.
- 7.1.1.3 Queenstown (Origin), Welkom (Destination) ecbrcchd133(3100HT7100MF10046145)From authorized Queenstown Rank, along N6 via Aliwal North to Bloemfontein, along R30 via Theunissen to authorized Welkom Rank and return.
- 7.1.1.3 Queenstown (Origin), Cape Town CBD (City of Cape Town) (Destination) ecbrcchd130(3100HT4209SS10046142)From authorized Queenstown Rank, along N6, join R61 via Cradock, join N9 via Graaff-Reinet and Uniondale, join N12 to Geoge, along N2 via Mossel Bay and Somerset West to authorized Cape Town Rank and return.
- 7.1.1.3 Queenstown (Origin), Cape Town CBD (City of Cape Town) (Destination) ecbrcchd131(3100HT4209SS10046143)From authorized Queenstown Rank, along N6, join R61 via Cradock, join N9 to Aberdeen, along R61 to Beaufort West, along N1 via Laingsburg and Paarl to authorized Cape Town Rank and return.
- 7.1.1.3 Queenstown (Origin), Mosselbay (Destination) ecbrcchd128(3100HT4100EE10046140)From authorized Queenstown Rank, along N6, along R61 via Cradock, join N9, along N9 via Graaff Reinet and Uniondale, join N12, along N12 to George, along N2 to authorized Mosselbay Rank and return.
- 7.1.1.3 Queenstown (Origin), Cape Town CBD (City of Cape Town) (Destination) ecbrcchd129(3100HT4209SS10046141)From authorized Queenstown Rank, along N6, join R61, join R67 via Whittlesea, join N2 via Grahamstown and Somerset West to authorized Cape Town Rank and return.
- 7.1.1.3 Queenstown (Origin), George (Destination) ecbrcchd126(3100HT41006410046137)From authorized Queenstown Rank, along N6, along R61 via Cradock, join N9, along N9 via Graaff Reinet and Uniondale, join N12, along N12 to authorized George Rank and return.
- 7.1.1.3 Queenstown (Origin), Mosselbay (Destination) ecbrcchd127(3100HT4100EE10046139)From authorized Queenstown Rank, along N6 to R61, along R61 to R67, along R67 via Whittlesea, join N2 via Grahamstown, Port Elizabeth and George to authorized Mosselbay Rank and return.

1) AOECCHLB16896 2) GUNIKAYA FARRINGTON MZUKU	3) P.O. BOX 356, ENGCOBO, ENGCOBO, 5050 United	
5 6510107354088	Engcobo Taxi Association	
4) not available New OL	5) 1 x 15 (Seating)	
6)	Gazette Number: QTN202001 (20 Feb 2020)	

7.1.) Proposed List of Routes

7.1.1.) Minibus taxi-type service

- 7.1.1.1. Engcobo (Origin), Cape Town CBD (City of Cape Town) (Destination) ecbrcchd240(31005D4209SS10047012)From Ngcobo taxi rank join R61 to Umthatha via Mqanduli, join N2 to Idutywa, Butterworth, East London, King Williams'town, Grahamstown, Port Elizabeth, Cape Town and return.
- 7.1.1.2. Engcobo (Origin), JOHANNESBURG PARK CITY MAIN TAXI RANK (Destination) ecbrcchd2442(31005D1001S010200559)From Engcobo via Elliot, Barkly East, Lady Grey, Sterkspruit, Zastron, Wepener, Hobhouse, Tweespruit, Verkeerdevlei, join N1 via Lady Brand, Clocolan, Wellington, Senekal, Heilbron, Sasolburg, Vereeniging, Natalspruit, Germiston, Voslorus, Daveyton, Witbank or via Indwe, Dordrecht, Jamestown, Aliwal North, Rouxville, Smithfield, Redersburg, Bloemfontein, join N1 via Wynburg, Ventersburg, Kroonstad, Pretoria, Polokwane, or via Brandfort, Theunissen, Welkom, Virginia, Orkney, Klerksdorp, Ventersdorp, Rustenburg, Northern, Thabazimbi, Liphalele, or via Parys, Fochville Carletonville to Johannesburg and return either way
- 7.1.1.3. Engcobo (Origin), Paarl (Destination) ecbrcchd239(31005D4100GH10047011)From Ngcobo taxi rank join R61 to Tsomo, Cofimvaba, Queenstown, Tarkatad, Cradock, Graafreinet, Arbedeen, Beaufort West, Lynsburg, Toiseriver, Wocester, Paarl and return
- 7.1.1.4. Engcobo (Origin), Durban Taxi Rank (Destination) ecbrcchd2440(31005D20018410200557)From Engcobo Taxi Rang towards Mqanduli via Idutywa, Port St Johns, Lusikisiki, Flagstaff, Bizana, Port Edward or via Bulwa, Underberg, Bethlehem, Villiers, Standerton or towards Umtata via Tsolo Qumbu, Mount Frere, Mount Ayliff, Kokstad, Umzimkulu, Ixopo, Pietermaritzburg or via Portshepston to Durban and return either way.

- 7.1.1.5. Engcobo (Origin), Cape Town Taxi Rank(Cape Town) (Destination) ecbrcchd2441(31005D4000WB10200558)From Engcobo Taxi Rank via Tsomo, Cofimvaba, Queenstown, take R61 via Tarkastad, Cradock join Graaff-Reinet, Aberdeen, Bloemfontein, Leeu-Gamka, Laingsburg, Toiseriver, Worcester, Paarl take N6 via Cathcart, Stutterheim, King William's Town, East London, Port Alfred, Alexandria, or join R67 via Whittlesea, Fort Beaufort, Grahamstown, join N2 via Port Elizabeth, Humansdorp, Plettenberg bay, Knysna, Wilderness, George, Mosselbay, Riversdale, Heideberg, Swellendam via Montagu or join R72 via Durbanville, Bellville, Milnerton, Kraaifontein, Kuilsriver, Stellenbosch join N2 via Caledon, Campsbay, Grabouw, Somerset west, Strand or join R397 via Molteno, Burgersdorp, Bethuli, Steynsberg, Middleburg or join N9 via Willowmore, Uniondale join N12 via Oudtshoorn, join R62 via Ladysmith, via Ceres, Wellington, Boland area, Khayelitsha, Nyanga, Phillipi, Langa to Cape Town and return either way.
- 7.1.1.6. Engcobo (Origin), Kokstad (Destination) ecbrcchd238(31005D21009Z10047010)Passengers and their personal effects from Ngcobo join R61 to Umthatha join N2 to Tsolo, Qumbu, Mt'Frere, Mt' Ayliff, Kokstad, Mgababa and return
- 7.1.1.7. Engcobo (Origin), Bizana (Destination) ecbrcchd241(31005D31001F10047013)From Ngcobo taxi rank join R61 to Umthatha Lebode, Ngqeleni, Port St Johns, Flagstaff, Bizana and return
- 7.1.1.8. Engcobo (Origin), Pietermaritzburg (PMB/Msunduzi) (Destination) ecbrcchd243(31005D22068T10047015)From Ngcobo taxi rank join R61 to Umthatha join N2 to Umzimkhulu join R56 to Matatiele, Mt'Fletcher, Ixhopo, Richmond, Pietermaritzburg and return
- 7.1.1.9. Engcobo (Origin), Pretoria (Destination) ecbrcchd242(31005D1100HM10047014)From Ngcobo taxi rank join N1 to Bloemfontein, Germiston, Johannesburg, Pretoria and return.
- 7.1.1.1 Engcobo (Origin), Welkom (Via Point 1), Rustenburg (Via Point 2), Klerksdorp (Destination) ecbrcchd244(31005D61009S10047016)From Ngcobo taxi rank join R30 to Welkom, Rusternburg, Klerksdorp and return on the same route

3) 2589 TELLY ROAD, GERMISON, EKURHULENI, 1853

Gazette Number: QTN202001 (20 Feb 2020)

Xalanga Taxi Association

5) 1 x 13 (Seating)

1) AOECCHLB16896 2) M Mndini 7004115723087 7

4) not available New OL

6)

7.1.) Proposed List of Routes

7.1.1.) Minibus taxi-type service

- 7.1.1.1. Cala (Origin), Elliot (Destination) ecbrcchd226(31002G31005400046249)From Cala Rank, along R396 to Elliot Rank and return.
- 7.1.1.2. Cala (Origin), Cala (Destination) ecbrcchd227(31002G31002G00046250)From Cala Rank to Askeaton, Indwana, Seplana, Zuphaphasi, Manzimahle, Langanci, Mthingwevu, Taleni, Nbenge, Nyalasa, Sifondile, Mceula, Zikhonwane, Lafuta, Tsengiwe, Ncora, Mbewula, Manzimdaka, Mnxe, Mgwalana, Rabers and Endwana.
- 7.1.1.3. Cala (Origin), Cofimvaba (Destination) ecbrcchd228(31002G31003910046251)From Cala Rank, along R396, join unmarked gravel road, along R61 to Cofimvaba Rank and return.
- 7.1.1.4. Cala (Origin), Tsomo (Destination) ecbrcchd229(31002G3100L210046252)From Cala Rank, along unmarked road, join R61 to Tsomo and return.
- 7.1.1.5. Cala (Origin), Engcobo (Destination) ecbrcchd230(31002G31005D10046259)From Cala Rank, along R396, join unmarked road via Cala Pass to Engcobo and return.
- 7.1.1.6. Cala (Origin), Lady Frere (Destination) ecbrcchd231(31002G3100BC10046260)From Cala Rank, along R396 to Lady Frere Rank and return.
- 7.1.1.7. Cala (Origin), Indwe (Destination) ecbrcchd232(31002G31008I10046261)From Cala Rank, along R396, join secondary road to Indwe Rank and return.
- 7.1.1.8. Cala (Origin), Dordrecht (Destination) ecbrcchd233(31002G31004H10046262)From Cala Rank, along R396, join secondary road to Indwe, along R56 to Dordrecht Rank and return.
- 7.1.1.9. Cala (Origin), Cape Town CBD (City of Cape Town) (Destination) ecbrcchd234(31002G4209SS10046263)From Cala Rank, along R396 to Queenstown, along N6 via Stutterheim, join R346 to King Williams Town, along N2 via Port Elizabeth, Mosselbay and Somerset West to authorized Cape Town Rank and return.
- 7.1.1.1 Cala (Origin), Cape Town CBD (City of Cape Town) (Destination) ecbrcchd235(31002G4209SS10046264)From Cala Rank, along R396 to Queenstown, along N6, along R61 via Cradock, join N9 to Aberdeen, along R61 to Beaufort West, along N1 via Laingsburg and Paarl to authorized Cape Town Rank and return.

- 7.1.1.1 Cala (Origin), Johannesburg Other (Johannesburg South) (Destination) ecbrcchd236(31002G12059J10046265)From Cala Rank, along R396 to Elliot, along R58 via Barkley East to Aliwal North, along N6, join N1 bypassing Bloemfontein via Kroonstad and Vanderbijlpark to authorized Johannesburg Rank and return.
- 7.1.1.1 Cala (Origin), Johannesburg Other (Johannesburg South) (Destination) ecbrcchd237(31002G12059J10046266)From Cala Rank, along R396 to Elliot, along R58 via Barkley East to Aliwal North, along N6 to Bloemfontein, along R30 via Theunissen and Orkney to Klerksdorp, along N12 via Potchefstroom to authorized Johannesburg Rank and return.
- 7.1.1.1 Cala Taxi Rank (Origin), Cape Town Taxi Rank(Cape Town) (Destination) ecbkrcchd0239(3001DW4000WB10201444)From Cala Taxi Rank via Lady Frere join R396 via Queenstown, take R61 via Tarkastad, Cradock, join N9 via Graaff-Reinet, Aberdeen or join N6 via Cathcart, Stutterheim, King William's Town, East London, Port Alfred, Alexandria or take R67 via Whittlesea, Fortbeaufort, Grahamstown, join N2 via Port Elizabeth, Humansdorp, Plettenberg bay, Knysna, Wilderness, George, Mosselbay, Riversdale, Heideberg, Swellendam, Montagu or join R72 via Durbanville, Bellville, Milnerton, Kraaifontein, Kuilsriver, Stellenbosch or join R318 via Molteno, Burgersdorp, Bethuli, join R56 via Steynsburg, Middleburg, De Aar, Britstown, Upington, Springbok, Malmasberry, Houtbay, Simonstown, or join N9 via Aberdeen, Willmore, Uniondale, join N12 via Oudtshoorn, join R62 via Ladysmith or via Ceres, Wellington, Boland Areas, Khayelitsha, Nyanga, Phillipi, Langa to Cape Town and return either way.
- 7.1.1.1 Cala Taxi Rank (Origin), MESSINA TAXI RANK (Destination) ecbrcchd0238(3001DW5001CQ10201441)From Cala Taxi Rank along R396 via Elliot, via Barkley East, Aliwal North, or via Indwe, Dordrecht, Jamestown, Rouxville, Smithfield, Redersburg, Bloemfontein, or join N8 via Kimberley, join N1 via Ventersburg, Kroonstad, or join R392 via Herschel, Sterkspruit, or join R26 via Zastron, Wepener, join R07 via Senekal, Petrustein, Helbrow, Vereeniging, Meyerton, Alberton, Germiston, Boksburg, Benoni, Brakpan, Springs, Kemptonpark, Tembisa, Sandton, Randburg, Krugersdorp, Randfontein, Johannesburg, Soweto, Westonaria, Carletonville, Rustenburg or join R30 via Virginia, Welkom, Odendaalsrus, Bothaville, Orkney, Stilfontein, Klerksdorp, Potchefstroom, Sasolburg, Sebokeng, Vanderbeilpark, Lichtenburg, Swartruggens, Pretoria or join R26 via Lady Brand, Ficksburg, Fouriesburg, Bethlehem, Harrismith, Vrede, Standerton, Ermelo, join N17 via Bethal, Secunda, Middleburg, join N4 via Komartipoort, or join R302 via Ugie, Maclear, Mount Fletcher, Matatiele, Kokstad, or join R61 via Cofimvaba, Engcobo, Umtata or join R409 via Tsomo, join N2 via Butterworth, Idutywa, Tsolo, Qumbu or join R56 towards Umzimkulu, Harding, Portshepston, Richmond, Durban, Richardsbay, Howick, Escourt, Ladysmith, or via Marikana, Brits, Garankuwa, Mabopane, Themba, Wambath, Modimolle, Polokwane to Musina and return either way.
- 1) AOECCHLB16897 2) MAVIS NODINWA KENTE 6 6705190595080
- 4) not available New OL

6)

7.1.) Proposed List of Routes

- 7.1.1.) Minibus taxi-type service
- 7.1.1.1. Engcobo (Origin), Kokstad (Destination) ecbrcchd238(31005D21009Z10047010)Passengers and their personal effects from Ngcobo join R61 to Umthatha join N2 to Tsolo, Qumbu, Mt'Frere, Mt' Ayliff, Kokstad, Mgababa and return

3) P.O. BOX 04, ENGCOBO, ENGCOBO, 5050 United

Gazette Number: QTN202001 (20 Feb 2020)

Engcobo Taxi Association

5) 1 x 14 (Seating)

- 7.1.1.2. Engcobo (Origin), Paarl (Destination) ecbrcchd239(31005D4100GH10047011)From Ngcobo taxi rank join R61 to Tsomo, Cofimvaba, Queenstown, Tarkatad, Cradock, Graafreinet, Arbedeen, Beaufort West, Lynsburg, Toiseriver, Wocester, Paarl and return
- 7.1.1.3. Engcobo (Origin), Cape Town Taxi Rank(Cape Town) (Destination) ecbrcchd2441(31005D4000WB10200558)From Engcobo Taxi Rank via Tsomo, Cofimvaba, Queenstown, take R61 via Tarkastad, Cradock join Graaff-Reinet, Aberdeen, Bloemfontein, Leeu-Gamka, Laingsburg, Toiseriver, Worcester, Paarl take N6 via Cathcart, Stutterheim, King William's Town, East London, Port Alfred, Alexandria, or join R67 via Whittlesea, Fort Beaufort, Grahamstown, join N2 via Port Elizabeth, Humansdorp, Plettenberg bay, Knysna, Wilderness, George, Mosselbay, Riversdale, Heideberg, Swellendam via Montagu or join R72 via Durbanville, Bellville, Milnerton, Kraaifontein, Kuilsriver, Stellenbosch join N2 via Caledon, Campsbay, Grabouw, Somerset west, Strand or join R397 via Molteno, Burgersdorp, Bethuli, Steynsberg, Middleburg or join N9 via Willowmore, Uniondale join N12 via Oudtshoorn, join R62 via Ladysmith, via Ceres, Wellington, Boland area, Khayelitsha, Nyanga, Phillipi, Langa to Cape Town and return either way.
- 7.1.1.4. Engcobo (Origin), JOHANNESBURG PARK CITY MAIN TAXI RANK (Destination) ecbrcchd2442(31005D1001S010200559)From Engcobo via Elliot, Barkly East, Lady Grey, Sterkspruit, Zastron, Wepener, Hobhouse, Tweespruit, Verkeerdevlei, join N1 via Lady Brand, Clocolan, Wellington, Senekal, Heilbron, Sasolburg, Vereeniging, Natalspruit, Germiston, Voslorus, Daveyton, Witbank or via Indwe, Dordrecht, Jamestown, Aliwal North, Rouxville, Smithfield, Redersburg, Bloemfontein, join N1 via Wynburg, Ventersburg, Kroonstad, Pretoria, Polokwane, or via Brandfort, Theunissen, Welkom, Virginia, Orkney, Klerksdorp, Ventersdorp, Rustenburg, Northern, Thabazimbi, Liphalele, or via Parys, Fochville Carletonville to Johannesburg and return either way
- 7.1.1.5. Engcobo (Origin), Cape Town CBD (City of Cape Town) (Destination) ecbrcchd240(31005D4209SS10047012)From Ngcobo taxi rank join R61 to Umthatha via Mqanduli, join N2 to Idutywa, Butterworth, East London, King Williams'town, Grahamstown, Port Elizabeth, Cape Town and return.

- 7.1.1.6. Engcobo (Origin), Bizana (Destination) ecbrcchd241(31005D31001F10047013)From Ngcobo taxi rank join R61 to Umthatha Lebode, Ngqeleni, Port St Johns, Flagstaff, Bizana and return
- 7.1.1.7. Engcobo (Origin), Durban Taxi Rank (Destination) ecbrcchd2440(31005D20018410200557)From Engcobo Taxi Rang towards Mqanduli via Idutywa, Port St Johns, Lusikisiki, Flagstaff, Bizana, Port Edward or via Bulwa, Underberg, Bethlehem, Villiers, Standerton or towards Umtata via Tsolo Qumbu, Mount Frere, Mount Ayliff, Kokstad, Umzimkulu, Ixopo, Pietermaritzburg or via Portshepston to Durban and return either way.
- 7.1.1.8. Engcobo (Origin), Welkom (Via Point 1), Rustenburg (Via Point 2), Klerksdorp (Destination) ecbrcchd244(31005D61009S10047016)From Ngcobo taxi rank join R30 to Welkom, Rusternburg, Klerksdorp and return on the same route
- 7.1.1.9. Engcobo (Origin), Pretoria (Destination) ecbrcchd242(31005D1100HM10047014)From Ngcobo taxi rank join N1 to Bloemfontein, Germiston, Johannesburg, Pretoria and return.
- 7.1.1.1 Engcobo (Origin), Pietermaritzburg (PMB/Msunduzi) (Destination) ecbrcchd243(31005D22068T10047015)From Ngcobo taxi rank join R61 to Umthatha join N2 to Umzimkhulu join R56 to Matatiele, Mt'Fletcher, Ixhopo, Richmond, Pietermaritzburg and return

1) AOECCHLB16898 2) . NOLUKHANYO TRADING ENTERPRISSE P.O BOX 463, COFIMVABA, 5380 7 1202000240004					
4) not a	vailable	New OL	5) 1 x 15 (Seating)		
6)			Gazette Number:	QTN202001 (20 Feb 2020)	
,	oposed List of Educational T				
7.1.1.1.	<ol> <li>Cofimvaba AA (Cofimvaba) (Origin), Cofimvaba AA (Cofimvaba) (Destination) - ecbrcchdedu1005(1204IA1204IA00335165)The conveyance of leaners and their personal effect from Evenkileni (iNtsika Rural) to Sabatha S.S. and return with the same route</li> </ol>				
7.1.1.2.	<ol> <li>Tsomo (Origin), Tsomo (Destination) - ecbrcchdchar004(3100L23100L200132882)The conveyence of persons and their personal effects on pre-arranged trips from Ntsika yethu municipality to points within RSA and return back</li> </ol>				
7.1.2.)	Charter servic	e			
7.1.2.1.		n), Tsomo (Destination) - ecbrcchdchar004 cts on pre-arranged trips from Ntsika yethu		32882)The conveyence of persons and their ts within RSA and return back	
1) AOE	CCHLB16913	2) VANTYU JOHNSON MFAMA	3) P.O. BOX 85, W	/HITTLESEA, WHITTLESEA, 5360	
0		4810155712084	HEWU TAXI AS		
4) not a 6)	ivailable	New OL	5) 1 x 15 (Seating) Gazette Number:	QTN202001 (20 Feb 2020)	
7.1.) Pr	oposed List of	Routes			
7.1.1.)	Minibus taxi-ty	pe service			
7.1.1.1.	7.1.1.1. Whittlesea (Hewu) (Origin), Rustenburg Taxi Rank(Rustenburg) (Destination) - ecbrcchd0011(3001DS6000YJ10190050)From Whittlesea taxi rank to Rustenburg taking R67 towards Queenstown, via Queenstion along N6 towards Jamestown, via Jamestown, Alwal North, Rouxville, along R28 towards Wepenaar, via Wepenaar, Houbhouse, Ladybrandt, Ficksburg, Clocolan, Bethelehem, Waden, Frede, Standerton, Bethalie, Emerlo, Caroline, Nelspruit, Middleberg, Secunda, Witbank, Polokwana or along N6 via Smithfield, Reddersburg, Bloemfontein, join N1 towards Kroonstad via Brandford, Theunesson, Virginia, Welkom, Bothaville, Oddendaalsrust, Klerksdorp, Johannesburg, Pretoria, Orkney, Ventersdorp, Debby to Rustenburg and return either way on the same routes				
7.1.1.2.	2. Whittlesea (Hewu) (Origin), Cape Town Taxi Rank(Cape Town) (Destination) - ecbrcchd0012(3001DS4000WB10190052)From Whittlesea to Cape Town along R67 via Queenstown, Sterkstroom, Molteno, Burgesdorp, Venterstad, Colesburg, Middleburg Cape, or along R61 via Tarkastad, Cradock, Graaf-Reinet, Aberdeen, Willowmore, George, Oudtshoorn, Uniondale, Mosselbay, Riversdale, Stellenbosch, Strand or Beaufort West, Wocerster, Robertson, Paarl, Belville, Khayelitsha, Phillipi, Nyanga, Langa to Cape Town and return either way on the same routes				
7.1.1.3.				(3001DS20018410201389)From Whittlesea o, join R61 via Cofimvaba, Engcobo, Umtata,	

Tsomo, Ngqamakwe, Ndabakazi, join N2 via Butterworth, Idutywa, Tsolo, Qumbu, Mount Frere, Mount Ayliff, Kokstad, join R56 via Umzimkhulu, Harding, Port Shepstone, Umzinto, Ixopo, Amanzimtoti, Isipingo, Umlazi, via Richmnond, Pietermaritzburg to Durban and return either way on the same route.

- 7.1.1.4. Whittlesea (Hewu) (Origin), MESSINA TAXI RANK (Destination) ecbrcchd0022(3001DS5001CQ10201391)From Whittlesea Taxi Rank join R67 via Queenstown, join N6 via Jamestown, Aliwal North, Rouxville, Smithfield, Reddersburg, Bloemfontein, join N1 via Ventersburg, Kroonstad, or join R26 via Zastron, Wepener, join R702 via Dewetsdorp, or via Bramfort, Theunissen, join R30 via Virginia, Welkom, Odendaalsrus, Bothaville, Orkney, Stifontein, Klerksdorp, Ventersdorp, Rustenburg, or via Potchefstroom, Sasolburg, Sebokeng, Vanderbylpark, Lichtenburg, Swartruggens, or take R26 via Hobhouse, Ladybrand, Fickburg, Foriesburg, Bethlehem, Harrismith, Vrede, Standerton, Ermelo, take N17 via Batplas, Barberton, Bethal, Secunda, join R35 via Middelburg, Nelspruit, or join R26 via Hobhouse, Tweespruit, join R707 via Senekal, Petrustein, Helbron, Vereenging, Meyerton, Alberton, Germiston, Boksburg, Benoni, Brakpan, Springs, Kempton Park, Tembias, Sandton, Randburg, Krugersdorp, Roodepoort, Randfontein, Johannesburg, Soweto, Westonaria, Carletonville, Rustenburg, Marikana, Britz, Garankuwa, Mabopane, Themba, Wambath, Modimolle, Polokwane, to Musina and return either way on the same route.
- 7.1.1.5. Whittlesea (Hewu) (Origin), Cape Town Taxi Rank(Cape Town) (Destination)
  - ecbrcchd0023(3001DS4000WB10201392)From Whittlesea Taxi Rank via Queenstown join R61 via Tarkastad, Cradock, join N9 via Graaff-Reinet, Aberdeen, turn right and join R61 via Beaufort West, join N1 via Laingsburg, Worcester, Wellington, Paarl, Durbanville, Milnerton, Kraaifontein, Kuilsriver, Stellenbosch, or via Fort Beaufort, Grahamstown, join N2 via Port Elizabeth, Humansdorp, Plettenbergbay, Knysna, Wilderness, George, Mosselbay, Riversdale, Heidelberg, Swellendam, join R318 via Montagu, Robertson, Ashton, Villersdorp, Caledon, join N2 via Cansbaai, Hermanus, Grabouw, Somerset West, Strand, Ceres, Wellington, Boland Areas, Khayelitsha, Nyanga, Phillipi, Langa, or join R397 via Molteno, Burgersdorp, Bethuli, join N1 via Richmond, Middleburg, join N10 via Hannover, join N1 via Richmond, De Aar, Beaufort West to Cape Town and return either way on the same route.
- 7.1.1.6. Whittlesea/Sada (Origin), Whittlesea/Sada (Destination) ecbrcchd011(3100MO3100MO00045989)From authorized Whittlesea Rank, along R67 to Lambo, McBride, Mkula, Kamastone, Didimana, Gonshini, Sada, Dyamala, Engojimi, Enbekweni, Qxton, Yonda, Zweledinga, Hakney, Muswa, Echibini and Eardley and return.
- 7.1.1.7. Whittlesea/Sada (Origin), Queenstown (Destination) ecbrcchd012(3100MO3100HT00045990)From authorized Whittlesea Rank, along R67, join R61 to authorized Queenstown Rank and return.
- 7.1.1.8. Whittlesea/Sada (Origin), King Williams Town (Destination) ecbrcchd013(3100MO31009P10045991)From authorized Whittlesea Rank, along R67, join R345 to Cathcart, along N6 to Stutterheim, along R346 to authorized King Williams Town Rank and return.
- 7.1.1.9. Whittlesea/Sada (Origin), King Williams Town (Destination) ecbrcchd014(3100MO31009P10045992)From authorized Whittlesea Rank, along R67 to Fort Beaufort, along R63 via Alice to authorized King Williams Town Rank and return.
- 7.1.1.1 Whittlesea/Sada (Origin), Johannesburg Other (Johannesburg South) (Destination) ecbrcchd015(3100MO12059J10045993)From authorized Whittlesea Rank, along R67, join R61 to Queenstown, along N6 via Aliwal North and Smithfield, join the N1 and bypass Bloemfontein, along N1 via Kroonstad and the Kroonval Toll Gate to authorized Johannesburg Rank and return.
- 7.1.1.1 Whittlesea/Sada (Origin), Port Elizabeth (Destination) ecbrcchd016(3100MO3100NP10045994)From authorized Whittlesea Rank, along R67 via Fort Beaufort, join N2 via Grahamstown to authorized Port Elizabeth Rank and return.
- 7.1.1.1 Whittlesea/Sada (Origin), Mosselbay (Destination) ecbrcchd017(3100MO4100EE10045995)From authorized Whittlesea Rank, along R67 via Fort Beaufort, join N2 via Grahamstown, Port Elizabeth and George to authorized Mosselbay Rank and return.
- 7.1.1.1 Whittlesea/Sada (Origin), Cape Town CBD (City of Cape Town) (Destination) ecbrcchd018(3100MO4209SS10045996)From authorized Whittlesea Rank, along R67 via Fort Beaufort, join N2 via Grahamstown, Port Elizabeth, Mosselbay and Somerset West to authorized Cape Town Rank and return.
- 7.1.1.1 Whittlesea/Sada (Origin), Cape Town CBD (City of Cape Town) (Destination) ecbrcchd019(3100MO4209SS10045997)From authorized Whittlesea Rank, along R67, join R61, along R61 via Cradock, join N9 to Aberdeen, along R61 to Beaufort West, along N1 via Laingsburg and Paarl to authorized Cape Town Rank and return.

1) AOECCHLB16130 2) MTHUZIMELE GOJO 8101015642083 3) 1203 MASHIBINI STREET, ZONE 1 EZIBELENI, QUEENSTOWN, 5320 QUEENSTOWN UNCEDO TAXI ASSOCIATION 4) not available New OL 5) 1 x 15 (Seating) Gazette Number: QTN202001 (20 Feb 2020) 6) 7.1.) Proposed List of Routes 7.1.1.) Minibus taxi-type service 7.1.1.1. Queenstown (Origin), Sterkstroom (Destination) - ecbrcchd121(3100HT3100K210046132) From authorized Queenstown Rank, along N6, join R56 to authorized Sterkstroom Rank and return. 7.1.1.2. Queenstown (Origin), Dordrecht (Destination) - ecbrcchd120(3100HT31004H10046131)From authorized Queenstown Rank, along R392 to authorized Dordrecht Rank and return. 7.1.1.3. Queenstown (Origin), Lady Frere (Destination) - ecbrcchd119(3100HT3100BC10046130)From authorized Queenstown Rank, along N6, join R396 to authorized Lady Frere Rank and return. 7.1.1.4. Queenstown (Origin), East London (Destination) - ecbrcchd118(3100HT31004U10046129)From authorized Queenstown Rank, along N6 via Stutterheim, join Northeast Expressway, along Fitzpatrick Road to authorized East London Rank and return 7.1.1.5. Queenstown (Origin), Mdantsane (East London) (Destination) - ecbrcchd117(3100HT3204IW10046128)From authorized Queenstown Rank, along N6 to Stutterheim, join R346 to King Williams Town, along N2 to authorized Mdantsane Rank and return. 7.1.1.6. Queenstown (Origin), King Williams Town (Destination) - ecbrcchd116(3100HT31009P10046127)From authorized Queenstown Rank, along N6 to Stutterheim, join R346 to authorized King Williams Town Rank and return. 7.1.1.7. Queenstown (Origin), Cradock (Destination) - ecbrcchd115(3100HT31003H10046126)From authorized Queenstown Rank, along R61 via Tarkastad to Cradock and return. 7.1.1.8. Queenstown (Origin), Tarkastad (Destination) - ecbrcchd114(3100HT3100KJ10046125)From authorized Queenstown Rank, along R61 to Tarkastad and return. 7.1.1.9. Queenstown (Origin), Butterworth (Destination) - ecbrcchd113(3100HT31002F10046124) From authorized Queenstown Rank, along N6, along R61, join Tsomo Raod via Ngamakwe to Ndabakazi junction, join N2 to authorized Butterworth Rank and return. 7.1.1.1 Queenstown (Origin), Cofimvaba (Destination) - ecbrcchd112(3100HT31003910046123)From authorized Queenstown Rank, along N6, join R61 to Cofimvaba Rank and return. Queenstown (Origin), Whittlesea/Sada (Destination) - ecbrcchd111(3100HT3100MO00046122)From authorized 7111 Queenstown Rank, along N6, join R67 to authorized Whittlesea Rank and return. 7.1.1.1 Queenstown (Origin), Thornhill (Tsolwana Rural) (Destination) - ecbrcchd110(3100HT3200IJ10046121)From authorized Queenstown Rank, along R61 to Thornhill Rank and return. Queenstown (Origin), Ilinge (Queenstown) (Destination) - ecbrcchd109(3100HT320AGM00046120)From authorized 7.1.1.1 Queenstown rank, along N6 to Lessyton, Ezibeleni and Ilinge and return. 7.1.1.1 Queenstown (Origin), Queenstown (Destination) - ecbrcchd108(3100HT3100HT00046119) From authorized Queenstown Rank, along Victoria Road to Mlungisi and return. Queenstown (Origin), George (Destination) - ecbrcchd126(3100HT41006410046137)From authorized Queenstown Rank, 7.1.1.1 along N6, along R61 via Cradock, join N9, along N9 via Graaff Reinet and Uniondale, join N12, along N12 to authorized George Rank and return. 7.1.1.1 Queenstown (Origin), George (Destination) - ecbrcchd125(3100HT41006410046136)From authorized Queenstown Rank, along N6 to R61, along R61 to R67, along R67 via Whittlesea, join N2 via Grahamstown, Port Elizabeth and Knysna to authorized George Rank and return. Queenstown (Origin), Port Elizabeth (Destination) - ecbrcchd124(3100HT3100NP10046135)From authorized 7.1.1.1 Queenstown Rank, along N6 to R61, along R61 to R67, along R67 via Whittlesea, join N2 via Grahamstown to authorized Port Elizabeth Rank and return. Queenstown (Origin), Burgersdorp (Destination) - ecbrcchd123(3100HT31002C10046134)From authorized Queenstown 7.1.1.1 Rank, along N6, join R56 to Molteno, along R397 to authorized Burgersdorp Rank and return.

- 7.1.1.1 Queenstown (Origin), Steynsburg (Destination) ecbrcchd122(3100HT3100K310046133)From authorized Queenstown Rank, along N6, join R56 via Molteno to authorized Steynsburg Rank and return.
- 7.1.1.2 Queenstown Taxi Rank (Origin), Cala (Destination) ecbrcchd1390(30012K31002G10219225)From authorised Queenstown taxi rank along N6 join R396 via Lady Frere to Cala taxi rank Mtata road drop and pickup and return on the same route

7.1.1.2 Queenstown Taxi Rank (Origin), Cape Town Taxi Rank(Cape Town) (Destination) ecbrcchd1391(30012K4000WB10219226)From authorised Queenstown taxi rank join R61 via Tarkastad,Cradock,join N9 via Graaf-Reinet,Aberdeen,turn right and join R61 via Beaufort West,join N1 via Laingsburg,Worcester, Wellington,Paarl,Durbanville,Milnerton,Kraaifontein,Kuilsriver,Stellenbosch,or via Fort Beaufort,Grahamstown,on N2,via Port Elizaneth,Humansdorp,Plettenbergbay,Swellendam,join Wilderness,Geoge,Mosselbay,riverdale,Heidelberg,Swellendam,join,R318 via Montagu,Robertson,Aston, Villiersdorp,Caledon,join N2 via Cansbaai, Hermanus, Grabouw,Somerset West,Strand,Ceres,Wellington,Bolalnd areas, Khayelitsha taxi rank drop and pickup,Nyanga taxi rank drop Phillip taxi rank drop,Langa taxi rank drop or join R367 via Molteno,Burgersdorp,Bethuli,join N1 via Richmond,Middleburg join N10 via Hannover,De Aar,Beaufort West to Cape Town Down Station drop and pickup and return on the same route or from ?Queenstown taxi rand alongN6 via Stutterhem join R346 to King Williamstown, along N2 via Port Elizabeth,Mosselbay and Mosselbay and Somerset West to Cape Town Down Station taxi rank drop and pickup and return on the same route

- 7.1.1.2 Queenstown Taxi Rank (Origin), Durban Taxi Rank (Destination) ecbrcchd1392(30012K20018410219227)From Queenstown taxi rank along N6 join R396 via Lsdy Frere,Cala, join R56 via Elliot,Ugie, Maclear, Mt.Fletcher Matatiele, Cederville,Kokstad,join R56 via UMzimkhulu,Harding,Port Shepstone,Richmond and Durban,Brook street taxi rank drop and pickup and return on the same route
- 7.1.1.2 Queenstown Taxi Rank (Origin), Upington Taxi Rank (Destination) ecbrcchd1393(30012K9001BT10219229)From Queenstown taxi rank along N6 join R56 via Sterkstroom, Molteno, Steynsburg, middleburg, Colesburg, turn to Hannover, De-Aar, Brixtown, Prieska, Grobelaar Shoop to Uppington taxi rank or along N6 join R61 via Tarkastad, Cradock Middleburg, Colesburg to Uppington taxi rank and return on the same route
- 7.1.1.2 Queenstown Taxi Rank (Origin), Umtata Main Rank (Destination) ecbrcchd1394(30012K30014B10219230)From Queenstown taxi rank along N6 join R61 via Cofimvaba, join Tsomo Road, via Ngqamakwe to Ndabakazi junction join N2 via Butterworth, Idutywa to Umtata taxi rank and back on the same route
- 7.1.1.2 Queenstown Taxi Rank (Origin), Bloemfontein (Destination) ecbrcchd1395(30012K71001G10219231)From Queenstown taxi rank along N6 via Jamestown, Aliwal Noth Rouxville ,Smithfield ,Reddersburg to Bloemfontein Bastioin Square taxi rank drop and pickup and return on the same route
- 7.1.1.2 Queenstown Taxi Rank (Origin), Witbank (Destination) ecbrcchd1396(30012K8100MX10219233)From Queenstown taxi rank,along N6 via Jamestown,Aliwal North,Rouxvile,join Smithfield,Reddersburg,Bloemfontein,drop and pickup at Baston Square taxi or join N8 via Kimberly,join N1 via Ventersburg,Kroonstad,or join R26 via Zastron,Wepener,join N1 via Ventersburg,Kroonstad,or join R26 via Zastron,Wepener,join R30 via Virginia,Welkom,Odendaalsrus,Bothaville,Orkney,Stillfontein,Klerksdorp,Ventersdorp,Rustenburg,or via Potchefstroom,Sasolburg,Sebokeng,Vanderbylpark,Litchenburg,Swartruggen,or take R26 via Hobhouse,LadyBrand,Ficksburg,Bethlehem,Harrismith,Vrede,Standerton,Ermelo,take N17,via Batplas,Barberton,Bethal,Secunda drop and pickup at Secunda taxi rank,join R35 via Middleburg,Nelsprui,or join R26 via,Hobhouse,Tweespruit, join R705 via Senekal,Petrustein,Helbron,Vereenging,Meyerton,Alberton,Germiston,Boksburg,Benoni, Brakpan,Springs,Kempton Park,Tembisa,Sandton,Randburg,Krugersdorp,Rodepoort,Randfontein,Johannesburg,drop and pickup,at Park Station,Soweto,Bekkersdaal,Carltonvile,Rustenburg,Marikana, Brits,Garankuwa,Mabopane,Temba,Warmbath,Modimolle, Polokwane,Musina,or join N4 via Komatipoort to Witbank Ulda Road taxi rank drop and pickup and return on the same route
- 7.1.1.2 Queenstown (Origin), Mosselbay (Destination) ecbrcchd127(3100HT4100EE10046139)From authorized Queenstown Rank, along N6 to R61, along R61 to R67, along R67 via Whittlesea, join N2 via Grahamstown, Port Elizabeth and George to authorized Mosselbay Rank and return.
- 7.1.1.2 Queenstown (Origin), Mosselbay (Destination) ecbrcchd128(3100HT4100EE10046140)From authorized Queenstown Rank, along N6, along R61 via Cradock, join N9, along N9 via Graaff Reinet and Uniondale, join N12, along N12 to George, along N2 to authorized Mosselbay Rank and return.
- 7.1.1.2 Queenstown (Origin), Cape Town CBD (City of Cape Town) (Destination) ecbrcchd129(3100HT4209SS10046141)From authorized Queenstown Rank, along N6, join R61, join R67 via Whittlesea, join N2 via Grahamstown and Somerset West to authorized Cape Town Rank and return.
- 7.1.1.3 Queenstown (Origin), Cape Town CBD (City of Cape Town) (Destination) ecbrcchd130(3100HT4209SS10046142)From authorized Queenstown Rank, along N6, join R61 via Cradock, join N9 via Graaff-Reinet and Uniondale, join N12 to Geoge, along N2 via Mossel Bay and Somerset West to authorized Cape Town Rank and return.

- 7.1.1.3 Queenstown (Origin), Cape Town CBD (City of Cape Town) (Destination) ecbrcchd131(3100HT4209SS10046143)From authorized Queenstown Rank, along N6, join R61 via Cradock, join N9 to Aberdeen, along R61 to Beaufort West, along N1 via Laingsburg and Paarl to authorized Cape Town Rank and return.
- 7.1.1.3 Queenstown (Origin), Sterkspruit (Destination) ecbrcchd132(3100HT3100K110046144)From authorized Queenstown Rank, along N6 via Jamestown to Aliwal North, along R58, along R392 via Herschel to authorized Sterkspruit Rank and return.
- 7.1.1.3 Queenstown (Origin), Welkom (Destination) ecbrcchd133(3100HT7100MF10046145)From authorized Queenstown Rank, along N6 via Aliwal North to Bloemfontein, along R30 via Theunissen to authorized Welkom Rank and return.
- 7.1.1.3 Queenstown (Origin), Johannesburg Other (Johannesburg South) (Destination) ecbrcchd134(3100HT12059J10046147)From authorized Queenstown Rank, along N6 via Aliwal North and Smithfield, join the N1 and bypass Bloemfontein, along N1 via Kroonstad and the Kroonval Toll Gate to authorized Johannesburg Rank and return.
- 7.1.1.3 Queenstown (Origin), Johannesburg Other (Johannesburg South) (Destination) ecbrcchd135(3100HT12059J10046148)From authorized Queenstown Rank, along N6 via Aliwal North to Bloemfontein, along R30 via Theunissen and Orkney to Klerksdorp, along N12 via Potchefstroom to authorized Johannesburg Rank and return.
- 7.1.1.3 Queenstown (Origin), Umtata (Destination) ecbrcchd136(3100HT3100LI10046149)From authorized Queenstown Rank, along N6, along R61, join Tsomo Raod via Nqamakwe to Ndabakazi junction, join N2, join Tsomo Raod via Nqamakwe to Ndabakazi junction, join N2 via Butterworth to authorized Umtata Rank and return.
- 7.1.1.3 Queenstown (Origin), Umtata (Destination) ecbrcchd137(3100HT3100LI10046150)From authorized Queenstown Rank, along N6, along R61 via Cofimvaba and Engcobo to authorized Umtata Rank and return.
- 7.1.1.3 Queenstown (Origin), Durban CBD (Durban Metro) (Destination) ecbrcchd138(3100HT2206LS10046151)From authorized Queenstown Rank, along N6, along R61 via Cofimvaba to Umtata, along N2 via Qumbu and Mount Frere, bypassing Kokstad, along R56 via Umzimkulu and Pietermaritzburg, along N3 to authorized Durban Rank and return.
- 1) AOECCHLB16130 2) YABO VIDO XALABILE 88012952960843) 687 LATOLA STREET, MOLTENO, MOLTENO, 5500 9 Molteno

 4) not available
 New OL
 5) 1 x 15 (Seating)

 6)
 Gazette Number:
 QTN202001 (20 Feb 2020)

7.1.) Proposed List of Routes

- 7.1.1.) Minibus taxi-type service
- 7.1.1.1. Molteno (Origin), Molteno (Destination) ecbrcchd073(3100E53100E500046055)From Molteno Rank/Railway Station to any point within the magisterial district of Molteno and return.
- 7.1.1.2. Molteno (Origin), Molteno (Destination) ecbrcchd074(3100E53100E500046056)From Molteno Rank to Nomonde (Mdantsane Section), Nkululeko, Old Township, Chris Hani, Phumlani, Khayamnandi, Phelandaba, "J" Section, "E" Section, "B" Section, Dennekruin and Graham Street and return.
- 7.1.1.3. Molteno (Origin), Queenstown (Destination) ecbrcchd075(3100E53100HT10046058)From Molteno Rank, along R56, join R397 via Sterkstroom, along N6 to authorized Queenstown Rank and return.
- 7.1.1.4. Molteno (Origin), Whittlesea/Sada (Destination) ecbrcchd076(3100E53100MO10046059)From Molteno Rank, along R56, join R397 via Sterkstroom, along N6 to Queenstown, along R61, join R67 to Whittlesea Rank and return.
- 7.1.1.5. Molteno (Origin), Sterkspruit (Destination) ecbrcchd077(3100E53100K110046060)From Molteno Rank, along R56, join N6 to Aliwal North, along R58, join R392 to authorized Sterkspruit Rank and return.
- 7.1.1.6. Molteno (Origin), Grahamstown (Destination) ecbrcchd078(3100E531006E10046061)From Molteno Rank, along R56, join R397 via Sterkstroom, along N6 to Queenstown, along R61, join R67 via Fort Beaufort, join N2 to authorized Grahamstown Rank and return.
- 7.1.1.7. Molteno (Origin), Port Elizabeth (Destination) ecbrcchd079(3100E53100NP10046062)From Molteno Rank, along R56 via Steynsburg, join R390 via Hofmeyr to Cradock, along N10 via Paterson, along N2 to authorized Port Elizabeth Rank and return.
- 7.1.1.8. Molteno (Origin), Plettenberg Bay Rural (Destination) ecbrcchd080(3100E54100H710046066)From Molteno Rank, along R56, join R397 via Sterkstroom, along N6 to Queenstown, along R61, join R67 via Fort Beaufort, join N2 via Port Elizabeth, join R340 to authorized Plettenberg Bay Rank and return.

- 7.1.1.9. Molteno (Origin), George (Destination) ecbrcchd081(3100E541006410046068)From Molteno Rank, along R56 via Steynsburg, along N9 via Graaff Reinet, join N12 to authorized George Rank and return.
- 7.1.1.1 Molteno (Origin), Mosselbay (Destination) ecbrcchd082(3100E54100EE10046069)From Molteno Rank, along R56 via Steynsburg, along N9 via Graaff Reinet, join N12 to George, along N2 to authorized Mossel Bay Rank and return.
- 7.1.1.1 Molteno (Origin), Cape Town CBD (City of Cape Town) (Destination) ecbrcchd083(3100E54209SS10046070)From Molteno Rank, along R56, join N9 via Graaff Reinet to Aberdeen, along R61 to Beaufort West, join N1 via Laingsburg and Paarl to authorized Cape Town Rank and return.
- 7.1.1.1 Molteno (Origin), Saldanha Bay Rural (Destination) ecbrcchd084(3100E54100IT10046071)From Molteno Rank, along R56, R397 via Sterkstroom, along N6 to Queenstown, along R61 via Cradock, along N9, join R398 via Middelburg, join N1 via Beaufort West to Paarl, join R44 via Wellington, along R46 and R45 via Malmesbury, join R27 to Saldanah Bay Rank and return.
- 7.1.1.1 Molteno (Origin), Bloemfontein (Destination) ecbrcchd085(3100E571001G10046072)From Molteno Rank, along R397 to Burgersdorp, along R58 to Aliwal North, along N6 via Rouxville to authorized Bloemfontein Rank and return.
- 7.1.1.1 Molteno (Origin), Kimberley (Destination) ecbrcchd086(3100E591009M10046073)From Molteno Rank, along R397 to Burgersdorp, along R58 to Aliwal North, along N6 via Rouxville to Bloemfontein, join R48 to authorized Kimberley Rank and return.
- 7.1.1.1 Molteno (Origin), Welkom (Destination) ecbrcchd087(3100E57100MF10046074)From Molteno Rank, along R397 to Burgersdorp, along R58 to Aliwal North, along N6 via Rouxville to Bloemfontein, along R30 via Virginia to authorized Welkom Rank and return.
- 7.1.1.1 Molteno (Origin), Rustenburg (Destination) ecbrcchd088(3100E56100IN10046075)From Molteno Rank, along R397 to Burgersdorp, along R58 to Aliwal North, along N6 via Rouxville to Bloemfontein, along R30 via Welkom and Klerksdorp and Ventersdorp to authorized Rustenburg Rank and return.
- 7.1.1.1 Molteno (Origin), Johannesburg Other (Johannesburg South) (Destination) ecbrcchd089(3100E512059J10046076)From Molteno Rank, along R397 to Burgersdorp, along R58 to Aliwal North, along N6 via Rouxville, join N1 bypassing Bloemfontein via Kroonstad and the Kroonvaal Toll Gate to authorized Johannesburg Rank and return.
- 7.1.1.1 Molteno (Origin), Umtata (Destination) ecbrcchd090(3100E53100L110046077)From Molteno Rank, along R56, along R397 via Sterkstroom, join N6 via Queenstown, join R61 via Engcobo to authorized Umtata Rank and return.
- 7.1.1.1 Molteno (Origin), Matatiele (Destination) ecbrcchd091(3100E52100D510046078)From Molteno Rank, along R56 via Dordrecht and Elliot to Matatiele Rank and return.
- 7.1.1.2 Molteno (Origin), Matatiele (Destination) ecbrcchd092(3100E52100D510046079)From Molteno Rank, along R56 via Dordrecht, along R396 via Maclear and Tsolo, join N2, along R56 via Kokstad to Matatiele Rank and return.
- 7.1.1.2 Molteno (Origin), Durban Metro (Destination) ecbrcchd093(3100E521004R10046080)From Molteno Rank, along R56 via Dordrecht, along R396 via Maclear and Tsolo, join N2 via Mount Frere, join R56 via Umzimkulu to Pietermaritzburg, along N3 to authorized Durban Rank and return.
- 7.1.1.2 Molteno (Origin), King Williams Town (Destination) ecbrcchd094(3100E531009P10046081)From Molteno Rank, along R56, join R397 via Sterkstroom, along N6 to Stutterheim, along R346 to authorized King Williams Town Rank and return.
- 7.1.1.2 Molteno (Origin), Mdantsane (East London) (Destination) ecbrcchd095(3100E53204IW10046082)From Molteno Rank, along R56, join R397 via Sterkstroom, along N6 to Stutterheim, along R346 to King Williams Town Rank, along N2 to Fort Jackson turn-off, along Mdantsane Access Road to authorized Mdantsane Rank and return.
- 7.1.1.2 Molteno (Origin), East London (Destination) ecbrcchd096(3100E531004U10046083)From Molteno Rank, along R56, join R397 via Sterkstroom, along N6 to Queenstown, along R61, join R67 to Fort Beaufort, along R63 to King Williams Town Rank, along N2 authorized East London Rank and return.
- 7.1.1.2 Molteno (Origin), East London (Destination) ecbrcchd097(3100E531004U10046084)From Molteno Rank, along R56, join R397 via Sterkstroom, along N6 via Queenstown and Stutterheim, join Northeast Expressway to authorized East London Rank and return.

1) AOECCHLB1613	12) MAWETU MAYONGO 6209056016083	3 3) 92 DUNN STREET, INDWE, INDWE, 5445 INDWE
1		TAXI ASSOCIATION
<ol><li>not available</li></ol>	New OL	5) 1 x 15 (Seating)
6)		Gazette Number: QTN202001 (20 Feb 2020)

7.1.) Proposed List of Routes

7.1.1.) Minibus taxi-type service

- 7.1.1.1. Indwe (Origin), Dordrecht (Destination) ecbrcchd038(31008I31004H00046016)From Indwe Rank, along R56, dropping off and picking up passengers at Farms, continue along R56 to Dordrecht Rank and return.
- 7.1.1.2. Indwe (Origin), Lady Frere (Destination) ecbrcchd039(31008I3100BC00046017)From Indwe Rank, along R56, dropping off and picking up passengers at Villages, join R396 to Villages, continue along R396 to Lady Frere Rank and return.
- 7.1.1.3. Indwe (Origin), Elliot (Destination) ecbrcchd040(31008l31005410046018)From Indwe Rank, along R56, dropping off and picking up passengers at Ida, continue along R56 to Elliot Rank and return.
- 7.1.1.4. Indwe (Origin), Cala (Destination) ecbrcchd041(31008I31002G10046019)From Indwe Rank, along R56, dropping off and picking up passengers at Villages, join R396 to Villages, continue along R396 to Cala Rank and return.
- 7.1.1.5. Indwe (Origin), Queenstown (Destination) ecbrcchd042(31008I3100HT10046020)From Indwe Rank, along R56, join R392, join R396 to authorized Queenstown Rank and return.
- 7.1.1.6. Indwe (Origin), Cape Town CBD (City of Cape Town) (Destination) ecbrcchd043(31008l4209SS10046021)From authorized indwe Rank, along R56 via Molteno to Middelburg, along R398 to N1, along N1 via Beaufort West and Laingsburg to authorized Cape Town Rank and return.
- 7.1.1.7. Indwe (Origin), Johannesburg Other (Johannesburg South) (Destination) ecbrcchd044(31008I12059J10046022)From authorized Indwe Rank, along R56, join N6 via Aliwal North and Smithfield, join the N1 and bypass Bloemfontein, along N1 via Kroonstad to authorized Johannesburg Rank and return.
- 7.1.1.8. Indwe (Origin), Durban Metro (Destination) ecbrcchd045(31008I21004R10046023)From authorized Indwe Rank, along R56 via Elliot, along R396 via Maclear and Tsolo, join N2 via Port Shepstone to authorized Durban Rank and return.
- 7.1.1.9. Indwe Taxi Rank (Origin), Indwe (Indwe) (Destination) ecbrcchd0049(30013C3202NR00201407)From Indwe Taxi Rank via Vukani Village, Guba Farms, Guba Hoek, Platkop, Machibeni, Mhlanga, Mgwalana, Lupapasi, Mceula, Hala No. 1 Hala No. 2, Ida Farms, and all surrounding farms and return back to Indwe Taxi Rank either way.
- 7.1.1.1 Indwe Taxi Rank (Origin), Durban Taxi Rank (Destination) ecbrcchd0048(30013C20018410201403)From Indwe Taxi Rank join R56 via Elliot, Ugie, Maclear, Mount Fletcher, Matatiele, Kokstad or towards Tsolo join N2 via Engcobo, Umtata, Qumbu, Mount Ayliff or towards UMzimkhulu, Harding, Port Shepstone, Richmond, Pietmaritzburg, join N3 to Durban Taxi Rank and return either way on the same route.
- 7.1.1.1 Indwe Taxi Rank (Origin), MESSINA TAXI RANK (Destination) ecbrcchd0047(30013C5001CQ10201400)From Indwe Taxi Rank join R56 via Dordrecht join N6 via Jamestown, Aliwal North, Rouxville, Smithfield, Redersburg, Bloemfontein join N1 via Ventersburg, Kroonstad, Johannesburg or join R56 via Elliot, Barkley East, turn right via Sterkspruit, Zastron, Wepener, Lady Brand, Dewetsdorp, Hobhouse, Tweespruit, Senekal, Petrustein, Helbron, Sasolburg, Vereeniging, Germiston, Meyerton, Alberton, Boksburg, Benoni, Brakpan, Springs, Kempton Park, Tembisa, Sandton, Randburg, Krugersdorp, Roodepoort, Randfontein, Soweto, Westonaria, Carletonville, Rustenburg, Marikana, Brits, Garankuwa, Mabopane, Themba, Modimolle or join R30 via Virginia, Welkom, Odendaalsrus, Bothaville, Orkney, Stilfontein, Klerksdorp, Potchefstroom, Sebokeng, Vanderbeilpark, Lichtenburg, Parys, Foschville, Evaton, Nigel, Springs or join R26 via Lady brand, Ficksburg, Fouriesburg, Bethlehem, Harrismith, Vrede, Standerton, Ermelo join N17 via Bethel, Secunda join R35 via Middleburg join N4 towards via Komatipoort to Musina and return either way on the same route.
- 7.1.1.1 Indwe Taxi Rank (Origin), Cape Town Taxi Rank(Cape Town) (Destination) ecbrcchd0046(30013C4000WB10201398)From Indwe Taxi Rank join R56 towards Dordrecht, Molteno, Steynsburg, Middleburg, join N10 via Hannover, join N1 via Richmond, Three Sisters, Beaufort West, Laingsburg, Worcester, Paarl or join N9 via Graaff-Reinet, Arbedeen or join R392 via Queenstown or join R61 via Tarkastad, Cradock or join R67 via Whittlesea, Fortbeaufort, Grahamstown, join N2 towards Port Elizabeth, Humansdorp, Plettenberg bay, Knysna, Wilderness, George, Mosselbay, Riversdale, Heidelberg, Swellendam, join R318 via Montagu, Robertson, Ashton, Villersdorp, Caledon, Cansbaai, Harmanus, Grabouw, Somerset West, Strand, Ceres, Boland Areas, Khayelitsha, Nyanga, Phillipi, Langa, Mfuleni, Mitchelsplain or join R56 via De Aar, Britstown, Prieska, Upington or join N7 via Malmasberry, Houtbay, Simonstown or join N9 via Willowmore, Uniondale or join N12 via Oudtshoorn, Ladysmith to Cape Town Taxi Rank and return either way on the same route.

 <sup>1)</sup> AOECCHLB16704 2) NF MDUNYELWA 4207210108087
 3) Box 229, Elliot, Elliot, 5460 Elliot Taxi Association

 3)
 4) not available
 New OL

 6)
 5) 1 x 21 (Seating)

 6)
 Gazette Number: QTN202001 (20 Feb 2020)

 7.1.) Proposed List of Routes
 7.1.1.) Minibus taxi-type service

- 7.1.1.1. Elliot (Origin), Cape Town CBD (City of Cape Town) (Destination) ecbrcchd247(3100544209SS10048013)From Elliot to Queenstown, Tarkastad, Cradock, Graaff Reinet, Aberdeen, Beaufort West, Cape Town and return.
- 7.1.1.2. Elliot (Origin), Pietermaritzburg (PMB/Msunduzi) (Destination) ecbrcchd245(31005422068T10048012)From Elliot taxi rank to Ugie, Maclear, Tsolo, Ioin N2 to Durban, Pietermaritzburg and return.
- 7.1.1.3. Elliot (Origin), Port Elizabeth (Destination) ecbrcchd248(3100543100NP10048011)From Elliot taxi rank to Queenstown, Fort Beaufort, Grahamstown, Port Elizabeth and return.
- 7.1.1.4. Elliot (Origin), Cape Town CBD (City of Cape Town) (Destination) ecbrcchd246(3100544209SS10048010)From Elliot Taxi rank to Engcobo, join R61 to Tsomo, Ngqamakwe, join N2 to East London, King William's Town, Grahamstown, Port Elizabeth, Cape Town and return.
- 7.1.1.5. Elliot (Origin), Rustenburg (Destination) ecbrcchd249(3100546100IN10048009)From Elliot Taxi rank to Barkley East, Aliwal North, Bloemfontein, Welkom, Klerksdorp, Ventersdorp, Rustenburg and return.
- 7.1.1.6. Elliot (Origin), Johannesburg Other (Johannesburg South) (Destination) ecbrcchd010(31005412059J10045988)From authorized Elliot Rank, along R58 via Aliwal North then along N6 through Smithfield, join the N1 and bypass Bloemfontein, along N1 to Kroonstad, along R76 via Orkney to Klerksdorp, along N12 via Potchefstroom to authorized Johannesburg Rank and return.
- 7.1.1.7. Elliot (Origin), Cape Town CBD (City of Cape Town) (Destination) ecbrcchd009(3100544209SS10045987)From authorized Elliot Rank, along R56 via Molteno to Middelburg, along N9 to N10 turn-off to Hanover, then along N1 via Beaufort West and Laingsburg to authorized Cape Town Rank and return.
- 7.1.1.8. Elliot (Origin), Barkly East (Destination) ecbrcchd008(31005431000U10045986)From authorized Elliot Rank, along R58 to Barkly East Rank and return. (May be operated in reverse direction)
- 7.1.1.9. Elliot (Origin), Indwe (Destination) ecbrcchd007(31005431008110045985)From authorized Elliot Rank, along R56 to Indwe Rank and return.
- 7.1.1.1 Elliot (Origin), Engcobo (Destination) ecbrcchd006(31005431005D10045984)From authorized Elliot Rank, unmarked road via Cala Pass to Engcobo and return.
- 7.1.1.1 Elliot (Origin), Ugie (Destination) ecbrcchd005(3100543100L810045983)From authorized Elliot Rank, along R56 to Ugie Rank and return.
- 7.1.1.1 Elliot (Origin), Cala (Destination) ecbrcchd004(31005431002G00045982)From authorized Elliot Rank, along R396 to Cala Rank and return.

1) AOECCHLB16704 2) NF MDUNYELWA 4207210108087 5	3) Box 229, Elliot, Elliot, 5460 Elliot Taxi Association
4) not available New OL	5) 1 x 15 (Seating)
6)	Gazette Number: QTN202001 (20 Feb 2020)

7.1.) Proposed List of Routes

7.1.1.) Minibus taxi-type service

- 7.1.1.1. Elliot (Origin), Cala (Destination) ecbrcchd004(31005431002G00045982)From authorized Elliot Rank, along R396 to Cala Rank and return.
- 7.1.1.2. Elliot (Origin), Ugie (Destination) ecbrcchd005(3100543100L810045983)From authorized Elliot Rank, along R56 to Ugie Rank and return.
- 7.1.1.3. Elliot (Origin), Engcobo (Destination) ecbrcchd006(31005431005D10045984)From authorized Elliot Rank, unmarked road via Cala Pass to Engcobo and return.
- 7.1.1.4. Elliot (Origin), Indwe (Destination) ecbrcchd007(31005431008110045985)From authorized Elliot Rank, along R56 to Indwe Rank and return.
- 7.1.1.5. Elliot (Origin), Barkly East (Destination) ecbrcchd008(31005431000U10045986)From authorized Elliot Rank, along R58 to Barkly East Rank and return. (May be operated in reverse direction)
- 7.1.1.6. Elliot (Origin), Cape Town CBD (City of Cape Town) (Destination) ecbrcchd009(3100544209SS10045987)From authorized Elliot Rank, along R56 via Molteno to Middelburg, along N9 to N10 turn-off to Hanover, then along N1 via Beaufort West and Laingsburg to authorized Cape Town Rank and return.

- 7.1.1.7. Elliot (Origin), Johannesburg Other (Johannesburg South) (Destination) ecbrcchd010(31005412059J10045988)From authorized Elliot Rank, along R58 via Aliwal North then along N6 through Smithfield, join the N1 and bypass Bloemfontein, along N1 to Kroonstad, along R76 via Orkney to Klerksdorp, along N12 via Potchefstroom to authorized Johannesburg Rank and return.
- 7.1.1.8. Elliot (Origin), Rustenburg (Destination) ecbrcchd249(3100546100IN10048009)From Elliot Taxi rank to Barkley East, Aliwal North, Bloemfontein, Welkom, Klerksdorp, Ventersdorp, Rustenburg and return.
- 7.1.1.9. Elliot (Origin), Cape Town CBD (City of Cape Town) (Destination) ecbrcchd246(3100544209SS10048010)From Elliot Taxi rank to Engcobo, join R61 to Tsomo, Ngqamakwe, join N2 to East London, King William's Town, Grahamstown, Port Elizabeth, Cape Town and return.
- 7.1.1.1 Elliot (Origin), Port Elizabeth (Destination) ecbrcchd248(3100543100NP10048011)From Elliot taxi rank to Queenstown, Fort Beaufort, Grahamstown, Port Elizabeth and return.
- 7.1.1.1 Elliot (Origin), Pietermaritzburg (PMB/Msunduzi) (Destination) ecbrcchd245(31005422068T10048012)From Elliot taxi rank to Ugie, Maclear, Tsolo, Ioin N2 to Durban, Pietermaritzburg and return.
- 7.1.1.1 Elliot (Origin), Cape Town CBD (City of Cape Town) (Destination) ecbrcchd247(3100544209SS10048013)From Elliot to Queenstown, Tarkastad, Cradock, Graaff Reinet, Aberdeen, Beaufort West, Cape Town and return.

1) AOECCHLB16709 2) FIKILE GLADSTONE TWALO 2 5609065589080	3) P.O.BOX107, WHITTLESEA, EASTERN CAPE, 5320	
4) not available New OL	5) 1 x 32 (Seating)	
6)	Gazette Number: QTN202001 (20 Feb 2020)	
7.1.) Proposed List of Routes		

7.1.1.) Charter service

7.1.1.1. Queenstown (Origin), Queenstown (Destination) - ecbrcchdchar003(3100HT3100HT00132880)The conveyence of persons and their personal effects on pre-arranged trips from Lukhanji municipality to points within RSA and return back

1) AOECCHLB16734 2) SIKHUMBUZO JOHN NKUBU	3) P.O.BOX 9578, QUEENSTOWN, EASTERN CAPE,
4 6206215727089	5320 Vaalbank Taxi Association
4) not available New OL	5) 1 x 15 (Seating)
6)	Gazette Number: QTN202001 (20 Feb 2020)

7.1.) Proposed List of Routes

7.1.1.) Minibus taxi-type service


- 7.1.1.1. Queenstown (Origin), Vaalbank (Queenstown) (Destination) ecbrcchd212(3100HT320AGR00047758)From authorized Queenstown Rank, along N6 to Vaalbank and return (May operate in reverse direction).
- 7.1.1.2. Queenstown (Origin), Umtata (Destination) ecbrcchd136(3100HT3100LI10046149)From authorized Queenstown Rank, along N6, along R61, join Tsomo Raod via Nqamakwe to Ndabakazi junction, join N2, join Tsomo Raod via Nqamakwe to Ndabakazi junction, join N2 via Butterworth to authorized Umtata Rank and return.

7.1.1.3. Queenstown (Origin), Umtata (Destination) - ecbrcchd137(3100HT3100L110046150)From authorized Queenstown Rank, along N6, along R61 via Cofimvaba and Engcobo to authorized Umtata Rank and return.

- 7.1.1.4. Queenstown (Origin), Johannesburg Other (Johannesburg South) (Destination) ecbrcchd134(3100HT12059J10046147)From authorized Queenstown Rank, along N6 via Aliwal North and Smithfield, join the N1 and bypass Bloemfontein, along N1 via Kroonstad and the Kroonval Toll Gate to authorized Johannesburg Rank and return.
- 7.1.1.5. Queenstown (Origin), Johannesburg Other (Johannesburg South) (Destination) ecbrcchd135(3100HT12059J10046148)From authorized Queenstown Rank, along N6 via Aliwal North to Bloemfontein, along R30 via Theunissen and Orkney to Klerksdorp, along N12 via Potchefstroom to authorized Johannesburg Rank and return.
- 7.1.1.6. Queenstown (Origin), Sterkspruit (Destination) ecbrcchd132(3100HT3100K110046144)From authorized Queenstown Rank, along N6 via Jamestown to Aliwal North, along R58, along R392 via Herschel to authorized Sterkspruit Rank and return.
- 7.1.1.7. Queenstown (Origin), Welkom (Destination) ecbrcchd133(3100HT7100MF10046145)From authorized Queenstown Rank, along N6 via Aliwal North to Bloemfontein, along R30 via Theunissen to authorized Welkom Rank and return.

## **CONTINUES ON PAGE 514 - PART 5**

This gazette is also available free online at www.gpwonline.co.za



- 7.1.1.8. Queenstown (Origin), Cape Town CBD (City of Cape Town) (Destination) ecbrcchd130(3100HT4209SS10046142)From authorized Queenstown Rank, along N6, join R61 via Cradock, join N9 via Graaff-Reinet and Uniondale, join N12 to Geoge, along N2 via Mossel Bay and Somerset West to authorized Cape Town Rank and return.
- 7.1.1.9. Queenstown (Origin), Cape Town CBD (City of Cape Town) (Destination) ecbrcchd131(3100HT4209SS10046143)From authorized Queenstown Rank, along N6, join R61 via Cradock, join N9 to Aberdeen, along R61 to Beaufort West, along N1 via Laingsburg and Paarl to authorized Cape Town Rank and return.
- 7.1.1.1 Queenstown (Origin), Mosselbay (Destination) ecbrcchd128(3100HT4100EE10046140)From authorized Queenstown Rank, along N6, along R61 via Cradock, join N9, along N9 via Graaff Reinet and Uniondale, join N12, along N12 to George, along N2 to authorized Mosselbay Rank and return.
- 7.1.1.1 Queenstown (Origin), Cape Town CBD (City of Cape Town) (Destination) ecbrcchd129(3100HT4209SS10046141)From authorized Queenstown Rank, along N6, join R61, join R67 via Whittlesea, join N2 via Grahamstown and Somerset West to authorized Cape Town Rank and return.
- 7.1.1.1 Queenstown (Origin), Durban CBD (Durban Metro) (Destination) ecbrcchd138(3100HT2206LS10046151)From authorized Queenstown Rank, along N6, along R61 via Cofimvaba to Umtata, along N2 via Qumbu and Mount Frere, bypassing Kokstad, along R56 via Umzimkulu and Pietermaritzburg, along N3 to authorized Durban Rank and return.
- 7.1.1.1 Lady Frere AA (Lady Frere) (Origin), Lady Frere Taxi Rank (Destination) ecbrcchd2122(3201IO30014K00200439)From Jojweni, Zigquthu, Zwartwater, Qoqodala, Tsembeyi, Buffeldorrens, Mgqukhwebe, Bankies, Mhlanga, Macubeni, Guba, Maqubela, Greyspan, Cumakala, Ngqanda, Zingcaceni, Manyosi, Bhoqo, Ngonyama, Dubeni, Matyhantya, Makhapusi, Percy, Trust, Hala No. 1, Hala No. 2, or join second road towards Indwe, or unmarked gravel road via Maqashu, Ezingqolweni, Lower Ndonga, Soplan, Lubisi, Askenton, or via Ngcuka, Ngqoko, Bengu, Lanti, Mbinzana, Luqololo, Rwantsana, Tshatshu, Nkolonga, Sikhwanqeni, Nqiningana, Bolotwa, Mpotulo, Xonxa, Kundulu, Gqebenya, Cacadu, Mount Authur to Vaalbank Taxi Rank and return either way.
- 7.1.1.1 Lady Frere Taxi Rank (Origin), MESSINA TAXI RANK (Destination) ecbrcchd2121(30014K5001CQ10200436)From Vaalbank Taxi Rank via Lady Frere join R396 via Queenstown via Jamestown, Aliwal North, Rouxville, Smithfield, Redderburg, Bloemfontein, or join N8 via Kimberley, join N1 via Ventersburg, Kroonstad, or join R26 via Zastron, Wepener, join R702 via Dewetsdorp or join R26 via Hobhouse, Tweespruit, join R707 via Senekal, Petrustein, Helbrow, Vereeniging, Meyerton, Alberton, Germiston, Boksburg, Benoni, Brakpan, Springs, Kemptonpark, Tembisa, Sandton, Randburg, Krugersdorp, Randfontein, Johannesburg, Soweto, Westonaria, Carletonville, Rustenburg, or join R30 via Virginia, Welkom, Odendaalsrus, Bothaville, Orkney, Stilfontein, Klerksdorp, Potchefstroom, Sasolburg, Sebokeng, Vanderbeilpark, Lichtenburg, Swartruggens, Pretoria, or join R26 via Hobhouse, Lady Brand, Ficksburg, Fouriesburg, Bethlehem, Harrismith, Vrede, Standerton, Ermelo, join N17 via Bethal, Secunda, Middleburg, join N4 via Komatipoort, or join R392 via Dordrecht, Indwe, Cala, join R56 via Elliot, Ugie, Maclear, Mount Fletcher, Matatiele, Kokstad, or join R56 via Tosmo, join N2 via Butterworth, Idutywa, Umtata, Tsolo, Qumbu, or join R56 towards Umzimkulu, Harding, Portshepston, Richmond, Durban, Richardsbay, Howick, Escourt, Ladysmith, or via Marikana, Britz, Garankuwa, Mabopane, Themba, Wambath, Modimolle, Polokwane to Musina and return either way.
- 7.1.1.1 Lady Frere Taxi Rank (Origin), Cape Town Taxi Rank(Cape Town) (Destination) ecbrcchd2120(30014K4000WB10200424)From Vaalbank Taxi Rank via Lady Frere join R396 via Queenstown, take R61 via Tarkastad, Cradock, join N9 via Graaff-Reinet, Aberdeen, or join N6 via Cathcart, Stutterheim, King William's Town, East London, Port Alfred, Alexandria, or join R67 via Whittlesea, Fort Beaufort, Grahamstown, join N2 via Port Elizabeth, Humansdorp, Plettenberg Bay, Knysna, Wilderness, George, Mosselbay, Riversdale, Heideberg, Swellendam, via Montagu, or join R72 via Durbanville, Bellville, Milnerton, Kraaifontein, Kuilsriver, Stellenbosch, or join R318 via Ashton, Villersdorp, join N2 via Caledon, Cansbaai, Grabouw, Somerset West, Strand or join R397 via Molteno, Burgersdorp, Bethuli, join R56 via Steynsburg, Middleburg, De Aar, Britstown, Upington, Springbok, Malmasberry, Houtbay, Simonstown or join N9 via Arbedeen, Willmore, Uniondale, join N12 via Oudtshoorn, join R62 via Ladysmith, or via Ceres, Wellington, Boland Areas, Khayelitsha, Nyanga, Phillipi, Langa to Cape Town and return either way.
- 7.1.1.1 Queenstown (Origin), Johannesburg Other (Johannesburg South) (Destination) ecbrcchd214(3100HT12059J10046236)From authorized Queenstown Rank, along N6 via Aliwal North to Rouxville, along R26 via Wepener, Bethlehem, Frankfort, Vanderbijlpark and Vereeniging to authorized Johannesburg Rank and return.
- 7.1.1.1 Queenstown (Origin), Molteno (Destination) ecbrcchd213(3100HT3100E510046235)From authorized Queenstown Rank, along N6, join R56 to Molteno and return.
- 7.1.1.1 Queenstown (Origin), Ezibeleni AA (Queenstown) (Destination) ecbrcchd211(3100HT32041500046233)From authorized Queenstown rank, along N6 to Lessyton and Ezibeleni and return.
- 7.1.1.1 Queenstown (Origin), Cofimvaba (Destination) ecbrcchd112(3100HT31003910046123)From authorized Queenstown Rank, along N6, join R61 to Cofimvaba Rank and return.
- 7.1.1.2 Queenstown (Origin), Butterworth (Destination) ecbrcchd113(3100HT31002F10046124)From authorized Queenstown Rank, along N6, along R61, join Tsomo Raod via Nqamakwe to Ndabakazi junction, join N2 to authorized Butterworth

Rank and return.

- 7.1.1.2 Queenstown (Origin), Tarkastad (Destination) ecbrcchd114(3100HT3100KJ10046125)From authorized Queenstown Rank, along R61 to Tarkastad and return.
- 7.1.1.2 Queenstown (Origin), King Williams Town (Destination) ecbrcchd116(3100HT31009P10046127)From authorized Queenstown Rank, along N6 to Stutterheim, join R346 to authorized King Williams Town Rank and return.
- 7.1.1.2 Queenstown (Origin), East London (Destination) ecbrcchd118(3100HT31004U10046129)From authorized Queenstown Rank, along N6 via Stutterheim, join Northeast Expressway, along Fitzpatrick Road to authorized East London Rank and return.
- 7.1.1.2 Queenstown (Origin), Lady Frere (Destination) ecbrcchd119(3100HT3100BC10046130)From authorized Queenstown Rank, along N6, join R396 to authorized Lady Frere Rank and return.
- 7.1.1.2 Queenstown (Origin), Sterkstroom (Destination) ecbrcchd121(3100HT3100K210046132)From authorized Queenstown Rank, along N6, join R56 to authorized Sterkstroom Rank and return.
- 7.1.1.2 Queenstown (Origin), Steynsburg (Destination) ecbrcchd122(3100HT3100K310046133)From authorized Queenstown Rank, along N6, join R56 via Molteno to authorized Steynsburg Rank and return.
- 7.1.1.2 Queenstown (Origin), Burgersdorp (Destination) ecbrcchd123(3100HT31002C10046134)From authorized Queenstown Rank, along N6, join R56 to Molteno, along R397 to authorized Burgersdorp Rank and return.
- 7.1.1.2 Queenstown (Origin), Port Elizabeth (Destination) ecbrcchd124(3100HT3100NP10046135)From authorized Queenstown Rank, along N6 to R61, along R61 to R67, along R67 via Whittlesea, join N2 via Grahamstown to authorized Port Elizabeth Rank and return.
- 7.1.1.2 Queenstown (Origin), George (Destination) ecbrcchd125(3100HT41006410046136)From authorized Queenstown Rank, along N6 to R61, along R61 to R67, along R67 via Whittlesea, join N2 via Grahamstown, Port Elizabeth and Knysna to authorized George Rank and return.
- 7.1.1.3 Queenstown (Origin), George (Destination) ecbrcchd126(3100HT41006410046137)From authorized Queenstown Rank, along N6, along R61 via Cradock, join N9, along N9 via Graaff Reinet and Uniondale, join N12, along N12 to authorized George Rank and return.
- 7.1.1.3 Queenstown (Origin), Mosselbay (Destination) ecbrcchd127(3100HT4100EE10046139)From authorized Queenstown Rank, along N6 to R61, along R61 to R67, along R67 via Whittlesea, join N2 via Grahamstown, Port Elizabeth and George to authorized Mosselbay Rank and return.

1) AOECCHLB167342) MW WAYINI 5411025411087 6	3) 2812 HARARE STREET, UNIFOUND EXTENSION, QUEENSTOWN, 5320 QUEENSTOWN UNCEDO TAXI ASSOCIATION
<ul><li>4) not available New OL</li><li>6)</li></ul>	5) 1 x 15 (Seating) Gazette Number: QTN202001 (20 Feb 2020)

7.1.) Proposed List of Routes

7.1.1.) Minibus taxi-type service

- 7.1.1.1. Queenstown (Origin), Butterworth (Destination) ecbrcchd113(3100HT31002F10046124)From authorized Queenstown Rank, along N6, along R61, join Tsomo Raod via Nqamakwe to Ndabakazi junction, join N2 to authorized Butterworth Rank and return.
- 7.1.1.2. Queenstown (Origin), Tarkastad (Destination) ecbrcchd114(3100HT3100KJ10046125)From authorized Queenstown Rank, along R61 to Tarkastad and return.
- 7.1.1.3. Queenstown (Origin), Queenstown (Destination) ecbrcchd108(3100HT3100HT00046119)From authorized Queenstown Rank, along Victoria Road to Mlungisi and return.
- 7.1.1.4. Queenstown (Origin), Ilinge (Queenstown) (Destination) ecbrcchd109(3100HT320AGM00046120)From authorized Queenstown rank, along N6 to Lessyton, Ezibeleni and Ilinge and return.
- 7.1.1.5. Queenstown (Origin), Thornhill (Tsolwana Rural) (Destination) ecbrcchd110(3100HT3200IJ10046121)From authorized Queenstown Rank, along R61 to Thornhill Rank and return.
- 7.1.1.6. Queenstown (Origin), Whittlesea/Sada (Destination) ecbrcchd111(3100HT3100MO00046122)From authorized Queenstown Rank, along N6, join R67 to authorized Whittlesea Rank and return.

- 7.1.1.7. Queenstown (Origin), Cofimvaba (Destination) ecbrcchd112(3100HT31003910046123)From authorized Queenstown Rank, along N6, join R61 to Cofimvaba Rank and return.
- 7.1.1.8. Queenstown (Origin), Cradock (Destination) ecbrcchd115(3100HT31003H10046126)From authorized Queenstown Rank, along R61 via Tarkastad to Cradock and return.
- 7.1.1.9. Queenstown (Origin), King Williams Town (Destination) ecbrcchd116(3100HT31009P10046127)From authorized Queenstown Rank, along N6 to Stutterheim, join R346 to authorized King Williams Town Rank and return.
- 7.1.1.1 Queenstown (Origin), Mdantsane (East London) (Destination) ecbrcchd117(3100HT3204IW10046128)From authorized Queenstown Rank, along N6 to Stutterheim, join R346 to King Williams Town, along N2 to authorized Mdantsane Rank and return.
- 7.1.1.1 Queenstown (Origin), East London (Destination) ecbrcchd118(3100HT31004U10046129)From authorized Queenstown Rank, along N6 via Stutterheim, join Northeast Expressway, along Fitzpatrick Road to authorized East London Rank and return.
- 7.1.1.1 Queenstown (Origin), Lady Frere (Destination) ecbrcchd119(3100HT3100BC10046130)From authorized Queenstown Rank, along N6, join R396 to authorized Lady Frere Rank and return.
- 7.1.1.1 Queenstown (Origin), Dordrecht (Destination) ecbrcchd120(3100HT31004H10046131)From authorized Queenstown Rank, along R392 to authorized Dordrecht Rank and return.
- 7.1.1.1 Queenstown (Origin), Sterkstroom (Destination) ecbrcchd121(3100HT3100K210046132)From authorized Queenstown Rank, along N6, join R56 to authorized Sterkstroom Rank and return.
- 7.1.1.1 Queenstown (Origin), Steynsburg (Destination) ecbrcchd122(3100HT3100K310046133)From authorized Queenstown Rank, along N6, join R56 via Molteno to authorized Steynsburg Rank and return.
- 7.1.1.1 Queenstown (Origin), Burgersdorp (Destination) ecbrcchd123(3100HT31002C10046134)From authorized Queenstown Rank, along N6, join R56 to Molteno, along R397 to authorized Burgersdorp Rank and return.
- 7.1.1.1 Queenstown (Origin), Port Elizabeth (Destination) ecbrcchd124(3100HT3100NP10046135)From authorized Queenstown Rank, along N6 to R61, along R61 to R67, along R67 via Whittlesea, join N2 via Grahamstown to authorized Port Elizabeth Rank and return.
- 7.1.1.1 Queenstown (Origin), George (Destination) ecbrcchd125(3100HT41006410046136)From authorized Queenstown Rank, along N6 to R61, along R61 to R67, along R67 via Whittlesea, join N2 via Grahamstown, Port Elizabeth and Knysna to authorized George Rank and return.
- 7.1.1.1 Queenstown (Origin), George (Destination) ecbrcchd126(3100HT41006410046137)From authorized Queenstown Rank, along N6, along R61 via Cradock, join N9, along N9 via Graaff Reinet and Uniondale, join N12, along N12 to authorized George Rank and return.
- 7.1.1.2 Queenstown (Origin), Mosselbay (Destination) ecbrcchd127(3100HT4100EE10046139)From authorized Queenstown Rank, along N6 to R61, along R61 to R67, along R67 via Whittlesea, join N2 via Grahamstown, Port Elizabeth and George to authorized Mosselbay Rank and return.
- 7.1.1.2 Queenstown (Origin), Mosselbay (Destination) ecbrcchd128(3100HT4100EE10046140)From authorized Queenstown Rank, along N6, along R61 via Cradock, join N9, along N9 via Graaff Reinet and Uniondale, join N12, along N12 to George, along N2 to authorized Mosselbay Rank and return.
- 7.1.1.2 Queenstown (Origin), Cape Town CBD (City of Cape Town) (Destination) ecbrcchd129(3100HT4209SS10046141)From authorized Queenstown Rank, along N6, join R61, join R67 via Whittlesea, join N2 via Grahamstown and Somerset West to authorized Cape Town Rank and return.
- 7.1.1.2 Queenstown (Origin), Cape Town CBD (City of Cape Town) (Destination) ecbrcchd130(3100HT4209SS10046142)From authorized Queenstown Rank, along N6, join R61 via Cradock, join N9 via Graaff-Reinet and Uniondale, join N12 to Geoge, along N2 via Mossel Bay and Somerset West to authorized Cape Town Rank and return.
- 7.1.1.2 Queenstown (Origin), Cape Town CBD (City of Cape Town) (Destination) ecbrcchd131(3100HT4209SS10046143)From authorized Queenstown Rank, along N6, join R61 via Cradock, join N9 to Aberdeen, along R61 to Beaufort West, along N1 via Laingsburg and Paarl to authorized Cape Town Rank and return.
- 7.1.1.2 Queenstown (Origin), Sterkspruit (Destination) ecbrcchd132(3100HT3100K110046144)From authorized Queenstown Rank, along N6 via Jamestown to Aliwal North, along R58, along R392 via Herschel to authorized Sterkspruit Rank and return.
- 7.1.1.2 Queenstown (Origin), Welkom (Destination) ecbrcchd133(3100HT7100MF10046145)From authorized Queenstown

Rank, along N6 via Aliwal North to Bloemfontein, along R30 via Theunissen to authorized Welkom Rank and return.

- 7.1.1.2 Queenstown (Origin), Johannesburg Other (Johannesburg South) (Destination) ecbrcchd134(3100HT12059J10046147)From authorized Queenstown Rank, along N6 via Aliwal North and Smithfield, join the N1 and bypass Bloemfontein, along N1 via Kroonstad and the Kroonval Toll Gate to authorized Johannesburg Rank and return.
- 7.1.1.2 Queenstown (Origin), Johannesburg Other (Johannesburg South) (Destination) ecbrcchd135(3100HT12059J10046148)From authorized Queenstown Rank, along N6 via Aliwal North to Bloemfontein, along R30 via Theunissen and Orkney to Klerksdorp, along N12 via Potchefstroom to authorized Johannesburg Rank and return.
- 7.1.1.2 Queenstown (Origin), Umtata (Destination) ecbrcchd136(3100HT3100LI10046149)From authorized Queenstown Rank, along N6, along R61, join Tsomo Raod via Nqamakwe to Ndabakazi junction, join N2, join Tsomo Raod via Nqamakwe to Ndabakazi junction, join N2 via Butterworth to authorized Umtata Rank and return.
- 7.1.1.3 Queenstown (Origin), Umtata (Destination) ecbrcchd137(3100HT3100LI10046150)From authorized Queenstown Rank, along N6, along R61 via Cofimvaba and Engcobo to authorized Umtata Rank and return.
- 7.1.1.3 Queenstown (Origin), Durban CBD (Durban Metro) (Destination) ecbrcchd138(3100HT2206LS10046151)From authorized Queenstown Rank, along N6, along R61 via Cofimvaba to Umtata, along N2 via Qumbu and Mount Frere, bypassing Kokstad, along R56 via Umzimkulu and Pietermaritzburg, along N3 to authorized Durban Rank and return.
- 7.1.1.3 Queenstown Taxi Rank (Origin), Cala (Destination) ecbrcchd1390(30012K31002G10219225)From authorised Queenstown taxi rank along N6 join R396 via Lady Frere to Cala taxi rank Mtata road drop and pickup and return on the same route

7.1.1.3 Queenstown Taxi Rank (Origin), Cape Town Taxi Rank(Cape Town) (Destination) - ecbrcchd1391(30012K4000WB10219226)From authorised Queenstown taxi rank join R61 via Tarkastad,Cradock,join N9 via Graaf-Reinet,Aberdeen,turn right and join R61 via Beaufort West,join N1 via Laingsburg,Worcester, Wellington,Paarl,Durbanville,Milnerton,Kraaifontein,Kuilsriver,Stellenbosch,or via Fort Beaufort,Grahamstown,on N2,via Port Elizaneth,Humansdorp,Plettenbergbay,Swellendam,join Wilderness,Geoge,Mosselbay,riverdale,Heidelberg,Swellendam,join,R318 via Montagu,Robertson,Aston, Villiersdorp,Caledon,join N2 via Cansbaai, Hermanus, Grabouw,Somerset West,Strand,Ceres,Wellington,Bolalnd areas, Khayelitsha taxi rank drop and pickup,Nyanga taxi rank drop Phillip taxi rank drop,Langa taxi rank drop or join R367 via Molteno,Burgersdorp,Bethuli,join N1 via Richmond,Middleburg join N10 via Hannover,De Aar,Beaufort West to Cape Town Down Station drop and pickup and return on the same route or from ?Queenstown taxi rand alongN6 via Stutterhem join R346 to King Williamstown, along N2 via Port Elizabeth,Mosselbay and Mosselbay and Somerset West to Cape Town Down Station taxi rank drop and pickup and return on the same route

- 7.1.1.3 Queenstown Taxi Rank (Origin), Durban Taxi Rank (Destination) ecbrcchd1392(30012K20018410219227)From Queenstown taxi rank along N6 join R396 via Lsdy Frere, Cala, join R56 via Elliot, Ugie, Maclear, Mt.Fletcher Matatiele, Cederville, Kokstad, join R56 via UMzimkhulu, Harding, Port Shepstone, Richmond and Durban, Brook street taxi rank drop and pickup and return on the same route
- 7.1.1.3 Queenstown Taxi Rank (Origin), Upington Taxi Rank (Destination) ecbrcchd1393(30012K9001BT10219229)From Queenstown taxi rank along N6 join R56 via Sterkstroom, Molteno, Steynsburg, middleburg, Colesburg, turn to Hannover, De-Aar, Brixtown, Prieska, Grobelaar Shoop to Uppington taxi rank or along N6 join R61 via Tarkastad, Cradock Middleburg, Colesburg to Uppington taxi rank and return on the same route
- 7.1.1.3 Queenstown Taxi Rank (Origin), Umtata Main Rank (Destination) ecbrcchd1394(30012K30014B10219230)From Queenstown taxi rank along N6 join R61 via Cofimvaba, join Tsomo Road, via Ngqamakwe to Ndabakazi junction join N2 via Butterworth, Idutywa to Umtata taxi rank and back on the same route
- 7.1.1.3 Queenstown Taxi Rank (Origin), Bloemfontein (Destination) ecbrcchd1395(30012K71001G10219231)From Queenstown taxi rank along N6 via Jamestown, Aliwal Noth Rouxville ,Smithfield ,Reddersburg to Bloemfontein Bastioin Square taxi rank drop and pickup and return on the same route
- 7.1.1.3 Queenstown Taxi Rank (Origin), Witbank (Destination) ecbrcchd1396(30012K8100MX10219233)From Queenstown taxi rank,along N6 via Jamestown,Aliwal North,Rouxvile,join Smithfield,Reddersburg,Bloemfontein,drop and pickup at Baston Square taxi or join N8 via Kimberly,join N1 via Ventersburg,Kroonstad,or join R26 via Zastron,Wepener,join N1 via Ventersburg,Kroonstad,or join R26 via Zastron,Wepener,join R702 via Dewersdorp,or via Brandford, Theunissen,join R30 via Virginia,Welkom,Odendaalsrus,Bothaville,Orkney,Stillfontein,Klerksdorp,Ventersdorp,Rustenburg,or via Potchefstroom,Sasolburg,Sebokeng,Vanderbylpark,Litchenburg,Swartruggen,or take R26 via Hobhouse,LadyBrand,Ficksburg,Bethlehem,Harrismith,Vrede,Standerton,Ermelo,take N17,via Batplas,Barberton,Bethal,Secunda drop and pickup at Secunda taxi rank,join R35 via Middleburg,Nelsprui,or join R26 via,Hobhouse,Tweespruit, join R705 via Senekal,Petrustein,Helbron,Vereeniging,Meyerton,Alberton,Germiston,Boksburg,Benoni, Brakpan,Springs,Kempton

Park, Tembisa, Sandton, Randburg, Krugersdorp, Roodepoort, Randfontein, Johannesburg, drop and pickup, at Park

Station,Soweto,Bekkersdaal,Carltonvile,Rustenburg,Marikana, Brits,Garankuwa,Mabopane,Temba,Warmbath,Modimolle, Polokwane,Musina,or join N4 via Komatipoort to Witbank Ulda Road taxi rank drop and pickup and return on the same route

1) AOE	CCHLB16781	2) BUYISILE BOMELA 7102027004081		QUEENSTOWN, QUEENSTOWN, OWN UNCEDO TAXI ASSOCIATION
4) not a 6)	vailable	New OL	5) 1 x 15 (Seating) Gazette Number:	
,			Gazette Number.	
,	oposed List o Minibus taxi-t			
7.1.1.1.	.1.1.1. Queenstown (Origin), George (Destination) - ecbrcchd126(3100HT41006410046137)From authorized Queenstown Rank, along N6, along R61 via Cradock, join N9, along N9 via Graaff Reinet and Uniondale, join N12, along N12 to authorized George Rank and return.			
7.1.1.2.	<ol> <li>Queenstown (Origin), Durban CBD (Durban Metro) (Destination) - ecbrcchd138(3100HT2206LS10046151)From authorized Queenstown Rank, along N6, along R61 via Cofimvaba to Umtata, along N2 via Qumbu and Mount Frere, bypassing Kokstad, along R56 via Umzimkulu and Pietermaritzburg, along N3 to authorized Durban Rank and return.</li> </ol>			
7.1.1.3.	<ol> <li>Queenstown (Origin), Umtata (Destination) - ecbrcchd137(3100HT3100LI10046150)From authorized Queenstown Rank, along N6, along R61 via Cofimvaba and Engcobo to authorized Umtata Rank and return.</li> </ol>			
7.1.1.4.	along N6, alo		o Ndabakazi junction	046149)From authorized Queenstown Rank, , join N2, join Tsomo Raod via Nqamakwe to eturn.
7.1.1.5.	ecbrcchd135	n (Origin), Johannesburg Other (Johannesb 5(3100HT12059J10046148)From authorized ria Theunissen and Orkney to Klerksdorp, a	d Queenstown Rank,	along N6 via Aliwal North to Bloemfontein,
7.1.1.6.	ecbrcchd134	n (Origin), Johannesburg Other (Johannesbu 4(3100HT12059J10046147)From authorized und bypass Bloemfontein, along N1 via Kroo turn.	d Queenstown Rank,	along N6 via Aliwal North and Smithfield,
7.1.1.7.		l (Origin), Welkom (Destination) - ecbrcchd <sup>2</sup> N6 via Aliwal North to Bloemfontein, along		
7.1.1.8.		n (Origin), Sterkspruit (Destination) - ecbrccl N6 via Jamestown to Aliwal North, along R		
7.1.1.9.	authorized C		radock, join N9 to Ab	cbrcchd131(3100HT4209SS10046143)From erdeen, along R61 to Beaufort West, along
7.1.1.1	along N6 to	i (Origin), George (Destination) - ecbrcchd1 R61, along R61 to R67, along R67 via Whi George Rank and return.		0046136)From authorized Queenstown Rank, rahamstown, Port Elizabeth and Knysna to
7.1.1.1	Queenstown	) (Origin), Port Elizabeth (Destination) - ecb I Rank, along N6 to R61, along R61 to R67, Port Elizabeth Rank and return.		
7.1.1.1		) (Origin), Burgersdorp (Destination) - ecbrc N6, join R56 to Molteno, along R397 to aut		02C10046134)From authorized Queenstown Rank and return.
7.1.1.1		i (Origin), Steynsburg (Destination) - ecbrcc N6, join R56 via Molteno to authorized Stey		K310046133)From authorized Queenstown turn.
7.1.1.1		ı (Origin), Sterkstroom (Destination) - ecbrc N6, join R56 to authorized Sterkstroom Rai		K210046132)From authorized Queenstown
7.1.1.1		(Origin), Dordrecht (Destination) - ecbrcch R392 to authorized Dordrecht Rank and rei		110046131)From authorized Queenstown
				12

- 7.1.1.1 Queenstown (Origin), Lady Frere (Destination) ecbrcchd119(3100HT3100BC10046130)From authorized Queenstown Rank, along N6, join R396 to authorized Lady Frere Rank and return.
- 7.1.1.1 Queenstown (Origin), East London (Destination) ecbrcchd118(3100HT31004U10046129)From authorized Queenstown Rank, along N6 via Stutterheim, join Northeast Expressway, along Fitzpatrick Road to authorized East London Rank and return.
- 7.1.1.1 Queenstown (Origin), Mdantsane (East London) (Destination) ecbrcchd117(3100HT3204IW10046128)From authorized Queenstown Rank, along N6 to Stutterheim, join R346 to King Williams Town, along N2 to authorized Mdantsane Rank and return.
- 7.1.1.1 Queenstown (Origin), King Williams Town (Destination) ecbrcchd116(3100HT31009P10046127)From authorized Queenstown Rank, along N6 to Stutterheim, join R346 to authorized King Williams Town Rank and return.
- 7.1.1.2 Queenstown (Origin), Cradock (Destination) ecbrcchd115(3100HT31003H10046126)From authorized Queenstown Rank, along R61 via Tarkastad to Cradock and return.
- 7.1.1.2 Queenstown (Origin), Tarkastad (Destination) ecbrcchd114(3100HT3100KJ10046125)From authorized Queenstown Rank, along R61 to Tarkastad and return.
- 7.1.1.2 Queenstown (Origin), Butterworth (Destination) ecbrcchd113(3100HT31002F10046124)From authorized Queenstown Rank, along N6, along R61, join Tsomo Raod via Nqamakwe to Ndabakazi junction, join N2 to authorized Butterworth Rank and return.
- 7.1.1.2 Queenstown (Origin), Cofimvaba (Destination) ecbrcchd112(3100HT31003910046123)From authorized Queenstown Rank, along N6, join R61 to Cofimvaba Rank and return.
- 7.1.1.2 Queenstown (Origin), Whittlesea/Sada (Destination) ecbrcchd111(3100HT3100MO00046122)From authorized Queenstown Rank, along N6, join R67 to authorized Whittlesea Rank and return.
- 7.1.1.2 Queenstown (Origin), Thornhill (Tsolwana Rural) (Destination) ecbrcchd110(3100HT3200IJ10046121)From authorized Queenstown Rank, along R61 to Thornhill Rank and return.
- 7.1.1.2 Queenstown (Origin), Ilinge (Queenstown) (Destination) ecbrcchd109(3100HT320AGM00046120)From authorized Queenstown rank, along N6 to Lessyton, Ezibeleni and Ilinge and return.
- 7.1.1.2 Queenstown (Origin), Queenstown (Destination) ecbrcchd108(3100HT3100HT00046119)From authorized Queenstown Rank, along Victoria Road to Mlungisi and return.
- 7.1.1.2 Queenstown Taxi Rank (Origin), Witbank (Destination) ecbrcchd1396(30012K8100MX10219233)From Queenstown taxi rank, along N6 via Jamestown, Aliwal North, Rouxvile, join Smithfield, Reddersburg, Bloemfontein, drop and pickup at Baston Square taxi or join N8 via Kimberly, join N1 via Ventersburg, Kroonstad, or join R26 via Zastron, Wepener, join R1 via Ventersburg, Kroonstad, or join R26 via Zastron, Wepener, join R702 via Dewersdorp, or via Brandford, Theunissen, join R30 via Virginia, Welkom, Odendaalsrus, Bothaville, Orkney, Stillfontein, Klerksdorp, Ventersdorp, Rustenburg, or via Potchefstroom, Sasolburg, Sebokeng, Vanderbylpark, Litchenburg, Swartruggen, or take R26 via Hobhouse, LadyBrand, Ficksburg, Bethlehem, Harrismith, Vrede, Standerton, Ermelo, take N17, via Batplas, Barberton, Bethla, Secunda drop and pickup at Secunda taxi rank, join R35 via Middleburg, Nelsprui, or join R26 via, Hobhouse, Tweespruit, join R705 via Senekal, Petrustein, Helbron, Vereeniging, Meyerton, Alberton, Germiston, Boksburg, Benoni, Brakpan, Springs, Kempton Park, Tembisa, Sandton, Randburg, Krugersdorp, Roodepoort, Randfontein, Johannesburg, drop and pickup, at Park Station, Soweto, Bekkersdaal, Carltonvile, Rustenburg, Marikana, Brits, Garankuwa, Mabopane, Temba, Warmbath, Modimolle, Polokwane, Musina, or join N4 via Komatipoort to Witbank Ulda Road taxi rank drop and pickup and return on the same route
- 7.1.1.2 Queenstown Taxi Rank (Origin), Bloemfontein (Destination) ecbrcchd1395(30012K71001G10219231)From Queenstown taxi rank along N6 via Jamestown, Aliwal Noth Rouxville ,Smithfield ,Reddersburg to Bloemfontein Bastioin Square taxi rank drop and pickup and return on the same route
- 7.1.1.3 Queenstown Taxi Rank (Origin), Umtata Main Rank (Destination) ecbrcchd1394(30012K30014B10219230)From Queenstown taxi rank along N6 join R61 via Cofimvaba, join Tsomo Road, via Ngqamakwe to Ndabakazi junction join N2 via Butterworth, Idutywa to Umtata taxi rank and back on the same route
- 7.1.1.3 Queenstown Taxi Rank (Origin), Upington Taxi Rank (Destination) ecbrcchd1393(30012K9001BT10219229)From Queenstown taxi rank along N6 join R56 via Sterkstroom, Molteno,Steynsburg, middleburg, Colesburg,turn to Hannover, De-Aar, Brixtown, Prieska,Grobelaar Shoop to Uppington taxi rank or along N6 join R61 via Tarkastad,Cradock Middleburg,Colesburg to Uppington taxi rank and return on the same route
- 7.1.1.3 Queenstown Taxi Rank (Origin), Durban Taxi Rank (Destination) ecbrcchd1392(30012K20018410219227)From Queenstown taxi rank along N6 join R396 via Lsdy Frere,Cala, join R56 via Elliot,Ugie, Maclear, Mt.Fletcher Matatiele,

Cederville,Kokstad,join R56 via UMzimkhulu,Harding,Port Shepstone,Richmond and Durban,Brook street taxi rank drop and pickup and return on the same route

7.1.1.3 Queenstown Taxi Rank (Origin), Cape Town Taxi Rank(Cape Town) (Destination) ecbrcchd1391(30012K4000WB10219226)From authorised Queenstown taxi rank join R61 via Tarkastad,Cradock,join N9 via Graaf-Reinet,Aberdeen,turn right and join R61 via Beaufort West,join N1 via Laingsburg,Worcester, Wellington,Paarl,Durbanville,Milnerton,Kraaifontein,Kuilsriver,Stellenbosch,or via Fort Beaufort,Grahamstown,on N2,via Port Elizaneth,Humansdorp,Plettenbergbay,Swellendam,join,R318 via Montagu,Robertson,Aston, Villiersdorp,Caledon,join N2 via Cansbaai, Hermanus, Grabouw,Somerset West,Strand,Ceres,Wellington,Bolalnd areas, Khayelitsha taxi rank drop and pickup,Nyanga taxi rank drop Phillip taxi rank drop,Langa taxi rank drop or join R367 via Molteno,Burgersdorp,Bethuli,join N1 via Richmond,Middleburg join N10 via Hannover,De Aar,Beaufort West to Cape Town Down Station drop and pickup and return on the same route or from ?Queenstown taxi rand alongN6 via Stutterhem join R346 to King Williamstown, along N2 via Port Elizabeth,Mosselbay and Mosselbay and Somerset West to Cape Town Down Station taxi rank drop and pickup and return on the same route

- 7.1.1.3 Queenstown Taxi Rank (Origin), Cala (Destination) ecbrcchd1390(30012K31002G10219225)From authorised Queenstown taxi rank along N6 join R396 via Lady Frere to Cala taxi rank Mtata road drop and pickup and return on the same route
- 7.1.1.3 Queenstown (Origin), Cape Town CBD (City of Cape Town) (Destination) ecbrcchd130(3100HT4209SS10046142)From authorized Queenstown Rank, along N6, join R61 via Cradock, join N9 via Graaff-Reinet and Uniondale, join N12 to Geoge, along N2 via Mossel Bay and Somerset West to authorized Cape Town Rank and return.
- 7.1.1.3 Queenstown (Origin), Cape Town CBD (City of Cape Town) (Destination) ecbrcchd129(3100HT4209SS10046141)From authorized Queenstown Rank, along N6, join R61, join R67 via Whittlesea, join N2 via Grahamstown and Somerset West to authorized Cape Town Rank and return.
- 7.1.1.3 Queenstown (Origin), Mosselbay (Destination) ecbrcchd128(3100HT4100EE10046140)From authorized Queenstown Rank, along N6, along R61 via Cradock, join N9, along N9 via Graaff Reinet and Uniondale, join N12, along N12 to George, along N2 to authorized Mosselbay Rank and return.
- 7.1.1.3 Queenstown (Origin), Mosselbay (Destination) ecbrcchd127(3100HT4100EE10046139)From authorized Queenstown Rank, along N6 to R61, along R61 to R67, along R67 via Whittlesea, join N2 via Grahamstown, Port Elizabeth and George to authorized Mosselbay Rank and return.

1) AOECCHLB16781 2) DB NGCONGCA 4702195519084 9	3) 1489 ZONE 2, EKUPUMLENI T/SHIP, WHITTLESEA, 5360 WHITTLESEA UNCEDO SERVICE TAXI ASSOCIATION
<ul><li>4) not available New OL</li><li>6)</li></ul>	5) 1 x 15 (Seating) Gazette Number: QTN202001 (20 Feb 2020)

7.1.) Proposed List of Routes

7.1.1.) Minibus taxi-type service

- 7.1.1.1. Whittlesea/Sada (Origin), Whittlesea/Sada (Destination) ecbrcchd215(3100MO3100MO00046238)From authorized Whittlesea Rank, along R67 to Sada and Ekuphumleni and return.
- 7.1.1.2. Whittlesea/Sada (Origin), Lady Frere (Destination) ecbrcchd216(3100MO3100BC10046239)From authorized Whittlesea Rank, along R67, join R61 to Queenstown, along R396 to authorized Lady Frere Rank and return.
- 7.1.1.3. Whittlesea/Sada (Origin), Butterworth (Destination) ecbrcchd217(3100MO31002F10046240)From authorized Whittlesea Rank, along R67, join R345 to Cathcart, along R351, join R61 via Tsomo and Nqamakwe, join N2 to authorized Butterworth Rank and return.
- 7.1.1.4. Whittlesea/Sada (Origin), East London (Destination) ecbrcchd218(3100MO31004U10046241)From authorized Whittlesea Rank, along R67, join R345 to Cathcart, along N6, join Northeast Expressway to authorized East London Rank and return.
- 7.1.1.5. Whittlesea/Sada (Origin), Fort Beaufort (Destination) ecbrcchd219(3100MO31005Q10046242)From authorized Whittlesea Rank, along R67 to authorized Fort Beaufort Rank and return.
- 7.1.1.6. Whittlesea/Sada (Origin), Grahamstown (Destination) ecbrcchd220(3100MO31006E10046243)From authorized Whittlesea Rank, along R67 via Fort Beaufort, join N2 to authorized Grahamstown Rank and return.
- 7.1.1.7. Whittlesea/Sada (Origin), George (Destination) ecbrcchd222(3100MO41006410046244)From authorized Whittlesea Rank, along R67, join R61 via Cradock, join N9, along N9 via Graaff Reinet and Uniondale, join N12, along N12 to authorized George Rank and return.

- 7.1.1.8. Whittlesea/Sada (Origin), George (Destination) ecbrcchd221(3100MO41006410046245)From authorized Whittlesea Rank, along R67 via Fort Beaufort, join N2 via Grahamstown, Port Elizabeth and Knysna to authorized George Rank and return.
- 7.1.1.9. Whittlesea/Sada (Origin), Cape Town CBD (City of Cape Town) (Destination) ecbrcchd223(3100MO4209SS10046246)From authorized Whittlesea Rank, along R67, join R61 via Cradock, join N9, along N9 via Graaff Reinet and Uniondale, join N12 towards George, join N2 towards Mosselbay, Somerset West to authorized Cape Town Rank ONLY off-loading on demarcated taxi stops WITHOUT loading and return the same route backwards.
- 7.1.1.1 Whittlesea/Sada (Origin), Umtata (Destination) ecbrcchd224(3100MO3100LI10046247)From authorized Whittlesea Rank, along R67, join R345 to Cathcart, join R351, along R61, join Tsomo Raod via Nqamakwe to Ndabakazi junction, join N2, join Tsomo Raod via Nqamakwe to Ndabakazi junction, join N2 via Butterworth to authorized Umtata Rank and return.
- 7.1.1.1 Whittlesea/Sada (Origin), Umtata (Destination) ecbrcchd225(3100MO3100LI10046248)From authorized Whittlesea Rank, along R67, join R345 to Cathcart, along R351, join R61 via Engcobo to authorized Umtata Rank and return.
- 7.1.1.1 Whittlesea/Sada (Origin), PARK CITY MAIN TAXI RANK (Johannesburg) (Destination) ecbrcch510(3100MO1000Z710138491)From authorized whittlesea rank along R67 join R61 towards Queenstown and join N6 towards James town, Alwal North, Rouxville,Smithfield, Reddersburg, bypass Bloemfontein join N1 towards Kroonstad to authorized rank in Johannesburg ONL off-loading WITHOUT loadind enroute and return the same rooute backwards
- 7.1.1.1 Whittlesea (Uncedo) (Origin), Queenstown Taxi Rank (Destination) ecbrccd511(30012K3100MO00138503)From authorized Whittlesea rank joining R61 to authorized Queenstown rank off-loading and loading passengers on designated taxi stops enroute to the destination and return the same route backwards WITHOUT Loading enroute.
- 7.1.1.1 Whittlesea (Uncedo) (Origin), King Williams Town (Destination) ecbrccd512(3001DU31009P10138505)From authorized Whittlesea rank, along R67 join R345 towards Carthcart turn right and join N6 towards Stutterheim turn right and join R346 to authorized King William's Town rank ONLY off-loading passengers on demarcated taxi stops WITHOUT loading enroute to the destination and return the same route backwards
- 7.1.1.1 Whittlesea (Hewu) (Origin), Durban Taxi Rank (Destination) ecbrccd501(3001DS20018410201386)From Whittlesea Taxi Rank join R66 via Queenstown, join R392 via Dordrecht, Maclear, Tsolo, join N2, join R61 via Cofimvaba, Engcobo, Umtata, Tsomo, Ngqamakwe, Ndabakazi, join N2 via Butterworth, Idutywa, Tsolo, Qumbu, Mount Frere, Mount Ayliff, Kokstad, join R56 via UMzimkhulu, Harding, Port Shepstone, Umzinto, Ixopo, Amanzimtoti, Isipingo, Umlazi, via Richmond, Pietermaritzburg to Durban and return either way on the same routes.
- 7.1.1.1 Whittlesea (Hewu) (Origin), MESSINA TAXI RANK (Destination) ecbrccd502(3001DS5001CQ10201387)From Whittlesea Taxi Rank join R67 via Queenstown, join N6 via Jamestown, Aliwal North, Rouxville, Smithfield, Reddersburg, Bloemfontein, join N1 via Ventersburg, Kroonstad or join R26 via Zastron, Wepener, join R702 via Dewetsdorp, or via Branford, Theunissen, join R30 via Virginia, Welkom, Odendaalsrus, Bothaville, Orkney, Stilfontein, Klerksdorp, Ventersdorp, Rustenburg or via Potchefstroom, Sasolburg, Sebokeng, Vandebylpark, Lichtenburg, Swartruggens, or take R26 via Hobhouse, Ladybrand, Ficksburg, Fouriesburg, Bethlehem, Harrismith, Vrede, Standerton, Ermelo, take N17 via Batplas, Barberton, Bethal, Secunda, join R35 via Middelburg, Nelspruit, or join R26 via Hobhouse, Tweespruit, join R707 via Senekal, Petrustein, Helbron, Vereeniging, Meyerton, Alberton, Germiston, Boksburg, Benoni, Brakpan, Springs, Kempton Park, Tembisa, Sandton, Randburg, Krugersdorp, Roodepoort, Randfontein, Johannesburg, Soweto, Westonaria, Carletonville, Rustenburg, Marikana, Britz, Garankuwa, Mabopane, Themba, Wambath, Modimolle, Polokwane to Musina and return either way on the same route.
- 7.1.1.1 Whittlesea (Hewu) (Origin), Cape Town Taxi Rank(Cape Town) (Destination) ecbrccd503(3001DS4000WB10201388)From Whittlesea Taxi Rank via Queenstown join R61 via Tarkastad, Cradock, join N9 via Graaff-Reinet, Aberdeen, turn right and join R61 via Beaufort West, join N1 via Laingsburg, Worcester, Wellington, Paarl, Durbanville, Milnerton, Kraaifontein, Kuilsriver, Stellenbosch, or via Fort Beaufort, Grahamstown join N2 via Port Elizabeth, Humansdorp, Plettenbergbay, Knysna, Wilderness, George, Mosselbay, Riversdale, Heidelberg, Swellendam, join R318 via Montagu, Robertson, Ashton, Villersdorp, Caledon, join N2 via Cansbaai, Hermanus, Grabouw, Somerset West, Strand, Ceres, Wellington, Boland Areas, Khayelitsha, Nyanga, Phillipi, Langa or join R397 via Molteno, Burgersdorp, Bethuli, join N1 via Richmond, Middleburg join N10 via Hannover, join N1 via Richmond, De Aar, Beaufort West to Cape Town and return either way on the same route.

1) AOECCHLB167822) L.M. NOCWEZO 6504260334086 4	3) 224 LOLIS STREET, GERMISTON, EKURHULENI 0152 WHITTLESEA UNCEDO SERVICE TAXI ASSOCIATION	
<ul><li>4) not available New OL</li><li>6)</li></ul>	5) 1 x 15 (Seating) Gazette Number: QTN202001 (20 Feb 2020)	

- 7.1.) Proposed List of Routes
- 7.1.1.) Minibus taxi-type service
- 7.1.1.1. Whittlesea (Uncedo) (Origin), King Williams Town (Destination) ecbrccd512(3001DU31009P10138505)From authorized Whittlesea rank, along R67 join R345 towards Carthcart turn right and join N6 towards Stutterheim turn right and join R346 to authorized King William's Town rank ONLY off-loading passengers on demarcated taxi stops WITHOUT loading enroute to the destination and return the same route backwards
- 7.1.1.2. Whittlesea (Uncedo) (Origin), Queenstown Taxi Rank (Destination) ecbrccd511(30012K3100MO00138503)From authorized Whittlesea rank joining R61 to authorized Queenstown rank off-loading and loading passengers on designated taxi stops enroute to the destination and return the same route backwards WITHOUT Loading enroute.
- 7.1.1.3. Whittlesea/Sada (Origin), PARK CITY MAIN TAXI RANK (Johannesburg) (Destination) ecbrcch510(3100MO1000Z710138491)From authorized whittlesea rank along R67 join R61 towards Queenstown and join N6 towards James town, Alwal North, Rouxville,Smithfield, Reddersburg, bypass Bloemfontein join N1 towards Kroonstad to authorized rank in Johannesburg ONL off-loading WITHOUT loadind enroute and return the same rooute backwards
- 7.1.1.4. Whittlesea (Hewu) (Origin), Cape Town Taxi Rank(Cape Town) (Destination) ecbrccd503(3001DS4000WB10201388)From Whittlesea Taxi Rank via Queenstown join R61 via Tarkastad, Cradock, join N9 via Graaff-Reinet, Aberdeen, turn right and join R61 via Beaufort West, join N1 via Laingsburg, Worcester, Wellington, Paarl, Durbanville, Milnerton, Kraaifontein, Kuilsriver, Stellenbosch, or via Fort Beaufort, Grahamstown join N2 via Port Elizabeth, Humansdorp, Plettenbergbay, Knysna, Wilderness, George, Mosselbay, Riversdale, Heidelberg, Swellendam, join R318 via Montagu, Robertson, Ashton, Villersdorp, Caledon, join N2 via Cansbaai, Hermanus, Grabouw, Somerset West, Strand, Ceres, Wellington, Boland Areas, Khayelitsha, Nyanga, Phillipi, Langa or join R397 via Molteno, Burgersdorp, Bethuli, join N1 via Richmond, Middleburg join N10 via Hannover, join N1 via Richmond, De Aar, Beaufort West to Cape Town and return either way on the same route.
- 7.1.1.5. Whittlesea (Hewu) (Origin), MESSINA TAXI RANK (Destination) ecbrccd502(3001DS5001CQ10201387)From Whittlesea Taxi Rank join R67 via Queenstown, join N6 via Jamestown, Aliwal North, Rouxville, Smithfield, Reddersburg, Bloemfontein, join N1 via Ventersburg, Kroonstad or join R26 via Zastron, Wepener, join R702 via Dewetsdorp, or via Branford, Theunissen, join R30 via Virginia, Welkom, Odendaalsrus, Bothaville, Orkney, Stilfontein, Klerksdorp, Ventersdorp, Rustenburg or via Potchefstroom, Sasolburg, Sebokeng, Vandebylpark, Lichtenburg, Swartruggens, or take R26 via Hobhouse, Ladybrand, Ficksburg, Fouriesburg, Bethlehem, Harrismith, Vrede, Standerton, Ermelo, take N17 via Batplas, Barberton, Bethal, Secunda, join R35 via Middelburg, Nelspruit, or join R26 via Hobhouse, Tweespruit, join R707 via Senekal, Petrustein, Helbron, Vereeniging, Meyerton, Alberton, Germiston, Boksburg, Benoni, Brakpan, Springs, Kempton Park, Tembisa, Sandton, Randburg, Krugersdorp, Roodepoort, Randfontein, Johannesburg, Soweto, Westonaria, Carletonville, Rustenburg, Marikana, Britz, Garankuwa, Mabopane, Themba, Wambath, Modimolle, Polokwane to Musina and return either way on the same route.
- 7.1.1.6. Whittlesea (Hewu) (Origin), Durban Taxi Rank (Destination) ecbrccd501(3001DS20018410201386)From Whittlesea Taxi Rank join R66 via Queenstown, join R392 via Dordrecht, Maclear, Tsolo, join N2, join R61 via Cofimvaba, Engcobo, Umtata, Tsomo, Ngqamakwe, Ndabakazi, join N2 via Butterworth, Idutywa, Tsolo, Qumbu, Mount Frere, Mount Ayliff, Kokstad, join R56 via UMzimkhulu, Harding, Port Shepstone, Umzinto, Ixopo, Amanzimtoti, Isipingo, Umlazi, via Richmond, Pietermaritzburg to Durban and return either way on the same routes.
- 7.1.1.7. Whittlesea/Sada (Origin), Umtata (Destination) ecbrcchd225(3100MO3100LI10046248)From authorized Whittlesea Rank, along R67, join R345 to Cathcart, along R351, join R61 via Engcobo to authorized Umtata Rank and return.
- 7.1.1.8. Whittlesea/Sada (Origin), Umtata (Destination) ecbrcchd224(3100MO3100LI10046247)From authorized Whittlesea Rank, along R67, join R345 to Cathcart, join R351, along R61, join Tsomo Raod via Nqamakwe to Ndabakazi junction, join N2, join Tsomo Raod via Nqamakwe to Ndabakazi junction, join N2 via Butterworth to authorized Umtata Rank and return.
- 7.1.1.9. Whittlesea/Sada (Origin), Cape Town CBD (City of Cape Town) (Destination) ecbrcchd223(3100MO4209SS10046246)From authorized Whittlesea Rank, along R67, join R61 via Cradock, join N9, along N9 via Graaff Reinet and Uniondale, join N12 towards George, join N2 towards Mosselbay, Somerset West to authorized Cape Town Rank ONLY off-loading on demarcated taxi stops WITHOUT loading and return the same route backwards.
- 7.1.1.1 Whittlesea/Sada (Origin), George (Destination) ecbrcchd221(3100MO41006410046245)From authorized Whittlesea Rank, along R67 via Fort Beaufort, join N2 via Grahamstown, Port Elizabeth and Knysna to authorized George Rank and return.
- 7.1.1.1 Whittlesea/Sada (Origin), George (Destination) ecbrcchd222(3100MO41006410046244)From authorized Whittlesea Rank, along R67, join R61 via Cradock, join N9, along N9 via Graaff Reinet and Uniondale, join N12, along N12 to authorized George Rank and return.
- 7.1.1.1 Whittlesea/Sada (Origin), Grahamstown (Destination) ecbrcchd220(3100MO31006E10046243)From authorized

Whittlesea Rank, along R67 via Fort Beaufort, join N2 to authorized Grahamstown Rank and return.

- 7.1.1.1 Whittlesea/Sada (Origin), Fort Beaufort (Destination) ecbrcchd219(3100MO31005Q10046242)From authorized Whittlesea Rank, along R67 to authorized Fort Beaufort Rank and return.
- 7.1.1.1 Whittlesea/Sada (Origin), East London (Destination) ecbrcchd218(3100MO31004U10046241)From authorized Whittlesea Rank, along R67, join R345 to Cathcart, along N6, join Northeast Expressway to authorized East London Rank and return.
- 7.1.1.1 Whittlesea/Sada (Origin), Butterworth (Destination) ecbrcchd217(3100MO31002F10046240)From authorized Whittlesea Rank, along R67, join R345 to Cathcart, along R351, join R61 via Tsomo and Nqamakwe, join N2 to authorized Butterworth Rank and return.
- 7.1.1.1 Whittlesea/Sada (Origin), Lady Frere (Destination) ecbrcchd216(3100MO3100BC10046239)From authorized Whittlesea Rank, along R67, join R61 to Queenstown, along R396 to authorized Lady Frere Rank and return.
- 7.1.1.1 Whittlesea/Sada (Origin), Whittlesea/Sada (Destination) ecbrcchd215(3100MO3100MO00046238)From authorized Whittlesea Rank, along R67 to Sada and Ekuphumleni and return.

1) AOECCHLB16793 2) SIYABONGA MANQUNYANA		3) 1559 ZONE 2, EKUPHUMLENI, WHITTLESEA, 5360
6 8805135503088		HEWU TAXI ASSOCIATION
<ol> <li>4) not available</li> <li>6)</li> </ol>	New OL	5) 1 x 13 (Seating) Gazette Number: QTN202001 (20 Feb 2020)

7.1.) Proposed List of Routes

- 7.1.1.) Minibus taxi-type service
- 7.1.1.1. Whittlesea (Hewu) (Origin), Cape Town Taxi Rank(Cape Town) (Destination) ecbrcchd0012(3001DS4000WB10190052)From Whittlesea to Cape Town along R67 via Queenstown, Sterkstroom, Molteno, Burgesdorp, Venterstad, Colesburg, Middleburg Cape, or along R61 via Tarkastad, Cradock, Graaf-Reinet, Aberdeen, Willowmore, George, Oudtshoorn, Uniondale, Mosselbay, Riversdale, Stellenbosch, Strand or Beaufort West, Wocerster, Robertson, Paarl, Belville, Khayelitsha, Phillipi, Nyanga, Langa to Cape Town and return either way on the same routes
- 7.1.1.2. Whittlesea (Hewu) (Origin), Rustenburg Taxi Rank(Rustenburg) (Destination) ecbrcchd0011(3001DS6000YJ10190050)From Whittlesea taxi rank to Rustenburg taking R67 towards Queenstown, via Queenstion along N6 towards Jamestown, via Jamestown, Alwal North, Rouxville, along R28 towards Wepenaar, via Wepenaar, Houbhouse, Ladybrandt, Ficksburg, Clocolan, Bethelehem, Waden, Frede, Standerton, Bethalie, Emerlo, Caroline, Nelspruit, Middleberg, Secunda, Witbank, Polokwana or along N6 via Smithfield, Reddersburg, Bloemfontein, join N1 towards Kroonstad via Brandford, Theunesson, Virginia, Welkom, Bothaville, Oddendaalsrust, Klerksdorp, Johannesburg, Pretoria, Orkney, Ventersdorp, Debby to Rustenburg and return either way on the same routes
- 7.1.1.3. Whittlesea (Hewu) (Origin), Cape Town Taxi Rank(Cape Town) (Destination) ecbrcchd0023(3001DS4000WB10201392)From Whittlesea Taxi Rank via Queenstown join R61 via Tarkastad, Cradock, join N9 via Graaff-Reinet, Aberdeen, turn right and join R61 via Beaufort West, join N1 via Laingsburg, Worcester, Wellington, Paarl, Durbanville, Milnerton, Kraaifontein, Kuilsriver, Stellenbosch, or via Fort Beaufort, Grahamstown, join N2 via Port Elizabeth, Humansdorp, Plettenbergbay, Knysna, Wilderness, George, Mosselbay, Riversdale, Heidelberg, Swellendam, join R318 via Montagu, Robertson, Ashton, Villersdorp, Caledon, join N2 via Cansbaai, Hermanus, Grabouw, Somerset West, Strand, Ceres, Wellington, Boland Areas, Khayelitsha, Nyanga, Phillipi, Langa, or join R397 via Molteno, Burgersdorp, Bethuli, join N1 via Richmond, Middleburg, join N10 via Hannover, join N1 via Richmond, De Aar, Beaufort West to Cape Town and return either way on the same route.
- 7.1.1.4. Whittlesea (Hewu) (Origin), MESSINA TAXI RANK (Destination) ecbrcchd0022(3001DS5001CQ10201391)From Whittlesea Taxi Rank join R67 via Queenstown, join N6 via Jamestown, Aliwal North, Rouxville, Smithfield, Reddersburg, Bloemfontein, join N1 via Ventersburg, Kroonstad, or join R26 via Zastron, Wepener, join R702 via Dewetsdorp, or via Bramfort, Theunissen, join R30 via Virginia, Welkom, Odendaalsrus, Bothaville, Orkney, Stifontein, Klerksdorp, Ventersdorp, Rustenburg, or via Potchefstroom, Sasolburg, Sebokeng, Vanderbylpark, Lichtenburg, Swartruggens, or take R26 via Hobhouse, Ladybrand, Fickburg, Foriesburg, Bethlehem, Harrismith, Vrede, Standerton, Ermelo, take N17 via Batplas, Barberton, Bethal, Secunda, join R35 via Middelburg, Nelspruit, or join R26 via Hobhouse, Tweespruit, join R707 via Senekal, Petrustein, Helbron, Vereeniging, Meyerton, Alberton, Germiston, Boksburg, Benn, Brakpan, Springs, Kempton Park, Tembias, Sandton, Randburg, Krugersdorp, Roodepoort, Randfontein, Johannesburg, Soweto, Westonaria, Carletonville, Rustenburg, Marikana, Britz, Garankuwa, Mabopane, Themba, Wambath, Modimolle, Polokwane, to Musina and return either way on the same route.
- 7.1.1.5. Whittlesea (Hewu) (Origin), Durban Taxi Rank (Destination) ecbrcchd0021(3001DS20018410201389)From Whittlesea Taxi Rank join R66 via Queenstown, join R392 via Dordrecht, Maclear, Tsolo, join R61 via Cofimvaba, Engcobo, Umtata, Tsomo, Ngqamakwe, Ndabakazi, join N2 via Butterworth, Idutywa, Tsolo, Qumbu, Mount Frere, Mount Ayliff, Kokstad, join R56 via Umzimkhulu, Harding, Port Shepstone, Umzinto, Ixopo, Amanzimtoti, Isipingo, Umlazi, via Richmnond,

Pietermaritzburg to Durban and return either way on the same route.

- 7.1.1.6. Whittlesea/Sada (Origin), Mosselbay (Destination) ecbrcchd017(3100MO4100EE10045995)From authorized Whittlesea Rank, along R67 via Fort Beaufort, join N2 via Grahamstown, Port Elizabeth and George to authorized Mosselbay Rank and return.
- 7.1.1.7. Whittlesea/Sada (Origin), Cape Town CBD (City of Cape Town) (Destination) ecbrcchd018(3100MO4209SS10045996)From authorized Whittlesea Rank, along R67 via Fort Beaufort, join N2 via Grahamstown, Port Elizabeth, Mosselbay and Somerset West to authorized Cape Town Rank and return.
- 7.1.1.8. Whittlesea/Sada (Origin), Cape Town CBD (City of Cape Town) (Destination) ecbrcchd019(3100MO4209SS10045997)From authorized Whittlesea Rank, along R67, join R61, along R61 via Cradock, join N9 to Aberdeen, along R61 to Beaufort West, along N1 via Laingsburg and Paarl to authorized Cape Town Rank and return.
- 7.1.1.9. Whittlesea/Sada (Origin), Whittlesea/Sada (Destination) ecbrcchd011(3100MO3100MO00045989)From authorized Whittlesea Rank, along R67 to Lambo, McBride, Mkula, Kamastone, Didimana, Gonshini, Sada, Dyamala, Engojimi, Enbekweni, Qxton, Yonda, Zweledinga, Hakney, Muswa, Echibini and Eardley and return.
- 7.1.1.1 Whittlesea/Sada (Origin), Queenstown (Destination) ecbrcchd012(3100MO3100HT00045990)From authorized Whittlesea Rank, along R67, join R61 to authorized Queenstown Rank and return.
- 7.1.1.1 Whittlesea/Sada (Origin), King Williams Town (Destination) ecbrcchd013(3100MO31009P10045991)From authorized Whittlesea Rank, along R67, join R345 to Cathcart, along N6 to Stutterheim, along R346 to authorized King Williams Town Rank and return.
- 7.1.1.1 Whittlesea/Sada (Origin), King Williams Town (Destination) ecbrcchd014(3100MO31009P10045992)From authorized Whittlesea Rank, along R67 to Fort Beaufort, along R63 via Alice to authorized King Williams Town Rank and return.
- 7.1.1.1 Whittlesea/Sada (Origin), Johannesburg Other (Johannesburg South) (Destination) ecbrcchd015(3100MO12059J10045993)From authorized Whittlesea Rank, along R67, join R61 to Queenstown, along N6 via Aliwal North and Smithfield, join the N1 and bypass Bloemfontein, along N1 via Kroonstad and the Kroonval Toll Gate to authorized Johannesburg Rank and return.
- 7.1.1.1 Whittlesea/Sada (Origin), Port Elizabeth (Destination) ecbrcchd016(3100MO3100NP10045994)From authorized Whittlesea Rank, along R67 via Fort Beaufort, join N2 via Grahamstown to authorized Port Elizabeth Rank and return.

This gazette is also available free online at www.gpwonline.co.za

## WARNING!!!

## To all suppliers and potential suppliers of goods to the Government Printing Works

The Government Printing Works would like to warn members of the public against an organised syndicate(s) scamming unsuspecting members of the public and claiming to act on behalf of the Government Printing Works.

One of the ways in which the syndicate operates is by requesting quotations for various goods and services on a quotation form with the logo of the Government Printing Works. Once the official order is placed the syndicate requesting upfront payment before delivery will take place. Once the upfront payment is done the syndicate do not deliver the goods and service provider then expect payment from Government Printing Works.

Government Printing Works condemns such illegal activities and encourages service providers to confirm the legitimacy of purchase orders with GPW SCM, prior to processing and delivery of goods.

To confirm the legitimacy of purchase orders, please contact:

Anna-Marie du Toit (012) 748-6292 (Anna-Marie.DuToit@gpw.gov.za) and

Siraj Rizvi (012) 748-6380 (Siraj.Rizvi@gpw.gov.za)

Printed by and obtainable from the Government Printer, Bosman Street, Private Bag X85, Pretoria, 0001 Contact Centre Tel: 012-748 6200. eMail: info.egazette@gpw.gov.za Publications: Tel: (012) 748 6053, 748 6061, 748 6065